

OF THE STATE OF NEW SOUTH WALES

Number 184 Friday, 30 November 2001

Published under authority by the Government Printing Service

LEGISLATION

Assents to Acts

ACT OF PARLIAMENT ASSENTED TO

Legislative Assembly Office, Sydney, 21 November 2001

IT is hereby notified, for general information, that Her Excellency the Governor has, in the name and on behalf of Her Majesty, this day assented to the undermentioned Acts passed by the Legislative Assembly and Legislative Council of New South Wales in Parliament assembled, viz.:

Act No. 82, 2001 - An Act to establish the Consumer, Trader and Tenancy Tribunal to adjudicate certain consumer and commercial disputes and disputes between landlords and tenants; to repeal the Fair Trading Tribunal Act 1998 and the Residential Tribunal Act 1998 and to amend certain other Acts consequentially; and for other purposes. [Consumer, Trader and Tenancy Tribunal Act]

Act No. 83, 2001 - An Act to amend the Crimes (Administration of Sentences) Act 1999 in relation to community service orders, referral of offences to Visiting Justices, reports of the Inspector-General of Corrective Services, delegation of certain functions under that Act and use of audio links and audio visual links; and for other purposes. [Crimes (Administration of Sentences) Amendment Act]

Act No. 84, 2001 - An Act to amend the Crimes Act 1900 in relation to the commission of certain offences in company, kidnapping, car-jacking, threatening witnesses, recruiting children to carry out criminal activity and the stealing, receiving and unlawful possession of motor vehicles and motor vehicle parts; and for other purposes. [Crimes Amendment (Gang and Vehicle Related Offences) Act]

RUSSELL D. GROVE Clerk of the Legislative Assembly

ACTS OF PARLIAMENT ASSENTED TO

Legislative Assembly Office, Sydney, 28 November 2001

IT is hereby notified, for general information, that Her Excellency the Governor has, in the name and on behalf of Her Majesty, this day assented to the undermentioned Acts passed by the Legislative Assembly and Legislative Council of New South Wales in Parliament assembled, viz.:

Act No. 85, 2001 - An Act to amend various Acts with respect to courts, court procedures, judicial officers and related matters; and for other purposes. [Courts Legislation Amendment Act]

Act No. 86, 2001 - An Act to amend the Motor Dealers Act 1974 and the Motor Vehicle Repairs Act 1980 with respect to licences, law enforcement matters, trust accounts, compensation, cooling off periods for motor vehicle purchases and the restraint of unjust conduct by repairers; to constitute the Motor Vehicle Repair Industry Authority; to amend the Registration of Interests in Goods Act 1986 with respect to registrable interests and penalty notices; to consequentially amend other Acts; and for other purposes. [Motor Trade Legislation Amendment Act]

RUSSELL D. GROVE Clerk of the Legislative Assembly

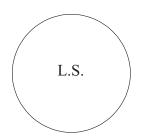
Proclamations

Gaming Machine Tax Act 2001 No 72—Proclamation

MARIE BASHIR, Governor

I, Professor Marie Bashir AC, Governor of the State of New South Wales, with the advice of the Executive Council, and in pursuance of section 2 of the *Gaming Machine Tax Act 2001*, do, by this my Proclamation, appoint 1 December 2001 as the day on which that Act commences.

Signed and sealed at Sydney, this 21st day of November 2001.



By Her Excellency's Command,

J. RICHARD FACE, M.P., Minister for Gaming and Racing

GOD SAVE THE QUEEN!


p01-226-p01.835

Judges' Pensions Amendment Act 1998 No 42—Proclamation

MARIE BASHIR, Governor

I, Professor Marie Bashir AC, Governor of the State of New South Wales, with the advice of the Executive Council, and in pursuance of section 2 of the *Judges' Pensions Amendment Act 1998*, do, by this my Proclamation, appoint 30 November 2001 as the day on which that Act commences.

Signed and sealed at Sydney, this 28th day of November 2001.



BOB DEBUS, M.P.,

Attorney General

GOD SAVE THE QUEEN!

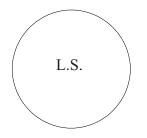
p01-186-p01.807

Marine Safety Legislation (Lakes Hume and Mulwala) Act 2001 No 78—Proclamation

MARIE BASHIR, Governor

I, Professor Marie Bashir AC, Governor of the State of New South Wales, with the advice of the Executive Council, and in pursuance of section 2 of the *Marine Safety Legislation (Lakes Hume and Mulwala) Act 2001*, do, by this my Proclamation, appoint 1 December 2001 as the day on which that Act commences.

Signed and sealed at Sydney, this 28th day of November 2001.



By Her Excellency's Command,

CARL SCULLY, M.P., Minister for Transport

GOD SAVE THE QUEEN!

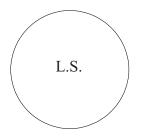
p01-235-p01.833

Road Transport (Safety and Traffic Management) Amendment (Blood Sampling) Act 2000 No 78—Proclamation

MARIE BASHIR, Governor

I, Professor Marie Bashir AC, Governor of the State of New South Wales, with the advice of the Executive Council, and in pursuance of section 2 of the *Road Transport (Safety and Traffic Management) Amendment (Blood Sampling) Act 2000*, do, by this my Proclamation, appoint 1 December 2001 as the day on which sections 1, 2 and 5 of, and Schedule 3 to, that Act commence.

Signed and sealed at Sydney, this 28th day of November 2001.



By Her Excellency's Command,

CARL SCULLY, M.P., Minister for Transport

GOD SAVE THE QUEEN!

Explanatory note

The object of this proclamation is to commence the amendments made to the *Marine (Boating Safety—Alcohol and Drugs) Act 1991* by the *Road Transport (Safety and Traffic Management) Amendment (Blood Sampling) Act 2000.*

This proclamation is made under section 2 of the 2000 Act.

p01-162-p01.811

Regulations

Mines Rescue Amendment (Contributions 2001–2002) Regulation 2001

under the

Mines Rescue Act 1994

Her Excellency the Governor, with the advice of the Executive Council, has made the following Regulation under the *Mines Rescue Act 1994*.

The Hon EDWARD OBEID, M.L.C., Minister for Mineral Resources

Explanatory note

The object of this Regulation is to prescribe the contributions payable by the owners of certain coal mines to the Mines Rescue Board for the year ending on 30 June 2002.

This Regulation is made under the *Mines Rescue Act 1994*, including section 31 and section 50 (the general regulation-making power).

r01-386-p01.809

Clause 1

Mines Rescue Amendment (Contributions 2001–2002) Regulation 2001

Mines Rescue Amendment (Contributions 2001–2002) Regulation 2001

1 Name of Regulation

This Regulation is the *Mines Rescue Amendment (Contributions 2001–2002) Regulation 2001.*

2 Amendment of Mines Rescue Regulation 1996

The *Mines Rescue Regulation 1996* is amended as set out in Schedule 1.

3 Notes

The explanatory note does not form part of this Regulation.

Mines Rescue Amendment (Contributions 2001–2002) Regulation 2001

Amendments Schedule 1

Schedule 1 Amendments

(Clause 2)

[1] Clause 4 Contribution to Mines Rescue Board

Omit "1 July 2000 and ending on 30 June 2001". Insert instead "1 July 2001 and ending on 30 June 2002".

[2] Schedule 1

Omit the Schedule. Insert instead:

Schedule 1

(Clause 4)

| Column 1 | Column 2 |
|----------------------------|-----------|
| Name of Mine | Amount \$ |
| Angus Place | 140,750 |
| Appin | 128,271 |
| Awaba State | 10,000 |
| Baal Bone | 182,597 |
| Bayswater No 2 Open Cut | 102,505 |
| Bellambi West | 64,008 |
| Beltana | 10,000 |
| Bengalla Open Cut | 112,689 |
| Berrima | 24,230 |
| Bloomfield Open Cut | 26,572 |
| Bulga (Saxonvale) Open Cut | 102,286 |
| Camberwell Open Cut | 49,090 |
| Chain Valley | 36,735 |
| Charbon | 24,351 |
| Charbon Open Cut | 15,334 |
| Clarence | 93,037 |

Page 3

Mines Rescue Amendment (Contributions 2001–2002) Regulation 2001

Schedule 1 Amendments

| Column 1 | Column 2 | | |
|---------------------------|-----------|--|--|
| Name of Mine | Amount \$ | | |
| Cooranbong | 96,966 | | |
| Cordeaux | 40,552 | | |
| Cullen Valley Open Cut | 21,638 | | |
| Cumnock No 1 | 109,616 | | |
| Dartbrook | 214,780 | | |
| Donaldson | 14,064 | | |
| Drayton Open Cut | 97,284 | | |
| Elouera | 107,775 | | |
| Endeavour | 10,000 | | |
| Enhance Place | 11,517 | | |
| Glennies Creek | 21,744 | | |
| Hunter Valley Operations | 236,080 | | |
| Invincible Open Cut | 14,629 | | |
| Ivanhoe | 25,763 | | |
| Kandos No 3 | 4.500 | | |
| Liddell Open Cut | 54,731 | | |
| Metropolitan | 77,073 | | |
| Moonee | 93,091 | | |
| Mount Owen | 89,997 | | |
| Mount Thorley Open Cut | 103,321 | | |
| Munmorah State | 57,899 | | |
| Muswellbrook Open Cut | 41,284 | | |
| Myuna | 99,104 | | |
| Nardell | 11,506 | | |
| New Wallsend No 2 | 75,471 | | |
| Newstan | 124,314 | | |
| Ravensworth East Open Cut | 31,194 | | |
| Ravensworth Open Cut | 86,222 | | |
| Rixs Creek Open Cut | 33,467 | | |
| South Bulga | 188,382 | | |

Page 4

Mines Rescue Amendment (Contributions 2001–2002) Regulation 2001

Amendments Schedule 1

| Column 1 | Column 2 | |
|--------------------|-----------|--|
| Name of Mine | Amount \$ | |
| Southland | 40,962 | |
| Springvale | 139,224 | |
| Stratford | 61,109 | |
| Tahmoor | 103,824 | |
| Teralba | 28,296 | |
| Tower | 108,109 | |
| Ulan | 268,212 | |
| Ulan Open Cut | 56,237 | |
| United | 75,906 | |
| Wallarah | 10,000 | |
| Wambo Open Cut | 10,000 | |
| Wambo Wollemi | 161,659 | |
| Warkworth Open Cut | 149,223 | |
| West Cliff | 125,108 | |
| West Wallsend | 216,522 | |
| Westside Open Cut | 22,935 | |
| Whitehaven | 17,591 | |
| Wyee State | 88,663 | |

under the

Judges' Pensions Act 1953

Her Excellency the Governor, with the advice of the Executive Council has made the following Regulation under the *Judges' Pensions Act 1953*.

BOB DEBUS, M.P., Attorney General

Explanatory note

The object of this Regulation is to provide for the calculation of reductions of pensions payable to former judges or to former judges' spouses or children where an election is made to pay for the superannuation contributions surcharge by commuting part of a pension. The superannuation contributions surcharge is a tax imposed on contributions to superannuation by Commonwealth law. This Regulation is consequential on the commencement of the *Judges' Pensions Amendment Act 1998* which enables such an election to be made.

This Regulation deals with matters of a machinery nature and matters that are not likely to impose an appreciable burden, cost or disadvantage on any sector of the public.

r01-314-p03.807 Page 1

Contents

Contents

| | | Page |
|---|--|------|
| 1 | Name of Regulation | 3 |
| | Commencement | 3 |
| 3 | Definitions | 3 |
| 4 | Notes | 3 |
| 5 | Calculation of reduced pension of retired judge | 3 |
| 6 | Calculation of reduced pension payable to widow or | |
| | widower | 4 |
| 7 | Calculation of reduced pension payable to children | 5 |

Clause 1

Judges' Pensions Regulation 2001

1 Name of Regulation

This Regulation is the *Judges' Pensions Regulation 2001*.

2 Commencement

This Regulation commences on the commencement of the *Judges' Pensions Amendment Act 1998*.

3 Definitions

In this Regulation:

reversionary pension has the same meaning as it has in section 12A of the Act.

the Act means the Judges' Pensions Act 1953.

4 Notes

The explanatory note, table of contents and notes in the text of this Regulation do not form part of this Regulation.

5 Calculation of reduced pension of retired judge

- (1) For the purposes of section 12 (7) of the Act, the amount of the reduced pension payable to a retired judge under section 3 or 5 of the Act is to be calculated by using the reduced percentage of the notional judicial salary calculated in accordance with this clause.
- (2) The reduced percentage of the notional judicial salary is to be determined in accordance with the following formula:

$$R = I - \frac{100 \times S}{N \times (PCF + (f \times RCF))}$$

where:

R is the reduced percentage of notional judicial salary

I is the percentage of notional judicial salary that would be applicable to calculation of the pension if there were no reduction under section 12 of the Act

Clause 5

Judges' Pensions Regulation 2001

N is the notional judicial salary of the judge at retirement

 \boldsymbol{S} is the amount of the liability for superannuation contributions surcharge

SP is the percentage of notional judicial salary that would be applicable to calculation of the pension of the widow or widower of the judge if there were no reduction under section 12 or 12A of the Act

PCF is the relevant pension contribution factor determined by the Attorney General from time to time in accordance with actuarial advice

f is the ratio of SP to I

RCF is the relevant reversionary pension contribution factor determined by the Attorney General from time to time in accordance with actuarial advice

6 Calculation of reduced pension payable to widow or widower

- (1) For the purposes of section 12 (7) and 12A (2) of the Act, the amount of the reduced pension payable under section 6 of the Act to a widow or widower of a judge or retired judge is to be calculated by using the reduced percentage of the notional judicial salary calculated in accordance with this clause.
- (2) The reduced percentage of the notional judicial salary is to be determined in accordance with the following formula:

$$W = f \times R$$

where:

W is the reduced percentage of notional judicial salary

I is the percentage of notional judicial salary that would be applicable to calculation of the pension of the judge if the judge died after retirement and there were no reduction under section 12 of the Act

SP is the percentage of notional judicial salary that would be applicable to calculation of the pension of the widow or widower if there were no reduction under section 12 or 12A of the Act

f is the ratio of SP to I

Clause 6

R is the reduced percentage of notional judicial salary that was (if the judge died after retirement), or would have been (if the judge had died after retirement), applicable to the judge concerned calculated in accordance with clause 5

7 Calculation of reduced pension payable to children

For the purposes of section 12A (2) of the Act, in calculating a reversionary pension payable under section 7B or 7C of the Act:

- (a) the annual amount of pension referred to in section 7B (2) (b) of the Act is the reduced amount of pension that would have been payable to the judge in accordance with clause 5, and
- (b) the annual amount of pension referred to in section 7C (2) (b) of the Act is the reduced amount of pension that would have been payable to the widow or widower in accordance with clause 6.

Liquor Amendment Regulation 2001

under the

Liquor Act 1982

Her Excellency the Governor, with the advice of the Executive Council, has made the following Regulation under the *Liquor Act 1982*.

J. RICHARD FACE, M.P., Minister for Gaming and Racing

Explanatory note

The object of this Regulation is to amend the *Liquor Regulation 1996* to exclude certain premises from the operation of section 23 (3A) of the *Liquor Act 1982*. The effect of the amendment is to exempt certain persons holding a hotelier's licence or certain on-licences from the requirement under the Act to sell or supply liquor to the public. The amendment allows the exempted persons to sell or supply liquor only to a particular class or classes of persons specified in the Regulation.

This Regulation is made under the *Liquor Act 1982*, including sections 23 and 156 (the general regulation-making power).

r01-324-p02.837 Page 1

Clause 1

Liquor Amendment Regulation 2001

Liquor Amendment Regulation 2001

1 Name of Regulation

This Regulation is the *Liquor Amendment Regulation 2001*.

2 Amendment of Liquor Regulation 1996

The Liquor Regulation 1996 is amended as set out in Schedule 1.

3 Notes

The explanatory note does not form part of this Regulation.

Liquor Amendment Regulation 2001

Amendment Schedule 1

Schedule 1 Amendment

(Clause 2)

Clause 83 Exceptions from section 23 (3A) of the Act

Insert in the Table after the matter relating to the "Mona Vale Conference Centre":

The business carried on under an on-licence relating to premises within a hospital, nursing home, aged care facility or retirement village.

The business carried on under a hotelier's licence relating to premises that are used and occupied at The Station Resort, Jindabyne at Lot 13 Dalgety Road, Jindabyne, by Perisher Blue Pty Limited.

The class of persons resorting to the premises comprising the staff, patients and residents of the hospital, nursing home, aged care facility or retirement village, and their guests.

The class of persons resorting to the premises comprising the staff and guests of the hotel.

Marine (Boating Safety—Alcohol and Drugs) Regulation 2001

under the

Marine (Boating Safety—Alcohol and Drugs) Act 1991

Her Excellency the Governor, with the advice of the Executive Council, has made the following Regulation under the *Marine (Boating Safety—Alcohol and Drugs) Act 1991*.

CARL SCULLY, M.P., Minister for Transport

Explanatory note

The object of this Regulation is to prescribe the laboratory to which blood samples taken under the *Marine (Boating Safety—Alcohol and Drugs) Act 1991* are to be submitted for analysis.

This Regulation is made under the *Marine (Boating Safety—Alcohol and Drugs)* Act 1991 (as amended by the *Road Transport (Safety and Traffic Management)* Amendment (Blood Sampling) Act 2000), in particular under sections 13, 16A and 34 (the general regulation-making power).

This Regulation contains matter of a machinery nature.

r01-281-p01.811 Page 1

Clause 1

Marine (Boating Safety—Alcohol and Drugs) Regulation 2001

Marine (Boating Safety—Alcohol and Drugs) Regulation 2001

1 Name of Regulation

This Regulation is the *Marine (Boating Safety—Alcohol and Drugs)* Regulation 2001.

2 Commencement

This Regulation commences on 1 December 2001.

3 Notes

The explanatory note to this Regulation does not form part of this Regulation.

4 Analysis of blood samples—prescribed laboratory

For the purposes of sections 13 and 16A of the *Marine (Boating Safety—Alcohol and Drugs) Act 1991*, the laboratory at Lidcombe of the Division of Analytical Laboratories, ICPMR, Western Sydney Area Health Service is prescribed.

Radiation Control Amendment Regulation 2001

under the

Radiation Control Act 1990

Her Excellency the Governor, with the advice of the Executive Council, has made the following Regulation under the *Radiation Control Act 1990*.

BOB DEBUS, M.P., Minister for the Environment

Explanatory note

The objects of this Regulation are:

- (a) to prescribe cyclotrons as radiation apparatus that require registration under the *Radiation Control Act 1990*, and
- (b) to prescribe fees for the grant and renewal of registration of cyclotrons, and
- (c) to increase other fees payable under the Act, and
- (d) to update a reference to a document, as a result of which the amended regulation will require radioactive substances to be transported in accordance with the requirements of the Code of Practice for the Safe Transport of Radioactive Material published in September 2001 by the Chief Executive Officer of the Australian Radiation Protection and Nuclear Safety Agency.

This Regulation is made under the *Radiation Control Act 1990*, including sections 7, 11 and 40 (the general regulation-making power).

r01-256-p01.811 Page 1

Clause 1

Radiation Control Amendment Regulation 2001

Radiation Control Amendment Regulation 2001

1 Name of Regulation

This Regulation is the *Radiation Control Amendment Regulation* 2001.

2 Commencement

This Regulation commences on 1 December 2001.

3 Amendment of Radiation Control Regulation 1993

The Radiation Control Regulation 1993 is amended as set out in Schedule 1.

Radiation Control Amendment Regulation 2001

Amendments Schedule 1

Schedule 1 Amendments

(Clause 3)

[1] Clause 10A

Omit the clause. Insert instead:

10A Registration of certain radiation apparatus

For the purposes of section 7 (1) (b) of the Act, the following kinds of radiation apparatus are prescribed as apparatus to which section 7 applies:

- any ionising radiation apparatus used or intended to be used for any medical diagnostic, veterinary diagnostic or dental diagnostic purpose,
- (b) any cyclotron.

[2] Clause 11 Consulting radiation experts

Insert "or (f)–(g)" after "(a)–(d)" wherever occurring in clause 11 (2).

[3] Clause 11 (2)

Insert "or (h)" after "1 (e)" wherever occurring.

[4] Clause 12 Fees

Omit the Table. Insert instead:

Table of Fees

| Licence under section 6 of the Act (other than a temporary licence) | \$82 |
|---|---------|
| Temporary licence under section 6 of the Act | \$24 |
| Registration under section 7 of the Act (other than for cyclotrons) | \$121 |
| Registration of cyclotron under section 7 of the Act | \$1,000 |
| Renewal of licence under section 11 of the Act | \$46 |
| Renewal of registration under section 11 of the Act (other than for cyclotrons) | \$97 |

Page 3

Radiation Control Amendment Regulation 2001

| Schedule 1 | Amendments | |
|------------|--|-------|
| | Renewal of registration of cyclotron under section 11 of the Act | \$800 |
| | Accreditation under section 9 of the Act | \$82 |
| | Transfer of registration under section 12 of the Act | \$24 |

[5] Clause 23 Transport of radioactive substances

Omit "Substances 1990 prepared by the Department of the Arts, Sport, the Environment, Tourism and the Territories of the Commonwealth".

Insert instead "Material published in September 2001 by the Chief Executive Officer of the Australian Radiation Protection and Nuclear Safety Agency".

Orders

Public Sector Management (Planning) Order 2001

under the

Public Sector Management Act 1988

MARIE BASHIR, Governor

I, Professor Marie Bashir, AC, Governor of the State of New South Wales, with the advice of the Executive Council, and in pursuance of Part 3A of the *Public Sector Management Act 1988*, make the following Order.

Signed at Sydney, this 21th day of November 2001.

By Her Excellency's Command,

BOB CARR, M.P., Premier

p01-231-p01.835 Page 1

Clause 1

Public Sector Management (Planning) Order 2001

Public Sector Management (Planning) Order 2001

1 Name of Order

This Order is the *Public Sector Management (Planning) Order* 2001.

2 Definition

In this Order, *document* means any Act or statutory instrument, or any other instrument, or any contract or agreement.

3 Change of name of Department of Urban Affairs and Planning to Department of Planning

The name of the Department of Urban Affairs and Planning is changed to the Department of Planning.

4 Amendment of Schedule 1 (Departments)

Schedule 1 to the *Public Sector Management Act 1988* is amended by omitting "Department of Urban Affairs and Planning" from Column 1 and by inserting instead "Department of Planning".

5 Construction of references to Department of Urban Affairs and Planning

In any document, a reference to the Department of Urban Affairs and Planning is to be construed as a reference to the Department of Planning.

6 Construction of references to Minister for Urban Affairs and Planning

In any document, a reference to the Minister for Urban Affairs and Planning is to be construed as a reference to the Minister for Planning.

Other Legislation

Threatened Species Conservation Act 1995 No 101

Notice of Final Determination and Amendment of Schedule 1 to Act

The Scientific Committee established under the *Threatened Species Conservation Act 1995* has, in pursuance of Division 3 of Part 2 of that Act, made a final determination to insert the following species of plant in Part 1 of Schedule 1 to that Act (Endangered species) and, accordingly, that Schedule is amended as set out in Annexure "A" to this Notice:

Plants

Polypodiaceae

Belvisia mucronata (Fée) Copel.

The final determination to insert this species in Part 1 of Schedule 1 has been made because the Scientific Committee is of the opinion that the species is likely to become extinct in nature in New South Wales unless the circumstances and factors threatening its survival or evolutionary development cease to operate.

Copies of the final determination may be inspected at:

The National Parks Centre

102 George St

The Rocks

Sydney

and at all Area Offices and Visitor Centres of the National Parks and Wildlife Service during business hours.

Signed at Sydney, this 5th day of November 2001.

Dr Chris Dickman

Chairperson Scientific Committee

p01-222-p01.843 Page 1

| Threatened: | Species | Conservation | Act | 1995 N | ام 10 | 1—Fir | nal Det | ermination | ո |
|---------------|---------|--------------|----------|--------|-------|-------------------|---------|----------------|---|
| THI Calcilled | Opedies | Conscivation | $\neg c$ | 10001 | NO IC | <i>,</i> ı — ı ıı | iai Dei | .ciiiiiiiiauoi | |

Annexure "A"

Schedule 1 to the *Threatened Species Conservation Act 1995* is amended by inserting in Part 1 in alphabetical order under the heading "Plants" and the subheading "Polypodiaceae" the matter:

Belvisia mucronata (Fée) Copel.

Threatened Species Conservation Act 1995 No 101

Notice of Final Determination and Amendment of Schedule 2 to Act

The Scientific Committee established under the *Threatened Species Conservation Act 1995* has, in pursuance of Division 3 of Part 2 of that Act, made a final determination to insert the following species of plant in Schedule 2 to that Act (Vulnerable species) and, accordingly, that Schedule is amended as set out in Annexure "A" to this Notice:

Plants

Myrtaceae

Eucalyptus corticosa L.A.S. Johnson

The final determination to insert this species in Schedule 2 has been made because the Scientific Committee is of the opinion that the species is likely to become endangered unless the circumstances and factors threatening its survival or evolutionary development cease to operate.

Copies of the final determination may be inspected at:

The National Parks Centre

102 George St

The Rocks

Sydney

and at all Area Offices and Visitor Centres of the National Parks and Wildlife Service during business hours.

Signed at Sydney, this 5th day of November 2001.

Dr Chris Dickman

Chairperson Scientific Committee

p01-223-p01.843 Page 1

| Threatened Si | pecies Conser | vation Act 1 | 1995 No 1 | 01—Final | Determination |
|----------------|---------------|--------------|------------|-----------|---------------|
| Tilleaterieu S | pecies Conser | valion Act | 1 טעו כפפו | UI—FIIIAI | Determination |

Annexure "A"

Schedule 2 to the *Threatened Species Conservation Act 1995* is amended by inserting in alphabetical order under the heading "Plants" and the sub-heading "Myrtaceae" the matter:

Eucalyptus corticosa L.A.S. Johnson

Threatened Species Conservation Act 1995 No 101

Notice of Final Determination and Amendment of Schedule 1 to Act

The Scientific Committee established under the *Threatened Species Conservation Act 1995* has, in pursuance of Division 3 of Part 2 of that Act, made a final determination to insert the following ecological community in Part 3 of Schedule 1 to that Act (Endangered ecological communities) and, accordingly, that Schedule is amended as set out in Annexure "A" to this Notice:

Sun Valley Cabbage Gum Forest in the Sydney Basin Bioregion (as described in the final determination of the Scientific Committee to list the ecological community)

The final determination to insert this ecological community in Part 3 of Schedule 1 has been made because the Scientific Committee is of the opinion that the community is likely to become extinct in nature in New South Wales unless the circumstances and factors threatening its survival cease to operate.

Copies of the final determination may be inspected at:

The National Parks Centre 102 George St The Rocks Sydney

and at all Area Offices and Visitor Centres of the National Parks and Wildlife Service during business hours.

Signed at Sydney, this 5th day of November 2001.

Dr Chris Dickman

Chairperson Scientific Committee

p01-224-p01.843 Page 1

Threatened Species Conservation Act 1995 No 101—Final Determination

Annexure "A"

Schedule 1 to the *Threatened Species Conservation Act 1995* is amended by inserting in Part 3 in alphabetical order the matter:

Sun Valley Cabbage Gum Forest in the Sydney Basin Bioregion (as described in the final determination of the Scientific Committee to list the ecological community)

OFFICIAL NOTICES

Appointments

RESIDENTIAL TRIBUNAL ACT 1998

Appointment of Part-time Members

Residential Tribunal

Professor MARIE BASHIR AC, Governor of the State of New South Wales, with the advice of the Executive Council and pursuant to section 8 and Schedule 1 of the Residential Tribunal Act 1998, has appointed the following as part-time Members of the Residential Tribunal, for the period 31 October 2001 to 31 March 2002, both dates inclusive.

BAKER, David Powell BERG, Laura Luisa BRIGGS, Phillip James BRITTON, Anne BROPHY, Moira BROWN, Garth Leslie CORLEY, Susan Maree DALLEY, Margaret DEAMER, Jane Alison DUNCOMBE, Sue ETTINGER, Geri DURIE, Graeme John FAREY, Janet Lorraine FAULKES, Wendy GALLAGHER, John Patrick FAUST Sabina

GORDON, Bruce Davidson GRANT, Yvonne GRIFFIN, Patrick James GURR, Robin

HOOKEY, John Francis
LANSDOWNE, Robyn
MALLAM, William Garfield
MCDONELL, Ian Francis
MOLONY, Peter Henry
MONTGOMERY, Stephen Henry

MOLONY, Peter Henry
MUIRHEAD, Brian
NOONE, John Michael
PAULL, Christine
PERRETT, Mary
SMITH, Stephen Francis
TEARLE, William Joseph
WHITE, Thomas Joseph
MONTGOMERY, Stephen Henry
NEWHOUSE, George
OfMOORE, Rory
PEARSON, Gail
ROSS, Kim Bolster
SOURDIN, Tania Michelle
TURLEY, David Anthony
WILLIAMS, Louise Elizabeth

ZIKMANN, Robert Vaughan

TRANSPORT ADMINISTRATION ACT 1988

CHIEFEXECUTIVE SERVICE

APPOINTMENT UNDER SECTION 11

HER Excellency the Governor with the advice of the Executive Council, pursuant to the provisions of the Transport Administration Act 1988, has appointed the officer listed below to the chief executive service position as specified:

State Rail Authority

Howard Lacy, Chief Executive effective on and from 3 December 2001.

The Hon CARL SCULLY, M.P., Minister for Transport

NSW Fisheries

ERRATUM

FISHERIES MANAGEMENT ACT 1994

THE notice published on page 9382 in *NSW Government Gazette* No. 180 of 23 November 2001, is hereby corrected by deleting the word ìThursdayî in point 4 under the heading ìPrawn trawling period:î and inserting the word ì Wednesdayî.

NOTICE OF RECEIPT OF APPLICATION FOR AQUACULTURE LEASE

FISHERIES MANAGEMENT ACT 1994

SECTION 163

Mr Anthony Donohue and Mr Mark Dummer of Woolgoolga NSW for an area previously known as OL82/001 of 2.3326 ha situated in the Nambucca River, Parish of Nambucca, County of Raleigh, Shire of Nambucca.

Mr James Harry Croucher of Narooma NSW for an area previously known as OL84/142 of 0.1321 ha situated in the Wagonga Inlet, Parish of Wagonga, County of Dampier, Shire of Eurobodalla.

THE following application for 3 Class 1 Aquaculture Leases (for oyster research) has been made by:

Specific details of the proposed lease can be obtained by contacting NSW Fisheries at Port Stephens.

Submissions supporting or objecting to the proposal may be lodged with NSW Fisheries, Private Bag 1, Nelson Bay, NSW 2315, within 30 days from the date of publication of this notice.

FISHERIES MANAGEMENT ACT 1994 FISHERIES MANAGEMENT (AQUACULTURE) REGULATION 1995

Section 177(c) ñ Notice of Aquaculture Lease Cancellation

THE Minister has cancelled the following aquaculture lease:

OL89/025 within the estuary of the Clyde River having an area of 1.5190 hectares formerly leased by Patricia Ann Baxter and Donald Charles Baxter.

FISHERIES MANAGEMENT ACT 1994 FISHERIES MANAGEMENT (AQUACULTURE) REGULATIONS 1995

Clause 35(4) ñ Notice of Class 1 Aquaculture Lease Renewal

THE Minister has renewed the following aquaculture leases:

OL71/166 within the estuary of Merimbula Lake having an area of 1.9800 hectares to Jack Cole of Cobargo NSW for a term of 15 years expiring on 16 November 2016.

OL85/199 within the estuary of Port Stephens having an area of 0.3689 hectares to Adrian Salm and Mark Salm of

Lemon Tree Passage NSW for a term of 15 years expiring on 26 April 2017.

OL87/146 within the estuary of Port Stephens having an area of 7.8270 hectares to Adrian Salm and Mark Salm of Lemon Tree Passage NSW for a term of 15 years expiring on 21 August 2016.

OL86/214 within the estuary of the Macleay River having an area of 1.2152 hectares to Ian Robert Haines of South West Rocks NSW for a term of 15 years expiring on 27 September 2017.

OL71/373 within the estuary of the Moruya River having an area of 1.5400 hectares to Graham Allan Ford of Tuross Heads NSW for a term of 15 years expiring on 13 May 2017.

OL84/064 within the estuary of Port Stephens having an area of 2.5020 hectares to Peter David Mooney of Karuah NSW for a term of 15 years expiring on 23 December 2016.

OL69/233 within the estuary of Wallis Lake having an area of 1.4984 hectares to Peter Lance Barclay of Forster NSW for a term of 15 years expiring on 11 December 2016.

OL84/141 within the estuary of the Hawkesbury River having an area of 3.5430 hectares to Peter Lance Barclay of Forster NSW for a term of 15 years expiring on 22 September 2016.

OL71/248 within the estuary of Port Stephens having an area of 1.1410 hectares to Robert Frederick Holcombe of Bobs Farm NSW for a term of 15 years expiring on 22 July 2016

OL85/023 within the estuary of the Hawkesbury River having an area of 4.4460 hectares to Shadowfields Pty Ltd and Mr M Shakeshaft of Brooklyn NSW for a term of 15 years expiring on 12 May 2016.

The Hon EDWARD OBIED, OAM, M.L.C., Minister for Mineral Resources and Minister for Fisheries

F92/1820C

FISHERIES MANAGEMENT ACT 1994

Section 8 Notification - Fishing Closure

Commercial Abalone Seasonal Fishing Closure

I, Edward Obeid, prohibit the taking of abalone by licensed commercial fishers, from all waters of NSW, in the period between 1 January 2002 and 31 January 2002 (inclusive).

The Hon EDWARD OBEID, OAM, M.L.C., Minister for Mineral Resources and Minister for Fisheries

F99/99

FISHERIES MANAGEMENT ACT 1994

Section 11 and Section 8 Notification - Fishing Closure

Smiths Lake

County of Gloucester

I, EDWARD OBEID, revoke the closure fishing notification referring to the waters of Smiths Lake, as published in the following NSW *Government Gazette* Number 79 of 9 July 1999.

I do now, by this notification, prohibit the taking of fish by the methods of fishing specified in Column 1 of Schedules 1 and 2 of this notification, from the waters shown opposite in Column 2 and for the time period shown opposite in Column 3, respectively. This prohibition will be effective for a period of five (5) years from the date of publication of this notification.

Note: The word ëRegulationí, where appearing in this notification, refers to the Fisheries Management (General) Regulation 1995.

The Hon EDWARD OBEID, OAM, M.L.C., Minister for Mineral Resources and Minister for Fisheries

SCHEDULE 1

Weekend Closure - Nets

| Column 1 Methods | Column 2 Waters | Column 3 Period |
|---|--|---|
| By means of nets of every description, except the push or scissors net (prawns), the hand-hauled prawn net, the prawn net (set pocket), the dip or scoop net and the landing net, as prescribed by regulation. | The whole of the waters of Smiths Lake together with its inlets, Bays and tributaries. | During the period 1 November to 28 February in each year, from 4 p.m. Friday to 6 p.m. Sunday in each week or 4 p.m. Friday to 6 p.m. Monday where Monday is a Public Holiday or From 4 a.m. Friday to 6 p.m. Sunday where Friday is a Public Holiday and from 4 a.m. to 6 p.m. on any other Public Holiday. During the period 1 March to 31 May and 1 September to 31 October in each year, from 4 p.m. Friday to 4 p.m. Sunday in each week or 4 p.m. Friday to 4 p.m. Monday where Monday is a Public Holiday or from 4 a.m. Friday to 4 p.m. Sunday and from 4 a.m. to 4 p.m. on any other Public Holiday. |

SCHEDULE 2

Winter Closure

| Column 1 Methods | Column 2 Waters | Column 3 Period |
|---------------------|--|---|
| | The whole of the waters of Smiths Lake together with its inlets, Bays and tributaries. | During the period 1 June to 31 August each year, inclusive. |

F98/10

FISHERIES MANAGEMENT ACT 1994

Notification under section 8 and 11 - Fishing Closure

Wallis Lake and tributaries, and ocean waters (Forster)

County of Gloucester

I, EDDIE OBEID, revoke those notifications closing certain waters of Wallis Lake and tributaries, and which close certain ocean waters adjacent to the township of Forster, as published in the NSW *Government Gazette* Number 155 of 30 October 1998. This revocation will be effective from 1 December 2001.

I, do by this notification, prohibit the taking of fish by the methods of fishing specified in Column 1 of Schedules 1 to 5 of this notification, from waters shown opposite in Column 2, respectively, of those schedules. This prohibition will be effective from 1†December 2001 for a period of five (5) years. Fishing will also be subject to any ëconditionsí as specified in this notification.

A condition of the use of prawn nets (set pocket) in Wallis Lake, is that, notwithstanding the description of the net in clause 31 of the regulation, the nets must conform to the following specifications:

- ï The total length must not exceed 20 metres.
- The cod-end must not be less than 100 meshes in length (as measured from its end to the corkline), and must be constructed wholly of knotted net material. Knotted net material means net of which the meshes are formed by the tying of the net material in knots.
- ï The mesh of the cod-end must be not less than 32 mm nor more than 36 mm.
- The mesh throughout the remainder of net must be not less than 30 mm nor more than 36 mm.

Note: The word ëregulationí, where appearing in this notification, refers to the Fisheries Management (General) Regulation 1995.

The Hon EDWARD OBEID, OAM, M.L.C., Minister for Mineral Resources and Minister for Fisheries

SCHEDULE 1

Weekend Netting Closure

| Column 1 | Column 2 |
|---|--|
| Methods | Waters |
| By means of nets of every description, except the push or scissors net and the hand-hauled prawn net (when used to take prawns only), the prawn net (set pocket), the dip or scoop net and the landing net , as prescribed by regulation. | The whole of the waters of Wallis Lake and its creeks, tributaries, inlets and bays, including Wallamba, Wang Wauk, Wallingat and Coolongolook Rivers, upstream of a line drawn between the eastern extremities of the northern and southern breakwalls at the entrance to the lake. |

Conditions: This closure will only apply:

- (a) from 4 p.m. Friday to 6 p.m. Sunday in each week during the months November, December, January and February; and
- (b) from 4 p.m. Friday to 4 p.m. Sunday in each week during the months March, April, May, September and October.

SCHEDULE 2

Winter Prawning Closure

| Column 1 Methods | Column 2 Waters | |
|--|--|--|
| The taking of prawns for sale by means of nets of all descriptions. | The whole of the waters of Wallis Lake and its creeks, tributaries, inlets and bays, including Wallamba, Wang Wauk, Wallingat and Coolongolook Rivers, upstream of a line drawn between the eastern extremities of the northern and southern breakwalls at the entrance to the lake. | |
| Conditions: This closure will in the period between 1 June to 31 August (inclusive) each year. | | |

SCHEDULE 3

Wallamba River - netting closure

| Column 1 Methods | Column 2 Waters |
|---|--|
| By means of nets of every description, except the landing net , as prescribed by regulation. | The whole of the waters of the Wallamba River and tributaries, upstream to its source from the Pacific Highway bridge at Nabiac. |

SCHEDULE 4

Forster Keys Canal Estate - netting closure

| Column 1 Methods | Column 2 Waters |
|---|---|
| By means of nets of every description, except the dip or scoop net , the hoop or lift net and the landing net , as prescribed by regulation. | The whole of the canal waters of the Forster Keys Estate, adjacent to (but not including) Pipers Creek, contained within (a) a line drawn across the entrance to Wyuna Canal; (b) a line drawn from the southwest corner of Lot No.1 Wyuna Place, to the northwest corner of Lot No. 87 Elouera Crescent; and (c) a line from the southeast corner of Lot No. 160 Elizabeth Parade to the southwest corner of Lot No. 116 Sirius Key. |

SCHEDULE 5

Forster Beach and Pebbly Beach - netting closure

| Column 1 Methods | Column 2 Waters |
|---|---|
| By means of nets of every description, except the landing net , as prescribed by regulation. | The whole of the ocean waters enclosed by a line drawn from the eastern extremity of the southern breakwater at Forster, generally southeast to a point on highwater mark adjacent to the northern end of Boundary Street, Forster. |

<u>Conditions</u>: The use of a garfish net (hauling) and a garfish net (bullringing) is permitted in that part of those waters generally east of a line drawn from the northern extremity of Second Head and intersecting the eastern extremity of Haydenís Rock, to the offshore boundary line between the southern breakwater and the northern end of Boundary Street, Forster. These nets must be landed on to the tray of a boat. Fishers must also comply with the other provisions of clauses 25 and 26 of the (General) Regulation regarding the lawful use of these nets.

FISHERIES MANAGEMENT ACT 1994

Section 8 Notification ñ Fishing Closure

I, EDWARD OBEID, prohibit the taking of fish for sale by the methods of commercial fishing described in the Schedule of this notification, from the waters described in that Schedule. This notification will be effective from 1†May 2002 for a period of five (5) years.

This notification replaces all other commercial fishing closures currently in force in the waters of Back Lagoon (also known as Back Lake), Bega River, Bermagui River, Little Lake (also know as Little Tilba Lake or Hoyers Lake), Nelson Lagoon (also know as Nelson Lake), Nullica River, Pambula River, Towamba River (also known as Kiah River), Wonboyn Beach, Wonboyn Lake, Wonboyn River and Yowaka River as prescribed in the Schedule, below.

The Hon EDWARD OBEID, OAM, M.L.C., Minister for Mineral Resources and Minister for Fisheries

SCHEDULE

Back Lagoon (also known as Back Lake), Bega River, Bermagui River, Little Lake (also know as Little Tilba Lake or Hoyers Lake), Nelson Lagoon (also know as Nelson Lake), Nullica River, Pambula River, Towamba River (also known as Kiah River), Wonboyn Beach, Wonboyn Lake, Wonboyn River and Yowaka River

| Methods | Waters |
|-----------------------------|---|
| All methods. | The whole of the waters of Back Lagoon (also known as Back Lake), including all its tributaries, creeks, bays and inlets, from its confluence with the South Pacific Ocean upwards to its source. |
| All methods. | The whole of the waters of Bega River , including all its tributaries, creeks, bays and inlets, from its confluence with the South Pacific Ocean upwards to its source. |
| All methods. | The waters of Bermagui River (from a line drawn between the eastern extremity of the northern breakwall south to Bermagui Point), including all its tributaries, creeks, bays and inlets. NOTE: This closure does not apply to fishing gear which is carried by boat directly from Bermagui Harbour to ocean waters. The fishing gear must be secured. |
| All methods. | The whole of the waters of Little Lake (also know as Little Tilba Lake or Hoyers Lake) immediately south of Tilba Lake, including all its tributaries, creeks, bays and inlets. |
| All methods. | The waters of Nelson Lagoon (also know as Nelson Lake), including all its tributaries, creeks, bays and inlets, from its confluence with the South Pacific Ocean upwards to its source. |
| All methods. | The whole of the waters of Nullica River , including all its tributaries, creeks, bays and inlets, from its confluence with Twofold Bay upwards to its source. |
| All methods. | The whole of the waters of Pambula River and Yowaka River , including all their tributaries, creeks, bays and inlets, upstream of a line drawn from the southern end of Tea Tree Point and then due west to the boat ramp. |
| All methods. | The whole of the waters of Towamba River (also known as Kiah River), including all its tributaries, creeks, bays and inlets, from its confluence with Twofold Bay upwards to its source. |
| All methods of net fishing. | The entire length of Wonboyn Beach bounded by the Green Cape Peninsula in the north and Greenglade in the south, including Bay Cliff Headland, and all waters 500m seaward of the mean high water mark of that beach. |
| All methods. | The whole of the waters of Wonboyn River , including Wonboyn Lake and all the tributaries, creeks, bays and inlets, from its confluence with the South Pacific Ocean upwards to its source. |

Department of Land and Water Conservation

Land Conservation

GOULBURN OFFICE

Department of Land and Water Conservation 159 Auburn Street (PO Box 748), Goulburn, NSW 2580 Phone: (02) 4828 6725 Fax: (02) 4828 6730

PLAN OF MANAGEMENT FOR A CROWN RESERVE UNDER DIVISION 6 OF PART 5 OF THE CROWN LANDS ACT 1989 AND CROWN LANDS REGULATION 1990

A DRAFT plan of management has been prepared for the Crown reserve described hereunder, which is under the trusteeship of the Brooks Hill Reserve (No. 130071) Trust.

Inspection of the draft plan can be made at Goulburn Lands Office of Department of Land and Water Conservation, 159 Auburn Street, Level 1 Rear Building, Goulburn during the hours of 8.30 am and 4.30 pm.

Representations are invited from the public on the draft plan. These may be made in writing for a period of twenty-eight (28) days commencing from this day and should be sent to the Land Access Manager, PO Box 748, Goulburn NSW 2580.

RICHARD AMERY, M.P., Minister for Agriculture and Minister for Land and Water Conservation

DESCRIPTION OF RESERVE

Land District: Queanbeyan; LGA: Yarrowlumla; Parish: Majura; County: Murray

Reserve No. 130071 notified in the *Government Gazette* of 21 October 1994 for the public purposes of Environmental Protection and Public Recreation comprising 71 hectares known as Brooks Hill managed by the Brooks Hill Reserve (No. 130071) Trust.

Location: near Bungendore File No.: GB 97 R 10.

GRAFTON OFFICE

Department of Land and Water Conservation 76 Victoria Street (Locked Bag 10), Grafton, NSW 2460 Phone: (02) 6640 2000 Fax: (02) 6640 2035

(new member)

NOTIFICATION OF CLOSING OF ROAD

IN pursuance of the provisions of the Roads Act 1993, the road hereunder described is closed and the land comprised therein ceases to be a public road and the rights of passage and access the previously existed in relation to the road are extinguished.

RICHARD AMERY, M.P., Minister for Agriculture and Minister for Land and Water Conservation

Description

Land District – Grafton; Shire – Maclean

Road Closed: Lot 7025 DP 1035703 (not being land under the Real Property Act) at Maclean, Parish Taloumbi, County Clarence. File Reference: GF00 H172.

Note: On closing, the land within the former road remains land vested in the Crown as Crown land. It is intended to reserve the land within the former road for the purpose of Public Recreation.

NOTIFICATION OF CLOSING OF ROAD

IN pursuance of the provisions of the Roads Act 1993, the road hereunder described is closed and the land comprised therein ceases to be a public road and the rights of passage and access that previously existed in relation to the road are extinguished.

JOHN AQUILINA, M.P., Minister for Fair Trading and Minister for Land and Water Conservation

Description

Land District - Grafton; Shire - Copmanhurst

Road Closed: Lot 4 DP 849096 and Lots 9 & 10 DP 1016316 (not being land under the Real Property Act) at Smiths Creek, Parish Copmanhurst, County Clarence.

File Reference: GF01H178.

Note: On closing, the land within the former road remains land vested in Copmanhurst Shire Council as operational land.

APPOINTMENT OF TRUST BOARD MEMBERS

PURSUANT to section 93 of the Crown Lands Act 1989, the persons whose names are specified in Column 1 of the Schedule hereunder are appointed, for the terms of office specified in that Column, as members of the trust board for the reserve trust specified opposite thereto in Column 2, which has been established and appointed as trustee of the reserve referred to opposite thereto in Column 3 of the Schedule.

JOHN AQUILINA M.P., Minister for Land and Water Conservation and Minister for Fair Trading

SCHEDULE 1

COLUMN 1 COLUMN 2 COLUMN 3 Gundurimba Flood Reserve No. 38468 Therese Anne **CROLLICK** Refuge Public Purpose: (new member) Reserve Trust Refuge in Time of Flood Ronald John Notified: 22 October 1904 MARTIN Locality: Gundurimba (new member) File Reference: GF81 R 21 Sandra Leigh O'CONNOR

For a term commencing this day and expiring 9 July 2003.

HAY OFFICE

Department of Land and Water Conservation 126 Lachlan Street (PO Box 182), Hay, NSW 2711 Phone: (02) 6993 1306 Fax: (02) 6993 1135

APPOINTMENT OF TRUST BOARD MEMBERS

PURSUANT to section 93 of the Crown Lands Act 1989, the persons whose names are specified in Column 1 of the Schedule hereunder are appointed, for the terms of office specified in that Column, as members of the trust board for the reserve trust specified opposite thereto in Column 2, which has been established and appointed as trustee of the reserve referred to opposite thereto in Column 3 of the Schedule.

RICHARD AMERY, M.P., Minister for Agriculture and Minister for Land and Water Conservation

SCHEDULE 1

COLUMN 1 COLUMN 2
Alison June Moulamein
QUICK Swimming Pool
(new-appointment) Trust

COLUMN 3 Reserve No: 150046 Public Purpose: Public

Recreation

Notified: 31 July 1992 Locality: Moulamein File Reference: HY92R4

For a term commencing the date of this notice and expiring on 18 June 2004.

MAITLAND OFFICE

Department of Land and Water Conservation Newcastle Road (PO Box 6), East Maitland, NSW 2323

Phone: (02) 4934 2280 Fax: (02) 4934 2252

ra223

SCHEDULE 1

ROADS ACT 1993

ORDER

Transfer of a Crown Road to a Council

IN pursuance of the provisions of Section 151, Roads Act 1993, the Crown road specified in Schedule 1 is transferred to the Roads Authority specified in Schedule 2, hereunder, as from the date of publication of this notice and as from that date, the road specified in Schedule 1 ceases to be a Crown road.

RICHARD AMERY, M.P., Minister for Agriculture and Minister for Land and Water Conservation

SCHEDULE 1

Parish – Wilmot; County – Gloucester; Land District – Maitland; Local Government Area – Port Stephens

The Crown Public Road 20.115 wide north of Lot 51 DP 710620 (formerly part Lot 28 DP 753216) near Seaham.

SCHEDULE 2

Roads Authority: Port Stephens Council

File No: MD 01 H 232

Council's Reference: E5425-004.

COLUMN 1 COLUMN 2 COLUMN 3 Paterson Paterson Reserve No. 700032 Kindergarten Public Purpose: Pre-School Incorporated (R700032) Community Purposes (Kindergarten) Community Notified: 11 July 1997 Purposes Reserve Trust File Ref: MD83 R 20 Incorporated Commencing this day.

APPOINTMENT OF ADMINISTRATOR TO MANAGE A RESERVE TRUST

PURSUANT to Section 117, Crown Lands Act, 1989, the person specified in Column 1 of the Schedule hereunder is appointed as administrator for the term also specified in Column 1, of the reserve trust specified opposite thereto in Column 2, which is trustee of the reserve referred to in Column 3 of the Schedule.

JOHN AQUILINA, M.P., Minister for Land and Water Conservation Minister for Fair Trading

SCHEDULE 1

COLUMN 1
Anthony Signor
Tuggerah Lake
(R1003002)
Reserve Trust
Recreation and Coastal
Environmental Protection
Notified: 22 June 2001
File Reference: MD01R8

For a term commencing this day and expiring 28 February

APPOINTMENT OF CORPORATION TO MANAGE RESERVE TRUST

PURSUANT to section 95 of the Crown Lands Act 1989, the corporation specified in Column 1 of the Schedule hereunder is appointed to manage the affairs of the reserve trust specified opposite thereto in Column 2, which is trustee of the reserve referred to in Column 3 of the Schedule.

JOHN AQUILINA, M.P., Minister for Land and Water Conservation and Minister for Fair Trading 2002.

MOREE OFFICE

Department of Land and Water Conservation Frome Street (PO Box 388), Moree, NSW 2400 Phone: (02) 6752 5055 Fax: (02) 6752 1707

NOTIFICATION OF CLOSING OF A ROAD

IN pursuance of the provisions of the Roads Act 1993, the road hereunder described is closed and the land comprised therein ceases to be public road and the rights of passage and access that previously existed in relation to this road is extinguished.

RICHARD AMERY, M.P., Minister for Agriculture and Minister for Land and Water Conservation

Description

Land District - Narrabri; Council - Narrabri

Lot 1 in DP 1035046, Parish Tippereena, County Nandewar (not being land under the Real Property Act). File Reference: ME01H203.

Note: Upon closure the land remains vested in the Crown as Crown land.

ORANGE OFFICE

Department of Land and Water Conservation 92 Kite Street (PO Box 2146), Orange, NSW 2800 Phone: (02) 6393 4300 Fax: (02) 6362 3896

APPOINTMENT OF TRUST MANAGER

PURSUANT to section 92 (1) of the Crown Lands Act 1989, the reserve trust specified in Column 2 is appointed trustee of the reserves specified opposite thereto in Column 1 of the Schedule.

RICHARD AMERY, M.P., Minister for Agriculture and Minister for Land and Water Conservation

SCHEDULE

COLUMN 1

COLUMN 2

Cabonne Shire Council - Crown

Reserves - Recreation Reserve

Reserve 86106 at Mandagery
Lane, for the purpose of
Public Recreation, notified in
the Government Gazette of
December 1966.

Reserve 7784 at Cargo, for the purpose of Public Recreation, notified in the *Government Gazette* of 29 July 1955.

Reserve 87829 at Cumnock, for the purpose of Public Recreation, notified in the *Government Gazette* of 26 June 1970.

Reserve 85816 at East Molong, for the purpose of Public Recreation, notified in the *Government Gazette* of 27 May 1966.

Reserve 79047 at Manildra Bowling Club, for the purpose of Public Recreation, notified in the *Government Gazette* of 2 November 1956.

Reserve 84208 at Manildra, for the purpose of Public Recreation, notified in the *Government Gazette* of 22 February 1963.

Reserve 590024 at Molong Golf Club and Showground, for the purpose of Public Recreation, notified in the *Government Gazette* of 7 May 1954.

Reserve 65909 at Ophir, for the purpose of Public Recreation, notified in the *Government Gazette* of 3 April 1936.

COLUMN 1

COLUMN 2

Reserve 90687 at Baldrudgery, for the purpose of Public Recreation, notified in the *Government Gazette* of 21 Jan 1977.

Reserve 90916 at Lidster, for the purpose of Public Recreation, notified in the *Government Gazette* of 30 September 1977.

Reserve 90825 at Black Flat Creek, for the purpose of Public Recreation, notified in the *Government Gazette* of 8 July 1977.

Reserve 67014 at Eugowra, for the purpose of Public Recreation, notified in the *Government Gazette* of 1 October 1937.

Reserve 48134 at Molong McGroder Park, for the purpose of Public Recreation, notified in the *Government Gazette* dated 18 September 1912.

Reserve 49696 at Molong Creek, for the purpose of Public Recreation, notified in the *Government Gazette* dated 18 February 1914.

Reserve 50176 at Garra, for the purpose of Public Recreation, notified in the *Government Gazette* dated 2 September 1914.

Reserve 87334 at Buckinbah Creek, for the purpose of Public Recreation, notified in the *Government Gazette* dated 15 August 1969.

Reserve 44492, at West Molong, for the purpose of Public Recreation, notified in the *Government Gazette* dated 27 October 1909.

File Reference OE95A7.

SYDNEY METROPOLITAN OFFICE

Department of Land and Water Conservation Level 12, Macquarie Tower, 10 Valentine Avenue (PO Box 3935), Parramatta, NSW 2150 Phone: (02) 9895 7503 Fax: (02) 9895 6227

APPOINTMENT OF ADMINISTRATOR

PURSUANT to Section 117 of the Crown Lands Act, 1989, the person named in Column 1 of the Schedule hereunder is appointed to be the administrator of the reserve trust named in Column 2 of the Schedule.

JOHN AQUILINA, M.P., Minister for Land and Water Conservation

SCHEDULE

COLUMN 1 Andrew James McANESPIE COLUMN 2 Six Foot Track Heritage Trust COLUMN 3 Reserve No. 1001056 Public Purpose:

Environmental Protection, Heritage Purposes and Public Recreation Notified: 27 February 1998 File No.: MNOE99R1

For a term expiring on 28 February, 2002.

NEW SOUTH WALES GOVERNMENT GAZETTE No. 184

TAMWORTH OFFICE

Department of Land and Water Conservation 25–27 Fitzroy Street (PO Box 535), Tamworth, NSW 2340

Phone: (02) 6764 5100 Fax: (02) 6766 3805

NOTIFICATION OF CLOSING OF ROADS

IN pursuance of the provisions of the Roads Act 1993, the road hereunder described is closed and the land comprised therein cease to be public road and the rights of passage and access that previously existed in relation to this road are extinguished.

> RICHARD AMERY, M.P., Minister for Agriculture and Minister for Land and Water Conservation

Description

Land District – Tamworth; L.G.A. – Parry Shire

Road to be closed Lot 31 in DP 1022852 Parish of Moonbi, County of Inglis (not under the Real Property Act).

File No: TH 00 H 148.

Note: On closing, the land within Lot 31 in DP 1022852 will remain vested in Parry Shire Council as operational land.

Council's Reference: R.11 CMT: CMT.

ESTABLISHMENT OF RESERVE TRUST AND APPOINTMENT OF TRUST MANAGER

- (1) Pursuant to section 92(3) of the Crown Lands Act 1989, the Reserve Trust which is the trustee of a reserve specified in Column 1 of the Schedule at the date hereof is dissolved.
- (2) Pursuant to section 92(1) of the Crown Lands Act 1989, the Reserve Trust specified in Column 2 of the Schedule is established under the name stated in that Column 1 and is appointed as trustee of the reserve specified in Column 1 of the Schedule.
- (3) Pursuant to section 95 of the Crown Lands Act 1989, the corporation specified in Column 3 of the Schedule is appointed to manage the affairs of the reserve trust specified in Column 2, which is trustee of the reserve referred to in Column 1 of the Schedule.

RICHARD AMERY, M.P., Minister for Agriculture and Minister for Land and Water Conservation

SCHEDULE

COLUMN 1 COLUMN 2 COLUMN 3

Reserve No. 88231 Murrurundi War Murrurundi Shire Council

Memorial (R88231) at Murrurundi Public Purpose: Reserve Trust

War Memorial Notified: 7 May 1971

File Reference: TH81R18.

ORDER WITHDRAWING CONTROL OF A RESERVE FROM A RURAL LANDS PROTECTION BOARD

BY this my Order pursuant to section 86(1) of the Rural Lands Protection Act 1998, I hereby withdraw the care, control and management of the travelling stock reserve specified in Schedule 1 hereunder from the Rural Lands Protection Board specified in Schedule 2. [File No.: TH79 H 562.1

> RICHARD AMERY, M.P., Minister for Agriculture and Minister for Land and Water Conservation

SCHEDULE 1

Parish: Welsh County: Darling Reserve No: 59084

Purpose: Travelling Stock and Camping

Notified: 13 August 1926

Placed under control: 1 September 1933

Part withdrawn: The whole being part Lot 73 DP 752203 comprising an area of 2 hectares.

SCHEDULE 2

Tamworth Rural Lands Protection Board.

TAREE OFFICE

Department of Land and Water Conservation 102-112 Victoria Street (PO Box 440), Taree, NSW 2430 Phone: (02) 6552 2788 Fax: (02) 6552 2816

ESTABLISHMENT OF RESERVE TRUST

PURSUANT to section 92(1) of the Crown Lands Act 1989, the reserve trust specified in Column 1 of the Schedule hereunder is established under the name stated in that Column and is appointed as trustee of the reserve specified opposite thereto in Column 2 of the Schedule.

> JOHN AQUILINA, M.P., Minister for Land and Water Conservation and Minister for Fair Trading

SCHEDULE 1

COLUMN 1 COLUMN 2 Farguhar Park Charleys Island Reserve No: 45183

Reserve (R45183 & R89356) Public Purpose: Public Recreation

Notified: 27 April 1910

File Reference: TE80R44

APPOINTMENT OF CORPORATION TO MANAGE RESERVE TRUST

PURSUANT to section 95 of the Crown Lands Act 1989, the corporation specified in Column 1 of the Schedule hereunder is appointed to manage the affairs of the reserve trust specified opposite thereto in Column 2, which is trustee of the reserve referred to in Column 3 of the Schedule.

> JOHN AQUILINA, M.P., Minister for Land and Water Conservation and Minister for Fair Trading

SCHEDULE 1

COLUMN 1 Greater Taree City Farquhar Park

Council

COLUMN 2 Charleys Island

COLUMN 3 Reserve No: 45183 Public Purpose: Public

Reserve (R45183 & Recreation R89356) Trust

Notified: 27 April 1910 File Reference: TE80R4

Commencing this day.

WAGGA WAGGA OFFICE

Department of Land and Water Conservation Corner Johnston and Tarcutta Streets (PO Box 60), Wagga Wagga, NSW 2650 Phone: (02) 6921 2503 Fax: (02) 6921 1851

REVOCATION OF RESERVATION OF CROWN LAND

PURSUANT to section 90 of the Crown Lands Act 1989, the reservation of Crown land specified in Column 1 of the Schedule hereunder is revoked to the extent specified opposite thereto in Column 2 of the Schedule.

JOHN AQUILINA, M.P., Minister for Land and Water Conservation

SCHEDULE

COLUMN 1 Land District: Albury Local Government Area: Culcairn Shire Council Parish: Walla Walla County: Hume Locality: Walla Walla Reserve No.: 93341 Purpose: Future Public Requirements Date of notification: 15 August 1980

File No.: WA01H13

COLUMN 1

Land District: Albury

COLUMN 2 The whole being

Lot Sec. DP No. Parish County 136 * 753764 Walla Walla Hume 137 * 753764 Walla Walla Hume of an area of 454.5 hectares.

RESERVATION OF CROWN LAND

PURSUANT to section 87 of the Crown Lands Act 1989, the Crown land specified in Column 1 of the Schedule hereunder is reserved as specified opposite thereto in Column 2 of the Schedule.

JOHN AQUILINA, M.P., Minister for Land and Water Conservation

SCHEDULE

Local Government Area:
Culcairn Shire Council
Parish: Walla Walla
County: Hume
Locality: Walla Walla
Lot Sec. DP No.
136 * 753764
137 * 753764
138 * 753764
Area: 458.3 Hectares

File No.: WA01R13

COLUMN 2

Reserve No.: 1003019

Public Purpose: Environmental Protection and Public Recreation

APPOINTMENT OF RESERVE TRUST AS TRUSTEE OF A RESERVE

PURSUANT to section 92(1) of the Crown Lands Act 1989, the reserve trust specified in Column 1 of the Schedule hereunder is appointed as trustee of the reserve specified opposite thereto in Column 2 of the Schedule.

JOHN AQUILINA, M.P., Minister for Land and Water Conservation

SCHEDULE

COLUMN 1 COLUMN 2 Culcairn Shire Council Crown Reserve No.: 1003019 Reserves Reserve Trust Public Purpose: Environmental Established Protection and Public Recreation 11th November 1994 Notified: This day Parish: Walla Walla County: Hume DP No. Lot 136 753764 137 753764 753764 138 File No.: WA01R13

APPOINTMENT OF TRUST BOARD MEMBERS

PURSUANT to section 93 of the Crown Lands Act 1989, the persons whose names are specified in Column 1 of the Schedules hereunder are appointed, for the terms specified in that Column, as members of the trust board for the reserve trusts specified opposite thereto in Column 2, which has been established and appointed as trustee of the reserves referred to opposite thereto in Column 3 of the Schedules.

JOHN AQUILINA, M.P., Minister for Land and Water Conservation

SCHEDULE 1

Column 1 Column 2
John HARRIS Ariah Park
(new member) Showground Tru

Column 2 Column 3
Ariah Park Reserve No. 44082
Showground Trust Public Purpose:
Showground

Notified: 30 June 1909 Locality: Ariah Park File Reference: WA80R112

For a term commencing this day and expiring 18th July, 2004.

SCHEDULE 2

Column 1 Column 2 Column 3 Reserve No. 220060 Anne Margaret Jugiong School **MACMASTER** Paddock Trust Public Purpose: (new member) **Environmental Protection** Maureen Anne and Public Recreation **MORSE** Notified: 7 July 1995 (new member) Locality: Jugiong Jo-Ann Claire File Reference: WA93R22 STRONG (new member)

For a term commencing this day and expiring 29th November, 2006.

ROADS ACT 1993

ORDER

Transfer of Crown Road to a Council

IN pursuance of the provisions of Section 151, Roads Act 1993, the Crown public road specified in Schedule 1 is transferred to the Roads Authority specified in Schedule 2 hereunder, as from the date of publication of this notice and as from that date, the road specified in Schedule 1 ceases to be a Crown public road.

> JOHN AQUILINA, M.P., Minister for Land and Water Conservation

Parish – *Albury*; *County* – *Goulburn*; *Land District – Albury; City – Albury*

SCHEDULE 1

Crown Public Road 6.236 metres wide north and east of Lot 25 Section 12 DP 758013 and the Crown Public Road 6.236 metres east of Lot 1 DP 911787 and Lot 1 DP 723884 at Albury.

SCHEDULE 2

Roads Authority: Albury City Council.

File No: WA01H8.

NOTIFICATION OF CLOSING OF A ROAD

IN pursuance of the provisions of the Roads Act, 1993, the road hereunder specified is closed, the road ceases to be a public road and the rights of passage and access that previously existed in relation to the road are extinguished.

> JOHN AQUILINA, M.P., Minister for Land and Water Conservation

Description

Parish - Bundawarrah; County - Bland; Land District – Temora; Shire – Temora

Lot 1 in DP 1033399 at Temora (not being land under the Real Property Act 1900).

File No WA99H137.

Note: On closing, the land within the former Council public road will remain vested in the Council of the Shire of Temora as operational land.

ESTABLISHMENT OF RESERVE TRUST

PURSUANT to section 92(1) of the Crown Lands Act 1989, the reserve trust specified in Column 1 of the Schedule hereunder is established under the name stated in that Column and is appointed as trustee of the reserve specified opposite thereto in Column 2 of the Schedule.

> JOHN AQUILINA, M.P., Minister for Land and Water Conservation

SCHEDULE

COLUMN 1

COLUMN 2 Burra (R78773) Reserve Trust Reserve No.: 78773

Public Purpose: Preservation of Native Flora and Fauna Notified: 3rd August, 1956 File No.: WA01R9.

Water Conservation

WATER ACT 1912

APPLICATION under Part 2 of the Water Act 1912 being within a proclaimed (declared) local area under Section 5(4) of the Act.

Application for an Authority, under Section 20 of Part 2 of the Water Act 1912 has been received as follows:

Murray River Valley

ROWE'S TIMBER (HOLDINGS) PTY LTD for a pump on the Murray River, on Lot 1 DP715435, Parish of Barham, County of Wakool, for water supply for stock and domestic purposes and irrigation of 104.5 hectares (authority application replacing existing licence) (GA2: 504527) (Ref: 50SA6591).

Fionn A & Robert H LINDSAY-FIELD for two pumps on the Edward River, on Lot 22 DP832103, Parish of South Deniliquin, County of Townsend, for water supply for stock and domestic purposes and irrigation of 38.5 hectares (redistribution of water within an existing authority) (GA2: 504528) (Ref: 50SA6590).

Any enquiries regarding the above should be directed to the undersigned (PH: [03] 5881-9200).

Written objections to the application specifying the grounds thereof may be made by any statutory authority or a local occupier within the proclaimed area and must be lodged at the Department's Office at Deniliquin within 28 days of the date of this publication.

K. J. FALAHEY, Senior Natural Resource Officer Murray Region

Department of Land and Water Conservation PO Box 205, DENILIQUIN NSW 2710

WATER ACT 1912

APPLICATION for a license under Part 2 of the Water Act 1912 being within a Proclaimed (declared) Local Area under section 5(4) of the Act.

An application for a License under Section 10 of Part 2 of the Water Act, has been received as follows:

Lachlan River Valley

Allan Dale and Donna Marie L'ESTRANGE for a pump on the Goobang Creek on Lot 52 752084, Parish of Derriwong, County of Cunningham, for water supply for stock and domestic purposes. (New License) (GA2:494377) (Ref:70SL090763).

Michael Patrick NEVILLE, for 3 pumps on the Belubula River on 2 pumps on Lot 2 and 1 pump on Lot 3, DP1034324, Parish of Canowindra, County of Bathurst, for irrigation of 79 hectares (lucerne, potatoes) (New Licence — replacing an exisitng entitlement, additional pumps, increase pumping capacity — no increase in allocation) (GA2:494376) (70SL090762).

Douglas Mark MORPHETT for a Pump on Merrowie Creek on Lot 5/756643, Parish of Murra, County of Waljeers, for water supply for stock purposes. (New Licence) (GA2:494378) (Ref:70SL090761).

LACHLAN FARMING LIMITED for a Pump on Nerathong Creek on Lot 79/753113, Parish of South Condobolin, County of Gipps, for irrigation purposes. (New License- Entitlement obtained by way of Permanent Transfer Scheme from existing entitlements) (GA2:494379) (Ref:70SL090764).

Written Objections specifying grounds thereof, may be made by any statutory authority or local occupier within the proclaimed local area whose interests may be effected must be lodged with the Department within 28 days of the date of this publication as prescribed by the Act.

DAVID THOMAS, A/Senior Natural Resource Project Officer Central West Region

Department of Land and Water Conservation P O Box 136, FORBES NSW 2871 (02) 6852 1222

WATER ACT 1912

APPLICATIONS for Licences under Section 10 of the Water Act, 1912, as amended, have been received from:

Ian Norman STODDART for a diversion pipe on Oxley River, a portable pump on Oxley River and said pump on Tyalgum Creek and three dams and said pump on Unnamed Watercourses Lot 2 DP 736900 Parish Tyalgum County Rous for conservation of water and water supply for industrial (aquaculture) and farming purposes (replacement licence – additional work – no increase in authorised allocation) (Our Ref: 612865A – GA2:- 343273).

Paul Anthony McCABE and Ann Maree McCABE for a pump on Clarence River Lots 2 and 3 DP 881162 Parish Southampton County Clarence for irrigation of 8 hectares (13 megalitres) (new licence by way of permanent transfer from existing entitlement) (Our Ref:-6128787 – GA2: 343271).

Steven Colin FRASER and Sandra Carol FRASER for a pump on Bonville Creek Pt Lot 4502 DP 773507 Parish Bonville County Raleigh for water supply for domestic purposes and water supply for domestic purposes to the occupiers of Lot 1 DP 580247 (new licence) (Our Ref:-6128754–GA2: 343270).

Jack William EMERY and Heather Glenn EMERY for two pumps on Iron Pot Creek Lot 58 DP 755717 and Lot 521 DP 1032374 Parish Langwell County Rous for irrigation of 40 hectares (new licence) (Our Ref: 6128736 – GA2: 343274).

Donald Keith McQUEEN and Glenda Mary McQUEEN for a pump on Eden Creek Lot 34 DP 755732, Lot 6 DP 251696 and Lot 91 DP 755732 Parish Queebun County Rous for irrigation of 15 hectares (new licence) (Our Ref: 6128769).

LISMORE CITY COUNCIL for a pump on Wilsons River Lot 2 DP 577321 Parish South Lismore County Rous for water supply for town water supply purposes (initial filling and topping up of Lismore Lake) (new licence – application made under exemption provision for town water supply schemes under Section 22BA of the Water Act) (Our Ref: 6128012).

Application for an Authority for a Joint Water Supply Scheme under Section 20 of the Water Act 1912, as amended, has been received from:

Raymond Gregory DEIN and Helen Frances DEIN, Philip John BEVAN and Dale BEVAN and Robert William WILLEMSE and Jennifer Elizabeth WILLEMSE for a pump on Pearces Creek Pt Lot 2 DP 864826 Parish Teven County Rous for water supply for stock and domestic purposes (new licence) (Our Ref: 6128790).

Any enquiries regarding the above should be directed to the undersigned (telephone 02 - 66402000). Written objections specifying the grounds thereof must be lodged within the 28 days of the date of this publication as prescribed by the Act.

G. LOLLBACK, Resource Access Manager

Department of Land and Water Conservation Locked Bag 10 GRAFTON NSW 2460

WATER ACT 1912

APPLICATIONS under Part 2 within a Proclaimed (declared) Local Area under Section 5(4) of the Water Act 1912.

An application for a licence under Section 10 for works within a proclaimed (declared) local area as generally described hereunder has been received from:

Murrumbidgee Valley

Kevin John and Dorothy Rosemary JOLLIFFE for a pump on the Murrumbidgee River, lot 30, DP750832, Parish of Currawannana, County of Bourke, for irrigation of 20.83 hectares. New licence, application by way of as a result of a licence split. (Reference: 40SL70730).

Any enquiries regarding the above should be directed to the undersigned (telephone 0269 530700).

Formal objections to the application specifying the grounds thereof, may be made by any statutory authority or a local occupier within the proclaimed area and must be lodged with the Department's Regional Director at Leeton within the 28 days as fixed by the Act.

S.F. WEBB, Water Access Manager Murrumbidgee Region

Department of Land and Water Conservation PO Box 156, LEETON NSW 2705

Department of Mineral Resources

NOTICE is given that the following application has been received:

EXPLORATION LICENCE APPLICATION

(C01-0481)

No. 1827, (BAYSWATER COLLIERY CO PTY LTD (ACN 000 181 902)), area of 4470 hectares, for Group 9, dated 14 November 2001. (Singleton Mining Division).

EDWARD OBEID, M.L.C., Minister for Mineral Resources

NOTICE is given that the following applications have been granted:

EXPLORATION LICENCE APPLICATIONS

(T01-0113)

No. 1754, now Exploration Licence No. 5901, GEOSERVICES PTY LIMITED (ACN 003 679 043), Counties of Clarendon and Harden, Map Sheet (8528), area of 15 units, for Group 1, dated 31 October 2001, for a term until 30 October 2003.

(T01-0115)

No. 1756, now Exploration Licence No. 5905, ALKANE EXPLORATION LTD (ACN 000 689 216), County of Gordon, Map Sheet (8532, 8533, 8632, 8633), area of 61 units, for Group 1, dated 13 November 2001, for a term until 12 November 2003.

EDWARD OBEID, M.L.C., Minister for Mineral Resources

NOTICE is given that the following application has been withdrawn:

PETROLEUM APPLICATION

(C01-0315)

No. 60 lodged by SYDNEY GAS OPERATIONS PTY LTD (ACN 079 838 136), over 2 blocks in the Sydney Basin.

EDWARD OBEID, M.L.C., Minister for Mineral Resources

NOTICE is given that the following application has been refused:

COALLEASE APPLICATION

(M86-1109)

No. 225 (HO) (Act 1973), COALEX PTY LTD (ACN 000 694 315) and CLARENCE COAL INVESTMENTS PTY LTD (ACN 003 772 174), Parish of Clwydd, County of Cook (8931-2-S). Refusal effective from the date of this notice.

EDWARD OBEID, M.L.C., Minister for Mineral Resources

NOTICE is given that the following applications for renewal have been received:

(C91-0694)

Authorisation No. 451, COALEX PTY LTD (ACN 000 694 315), area of 699.7 hectares. Application for renewal received 19 November 2001.

(T97-1003)

Exploration Licence No. 5420, ILUKA MIDWEST LIMITED (ACN 008 763 666), area of 262 units. Application for renewal received 20 November 2001.

(T97-1022)

Exploration Licence No. 5421, ILUKA MIDWEST LIMITED (ACN 008 763 666), area of 277 units. Application for renewal received 20 November 2001.

(T99-0144)

Exploration Licence No. 5675, COMPASS RESOURCES NL (ACN 010 536 820), area of 87 units. Application for renewal received 20 November 2001.

(T00-0633)

Mining Lease No. 951 (Act 1973), FORT BOURKE GYPSUM PTY LIMITED (ACN 058 670 983), area of 33.75 hectares. Application for renewal received 21 November 2001.

EDWARD OBEID, M.L.C., Minister for Mineral Resources

RENEWAL OF CERTAIN AUTHORITIES

NOTICE is given that the following authorities have been renewed:

(C96-0340)

Exploration Licence No. 5410, ENVIRO MINING PTY LTD (ACN 081 017 192) and COLMINE CONSULTING PTY LIMITED (ACN 079 857 033), County of Northumberland, Map Sheet (9132), area of 1246 hectares, for a further term until 14 December 2003. Renewal effective on and from 7 November 2001.

(T95-0150)

Mining Lease No. 1256 (Act 1973), AUSTRALIAN DIATOMITE MINING PTY LIMITED (ACN 002 129 713), Parish of Cobbadah, County of Murchison and Parish of Piedmont, County of Murchison, Map Sheet (9037-3-N), area of 3.75 hectares, for a further term until 29 April 2018. Renewal effective on and from 19 November 2001.

(T94-0652)

Mining Purposes Lease No. 278 (Act 1973), GEORGE MULDER, Parish of Wallangulla, County of Finch, Map Sheet (8439-2-S), area of 5.986 hectares, for a further term until 19 December 2006. Renewal effective on and from 19 November 2001.

EDWARD OBEID, M.L.C., Minister for Mineral Resources

PART CANCELLATION

NOTICE is given that the following authority has been cancelled in part:

(T98-1218)

Exploration Licence No. 5771, PLATSEARCH NL (ACN 003 254 395) and EAGLEHAWK GEOLOGICAL CONSULTING PTY LTD (ACN 061 324 454), County of Farnell, County of Mootwingee and County of Yancowinna, Map Sheet (7234).

Description of area cancelled:

| Map Sheet | Block | Units |
|-------------|-------|------------------------|
| Broken Hill | 2995 | z |
| Broken Hill | 3067 | e k |
| Broken Hill | 3068 | abcdefghjklmnopq uvw z |
| Broken Hill | 3069 | f lm qrs vw y |
| Broken Hill | 3140 | k op tu |
| Broken Hill | 3141 | rwx |
| Broken Hill | 3212 | d |
| Broken Hill | 3213 | abcd fg lm |
| Broken Hill | 2996 | stu wxyz |
| Broken Hill | 3142 | r |
| Broken Hill | 3214 | tyz |
| Broken Hill | 3285 | cde j u |
| Broken Hill | 3286 | e k q vw |
| Broken Hill | 3358 | be h no tu |
| Broken Hill | 3287 | fl qr wx |
| Broken Hill | 3359 | bcd ghj mno qrst vwxy |

Part cancellation took effect on 21 November 2001.

The authority now embraces an area of 100 units.

EDWARD OBEID, M.L.C., Minister for Mineral Resources

Department of Planning

State Environmental Planning Policy No 56—Sydney Harbour Foreshores and Tributaries (Amendment No 5)

under the

Environmental Planning and Assessment Act 1979

I, the Minister for Urban Affairs and Planning, make the following local environmental plan under the *Environmental Planning and Assessment Act 1979*. (\$98/00558/Pt3)

ANDREW REFSHAUGE, M.P., Minister for Planning

e01-322-p01.818 Page 1

Clause 1

State Environmental Planning Policy No 56—Sydney Harbour Foreshores and Tributaries (Amendment No 5)

State Environmental Planning Policy No 56—Sydney Harbour Foreshores and Tributaries (Amendment No 5)

1 Name of Policy

This plan is *State Environmental Planning Policy No 56—Sydney Harbour Foreshores and Tributaries (Amendment No 5).*

2 Aims of Policy

This Policy aims to amend *State Environmental Planning Policy No 56—Sydney Harbour Foreshores and Tributaries* so as:

- (a) to include the land comprising the site of Rozelle Hospital in Schedule 1 to that Policy, as a consequence of which certain development, if carried out on that land, will be State significant development, and
- (b) to extend the range of development that, although carried out on land referred to in Schedule 1 to that Policy, is not State significant development if carried out on the site of Rozelle Hospital or Luna Park.

3 Land to which Policy applies

- (1) This Policy applies to the land shown edged heavy black on the map sheet marked "Schedule 1—Map 17—Rozelle Hospital", a copy of which is deposited in the head office of the Department.
- (2) To the extent to which it deals with the matters referred to in clause 2 (b), this Policy also applies to the land shown edged heavy black on the map sheet marked "Schedule 1—Map 16—Luna Park", a copy of which is deposited in the head office of the Department.

4 Amendment of State Environmental Planning Policy No 56—Sydney Harbour Foreshores and Tributaries

State Environmental Planning Policy No 56—Sydney Harbour Foreshores and Tributaries is amended as set out in Schedule 1.

State Environmental Planning Policy No 56—Sydney Harbour Foreshores and Tributaries (Amendment No 5)

Amendments Schedule 1

Schedule 1 Amendments

(Clause 4)

[1] Clause 9 State significant development

Omit clause 9 (1) (a). Insert instead:

- (a) it is development specified in subclause (2) that is carried out on any of the following land:
 - (i) the land edged heavy black on the sheet of the map marked "Schedule 1—Map 16—Luna Park" (that land being referred to in this clause as *the Luna Park site*), or
 - (ii) the land edged heavy black on the sheet of the map marked "Schedule 1—Map 17—Rozelle Hospital" (that land being referred to in this clause as *the Rozelle Hospital site*), or

[2] Clause 9 (2)

Insert "or the Rozelle Hospital site" after "the Luna Park site" wherever occurring.

[3] Clause 9 (2) (a)

Insert "within an existing building" after "a change in use".

[4] Clause 9 (2) (d)

Omit "or satellite dish".

Insert instead ", satellite dish, flue, solar panel or other minor external attachment to a building".

[5] Clause 9 (2) (h) and (i)

Omit the paragraphs.

State Environmental Planning Policy No 56—Sydney Harbour Foreshores and Tributaries (Amendment No 5)

Schedule 1

Amendments

[6] Clause 9 (2) (m) and (n)

Insert after clause 9 (2) (1):

- (m) the alteration, extension or enlargement of an existing building in accordance with a master plan that the Minister has adopted for the site on which the building is situated, other than:
 - (i) work involving an increase in the floor space of the building of more than 500 square metres, or
 - (ii) work affecting a building that, under some other environmental planning instrument, is an item of the environmental heritage (however described),
- (n) minor development specified in Schedule 3.

[7] Clause 10 Consent authority

Omit clause 10 (1). Insert instead:

- (1) Pursuant to section 76A (9) of the Act, the Minister is the consent authority for development on land to which Schedule 1 applies, other than the following development:
 - (a) development specified in clause 9 (2) that is carried out on the land edged heavy black on the sheet of the map marked "Schedule 1—Map 16—Luna Park",
 - (b) development specified in clause 9 (2) that is carried out on the land edged heavy black on the sheet of the map marked "Schedule 1—Map 17—Rozelle Hospital".

[8] Clause 10 (3)

Insert after clause 10 (2):

(3) Leichhardt Council is the consent authority for development specified in clause 9 (2) that is carried out on the land edged heavy black on the sheet of the map marked "Schedule 1—Map 17—Rozelle Hospital".

[9] Schedule 1 State significant development

Insert in appropriate order:

Schedule 1—Map 17—Rozelle Hospital

State Environmental Planning Policy No 56—Sydney Harbour Foreshores and Tributaries (Amendment No 5)

Amendments Schedule 1

[10] Schedule 2 Sites of strategic significance

Omit the following:

Schedule 2—Map 21—Rozelle Hospital

[11] Schedule 3 Minor development

Omit paragraph (b). Insert instead:

(b) the provision and use of outdoor seating or tables or any item of street or public domain furniture (including benches, bicycle racks, bins, bollards, information signs, public artwork installations, street lights, telephone kiosks, tree surrounds and water bubblers) on a footpath or in a plaza or other public place,

ENVIRONMENTAL PLANNING AND ASSESSMENT ACT, 1979

REVOCATION OF NOTIFICATION PLACING LAND UNDER CARE, CONTROL AND MANAGEMENT OF THE COUNCIL OF KOGARAH

PURSUANT to section 11 of the Environmental Planning and Assessment Act 1979, the notification made by the Department of Urban Affairs and Planning published in *Government Gazette* of 15 July, 1977 folio placing the land under the care, control and management of the Council of Kogarah is revoked as regards to the land described in the Schedule below.

Dated at Sydney this 23rd November, 2001.

D. PATENALL
Executive Director
Corporate & Business Management
Department of Urban Affairs & Planning

SCHEDULE

All that piece or parcel of land situated in the Kogarah Local Government area, Parish of St George and County of Cumberland being the whole of land in Certificate of Title Folio Identifier 9/576243.

Roads and Traffic Authority

ROADS ACT 1993

LAND ACQUISITION (JUST TERMS COMPENSATION) ACT 1991

Notice of Compulsory Acquisition of Land at Gunning Gap in the Yass and Gunning Shire Council areas.

THE Roads and Traffic Authority of New South Wales by its delegate declares, with the approval of Her Excellency the Governor, that the land described in the schedule below is acquired by compulsory process under the provisions of the Land Acquisition (Just Terms Compensation) Act 1991 for the purposes of the Roads Act 1993.

D J Lorschy Manager Statutory Processes Roads and Traffic Authority of New South Wales

SCHEDULE

ALL that piece or parcel of land situated in the Yass and Gunning Shire Council areas, Parish of Manton and County of King, shown as Lot 9 Deposited Plan 839295, being part of the land revoked from Mundoonen Nature Reserve by the National Parks and Wildlife (Adjustment of Areas) Act 2001 No 49.

ALSO all those pieces or parcels of land situated in the Gunning Shire Council area, Parish of Manton and County of King, shown as Lots 10 and 11 Deposited Plan 839295, being parts of the land revoked from Mundoonen Nature Reserve by the National Parks and Wildlife (Adjustment of Areas) Act 2001 No 49.

The land is said to be in the possession of the Minister administering the National Parks and Wildlife Act 1974.

(RTA Papers FPP 2/515.1192)

ROADS ACT 1993

LAND ACQUISITION (JUST TERMS COMPENSATION) ACT 1991

Notice of Compulsory Acquisition of Land at Wetherill Park in the Fairfield City Council area

THE Roads and Traffic Authority of New South Wales by its delegate declares, with the approval of Her Excellency the Governor, that the land described in the Schedule below is acquired by compulsory process under the provisions of the Land Acquisition (Just Terms Compensation) Act 1991 for the purposes of the Roads Act 1993.

D J Lorschy Manager, Statutory Processes Roads and Traffic Authority of New South Wales

SCHEDULE

ALL that piece or parcel of land situated in the Fairfield City Council area, Parish of St Luke and County of Cumberland, shown as Lot 71 Deposited Plan 596476, being the whole of the land in Certificate of Title 71/596476.

The land is said to be in the possession of Fairfield City Council.

(RTA Papers FPP 1M3450; RO 156.12273)

ROADS ACT 1993

LAND ACQUISITION (JUST TERMS COMPENSATION) ACT 1991

Notice of Compulsory Acquisition and Dedication as Public Road of Land at Brummagen Creek in the Narromine Shire and Dubbo City Council areas

THE Roads and Traffic Authority of New South Wales by its delegate declares, with the approval of Her Excellency the Governor, that the land described in the Schedules 1 and 2 below is acquired by compulsory process under the provisions of the Land Acquisition (Just Terms Compensation) Act 1991 for the purposes of the Roads Act 1993 and further dedicates the land described in Schedule 2 below as Public Road under Section 10 of the Roads Act 1993.

D J Lorschy Manager, Statutory Processes Roads and Traffic Authority of New South Wales

SCHEDULE 1

ALL that piece or parcel of public road situated in the Narromine Shire Council area, Parish of Narromine and County of Narromine, shown as Lot 6 Deposited Plan 802137 and said to be in the possession of Narromine Shire Council.

ALSO all that piece or parcel of public road situated in the Dubbo City Council area, Parish of Minore and County of Narromine, shown as Lot 7 Deposited Plan 802137 and said to be in the possession of Dubbo City Council.

SCHEDULE 2

ALL those pieces or parcels of land situated in the Narromine Shire Council area, Parish of Narromine and County of Narromine, shown as:

Lot 9 Deposited Plan 802137, being part of the land in Travelling Stock Reserve No 40886 notified in Government Gazette No 222 of 12 September 1906 on page 5105; and Lots 12 and 13 Deposited Plan 802137, being parts of the land in Travelling Stock Reserve No 34245 notified in Government Gazette No 271 of 19 April 1902 on page 2997. ALSO all that piece or parcel of land situated in the Dubbo City Council area, Parish of Minore and County of Narromine, shown as Lot 14 Deposited Plan 802137, being part of the land in Travelling Stock Reserve No 34245 notified in Government Gazette No 271 of 19 April 1902 on page 2997.

The land is said to be in the possession of the Crown and Dubbo Rural Lands Protection Board.

(RTA Papers FPP 1M1580; RO 7/125.1189)

ROADS ACT 1993

LAND ACQUISITION (JUST TERMS COMPENSATION) ACT 1991

Notice of Compulsory Acquisition and Dedication as Public Road of Land at Wauchope in the Hastings Council area

THE Roads and Traffic Authority of New South Wales by its delegate declares, with the approval of Her Excellency the Governor, that the land described in the Schedule below is acquired by compulsory process under the provisions of the Land Acquisition (Just Terms Compensation) Act 1991 for the purposes of the Roads Act 1993 and further dedicates the land as Public Road under Section 10 of the Roads Act 1993.

T D Craig Manager, Statutory Processes Roads and Traffic Authority of New South Wales

SCHEDULE

ALL that piece or parcel of land situated in the Hastings Council area, Parish of Macquarie and County of Macquarie, shown as Lot 10 Deposited Plan 1029887, being part of Reserve 25322 from Sale for Camping notified in the Government Gazette of 23 January 1897 on page 472 and part of Reserve 83594 from Sale for Quarry notified in Government Gazette No 127 of 24 November 1961 on page 3783.

The land is said to be in the possession of the Crown and the Kempsey Rural Lands Protection Board.

(RTA Papers FPP 1M1318; RO 11/196.1371)

ROADS ACT 1993

Notice under Clause 17 of the Road Transport (Mass, Loading and Access) Regulation, 1996

FORBES SHIRE COUNCIL, in pursuance of Division 2 of Part 3 of the *Road Transport (Mass, Loading and Access) Regulation 1996*, by this Notice, specify the routes and areas on or in which B-Doubles may be used subject to any requirements or conditions set out in the Schedule.

G. J. HALEY,

General Manager Forbes Shire Council (by delegation from the Minister for Roads)

| SCHEDULE | |
|----------|--|

1. Citation

This Notice may be cited as the Forbes Shire Council B-Doubles Notice No. 2/2001

2. Commencement

This Notice takes effect on the date of Gazettal.

3. Effect

This Notice remains in force until five {5} years from date of approval unless it is amended or repealed earlier.

4. Application

4.1 This Notice applies to B-Doubles which comply with Schedule 1 to the Road Transport (Mass, Loading and Access) Regulation 1996 and Schedule 4 to the Road Transport (Vehicle Registration) Regulation 1998.

5. Routes

B-Double routes within the Forbes Shire Council - Rural

| Type | Road No | Road Name | Starting point | Finishing point | Conditions |
|------|------------|--------------------------------|------------------------------------|------------------------------|---|
| 25 | 60 | Bedgerebong - Driftway Road | Forbes-Condobolin Road (MR377W) | Carrawandool - Waroo Road | 80 km / hr speed limit applies / School Bus Route / No |
| | | | | | access 8:00am – 9:00am and 3:00pm – 4:00pm school days |
| 25 | 160 | Carrawandool - Waroo Road | Bedgerebong - Driftway Road | Corrinella-Manna Road | 80 km / hr speed limit applies / School Bus Route / No access 8:00am – 9:00am and 3:00pm – 4:00pm school days |

| Туре | Road No | Road Name | Starting point | Finishing point | Conditions |
|------|------------|--------------------------------|------------------------------|--|---|
| 25 | 220 | Corrinella-Manna Road | Carrawandool - Waroo Road | Manna Station | 80 km / hr speed limit applies / School Bus Route / No access 8:00am – 9:00am and 3:00pm – 4:00pm school days |
| 25 | 698 | Sandy Creek Road | Wirrinya Road | Forbes Shire Boundary – Wirrinya - Pinnacle Road | 80 km / hr speed limit applies |
| 25 | 300 | Eugowra -Grenfell Road | Forbes-Cowra Road (MR56) | New Grenfell Road | 80 km / hr speed limit applies / School Bus Route |
| 25 | 488 | Ledgers - Malloy Road | Forbes-Grenfell Road (MR236) | New Grenfell Road | 80 km / hr speed limit applies |
| 25 | 352 | Garema - Pinnicle Road | Wirrinya Road | Forbes Shire Boundary – Wirrinya - Pinnacle Road | 80 km / hr speed limit applies |
| 25 | 210 | Corridgery -Bogan Gate Road | Forbes -Yarrabandai Road | Forbes Shire Boundary – Coombs Lane | 80 km / hr speed limit applies / School Bus Route |
| 25 | 325 | Forbes – Yarrabandai Road | Bogan Gate Road (MR350) | Parkes – Condobolin Road (MR 61) | 80 km / hr speed limit applies / School Bus Route |
| 25 | 863 | Wirrinya Road | Newell Highway (SH17S) | Shire Boundary – Battery Hill Road | 80 km / hr speed limit applies / School Bus Route |
| 25 | 638 | Pavey's Red Bend Road | Wirrinya Road | Wongajong Road | 80 km / hr speed limit applies |
| 25 | 868 | Wongajong Road | Pavey's Red Bend Road | Red Bend Grain Silo's | 50 km / hr speed limit applies |
| 25 | 752 | Tallabung - Back Creek Road | Weelong Wirrinya Road | Wirrinya Road | 80 km / hr speed limit applies |
| 25 | 812 | Weelong -Wirrinya Road | Newell Highway (SH17S) | Wirrinya Road | 80 km/hr speed limit applies / School Bus Route |
| 25 | MR350 | Forbes - Bogan Gate Road | Barton Street | Shire Boundary | 80 km / hr speed limit applies / School Bus Route / 50 km/hr within town Limits |
| 25 | 48 | Barton Street | Blackett Street | Forbes - Bogan Gate Road (MR 350) | 50 km/hr / Within Urban Area |
| 25 | 84 | Blackett Street | Calarie Road | Barton Street | 50 km/hr / Within Urban Area |
| 25 | 144 | Calarie Road | Grain Silo | Blackett Street | 50 km/hr / Within Urban Area |

B-Double routes within the Forbes Shire Council – Industrial Subdivision Urban

| Type | Road No | Road Name | Starting point | Finishing point | Conditions |
|------|------------|-------------------|------------------------|------------------------|-------------------------|
| 25 | 478 | Landrace Street | Newell Highway SH17 | Newell Highway SH17 | 50 km/hr speed limit |
| 25 | 771 | Tobias Street | Landrace Street | Hereford Street | 50 km/hr speed limit |
| 25 | 170 | Charolais Street | Landrace Street | Hereford Street | 50 km/hr speed limit |
| 25 | 489 | Leather Street | Charolais Street | Dead End | 50 km/hr speed limit |
| 25 | 404 | Hereford Street | Newell Highway | Landrace Street | 50 km/hr speed limit |
| 25 | 116 | Brahmam Street | Hereford Street | Wyndham Avenue | 50 km/hr speed limit |
| 25 | 875 | Wyndham Avenue | Lachley Street | Durham Street | 50 km/hr speed limit |
| 25 | 267 | Durham Street | Wyndham Avenue | Landrace Street | 50 km/hr speed limit |
| 25 | 212 | Corriedale Street | Newell Highway | Sam Street | 50 km/hr speed limit |
| 25 | 694 | Sam Street | Newell Highway | Wyndham Avenue | 50 km/hr speed limit |
| 25 | 444 | Jones Street | Newell Highway | Dead End | 50 km/hr speed limit |
| 25 | 254 | Dorset Street | Newell Highway | Corriedale Street | 50 km/hr speed limit |

ROADS ACT 1993

Notice under Clause 17 of the Road Transport (Mass, Loading and Access) Regulation, 1996

WARREN SHIRE COUNCIL, in pursuance of Division 2 of Part 3 of the *Road Transport (Mass, Loading and Access) Regulation 1996*, by this Notice, specify the roads and road related areas on or in which Road Trains may be used subject to any requirements or conditions set out in the Schedule.

| GARY WOODMAN, I | Manager Engineering Services |
|-------------------------|---|
| for and on behalf of As | shley Wielinga, General Manager |
| Warren Shire Council | (by delegation from the Minister for Roads) |
| | |
| | |

SCHEDULE

1. Citation

This Notice may be cited as the Warren Shire Council Road Train Notice No 1/2001.

2. Commencement

This Notice takes effect on the date of Gazettal.

3. Effect

This Notice remains in force until five [5] years from date of approval unless it is amended or repealed earlier.

4. Application

4.1 This Notice applies to Road Train which comply with Schedule 1 to the Road Transport (Mass, Loading and Access) Regulation 1996 and Schedule 4 to the Road Transport (Vehicle Registration) Regulation 1998.

5. Routes

Road Train routes within the Warren Shire

| Type | Road No | Road Name | Starting point | Finishing point | Conditions |
|------|---------|------------|-------------------|-----------------|------------|
| RT | SR1 | Oxley Road | Warren to Carinda | Entire length | |
| | | | Road [MR 333] | | |
| | | | approximately 80 | | |
| | | | km North of | | |
| | | | Warren | | |

Sydney Water

SEWER MAINS

SYDNEY WATER

Sewer Mains

NOTICE is hereby given that sewer mains as described below and shown on plans which may be inspected at the Office shown below and at the Head Office of Sydney Water Corporation, have been laid and are available for connections.

Notice is also given that, in the opinion of Sydney Water, for the identified properties on the plans, it is reasonably practical for sewerage to be discharged.

SHIRE OF BAULKHAM HILLS, at CASTLE HILL: Contract No. 974832S9. Project No. 3002342. Lines 1 and 2 inclusive and their appurtenant junctions, sidelines and inlets serving CUBBY CLOSE and ROCHESTER GROVE.

SHIRE OF BAULKHAM HILLS, at KELLYVILLE: Contract No. 940290S6. Project No. 360598. Lines 1 to 6, sidelines 1 to 2 inclusive and their appurtenant junctions, sidelines and inlets serving PROPOSED ROAD off WINDSOR ROAD.

CITY OF HOLROYD, at MERRYLANDS: Contract No. 964980S3. Project No. 3000304. Property connection sewer 1 inclusive and its appurtenant junctions, sidelines and inlets serving CREER STREET and HOLDSWORTH STREET.

Subject to the provisions of the Sydney Water Act 1994, the owners of all lands being identified properties on the plans will be liable for payment of sewerage service charges on and from the date of publication of this notice.

VICKI MAWBY, Developer Activity Officer, Blacktown.

Dated: 30 November 2001.

SYDNEY WATER

Sewer Mains

NOTICE is hereby given that sewer mains as described below and shown on plans which may be inspected at the Office shown below and at the Head Office of Sydney Water Corporation, have been laid and are available for connection.

Notice is also given that, in the opinion of Sydney Water, for the identified properties on the plans, it is reasonably practical for sewerage to be discharged.

CITY OF BLACKTOWN, at MT DRUITT: Contract No. 969276S6. Project No. 3001808. Lines 1 to 4 inclusive and their appurtenant junctions, sidelines and inlets serving CARLISLE AVENUE, LIVINGSTONE AVENUE and BIRONG PLACE.

CITY OF BLACKTOWN, at PLUMPTON: Contract No. 974595S3. Project No. 3002324. Line 1 inclusive and its appurtenant junctions, sidelines and inlets serving Lots 104 to 106, MYRA STREET.

CITY OF BLACKTOWN, at WOODCROFT: Contract No. 974628S7. Project No. 3002479. Lines 1 to 4 inclusive and their appurtenant junctions, sidelines and inlets serving WINDEMERE AVENUE, BURRAGORANG AVENUE and CALLABONA AVENUE.

CITY OF BLACKTOWN, at MT DRUITT: Contract No. 974626S9. Project No. 3002535. Line 1 inclusive and its appurtenant junctions, sidelines and inlets serving GEORGE STREET and TIDSWELL STREET.

CITY OF BLUE MOUNTAINS, at FAULCONBRIDGE: Contract No. 412121F5. Project No. 362024. Line 1 inclusive and its appurtenant junctions, sidelines and inlets serving GREAT WESTERN HIGHWAY and ST GEORGES CRESCENT.

CITY OF HAWKESBURY, at RICHMOND: Contract No. 974545S9. Project No. 3002224. Line 1 inclusive and its appurtenant junctions, sidelines and inlets serving LENNOX STREET and GROSE STREET.

CITY OF PENRITH, at GLENMORE PARK: Contract No. 967778SB. Project No. 3001108. Lines 1 to 3 inclusive and their appurtenant junctions, sidelines and inlets serving KNOX STREET and YENNA PLACE.

CITY OF PENRITH, at PENRITH: Contract No. 973608SB. Project No. 3002227. Lines 1 to 3 inclusive and their appurtenant junctions, sidelines and inlets serving NEPEAN AVENUE, CAPTAINS ROAD and LADBURY AVENUE.

Subject to the provisions of the Sydney Water Act 1994, the owners of all lands being identified properties on the plans will be liable for payment of sewerage service charges on and from the date of publication of this notice.

ROBERT ROACH, Developer Activity Officer, Blacktown Commercial Centre.

Dated: 30 November 2001.

SYDNEY WATER

Sewer Mains

NOTICE is hereby given that sewer mains as described below and shown on plans which may be inspected at the Office shown below and at the Head Office of Sydney Water Corporation, have been laid and are available for connections.

Notice is also given that, in the opinion of Sydney Water, for the identified properties on the plans, it is reasonably practicable for sewage to be discharged.

CITY/MUNICIPALITY OF HORNSBY, at DURAL: Contract Nos. 974214S1 and 974215S6. Project No. 3002247. Lines 1 to 4 inclusive and their appurtenant junctions, sidelines and inlets serving LOCKYER CLOSE, HERITAGE ROAD and MILSTREAM GROVE.

CITY/MUNICIPALITY OF HORNSBY, at CHERRYBROOK: Contract No. 972698S9. Project No. 3002076. Line 1 and property connection sewer line 1 inclusive and their appurtenant junctions, sidelines and inlets serving NEW LINE ROAD.

CITY/MUNICIPALITY OF HORNSBY, at WAITARA: Contract No. 972574S6. Project No. 3002372. Line 1 inclusive and its appurtenant junctions, sidelines and inlets serving WAITARA AVENUE.

CITY/MUNICIPALITY OF NORTH SYDNEY, at NEUTRAL BAY: Contract No. 935994SA. Project No. 352789. Line 1 and property connection sewer line 1 inclusive and their appurtenant junctions, sidelines and inlets serving SHELL COVE ROAD.

CITY/MUNICIPALITY OF NORTH SYDNEY, at CROWS NEST: Contract No. 954534S4. Project No. 353076. Line 1 inclusive and its appurtenant junctions, sidelines and inlets serving CHANDOS STREET.

CITY/MUNICIPALITY OF RYDE, at DENISTONE: Contract No. 975257S0. Project No. 3002587. Line 1 inclusive and its appurtenant junctions, sidelines and inlets serving SIXTH AVENUE.

CITY/MUNICIPALITY OF PITTWATER, at INGLESIDE: Contract No. 28272F8. Project No. 353250. Line 1 and line 2 inclusive and their appurtenant junctions, sidelines and inlets serving LANE COVE ROAD.

CITY/MUNICIPALITY OF LANE COVE, at NORTHWOOD: Contract No. 975199S3. Project No. 3002519. Property connection sewer line 1 inclusive and its appurtenant junctions, sidelines and inlets serving PRIVATE ROAD.

CITY/MUNICIPALITY OF WARRINGAH, at BEACON HILLS: Contract No. 975369SB. Project No. 3002682. Property connection sewer line 1 inclusive and its appurtenant junctions, sidelines and inlets serving WARRINGAH ROAD.

CITY/MUNICIPALITY OF MANLY, at MANLY: Contract No. 958829S4. Project No. 353144. Line 1 to 4 and sideline 1 inclusive and their appurtenant junctions, sidelines and inlets serving WENTWORTH STREET.

Subject to the provisions of the Sydney Water Act 1994, the owners of all lands being the identified properties on the plans will be liable for payment of sewage charges on and from the date of this publication of this notice.

MARTHA AMADOR, Developer Activity Officer, Chatswood.

Dated: Sydney, 30 November 2001.

SYDNEY WATER

Sewer Mains

NOTICE is hereby given that sewer mains as described below and shown on plans which may be inspected at the Office shown below and at the Head Office of Sydney Water Corporation (trading as Sydney Water), have been laid and are available for connection.

Notice is also hereby given that, in the opinion of Sydney Water, for the identified properties on the plans, it is reasonably practicable for sewage to be discharged.

HURSTVILLE CITY, at MORTDALE: Project No. 3002351. Contract No. 974031S8. P.C.S. 1 and its appurtenant junctions, sidelines and inlets serving ANDERSON ROAD and BOUNDARY ROAD.

SUTHERLAND SHIRE at CARINGBAH: Project No. 3002272. Contract No. 973984S0. Line 1 and its appurtenant junctions, sidelines and inlets serving RESOLUTION DRIVE and ENDEAVOUR ROAD.

SUTHERLAND SHIRE at MIRANDA: Project No. 3002107. Contract No. 969803S3. Line 1 and its appurtenant junctions, sidelines and inlets serving WANDELLA ROAD.

SUTHERLAND SHIRE at MENAI: Project No. 3002385. Contract No. 973981S9. Lines 1 to 4 inclusive and their appurtenant junctions, sidelines and inlets serving WINDLE PLACE.

Subject to the provisions of the Sydney Water Act 1994, the owners of all lands being identified properties on the plans will be liable for payment of sewerage service charges on and from the date of publication of this notice.

BOB HOLLANDS, Developer Activity Officer, Sutherland Customer Centre, Sutherland Council Chambers, Eton Street, Sutherland.

Dated: 30 November 2001.

WATER MAINS

SYDNEY WATER

Water Mains

NOTICE is hereby given that water mains as described below and shown on plans which may be inspected at the Office shown below and at the Head Office of Sydney Water Corporation, have been laid and are available for connections.

Notice is also given that, in the opinion of Sydney Water, for the identified properties on the plans, it is reasonably practical for water to be supplied.

CITY OF HOLROYD, at MERRYLANDS: Contract No. 964980W7. Project No. 1000138. Water mains are now laid and capable of serving identified properties at PRICE STREET and CREER STREET.

SHIRE OF BAULKHAM HILLS, at KELLYVILLE: Contract No. 940290WA. Project No. 160283. Water mains are now laid and capable of serving identified properties at PROPOSED ROADS off WINDSOR ROAD.

SHIRE OF BAULKHAM HILLS, at KELLYVILLE: Contract No. 940290WA. Project No. 160284. Recycled water mains are now laid and capable of serving identified properties at PROPOSED ROADS off WINDSOR ROAD.

Subject to the provisions of the Sydney Water Act 1994, the owners of all lands being identified properties on the plans will be liable for payment of sewerage service charges on and from the date of publication of this notice.

VICKI MAWBY, Developer Activity Officer, Blacktown.

Dated: 30 November 2001.

SYDNEY WATER

Water Mains

NOTICE is hereby given that water mains as described below and shown on plans which may be inspected at the Office shown below and at the Head Office of Sydney Water Corporation, have been laid and are available for connection.

Notice is also given, that in the opinion of Sydney Water, for the identified properties on plans, it is reasonably practical for water to be supplied.

CITY OF PENRITH, at GLENMORE PARK: Contract No. 974552W4. Project No. 1000979. Water mains are now laid and capable of serving identified properties in KOOKABURRA CRESCENT and OSPREY AVENUE.

Subject to the provisions of the Water Board Act 1994, the owners of all lands being identified properties on plans will become liable for payment of water charges on and from the date of publication of this notice.

ROBERT ROACH, Developer Activity Officer, Blacktown Commercial Centre.

Dated: 30 November 2001.

SYDNEY WATER

Water Mains

NOTICE is hereby given that watermains as described below and shown on plans which may be inspected at the Regional Office shown below and at the Head Office of Sydney Water Corporation, have been laid and are available for connections.

Notice is also given that, in the opinion of Sydney Water, for the identified properties on the plans, it is reasonably practicable for water to be supplied.

CITY/MUNICIPALITY OF HORNSBY, at DURAL: Contract Nos. 974214W5 and 974215WA. Project No. 1000998. Water mains are now laid and capable of serving identified properties in LOCKYER CLOSE and MILSTREAM GROVE.

Subject to the provisions of the Sydney Water Act 1994, the owners of all lands being the identified properties on the plans will become liable for payment of water charges on and from the date of publication of this notice.

MARTHA AMADOR, Developer Activity Officer, Chatswood.

Dated: Sydney, 30 November 2001.

SYDNEY WATER

Water Mains

NOTICE is hereby given that water mains as described below and shown on plans which may be inspected at the Office shown below and at the Head Office of Sydney Water Corporation (trading as Sydney Water), have been laid and are available for connection.

Notice is also given, that in the opinion of Sydney Water, for the identified properties on plans, it is reasonably practical for water to be supplied.

SUTHERLAND SHIRE, at MENAI: Project No. 1001062. Contract No. 973981W1. Water mains now laid and shown on said plan and capable of serving identified properties in WINDLE PLACE.

Subject to the provisions of the Sydney Water Act 1994, the owners of all lands being identified properties on plans will become liable for payment of water charges on and from the date of publication of this notice.

BOB HOLLANDS, Developer Activity Officer, Sutherland Customer Centre, Sutherland Council Chambers, Eton Street, Sutherland.

Dated: 30 November 2001.

Other Notices

21.

Y2178517

ANTI-DISCRIMINATION ACT 1977

Exemption Order

UNDER the provisions of section 126 of the Anti-Discrimination Act 1977 and on the recommendation of the Anti-Discrimination Board, an exemption is given from the provisions of sections 25 and 51 of the Anti-Discrimination Act 1977 to Thomson Marconi Sonar Pty Ltd to designate and recruit for 10 work experience students positions for women only.

The exemption will remain in force for a period of 2 years from the date given.

Dated this 20th day of November 2001.

BOB DEBUS, M.P., Attorney General

ASSOCIATIONS INCORPORATION ACT 1984

Cancellation Pursuant to Section 55A (3)

TAKE NOTICE that the incorporation of the following associations is cancelled by this notice pursuant to section 55A (3) of the Associations Incorporation Act 1984 and the cancellation is effective on 28 November 2001.

| 1. | Y2837305 | Chatswood Social Club Inc. |
|-----|----------|---|
| 2. | Y2199506 | Central Coast Community Transition Team Inc. |
| 3. | Y1256532 | Randwick Rate Payers & Residents Association Inc. |
| 4. | Y1538323 | Mountain View Training Centre Association Inc |
| 5. | Y2155338 | The Young Road Runners Car Club Inc |
| 6. | Y1374329 | The Australian & ethnic Christian Federation Inc. |
| 7. | Y1955206 | Delegate Polocrosse Club Inc. |
| 8. | Y0981506 | New South Wales Trampoline Sports Association Inc. |
| 9. | Y2658647 | Atheist Association of N.S.W. Inc. |
| 10. | Y1582419 | Hornsby Community Information Centre Inc. |
| 11. | Y0587606 | Hastings Art Council Inc. |
| 12. | Y1269127 | S.N.A.P. For Kids Inc. |
| 13. | Y2665211 | The Roerich Trust Inc. |
| 14. | Y0136943 | Inner West Aged and Disability Services Inc. |
| 15. | Y2926307 | National Greek Resistance 1945-1945 Association Inc. |
| 16. | Y2770217 | Sporting Shooters Association of Australia (NSW) albury Branch Inc. |
| 17. | Y0408248 | Macleay Spinners and Weavers- Kempsey Inc. |
| 18. | Y2357616 | Port Jackson Life Education Centre Inc |
| 19. | Y1390529 | Country Parties Inc. |
| 20. | Y1704925 | Newcastle-Hunter Attention Deficit |
| | | |

Disorder Support Group Inc.

| - 1, 6 |
|--|
| Warrigal Swimming Club Inc. |
| Lane Cove Access Committee Inc. |
| Impressions Theatre Group Inc. |
| The Lower Clarence Cancer Support Group Inc. |
| Sydney Samoan Social Golf Association Inc. |
| Stewart Upton Network Inc. |
| Celestial Healing Sactuaries NSW Inc. |
| Lake Macquarie Sportfishing Club Inc. |
| Tingha Art & Craft Group Inc. |
| Douglas Park Landcare Group Inc. |
| Summerland Filipino Dance Group & Friends Inc. |
| Amarant National Menopause Foundation Inc. |
| North Shore Macedonian Assocaition Inc. |
| Rosalie Rendu Community Care Group Inc. |
| Abu Nakr Alsadik Islamic Society Inc. |
| The Kempsey Model Aircraft Club Inc. |
| The Quota Club of Tamworth Inc. |
| Bristol Pacific Social Club Inc. |
| I. Chem. E. Science Box Inc. |
| Community Concerns Inc. |
| The Beverly Hills Brewpngle Club Inc. |
| The McGlinchey Family Association Inc. |
| D. B. O'CONNOR, |
| |

Citylight Christian Fellowship Inc.

CHARITABLE TRUSTS ACT 1993

Director-General,

Department of Fair Trading.

Notice Under Section 15

Proposed Cy-Pres Scheme Estate of the Late Thomas Moore

A request was received on behalf of the Trustees of the Estate of Thomas Moore that the Attorney General settle an appropriate form of cy-pres scheme so as to administer the gift of the residuary estate of Thomas Moore, who died in 1840.

The original bequest in the Will of Thomas Moore dated 6 February 1839, stated that the residue should be divided into four equal shares and applied by the Trustees 'in the augmentation of the salaries of such one or more Clergyman or Clergymen of the United Church of England and Ireland officiating in the said Colony as shall be recommended from time to time by the Bishop of the Diocese..' There have been a number of practical impediments to compliance with this bequest.

The Trust has proposed that the quarter share of the income from residue which is required to be applied to augment the salaries of the clergymen in the various Anglican Dioceses of New South Wales be applied in shares to the Bishops of the Dioceses of New South Wales to be held on trust for the benefit of clergy licensed by the Bishop at the absolute discretion of the Bishop of each Diocese.

The Solicitor General, under delegation from the Attorney General in and for the State of New South Wales, has formed the view that the trust is a charitable trust and it is appropriate for a cy-pres scheme to be ordered pursuant to section 12 (1) (a) of the Charitable Trusts Act 1993, so as to enable the residue trust moneys to be applied in shares to the Bishops of the Dioceses of New South Wales to be held on trust for the benefit of clergy licensed by the Bishop at the absolute discretion of the Bishop of each of the Dioceses.

Take note that within one month after the publication of this notice any person may make representations or suggestions to the Attorney General in respect of the proposed scheme.

A copy of the proposed scheme may be inspected, by appointment, during business hours at Level 9, Goodsell Building, 8-12 Chifley Square, Sydney. Please telephone (02) 9228 8102 for an appointment.

LAURIE GLANFIELD, Director General, Attorney General's Department.

CO-OPERATIVES ACT 1992

Change of Name

It is hereby notified that on 27 November 2001, I registered a change of name for Finance Co-operative Housing Society to LoanSolutions Co-op Housing Society.

Dated this 27th day of November 2001.

D. CHARTERS, Delegate of the Registrar of Co-operatives.

ELECTION FUDING AUTHORITY OF NEW SOUTH WALES

Register of Candidates — Tamworth By-Election

| Candidate | Party Affiliation | Campaign Headquarters |
|------------------|----------------------|--------------------------|
| CULL, John. | NP | 13 Bradley Place, |
| | | Tamworth. |
| WOODLEY, Warren. | IND | 'Yarrol'Yarrol Road, |
| | | Kootingal. |
| KELLY, Clint. | IND | 10 Chelmsford Street, |
| | | Tamworth. |
| FRITZE, Andre. | IND | 'Wheatacres' RMB 749J, |
| | | Bithremere. |
| McKENZIE, Ken. | IND | 103 George Street, |
| | | Gunnedah. |
| TRELOAR, James. | IND | 'Glenbrook', Nemingha. |
| TAIT, Ray. | ALP | 28 Kinarra Street, |
| • | | Tamworth. |
| COWLING, Marie. | AD | 'Highland' Barry Road, |
| | | Hanging Rock, via |
| | | Tamworth. |

Party Identification

AD Australian Democrats
ALP Australian Labor Party

IND IndependentNP National Party

Register of Official Agents

Candidate's Name Name and Address of Official

Agent

CULL, John. John Cox, 44 Brisbane Street,

Tamworth

Dated: 28 November 2001.

J. WASSON, Chairman.

Election Funding Authority of New South Wales, Level 20, 207 Kent Street, Sydney 2000.

ELECTRICITY SUPPLY ACT 1995

Independent Pricing and Regulatory Tribunal of New South Wales

Application for Licence to Supply Electricity

THE Tribunal has received an application for an electricity retail supplier's licence under the Electricity Supply Act 1995, from Jackgreen (International) Pty Limited, 56 Phoenix Avenue, Stanhope Gardens, NSW 2768 (ACN 097 708 104, reference: 01/513), to operate in New South Wales.

The Tribunal seeks public submissions on this application. Submissions should address the assessment criteria contained in the Electricity Supply Act 1995.

A copy of this application and a guide to the application process can be viewed and downloaded from the Tribunal's website at www.ipart.nsw.gov.au/lic.htm.

All submissions should reach the Tribunal by 7 January 2002. Inquiries to Mr Mal Jones on (02) 9290 8443.

Dated: 30 November 2001.

THOMAS G. PARRY, Chairman.

Level 2, 44 Market Street, Sydney, NSW 2000, PO Box Q290, QVB Post Office, NSW 1230.

ELECTRICITY SUPPLY ACT 1995

Notice of Approval by Minister for Energy Market Operations Rules

- I, KIM YEADON, Minister for Energy, give notice that I have approved:
 - a) The revocation of the Market Operations (NSW Transfer Rules for Retail Electricity Supply) Rules that commenced on 1 January 2001;
 - b) The making of the following Market Operations Rules:
 - Market Operations (Arranged Connection Services) Rule No.1 of 2001;
 - Market Operations Rule (Network Use of System Agreements) No.2 of 2001;

- Market Operations Rule (NSW Rules for Electricity Metering) No. 3 of 2001;
- Market Operations (NSW Transfer Rules for Retail Electricity Supply) Rules No.4 of 2001;

under section 63C of the Electricity Supply Act 1995.

The Market Operations Rules take effect on the date specified in the Rules.

Copies of the Market Operations Rules are available on the following Government Website: www.treasury. nsw.gov.au.

> KIM YEADON, M.P., Minister for Energy

FORESTRY ACT 1916

PROCLAMATION

(L.S.) MARIE BASHIR, Governor

I, Professor MARIE BASHIR, AC, Governor of the State of New South Wales, in pursuance of the provisions of the Forestry Act 1916, and with the advice of the Executive Council, do, by this my Proclamation, declare that the land described in the Schedule hereto is dedicated as a State Forest.

SCHEDULE

Eastern Division

Land District of Bathurst; Evans Shire Council Area; Macquarie Forestry Region.

Mount David State Forest No. 1058, No. 6 Extension. An area of about 61.99 hectares in the Parish of Mount Lawson, County of Georgiana, being the land within Lot 9 in Deposited Plan 1016320 and Portion 211 delineated on plan catalogued 1918-1506 in the Department of Information Technology and Management, Sydney, EXCLUSIVE OF the reserved road 20.115 metres wide traversing Lot 9 aforesaid. (6317).

Signed and sealed at Sydney, this 14th day of November 2001

By Her Excellency's Command,

KIM YEADON, M.P., Minister for Forestry

GOD SAVE THE QUEEN!

LIQUOR ACT 1982

Part 11 — Division 4

ORDER

PURSUANT to section 200A of the Liquor Act 1982, I, JACK RICHARD FACE, M.P., Minister for Gaming and Racing, do hereby declare 1 December 2001 as the operative date for the purposes of Division 4 of Part 11 of the Liquor Act 1982.

Dated this 27th day of November 2001.

J. RICHARD FACE, M.P., Minister for Gaming and Racing

LOCAL GOVERNMENT ACT 1993

ORDER

I, HARRY WOODS, M.P., Minister for Local Government, pursuant to section 293 of the Local Government Act 1993, hereby appoint Saturday, 16 February 2002, for the holding of a by-election to fill a casual vacancy in the office of councillor of Goulburn City Council.

Dated: 28 November 2001.

HARRY WOODS, M.P., Minister for Local Government

LOCAL GOVERNMENT ACT 1993

ORDER

I, HARRY WOODS, M.P., Minister for Local Government, pursuant to section 293 of the Local Government Act 1993, hereby appoint Saturday, 16 February 2002, for the holding of a by-election to fill a casual vacancy in the office of councillor of Tallaganda Shire Council.

Dated: 28 November 2001.

HARRY WOODS, M.P., Minister for Local Government

LOCAL GOVERNMENT ACT 1993

ORDER

Referral of Boundary Alteration Proposal to the Local Government Boundaries Commission

I, HARRY WOODS, Minister for Local Government, acting under sections 218E (1) and 218F (1) of the Local Government Act 1993, hereby order the referral of my boundary alteration proposal to transfer the portion of Bondi Junction currently within Woollahra local government area to the Waverley local government area to the Local Government Boundaries Commission.

The area proposed to be transferred from Woollahra local government area to the Waverley local government area commences at the juncture of Syd Einfeld Drive and Oxford Street, Bondi Junction, at Ocean Street, Woollahra, thence bounded by Syd Einfeld Drive easterly to the point of intersection with Oxford Street and Bondi Road, Bondi Junction, thence bounded by Oxford Street, Bondi Junction, westerly to the point of commencement.

I request the Local Government Boundaries Commission to examine and report on the proposal in accordance with the Act, having regard to the following factors as required by section 263 (3):

- (a) the financial advantages or disadvantages (including the economies or diseconomies of scale) of any relevant proposal to the residents and ratepayers of the areas concerned,
- (b) the community of interest and geographic cohesion in the existing areas and in any proposed new area,
- (c) the existing historical and traditional values in the existing areas and the impact of change on them,

- (d) the attitude of the residents and ratepayers of the areas concerned.
- (e) the requirements of the area concerned in relation to elected representation for residents and ratepayers at the local level, the desirable and appropriate relationship between elected representatives and ratepayers and residents and such other matters as it considers relevant in relation to the past and future patterns of elected representation for that area,
- (e1) the impact of any relevant proposal on the ability of the councils of the areas concerned to provide adequate, equitable and appropriate services and facilities,
- (e2) the impact of any relevant proposal on the employment of the staff by the councils of the areas concerned,
- (e3) the impact of any relevant proposal on rural communities in the areas concerned,
- (e4) in the case of a proposal for the amalgamation of two or more areas, the desirability (or otherwise) of dividing the resulting area or areas into wards,
- (e5) in the case of a proposal for the amalgamation of two or more areas, the need to ensure that the opinions of each of the diverse communities of the resulting area or areas are effectively represented,
- (f) such other factors as it considers relevant to the provision of efficient and effective local government in the existing and proposed new areas.

The Local Government Boundaries Commission may not hold an inquiry on this proposal.

Dated: 20 November 2001.

HARRY WOODS, M.P., Minister for Local Government

LOCAL GOVERNMENT ACT 1993

ORDER

Referral of Boundary Alteration Proposal to the Local Government Boundaries Commission

I, HARRY WOODS, Minister for Local Government, acting under sections 218E (1) and 218F (1) of the Local Government Act 1993, hereby order the referral of my boundary alteration proposal to transfer the suburbs of Woolloomooloo, Potts Point, Rushcutters Bay, Elizabeth Bay and part of Darlinghurst in the South Sydney local government area to the Sydney local government area to the Local Government Boundaries Commission.

- The area proposed to be transferred commences at the boundary of the Sydney and South Sydney local government areas at the intersection of Riley Street and Campbell Street, Darlinghurst;
- thence prolonging generally north and north-east along the South Sydney local government boundary as last described to the Elizabeth Bay foreshore;

- recommencing at the Sydney and Woollahra local government boundary at the Rushcutters Bay Park Canal and generally prolonging along that boundary as last described to the intersection of Barcom Street and Oxford Street;
- thence north-west along Oxford Street to the intersection with Flinders Street;
- thence generally south on that street to the intersection with Campbell Street;
- thence east along Campbell Street to commencement.

I request the Local Government Boundaries Commission to examine and report on the proposal in accordance with the Act, having regard to the following factors as required by section 263 (3):

- (a) the financial advantages or disadvantages (including the economies or diseconomies of scale) of any relevant proposal to the residents and ratepayers of the areas concerned,
- (b) the community of interest and geographic cohesion in the existing areas and in any proposed new area,
- (c) the existing historical and traditional values in the existing areas and the impact of change on them,
- (d) the attitude of the residents and ratepayers of the areas concerned,
- (e) the requirements of the area concerned in relation to elected representation for residents and ratepayers at the local level, the desirable and appropriate relationship between elected representatives and ratepayers and residents and such other matters as it considers relevant in relation to the past and future patterns of elected representation for that area,
- (e1) the impact of any relevant proposal on the ability of the councils of the areas concerned to provide adequate, equitable and appropriate services and facilities,
- (e2) the impact of any relevant proposal on the employment of the staff by the councils of the areas concerned,
- (e3) the impact of any relevant proposal on rural communities in the areas concerned,
- (e4) in the case of a proposal for the amalgamation of two or more areas, the desirability (or otherwise) of dividing the resulting area or areas into wards,
- (e5) in the case of a proposal for the amalgamation of two or more areas, the need to ensure that the opinions of each of the diverse communities of the resulting area or areas are effectively represented,
- (f) such other factors as it considers relevant to the provision of efficient and effective local government in the existing and proposed new areas.

The Local Government Boundaries Commission may not hold an inquiry on this proposal.

Dated: 20 November 2001.

HARRY WOODS, M.P., Minister for Local Government

LOCAL GOVERNMENT ACT 1993

ORDER

Referral of Boundary Alteration proposal to the Local Government Boundaries Commission

I, HARRY WOODS, Minister for Local Government, acting under sections 218E (1) and 218F (1) of the Local Government Act 1993, hereby order the referral of my boundary alteration proposal to transfer that portion of the suburbs of Chippendale, Camperdown, Ultimo and the suburbs of Forest Lodge and Glebe currently within Leichhardt local government area and South Sydney local government area to Sydney local government area to the Local Government Boundaries Commission.

- The area proposed to be transferred from Leichhardt and South Sydney local government areas to Sydney local government area commences at the boundary of the Sydney and South Sydney local government areas at the intersection of Cleveland Street and Regent Street:
- thence proceeding generally west to the intersection of City Road;
- thence proceeding generally south-west along City Road to the intersection with Carillon Avenue;
- thence west along Carillon Avenue to the intersection with Mallett Street;
- thence generally north-west along Mallett Street to the intersection of Pyrmont Bridge Road, then continuing north-west along Booth Street to the intersection of Wigram Road;
- thence north-east along Wigram Road to the commencement of the stormwater channel along Johnstons Creek;
- thence following the Johnstons Creek Stormwater Channel north to its crossing with The Crescent;
- thence north along The Crescent to the intersection of Chapman Road, then east along Chapman Road to the boundary with Bicentennial Park and Federal Park;
- thence north east along that boundary to the foreshore of Rozelle Bay;
- recommencing at the boundary of Sydney and Leichhardt local government areas at the foreshore of Blackwattle Bay at the junction of Wattle Street and Pyrmont Bridge Road;
- thence proceeding along that boundary as last described to commencement.

I request the Local Government Boundaries Commission to examine and report on the proposal in accordance with the Act, having regard to the following factors as required by section 263 (3):

- (a) the financial advantages or disadvantages (including the economies or diseconomies of scale) of any relevant proposal to the residents and ratepayers of the areas concerned,
- (b) the community of interest and geographic cohesion in the existing areas and in any proposed new area,
- (c) the existing historical and traditional values in the existing areas and the impact of change on them,
- (d) the attitude of the residents and ratepayers of the areas concerned,

- (e) the requirements of the area concerned in relation to elected representation for residents and ratepayers at the local level, the desirable and appropriate relationship between elected representatives and ratepayers and residents and such other matters as it considers relevant in relation to the past and future patterns of elected representation for that area,
- (e1) the impact of any relevant proposal on the ability of the councils of the areas concerned to provide adequate, equitable and appropriate services and facilities.
- (e2) the impact of any relevant proposal on the employment of the staff by the councils of the areas concerned,
- (e3) the impact of any relevant proposal on rural communities in the areas concerned,
- (e4) in the case of a proposal for the amalgamation of two or more areas, the desirability (or otherwise) of dividing the resulting area or areas into wards,
- (e5) in the case of a proposal for the amalgamation of two or more areas, the need to ensure that the opinions of each of the diverse communities of the resulting area or areas are effectively represented,
- (f) such other factors as it considers relevant to the provision of efficient and effective local government in the existing and proposed new areas.

The Local Government Boundaries Commission may not hold an inquiry on this proposal.

Dated: 20 November 2001.

HARRY WOODS, M.P., Minister for Local Government

LOCAL GOVERNMENT ACT 1993

PROCLAMATION

(L.S.) M. BASHIR, Governor

I, Professor MARIE BASHIR, A.C., Governor of the State of New South Wales, with the advice of the Executive Council, and in pursuance of section 218B of the Local Government Act 1993, do hereby alter the boundaries of the City of Gosford as described by Proclamation as the Shire of Gosford in Government Gazette No. 171 of 8 December 1978 (and reconstituted and proclaimed as a city by Proclamation in Government Gazette No. 150 of 9 November 1979) and the Area of Wyong as described by Proclamation in Government Gazette No. 120 of 10 October 1969, both continued and taken to be constituted under the Local Government Act 1993 by Clause 21 of Schedule 7 to that Act, by taking the part of the City of Gosford described in Schedule "A" hereto and adding it to the Area of Wyong so that the boundaries of the City of Gosford and the Area of Wyong shall be as respectively described in Schedules "B" and "C" hereto. (FF01/0091).

Signed and sealed at Sydney, this 21st day of November 2001.

By Her Excellency's Command,

HARRY WOODS (SGD)

HARRY WOODS.

Minister for Local Government

GOD SAVE THE QUEEN!

SCHEDULEA

Land Proposed to be Transferred from Gosford Area

Area about 1076 square metres. All the land within Lot 1, DP 807166.

SCHEDULEB

City of Gosford (as altered)

Area about 1028.19 square kilometres: Commencing on the northeastern foreshore of Broken Bay at Box or Hawke Head, Parish of Kincumber, County of Northumberland; and bounded thence by a line southwesterly to West Head, parish of Broken Bay, County of Cumberland; by the right bank of the Hawkesbury River westerly to Flint and Steel Point; by a line from that point to Juno Head westerly to its intersection with the generally northeastern boundary of the County of Cumberland; by part of that boundary generally northwesterly to the line of Ferry at Wiseman's Ferry; by that line northeasterly to Main Road No. 181; by that road generally northwesterly to the northernmost corner of portion 5, Parish of St Albans, County of Northumberland; by part of the generally southeastern boundary of the Parish of St Albans and the generally eastern boundary of the Parishes of Wallambine and Lockyer generally northeasterly and generally northerly to the northernmost northwestern corner of portion 48, Parish of Rugby; by Main Road No. 590 generally southeasterly to the western boundary of portion 61, Parish of Kooree; by part of that boundary and the northern and eastern boundaries of that portion northerly, easterly and southerly to the said Main Road No. 590; by that road generally southerly to the northwestern corner of portion 92, Parish of Eglington; by the northern boundary and a line along the eastern boundary of that portion easterly and southerly to the northwestern corner of portion 71; by the western boundary of that portion and the western and southern boundaries of portion 72 southerly and easterly; by part of the western boundary and a line along the southern boundary of portion 101 southerly and easterly to its intersection with a line along the eastern boundary of lot 2, Deposited Plan 512720; by that line, the eastern boundary of lot A, Deposited Plan 370790 and lot B, Deposited Plan 357585 and part of the eastern boundary of portion 47 southerly to the northernmost northwestern corner of portion 48; by a line along the northernmost northern boundary of that portion easterly to the northwestern corner of lot 581, Deposited Plan 517322; by the northernmost northern boundary of that lot and the northern and part of the easternmost eastern boundaries of lot 582 easterly and southerly to the northwestern corner of lot 1, Deposited Plan 523044; by a line along the northern boundary of that lot and lots 2 and 3 easterly to the northwestern corner of portion 95; by the northernmost northern, the northernmost eastern and the southernmost northern boundaries of the portion easterly, southerly and again easterly; by the northern and northernmost eastern boundaries of portion 61 easterly and southerly; by a line along part of the northern boundary of portion 78 easterly to the western boundary of lot 112, Deposited Plan 567333; by part of that boundary, the western and southern boundaries of lot 111 and the southern and part of the eastern boundaries of lot 110 southerly, easterly and northerly to the southwestern corner of portion 12; by the southern boundary of that portion and the western and southern boundaries of portion 45 easterly,

southerly and again easterly to the generally eastern boundary of the Parish of Eglington; by part of that boundary southerly, westerly and again southerly to the westernmost southwestern corner of portion 246, Parish of Gosford; by the generally north-eastern side of the road forming the generally southern boundary of that portion and portion 346 and the southwestern boundary of portions 148, 20 and 410 generally southeasterly to the northwestern corner of lot 1, Deposited Plan 535762; by the generally southwestern boundary of that lot, the generally southern boundary of lot 2 and the southwestern and generally southeastern boundaries of lot 5, Deposited Plan 219054 generally southeasterly, generally easterly, southeasterly and generally northeasterly to the road shown on plan catalogued R 16288-1603; by that road generally easterly, by a line south-easterly to the western most corner of Lot 1, DP 807166; by the south-western and generally southeastern boundaries of that lot south-easterly and generally north-easterly to the southern boundary of portion 117 REM; by part of that boundary easterly to the centre of the Main Northern Railway Line; by that centre of that railway line southerly to the level crossing at the western extremity of the road shown on plan catalogued R. 6292-1603R; by that crossing easterly to that road; by that road generally southeasterly to the road forming the generally northwestern boundary of portion 211, the generally northwestern boundary of portion 212 and portion 151, Parish of Tuggerah, part of the generally northwestern boundary of portion 154, the northwestern and northern boundaries of portion 79, the northwestern boundary of portion 80, part of the generally northwestern boundary of portion 156, the generally northern boundary of portion 157, the generally northwestern boundary of portion 158, the generally northeastern boundary of portions 160 and 161, the northeastern boundary of portion 162, part of the generally northern boundary of portion 46, the generally northwestern and north-eastern boundaries of portion 45 and the northeastern boundaries of portion 140 and 141; by that road generally easterly to the northeastern corner of portion 318, Parish of Kincumber; by the eastern boundary of that portion southerly; by a line easterly to the southwestern corner of lot 1, Deposited Plan 8857; by a line along the southern boundary of that lot easterly to its intersection with a line along the western boundary of lot 11A; by that line, the southwestern boundary of that lot and lot 11B and the southwestern and southeastern boundaries and a line along the eastern boundary of lot 10 southerly, southwesterly, northeasterly and northerly to its intersection with a line along the northern boundary of lot 4; by that line and the eastern most eastern boundary of that lot easterly and southerly to the westernmost northern boundary of portion 6; by that boundary and the northernmost western boundary and a line along the easternmost northern boundary of that portion easterly, northerly and again easterly to the northwestern boundary of the land in Deposited Plan 22810; by a line along that boundary northeasterly to the southwestern corner of lot 1, Deposited Plan 20187, by a line along the southern boundary of that lot, lot 44, Deposited Plan 20959 and lots 45 and 68. Deposited Plan 22600 easterly to the southeastern corner of the said lot 68; by the eastern boundary of that lot and lot 67 northerly to the southern boundary of portion 163, Parish of Tuggerah; by a line along the southern boundary of that portion and it's prolongation easterly to the generally Low Water Mark of the South Pacific Ocean; and by that Low Water Mark generally southwesterly to the point of commencement.

SCHEDULEC

Shire of Wyong (as altered)

Area about 825.92 square kilometres: Commencing on the Low Water Mark of the South Pacific Ocean (Catherine Hill Bay) at the eastern prolongation of the southern boundary of portion 20, Parish of Wallarah, County of Northumberland; and bounded thence by that prolongation and boundary of that portion and the southern boundary of portion 10 and its prolongation westerly to its intersection with a line any point on which is distant 150 feet from the nearest point on the higher water mark along the generally eastern side of Crangan Bay; by that line continued along the generally southern side of Lake Macquarie generally westerly to its intersection with a line along the middle of Digary or Mannering Creek; by that line southeasterly to the mouth of that creek; by that creek upwards to its intersection with the northern prolongation of the northern most western boundary of Portion 446; by that prolongation and the generally western boundary of that portion southerly to the northern boundary of the parish of Munmorah; by that boundary generally westerly to the southeastern corner of portion 43; by the easternmost boundary of that portion and the eastern boundary of portion 49 northerly to the road from Gosford to Morrisset; by that road generally southwesterly to the easternmost northeastern corner of portion 154, Parish of Wyong; by the southern and part of the southwest boundaries of the Parish of Mandolong westerly and northwesterly to the westernmost corner of portion 55; by the northeastern and the northwestern boundaries of the Parish of Olney and the northwestern and western boundaries of the Parish of Stowe, northwesterly, southwesterly and southerly to the northwestern corner of portion 151, Parish of Eglington; by the western boundary of that portion and the northern boundary of portion 92 southerly and easterly; by a line along the eastern boundary of the said portion 92 and the western boundary of portions 71 and 72 southerly to the southwestern corner of portion 72; by the southern boundary of that portion easterly; by part of the western boundary and a line along southern boundary of portion 101 southerly and easterly to its intersection with the northerly prolongation of the eastern boundary of portion 47; by that prolongation and that boundary southerly; by a line along the northern boundaries of portions 48 and 58 easterly to the northeastern corner of the said portion 58; by part of the easternmost boundary of that portion, the northern boundary of portion 52 and a northern, an eastern and again a northern boundary of portion 95 easterly, southerly and again easterly to the northwestern corner of portion 61; by the northern and an eastern boundary of portion 61 easterly and southerly; by a line along the northern boundary of portion 78 easterly to the western boundary of portion 18; by part of that boundary, the eastern and southern boundaries of portion 1 and the southern and part of the eastern boundary of portion 10, southerly, easterly and northerly to the southwestern corner of portion 12; by the southern boundary of that portion and the western and southern boundaries of portion 45 southerly and easterly to the eastern boundary of the said Parish of Eglington; by that boundary of that parish generally southerly to the southernmost corner of portion 80; by a line along the generally southern boundary of portions 246, 346, 148, 20, 277 and part of the generally southern boundary of portion 278, Parish of Gosford, generally easterly to the road shown on plan catalogued R.

16288-1603; by that road northeasterly, a line southeasterly to the westernmost corner of Lot 1, DP 807166; by the southwestern and generally southeastern boundaries of that lot southeasterly and generally northeasterly to the southern boundary of portion 177 REM; by part of that boundary of that portion easterly to the middle of that railway line southerly to the level crossing at the western extremity of the road shown on plan catalogued R. 6292-1603 R.; by a line east to the middle of that road; by a line along the middle of the said road catalogued R. 6292-1603 R. generally easterly to a point north of the northern most northwestern corner of portion 211; by a line south to that corner; by a line along the generally northern boundary of portions 211 and 212, Parish of Gosford and the generally northern boundary of portion 151, Parish of Tuggerah, part of the northern boundary of portion 154, the generally northern boundary of portions 79, 80, 156, 157, 158, 160 and 161, the eastern boundary of portion 162, part of the northern boundary of portion 46, the northwestern and northeastern boundaries of portion 45, the northeastern boundaries of portions 140 and 141 generally easterly, northeasterly and southeasterly to the easternmost corner of the said portion 141, parish of Tuggerah; by the eastern boundary of portion 318, Parish of Kincumber, southerly; by a line east to the westernmost southwestern corner of portion 8; by a line along the southern boundary of that portion easterly to a point north of the northern most corner of lot 11A, Deposited Plan 8857; by a line south to that corner; by the western and southwestern boundaries of lot 11A, the southwestern boundary of lots 11B and 10, and the southeastern and eastern boundaries of the said lot 10, southerly, southeasterly, northeasterly and northerly to a point west of the northwestern corner of portion 198; by a line along the northern and easternmost boundaries of that portion easterly and southerly to the northern boundary of portion 6; by a line along the generally northern boundary of the said portion 6, part of the northwestern boundary of portion 5 and the southern and eastern boundaries of portion 238 generally easterly and northerly to the southern boundary of portion 163, Parish of Tuggerah; by a line along the southern boundary of that portion and it's prolongation easterly to the Low Water Mark of the South Pacific Ocean; and by that Low Water Mark generally northeasterly to the point of commencement.

NATIONAL PARKS AND WILDLIFE ACT 1974

Morton National Park and Budawang National Park Plan of Management

IT is hereby notified that amendments to the Plan of Management for Morton National Park and Budawang National Park were adopted by the Minister for the Environment on 11 October 2001, in accordance with the provisions of section 75 of the National Parks and Wildlife Act 1974.

Copies of the adopted amendments may be obtained from:

The National Parks Centre, 102 George Street, The Rocks;

NPWS South Coast Regional Office, 55 Graham Street, Nowra.

The amended Plan of Management for Morton National Park and Budawang National Park is also available on the NPWS web site: www.npws.nsw.gov.au.

ALISON RAMSAY, Planning Coordinator.

PESTICIDES ACT 1999

Notice Under Section 48 (4)

NOTICE is hereby given, pursuant to section 48 (4) of the Pesticides Act 1999, that I have granted a Pilot (Pesticide Rating) Licence, particulars of which are stated in the Schedule.

ALAN RITCHIE,
Manager,
Dangerous Goods,
Environment Protection Authority
(by delegation).

SCHEDULE

Pilot (Pesticide Rating) Licence

Name and address of Licensee Mr Andrew John PETERSON, 45 Mooculta Street, Bourke, NSW 2840. Mr Paul David STEWARDSON, 242 Main Creek Road, Main Ridge, Vic 3928. Date of Granting of Licence 23 November 2001.

POISONS AND THERAPEUTIC GOODS ACT 1966

POISONS AND THERAPEUTIC GOODS REGULATION 1994

Order Under Clause 151 (1)

Withdrawal of Drug Authority

IN accordance with the provisions of Clause 151 (1) of the Poisons and Therapeutic Goods Regulation 1994, an Order has been made on Dr Joshua Ashok DEVSAM of Shop 102, Tweed City Shopping Centre, 54 Minjungbal Drive, Tweed Heads South, prohibiting him until further notice, as a medical practitioner from supplying or having possession of drugs of addiction as authorised by Clause 103 of the Regulation and issuing a prescription for a drug of addiction as authorised by Clause 79 of the Regulation.

This order is to take effect on and from Wednesday, 28 November 2001.

ROBERT McGREGOR, Acting Director-General

Department of Health, New South Wales, Sydney, Friday, 23 November 2001.

PUBLIC WORKS ACT 1912

LAND ACQUISITION (JUST TERMS COMPENSATION) ACT 1991

Compulsory Acquisition Dubbo Sewerage — S956

THE Minister for Land and Water Conservation, with the approval of Her Excellency the Governor, declares that the interest in land described in the Schedule hereto, is acquired by compulsory process under the provisions of the Land Acquisition (Just Terms Compensation) Act 1991 for an authorised work.

On publication of this notice in the *Government Gazette*, the interest in land, is vested in the Minister for Land and Water Conservation as Constructing Authority under section 4 of the Public Works Act 1912.

RICHARD AMERY, M.P., Minister for Agriculture and Minister for Land and Water Conservation

SCHEDULE

Interest in Land

Easement rights as described under the heading Sewer Pipeline in Memorandum E931212, filed in the Office of Land and Property Information NSW over the site shown in:

Deposited Plan 1029903 (SB52415) as '(E) PROPOSED EASEMENT FOR SEWER PIPELINE 5 WIDE' within Lot 11, Deposited Plan 810239.

DPWS Reference: 136.

TENDERS

Department of Public Works and Services

SUPPLIES AND SERVICES FOR THE PUBLIC SERVICE

TENDERS for the undermentioned Period Contracts, Supplies and Services, required for the use of the Public Service, will be received by the Department of Public Works and Services, Level 3, McKell Building, 2-24 Rawson Place, Sydney, NSW 2000, up till 9.30 a.m. on the dates shown below.

| 29 November 2001 | |
|--------------------|--|
| 026/7213 | LAND VALUATION SERVICES. DOCUMENTS: \$110.00 PER SET. |
| IT 01/2794 | TENDER EVALUATION TOOLS. DOCUMENTS: \$25.00 PER SET. |
| S01/00193 (198) | REGISTRY OF BIRTHS AND MARRIAGES. CATEGORY D. INSPECTION DATE & TIME: 21/11/2001 @ 11:00 AM SHARP. AREA: To be announced SQ. METERS. DOCUMENTS: \$27.50 PER SET. |
| 4 December 2001 | |
| S01/00304 (973) | CLEANING CONTRACT FOR THE DPP OFFICE AT PARRAMATTA. CATEGORY D. INSPECTION DATE & TIME: 23/11/2001 @ 2:30 PM SHARP. AREA: 725 SQ. METERS. DOCUMENTS: \$27.50 PER SET. |
| S01/00304 (973) | CLEANING CONTRACT FOR THE DPP OFFICE AT PARRAMATTA. CATEGORY D. INSPECTION DATE & TIME: 23/11/2001 @ 2:30 PM SHARP. AREA: 725 SQ. METERS. DOCUMENTS: \$27.50 PER SET. |
| S01/00304 (973) | CLEANING CONTRACT FOR THE DPP OFFICE AT PARRAMATTA. CATEGORY D. INSPECTION DATE & TIME: 23/11/2001 @ 2:30 PM SHARP. AREA: 725 SQ. METERS. DOCUMENTS: \$27.50 PER SET. |
| 024/213 | BAGS, WASTE AND STORAGE: MEDICAL AND NON MEDICAL. DOCUMENTS: \$110.00 PER SET. |
| S0187236 | STATIC GUARDS & CASH COLLECTION TAFE NSW. DOCUMENTS: \$110.00 PER SET. |
| S0187236 | STATIC GUARDS & CASH COLLECTION TAFE NSW. DOCUMENTS: \$110.00 PER SET. |
| 5 December 2001 | |
| 027/7188 | SELECTIVE HIGH SCHOOL TESTS & OPPORTUNITY CLASS PLACEMENT TESTS. DOCUMENTS: \$110.00 PER SET. |
| 6 December 2001 | |
| 00/7144 | COLLECTION AND DISPOSAL OF SURPLUS CHEMICALS. DOCUMENTS: \$220.00 PER SET. |
| 12 December 2001 | |
| ITS2305 | PROVISION OF INTERNET SERVICES AND PRODUCTS. DOCUMENTS: \$220.00 PER SET. |
| 02/7241 | MEDIA TRAINING FOR NSW POLICE SERVICE. DOCUMENTS: \$110.00 PER SET. |
| 025/507 | RETAIL CONVENIENCE - HARDWARE. DOCUMENTS: \$110.00 PER SET. |
| 13 December 2001 | |
| 027/7211 | BUS/COACH HIRE FOR LAKE JINDABYNE WINTER SPORTS ACADEMY. DOCUMENTS: \$110.00 PER SET. |
| 025/7219 | SUPPLY OF LIGHT BARS, SIRENS & CONTROL UNITS. DOCUMENTS: \$110.00 PER SET. |
| 025/7219 | SUPPLY OF LIGHT BARS, SIRENS & CONTROL UNITS. DOCUMENTS: \$110.00 PER SET. |
| 025/694 | SURGICAL SUTURES. DOCUMENTS: \$110.00 PER SET. |
| 18 December 2001 | |
| 014/318a | MEDICAL GAS ADMINISTRATION EQUIPMENT AND ACCESSORIES - SUPPLEMENTARY. DOCUMENTS: \$110.00 PER SET. |
| IT 01/2784 | PROVISION OF A CUSTOMER INFORMATION MANAGEMENT SYSTEM (CIMS). DOCUMENTS: \$220.00 PER SET. |
| IT 01/2796 | PROVISION OF A LABORATORY INFORMATION MANAGEMENT SYSTEM (LIMS). DOCUMENTS: \$220.00 PER SET. |
| 8 January 2002 | |
| | COMPANY OF COMPANY OF THE PROPERTY OF THE PROP |

SUPPLY OF STRUCTURAL FIRE FIGHTING HELMETS. DOCUMENTS: \$110.00 PER SET.

025/7199

9 January 2002

S0158129 ENERGY AUSTRALIA 1.REMOVAL OF INDUS WASTE 2.SECURE DISPOSAL OF DOC'S. DOCUMENTS: \$165.00 PER SET.

TENDER DOCUMENT FEE

Tender documents for inspection and purchase, and application forms for Expression of Interest are available at the address above. Where charges apply for tender documents, they are not refundable, cheques and credit cards (Bankcard, Mastercard and Visa) only are acceptable, payable to Department of Public Works and Services. NO CASH payments will be accepted. Documents can be Express Posted on request at an extra cost. Non attendance of mandatory site meetings will render tenders informal.

Further Information is available on the Internet (http://www.dpws.nsw.gov.au/tenders)

Government Printing Service TENDERS FOR PRINTING

TENDERS will be received up to 9.30 am on the date specified for the undermentioned printing. Envelopes containing tenders must be addressed to: Government Printer, Unit 5, Block V, 391 Park Road, Regents Park NSW 2143, and have legibly endorsed upon the face thereof the items and description of the printing for which the tender is submitted.

One week closing Monday 10th December 2001

Tender No. 24105

Tenders are invited on behalf of the Department and Training V.E.T. for binder kits. Components of the kit consist of ring binders with spine insert, 6 sheet protectors, 5 dividers printed 4 colour process, 36 sheets of text printed 1 colour black, envelopes, duplicating of disk and the assembly of all components to produce the finished product. Quantities for each component are 100,000 and 150,000. Tenderers may quote for a particular component or all components. Enquiries to Peter Sparks on phone number 9743 8777.

PRIVATE ADVERTISEMENTS

COUNCIL NOTICES

COFFS HARBOUR CITY COUNCIL

Local Government Act 1993, Section 553 Extension of Water Mains

NOTICE is given to section 553 of the Local Government Act 1993, that water mains have been extended and properties serviced are described in the accompanying Schedule. Land which is not connected thereto shall become rateable to the Water Local Rate after twenty-one (21) days from the date of this notice. Land connected before the expiration of the twenty-one (21) days shall be rated to the Local rate from the date of connection.

Coffs Harbour:

Lot 101 DP 1032807 being 28A Breakers Way as shown on plan 01/14/1S wae; Lots 1/7 DP 1033312, Lots 8/11 DP 1034750 and Lots 12/28 in proposed subdivision of Lot 12 DP 1034750 being Suffolk Close as shown on Plan 01/09/1S wae; Lot 91 DP 877969 being 21 Timbertops as shown on Plan 01/11/1S wae; Lots 1/3 DP 1033980 and Lots 44/6 in proposed subdivision Lot 1 DP 1033980 Shephards Lane as shown on Plan 01/23/1S wae; Proposed subdivision of Lots 42 DP 616401 Lot 7 DP 238625 being 251 251A Pacific Highway as shown on Plan 01/17/1S wae; 1, 1A, 5, 7 and 9 Shephards Lane as shown on Plan 2000204; New Hospital being 345 Pacific Highway as shown on Plan 01/18/1S wae; Lots 11/12 in proposed subdivision of Lot 1 DP 837095 being 100 Shephards Lane as shown on Plan 01/19/1S wae; Lot 111 DP 847079 being 8A Kratz Drive as shown on Plan 01/ 28/1S wae; Lots 3/4 DP 5865754 being Orlando Street as shown on Plan 98/21/1S wae; Units 19/36 in Five Island Drive being within Pacific Bay Resort as shown on Plan 99/35/2S wae.

Korora Bay:

Lots 1/2 in proposed subdivision of Lot 1 DP 372130 Lot 5 in DP 774491 being 42 and 44 Coachmans Close as shown on Plan 01/08/1S wae.

Boambee:

Lots 1/S in proposed subdivision of Lots 8/9 DP 832535 36 Shaws Close and Sawtell Road as shown on Plan 01/22/1S wae; Lots 73/77 DP 1033693 and proposed Lots 78/80 being Hi-Tech Drive as shown on plan 01/25/ 1S wae; Lots 601/611 in proposed subdivision of Lot 530 DP 847395 Seiben Road as shown on Plan 01/29/1S wae; Lots 15/22 DP 1035186 Annandale Court as shown on Plan 01/32/1S wae; Lots 2/5 DP 1031779 being 29, 29A, 27 and 27A Annandale Court as shown on Plan 01/13/1S wae; Lots 51/64 DP 1030905 being Sabal Drive and Royal Palm Drive and Lots 111/115 DP 1033464 and Lots 100/ 110 in proposed subdivision Lot 116 DP 1033464 as shown on Plan 00/40/1S wae; Lots 1/6, 35/37 DP 1032150 being Wave Close Lots 9/17, 38/44 DP 1032150 being Dolphin Drive, 18/34, 45/47 DP 1032150 being Platts Close as shown on Plan 00/38/1S wae.

Woolgoolga

Lots 20/24 in proposed subdivision of Lot 2 DP 6332801 as shown on Plan 98/54/1S wae; Lots 7/8 DP 1031906 being 7 Vista and 42 Newmans Road as shown on Plan

01/16/1S wae; Lots 1/5 Newmans Road, 6/7, 16, 26/27, 14, 28 McIntosh Crescent 15, 17/25 Sassafras Close, 8/13 Cedar Tree Court and proposed Lots 26/27 as shown on Plan 95/42/1S wae. [1051]

EUROBODALLA SHIRE COUNCIL

Roads Act 1993

Public Road Dedication

(Ref No. 87.6871.E and 84.1669.E)

NOTICE is hereby given that Eurobodalla Shire Council in pursuance of Section 10 of the Roads Act 1993 dedicates the following Council-owned land as public road: Lots 3 and 4 in Deposited Plan 1023141 Parish of Wagonga County of Dampier. J. F. LEVY, General Manager. [1057]

EVANS SHIRE COUNCIL

Roads Act 1993, Section 10

Dedication of Land as Public Road

IN accordance with the provisions of Part 2, Section 10 of the Roads Act 1993, Council advises that the land known as Lot 1 in DP 880369 is hereby dedicated as public road. G. T. TAYLOR, General Manager, Evans Shire Council, PO Box 703 Bathurst, NSW, 2795.

HASTINGS COUNCIL

Roads Act 1993, Section 10 Dedication of Land as a Public Road

IN accordance with the provisions of Section 10 of the Roads Act 1993, Council declares that the land described in the Schedule below is hereby dedicated as a public road. B SMITH. General Manager, Hastings Council, cnr Lord and Burrawan Streets, Port Macquarie, NSW 2444.

SCHEDULE

Lot 122 in Deposited Plan 1029942, Parish of Prospect, County of Macquarie and situate opposite 182 Rollands Plains Road, Telegraph Point. [1060]

HASTINGS COUNCIL

Roads Act 1993

Land Acquisition (Just Terms Compensation) Act 1991 Notice Of Compulsory Acquisition Of Land

THE Hastings Council declares, with the approval of Her Excellency the Governor, that the land described in the Schedule below, excluding mines and deposits of minerals within the land, is acquired by compulsory process in accordance with the provisions of the Land Acquisition (Just Terms Compensation) Act 1991 for the purposes of the Roads Act 1993. Dated at Port Macquarie this 28th day of November 2001.

SCHEDULE

Lots 1 and 2 Deposited Plan 1025159.

[1064]

HASTINGS COUNCIL

Roads Act 1993

Section 10 — Dedication of Land as Public Road THE Hastings Council hereby gives notice that pursuant to Section 10 of the Roads Act 1993, the land described in the Schedule below is dedicated as public road. Dated 7th March 2001. B. SMITH, General Manager, Hastings Council, PO Box 84, Port Macquarie, NSW 2444.

SCHEDULE

Lot 1 in Deposited Plan 1009989, Parish and County of Macquarie and situate at Bushlands Drive, Sancrox. File: 12051.

HASTINGS COUNCIL

Roads Act 1993

Section 10 — Dedication of Land as Public Road IN accordance with the provisions of Section 10 of the Roads Act 1993, Council advises that the land described in the Schedule below is hereby dedicated as a public road.

SCHEDULE

Lot 1 Deposited Plan 1025159 Parish of Queens Lake, County of Macquarie being that part of Ocean Drive at Bonny Hills generally between Graham Street and Binbilla Drive. [1066]

HASTINGS COUNCIL

Roads Act 1993

Land Acquisition (Just Terms Compensation) Act 1991 Notice Of Compulsory Acquisition Of Land

THE Hastings Council declares, with the approval of Her Excellency the Governor, that the land described in the Schedule below, excluding mines and deposits of minerals within the land, is acquired by compulsory process in accordance with the provisions of the Land Acquisition (Just Terms Compensation) Act 1991 for the purposes of the Roads Act 1993. Dated at Port Macquarie this 28th day of November 2001.

SCHEDULE

Lots 1 and 2 Deposited Plan 1025159.

[1067]

LAKE MACQUARIE CITY COUNCIL



Naming of Roads

PLEASE note that Lake Macquarie City Council, in pursuance of Section 162 of the Roads Act No. 33 1993, has resolved that the undermentioned roads in the City be named as follows:

Description

Unnamed Road at Mandalong. Commencing at the south eastern corner of Lot 1041 DP 630642 and the south western corner of Lot 105 DP 658253 heading in a northerly direction for approx. 1200 metres and terminating near the south eastern corner of Lot 51 DP 854475.

Right of Carriageway 10 metres wide at O'Donnelltown. Off O'Donnelltown Road heading in a westerly direction through Portion 96 Parish of Teralba as shown in DP 647524.

Unnamed Lane at Charlestown, shown on DP 223792 being Lots 3/7 inclusive and pathway 12 feet wide and part of Lot 2 (being that section commencing at the south western corner of Lot 26 DP 19804 and heading north to the southern boundary of Lot 3).

Private Road at Eleebana. Shown as Right of Way 12 metres wide on DP 774523 off Wyndham Way between Lots 7 and 8 DP 740506.

New Name

Maligan Lane

Holmes Lane

Retreat Lane

The Courtyard

A period of one month from the date of publication of the notice is allowed, during which time any person may lodge with Council, written objection to the alteration of names. For further information contact Margaret Cumpson on (02) 4921 0323 or Bob Holland on (02) 4921 0288.

Please note that any comments received by Council will be released upon request, without the need for an application under the Freedom of Information Act. KEN HOLT, General Manager, Lake Macquarie City Council, Box 1906, Hunter Region Mail Centre, NSW 2310. [1068]

MOSMAN COUNCIL

Notice of Auction - Sale of Land for Unpaid Rates

MOSMAN COUNCIL proposes to hold an auction at Mosman Council Civic Centre, Mosman Square, Mosman, on Friday 1 March 2002 at 10.30am pursuant to Sections 713 and 716 of the Local Government Act, 1993 for the sale of the land described below for unpaid rates:

- (i) The land marked "one foot reserve" on DP 4496 contained in the residue of Certificate of Title Volume 1595 Folio 168 in the County of Cumberland, Municipality of Mosman, Parish of Willoughby.
- (ii) That part of land marked "lane 10 feet wide" on DP 976822 adjacent to the western boundary of Lot 1 Section 1 of the plan contained in Volume 1618 Folio 190 in the County of Cumberland, Municipality of Mosman, Parish of Willoughby.

Any enquiries should be directed to Anthony Fitzpatrick on 9978 4010. [1061]

SHELLHARBOUR CITY COUNCIL

Roads Act 1993, Section 162

Naming of Public Roads

UNDER Section 162 of the Roads Act 1993, Shellharbour City Council has named the following roads:

Location

Stage 2 of a Residential Subdivision in Lot 4100, DP 1021967, Terry Street, Albion Park

Name

Mortlock Drive Wolfgang Road Bendora Street Danjera Street Goonyella Street Piparwar Place Ashton Close Clermont Crescent Yulara Drive Ulan Place

Authorised by resolution of the Council on 28 November 2000. BRIAN A. WEIR, General Manager, Shellharbour City Council, PO Box 155, Shellharbour Square, Shellharbour City Centre, NSW 2529. [1058]

SHELLHARBOUR CITY COUNCIL

Roads Act 1993, Section 162

Naming of Public Roads

UNDER Section 162 of the Roads Act 1993, Shellharbour City Council has named the following roads:

Location

New Roads in the Commercial Area of Shellharbour City Centre

Name

Minga Avenue Memorial Drive

Authorised by resolution of the Council on 4 September 2001. BRIAN A. WEIR, General Manager, Shellharbour City Council, PO Box 155, Shellharbour Square, Shellharbour City Centre, NSW 2529. [1062]

ESTATE NOTICES

NOTICE of intended distribution of estate.—Any person having any claim upon the estate of ROBERT CURRIE, late of 1/22 Roma Avenue, Kensington, in the State of New South Wales, who died on 22nd August, 2001, must send particulars of his claim to the executora Paulette Irene Major and Glen Joseph Currie, c.o. Simpson & Co., Solicitors, 103A Anzac Parade, Kensington, within one (1) calendar month from publication of this notice. After that time the executora may distribute the assets of the estate having regard only to the claims of which at the time of distribution they have notice. Probate was granted in New South Wales on 19th October, 2001. SIMPSON & CO., Solicitors, 103A Anzac Parade, Kensington, NSW 1465, Tel.: (02) 9662 4381.

NOTICE of intended distribution of estate.—Any person having any claim upon the estate of ALFRED STANLEY ROBINSON, late of Mountainview Retreat Retirement Village, 22/9 Stonelea Court Round Corner, Dural, in the State of New South Wales, who died on 14th April, 2001,

must send particulars of his claim to the executor, c.o. John S. Fordham, Solicitor, 12 Station Street, West Ryde, within one (1) calendar month from publication of this notice. After that time the executor may distribute the assets of the estate having regard only to the claims of which at the time of distribution he has notice. Probate was granted in New South Wales on 13th November, 2001. JOHN S. FORDHAM, Solicitor, 12 Station Street, West Ryde, NSW 2114 (DX 27551 West Ryde), Tel.: (02) 9858 1533.

NOTICE of intended distribution of estate.—Any person having any claim upon the estate of JANET STUART LILLIS, late of Surry Hills, in the State of New South Wales, retired nurse, who died on 31st July, 2001, must send particulars of their claim to the administrator, Jefferson Richard Lillis, c.o. Makinson & d'Apice, Solicitors, Level 18, 68 Pitt Street, Sydney, within one (1) calendar month from publication of this notice. After that time the administrator may distribute the assets of the estate having regard only to the claims of which at the time of distribution he has notice. Probate was granted in New South Wales on 7th November, 2001. MAKINSON & D'APICE, Solicitors, Level 18, 68 Pitt Street, Sydney, NSW 2000 (DX 296 Sydney), Tel.: (02) 9233 7788. [1054]

NOTICE of intended distribution of estate.—Any person having any claim upon the estate of OLIVE MAY FOSS, late of Hunters Hill, in the State of New South Wales, who died on 13th September, 2001, must send particulars of his claim to the administrator, c.o. Mercuri & Co., Solicitors, Suite 1, 191 First Avenue, Five Dock, within one (1) calendar month from publication of this notice. After that time the administrator may distribute the assets of the estate having regard only to the claims of which at the time of distribution he has notice. Letter of administration was granted in New South Wales on 15th November, 2001. MERCURI & CO., Solicitors, Suite 1, 191 First Avenue, Five Dock, NSW 2046 (DX 21014 Drummoyne), Tel.: (02) 9712 5700.

NOTICE of intended distribution of estate.—Any person having any claim upon the estate of TINA MARIE HUGHES, late of 109 Waterworth Drive, Narellan Vale, in the State of New South Wales, home duties, who died on or about 12th November, 2000, must send particulars of his claim to the administrator, Stephen Anthony Hughes, c.o. Denis M. Anderson, Solicitor, 10 Regent Street, Kogarah, within one (1) calendar month from publication of this notice. After that time the administrator may distribute the assets of the estate having regard only to the claims of which at the time of distribution he has notice. Letter of administration was granted in New South Wales on 15th November, 2001. DENIS M. ANDERSON, Solicitor, 10 Regent Street, Kogarah, NSW 2217, Tel.: (02) 9587 0440.

COMPANY NOTICES

NOTICE of final meeting of members pursuant to Section 509.—D. K. ENTERPRISES PTY LIMITED (In liquidation).—Notice is hereby given that pursuant to section 509 of Corporations Law, the final meeting of members of the abovenamed company will be held at offices of the Liquidator, 154 Elizabeth Street, Sydney, NSW 2000 on 14 January, 2002 at 9.00 a.m. for the purpose of having laid before it by the Liquidator an account showing how the winding up has been conducted and the property of the Company was disposed. COLIN J. WILSON, FCA, Liquidator, Wilson Porter Services Proprietary, Chartered Accountants, Level 2, 154 Elizabeth Street, Sydney, NSW 2000.