

OF THE STATE OF NEW SOUTH WALES

Number 46 Friday, 2 March 2001

Published under authority by the Government Printing Service

LEGISLATION

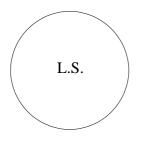
Proclamations

Marine Parks Amendment Act 2000 No 113—Proclamation

GORDON SAMUELS, Governor

I, the Honourable Gordon Samuels AC, CVO, Governor of the State of New South Wales, with the advice of the Executive Council, and in pursuance of section 2 of the *Marine Parks Amendment Act 2000*, do, by this my Proclamation, appoint 1 March 2001 as the day on which that Act commences.

Signed and sealed at Sydney, this 27th day of February 2001.



By His Excellency's Command,

BOB DEBUS, The Hon EDWARD OBEID, M.P. M.L.C. Minister for the Environment, and Minister for Fisheries

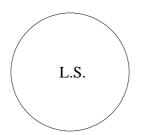
GOD SAVE THE QUEEN!

Roman Catholic Church Communities' Lands Act 1942 No 23—Proclamation

GORDON SAMUELS, Governor

I, the Honourable Gordon Samuels AC, CVO, Governor of the State of New South Wales, with the advice of the Executive Council, and in pursuance of section 2 (2) of the *Roman Catholic Church Communities' Lands Act 1942*, do, by this my Proclamation, add the canonical name of "Congregation of St. Michael the Archangel" to column 1 of the Second Schedule to that Act, and add to column 2 of that Schedule opposite that name the corporate name "The Trustees of the Congregation of St. Michael the Archangel".

Signed and sealed at Sydney, this 27th day of February 2001.



By His Excellency's Command,

BOB DEBUS, M.P., Attorney General

GOD SAVE THE QUEEN!

Explanatory note

The Second Schedule to the *Roman Catholic Church Communities' Lands Act 1942* contains canonical and corporate names of certain Roman Catholic orders, congregations, communities, associations and societies. By virtue of being listed in that Schedule, each such organisation is a *community* as defined in the Act, and by virtue of the Act, the trustees for the community become a body corporate and acquire the powers conferred by the Act in relation to property held by them.

This proclamation adds the Congregation of St. Michael the Archangel and the corporate name of the trustees of that organisation to the Second Schedule to the Act.

p01-023-p02.842

Regulations

Compensation Court Regulation 2001

under the

Compensation Court Act 1984

His Excellency the Governor, with the advice of the Executive Council, has made the following Regulation under the *Compensation Court Act 1984*.

BOB DEBUS, M.P., Attorney General

Explanatory note

The object of this Regulation is to fix certain fees in respect of the business of the Compensation Court.

This Regulation is made under the *Compensation Court Act 1984*, including section 47 (the general regulation-making power).

r00-229-p01.842 Page 1

Clause 1 Compensation Court Regulation 2001

Compensation Court Regulation 2001

1 Name of Regulation

This Regulation is the Compensation Court Regulation 2001.

2 Notes

The explanatory note does not form part of this Regulation.

3 Court fees

- (1) The fees to be taken in the Compensation Court in respect of the matters set out in Schedule 1 are the fees specified in that Schedule.
- (2) A fee charged under this Regulation for any service is payable to the registrar of the Compensation Court:
 - (a) by the person at whose request the service is rendered, and
 - (b) when the service is rendered.

(3) However, the registrar:

- (a) may require any fee for the service to be paid before the service is rendered, or
- (b) may, by order in writing, direct that the whole or any part of the fee be postponed, waived or remitted subject to such conditions (if any) as the registrar thinks fit to impose.

Compensation Court Regulation 2001

Fees Schedule 1

Schedule 1 Fees

(Clause 3) \$ For each copy of the transcript of any proceedings: (a) for each page, where the matter being transcribed is under 3 months old 6.70 (minimum fee for 1 to 8 pages 58.00) (b) for each page, where the matter being transcribed is 3 months old or older 7.70 (minimum fee for 1 to 8 pages 68.00) (c) for each diskette also supplied (in addition to fee under 5.00 2 Where leave is given, supply of duplicate tape recording of 25.70 Supply of videotape of video link evidence, for each tape . . 20.50 4 Sending or receiving a document by facsimile machine, for 1.00 each page 4.00) (minimum fee

Marine Parks Amendment Regulation 2001

under the

Marine Parks Act 1997

His Excellency the Governor, with the advice of the Executive Council, has made the following Regulation under the *Marine Parks Act 1997*.

BOB DEBUS, M.P. The Hon EDWARD OBEID, M.L.C.

Minister for the Environment, and Minister for Fisheries

Explanatory note

The object of this Regulation is to amend the *Marine Parks Regulation 1999* so as to make provision with respect to:

- (a) the nomination of members of the Marine Parks Advisory Council to represent the interests of marine conservation, and
- (b) the saving of the positions of those members of the Marine Parks Advisory Council who are affected by the amendments to section 32 of the *Marine Parks Act 1997* to be made by the *Marine Parks Amendment Act 2000*.

This Regulation also repeals Division 2 of Part 3 of the *Marine Parks Regulation 1999*. Those provisions are to be superseded by Division 3 of Part 3 of the *Marine Parks Act 1997*.

This Regulation is made under the *Marine Parks Act 1997*, including section 48 (the general power to make regulations), section 32 (the establishment of the Marine Parks Advisory Council) and clause 1 of Schedule 3 (the power to make regulations of a savings or transitional nature).

r01-043-p01.818 Page 1

Clause 1

Marine Parks Amendment Regulation 2001

Marine Parks Amendment Regulation 2001

1 Name of Regulation

This Regulation is the Marine Parks Amendment Regulation 2001.

2 Commencement

This Regulation commences on 1 March 2001.

3 Amendment of Marine Parks Regulation 1999

The Marine Parks Regulation 1999 is amended as set out in Schedule 1.

4 Notes

The explanatory note does not form part of this Regulation.

Marine Parks Amendment Regulation 2001

Amendments Schedule 1

Schedule 1 Amendments

(Clause 3)

[1] Part 3, Division 2

Omit the Division.

[2] Clause 40

Omit the clause. Insert instead:

40 Marine Parks Advisory Council members (marine conservation interests)

- (1) For the purposes of section 32 (2) (b) of the Act, the Nature Conservation Council (the *NCC*) is the peak group or body to represent the interests of marine conservation.
- (2) If a vacancy arises in the office of the member of the Marine Parks Advisory Council appointed on the nomination of the NCC (the *NCC member*), the relevant Ministers must call on the NCC to nominate (within such period as the relevant Ministers may specify) at least 2 candidates from whom a new NCC member is to be appointed.
- (3) The relevant Ministers are to appoint, as the new NCC member, whichever of the candidates nominated by the NCC the relevant Ministers consider most suitable for appointment as the NCC member.

(4) If the NCC:

- (a) fails to nominate candidates when called on to do so by the relevant Ministers, or
- (b) fails to nominate a candidate who the relevant Ministers consider suitable for appointment as the NCC member,

the relevant Ministers may call on some other group or body to nominate candidates (an *alternative peak group*) and, in that event, the alternative peak group is taken to be the peak group or body to represent the interests of marine conservation for the purposes of section 32 (2) (b) of the Act.

Marine Parks Amendment Regulation 2001

Schedule 1

Amendments

- (5) Subclauses (3) and (4) apply in relation to an alternative peak group in the same way as they apply in relation to the NCC.
- (6) The amendments to section 32 of the Act made by the *Marine Parks Amendment Act 2000* do not affect the positions held by the members of the Marine Parks Advisory Council immediately before that commencement, and those members continue to hold office (subject to the other provisions of the Act) until the end of the terms for which they were appointed.

Orders

First State Superannuation (Coleambally Irrigation Corporation) Order 2001

under the

First State Superannuation Act 1992

GORDON SAMUELS, Governor

I, the Honourable Gordon Samuels AC, CVO, Governor of the State of New South Wales, with the advice of the Executive Council, and in pursuance of section 7 of the *First State Superannuation Act 1992*, make the following Order.

Signed at Sydney, this 21st day of February 2001.

By His Excellency's Command,

JOHN DELLA BOSCA, M.L.C., Special Minister of State

Explanatory note

Coleambally Irrigation Corporation is an authority listed in Schedule 1 to the *First State Superannuation Act 1992* and is accordingly an employer under that Act.

Coleambally Irrigation Co-operative Limited is the current successor to Coleambally Irrigation Corporation and was privatised effective 9 June 2000 in a Government privatisation initiative.

The object of this Order is to remove the name of Coleambally Irrigation Corporation (now named Coleambally Irrigation Co-operative Limited) from Schedule 1 as a consequence of that Government privatisation initiative.

p00-255-p01.822 Page 1

Clause 1

First State Superannuation (Coleambally Irrigation Corporation) Order 2001

First State Superannuation (Coleambally Irrigation Corporation) Order 2001

1 Name of Order

This Order is the *First State Superannuation (Coleambally Irrigation Corporation) Order* 2001.

2 Commencement

This Order is taken to have commenced on 9 June 2000.

3 Amendment of First State Superannuation Act 1992 No 100

Omit "Coleambally Irrigation Corporation" from Part 1 of Schedule 1 to the *First State Superannuation Act 1992*.

4 Notes

The explanatory note in this Order does not form part of this Order.

State Authorities Non-contributory Superannuation (Coleambally Irrigation Corporation) Order 2001

under the

State Authorities Non-contributory Superannuation Act 1987

GORDON SAMUELS, Governor

I, the Honourable Gordon Samuels AC, CVO, Governor of the State of New South Wales, with the advice of the Executive Council, and in pursuance of section 27 of the *State Authorities Non-contributory Superannuation Act 1987*, make the following Order.

Signed at Sydney, this 21st day of February 2001.

By His Excellency's Command,

JOHN DELLA BOSCA, M.L.C., Special Minister of State

Explanatory note

Coleambally Irrigation Corporation is an authority listed in Schedule 1 to the *State Authorities Non-contributory Superannuation Act 1987* and is accordingly an employer under that Act.

Coleambally Irrigation Co-operative Limited is the current successor to Coleambally Irrigation Corporation and was privatised effective 9 June 2000 in a Government privatisation initiative.

The object of this Order is to remove the name of Coleambally Irrigation Corporation (now named Coleambally Irrigation Co-operative Limited) from Schedule 1 as a consequence of that Government privatisation initiative.

p00-254-p01.822 Page 1

Clause 1

State Authorities Non-contributory Superannuation (Coleambally Irrigation Corporation) Order 2001

State Authorities Non-contributory Superannuation (Coleambally Irrigation Corporation) Order 2001

1 Name of Order

This Order is the *State Authorities Non-contributory Superannuation* (Coleambally Irrigation Corporation) Order 2001.

2 Commencement

This Order is taken to have commenced on 9 June 2000.

3 Amendment of State Authorities Non-contributory Superannuation Act 1987 No 212

Omit "Coleambally Irrigation Corporation" from Part 1 of Schedule 1 to the *State Authorities Non-contributory Superannuation Act 1987*.

4 Notes

The explanatory note in this Order does not form part of this Order.

State Authorities Superannuation (Coleambally Irrigation Corporation) Order 2001

under the

State Authorities Superannuation Act 1987

GORDON SAMUELS, Governor

I, the Honourable Gordon Samuels AC, CVO, Governor of the State of New South Wales, with the advice of the Executive Council, and in pursuance of section 46AA of the *State Authorities Superannuation Act 1987*, make the following Order.

Signed at Sydney, this 21st day of February 2001.

By His Excellency's Command,

JOHN DELLA BOSCA, M.L.C., Special Minister of State

Explanatory note

Coleambally Irrigation Corporation is an authority listed in Schedule 1 to the *State Authorities Superannuation Act 1987* and is accordingly an employer under that Act.

Coleambally Irrigation Co-operative Limited is the current successor to Coleambally Irrigation Corporation and was privatised effective 9 June 2000 in a Government privatisation initiative.

The object of this Order is to remove the name of Coleambally Irrigation Corporation (now named Coleambally Irrigation Co-operative Limited) from Schedule 1 as a consequence of that Government privatisation initiative.

p00-253-p01.822 Page 1

Clause 1

State Authorities Superannuation (Coleambally Irrigation Corporation) Order 2001

State Authorities Superannuation (Coleambally Irrigation Corporation) Order 2001

1 Name of Order

This Order is the *State Authorities Superannuation (Coleambally Irrigation Corporation) Order 2001.*

2 Commencement

This Order is taken to have commenced on 9 June 2000.

3 Amendment of State Authorities Superannuation Act 1987 No 211

Omit "Coleambally Irrigation Corporation" from Part 1 of Schedule 1 to the *State Authorities Superannuation Act 1987*.

4 Notes

The explanatory note in this Order does not form part of this Order.

Superannuation (Coleambally Irrigation Corporation) Order 2001

under the

Superannuation Act 1916

GORDON SAMUELS, Governor

I, the Honourable Gordon Samuels AC, CVO, Governor of the State of New South Wales, with the advice of the Executive Council, and in pursuance of section 62 of the *Superannuation Act 1916*, make the following Order.

Signed at Sydney, this 21st day of February 2001.

By His Excellency's Command,

JOHN DELLA BOSCA, M.L.C., Special Minister of State

Explanatory note

Coleambally Irrigation Corporation is an authority listed in Schedule 3 to the *Superannuation Act 1916* and is accordingly an employer under that Act.

Coleambally Irrigation Co-operative Limited is the current successor to Coleambally Irrigation Corporation and was privatised effective 9 June 2000 in a Government privatisation initiative.

The object of this Order is to remove the name of Coleambally Irrigation Corporation (now named Coleambally Irrigation Co-operative Limited) from Schedule 3 as a consequence of that Government privatisation initiative.

p01-026-p01.806 Page 1

Clause 1

Superannuation (Coleambally Irrigation Corporation) Order 2001

Superannuation (Coleambally Irrigation Corporation) Order 2001

1 Name of Order

This Order is the Superannuation (Coleambally Irrigation Corporation) Order 2001.

2 Commencement

This Order is taken to have commenced on 9 June 2000.

3 Amendment of Superannuation Act 1916 No 28

Omit "Coleambally Irrigation Corporation" from Part 1 of Schedule 3 to the *Superannuation Act 1916*.

4 Notes

The explanatory note in this Order does not form part of this Order.

OFFICIAL NOTICES

Appointments

CONSTITUTION ACT 1902

Ministerial Arrangements During The Absence From The State Of The Minister For Agriculture, And Minister For Land And Water Conservation

PURSUANT to section 36 of the Constitution Act 1902, His Excellency the Governor, with the advice of the Executive Council, has authorised the Honourable J. R. Face, M.P., Minister for Gaming and Racing, to act for and on behalf of the Minister for Agriculture and Minister for Land and Water Conservation from 21 February 2001 with a view to him performing the duties of the Honourable R. S. Amery, M.P., during his absence from the State.

BOB CARR, Premier

The Cabinet Office, Sydney 21 February 2001

MINES RESCUE ACT 1994

Appointment of Director

Mines Rescue Board

HIS Excellency the Honourable Gordon Samuels, A.C., C.V.O., Governor of New South Wales, with the advice of the Executive Council pursuant to the provisions of section 10 (3) of the Mines Rescue Act 1994, has appointed Bruce ALLAN as a Director of the Mines Rescue Board from 7 February 2001 to 30 June 2001, both dates inclusive.

EDWARD OBEID, O.A.M., M.L.C., Minister for Mineral Resources and Minister for Fisheries

MURRAY VALLEY (NSW) WINE GRAPE INDUSTRY DEVELOPMENT COMMITTEE

Appointment

I, RICHARD AMERY, M.P., Minister for Agriculture and Minister for Land and Water Conservation, advise that, on 21 November 2000, William Barry COCK and Gary Harold THOMAS were declared elected unopposed as members of the Murray Valley (NSW) Wine Grape Industry Development Committee. Thereby, they are appointed members of the Committee pursuant to Clause 10 (a) of the Agricultural Industry Services (Murray Valley (NSW) Wine Grape Industry Development Committee) Regulation 1999 and will hold office for the three-year term commencing on 22 November 2000 and ending on 21 November 2003.

RICHARD AMERY, M.P., Minister For Agriculture, Minister for Land and Water Conservation

NON-INDIGENOUS ANIMALS ACT 1987

Notification

Members of the Non-Indigenous Animals Advisory Committee

I, RICHARD AMERY, Minister for Agriculture, pursuant to the provisions of the Non-Indigenous Animals Act 1987 appoint the following persons as members of the Non-Indigenous Animals Advisory Committee for the remainder of the current three year term which commenced on 1 November 1998:

Eric Owen DAVIS, pursuant to section 7 (4) (a), and pursuant to section 7 (6) as Chairperson;

Sandra INGLEBY, pursuant to section 7 (4) (d); and Edward Ben BYERS, pursuant to section 7 (4) (j).

RICHARD AMERY, M.P., Minister for Agriculture, Minister for Land and Water Conservation

NSW Agriculture Sydney, 6th day of February 2001

NSW Agriculture

BANANA INDUSTRY ACT 1987

Notification of the Election of Regional Members of the Banana Industry Committee

I, RICHARD AMERY, Minister for Agriculture and Minister for Land and Water Conservation, hereby advise details of the recent election to fill two scheduled vacancies for regional members of the Banana Industry Committee which is constituted under the Banana Industry Act 1987.

The two retiring members, Mr Gary McCudden representing the Nambucca Region and Mr Wayne McFie representing the Tweed Region, have both been re-elected. They will have a term of office for a further three years ending on 29 September 2003.

RICHARD AMERY, M.P., Minister for Agriculture, Minister for Land and Water Conservation

Dated 6 February 2001

STOCK DISEASES ACT 1923

Notification No. 1623

Revocation of "Glenwood" Footrot Quarantine Area – Rye Park

I, RICHARD AMERY, M.P., Minister for Agriculture, pursuant to section 3 (2) (a) of the Stock Diseases Act 1923, revoke Stock Diseases Notification No. 1569 published in *Government Gazette* No. 62 of 26 May 2000.

RICHARD AMERY, M.P., Minister for Agriculture, Minister for Land and Water Conservation

STOCK DISEASES ACT 1923

Notification No. 1621

"Trelore" Quarantine Area – Palmers Oakey

I, RICHARD AMERY, M.P., Minister for Agriculture, pursuant to section 10 of the Stock Diseases Act 1923 ('the Act'), declare the lands described in the Schedule to be a quarantine area on account of the presence or suspected presence of Johne's disease.

Note: It is an offence under section 20C (1) (c) of the Act to move any stock or cause or permit any stock to be moved into or out of a quarantine area, unless they are moved in accordance with a permit under section 7 (6) or an order under section 8 (1) (b) or when all of the conditions set out in section 20C (3) are satisfied.

The course of action to be taken by the owner or occupier of the land in the quarantine area or the owner or person in charge of the stock in the quarantine area shall be as ordered by an inspector.

Dated this 20th day of February 2001.

RICHARD AMERY, M.P., Minister for Agriculture, Minister for Land and Water Conservation

SCHEDULE

Owner: Robinson Carl COSGROVE,

Mary Annabell COSGROVE and

Maryanne COSGROVE

County: Roxburgh

Parish: Stewart

Land: Lots 19, 30, 31, 40, 41, 54 and 55 in DP 755791

Permissive Occupancy 80/2 Bathurst

Parish: Turon

Land: Lot 2 in DP 372135, Lot 17, and Part Lot 46

in DP 755795 shown in Certificate of Title

Volume 6338 Folio 218

Road Permit 16/8

Parish: Dulabree

Land: Lot 1 in DP 372134

Department of Land and Water Conservation

Land Conservation

GOULBURN OFFICE

Department of Land and Water Conservation 159 Auburn Street (PO Box 748), Goulburn, NSW 2580 Phone: (02) 4828 6725 Fax: (02) 4828 6730

COLUMN 1

APPOINTMENT OF MEMBERS OF LOCAL LAND BOARDS

IN pursuance of the provisions of the Crown Lands Act 1989, the persons specified in Column 1 have been appointed as Members of the Local Land Board for the Land Districts particularised in Column 2 for a term commencing on 1 January 2001 and expiring on 30 June 2001.

RICHARD AMERY, M.P., Minister for Land and Water Conservation and Minister for Agriculture

Members Appointed

Column 1 Column 2 Bombala Charles Tony GARNOCK George Henry COTTERILL Bombala John William BUNN Braidwood Peter Jeremy CAMPBELL-DAVYS Braidwood **Greg RUSSELL** Cooma Oliver Pierce CAMPBELL Crookwell Charles Wayne O'BRIEN Crookwell Keith Grenfell SIMPSON Goulburn Noel Raymond LAWTON Goulburn Thomas Kelly HEFFERNAN Gunning Kevin John TULLY Gunning Nicholas GOODALL Moss Vale Thomas Lancelot LEWIS Moss Vale Andrew William DOUGLAS Queanbeyan Kenneth John HARDY Queanbeyan Michael GROGAN Yass Edward Bernard McREYNOLDS Yass John Frederick WALKER Young

DISSOLUTION OF RESERVE TRUST

PURSUANT to section 92 (3) of the Crown Lands Act 1989, the Reserve Trust specified in Column 1 of the Schedule hereunder, which was established in respect of the Reserves Specified opposite thereto in Column 2 of the Schedule, is dissolved.

RICHARD AMERY, M.P., Minister for Agriculture and Minister for Land and Water Conservation

SCHEDULE 1

COLUMN 1

COLUMN 2

Goodradigbee and Goobarragandra Reserves Trust Reserve No.: 60618 (Bridge Reserve).

Public Purpose: Public recreation.

Notified: 27 July 1928. Locality: Wee Jasper.

COLUMN 2

Reserve No.: 87128 (Wild Caves

Reserve).

Public Purpose: Preservation of

Caves.

Notified: 3 April 1969. Locality: Wee Jasper.

Reserve No.: 90969 (Careys

Caves Reserve).

Public Purpose: Preservation of

Caves.

Notified: 18 November 1977. Locality: Wee Jasper.

Reserve No.: 130005 (Careys

Reserve).

Public Purpose: Public recreation. Notified: 12 December 1986. Locality: Wee Jasper.

Reserve No.: 130006 (Wee Jasper

Village Reserve).

Public Purpose: Public recreation. Notified: 12 December 1986.

Locality: Wee Jasper.

Reserve No.: 130007 (Billy Grace

Reserve).

Public Purpose: Public recreation. Notified: 12 December 1986. Locality: Wee Jasper.

Locamy: wee Jasper.

Reserve No.: 130008 (Fitzpatrick

Trackhead Reserve).

Public Purpose: Public recreation. Notified: 12 December 1986. Locality: Wee Jasper.

Reserve No.: 130009 (Swinging

Bridge Reserve).

Public Purpose: Public recreation. Notified: 12 December 1986. Locality: Wee Jasper.

Reserve No.: 130010 (Micalong

Creek Reserve).

Public Purpose: Public recreation. Notified: 12 December 1986.

Locality: Wee Jasper.

Reserve No.: 130064 (Captain's

Reserve).

Public Purpose: Public recreation.

Notified: 14 May 1993. Locality: Near Yass.

Reserve No.: 220011 (Thomas Boyd Trackhead Reserve). Public Purpose: Public recreation.

Notified: 20 March 1987. Locality: Goobarragandra.

COLUMN 1

COLUMN 2

Reserve No.: 220065 (unnamed). Public Purpose: Access and

public recreation.

Notified: 6 September 1996. Locality: Goobarragandra River.

Reserve No.: 700048 (Grahams Reserve).

Public Purpose: Environmental

protection.

Notified: 10 October 1997. Locality: Little River. File No.: GB90 R 31/4.

ESTABLISHMENT OF RESERVE TRUST

PURSUANT to section 92 (1) of the Crown Lands Act 1989, the Reserve Trust specified in Column 1 of the Schedule hereunder is established under the name stated in that Column and is appointed as Trustee of the Reserves specified opposite thereto in Column 2 of the Schedule.

RICHARD AMERY, M.P., Minister for Agriculture and Minister for Land and Water Conservation

SCHEDULE

COLUMN 1

Wee Jasper Reserves Trust.

COLUMN 2

Reserve No.: 60618 (Bridge

Reserve).

Public Purpose: Public recreation.

Notified: 27 July 1928. Locality: Wee Jasper.

Reserve No.: 87128 (Wild Caves

Reserve).

Public Purpose: Preservation of

Caves.

Notified: 3 April 1969. Locality: Wee Jasper.

Reserve No.: 90969 (Careys

Caves Reserve).

Public Purpose: Preservation of

Caves.

Notified: 18 November 1977.

Locality: Wee Jasper.

Reserve No.: 130005 (Careys

Reserve).

Public Purpose: Public recreation. Notified: 12 December 1986.

Locality: Wee Jasper.

Reserve No.: 130006 (Wee Jasper

Village Reserve).

Public Purpose: Public recreation.

Notified: 12 December 1986.

Locality: Wee Jasper.

Reserve No.: 130007 (Billy Grace

Reserve).

Public Purpose: Public recreation. Notified: 12 December 1986.

Locality: Wee Jasper.

Reserve No.: 130008 (Fitzpatrick

Trackhead Reserve).

Public Purpose: Public recreation. Notified: 12 December 1986.

Locality: Wee Jasper.

COLUMN 1

COLUMN 2

Reserve No.: 130009 (Swinging

Bridge Reserve).

Public Purpose: Public recreation. Notified: 12 December 1986. Locality: Wee Jasper.

Reserve No.: 130010 (Micalong

Creek Reserve).

Public Purpose: Public recreation. Notified: 12 December 1986.

Locality: Wee Jasper.

Reserve No.: 130064 (Captain's

Reserve).

Public Purpose: Public recreation.

Notified: 14 May 1993. Locality: Near Yass. File No.: GB90 R 31/4.

APPOINTMENT OF TRUST BOARD MEMBERS

PURSUANT to section 93 of the Crown Lands Act 1989, the persons whose names are specified in Column 1 of the Schedule hereunder are appointed, for the terms of office specified in that Column, as members of the Trust Board for the Reserve Trust specified opposite thereto in Column 2, which has been established and appointed as Trustee of the Reserves referred to opposite thereto in Column 3 of the Schedule.

RICHARD AMERY, M.P., Minister for Agriculture and Minister for Land and Water Conservation

SCHEDULE

COLUMN1 COLUMN2

June Patricia Wee Jasper FIELD, Reserves Trust.

Kay JEFFERY, Stephen John MERCHANT, Robert Francis

SMALL, Helen SPACKMAN. The person holding

the position of
Queanbeyan District
National Parks &

Wildlife Service Officer as an ex-officio member.

COLUMN 3

Reserve No.: 60618 (Bridge Reserve). Public Purpose: Public

recreation.

Notified: 27 July 1928. Locality: Wee Jasper.

Reserve No.: 87128 (Wild Caves Reserve).
Public Purpose:
Preservation of Caves.
Notified: 3 April 1969.
Locality: Wee Jasper.

Reserve No.: 90969 (Careys Caves Reserve). Public Purpose: Preservation of Caves. Notified: 18 November

1977.

Locality: Wee Jasper.

Reserve No.: 130005 (Careys Reserve). Public Purpose: Public

recreation.

Notified: 12 December

986.

Locality: Wee Jasper.

COLUMN 1 COLUMN 2

COLUMN 1

COLUMN 2 COLUMN 3

Reserve No.: 130006 (Wee Jasper Village Reserve). Public Purpose: Public

recreation.

COLUMN 3

Notified: 12 December

1986.

Locality: Wee Jasper. Reserve No.: 130007 (Billy Grace Reserve). Public Purpose: Public

recreation.

Notified: 12 December

1986.

Locality: Wee Jasper. Reserve No.: 130008 (Fitzpatrick Trackhead

Reserve).

Public Purpose: Public

recreation.

Notified: 12 December

1986.

Locality: Wee Jasper.

Reserve No.: 130009 (Swinging Bridge Reserve).

Public Purpose: Public

recreation.

Notified: 12 December

1986.

Locality: Wee Jasper. Reserve No.: 130010 (Micalong Creek Reserve). Public Purpose: Public

recreation.

Notified: 12 December

1986.

Locality: Wee Jasper. Reserve No.: 130064 (Captain's Reserve). Public Purpose: Public

recreation.

Notified: 14 May 1993. Locality: Near Yass. File No.: GB90 R 31/4.

GRAFTON OFFICE

Department of Land and Water Conservation 76 Victoria Street (Locked Bag 10), Grafton, NSW 2460 Phone: (02) 6640 2000 Fax: (02) 6640 2035

NOTIFICATION OF CLOSING OF ROAD

IN pursuance of the provisions of the Roads Act 1993, the road hereunder described is closed and the land comprised therein ceases to be a public road and the rights of passage and access that previously existed in relation to the road are extinguished.

RICHARD AMERY, M.P., Minister for Agriculture Minister for Land and Water Conservation

Description

Land District – Murwillumbah; Shire – Byron Parish – Tooland; County – Rous

Road closed: Lot 1, DP 1022843 at Main Arm

File No: GF98 H 238

Note: On closing, the land within the former Crown public road remains vested in the State of New South Wales as Crown land.

GRIFFITH OFFICE

Department of Land and Water Conservation 2nd Floor, Griffith City Plaza,

120–130 Banna Avenue (PO Box 1030), Griffith, NSW 2680

Phone: (02) 6962 7522 Fax: (02) 6962 5670

NOTIFICATION OF CLOSING OF PUBLIC ROAD

IN pursuance of the provisions of the Roads Act 1993, the road hereunder described is closed and the land comprised therein ceases to be a public road and the rights of passage and access that previously existed in relation to the road are extinguished.

RICHARD AMERY, M.P., Minister for Agriculture and Minister for Land and Water Conservation

Description

Land District — Coleambally; Shire — Murrumbidgee.

Road closed: Lot 1, DP 879803 at Coleambally, Parish of Argoon, County of Boyd (not being land under the Real Property Act). File No.: GH98 H 76.

Note: On closing, the land within Lot 1 remains vested in Council as operational land for the purposes of the Local Government Act 1993. Council's reference: R5.

MAITLAND OFFICE

Department of Land and Water Conservation Cnr Newcastle Road and Banks Street (PO Box 6), East Maitland, NSW 2323

Phone: (02) 4934 2280 Fax: (02) 4934 2252

ADDITION TO RESERVED CROWN LAND

PURSUANT to section 88 of the Crown Lands Act 1989, the Crown land specified in Column 1 of the Schedule hereunder is added to the reserved land specified opposite thereto in Column 2 of the Schedule.

> RICHARD AMERY, M.P., Minister for Land and Water Conservation and Minister for Agriculture

SCHEDULE 1

COLUMN 1

Land District: Newcastle Local Government Area: Port Stephens Council Parish: Tomaree County: Gloucester Lot 513, Sec. *, DP No. 728984, Area: 554.6 m²

COLUMN 2

Reserve No. 91548 Public purpose: Public recreation Notified: 31 August 1979 Lot 529, Sec. *, DP No. 822120

Parish Tomaree, County

Gloucester

Lot 530, Sec. *, DP No. 822120

Parish Tomaree, County

Gloucester

Lot 532, Sec. *, DP No. 822120 Parish Tomaree, County

Gloucester

Lot 535, Sec. *, DP No. 822120

Parish Tomaree, County

Gloucester

New Area: 9.4086 hectares.

File Reference: MD 99 R 47

APPOINTMENT OF MEMBER OF LOCAL LAND **BOARDS**

IN pursuance of the provisions of the Crown Lands Act 1989, the undermentioned persons have been appointed as members of the local land board for the land districts particularised hereunder for a term expiring 30 June 2001.

File No.: MD81 A 61.

RICHARD AMERY, M.P., Minister for Agriculture and Minister for Land and Water Conservation

Gosford Land District

Albert Sydney James HUNTER

Maitland Land District

Gavin Carmichael RALSTON and John William **RADNIDGE**

Muswellbrook Land District

Keiran Vaughan COFFEY and Peter Blaxland Douglas WALKER

Newcastle Land District

William John Kevin KING and Frank RIGBY

NOWRA OFFICE

Department of Land and Water Conservation 64 North Street (PO Box 309), Nowra, NSW 2541 Phone: (02) 4423 0122 Fax: (02) 4423 3011

NOTIFICATION OF CLOSING OF ROAD

IN pursuance of the provisions of the Roads Act 1993, the road hereunder specified is closed and the road ceases to be public road and the rights of passage and access that previously existed in relation to the road are extinguished.

Land District - Bega; LGA - Bega Valley

Lot 1, DP 1022851 at Black Range, Parish Kameruka and County Auckland (not being land under the Real Property Act). NA00 H 189.

Note: On closing, the land remains vested in the Crown as Crown land.

SYDNEY METROPOLITAN OFFICE

Department of Land and Water Conservation 2-10 Wentworth Street (PO Box 3935), Parramatta, NSW 2124 Phone: (02) 9895 7503 Fax: (02) 9895 6227

ERRATUM

IN the notification appearing in the *Government Gazette* of the 23 February 2001, Folio 923, under the heading of "PROPOSED REVOCATION OF DEDICATION OF CROWN LAND FOR A PUBLIC PURPOSE" is cancelled and the notification hereunder is inserted in lieu thereof.

File No.: MN00 R 18.

RICHARD AMERY, M.P., Minister for Agriculture and Minister for Land and Water Conservation

REVOCATION OF DEDICATION OF CROWN LAND FOR A PUBLIC PURPOSE

PURSUANT to section 84 of the Crown Lands Act 1989, the dedication of Crown Land specified in Column 1 of the Schedule hereunder is revoked to the extent specified opposite thereto in Column 2 of the Schedule.

RICHARD AMERY, M.P., Minister for Agriculture and Minister for Land and Water Conservation

SCHEDULE

COLUMN 1

COLUMN 2

Land District: Metropolitan. The part being Lot 902, DP
Parish: Hunters Hill. 1017546, comprising of an area of
County: Cumberland. 1681 square metres.
Lot 40, DP 1000859;
Lot 902, DP 1017546;
Lot 903, DP 1017546.

Lot 903, DP 1017546. Area: 1681 square metres. Dedicated for: Public recreation. Notified: 17 September 1920. Dedication No.: 500263. Area: 8,399 hectares.

Area: 8.399 hectares. File No.: MN00 R 18.

WAGGA WAGGA REGIONAL OFFICE

Department of Land and Water Conservation 43–45 Johnston Street (PO Box 10), Wagga Wagga, NSW 2650

Phone: (02) 6923 0400 Fax: (02) 6931 0397

DRAFT ASSESSMENT OF CROWN LAND UNDER PART 3 OF THE CROWN LANDS ACT 1989 AND THE CROWN LANDS REGULATION 2000

THE Minister for Land and Water Conservation has prepared a draft assessment for the Crown land described hereunder.

Inspection of this draft assessment can be made at the Wagga Wagga Regional Office of the Department of Land and Water Conservation, at 43-45 Johnston Street, Wagga Wagga, at the Goulburn District Office, 159 Auburn Street, Goulburn and at the Tumut Shire Council Chambers, 76 Capper Street, Tumut during normal business hours.

Representations are invited from the public on the draft assessment. These may be made in writing for a period of twenty eight (28) days commencing from 2 March 2001 until 30 March 2001 and should be sent to the Land Assessment Officer, Department of Land and Water Conservation, PO Box 10, Wagga Wagga 2650. Please quote File Number A3076. The Goulburn District Office File is GB83112569.

Reason for assessment: The Land Assessment was undertaken to identify the future use of the Crown Land Parcel.

RICHARD AMERY, M.P., Minister for Agriculture and Minister for Land and Water Conservation

Description

Crown land at Goobarragandra comprising a total area of 140 hectares being Crown land bounded by Lots 49, 1, 50 and 6, DP 750988 and Peak River. Parish of Jibeen, County of Buccleuch and Local Government Area of Tumut.

Contact: Shona Cowley (02) 6923 0474.

ROADS ACT 1993

ORDER

Transfer of Crown Road to a Council

IN pursuance of the provisions of section 151, Roads Act 1993, the Crown public roads specified in Schedule 1 are transferred to the Roads Authority specified in Schedule 2 hereunder, as from the date of publication of this notice and as from that date, the roads specified in Schedule 1 cease to be Crown public roads.

RICHARD AMERY, M.P., Minister for Agriculture and Minister for Land and Water Conservation Parish – North Gundagai; County – Clarendon Land District – Gundagai

SCHEDULE 1

Crown Public Roads of variable width being the Common Farm Road, Gundagai, and comprising the road west of Lot 495 DP 751421, the southernmost 40 metres west of Lot 1 DP 260782 and the road through Lot 1 DP 260782.

SCHEDULE2

Roads Authority: Gundagai Shire Council. File No: WA00H178

ERRATA

IN the *Government Gazette* dated 29 December 2000, folio 13976, under the heading "Notification of Closing of a Road" relating to the closure of a road at Mundowy, please amend the notification by deleting "(not being land under the Real Property Act 1900)". WA00 H 157.

IN the *Government Gazette* dated 12 January 2001, folios 77 and 78, under the heading "ROADS ACT 1993 ORDER Transfer of Crown Roads to Council" relating to the transfer of the road known as Jennings Lane, Parish of Derry, County of Bourke. Please amend the notification by deleting "Portion 76, Lot 1, DP 252339, Portion 76..." and inserting in its place "Portion 77, Lot 1, DP 252339, Portion 76..."

IN the *Government Gazette* dated 19 January 2001, folio 180, under the heading "APPOINTMENT OF MEMBERS OF LOCAL LAND BOARDS" the term of appointment of the members should be amended by deleting "31st December 2000" and inserting in its place "30 June 2001."

Water Conservation

WATER ACT 1912

APPLICATIONS under Part 2, within proclaimed (declared) local areas under section 5 (4) of the Water Act 1912.

Applications for licences under section 10 for works within a proclaimed (declared) local area as generally described hereunder have been received from:

Barwon-Darling River Valley

CLYDE AGRICULTURE LIMITED for 4 pumps on the Darling River, 2 pumps and 2 block dams on Orange Tree Lagoon, Lot 6683, DP 820484, Parish of Mungunyah, County of Gunderbooka for conservation of water and water supply for stock and domestic purposes and for irrigation of 324 hectares (cotton and cereal crops), and to augment the supply of water in Dead Horse Creek (replacement licence) (80SL095807).

AN APPLICATION for an amended authority for a Joint Water Supply under section 20E (2) for the works within a proclaimed (declared) area as generally described hereunder has been received from:

Barwon-Darling River Valley

CLYDE AGRICULTURE LIMITED and OTHERS for 2 pumps on the Darling River and 2 pumps on Dead Horse Creek, Lot 6657, DP 820416, Parish of Boyong, County of Gunderbooka for water supply for stock and domestic purposes and irrigation of 324 hectares (cotton and cereal crops) and to augment the supply of water in Dead Horse Creek (replacement authority) (80SA010579).

Written objections to the applications specifying grounds thereof, may be made by any statutory authority or local occupier within the proclaimed local (declared) area and must be lodged with the Department's District Office at Bourke within twenty-eight (28) days, as prescribed by the

Any inquires regarding the above should be directed to the undersigned (telephone 6872 2144) (GA2:494452).

A. AMOS, Resource Officer, Licensing, Far West

Department of Land and Water Conservation PO Box 342, BOURKE NSW 2840.

WATER ACT 1912

APPLICATION under Part 8 of the Water Act 1912 being within a proclaimed (declared) local area under section 5 (4) of the Act.

Application for an approval under section 167 (1) of Part 8 of the Water Act 1912, for works has been received as follows:

Murray River Valley

WARIAT NOMINEES PTY LIMITED for an earthen levee on the Murray River on Lot 15, DP 859813, Parish of Yellymong, County of Wakool, for the prevention of inundation of land by floodwaters (existing works) (Reference: 50CW805672) (GA2:368347).

Any enquiries regarding the above should be directed to the undersigned (telephone: (03) 5881 9200).

Written objections to the application specifying the grounds thereof may be made by any statutory authority or a local occupier within the proclaimed local area whose interests may be affected and must be lodged at the Department's Office at Deniliquin by no later than 30 March 2001.

P. NANKIVELL,

Floodplain Manager, Murray Region

Department of Land and Water Conservation PO Box 205, DENILIQUIN NSW 2710

WATER ACT 1912

APPLICATION under Part 2 of the Water Act 1912 being within a proclaimed (declared) local area under section 5 (4) of the Act.

Application for a licence under section 10 of Part 2 of the Water Act 1912 has been received as follows:

Murray River Valley

Colin Austin STEPHENS and Michelle Anne STEPHENS for a pump on the Edward River and pipeline on Crown Reserve adjoining Lot 88, DP 756564, Parish of Moulamein, County of Wakool, for water supply for stock and domestic purposes (new licence – works existing) (GA2:368348) (Reference: 50SL75428).

Any enquiries regarding the above should be directed to the undersigned (telephone: (03) 5881 2122).

Written objections to the application specifying the grounds thereof may be made by any statutory authority or a local occupier within the proclaimed area and must be lodged at the Department's Office at Deniliquin within twenty-eight (28) days of the date of this publication.

K. J. FALAHEY, Water Access Manager, Murray Region

Department of Land and Water Conservation PO Box 205, DENILIQUIN NSW 2710.

WATER ACT 1912

APPLICATIONS under Part 2, within proclaimed (declared) local areas under section 5 (4) of the Water Act 1912.

Applications for licences under section 10 for works within a proclaimed (declared) local area as generally described hereunder have been received from:

Macquarie River Valley

Bartholomew DAVIDSON and Nicole DAVIDSON for a pump on the Cudgegong River, Lots 44 and 118, DP 756865, Parish of Biraganbil, County of Wellington for irrigation of 6 hectares (lucerne) (replacement licence) (80SL95776).

Robert Martin CHRISTIE and Margaret HUTTON for a pump on the Cudgegong River, Lot 3, DP 803935, Parish of Bumberra, County of Phillip for irrigation of 9 hectares (grapes and olives) (replacement licence) (80SL95809).

Scott Robert BOARD for a dam and a pump on an unnamed watercourse, Lot 1, DP 1015958, Parish of Shadforth, County of Bathurst for water supply for stock and domestic purposes (new licence) (80SL95810).

Franz BELECKY and Judy Ann BELECKY for a pump on Sewells Creek, Lot 2, DP 875667, Parish of Baring, County of Westmoreland for irrigation of 4 hectares (walnut trees) (replacement licence) (80SL95811).

Henry Joseph COOK and Olive Mary COOK for 2 pumps on the Macquarie River, Lot 142, DP 771779 and Lot 1, DP 799191, Parish of Bathurst, County of Bathurst for irrigation of 31 hectares (vegetables) (replacement licence) (80SL95812).

Written objections to the applications specifying grounds thereof, may be made by any statutory authority or local occupier within the proclaimed local (declared) area and must be lodged with the Department's Regional Office at Dubbo within twenty-eight (28) days as prescribed by the Act. (GA2:311277).

AN APPLICATION under Part 8, being within a proclaimed (declared) local areas under section 5 (4) of the Water Act 1912.

An application for an approval of controlled works under section 167, within the proclaimed (declared) local areas described hereunder, has been received from:

Castlereagh River Valley

Sydney Bruce HUBBARD for a proposed levee and to raise an existing access road on Salty Creek, Lots 82 and 83, DP 750279, Parish of Goorianawa, County of Baradine for prevention of inundation of lands by floodwaters (new approval) (80CW809637).

Written objections to the applications specifying grounds thereof, may be made by any statutory authority or local occupier within the proclaimed local (declared) area and must be lodged with the Departments Regional Office at Dubbo, by 30 March 2000 as prescribed by the Act.

Any inquiries regarding the above should be directed to the undersigned (telephone 6884 2560) (GA2:311278).

F. HUNDY,

Water Access Manager, Macquarie

Department of Land and Water Conservation PO Box 717, DUBBO NSW 2830

WATER ACT 1912

THE Local Land Board for the land district of Tenterfield will at 3.00 p.m. on Monday 12 March 2001 and at 10.00 a.m. on Tuesday 13 March 2001 at the Court House, Tenterfield, publicly inquire as to the desirability of granting the application for a licence under the Water Act 1912, by Mr T. K. MIDLETON for a diversion pipe on Boorook Creek, Part Boorook State Forest No. 841 Extension No. 1, Parish

Colongon, County Buller for water supply for stock and domestic purposes (new licence) (Our Reference: 6080997) (GA2:343254).

J. MORISON, Resource Consents Manager

Department of Land and Water Conservation GRAFTON. Tel: (02) 6640 2110

WATER ACT 1912

APPLICATIONS under Part 2 within a proclaimed (declared) Local Area under section 5 (4) of the Water Act 1912.

Applications for a licence under section 10 for works within a proclaimed (declared) local area as generally described hereunder have been received from:

Murrumbidgee Valley

Twynam Pastoral Company Pty Limited for 4 pumps on the Murrumbidgee River, Lots 2 and 3, DP 756764, Parish of Lang; 2 pumps on Lot 2, DP 756773, Parish of Mungadal and an off-river storage on Lots 2 and 3, DP 756764, Parish of Lang, all County of Waradgery, for a water supply for stock and domestic purposes and irrigation of 2283 hectares, (pasture and fodder and cereal crops). Replacement licence following permanent water transfers totalling 843 megalitres. (Reference: 40SL70604) (GA2:495285).

Any enquiries regarding the above should be directed to the undersigned (telephone (02) 6953 0700).

Formal objections to the application specifying the grounds thereof, may be made by any statutory authority or a local occupier within the proclaimed area and must be lodged with the Department's Regional Director at Leeton within the twenty-eight (28) days as fixed by the Act.

S. F. WEBB, Water Access Manager Murrumbidgee Region

Department of Land and Water Conservation PO Box 156, LEETON NSW 2705

WATER ACT 1912

APPLICATIONS under Part 2 within a proclaimed (declared) local area under section 10 of the Water Act 1912, as amended.

Applications for licences for works within a proclaimed local area as generally described hereunder have been received as follows:

Namoi River Valley

Warwick James and Jean Marie WHITE for a pump on Pian Creek on Lot 101, DP 879736, Parish of Merah North, County of Jamison, for water supply for stock and domestic purposes and irrigation of 136.5 hectares (cotton, cereal, oil seeds). Permanent transfer of existing entitlement, amalgamation with existing licence. (LO Papers: 90SL1005444) (GA2:345874).

Francis Adrian KLASEN and Gertruda Theodora KLASEN for two pumps on the Peel River on Lot 1, DP 755343, Parish of Tangaratta, County of Parry for stock, domestic and industrial purpoes (dairy and poultry) and irrigation of 150 hectares. (90SL100542).

Permanent transfer of existing entitlement, amalgamation with existing licence and change of purpose. (GA2:345872).

Any inquiries regarding the above should be directed to the undersigned (telephone (02) 6752 9726).

Written objections to the application specifying the grounds thereof may be made by any statutory authority or local occupier within the proclaimed (declared) area, whose interest may be affected and must be lodged with the Department's Manager, Water Administration, Tamworth within twenty-eight (28) days as specified in the Act.

A. M. HALL, Manager, Water Administration

Department of Land and Water Conservation PO Box 550, TAMWORTH NSW 2340

WATER ACT 1912

APPLICATION for a licence under Part 2 of the Water Act 1912 being within a Proclaimed (declared) Local Area under section 5 (4) of the Act.

An Application for a licence under section 10 of Part 2 of the Water Act has been received as follows:

Lachlan River Valley

Geoffrey Francis STORRIER, for a dam and a pump on an unnamed watercourse on Lot 205, DP 754108, Parish of Crookwell, County of King, for water conservation for stock and domestic purposes (new licence) (GA2:495872) (70SL090642).

Maxwell John O'BRIEN, for a bywash dam and a pump on an unnamed watercourse on Lot 5, DP 754108, Parish of Crookwell, County of King, for water conservation for stock and domestic purposes (new licence) (GA2:495872) (70SL090643).

Written objections specifying grounds thereof, may be made by any statutory authority or local occupier within the proclaimed local area whose interests may be affected must be lodged with the Department within twenty-eight (28) days of the date of this publication as prescribed by the Act.

DAVID THOMAS, Licensing Officer Central West Region

Department of Land and Water Conservation PO Box 136, FORBES NSW 2871

Phone: (02) 6852 1222

Department of Mineral Resources

NOTICE is given that the following applications have been received:

EXPLORATION LICENCE APPLICATIONS

(T01-0083)

No. 1734, Platsearch NL (ACN 003 254 395), area of 100 units, for Group 1, dated 20 February, 2001. (Broken Hill Mining Division).

(T01-0090)

No. 1735, Pyrmont Raw Materials Pty Ltd (ACN 054 287 846), area of 47 units, for Group 4, dated 21 February, 2001. (Sydney Mining Division).

EDWARD OBEID, M.L.C., Minister for Mineral Resources

NOTICE is given that the following applications have been granted:

EXPLORATION LICENCE APPLICATIONS

(T00-0120)

No. 1660, now Exploration Licence No. 5813, Golden Cross Operations Pty. Ltd. (ACN 050 212 827), Counties of Bland and Harden, Map Sheet (8528, 8529), area of 23 units, for Group 1, dated 21 February, 2001, for a term until 20 February, 2003.

(T00-0121)

No. 1661, now Exploration Licence No. 5806, Golden Cross Operations Pty. Ltd. (ACN 050 212 827), County of Argyle, Map Sheet (8827), area of 53 units, for Group 1, dated 5 February, 2001, for a term until 4 February, 2003.

(T00-0131)

No. 1671, now Exploration Licence No. 5814, Golden Cross Operations Pty. Ltd. (ACN 050 212 827), Counties of Clarendon and Wynyard, Map Sheet (8427, 8428), area of 77 units, for Group 1, dated 21 February, 2001, for a term until 20 February, 2003.

MINERAL CLAIM APPLICATION

(T95-1001)

Coffs Harbour No. 53, now Mineral Claim No. 264 (Act 1992) Kevin Thomas Lee, Parish of Pocupar, County of Buller, area of about 1.998 hectares, to mine for gold and silver, dated 20 February, 2001, for a term until 19 February, 2006.

PETROLEUM EXPLORATION APPLICATIONS

(C00-0002)

No. 49, now Petroleum Exploration Licence No. 433, Eastern Star Gas Limited (ACN 094 269 780), area of 140 blocks, for petroleum, dated 14 February, 2001, for a term until 13 February, 2007 in the Gunnedah Basin. For exact location details refer to the Department's NSW State Map of Petroleum Titles.

(C00-0006)

No. 51, now Petroleum Exploration Licence No. 434, Eastern Star Gas Limited (ACN 094 269 780), area of 140 blocks, for petroleum, dated 14 February, 2001, for a term until 13 February, 2007 in the Gunnedah Basin. For exact location details refer to the Department's NSW State Map of Petroleum Titles.

EDWARD OBEID, M.L.C., Minister for Mineral Resources

NOTICE is given that the following application has been refused:

ASSESSMENT LEASE APPLICATION

(T99-0063)

No. 17, Endeavour Minerals Pty Ltd (ACN 063 725 708), Parish of Nanima, County of Bligh; Parish of Yarragal, County of Bligh; and Parish of Galwadgere, County of Wellington, (8732-4-4, 8732-4-N). Refusal took effect on 22 February, 2001.

EDWARD OBEID, M.L.C., Minister for Mineral Resources

NOTICE is given that the following application has been withdrawn:

EXPLORATION LICENCE APPLICATION

(T00-0081)

No. 1629, John Edwin Terrill, County of Mootwingee, Map Sheet (7236, 7237, 7336, 7337). Withdrawal took effect on 16 February, 2001.

EDWARD OBEID, M.L.C., Minister for Mineral Resources

NOTICE is given that the following applications for renewal have been received:

(T94-0331)

Exploration Licence No. 4811, Gateway Mining NL (ACN 008 402 391), area of 26 units. Application for renewal received 16 February, 2001.

(T98-1203)

Exploration Licence No. 5569, Australian Geoscientists Pty Ltd (ACN 010 860 625), area of 16 units. Application for renewal received 21 February, 2001.

(T00-0445)

Mining Lease No. 919 (Act 1973), Mudgee Dolomite and Lime Pty Ltd (ACN 002 599 313), area of 56.67 hectares. Application for renewal received 22 February, 2001.

(T00-0421)

Mining Lease No. 1251 (Act 1973), Gemfame Pty Ltd (ACN 053 993 338), area of 195.6 hectares. Application for renewal received 15 February, 2001.

(T00-0446)

Private Lands Lease No. 517 (Act 1924), Trevor Bruce Henry, Graham Robert Henry and Hilton Barry Henry, area of 8094 square metres. Application for renewal received 21 February, 2001.

(T00-0448)

Private Lands Lease No. 727 (Act 1924), Trevor Bruce Henry, Graham Robert Henry and Hilton Barry Henry, area of 6880 square metres. Application for renewal received 21 February, 2001.

(T00-0449)

Private Lands Lease No. 728 (Act 1924), Trevor Bruce Henry, Graham Robert Henry and Hilton Barry Henry, area of 2428 square metres. Application for renewal received 21 February, 2001.

EDWARD OBEID, M.L.C., Minister for Mineral Resources

WITHDRAWAL OF APPLICATIONS FOR RENEWAL

NOTICE is given that the applications for renewal in respect of the following authorities have been withdrawn:

(T95-1137)

Exploration Licence No. 5097, Sitegoal Pty. Limited (ACN 052 317 503), County of Yanda, Map Sheet (8036), area of 15 units. The authority ceased to have effect on 19 February, 2001.

(C97-0386)

Mining Purposes Lease No. 273 (Act 1906), Metropolitan Collieries Pty. Ltd. (ACN 003 135 635), Parish of Heathcote, County of Cumberland, Map Sheet (9029-1-S), area of 1.095 hectares. The authority ceased to have effect on 16 February, 2001.

EDWARD OBEID, M.L.C., Minister for Mineral Resources

TRANSFERS

(T93-0064)

Mining Lease No. 1057 (Act 1973), formerly held by Jack R Martin Excavations Pty Limited (ACN 002 341 764) has been transferred to Donald Stockton, Ann-Maree Stockton, Donna Louise Leetham and Graham Leetham. The transfer was registered on 19 February, 2001.

(T98-0078)

Mining Purposes Lease No. 264 (Act 1973), formerly held by Christian Chancerel and Michel Derouet has been transferred to Bernard Knight. The transfer was registered on 14 February, 2001.

EDWARD OBEID, M.L.C., Minister for Mineral Resources

COAL MINES REGULATION ACT 1982 ERRATUM

IN the Notice of Primary Approval appearing in *Government Gazette* Number 28 dated 25 January 2001 on page 340 relating to MDA Exia 10200 and Isolated Switch Amplifiers manufactured by Pepperl + Fuchs - Germany it was incorrectly notified that the approval had issued to Perrerl + Fuchs (Aust) Pty Ltd. The correct recipient of the approval was Pepperl + Fuchs (Aust) Pty Ltd.

Department of Urban Affairs and Planning

ENVIRONMENTAL PLANNING AND ASSESSMENT ACT 1979

GUYRA LOCAL ENVIRONMENTAL PLAN 1988 (AMENDMENT No. 8)

I, the Minister for Urban Affairs and Planning, in pursuance of Section 70 of the Environmental Planning and Assessment Act 1979, make the local environmental plan set below (S00/0098/PC).

ANDREW REFSHAUGE MP

Minister for Urban Affairs and Planning.

Sydney, 22 February 2001

Citation

1. This plan may be cited as Guyra Local Environmental Plan 1988 (Amendment No. 8).

Aims, objectives etc

- 2. The aim of this plan is to allow for small rural holdings on the land to which this plan applies with a minimum allotment size of
 - a) 8,000 square metres, if the allotments have on-site disposal of wastes; or
 - 4,000 square metres, if the allotments are connected to the Guyra Shire Council's sewerage system.

The land is within the Rural (Small Holdings) Zone under the Guyra Local Environmental Plan 1988.

Land to which plan applies

3. This plan applies to land situated in the local government area of Guyra, known as Lot 1, DP 10450, Parish of Falconer, County of Sandon, Ollera Street, Guyra, as shown edged heavy black, lettered "1 (c)" and vertically hatched on the map marked "Guyra Local Environmental Plan 1988 (Amendment No. 8)" kept in the office of Guyra Shire Council.

Relationship to other environmental planning instruments

4. This plan amends Guyra Local Environmental Plan 1988 in the manner set out in clause 5.

Amendment of Guyra Local Environmental Plan 1988

5. Guyra Local Environmental Plan 1988 is amended by inserting, in appropriate order, at the end of the definition of "the map" in clause 5(l) the following words:

Guyra Local Enviromental Plan 1988 (Amendment No. 8)

ENVIRONMENTAL PLANNING AND ASSESSMENT ACT 1979 HASTINGS LOCAL ENVIRONMENTAL PLAN 1987

(AMENDMENT No. 110)

I, the Minister for Urban Affairs and Planning, in pursuance of section 70 of the Environmental Planning and Assessment Act 1979, make the local environmental plan set out hereunder. (G94/00293; E.350.10.210.20)

ANDREW REFSHAUGE, MP

Minister for Urban Affairs and Planning.

Sydney, 20 February 2001.

Citation

1. This plan may be cited as Hastings Local Environmental Plan 1987 (Amendment No. 110).

Aims, objectives etc.

- 2. (1) The aims of this plan are to facilitate rural residential development and to protect habitat areas, in relation to the land to which this plan applies.
 - (2) The aims of this plan are achieved by amending the zoning map.

Land to which plan applies

3. This plan applies to land in the locality of Kings Creek, as shown heavy edged black, coloured and lettered on the map marked "Hastings Local Environmental Plan 1987 (Amendment No. 110)" deposited in the office of the Hastings Council.

Relationship to other environmental planning instruments

4. This plan amends Hastings Local Environmental Plan 1987 in the manner set out in clause 5.

Amendment of Hastings L.E.P. 1987

5. Hastings Local Environmental Plan 1987 is amended by inserting at the end of the definition of "the map" in clause 8(1) the following words:

|--|

Lane Cove Local Environmental Plan 1987 (Amendment No 51)

under the

Environmental Planning and Assessment Act 1979

I, the Minister for Urban Affairs and Planning, make the following local environmental plan under the *Environmental Planning and Assessment Act 1979*. (S00/01103/S69)

ANDREW REFSHAUGE, M.P., Minister for Urban Affairs and Planning

Sydney, 22 February 2001.

e00-260-d01.837 Page 1

Lane Cove Local Environmental Plan 1987 (Amendment No 51)

Lane Cove Local Environmental Plan 1987 (Amendment No 51)

1 Name of plan

This plan is *Lane Cove Local Environmental Plan 1987 (Amendment No 51)*.

2 Aim of plan

The aim of this plan is to rezone the land to which this plan applies to Residential 2 (a2).

3 Land to which plan applies

This plan applies to land being Part Lot 112 in Deposited Plan 1002096 and known as 361A Burns Bay Road, Lane Cove, as shown edged heavy black on the map marked "Lane Cove Local Environmental Plan 1987 (Amendment No 51)" deposited in the office of Lane Cove Council.

4 Relationship to other environmental planning instruments

This plan amends *Lane Cove Local Environmental Plan 1987* in the manner set out in clause 5.

5 Amendment of Lane Cove Local Environmental Plan 1987

Lane Cove Local Environmental Plan 1987 is amended by inserting, in appropriate order, at the end of the definition of *the map* in clause 5 (1) the following words:

Lane Cove Local Environmental Plan 1987 (Amendment No 51)

Narrabri Local Environmental Plan No 39

under the

Environmental Planning and Assessment Act 1979

I, the Minister for Urban Affairs and Planning, make the following local environmental plan under the *Environmental Planning and Assessment Act 1979*. (S00/01652/PC)

ANDREW REFSHAUGE, M.P., Minister for Urban Affairs and Planning

Sydney, 21 February 2001.

e01-031-p01.809 Page 1

Clause 1

Narrabri Local Environmental Plan No 39

Narrabri Local Environmental Plan No 39

1 Name of plan

This plan is Narrabri Local Environmental Plan No 39.

2 Aims of plan

This plan aims to rezone the land to which this plan applies from Zone No 1 (a) (the General Rural Zone) to Zone No 2 (b) (the Residential "B" Zone) under *Narrabri Local Environmental Plan No 2*.

3 Land to which plan applies

This plan applies to Lots 134 and 135, DP 757093, Parish of Cooma, County of White, Town of Narrabri, as shown coloured light scarlet, edged red and lettered "2 (b)" on the map marked "Narrabri Local Environmental Plan No 39" deposited in the office of Narrabri Shire Council.

4 Amendment of Narrabri Local Environmental Plan No 2

Narrabri Local Environmental Plan No 2 is amended by inserting in appropriate order in the definition of *the map* in clause 5 the following words:

Narrabri Local Environmental Plan No 39

ENVIRONMENTAL PLANNING AND ASSESSMENT ACT 1979 NARRABRI LOCAL ENVIRONMENTAL PLAN No. 40

I, the Minister for Urban Affairs and Planning, in pursuance of Section 70 of the Environmental Planning and Assessment Act 1979, make the local environmental plan set out hereunder. (\$00/01865/\$S69)

ANDREW REFSHAUGE MP Minister for Urban Affairs and Planning

- y y ₁	21 February 2001	

1 Citation

This plan may be cited as Narrabri Local Environmental Plan No. 40.

2. Aims, objectives, etc.

This plan aims to rezone certain land in Narrabri from Special Uses "A", to the Residential "B" Zone under Narrabri Local Environmental Plan No.2.

3. Land to which this plan applies

This plan applies to Lot 1, DP 723853, Lot 1, DP 916817 and Lots 11, 12, 14 and 15, Section 19, DP 758755, Parish of Narrabri, County of Nandewar, Town of Narrabri, as shown edged heavy black on the map marked "Narrabri Local Environmental Plan No. 40" deposited in the office of Narrabri Shire Council.

4. Relationship to other environmental planning instruments

This plan amends Narrabri Local Environmental Plan No. 2 in the manner set out in Clause 5.

5. Amendment of Narrabri Local Environmental Plan No.2

Narrabri Local Environmental Plan No. 2 is amended by inserting, in appropriate order, at the end of the definition of "the map" in clause 5 the following words.

Local Environmental Plan No. 40

ENVIRONMENTAL PLANNING AND ASSESSMENT ACT 1979 WOOLLAHRA LOCAL ENVIRONMENTAL PLAN 1995

(AMENDMENT No. 33)

1, the Minister for Urban Affairs and Planning, in pursuance of section 70 of the Environmental Planning and Assessment Act 1979, make the local environmental plan set out hereunder. (S00/01486/S69)

ANDREW REFSHAUGE MP

Minister for Urban Affairs and Planning.

Sydney,	20 February 2001	

The name of this plan

1. This plan is called Woollahra Local Environmental Plan 1995 (Amendment No. 33).

The aim of this plan

2. The aim of this plan is to enable development of the land to which this plan applies for the additional use of a community facility and for the distribution of food for charitable purposes by a non profit organisation. This plan also corrects a typographical error in the numbering of a clause in Woollahra Local Environmental Plan 1995.

Where this plan applies

3. This plan applies to the land within the area of the Council of Woollahra, being Lot 101 DP 884301, known as 23-25 Rowe Street, Woollahra.

How this plan relates to other environmental planning instruments

4. This plan amends Woollahra Local Environmental Plan 1995 in the manner set out in clause 5.

Amendment of Woollahra Local Environmental Plan 1995

- 5. Woollahra Local Environmental Plan 1995 is amended:
 - (a) by renumbering clause 21B (as inserted by Woollahra Local Environmental Plan 1995 (Amendment No. 18) on 15 September 2000) as clause 21C;
 - (b) by inserting at the end of Schedule 2 the following matter:
 - Land being Lot 101, DP 884301, and known as 23-25 Rowe Street, Woollahra community facility and the distribution of food for charitable purposes by a non-profit organisation.

Notice of Accreditation of a Timber Plantation

The Executive Director of the Resource and Conservation Division, Department of Urban Affairs and Planning, hereby notifies that the Timber Plantation on the land described in the schedule is an accredited Timber Plantation pursuant to sections 13 and 18 of the Timber Plantations (Harvest Guarantee) Act 1995.

Dated at Sydney this 27th day of November	2000. Ian Cranwell
	Tall Claliwell
	A/Executive Director
	SCHEDULE

All that land in the Lismore Council area, County of Rous and Parish of Lismore known as Lot(s) 1, Deposited Plan DP 864329 shown on the map accompanying the application for accreditation No 00/176 held by the Department of Urban Affairs and Planning, Plan Catalogue No. 010 110 90 488.

Timber Plantations (Harvest Guarantee) Act 1995

Notice of Accreditation of a Timber Plantation

The Executive Director of the Resource and Conservation Division, Department of Urban Affairs and Planning, hereby notifies that the Timber Plantation on the land described in the schedule is an accredited Timber Plantation pursuant to sections 13 and 18 of the Timber Plantations (Harvest Guarantee) Act 1995.

Dated at Sydney this 8th day of February 20		Ian Cranwell
		A/Executive Director
	SCHEDULE	

All that land in the Great Lakes Council area, County of Gloucester and Parish of Gundamaine, Nerong, Carrington known as Lot(s) 3, 1, 125, 126, 37, 38, 1, 8, 6, 10, Deposited Plan DP 626610, DP 627772, DP 753190, DP 100286, DP 627770, DP 76788, DP 76294 shown on the map accompanying the application for accreditation No 00/182 held by the Department of Urban Affairs and Planning, Plan Catalogue No. 010 78 90 497.

Notice of Accreditation of a Timber Plantation

The Executive Director of the Resource and Conservation Division, Department of Urban Affairs and Planning, hereby notifies that the Timber Plantation on the land described in the schedule is an accredited Timber Plantation pursuant to sections 13 and 18 of the Timber Plantations (Harvest Guarantee) Act 1995.

Dated at Sydney this 15th day of December	2000.	
		an Cranwell A/Executive Director
	1	LACCUIVE DIRECTOR
	SCHEDULE	

All that land in the Tweed Council area, County of Rous and Parish of Chillingham known as Lot(s) 2, Deposited Plan DP 791234 shown on the map accompanying the application for accreditation No 00/187 held by the Department of Urban Affairs and Planning, Plan Catalogue No. 010 186 90 499.

Timber Plantations (Harvest Guarantee) Act 1995

Notice of Accreditation of a Timber Plantation

The Executive Director of the Resource and Conservation Division, Department of Urban Affairs and Planning, hereby notifies that the Timber Plantation on the land described in the schedule is an accredited Timber Plantation pursuant to sections 13 and 18 of the Timber Plantations (Harvest Guarantee) Act 1995.

Dated at Sydney this 6th day of February	y 2001.	
		Ian Cranwell
		A/Executive Director
	SCHEDULE	

All that land in the Kyogle Council area, County of Rous and Parish of Hanging Rock known as Lot(s) 1, Deposited Plan DP 1004975 shown on the map accompanying the application for accreditation No 00/190 held by the Department of Urban Affairs and Planning, Plan Catalogue No. 010 104 90 505.

Notice of Accreditation of a Timber Plantation

The Executive Director of the Resource and Conservation Division, Department of Urban Affairs and Planning, hereby notifies that the Timber Plantation on the land described in the schedule is an accredited Timber Plantation pursuant to sections 13 and 18 of the Timber Plantations (Harvest Guarantee) Act 1995.

Dated at Sydney this 14th day of Februar	ry 2001.	Ian Cranwell A/Executive Director
_	SCHEDULE	

All that land in the Kyogle Council area, County of Rous and Parish of Hanging Rock known as Lot(s) 88, 86, Deposited Plan DP 755711 shown on the map accompanying the application for accreditation No 01/046 held by the Department of Urban Affairs and Planning, Plan Catalogue No. 010 104 90 551.

Timber Plantations (Harvest Guarantee) Act 1995

Notice of Accreditation of a Timber Plantation

The Executive Director of the Resource and Conservation Division, Department of Urban Affairs and Planning, hereby notifies that the Timber Plantation on the land described in the schedule is an accredited Timber Plantation pursuant to sections 13 and 18 of the Timber Plantations (Harvest Guarantee) Act 1995.

Dated at Sydney this 8th day of February	2001.	
		Ian Cranwell
		A/Executive Director
-		
	SCHEDULE	

All that land in the Great Lakes Council area, County of Gloucester and Parish of Mt George known as Lot(s) 2, Deposited Plan DP 627730 shown on the map accompanying the application for accreditation No 01/053 held by the Department of Urban Affairs and Planning, Plan Catalogue No. 010 78 90 559.

Notice of Accreditation of a Timber Plantation

The Executive Director of the Resource and Conservation Division, Department of Urban Affairs and Planning, hereby notifies that the Timber Plantation on the land described in the schedule is an accredited Timber Plantation pursuant to sections 13 and 18 of the Timber Plantations (Harvest Guarantee) Act 1995.

Dated at Sydney this 19th day of January	2001.
	Ian Cranwell
	A/Executive Director
-	
	SCHEDULE

All that land in the Evans Council area, County of Georgina and Parish of Jeremy known as Por 109, Vol 11990, Folio 30 shown on the map accompanying the application for accreditation No 00/032 held by the Department of Urban Affairs and Planning, Plan Catalogue No. 010 185 90 345.

Timber Plantations (Harvest Guarantee) Act 1995

Notice of Accreditation of a Timber Plantation

The Executive Director of the Resource and Conservation Division, Department of Urban Affairs and Planning, hereby notifies that the Timber Plantation on the land described in the schedule is an accredited Timber Plantation pursuant to sections 13 and 18 of the Timber Plantations (Harvest Guarantee) Act 1995.

Dated at Sydney this 25th day of January 200	O1. Ian Cranwell A/Executive Director
	SCHEDULE

All that land in the Bega Valley Council area, County of Auckland and Parish of Nungatta known as Por 13, 10, 12, 3, 11, 2, 103, Vol 14905, Folio 207 shown on the map accompanying the application for accreditation No 00/035 held by the Department of Urban Affairs and Planning, Plan Catalogue No. 010 13 90 348.

Notice of Accreditation of a Timber Plantation

The Executive Director of the Resource and Conservation Division, Department of Urban Affairs and Planning, hereby notifies that the Timber Plantation on the land described in the schedule is an accredited Timber Plantation pursuant to sections 13 and 18 of the Timber Plantations (Harvest Guarantee) Act 1995.

Dated at Sydney this 19th day of January 20	001.
	Ian Cranwell
	A/Executive Director
	SCHEDULE

All that land in the Bega Valley Council area, County of Auckland and Parish of Kanoonah known as Por 66, 113 shown on the map accompanying the application for accreditation No 00/033 held by the Department of Urban Affairs and Planning, Plan Catalogue No. 010 13 90 346.

Timber Plantations (Harvest Guarantee) Act 1995

Notice of Accreditation of a Timber Plantation

The Executive Director of the Resource and Conservation Division, Department of Urban Affairs and Planning, hereby notifies that the Timber Plantation on the land described in the schedule is an accredited Timber Plantation pursuant to sections 13 and 18 of the Timber Plantations (Harvest Guarantee) Act 1995.

Dated at Sydney this 19th day of January		C11
		Cranwell Executive Director
	$\mathbf{A}/1$	Executive Director
_		_
	SCHEDULE	

All that land in the Bombala Council area, County of Wellesley and Parish of Hayden known as Por 325, 326, 328 & 295, Lot 1, 12 & 13, 15, Deposited Plan DP 122009, DP 596005, DP 596006 shown on the map accompanying the application for accreditation No 00/028 held by the Department of Urban Affairs and Planning, Plan Catalogue No. 010 23 90 341.

Roads and Traffic Authority

ROADS ACT 1993

Order - Sections 46, 49, 54 and 67

Shoalhaven City Council Area

Dedication as Public Road of Land at Wandandian and Declaration as a Controlled Access Road of Part of the Princes Highway at Wandandian

I, the Minister for Roads, pursuant to Sections 46, 49, 54 and 67 of the Roads Act, 1993, by this order -

- dedicate as public road the land described in Schedules 1 and 2 under;
- 2. declare to be a main road the said public road described in Schedule 2 and the public road described in Schedule 3 under:
- 3. declare to be a controlled access road the said main road described in Schedules 2 and 3;
- 4. declare that access to the said controlled access road is restricted; and
- 5. specify in Schedule 4 under, the points along the controlled access road at which access may be gained to or from other public roads.

CARL SCULLY M.P., Minister for Roads

SCHEDULE 1

All those pieces or parcels of land situated in the Shoalhaven City Council area, Parish of Farnham and County of St Vincent, shown as Lots 34 and 35 Deposited Plan 826676.

The above lots comprise the whole of the land in the correspondingly numbered certificates of title and are also shown on RTA Plan 0001 404 AC 3090.

SCHEDULE 2

All those pieces or parcels of land situated in the Shoalhaven City Council area, Parish of Farnham and County of St Vincent, shown as:

Lots 64, 65 and 66 Deposited Plan 829405; Lot 101 Deposited Plan 787610; Lots 30, 31, 32 and 33 Deposited Plan 826676; and Lots 5, 6 and 7 Deposited Plan 793123. The above lots comprise the whole of the land in the correspondingly numbered certificates of title and are also shown on RTA Plan 0001 404 AC 3090.

SCHEDULE 3

All those pieces or parcels of public road situated in the Shoalhaven City Council area, Parish of Farnham and County of St Vincent, shown as:

an area of 2.441 hectares on sheets 1 and 2 of Deposited Plan 829405;

an area of 5.305 hectares on sheets 2 and 3 of Deposited Plan 829405:

an area of 3.256 hectares on sheets 1 and 2 of Deposited Plan 826676; and

an area of 1.817 hectares on sheet 1 of Deposited Plan 793123.

The above parcels of land are also shown on RTA Plan 0001 404 AC 3090.

SCHEDULE 4

Between the points A and B, between the points B and C, between the points D and E, between the points F and G, between the points H and J, between the points K and L, and between the points M and N, all shown on RTA Plan 0001 404 AC 3090.

(RTA Papers 1/404.1718)

ROADS ACT 1993

Section 10

Notice of Dedication of Land as Public Road at Turrumurra in the Ku-Ring-Gai Council area

The Roads and Traffic Authority of New South Wales dedicates the land described in the schedule below as public road under section 10 of the Roads Act 1993.

D J Lorschy Manager Statutory Processes Roads and Traffic Authority of New South Wales

SCHEDULE

All those pieces or parcels of land situated in the Ku-Ring-Gai Council area, Parish of Gordon and County of Cumberland, shown as:

Lot 1 Deposited Plan 370414;

Lot 1 Deposited Plan 393843; and

Lot 1 Deposited Plan 394675.

(RTA Papers 238.1619)

ROADS ACT 1993

Section 10

Notice of Dedication of Land as Public Road at Cabramatta West in the Fairfield City Council area

The Roads and Traffic Authority of New South Wales dedicates the land described in the schedule below as public road under section 10 of the Roads Act 1993.

D J Lorschy Manager, Statutory Processes Roads and Traffic Authority of New South Wales

SCHEDULE

All those pieces or parcels of land situated in the Fairfield City Council area, Parish of St Luke and County of Cumberland, shown as Lots 4, 5 and 6 Deposited Plan 262869.

(RTA Papers 156.1532)

ROADS ACT 1993

Notice under Clause 17 of the Road Transport (Mass, Loading and Access)
Regulation 1996

Berrigan Shire Council, in pursuance of Division 2 of Part 3 of the *Road Transport* (Mass, Loading and Access) Regulation 1996, by this Notice, specify the routes and areas on or in which Road Trains may be used subject to any requirements or conditions set out in the Schedule.

Rowan Perkins, General Manager Berrigan Shire Council (by delegation from the Minister for Roads)

SCHEDULE

1. Citation

This Notice may be cited as the Berrigan Shire Council Road Trains Notice No. 12/2001.

2. Commencement

This Notice takes effect on the date of gazettal.

3. Effect

This Notice remains in force until 22nd February 2006 unless it is amended or repealed earlier.

4. Application

This Notice applies to Road Trains which comply with Schedule 1 to the Road Transport (Mass, Loading and Access) Regulation 1996 and Schedule 4 to the Road Transport (Vehicle Registration) Regulation 1998.

5. Routes

Road Train routes within the Berrigan Shire Council.

(For Single Road Listings)

Type	Road No.	Road Name	Starting Point	Finishing Point	Conditions
RT	000	Racecourse Rd.	Newell Hwy.	McCullochs Rd.	
RT	000	McCullochs Rd.	Racecourse Rd.	Burma Rd	
RT	000	Burma Rd.	McCullochs Rd.	Sportavia's Gate	

ROADS ACT 1993

Notice under Clause 17 of the Road Transport (Mass, Loading and Access)
Regulation 1996

Wakool Shire Council, in pursuance of Division 2 of Part 3 of the Road Transport (Mass, Loading and Access) Regulation 1996, by this Notice, specify the routes and areas on or in which Road Trains may be used subject to any requirements or conditions set out in the Schedule.

CRAIG MOFFITT
General Manager
Wakool Shire Council
(by delegation from the Minister for Roads)

Dated: 16th October 2000.

1. Citation

This Notice may be cited as the Wakool Shire Council Road Trains Notice No. 2, 2000.

2. Commencement

This Notice takes effect from the date of gazettal.

3. Effect

This Notice remains in force until 31 December 2005, unless it is amended or repealed earlier.

4. Application

This Notice applies to B-Doubles which comply with Schedule 1 to the Road Transport (Mass, Loading and Access) Regulation 1996 and Schedule 4 to the Road Transport (Vehicle Registration) Regulation 1998.

5. Routes

Road Train Routes within the Wakool Shire Council

Type	Road	Road Name	Starting Point	Finishing Point	Conditions
	No				
RT	MR341	Barham - Deniliquin	MR319	Thule Creek	
		Road	(Barham -	Bridge	
			Maude	(Boundary	
			Road)	Murray Shire)	

Sydney Water

SEWER MAINS

SYDNEY WATER

Sewer mains

NOTICE is hereby given that sewer mains as described below and shown on plans which may be inspected at the Office shown below and at the Head Office of Sydney Water Corporation, have been laid and are available for connection.

Notice is also given that, in the opinion of Sydney Water, for the identified properties on the plans, it is reasonably practicable for sewerage to be discharged.

CITY OF LIVERPOOL, AT CASULA: Contract Number 961274S4, Project Number 371796. Lines 1 to 6 and sideline 1 and their appurtenant junctions, sidelines and inlets serving properties in KENDALL DRIVE and STREETON PLACE.

Subject to the provisions of the Sydney Water Act 1994, the owners of all lands being the identified properties on the plans will be liable for payment of sewerage charges on and from the date of this publication of this notice.

PETER ALLEN Developer Activity Officer Liverpool Commercial Centre

23rd February 2001

SYDNEY WATER

Sewer mains

NOTICE is hereby given that sewer mains as described below and shown on plans which may be inspected at the Office shown below and at the Head Office of Sydney Water Corporation, have been laid and are available for connection.

Notice is also given that, in the opinion of Sydney Water, for the identified properties on the plans, it is reasonably practicable for sewerage to be discharged.

CITY OF BLACKTOWN, AT BIDWILL: Contract Number 955181SB, Project Number 362112. Lines 1 and 2 inclusive and their appurtenant junctions, sidelines and inlets serving CHESTNUT CRESCENT and ELATA WAY.

CITY OF BLACKTOWN, AT MT DRUITT: Contract Number 952803SA, Project Number 362351. Lines 1 to 3 inclusive and its appurtenant junctions, sidelines and inlets serving O'BRIEN STREET, NOTLEY STREET and BROWNING CLOSE.

CITY OF BLUE MOUNTAINS, AT WINMALEE: Contract Number 966107SA, Project Number 3001268. Lines 1 and 2 inclusive and thier appurtenant junctions, sidelines and inlets serving MORAY STREET, TALL TIMBERS ROAD, HEATHER GLEN and ANDREWS PLACE. CITY OF HAWKESBURY, AT RICHMOND: Contract Number 967744S9, Project Number 3001075. Line 1 and its appurtenant junctions, sidelines and inlets serving FAITHFULL STREET and HOBART STREET.

Subject to the provisions of the Sydney Water Act 1994, the owners of all lands being the identified properties on the plans will be liable for payment of sewerage charges on and from the date of this publication of this notice.

ROBERT ROACH, Developer Activity Officer, Blacktown Commercial Centre

2nd March 2001

SYDNEY WATER

Sewer mains

NOTICE is hereby given that sewer mains as described below and shown on plans which may be inspected at the Office shown below and at the Head Office of Sydney Water Corporation, have been laid and are available for connection.

Notice is also given that, in the opinion of Sydney Water, for the identified properties on the plans, it is reasonably practicable for sewerage to be discharged.

CITY OF LIVERPOOL, AT HOXTON PARK: Contract Number 967507SA, Project Number 3001377. Lines 1 to 3 inclusive and their appurtenant junctions, sidelines and inlets serving HARBOUR AVENUE and SAWTELL CLOSE.

Subject to the provisions of the Sydney Water Act 1994, the owners of all lands being the identified properties on the plans will be liable for payment of sewerage charges on and from the date of this publication of this notice.

KEVIN HASTIE, Developer Activity Officer, Liverpool Commercial Centre

27th February 2001

SYDNEY WATER

Sewer mains

NOTICE is hereby given that sewer mains as described below and shown on plans which may be inspected at the Office shown below and at the Head Office of Sydney Water Corporation, have been laid and are available for connection.

Notice is also given that, in the opinion of Sydney Water, for the identified properties on the plans, it is reasonably practicable for sewerage to be discharged.

CITY OF WOLLONGNG, AT BERKELEY (Regency Estate Stage 2B2). Contract Number 964469S1, Project Number 3000782. Lines 1 to 4 inclusive and their appurtenant junctions, sidelines and inlets serving WHIMBREL AVENUE, OSPREY DRIVE.

Subject to the provisions of the Sydney Water Act 1994, the owners of all lands being the identified properties on the plans will be liable for payment of sewerage charges on and from the date of this publication of this notice.

MARGARET McTANISH Developer Activity Officer Illawarra

2nd March 2001

WATER MAINS

SYDNEY WATER

Water mains

NOTICE is hereby given that water mains as described below and shown on plans which may be inspected at the Office shown below and at the Head Office of Sydney Water Corporation, have been laid and are available for connection.

Notice is also given that, in the opinion of Sydney Water, for the identified properties on the plans, it is reasonably practicable for water to be supplied.

CITY OF BLACKTOWN, AT BIDWILL: Contract Number 955181W3, Project Number 160990. Water mains are now laid and capable of serving identified properties in CHESTNUT CRESCENT and ELATA WAY.

CITY OF BLUE MOUNTAINS, AT WINMALEE: Contract Number 966107W2, Project Number 1000543. Water mains are now laid and capable of serving identified properties in MORAY STREET, TALL TIMBERS ROAD, HEATHER GLEN ROAD and ANDREWS PLACE.

Subject to the provisions of the Sydney Water Act 1994, the owners of all lands being the identified properties on the plans will be liable for payment of water charges on and from the date of this publication of this notice.

ROBERT ROACH, Developer Activity Officer, Blacktown Commercial Centre

2nd March 2001

SYDNEY WATER

Water mains

NOTICE is hereby given that water mains as described below and shown on plans which may be inspected at the Office shown below and at the Head Office of Sydney Water Corporation, have been laid and are available for connection.

Notice is also given that, in the opinion of Sydney Water, for the identified properties on the plans, it is reasonably practicable for water to be supplied.

CITY OF LIVERPOOL, AT HOXTON PARK: Contract Number 967507W2, Project Number 1000590. Water mains are now laid and capable of serving identified properties in HARBOUR AVENUE and SAWTELL CLOSE.

Subject to the provisions of the Sydney Water Act 1994, the owners of all lands being the identified properties on the plans will be liable for payment of water charges on and from the date of this publication of this notice.

KEVIN HASTIE Developer Activity Officer Liverpool Commercial Centre

27th February 2001

SYDNEY WATER

Water mains

NOTICE is hereby given that water mains as described below and shown on plans which may be inspected at the Office shown below and at the Head Office of Sydney Water Corporation, have been laid and are available for connection.

Notice is also given that, in the opinion of Sydney Water, for the identified properties on the plans, it is reasonably practicable for water to be supplied.

CITY OF WOLLONGONG, AT BERKELEY (Regency Estate Stage 2B2). Contract Number 964469S1, Project Number 1000350. Water mains are now laid and capable of serving identified properties in WHIMBREL AVENUE, OSPREY DRIVE.

Subject to the provisions of the Sydney Water Act 1994, the owners of all lands being the identified properties on the plans will be liable for payment of water charges on and from the date of this publication of this notice.

MARGARET McTANISH Developer Activity Officer Illawarra

2nd March 2001

Other Notices

ASSOCIATIONS INCORPORATION ACT 1984

Cancellation pursuant to Section 54(2)

TAKE NOTICE that the incorporation of the following associations is cancelled by this notice pursuant to Section 54(2) of the Associations Incorporation Act 1984. The cancellation is effective on 2 February 2001.

Australian Bone Marrow Donor Registry New South Wales Support Group Inc.

D B O'CONNOR, Director-General Department of Fair Trading

ASSOCIATIONS INCORPORATION ACT 1984

Cancellation pursuant to Section 55b(2)

TAKE NOTICE that the incorporation of the following associations is cancelled by this notice pursuant to Section 55A(3) of the Associations Incorporation Act 1984 and the cancellation is effective on 2 March 2001.

- 1. Y2572515 Jetty Area Mainstreet Inc
- Y2739843 Surfrider Foundation Australia Byron Bay Chapter Inc
- Y1448030 Jewish Secular Humanistic Community (NSW) Inc
- 4. Y1654028 Sydney Wool Clearing House Inc
- 5. Y2328429 Nowra Tenpin Bowling Association Inc
- Y2504341 Port Macquarie Athletic Club Inc
- 7. Y3045733 Independent Education Foundation Inc
- 8. Y2789921 Jones Island Progress Association Inc
- 9. INC9874716 Barraba Landcare Group Inc
- 10. INC9874722 Lake-Cat-hie Schizophrenia Fellowship Inc
- 11. INC3428391 Abolish Daylight Saving Committee Inc

D B O'CONNOR, Director-General Department of Fair Trading

CASINO CONTROL ACT 1992

Order

PURSUANT to section 66(1) of the Casino Control Act 1992, the Casino Control Authority does, by this Order, approve the following amendments to the rules for the playing of the games of "Mini Baccarat", "Baccarat" and "Blackjack" in the casino operated by Star City Pty Limited under licence granted by the Casino Control Authority on 14 December 1994:

(1) Amendments to the rules for the playing of "Mini Baccarat"

(a) Mini Baccarat rule **5.6** is amended by deleting the words "Gaming Shift Manager" from sub-rules **5.6.6**

- and **5.6.7** and inserting the words "Casino Duty Manager".
- (b) Mini Baccarat rule **8.1** is amended by deleting the words "Casino Manager" from sub-rule **8.1.1** and inserting instead the words "Casino Duty Manager".

(2) Amendments to the rules for the playing of "Baccarat"

- (a) Baccarat rule 5.6 is amended by deleting the words "Gaming Shift Manager" from sub-rules 5.6.6 and 5.6.7 and inserting instead the words "Casino Duty Manager".
- (b) Baccarat rule **8.1** is amended by deleting the words "Casino Manager" and inserting instead the words "Casino Duty Manager".

(3) Amendments to the rules for the playing of "Blackjack"

(a) Blackjack rules **5.11** and **5.12** are amended by deleting the words "gaming shift manager" and inserting instead the words "Casino Duty Manager".

This Order shall take effect on and from the date of publication in the New South Wales *Government Gazette*.

Signed at Sydney, this 26th day of February 2001.

BRIAN FARRELL, Chief Executive, for and on behalf of the Casino Control Authority

DISTRICT COURT OF NEW SOUTH WALES

DIRECTION

PURSUANT to section 32 of the District Court Act 1973, I direct that the District Court shall sit in its civil jurisdiction at the place and time shown as follows:

Wollongong 10.00 a.m. 27 August 2001 (3 weeks)

Dated this 23rd day of February 2001.

R O BLANCH, Chief Judge

ELECTRICITY SUPPLY ACT 1995

TRANSGRID

LAND ACQUISITION (JUST TERMS COMPENSATION)
ACT 1991

Erratum

IT is hereby notified that in the Notice of Compulsory Acquisition of Easement published in the *Government Gazette* of the 15th September, 2000; the seventh, eighth and ninth lines of the first description in Schedule 2 should read, "1/504849, that part of Lots 14 and 15, Section M, Deposited Plan 9654 (A.C. 8493 – 176), that part of Lot 11, Section M, Deposited Plan 9654 (F.I. 11/M/9654), that part of Lots 158 ", in lieu of, "1/504849, that part of Lots 14 and 15, Deposited Plan 9654 (A.C. 8493 – 176), that part of Lots 11,10, 9 and 8, Deposited Plan 9654 (F.I.s 11,10, 9 and 8/M/9654), that part of Lots 158 ", as published;

the seventh and eighth lines of the second description in Schedule 2 should read, "1, 2 and 3/755537), that part of Lot 2, Deposited Plan ", in lieu of, "1, 2 and 3/755537), that part of Lot 100, Deposited Plan 129857 (F.I. 4/755537), that part of Lot 2, Deposited Plan ", as published;

the twelfth and thirteenth lines of the second description in Schedule 2 should read, "Plan 613260 (F.I.s 2 and 3/613260), that part of Lots 5 and 3, Deposited Plan 805874 (F.I.s 5 and 3/805874), that part ", as published;

and the fifteenth and sixteenth lines of the second description in Schedule 2 should read, "part of Lot 1782, Deposited Plan 549020 (F.I. 1782/", in lieu of, "part of Lot 109, Deposited Plan 755550 (F.I. 109/755550), that part of Lot 1782, Deposited Plan 549020 (F.I. 1782/", as published.

Dated at Sydney this 22nd day of February, 2001.

J. P. ZAHRA, Manager/Corporate

FORESTRY ACT 1916 — PROCLAMATION

(L.S.) G. SAMUELS, Governor

I, the Honourable GORDON SAMUELS AC, CVO, Governor of the State of New South Wales in pursuance of the provisions of the Forestry Act 1916, and with the advice of the Executive Council, do, by this my Proclamation, declare that the land described in the Schedule hereto is dedicated as a State Forest.

SCHEDULE

EASTERN DIVISION

Land District Of Taree; Greater Taree City Council Area; Mid North Coast Forestry Region

Middle Brother State Forest No. 284, No. 9 Extension. An area of about 28.13 hectares in the Parish of Lorne, County of Macquarie, being the land within Portion 142 delineated on plan catalogued 3884 – 666 in the Department of Information Technology and Management, Sydney. (53333)

Signed and sealed at Sydney, this seventh day of February, 2001.

By His Excellency's Command,

KIM YEADON, M. P., Minister for Forestry

GOD SAVE THE QUEEN!

GEOGRAPHICAL NAMES ACT 1966

Second Notice Of Proposal To Amend a Suburb Boundary In the Council of Camden Area

PURSUANT to the provisions of section 8 of the Geographical Names Act 1966, the Geographical Names Board hereby notifies that it proposes to amend the boundary between Narellan Vale and Mount Annan in the Council of Camden area, as indicated on map GNB3568/A2. The map may be viewed at Council of Camden Chambers,

Camden Library, Narellan Library, Bringelly shops and the office of the Geographical Names Board, Land Information Centre, Panorama Avenue Bathurst.

Any person objecting to this proposal may within one (1) month of the date of this notice, give to the Secretary of the Board notice in writing of the objection, setting out the grounds of the objection.

D M GRANT, Chairperson

Geographical Names Board PO Box 143 BATHURST NSW 2795

GEOGRAPHICAL NAMES ACT 1966

PURSUANT to the provisions of Section 10 of the Geographical Names Act 1966, the Geographical Names Board has this day assigned the geographical names listed hereunder.

Assigned Name: Henry Turner Reserve

Designation: Reserve

L.G.A.: Sutherland Shire Council

Parish: Sutherland
County: Cumberland
Latitude: 34°03'24"
Longitude: 151°06'08"
C.M.A. Map: Port Hacking
1:100,000 Map: Port Hacking 9129
Reference: GNB: 4773

Assigned Name: Bert Edmonds Reserve

Designation: Reserve

L.G.A.: Wyong Shire Council

Parish: Wallarah
County: Northumberland
Latitude: 33°15'49"
Longitude: 151°32'32"
C.M.A. Map: Toukley

1:100,000 Map: Lake Macquarie 9231

Reference: GNB: 4775

Assigned Name: Gannura Reserve

Designation: Reserve

L.G.A.: North Sydney Council

Parish: Willoughby
County: Cumberland
Latitude: 33°50'32"
Longitude: 151°12'00"
C.M.A. Map: Parramatta River
1:100,000 Map: Sydney 9130
Reference: GNB: 4776

Assigned Name: Hopkins Park Designation: Reserve

L.G.A.: North Sydney Council

Parish: Willoughby
County: Cumberland
Latitude: 33°51'01"
Longitude: 151°12'38"
C.M.A. Map: Parramatta River
1:100,000 Map: Sydney 9130
Reference: GNB: 4776

Assigned Name: Kirramingly Nature Reserve Assigned Na Designation: Reserve Designation: L.G.A.: Moree Plains Council L.G.A.:

Parish: Burranbah Courallie County: 29°44'35" Latitude: 149°40'52" Longitude: C.M.A. Map: Gurley 1:100,000 Map: Bellata 8838 Reference: GNB: 4778 Assigned Name: Severne

Designation: Trig. Station
L.G.A.: Queanbeyan City Council

Parish: Queanbeyan County: Murray
Latitude: 35°21'21"
Longitude: 149°14'24"
C.M.A. Map: Canberra
1:100,000 Map: Canberra 8727
Reference: GNB: 4785

Assigned Name: Hincksman Designation: Trig. Station

L.G.A.: Queanbeyan City Council

Parish: Queanbeyan County: Murray 35°20'42" Latitude: 149°14'15" Longitude: C.M.A. Map: Canberra 1:100,000 Map: Canberra 8727 GNB: 4786 Reference: Assigned Name: Morrissett

Designation: Trig. Station
L.G.A.: Queanbeyan City Council

Parish: Queanbeyan Murray County: 35°21'14" Latitude: 149°13'52" Longitude: C.M.A. Map: Canberra 1:100,000 Map: Canberra 8727 Reference: GNB: 4786 Assigned Name: Queanbeyan

Designation: Trig. Station
L.G.A.: Queanbeyan City Council

Parish: Queanbeyan
County: Murray
Latitude: 35°21'33"
Longitude: 149°13'55"
C.M.A. Map: Canberra
1:100,000 Map: Canberra 8727

Assigned Name: Kariong Sport and Recreation

GNB: 4786

Area

Designation: Reserve

Reference:

L.G.A.: Gosford City Council
Parish: Gosford
County: Northumberland
Latitude: 33°26'01"
Longitude: 151°17'30"
C.M.A. Map: Gosford
1:100,000 Map: Gosford 9131

Reference: GNB: 4492

Assigned Name: Mount Gibraltar
Designation: Mountain
L.G.A.: Severn Council
Parish: Lewis

Parish: Lewis
County: Clive
Latitude: 29°39'52"
Longitude: 152°00'14"
C.M.A. Map: Yellow Jacket
1:100,000 Map: Newton Boyd 9338
Reference: GNB: 4767

Assigned Name: Donnelly Trail
Designation: Track

L.G.A.: Severn Council Parish: **Bald Nob** County: Gough 29°42'48" Latitude: Longitude: 151°59'28" C.M.A. Map: Shannon Vale 1:100,000 Map: Glen Innes 9238 Reference: GNB: 4767

Assigned Name: Ettalong Beach Reserve

Designation: Reserve

L.G.A.: Gosford City Council

Parish: Patonga
County: Northumberland
Latitude: 33°31'09"
Longitude: 151°19'20"
C.M.A. Map: Broken Bay
1:100,000 Map: Sydney 9130
Reference: GNB: 4542

Assigned Name: Frank Smith Oval Designation: Reserve L.G.A.: Shire of Bogan Parish: Nyngan County: Oxley 31°34'00" Latitude: 147°12'00" Longitude: C.M.A. Map: Nyngan 1:100,000 Map: Nyngan 9334

Assigned Name: Kahibah Memorial Park

Designation: Reserve

L.G.A.: Lake Macquarie City Council

GNB: 4772

Parish:
County:
Northumberland
Latitude:
32°57'52"
Longitude:
151°42'36"
C.M.A. Map:
Wallsend
1:100,000 Map:
Reference:
GNB: 4771

Assigned Name: Wolli Creek Regional Park

Designation: Reserve

L.G.A.: Canterbury City Council

Parish: St George
County: Cumberland
Latitude: 33°56'00"
Longitude: 151°07'30"
C.M.A. Map: Botany Bay
1:100,000 Map: Sydney 9130
Reference: GNB: 4777

P. R. HARCOMBE, Deputy Chairman

Geographical Names Board

PO Box 143

Reference:

BATHURST NSW 2795

ERRATUM

HOUSING ACTS 1912

ACQUISITION OF LAND (JUST TERMS COMPENSATION) ACT 1991

Notice of Compulsory Acquisition of Easement at Minto

THE notice which appeared in *Government Gazette* No.34 of 2 February 2001, folios 551 and 552 carried some errors. The date signed by the Minister should have read "Dated Sydney 10th day of January 2001". Also the schedule should have read: "Easement to drain water 2.5 wide over an existing line of pipes within Minto Mall Shopping Centre Car Park being part of Lot 1 in Deposited Plan 260466 being that land wholly contained in Vol 14289 Fol 221, described as Proposed Easement to Drain Water 2.5 wide in Deposited Plan 1017668 and such easement shall be made appurtenant to Lots 71 and 72 in Deposited Plan 867397 and Lot 9 in Deposited Plan 730994, excluding thereout pre-existing drainage easements."

LAND ACQUISITION (JUST TERMS COMPENSATION) ACT 1991

NOTICE

I, the Hon MORRIS IEMMA, MP, Minister for Public Works and Services, pursuant to section 60(2)(b) of the Land Acquisition (Just Terms Compensation) Act 1991, notify the amount of \$18,516.40 as the maximum amount of compensation in respect of solatium for land acquisitions taking effect on or after 1 July 2001.

Dated at Sydney, this 16th day of February 2001.

The Hon MORRIS IEMMA M.P., Minister for Public Works and Services

LOTTERIES AND ART UNIONS ACT 1901

Order

I, J. Richard Face, Minister for Gaming and Racing, in pursuance of paragraph (b) of the definition of "prescribed event" in section 4D(1) of the Lotteries and Art Unions Act 1901, make the Order set forth hereunder.

Signed at Sydney, this 26th day of February 2001.

J. RICHARD FACE, M.P., Minister for Gaming and Racing

The Lotteries and Art Unions (Sweeps and Calcuttas) Order 1994 is amended by inserting in alphabetical order in Part 2 of the Table to clause 2 the following matter:

The Banjo Paterson Classic The Orange Harness Racing Club Ltd

EXPLANATORY NOTE

The objects of the Order are to specify The Banjo Paterson Classic conducted by the Orange Harness Racing Club Ltd as an event in relation to which sweeps and calcuttas may be conducted in accordance with section 4D of the Lotteries and Art Union Act 1901.

MARITIME SERVICES ACT 1935

NOTIFICATION

LIMITATION OF SPEED OF VESSELS WITHIN CERTAIN NAVIGABLE WATERS

THE Waterways Authority (the Authority), in pursuance of the provisions of Section 13SA of the Maritime Services Act 1935, does, from the date of publication of this notification in the *Government Gazette*;

- (a) REVOKE the notification appearing in *Government Gazette* No. 183 of 4 October 1985 which limits the speed of vessels in the area described as Glenbawn Dam Area; and
- (b) Limit the speed of vessels of the Class set out hereunder in the area of navigable waters described in the First Column of the "Table of Area and Maximum Speed" set out hereunder, to a speed not exceeding that stated opposite that area in the Second Column of that "Table of Area and Maximum Speed".

Class - All vessels propelled by mechanical power, except vessels engaged in an activity authorised under an Aquatic Licence issued by the Waterways Authority pursuant to Clause 8 of the Water Traffic Regulations — NSW.

TABLE OF AREA AND MAXIMUM SPEED

First Column	Second Column
Glenbawn Dam (Curra Kieth Creek) Area — The navigable waters of that part of Lake Glenbawn lying north east of a line commencing from the southern extremity of Cemetery Point in a south easterly direction to the western extremity of the point known locally as Diamond Point.	Eight Knots
Glenbawn Dam (Boat Harbour) Area — The navigable waters of that part of Lake Glenbawn lying south west of a line located approximately three (3) kilometres upstream of the dam wall and commencing on the north west extremity of Brushy Hill in a north westerly direction to a point on the opposite shore beneath a conspicuous rock slide and enclosing the area of water known as Boat Harbour.	Eight Knots
Glenbawn Dam (Northern) Area — The navigable waters of that part of Lake Glenbawn lying east of a line located approximately thirteen (13) kilometres upstream of the dam wall and commencing from the southern extremity of the point known locally as One Tree Hill in a south easterly direction across the waterway to an unnamed point on the opposite shore.	Eight Knots

Dated this 22nd day of February 2001.

MATTHEW TAYLOR, Chief Executive Waterways Authority

NATIONAL PARKS AND WILDLIFE ACT 1974

ABORIGINAL PLACE

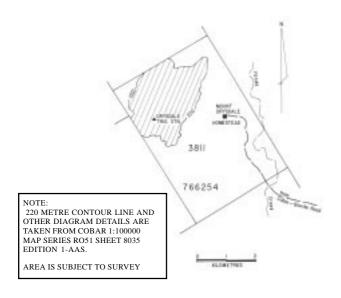
IN pursuance of the powers vested in me under section 84 of the National Parks and Wildlife Act 1974, I, the Minister for the Environment, do by this my Order, declare such of the lands described hereunder as an Aboriginal Place.

CARMEL MARY TEBBUTT, M.L.C., Minister for the Environment

Description

Western Division LGA – Cobar

County Robinson, at Mount Drysdale, about 500 hectares, being the area shown by hatching in the diagram hereunder. NPWS/ASR 26/1/20



PARLIAMENTARY REMUNERATION ACT 1989

Determination Pursuant to Section 14A of the Act

REPORT:

On 22 September 2000 the Premier, the Honourable Mr Bob Carr MP wrote to the Tribunal regarding proposed amendments to the Parliamentary Contributory Superannuation Act 1971. These amendments were contained in the Superannuation Legislation Amendment (Same Sex Partners) Bill 2000.

Pursuant to section 14A(1) of the Parliamentary Remuneration Act 1989 (the Act), the Tribunal is required to determine whether proposed amendments to the Act are warranted. Section 14A(2) of the Act requires that in making this determination the Tribunal must have regard to;

a) ...the Heads of Government Agreement, that commenced on 1 July 1996, relating to the exemption of certain State public sector superannuation schemes...including whether the amendment is consistent with that agreement and

- must have regard to the effects of any proposed amendment on the present and future liabilities of the Parliamentary Contributory Superannuation Fund, and
- c) may obtain, and have regard to, actuarial advice relating to the costs and effects of any proposed amendment.

The Tribunal examined the proposed amendments carefully and was satisfied that the amendments were warranted and issued the relevant certificate pursuant to s. 14A(3) of the Act on 2 October 2000.

Subsequent to the issue of the certificate, further advice was received from the Premier on 7 December 2000 in regard to additional amendments to the Bill. Following debate in the Legislative Council, the Bill was amended to clarify the definitions of "spouse" and "de facto partner" in regard to the provisions of the Act. Having regard to the provisions of \$14A(2) the Tribunal finds that the proposed additional amendments essentially provide the same entitlements for the same group as was provided for in the Bill to which the Tribunal's certificate of 2 October 2000 applied. The Tribunal was satisfied that the proposed amendments were warranted and issued the relevant certificate pursuant to s. 14A(3) of the Act on 14 December 2000.

On 6 February 2001 the Minister for Police, the Hon Paul Whelan MP, wrote to the Tribunal advising, pursuant to s14A(3) of the Act that he intended to proceed with the amendments contained in the Bill.

DETERMINATION:

Pursuant to Section 14A (4) of the Parliamentary Remuneration Act 1989, I determine that the amendments to the Parliamentary Contributory Superannuation Act 1971, as proposed in the Superannuation Legislation Amendment (Same Sex Partners) Bill 2000, are warranted.

Dated: 27 February 2001

THE HONOURABLE JUSTICE WALTON The Parliamentary Remuneration Tribunal

Department of Health, New South Wales, Sydney, Monday 26 February 2001.

POISONS AND THERAPEUTIC GOODS ACT 1966

ORDER UNDER CLAUSE 151(1), POISONS AND THERAPEUTIC GOODS REGULATION 1994

WITHDRAWAL OF DRUG AUTHORITY

IN accordance with the provisions of clause 151(1) of the Poisons and Therapeutic Goods Regulation 1994 an order has been made on Raymond Francis O'Brien of 84 Ridge Avenue, MALUA BAY NSW 2536, prohibiting him until further notice, as a pharmacist from supplying, or having possession of, or manufacturing drugs of addiction, or manufacturing any preparation, admixture or extract of a drug of addiction, as authorised by clauses 103 and 104 of the Regulation.

This order is to take effect on and from Wednesday 28 February 2001.

MICHAEL REID, Director-General Department of Health, New South Wales Sydney, 27 February 2001

POISONS AND THERAPEUTIC GOODS ACT, 1966

RESTORATION OF DRUG AUTHORITY

IN accordance with the provisions of clause 151 (1) of the Poisons and Therapeutic Goods Regulation 1994, a direction has been issued that the order prohibiting Dr Geoffrey McCarthy 237 Mann St, Gosford NSW, from supplying or having possession of drugs of addiction as authorised by clause 103 of the Regulation and issuing a prescription for a drug of addiction as authorised by clause 79 of the Regulation, for the purpose of his profession as a medical practitioner, shall cease to operate from Friday 2 March 2001.

MICHAEL REID, Director-General

PRIVACY AND PERSONAL INFORMATION PROTECTION ACT 1998

ORDER

I, Robert John Debus, Attorney General, in pursuance of section 31 of the Privacy and Personal Information Protection Act 1998, by this order, make the Privacy Code of Practice entitled "Law enforcement and investigative agency access to personal information contained in public registers", which is annexed to this order, as a privacy code of practice.

This order remains in force until 1 June 2001.

Signed at Sydney, this 28th day of February 2001.

Privacy Code of Practice

Law enforcement and investigative agency access to personal information contained in public registers

1. Objective of code

- 1.1 This code of practice is intended to ensure that the public register provisions in Part 6 of the Privacy and Personal Information Protection Act:
 - (a) enable nominated law enforcement and investigative agencies to access personal information contained in those registers for the purposes of fulfilling their law enforcement or investigative functions; and
 - (b) ensure that holders of public registers do not disclose to members of the public the fact that access to that personal information has been provided, if so requested by an authorised officer of the law enforcement or investigative agency.
- 2. Relevant provisions of the *Privacy and Personal Information Protection Act 1998* ("the Act")
- 2.1 Part 6 of the Act (sections 57-59) regulates the content and maintenance of, and access to, public registers.
- 2.2 Section 3 of the Act defines a public register as "a register of personal information that is required by law to be, or is made, publicly available or open to public inspection (whether or not on payment of a fee)".

- 2.3 Section 57(1) of the Act prevents public sector agencies responsible for keeping public registers from disclosing any personal information kept in a register unless the agency is satisfied that it is to be used for a purpose relating to the purpose of the register or the Act under which the register is kept (public registers and relevant enabling legislation are not established for law enforcement and investigative purposes).
- 2.4 Section 57(2) of the Act enables such agencies to require any person who inspects personal information contained in a public register to give particulars, in the form of a statutory declaration, as to the intended use of any information obtained through inspection.
- 2.5 Section 58 of the Act provides for the circumstances in which public sector agencies must suppress personal information contained on a public register, at the request of a person the subject of that information.
- 2.6 Division 3 of Part 2 of the Act provides a number of exemptions to the Information Protection Principles contained in Division 1 of Part 2 of the Act. A number of those exemptions enable law enforcement and investigative agencies to appropriately access and use personal information. These exemptions do not apply to the public register provisions of Part 6 of the Act.
- 2.7 Section 30(1) of the Act provides that a privacy code of practice may modify the application of Part 6 to any public sector agency.
- 3. Requirement that law enforcement and investigative agencies be able to confidentially access personal information contained in public registers
- 3.1 It is recognised that access to personal information held on public registers is often essential for nominated law enforcement and investigative agencies to effectively exercise their law enforcement and investigative functions.
- Such law enforcement and investigative functions include, but are not limited to, locating missing persons, persons who are under investigation, persons who are required to give evidence in proceedings (including hearings before a nominated law enforcement or investigative agency), locating the proceeds of crime, locating property in which persons suspected of engaging in criminal activity have an interest, and other investigations leading to or assisting a relevant law enforcement agency confiscate property or proceeds of crime. Public register information is often necessary to ensure that search warrants, listening device warrants, controlled operations authorities and other court processes are properly issued.
- 3.3 The effectiveness of law enforcement and investigate agency operations and the safety of members of the public may be severely jeopardised if nominated law enforcement and investigative agencies are not able to access personal information contained in public registers.
- 3.4 Law enforcement and investigative agencies should not be required to provide public sector agencies that maintain public registers with details of the purposes for which register information is sought, it being

- sufficient to state that access is required to assist them in effectively fulfilling their law enforcement and investigative functions. The provision of more detailed information could seriously compromise the privacy of individuals, as it could indicate a person has a criminal record or is suspected of involvement in crime, and could also undermine the integrity of investigations.
- It is also essential that a law enforcement and investigative agency is able to request that bodies maintaining public registers do not inform persons that information about them on the register has been accessed by that agency. There are clear public interest matters that should be considered by public sector agencies in releasing information about law enforcement and investigative agency access to registers, such as the potential for the release to compromise investigations, public safety or the safety of law enforcement or investigative officers. The public interest rationale for non-disclosure should be provided with any request to limit the release of this information. Public sector agencies should consider any request in determining whether to release such information under the Freedom of Information Act 1989 or other relevant legislation.

4. Definitions

- 4.1 Unless otherwise specified, the definitions in the *Privacy and Personal Information Protection Act* 1998 apply in this code.
- 4.2 "Access" to personal information in this code includes access by inspection, by request to the public sector agency responsible for keeping a public register that personal information be provided, and access by any other means.
- 4.3 "Authorised officer" in this code refers to an officer of a nominated law enforcement or investigative agency who has been authorised by the CEO of that agency to access public registers in the course of his or her employment.
- 4.4 "Nominated law enforcement or investigative agency" in this code refers to:
 - (a) the Independent Commission Against Corruption;
 - (b) the Police Integrity Commission;
 - (c) the NSW Police Service, or the police force or another State or Territory;
 - (d) the Australian Federal Police;
 - (e) the NSW Crime Commission; and
 - (f) the National Crime Authority.

5. Modification of Part 6 of the Act

Section 57

5.1 Subject to paragraphs 5.2-4 of this code an authorised officer of a nominated law enforcement or investigative agency has the same access to personal information on a public register, for the purpose of assisting the nominated agency to exercise its law enforcement or investigative functions, as he or she would have if the provisions of section 57(1) of the Act did not apply.

- 5.2 The application of section 57(2) of the Act is modified to enable the public sector agency, if it deems appropriate, to require an authorised officer who seeks access to the public register to provide:
 - (a) information confirming his or her identity as an authorised officer;
 - (b) confirmation by the authorised officer, or by another appropriate officer, that the personal information is being accessed to assist a nominated law enforcement or investigative agency to exercise its law enforcement or investigative functions.
- 5.3 The public sector agency may record the details of any access by an authorised officer.
- 5.4 An authorised officer, or a nominated law enforcement or investigative agency, may request that, until further notice, the public sector agency withhold from the subject of the personal information, on specified public interest grounds, details of any such access.

Section 58

- 5.5 An authorised officer of a nominated law enforcement or investigative agency has the same access to personal information that has been removed from the register, not placed on the register, or has been otherwise suppressed in accordance with section 58, where that personal information is still held by the public sector agency, as he or she would have if section 58 of the Act did not apply.
- 5.6 This access is subject to the conditions outlined at 5.2-4 above.

Section 59

5.7 The code does not modify section 59.

RETENTION OF TITLE

His Excellency the Governor, by deputation from Her Majesty The Queen, has been pleased to approve of the retention of the title "Honourable" by Mr Michael Knight following his resignation as a Member of Parliament on 12 January 2001.

UNHEALTHY BUILDING LAND ACT 1990

ENVIRONMENT PROTECTION AUTHORITY

PART AREA 588

AMENDMENT TO REVOCATION OF NOTICE AFFECTING LAND AT BLACKALLS PARK

IN pursuance of the Unhealthy Building Land Act 1990, I, Ms Lisa CORBYN, Director-General of the Environment Protection Authority:

- (a) amend the notice referred to in the Erratum to the extent described in the Erratum: and
- (b) declare that the land described in the Schedule has ceased to be declared unhealthy building land

LISA CORBYN, Director-General

ERRATUM

The notification appearing in the *Government Gazette* No. 34 of 2nd February 2001, under the heading "Environment Protection Authority, Part Area 588, Partial Revocation of Notice Affecting Land at Blackalls Park" which contains a declaration that specified land at Blackalls Park has ceased to be declared unhealthy building land is hereby amended by omitting the description James Street – Lots A – B, DP 382582; Day Street – Lots 13 to 16, DP 9140; Sara Street – Lots 1-3, 5, 8, 9, DP 9140 and inserting instead the description James Street – Lots A – B, DP 382532; Day Street - Lots 13 to 16, section B, DP 9140; Sara Street – Lots 1-3, 5, 8, 9, section 4, DP 9140.

SURVEYORS ACT 1929

Registration of Surveyors

PURSUANT to the provisions of Section 8 of the Surveyors Act 1929, the undermentioned person has been Registered as a Surveyor in New South Wales from the date shown.

Name	Address	Effective Date
LUSCOMBE,	12 Fourth Avenue	20 February 2001
Ivan Mervyn	Therton QLD 4883	

WA WATKINS, President GKA LEATHERLAND, Registrar

SURVEYORS ACT 1929

Restoration to the Register of Surveyors

PURSUANT to the provisions of Section 9B of the Surveyors Act 1929, the undermentioned persons have been restored to the Register of Surveyors with the effective date of restoration as shown.

Name	Address	Effective Date of Restoration	Original Date of Registration
BARTLETT, Peter	22 Hillcrest Parade Highfields 2289	18 December 2000	23 September 1986
SORBY, John Charles	PO Box 126 Forster 2428	22 December 2000	3 March 1989
WHELAN, Michael Christopher	PO Box 93 Glebe 2037	2 January 2001	5 October 1965
HOLT, John Robert	PO Box 67 Cronulla 2230	15 January 2001	18 March 1977
HATCH, Robert Tracey	1 Westgarth Street Northcote VIC 3070	22 January 2001	22 May 1998
			WA WATKINS, President
			GKA LEATHERLAND, Registrar

SURVEYORS ACT 1929

Removal of Name from the Register of Surveyors

PURSUANT to the provisions of Section 9 of the Surveyors Act 1929, the undermentioned Surveyor has been removed from the Register of Surveyors for the reason shown.

Name	Date of Removal	Reason	Original Registration Date
WOODLANDS, Ronald Ashley	29 January 2001	at own request	25 September 1964
			WA WATKINS, President
			GKA LEATHERLAND, Registrar

SURVEYORS (GENERAL) REGULATION 1999

Granting of Emeritus Status

PURSUANT to the provisions of Clause 32(1) of the Surveyors (General) Regulation 1999, the undermentioned Surveyor has been granted Emeritus Status in recognition of his long service and contribution to the surveying profession in New South Wales, effective 21 February 2001.

Removed from Register

Date of Original Registration

Name

WOODLANDS, Ronald Ashley	25 September 2964	29 January 2001
		WA WATKINS, President
		GKA LEATHERLAND, Registrar

TENDERS

Department of Public Works and Services

SUPPLIES AND SERVICES FOR THE PUBLIC SERVICE

TENDERS for the undermentioned Period Contracts, Supplies and Services, required for the use of the Public Service, will be received by the Department of Public Works and Services, Level 3, McKell Building, 2-24 Rawson Place, Sydney, N.S.W. 2000, up til 9.30 am on the dates shown below:

1 March 2001

013/7143	PROVISION OF BANKING SERVICES. DOCUMENTS: \$110.00 PER SET

S00/000243 CLEANING OF CORRECTIVE SERVICES ACADEMY, EASTWOOD. CATEGORY C. INSPECTION DATE & TIME: 15/02/2001 @ 10:00 AM SHARP. AREA: 1202.2 SQ. METERS. DOCUMENTS: \$27.50 PER SET

2 March 2001

003/7115 GENERAL STORES FOR THE NSW FIRE BRIGADES. DOCUMENTS: \$110.00 PER SET

13 March 2001

B5686/ CONTRACT CLEANING OF FERGUSON CENTRE, PARRAMATTA. CATEGORYA. INSPECTION DATE **00128 (913)** & TIME: 27/02/2001 @ 10:30 AM SHARP. AREA: 35200 SQ. METERS. DOCUMENTS: \$55.00 PER SET

15 March 2001

S00/00251 CLEANING FOR SYDNEY BUSES - LEICHHARDT DEPOT 01-04. CATEGORY C. INSPECTION DATE & TIME: 2/03/2001 @ 10:30 AM SHARP. AREA: 566.3 SQ. METERS. DOCUMENTS: \$27.50 PER SET

20 March 2001

S00/00102 CLEANING FOR BICENTENNIAL PARK TRUST - OFFICES & PARK AMENITIES. CATEGORY C. (695) INSPECTION DATE & TIME: 9/03/2001 @ 10:00 AM SHARP. AREA: 2,593.4 SQ. METERS.

DOCUMENTS: \$27.50 PER SET

 ${\bf 01/7161} \qquad {\bf SUPPLY} \, {\bf OF} \, {\bf EIGHT} \, {\bf AND} \, {\bf FOUR} \, {\bf PAGE} \, {\bf EXAMINATION} \, {\bf WRITING} \, {\bf BOOKLETS}.$

DOCUMENTS: \$110.00 PER SET

21 March 2001

01/7159 MOBILE CRANE, 10 TONNE. DOCUMENTS: \$110.00 PER SET

TENDER DOCUMENT FEE

Tender documents for inspection and purchase, and application forms for Expressions of Interest are available at the address above. Where charges apply for tender documents, they are not refundable, cheques and credit cards (Bankcard, Mastercard and Visa) only are acceptable, payable to Department of Public Works and Services. NO CASH payments will be accepted. Documents can be Express Posted on request at an extra cost. Non attendance of mandatory site meetings will render tenders informal.

Further information is available on the Internet (http://www.dpws.nsw.gov.au/tenders)

CHAIRMAN, State Contracts Control Board

Local Government and Statutory Authorities

SUPPLIES AND SERVICES

TENDERS for the undermentioned contracts for the purchase of goods and/or supply of services for the use of the respective Local Government bodies or statutory authorities will be received by the undersigned up until the closing times shown therein:

DEPARTMENT OF HOUSING

Tenderers are required to comply with the New South Wales Government's Code of Practice and Tendering for the Construction Industry"

WESTERN SYDNEY REGIONAL OFFICE

LAWNS/GROUND MAINTENANCE AND CLEANING

Tender closing: 10.00 a.m., Tuesday, 13th March 2001

- 1) DUNDAS / TELOPEA / CARLINGFORD / EPPING (Job No. WSG 026), 18 sites.
- 2) NORTHMEAD / WESTMEAD / NTH PARRAMATTA / WENTWORTHVILLE (Job No. WSG 028), 16 sites.
- 3) GRANVILLE (Job No. WSG 031), 17 sites.
- 4) BLACKTOWN / DOONSIDE (Job No. WSG 035), 7 sites.
- 5) ERMINGTON (Job No. WSG 038), 8 sites.

The contract period for all jobs is 1st May 2001 to 30th April 2003.

Tender Fee: \$55.00 (GST included) per tender payable by cheque or money order.

Telephone: 9891 8402 or 9891 8180.

Tender documents are available from Western Sydney Regional Office, 106-108 Church Street, Parramatta and tenders close at that office.

CENTRAL SYDNEY REGIONAL OFFICE

MAINTANANCE / REPAIRS / PAINTING

Tender Closing: 10.00 a.m., Tuesday, 13th March 2001

1) BONDI / COOGEE / RANDWICK (Job No. CSR 01/01), external repairs and painting to 26 properties.

Contact: Mick Mahaendran on 9369 9148 or Paul Rogers on 9268 3538.

PAINTERS AND MINOR REPAIRS LICENCE REQUIRED.

Tenderers must attend a mandatory pre-tender briefing session.

Tender Fee: \$55.00 (GST included) per tender.

Tender closing: 10.00 a.m., Tuesday, 20th March 2001

1) MAROUBRA (Job No. CSR 01/03), external repairs and painting to 169 properties.

Contact: Erwin Fornasier on 9314 4016 or Paul Rogers on 9552 9677.

FULL BUILDERS LICENCE REQUIRED.

Tenderers must attend a mandatory pre-tender briefing session.

Tender Fee: \$55.00 (GST included).

Tender documents are available from Central Sydney Regional Office, Level 13, 157 Liverpool Street, Sydney, the tender box is located on level 6.

SOUTH WESTERN SYDNEY REGIONAL OFFICE

UPGRADING/MAINTENANCE

Tender closing: 10.00 a.m., Tuesday, 20th March 2001

- 1) TAHMOOR (Job No. JL 318).
- 2) TAHMOOR (Job No. JL 319).
- 3) TAHMOOR (Job No. JL 320).

Supply and laying of sewer lines and connection to mains and associated works.

Tender Fee: \$55.00 (GST included), for each job number **cheque only**, to be made out to Department of Housing.

Telephone: (02) 9821 6336.

Tender documents are available from South Western Sydney Regional Office, Level 8, 23-31 Moore Street, Liverpool. The tender box is located on the ground floor.

Government Printing Service

TENDERS FOR PRINTING

TENDERS will be received up to 9.30 am on the date specified for the undermentioned printing. Envelopes containing tenders must be addressed to: Government Printer Unit 5 Block V 391 Park Road REGENTS PARK NSW 2143, and have legibly endorsed upon the face thereof the items and description of the printing for which the tender is submitted. Special envelopes are available for this purpose.

1 week closing Monday, 9.30 a.m., 12th March 2001

Tender No. 19594: Tenders are invited for the production of NSW Treasury Budget Papers 2001. The successful tenderer will be able to provide the proper security facilities and resources to undertake the task and supply the high standard of production demanded by the user of these documents. The NSW Budget Papers are produced annually at budget time and are distributed to members of Parliament, the media and are available to the public. It is imperative that the Budget Papers are delivered on time, even though there is a short lead time for the production and the successful tenderer will be required to work the weekend prior to the budget being brought down. It is anticipated that the Budget will be brought down on a Tuesday in May, the exact date is not known at time of publishing this notice. For full details please contact Gavin Potter or Kim Cooper on (02) 9743 8777.

Tender No. 19644: Tenders are invited on behalf of TAFE NSW for the film, printing, binding and distribution of The Right Choice Magazine and Bookmarks. Tender documents will be available the 5th of March 2001 in the main foyer of the Government Printing Service. Job consists of 32pp + cover for 250,000 copies and 250,000 Bookmarks. For further information contact Gavin Potter 9743 8777.

PRIVATE ADVERTISEMENTS

COUNCIL NOTICES

BALLINA SHIRE COUNCIL

Roads Act 1993

Land Acquisition (Just Terms Compensation) Act 1991

Notice of Compulsory Acquisition of Land

THE Ballina Shire Council declares, with the approval of His Excellency the Governor, that the land described in the Schedule below, excluding mines and deposits of minerals within the land, is acquired by compulsory process in accordance with the provisions of the Land Acquisition (Just Terms Compensation) Act 1991, for the purposes of the Roads Act 1993. Dated at Ballina this 15th day of February 2001. STUART McPHERSON, General Manager, Ballina Shire Council, PO Box 450, Ballina, NSW 2478.

SCHEDULE

Lot 80, DP 1009201.

[0166]

CAMPBELLTOWN CITY COUNCIL

Notice of Extension of Bush Fire Danger Period

PURSUANT to the provisions of section 82 (1) (b) of the Rural Fires Act 1997, Campbelltown City Council resolved at its meeting of 5 September 2000 to declare the period 6 September 2000 to 31 March 2001 to be the Bush Fire Danger Period. Any person wishing to light or maintain a fire in the open during this period must obtain a fire permit from the Fire Control Centre. PAUL FRANCIS TOSI, General Manager, PO Box 57, Campbelltown NSW 2560.

GLOUCESTER SHIRE COUNCIL

Rural Fires Act 1997

Notification of Revocation of Bush Fire Danger Period

NOTICE is hereby given that the Mayor of Gloucester Shire Council by instrument has revoked the Bush Fire Danger Period from 23 February 2001 to 31 March 2001, for the whole of the Gloucester Shire area. Fire Permits will not be required during this period, although landholders are reminded that any fire lit must be contained to the property on which it is lit, neighbours must be notified of any intention to light a fire and a person is to be present until the fire is extinguished in accordance with the regulations of the Act which apply at all times. N. S. McLEOD, General Manager, Gloucester Shire Council, PO Box 11, Gloucester, NSW 2422. [0171]

HORNSBY SHIRE COUNCIL

Roads Act 1993

Road Closure Notice

NOTICE is hereby given that Council, pursuant to the Roads Act 1993 and in accordance with the powers delegated to it by the Roads and Traffic Authority of

New South Wales, proposes to close Pound Road, Hornsby. Plans showing the extent of the closure will be displayed for public inspection during normal office hours at Council's Works Division, 296 Pacific Highway, Hornsby. Written submissions are invited to be received up until 29th March 2001, in respect of the proposal notified herein. Further information may be obtained by contacting Council's Traffic and Road Safety Branch between the hours of 8.30 a.m. – 5.00 p.m., Monday to Friday on 9847 6616. R. J. BALL, General Manager, Hornsby Shire Council Chambers, 296 Pacific Highway (PO Box 37), Hornsby, NSW 2077.

MACLEAN SHIRE COUNCIL

Rural Fires Act 1997 - Section 82

Notice of Revocation of Bush Fire Danger Period

NOTICE is hereby given that on 20 February 2001, the Mayor under delegated authority has revoked the Statutory Bush Fire Danger period within the Maclean Shire Council area from midnight on 23 February 2001. ROSS W. BRYANT, General Manager, Maclean Shire Council, 50 River Street, Maclean, NSW 2463.

MIDCOAST COUNTY COUNCIL (MidCoast Water)

NOTICE is given that MidCoast Water has extended sewerage supplies to the following area: The Village of Limekilns, near Tea Gardens. Plans of the above extensions are available for inspection at the Forster Office. The above lands are now liable for sewerage charges in accordance with section 553 of the Local Government Act. NEIL HANINGTON, General Manager, MidCoast County Council, Locked Bag 400, Forster, NSW 2428.

THE OBERON COUNCIL

Roads Act 1993

Renaming of Public Road - Abercrombie Road

NOTICE is hereby given that The Oberon Council has renamed the following road:

Present Name/Location

New Road Name

The road fronting what is now Abercrombie Road. known as 55-57 and 60-72
Balfour Street and the street now known as Rupert Street.

BRUCE FITZPATRICK, General Manager, Oberon Council, Council Chambers, PO Box 84, Oberon, NSW 2787. Dated 20th February 2001. [0170]

HOLBROOK SHIRE COUNCIL

Local Government Act 1993

Sale of Land for Overdue Rates

NOTICE is hereby given to the persons named hereunder that the Council of the Shire of Holbrook has resolved in pursuance of section 713 (2) (b) of the Local Government Act 1993, to sell the land described hereunder of which the persons named appear to be the owners or in which they appear to have an interest on which the amount of rates and charges stated in each case as at 31st January, 2001 is due.

Owner	Description of land	Amount of rates (including extra charges overdue)	Amount of all other rates and extra charges due and in arrears	r Total
<i>(a)</i>	<i>(b)</i>	<i>(c)</i>	(d)	<i>(e)</i>
F. M. MacDIARMID.	Lots 11-13, section C, DP 5364, 45-49 McInnes Street, Holbrook, NSW 2644.	\$7,914.05	\$2,148.50	\$10,062.55
S. J. MAHER.	Lot 20, section B, DP 5364, 11 McInnes Street, Holbrook, NSW 2644.	\$7,983.11	\$1,461.46	\$9,444.57
A.R. McLAURIN (Estate).	Lots 6-7, section 16, DP 753328, Parish of Billabung, Garryowen.	\$1,731.90	\$315.58	\$2,047.48
P. W. and P. J. MEYERS.	Lot 40, DP 4045, 12 Wallace Street, Holbrook, NSW 2644.	\$7,030.15	\$1,871.57	\$8,901.72
E. J. SMITH.	Lot 8, section 30, DP 758522, 150a Albury Street, Holbrook, NSW 2644.	\$8,135.97	\$1,581.51	\$9,717.48

In default of payment to the Council of the amount stated in Column (e) above and any other rates (including extra charges) becoming due and payable after publication of this notice, or an arrangement satisfactory to Council for payment of all such rates being entered into by the rateable person before the fixed time of sale, the said land will be offered for sale by public auction. The auction will be held at the Holbrook Shire Hall Supper Room on Friday, 25th May, 2001 at 2.00 p.m. for all properties. P. J. DALEY, General Manager, Holbrook Shire Council, PO Box 99, Holbrook, NSW 2644.

RYDE CITY COUNCIL

Roads Act 1993

Roads (General) Regulations

Naming of Public Roads – Marshall Place and Spooner Place

NOTICE is hereby given that Ryde City Council, in pursuance of the abovementioned Act, assigns the road names as shown hereunder:

Description of Road Proposed Name

The road at 52-60 Epping Road, North Ryde, known as Lots 357-361, Marshall Place

DP 28914

The road at 62-70 Epping Road, North Ryde, known as Lots 6-10,

Spooner Place

DP 25498

MICHAEL G. McMAHON, General Manager, Ryde City Council, Civic Centre, Devlin Street, Ryde, NSW 2112.

[0168]

SNOWY RIVER SHIRE COUNCIL

Sale of Land for Upain Rates and Charges

Section 713 – Local Government Act 1993

NOTICE is hereby given to the persons named hereunder, that Snowy River Shire Council has resolved, in pursuance to section 713 of the Local Government Act 1993, to sell the land described hereunder of which the persons named appear to be the owners, or in which they appear to have an interest and on which amount of rates in each case, as at 20th February 2001, is due:

Owners or persons having an interest in the land	Description of the land	Total Outstanding \$
U C WELLSMORE & CO PTY LTD 5414388J Mortgage to Commonwealth Bank of Australia	Lot 21, DP 714179, Parish of Myack, Robert Street, Berridale	12,340.10
TURNOCK PTY LTD S996183 Caveat by Paul Investments Pty Ltd and Tramlor Pty Ltd	Lot 18, DP 261695, Parish of Myack, 19 Roberson Street, Berridale	19,432.30
Murray Julian Gladstone McHUGH, Kerrie Ann DICKASON and TARSO PTY LTD W203430 Mortgage to Westpac Banking Corporation	Lot 37, DP 261695, Parish of Myack, 7 Wullwye Street, Berridale	11,446.99
Louise Penelope BONNEFIN I537907 Mortgage to IBM Employees Credit Union Limited	Lot 87, DP 756681, Parish of Bullenbalong	2,798.51
Daniel John GILDER E552061V Caveat by Robyn Pamela Gilder	Lot 11, DP 812177, Parish of Bobundara	4,295.58
Robert Henry ALFERINK and Pamela Jean ALFERINK W452477 Mortgage to Australia and New Zealand Banking Group Limited	Lot 51, DP 756714, Parish of Murroo	3,115.16
Robert William THOMPSON and Michelle Denise THOMPSON X539731 Mortgage to Commonwealth Bank of Australia	Lot 3, DP 618581, 45 Mary Street, Berridale, Parish of Coolamatong	8,237.56

In default of payment to the Council of the amount stated above and any other rates (including extra charges), becoming due and payable after publication of this notice before the time fixed for the sale, the land will be offered for sale by public auction at the Council Chambers, Myack Street, Berridale, on Saturday, 16 June 2001. H. R. McKINNEY, General Manager, Snowy River Shire Council, 2 Myack Street, Berridale, NSW 2628.

ESTATE NOTICES

NOTICE of intended distribution of estate.-Any person having any claim upon the estate of DREW ASHLEY RUSSELL, late of 61/100 High Street, Kirribilli, in the State of New South Wales, panel beater, who died on 17th March, 1999, must send particulars of their claim to the administrator, Maurice Francis Russell, c.o. Messrs. Steve Masselos & Co., Solicitors, PO Box A988, Sydney South 1235, within one (1) calendar month from publication of this notice. After that time the administrator may distribute the assets of the estate having regard only to the claims of which at the time of distribution he has notice. Letters of Administration were granted by the Supreme Court of New South Wales on 15th February, 2001. STEVE MASSELOS & CO., A Solicitor Corporation, 2nd Floor, 114-120 Castlereagh Street, Sydney, NSW 2000, PO Box A988, Sydney South NSW 1235, (DX 305, Sydney), tel.: (02) 9264 7022.[0167]

NOTICE of intended distribution of estate.—Any person having any claim upon the estate of VASIL CHRIS, late of Ashfield, in the State of New South Wales, who died on 14th March, 2000, must send particulars of his claim to the executors, c.o. Kencalo & Ritchie, Solicitors, 96 Moore Street, Liverpool, within one (1) calendar month from publication of this notice. After that time the executors may distribute the assets of the estate having regard only to the claims of which at the time of distribution they have notice. Probate was granted in New South Wales on 24th August, 2000. KENCALO & RITCHIE, Solicitors, 96 Moore Street, Liverpool, NSW 2170 (DX 5003, Liverpool), tel.: (02) 9602 8333.

NOTICE of intended distribution of estate.—Any person having any claim upon the estate of LORNA MARGARET CRUDEN, late of 50 Allen Street, Leichhardt, in the State of New South Wales, widow, who died on 13th September, 2000, must send particulars of their claim to the executor, Robert Cruden, c.o. Colquhoun & Colquhoun, Solicitors, 588 Darling Street, Rozelle, within one (1) calendar month from publication of this notice. After that time the executor may distribute the assets of the estate having regard only to the claims of which at the time of distribution he has notice. Probate was granted in New South Wales on 21st February, 2001. COLQUHOUN & COLQUHOUN, Solicitors, 588 Darling Street, Rozelle, NSW 2039.

NOTICE of intended distribution of estate.—Any person having any claim upon the estate of BERNICE KATHLEEN JAMES, late of 5 Walker Street, Merrylands, in the State of New South Wales, widow, who died on 9th August, 2000, must send particulars of their claim to the executor, Denis John Hall, c.o. Maclarens, Solicitors, 232 Merrylands Road, Merrylands, within one (1) calendar month from publication of this notice. After that time the executor may distribute the assets of the estate having regard only to the claims of which at the time of distribution he has notice. Probate was granted in New South Wales on 20th February, 2001. MACLARENS, Solicitors, 232 Merrylands Road, Merrylands, NSW 2160 (DX 25406, Merrylands), tel.: (02) 9682 3777.

NOTICE of intended distribution of estate.—Any person having any claim upon the estate of ERIC WILFRED HEAUME, late of 35 Telopea Street, Mount Colah, in the State of New South Wales, retired, who died on 10th December, 2000, must send particulars of his claim to the executrix, Valerie Rose Heaume, c.o. Collins & Thompson, Solicitors, 189 Pacific Highway, Hornsby NSW 2077, within one (1) calendar month from publication of this notice. After that time the executrix may distribute the assets of the estate having regard only to the claims of which at the time of distribution she have notice. Probate was granted in New South Wales on 20 February, 2001. COLLINS & THOMPSON, Solicitors, 189 Pacific Highway, Hornsby NSW 2077 (DX 9691, Hornsby), tel.: (02) 9476 2788. [0181]

1143

NOTICE of intended distribution of estate.—Any person having any claim upon the estate of WINIFRED ELIZABETH CARTER, late of Malabar, in the State of New South Wales, home duties, who died on 27th December, 2000, must send particulars of his claim to the executors, Lorraine Winsome Latter and Dominique Robert Bowen, c.o. A. E. Whatmore, G. C. M. Gee & Co., Solicitors, 5/46 Burns Bay Road, Lane Cove NSW 2066, within one (1) calendar month from publication of this notice. After that time the executors may distribute the assets of the estate having regard only to the claims of which at the time of distribution they have notice. Probate was granted in New South Wales on 19 February, 2001. A. E. WHATMORE, G. C. M. GEE & CO., Solicitors, 5/46 Burns Bay Road, Lane Cove NSW 2066 (DX 23306, Lane Cove), tel.: (02) 9427 0400.

NOTICE of intended distribution of estate.—Any person having any claim upon the estate of DOROTHY MARJORIE DAISY GULLOTTA, late of St Meowie Home, 140 Reservoir Road, Blacktown, in the State of New South Wales, home duties, who died on 16th May, 1998, must send particulars of his claim to the Administrator, Edward Bernard Morris (aka Ted Morris), c.o. Doherty Partners, Solicitors, 227 George Street, Liverpool, within one (1) calendar month from publication of this notice. After that time the Administrator may distribute the assets of the estate having regard only to the claims of which at the time of distribution he has notice. Letters of Administration were granted in New South Wales on 19th February, 2000. DOHERTY PARTNERS, Solicitors, 227 George Street, Liverpool, NSW 2170 (DX 5034, Liverpool), tel.: (02) 9601 7300. [0183]

NOTICE of intended distribution of estate.—Any person having any claim upon the estate of GWENDOLINE SARA ELIZABETH SNELL, late of Umina, in the State of New South Wales, pensioner, who died on 26th November, 2000, must send particulars of his claim to the executors, Christopher Joseph Kimber and Michael William Kimber, c.o. Peninsula Law, Solicitors, 103-105 Blackwall Road, Woy Woy or their agents Turner Whelan, Solicitors, Level 2, 162 Goulburn Street, Sydney, within one (1) calendar month from publication of this notice. After that time the executors may distribute the assets of the estate having regard only to the claims of which at the time of distribution they have notice. Probate was granted in New South Wales on 14th February, 2001. PENINSULA LAW, Solicitors, 103-105 Blackwall Road, Woy Woy, NSW 2256 (DX 8806 and 8807, Woy Woy), tel.: (02) 4342 1111. [0186] NOTICE of intended distribution of estate.—Any person having any claim upon the estate of EDNA VIOLET WALLACE, late of Dolphin Point, in the State of New South Wales, widow, who died on 11th January, 2001, must send particulars of his claim to the executor, Stephen Wallace, c.o. Makinson & d'Apice, Solicitors, Level 18, 68 Pitt Street, Sydney, within one (1) calendar month from publication of this notice. After that time the executor may distribute the assets of the estate having regard only to the claims of which at the time of distribution he has notice. Probate was granted in New South Wales on 21st February, 2001. MAKINSON & d'APICE, Solicitors, 68 Pitt Street, Sydney, NSW 2000 (DX 296, Sydney), tel.: (02) 9233 7788.

COMPANY NOTICES

NOTICE of winding up Order.—BUILD MAX CORPORATION PTY LIMITED (In liquidation), ACN 079 720 353.—On 19th February 2001, the Supreme Court of New South Wales, Equity Division, made an Order that the company be wound up by the Court and appointed Max Christopher Donnelly to be official liquidator. Dated this 21st day of February 2001. MAX CHRISTOPHER DONNELLY, Official Liquidator, c.o. Ferrier Hodgson, Chartered Accountants, Level 17, 2 Market Street, Sydney, NSW 2000.

NOTICE of voluntary liquidation.—JOUNAM PTY LIMITED, ACN 065 067 914.—Notice is hereby given that at an extraordinary general meeting of the members of the abovenamed company duly convened and held on 26th February 2001, a special resolution was passed that the company be placed into voluntary liquidation and that F. J. MacDonald be appointed liquidator. Dated this 26th February 2001. F. J. MacDONALD, Liquidator, c.o. K. B. Raymond & Co., 37 Erskine Street, Sydney, NSW 2000.

NOTICE of proceeding of winding up.-STEADFAST CONTRACTING PTY LTD, ACN 082 782 518.-A proceeding for the winding up of Steadfast Contracting Pty. Ltd., ACN 082 782 518, was commenced by the Plaintiff, Tabak Cement Rendering Pty. Ltd., ACN 061 323 779, on 20th December 2000 and will be heard by the Supreme Court of New South Wales at Queens Square, Sydney at 11.00 a.m. on 19th March 2001. Any person intending to appear at the hearing must file a Notice of Appearance with the prescribed form, together with any affidavit on which the person intends to rely, and serve a copy of the notice and any affidavit on the Plaintiffs at the Plaintiff's address for service at least 3 days before the date fixed for hearing. Copies of documents filed may be obtained from the Plaintiff's address for service. The Plaintiffs address for service is LOUGH & WELLS, Lawyers, 200 Keira Street, Wollongong, NSW 2500 (DX 5213, Wollongong). [0175]

NOTICE of general meeting.—MERLAN PTY LIMITED (In voluntary liquidation), ACN 000 940 250.—Notice is hereby given that a general meeting of the members of the company will be held at 10.15 am on Monday 26th March 2001, at Level 5, 14 Martin Place, Sydney. The Agenda will be to hold the Final Meeting of the Company and receive an account of how the winding up has been conducted. Dated 26th February 2001. STEPHEN B. HUMPHRYS, Liquidator, c.o. White Iliffe, Chartered Accountants, Level 5, 14 Martin Place, Sydney, NSW 2000.

NOTICE to creditor or person claiming to be a creditor of intention to declare a first and final dividend.— HARLEQUIN AUSTRALIA PTY LIMITED (In liquidation), ACN 065 725 117.—A first and final dividend is to be declared on 27th April, 2001 in respect of the company. You are required formally to prove your debt or claim on or before 28th March, 2001. If you do not, I shall exclude your claim from participation, and I shall proceed to make a final dividend without having regard to it. Dated 28th February, 2001. P. M. SHEAR, Official Liquidator, Harlequin Australia Pty Limited (In liquidation), c.o. Ernst & Young, Chartered Accountants, 321 Kent Street, Sydney, NSW 2000, tel.: (02) 9248 5388.

NEW SOUTH WALES GOVERNMENT GAZETTE No. 46