

OF THE STATE OF NEW SOUTH WALES

Number 19 Friday, 11 January 2002

Published under authority by the Government Printing Service

### **LEGISLATION**

#### **Proclamations**

### Gaming Machines Act 2001 No 127— Proclamation

JAMES JACOB SPIGELMAN, Lieutenant-Governor

I, the Honourable James Jacob Spigelman, Lieutenant-Governor of the State of New South Wales, with the advice of the Executive Council, and in pursuance of section 2 of the *Gaming Machines Act* 2001, do, by this my Proclamation, appoint 11 January 2002 as the day on which sections 44, 210 (1) and 211 of that Act, and clause 1 of Schedule 1 to that Act, commence.

Signed and sealed at Sydney, this 9th day of January 2002.

L.S.

By His Excellency's Command,

J. RICHARD FACE, M.P., Minister for Gaming and Racing

GOD SAVE THE QUEEN!

#### **Explanatory note**

The object of this Proclamation is to commence the provisions of the *Gaming Machines Act 2001* that prohibit the displaying of gambling-related signs in relation to hotels and registered clubs and that enable the making of regulations of a savings or transitional nature.

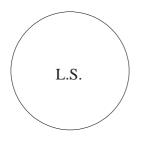
### Wollongong Sportsground and Old Roman Catholic Cemetery Legislation Amendment (Transfer of Land) Act 2001 No 103—Proclamation

#### JAMES JACOB SPIGELMAN, Lieutenant-Governor

I, the Honourable James Jacob Spigelman, Lieutenant-Governor of the State of New South Wales, with the advice of the Executive Council, and in pursuance of section 2 of the *Wollongong Sportsground and Old Roman Catholic Cemetery Legislation Amendment (Transfer of Land) Act 2001*, do, by this my Proclamation, appoint 11 January 2002 as the day on which that Act commences, except:

- (a) section 5, and
- (b) Schedule 1 [5] to the extent that it inserts section 12B into the *Wollongong Sportsground Act 1986*, and
- (c) Schedule 2 [3].

Signed and sealed at Sydney, this 9th day of January 2002.



By His Excellency's Command,

JOHN AQUILINA, M.P., Minister for Land and Water Conservation

GOD SAVE THE QUEEN!

p01-260-p03.843 Page 1

Wollongong Sportsground and Old Roman Catholic Cemetery Legislation Amendment (Transfer of Land) Act 2001 No 103—Proclamation

#### **Explanatory note**

The object of this Proclamation is to commence the *Wollongong Sportsground and Old Roman Catholic Cemetery Legislation Amendment (Transfer of Land) Act 2001* except for certain provisions relating to the closure of parts of a public road and:

- (a) reclassification of some of the land as community land for the purposes of the *Local Government Act 1993*, and
- (b) dedication of some of the land for the purposes of public recreation for administration by the Wollongong Sportsground Trust, and
- (c) dedication of some of the land as part of Andrew Lysaght Park.

This proclamation is made under section 2 of the Wollongong Sportsground and Old Roman Catholic Cemetery Legislation Amendment (Transfer of Land) Act 2001.

### Regulations

# Gaming Machines (Savings and Transitional) Regulation 2002

under the

Gaming Machines Act 2001

His Excellency the Lieutenant-Governor, with the advice of the Executive Council, has made the following Regulation under the *Gaming Machines Act 2001*.

J. RICHARD FACE, M.P., Minister for Gaming and Racing

#### **Explanatory note**

Section 44 of the *Gaming Machines Act 2001* prohibits the display of gambling-related signs in relation to hotels and clubs and is to commence before the rest of that Act commences. In order to enable the section to have effect from its commencement, this Regulation provides for certain references in that section to be construed in accordance with existing terminology under the *Liquor Act 1982* and the *Registered Clubs Act 1976*.

This Regulation comprises or relates to matters of a savings or transitional nature.

This Regulation is made under the *Gaming Machines Act 2001*, including clause 1 of Schedule 1.

r01-432-p02.835

Clause 1

Gaming Machines (Savings and Transitional) Regulation 2002

## Gaming Machines (Savings and Transitional) Regulation 2002

#### 1 Name of Regulation

This Regulation is the *Gaming Machines (Savings and Transitional) Regulation 2002.* 

#### 2 Commencement

This Regulation commences on 11 January 2002.

#### 3 Definition

In this Regulation:

*the Act* means the *Gaming Machines Act* 2001.

#### 4 Construction of certain references

- (1) A reference in section 44 of the Act:
  - (a) to an approved gaming machine in a hotel is taken to be a reference to an approved gaming device within the meaning of the *Liquor Act 1982*, and
  - (b) to an approved gaming machine in a registered club is taken to be a reference to an approved gaming device within the meaning of the *Registered Clubs Act 1976*, and
  - (c) to a hotelier or a hotel is a reference to a hotelier or a hotel within the meaning of the *Liquor Act 1982*, and
  - (d) to a registered club is a reference to a registered club within the meaning of the *Registered Clubs Act 1976*.
- (2) This clause ceases to have effect on the commencement of section 4 of the Act.

### Occupational Health and Safety Amendment (Penalty Notices) Regulation 2002

under the

Occupational Health and Safety Act 2000

His Excellency the Lieutenant-Governor, with the advice of the Executive Council, has made the following Regulation under the *Occupational Health and Safety Act* 2000.

JOHN DELLA BOSCA, M.L.C., Special Minister of State

#### **Explanatory note**

The object of this Regulation is to amend Schedule 2 to the *Occupational Health* and *Safety Regulation 2001* to prescribe additional offences in respect of which penalty notices may be served and to correct an incorrect cross-reference. In particular, the Regulation provides that a penalty notice may be served:

- (a) on an employer for an offence of failing to ensure the health, safety or welfare at work of the employer's employees, and
- (b) on an employer for an offence of failing to ensure the health or safety of persons other than employees while they are at the employer's place of work, and
- (c) on a self-employed person for an offence of failing to ensure the health or safety of persons other than employees while they are at the self-employed person's place of work.

This Regulation is made under the *Occupational Health and Safety Act 2000*, including sections 33 (the general regulation-making power) and 108 (Penalty notices for certain offences).

r01-367-p02.837 Page 1

Clause 1

Occupational Health and Safety Amendment (Penalty Notices) Regulation 2002

## Occupational Health and Safety Amendment (Penalty Notices) Regulation 2002

#### 1 Name of Regulation

This Regulation is the *Occupational Health and Safety Amendment* (*Penalty Notices*) Regulation 2002.

#### 2 Amendment of Occupational Health and Safety Regulation 2001

The Occupational Health and Safety Regulation 2001 is amended as set out in Schedule 1.

#### 3 Notes

The explanatory note does not form part of this Regulation.

Occupational Health and Safety Amendment (Penalty Notices) Regulation 2002

Amendments Schedule 1

#### Schedule 1 Amendments

(Clause 2)

#### [1] Schedule 2 Penalty notices

Insert in appropriate order in the part of Schedule 2 relating to offences under the Act:

Section 8 (1)	1000	9450	Employer fails to ensure health/safety/welfare of employees
Section 8 (2)	1000	9451	Employer allows risk to health/safety of non-employees
Section 9	1000	9452	Self-employer allows risk to health/safety of non-employees

#### [2] Schedule 2

Omit "Clause 171 (1)" where firstly occurring. Insert instead "Clause 170 (1)".

### **Rules**

# **District Court Amendment (Tutors) Rule 2001**

under the

District Court Act 1973

The District Court Rule Committee made the following rule of court under the *District Court Act 1973* on 12 December 2001.

J G Cowen

Secretary to the Rule Committee

### **Explanatory note**

The object of this Rule is to amend Part 45, rule 4 of the *District Court Rules 1973* to remove a superfluous reference to married women.

r01-404-p01.894 Page 1

Clause 1

District Court Amendment (Tutors) Rule 2001

### **District Court Amendment (Tutors) Rule 2001**

#### 1 Name of Rule

This Rule is the District Court Amendment (Tutors) Rule 2001.

#### 2 Amendment of District Court Rules 1973

The District Court Rules 1973 are amended as set out in Schedule 1.

#### Schedule 1 Amendment

(Clause 2)

#### Part 45, rule 4

Omit "(including a married woman)" from rule 4 (2).

### **NSW Agriculture**

#### PLANT DISEASES ACT 1924

Section 4(1)

#### PROCLAMATION P121

Proclamation to regulate the importation, introduction and bringing into New South Wales of Red Imported Fire Ant, and things which might introduce that pest into New South Wales.

#### HIS EXCELLENCY JAMES JACOB SPIGELMAN, Lieutenant Governor

I, the Hon James Jacob Spigelman, Lieutenant Governor of the State of New South Wales with the advice of the Executive Council, and pursuant to section 4(1) of the *Plant Diseases Act 1924*, being of the opinion that it is necessary to do so in order to prevent the introduction into the State of the pest Red Imported Fire Ant regulate the importation, introduction or bringing into New South Wales of:

- · Any live Red Imported Fire Ant; and
- The things specified in Schedule 1 and the other things specified in this proclamation.
- Any live Red Imported Fire Ant may only be brought into the State with the approval of the Chief, Division of Plant Industries and in accordance with any conditions specified in that approval.
- 2. Subject to 1., no thing of any nature or kind whatsoever may be brought into the State if there is on or in the thing any live Red Imported Fire Ant.
- 3. A shipping container, timber product, or any other thing of any nature or kind whatsoever that has been stored on the ground, that has been in that part of the State of Queensland that is within 5 kilometres of a place where Red Imported Fire Ant has at any time been found, may be brought into the State only if the thing is accompanied by:
  - a Plant Health Certificate, or
  - a Plant Health Assurance Certificate

certifying that one or other of the two Conditions for Entry set out below has been complied with.

- 4. A thing specified in Schedule 1, that has been in that part of the State of Queensland specified in Schedule 2, may be brought into the State only if the thing is accompanied by:
  - · a Plant Health Certificate, or
  - a Plant Health Assurance Certificate,

#### certifying:

• that the thing has not been within that part of Queensland that is within 5 kilometres of a place where Red Imported Fire Ant has at any time been found,

or

• that one or other of the two Conditions for Entry set out below has been complied with.

#### **Conditions for entry**

#### 1. Treatment

1.2. The thing has been treated, stored and transported, in a manner approved by the Chief, Division of Plant Industries, so as to destroy all life stages of Red Imported Fire Ant and, after treatment, to guard against the risk of infestation;

and

1.3. The Plant Health Certificate or the Plant Health Assurance Certificate, as appropriate, certifies the date and method of treatment and specifies the measures taken to guard against the risk of infestation after treatment.

#### 2. Property freedom

- 2.2. Either
- 2.2.1. The property from which the thing was consigned, dispatched or sent in Queensland has been inspected and accredited as being free of Red Imported Fire Ant by an authorised officer of the Queensland Department of Primary Industries, in a manner approved by the Chief, Division of Plant Industries,

or

2.2.2. The property from which the thing was consigned, dispatched or sent in Queensland has been inspected within the 28 days preceding the issue of the Plant Health Certificate or the Plant Health Assurance Certificate by an authorised officer of the Queensland Department of Primary Industries and found to be free of Red Imported Fire Ants;

and

- 2.3. The property from which the thing was consigned, dispatched or sent in Queensland (the **first property**) has not within the 28 days preceding the issue of the Plant Health Certificate or the Plant Health Assurance Certificate received anything from any property (the **second property**) that is within 5 kilometres of a place where Red Imported Fire Ant has been found, unless prior to receipt of the thing at the first property there was issued a Plant Health Certificate or a Plant Health Assurance Certificate certifying that –
- 2.3.1. condition 1. above had been satisfied in respect of the thing;

or

2.3.2. condition 2.2 had been satisfied in respect of the second property.

#### **Definitions**

In this Proclamation -

a. A thing is taken to have been stored on the ground if it has been stored in direct contact either with the soil or any plant material growing in or attached to the soil or on any area of concrete, asphalt, asphaltic concrete, or other paving. The following words and phrases have the meaning indicated:

*Chief, Division of Plant Industries* means the Chief, Division of Plant Industries of the New South Wales Department of Agriculture.

*machinery* means any vehicle, equipment or other mechanical apparatus of any kind which has at any time been used –

- in relation to agriculture (including horticulture, turf farming and nurseries), or
- for moving or disturbing soil.

containerised plants means any plant in a container in potting media or soil, or with potting media or soil attached.

**Plant Health Certificate** means a Plant Health Certificate issued by an authorised officer of the Queensland Department of Primary Industries.

**Plant Health Assurance Certificate** means a Plant Health Assurance Certificate issued by a person authorised by the Queensland Department of Primary Industries to issue Plant Health Assurance Certificates.

*plant mulch* means any organic plant mulch including bark, wood chips, hay, straw, and sugar cane bagasse.

**Red Imported Fire Ant** means the pest Red Imported Fire Ant (Solenopsis invicta).

*soil* includes potting mixes, any forms of manufactured potting media, pebbles and gravel.

*turf* means any grass sod with soil or potting media attached.

*containers* means bins, bags, crates and pallets used for harvesting, packing or transporting containerised plants, plant mulch, turf or soil.

timber products means sleepers, logs, fire wood, pallets and sawn timber.

#### SCHEDULE 1

Baled hay, baled straw, containerised plants, containers, machinery, plant mulch, soil, turf.

#### SCHEDULE 2

The Cities of Brisbane, Caloundra, Gold Coast, Ipswich, Logan, and Redcliffe and the Shires of Beaudesert, Boonah, Caboolture, Esk, Gatton, Kilcoy, Laidley, Maroochy, Noosa and Pine Rivers.

**Note:** For further information, contact the New South Wales Department of Agriculture on (02) 63913576. **P121** is the Department's reference.

Signed and sealed at Sydney this 9th day of January 2002.

By His Excellencyís Command,

RICHARD AMERY, M.P., Minister for Agriculture

#### STOCK DISEASES ACT 1923

#### PROCLAMATION No. 544-JDG

Proclamation to restrict the importation and introduction into the State of goats on account of Johneís disease.

#### HIS EXCELLENCY JAMES JACOB SPIGELMAN, Lieutenant Governor

I, the Hon James Jacob Spigelman, Lieutenant Governor of the State of New South Wales, with the advice of the Executive Council, in pursuance of section 11B of the Act, and being of the opinion that any goats originating from or which have moved through a control or residual area might be infected with Johneís disease (*Mycobacterium paratuberculosis*) or might carry or spread Johneís disease, restrict the importation and introduction into the State of any goats from a control or residual zone, as set out in the Schedule.

#### **SCHEDULE**

### Movement from or through a residual zone outside of the State into the State

A. A person must not bring goats originating from or which have moved through a residual zone outside of the State, or cause or permit such goats to be brought, into the State, unless:

- (a) the goats are transported in a vehicle directly or via an approved facility to:
  - an abattoir, where the goats are slaughtered, or
  - · a slaughter-only sale; or
- (b) the goats:
  - originate from a monitored negative herd, and
  - have not subsequently lost their status of monitored negative, and
  - are transported in a vehicle, directly or via an approved facility, into the State, and
  - are accompanied by a completed Declaration form, indicating details of their status of monitored negative, which is given to the person to whom the goats are delivered; or
- (c) the goats:
  - originate from a non-assessed herd that has been subjected to an approved test with negative results, and
  - are transported in a vehicle, directly or via an approved facility, into the State; and
  - are accompanied by a completed Declaration form, indicating those results, which is given to the person to whom the goats are delivered; or
- (d) the goats are moved in accordance with a written permit issued by an inspector in circumstances that are of a kind approved from time to time by the Chief, Division of Animal Industries.

### Movement from or through a control zone outside of the State into the State

B. A person must not bring goats originating from or which have moved through a control zone outside of the State, or cause or permit such goats to be brought into the State, unless:

- (a) the goats are transported in a vehicle directly or via an approved facility to:
  - an abattoir, where the sheep are slaughtered, or
  - · a slaughter-only sale; or
- (b) the goats:
  - originate from a non-assessed or monitored negative herd, and
  - are accompanied by a completed Declaration form indicating that status, which is given to the person to whom the goats are delivered; or
- (c) the goats are moved in accordance with a written permit issued by an inspector in circumstances that are of a kind approved from time to time by the Chief, Division of Animal Industries.

### General conditions relating to goats infected or suspected to be infected with Johneis disease

C. A person must not bring, or cause or permit to be brought, into New South Wales, or transport, or cause to be transported, within New South Wales, goats from a Johneís disease in goats infected or suspect herd, unless those goats are brought into New South Wales and transported within New South Wales directly by vehicle for slaughter, directly or via an approved feedlot or a slaughter-only sale, or otherwise in accordance with a written permit issued by an inspector in circumstances that are of a kind approved from time to time by the Chief, Division of Animal Industries.

#### **Definitions**

In this Proclamation:

*approved facility* means a facility that is approved from time to time by a District Veterinarian;

approved feedlot means a feedlot that transports all its stock directly to slaughter, and is authorised from time to time in writing by the Chief, Division of Animal Industries as a feedlot to which stock from any part of the residual area may be moved;

*approved test* means a test that is approved from time to time by the Chief, Division of Animal Industries;

control zone means Victoria and South Australia;

**Declaration form** means a Declaration form of Johneís disease status as approved from time to time by the Chief, Division of Animal Industries;

directly means without off loading stock from a vehicle en route:

*herd* means a group of animals maintained as a discrete unit;

*monitored negative* has the same meaning as in the Australian Johneís Disease Market Assurance Program for Goats published from time to time by Animal Health Australia, 26-28 Napier Close, Deakin ACT 2600;

**non-assessed** in relation to a herd, means a herd that is not infected or suspected of being infected with Johneís disease, that is not in quarantine on account of Johneís disease, and that is not monitored negative;

residual zone means Tasmania; and

*slaughter-only sale* means a sale that is held in accordance with the written approval of a Senior Field Veterinary Officer.

#### Note.

- It is an offence under section 20 of the Act to contravene a provision of this Proclamation. Maximum penalty for such an offence is \$11,000 and \$22,00 if the sheep are diseased.
- Goats from Johneís disease infected, suspect or quarantined herds are not permitted to enter New South Wales except for slaughter, directly or via a slaughter-only sale, or otherwise except in accordance with a written permit issued by an inspector under the New South Wales Stock Diseases Act 1923.
- There are restrictions on the movement of goats from a residual area of the State into the Protected (Control) Area of the State. These restrictions are contained in a Notification in which the Minister for Agriculture, pursuant to Section 11A of the Act, has declared the Protected (Control) Areas and restricted area as regards Johneis disease in goats.
- A person who receives a completed Declaration form is advised to retain it as evidence of compliance with this Proclamation.
- A map of the Protected (Control) Area and residual area as regards Johneis disease in goats is published on the NSW Department of Agriculture internet web site at http://www.agric.nsw.gov.au/jd/
- P544-JDG is the NSW Department of Agricultureís reference.
- For further information, contact the New South Wales Department of Agriculture on (02) 6391 3691.

Signed and sealed at Sydney this 9th day of January 2002.

By His Excellencyís Command

RICHARD AMERY, M.P., Minister for Agriculture

GOD SAVE THE QUEEN!

#### STOCK DISEASES ACT 1923

Proclamation No. 543-BJD

Proclamation to restrict the importation and introduction into the State of cattle on account of Johneís disease.

HIS EXCELLENCY JAMES JACOB SPIGELMAN, Lieutenant Governor

I, the Hon JAMES JACOB SPIGELMAN, Lieutenant Governor of the State of New South Wales, with the advice of the Executive Council,

- I. in pursuance of sections 3(2)(a) and 11B of the Stock Diseases Act 1923 (ithe Actî), revoke Stock Diseases Proclamation No 537 published in *Government Gazette* No 42 of 31 March 2000 at pages 2700-2702, restricting the importation of certain stock into New South Wales from Victoria and Tasmania due to Johneís disease, and any Proclamation revived as a result of that revocation; and
- II. in pursuance of section 11B of the Act, and being of the opinion that any cattle originating from or which have moved through a control or residual zone might be infected with Johneís disease (specifically bovine strains of *Mycobacterium paratuberculosis* commonly known as bovine Johneís disease) or might carry or spread Johneís disease, restrict the importation and introduction into the State of any cattle from a control or residual zone, as set out in the Schedule.

#### **SCHEDULE**

### Movement from or through a control zone outside of the State into the Protected Area of the State

A. A person must not bring cattle originating from or which have moved through a control zone outside of the State, or cause or permit such cattle to be brought, into the Protected Area of the State, unless:

#### (a) the cattle:

- are transported in a vehicle directly, or via an approved facility, to:
  - an abattoir, where the cattle are slaughtered, or
  - a slaughter-only sale, or
  - an approved feedlot, or
  - a Protected (Control) Area, or
- are steers and originate from a non-assessed herd;

or

#### (b) the cattle:

- originate from a monitored negative herd, and
- have not subsequently lost their status of monitored negative, and
- are transported in a vehicle directly, or via an approved facility, into the Protected Area of the State, and
- are accompanied by a completed Declaration form, indicating details of their status of monitored negative, which is given to the person to whom the cattle are delivered; or

#### (c) the cattle:

- originate from a non-assessed herd that has been subjected to an approved test with negative results, and
- are transported in a vehicle directly, or via an approved facility, into the Protected Area of the State and
- are accompanied by a completed Declaration form, indicating those results, which is given to the person to whom the cattle are delivered; or

#### (d) the cattle:

- originate from a non-assessed or monitored negative herd in a protected zone or in a free zone outside of the State, and
- are transported through the control zone in a vehicle directly or via an approved facility, into the Protected Area of the State; or
- (e) the cattle are moved in accordance with a written permit issued by an inspector in circumstances that are of a kind approved from time to time by the Chief, Division of Animal Industries.

### Movement from or through a residual zone outside of the State into the Protected Area of the State

- B. A person must not bring cattle originating from or which have moved through a residual zone outside of the State, or cause or permit such cattle to be brought into the Protected Area of the State, unless:
- (a) the cattle are transported in a vehicle directly to:
  - an abattoir, where the cattle are slaughtered, or
  - · an approved feedlot, or
  - a slaughter-only sale; or

#### (b) the cattle:

- · originate from a monitored negative herd, and
- have not subsequently lost their status of monitored negative, and
- are transported in a vehicle directly, or via an approved facility, into the Protected Area of the State, and
- are accompanied by a completed Declaration form, indicating details of their status of monitored negative, which is given to the person to whom the cattle are delivered; or

#### (c) the cattle:

- originate from a non-assessed herd that has been subjected to an approved test with negative results, and
- are transported in a vehicle directly, or via an approved facility, into the Protected Area of the State, and
- are accompanied by a completed Declaration form, indicating those results, which is given to the person to whom the cattle are delivered; or

#### (d) the cattle:

- originate from a non-assessed or monitored negative herd in a control zone or in a protected zone or in a free zone outside of the State, and
- are transported through the residual zone in a vehicle directly, or via an approved facility, into the Protected Area of the State; or
- (e) the cattle are moved in accordance with a written permit issued by an inspector in circumstances that are of a kind approved from time to time by the Chief, Division of Animal Industries.

### Movement from or through a control zone outside of the State into a Protected (Control) Area of the State

C. A person must not bring cattle originating from or which have moved through a control zone outside of the State, or cause or permit such cattle to be brought, into a Protected (Control) Area of the State, unless:

#### (a) the cattle:

- are transported in a vehicle directly, or via an approved facility, to:
- an abattoir, where the cattle are slaughtered, or
- · a slaughter-only sale, or
- · an approved feedlot, or
- are steers and originate from a non-assessed herd; or

#### (b) the cattle:

- originate from a non-assessed or monitored negative herd, and
- are accompanied by a completed Declaration form indicating that status, which is given to the person to whom the cattle are delivered; or

#### (c) the cattle:

- originate from a non-assessed or monitored negative herd in a protected zone or in a free zone outside of the State, and
- are transported through the control zone in a vehicle directly, or via an approved facility, into the Protected (Control) Area of the State; or
- (d) the cattle are moved in accordance with a written permit issued by an inspector in circumstances that are of a kind approved from time to time by the Chief, Division of Animal Industries.

### Movement from or through a residual zone outside of the State into a Protected (Control) Area of the State

- D. A person must not bring cattle originating from or which have moved through a residual zone outside of the State, or cause or permit such cattle to be brought, into a Protected (Control) Area of the State, unless:
  - (a) the cattle:
  - are transported in a vehicle directly, or via an approved facility, to:
    - an abattoir, where the cattle are slaughtered, or
    - a slaughter-only sale, or
    - an approved feedlot, or
  - are steers and originate from a non-assessed herd;

#### (b) the cattle:

- originate from a monitored negative herd, and
- have not subsequently lost their status of monitored negative, and
- are transported in a vehicle directly, or via an approved facility, into the Protected (Control) Area of the State, and

• are accompanied by a completed Declaration form, indicating details of their status of monitored negative, which is given to the person to whom the cattle are delivered; or

#### (c) the cattle:

- originate from a non-assessed herd that has been subjected to an approved test with negative results, and
- are transported in a vehicle directly, or via an approved facility, into the Protected (Control) Area of the State, and
- are accompanied by a completed Declaration form, indicating those results, which is given to the person to whom the cattle are delivered; or

#### (d) the cattle:

- originate from a non-assessed or monitored negative herd in a control zone or in a protected zone or in a free zone outside of the State, and
- are transported through the residual zone in a vehicle directly, or via an approved facility, into the Protected (Control) Area of the State; or
- (e) the cattle are moved in accordance with a written permit issued by an inspector in circumstances that are of a kind approved from time to time by the Chief, Division of Animal Industries.

### General conditions relating to cattle infected or suspected to be infected with bovine Johneís disease

E A person must not bring, or cause or permit to be brought, into New South Wales, or transport, or cause or permit to be transported, within New South Wales, cattle from a bovine Johneís disease infected or suspect herd, unless those cattle are brought into New South Wales and transported within New South Wales directly by vehicle for slaughter, directly or via an approved feedlot or a slaughter-only sale, or otherwise in accordance with a written permit issued by an inspector in circumstances that are of a kind approved from time to time by the Chief, Division of Animal Industries.

#### **Definitions**

In this Proclamation:

*approved facility* means a facility that is approved from time to time by a District Veterinarian;

approved feedlot means a feedlot that transports all its stock directly to slaughter, and is authorised in writing by the Chief, Division of Animal Industries as a feedlot to which stock from a control or residual zone may be moved;

*approved test* means a test that is approved from time to time by the Chief, Division of Animal Industries;

*control zone* means Victoria and that part of South Australia other than the bovine Johneís disease protected zone as established from time to time under South Australian legislation;

**Declaration form** means a Declaration form for Johneís disease status as approved from time to time by the Chief, Division of Animal Industries;

*directly* means without off-loading cattle from a vehicle en route;

free zone means Western Australia;

*herd* means a group of animals maintained as a discrete unit;

*monitored negative* has the same meaning as in the Australian Johneís Disease Market Assurance Program for Cattle published from time to time by Animal Health Australia, 26-28 Napier Close, Deakin ACT 2600;

**non-assessed** in relation to a herd, means a herd that is not infected or suspected of being infected with Johneís disease, that is not in quarantine on account of Johneís disease, and that is not monitored negative;

**Protected Area** means the Protected Area, as regards Johneís disease in cattle, as declared by the Minister pursuant to section 11A of the Act;

**Protected (Control) Area** means a Protected (Control) Area, as regards Johneís disease in cattle, as declared by the Minister pursuant to section 11A of the Act;

protected zone means Queensland, the Northern Territory, Flinders Municipality within the State of Tasmania, and that part of South Australia declared to be a bovine Johneís disease protected zone as established from time to time under South Australian legislation;

*residual zone* means Tasmania, other than the Flinders Municipality;

*slaughter-only sale* means a sale for stock that is held in accordance with the written approval of a Senior Field Veterinary Officer.

#### Note.

- It is an offence under section 20 of the Act to contravene a provision of this Proclamation. Maximum penalty for such an offence is \$11,000 and \$22,00 if the sheep are diseased.
- There are also restrictions on the movement of cattle from a Protected (Control) Area of the State into the Protected Area of the State. These restrictions are contained in a Notification in which the Minister for Agriculture, pursuant to section 11A of the Act, has declared the Protected Area and Protected (Control) Areas, as regards Johneís disease in cattle.
- A Protected (Control) area is an area of New South Wales with a moderate prevalence of a disease (section 11A(1A) of the Act). A Protected Area is an area of the New South Walers where there is a lower prevalence of a disease (section 11A(1B) of the Act.
- A person who receives a completed Owner/Vendor Declaration form is advised to retain it as evidence of compliance with this Proclamation.
- A map of the Protected Area and the Protected (Control) Area as regards Johneis disease in cattle is published in the NSW Department of Agriculture internet web site at <a href="http://www.agric.nsw.gov.au/jd/">http://www.agric.nsw.gov.au/jd/</a>
- P543-BJD is the NSW Department of Agricultureís reference.
- For further information, contact the New South Wales Department of Agriculture on (02) 3691 3689.

Signed and sealed at Sydney this 9th day of January 2002

By His Excellencyis Command

RICHARD AMERY, M.P., Minister for Agriculture

GOD SAVE THE QUEEN!

#### STOCK DISEASES ACT 1923

Notification No. 1680 - OJD

ìDaisybankî Quarantine Area – Laggan

I, RICHARD AMERY MP, Minister for Agriculture, pursuant to section 10 of the Stock Diseases Act 1923 (ëthe Actí), declare the land described in the Schedule to be a quarantine area on account of the presence or suspected presence of Johneís disease in sheep, goats, and deer (other than fallow deer) (ithe stockî).

**Note:** It is an offence under section 20C(1)(c) of the Act to move any of the stock or cause or permit any of the stock to be moved out of a quarantine area, unless they are moved in accordance with a permit under section 7(6) or an order under section 8(1)(b) or when all of the conditions set out in section 20C(3) are satisfied.

The course of action to be taken by the owner or occupier of the land in the quarantine area or the owner or person in charge of the stock in the quarantine area shall be as ordered by an inspector.

Dated this 3rd day of January 2002.

RICHARD AMERY, M.P., Minister for Agriculture

#### SCHEDULE

Owner: Henry Sidney THOMPSON

Shire Area: Crookwell

Parish: Laggan

Land: Lots 3, 4, 5 and 6 in DP 131618

Lots 11, 12, 13, 14, 15, 16, 150, 151, 171, 253, 254, 275, 283, 284 and 298 in DP 753043

Road Permit 58/2

#### STOCK DISEASES ACT 1923

Notification 1672

Footrot Protected Areas

I, RICHARD AMERY MP, Minister for Agriculture, pursuant to Section 11A of the Stock Diseases Act 1923 (ithe Acti):

(a) revoke Stock Diseases Notification No. 1636 published in *Government Gazette* No. 113 of 20 July 2001, and any other previous Notifications declaring lands as footrot protected areas.

- (b) declare the lands described in Schedule A to be protected areas as regards the disease footrot in sheep and goats. (Those lands are referred to as in NSW Footrot Protected Areasî, and are represented generally on the map titled in New South Wales Footrot Areas.i)
- (c) declare the lands in Schedule B to be protected (control) areas as regards the disease footrot in sheep and goats. (Those lands are referred to as iNSW Footrot Protected (Control) Areasî, and are represented generally on the map titled iNew South Wales Footrot Areas.i)
- (d)prohibit a person from moving sheep or goats into any protected area or protected (control) area referred to in paragraphs (b) and (c), unless:
- (i) the sheep or goats are moved in accordance with a permit under section 7(6) of the Act; or
- (ii) the sheep or goats are moved in accordance with an order under section 8(1)(b) of the Act; or
- (iii) all of the following conditions are satisfied:
  - i the sheep or goats are infected only with footrot, sheep lice, Brucella ovis infection or Johneis disease (or only with more than one of those diseases); and
  - i the sheep or goats are transported in a vehicle directly to an abattoir for the slaughter of the sheep or goats or directly to a sale approved by a Senior Field Veterinary Officer for stock infected only with one or more of those diseases; or
- (iv) the sheep or goats are not infected with footrot and one or more of the following conditions are satisfied:
  - i the sheep or goats are transported in a vehicle from any protected area referred to in paragraph (b) directly to any other protected area referred to in paragraph (b);
  - i the sheep or goats are transported in a vehicle from any protected (control) area referred to in paragraph (c) directly to any other protected (control) area referred to in paragraph (c);
  - i the sheep or goats are accompanied by a completed Owner/Vendor Declaration of Footrot Freedom form, as approved by the Chief, Division of Animal Industries (ithe declarationi), and that declaration is given to the person to whom the sheep or goats are delivered.
- (e) Unless otherwise specified, in this Notification a reference to a Rural Lands Protection District includes all land in that district, and a reference to a Division or part of a Division of a Rural Lands Protection District includes all land in that Division or part of a Division. Rural Lands Protection Districts are established under the Rural Lands Protection Act 1998.

This Notification commences on 1 January 2002.

**Note:** A person who receives a declaration pursuant to subparagraph (c)(iv) is advised to retain it as evidence of compliance with this Notification.

#### SCHEDULE A

#### NSW FOOTROT PROTECTED AREAS

#### North East Footrot Protected Area

The Rural Lands Protection Districts of Casino, Grafton, Kempsey and Tweed/Lismore.

#### New England Footrot Protected Area

Divisions A, B, C, D, I, and J of the Northern New England Rural Lands Protection District.

#### North West Footrot Protected Area

The Rural Lands Protection Districts of Moree, Narrabri, Northern Slopes, and Tamworth.

#### **Hunter Footrot Protected Area**

The Rural Lands Protection Districts of Gloucester, Hunter, and Maitland.

#### Western Division Footrot Protected Area

The Rural Lands Protection Districts of Balranald, Bourke, Brewarrina, Broken Hill, Cobar, Hillston, Milparinka, Wanaaring, Wentworth and Wilcannia.

#### Orana Footrot Protected Area

The Rural Lands Protection Districts of Coonabarabran, Coonamble, Mudgee/Merriwa, Nyngan, Walgett and Divisions A and D of Dubbo Rural Lands Protection District.

#### Central West Footrot Protected Area

The Rural Lands Protection Districts of Condobolin, Forbes, Molong, and Division A of the Central Tablelands Rural Lands Protection District.

#### South East Footrot Protected Area

The Rural Lands Protection Districts of Bombala, Cooma, South Coast, and Moss Vale.

#### Riverina Footrot Protected Area

The Rural Lands Protection Districts of Hay and Riverina,

Divisions A, B and C of the Murray Rural Lands Protection District,

Divisions A and B of the Wagga Wagga Rural Lands Protection District,

Division A, and the parts of Divisions C and D within the Kosciuszko National Park, of the Gundagai Rural Lands Protection District.

The part of Division F within the Kosciuszko National Park of the Hume Rural Lands Protection District, and

Divisions A and C, and the part of Division D east of the Main Canal Road from the Sturt Highway junction to the southern boundary of that Division, of the Narrandera Rural Lands Protection District.

#### **SCHEDULE B**

#### NSW FOOTROT PROTECTED (CONTROL) AREAS

#### New England Footrot Protected (Control) Area

The Armidale Rural Lands Protection District, and

Divisions E, F, G, and H of the Northern New England Rural Lands Protection District.

#### Orana Footrot Protected (Control) Area

Divisions B and C of the Dubbo Rural Lands Protection District.

#### Central West Footrot Protected (Control) Area

The Young Rural Lands Protection District, and

Divisions B, C, D, E, F, G and H of Central Tablelands Rural Lands Protection District.

#### South East Footrot Protected (Control) Area

The Rural Lands Protection Districts of Braidwood, Goulburn, and Yass.

#### Riverina Footrot Protected (Control) Area

Division D of the Murray Rural Lands Protection District,

Divisions C and D of the Wagga†Wagga Rural Lands Protection District,

Division B, and the part of Division D west of the Main Canal Road from the Sturt Highway junction to the southern boundary of the Division, of Narrandera Rural Lands Protection District, and the parts of the Hume Rural Lands Protection District being:

i the part of Division A north of the Billabong Creek bounded by the Murray and Wagga†Wagga Rural Lands Protection Districts and the boundary with Division B, the part of Division C commencing where the 10 Mile Creek intersects the Division C boundary at Holbrook, then in a westerly direction along 10 Mile Creek to the junction with the Billabong Creek, then along Billabong Creek to the intersection with the Divisional boundary at Morven, then northerly along the Divisional boundary through Cookardinia to the northern boundary with the Wagga†Wagga Rural Lands Protection District, then south by the Division C boundary to the point of commencement,

 the part of Division E commencing where the Wagga Wagga – Tumbarumba Road meets the Divisional boundary at Carabost, then south west along the Wagga Wagga – Tumbarumba Road to Broadleaf Road at Rosewood, then east along Broadleaf Road to the boundary of the Hume Rural Lands Protection District, then along the boundary of Division E to the commencement point,

and the parts of the Gundagai Rural Lands Protection District being:

- · Division B, and
- the part of Division D between Jugiong, the Murrumbidgee River, the Tumut River, the Kosciuszko National Park and the boundary with Yass Rural Lands Protection District (but not including the land within the boundaries of Brungle Creek, Brungle Road and the Brungle Creek Road and the Yass Road to Tumut of the Gundagai Rural Lands Protection District).

Dated: 3 January 2002

RICHARD AMERY, M.P., Minister for Agriculture



### **Department of Land and Water Conservation**

#### **Land Conservation**

#### FAR WEST REGIONAL OFFICE

**Department of Land and Water Conservation** 45 Wingewarra Street (PO Box 1840), Dubbo, NSW 2830

Phone: (02) 6883 3000 Fax: (02) 6883 3099

#### APPOINTMENT OF TRUST BOARD MEMBERS

PURSUANT to section 93 of the Crown Lands Act 1989. the persons whose names are specified in Column 1 of the Schedule hereunder are appointed, for the terms of office specified in that Column, as members of the trust board for the reserve trust specified opposite thereto in Column 2, which has been established and appointed as trustee of the reserve referred to opposite thereto in Column 3 of the Schedule.

> JOHN AQUILINA, M.P., Minister for Land and Water Conservation

#### SCHEDULE 1

COLUMN 1 COLUMN 2 COLUMN 3 Christopher John Penrose Park **FRASER** Recreation (new member)

Reserve No. 34483 Public Purpose: Public Reserve Trust Recreation

Notified: 17 May 1902 Locality: Silverton File Reference: WL90R68

For a period commencing this day and expiring 1 May 2002.

#### APPOINTMENT OF ADMINISTRATOR TO MANAGE A RESERVE TRUST

PURSUANT to section 117, Crown Lands Act 1989, the person specified in Column 1 of the Schedule hereunder is appointed as administrator for the term also specified in Column 1, of the reserve trust specified thereto in Column 2, which is trustee of the reserve referred to in Column 3 of the Schedule.

> JOHN AQUILINA, M.P., Minister for Land and Water Conservation

#### SCHEDULE 1

COLUMN 1 COLUMN 2 COLUMN 3 John Thomas Lake Menindee Reserve No. 86859 **BRENNAN** Public Purpose: Plantation Plantation Reserve Trust Notified: 13 September 1968 File Reference: WL90R57

For a term commencing 18 October 2001 and expiring 17 October

#### **GOULBURN OFFICE**

**Department of Land and Water Conservation** 159 Auburn Street (PO Box 748), Goulburn, NSW 2580

Fax: (02) 4828 6730 Phone: (02) 4828 6725

#### REVOCATION OF RESERVATIONS OF CROWN **LANDS**

PURSUANT to section 90 of the Crown Lands Act 1989. the reservations of Crown lands specified in Column 1 of the Schedule hereunder is revoked to the extent specified opposite thereto in Column 2 of the Schedule.

JOHN AQUILINA, M.P., Minister for Land and Water Conservation

#### **SCHEDULE**

#### COLUMN 1

#### COLUMN 2

7.35 hectares.

Part being Lot 1, DP 1034744 and

Lot 1, DP 1034746 of about

Land District: Cooma Shire: Snowy River Parish: Jinderboine, Clyde,

Eucumbene and Nimmo

County: Wallace

Location: Jindabyne and Eucumbene Dam Walls Reserve No.: 56146 Purpose: from Sale Generally Date of Notification: 11 May 1923

Torrens Title Identifier: 1/1034744 and 1/1034746

File No.: GB 01 H 142

#### NOTIFICATION OF CLOSING OF A ROAD

IN pursuance of the provisions of the Roads Act 1993, the road hereunder described is closed an the land comprised therein ceases to be public road and the rights of passage and access that previously existed in relation to the road are extinguished.

JOHN AQUILINA, M.P., Minister for Land and Water Conservation

#### Description

#### SCHEDULE 1

Parish – Manton; County – King Land District - Yass Local Government Area – Yass Shire Council

Lots 43, 44 and 45, DP 1017267 (not being land under the Real Property Act). File Reference: GB01 H 254.TC

Note: On closing, the title for the land in Lots 43, 44 and 45 remains vested in Yass Shire Council as operational land.

#### **GRAFTON OFFICE**

#### **Department of Land and Water Conservation** 76 Victoria Street (Locked Bag 10), Grafton, NSW 2460 Phone: (02) 6640 2000 Fax: (02) 6640 2035

#### APPOINTMENT OF ADMINISTRATOR TO MANAGE A RESERVE TRUSTS

PURSUANT to section 117, Crown Lands Act 1989, the person specified in Column 1 of the Schedules hereunder are appointed as administrator for the term also specified in Column 1, of the reserve trust specified opposite thereto in Column 2, which is trustee of the reserve referred to in Column 3 of the Schedules.

> JOHN AQUILINA, M.P., Minister for Land and Water Conservation, Minister for Fair Trading.

#### SCHEDULE 1

COLUMN 1 COLUMN 2 COLUMN 3

Lachland Francis McLEOD

Yamba Pilot Station (R8920) Reserve Trust

Reserve No. 8920 Public Purpose: Pilot

Station

Notified: 4 May 1889 File Reference: GF01 R 56

For a term commencing 11 January 2002 and expiring 10 April 2002.

#### SCHEDULE 2

COLUMN 1 COLUMN 2 COLUMN 3

Karen Gladys **HEMBROW** 

Woolgoolga Beach Reserve Trust

Reserve No. 63076 Public Purpose: Public Recreation and

Resting Place Notified: 27 November 1931

Reserve No. 72664 Public Purpose: Public

Recreation

Notified: 2 April 1948 File Reference: GF81 R 320

For a term commencing this day and expiring 10 July 2002.

#### DEDICATION OF CROWN LAND FOR A PUBLIC **PURPOSE**

PURSUANT to section 80 of the Crown Lands Act 1989, the Crown lands specified in Column 1 of the Schedules hereunder are dedicated for the public purposes specified opposite thereto in Column 2 of the Schedules.

> JOHN AQUILINA, M.P., Minister for Land and Water Conservation and Minister for Fair Trading

> > Dedication No. 1002195

Public Purpose: Public Park

#### SCHEDULE 1

COLUMN 1 COLUMN 2

Land District: Bellingen L.G.A.: Coffs Harbour City Council

Parish: Comlaroi County: Fitzroy Locality: Lowanna Lots 7002 and 7003 D.P. No. 92633#

Area: 4.734 hectares File Reference: GF98 R 61

Reserve 47069 for Cemetery, notified 29 November 1911,

is hereby revoked by this notification.

# Please note that the above Lot numbers marked # are for Departmental use only.

Dedication No. 1002197

Public Purpose: Public Park

#### SCHEDULE 2

COLUMN 1 COLUMN 2

Land District: Grafton L.G.A.: Coffs Harbour City

Council

Parish: Bagawa County: Fitzroy Locality: Nana Glen Lot 7003, D.P. No. 93112# Area: 1.503 hectares File Reference: GF98 R 62

Reserve 57568 for Cemetery, notified 7 November 1924,

is hereby revoked by this notification.)

# Please note that the above Lot number marked # is for

Departmental use only.

#### **GRIFFITH OFFICE**

### **Department of Land and Water Conservation** 2nd Floor, Griffith City Plaza,

120-130 Banna Avenue (PO Box 1030), Griffith, NSW 2680 Phone: (02) 6962 7522 Fax: (02) 6962 5670

#### NOTIFICATION OF CLOSING OF PUBLIC ROAD

IN pursuance of the provisions of the Roads Act 1993, the road hereunder described is closed and the land comprised therein ceases to be a public road and the rights of passage and access that previously existed in relation to the road are extinguished.

> Hon. JOHN J. AQUILINA M.P. Minister for Land and Water Conservation

#### Description

Land District — Griffith; Shire — Griffith

Road closed: Lot 1, DP 1030762 at Griffith, Parish of Jondaryan, County of Cooper (not being land under the Real Property Act). File No.: GH99 H 95.

Note: On closing, the land within Lot 1 remains vested in Council as operational land for the purposes of the Local Government Act 1993. Council's reference: 147:HB

#### APPOINTMENT OF CORPORATION TO MANAGE RESERVE TRUST

PURSUANT to section 95 of the Crown Lands Act 1989, the corporation specified in Column 1 of the Schedule hereunder is appointed to manage the affairs of the reserve trust specified opposite thereto in Column 2, which is trustee of the reserve referred to in Column 3 of the Schedule.

> JOHN AQUILINA M.P., Minister for Land and Water Conservation

#### SCHEDULE 1

COLUMN 1 COLUMN 2 COLUMN 3 Griffith City North Lake Reserve No. 1002998 Public Purpose: Public Council Wyangan (R1002998) Recreation Reserve Trust Notified: This day File Reference: GH01R05

#### RESERVATION OF CROWN LAND

PURSUANT to section 87 of the Crown Lands Act 1989, the Crown land specified in Column 1 of the Schedule hereunder is reserved as specified opposite thereto in Column 2 of the Schedule.

> JOHN AQUILINA, M.P., Minister for Land and Water Conservation.

#### **SCHEDULE**

COLUMN 1 COLUMN 2 Land District: Mirrool Reserve No. 1002998 Local Government Area: Public Purpose: Public Recreation

Griffith City Council Parish: Wyangan County: Cooper Locality: Griffith D.P. Lot 308 751743 394 751743

397 751743 398 751743 399 751743

400 751743 404 751743 405 751743

406

751743 Area: 307.69 hectares File No. GH01R05

#### ESTABLISHMENT OF RESERVE TRUST

PURSUANT to section 92(1) of the Crown Lands Act 1989, the reserve trust specified in Column 1 of the Schedule hereunder is established under the name stated in that Column and is appointed as trustee of the reserve specified opposite thereto in Column 2 of the Schedule.

> JOHN ACQUILINA, M.P., Minister for Land and Water Conservation

#### **SCHEDULE**

COLUMN 1 COLUMN 2

North Lake Wyangan Reserve No. 1002998

(R1002998) Reserve Trust Public purpose: Public Recreation

Notified: This day File Reference: GH01R05 Area: 307.69 hectares

#### MAITLAND OFFICE

Department of Land and Water Conservation Newcastle Road (PO Box 6), East Maitland, NSW 2323 Phone: (02) 4934 2280 Fax: (02) 4934 2252

#### NOTIFICATION OF CLOSING OF ROAD

IN pursuance of the provisions of the Roads Act 1993, the road hereunder described is closed and the land comprised therein ceases to be a public road and the rights of passage and access that previously existed in relation to the road are extinguished.

JOHN ACQUILINA, M.P., Minister for Land and Water Conservation and Minister for Fair Trading

#### Description

Parish – Tomalla; County – Hawes Land District – Scone Local Government Area – Scone

Road Closed: Lots 1 to 13, DP 1035838 at Tomalla (not being land under the Real Property Act). File Reference: MD00 H103.

Note: In accordance with section 44 of the Roads Act 1993, the Crown consents to the land in Lots 1 to 13 (incl) DP 1035838 being vested in the Scone Shire Council as operational land, to be given by the Council as compensation for other land acquired by the Council for the purposes of the Roads Act. (Council's Reference DA 194/99).

#### MOREE OFFICE

Department of Land and Water Conservation Frome Street (PO Box 388), Moree, NSW 2400 Phone: (02) 6752 5055 Fax: (02) 6752 1707

#### **CORRECTION NOTICE**

NOTIFICATIONS which appeared in the *Government Gazette* of 8th August 1997, folio 6125-6, under the heading "NOTIFICATION OF CLOSING OF ROADS" are amended as follows:

JOHN AQUILINA, M.P., Minister for Land and Water Conservation

Land District –Narrabri; Council – Walgett/Narrabri Shire; Parish – Burren East; County – Jamison.

Following the description and immediately preceding the file number add "being Lot 3 in Deposited Plan 1035534". File No.: ME96 H 23.

Land District – Narrabri; Council – Walgett Shire; Parish – Burren East; County – Jamison.

Following the description and immediately preceding the file number add "being Lots 2 and 3 in Deposited Plan 1035534". File No.: ME96 H 24.

#### **NOWRA OFFICE**

Department of Land and Water Conservation 64 North Street (PO Box 309), Nowra, NSW 2541

Phone: (02) 4423 0122 Fax: (02) 4423 3011

### APPOINTMENT OF ADMINISTRATOR TO MANAGE A RESERVE TRUST

PURSUANT to section 117 of the Crown Lands Act 1989, the person specified in Column 1 of the Schedule hereunder is appointed as administrator for the term also specified in Column 1, of the reserve trust specified opposite thereto in Column 2, which is trustee of the reserve referred to in Column 3 of the Schedule.

JOHN AQUILINA, M.P., Minister for Land and Water Conservation

File No.: NA01R26

#### SCHEDULE 1

COLUMN 1 COLUMN 2 COLUMN 3 Timothy Shoalhaven Heads Reserve No. 1003018 WILKINSON Bushland Public Purpose: Land Assessment (R1003018) **Environmental Protection** & Management Reserve Trust and Public Recreation Notified: 19 October 2001 Co-ordinator,

Resource Knowledge Unit, Sydney/South Coast Region Department of Land and

Water Conservation

For a term commencing 11 January 2002 and expiring 11 July 2002.

#### ESTABLISHMENT OF RESERVE TRUST

PURSUANT to section 92(1) of the Crown Lands Act 1989, the reserve trust specified in Column 1 of the Schedule hereunder is established under the name stated in that Column and is appointed as trustee of the reserve specified opposite thereto in Column 2 of the Schedule.

JOHN AQUILINA, M.P., Minister for Land and Water Conservation

#### SCHEDULE 1

COLUMN 1 COLUMN 2

Shoalhaven Heads Bushland (R1003018) Reserve Trust

Reserve No. 1003018 Public Purpose: Environmental Protection and Public Recreation Notified: 19 October 2001 File Reference: NA01R26

#### **ORANGE OFFICE**

### Department of Land and Water Conservation 92 Kite Street (PO Box 2146), Orange, NSW 2800

Phone: (02) 6393 4300 Fax: (02) 6362 3896

### NOTIFICATION OF PROPOSED CLOSING OF ROADS

IN pursuance of the provisions of the Roads Act 1993, I propose to consider the closing of the roads hereunder described.

All persons interested are hereby called upon to set forth in writing and forward to the officer specified in the notice for the purpose, within one month from the date of publication of this notice, any objections or submissions which may appear to them to exist to this proposal.

RICHARD AMERY, M.P., Minister for Land and Water Conservation

#### Descriptions

#### Land District and L.G.A. - Bathurst

Bathurst City Council. Proposed closing of the part of the public road (part Gormans Hill Road) separating part Lot 17 in DP 750357 from Part Lot 156 in DP 750357, Parish and County of Bathurst. Objections/submissions should be forwarded to the Manager, Resource Access and Compliance, Department of Land and Water Conservation, PO Box 2146, Orange 2800. File reference: OE02H16.

#### Land District and L.G.A. - Bathurst

Bathurst City Council. Proposed closing of the part of the public road (part Stewart Street, Bathurst) separating Lot 1 Section 21A in DP 758065 from Lot 2 Section 22A in DP 758065, City, Parish, County of Bathurst. Objections/submissions should be forwarded to the Manager, Resource Access and Compliance, Department of Land and Water Conservation, PO Box 2146, Orange 2800. File reference: OE02H17.

#### Land District and L.G.A. - Bathurst

Bathurst City Council. Proposed closing of part of the public road (part Old Eglington Road) west of Lot 1 in DP 1018033 and part west of Lot 6 in DP 855329, Parish and County of Bathurst. Objections/submissions should be forwarded to the Manager, Resource Access and Compliance, Department of Land and Water Conservation, PO Box 2146, Orange 2800. File reference: OE02H18.

#### Land District and L.G.A. – Bathurst

Bathurst City Council. Proposed closing of the part of the public road (part Hope Street, Bathurst) separating Part Lot 1 in DP 799786 from Part Lot 10 Section 49 in DP 758065, City, Parish, County of Bathurst. Objections/submissions should be forwarded to the Manager, Resource Access and Compliance, Department of Land and Water Conservation, PO Box 2146, Orange 2800. File reference: OE02H19.

#### Land District and L.G.A. – Bathurst

Bathurst City Council. Proposed closing of the part of the public road (part Peel Street, Bathurst) separating Lot 1 Section 22A in DP 758065 from Part Lot 13 in DP 789511, City, Parish, County of Bathurst. Objections/submissions should be forwarded to the Manager, Resource Access and Compliance, Department of Land and Water Conservation, PO Box 2146, Orange 2800. File reference: OE02H20.

#### Land District and L.G.A. – Orange

Proposed closing of part of the public road (part Carthew Road) south of Part Lot 101 in DP 1029123, Parish Orange, County of Bathurst. Objections/submissions should be forwarded to the Manager, Resource Access and Compliance, Department of Land and Water Conservation, PO Box 2146, Orange 2800. File reference: OE01H379.

#### TAREE OFFICE

Department of Land and Water Conservation 102-112 Victoria Street (PO Box 440), Taree, NSW 2430 Phone: (02) 6552 2788 Fax: (02) 6552 2816

#### **ERRATUM**

IN the notice appearing in the NSW *Government Gazette* No 196, Folio 10683, dated 21 December 2001 under the heading "APPOINTMENT OF CORPORATION TO MANAGE RESERVE TRUST", for reserve 89597 delete "Notified: 26 September 5791" and insert "Notified: 26 September 1975".

JOHN AQUILINA, M.P., Minister for Land and Water Conservation and Minister for Fair Trading

#### NOTIFICATION OF CLOSING OF ROAD

IN pursuance of the provisions of the Roads Act 1993, the road hereunder described is closed and the land comprised therein ceases to be a public road and the rights of passage and access that previously existed in relation to the road are extinguished.

JOHN AQUILINA, M.P., Minister for Land and Water Conservation and Minister for Fair Trading

#### Description

Parish & County – Macquarie; Land District – Port Macquarie; Local Government Area – Hastings

Road being Lot 1, DP 1036051 (Old System). File No.: TE01 H 131 Council Reference: D.100.10.89.148

Note: On closing the land within the former road remains vested in Hastings Council as operational land.

#### WAGGA WAGGA OFFICE

Department of Land and Water Conservation Cnr Johnston & Tarcutta Streets (PO Box 60), Wagga Wagga, NSW 2650 Phone: (02) 6921 2503 Fax: (02) 6921 1851

#### NOTIFICATION OF CLOSING OF ROADS

IN pursuance of the provisions of the Roads Act 1993, the roads specified in the schedules hereunder are closed, the roads cease to be a public road and the rights of passage and access that previously existed in relation to the roads is extinguished.

JOHN ACQUILINA, M.P., Minister for Land and Water Conservation

#### SCHEDULE 1

#### Description

Parish – Tooma; County - Selwyn Land District – Tumbarumba; Shire – Tumbarumba

Road Closed: Lot 3 in DP 1034258 at Tooma (not being land under the Real Property Act 1900). File No.: WA99H134

Note: On closing, the land within Lot 3 in DP 1034258 remains vested in the State of New South Wales as Crown land.

#### **SCHEDULE 2**

#### Description

Parish – Ganmain; County – Bourke Land District and City – Wagga Wagga

Road Closed: Lots 1 and 2 in DP 1036731 at Ganmurra (not being land under the Real Property Act 1900). File No.: WA01H93.

Note: On closing, the lands within Lots 1 and 2 in DP 1036731 remains vested in the Council of the City of Wagga Wagga as operational land.

#### **Water Conservation**

#### WATER ACT 1912

APPLICATIONS under Part 2, within proclaimed (declared) local areas under section 5 (4) of the Water Act 1912.

Applications for licences under section 10 for works within a proclaimed (declared) local area as generally described hereunder have been received as follows:

#### Macquarie River Valley

Arthur Colin DEWS and Joy Osborn DEWS for a pump on the Fish River, Lot 1, DP 577267, Parish of Yetholme, County of Roxburgh for irrigation of 16.5 hectares (lucerne) (replacement licence ñ no increase in area or allocation) (80SL95965).

Malcolm Lawrence CAVANAGH and Alana Therese CAVANAGH for a pump on the Macquarie River, Easement within Lot 168, DP 754321, Parish of Murrumbidgee, County of Lincoln for water supply for stock and domestic purposes and irrigation of 0.875 hectares (improved pasture) (replacement licence by way of a permanent transfer ñ no increase in area or allocation) (80SL95966).

John Ronald McLAUGHLIN for a pump on the Duck Creek, Lots 401 and 402, DP 629794, Parish of Dreewa, County of Gregory for water supply for stock and domestic purposes and irrigation of 40.25 hectares (improved pasture) (replacement licence by way of a permanent transfer ñ no increase in area or allocation) (80SL95967).

Edward Charles TOBIN for a pump on Buckinbah Creek, Lot 1, DP 934507, Parish of Loombah, County of Gordon for water supply for stock and domestic purposes (new licence) (80SL95719) (GA2: 306556).

Written objections to the applications specifying grounds thereof, may be made by any statutory authority or local occupier within the proclaimed local (declared) area and must be lodged with the Departments Regional Office at Dubbo, within twenty-eight (28) days as prescribed by the Act.

Any inquiries regarding the above should be directed to the undersigned (telephone 6884 2560).

FRED HUNDY, Water Access Manager, Macquarie

Department of Land and Water Conservation PO Box 717, DUBBO NSW 2830

#### WATER ACT 1912

APPLICATIONS for licences under Part 2 of the Water Act 1912 being within a Proclaimed (declared) Local Area under section 5 (4) of the Act.

Applications for licences under section 10 of Part 2 of the Water Act, have been received as follows:

Lachlan River Valley

Malcolm Stanley HENWOOD for a pump on Willandra Creek on Lots 1, 2, 9, 8, 7, 6, DP 753006, Parish of Yaree,

County of Franklin for water supply for stock purposes and irrigation of 40.5 hectares (corn, oats, lucerne) (Increase in pumping capacity and relocaion of pump site) (In lieu of advertising 31 October, 2001 – Hillston Spectator, 2 November 2001 – *Government Gazette*) (GA2:494388) (Reference: 70SL090754).

Allan F. and Karlene R. HUTCHISON for a pump on the Lachlan River on Lot 2/720234, Parish of Naradhun, County of Nicholson, for water supply for stock and domestic purposes, and irrigation of 100.33 hectares (New Licence – allocation obtained by way of Permanent Transfer of existing entitlement combined with existing entitlement) (GA2:494389) (Reference: 70SL090768).

Written objections specifying grounds thereof, may be made by any statutory authority or local occupier within the proclaimed local area whose interests may be effected and must be lodged with the Department within 28 days of the date of this publication as prescribed by the Act.

D. THOMAS, Acting Senior Natural Resource Officer

Department of Land and Water Conservation Central West Region PO Box 136, FORBES NSW 2871 (02) 6852 1222

#### WATER ACT 1912

Notice Under Section 22B

Pumping Suspensions

Coffs Creek And Its Tributaries

THE Department of Land and Water Conservation pursuant to section 22B of the Water Act 1912, is satisfied that the quantity of water available in Coffs Creek and its tributaries is insufficient to meet all requirements and hereby gives notice to all holders of permits, authorities and licenses under Part 2 of the Act that from Wednesday 2 January 2002 and until further notice, the right to pump water from Coffs Creek and its tributaries is **SUSPENDED**.

This suspension excludes water supply for stock, domestic and farming (fruit washing) purposes.

Any person who contravenes the restrictions imposed by this notice is guilty of an offence and is liable on conviction to a penalty not exceeding:

a) where the offence was committed by a Corporation – 200 penalty units.

b) where the offence was committed by any other person -100 penalty units.

One penalty unit = \$110.00.

Dated this 2nd day of January 2002.

G. LOLLBACK, Resource Access Manager North Coast Region, GRAFTON (GA2:343284)

#### WATER ACT 1912

Notice Under Section 22B

Pumping Suspensions

Houghlahans Creek, Maguires Creek, Pearces Creek, Skinners Creek and Their Tributaries

THE Department of Land and Water Conservation pursuant to section 22B of the Water Act 1912, is satisfied that the quantity of water available in Houghlahans Creek, Maguires Creek, Pearces Creek, Skinners Creek and their tributaries is insufficient to meet all requirements and hereby gives notice to all holders of permits, authorities and licenses under Part 2 of the Act that from Saturday 5 January 2002 and until further notice, the right to pump water from the abovementioned streams and their tributaries is **RESTRICTED** to a maximum of six hours in any twenty four hour period.

This restriction excludes water supply for stock, domestic and farming purposes.

Any person who contravenes the restrictions imposed by this notice is guilty of an offence and is liable on conviction to a penalty not exceeding:-

- a) where the offence was committed by a Corporation 200 penalty units.
- f) where the offence was committed by any other person -100 penalty units.

One penalty unit = \$110.00.

Dated this 5th day January 2002.

G. LOLLBACK, Resource Access Manager North Coast Region, GRAFTON (GA2:343285)

#### WATER ACT 1912

Notice Under Section 22B

Pumping Suspensions

Orara River and Its Tributaries

THE Department of Land and Water Conservation pursuant to section 22B of the Water Act 1912, is satisfied that the quantity of water available in Orara River and its tributaries is insufficient to meet all requirements and hereby gives notice to all holders of permits, authorities and licenses under Part 2 of the Act that from Saturday 5 January 2002 and until further notice, the right to pump water from Orara River and its tributaries is **RESTRICTED** to a maximum of six hours in any twenty four hour period.

This restriction excludes water supply for stock, domestic and farming purposes.

Any person who contravenes the restrictions imposed by this notice is guilty of an offence and is liable on conviction to a penalty not exceeding:

- a) where the offence was committed by a Corporation 200 penalty units.
- b) where the offence was committed by any other person 100 penalty units.

One penalty unit = \$110.00.

Dated this 5th day January 2002.

G. LOLLBACK, Resource Access Manager North Coast Region, GRAFTON

#### WATER ACT 1912

Notice Under Section 22B

Pumping Suspensions

Pappinbarra River And Its Tributaries

THE Department of Land and Water Conservation pursuant to section 22B of the Water Act 1912, is satisfied that the quantity of water available in Pappinbarra River and its tributaries is insufficient to meet all requirements and hereby gives notice to all holders of permits, authorities and licences under Part 2 of the Act that from Thursday 10 January 2002 and until further notice, the right to pump water from Pappinbarra River and its tributaries is **SUSPENDED**.

This suspension excludes water supply for stock, domestic and farming purposes.

Any person who contravenes the restrictions imposed by this notice is guilty of an offence and is liable on conviction to a penalty not exceeding:

- a) where the offence was committed by a Corporation 200 penalty units.
- b) where the offence was committed by any other person 100 penalty units.

One penalty unit = \$110.00.

Dated this 10th day of January 2002.

G. LOLLBACK, Resource Access Manager North Coast Region, GRAFTON (GA2:343287)

#### WATER ACT 1912

APPLICATION for a license under Part 2 of the Water Act 1912 being within a Proclaimed (declared) Local Area under section 5(4) of the Act.

An application for a License under Section 10 of Part 2 of the Water Act, has been received as from

Lachlan River Valley

Michael George MITTON and Sally Dympha MITTON, for a dam on Frenchmans Creek, on Lots 8 and 893, DP 754578, Parish Brundah and Lots 26 and 56, DP 754606, Parish Weddin, County Monteagle, for water conservation for stock and domestic purposes. (New License) (in lieu of advertisement in *Government Gazette* Dated 4 January 2002) (Reference: 70SL90770).

Written objections specifying grounds thereof, must be lodged with the Department within 28 days of the date of this publication as prescribed by the Act.

D. THOMAS,

Acting Senior Natural Resource Officer Central West Region

Department of Land and Water Conservation Central West Region PO Box 136, FORBES NSW 2871, Tel. (02) 6852 1222

#### WATER ACT 1912

Notice Under Section 22B

**Pumping Restrictions** 

Yass River

THE Water Administration Ministerial Corporation, pursuant to Section 22B of the Water Act, 1912, being satisfied that the quantity of water available or likely to be available in the Yass River is insufficient to meet all requirements with respect to the taking of water from that section of the river hereby gives notice to:

Holder of licenses issued under Part 2 of the Water Act 1912, <u>other than for stock and domestic water supply purposes</u>

That from Wednesday 9th January 2002 until further notice, the taking of water from the Yass River is restricted as follows:

Upstream of Yass Weir all pumping is suspended.

Any person who contravenes the restrictions imposed by this notice is guilty of an offence and is liable on conviction to a penalty not exceeding:

- (a) where the offence was committed by a Corporation \$22,000: or in the case of a continuing offence to further penalty not exceeding \$2,200 per day.
- (b) where the offence was committed by any other person \$11,000: or in the case of a continuing offence to further penalty not exceeding \$1,100 per day.

Dated this 7th day of January 2002.

W. FORD, Regional Director Murrumbidgee Region

#### WATER ACT 1912

AN APPLICATION for an authority, under the section 20 of Part 2 of the Water Act 1912, as amended, has been received from:

Joe, Doris, Mario and Emanuel PORTELLI, for a pump on the Hawkesbury River being Part Lot 2/212263, Parish of Currency and a hillside dam and pump on 3/245097, Parish of Wilberforce and a hillside dam and pump on 385/664631, Parish of Wilberforce, all County of Cook, for the conservation of water and water supply for the irrigation of 16.0 hectares (vegetables) (Replacement authority–Increase in area) (No alteration to existing works) (Reference: 10SA2523) (GA2:460637) (Lodged under the 1998 NSW Water Amnesty).

AN APPLICATION for a licence, under the section 10 of Part 2 of the Water Act 1912, as amended, has been received from:

Michael Anthony KEARNEY for a pump on Mt Hunter Rivulet and 2 bywash dams and a pump on an unnamed watercourse, 1/1009458, Parish of Picton, County of Camden for water supply and the conservation of water for stock and domestic purposes and the irrigation of 20.0 hectares (improved pasture) (Replacement licence – No increase in area) (No alteration to existing works) (Part replacing 10SL46131 and fully replacing 10SL50475) (Reference: 10SL56350) (GA2:462873) (Not subject to Hawkesbury Nepean embargo).

Written objections specifying grounds thereof must be lodged with the Department within 28 days of the date of this publication as prescribed by the Act.

Natural Resource Project Officer Sydney/South Coast Region

Department of Land and Water Conservation PO Box 3935, PARRAMATTA NSW 2124

#### WATER ACT 1912

AN application under Part 8, being within a Proclaimed (declared) Local Area under section 5 (4) of the Water Act.

An application for Approval of Controlled Works under section 167 within the Proclaimed (declared) Local Area described hereunder has been received from:

Lower Gwydir River Valley

Sandy BEGBIE for Controlled Works (earthworks, embankments or levees) on the Mehi River Floodplain on Lot 22/750470, Parish of Gunathera, County of Benarba on the property known as iBronteî for prevention of inundation of land (Reference: 90CW810901) (GA2493688).

Written objections to the application specifying the grounds thereof may be made by any statutory authority or local occupier within the proclaimed (declared) area, whose interest may be affected and must be lodged with the Department's Resource Access Manager at Tamworth by 7th February 2002.

Plans showing the location of the works referred to in the above application may be viewed at the Moree office of the Department of Land and Water Conservation.

> GEOFF CAMERON, Manager Resource Access

Department of Land and Water Conservation PO Box 550, TAMWORTH NSW 2340

#### WATER ACT 1912

APPLICATIONS under Part 2, being within a proclaimed (declared) local area under section 10 of the Water Act 1912, as amended.

Applications for licences within the proclaimed local area as generally described hereunder have been received as follows:

#### Namoi River Valley

Peter William REDFERN for a licence for a pump on the Namoi River on Lot 150/753958, Parish of Tulladunna, County of Jamison for irrigation of 12 hectares. Permanent transfer of existing entitlement (Papers 90SL100583) (GA2:493689).

Application by CARRIE LYNN PTY LIMITED and OTHERS to amend 90SA11635 for two pumps on Pian Creek on Lot 54, DP753954 and Lot 1, DP 168862 located in the Parish of Pian, County of Jamison for irrigation of 839 hectares (to include 41 megalitres of existing entitlement by way of permanent transfer to AG and NL SCHWAGER). (Papers 90SA11651) (GA2:493691).

CASHMERE COTTON PTY LIMITED and OTHERS to amend 90SA11508 for two pumps on Pian Creek on Part Lot 1, DP 34932 and Lot 2, DP 34932 in the Parish of Merah North, County of Jamison for irrigation of 532.5 hectares (to include 99 megalitres of existing entitlement by way of permanent transfer to AW and KH KNIGHT PTY LIMITED). (Papers 90SA11653) (GA2:493693.).

J&P CAROLAN INVESTMENTS PTY LIMITED and OTHERS to amend 90SA11643 for two pumps and a diversion channel and pipe regulator on Pian Creek on Part TSR27150, DP 753954 in the Parish of Pian, County of Jamison for irrigation of 1675 hectares (to include 39 megalitres of existing entitlement by way of permanent transfer to DE PHELPS, and to iunclude additional lands of JN PHELPS) (Papers 90SA11654) (GA2:493692).

CHARLIE ARNOTT PTY LIMITED for a licence on the Gunidgera Creek for two diversions pipes on Part TRS28747 and a dam on part TSR28747 and part Lot 17, DP 753944 all located in the Parish of Merah, County of Jamison for irrigation of 296 hectares. To replace existing licence and include 804 megalitres of existing entitlement by way of permanent transfers (Papers 90SL100582) (GA2:493690).

Written objections to the application specifying the grounds thereof may be made by any statutory authority or local occupier within the proclaimed (declared) area, whose interest may be affected and must be lodged with the Departmentis Manager, Resource Access, Tamworth within 28 days as specified in the Act

GEOFF CAMERON, Manager Resource Access

Department of Land and Water Conservation PO Box 550, TAMWORTH NSW 2340

### **Department of Mineral Resources**

NOTICE is given that the following applications have been received:

#### EXPLORATION LICENCE APPLICATIONS

(T01-0230)

No. 1845, AUSTEXPLORATION PTY LTD (ACN 099 123 501), area of 70 units, for Group 1, dated 21 December, 2001. (Orange Mining Division).

(T01-0231)

No. 1846, HERITAGE GOLD NZ LTD (ACN 009 474 702), area of 4 units, for Group 1, dated 21 December, 2001. (Broken Hill Mining Division).

(T01-0232)

No. 1847, LYMREND PTY LTD (ACN 003 463 036), area of 24 units, for Group 1, dated 21 December, 2001. (Sydney Mining Division).

(T01-0236)

No. 1848, ZINTOBA PTY LTD (ACN 001 318 341), area of 36 units, for Group 1, dated 31 December, 2001. (Cobar Mining Division).

EDWARD OBEID, M.L.C., Minister for Mineral Resources

NOTICE is given that the following applications have been granted:

#### **EXPLORATION LICENCE APPLICATION**

(T01-0141)

No. 1779, now Exploration Licence No. 5912, NEWCREST OPERATIONS LIMITED (ACN 009 221 505) and LFB RESOURCES NL (ACN 073 478 574), Counties of Bland and Gipps, Map Sheet (8330, 8430, 8431), area of 70 units, for Group 1, dated 11 December, 2001, for a term until 10 December, 2003. As a result of the grant of this title, Exploration Licence No. 4527 and Exploration Licence No. 4799 have ceased to have effect.

#### MINING LEASE APPLICATION

(T95-0012)

Sydney No. 9, now Mining Lease No. 1499 (Act 1992), MONIER PGH HOLDINGS LIMITED (ACN 008 631 356), Parish of Castlereagh, County of Cumberland, Map Sheet (9030-4-S), area of 2.22 hectares, to mine for kaolin and structural clay, dated 12 December, 2001, for a term until 24 January, 2020.

EDWARD OBEID, M.L.C., Minister for Mineral Resources

NOTICE is given that the following applications for renewal have been received:

(T95-1085)

Exploration Licence No. 4933, LFB RESOURCES NL (ACN 073 478 574), area of 25 units. Application for renewal received 28 December, 2001.

(T97-1303)

Exploration Licence No. 5427, TOOLOOM GOLD PTY LIMITED (ACN 064 952 469) and MALACHITE RESOURCES NL (ACN 075 613 268), area of 51 units. Application for renewal received 21 December, 2001.

(T97-1261)

Exploration Licence No. 5436, ILUKA RESOURCES LIMITED (ACN 008 675 018), area of 401 units. Application for renewal received 24 December, 2001.

(T97-1322)

Exploration Licence No. 5437, ILUKA RESOURCES LIMITED (ACN 008 675 018), area of 330 units. Application for renewal received 24 December, 2001.

(C98-0281)

Exploration Licence No. 5552, POWERCOAL PTY LTD (ACN 052 533 070), area of 79 square kilometres. Application for renewal received 28 December, 2001.

(T99-0152)

Exploration Licence No. 5680, GOLDRAP PTY LTD (ACN 059 731 636), area of 50 units. Application for renewal received 24 December, 2001.

(T99-0161)

Exploration Licence No. 5689, GOLDRAP PTY LTD (ACN 059 731 636), area of 45 units. Application for renewal received 24 December, 2001.

(T99-0135)

Exploration Licence No. 5692, DOWMILL PTY LIMITED (ACN 002 329 615), NOSEBI MINING & MANAGEMENT PTY LTD (ACN 002 516 109) and UNIVERSAL RESOURCES LIMITED (ACN 090 468 018), area of 33 units. Application for renewal received 21 December, 2001.

(C00-0293)

Consolidated Coal Lease No. 745 (Act 1973), SANDWORK PTY LTD (ACN 062 072 244), area of 6420 hectares. Application for renewal received 28 December, 2001.

(T01-0611)

Mineral Lease No. 2941 (Act 1906), BORAL LIMITED (ACN 008 421 761), area of 3035 square metres. Application for renewal received 28 December, 2001.

(T01-0612)

Mineral Lease No. 2949 (Act 1906), BORAL LIMITED (ACN 008 421 761), area of 1871.7 square metres. Application for renewal received 28 December, 2001.

EDWARD OBEID, M.L.C., Minister for Mineral Resources

#### RENEWAL OF CERTAIN AUTHORITY

NOTICE is given that the following authority has been renewed:

(T97-1226)

Exploration Licence No. 5343, CENTRAL WEST GOLD NL (ACN 003 178 591) AND MOUNT CONQUEROR MINERALS N.L. (ACN 003 312 721), County of Blaxland, Map Sheet (8032), area of 1 unit, for a further term until 25 August, 2003. Renewal effective on and from 29 November, 2001.

EDWARD OBEID, M.L.C., Minister for Mineral Resources

#### WITHDRAWAL OF APPLICATION FOR RENEWAL

NOTICE is given that the application for renewal in respect of the following authority has been withdrawn:

(T99-0015)

Exploration Licence No. 5643, P.J. MCSHARRY & ASSOCIATES PTY LTD (ACN 002 242 579), County of Wellington, Map Sheet (8831), area of 3 units. The authority ceased to have effect on 20 December, 2001.

EDWARD OBEID, M.L.C., Minister for Mineral Resources

### **Department of Planning**

# Berrigan Local Environmental Plan 1992 (Amendment No 4)

under the

Environmental Planning and Assessment Act 1979

I, the Minister for Planning, make the following local environmental plan under the *Environmental Planning and Assessment Act 1979*. (S01/01818/S69)

ANDREW REFSHAUGE, M.P., Minister for Planning

e01-344-p01.809 Page 1

Clause 1

Berrigan Local Environmental Plan 1992 (Amendment No 4)

## Berrigan Local Environmental Plan 1992 (Amendment No 4)

#### 1 Name of plan

This plan is *Berrigan Local Environmental Plan 1992* (Amendment No 4).

#### 2 Aims of plan

This plan aims to permit, with the consent of Berrigan Shire Council, the carrying out of development for the purpose of roads on land to which this plan applies.

#### 3 Land to which plan applies

This plan applies to all land within Zone No 1 (f) (the Rural (Forests) Zone) under *Berrigan Local Environmental Plan 1992*.

#### 4 Amendment of Berrigan Local Environmental Plan 1992

Berrigan Local Environmental Plan 1992 is amended:

- (a) by omitting from item 3 of the matter relating to Zone No 1 (f) in the Table to clause 9 the word "Nil." and by inserting instead the word "Roads.",
- (b) by inserting in item 4 of the matter relating to Zone No 1 (f) in the Table to clause 9 after the matter "item 2" the matter "or 3".

under the

Environmental Planning and Assessment Act 1979

I, the Minister for Urban Affairs and Planning, make the following local environmental plan under the *Environmental Planning and Assessment Act 1979*. (W99/00214/S69)

ANDREW REFSHAUGE, M.P., Minister for Urban Affairs and Planning

e00-077-p04.818 Page 1

Clause 1

Eurobodalla Urban Local Environmental Plan 1999 (Amendment No 2)—Exempt and Complying Development

# Eurobodalla Urban Local Environmental Plan 1999 (Amendment No 2)—Exempt and Complying Development

#### 1 Name of plan

This plan is Eurobodalla Urban Local Environmental Plan 1999 (Amendment No 2)—Exempt and Complying Development.

#### 2 Aims of plan

This plan aims to provide for exempt and complying development in the local government area of Eurobodalla.

#### 3 Land to which plan applies

This plan applies to all land within the local government area of Eurobodalla.

#### 4 Relationship to other environmental planning instruments

This plan:

- (a) amends Eurobodalla Urban Local Environmental Plan 1999 in the manner set out in Schedule 1, and
- (b) amends *Eurobodalla Rural Local Environmental Plan 1987* in the manner set out in Schedule 2, and
- (c) amends *State Environmental Planning Policy No 60—Exempt* and *Complying Development* by omitting the name "Eurobodalla" from Part 2 of Schedule 1.

Amendment of Eurobodalla Urban Local Environmental Plan 1999

Schedule 1

# Schedule 1 Amendment of Eurobodalla Urban Local Environmental Plan 1999

(Clause 4 (a))

#### [1] Clauses 13, 15 and 17

Omit wherever occurring in clauses 13 (1), 15 (1) and 17 (1):

- dwelling-houses,
- home businesses complying with clause 18,

#### [2] Clauses 13 (2), 15 (2) and 17 (2)

Insert in alphabetical order in each subclause:

· dwelling-houses,

#### [3] Clauses 13 (2), 15 (2) and 17 (2)

Omit from each subclause "other than those included in subclause (1)" wherever occurring after "home businesses".

## [4] Clause 18 What development can be carried out without consent in residential zones if it meets specified conditions?

Omit the clause and the Table to the clause.

#### [5] Clause 48A

Insert before clause 49:

#### 48A What is exempt and complying development?

(1) Development of minimal environmental impact listed as exempt development in *Development Control Plan—Exempt and Complying Development*, as adopted by the Council on 27 March 2001, is exempt development, despite any other provisions of this plan.

Schedule 1

Amendment of Eurobodalla Urban Local Environmental Plan 1999

- (2) Development listed as complying development in *Development Control Plan—Exempt and Complying Development*, as adopted by the Council on 27 March 2001, is complying development if:
  - (a) it is local development of a kind that can be carried out with consent on the land on which it is proposed, and
  - (b) it is not an existing use, as defined in section 106 of the Act.
- (3) Development is exempt or complying development only if it complies with the development standards and other requirements applied to the development by *Development Control Plan—Exempt and Complying Development*, as adopted by the Council on 27 March 2001.
- (4) A complying development certificate issued for any complying development is to be subject to the conditions for the development specified in *Development Control Plan—Exempt and Complying Development*, as in force when the certificate is issued.

#### [6] Clause 54 What controls apply to outdoor advertising?

Omit clause 54 (2).

Renumber clause 54 (3) and 54 (4) as clause 54 (2) and 54 (3), respectively.

#### [7] Clause 54 (2) (as renumbered)

Omit "not listed in subclause (2) or prohibited by subclause (4)".

Insert instead "(other than an advertisement identified as exempt development in *Development Control Plan—Exempt and Complying Development*, as adopted by the Council on 27 March 2001, or an advertisement prohibited by subclause (3))".

#### [8] Clause 54 (2) (b) (as renumbered)

Omit "allowed without consent by subclause (2)".

Insert instead "identified as exempt development in *Development Control Plan—Exempt and Complying Development*, as adopted by the Council on 27 March 2001".

Amendment of Eurobodalla Urban Local Environmental Plan 1999

Schedule 1

#### [9] Clause 54 (3) (a) (i) (as renumbered)

Omit "allowed without consent by subclause (2)".

Insert instead "identified as exempt development in *Development Control Plan—Exempt and Complying Development*, as adopted by the Council on 27 March 2001".

#### [10] Clause 54 (3) (a) (ii) (as renumbered)

Omit "(3)". Insert instead "(2)".

#### [11] Clause 61 When do roads not require development consent?

Omit "roadside furniture, bus shelters, landscaping, drainage and the like" from clause 61 (1).

Insert instead "landscaping and drainage".

#### [12] Dictionary

Omit paragraph (c) of the definition of *Public utility undertaking*.

Schedule 2

Amendment of Eurobodalla Rural Local Environmental Plan 1987

# Schedule 2 Amendment of Eurobodalla Rural Local Environmental Plan 1987

(Clause 4 (b))

### [1] Clause 7 Adoption of Environmental Planning and Assessment Model Provisions 1980

Insert in alphabetical order "agriculture,", "home industry," and "home occupations,".

#### [2] Clause 9 Interpretation

Insert in alphabetical order in clause 9 (1):

#### agriculture means:

- (a) cultivating fruit, vegetable or other food, fibre or flower crops for commercial purposes, or
- (b) keeping or breeding livestock, bees or poultry or other birds for commercial food or leather production, or
- (c) cultivating plants in a wholesale nursery for commercial purposes,

but does not include aquaculture.

*aquaculture* means the commercial cultivation of the resources of the sea, estuarine or fresh waters for the propagation or rearing of marine, estuarine or freshwater fish or plants or other organisms.

**home business** means a business (other than a bed and breakfast establishment) carried out in a dwelling or dwellinghouse or in an ancillary building on the same lot, but only if:

- (a) the business is undertaken by the permanent residents of the dwelling or dwelling-house, and
- (b) not more than one non-resident employee is employed on the premises at any one time, and
- (c) only goods or products manufactured on the premises are sold on the premises directly to the public, and

Amendment of Eurobodalla Rural Local Environmental Plan 1987

Schedule 2

(d) the use does not interfere with the amenity of adjoining properties or the locality by reason of the emission of noise, vibration, smell, fumes, smoke, vapour, steam, soot, ash, dust, waste water, waste products, grit or oil, or otherwise.

#### [3] Clause 11 Zone objectives and development control table

Insert "building structures ancillary to agriculture," after "other than animal boarding, breeding or training establishments," wherever occurring in each item 2 of the matter relating to Zones Nos 1 (a), 1 (a1), 1 (c), 7 (f1), 7 (f2) and 10 in the Table to clause 11.

#### [4] Clause 11, table

Omit "; home occupations" wherever occurring in each item 2 of the matter relating to Zones Nos 1 (a), 1 (c), 7 (f1) and 10.

#### [5] Clause 11, table

Omit "home occupations;" from item 2 of the matter relating to Zone No 1 (a1).

#### [6] Clause 11, table

Omit "; dwelling-house or dual occupancy not exceeding two storeys on a lot created by a subdivision approved by the Council after the appointed day and on which not more than one dwelling is already erected" wherever occurring in each item 2 of the matter relating to Zones Nos 1 (c) and 10.

#### [7] Clause 11, table

Omit "; home industries" from item 4 of the matter relating to Zone No 1 (c).

#### [8] Clause 11, table

Omit "home industries;" from item 3 of the matter relating to Zone No 7 (f1).

#### [9] Clause 11, table

Omit "home industry;" from item 3 of the matter relating to Zone No 7 (f2).

Schedule 2

Amendment of Eurobodalla Rural Local Environmental Plan 1987

#### [10] Clause 11, table

Insert "home businesses;" in alphabetical order in each item 3 of the matter relating to Zones Nos 1 (a), 1 (a1), 7 (f1) and 7 (f2).

#### [11] Clause 11A

Insert before clause 12:

#### 11A Exempt and complying development

- (1) Development of minimal environmental impact listed as exempt development in *Development Control Plan—Exempt and Complying Development*, as adopted by the Council on 27 March 2001, is exempt development, despite any other provisions of this plan.
- (2) Development listed as complying development in *Development Control Plan—Exempt and Complying Development*, as adopted by the Council on 27 March 2001, is complying development if:
  - (a) it is local development of a kind that can be carried out with consent on the land on which it is proposed, and
  - (b) it is not an existing use, as defined in section 106 of the Act.
- (3) Development is exempt or complying development only if it complies with the development standards and other requirements applied to the development by *Development Control Plan—Exempt and Complying Development*, as adopted by the Council on 27 March 2001.
- (4) A complying development certificate issued for any complying development is to be subject to the conditions for the development specified in *Development Control Plan—Exempt and Complying Development*, as in force when the certificate is issued.

### [12] Clause 14A Alteration etc of dwelling-houses—Zones Nos 1 (a), 1 (a1), 1 (c) and 10

Omit "without development consent". Insert instead "with development consent".

Amendment of Eurobodalla Rural Local Environmental Plan 1987

Schedule 2

#### [13] Clause 36 Outdoor advertising

Omit clause 36 (2).

Renumber clause 36 (3) and 36 (4) as clause 36 (2) and 36 (3), respectively.

#### [14] Clause 36 (2) (as renumbered)

Omit "not listed in subclause (2) or prohibited by subclause (4)".

Insert instead "(other than an advertisement identified as exempt development in *Development Control Plan—Exempt and Complying Development*, as adopted by the Council on 27 March 2001, or an advertisement prohibited by subclause (3))".

#### [15] Clause 36 (2) (b) (as renumbered)

Omit "allowed without consent by subclause (2)".

Insert instead "identified as exempt development in *Development Control Plan—Exempt and Complying Development*, as adopted by the Council on 27 March 2001".

#### [16] Clause 36 (3) (a) (i) (as renumbered)

Omit "allowed without consent by subclause (2)".

Insert instead "identified as exempt development in *Development Control Plan—Exempt and Complying Development*, as adopted by the Council on 27 March 2001".

#### [17] Clause 36 (3) (a) (ii) (as renumbered)

Omit "(3)". Insert instead "(2)".

under the

Environmental Planning and Assessment Act 1979

I, the Minister for Planning, make the following local environmental plan under the *Environmental Planning and Assessment Act 1979*. (G01/00113/S69)

ANDREW REFSHAUGE, M.P., Minister for Planning

e01-342-p01.837 Page 1

Clause 1

Maclean Local Environmental Plan 2001 (Amendment No 3)

# Maclean Local Environmental Plan 2001 (Amendment No 3)

#### 1 Name of plan

This plan is Maclean Local Environmental Plan 2001 (Amendment No 3).

#### 2 Aims of plan

This plan aims:

- (a) to permit, with development consent, the use of premises or land for the purposes of a brothel only within the Zone No 4 (a) Industrial Zone, and
- (b) to permit, with development consent, the use of premises or land for the purposes of restricted premises only within the Zone No 3 (a) Business and 4 (a) Industrial Zones.

#### 3 Land to which plan applies

This plan applies to all land within the local government area of Maclean.

#### 4 Amendment of Maclean Local Environmental Plan 2001

The Maclean Local Environmental Plan 2001 is amended as set out in Schedule 1.

Amendments Schedule 1

#### Schedule 1 Amendments

(Clause 4)

#### [1] Clause 7 Dictionary

Insert in alphabetical order in clause 7 (1):

**brothel** means premises habitually used for the purposes of prostitution, or that have been used for that purpose and are likely to be used again for that purpose and includes premises used by only one prostitute for the purposes of prostitution.

**prostitution** has the meaning given by the Summary Offences Act 1988.

*restricted premises* means a building or place used or intended for use as a shop in which:

- (a) any classified publications (other than unrestricted publications) within the meaning of the *Classification* (*Publications*, *Films and Computer Games*) *Enforcement Act 1995* are available for sale or rental to the public, or
- (b) a business is conducted involving selling or disposing of products to which section 578E of the *Crimes Act 1900* applies, or
- (c) a business is conducted, an object of which is the display or exhibition of any article that is primarily concerned with sexual behaviour, but which is not printed matter.

### [2] Clause 31 Rural zones applying in this plan, zone objectives and development control table

Insert "brothels;" in appropriate order under the heading "Prohibited" wherever occurring in respect of Zones No 1 (a), No 1 (b), No 1 (i), No 1 (r), No 1 (s) and No 1 (t) in the Table to the clause.

#### [3] Clause 31, Table

Insert "restricted premises;" in appropriate order under the heading "Prohibited" wherever occurring in respect of Zones No 1 (a), No 1 (b), No 1 (i), No 1 (r), No 1 (s) and No 1 (t).

Schedule 1 Amendments

#### [4] Clause 31, Table

Omit "Nil." where occurring under the heading "Prohibited" in respect of Zone No 1 (w).

Insert instead:

Development for the purpose of:

brothels; restricted premises.

### [5] Clause 46 Residential, business and industrial zones applying in this plan, zone objectives and development control table

Insert "restricted premises;" in appropriate order under the heading "Only with development consent" in respect of Zone No 3 (a) in the Table to the clause.

#### [6] Clause 46, Table

Omit "Nil," where occurring under the heading "Prohibited" in respect of Zone No 3 (a).

Insert instead:

Development for the purpose of:

brothels.

#### [7] Clause 46, Table

Insert "brothels;" in appropriate order under the heading "Only with development consent" in respect of Zone No 4 (a).

#### [8] Clause 46, Table

Insert "restricted premises;" in appropriate order under the heading "Only with development consent" in respect of Zone No 4 (a).

Amendments Schedule 1

### [9] Clause 53 Special use and open space zones applying in this plan, zone objectives and development control table

Omit "Nil." where occurring under the heading "Prohibited" in respect of Zones No 5 (a), No 6 (a) and No 6 (b) in the Table to the clause. Insert instead:

Development for the purpose of: brothels; restricted premises.

### [10] Clause 57 Environmental protection zones applying in this plan, zone objectives and development control tables

Omit "Nil." where occurring under the heading "Prohibited" in respect of Zone No 7 (a) in the Table to the clause.

Insert instead:

Development for the purpose of: brothels; restricted premises..

#### [11] Clause 57, Table

Insert "brothels;" in appropriate order under the heading "Prohibited" in respect of Zone No 7 (e).

#### [12] Clause 57, Table

Insert "restricted premises;" in appropriate order under the heading "Prohibited" in respect of Zone No 7 (e).

### **Roads and Traffic Authority**

#### **ROADS ACT 1993 - ORDER**

I, PAUL JOHN FORWARD, Chief Executive of the Roads and Traffic Authority, in pursuance of section 215 of the *Roads Act 1993*, make the Order set forth hereunder.

#### PAUL JOHN FORWARD

Chief Executive Roads and Traffic Authority

Sydney, 7 January 2002.	

#### Citation

**1.** This Order may be cited as the *Roads* (*Sydney Harbour Bridge Toll*) Order 2002.

#### Commencement

**2.** This Order takes effect on 12 January 2002.

#### Repeal

**3.** The *Roads* (*Sydney Harbour Bridge Toll*) *Order 2001* dated 19 December, 2000 (published in Gazette No.168 of 22 December 2000 at pages 13849 to 13850) and the amending Order dated 19 December, 2001 (published in Gazette No.196 of 21 December 2001 at page 10744) are repealed on and from 12 January, 2002.

#### **Tolls**

**4.** The toll payable for a motor vehicle that is travelling across the Sydney Harbour Bridge in a southerly direction is the toll specified in Schedule 1 in respect of the vehicle.

#### Motor cycle periodic toll pass

- 5. (1) A motor cycle periodic toll pass -
  - (a) is issued by the Roads and Traffic Authority on payment of the appropriate charge as set out in Schedule 2, Schedule 3, Schedule 4 or Schedule 5; and
  - (b) authorises travel by the motor cycle to which the pass relates across the Sydney Harbour Bridge without payment of a toll while the pass is in force.

(2) A motor cycle periodic toll pass is in force on and from the date specified in Schedule 2, Schedule 3, Schedule 4 or Schedule 5 in respect of the charge paid for the pass as the date the pass may first be used, up to and including the expiry date of the pass as specified in Schedule 2, Schedule 3, Schedule 4 or Schedule 5.

#### Charge payable by owner of vehicle if toll not paid at barrier

- **6.** The charge payable by the owner of a motor vehicle referred to in item 1 in Schedule 1 in this Order in respect of which:
  - (a) a direction referred to in clause 22 (1) (b) of the *Roads (General)* Regulation 2000 is given to the driver; and
  - (b) the directions are given in respect of the Sydney Harbour Bridge; and
  - (c) the directions are given subject to the condition referred to in clause 22 (2) of the *Roads (General) Regulation 2000*,

is .....\$5.00.

#### **SCHEDULE 1 - TOLLS**

Class of vehicles Toll

1. Any motor vehicle other than a vehicle referred to in item 2, 3 or 4

\$3.00

- **2.** Any motor vehicle that consists of -
  - (a) a vehicle that is the property of the Roads and Traffic Authority, that is readily identifiable as such and that is being used either for the purpose of maintenance work on the Bridge or for the purpose of removing vehicles from the Bridge;
  - (b) a police vehicle;
  - (c) a vehicle that is the property of the Board of Fire Commissioners and that is readily identifiable as such;
  - (d) an ambulance or rescue vehicle that is readily identifiable as such;
  - (e) a vehicle that is the property of the NSW Red Cross Blood Transfusion Service (Blood Bank), that is readily identifiable as such and that is fitted with a roof mounted red flashing light and siren or similar warning device;
  - (f) a vehicle that is being driven by a person to whom a disabled person's toll exemption pass has been issued by the Roads and Traffic Authority, being a pass that exempts the person from payment of tolls and charges in respect of travelling across the Bridge;

- a vehicle in which the driver or passenger displays a pass issued on behalf of the Roads and Traffic Authority, being a pass indicating that the holder is an incapacitated ex-service person;
- (h) a Defence Force vehicle that is readily identifiable as such;
- (i) a vehicle driven by a person who produces evidence that he or she or a passenger is a member of the Diplomatic or Consular Corps

Nil

**3.** Any motor vehicle that is attached to, or carried or drawn by, another vehicle

Nil

4. Any motor cycle in respect of which a periodic toll pass is in force and displayed in accordance with any directions of the Roads and Traffic Authority

Nil

### SCHEDULE 2 - CHARGE FOR A MOTOR CYCLE PERIODIC TOLL PASS EXPIRING ON 31 MARCH 2002

Date pass may	Charge for
first be used	motor cycle
	\$
2 January 2002*	88.00
7 January 2002*	85.00
14 January 2002	79.00
21 January 2002	72.00
29 January 2002	64.00
4 February 2002	58.00
11 February 2002	51.00
18 February 2002	43.00
25 February 2002	36.00
4 March 2002	28.00

<sup>\*</sup> Passes issued under the repealed Order remain valid.

# SCHEDULE 3 - CHARGE FOR A MOTOR CYCLE PERIODIC TOLL PASS EXPIRING ON 30 JUNE 2002

Date pass may	Charge for
first be used	motor cycle
	\$
2 April 2002	93.00
8 April 2002	87.00
15 April 2002	79.00
22 April 2002	72.00
29 April 2002	66.00
6 May 2002	58.00
13 May 2002	51.00
20 May 2002	43.00
27 May 2002	36.00

3 June 2002 28.00

# SCHEDULE 4 - CHARGE FOR A MOTOR CYCLE PERIODIC TOLL PASS EXPIRING ON 30 SEPTEMBER 2002

Date pass may	Charge for
first be used	motor cycle
	\$
1 July 2002	99.00
8 July 2002	91.00
15 July 2002	84.00
22 July 2002	76.00
29 July 2002	69.00
5 August 2002	61.00
12 August 2002	54.00
19 August 2002	46.00
26 August 2002	39.00
2 September 2002	31.00

# SCHEDULE 5 - CHARGE FOR A MOTOR CYCLE PERIODIC TOLL PASS EXPIRING ON 31 DECEMBER 2002

Date pass may	Charge for
first be used	motor cycle
	\$
1 October 2002	94.00
8 October 2002	88.00
14 October 2002	82.00
21 October 2002	75.00
28 October 2002	67.00
4 November 2002	60.00
11 November 2002	52.00
18 November 2002	45.00
25 November 2002	37.00
2 December 2002	30.00

#### **ROADS ACT 1993**

#### Section 10

Notice of Dedication of Land as Public Road at Woodford in the Blue Mountains City Council area

THE Roads and Traffic Authority of New South Wales dedicates the land described in the schedule below as public road under section 10 of the Roads Act 1993.

D J Lorschy Manager, Statutory Processes, Roads and Traffic Authority of New South Wales.

#### **SCHEDULE**

All those pieces or parcels of land situated in the Blue Mountains City Council area, Parishes of Woodford and Linden, and County of Cook, shown as:

Lots 17 and 18 Deposited Plan 816189; and Lots 5 and 8 Deposited Plan 828325.

(RTA Papers: 5/44.12089)

#### **ROADS ACT 1993**

#### Section 10

Notice of Dedication of Land as Public Road at North Narrabeen, Warriewood and Mona Vale in the Pittwater Council area

THE Roads and Traffic Authority of New South Wales dedicates the land described in the schedule below as public road under section 10 of the Roads Act 1993.

D J Lorschy Manager, Statutory Processes Roads and Traffic Authority of New South Wales

#### **SCHEDULE**

All those pieces or parcels of land situated in the Pittwater Council area, Parish of Narrabeen and County of Cumberland, shown as:

Lot 1 Deposited Plan 501106; Lots 7, 8 and 9 Deposited Plan 443239; Lot A Deposited Plan 382909 and Lot 1 Deposited Plan 435579.

(RTA Papers 479.1592)

### **Sydney Water**

#### SYDNEY WATER ACT 1994

#### LAND ACQUISITION (JUST TERMS COMPENSATION) ACT 1991

Notice of Compulsory Acquisition of Easement at Figtree in the Local Government Area of Wollongong City

SYDNEY Water Corporation declares, with the approval of Her Excellency, the Governor, that the interest in land described in the First Schedule hereto is acquired over the land described in the Second Schedule hereto by compulsory process under the provisions of the Land Acquisition (Just Terms Compensation) Act 1991 for the purpose of the Sydney Water Act 1994.

Dated at Sydney this Twenty-eighth day of September 2001.

Signed for Sydney Water Corporation by its Attorneys who hereby state at the time of executing this instrument have no notice of the revocation of the Power of Attorney Registered No. 687 Book 4296 under the Authority of which this instrument has been executed.

Warren Frederick WATKINS Jeffrey Francis COLENSO

#### SCHEDULE 1

Easement for Sewerage Purposes more fully described in Memorandum 7158328D lodged at the Office of Land and Property Information NSW, Sydney.

#### SCHEDULE 2

All those pieces or parcels of land containing 117.1m<sup>2</sup> and 149m<sup>2</sup> in the Local Government Area of Wollongong, Parish of Wollongong, County of Camden, and State of New South Wales, being part of Lot 24 in Deposited Plan 737238, and shown on Deposited Plan 1027007 as "PROPOSED EASEMENT FOR SEWER PURPOSES 3 WIDE AND VAR. WIDTH", said to be in the possession of Wollongong City Council.

[Sydney Water reference: 475294F3].

#### **WATER MAINS**

#### SYDNEY WATER

Water Mains

NOTICE is hereby given that water mains as described below and shown on plans which may be inspected at the Office shown below and at the Head Office of Sydney Water Corporation, have been laid and are available for connections.

Notice is also given that, in the opinion of Sydney Water, for the identified properties on the plans, it is reasonably practical for water to be supplied.

CAMDEN COUNCIL, AT CATHERINE FIELD: Project Number 1001022, Contract Number 971059W4. Water mains are now laid and capable of serving identified properties in CENTENARY PL.

Subject to the provisions of the Sydney Water Act 1994, the owners of all lands being identified properties on the plans will be liable for payment of sewerage service charges on and from the date of publication of this notice.

MITCHELL HOFFMANN, Developer Activity Officer, Urban Development Liverpool Regional Office.

Dated: 11 January 2002.

#### **Other Notices**

#### **ALBURY-WODONGA DEVELOPMENT ACT 1974**

#### **CLOSUREOFROADS**

PURSUANT to section 9(2)(b) of the Albury-Wodonga Development Act 1974, Albury-Wodonga (New South Wales) Corporation, with the consent of the Minister for Regional Development, by this notification closes the road described in the Schedule hereto.

Dated this 7th day of January 2002.

B.T. SCANTLEBURY, Chief Executive Officer

#### **SCHEDULE**

FIRST The Crown road in the Parish of Albury

County of Goulburn being the road comprised in Lot 1 in DP 1033955.

SECONDLY The Crown road in the Parish of

Mungabarina County of Goulburn being the road comprised in Lot 1 in DP 1033647.

### CRIMES (ADMINISTRATION OF SENTENCES) ACT 1999

#### LIEUTENANT GOVERNOR

I, the Hon James Jacob Spigelman, Lieutenant Governor of the State of New South Wales, with the advice of the Executive Council, and pursuant to section 224(3) of the Crimes (Administration of Sentences) Act 1999, do, by this proclamation, revoke the proclamation published in the *Government Gazette* of 19 October 2001, which declared Brewarrina (Yetta Dhinnakkal) Complex to be a correctional complex.

Signed and sealed at Sydney, this 9th day of January 2002.

By His Excellency's Command.

RICHARD AMERY, M.P., Minister for Corrective Services and Minister for Agriculture

GOD SAVE THE QUEEN!

### CRIMES (ADMINISTRATION OF SENTENCES) ACT 1999

#### LIEUTENANT GOVERNOR

I, the Hon James Jacob Spigelman, Lieutenant Governor of the State of New South Wales, with the advice of the Executive Council, and pursuant to section 225(4) of the Crimes (Administration of Sentences) Act 1999, do, by this proclamation, revoke the proclamation published in the *Government Gazette* of 19 October 2001, which declared Brewarrina (Yetta Dhinnakkal) Centre to be a correctional centre.

Signed and sealed at Sydney, this 9th day of January 2002.

By His Excellency's Command.

RICHARD AMERY, M.P., Minister for Corrective Services and Minister for Agriculture

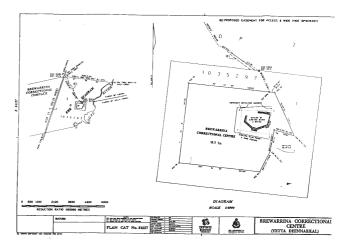
GOD SAVE THE QUEEN!

### CRIMES (ADMINISTRATION OF SENTENCES) A CT 1999

#### LIEUTENANT GOVERNOR

I, the Hon James Jacob Spigelman, Lieutenant Governor of the State of New South Wales, with the advice of the Executive Council, and pursuant to section 225(1) and 225(3) of the Crimes (Administration of Sentences) Act 1999, do, by this Proclamation, declare the area comprised within the boundaries hereunder (together with all buildings or premises which are now or may hereafter be erected thereon) to be a correctional centre within the meaning of the Crimes (Administration of Sentences) Act 1999 and I further declare that the correctional centre shall be known as Brewarrina (Yetta Dhinnakkal) Centre, viz.:

All that piece or parcel of land situate in the local government area of Brewarrina Shire, Parish of Hillsborough and County of Cowper, being part of lot 1 Deposited Plan 1035297, shown on Plan Catalogue Number 54127 in the Department of Public Works and Services Plan Room and having an area of 18.3 hectares or thereabouts.



This proclamation is to take effect on and from 9 January 2002.

Signed and sealed at Sydney, this 9th day of January 2002.

By His Excellency's Command.

RICHARD AMERY, M.P., Minister for Corrective Services and Minister for Agriculture

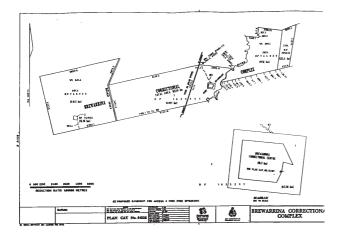
GOD SAVE THE QUEEN!

### CRIMES (ADMINISTRATION OF SENTENCES) ACT 1999

#### LIEUTENANT GOVERNOR

I, the Hon James Jacob Spigelman, Lieutenant Governor of the State of New South Wales, with the advice of the Executive Council, and pursuant to section 224(1) and 224(2) of the Crimes (Administration of Sentences) Act 1999, do, by this Proclamation, declare the area comprised within the boundaries hereunder (together with all buildings or premises which are now or may hereafter be erected thereon) to be a correctional complex within the meaning of the Crimes (Administration of Sentences) Act 1999 and I further declare that the correctional centre shall be known as Brewarrina (Yetta Dhinnakkal) Complex, viz.:

All that piece or parcel of land situate in the local government area of Brewarrina Shire, Parishes of Hillsborough and Willa Murra County of Cowper, and Parish of Cowga County of Clyde, being lot 6046 in Deposited Plan 768903, lot 2 in Deposited Plan 751958, lots 1 and 2 in Deposited Plan 1035297, lot 2054 in Deposited Plan 764029 and lot 5114 in Deposited Plan 705032, shown on Plan Catalogue Number 54128 in the Department of Public Works and Services Plan Room and having an area of 10550 hectares or thereabouts.



This proclamation is to take effect on and from 9 January 2002.

Signed and sealed at Sydney, this 9th day of January 2002.

By His Excellency's Command.

RICHARD AMERY, M.P., Minister for Corrective Services and Minister for Agriculture

GOD SAVE THE QUEEN!

### CRIMES (ADMINISTRATION OF SENTENCES) ACT 1999

#### LIEUTENANT GOVERNOR

I, the Hon James Jacob Spigelman, Lieutenant Governor of the State of New South Wales, with the advice of the Executive Council, and pursuant to section 225(4) of the Crimes (Administration of Sentences) Act 1999, do, by this proclamation, revoke the proclamation published in the *Government Gazette* of 19 October 2001, which declared Lithgow Correctional Centre to be a correctional centre.

Signed and sealed at Sydney, this 9th day of January 2002

By His Excellency's Command.

RICHARD AMERY, M.P., Minister for Corrective Services and Minister for Agriculture

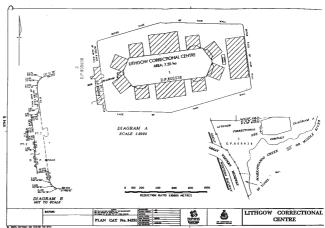
GODSAVETHEQUEEN!

### CRIMES (ADMINISTRATION OF SENTENCES) A CT 1999

#### LIEUTENANT GOVERNOR

I, the Hon James Jacob Spigelman, Lieutenant Governor of the State of New South Wales, with the advice of the Executive Council, and pursuant to section 225(1) and 225(3) of the Crimes (Administration of Sentences) Act 1999, do, by this Proclamation, declare the area comprised within the boundaries hereunder (together with all buildings or premises which are now or may hereafter be erected thereon) to be a correctional centre within the meaning of the Crimes (Administration of Sentences) Act 1999 and I further declare that the correctional centre shall be known as Lithgow Correctional Centre, viz.:

All that piece or parcel of land situate in the local government area of Greater Lithgow City, Parish of Marrangaroo and County of Cook, being lot 1 and part of lot 2 Deposited Plan 805938, shown on Plan Catalogue Number 54131 in the Department of Public Works and Services Plan Room and having an area of 7.35 hectares or thereabouts.



This proclamation is to take effect on and from 9 January 2002

Signed and sealed at Sydney, this 9th day of January 2002.

By His Excellency's Command.

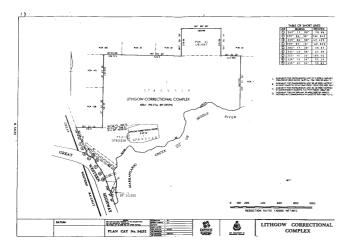
RICHARD AMERY, M.P., Minister for Corrective Services and Minister for Agriculture GODSAVETHE QUEEN!

### CRIMES (ADMINISTRATION OF SENTENCES) ACT 1999

#### LIEUTENANT GOVERNOR

I, the Hon James Jacob Spigelman, Lieutenant Governor of the State of New South Wales, with the advice of the Executive Council, and pursuant to section 224(1) and 224(2) of the Crimes (Administration of Sentences) Act 1999, do, by this Proclamation, declare the area comprised within the boundaries hereunder (together with all buildings or premises which are now or may hereafter be erected thereon) to be a correctional complex within the meaning of the Crimes (Administration of Sentences) Act 1999 and I further declare that the correctional centre shall be known as Lithgow Correctional Complex, viz.:

All that piece or parcel of land situate in the local government area of Greater Lithgow City, Parishes of Marrangaroo and Lidsdale, County of Cook, being lot 1 and lot 2 Deposited Plan 805938, lot 1 Deposited Plan 242965 and Portion 34 shown on Plan Catalogue Number 54132 in the Department of Public Works and Services Plan Room and having an area of 190.3 hectares or thereabouts.



This proclamation is to take effect on and from 9 January 2002.

Signed and sealed at Sydney, this 9th day of January 2002.

By His Excellency's Command.

RICHARD AMERY, M.P., Minister for Corrective Services and Minister for Agriculture

GOD SAVE THE QUEEN!

#### **GEOGRAPHICAL NAMES ACT 1966**

Notice of Definition of A New Suburb And Suburb Boundary Amendments In Blacktown City

PURSUANT to the provisions of section 10 of the Geographical Names Act 1966, the Geographical Names Board has this day assigned the name and boundaries of a new suburb within Blacktown City, Kellyville Ridge,

replacing Kellyville where it falls in Blacktown City, and has amended the boundaries between Kellyville Ridge, Stanhope Gardens and Quakers Hill, increasing the extent of Kellyville Ridge, as shown on map GNB3725.

W. WATKINS, Chairperson

Geographical Names Board PO Box 143 BATHURST NSW 2795.

#### **GEOGRAPHICAL NAMES ACT 1966**

PURSUANT to the provisions of Section 10 of the Geographical Names Act 1966, the Geographical Names Board has this day assigned the geographical name listed hereunder,

Assigned Name Harden Racecourse Reserve

Designation Reserve
LGA Harden
Parish Murrimboola
County Harden
L.P.I. Map Riverstone

100,000 Map Cootamundra 8528

Reference: GNB4832

The position and extents for this feature is recorded and shown within the Geographical Names Register of New South Wales. This information can be accessed through the Boards Web Site at www.lpi.nsw.gov.au/geog/.

WARWICK WATKINS, Chairman

Geographical Names Board, PO Box 143, Bathurst 2795.

#### **LOCAL GOVERNMENT ACT 1993**

Pacific Palms Sewerage

Vesting in easement in MidCoast County Council

THE Minister for Land and Water Conservation of the State of New South Wales, declares that the easement described in the Schedule hereto, which was acquired for the purpose of the Pacific Palms Sewerage Scheme is vested in MidCoast County Council.

RICHARD AMERY, M.P., Minister for Agriculture and Minister for Land and Water Conservation

#### **SCHEDULE**

#### Interest in Land

Easement rights as described under the heading Sewer Pipeline in Memorandum E931212 filed in the Office of Land and Property Information NSW over the site shown in:

Deposited Plan 1028821 (SB55119) as:

'PROPOSED EASEMENT FOR SEWER PIPELINE 3 WIDE'

DPWS Reference 129.

#### **LOCAL GOVERNMENT ACT 1993**

Coffs Harbour Northern Areas Sewerage

Vesting of easement in Coffs Harbour City Council

THE Minister for Land and Water Conservation of the State of New South Wales, declares that the easement described in the Schedule hereto, which was acquired for the purpose of the Coffs Harbour Northern Areas Sewerage Scheme is vested in Coffs Harbour City Council.

RICHARD AMERY, M.P., Minister for Agriculture and Minister for Land and Water Conservation

#### **SCHEDULE**

#### Interest in Land

Easement rights as described under the heading Sewer Pipeline in Memorandum E931212 filed in the Office of Land and Property Information NSW over the site shown in:

Deposited Plan 1004406 (SB55037) as:

'(E) PROPOSED EASEMENT FOR SEWER PIPELINE 5 WIDE'

DPWS Reference 132.

#### **MARITIME SERVICES ACT 1935**

#### **NOTIFICATION**

Limitation of Speed of Vessels Within Certain Navigable Waters — Maritime Services Act 1935

THE Waterways Authority (the Authority), in pursuance of the provisions of Section 13SA of the Maritime Services Act 1935, does, from the date of publication of this notification in the *Government Gazette*;

- (a) REVOKE the notification appearing in *Government Gazette* No. 126 of 31 July 1987 which limits the speed of vessels in the area described as Smiths Lake (Pelican Point) Area; and
- (b) Limit the speed of vessels of the Class set out hereunder in the area of navigable waters described in the First Column of the "Table of Area and Maximum Speed" set out hereunder, to a speed not exceeding that stated opposite that area in the Second Column of that "Table of Area and Maximum Speed".
- Class All vessels propelled by mechanical power, except vessels engaged in an activity authorised under an Aquatic Licence issued by the Waterways Authority pursuant to Clause 8 of the Water Traffic Regulations NSW.

#### TABLE OF AREA AND MAXIMUM SPEED

First Column	Second Column
Smiths Lake (John DeBert Reserve)	Four Knots
Area: The navigable waters of that	
part of Smiths Lake enclosed by	
lines commencing from a point on	
the northern shore of the area	
known locally as Ski Cove	
adjacent the prolongation of Eagle	
Nest Parade in a southerly	
direction for 750 metres thence in	
a east north easterly direction for	
900 metres thence in a northerly	
direction for 900 metres thence in	
a westerly direction for 100 metres	
to an unnamed point on the north	
eastern shore adjacent to the	
eastern extremity of the property	
known as the Sandpiper Lodges	
shown on Strata Plan number	
16114.	

Dated this 31st day of December 2001.

ZENON MICHNIEWICZ, A/Chief Executive Waterways Authority

#### NATIONAL PARKS AND WILDLIFE ACT 1974

#### **PROCLAMATION**

I, PROFESSOR MARIE BASHIR AC, Governor of the State of New South Wales, with the advice of the Executive Council and in pursuance of the powers vested in me under section 33 (3) of the National Parks and Wildlife Act 1974, do by this my Proclamation, reserve such of the lands described hereunder as are prescribed lands within the meaning of section 33 (1) of the National Parks and Wildlife Act 1974, as part of Boonoo Boonoo National Park.

SIGNED and SEALED at Sydney this 14th day of November 2001.

MARIE BASHIR, Governor

By Her Excellency's Command,

BOB DEBUS, M.P., Minister for the Environment GODSAVETHE QUEEN!

Land District - Tenterfield; LGA - Tenterfield

County Buller, Parish Carroll, about 25 hectares, being the area bounded by Lots 33, 30 and 51, DP 751051 and end of road; NPWS/F/3830.

Note: R54737 for Public Recreation is hereby revoked by virtue of this proclamation.

#### PARLIAMENTARY ELECTORATES AND ELECTIONS ACT 1912

#### **POLLINGPLACES**

PURSUANT to the provisions of section 84 (1) of the Parliamentary Electorates and Elections Act 1912 notice is given of the abolition of the polling place listed below in respect of the electoral district shown:

#### ABOLITION HORNSBY

SYDNEY (HORNSBY)

State Electoral Office Level 20, 207 Kent Street, Sydney 2000

> J. WASSON Electoral Commissioner 7 January 2001.

#### PROFESSIONAL STANDARDS ACT 1994

### NOTIFICATION PURSUANT TO SECTION 13 SOLICITORS' LIMITATION OF LIABILITY SCHEME

PURSUANT to section 13 of the Professional Standards Act 1994, I authorise the publication of the amendment to the Solicitors' Limitation of Liability Scheme. The amendment will commence on the day after the date of its publication.

BOB DEBUS, M.P., Attorney General

### REPORT CONCERNING THE APPROVAL OF AMENDMENT OF THE SOLICITORS SCHEME

#### AMENDMENT APPROVAL

ON 16 November 2001, an application was received by the Professional Standards Council from the Law Society of New South Wales for amendment of a scheme pursuant to the provisions of the Professional Standards Act 1994 (the PSAct).

The purpose of the amendments is to make clear that the scheme applies to certain members who hold alternative insurance to that provided by the approved insurance policy as defined in the Legal Professional Act 1987.

On 14 December 2001, the council decided to:

- 1. approve<sup>1</sup> amendment of the scheme in respect of the Law Society of New South Wales, and
- 2. submit<sup>2</sup> the amendment to the Minister to authorise its publication in the *Government Gazette*<sup>3</sup>. <sup>4</sup>

Before approving the amendment of the scheme, the council:

- 1. published<sup>5</sup> a notice in a daily newspaper circulating throughout NSW:
  - a) explaining the nature and significance of the amendment, and
  - b) advising where a copy of the amendment may be obtained or inspected, and
  - c) inviting comments and submissions within 21 days after publication of the notice; and

2. considered matters under section 10, as necessary.

#### THE AMENDMENT

The scheme provides that it applies to members of the Law Society of NSW who hold a current practising certificate and who are required and not exempted under the Legal Profession Act 1987 and the Legal Profession Regulation 1994 to be insured (Clause 2.2).

The scheme is intended to apply to those members who have the benefit of an insurance policy other than the Master Policy approved by the Attorney General under the Legal Profession Act 1987, as well as to those covered by the Master Policy. The Law Society exempts solicitors from the need to be covered by the Master Policy provided they hold other insurance cover of broadly equivalent standard. The Legal Profession Regulation enables the Law Society to exempt a solicitor from the requirement to be an "insured solicitor". Under the scheme, the exercise of the power to exempt a solicitor from the Master Policy is not intended to be an exemption of a solicitor from the requirement to be insured. The amendment removes any potential ambiguity in the clause as to the intended operation of the clause.

#### Commencement of Amendment

The scheme commenced on 22 November 2000 and is current for 5 years. The amendment to the scheme is to commence on the day after the date of its publication in the *Government Gazette*.

#### RECOMMENDATION

The council recommends that the Attorney General authorise the publication of the amendment in the *Government Gazette*.

The amendment is herewith.

#### **SUBMITTED**

Warwich Wilkinso

Professional Standards Council

WARWICK WILKINSON AM, Chairman

### Amendment of the Solicitors Scheme Proposed amendment to Clause 2.2

Clause 2.2. Omit "and who are required and not exempted under Legal Profession Act 1987 and the Legal Profession Regulation 1994 to be insured".

This amendment commences on the day after the date of its publication in the *Government Gazette*.

<sup>&</sup>lt;sup>1</sup> pursuant to section 7(3)

<sup>&</sup>lt;sup>2</sup> pursuant to section 12

<sup>&</sup>lt;sup>3</sup> pursuant to section 13

<sup>&</sup>lt;sup>4</sup> Section 16A provides that the provisions of sections 7-15 apply, with any necessary modification, to the amendment of a scheme as well as to the making of a scheme

<sup>&</sup>lt;sup>5</sup> pursuant to section 8

#### RETENTION OF TITLE

HER Excellency the Governor, by deputation of Her Majesty the Queen, has been pleased to approve of the retention of the title "Honourable" by Mr Lancelot Priestley, following his retirement as a Judge of the NSW Supreme Court on 31 December 2001.

#### THREATENED SPECIES CONSERVATION ACT

Notice of Preliminary Determinations

Proposed Additions to Schedules

THE Scientific Committee, established by the Threatened Species Conservation Act, has made Preliminary Determinations to support proposals to list the following in the relevant Schedules of the Act.

#### **Endangered Species** (Part 1 of Schedule 1)

Blue Whale, Balaenoptera musculus (Linnaeus 1758)

(The Committee proposes to list B. musculus and as a consequence omit reference to the Blue Whale subspecies B. musculus musculus).

Dugong, Dugong dugon (Müller 1776)

The Committee is of the opinion that these species are likely to become extinct in nature in NSW unless the circumstances and factors threatening their survival or evolutionary development cease to operate.

#### **Vulnerable Species** (Schedule 2)

Australian Fur-seal (Australian subspecies), *Arctocephalus* pusillus doriferus Jones (1925) New Zealand Fur-seal, *Arctocephalus forsteri* (Lesson 1828)

The Committee is of the opinion that these species are likely to become endangered unless the circumstances and factors threatening their survival or evolutionary development cease to operate.

Notice of Preliminary Determinations

Proposed Removal from Schedules

THE Committee has also made Preliminary Determinations to support proposals to remove the following species from the relevant Schedule of the Act.

**Vulnerable Species** (Schedule 2)

Fin Whale, Balaenoptera physalus (Linnaeus 1758)

Sei Whale, Balaenoptera borealis Lesson (1828)

The Committee is of the opinion that there are no confirmed records of these species within the waters of New South Wales. Consequently these species are not eligible for consideration under the Act as they are not indigenous to New South Wales.

Indo-Pacific Humpbacked Dolphin, Sousa chinensis (Osbeck 1765)

Spinner Dolphin, Stenella longirostris (Gray 1828)

The Committee is of the opinion that these are rare vagrants to NSW waters (within 3 nautical miles of the coastline), no threatening processes have been identified that will cause the species to become endangered in NSW and the species does not meet the criteria in section 14 of the Act.

Any person may make a written submission regarding these Preliminary Determinations, which should be forwarded to:

> Director General National Parks and Wildlife Service PO Box 1967 Hurstville NSW 2220

Attention: Suzanne Chate,

Executive Officer, Scientific Committee

Submissions must be received by 1st March, 2002.

Copies of these Determinations may be inspected at the National Parks Centre, 102 George Street, The Rocks, Sydney, and at all NPWS Area Offices/Visitors Centres during business hours.

DR CHRIS DICKMAN, Chairperson, Scientific Committee

#### APPRENTICESHIP AND TRAINEESHIP ACT 2001

#### NOTICE OF MAKING OF A VOCATIONAL TRAINING ORDER

NOTICE is given that the Commissioner for Vocational Training, in pursuance of section 6 of the Apprenticeship and Traineeship Act 2001, has made the following Vocational Training Order in relation to the recognised traineeship vocation of Forest and Forest Products.

#### **CITATION**

The order is cited as the Forest and Forest Products Order.

#### **ORDER**

A summary of the Order is given below.

#### (a) Term of Training

#### (i) Full-time

Training shall be given for a nominal period of 12 months for Certificates II, 24 months for Certificate III and 36 months for Certificate IV in Forest and Forest Products or until achievement of the relevant competencies to this Vocational Training Order is demonstrated.

#### (ii) Part-time

The nominal term for a part time traineeship is determined by the average weekly hours worked in the traineeship (including structured training) and the nominal full-time term for that traineeship.

#### **School-based traineeships**

In the case of school-based part-time traineeships, where the nominal full-time term is twelve (12) months, training shall be for nominal terms up to 30 months within which period(s) trainees shall be required to demonstrate competencies relevant to the Vocational Training Order. Training may extend to 36 months where the Higher School Certificate is being delivered over a three (3) year period.

Students may work full-time during school vacations. They are not required to attend on-the-job or off-the-job training for more than 7.6 hours per week during examination periods or exam preparation periods.

The table below identifies the allowable hours which may be undertaken and the nominal terms for part-time traineeships.

Full-time Traineeship Term	6 Months	12 Months	18 Months	24 Months	30 Months	36 Months	48 Months
Weekly Hours			Nominal 7	Term Required	(Months)		
15	15	30	45		Not All	owable	
16	15	29	44				
17	14	28	42				
18	14	27	41				
19	13	26	39				
20	13	25	38		_		
21	12	24	36	48			
22	12	23	35	46		_	
23	11	22	33	44	55		
24	11	21	32	42	53		•
25	10	20	30	40	50	60	
26	10	19	29	38	48	57	
27	9	18	27	36	45	54	72
28	9	17	26	34	43	51	68
29	8	16	24	32	40	48	64
30	8	15	23	30	38	45	60
31	Not All	owable	22	28	35	42	56
32			20	26	33	39	52

#### (b) Competency Outcomes

Trainees will be trained in and achieve competence in the endorsed National Forest and Forest Products Industries Competency Standards.

#### (c) Courses of Study to be undertaken

Trainees will undertake the following courses of study:

Certificate II in Forest Product Operations (Timber Wholesaling) National Code 6231

Certificate III in Forest Product Operations (Timber Merchandising) (Timber Sales/Orderperson)
National Code 11075

Certificate III in Forest Product Operations (Timber Merchandising) (Timber Sales Representative)
National Code 11076

Certificate II in Forest & Forest Products (Forest Growing & Management) FPI20199

Certificate III in Forest & Forest Products (Forest Growing & Management) FPI30199

Certificate IV in Forest & Forest Products (Forest Growing & Management) FPI40199

Certificate II in Forest & Forest Products (Wood Panel Products) FPI20299

Certificate III in Forest & Forest Products (Wood Panel Products) FPI30299

Certificate IV in Forest & Forest Products (Wood Panel Products) FPI40299

Certificate II in Forest & Forest Products (Timber Manufactured Products) FPI20499

Certificate III in Forest & Forest Products (Timber Manufactured Products) FPI30499

Certificate IV in Forest & Forest Products (Timber Manufactured Products) FPI40499

Certificate II in Forest & Forest Products (Sawmilling & Processing) FPI20699

Certificate III in Forest & Forest Products (Sawmilling & Processing) FPI30699

Certificate IV in Forest & Forest Products (Sawmilling & Processing) FPI40699

Certificate II in Forest & Forest Products (Timber Merchandising) FPI20599

Certificate III in Forest & Forest Products (Timber Merchandising) FPI30599

Certificate IV in Forest & Forest Products (Timber Merchandising) FPI40599

Certificate II in Forest & Forest Products (Harvesting) FPI20399

Certificate III in Forest & Forest Products (Harvesting) FPI30399

Certificate IV in Forest & Forest Products (Harvesting) FPI40399

#### AVAILABILITY TO PURCHASE/INSPECT

A copy of the Vocational Training Order may be obtained from any Industry Training Services Centre of the Department of Education and Training or on the Internet at http://apprenticeship.det.nsw.edu.au

#### APPRENTICESHIP AND TRAINEESHIP ACT 2001

#### NOTICE OF MAKING OF A VOCATIONAL TRAINING ORDER

NOTICE is given that the Commissioner for Vocational Training, in pursuance of section 6 of the Apprenticeship and Traineeship Act 2001, has made the following Vocational Training Order in relation to the recognised trade vocation of Saw Doctoring Trade.

#### CITATION

The Order is cited as the Saw Doctoring Trade Order.

#### **ORDER**

A summary of the Order is given below.

#### (a) Term of Training

Training shall be given for a nominal period of 4 years or until achievement of the relevant competencies to this Vocational Training Order is demonstrated.

#### (b) Competency Outcomes

Apprentices will be trained in and learn the relevant competencies contained in a variety of endorsed Training Packages including the Forest and Forest Training Package (FPI99) and the National Metal and Engineering Industry Training Package (MEM98).

#### (c) Courses of Study to be undertaken

Apprentices will undertake the following course:

Certificate III in Forest and Forest Products (Saw Doctoring) – (NSW TAFE Course No. 8151)

#### AVAILABILITY TO PURCHASE/INSPECT

A copy of the Vocational Training Order may be obtained from any Industry Training Services Centre of the Department of Education and Training or on the Internet at http://apprenticeship.det.nsw.gov.au.

#### APPRENTICESHIP AND TRAINEESHIP ACT 2001

#### NOTICE OF MAKING OF A VOCATIONAL TRAINING ORDER

NOTICE is given that the Commissioner for Vocational Training, in pursuance of section 6 of the Apprenticeship and Traineeship Act 2001, has made the following Vocational Training Order in relation to the recognised trade vocation of Wood Machining Trade (Timber Manufactured Products).

#### **CITATION**

The Order is cited as the Wood Machining Trade (Timber Manufactured Products) Order.

#### **ORDER**

A summary of the Order is given below.

#### (a) Term of Training

Training shall be given for a nominal period of 4 years or until achievement of the relevant competencies to this Vocational Training Order is demonstrated.

#### (b) Competency Outcomes

Apprentices will be trained in and learn the relevant competencies contained in a variety of endorsed Training Packages including the Forest and Forest Products Training Package (FPI99) and the Competency Standards for Furnishings – Hard Sector.

#### (c) Courses of Study to be undertaken

Apprentices will undertake the following course:

Certificate III in Forest and Forest Products (Wood Machining) – (NSW TAFE Course No. 8152)

#### AVAILABILITY TO PURCHASE/INSPECT

A copy of the Vocational Training Order may be obtained from any Industry Training Services Centre of the Department of Education and Training or on the Internet at http://apprenticeship.det.nsw.gov.au.

#### APPRENTICESHIP AND TRAINEESHIP ACT 2001

#### **ORDER**

I, PAM CHRISTIE, Commissioner for Vocational Training, in pursuance of section 5 of the Apprenticeship and Traineeship Act 2001, make the Order set forth hereunder.

Commissioner for Vocational Training

#### Commencement

1. This Order takes effect from the date of publication in the NSW Government Gazette.

#### **Amendment**

- 2. The Apprenticeship and Traineeship Order 2001 is amended by:
  - a) omitting from Schedule 2 the following recognised traineeship vocation:

#### **Forest Products Operations**

b) by inserting in Schedule 2 in appropriate alphabetical order the following vocation which is designated as a recognised traineeship vocation for the purposes of the Apprenticeship and Traineeship Act 2001:

#### **Forest and Forest Products**

#### APPRENTICESHIP AND TRAINEESHIP ACT 2001

#### NOTICE OF MAKING OF A VOCATIONAL TRAINING ORDER

NOTICE is given that the Commissioner for Vocational Training, in pursuance of section 6 of the Apprenticeship and Traineeship Act 2001, has made the following Vocational Training Order in relation to the recognised traineeship vocation of Retail Operations.

#### **CITATION**

The order is cited as the Retail Operations Order.

#### **ORDER**

A summary of the Order is given below.

#### (a) Term of Training

#### (i) Full-time

The nominal term of training by direct entry shall be as follows:

Certificate II in Retail Operations (WRR 20197)	12 months
Certificate III Retail Operations (WRR 30197)	12 months
Certificate IV in Retail Operations (WRR 40197)	24 months
Certificate II in Retail (Customer Service)(National Code 15107)	12 months
Certificate III in Fresh Food Retailing (Franklins) (National Code 10583)	12 months
Certificate II in Woolworths Store Operations ZWA 20100	12 months
Certificate III in Woolworths Store Operations ZWA 30100	24 months
Certificate III in Woolworths Fresh Food Operations ZWA30200	24 months
Certificate IV in Woolworths Management ZWA40100	36 months
Certificate II in Woolworths Bakery (Retail) ZWA20200	12 months
Certificate III in Woolworths Bakery (Retail) ZWA30400	24 months
Certificate IV in Woolworths Bakery (Retail) ZWA40300	36 months
Certificate II in Woolworths Meat (Retail) ZWA20300	12 months
Certificate III in Woolworths Meat (Retail) ZWA30500	24 months
Certificate IV in Woolworths Meat (Retail) ZWA40400	36 months
Certificate III in Convenience Store Operations National Code 20007 Vic	12 months
Certificate IV in Convenience Store Management National Code 20008Vic	12 months

or

until achievement of the relevant competencies to this Vocational Training Order is demonstrated.

#### (ii) Part-time

The nominal term for a part-time traineeship is determined by the average weekly hours worked in the traineeship (including structured training) and the nominal full-time term for that traineeship.

#### School based traineeships

In the case of school-based part-time traineeships, where the nominal full-time term is twelve (12) months, training shall be for nominal terms up to 30 months within which period(s) trainees shall be required to demonstrate competencies relevant to the Vocational Training Order. Training may extend to 36 months where the Higher School Certificate is being delivered over a three (3) year period.

Students may work full-time during school vacations. They are not required to attend on-the-job or off-the-job training for more than 7.6 hours per week during examination periods or exam preparation periods.

The table below identifies the allowable hours which may be undertaken and the nominal terms for part-time traineeships.

Full-time Traineeship Term	6 Months	12 Months	18 Months	24 Months	30 Months	36 Months	48 Months
Weekly Hours			Nominal 7	Term Required	(Months)		
15	15	30	45		Not All	owable	
16	15	29	44				
17	14	28	42				
18	14	27	41				
19	13	26	39				
20	13	25	38		_		
21	12	24	36	48			
22	12	23	35	46			
23	11	22	33	44	55		
24	11	21	32	42	53		
25	10	20	30	40	50	60	
26	10	19	29	38	48	57	
27	9	18	27	36	45	54	72
28	9	17	26	34	43	51	68
29	8	16	24	32	40	48	64
30	8	15	23	30	38	45	60
31	Not All	owable	22	28	35	42	56
32			20	26	33	39	52

#### (b) Competency Outcomes

Trainees will be trained in and learn the relevant competencies contained in the National Retail Competency Standards, the National Retail Specialist Skills Competency Standards, the Woolworths Service Standards, National Food Core Standards, Meat Retailing Standards, Enterprise-Specific Standards (Franklins).

#### (c) Courses of Study to be undertaken

Trainees will undertake one of the following:

- Certificate II in Retail Operations (WRR 20197)
- Certificate III Retail Operations (WRR 30197)
- Certificate IV in Retail Operations (WRR 40197)
- Certificate II in Retail (Customer Service) (15107 NSW)
- Certificate III in Fresh Food Retailing (Franklins) (National Code 10583)
- Certificate II in Woolworths Store Operations ZWA 20100
- Certificate III in Woolworths Store Operations ZWA 30100
- Certificate III in Woolworths Fresh Food Operations ZWA 30200
- Certificate IV in Woolworths Management ZWA40100
- Certificate II in Woolworths Bakery (Retail) ZWA 20200
- Certificate III in Woolworths Bakery (Retail) ZWA 30200
- Certificate IV in Woolworths Bakery (Retail) ZWA 40300
- Certificate II in Woolworths Meat (Retail) ZWA 20300
- Certificate III in Woolworths Meat (Retail) ZWA 30500
- Certificate IV in Woolworths Meat (Retail) ZWA 40400
- Certificate III in Convenience Store Operations (National Code 20007 VIC)
- Certificate IV in Convenience Store Management (National Code 20008 VIC)

#### AVAILABILITY FOR INSPECTION

A copy of the Vocational Training Order may be inspected from any Industry Training Centre of the Department of Education and Training or the Internet at http://apprenticeship.det.nsw.edu.au.

#### APPRENTICESHIP AND TRAINEESHIP ACT 2001

#### NOTICE OF MAKING OF A VOCATIONAL TRAINING ORDER

NOTICE is given that the Commissioner for Vocational Training, in pursuance of section 6 of the Apprenticeship and Traineeship Act 2001, has made the following Vocational Training Order in relation to the recognised traineeship vocation of Information Technology.

#### CITATION

The order is cited as the Information Technology Order.

#### **ORDER**

A summary of the order is given below.

#### (a) Term of Training

#### (i) Full-time

Training shall be given for a nominal term of 12 months each for Certificates II, III and IV or until achievement of the relevant competencies to this Vocational Training Order is demonstrated.

Traineeship training undertaken as part of an information technology cadetship pathway and leading to a diploma level qualification shall be given for a nominal term of eighteen months or until achievement of the relevant competencies to this Vocational Training Order is demonstrated.

#### (ii) Part-time

The nominal term for a part time traineeship is determined by the average weekly hours worked in the traineeship (including structured training) and the nominal full-time term for that traineeship.

#### School-based traineeships

In the case of school-based part-time traineeships, where the nominal full-time term is twelve (12) months, training shall be for nominal terms up to 30 months within which period(s) trainees shall be required to demonstrate competencies relevant to the Vocational Training Order. Training may extend to 36 months where the Higher School Certificate is being delivered over a three (3) year period.

Students may work full-time during school vacations. They are not required to attend on-the-job or off-the-job training for more than 7.6 hours per week during examination periods or exam preparation periods.

The table below identifies the allowable hours which may be undertaken and the nominal terms for part-time traineeships.

Full-time Traineeship Term	6 Months	12 Months	18 Months	24 Months	30 Months	36 Months	48 Months
Weekly Hours			Nominal T	Term Required	(Months)		
15	15	30	45		Not All	owable	
16	15	29	44	,			
17	14	28	42	,			
18	14	27	41	,			
19	13	26	39				
20	13	25	38		_		
21	12	24	36	48			
22	12	23	35	46		•	
23	11	22	33	44	55		
24	11	21	32	42	53		
25	10	20	30	40	50	60	
26	10	19	29	38	48	57	
27	9	18	27	36	45	54	72
28	9	17	26	34	43	51	68
29	8	16	24	32	40	48	64
30	8	15	23	30	38	45	60
31	Not All	owable	22	28	35	42	56
32			20	26	33	39	52

#### (b) Competency Outcomes

Trainees will be trained in and achieve competence in the units of competence specified in the Information Technology Training Package ICA99.

#### (c) Courses of Study to be undertaken

Trainees will undertake the following courses of study:

Certificate II in Information Technology ICA20199

Certificate III in Information Technology (Software Applications) ICA30199

Certificate III in Information Technology (General) ICA30299

Certificate III in Information Technology (Network Administration) ICA30399

Certificate IV in Information Technology (Client Support) ICA40199

Certificate IV in Information Technology (Database Administration) ICA40299

Certificate IV in Information Technology (Network Management) ICA40399

Certificate IV in Information Technology (Multimedia) ICA40499

Certificate IV in Information Technology (Technical Support) ICA40599

Certificate IV in Information Technology (Programming) ICA40699

Certificate IV in Information Technology (Systems Analysis and Design) ICA40799

Certificate IV in Information Technology (Helpdesk) ICA40801)

Certificate IV in Information Technology (Telesales) ICA40901)

Diploma of Information Technology (Systems Administration) ICA50199

Diploma of Information Technology (Software Development) ICA50299

Diploma of Information Technology (Business Analysis) ICA50399

Diploma of Information Technology (Network Engineering) ICA50499

Diploma of Information Technology (Multimedia Integration) ICA50599

#### **AVAILABILITY FOR INSPECTION**

A copy of the Vocational Training Order may be inspected at any Industry Training Centre of the Department of Education and Training or the Internet at http://apprenticeship.det.nsw.edu.au.

#### INDUSTRIAL AND COMMERCIAL TRAINING ACT 1989

#### NOTICE OF MAKING OF A VOCATIONAL TRAINING ORDER

NOTICE is given that the Director-General, Department of Education and Training, in pursuance of section 22 of the Industrial and Commercial Training Act 1989, has made the following Vocational Training Order in relation to the declared calling of Wholesale Services.

#### CITATION

The order is cited as the Wholesale Services Order.

#### **ORDER**

A summary of the Order is given below.

#### (a) Term of Training

#### (i) Full-time

Training shall be given for a nominal period of 12 months for a Certificate II outcome 24 months for a Certificate III outcome and 36 months for a Certificate IV outcome or until achievement of the relevant competencies to this Vocational Training Order is demonstrated.

#### (ii) Part-time

The nominal term for a part time traineeship is determined by the average weekly hours worked in the traineeship (including structured training) and the nominal full-time term for that traineeship.

The table below identifies the allowable hours which may be undertaken and the nominal terms for part-time traineeships.

Full-time Traineeship Term	6 Months	12 Months	18 Months	24 Months	30 Months	36 Months	48 Months
Weekly Hours			Nominal 7	Term Required	(Months)		
15	15	30	45		Not All	owable	
16	15	29	44				
17	14	28	42				
18	14	27	41				
19	13	26	39				
20	13	25	38		_		
21	12	24	36	48			
22	12	23	35	46			
23	11	22	33	44	55		
24	11	21	32	42	53		
25	10	20	30	40	50	60	
26	10	19	29	38	48	57	
27	9	18	27	36	45	54	72
28	9	17	26	34	43	51	68
29	8	16	24	32	40	48	64
30	8	15	23	30	38	45	60
31	Not All	owable	22	28	35	42	56
32			20	26	33	39	52

#### (b) Competency Outcomes

Trainees will be trained in and achieve competence in the units of competence specified in the Wholesale Training Package WRW01.

#### (c) Courses of Study to be undertaken

Trainees will undertake the following courses of study:

**Certificate II in Wholesale Operations (WRW20101)** 

Certificate III in Wholesale Operations (WRW30101)

Certificate IV in Wholesale Management (WRW40101)

#### AVAILABILITY TO PURCHASE/INSPECT

A copy of the Vocational Training Order may be obtained from any Industry Training Services Centre of the Department of Education and Training.

### **TENDERS**

# Department of Public Works and Services SUPPLIES AND SERVICES FOR THE PUBLIC SERVICE

TENDERS for the undermentioned Period Contracts, Supplies and Services, required for the use of the Public Service, will be received by the Department of Public Works and Services, Level 3, McKell Building, 2-24 Rawson Place, Sydney, N.S.W. 2000, up til 9.30 am on the dates shown below:

23 January 2002

016/7206 DEVELOPMENT AND MANUFACTURE OF TANKER TRAILERS (650L AND 1300L).

DOCUMENTS: \$110.00 PER SET.

31 January 2002

013/7184 PRINTING AND ASSOCIATED SERVICES. DOCUMENTS: \$110.00 PER SET.

#### **TENDER DOCUMENT FEE**

Tender documents for inspection and purchase, and application forms for Expression of Interest are available at the address above. Where charges apply for tender documents, they are not refundable, cheques and credit cards (Bankcard, Mastercard and Visa) only are acceptable, payable to Department of Public Works and Services. NO CASH payments will be accepted. Documents can be Express Posted on request at an extra cost. Non attendance of mandatory site meetings will render tenders informal.

Further Information is available on the Internet (http://www.dpws.nsw.gov.au/tenders)

# Government Printing Service TENDERS FOR PRINTING

Three weeks closing Monday 14th January 2002

**Tender No. 24810** 

Tenders are invited on behalf of NSW Supply for the production of Supply Link and Supplier News. Supply Link has 11 issues per year and contains information for customers regarding Government contracts covering a broad range of products as well as current news and staff profiles. Supplier News is a quarterly publication containing information to suppliers including tenders and upcoming opportunities. Enquiries to Gavin Potter on phone number 9743 8777.

### PRIVATE ADVERTISEMENTS

#### **COUNCIL NOTICES**

#### **COUNTRY ENERGY**

Electricity Supply Act 1995

Land Acquisition (Just Terms Compensation) Act 1991

Notice of Compulsory Acquisition of Land

THE Country Energy declares, with the approval of Her Excellency the Governor and the Executive Council, that the interest in land described in the Schedule below, excluding mines and deposits of minerals within the land, is acquired by compulsory process under the provisions of the Land Acquisition (Just Terms Compensation) Act 1991, for the purposes of the Electricity Supply Act 1995. Dated at Port Macquarie this 8th day of January 2002. Craig MURRAY, Chief Executive Officer, Country Energy, PO Box 786, Port Macquarie, NSW 2444.

#### **SCHEDULE**

All that piece or parcel of land situate in the Parish of Cairncross, County of Macquarie, in the State of New South Wales being the site of the proposed electricity substation identified as Lot 4, DP 1027019, containing an area of 873.5 square metres off Farrawells Road, Telegraph Point.

#### **COUNTRY ENERGY**

Electricity Supply Act 1995

Land Acquisition (Just Terms Compensation) Act 1991

Notice of Compulsory Acquisition of Land

THE Country Energy declares, with the approval of Her Excellency the Governor and the Executive Council, that the interest in land described in the Schedule below, excluding mines and deposits of minerals within the land, is acquired by compulsory process under the provisions of the Land Acquisition (Just Terms Compensation) Act 1991, for the purposes of the Electricity Supply Act 1995. Dated at Port Macquarie this 8th day of January 2002. Craig MURRAY, Chief Executive Officer, Country Energy, PO Box 786, Port Macquarie, NSW 2444.

#### **SCHEDULE**

All that piece or parcel of land situate in the Parish of Cairncross, County of Macquarie, in the State of New South Wales being the site of the proposed electricity substation identified as Lot 3, DP 1027019, containing an area of 859.6 square metres off Farrawells Road, Telegraph Point. [0012]

#### RIVERINA WATER COUNTY COUNCIL

Local Government Act 1993

Land Acquisition (Just Terms Compensation) Act 1991

Notice of Compulsory Acquisition of Land

THE Riverina Water County Council declares, with the approval of Her Excellency the Governor, that the land

described in the Schedule below, excluding mines and deposits of minerals within the land, is acquired by compulsory process in accordance with the provisions of the Land Acquisition (Just Terms Compensation) Act 1991, for the purpose of a water supply pumping station.

Dated at Wagga Wagga this 11th day of January 2002.

G.W. PIEPER, General Manager

#### **SCHEDULE**

Lot 466 in Deposited Plan 841683.

100081



#### TUMBARUMBA SHIRE COUNCIL

Roads Act 1993, Section 162

Naming of Public Lanes/Roads – Pine Line, Blue dogs Lane, Gang Gang Lane, Ridge Line Road, Fox Lane, School Lane, Reef Hill Lane, Mannus Lake Road.

NOTICE is hereby given that the Tumbarumba Shire Council has, pursuant to section 162 (1) of the Roads Act 1993, named the lanes/roads as follows:

1993, named the lanes/roads as follow	vs:
Location	Name
A short lane off Batlow Road. (Lot 1, DP 844389)	Pine Lane.
A short lane off Batlow Road. (Lot 1, DP 732315)	Blue Dogs Lane.
A road off Moodyís Hill Road. (Lot 8, DP 1009159)	Gang Gang Road.
A road off Moodyís Hill Road. (Lot 2, DP 740724)	Ridge Line Road.
A lane off Moodyís Hill Road. (Lot 4, DP 881190)	Fox Lane.
A road off Mt Garland Road providing access to Tooma Post Office. (Lot 4, DP 234026)	School Lane.
A lane off Pound Creek Road. (Lot 2, DP 748247)	Reef Hill Lane.
Intersecting with Jingellic Road at the Mannus Bridge and travelling in an easterly direction. This road follows the northern side of Mannus Lake. (Lot 1, DP 608847)	Mannus Lake Road.

Authorised by Council on 22nd November, 2001. P. BASCOMB, General Manager, Tumbarumba Shire Council, PO Box 61, Tumbarumba, NSW 2653. [0009]

#### **GUNDAGAI SHIRE COUNCIL**

Local Government Act 1993, Section 713

Sale of Land for Overdue Rates and Charges

NOTICE is hereby given to the persons named hereunder that the Council of Gundagai has resolved, in pursuance of section 713 of the Local Government Act 1993, to sell the land described hereunder of which the persons named appear to be the owners or in which they appear to have an interest and on which the amount of rates stated in each case, as at 31st January, 2002 is due:

Owner(s) or person(s) having interest in the land	Description of land	Amount of rates (including extra charges) overdue for more than five (5) years (\$)	Amount of all other rates and charges (including extra charges) payable and unpaid (\$)	Total (\$)
<i>(a)</i>	<i>(b)</i>	(c)	(d)	(e)
Estate J. J. GARDINER	Lot 15, section 65, DP 758785 Dodd Street, Gundagai.	\$3,002.13	\$3,803.96	\$6,806.09
Mr J. C. BARTLETT	Lot 21, DP 771733 1521 Adjungbilly Road, Adjungbilly.	\$292.01	\$1,198.61	\$1,490.62
Estate M. C. GLADMAN Mrs L. M. ROSS Estate F. A. GLADMAN	Lot 4, section 15, DP 758841 Coolac Village, Coolac.	\$1,280.35	1,682.34	\$2,962.69

In default of payment to the Council of the amount stated in Column (e) above and any other rates (including extra charges) becoming due and payable after publication of this notice, or an arrangement satisfactory to the Council for payment of all such rates being entered into by the rateable person, before the time fixed for the sale, the said land will be offered separately for sale by public auction at the Council Chambers, 255 Sheridan Street, Gundagai on Friday, 19th April, 2002 at 3.00 p.m. G. A. J. TICKNER, General Manager, Gundagai Shire Council, 255 Sheridan Street, Gundagai, NSW 2722.

#### LAKE MACQUARIE CITY COUNCIL

Roads Act No. 33, 1993

Naming of Public Roads — Maligan Lane, Holmes Lane, Retreat Lane and The Courtyard

NOTICE is hereby given by Council in pursuance of section 162 of the Roads Act No. 33, 1993, has been resolved that the undermentioned roads in the City be named thus:

Description

New Name

Unnamed road at Mandalong. Commencing at the south-eastern corner of Lot 1041, DP 630642 and the south-western corner of Lot 105, DP 658253, heading in a northerly direction for approx. 1200 metres and terminating near

the south-eastern corner of Lot 51, DP 854475.

Right of carriageway 10 metres wide at OíDonnelltown. Off OíDonnelltown Road heading in a westerly direction through Portion 96, Parish of Teralba as shown in DP 647524.

Maligan Lane.

Description

Unnamed lane at Charlestown. shown on DP 223792 being Lots 3/7 inclusive and pathway 12 feet wide and part of Lot 2 (being that section commencing at the south-western corner of Lot 26, DP 19804 and heading north to the southern boundary of Lot 3).

Private road at Eleebana. Shown as Right of Way 12 metres wide on DP 774523 off Wyndham Way between Lots 7 and 8, DP 740506.

Reference: 288989/530. KEN HOLT, General Manager, Lake Macquarie City Council, Box 1906 Hunter Region Mail Centre, NSW 2310. [0017]

The Courtyard.

New Name

Retreat Lane.

Holmes Lane.

#### **ESTATE NOTICES**

NOTICE of intended distribution of estate.—Any person having any claim upon the estate of JILL AUDREY GAULD, late of Rose Bay, in the State of New South Wales, pensioner, who died on 18th September, 2001 must send particulars of his/her claim to the executrix, Penelope Bell, c.o. CKB Partners, Lawyers and Consultants of Level 11, 167 Macquarie Street, Sydney within one (1) calendar month from publication of this notice. After that time the executrix may distribute the assets of the estate having regard only to the claims of which at the time of distribution she has notice. Probate was granted in New South Wales on 17th December, 2001. CKB Partners, Lawyers and Consultants, Level 11, 167 Macquarie Street, Sydney, NSW 2000 (DX 604, Sydney), tel.: (02) 9232 2622.

NOTICE of intended distribution of estate.—Any person having any claim upon the estate of DONALD ALLAN COWDEROY, late of 15 Davies Avenue, Vaucluse, in the State of New South Wales, retired electrical contrator, who died on 14th April, 2001 must send particulars of his/her claim to the executrices, Charmaine Donna Cowderoy and Jacqui Allanah Gerondis, c.o. Steve Masselos & Co., Solicitors, PO Box A988, Sydney South, 1235, within one (1) calendar month from publication of this notice. After that time the executrices may distribute the assets of the estate having regard only to the claims of which at the time of distribution they have notice. Probate was granted in New South Wales on 17th September, 2001 as number 114341/01. STEVE MASSELOS & CO., A Solicitor Corporation, 2nd Floor, 114ñ120 Castlereagh Street (PO Box A988, Sydney South, NSW 1235), Sydney, NSW 2000 (DX 305, Sydney), tel.: (02) 9264 7022.

NOTICE of intended distribution of estate.—Any person having any claim upon the estate of RONALD EDGAR FLEMING, late of 213 Midson Road, Epping, in the State of New South Wales, who died on 8th August, 2001 must send particulars of his/her claim to the executor, c.o. John S. Fordham, Solicitor, 12 Station Street, West Ryde, within one (1) calendar month from publication of this notice. After that time the executor may distribute the assets of the estate having regard only to the claims of which at the time of distribution she has notice. Probate was granted in New South Wales on 18th December, 2001. JOHN S. FORDHAM, Solicitor, 12 Station Street, West Ryde, NSW 2114 (DX 27551, West Ryde), tel.: (02) 9858 1533.

#### **COMPANY NOTICES**

NOTICE of voluntary liquidation pursuant to section 491of the Corporations Law.-LINE & CO. PTY LIMITED (In liquidation), ACN 008 465 914.-At an extraordinary general meeting of the abovenamed company duly convened and held at Oxleys Hill Road, Bowral on 17th December, 2001 the following special resolution was passed: iThat the company be wound up as a membersí voluntary liquidation and that the assets of the company be distributed in whole or in part to the members in cash or in specie should the liquidator so desire.î At the abovementioned meeting, Steven Danielson was appointed liquidator for the purposes of the winding up. Dated this 18th day of December 2001. STEVEN DANIELSON, Liquidator, c.o. Mitchell & Partners, Suite 1, Level 2, 1 York Street, Sydney, NSW 2000, tel.: (02) 9251 3838.