

Government Gazette

OF THE STATE OF NEW SOUTH WALES

Number 170

Friday, 11 October 2002

Published under authority by the Government Printing Service

LEGISLATION

Assents to Acts

ACTS OF PARLIAMENT ASSENTED TO

Legislative Assembly Office, Sydney, 2 October 2002

IT is hereby notified, for general information, that Her Excellency the Governor has, in the name and on behalf of Her Majesty, this day assented to the undermentioned Acts passed by the Legislative Assembly and Legislative Council of New South Wales in Parliament assembled, viz.:

Act No. 74 2002 - An Act to amend the Crimes (Administration of Sentences) Act 1999 and the Crimes (Sentencing Procedure) Act 1999 with respect to periodic detention and home detention; and for other purposes. [Crimes Legislation Amendment (Periodic and Home Detention) Bill]

Act No. 75 2002 - An Act to amend the Marine Pollution Act 1987 to make further provision relating to the protection of the sea and certain waters from pollution by oil and other noxious substances discharged from ships; to amend the Ports Corporatisation and Waterways Management Act 1995 to make provision for the payment of money recovered for offences; and for other purposes. [Marine Legislation Amendment (Marine Pollution) Bill]

Act No. 76 2002 - An Act to amend the Land and Environment Court Act 1979 with respect to the appointment and functions of Commissioners; to amend the Environmental Planning and Assessment Act 1979 and the Statutory and Other Offices Remuneration Act 1975; and for other purposes. **[Land and Environment Court Amendment Bill]**

Act No. 77 2002 - An Act to amend the Regulation Review Act 1987 to rename the Regulation Review Committee as the Legislation Review Committee and to extend the role of the Committee to the scrutiny of Bills; and to make consequential amendments to other Acts. **[Legislation Review Amendment Bill]**

Act No. 78 2002 - An Act to amend the Threatened Species Conservation Act 1995 to make further provision with respect to the conservation of threatened species, populations and ecological communities of animals and plants; to make related amendments to other Acts; and for other purposes. [Threatened Species Conservation Amendment Bill]

Russell D. Grove PSM Clerk of the Legislative Assembly

Proclamations



Police Act 1990—Proclamation

under the

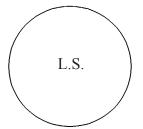
Police Act 1990

MARIE BASHIR, Governor

I, Professor Marie Bashir AC, Governor of the State of New South Wales, with the advice of the Executive Council, and in pursuance of section 34 of the *Police Act 1990*, do, by this my Proclamation, amend Schedule 2 (NSW Police senior executive positions) to that Act as set out in the Schedule 1 to this Proclamation.

Signed and sealed at Sydney, this 2nd day of October 2002.

By Her Excellency's Command,



MICHAEL COSTA, M.L.C., Minister for Police

GOD SAVE THE QUEEN!

p02-206-p01.09

Police Act 1990—Proclamation

Schedule 1 Amendments

Schedule 1 Amendments

[1] Schedule 2 NSW Police senior executive positions

Omit "Director, Crime Investigation Intelligence Agency". Insert instead "Director, State Crime Command".

[2] Schedule 2

Omit "General Manager, Court and Legal Services". Insert instead "Director, Legal Services".

Regulations



Commercial Vessels Amendment (Fees) Regulation 2002

under the

Commercial Vessels Act 1979

Her Excellency the Governor, with the advice of the Executive Council, has approved the following Regulation made by the Minister administering the *Commercial Vessels Act 1979*.

CARL SCULLY, M.P.,

Minister for Transport

Explanatory note

The objects of this Regulation are:

- (a) to increase certain fees prescribed by the *Commercial Vessels* (*Certificates of Competency and Safety Manning*) *Regulation 1986* that are payable in respect of:
 - (i) examinations for certificates of competency, and
 - (ii) the issue, recognition and revalidation of certificates of competency, and
 - (iii) miscellaneous other matters, and
- (b) to increase certain fees, charges and expenses prescribed by the *Commercial Vessels (Permits) Regulation 1986* for:
 - (i) applications for permits under the *Commercial Vessels Act 1979*, and
 - (ii) investigations of those applications, and
 - (iii) miscellaneous other matters, and
- (c) to increase certain fees prescribed by the *Commercial Vessels (Load Lines) Regulation 1986* for:
 - (i) an initial survey and the issue of a line certificate, and
 - (ii) an initial survey and the issue of a line exemption certificate, and
 - (iii) a periodical survey, and
 - (iv) a periodical inspection.

r02-289-p01.09

Explanatory note

Generally, these fee increases take account of the annual increase in the Consumer Price Index.

Under the *Commercial Vessels (Permits) Regulation 1986*, there is no longer a fee for the issue of a Class 4 permit in respect of a vessel that is less than 6 metres long and that is subject to an exemption from periodical survey under section 48 of the *Commercial Vessels Act 1979*.

This Regulation is made under the *Commercial Vessels Act 1979*, including sections 17, 30, 30G (3), 38 and 52 (the general regulation-making power) and those other sections referred to in this Regulation.

Commercial Vessels Amendment (Fees) Regulation 2002

under the

Commercial Vessels Act 1979

1 Name of Regulation

This Regulation is the Commercial Vessels Amendment (Fees) Regulation 2002.

2 Commencement

This Regulation commences on 1 November 2002.

3 Amendment of Commercial Vessels (Certificates of Competency and Safety Manning) Regulation 1986

The Commercial Vessels (Certificates of Competency and Safety Manning) Regulation 1986 is amended as set out in Schedule 1.

4 Amendment of Commercial Vessels (Permits) Regulation 1986

The *Commercial Vessels (Permits) Regulation 1986* is amended as set out in Schedule 2.

5 Amendment of Commercial Vessels (Load Lines) Regulation 1986

The *Commercial Vessels (Load Lines) Regulation 1986* is amended as set out in Schedule 3.

8683

Commercial Vessels Amendment (Fees) Regulation 2002

Schedule 1 Amendment of Commercial Vessels (Certificates of Competency and Safety Manning) Regulation 1986

Schedule 1 Amendment of Commercial Vessels (Certificates of Competency and Safety Manning) Regulation 1986

(Clause 3)

Schedule 3

Omit the Schedule. Insert instead:

Schedule 3 Fees payable in connection with certificates of competency

(Clause 13)

Part 1 Fees in respect of examinations

Column 1	Column 2	Column 3
Class of certificate or endorsement	Examination for which fee is payable	Fee \$
Master Class 1, Master Class 1 (limited to sail as Chief Mate), Master Class 2, Master Class 2 (limited to sail as Chief Mate), Second Mate Class 1, Second Mate Class 2	All exams for the relevant class of certificate	361
Master Class 3 or Master Class 3 (limited to sail as Chief Mate)	All exams for the relevant class of certificate	361
Master Class 4 or Mate Class 4	All exams for the relevant class of certificate	331
Master Class 5	All exams for the relevant class of certificate	250
Coxswain	All exams for the relevant class of certificate	126

Amendment of Commercial Vessels (Certificates of Competency and Safety Schedule 1 Manning) Regulation 1986

Column 1	Column 2	Column 3
Class of certificate or endorsement	Examination for which fee is payable	Fee \$
Marine Engineer Class 1, Marine Engineer Class 2 or Marine Engineer Watchkeeper	All exams for the relevant class of certificate	361
Marine Engineer Class 3	All exams for the relevant class of certificate	250
Marine Engine Driver Grade 1	All exams for the relevant class of certificate	250
Marine Engine Driver Grade 2	All exams for the relevant class of certificate	163
Marine Engine Driver Grade 3	All exams for the relevant class of certificate	86
All classes mentioned above	Where a single written or single oral supplementary exam is carried out for the relevant class of certificate	35
Certificate endorsed for either trading or fishing operations	Trading or fishing operations	86
Certificate endorsed for air- cushioned vessel operations	Air-cushioned vessel operations	86
Certificate endorsed for special operations	Special operations	86
Certificate endorsed for refrigeration operations	Engineering knowledge—written	86
	Engineering knowledge—oral	86

Schedule 1 Amendment of Commercial Vessels (Certificates of Competency and Safety Manning) Regulation 1986

Part 2 Fees in respect of issue, recognition and revalidation of certificates of competency

Column 1		Column 2
	Matter for which fee is payable	Fee \$
Issue of certificate under section 30H of the Act if the candidate satisfies examination requirements (or those requirements except for short courses) outside NSW		40
	Recognition of certificates of other States etc under section 30L of the Act:	
	(a) by endorsement of certificate	14
	(b) by notice certifying validity	29
	Revalidation of certificate under section 30I of the Act	86
	Issue of duplicate certificate under section 30H (4) of the Act for certificate lost or destroyed	86

Part 3 Miscellaneous fees

Column 1	Column 2
Matter for which fee is payable	Fee \$
Eyesight test conducted by the Minister to satisfy medical requirements for issue of certificate of competency	44
Re-assessment of written examination paper for issue of certificate of competency	21
Oral examination required on seamanship or coastal local knowledge in connection with certificate of competency	86
Application for review of the Minister's decision under clause 6 of this Regulation	29

Amendment of Commercial Vessels (Certificates of Competency and Safety Schedule 1 Manning) Regulation 1986

Column 1	Column 2
Matter for which fee is payable	Fee \$
Record of service book	23
Where, at the request of the applicant for examination, a person acting on behalf of the Minister attends at a place where the officer would not, except in response to the request, have been engaged on official duties—travelling and accommodation expenses incurred by the officer because of that attendance	Such reasonable fee as may be deemed by the Minister to cover some or all of those expenses and was notified to the applicant at the time of the request
Issue of certificate of competency where the applicant has passed examinations conducted by another marine authority	66
Search fee—per item	35

LEGISLATION

8687

Commercial Vessels Amendment (Fees) Regulation 2002

Schedule 2 Amendment of Commercial Vessels (Permits) Regulation 1986

Schedule 2 Amendment of Commercial Vessels (Permits) Regulation 1986

(Clause 4)

Schedule 3

Omit the Schedule. Insert instead:

Schedule 3 Fees, expenses and charges

(Clause 14)

Part 1 General

1	Replacement of a permit plate that has become lost, illegible, damaged or destroyed (section 15 (5) of the Act)	\$64
2	Investigation as to whether conditions should be imposed on a deemed temporary permit (but only where conditions are imposed under section 19 (3) (b) of the Act):	\$228
	In addition, for any inspection of a vessel for that purpose	\$115 per hour or part of an hour
3	Work carried out in connection with:	
	 (a) an application for a permit and investigation of the application (including survey, examination, approval of plans, witnessing position of draught marks, witnessing of inclining tests, approval of stability data, witnessing of vessel trials and examination of information in connection with approval of plans), or (b) an application for approval of prototype vessel plans: 	
	For a vessel less than or equal to 7.5 metres in length	\$118 per metre (or part of a metre) of length of the vessel

	Vessels Amendment (Fees) Regulation 2002 of Commercial Vessels (Permits) Regulation 1986	Schedule 2
	For a vessel more than 7.5 metres in length	\$245 per metre (or part of a metre) of length of the vessel
4	Work carried out in connection with an application for a permit in respect of a vessel of a design or production run for which a prototype approval has previously been issued:	
	For a vessel less than or equal to 7.5 metres in length	\$61 per metre (or part of a metre) of length of the vessel
	For a vessel more than 7.5 metres in length	\$115 per metre (or part of a metre) of length of the vessel
5	Work associated with the repeated re-examination of vessel survey plans	\$115 per hour or part of an hour
6	Investigation as to whether the suspension of a permit was justified (section 22 (5) of the Act):	\$115
	In addition, for any inspection of a vessel for that purpose	\$115 per hour or part of an hour
7	Work carried out in respect of the survey of a vessel in accordance with its survey schedule (section 30 of the Act):	
	For a vessel less than or equal to 7.5 metres in length	\$40 per metre (or part of a metre) of length of the vessel
	For a vessel that is more than 7.5 metres in length but less than or equal to 15 metres in length	\$59 per metre (or part of a metre) of length of the vessel
	For a vessel that is more than 15 metres in length	\$71 per metre (or part of a metre) of length of the vessel

Page 9

8688

8	Issue of a replacement survey record book (clause 10 (7))	\$154
9	Issue of a towage permit (clause 12):	\$59
	In addition, for any inspection of a vessel for that purpose	\$115 per hour or part of an hour
10	Inspection, where a defect or deficiency has been revealed by an inspection under section 28 of the Act, for the purpose of ascertaining whether the defect or deficiency has been rectified	\$115 per hour or part of an hour
11	Inspection subsequent to repairs following accident damage (section 29 (3) of the Act)	\$115 per hour or part of an hour
12	Preliminary inspection of an existing vessel for oral advice on survey requirements	\$192 (which is to be deducted from any subsequent application fee in relation to the vessel)
13	Conversion of a deemed temporary permit to a New South Wales permit (section 20 of the Act)	\$115 per metre
14	Reinstatement of suspended permits	\$115
15	Resurvey of vessel with cancelled survey permit:	
	For a vessel less than or equal to 7.5 metres in length	\$61 per metre (or part of a metre) of length of the vessel
	For a vessel more than 7.5 metres in length	\$115 per metre (or part of a metre) of length of the vessel

Amendment of Commercial Vessels (Permits) Regulation 1986

Part 2 Supplementary charges payable in addition to the fees, expenses and charges under Part 1

16 Survey or service carried out by a surveyor outside normal working hours

\$57 per hour or part of an hour (including travelling time), subject to a minimum fee of \$223 where the hours are not merely an extension of normal working hours

Schedule 2

17 Attendance by a surveyor (at the request of an applicant for a vessel permit, or of a person submitting a vessel for inspection or the issue of a towage permit) otherwise than at a place or time at which the surveyor is normally engaged in official duties

Such reasonable travel and accommodation expenses as are incurred by the surveyor for the purposes of the attendance

8691

Commercial Vessels Amendment (Fees) Regulation 2002

Schedule 3 Amendment of Commercial Vessels (Load Lines) Regulation 1986

Schedule 3 Amendment of Commercial Vessels (Load Lines) Regulation 1986

(Clause 5)

Schedule 2 Fees

Omit Items 1–4 from the Schedule. Insert instead:

1	Initial survey and issue of load line certificate	267
2	Initial survey and issue of load line exemption certificate	267
3	Periodical survey	267
4	Periodical inspection	89



under the

Maritime Services Act 1935

Her Excellency the Governor, with the advice of the Executive Council, has made the following Regulation under the *Maritime Services Act 1935*.

CARL SCULLY, M.P., Minister for Transport

Explanatory note

The objects of this Regulation are:

- (a) to amend the *Water Traffic Regulations—NSW* to increase certain fees relating to aquatic licences, the registration of vessels and the licensing of drivers of vessels, and
- (b) to amend the *Management of Waters and Waterside Lands Regulations—N.S.W.* to increase certain fees relating to occupation licences and applications for exemptions.

These fee increases take account of the annual increase in the Consumer Price Index.

The *Management of Waters and Waterside Lands Regulations—N.S.W.* are further amended in respect of private occupation licences (that is, licences other than for boatsheds or similar business activities) by adjusting the fees for such licences to take account of the decrease in the fees as a result of a recent exemption from the goods and services tax by the Australian Taxation Office and an increase on those reduced fees to take account of the annual increase in the Consumer Price Index.

This Regulation is made under the *Maritime Services Act 1935*, including section 38 (the general regulation-making power), in particular section 38 (3) (b) and (c).

r02-286-p01.09

Maritime Services Amendment (Fees) Regulation 2002

under the

Maritime Services Act 1935

1 Name of Regulation

This Regulation is the *Maritime Services Amendment (Fees) Regulation* 2002.

2 Commencement

This Regulation commences on 1 November 2002.

3 Amendment of Water Traffic Regulations—NSW

The *Water Traffic Regulations—NSW* are amended as set out in Schedule 1.

4 Amendment of Management of Waters and Waterside Lands Regulations—N.S.W.

The Management of Waters and Waterside Lands Regulations— N.S.W. are amended as set out in Schedule 2.

Amendment of Water Traffic Regulations—NSW

Schedule 1

Schedule 1 Amendment of Water Traffic Regulations— NSW

(Clause 3)

Each provision specified in Column 1 of the following Table is amended by omitting the matter specified in Column 2 of that Table opposite that provision and by inserting instead the matter specified in Column 3 of that Table opposite that provision.

Table

Column 1—Provision	Column 2—Matter to be omitted	Column 3—Matter to be inserted
Regulation 8 (3) (g) (i)	\$64	\$66
Regulation 8 (3) (g) (ii)	\$96	\$99
Regulation 8 (3) (g) (iii)	\$255	\$263
Regulation 8 (3) (g) (iv)	\$511	\$526
Regulation 11 (3A) (a)	\$217	\$224
Regulation 11 (3A) (b)	\$54	\$56
Regulation 11 (3A) (c) (i)	\$37	\$39
Regulation 11 (3A) (c) (ii)	\$37	\$39
Regulation 11 (3A) (c) (ii)	\$6.90	\$7.20
Regulation 11 (3A) (c) (ii)	\$419.20	\$435
Regulation 11 (7) (c)	\$20	\$21
Regulation 11 (8)	\$14	\$15
Regulation 15H (2) (e) (i)	\$36	\$38

Schedule 1 Amendment of Water Traffic Regulations—NSW

Column 1—Provision	Column 2—Matter to be omitted	Column 3—Matter to be inserted
Regulation 15H (2) (e) (ii)	\$22	\$23
Regulation 15L (a)	\$115	\$119
Regulation 15L (b)	\$56	\$58
Regulation 15L (c)	\$33	\$34
Regulation 15L (d)	\$15	\$16
Regulation 15M (2) (a)	\$228	\$234
Regulation 15M (2) (b)	\$82	\$85
Regulation 15M (3) (a)	\$27	\$28
Regulation 15M (3) (b)	\$7	\$8
Regulation 15N (1)	\$12	\$13
Regulation 15NA (1) (a) (i)	\$82	\$85
Regulation 15NA (1) (a) (ii)	\$41	\$42
Regulation 15NA (1) (b) (i)	\$146	\$149
Regulation 15NA (1) (b) (ii)	\$73	\$74.50
Regulation 15NA (1) (c) (i)	\$41	\$42
Regulation 15Q	\$14	\$15

Amendment of Management of Waters and Waterside Lands Regulations— Schedule 2 N.S.W.

Schedule 2 Amendment of Management of Waters and Waterside Lands Regulations—N.S.W.

(Clause 4)

Each provision specified in Column 1 of the following Table is amended by omitting the matter specified in Column 2 of that Table opposite that provision and by inserting instead the matter specified in Column 3 of that Table opposite that provision.

Table

Column 1—Provision	Column 2—Matter to be omitted	Column 3—Matter to be inserted
Regulation 35A (1) (a)	\$218	\$225
Regulation 35A (1) (b)	\$365	\$376
Regulation 35A (2) (a)	\$147	\$151
Regulation 35A (2) (b)	\$291	\$300
Regulation 36A (1) (a)	\$239	\$224
Regulation 36A (1) (b)	\$239	\$224
Regulation 36A (1) (b)	\$81	\$76
Regulation 36A (1) (c)	\$563	\$528
Regulation 36A (1 (c)	\$160	\$150
Regulation 36A (2) (a)	\$299	\$280
Regulation 36A (2) (b)	\$299	\$280
Regulation 36A (2) (b)	\$100	\$94
Regulation 36A (2) (c)	\$699	\$656
Regulation 36A (2) (c)	\$199	\$186
Regulation 36A (3) (a)	\$160	\$150

Schedule 2 Amendment of Management of Waters and Waterside Lands Regulations— N.S.W.

er

Public Authorities (Financial Arrangements) Amendment (Landcom) Regulation 2002

under the

Public Authorities (Financial Arrangements) Act 1987

Her Excellency the Governor, with the advice of the Executive Council, has made the following Regulation under the *Public Authorities (Financial Arrangements) Act 1987.*

MICHAEL EGAN, M.L.C., Treasurer

Explanatory note

The object of this Regulation is to amend the *Public Authorities (Financial Arrangements) Regulation 2000* to prescribe an additional investment power for Landcom, an authority with the investment powers described in Part 1 of Schedule 4 to the *Public Authorities (Financial Arrangements) Act 1987*.

The additional investment power is investment, made on terms and conditions approved by the Treasurer, in connection with a joint venture relating to property development at Little Bay.

This Regulation is made under the *Public Authorities (Financial Arrangements) Act 1987*, including section 24, Schedule 4 and section 43 (the general regulation-making power).

r02-324-p01.822

Clause 1

Public Authorities (Financial Arrangements) Amendment (Landcom) Regulation 2002

Public Authorities (Financial Arrangements) Amendment (Landcom) Regulation 2002

1 Name of Regulation

This Regulation is the *Public Authorities (Financial Arrangements) Amendment (Landcom) Regulation 2002.*

2 Amendment of Public Authorities (Financial Arrangements) Regulation 2000

The *Public Authorities (Financial Arrangements) Regulation 2000* is amended as set out in Schedule 1.

Public Authorities (Financial Arrangements) Amendment (Landcom) Regulation 2002

Amendment

Schedule 1

Schedule 1 Amendment

(Clause 2)

Part 3 Investment powers

Insert with appropriate clause number before clause 53:

Additional investment powers—Landcom

The following additional investment is prescribed in respect of Landcom for the purposes of clause 2 (c) of Schedule 4 to the Act:

Investment, made on terms and conditions approved by the Treasurer, in connection with a joint venture relating to property development at Little Bay.

Public Authorities (Financial Arrangements) Amendment (Sydney Olympic Park Authority) Regulation 2002

under the

Public Authorities (Financial Arrangements) Act 1987

Her Excellency the Governor, with the advice of the Executive Council, has made the following Regulation under the *Public Authorities (Financial Arrangements) Act 1987.*

MICHAEL EGAN, M.L.C., Treasurer

Explanatory note

The object of this Regulation is to expand the investment powers of the Sydney Olympic Park Authority by giving it the power to make:

- (a) any investment in connection with the construction, alteration, enlargement or use of the Olympic Stadium at Homebush, and
- (b) any investment in connection with the financing and sale of the Olympic Media Village.

This Regulation is made under the *Public Authorities (Financial Arrangements) Act 1987*, including section 43 (the general power to make regulations) and clause 2 (c) of Schedule 4.

r02-178-p02.843

Clause 1

Public Authorities (Financial Arrangements) Amendment (Sydney Olympic Park Authority) Regulation 2002

1 Name of Regulation

This Regulation is the *Public Authorities (Financial Arrangements) Amendment (Sydney Olympic Park Authority) Regulation 2002.*

2 Commencement

This Regulation commences on 1 July 2002.

3 Amendment of Public Authorities (Financial Arrangements) Regulation 2000

The *Public Authorities (Financial Arrangements) Regulation 2000* is amended as set out in Schedule 1.

Public Authorities (Financial Arrangements) Amendment (Sydney Olympic Park Authority) Regulation 2002

Amendment

Schedule 1

Schedule 1 Amendment

(Clause 3)

[1] Clause 51

Insert after clause 50:

51 Additional investment powers of Sydney Olympic Park Authority

For the purposes of clause 2 (c) of Schedule 4 to the Act, the following additional investments are prescribed in respect of the Sydney Olympic Park Authority:

- (a) any investment, made on terms and conditions approved by the Treasurer, in connection with the construction, alteration, enlargement or use of the Olympic Stadium at Homebush,
- (b) any investment, made on terms and conditions approved by the Treasurer, in connection with the financing and sale of the Olympic Media Village.

Public Finance and Audit Amendment (Prescribed Funds and Accounts) Regulation 2002

under the

Public Finance and Audit Act 1983

Her Excellency the Governor, with the advice of the Executive Council, has made the following Regulation under the *Public Finance and Audit Act 1983*.

MICHAEL EGAN, M.L.C., Treasurer

Explanatory note

The *Public Finance and Audit Act 1983* provides in Division 4 of Part 3 that certain statutory bodies are to be audited by the Auditor-General at the request of the Treasurer, a Minister or certain other persons.

The object of this Regulation is to add the following to the list of statutory bodies that are subject to such particular audits:

- (a) State Super Financial Services Ltd,
- (b) Valley Commerce Pty Ltd,
- (c) Buroba Pty Ltd,
- (d) Elsun Pty Limited,
- (e) the person, group of persons or body having the control or management of the following funds and accounts:
 - (i) First State Superannuation Fund,

r02-260-p01.892

Public Finance and Audit Amendment (Prescribed Funds and Accounts) Regulation 2002

Explanatory note

- (ii) the superannuation fund amalgamated under the *Superannuation Administration Act 1991* and continued to be amalgamated under *Superannuation Administration Act 1996* (commonly referred to as "the Pooled Fund"),
- (iii) State Super Personal Retirement Plan,
- (iv) State Super Investment Fund,
- (v) State Super Allocated Pension Fund,
- (vi) State Super Fixed Term Pension Plan.

This Regulation is made under the *Public Finance and Audit Act 1983*, including section 44 and section 64 (the general regulation-making power).

Public Finance and Audit Amendment (Prescribed Funds and Accounts) Clause 1 Regulation 2002

Public Finance and Audit Amendment (Prescribed Funds and Accounts) Regulation 2002

1 Name of Regulation

This Regulation is the *Public Finance and Audit Amendment* (*Prescribed Funds and Accounts*) Regulation 2002.

2 Amendment of Public Finance and Audit Regulation 2000

The *Public Finance and Audit Regulation 2000* is amended as set out in Schedule 1.

Public Finance and Audit Amendment (Prescribed Funds and Accounts) Regulation 2002

Schedule 1 Amendments

Schedule 1 Amendments

(Clause 2)

[1] Clause 20 Prescribed statutory bodies under Division 4 of Part 3 of the Act

Insert after clause 20 (1) (ak):

- (al) State Super Financial Services Ltd,
- (am) Valley Commerce Pty Ltd,
- (an) Buroba Pty Ltd,
- (ao) Elsun Pty Limited.

[2] Clause 20 (2) (h)–(m)

Insert after clause 20 (2) (g):

- (h) First State Superannuation Fund,
- (i) the superannuation fund amalgamated under the *Superannuation Administration Act 1991* and continued to be amalgamated under the *Superannuation Administration Act 1996*,
- (j) State Super Personal Retirement Plan established by State Super Personal Retirement Plan Trust Deed dated 3 April 1990,
- (k) State Super Investment Fund established by State Super Investment Fund—Cash Fund Constitution dated 22 November 1991, State Super Investment Fund—Capital Stable Fund Constitution dated 22 November 1991, State Super Investment Fund—Balanced Fund Constitution dated 22 November 1991 and State Super Investment Fund—Growth Fund Constitution dated 24 April 1997,
- State Super Allocated Pension Fund established by State Super Allocated Pension Fund Trust Deed dated 23 November 1993,

8708

Public Finance and Audit Amendment (Prescribed Funds and Accounts) Regulation 2002

Amendments

Schedule 1

(m) State Super Fixed Term Pension Plan established by State Super Fixed Term Pension Plan Trust Deed dated 14 July 1999.

Road Transport (Driver Licensing) Amendment (Provisional Motorcycle Licence) Regulation 2002

under the

Road Transport (Driver Licensing) Act 1998

Her Excellency the Governor, with the advice of the Executive Council, has made the following Regulation under the *Road Transport (Driver Licensing) Act 1998*.

CARL SCULLY, M.P., Minister for Roads

Explanatory note

The object of this Regulation is to allow holders of a provisional P1 licence of class R to drive motor bikes and motor trikes that:

- (a) are of a kind listed in the publication *Approved Motorcycles for Novice Riders* that is available on the Internet website of the Roads and Traffic Authority (www.rta.nsw.gov.au) and from motor registries, and
- (b) have an engine capacity not exceeding 660 ml (up from 260 ml) and a power to weight ratio not greater than 150 kW per tonne.

This Regulation is made under the *Road Transport (Driver Licensing)* Act 1998, including sections 19 (the general regulation-making power) and 20.

r02-307-p01.892

Clause 1

Road Transport (Driver Licensing) Amendment (Provisional Motorcycle Licence) Regulation 2002

Road Transport (Driver Licensing) Amendment (Provisional Motorcycle Licence) Regulation 2002

1 Name of Regulation

This Regulation is the *Road Transport* (*Driver Licensing*) *Amendment* (*Provisional Motorcycle Licence*) *Regulation* 2002.

2 Amendment of Road Transport (Driver Licensing) Regulation 1999

The *Road Transport (Driver Licensing) Regulation 1999* is amended by omitting clause 15 (4) (c) and by inserting instead:

- (c) in the case of a provisional P1 licence of class R, the holder must not drive a motor bike or motor trike on a road or road related area unless, at the time it is driven, the motor bike or motor trike:
 - (i) is of a kind included in the list *Approved Motorcycles* for Novice Riders published by the Authority from time to time on its Internet website and also available from motor registries, and
 - (ii) has an engine capacity that is not greater than 660 ml and a power to weight ratio that is not greater than 150 kilowatts per tonne.

8711

Orders

Health Services (St Joseph's Home, Sandgate) Order 2002

under the

Health Services Act 1997

MARIE BASHIR, Governor

I, Professor Marie Bashir AC, Governor of the State of New South Wales, with the advice of the Executive Council, and in pursuance of section 62 of the *Health Services Act 1997*, make the following Order.

Dated, this 11th day of September 2002.

By Her Excellency's Command,

CRAIG KNOWLES, M.P., Minister for Health

Explanatory note

Under the *Health Services Act 1997*, an organisation or institution whose name is included in Column 1 of Schedule 3 is an affiliated health organisation in respect of any of its recognised establishments and recognised services.

The Trustees of the Roman Catholic Church for the diocese of Maitland-Newcastle are an affiliated health organisation in respect of St Joseph's Home, Sandgate.

The object of this Order is to amend Schedule 3 to the *Health Services Act 1997* to provide for the Trustees of the Roman Catholic Church for the diocese of Maitland-Newcastle to cease to be an affiliated health organisation.

p01-270-p01.822

Clause 1

Health Services (St Joseph's Home, Sandgate) Order 2002

1 Name of Order

This Order is the *Health Services (St Joseph's Home, Sandgate)* Order 2002.

2 Amendment of Health Services Act 1997 No 154

The *Health Services Act 1997* is amended by omitting the matter relating to the Trustees of the Roman Catholic Church for the diocese of Maitland-Newcastle from Schedule 3.

8713

OFFICIAL NOTICES

Appointments

REGISTRAR GENERAL ACT 1973

Appointment of Deputy Registrars General

Department of Information Technology and Management

HER Excellency the Governor and the Executive Council have, in pursuance of section 3 of the Registrar General Act 1973, approved the appointment of the following persons as Deputy Registrars General:

Warrick Kevin BEACROFT Barry Frederick DOUSE Douglas Eric WALSHAM Grahame Michael WALLIS

from 2nd October 2002 to 4th January 2005.

KIM YEADON, M.P., Minister for Information Technology

UNIVERSITY OF NEWCASTLE ACT 1989

Notification of Appointment to the Council

I, JOHN ARTHUR WATKINS, Minister for Education and Training, in pursuance of section 9(4) and Schedule 1 of the University of Newcastle Act 1989, appoint the following persons:

Mr Wilton AINSWORTH Mrs Sharryn BROWNLEE Dr William James JONAS AM Ms Julie Midson YORK

as members of the Council of the University of Newcastle for a term of office expiring on 31 August 2006.

> JOHN WATKINS, M.P., Minister for Education and Training

NSW Agriculture

STOCK DISEASES ACT 1923

PROCLAMATION No. 545-OJD

Proclamation to restrict the importation and introduction into the State of sheep on account of Johne's disease.

HER EXCELLENCY PROFESSOR MARIE BASHIRAC, Governor

I, Professor MARIE BASHIR AC, Governor of the State of New South Wales, with the advice of the Executive Council,

I. in pursuance of sections 3(2)(a) and 11B of the Stock Diseases Act 1923 ("the Act"), revoke the Stock Diseases Proclamation No. 542-OJD published in *Government Gazette* No 196 of 21 December 2001 at pages 10660-10662, restricting the importation of certain stock into the State on account of Johne's disease, and any Proclamation revived as a result of that revocation; and

II. in pursuance of section 11B of the Act, and being of the opinion that certain sheep might be infected with or carry or spread Johne's disease (commonly known as ovine Johne's disease or OJD), restrict the importation and introduction into the State of sheep as set out in the Schedule.

This Proclamation shall take effect on 1 October 2002.

SCHEDULE

A person must not bring, or cause or permit to be brought, into New South Wales sheep that have:

- originated from an ovine Johne's disease infected, restricted or suspect flock, or
- originated from or moved through a residual zone or a control zone,

unless:

(a) the sheep are transported in a vehicle directly to:

- an abattoir, where the sheep are slaughtered, or
- a slaughter-only sale, or
- an approved feedlot; or

(b) the sheep are moved in accordance with:

- a written permit issued by an inspector under section 7(6) of the Stock Diseases Act 1923, or
- an order in writing given by an inspector under section 8(1)(a) of the Stock Diseases Act 1923

in circumstances that are of a kind approved from time to time by the Chief, Division of Animal Industries.

Definitions

In this Proclamation:

approved feedlot means a feedlot that transports all its stock directly to slaughter, and is authorised from time to time in writing by the Chief, Division of Animal Industries;

control zone means Kangaroo Island, South Australia, excluding the Hundred of Dudley;

directly means without off-loading stock from a vehicle en route;

flock means a group of animals maintained as a discrete unit;

residual zone means the Flinders Municipality, Tasmania;

restricted has the same meaning as in the National Johne's Disease Program Standard Definitions and Rules for Sheep, as approved from time to time by the Veterinary Committee of the Primary Industries Standing Committee;

slaughter-only sale means a sale that is held in accordance with the written approval of a Senior Field Veterinary Officer under section 20B(3)(b) or section 20C(3)(b) of the Stock Diseases Act 1923.

Note.

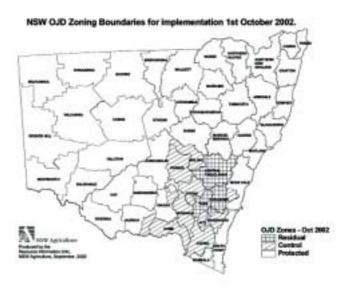
- It is an offence under section 20 of the Act to contravene a provision of this Proclamation. Maximum penalty for such an offence is \$11,000, or \$22,000 if the sheep are diseased and are sold.
- A map of Johne's disease zones for sheep is published on the NSW Department of Agriculture internet web site at http://www.agric.nsw.gov.au/jd/
- P545-OJD is the NSW Department of Agriculture's reference.
- For further information, contact the New South Wales Department of Agriculture on (02) 6391 3691.

Signed and sealed at Sydney this 2nd day of October 2002.

By Her Excellency's Command,

RICHARD AMERY, M.P., Minister for Agriculture

GOD SAVE THE QUEEN!



NSW Fisheries

FISHERIES MANAGEMENT ACT 1994

FISHERIES MANAGEMENT (AQUACULTURE) REGULATION 1995

Clause 35 (4) – Notice of Aquaculture Lease Renewal

THE Minister has renewed the following class 1 Aquaculture Lease:

OL57/057 within the estuary of Wallis Lake having an area of 1.4768 hectares to M W & E A SCIACCA PTY LTD of Tuncurry, NSW, for a term of 15 years expiring on 18 March 2018.

OL57/089 within the estuary of the Shoalhaven River having an area of 1.1300 hectares to Philip John CRANSTON of Culburra Beach, NSW, for a term of 15 years expiring on 10 September 2017.

OL81/190 within the estuary of the Nambucca River having an area of 0.6998 hectares to OYSTER NURSERIES PTY LTD, NSW, for a term of 15 years expiring on 26 July 2018.

OL86/271 within the estuary of the Crookhaven River having an area of 0.7081 hectares to Harry A. WOOD, Barry W. ALLEN & Brain E. ALLEN of Greenwell Point, NSW, for a term of 15 years expiring on 25 November 2017.

OL87/001 within the estuary of Port Stephens, having an area of 0.4807 hectares to Darrell Roy JOHNSON & Kevin Victor JOHNSON of Karuah, NSW, for a term of 15 years expiring on 31 May 2017.

OL58/026 within the estuary of the Hastings River having an area of 1.4300 hectares to HOLIDAY COAST OYSTERS PTY LTD of Port Macquarie, NSW, for a term of 15 years expiring on 24 December 2017.

OL72/003 within the estuary of Wallis Lake having an area of 1.3939 hectares to Donald George CAIN of Tuncurry, NSW, for a term of 15 years expiring on 10 June 2017.

OL85/117 within the estuary of Port Stephens – Tea Gardens having an area of 0.1875 hectares to Cary KLEIN and Jennifer KLEIN of Shoal Bay, NSW, for a term of 15 years expiring on 22 May 2018.

> The Hon EDWARD OBEID, OAM, M.L.C., Minister for Mineral Resources and Minister for Fisheries

FISHERIES MANAGEMENTACT 1994

FISHERIES MANAGEMENT (AQUACULTURE) REGULATIONS 1995

Clause 44A – Notice of Aquaculture Lease Subdivision

THE Minister has subdivided the following aquaculture leases:

OL80/054 within the estuary of the Crookhaven River has been subdivided into two leases referred to as AL02/016 having an area of 0.6289 ha & AL02/017 having an area of 0.2464 ha for Phillip John CRANSTON of Culburra Beach, NSW, 2540. The subdivided leases will expire on 17 June 2011.

> The Hon EDWARD OBEID, OAM, M.L.C., Minister for Mineral Resources and Minister for Fisheries

Department of Land and Water Conservation

Land Conservation

FAR WEST REGIONAL OFFICE **Department of Land and Water Conservation** 45 Wingewarra Street (PO Box 1840), Dubbo, NSW 2830 Phone: (02) 6883 3000 Fax: (02) 6883 3099

APPOINTMENT OF TRUST BOARD MEMBERS

PURSUANT to section 93 of the Crown Lands Act 1989, the persons whose names are specified in Column 1 of the Schedule hereunder are appointed, for the terms of office specified in that Column, as members of the trust board for the reserve trust specified opposite thereto in Column 2, which has been established and appointed as trustee of the reserve referred to opposite thereto in Column 3 of the Schedule.

> JOHN AQUILINA, M.P., Minister for Land and Water Conservation

SCHEDULE

COLUMN 1	COLUMN 2	COLUMN 3
Kerri Taranto	Garule Wali	Reserve No. 230032
(new member)	Education Reserve	Public Purpose:
	Trust	Education Purposes
		Notified: 28 August 1987
		File Reference: WL90R30

For a term commencing this day and expiring 08 April 2004.

ASSIGNMENT OF NAME TO A RESERVE TRUST

PURSUANT to clause 4(3) of Schedule 8 to the Crown Lands Act 1989, the name specified in Column 1 of the Schedule hereunder is assigned to the reserve trust constituted as trustee of the reserve specified opposite thereto in Column 2 of the Schedule.

> JOHN AQUILINA, M.P., Minister for Land and Water Conservation

SCHEDULE

COLUMN 1

COLUMN 2

The Wilcannia Golf Course Reserve Trust

Reserve No. 87463 Public Purpose: Public Recreation Notified: 17 October 1969 File Reference: WL86R64

SCHEDULE

COLUMN 1 Memorial Oval Reserve Trust Dedication No. 1003968

COLUMN 2 Public Purpose: Athletic Sports Ground Notified: 9 June 1897 File Reference: WL86R127

APPOINTMENT OF CORPORATION TO MANAGE **RESERVE TRUST**

PURSUANT to section 95 of the Crown Lands Act 1989, the corporation specified in Column 1 of the Schedule hereunder is appointed to manage the affairs of the reserve trust specified opposite thereto in Column 2, which is trustee of the reserve referred to in Column 3 of the Schedule.

> JOHN AQUILINA, M.P., Minister for Land and Water Conservation

SCHEDULE

COLUMN 1 Central Darling Shire Council

COLUMN 2 COLUMN 3 Reserve No. 86859 Lake Menindee Plantation Reserve Public Purpose: Plantation Notified: 13 September 1968 File Reference:

WL90R57/3

For a term commencing 18 October 2002

Trust

ADDITION TO RESERVED CROWN LAND

PURSUANT to section 88 of the Crown Lands Act 1989, the Crown land specified in Column 1 of the Schedule hereunder is added to the reserved land specified opposite thereto in Column 2 of the Schedule.

> JOHN AQUILINA, M.P., Minister for Land and Water Conservation

SCHEDULE

COLUMN 1 COLUMN 2 Land District: Wentworth Reserve No. 91386 Public Purpose: Local Government Area: Wentworth Shire Council Public Recreation Locality: Gol Gol Notified: 9 February 1979 Lot Sec. D.P. No. Parish County 7011 1045202 Gol Gol Wentworth Area: 1.38ha File Reference: WL86R233/2

Disclaimer: # Please note that the above Lot is for Departmental use only.

GOULBURN OFFICE Department of Land and Water Conservation 159 Auburn Street (PO Box 748), Goulburn, NSW 2580 Phone: (02) 4828 6725 Fax: (02) 4828 6730

ROADS ACT 1993

ORDER

Transfer of Crown Road to a Council

IN pursuance of the provisions of Section 151 of the Act, the Crown Road specified in Schedule 1 is transferred to the roads authority specified in Schedule 2 hereunder as from the date of publication of this notice and as from that date the road specified in Schedule 1 ceases to be a Crown road.

> JOHN AQUILINA, M.P., Minister for Land and Water Conservation

SCHEDULE 1

Parish — Yarrawa; County — Camden; Land District — Moss vale; Shire — Wingecarribee; Town — Robertson

Description

Part Congewoi Street south of Section 11 in the Town of Robertson.

SCHEDULE 2

Roads Authority: The Council of the Shire of Wingecarribee (Council's Ref: PF3047.

Reference: GB 02 H 259.jk.

GRAFTON OFFICE Department of Land and Water Conservation 76 Victoria Street (Locked Bag 10), Grafton, NSW 2460 Phone: (02) 6640 2000 Fax: (02) 6640 2035

ADDITION TO RESERVED CROWN LAND

PURSUANT to section 88 of the Crown Lands Act 1989, the Crown land specified in Column 1 of the Schedule hereunder is added to the reserved land specified opposite thereto in Column 2 of the Schedule.

> JOHN AQUILINA, M.P., Minister for Land and Water Conservation

SCHEDULE

COLUMN 1

Land District: Grafton Local Government Area: Maclean Shire Council Locality: Yamba

Lot	Sec.	D.P. No.	Parish	County
7041 7042		1023320 1023322	Yamba Yamba	Clarence Clarence
7030		751395 #	Yamba	Clarence
7045		1045348	Yamba	Clarence
Area: 4	45.84ha			
File Re	eference:	GF02R82		

COLUMN 2

Reserve No. 1003009 Public Purpose: Public Recreation And Coastal Environmental Protection

Notified: 7 September 2001

Lot	Sec.	D.P. No.	Parish	County
7040		1023318	Yamba	Clarence

New Area: 46.28ha

Note: RESERVE 76879 FOR FUTURE PUBLIC REQUIREMENTS, NOTIFIED 2 JULY 1954, IS HEREBY REVOKED BY THIS NOTIFICATION.

Disclaimer: # Please note that the above Lot numbers marked # are for Departmental use only.

DISSOLUTION OF RESERVE TRUST

PURSUANT to section 92(3) of the Crown Lands Act 1989, the reserve trust specified in Column 1 of the Schedule hereunder, which was established in respect of the reserve specified opposite thereto in Column 2 of the Schedule, is dissolved.

JOHN AQUILINA, M.P., Minister for Land and Water Conservation

SCHEDULE

COLUMN 1 Mummulgum (R58308) Reserve Trust COLUMN 2 Reserve No. 58308 Public Purpose: Public Recreation Notified: 25 September 1925 File Reference: GF02R81

APPOINTMENT OF RESERVE TRUST AS TRUSTEE OF A RESERVE

PURSUANT to section 92(1) of the Crown Lands Act 1989, the reserve trust specified in Column 1 of the Schedule hereunder is appointed as trustee of the reserve specified opposite thereto in Column 2 of the Schedule.

> JOHN AQUILINA, M.P., Minister for Land and Water Conservation

SCHEDULE

COLUMN 1 Mummulgum Public Hall Reserve Trust COLUMN 2 Reserve No. 58308 Public Purpose: Public Recreation Notified: 25 September 1925 File Reference: GF02R81

NOTIFICATION OF CLOSING OF PUBLIC ROAD

IN pursuance of the provisions of the Roads Act 1993, the road hereunder described is closed and the land comprised therein ceases to be a public road and the rights of passage and access that previously existed in relation to the road are extinguished.

JOHN AQUILINA, M.P., Minister for Land and Water Conservation

Description

Land District — Lismore; Shire — Ballina

Road closed: Lot 1 and 2, DP 1045289, at Cumbalum, Parish Ballina, County Rous (not being land under the Real Property Act).

File No.: GF00H390 and GF02H30.

Note: On closing, the land within lots 1 and 2 remains vested in the State of New South Wales as Crown land.

MAITLAND OFFICE Department of Land and Water Conservation Newcastle Road (PO Box 6), East Maitland, NSW 2323 Phone: (02) 4934 2280 Fax: (02) 4934 2252

ASSESSMENT OF CROWN LAND UNDER PART 3 OF THE CROWN LANDS ACT 1989 AND CROWN LANDS REGULATION 2000

A draft assessment has been prepared for Crown land situated as described hereunder.

Inspection of this draft assessment during normal business hours may be made at the following listed locations.

Department of Land and Water Conservation (Maitland) , Cnr Banks & Newcastle Road, East Maitland

Gosford City Council Mann Street Gosford.

Submissions in writing will be accepted by the Manager Resource Knowledge of the Newcastle Regional Office, 464 King Street, Newcastle until 4 p.m. on 8 November 2002.

JOHN AQUILINA M.P., Minister for Fair Trading and Minister for Land and Water Conservation

Description

Draft assessment of Crown land being Lot 232 DP 727740 at Ernsbrook Road Mount White, Parish Cowan, County Northumberland. Land NSW is considering a private treaty purchase application for this property.

Land Assessment Number 544.

File Reference: MD 01 H 1.

ROADS ACT 1993

ORDER

Transfer of a Crown Road to a Council

IN pursuance of the provisions of Section 151, Roads Act 1993, the Crown road specified in Schedule 1 is transferred to the Roads Authority specified in Schedule 2, hereunder, as from the date of publication of this notice and as from that date, the road specified in Schedule 1 ceases to be a Crown road.

JOHN AQUILINA, M.P., Minister for Land and Water Conservation and Minister for Fair Trading

SCHEDULE 1

Parish — Tarean; County — Gloucester; Land District — Maitland; Local Government Area — Port Stephens

Lot 13 DP 877375 at Karuah.

SCHEDULE 2

Roads Authority: Port Stephens Council.

File No: MD02 H206.

Council's Reference: E5425-004.

MOREE OFFICE

Department of Land and Water Conservation Frome Street (PO Box 388), Moree, NSW 2400 Phone: (02) 6752 5055 Fax: (02) 6752 1707

NOTIFICATION OF CLOSING OF ROADS

IN pursuance of the provisions of the Roads Act 1993, the roads hereunder described are closed and the land comprised therein ceases to be public roads and the rights of passage and access that previously existed in relation to these roads are extinguished.

JOHN AQUILINA, M.P., Minister for Land and Water Conservation

Description

Land District — Narrabri; Council — Narrabri

Lots 1, 2, 3, 4, 5 and 6 in D.P. 1045419, Parishes Billaboo and Bolcarol, County Jamison (not being land under the Real Property Act). File Reference: ME01H350.

Note: Upon closure, the land vests in the Crown as Crown land.

SYDNEY METROPOLITAN OFFICE Department of Land and Water Conservation Level 12, Macquarie Tower 10 Valentine Avenue, Parramatta NSW 2124 (PO Box 3935, Parramatta NSW 2124 Phone: (02) 9895 7657 Fax: (02) 9895 6227

NOTIFICATION OF CLOSING OF ROAD

IN pursuance of the provisions of the Roads Act, 1993, the road hereunder specified is closed and the road ceases to be public road and the rights of passage and access that previously existed in relation to the road are extinguished.

JOHN AQUILINA, M.P., Minister for Land and Water Conservation.

Descriptions

Land District — Picton; L.G.A. Campbelltown

Lots 1 and 2, D.P. 1044414 at Kearns, Parish St. Peter, County Cumberland (being land in CT 253/730216).

MN01H169.

- Notes: 1] On closing, titles for the land in lots 1 and 2] remain vested in Campbelltown City Council as operational land.
 - 2] The road is closed subject to an easement for underground cables as shown in D.P. 1044414 and an easement to drain water affecting lot 2 as shown in D.P. 1044414.

ROADS ACT, 1993

ORDER

Transfer of a Crown Road to Council

IN pursuance of the provisions of Section 151, Roads Act, 1993, the Crown roads specified in Schedule 1 are transferred to the Roads Authority specified in Schedule 2, hereunder, as from the date of publication of this notice and as from that date the roads specified in Schedule 1 cease to be Crown roads.

JOHN AQUILINA, M.P., Minister for Land and Water Conservation.

SCHEDULE 1

Land District — Metropolitan; Local Government Area — Warringah; Parish — Manly Cove; County — Cumberland

Linden Avenue, Belrose extending from Bundaleer Street to Forest Way, Crozier Road, Belrose extending from Forest Way to 10 metres beyond its intersection with Linden Avenue and Challenger Drive, Belrose extending 10 metres south westerly from its intersection with Linden Avenue.

SCHEDULE 2

Roads Authority: Warringah Council. File No. MN02H280.

WAGGA WAGGA OFFICE Department of Land and Water Conservation 43–45 Johnston Street (PO Box 10), Wagga Wagga, NSW 2650 Phone: (02) 6923 0400 Fax: (02) 6931 0397

CORRECTION OF DEFECTIVE INSTRUMENT

Delete from the notice that appeared in the Government Gazette of 6th September 2002 (Folio 7953) under the heading "Notification of closing of a road" the words "(not being under the Real Property Act 1900)".

WA99H175

JOHN AQUILINA, M.P., Minister for Land and Water Conservation

DECLARATION OF LAND TO BE CROWN LAND

PURSUANT to section 138 of the Crown Lands Act 1989, the land described in the Schedule hereunder is declared to be Crown land within the meaning of that Act.

JOHN AQUILINA, M.P., Minister for Land and Water Conservation

SCHEDULE

Lot 2 DP 1002381, Parish Mulwala, County Denison, Local Government Area Corowa, Land District Corowa, of 435 square metres. (WA97H16).

Water Conservation

WATER ACT 1912

Notice Under Section 22B — Pumping Suspensions

Tunglebung Creek, Duck Creek, Bean Creek, Tooloom Creek and their Tributaries

THE Department of Land and Water Conservation pursuant to section 22B of the Water Act 1912, is satisfied that the quantity of water available in Tunglebung Creek, Duck Creek, Bean Creek, Tooloom Creek and their tributaries is insufficient to meet all requirements and hereby gives notice to all holders of permits, authorities and licences under Part 2 of the Act that from Saturday, 5 October 2002, and until further notice, the right to pump water from the abovementioned watercourses and their tributaries is SUSPENDED.

This suspension excludes water supply for town water supply, stock, domestic and farming (fruit washing and dairy washdown) purposes.

Any person who contravenes the restrictions imposed by this notice is guilty of an offence and is liable on conviction to a penalty not exceeding:

- a) where the offence was committed by a Corporation — 200 penalty units.

One penalty unit = 110.00.

Dated this 5th day of October 2002.

G. LOLLBACK, Resource Access Manager, North Coast Region, Grafton.

GA2:343387.

WATER ACT 1912

Notice Under Section 22B — Pumping Restrictions

Wollondilly River and Tributaries downstream to Rossi Weir

The Water Administration Corporation, pursuant to section 22B of the Water Act 1912, is satisfied that the quantity of water available or likely to be available in the Wollondilly River and its tributaries downstream to Rossi Weir is insufficient to meet all requirements with respect to the taking of water from that section of the river, hereby gives notice to all holders of permits, authorities and licences for irrigation purposes under Part 2 of the Water Act 1912, that from Monday, 7 October 2002, and until further notice, the right to pump from the Wollondilly River and its tributaries downstream to Rossi Weir is RESTRICTED to a maximum of four hours in any twenty four hour period.

This restriction excludes water supply for stock, domestic and farming purposes.

Any person who contravenes the restrictions imposed by this notice is guilty of an offence and is liable on conviction to a penalty not exceeding:

- (a) where the offence was committed by a Corporation
 \$22,000: or in the case of a continuing offence to a further penalty not exceeding \$2,200 per day.
- (b) where the offence was committed by any other person \$11,000: or in the case of a continuing offence to a further penalty not exceeding \$1,100 per day.

Dated this 4th day of October 2002.

B. GRAHAM, A/Resource Access Manager, Sydney/South Coast Region.

WATER ACT 1912

AN application under Part 2, being within a proclaimed (declared) local area under section 20E (2) of the Water Act 1912, as amended.

An application for an amended authority within a proclaimed local area as generally described hereunder has been received as follows:

Namoi River Valley

Jennifer Jill FRIEND and OTHERS for four (4) pumps on the Namoi River on Lot 18/752270, Parish of Toryweewha and on Road west of Lot 70/753372, Parish of Walmar, both County of Denham, for stock and domestic purposes and irrigation of 357.5 hectares (cotton, lucerne, grain and citrus) (to amend existing authority to include an additional 201 megalitres by way of permanent transfer — pumps and lands presently authorised) (Papers: 90SA11681) (GA2:460808).

Written objections to the application specifying the grounds thereof may be made by any statutory authority or local occupier within the proclaimed (declared) area, whose interest may be affected and must be lodged with the Department's Manager, Resource Access, Tamworth, within twenty-eight (28) days as specified in the Act.

> GEOFF CAMERON, Manager, Resource Access.

Department of Land and Water Conservation, PO Box 550, Tamworth, NSW 2340.

WATER ACT 1912

APPLICATIONS UNDER PART 2, WITHIN PROCLAIMED (DECLARED) LOCAL AREAS UNDER SECTION 5 (4) OF THE ACT 1912.

Application for licences under section 10 for works within a proclaimed (declared) local area as generally described hereunder has been received from:

Macquarie River Valley

Peter John THOMAS and Marion Isabel THOMAS for 2 pumps on the Macquarie River, Lot 2, DP 787897, Parish of Mumblebone, County of Gregory for water supply for stock and irrigation of 127.5 hectares (summer and winter grain and cereal, cotton) (replacement licence) (in lieu of notice published W/C 18 February 2002 for additional purpose and pump) (80SL096006).

VERNBRIDGE PTY LIMITED for a pump and a dam on an unnamed watercourse, Lot 82, DP 756921, Parish of Werouera, County of Wellington for irrigation of 15 hectares (lucerne, fodder) (replacement licence – replacing an existing entitlement by way of permanent transfer – no increase in area or allocation) (80SL096059).

DAVID LHEUDE PTY LIMITED for a pump on Lawsons Creek and a pump and a dam on an unnamed watercourse, Lots 3 and 5, DP 69918, Parish of Louee, County of Phillip for water supply for stock and domestic purposes and irrigation of 8 hectares (lucerne) (replacement licence – replacing an existing entitlement by way of permanent transfer – no increase in area or allocation) (80SL096060).

An application for a new authority for a Joint Water Supply under Section 20E(2) for works within a proclaimed (declared) area as generally described hereunder has been received from:

Trevor Douglas CROSBY and Jill CROSBY and Duncan MacGregor HIGGS and Katrina Mary HIGGS for 1 pump on the Cudgegong River, Lot 3, DP 1018727, Parish of Broombee, County of Wellington, for water supply for stock and domestic purposes and irrigation of 40.4 hectares (Lucerne, Grapes) (Replacing and combining existing entitlements) (in lieu of notice published w/c 30th September 2002) (80SA010598).

Written objections to the applications specifying grounds thereof, may be made by any statutory authority or local occupier within the proclaimed local (declared) area and must be lodged with the Department's Regional Office at Dubbo, within twenty-eight (28) days as prescribed by the Act.

AN APPLICATION for a licence under Part 5 of the Water Act, 1912, as amended has been received from:

Darcy Stephen RAMIEN and Pauline Patricia RAMIEN for a proposed artesian bore, Lot 2 DP 223306, Lot 3 or Lot 4, DP 754225, Parish of Ulundry, County of Leichhardt for water supply for stock and domestic purposes (new license) (80BL240972).

Formal objections with grounds stating how your interests may be effected must be lodged by the 15th November 2002, as prescribed by the Act.

Any inquiries regarding the above should be directed to the undersigned (telephone 6884 2560).

GA2: 306576.

FRED HUNDY, Water Access Manager, Macquarie.

Department of Land and Water Conservation POBox 717 DUBBO NSW 2830.

Department of Mineral Resources

COAL MINES REGULATION ACT 1982

Approval No.: MDA TBS 020563. File No.: C02/0563. Date: 25 September 2002.

Notice of Type Approval ó Transport Braking System

IT is hereby notified that the Approved System listed herein has been assessed for compliance with the Coal Mines Regulation Act and appropriate standards or requirements and is hereby APPROVED in accordance with the requirements of the COAL MINES REGULATION ACT 1982. This approval is issued pursuant to the provisions of Clause 70, Part 8 of Approval of Items of the Coal Mines (General) Regulation 1999.

This APPROVAL is issued to:	BOART LONGYEAR, ABN 99 000 401 025.
Address of Approval Holder:	11 Nelson Road, Cardiff, NSW 2285.
Description of Item:	Type approval for the Transport Braking System on the Boart Longyear Mechanical Grader as per the listed documents.
C.M.R.A. Approval Clause:	61 (1) (b) of the Coal Mines (Underground) Regulation 1999.
Specific Approval Category:	TBS (Transport Braking System).

This Approval is issued subject to compliance with the requirements of the Occupational Health and Safety Act 2000.

The Authority issuing the Approval has, for the purposes of the Occupational Health and Safety Act 2000, appended a list of conditions (including drawings, documents, etc.), that are applicable to this Approved System, as identified during test and/or assessment, to assist the Approval Holder and User to comply with the obligations of the Occupational Health and Safety Act 2000. The onus is on the Supplier and/or User to ensure the Approved System, and any deviation from the list of conditions, in reference to that system is not inferior in any way to the item tested and/or assessed, this includes the supply, installation and continuing use of the Approved System.

The Approval Number shall appear in a conspicuous place and in a legible manner on each Approved System, unless specifically excluded.

A copy of the Approval Documentation shall be supplied to each user of the Approved System and shall comprise the number of pages listed in the footer block together with supplementary documentation as listed in the Schedule and in respect to drawings, ALL drawings as listed in the Schedule and those drawings specifically nominated for the purposes of repair and maintenance.

Any maintenance, repair or overhaul of Approved Systems shall be carried out in accordance with the requirements of the Coal Mines Regulations Act 1982.

G D. JERVIS, Acting Senior Inspector of Mechanical Engineering, under the delegated authority of the Chief Inspector of Coal Mines.

Issue No.: M5005.	41mine1.	Page 1 of 1.
Event No.: 234269000.	Prepared by: P. Sunol.	Approved by: G. D. Jervis.

NOTICE is given that the following applications have been received:

EXPLORATION LICENCE APPLICATIONS

(T02-0423)

No. 1994, CLUFF RESOURCES PACIFIC NL (ACN 002 261 565), area of 38 units, for Group 6, dated 27 September 2002. (Singleton Mining Division).

(T02-0424)

No. 1995, DIAMOND VENTURES NL (ACN 062 091 909), area of 39 units, for Group 1, dated 27 September 2002. (Cobar Mining Division).

(T02-0425)

No. 1996, GOLDEN CROSS OPERATIONS PTY. LTD. (ACN 050 212 827), area of 10 units, for Group 1, dated 3 October 2002. (Broken Hill Mining Division).

(T02-0426)

No. 1997, PLATSEARCH NL (ACN 003 254 395), area of 11 units, for Group 1, dated 3 October 2002. (Broken Hill Mining Division).

(T02-0427)

No. 1998, GOLDEN CROSS OPERATIONS PTY. LTD. (ACN 050 212 827), area of 13 units, for Group 1, dated 3 October 2002. (Broken Hill Mining Division).

(T02-0428)

No. 1999, LONGREACH OIL LIMITED (ACN 000 131 797) and Hot Rock Energy Pty Ltd (ACN 069 284 733), area of 90 units, for Group 8, dated 3 October 2002. (Sydney Mining Division).

(T02-0429)

No. 2000, MOUNT CONQUEROR MINERALS NL (ACN 003 312 721) and Central West Gold NL (ACN 003 178 591), area of 20 units, for Group 1, dated 3 October 2002. (Inverell Mining Division).

(T02-0430)

No. 2001, RANGE RIVER GOLD NL (ACN 065 480 453), area of 100 units, for Group 6, dated 4 October 2002. (Cobar Mining Division).

EDWARD OBEID, M.L.C., Minister for Mineral Resources

NOTICE is given that the following applications have been granted:

EXPLORATION LICENCE APPLICATIONS

(T02-0015)

No. 1860, now Exploration Licence No. 5994, GARY GLEN JEFFERY and JOHN SCOTT STEWART, Counties of Gloucester and Hawes, Map Sheet (9234), area of 14 units, for Group 6, dated 23 September 2002, for a term until 22 September 2004.

(T02-0018)

No. 1863, now Exploration Licence No. 5996, A.C.N. 099 477 979 PTY LTD (ACN 099 477 979), Counties of Clarke, Gough and Hardinge, Map Sheet (9237, 9238), area of 30 units, for Group 1, dated 23 September 2002, for a term until 22 September 2004.

(T02-0062)

No. 1902, now Exploration Licence No. 5995, GOLDEN CROSS OPERATIONS PTY. LTD. (ACN 050 212 827), Counties of Selwyn and Wynyard, Map Sheet (8526, 8527), area of 79 units, for Group 1, dated 23 September 2002, for a term until 22 September 2004.

(T02-0065)

No. 1905, now Exploration Licence No. 5998, PAN GEM RESOURCES (AUST) PTY LTD (ACN 064 972 621), Counties of Arrawatta and Gough, Map Sheet (9138, 9238), area of 7 units, for Group 6, dated 30 September 2002, for a term until 29 September 2004.

(T02-0093)

No. 1931, now Exploration Licence No. 5997, CARPENTARIA GOLD PTY LTD (ACN 010706966), County of Sandon, Map Sheet (9236), area of 13 units, for Group 1, dated 27 September 2002, for a term until 26 September 2004.

> EDWARD OBEID, M.L.C., Minister for Mineral Resources

NOTICE is given that the following application has been withdrawn:

MINING LEASE APPLICATION

(C99-0488)

No. 161, BHP STEEL (AIS) PTY. LTD. (ACN 000019625), Parish of Wallandoola, County of Camden, Map Sheet (9029-2-N). Withdrawal took effect on 4 October 2002.

> EDWARD OBEID, M.L.C., Minister for Mineral Resources

NOTICE is given that the following applications for renewal have been received:

(T85-0345)

Exploration Licence No. 2743, PERILYA BROKEN HILL LIMITED (ACN 099 761 289), area of 68 units. Application for renewal received 4 October 2002.

(T98-1086)

Exploration Licence No. 5537, BLACK RANGE METALS (SYERSTON) PTY LTD (ACN 008 755 155), area of 2 units. Application for renewal received 27 September 2002.

(T98-1025)

Exploration Licence No. 5780, HAUSTELLA PTY LIMITED (ACN 008 164 574), area of 10 units. Application for renewal received 4 October 2002.

(T00-0017)

Exploration Licence No. 5791, GOLDEN CROSS OPERATIONS PTY. LTD. (ACN 050 212 827), area of 17 units. Application for renewal received 2 October 2002.

(T00-0076)

Exploration Licence No. 5792, AURIONGOLD EXPLORATION PTY LIMITED (ACN 067 813 932), area of 105 units. Application for renewal received 4 October 2002.

(T78-1466)

Private Lands Lease No. 616 (Act 1924), AUSTRALIAN CEMENT LIMITED (ACN 004 158 972), area of 2.7 hectares. Application for renewal received 3 October 2002.

(T78-1465)

Private Lands Lease No. 3174 (Act 1906), AUSTRALIAN CEMENT LIMITED (ACN 004 158 972), area of 1.619 hectares. Application for renewal received 3 October 2002.

EDWARD OBEID, M.L.C., Minister for Mineral Resources

RENEWAL OF CERTAIN AUTHORITIES

NOTICE is given that the following authorities have been renewed:

(T95-1157)

Exploration Licence No. 5339, WILDESIGN PTY LTD (ACN 063 680 615), Counties of Sandon and Clarke, Map Sheet (9336), area of 5 units, for a further term until 29 January 2004. Renewal effective on and from 18 April 2002.

(T00-0047)

Exploration Licence No. 5754, TRIAKO RESOURCES LIMITED (ACN 008 498 119), County of Cunningham, Map Sheet (8331, 8332), area of 30 units, for a further term until 18 July 2004. Renewal effective on and from 27 September 2002.

(T00-0050)

Exploration Licence No. 5757, TRIAKO RESOURCES LIMITED (ACN 008 498 119) and MOUNT CONQUEROR MINERALS NL (ACN 003 312 721), County of Cunningham, Map Sheet (8332), area of 5 units, for a further term until 26 July 2004. Renewal effective on and from 27 September 2002.

(T00-0057)

Exploration Licence No. 5758, MOUNT ISA MINES LIMITED (ACN 009 661 447), County of Lincoln, Map Sheet (8633, 8733), area of 23 units, for a further term until 27 July 2004. Renewal effective on and from 27 September 2002.

EDWARD OBEID, M.L.C., Minister for Mineral Resources

CANCELLATION OF AUTHORITY AT REQUEST OF HOLDERS

NOTICE is given that the following authority has been cancelled:

(T98-1045)

Exploration Licence No. 5541, Teoplace Pty Limited (ACN 081 730 903), County of Buccleuch and County of Wynyard, Map Sheet (8527), area of 28 units. Cancellation took effect on 30 September 2002.

EDWARD OBEID, M.L.C., Minister for Mineral Resources

TRANSFERS

(T99-0144)

Exploration Licence No. 5675, formerly held by COMPASS RESOURCES NL (ACN 010 536 820), has been transferred to ALKANE EXPLORATION LTD (ACN 000 689 216). The transfer was registered on 16 September 2002.

(T93-0889)

Mining Lease No. 1127 (Act 1973), formerly held by EVELIN MINING CO PTY LIMITED (ACN 003 149 282), has been transferred to AUBREY STANLEY TEAGUE and RAYMOND SCHOLES. The transfer was registered on 30 September 2002.

> EDWARD OBEID, M.L.C., Minister for Mineral Resources

Department of Planning

State Environmental Planning Policy No 59—Central Western Sydney Economic and Employment Area (Amendment No 2)—Widemere Land

under the

Environmental Planning and Assessment Act 1979

Her Excellency the Governor, with the advice of the Executive Council, has made the following State environmental planning policy under the *Environmental Planning and Assessment Act 1979* in accordance with the recommendation made by the Minister for Planning.

ANDREW REFSHAUGE, M.P., Minister for Planning

e02-106-p01.802

Clause 1

State Environmental Planning Policy No 59—Central Western Sydney Economic and Employment Area (Amendment No 2)—Widemere Land

1 Name of this Policy

This Policy is *State Environmental Planning Policy No 59—Central Western Sydney Economic and Employment Area (Amendment No 2)—Widemere Land.*

2 Principal Policy

In this Policy, *State Environmental Planning Policy No 59—Central Western Sydney Economic and Employment Area* is referred to as the Principal Policy.

3 Aims, objectives etc

- (1) This Policy aims:
 - (a) to remove certain land within the City of Fairfield from the operation of *Fairfield Local Environmental Plan 1994*, and
 - (b) to remove certain land within the City of Holroyd from the operation of *Holroyd Local Environmental Plan 1991*,

and add that land to the land to which the Principal Policy applies.

(2) This Policy also aims to clarify the guiding principle that development should be consistent with the principles of total water cycle management as expressed in clause 10 (i) of the Principal Policy.

4 Land to which this Policy applies

This Policy applies to land within the City of Fairfield and land within the City of Holroyd, being the land shown on the map marked "State Environmental Planning Policy No 59—Central Western Sydney Economic and Employment Area (Amendment No 2)—Widemere Land" deposited in the head office of the Department of Planning and copies of which are deposited in the offices of the councils of those local government areas.

State Environmental Planning Policy No 59—Central Western Sydney Clause 5 Economic and Employment Area (Amendment No 2)—Widemere Land

5 Amendment of Principal Policy

State Environmental Planning Policy No 59—Central Western Sydney Economic and Employment Area is amended as set out in Schedule 1.

8731

State Environmental Planning Policy No 59—Central Western Sydney Economic and Employment Area (Amendment No 2)—Widemere Land

Schedule 1

Schedule 1 Amendments

Amendments

(Clause 5)

[1] Clause 3 Definitions

Omit "Urban Affairs and" from the definitions of *Director-General* and *the map* in clause 3 (1) wherever occurring.

[2] Clause 3 (1), definition of "the map"

Insert at the end of the definition:

, as amended by the maps marked as follows which, and copies of which, are so deposited:

State Environmental Planning Policy No 59—Central Western Sydney Economic and Employment Area (Amendment No 2)—Widemere Land

[3] Clause 5 Relationship to other environmental planning instruments

Insert after clause 5 (1):

- (1A) Fairfield Local Environmental Plan 1994 does not apply to the land within the City of Fairfield shown on the map marked "State Environmental Planning Policy No 59—Central Western Sydney Economic and Employment Area (Amendment No 2)—Widemere Land" deposited in the head office of the Department of Planning and a copy of which is deposited in the office of the Fairfield City Council.
- (1B) Holroyd Local Environmental Plan 1991 does not apply to the land within the City of Holroyd shown on the map marked "State Environmental Planning Policy No 59—Central Western Sydney Economic and Employment Area (Amendment No 2)—Widemere Land" deposited in the head office of the Department of Planning and a copy of which is deposited in the office of the Holroyd City Council.

State Environmental Planning Policy No 59—Central Western Sydney Economic and Employment Area (Amendment No 2)—Widemere Land

Amendments

Schedule 1

[4] Clause 10 Matters for consideration

Insert "including minimising total water usage, minimising waste water requiring treatment and disposal, minimising stormwater impacts on the environment, and maximising water retention and reuse," after "management," in clause 10 (i).

Blacktown Local Environmental Plan 1988 (Amendment No 175)

under the

Environmental Planning and Assessment Act 1979

I, the Minister for Planning, make the following local environmental plan under the *Environmental Planning and Assessment Act 1979*. (P02/00114/S69)

ANDREW REFSHAUGE, M.P., Minister for Planning

e02-134-p02.843

Clause 1

Blacktown Local Environmental Plan 1988 (Amendment No 175)

1 Name of plan

This plan is *Blacktown Local Environmental Plan 1988* (Amendment No 175).

2 Aims of plan

This plan aims to:

- (a) to allow (with the consent of the Council of the City of Blacktown) subdivision of a corner allotment of land on which a detached dual occupancy is situated within any residential zone under *Blacktown Local Environmental Plan 1988* so as to create separate land titles for each dwelling comprising the detached dual occupancy, subject to certain requirements, and
- (b) to amend the objectives of the Residential "A" zone under that Plan.

3 Land to which plan applies

This plan applies to land in the City of Blacktown within the residential zones under *Blacktown Local Environmental Plan 1988*.

4 Amendment of Blacktown Local Environmental Plan 1988

Blacktown Local Environmental Plan 1988 is amended as set out in Schedule 1.

Blacktown Local Environmental Plan 1988 (Amendment No 175)

Amendments

Schedule 1

Schedule 1 Amendments

(Clause 4)

[1] Clause 9 Zone objectives and development control table

Omit paragraphs (c) and (d) from Item 1 in the matter relating to Zone No 2 (a) in the Table to the clause.

Insert instead:

- (c) to enable sensitive infill development of other housing types if the infill development is of a bulk, scale and appearance that does not adversely impact on adjoining development or the amenity of the locality,
- (d) to enable development for a variety of housing forms, including townhouses, villas, integrated housing, dual occupancies and the like, if such development does not interfere with the amenity of surrounding residential areas by way of overshadowing, overlooking, or loss of privacy,

[2] Clause 10A Subdivision of dual occupancies

Insert at the end of clause 10A:

- (2) Despite subclause (1), the council may consent to the subdivision of a corner allotment of land on which a detached dual occupancy is situated within any of the residential zones so as to create separate land titles for each dwelling, if:
 - (a) the two dwellings comprising the detached dual occupancy each face different streets, and
 - (b) it can be demonstrated that:
 - (i) the detached dual occupancy complies with the council's development requirements under *Blacktown Development Control Plan 1992* for detached dual occupancies on corner allotments in the residential zone concerned, and

Blacktown Local Environmental Plan 1988 (Amendment No 175)

Schedule 1	Amendments

- (ii) the objectives of the residential zone concerned will not be compromised by the subdivision, and
- (c) the area of each allotment to be created by the subdivision is not less than 300 square metres.

Fairfield Local Environmental Plan 1994 (Amendment No 86)

under the

Environmental Planning and Assessment Act 1979

I, the Minister for Planning, make the following local environmental plan under the *Environmental Planning and Assessment Act 1979*. (P02/00254/S69)

ANDREW REFSHAUGE, M.P., Minister for Planning

e02-203-p01.843

Clause 1 Fairfield Local Environmental Plan 1994 (Amendment No 86)

Fairfield Local Environmental Plan 1994 (Amendment No 86)

1 Name of plan

This plan is *Fairfield Local Environmental Plan 1994* (Amendment No 86).

2 Aims of plan

This plan aims to clarify a provision of *Fairfield Local Environmental Plan 1994* relating to the filling of land within the City of Fairfield.

3 Land to which plan applies

This plan applies to all land within the City of Fairfield except land to which *Sydney Regional Environmental Plan No 31—Regional Parklands* applies.

4 Amendment of Fairfield Local Environmental Plan 1994

Fairfield Local Environmental Plan 1994 is amended:

- (a) by omitting "for the provision of utility services" from clause 13 (2) (a) and by inserting instead "in connection with drainage works or the provision of utility services",
- (b) by inserting after clause 13 (3):
 - (4) In applying subclause (2) (a) to land in Zone 1 (a), *reasonable economic use* of the land means any of the following:
 - (a) to fill a dam on the land,
 - (b) to reinstate the land to the condition or state it was in immediately before the carrying out of development on the land that altered the state or condition of the land,
 - (c) to fill the area surrounding the footprint of a lawful building on the land, out to a maximum distance of 1 metre from the footprint, to a maximum depth of 300 millimetres.

Hawkesbury Local Environmental Plan 1989 (Amendment No 134)

under the

Environmental Planning and Assessment Act 1979

I, the Minister for Planning, make the following local environmental plan under the *Environmental Planning and Assessment Act 1979*. (P01/00281/S69)

ANDREW REFSHAUGE, M.P., Minister for Planning

e02-117-p01.809

Clause 1

Hawkesbury Local Environmental Plan 1989 (Amendment No 134)

1 Name of plan

This plan is *Hawkesbury Local Environmental Plan 1989 (Amendment No 134)*.

2 Aims of plan

This plan aims to allow, with the consent of Hawkesbury City Council, the carrying out of development on the land to which this plan applies for the purposes of a shop or refreshment room (or both).

3 Land to which plan applies

This plan applies to land within the City of Hawkesbury, being Lots 12 and 11, DP 1003591, respectively known as Nos 77 and 79 Old Bells Line of Road, Kurrajong, as shown edged heavy black on the map marked "Hawkesbury Local Environmental Plan 1989 (Amendment No 134)" deposited in the office of the Council of the City of Hawkesbury.

4 Amendment of Hawkesbury Local Environmental Plan 1989

Hawkesbury Local Environmental Plan 1989 is amended by inserting at the end of Schedule 3 the following words:

Lots 12 and 11, DP 1003591, respectively known as Nos 77 and 79 Old Bells Line of Road, Kurrajong—shop or refreshment room (or both).

Hawkesbury Local Environmental Plan 1989 (Amendment No 137)

under the

Environmental Planning and Assessment Act 1979

I, the Minister for Planning, make the following local environmental plan under the *Environmental Planning and Assessment Act 1979*. (P02/00021/S69)

ANDREW REFSHAUGE, M.P., Minister for Planning

e02-120-p02.809

Clause 1

Hawkesbury Local Environmental Plan 1989 (Amendment No 137)

1 Name of plan

This plan is *Hawkesbury Local Environmental Plan 1989 (Amendment No 137)*.

2 Aims of plan

This plan aims:

- (a) to insert a definition of *general store* in *Hawkesbury Local Environmental Plan 1989* (*the 1989 plan*) that sets a gross floor area standard for general stores, and
- (b) to disapply the application of the definition of *general store*, as set out in the *Environmental Planning and Assessment Model Provisions 1980*, from the 1989 plan.

3 Land to which plan applies

This plan applies to all land within the City of Hawkesbury under *Hawkesbury Local Environmental Plan 1989*.

4 Amendment of Hawkesbury Local Environmental Plan 1989

Hawkesbury Local Environmental Plan 1989 is amended as set out in Schedule 1.

Hawkesbury Local Environmental Plan 1989 (Amendment No 137)

Amendments

Schedule 1

Schedule 1 Amendments

(Clause 4)

[1] Clause 5 Definitions

Insert in alphabetical order in clause 5 (1):

general store means a building used for the purpose of selling, exposing or offering for sale by retail general merchandise, and which may include the facilities of a post office, where the gross floor area of the building (or part of that building) used for that purpose and those facilities does not exceed 200 square metres.

[2] Clause 6 Adoption of 1980 Model Provisions

Insert "general store," in alphabetical order in the clause.

Hurstville Local Environmental Plan 1994 (Amendment No 36)

under the

Environmental Planning and Assessment Act 1979

I, the Minister for Planning, make the following local environmental plan under the *Environmental Planning and Assessment Act 1979*. (S02/00672/S69)

ANDREW REFSHAUGE, M.P., Minister for Planning

e02-168-p01.809

Clause 1

Hurstville Local Environmental Plan 1994 (Amendment No 36)

1 Name of plan

This plan is *Hurstville Local Environmental Plan 1994* (Amendment No 36).

2 Aims of plan

This plan aims to alter the floor space ratio applying to certain land within the Business Zone under *Hurstville Local Environmental Plan 1994* from 1.5:1 to 2:1.

3 Land to which plan applies

This plan applies to land within the Business Zone in the Beverly Hills and Riverwood town centres, as shown edged heavy black on Sheets 1 and 2, respectively, of the map marked "Hurstville Local Environmental Plan 1994 (Amendment No 36)" deposited in the office of Hurstville City Council.

4 Amendment of Hurstville Local Environmental Plan 1994

Hurstville Local Environmental Plan 1994 is amended by inserting in clause 13 (2A) (a) after the matter "1.5:1" the following words:

, except for so much of the land within Zone No 3 (c) in the Beverly Hills and Riverwood town centres as is shown edged heavy black on Sheets 1 and 2, respectively, of the map marked "Hurstville Local Environmental Plan 1994 (Amendment No 36)" where the maximum floor space ratio overall is 2:1



Maitland Local Environmental Plan 1993 (Amendment No 66)

under the

Environmental Planning and Assessment Act 1979

I, the Minister for Planning, make the following local environmental plan under the *Environmental Planning and Assessment Act 1979*. (N02/00004/S69)

ANDREW REFSHAUGE, M.P., Minister for Planning

e02-171-p01.11

Clause 1 Maitland Local Environmental Plan 1993 (Amendment No 66)

Maitland Local Environmental Plan 1993 (Amendment No 66)

under the

Environmental Planning and Assessment Act 1979

1 Name of plan

This plan is *Maitland Local Environmental Plan 1993 (Amendment No 66)*.

2 Aims of plan

This plan aims to clarify the intent and application of clauses 8 and 13 of the *Maitland Local Environmental Plan 1993* relating to subdivision and dwelling entitlements, and to minimise the impact of development on productive agricultural land and protect its character and amenity.

3 Land to which plan applies

This plan applies to all rural land in the City of Maitland under *Maitland Local Environmental Plan 1993*.

4 Amendment of Maitland Local Environmental Plan 1993

Maitland Local Environmental Plan 1993 is amended as set out in Schedule 1.

Maitland Local Environmental Plan 1993 (Amendment No 66)

Amendments

Schedule 1

Schedule 1 Amendments

(Clause 4)

[1] Clause 5 How are terms defined?

Insert after clause 5 (3):

(4) Notes in the text of this plan do not form part of this plan.

[2] Clause 8 What subdivision controls apply?

Insert after clause 8 (2):

Note. Clause 13 (4) prevents the erection of a dwelling house on an allotment of land in Zone 1 (a), (b) or (c) created by a subdivision under subclause (2) (a), (b), (c), (d) or (f), except an allotment with a minimum area of 40 hectares created by a subdivision consolidating allotments.

[3] Clause 13 What are the requirements with respect to the erection of dwelling houses in rural zones?

Insert after clause 13 (3):

(4) Subclause (3) (a) does not apply to an allotment created before or after the commencement of this subclause by a subdivision consented to by the Council for a purpose set out in clause 8 (2) (a), (b), (c), (d) or (f), except an allotment with a minimum area of 40 hectares created by a subdivision consolidating allotments.



Mosman Local Environmental Plan 1998 (Amendment No 16)—Exempt and Complying Development

under the

Environmental Planning and Assessment Act 1979

I, the Minister for Planning, make the following local environmental plan under the *Environmental Planning and Assessment Act* 1979. (S99/00340/S69)

ANDREW REFSHAUGE, M.P., Minister for Planning

e02-259-p02.02

Clause 1 Mosman Local Environmental Plan 1998 (Amendment No 16)—Exempt and Complying Development

Mosman Local Environmental Plan 1998 (Amendment No 16)—Exempt and Complying Development

under the

Environmental Planning and Assessment Act 1979

1 Name of plan

This plan is Mosman Local Environmental Plan 1998 (Amendment No 16)—Exempt and Complying Development.

2 Aims of plan

This plan aims to update references in *Mosman Local Environmental Plan 1998* to exempt and complying development having regard to amendments made to *Mosman Development Control Plan*—*Exempt and Complying Development*.

3 Land to which plan applies

This plan applies to the land to which *Mosman Local Environmental Plan 1998* applies.

4 Amendment of Mosman Local Environmental Plan 1998

Mosman Local Environmental Plan 1998 is amended by inserting in clause 10A (1), (2) and (3) after the words "12 February 2002" wherever occurring the words "and 3 September 2002".

North Sydney Local Environmental Plan 1989 (Amendment No 67)

under the

Environmental Planning and Assessment Act 1979

I, the Minister for Planning, make the following local environmental plan under the *Environmental Planning and Assessment Act 1979*. (S02/00913/S69)

ANDREW REFSHAUGE, M.P., Minister for Planning

e02-180-p01.809

Clause 1

North Sydney Local Environmental Plan 1989 (Amendment No 67)

1 Name of plan

This plan is North Sydney Local Environmental Plan 1989 (Amendment No 67).

2 Aims of plan

This plan aims to make clear that all development of land that may be carried out under the provisions of *North Sydney Local Environmental Plan 1989* requires consent before it can be carried out, unless the development is exempt development or is stated in the development control table to be development that may be carried out without development consent.

3 Land to which plan applies

This plan applies to all land in the local government area of North Sydney under the provisions of *North Sydney Local Environmental Plan 1989*.

4 Amendment of North Sydney Local Environmental Plan 1989

North Sydney Local Environmental Plan 1989 is amended by inserting after clause 9 (2) the following subclause:

(3) For the removal of doubt, all development that may be carried out under this plan requires consent before it can be carried out, unless the development is exempt development, or is stated in the table to this clause to be development that may be carried out without development consent.

under the

Environmental Planning and Assessment Act 1979

I, the Minister for Planning, make the following local environmental plan under the *Environmental Planning and Assessment Act 1979*. (G00/00127/PC)

ANDREW REFSHAUGE, M.P., Minister for Planning

e01-077-p01.809

Clause 1

Tweed Local Environmental Plan 2000 (Amendment No 6)

1 Name of plan

This plan is *Tweed Local Environmental Plan 2000 (Amendment No 6)*.

2 Aims of plan

- (1) This plan aims to reclassify the land to which this plan applies from community land to operational land within the meaning of the *Local Government Act 1993*.
- (2) This plan also aims to make further provision for the classification or reclassification of public land as operational land as a consequence of major changes made to the statutory scheme in section 30 (Reclassification of community land as operational) of the *Local Government Act 1993*.

3 Land to which plan applies

This plan applies to certain land in Banora Point, Bogangar, Bray Park, Byrrill Creek, Kingscliff, Murwillumbah, Pottsville, Terranora, Tweed Heads South and Tweed Heads West, as shown cross-hatched and edged heavy black on Sheets 1–5 of the map marked "Tweed Local Environmental Plan 2000 (Amendment No 6)" deposited in the office of Tweed Shire Council.

4 Amendment of Tweed Local Environmental Plan 2000

Tweed Local Environmental Plan 2000 is amended as set out in Schedule 1.

Amendments

Schedule 1

Schedule 1 Amendments

(Clause 4)

[1] Clause 55 Classification or reclassification of public land

Omit clause 55 (2). Insert instead:

- (2) The public land described in Part 1 of Schedule 4 is classified, or reclassified, as community land for the purposes of the *Local Government Act 1993*.
- (3) The public land described in Parts 2 and 3 of Schedule 4 is classified, or reclassified, as operational land for the purposes of the *Local Government Act 1993*, subject to subclauses (4)–(7).
- (4) Land described in Part 2 of Schedule 4:
 - (a) to the extent (if any) that the land is a public reserve, does not cease to be a public reserve, and
 - (b) continues to be affected by any trusts, estates, interests, dedications, conditions, restrictions or covenants by which it was affected before its classification, or reclassification, as operational land.
- (5) Land described in Columns 1 and 2 of Part 3 of Schedule 4, to the extent (if any) that it is a public reserve, ceases to be a public reserve on the commencement of the relevant amending plan and, by the operation of that plan, is discharged from all trusts, estates, interests, dedications, conditions, restrictions and covenants affecting the land or any part of the land except those (if any) specified opposite the land in Column 3 of Part 3 of Schedule 4.
- (6) In this clause, *the relevant amending plan*, in relation to land described in Part 3 of Schedule 4, means this plan or, if the description of the land is inserted in that Part by another local environmental plan, that plan.
- (7) Before the relevant amending plan inserted the description of land into Part 3 of Schedule 4, the Governor approved of subclause (5) applying to the land.

Schedule 1 Amendments

[2] Schedule 4

Omit Schedule 4. Insert instead:

Schedule 4 Classification or reclassification of public land

(Clause 55)

Part 1 Community land

Part 2 Operational land—interests not changed

Banora Point	
Avondale Drive	Lot 633, DP 869542, as shown cross-hatched and edged heavy black on Sheet 1 of the map marked "Tweed Local Environmental Plan 2000 (Amendment No 6)".
Darlington Drive	Lot 1, DP 623932, as shown cross-hatched and edged heavy black on Sheet 1 of the map marked "Tweed Local Environmental Plan 2000 (Amendment No 6)".
Donegal Court	Lot 757, DP 850786, as shown cross-hatched and edged heavy black on Sheet 1 of the map marked "Tweed Local Environmental Plan 2000 (Amendment No 6)".
Fraser Drive	Lots 2 and 3, DP 591548, Lot 482, DP 591546, Lot 2, DP 591547, Lot 14, DP 746154 and Lot 15, DP 846287, as shown cross-hatched and edged heavy black on Sheet 1 of the map marked "Tweed Local Environmental Plan 2000 (Amendment No 6)".
Greenway Drive	Lot 128, DP 817783, as shown cross-hatched and edged heavy black on Sheet 1 of the map marked "Tweed Local Environmental Plan 2000 (Amendment No 6)".
Bogangar	
Hastings Road	Lot 2, DP 831562, as shown cross-hatched and edged heavy black on Sheet 3 of the map marked "Tweed Local Environmental Plan 2000 (Amendment No 6)".

Amendments	Schedule 1
Bray Park Elouera Terrace	Lot 93, DP 621415, as shown cross-hatched and edged heavy black on Sheet 4 of the map marked "Tweed Local Environmental Plan 2000 (Amendment No 6)".
Byrrill Creek	
Byrrill Creek Road	Lot C, DP 381297, as shown cross-hatched and edged heavy black on Sheet 5 of the map marked "Tweed Local Environmental Plan 2000 (Amendment No 6)".
Kingscliff	
Faulks Street	Lot 113, DP 240966 and Lot 115, DP 241663, as shown cross-hatched and edged heavy black on Sheet 3 of the map marked "Tweed Local Environmental Plan 2000 (Amendment No 6)".
Murwillumbah	
Alma Street	Lots 2 and 3, DP 779815, as shown cross-hatched and edged heavy black on Sheet 4 of the map marked "Tweed Local Environmental Plan 2000 (Amendment No 6)".
Church Street	Part of Lot 1, DP 863851, as shown cross-hatched and edged heavy black on Sheet 4 of the map marked "Tweed Local Environmental Plan 2000 (Amendment No 6)".
Hartigan Street	Lot 1, Section 32, DP 9506, as shown cross-hatched and edged heavy black on Sheet 4 of the map marked "Tweed Local Environmental Plan 2000 (Amendment No 6)".
York Street	Lot 45, DP 24583, as shown cross-hatched and edged heavy black on Sheet 4 of the map marked "Tweed Local Environmental Plan 2000 (Amendment No 6)".
Pottsville	
Coast Road	Lot 1, DP 589881, as shown cross-hatched and edged heavy black on Sheet 3 of the map marked "Tweed Local Environmental Plan 2000 (Amendment No 6)".
Terranora	
Eliza Fraser Court	Lots 320, 326, 349 and 350, DP 860725, as shown cross- hatched and edged heavy black on Sheet 1 of the map marked "Tweed Local Environmental Plan 2000 (Amendment No 6)".
Tweed Heads South	
Chardonnay Crescent	Lot 126, DP 836272, as shown cross-hatched and edged heavy black on Sheet 1 of the map marked "Tweed Local Environmental Plan 2000 (Amendment No 6)".
Dry Dock Road	Lot 401, DP 755740, as shown cross-hatched and edged heavy black on Sheet 2 of the map marked "Tweed Local Environmental Plan 2000 (Amendment No 6)".

Schedule 1 Amendme	ents
Vintage Lakes Drive	Lot 708, DP 841011, as shown cross-hatched and edged heavy black on Sheet 1 of the map marked "Tweed Local Environmental Plan 2000 (Amendment No 6)".
Tweed Heads West	
Blue Water Crescent	Lot 109, DP 238224, as shown cross-hatched and edged heavy black on Sheet 2 of the map marked "Tweed Local Environmental Plan 2000 (Amendment No 6)".
Jacaranda Avenue	Lot 365, DP 30960 and Lot 488, DP 30961, as shown cross- hatched and edged heavy black on Sheet 2 of the map marked "Tweed Local Environmental Plan 2000 (Amendment No 6)".
Kiata Parade	Lot 87, DP 866281, as shown cross-hatched and edged heavy black on Sheet 2 of the map marked "Tweed Local Environmental Plan 2000 (Amendment No 6)".
Piggabeen Road	Lot 1, DP 622561 and Lot 4, DP 837715, as shown cross- hatched and edged heavy black on Sheet 2 of the map marked "Tweed Local Environmental Plan 2000 (Amendment No 6)".

Part 3 Operational land—interests changed

Column 1	Column 2	Column 3
Locality	Description	Trust etc not discharged

Roads and Traffic Authority

Roads Act 1993

Notice under Clause 17 of the Road Transport (Mass, Loading and Access) Regulation, 1996

Greater Taree City Council, in pursuance of Division 2 of Part 3 of the *Road Transport (Mass, Loading and Access) Regulation 1996*, by this Notice, specify the routes and areas on or in which B-Doubles may be used subject to any requirements or conditions set out in the Schedule.

Phil Pinyon General Manager Greater Taree City Council (by delegation from the Minister for Roads)

Schedule

1. Citation

This Notice may be cited as the Greater Taree City Council B-Doubles Notice No 2 2002.

2. Commencement

This Notice takes effect on the date of gazettal.

3. Effect

This Notice remains in force until 31 December 2007 unless it is amended or repealed earlier.

4. Application

4.1 This Notice applies to B-Doubles which comply with Schedule 1 to the Road Transport (Mass, Loading and Access) regulation 1996 and Schedule 4 to the Road Transport (Vehicle Registration) Regulation 1998.

5. Routes

B-Double routes within the Greater Taree City Council

Туре	Road No	Road Name	Starting point	Finishing point	Conditions
25	192	Gloucester	Wingham	Glenyarra Road,	Nil
		Road,	Abattoirs	Wingham	
		Wingham			
25	00	Glenyarra	Gloucester	Viscount Road,	Nil
		Road,	Road,	Wingham	
		Wingham	Wingham		

25	00	Viscount	Glenyarra	To Bakewell	Nil
		Road,	Road,	Haulage depot,	
		Wingham	Wingham	Wingham	

Roads Act 1993

Notice under Clause 17 of the Road Transport (Mass, Loading and Access) Regulation, 1996

Lismore City Council, in pursuance of Division 2 of Part 3 of the *Road Transport* (*Mass, Loading and Access*) *Regulation 1996*, by this Notice, specify the routes and areas on or in which B-Doubles may be used subject to any requirements or conditions set out in the Schedule.

Paul O'Sullivan General Manager Lismore City Council (by delegation from the Minister for Roads)

Schedule

1. Citation

This Notice may be cited as the Lismore City Council B-Doubles Notice No. 01-2002.

2. Commencement

This Notice takes effect from date of gazettal.

3. Effect

This Notice remains in force until September 1, 2007 unless it is amended or repealed earlier.

4. Application

4.1 This Notice applies to B-Doubles which comply with Schedule 1 to the Road Transport (Mass, Loading and Access) regulation 1996 and Schedule 4 to the Road Transport (Vehicle Registration) Regulation 1998.

5. Routes

Туре	Road No	Road Name	Starting point	Finishing point	Conditions
25m	000	Habib Drive,	Three Chain	Krauss Avenue,	
		Lismore	Road, Lismore	Lismore	
25m	000	Krauss Ave,	Three Chain	Habib Drive,	
		Lismore	Road, Lismore	Lismore	
25m	000	Three Chain	Union Street,	Caniaba Street,	
		Road, Lismore	Lismore	Lismore	
25m	000	Snow Street,	Union Street,	Full length	
		Lismore	Lismore		

25m	000	Unnamed gravel road, Lismore	Snow Street, Lismore	Three Chain Road, Lismore	
25m	000	Caniaba St, Lismore	Three Chain Road, Lismore	100m north of Casino Street, Lismore	
25m	000	Elliott Road, Lismore,	Union Street, Lismore	Wilson Street, Lismore	
25m	000	Wilson Street, Lismore	Elliott Road, Lismore	Railway line, Lismore	
25m	000	Union Street, Lismore	Elliott Road, Lismore	Casino Street, Lismore	
25m	000	Casino Street, Lismore	Union Street, Lismore	Caniaba Street, Lismore	
25m	148	Coraki Road	Bruxner Hwy	Wyrallah Ferry Road	
25m	000	Wyrallah Ferry Road	Coraki Road	Wyrallah Road	
25m	000	Wyrallah Rd	Wyrallah Ferry Road	Broadwater Road	
25m	000	Broadwater Road	Wyrallah Road	Gollans property approx. 5km east	

Roads Act 1993

Notice under Clause 17 of the Road Transport (Mass, Loading and Access) Regulation, 1996

Dubbo City Council, in pursuance of Division 2 of Part 3 of the *Road Transport* (*Mass, Loading and Access*) *Regulation 1996*, by this Notice, specify the routes and areas on or in which B-Doubles may be used subject to any requirements or conditions set out in the Schedule.

Tony Kelly General Manager Dubbo City Council (by delegation from the Minister for Roads)

Schedule

1. Citation

This Notice may be cited as the Dubbo City Council B-Doubles Notice No 1/ $2002\,$

2. Commencement

This Notice takes effect on the date of Gazettal.

3. Effect

This Notice remains in force until 30 April 2003 unless it is amended or repealed earlier.

4. Application

4.1 This Notice applies to B-Doubles which comply with Schedule 1 to the Road Transport (Mass, Loading and Access) Regulation 1996 and Schedule 4 to the Road Transport (Vehicle Registration) Regulation 1998.

19005. Routes

B-Double routes within the Dubbo City Council

Туре	Road No	Road Name	Starting point	Finishing point	Conditions
25	000	Brisbane	Mitchell	Access to Caltex	Approval for
		Street	Highway (Service Station	a 6 month
			Cobra St)		trial.
					Access
					limited
					between
					1900hrs to
					0700hrs .
					Max. 25m B
					– double
					only.
					Access only
					from the east
					and right into
					Brisbane St.
					No reversing
					movements
					permissible
					on site.

ROADS ACT 1993

Section 10

Notice of Dedication of Land as Public Road at Casino in the Richmond Valley Council area

THE Roads and Traffic Authority of New South Wales dedicates the land described in the schedule below as public road under section 10 of the Roads Act 1993.

D J Lorschy Manager, Statutory Processes, Roads and Traffic Authority of New South Wales.

SCHEDULE

All that piece or parcel of land situated in the Richmond Valley Council area, Parish of Wooroowoolgan and County of Richmond, shown as Lot 1 Deposited Plan 189974.

(RTA Papers: 2M4057)

ROADS ACT 1993

Order - Section 31

Fixing or Varying of Levels of part of the Mitchell Highway in the Narromine Shire Council area

The Roads and Traffic Authority of New South Wales, by this Order under section 31 of the Roads Act 1993, fixes or varies the levels of part of State Highway No. 7 – Mitchell Highway. The affected areas are between 39.72km to 50.12km north west of Dubbo. These changes are shown on Roads and Traffic Authority Plan No. 0007.322.RC.3872.

> P J Dearden Project Services Manager Roads and Traffic Authority of New South Wales 51-55 Currajong Street Parkes NSW 2870

(RTA Papers 322.5357)

ROADS ACT 1993

Order - Section 31

Fixing or Varying of Levels of part of the Mid Western Highway in the Blayney Shire Council area

The Roads and Traffic Authority of New South Wales, by this Order under section 31 of the Roads act 1993, fixes or varies the levels of the part of the State Highway No. 6 – Mid Western Highway. The affected areas are between 53.18km to 58.46km west of Bathurst. These changes are shown on Roads and Traffic Authority Plan No. 0006.043.RC.3850. P J Dearden Project Services Manager Roads and Traffic Authority of New South Wales 51-55 Currajong Street Parkes NSW 2870

(RTA Papers 43.5357)

ROADS ACT 1993

Order – Section 31

Fixing or Varying of Levels of part of the Lachlan Valley Way in the Cowra Shire Council area

The Roads and Traffic Authority of New South Wales, by this Order under section 31 of the Roads Act 1993, fixes or varies the levels of part of Main Road No. 56 – Lachlan Valley Way. The affected areas are between 5.40km to 5.52km south of Cowra. These changes are shown on Roads and Traffic Authority Plan No. 0056.105.RC.0678.

P J Dearden Project Services Manager Roads and Traffic Authority of New South Wales 51-55 Currajong Street Parkes NSW 2870

(RTA Papers 105.5357)

ROADS ACT 1993

LAND ACQUISITION (JUST TERMS COMPENSATION) ACT 1991

Notice of Compulsory Acquisition of Land at Lucas Heights in the Sutherland Shire Council area

THE Roads and Traffic Authority of New South Wales by its delegate declares, with the approval of Her Excellency the Governor, that the land described in the schedule below is acquired by compulsory process under the provisions of the Land Acquisition (Just Terms Compensation) Act 1991 for the purposes of the Roads Act 1993.

> D J Lorschy Manager, Statutory Processes Roads and Traffic Authority of New South Wales

SCHEDULE

ALL that piece or parcel of Crown land situated in the Sutherland Shire Council area, Parish of Holsworthy and County of Cumberland, shown as Lot 2 Deposited Plan 1041291, being part of the land in Certificate of Title 6085/1018026.

(RTA Papers FPP 2M3171; RO 411.12074)

Roads Act 1993

Notice under Clause 17 of the Road Transport (Mass, Loading and Access) Regulation, 1996

Greater Taree City Council, in pursuance of Division 2 of Part 3 of the *Road Transport (Mass, Loading and Access) Regulation 1996*, by this Notice, specify the routes and areas on or in which B-Doubles may be used subject to any requirements or conditions set out in the Schedule.

Phil Pinyon General Manager Greater Taree City Council (by delegation from the Minister for Roads)

Schedule

1. Citation

This Notice may be cited as the Greater Taree City Council B-Doubles Notice No 1 2002.

2. Commencement

This Notice takes effect on the date of gazettal.

3. Effect

This Notice remains in force until 31 December 2007 unless it is amended or repealed earlier.

4. Application

4.1 This Notice applies to B-Doubles which comply with Schedule 1 to the Road Transport (Mass, Loading and Access) regulation 1996 and Schedule 4 to the Road Transport (Vehicle Registration) Regulation 1998.

5. Routes

B-Double routes within the Greater Taree City Council

Туре	Road No	Road Name	Starting point	Finishing point	Conditions
25	00	Muldoon	Coolabah	Whitbread	Nil
		Street	Drive	Street	
25	00	Whitbread	Muldoon	Elizabeth	Nil
		Street	Street	Avenue (north)	
25	00	Elizabeth	Whitbread	To McPhee	Nil
		Avenue	Street	Transport, Taree	

Other Notices

ANTI-DISCRIMINATION ACT 1977

EXEMPTIONORDER

Under the provisions of Section 126 of the Anti-Discrimination Act 1977, and on the recommendation of the Anti-Discrimination Board, an exemption is given from the provisions of sections 8 and 51 of the Anti-Discrimination Act 1977 to the University of Western Sydney, Aboriginal Education Centre, to designate and recruit Aboriginal and Torres Strait Islander persons for the positions of Team Leader, Community Liaison and Recruitment; Team Leader, Student Support; and Executive Assistant to the Director.

This exemption will remain in force for a period of ten years from the date given.

Dated this 2nd day of October 2002

BOB DEBUS, M.P., Attorney General

APPRENTICESHIP AND TRAINEESHIP ACT 2001

ERRATUM

IN the notice regarding the VTO relating to the recognised traineeship vocation of Transport and Distribution in the Government Gazette of 4 October 2002, the national codes for Certificate II in Transport and Distribution (Marine Engine Driving) TDT20201, Certificate III in Transport and Distribution (Marine Engine Driving) TDT30201 and Certificate IV in Transport and Distribution (Marine Engineering) TDT40201 are incorrect.

They should be TDM20201, TDM30201 and TDM40201 respectively.

ASSOCIATION INCORPORATION ACT 1984

NOTICE UNDER SECTION 57(2)(b)

NOTICE is hereby given that the Association mentioned below will be deregistered when two months have passed since the publication of this notice.

Name of Association

Ballina Angling Club Incorporated

Dated this Eighth day of October 2002.

C GOWLAND, Delegate of the Registrar of Co-operatives

ELECTRICITY SUPPLY ACT 1995 LAND ACQUISITION (JUST TERMS COMPENSATION) ACT 1991

NOTICE OF COMPULSORY ACQUISITION OF EASEMENT

TRANSGRID

TRANSGRID, by its delegate Lionel Smyth, declares, with the approval of Her Excellency the Governor, that the interest

described in Schedule 1 to this notice in the land described in Schedule 2 to this notice is acquired by compulsory process under the *Land Acquisition (Just Terms Compensation) Act 1991* for the purposes of the *Electricity Supply Act 1995*.

DATED at Sydney, this 2nd day of October, 2002.

L. G. SMYTH, General Manager/Business Resources

SCHEDULE 1

Easement rights as described under the heading "Easement for Electricity Transmission Lines" in Memorandum No.8532191U filed in the Land and Property Information N.S.W. pursuant to Section 80A of the *Real Property Act, 1900*.

SCHEDULE 2

All that piece or parcel of land situate in the Local Government Area of Marrickville, Parish of Petersham and County of Cumberland, being that part of Lot 1, Deposited Plan 805700 (F.I. 1/805700), comprised within the site of the proposed easement for Electricity Purposes 6 metres wide and designated (F) as shown in Deposited Plan 1039715.

(P.50301) (File PS/4788)

ELECTRICITY SUPPLY ACT 1995

LAND ACQUISITION (JUST TERMS COMPENSATION) ACT 1991

NOTICE OF COMPULSORY ACQUISITION OF EASEMENT

TRANSGRID

TRANSGRID, by its delegate Lionel Smyth, declares, with the approval of Her Excellency the Governor, that the interest described in Schedule 1 to this notice in the land described in Schedule 2 to this notice is acquired by compulsory process under the *Land Acquisition (Just Terms Compensation) Act 1991* for the purposes of the *Electricity Supply Act 1995*.

DATED at Sydney, this 2nd day of October, 2002.

L. G. SMYTH, General Manager/Business Resources

SCHEDULE 1

Easement rights as described under the heading "Easement for Electricity Transmission Lines" in Memorandum No.7453319J filed in the Land and Property Information N.S.W. pursuant to Section 80A of the *Real Property Act, 1900.*

SCHEDULE 2

All that piece or parcel of land situate in the Local Government Area of Marrickville, Parish of Petersham and County of Cumberland, being that part Lot 4, Deposited Plan 802920 (F.I. 4/802920), comprised within the site of the proposed easement for Electricity Purposes 6 metres wide and variable width and designated (C) as shown in Deposited Plan 1039750.

(P.50303) (File PS/4788)

ELECTRICITY SUPPLY ACT 1995

LAND ACQUISITION (JUST TERMS COMPENSATION) ACT 1991

NOTICE OF COMPULSORY ACQUISITION OF LEASE OF LAND AT MARRICK VILLE IN THE MARRICK VILLE LOCAL GOVERNMENTAREA

TRANSGRID

TRANSGRID, by its delegate Lionel Smyth, declares, with the approval of Her Excellency the Governor, that the interest described in Schedule 1 to this notice in the land described in Schedule 2 to this notice is acquired by compulsory process under the *Land Acquisition (Just Terms Compensation) Act 1991* for the purposes of the *Electricity Supply Act 1995*.

DATED at Sydney, this 2nd day of October, 2002.

L. G. SMYTH, General Manager/Business Resources

SCHEDULE 1

Leasehold rights as described in Memorandum No.7959061C filed in the Land and Property Information N.S.W. pursuant to Section 80A of the *Real Property Act*, 1900.

SCHEDULE 2

All that piece or parcel of land situate in the Local Government Area of Marrickville, Parish of Petersham and County of Cumberland, being the 494.3 metres squared (by deduction) parcel of land for access purposes within Lot 4 Deposited Plan 802920 (F.I. 4/802920) as shown in Plan registered P.50297 in the Office of TransGrid.

(TransGrid File PS/4788)

ELECTRICITY SUPPLY ACT 1995

LAND ACQUISITION (JUST TERMS COMPENSATION) ACT 1991

NOTICE OF COMPULSORY ACQUISITION OF LEASE OF LAND AT MARRICK VILLE IN THE MARRICK VILLE LOCAL GOVERNMENT AREA.

TRANSGRID

TRANSGRID, by its delegate Lionel Smyth, declares, with the approval of Her Excellency the Governor, that the interest described in Schedule 1 to this notice in the land described in Schedule 2 to this notice is acquired by compulsory process under the Land Acquisition (Just Terms Compensation) Act 1991 for the purposes of the Electricity Supply Act 1995.

DATED at Sydney, this 2nd day of October, 2002.

L. G. SMYTH, General Manager/Business Resources

SCHEDULE 1

Leasehold rights as described in Memorandum No.7959061C filed in the Land and Property Information N.S.W. pursuant to Section 80A of the *Real Property Act*, 1900.

SCHEDULE 2

All that piece or parcel of land situate in the Local Government Area of Marrickville, Parish of Petersham and County of Cumberland, being the 280 metres squared parcel of land within Lot 4, Deposited Plan 802920 as shown in Plan registered P.50297 in the Office of TransGrid.

(TransGrid File PS/4788)

ELECTRICITY SUPPLY ACT 1995

LAND ACQUISITION (JUST TERMS COMPENSATION) ACT 1991

NOTICE OF COMPULSORY ACQUISITION OF EASEMENT

TRANSGRID

TRANSGRID, by its delegate Lionel Smyth, declares, with the approval of Her Excellency the Governor, that the interest described in Schedule 1 to this notice in the land described in Schedule 2 to this notice is acquired by compulsory process under the *Land Acquisition (Just Terms Compensation) Act 1991* for the purposes of the *Electricity Supply Act 1995*.

DATED at Sydney, this 2nd day of October, 2002.

L. G. SMYTH, General Manager/Business Resources

SCHEDULE 1

Easement rights as described under the heading "Easement for Electricity Transmission Lines" in Memorandum No.7453319J filed in the Land and Property Information N.S.W. pursuant to Section 80A of the *Real Property Act*, *1900*.

SCHEDULE 2

All that piece or parcel of land situate in the Local Government Area of Marrickville, Parish of Petersham and County of Cumberland, being that part of Lot 1, Deposited Plan 622660 (F.I. 1/622660), comprised within the site of the proposed easement for Electricity Purposes 6 metres wide and designated (D) as shown in Deposited Plan 1039712.

(P.50294) (File PS/4788)

LAND TAX MANAGEMENT ACT 1956

Determination of change in NSW Property Values

IT is hereby notified that pursuant to Section 62TA(1) of the Land Tax Management Act 1956, that **63%** has been determined as the percentage by which average land values of land within residential, commercial, business and industrial zones in NSW have changed between **1 July 1997** and **1 July 2002.**

Determination of the Tax Threshold

It is hereby notified that pursuant to Section 62TB(2) of the Land Tax Management Act 1956, that the amount of **\$261,000** has been determined as the tax threshold for the 2003 land tax year.

> P. CUNNINGHAM, Valuer-General

FIRE BRIGADES ACT 1989

Reconstitution of Fire Districts

I, PROFESSOR MARIE BASHIR AC, Governor of the State of New South Wales, with the advice of the Executive Council and in pursuance of section 5 (2) of the Fire Brigades Act 1989, do, by this my Order, vary the Orders published in *Government Gazette* No. 37 of 4 March 1983 (Kiama); and No. 74 of 21 June 1996 (Shellharbour); and reconstitute the Fire Districts in the following Schedule and declare that the provisions of the Fire Brigades Act shall apply to the areas described in the Schedule

Signed at Sydney, this 2nd day of October, 2002

By Her Excellency's Command.

SCHEDULE

In this schedule, a reference to a local government area is a reference to that area with boundaries as at the date of publication of the Order in the Gazette.

Kiama Fire District

Comprising the existing Fire District in the Municipality of Kiama, with an addition and deletions as delineated on Map No. 346/02/01 kept in the office of the NSW Fire Brigades.

Shellharbour Fire District

Comprising the existing Fire District in the City of Shellharbour, with an addition and deletions as delineated on Map No. 488/02/01 kept in the office of the NSW Fire Brigades.

LOCAL GOVERNMENT ACT 1993

Nambucca Heads Sewerage Augmentation

Vesting of easements in Nambucca Shire Council

THE Minister for Land and Water Conservation of the State of New South Wales, declares that the easements described in the Schedule hereto, which were acquired for the purpose of the Nambucca Heads Sewerage Augmentation Scheme are vested in Nambucca Shire Council.

> JOHN AQUILINA, M.P., Minister for Fair Trading and Minister for Land and Water Conservation

SCHEDULE

Interest in Land

Easement rights as described under the heading Water Pipeline in Memorandum E931212 filed in the Office of Land and Property Information NSW over the site shown in:-

Deposited Plan 1035023 (SB55192) as:

"B' PROPOSED EASEMENT FOR WATER PIPELINE 5 WIDE"

"C' PROPOSED EASEMENT FOR WATER PIPELINE 8 WIDE & VARIABLE WIDTH"

"E' PROPOSED EASEMENT FOR WATER PIPELINE 10 WIDE & VARIABLE WIDTH"

Easement rights as described under the heading Sewer Pipeline in Memorandum E931212 filed in the Office of Land and Property Information NSW over the site shown in:-

Deposited Plan 1035023 (SB55192) as:

"A' PROPOSED EASEMENT FOR SEWER PIPELINE VARIABLE WIDTH"

"D' PROPOSED EASEMENT FOR SEWER PIPELINE 8 WIDE & VARIABLE WIDTH"

"F' PROPOSED EASEMENT FOR SEWER PIPELINE 10 WIDE & VARIABLE WIDTH"

DPWS Reference 140

NATIONAL PARKS AND WILDLIFE ACT 1974

ABORIGINALPLACE

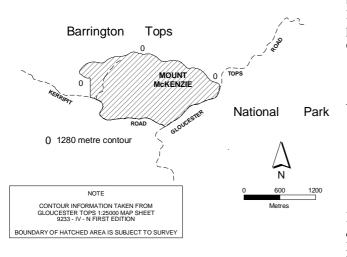
IN pursuance of the powers vested in me under section 84 of the National Parks and Wildlife Act 1974, I, the Minister for the Environment, do by this my Order, declare such of the lands described hereunder as an Aboriginal Place.

BOB DEBUS, M.P., Minister for the Environment

Description

Land District – Gloucester; Council – Gloucester

County Gloucester, Parish Wawgan, about 153 hectares, being the area shown by hatching in the diagram hereunder. NPWS/ASR 38/1/0032.



NATIONAL PARKS AND WILDLIFE ACT 1974

DALRYMPLE-HAYNATURE RESERVE

PLANOFMANAGEMENT

IN pursuance of Section 76 of the *National Parks and Wildlife Act 1974* it is hereby notified that a Plan of Management for Dalrymple-Hay Nature Reserve has been prepared.

The plan will be on public display from 11 October 2002 to 3 February 2003.

Copies of the plan may be viewed during office hours at:

Lane Cove National Park Lady Game Drive CHATSWOOD

The National Parks Centre 102 George Street THE ROCKS

NPWS Head Office Library Level 7, 43 Bridge Street HURSTVILLE

Copies of the plan may be obtained, free of charge, from Lane Cove National Park and the National Parks Centre. The plan will also available on the NPWS website at www.npws.nsw.gov.au.

Written representations in connection with the plan should be forwarded by close of business on 3 February 2003 to:

The Planner National Parks and Wildlife Service Lady Game Drive CHATSWOOD NSW 2067

Following the exhibition period the plan of management, together with all representations received, will be submitted to the National Parks and Wildlife Advisory Council for its comments and advice to the Minister for the Environment.

Your comments on this draft plan of management may contain information that is defined as "personal information" under the NSW *Privacy and Personal Information Protection Act 1998* and identifies you. Following adoption of the plan by the Minister, all submissions will be available by arrangement for inspection at the NPWS Head Office library. If you do not want your personal details to become public, please mark on your submission that you want your details to remain confidential.

> BRIAN GILLIGAN, Director-General

NATIONAL PARKS AND WILDLIFE ACT 1974

INDWARRANATIONAL PARK

THEBASINNATURERESERVE

PLANS OF MANAGEMENT

IN pursuance of Sections 75 and 76 of the *National Parks* and Wildlife Act 1974 it is hereby notified that Plans of Management for Indwarra National Park and The Basin Nature Reserve have been prepared.

The plans will be on public display from 11 October 2002 to 3 February 2003.

Copies of the plans may be viewed during office hours at:

NPWS Northern Tablelands Office 87 Faulkner Street ARMIDALE

Guyra Library Bradley Street GUYRA

NPWS Head Office Library Level 7, 43 Bridge Street HURSTVILLE

The National Parks Centre 102 George Street THE ROCKS

Copies of the plans may be obtained, free of charge, from the NPWS Northern Tablelands office and the National Parks Centre. The plan will also available on the NPWS website at www.npws.nsw.gov.au.

Written representations in connection with the plans should be forwarded by close of business on 3 February 2003 to:

National Parks and Wildlife Service PO Box 402 ARMIDALE NSW 2350

Following the exhibition period the plans of management, together with all representations received, will be submitted to the National Parks and Wildlife Advisory Council for its comments and advice to the Minister for the Environment.

Your comments on these draft plans of management may contain information that is defined as "personal information" under the NSW *Privacy and Personal Information Protection Act 1998* and identifies you. Following adoption of the plans by the Minister, all submissions will be available by arrangement for inspection at the NPWS Head Office library. If you do not want your personal details to become public, please mark on your submission that you want your details to remain confidential.

> BRIAN GILLIGAN, Director-General

OFFICIAL NOTICES

NATIONAL PARKS AND WILDLIFE ACT 1974

BIRIWAL BULGANATIONAL PARK AND WEELAH NATURE RESERVE

MOUNT SEAVIEW, JASPER AND KOOREBANG NATURERESERVES

PLANS OF MANAGEMENT

IN pursuance of Sections 75 and 76 of the *National Parks* and *Wildlife Act 1974* it is hereby notified that a Plan of Management for Biriwal Bulga National Park and Weelah Nature Reserve and a Plan of Management for Mount Seaview, Jasper and Koorebang Nature Reserves have been prepared.

The plans will be on public display from 11 October 2002 to 3 February 2003.

Copies of the plans may be viewed during office hours at:

NPWS Mid North Coast Region Office 152 Horton Street PORT MACQUARIE

Wauchope Library Oxley Highway WAUCHOPE

Taree Library 2 Pulteney Street TAREE

The National Parks Centre 102 George Street THE ROCKS

NPWS Head Office Library Level 7, 43 Bridge Street HURSTVILLE

Copies of the plans may be obtained, free of charge, from the NPWS Mid North Coast Region office and the National Parks Centre. The plans will also available on the NPWS website at www.npws.nsw.gov.au.

Written representations in connection with the plans should be forwarded by close of business on 3 February 2003 to:

National Parks and Wildlife Service PO Box 61 PORT MACQUARIE NSW 2444

Following the exhibition period the plans of management, together with all representations received, will be submitted to the National Parks and Wildlife Advisory Council for its comments and advice to the Minister for the Environment. Your comments on these draft plans of management may contain information that is defined as "personal information" under the NSW *Privacy and Personal Information Protection Act 1998* and identifies you. Following adoption of the plan by the Minister, all submissions will be available by arrangement for inspection at the NPWS Head Office library. If you do not want your personal details to become public, please mark on your submission that you want your details to remain confidential.

> BRIAN GILLIGAN, Director-General

PREMIUM PROPERTY TAX ACT 1998

Determination of the number of occupied private dwellings

IT is hereby notified that pursuant to Section 10(2) of the Premium Property Tax Act 1998, that **1**, **486**, **928** dwellings have been determined for the purposes of the 2003 land tax year as the number of occupied private dwellings owned or being purchased in NSW.

Determination of change in residential property values

It is hereby notified that pursuant to Section 11(1) of the Premium Property Tax Act 1998, that **68%** has been determined as the percentage by which average land values within residential zones in the Sydney statistical division have changed between **1 July 1997 and 1 July 2002**.

Determination of the Premium Tax Threshold

It is hereby notified that pursuant to Section 12 of the Premium Property Tax Act 1998, that the amount of **\$1,680**, **000** has been determined as the premium tax threshold for the 2003 land tax year.

P. CUNNINGHAM, Valuer-General

REGISTRAR GENERAL ACT 1973

Removal of Deputy Registrars General

Department of Information Technology and Management

HER Excellency the Governor and the Executive Council have, in pursuance of section 3 of the Registrar General Act 1973 and section 47(1)(b) (i) of the Interpretation Act 1987, approved the removal of the following persons as Deputy Registrars General:

Desmond Albert Chatwin Thomas Martin Curran John Leslie Afflick Barry Miles Frederick O'Malley Dennis Sidney Brady Noel Robert Benham

from 2nd October 2002.

KIM YEADON, M.P., Minister for Information Technology

THREATENED SPECIES CONSERVATION ACT

Notice of Preliminary Determinations Proposed Additions to Schedules

THE Scientific Committee, established by the Threatened Species Conservation Act, has made Preliminary Determinations to support proposals to list the following in the relevant Schedules of the Act.

Endangered Species (Part 1 of Schedule 1)

Convolvulus tedmoorei R.W. Johnson, a perennial plant Eucalyptus saxicola J.T. Hunter, a small tree

Euphrasia orthocheila *subsp.* peraspera *W.R. Barker, an annual herb*

Leptorhynchos orientalis Paul G. Wilson, an annual herb Pomaderris reperta N.G. Walsh & F. Coates, a shub The Committee is of the opinion that these species are likely to become extinct in nature in NSW unless the circumstances and factors threatening their survival or evolutionary development cease to operate.

Vulnerable Species (Schedule 2)

Darwinia glaucophylla B.G. Briggs, a prostrate shrub Litoria daviesae Mahony, Knowles, Forster & Donnellan 2001, a tree frog

The Committee is of the opinion that these species are likely to become endangered unless the circumstances and factors threatening their survival or evolutionary development cease to operate.

> Notice of Preliminary Determinations Proposed Amendments to Schedules

THE Committee has also made Preliminary Determinations to support proposals to list the following species as ENDANGERED SPECIES in Part 1 of Schedule 1, and as a consequence, to omit reference to these species from Schedule 2 (Vulnerable Species) of the Act.

Endangered Species (Part 1 of Schedule 1) Stuttering Frog *Mixophyes balbus* Straughan, 1968 *Zieria involucrata* R. Br. ex Benth., a shrub

The Committee is of the opinion that these species are likely to become extinct in nature in New South Wales unless the circumstances and factors threatening their survival or evolutionary development cease to operate.

Any person may make a written submission regarding these Preliminary Determinations, which should be forwarded to:

Director General National Parks & Wildlife Service PO Box 1967 Hurstville NSW 2220

Attention: Suzanne Chate Executive Officer, Scientific Committee

Submissions must be received by 15th November, 2002.

Copies of these Determinations may be inspected at the National Parks Centre 102 George St, The Rocks, Sydney and at NPWS Area Offices or Visitors Centres during business hours.

> DR CHRIS DICKMAN, Chairperson

THREATENED SPECIES CONSERVATION ACT

Notice of Preliminary Determination

THE Scientific Committee, established by the Threatened Species Conservation Act, has made a Preliminary Determination to support a proposal to list the shrub *Zieria involucrata* R. Br. ex Benth. as an ENDANGERED SPECIES in Part 1 of Schedule 1 of the Act, and as a consequence, to omit reference to *Zieria involucrata* R. Br. ex Benth. from Schedule 2 (Vulnerable Species) of the Act.

The Committee is of the opinion that this species is likely to become extinct in nature in New South Wales unless the circumstances and factors threatening its survival or evolutionary development cease to operate. Copies of this Determination may be inspected at the National Parks Centre 102 George Street, The Rocks, Sydney and at NPWS Area Offices or Visitors Centres during business hours.

Any person may make a written submission which should be forwarded to:

Director General National Parks & Wildlife Service PO Box 1967 Hurstville NSW 2220

Attention: Suzanne Chate Executive Officer, Scientific Committee

Submissions must be received by 15th November, 2002.

DR CHRIS DICKMAN, Chairperson Scientific Committee

THREATENED SPECIES CONSERVATION ACT

Notice of Preliminary Determination

THE Scientific Committee, established by the Threatened Species Conservation Act, has made a Preliminary Determination to support a proposal to list the prostrate shrub *Darwinia glaucophylla* B.G. Briggs as a VULNERABLE SPECIES in Schedule 2 of the Act.

The Committee is of the opinion that this species is likely to become endangered unless the circumstances and factors threatening its survival or evolutionary development cease to operate.

Copies of this Determination may be inspected at the National Parks Centre 102 George Street, The Rocks, Sydney and at NPWS Area Offices or Visitors Centres during business hours.

Any person may make a written submission which should be forwarded to:

Director General National Parks & Wildlife Service PO Box 1967 Hurstville NSW 2220

Attention: Suzanne Chate Executive Officer, Scientific Committee

Submissions must be received by 15th November, 2002.

DR CHRIS DICKMAN, Chairperson Scientific Committee

THREATENED SPECIES CONSERVATION ACT

Notice of Preliminary Determination

THE Scientific Committee, established by the Threatened Species Conservation Act, has made a Preliminary Determination to support a proposal to list the small tree *Eucalyptus saxicola* J.T. Hunter as an ENDANGERED SPECIES in Part 1 of Schedule 1 of the Act.

The Committee is of the opinion that this species is likely to become extinct in nature in New South Wales unless the circumstances and factors threatening its survival or evolutionary development cease to operate.

Copies of this Determination may be inspected at the National Parks Centre 102 George Street, The Rocks, Sydney and at NPWS Area Offices or Visitors Centres during business hours.

Any person may make a written submission which should be forwarded to:

Director General National Parks & Wildlife Service PO Box 1967 Hurstville NSW 2220

Attention: Suzanne Chate Executive Officer, Scientific Committee

Submissions must be received by 15th November, 2002.

DR CHRIS DICKMAN, Chairperson Scientific Committee

THREATENED SPECIES CONSERVATION ACT

Notice of Preliminary Determination

The Scientific Committee, established by the Threatened Species Conservation Act, has made a Preliminary Determination to support a proposal to list the annual herb *Leptorhynchos orientalis* Paul G. Wilson as an ENDANGERED SPECIES in Part 1 of Schedule 1 of the Act.

The Committee is of the opinion that this species is likely to become extinct in nature in New South Wales unless the circumstances and factors threatening its survival or evolutionary development cease to operate.

Copies of this Determination may be inspected at the National Parks Centre 102 George Street, The Rocks, Sydney and at NPWS Area Offices or Visitors Centres during business hours.

Any person may make a written submission which should be forwarded to:

Director General National Parks & Wildlife Service PO Box 1967 Hurstville NSW 2220

Attention: Suzanne Chate Executive Officer, Scientific Committee

Submissions must be received by 15th November, 2002.

DR CHRIS DICKMAN, Chairperson Scientific Committee

THREATENED SPECIES CONSERVATION ACT

Notice of Preliminary Determination

THE Scientific Committee, established by the Threatened Species Conservation Act, has made a Preliminary Determination to support a proposal to list the shrub, *Pomaderris delicata*, N.G. Walsh and F. Coates as an ENDANGERED SPECIES in Part 1 of Schedule 1 of the Act.

The Committee is of the opinion that this species is likely to become extinct in nature in NSW unless the circumstances and factors threatening its survival or evolutionary development cease to operate.

Copies of the Determination may be inspected at the National Parks Centre 102 George Street, The Rocks, Sydney and at National Parks and Wildlife Service Area Offices or Visitors Centres during business hours.

Any person may make a written submission, which should be forwarded to:

Director General National Parks & Wildlife Service PO Box 1967 Hurstville NSW 2220

Attention: Suzanne Chate Executive Officer, Scientific Committee

Submissions must be received by 27th September, 2002.

DR CHRIS DICKMAN, Chairperson Scientific Committee

THREATENED SPECIES CONSERVATION ACT

Notice of Preliminary Determination

The Scientific Committee, established by the Threatened Species Conservation Act, has made a Preliminary Determination to support a proposal to list the Stuttering Frog *Mixophyes balbus* Straughan, 1968 as an ENDANGERED SPECIES in Part 1 of Schedule 1 of the Act, and as a consequence, to omit reference to the Stuttering Frog *Mixophyes balbus* Straughan, 1968 from Schedule 2 (Vulnerable Species) of the Act.

The Committee is of the opinion that this species is likely to become extinct in nature in New South Wales unless the circumstances and factors threatening its survival or evolutionary development cease to operate.

Copies of this Determination may be inspected at the National Parks Centre 102 George Street, The Rocks, Sydney and at NPWS Area Offices or Visitors Centres during business hours.

Any person may make a written submission which should be forwarded to:

Director General National Parks & Wildlife Service PO Box 1967 Hurstville NSW 2220 Attention: Suzanne Chate Executive Officer, Scientific Committee

Submissions must be received by 15th November, 2002.

DR CHRIS DICKMAN, Chairperson Scientific Committee

THREATENED SPECIES CONSERVATION ACT

Notice of Preliminary Determination

THE Scientific Committee, established by the Threatened Species Conservation Act, has made a Preliminary Determination to support a proposal to list the perennial plant *Convolvulus tedmoorei* R.W. Johnson as an ENDANGERED SPECIES in Part 1 of Schedule 1 of the Act.

The Committee is of the opinion that this species is likely to become extinct in nature in New South Wales unless the circumstances and factors threatening its survival or evolutionary development cease to operate.

Copies of this Determination may be inspected at the National Parks Centre 102 George Street, The Rocks, Sydney and at NPWS Area Offices or Visitors Centres during business hours.

Any person may make a written submission which should be forwarded to:

Director General National Parks & Wildlife Service PO Box 1967 Hurstville NSW 2220

Attention: Suzanne Chate Executive Officer, Scientific Committee

Submissions must be received by 15th November, 2002.

DR CHRIS DICKMAN, Chairperson Scientific Committee

TENDERS

Department of Public Works and Services

SUPPLIES AND SERVICES FOR THE PUBLIC SERVICE

TENDERS for the undermentioned Period Contracts, Supplies and Services, required for the use of the Public Service, will be received by the Department of Public Works and Services, Level 3, McKell Building, 2-24 Rawson Place, Sydney, N.S.W. 2000, up til 9.30 am on the dates shown below:

	15 October 2002
80233681	SECURITY ALARM RESPONSES & PATROLS FOR (DET)SCHOOLS. DOCUMENTS: \$110.00 PER SET
	17 October 2002
022/7310	CONSULTANCY ASSISTANCE FOR SHARED CORPORATE SERVICES STRATEGY. DOCUMENTS: \$110.00 PER SET
036/369	MOWERS AND OUTDOOR POWER EQUIPMENT. DOCUMENTS: \$110.00 PER SET
	22 October 2002
036/920	STERILISATION CONSUMABLES. DOCUMENTS: \$110.00 PER SET
	23 October 2002
025/7299	TYPE 1 PUMPER FIREFIGHTING VEHICLE. DOCUMENTS: \$110.00 PER SET
027/7322	PROCESSING AND PACKAGING OF SCHOOL MAGAZINES . DOCUMENTS: \$110.00 PER SET
022/7293	LARGE FORMAT PRINTING PRESS FOUR COLOUR . DOCUMENTS: \$110.00 PER SET
	24 October 2002
IT 02/2935	SUPPLY OF A BUSINESS INTELLIGENCE APPLICATION AND SOLUTION. DOCUMENTS: \$220.00 PER SET
	29 October 2002
S02/00235 (1550)	CLEANING OF THE NSW GOVRNMENT OFFICES, NEWCASTLE. CATEGORY D. INSPECTION DATE & TIME: 16/10/2002 @ 1:00 PM SHARP. AREA: Appx.890 SQ. METERS. DOCUMENTS: \$27.50 PER SET
	30 October 2002
S0122819	PROV.OF RANGER&SECURITY SERV.FOR THE AUSTTECH PARKPRECINCT MGT LTD. DOCUMENTS: \$165.00 PER SET
	31 October 2002
027/7229	FIRE HOSE REELS AND GALVANISED STEEL WATER TANKS. DOCUMENTS: \$110.00 PER SET
037-247	EXECUTIVE FURNITURE. DOCUMENTS: \$110.00 PER SET
0202461	SUPPLY, INSTALLATION AND MAINTENANCE OF SECURE BICYCLE LOCKERS. DOCUMENTS: \$110.00 PER SET
	14 November 2002
IT 02/2828	NSW GOVERNMENT COMPUTER REUSE PILOT. DOCUMENTS: \$0.00 PER SET
	20 November 2002
025/7252	ELECTRICAL INSPECTION. DOCUMENTS: \$110.00 PER SET
	27 November 2002
025/7282	NSW FIRE BRIGADE - TOTAL APPAREL MANAGEMENT. DOCUMENTS: \$110.00 PER SET

TENDER DOCUMENT FEE

Tender documents for inspection and purchase, and application forms for Expression of Interest are available at the address above. Where charges apply for tender documents, they are not refundable, cheques and credit cards (Bankcard, Mastercard and Visa) only are acceptable, payable to Department of Public Works and Services. NO CASH payments will be accepted. Documents can be Express Posted on request at an extra cost. Non attendance of mandatory site meetings will render tenders informal.

Further Information is available on the Internet (http://www.dpws.nsw.gov.au/tenders).

PRIVATE ADVERTISEMENTS

COUNCIL NOTICES

BLACKTOWN CITY COUNCIL

Local Government Act 1993

Land Acquisition (Just Terms Compensation) Act 1991 Notice of Compulsory Acquisition of Land

THE Blacktown City Council declares, with the approval of Her Excellency the Governor, that the land described in the Schedule below, excluding mines and deposits of minerals within the land, is acquired by compulsory process in accordance with the provisions of the Land Acquisition (Just Terms Compensation) Act 1991, for the purpose of open space. Dated at Blacktown this 8th day of October 2002. IAN REYNOLDS, General Manager, Blacktown City Council, PO Box 63, Blacktown, NSW 2148.

SCHEDULE

Lot 3, DP 1039866.

[0846]

BLACKTOWN CITY COUNCIL

Local Government Act 1993

Land Acquisition (Just Terms Compensation) Act 1991

Notice of Compulsory Acquisition of Land

THE Blacktown City Council declares, with the approval of Her Excellency the Governor, that the land described in the Schedule below, excluding mines and deposits of minerals within the land, is acquired by compulsory process in accordance with the provisions of the Land Acquisition (Just Terms Compensation) Act 1991, for the purpose of local trunk drainage. Dated at Blacktown this 8th day of October 2002. IAN REYNOLDS, General Manager, Blacktown City Council, PO Box 63, Blacktown, NSW 2148.

SCHEDULE

Lot 120, DP 1035545.

FAIRFIELD CITY COUNCIL

Proposed Speed Humps and Line Marking Scheme -Neville Street and Janice Avenue, Smithfield

NOTICE is hereby given that Council proposes to install two speed humps in Neville Street, between O'Connell Street and Justin Street, and implement line marking and parking restrictions in Neville Street and Janice Avenue. Council is now seeking submissions on the proposal from residents and other interested parties within the area. Submissions in writing, either by way of support or objection to the proposal, must reach Council no later than Friday, 9th November 2002 (please quote reference G10-06-340). Further information can be obtained by contacting Council's Traffic and Road Safety Engineer on (02) 9725 0260. A. YOUNG, City Manager, Fairfield City Council, PO Box 21, Fairfield, NSW 1860.

[0834]

[0847]

GOSFORD CITY COUNCIL

Roads Act 1993

Land Acquisition (Just Terms Compensation) Act 1991

Notice of Compulsory Acquisition of Land

THE Gosford City Council declares, with the approval of Her Excellency the Governor, that the land described in the Schedule below, excluding mines or deposits of minerals within such land, is acquired by compulsory process in accordance with the provisions of the Land Acquisition (Just Terms Compensation) Act 1991, for the purposes of a public transport terminal, leasing, and industry and tourism development and assistance. Dated at Gosford this nineteenth day of August 2002. PETER WILSON, General Manager, Gosford City Council, PO Box 21, Gosford, NSW 2250.

SCHEDULE

Lot 500, DP 1021944.

[0835]

GOSFORD CITY COUNCIL

Roads Act 1993

Land Acquisition (Just Terms Compensation) Act 1991 Notice of Compulsory Acquisition of Land

THE Gosford City Council declares, with the approval of Her Excellency the Governor, that the land described in the Schedule below, excluding mines or deposits of minerals within such land, is acquired by compulsory process in accordance with the provisions of the Land Acquisition (Just Terms Compensation) Act 1991, for the purposes of the Roads Act 1993. Dated at Gosford this nineteenth day of August 2002. PETER WILSON, General Manager, Gosford City Council, PO Box 21, Gosford, NSW 2250.

SCHEDULE

Lot 499, DP 1021944.

[0836]

ESTATE NOTICES

NOTICE of intended distribution of estate.-Any person having any claim upon the estate of KATHLEEN FLORENCE EDITH SHERWOOD, late of 37 Moira Avenue, West Ryde, in the State of New South Wales, who died on 30th July, 2002 must send particulars of his claim to the executor, c.o. John S. Fordham, Solicitor, 12 Station Street, West Ryde, within one (1) calendar month from publication of this notice. After that time the executor may distribute the assets of the estate having regard only to the claims of which at the time of distribution he has notice. Probate was granted in New South Wales on 25th September, 2002. JOHN S. FORDHAM, Solicitor, 12 Station Street, West Ryde, NSW 2114 (DX 27551, West Ryde), tel.: (02) 9858 1533.

[0837]

NEW SOUTH WALES GOVERNMENT GAZETTE No. 170

NOTICE of intended distribution of estate.-Any person having any claim upon the estate of DEREK HARRIS, late of 67 Carinya Street, St Marys, in the State of New South Wales, carpenter, who died on 2nd June, 2000 must send particulars of his claim to the executrix, Brenda Avril Harris, c.o. Low Doherty & Stratford, Solicitors, 9 Campbell Street, Blacktown, within one (1) calendar month from publication of this notice. After that time the executrix may distribute the assets of the estate having regard only to the claims of which at the time of distribution she has notice. Letters of Administration were granted in New South Wales on 26th September, 2002. LOW DOHERTY & STRATFORD, Solicitors, 9 Campbell Street, Blacktown, NSW 2148 (DX 8109, Blacktown), tel.: (02) 9622 4644. [0838]

NOTICE of intended distribution of estate.-Any person having any claim upon the estate of BARRY JAMES BLACKLOW, late of 13 Vernon Street, Greystanes, in the State of New South Wales, planning officer, who died on 26th May, 2002 must send particulars of his claim to the executor, John Leonard Blacklow, c.o. Maclarens, Solicitors, 232 Merrylands Road, Merrylands, within one (1) calendar month from publication of this notice. After that time the executor may distribute the assets of the estate having regard only to the claims of which at the time of distribution he has notice. Probate was granted in New South Wales on 1st October, 2002. MACLARENS, Solicitors, 232 Merrylands Road, Merrylands, NSW 2160 (DX 25406, Merrylands), tel.: (02) 9682 3777.

NOTICE of intended distribution of estate.-Any person having any claim upon the estate of PHYLLIS VIOLET O'BRIEN, late of 138 Excelsior Street, Merrylands, in the State of New South Wales, widowed, who died on 26th May, 2002 must send particulars of his claim to the executor, Paul Bernard O'Brien, c.o. Maclarens, Solicitors, 232 Merrylands Road, Merrylands, within one (1) calendar month from publication of this notice. After that time the executor may distribute the assets of the estate having regard only to the claims of which at the time of distribution he has notice. Probate was granted in New South Wales on 17th September, 2002. MACLARENS, Solicitors, 232 Merrylands Road, Merrylands, NSW 2160 (DX 25406, Merrylands), tel.: (02) 9682 3777.

NOTICE of intended distribution of estate.-Any person having any claim upon the estate of ERIC LIONEL GOODWIN MITCHELL, late of Church of Christ Nursing Home, Pendle Hill, in the State of New South Wales, widower, who died on 11th July, 2002 must send particulars of his claim to the executrix, Cindy Cash, c.o. Maclarens, Solicitors, 232 Merrylands Road, Merrylands, within one (1) calendar month from publication of this notice. After that time the executrix may distribute the assets of the estate having regard only to the claims of which at the time of distribution she has notice. Probate was granted in New South Wales on 1st October, 2002. MACLARENS, Solicitors, 232 Merrylands Road, Merrylands, NSW 2160 (DX 25406, Merrylands), tel.: (02) 9682 3777.

[0841]

NOTICE of intended distribution of estate.-Any person having any claim upon the estate of HEATHER JEAN TUFT, late of Pymble, in the State of New South Wales, tailoress, who died on 6th September, 1999 must send particulars of his claim to the administrator, William Darrell Tuft (in the Will called Will William Darrell), c.o. John G. Burton & Associates, 16 Adelaide Street, East Gosford, within one (1) calendar month from publication of this notice. After that time the administrator may distribute the assets of the estate having regard only to the claims of which at the time of distribution he has notice. Letters of Administration were granted in New South Wales on 22nd July, 2002. JOHN G. BURTON & ASSOCIATES, Solicitors, 16 Adelaide Street, East Gosford, NSW 2250 (DX 7263, Gosford), tel.: (02) 4323 4899.

[0848]

NOTICE of intended distribution of estate.-Any person having any claim upon the estate of ADA FLORENCE EMMA BATH, late of Ettalong Beach, in the State of New South Wales, retired seamstress, who died on 8th August, 2002 must send particulars of his claim to the executors, Gregory Lloyd Bath and Kenneth Bryan Bath, c.o. John G. Burton & Associates, 16 Adelaide Street, East Gosford, within one (1) calendar month from publication of this notice. After that time the executors may distribute the assets of the estate having regard only to the claims of which at the time of distribution they have notice. Probate was granted in New South Wales on 2nd October, 2002. JOHN G. BURTON & ASSOCIATES, Solicitors, 16 Adelaide Street, East Gosford, NSW 2250 (DX 7263, Gosford), tel.: (02) 4323 4899. [0849]

NOTICE of intended distribution of estate.-Any person having any claim upon the estate of EDWARD LEONARD SAYER, late of Revesby, in the State of New South Wales, retired tailor, who died on 24th July, 2002 must send particulars of his claim to the executor, Gary Robert Sayer, c.o. John G. Burton & Associates, 16 Adelaide Street, East Gosford, within one (1) calendar month from publication of this notice. After that time the executor may distribute the assets of the estate having regard only to the claims of which at the time of distribution he has notice. Probate was granted in New South Wales on 1st October, 2002. JOHN G. BURTON & ASSOCIATES, Solicitors, 16 Adelaide Street, East Gosford, NSW 2250 (DX 7263, Gosford), tel.: (02) 4323 4899.

[0850]

NOTICE of intended distribution of estate.-Any person having any claim upon the estate of GEOFFREY WILLIAM DENSON, late of Mona Vale, in the State of New South Wales, retired factory worker, who died on 18th June, 2002 must send particulars of his claim to the adminstratrix, Margaret Fay Cooper, c.o. John G. Burton & Associates, 16 Adelaide Street, East Gosford, within one (1) calendar month from publication of this notice. After that time the adminstratrix may distribute the assets of the estate having regard only to the claims of which at the time of distribution she has notice. Letters of Administration were granted in New South Wales on 18th September, 2002. JOHN G. BURTON & ASSOCIATES, Solicitors, 16 Adelaide Street, East Gosford, NSW 2250 (DX 7263, Gosford), tel.: (02) 4323 4899. [0851]

NOTICE of intended distribution of estate.-Any person having any claim upon the estate of MARGARET JOYCE PRENDERGAST, late of Terrigal, in the State of New South Wales, retired dental nurse, who died on 15th June, 2002 must send particulars of his claim to the executors, James Ronald Prendergast and Joan Lesley Donath, c.o. John G. Burton & Associates, 16 Adelaide Street, East Gosford, within one (1) calendar month from publication of this notice. After that time the executors may distribute the assets of the estate having regard only to the claims of which at the time of distribution they have notice. Probate was granted in New South Wales on 5th September, 2002. JOHN G. BURTON & ASSOCIATES, Solicitors, 16 Adelaide Street, East Gosford, NSW 2250 (DX 7263, Gosford), tel.: (02) 4323 4899. [0852]

AFTER fourteen (14) days from publication of this notice an application for Probate of the Will dated 17th October, 1967 of ROSE MABEL DOUCH, late of Balgowlah, in the State of New South Wales, retired, will be made by Raymond Francis Douch (Kerry Maxwell Douch having renounced executorship). Creditors are required to send particulars of their claims upon her estate to ABIGAILS, Solicitors, 400 Sydney Road, Balgowlah, NSW 2093, tel.: (02) 9948 0264.

[0853]

NOTICE of intended distribution of estate.-Any person having any claim upon the estate of CAITLIN MARIE SWIFT, late of 11 Balfour Street, Northmead in the State of New South Wales, infant, who died on 18th August, 2000 must send particulars of his claim to the administrators, Esa Hukkinen and Kerryn Hukkinen, c.o. Hemphill & Co., Solicitors, Level 7, 60 Park Street, Sydney, within one (1) calendar month from publication of this notice. After that time the administrators may distribute the assets of the estate having regard only to the claims of which at the time of distribution they have notice. Letters of Administration were granted in New South Wales on 16th August, 2002. HEMPHILL & CO., Solicitors, Level 7, 60 Park Street, Sydney, NSW 2000 (DX 753, Sydney), tel.: (02) 9264 2561. [0854]

NOTICE of intended distribution of estate.-Any person having any claim upon the estate of ERIC LOUIS ROBERTS, late of Glenfield, in the State of New South Wales, retired waterside worker, who died on 7th May, 2002 must send particulars of his claim to the executors, David John Stevens and Erica Jane Stevens, c.o. Djekovic, Hearne & Walker, Solicitors, 266A Oxford Street, Paddington, within one (1) calendar month from publication of this notice. After that time the executors may distribute the assets of the estate having regard only to the claims of which at the time of distribution they have notice. Probate was granted in New South Wales on 19th August, 2002. DJEKOVIC, HEARNE & WALKER, Solicitors, 266A Oxford Street, Paddington, NSW 2021 (DX 225, Sydney), tel.: (02) 9331 1933. (Reference: STEV8628.02).

[0855]

NOTICE of intended distribution of estate.-Any person having any claim upon the estate of AMELIA CATERINA LICARDY, late of Queens Park, in the State of New South Wales, horticulturist, who died on 8th June, 2001 must send particulars of his claim to the executors, Richard Anthony Licardy and Marie Ristuccia, c.o. Djekovic, Hearne & Walker, Solicitors, 266A Oxford Street, Paddington, within one (1) calendar month from publication of this notice. After that time the executors may distribute the assets of the estate having regard only to the claims of which at the time of distribution they have notice. Probate was granted in New South Wales on 25th January, 2002. DJEKOVIC, HEARNE & WALKER, Solicitors, 266A Oxford Street, Paddington, NSW 2021 (DX 225, Sydney), tel.: (02) 9331 1933. (Reference: LICA8286.01).

[0857]

COMPANY NOTICES

NOTICE of final meeting of members pursuant to section 509 of the Corporations Law.-CLINCH BROS TRANSPORT PTY LIMITED, ACN 000 858 882.-Notice is hereby given that the final meeting of members and creditors of the abovenamed company will be held at the office of L. R. Lowden of 55 Arthur Street, Moss Vale on 5th November, 2002 to receive the liquidator's account showing how the winding up has been conducted and the property of the company has been disposed of and to hear any explanations that may be given by the liquidator. Dated 4th October, 2002. LESLIE R. LOWDEN, Liquidator.

[0845]

NOTICE of final meeting.-MOTUKI PTY LIMITED (In voluntary liquidation), ACN 002 093 487.-Notice is hereby given that pursuant to section 509 of the Corporations Law, the final meeting of members of the company will be held at 9-15 Barnes Street, Cootamundra on 31st October, 2002 at 10.00 a.m., for the purpose of the liquidator laying before the meeting an account of the winding up and the giving of any explanation thereof. Dated this second day of October 2002. M. McNAMARA, Liquidator, c.o. Dawson & Partners, Chartered Accountants, 9-15 Barnes Street, Cootamundra, NSW 2590, tel.: (02) 6942 1711.

[0856]