

OF THE STATE OF NEW SOUTH WALES

Number 201 Friday, 1 November 2002

Published under authority by the Government Printing Service

### **LEGISLATION**

#### **Assents to Acts**

#### ACTS OF PARLIAMENT ASSENTED TO

#### Legislative Assembly Office, Sydney, 25 October 2002

IT is hereby notified, for general information, that Her Excellency the Governor has, in the name and on behalf of Her Majesty, this day assented to the undermentioned Acts passed by the Legislative Assembly and Legislative Council of New South Wales in Parliament assembled, viz.:

Act No. 79 2002 - An Act to amend the Crimes (Administration of Sentences) Act 1999 to make provision with respect to segregated and protective custody, the appointment of recognised interstate correctional officers and drug and alcohol testing of correctional staff; and for other purposes. [Crimes (Administration of Sentences) Further Amendment Bill]

Act No. 80 2002 - An Act to amend the Parliamentary Electorates and Elections Act 1912 in relation to the registration of political parties. [Parliamentary Electorates and Elections Amendment (Party Registration) Bill]

#### Legislative Assembly Office, Sydney, 29 October 2002

IT is hereby notified, for general information, that Her Excellency the Governor has, in the name and on behalf of Her Majesty, this day assented to the undermentioned Acts passed by the Legislative Assembly and Legislative Council of New South Wales in Parliament assembled, viz.:

Act No. 81 2002 - An Act to amend the Agricultural Industry Services Act 1998 to make provision for committees established under that Act or the corresponding Act of Victoria or another State or Territory to represent the interests of producers of agricultural commodities in New South Wales and elsewhere; to repeal the Murray Valley Citrus Marketing Act 1989; and for other purposes. [Agricultural Industry Services Amendment (Interstate Arrangements) Bill]

Act No. 82 2002 - An Act to amend the Farm Debt Mediation Act 1994 so as to provide for farmer-initiated mediation in respect of farm debts, for certificates of exemption from enforcement action and for review of certain decisions of the New South Wales Rural Assistance Authority; and for other purposes. [Farm Debt Mediation Amendment Bill]

Act No. 83 2002 - An Act to make provision with respect to the functions of the Surveyor-General, the registration of surveyors, the control of surveys and the constitution and functions of the Board of Surveyors and Spatial Information; to repeal the Surveyors Act 1929, the Survey Co-ordination Act 1949 and certain other Acts and instruments; to make consequential amendments to certain other Acts and instruments; and for other purposes. [Surveying Bill]

Act No. 84 2002 - An Act to amend the Totalizator Agency Board Privatisation Act 1997 and other legislation relating to shareholding interests in TAB Limited; and for other purposes. [Totalizator Agency Board Privatisation Amendment Bill]

**RUSSELL D. GROVE, PSM** 

Clerk of the Legislative Assembly

#### **Proclamations**



#### **Proclamation**

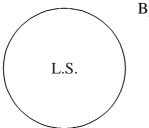
under the

Local Government Amendment (Filming) Act 2000 No 6

MARIE BASHIR, Governor

I, Professor Marie Bashir AC, Governor of the State of New South Wales, with the advice of the Executive Council, and in pursuance of section 2 of the *Local Government Amendment (Filming) Act 2000*, do, by this my Proclamation, appoint 1 November 2002 as the day on which the uncommenced provisions of that Act commence.

Signed and sealed at Sydney, this 30th day of October 2002.



By Her Excellency's Command,

HARRY WOODS, M.P., Minister for Local Government

GOD SAVE THE QUEEN!

#### **Explanatory note**

The object of this Proclamation is to commence the uncommenced provisions of the *Local Government Amendment (Filming) Act 2000*. Those provisions relate to council proposals to grant leases, licences or other estates in respect of community land in order to allow a filming project to be carried out on community land.

Regulations under the *Local Government Act 1993* prescribing (among other things) the manner in which those proposals must be notified or advertised (in addition to the notification required to be given under section 47 of that Act) commence on the same day as the uncommenced provisions.

p02-212-p01.10 Page 1



### **Proclamation**

under the

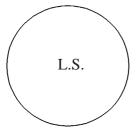
Miscellaneous Acts Amendment (Relationships) Act 2002

#### MARIE BASHIR, Governor

I, Professor Marie Bashir AC, Governor of the State of New South Wales, with the advice of the Executive Council, and in pursuance of section 2 of the *Miscellaneous Acts Amendment (Relationships) Act 2002*, do, by this my Proclamation, appoint 1 November 2002 as the day on which that Act commences.

Signed and sealed at Sydney, this 30th day of October 2002.

By Her Excellency's Command,



BOB DEBUS, M.P., Attorney General

GOD SAVE THE QUEEN!

p02-217-p01.22 Page 1



### **Proclamation**

under the

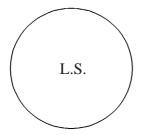
National Parks and Wildlife Amendment Act 2001 No 130

MARIE BASHIR, Governor

I, Professor Marie Bashir AC, Governor of the State of New South Wales, with the advice of the Executive Council, and in pursuance of section 2 of the *National Parks and Wildlife Amendment Act 2001*, do, by this my Proclamation, appoint 1 November 2002 as the day on which Schedule 3 [16] to that Act commences.

Signed and sealed at Sydney, this 30th day of October 2002.

By Her Excellency's Command,



BOB DEBUS, M.P., Minister for the Environment

GOD SAVE THE QUEEN!

#### **Explanatory note**

The object of this Proclamation is to commence Schedule 3 [16] to the *National Parks and Wildlife Amendment Act 2001*. Schedule 3 [16] omits section 108 from the *National Parks and Wildlife Act 1974* (the offence of possessing more than 19 birds that are protected fauna without appropriate authorisation).

p02-216-p01.42 Page 1

### Regulations



# **Environmental Planning and Assessment Further Amendment (Fees) Regulation 2002**

under the

**Environmental Planning and Assessment Act 1979** 

Her Excellency the Governor, with the advice of the Executive Council, has made the following Regulation under the *Environmental Planning and Assessment Act 1979*.

ANDREW REFSHAUGE, M.P., Minister for Planning

#### **Explanatory note**

The object of this Regulation is to amend the *Environmental Planning and Assessment Regulation 2000* so as:

- (a) to prescribe certain services provided within the Department of Planning for which fees may be imposed in connection with development applications, and
- (b) to vary the fees payable with respect to certain development applications so as to include a component with respect to the services referred to in paragraph (a), and
- (c) to require consent authorities to account for, and remit to the Department of Planning, amounts equivalent to the fee component referred to in paragraph (b), and
- (d) to make consequential amendments to ensure that other fees are not affected by the variations referred to in paragraph (b).

This Regulation is made under the *Environmental Planning and Assessment Act 1979*, including section 157 (the general power to make regulations).

r02-246-p01.18 Page 1

Clause 1

Environmental Planning and Assessment Further Amendment (Fees) Regulation 2002

#### **Environmental Planning and Assessment Further Amendment (Fees) Regulation 2002**

under the

Environmental Planning and Assessment Act 1979

#### 1 Name of Regulation

This Regulation is the *Environmental Planning and Assessment Further Amendment (Fees) Regulation 2002.* 

#### 2 Commencement

This Regulation commences on 1 November 2002.

## 3 Amendment of Environmental Planning and Assessment Regulation 2000

The Environmental Planning and Assessment Regulation 2000 is amended as set out in Schedule 1.

Amendments Schedule 1

#### **Schedule 1 Amendments**

(Clause 3)

#### [1] Clause 245 What is the maximum fee?

Insert after clause 245 (2) (f):

- (g) the monitoring and reviewing by the Director-General of the practices and procedures followed by consent authorities in dealing with development applications:
  - (i) for the purpose of assessing the efficiency and effectiveness of those practices and procedures, and
  - (ii) for the purpose of ensuring that those practices and procedures comply with the provisions of the Act and this Regulation,
- (h) the monitoring and reviewing by the Director-General of the provisions of environmental planning instruments:
  - (i) that control development, or
  - (ii) that are required to be taken into consideration by consent authorities when dealing with development applications,

for the purposes of assessing the effectiveness of those provisions in achieving their intended effect and making recommendations for their improvement.

Schedule 1 Amendments

#### [2] Clause 246 What is the fee for a development application?

Omit the Table to the clause. Insert instead, at the end of the clause:

#### **Table**

Estimated cost	Maximum fee payable
Up to \$5,000	\$110
\$5,001–\$50,000	\$170, plus an additional \$3 for each \$1,000 (or part of \$1,000) of the estimated cost.
\$50,001–\$250,000	\$352, plus an additional \$3.64 for each \$1,000 (or part of \$1,000) by which the estimated cost exceeds \$50,000.
\$250,001–\$500,000	\$1,160, plus an additional \$2.34 for each \$1,000 (or part of \$1,000) by which the estimated cost exceeds \$250,000.
\$500,001-\$1,000,000	\$1,745, plus an additional \$1.64 for each \$1,000 (or part of \$1,000) by which the estimated cost exceeds \$500,000.
\$1,000,001-\$10,000,000	\$2,615, plus an additional \$1.44 for each \$1,000 (or part of \$1,000) by which the estimated cost exceeds \$1,000,000.
More than \$10,000,000	\$15,875, plus an additional \$1.19 for each \$1,000 (or part of \$1,000) by which the estimated cost exceeds \$10,000,000.

Amendments Schedule 1

## [3] Clause 247 Development involving the erection of a dwelling-house with an estimated construction cost of \$100,000 or less

Omit "\$300". Insert instead "\$364".

#### [4] Clause 256A

Insert after clause 256:

## 256A Proportion of development application fees to be remitted to Director-General

(1) For each development application lodged with a consent authority for development referred to in clause 246 (1) having an estimated cost exceeding \$50,000, an amount calculated as follows is to be set aside for payment to the Director-General for the services referred to in clause 245 (2) (g) and (h):

$$P = \frac{0.64 \times E}{1.000} - 5$$

where:

**P** represents the amount to be set aside, expressed in dollars rounded down to the nearest dollar, and

*E* represents the estimated cost of the development, expressed in dollars rounded up to the nearest thousand dollars.

- (2) On or before the 14th day of each month, the consent authority must forward to the Director-General the total amount set aside under subclause (1) in relation the development applications lodged with it during the previous month, together with a report in relation to those applications.
- (3) The report referred to in subclause (2) must contain such information, and be prepared in such form, as the Director-General may determine.

Schedule 1 Amendments

#### [5] Clause 257

Omit the clause. Insert instead:

#### 257 What is the fee for a request for a review of a determination?

The maximum fee for a request for a review of a determination under section 82A (3) of the Act is:

- (a) in the case of a request with respect to a development application that does not involve the erection of a building, the carrying out of a work or the demolition of a work or building, 50 per cent of the fee for the original development application, and
- (b) in the case of a request with respect to a development application that involves the erection of a dwelling-house with an estimated cost of construction of \$100,000 or less, \$150, and
- (c) in the case of a request with respect to any other development application, as set out in the Table to this clause.

#### **Table**

Estimated cost	Maximum fee payable
Up to \$5,000	\$55
\$5,001–\$250,000	\$85, plus an additional \$1.50 for each \$1,000 (or part of \$1,000) of the estimated cost.
\$250,001–\$500,000	\$500, plus an additional \$0.85 for each \$1,000 (or part of \$1,000) by which the estimated cost exceeds \$250,000.
\$500,001-\$1,000,000	\$712, plus an additional \$0.50 for each \$1,000 (or part of \$1,000) by which the estimated cost exceeds \$500,000.
\$1,000,001-\$10,000,000	\$987, plus an additional \$0.40 for each \$1,000 (or part of \$1,000) by which the estimated cost exceeds \$1,000,000.

Amendments Schedule 1

Estimated cost	Maximum fee payable
More than \$10,000,000	\$4,737, plus an additional \$0.27 for each \$1,000 (or part of \$1,000) by which the estimated cost exceeds \$10,000,000.

## [6] Clause 258 What is the fee for an application for modification of a consent for local development or State significant development?

Omit clause 258 (2) (b). Insert instead:

- (b) if the fee for the original application was \$100 or more:
  - (i) in the case of an application with respect to a development application that does not involve the erection of a building, the carrying out of a work or the demolition of a work or building, 50 per cent of the fee for the original development application, and
  - (ii) in the case of an application with respect to a development application that involves the erection of a dwelling-house with an estimated cost of construction of \$100,000 or less, \$150, and
  - (iii) in the case of an application with respect to any other development application, as set out in the Table to this clause.

Schedule 1 Amendments

#### [7] Clause 258, Table

Insert at the end of the clause:

#### Table

Estimated cost	Maximum fee payable
Up to \$5,000	\$55
\$5,001–\$250,000	\$85, plus an additional \$1.50 for each \$1,000 (or part of \$1,000) of the estimated cost.
\$250,001–\$500,000	\$500, plus an additional \$0.85 for each \$1,000 (or part of \$1,000) by which the estimated cost exceeds \$250,000.
\$500,001-\$1,000,000	\$712, plus an additional \$0.50 for each \$1,000 (or part of \$1,000) by which the estimated cost exceeds \$500,000.
\$1,000,001-\$10,000,000	\$987, plus an additional \$0.40 for each \$1,000 (or part of \$1,000) by which the estimated cost exceeds \$1,000,000.
More than \$10,000,000	\$4,737, plus an additional \$0.27 for each \$1,000 (or part of \$1,000) by which the estimated cost exceeds \$10,000,000.

## Food Amendment (MSG) Regulation 2002

under the

Food Act 1989

Her Excellency the Governor, with the advice of the Executive Council, has made the following Regulation under the *Food Act 1989*.

CRAIG KNOWLES, M.P., Minister for Health

#### **Explanatory note**

The objects of this Regulation are:

- to require restaurants and other eating places (including take away food shops) to display certain information relating to the addition of MSG additive to food for sale on those premises, and
- (b) to require certain businesses that deliver restaurant food to premises specified by the purchaser to provide similar information relating to the addition of MSG additive to the food.

The Regulation also contains a provision that treats the proprietor of a food business that is licensed by Safe Food Production NSW as having complied with certain notification requirements of the *Food Standards Code*.

This Regulation is made under the *Food Act 1989*, including section 90 (the general regulation-making power).

r02-110-p04.806 Page 1

Clause 1

Food Amendment (MSG) Regulation 2002

### Food Amendment (MSG) Regulation 2002

#### 1 Name of Regulation

This Regulation is the *Food Amendment (MSG) Regulation* 2002.

#### 2 Commencement

- (1) This Regulation commences on the day on which it is published in the Gazette, except as provided by subclause (2).
- (2) Schedule 1 [1], [3] and [4] commence on 1 February 2003.

#### 3 Amendment of Food Regulation 2001

The Food Regulation 2001 is amended as set out in Schedule 1.

Food Amendment (MSG) Regulation 2002

Amendments Schedule 1

#### Schedule 1 Amendments

(Clause 3)

#### [1] Clause 2 Definitions

Insert in alphabetical order:

**MSG additive** means monosodium glutamate in the form of a food additive as referred to in the *Food Standards Code*.

**restaurant** means any eating place at which food is sold and includes a take away food shop (whether or not provision is made for food to be eaten at the shop by purchasers).

#### [2] Clause 6AA Notifications of food handling operations

Insert after clause 6AA (5):

(6) Despite any other provision of this clause, the proprietor of a food business that is the subject of a licence under the *Food Production (Safety) Act 1998* is taken to have duly made all notifications required under clause 4 of Standard 3.2.2 of the *Food Standards Code*.

#### [3] Part 3A, heading

Insert "and information" after "Labelling".

#### [4] Clause 6B

Insert after clause 6A:

## 6B Information to be displayed about addition to food at restaurants of MSG

- (1) A person in charge of a restaurant must ensure that if MSG additive is added at the restaurant to food for sale the addition of MSG additive is clearly indicated:
  - (a) in a menu given to, or displayed for, prospective purchasers of the food at the restaurant, or

#### Food Amendment (MSG) Regulation 2002

#### Schedule 1 Amendments

(b) on a sign or signs prominently displayed at the restaurant in a way that would be noticeable to prospective purchasers of the food.

Maximum penalty: 25 penalty units.

- (2) A person in charge of a business that:
  - (a) delivers food that is prepared at a restaurant to premises specified by a purchaser of the food, and
  - (b) distributes or makes available a menu to prospective purchasers of the food,

must ensure that if MSG additive is added to the food at the restaurant where the food is prepared before it is delivered, the addition of the MSG additive is clearly indicated in the menu.

Maximum penalty: 25 penalty units.

(3) It is a defence to a prosecution for an offence under subclause (2) against a person in charge of a business that delivers the food (but does not prepare the food) if the person establishes that any menu distributed or made available to prospective purchasers of the food was provided or authorised by the person in charge of the business that prepared the food for delivery.

**Note.** Clause 6B is in addition to requirements contained in other laws relating to food for sale (for example, section 10 of the *Food Act 1989* and sections 42 and 44 of the *Fair Trading Act 1987*).



## Local Government (General) Amendment (Miscellaneous) Regulation 2002

under the

Local Government Act 1993

Her Excellency the Governor, with the advice of the Executive Council, has made the following Regulation under the *Local Government Act 1993*.

HARRY WOODS, M.P., Minister for Local Government

#### **Explanatory note**

The object of this Regulation is to amend the *Local Government (General) Regulation* 1999 (*the Regulation*) in respect of two unrelated matters—matter arising out of the *Local Government Amendment (Filming) Act 2000 (the amending Act)* and matter relating to expenses and facilities of councillors.

#### The amending Act

Section 47AA of the *Local Government Act 1993* (the Act) (which is inserted by Schedule 1 [2] to the amending Act and is to commence at the same time as this Regulation) requires a council that proposes to grant, under section 47A of the Act, a lease, licence or other estate in respect of certain community land in order to allow a filming project to be carried out on the land to notify or advertise the proposal "in the manner prescribed by the regulations". (This requirement is in addition to the notification requirements of section 47 of the Act.)

Schedule 1 [3] to this Regulation prescribes the manner of notification or advertisement for the purposes of section 47AA.

Schedule 1 [6] to the amending Act inserted a definition of *filming* in the Act. In consequence of that, Schedule 1 [1] and [2] to this Regulation amend clauses 24 and 25 of the Regulation (which currently refer to "filming for cinema or television" on community land) so as to apply the broader terms of the new definition to those clauses.

r02-293-p01.10 Page 1

Local Government (General) Amendment (Miscellaneous) Regulation 2002

Explanatory note

#### **Expenses and facilities of councillors**

Section 252 of the Act requires councils to adopt a policy concerning (among other things) the payment of expenses incurred or to be incurred by councillors in relation to discharging the functions of civic office. Any such policy must comply with the regulations.

Clause 42A of the Regulation currently provides that any such policy must not include any provision enabling a council to make a motor vehicle owned or leased by the council available for the exclusive or primary use or disposition of a particular councillor other than a mayor. Schedule 1 [4] to this Regulation repeals and remakes that clause so as to add a prohibition on any policy under section 252 permitting the payment to councillors of an allowance in the nature of a general expense allowance.

#### **Authority for Regulation**

This Regulation is made under the *Local Government Act 1993*, including sections 47AA (Special provisions for leases, licences and other estates granted for filming projects), 252 (Payment of expenses and provision of facilities) and 748 (the general regulation-making power).

Local Government (General) Amendment (Miscellaneous) Regulation 2002 Clause 1

## Local Government (General) Amendment (Miscellaneous) Regulation 2002

under the

Local Government Act 1993

#### 1 Name of Regulation

This Regulation is the *Local Government (General) Amendment (Miscellaneous) Regulation 2002*.

#### 2 Commencement

This Regulation commences on 1 November 2002.

#### 3 Amendment of Local Government (General) Regulation 1999

The Local Government (General) Regulation 1999 is amended as set out in Schedule 1.

Local Government (General) Amendment (Miscellaneous) Regulation 2002

Schedule 1 Amendments

#### Schedule 1 Amendments

(Clause 3)

[1] Clause 24 Leases, licences and other estates in respect of community land

Omit "for cinema or television" from clause 24 (1) (g).

[2] Clause 25 Exemptions from section 47A of the Act (Leases, licences and other estates in respect of community land—terms of 5 years or less)

Omit "for cinema or television" from clause 25 (1) (c) (viii).

[3] Clause 25A

Insert after clause 25:

#### 25A Additional notifications in relation to certain filming projects

- (1) This clause prescribes, for the purposes of section 47AA of the Act, the additional manner of notification or advertisement of a council's proposal under section 47A of the Act to grant a lease, licence or other estate in respect of community land in order to allow a filming project to be carried out on that community land.
- (2) If the community land is:
  - (a) critical habitat (as defined in section 36A (1) of the Act), or
  - (b) directly affected by a recovery plan or threat abatement plan (as referred to in section 36B (2) of the Act),

written notice is to be given to the Director of the National Parks and Wildlife Service.

- (3) If the community land is declared to be an area of cultural significance under section 36D (1) of the Act because of the presence on the land of any item that the council considers to be of Aboriginal significance:
  - (a) written notice is to be given to the Local Aboriginal Land Council for the area in which the land is situated, and
  - (b) an advertisement is to be placed in a newspaper circulated across the State that is primarily concerned with issues of interest to Aboriginal people.

Local Government (General) Amendment (Miscellaneous) Regulation 2002

Amendments Schedule 1

(4) A notice and an advertisement required by this clause must include the matter specified in section 47 (2) of the Act (subject to section 47AA (2) of the Act).

#### [4] Clause 42A

Omit the clause. Insert instead:

#### 42A Payment of expenses and provision of facilities

A policy under section 252 of the Act must not include any provision enabling a council:

- (a) to pay any councillor an allowance in the nature of a general expense allowance, or
- (b) to make a motor vehicle owned or leased by the council available for the exclusive or primary use or disposition of a particular councillor other than a mayor.

#### **Rules**



## District Court Amendment (Interstate Evidence on Commission) Rule 2002

under the

**District Court Act 1973** 

The District Court Rule Committee made the following rule of court under the *District Court Act 1973* on 5 September 2002.

J Riznyczok

Acting Secretary of the Rule Committee

#### **Explanatory note**

The object of this Rule is to amend Part 25 (Taking of evidence otherwise than at trial) of the *District Court Rules 1973* to make provision in respect of examination orders made under the *Evidence on Commission Act 1995* for the taking of evidence in Australia. Schedule 2.13 to the *Statute Law (Miscellaneous Provisions) Act 2002* recently amended the *Evidence on Commission Act 1995* to confirm that the District Court has power to make examination orders for the taking of evidence in Australia as well as for the taking of evidence overseas.

r02-230-p01.94 Page 1

Clause 1 District Court Amendment (Interstate Evidence on Commission) Rule 2002

## District Court Amendment (Interstate Evidence on Commission) Rule 2002

under the

District Court Act 1973

#### 1 Name of Rule

This Rule is the *District Court Amendment (Interstate Evidence on Commission) Rule 2002.* 

#### 2 Amendment of District Court Rules 1973

The District Court Rules 1973 are amended as set out in Schedule 1.

District Court Amendment (Interstate Evidence on Commission) Rule 2002

Amendments Schedule 1

#### **Schedule 1 Amendments**

(Clause 2)

[1] Part 25, rule 2

Insert "or 20 (1)" after "section 6 (1)" wherever occurring in rule 2.

[2] Part 25, rule 3

Insert "or 20 (1) (a)" after "section 6 (1) (a)" wherever occurring in rule 3 (2).

[3] Part 25, rule 3 (2)

Insert "or 23" after "section 9".

[4] Part 25, rule 4

Insert "or 20 (1) (a) or (c)" after "section 6 (1) (a) or (c)".

[5] Part 25, rule 5

Insert "or 20 (1) (c)" after "section 6 (1) (c)" wherever occurring in rule 5 (1).

[6] Part 25, rule 5 (1)

Insert "or 23" after "section 9".

[7] Part 25, rule 6

Insert "or 20 (1) (a)" after "section 6 (1) (a)" wherever occurring.

[8] Part 25, rule 6

Insert "or 23" after "section 9".

[9] Part 25, rule 6

Insert "or 21 (1)" after "section 7 (1)".

[10] Part 25, rule 7

Insert "or 20 (1) (c)" after "section 6 (1) (c)" in rule 7 (b).

[11] Part 25, rule 8

Insert "or 20 (1) (a)" after "section 6 (1) (a)" wherever occurring in rule 8 (1).

District Court Amendment (Interstate Evidence on Commission) Rule 2002

Schedule 1 Amendments

[12] Part 25, rule 8 (1)

Insert "or 23" after "section 9".

[13] Part 25, rule 18

Insert "or 23" after "section 9" in rule 18 (2).

[14] Part 25, rule 18 (2)

Insert "or 20 (1) (c)" after "section 6 (1) (c)".



## Supreme Court Rules (Amendment No 365) 2002

under the

Supreme Court Act 1970

The Supreme Court Rule Committee made the following rules of court under the *Supreme Court Act 1970* on 21 October 2002.

Steven Jupp

Secretary of the Rule Committee

#### **Explanatory note**

Under Part 14B rule 7 of the *Supreme Court Rules 1970*, the Supreme Court may of its own motion dismiss proceedings entered in the Possession List if a defence to a claim for possession of land has not been filed within 5 months of the possession claim being entered. The object of these Rules is to enable a Registrar of the Supreme Court to exercise this power of the Court to dismiss proceedings entered in the Possession List.

r02-314-p01.46 Page 1

Rule 1 Supreme Court Rules (Amendment No 365) 2002

#### Supreme Court Rules (Amendment No 365) 2002

under the

Supreme Court Act 1970

#### 1 Name of Rules

These Rules are the Supreme Court Rules (Amendment No 365) 2002.

#### 2 Amendment of Supreme Court Rules 1970

The Supreme Court Rules 1970 are amended as set out in Schedule 1.

Supreme Court Rules (Amendment No 365) 2002

Amendment Schedule 1

#### Schedule 1 Amendment

(Rule 2)

#### Schedule E

Insert after the matter relating to Part 14A in Part 1:

Part 14B—

Rule 7 (1) Dismiss proceedings in

Possession List if defence

not filed



## **Supreme Court Rules (Amendment No 366) 2002**

under the

Supreme Court Act 1970

The Supreme Court Rule Committee made the following rules of court under the *Supreme Court Act 1970* on 21 October 2002.

Steven Jupp

Secretary of the Rule Committee

#### **Explanatory note**

The object of these Rules is to amend Part 67 of the *Supreme Court Rules 1970* to remove the requirement to file a notice of motion for directions when filing a statement of claim for defamation.

r02-304-p01.94 Page 1

Rule 1 Supreme Court Rules (Amendment No 366) 2002

#### Supreme Court Rules (Amendment No 366) 2002

under the

Supreme Court Act 1970

#### 1 Name of Rules

These Rules are the Supreme Court Rules (Amendment No 366) 2002.

#### 2 Amendment of Supreme Court Rules 1970

The Supreme Court Rules 1970 are amended as set out in Schedule 1.

Supreme Court Rules (Amendment No 366) 2002

Amendments Schedule 1

#### **Schedule 1 Amendments**

(Rule 2)

#### [1] Part 67 rule 11A

Omit the rule.

#### [2] Part 67 rule 11B

Omit "pursuant to rule 11A".

#### [3] Part 67 rule 11C

Omit "Upon the filing of a notice of motion under rule 11A for a hearing for directions".

Insert instead "On the filing of a statement of claim".



## Supreme Court Rules (Amendment No 367) 2002

under the

Supreme Court Act 1970

The Supreme Court Rule Committee made the following rules of court under the *Supreme Court Act 1970* on 21 October 2002.

Steven Jupp

Secretary of the Rule Committee

#### **Explanatory note**

The object of these Rules is to amend the *Supreme Court Rules 1970* to require an application for an order for the trial of proceedings with a jury made under section 85 of the *Supreme Court Act 1970* (as inserted by Schedule 2 to the *Courts Legislation Amendment (Civil Juries) Act 2001*) to be made by notice of motion filed at the same time as the requisition for the jury.

r02-291-p01.94 Page 1

Rule 1 Supreme Court Rules (Amendment No 367) 2002

#### Supreme Court Rules (Amendment No 367) 2002

under the

Supreme Court Act 1970

#### 1 Name of Rules

These Rules are the Supreme Court Rules (Amendment No 367) 2002.

#### 2 Amendment of Supreme Court Rules 1970

The Supreme Court Rules 1970 are amended as set out in Schedule 1.

Supreme Court Rules (Amendment No 367) 2002

Amendment Schedule 1

#### Schedule 1 Amendment

(Rule 2)

#### Part 34 rule 3

Omit the rule. Insert instead:

#### 3 Requisition for jury

- (1) An application for an order under section 85 of the Act for proceedings to be tried by jury must be made by notice of motion.
- (2) Any such notice of motion must be filed with the Court at the same time as the requisition for the trial with a jury referred to in section 85 (2) (a) (i) of the Act is filed with the Court.



## **Supreme Court Rules (Amendment No 368) 2002**

under the

Supreme Court Act 1970

The Supreme Court Rule Committee made the following rules of court under the *Supreme Court Act 1970* on 21 October 2002.

Steven Jupp

Secretary of the Rule Committee

#### **Explanatory note**

The object of these Rules is to consolidate 3 existing forms for caveats relating to probate matters into a single caveat form.

r02-278-p01.46 Page 1

Rule 1	Supreme Court Rules	(Amandmant Na	. 260\ 2002
Kule i	Subjettle Court Rules	(Amenament No	1 3001 ZUUZ

## Supreme Court Rules (Amendment No 368) 2002

under the

Supreme Court Act 1970

### 1 Name of Rules

These Rules are the Supreme Court Rules (Amendment No 368) 2002.

## 2 Amendment of Supreme Court Rules 1970

The Supreme Court Rules 1970 are amended as set out in Schedule 1.

Supreme Court Rules (Amendment No 368) 2002

Amendments Schedule 1

## **Schedule 1 Amendments**

(Rule 2)

## [1] Schedule F, Forms 114,115 and 115A

Omit the Forms. Insert instead:

**Form 114** 

P. 78, rr 61, 62, 62A

**CAVEAT** 

In the Supreme Court Estate of (name)

of New South Wales late of (place), (occupation)

**Equity Division** 

Probate

I require that: (1)

(a) (Rule 61) (2) no grant of probate or reseal be made in the estate of (name) late of (place), (occupation) who died on (date of death) without prior notice to me

or

(b) (Rule 62) (3) any will (or where applicable, the will dated (date) (or otherwise identify the will)) of (name) late of (place), (occupation) who died on (date of death) be proved in solemn form.

or

	Supreme	Court	Rules	(Amendment	No	368)	2002
--	---------	-------	-------	------------	----	------	------

#### Schedule 1 Amendments

(c) (Rule 62A) <sup>(4)</sup>
no grant be made in the estate of (name) late of (place), (occupation) who died on (date of death) unless I am given the opportunity to be heard on the question of whether a declaration as to the Court's satisfaction under s18A of the Wills, Probate and Administration Act 1898 should be made in

My interest is: (state this)

Caveator: (name, address and occupation)

respect of a document made by the deceased.

Caveator's address for service (Part 9 rule 6)

Lodged: (date)

(signature)

Caveator's solicitor

### **Notes**

- Delete whichever of (a), (b) or (c) is inapplicable. As to the procedures applicable to the type of caveat filed, see Divisions 5B, 6, 8, 9 and 10 of Part 78.
- This paragraph is appropriate where the caveator wishes to make a general objection to grant or reseal.

Supreme Court Rules (Amendment No 368) 2002

Amendments Schedule 1

- This paragraph is appropriate where the caveator wishes to put the admissibility of the will beyond doubt or where the only issue is whether the will was executed in accordance with the formal requirements for execution of wills. A person requiring proof in solemn form may not raise issues such as testamentary capacity, undue influence or fraud but may examine witnesses, and raise questions, as to the proper execution of the will.
- (4) This paragraph is appropriate where the only issue is whether an appropriate declaration should be made under section 18A of the *Wills, Probate and Administration Act 1898* (which relates to testamentary documents and amendments to testamentary documents which are not executed in accordance with the formal requirements of the Act).

## [2] Schedule F, Index

Omit the matter relating to Forms 114, 115 and 115A from the Index of Forms at the end of Schedule F.

Insert instead:

114. Caveat in respect of grant of probate or proof of will (P. 78, rr 61, 62, 62A)

## **Other Legislation**



# Notice of Final Determination and Amendment to Schedule 1 of Act

under the

Threatened Species Conservation Act 1995 No 101

The Scientific Committee established under the *Threatened Species Conservation Act 1995* has, in pursuance of Division 3 of Part 2 of that Act, made a final determination to insert the following species of plant as an endangered species in Part 1 of Schedule 1 to that Act and, accordingly, that Schedule is amended as set out in Annexure "A" to this Notice.

## **Plants**

Convolvulaceae

Calystegia affinis Endl.

The final determination to insert this species in Part 1 of Schedule 1 has been made because the Scientific Committee is of the opinion that the species is likely to become extinct in nature in New South Wales unless the circumstances and factors threatening its survival or evolutionary development cease to operate.

Copies of the final determination may be inspected during business hours at:

The National Parks Centre

102 George St

The Rocks

Sydney

and at Area Offices or Visitor Centres of the National Parks and Wildlife Service.

Page 1

Signed at Sydney, this 14th day of October 2002.

Dr Chris Dickman

Chairperson

Scientific Committee

## Annexure "A"

**Schedule 1** to the *Threatened Species Conservation Act 1995* is amended by inserting in Part 1 in alphabetical order under the heading "Plants" and the subheading "Convolvulaceae" the matter:

Calystegia affinis Endl.



under the

Threatened Species Conservation Act 1995 No 101

The Scientific Committee established under the *Threatened Species Conservation Act 1995* has, in pursuance of Division 3 of Part 2 of that Act, made a final determination to insert the following species of plant as an endangered species in Part 1 of Schedule 1 to that Act and, accordingly, that Schedule is amended as set out in Annexure "A" to this Notice.

## **Plants**

Fabaceae

Carmichaelia exsul F. Muell.

The final determination to insert this species in Part 1 of Schedule 1 has been made because the Scientific Committee is of the opinion that the species is likely to become extinct in nature in New South Wales unless the circumstances and factors threatening its survival or evolutionary development cease to operate.

Copies of the final determination may be inspected during business hours at:

The National Parks Centre

102 George St

The Rocks

Sydney

and at Area Offices or Visitor Centres of the National Parks and Wildlife Service.

p02-198-p01.43 Page 1

Signed at Sydney, this 14th day of October 2002.

Dr Chris Dickman

Chairperson

Scientific Committee

## Annexure "A"

**Schedule 1** to the *Threatened Species Conservation Act 1995* is amended by inserting in Part 1 in alphabetical order under the heading "Plants" and the subheading "Fabaceae" the matter:

Carmichaelia exsul F. Muell.



under the

Threatened Species Conservation Act 1995 No 101

The Scientific Committee established under the *Threatened Species Conservation Act 1995* has, in pursuance of Division 3 of Part 2 of that Act, made a final determination to insert the following species of plant as an endangered species in Part 1 of Schedule 1 to that Act and, accordingly, that Schedule is amended as set out in Annexure "A" to this Notice.

### **Plants**

Rubiaceae

Coprosma inopinata I. Hutton & P.S. Green

The final determination to insert this species in Part 1 of Schedule 1 has been made because the Scientific Committee is of the opinion that the species is likely to become extinct in nature in New South Wales unless the circumstances and factors threatening its survival or evolutionary development cease to operate.

Copies of the final determination may be inspected during business hours at:

The National Parks Centre

102 George St

The Rocks

Sydney

and at Area Offices or Visitor Centres of the National Parks and Wildlife Service.

p02-199-p01.43 Page 1

Signed at Sydney, this 14th day of October 2002.

Dr Chris Dickman

Chairperson

Scientific Committee

## Annexure "A"

**Schedule 1** to the *Threatened Species Conservation Act 1995* is amended by inserting in Part 1 in alphabetical order under the heading "Plants" and the subheading "Rubiaceae" the matter:

Coprosma inopinata I. Hutton & P.S. Green



under the

Threatened Species Conservation Act 1995 No 101

The Scientific Committee established under the *Threatened Species Conservation Act 1995* has, in pursuance of Division 3 of Part 2 of that Act, made a final determination to insert the following species of plant as an endangered species in Part 1 of Schedule 1 to that Act and, accordingly, that Schedule is amended as set out in Annexure "A" to this Notice.

## **Plants**

Dryopteridaceae

Polystichum moorei H. Christ

The final determination to insert this species in Part 1 of Schedule 1 has been made because the Scientific Committee is of the opinion that the species is likely to become extinct in nature in New South Wales unless the circumstances and factors threatening its survival or evolutionary development cease to operate.

Copies of the final determination may be inspected during business hours at:

The National Parks Centre

102 George St

The Rocks

Sydney

and at Area Offices or Visitor Centres of the National Parks and Wildlife Service.

p02-200-p01.43 Page 1

Signed at Sydney, this 14th day of October 2002.

Dr Chris Dickman

Chairperson

Scientific Committee

## Annexure "A"

**Schedule 1** to the *Threatened Species Conservation Act 1995* is amended by inserting in Part 1 in alphabetical order under the heading "Plants" and the subheading "Dryopteridaceae" the matter:

Polystichum moorei H. Christ



under the

Threatened Species Conservation Act 1995 No 101

The Scientific Committee established under the *Threatened Species Conservation Act 1995* has, in pursuance of Division 3 of Part 2 of that Act, made a final determination to insert the following species of plant as an endangered species in Part 1 of Schedule 1 to that Act and, accordingly, that Schedule is amended as set out in Annexure "A" to this Notice.

### **Plants**

Flacourtiaceae

Xylosma parvifolium Jessup

The final determination to insert this species in Part 1 of Schedule 1 has been made because the Scientific Committee is of the opinion that the species is likely to become extinct in nature in New South Wales unless the circumstances and factors threatening its survival or evolutionary development cease to operate.

Copies of the final determination may be inspected during business hours at:

The National Parks Centre

102 George St

The Rocks

Sydney

and at Area Offices or Visitor Centres of the National Parks and Wildlife Service.

p02-201-p01.43 Page 1

Signed at Sydney, this 14th day of October 2002.

Dr Chris Dickman

Chairperson

Scientific Committee

## Annexure "A"

**Schedule 1** to the *Threatened Species Conservation Act 1995* is amended by inserting in Part 1 in alphabetical order under the heading "Plants" and the subheading "Flacourtiaceae" the matter:

Xylosma parvifolium Jessup

### Notice of Final Determination and Amendment of Schedule 1 to Act

The Scientific Committee established under the *Threatened Species Conservation Act 1995* has, in pursuance of Division 3 of Part 2 of that Act, made a final determination to insert the following species of plant in Part 1 of Schedule 1 to that Act (Endangered species) and, accordingly, that Schedule is amended as set out in Annexure "A" to this Notice:

#### **Plants**

Rutaceae

Asterolasia buxifolia Benth.

The final determination to insert this species in Part 1 of Schedule 1 has been made because the Scientific Committee is of the opinion that the species is likely to become extinct in nature in New South Wales unless the circumstances and factors threatening its survival or evolutionary development cease to operate.

Copies of the final determination may be inspected during business hours at:

The National Parks Centre

102 George St

The Rocks

Sydney

and at Area Offices or Visitor Centres of the National Parks and Wildlife Service.

Signed at Sydney, this 19th day of September 2002.

Dr Chris Dickman

Chairperson

Scientific Committee

p02-172-p01.843 Page 1

Threatened	Species	Conservation	Act 19	95 No 1	101—F	inal Deter	mination
minuatorioa	Opcoics	OULISCI VALIOLI	, ,,,,,	JU 110 1		ii iai Doloi	mination

## Annexure "A"

**Schedule 1** to the *Threatened Species Conservation Act 1995* is amended by inserting in Part 1 in alphabetical order under the heading "Plants" and the sub-heading "Rutaceae" the matter:

Asterolasia buxifolia Benth.

### Notice of Final Determination and Amendment of Schedule 2 to Act

The Scientific Committee established under the *Threatened Species Conservation Act 1995* has, in pursuance of Division 3 of Part 2 of that Act, made a final determination to insert the following species of plant in Schedule 2 to that Act (Vulnerable species) and, accordingly, that Schedule is amended as set out in Annexure "A" to this Notice:

#### **Plants**

Cyperaceae

Cyperus rupicola S.T. Blake

The final determination to insert this species in Schedule 2 has been made because the Scientific Committee is of the opinion that the species is likely to become endangered unless the circumstances and factors threatening its survival or evolutionary development cease to operate.

Copies of the final determination may be inspected during business hours at:

The National Parks Centre

102 George St

The Rocks

Sydney

and at Area Offices or Visitor Centres of the National Parks and Wildlife Service.

Signed at Sydney, this 19th day of September 2002.

Dr Chris Dickman

Chairperson

Scientific Committee

p02-176-p01.843

Threatened S	necies Conse	rvation Act	1995 No.	101—Final	Determination
IIII Calcilicu S	DECIES COLISE	I valion Act	1990 110	ı u ı —ı ıııaı	Determination

## Annexure "A"

**Schedule 2** to the *Threatened Species Conservation Act 1995* is amended by inserting in alphabetical order under the heading "Plants" and the sub-heading "Cyperaceae" the matter:

Cyperus rupicola S.T. Blake

#### Notice of Final Determination and Amendment of Schedules 1 and 2 to Act

The Scientific Committee established under the *Threatened Species Conservation Act 1995* has, in pursuance of Division 3 of Part 2 of that Act, made a final determination as follows:

(a) to insert the following species of plant as an endangered species in Part 1 of Schedule 1 to that Act:

#### **Plants**

Orchidaceae

Diuris aequalis F. Muell. ex Fitzg.

(b) as a consequence, to omit reference to that species of plant as a vulnerable species in Schedule 2,

and, accordingly, those Schedules are amended as set out in Annexure "A" to this Notice.

The final determination to insert this species in Part 1 of Schedule 1 has been made because the Scientific Committee is of the opinion that the species is likely to become extinct in nature in New South Wales unless the circumstances and factors threatening its survival or evolutionary development cease to operate.

Copies of the final determination may be inspected during business hours at:

The National Parks Centre

102 George St

The Rocks

Sydney

and at Area Offices or Visitor Centres of the National Parks and Wildlife Service.

p02-177-p01.843 Page 1

Threatened Species Conservation Act 1995 No 101—Final Determination

Signed at Sydney, this 19th day of September 2002.

Dr Chris Dickman

Chairperson Scientific Committee

## Annexure "A"

**Schedule 1** to the *Threatened Species Conservation Act 1995* is amended by inserting in Part 1 in alphabetical order under the heading "Plants" and the sub-heading "Orchidaceae" the matter:

Diuris aequalis F. Muell. ex Fitzg.

**Schedule 2** to the *Threatened Species Conservation Act 1995* is amended by omitting the following matter under the heading "Plants" and the sub-heading "Orchidaceae":

\*Diuris aequalis F. Muell. ex Fitzg.

### Notice of Final Determination and Amendment of Schedule 1 to Act

The Scientific Committee established under the *Threatened Species Conservation Act 1995* has, in pursuance of Division 3 of Part 2 of that Act, made a final determination to insert the following ecological community in Part 3 of Schedule 1 to that Act (Endangered ecological communities) and, accordingly, that Schedule is amended as set out in Annexure "A" to this Notice:

Illawarra Subtropical Rainforest in the Sydney Basin Bioregion (as described in the final determination of the Scientific Committee to list the ecological community)

The final determination to insert this ecological community in Part 3 of Schedule 1 has been made because the Scientific Committee is of the opinion that the community is likely to become extinct in nature in New South Wales unless the circumstances and factors threatening its survival cease to operate.

Copies of the final determination may be inspected during business hours at:

The National Parks Centre

102 George St

The Rocks

Sydney

and at Area Offices or Visitor Centres of the National Parks and Wildlife Service.

Signed at Sydney, this 19th day of September 2002.

Dr Chris Dickman

Chairperson

Scientific Committee

p02-175-p01.843 Page 1

Threatened	Spacias	Conservation	Act 1995 N	n 101_	_Final Da	termination
Threatened	obecies	Conservation	ACL 1995 IV	–וטוטו	-rınaı De	etermination

## Annexure "A"

**Schedule 1** to the *Threatened Species Conservation Act 1995* is amended by inserting in Part 3 in alphabetical order the matter:

Illawarra Subtropical Rainforest in the Sydney Basin Bioregion (as described in the final determination of the Scientific Committee to list the ecological community)

### Notice of Final Determination and Amendment of Schedule 1 to Act

The Scientific Committee established under the *Threatened Species Conservation Act 1995* has, in pursuance of Division 3 of Part 2 of that Act, made a final determination to insert the following species of animal in Part 1 of Schedule 1 to that Act (Endangered species) and, accordingly, that Schedule is amended as set out in Annexure "A" to this Notice:

**Animals** 

Vertebrates

Reptiles

Scincidae

Ctenotus pantherinus ocellifer (Peters 1866) Leopard Ctenotus

The final determination to insert this species in Part 1 of Schedule 1 has been made because the Scientific Committee is of the opinion that the species is likely to become extinct in nature in New South Wales unless the circumstances and factors threatening its survival or evolutionary development cease to operate.

Copies of the final determination may be inspected during business hours at:

The National Parks Centre

102 George St

The Rocks

Sydney

and at Area Offices or Visitor Centres of the National Parks and Wildlife Service.

p02-173-p01.843 Page 1

Threatened Species Conservation Act 1995 No 101—Final Determination	

Signed at Sydney, this 19th day of September 2002.

Dr Chris Dickman

Chairperson Scientific Committee

## Annexure "A"

**Schedule 1** to the *Threatened Species Conservation Act 1995* is amended by inserting in Part 1 in alphabetical order under the heading "Animals" and the sub-headings "Vertebrates", "Reptiles" and "Scincidae" the matter:

Ctenotus pantherinus ocellifer (Peters 1866) Leopard Ctenotus

#### Notice of Final Determination and Amendment of Schedule 1 to Act

The Scientific Committee established under the *Threatened Species Conservation Act 1995* has, in pursuance of Division 3 of Part 2 of that Act, made a final determination to insert the following ecological community in Part 3 of Schedule 1 to that Act (Endangered ecological communities) and, accordingly, that Schedule is amended as set out in Annexure "A" to this Notice:

Milton Ulladulla Subtropical Rainforest in the Sydney Basin Bioregion (as described in the final determination of the Scientific Committee to list the ecological community)

The final determination to insert this ecological community in Part 3 of Schedule 1 has been made because the Scientific Committee is of the opinion that the community is likely to become extinct in nature in New South Wales unless the circumstances and factors threatening its survival cease to operate.

Copies of the final determination may be inspected during business hours at:

The National Parks Centre

102 George St

The Rocks

Sydney

and at Area Offices or Visitor Centres of the National Parks and Wildlife Service.

Signed at Sydney, this 27th day of September 2002.

Dr Chris Dickman

Chairperson

Scientific Committee

p02-174-p01.843 Page 1

Threatened Species Conservation Act 1995 No 101—Final Determination
---

## Annexure "A"

**Schedule 1** to the *Threatened Species Conservation Act 1995* is amended by inserting in Part 3 in alphabetical order the matter:

Milton Ulladulla Subtropical Rainforest in the Sydney Basin Bioregion (as described in the final determination of the Scientific Committee to list the ecological community)

#### Notice of Final Determination and Amendment of Schedule 2 to Act

The Scientific Committee established under the *Threatened Species Conservation Act 1995* has, in pursuance of Division 3 of Part 2 of that Act, made a final determination to insert the following species of plant in Schedule 2 to that Act (Vulnerable species) and, accordingly, that Schedule is amended as set out in Annexure "A" to this Notice:

#### **Plants**

Polygonaceae

Muehlenbeckia costata K.L. Wilson and Makinson ms

The final determination to insert this species in Schedule 2 has been made because the Scientific Committee is of the opinion that the species is likely to become endangered unless the circumstances and factors threatening its survival or evolutionary development cease to operate.

Copies of the final determination may be inspected during business hours at:

The National Parks Centre

102 George St

The Rocks

Sydney

and at Area Offices or Visitor Centres of the National Parks and Wildlife Service.

Signed at Sydney, this 19th day of September 2002.

Dr Chris Dickman

Chairperson Scientific Committee

p02-170-p01.843

Threatened S	Species	Conservation	Act	1995 No.	101-	—Final Γ	Determination
THI CALCITCA C			, w.	1000110	101	I II IGI L	

## Annexure "A"

**Schedule 2** to the *Threatened Species Conservation Act 1995* is amended by inserting in alphabetical order under the heading "Plants" and the sub-heading "Polygonaceae" the matter:

Muehlenbeckia costata K.L. Wilson and Makinson ms

#### Notice of Final Determination and Amendment of Schedules 1 and 2 to Act

The Scientific Committee established under the *Threatened Species Conservation Act 1995* has, in pursuance of Division 3 of Part 2 of that Act, made a final determination as follows:

(a) to insert the following species of plant as an endangered species in Part 1 of Schedule 1 to that Act:

#### **Plants**

Pocaceae

Plinthanthesis rodwayi (C.E. Hubb) S.T. Blake

(b) as a consequence, to omit reference to that species of plant as a vulnerable species in Schedule 2,

and, accordingly, those Schedules are amended as set out in Annexure "A" to this Notice.

The final determination to insert this species in Part 1 of Schedule 1 has been made because the Scientific Committee is of the opinion that the species is likely to become extinct in nature in New South Wales unless the circumstances and factors threatening its survival or evolutionary development cease to operate.

Copies of the final determination may be inspected during business hours at:

The National Parks Centre

102 George St

The Rocks

Sydney

and at Area Offices or Visitor Centres of the National Parks and Wildlife Service.

p02-178-p02.843 Page 1

Threatened Species Conservation Act 1995 No 101—Final Determination

Signed at Sydney, this 19th day of September 2002.

Dr Chris Dickman

Chairperson Scientific Committee

## Annexure "A"

**Schedule 1** to the *Threatened Species Conservation Act 1995* is amended by inserting in Part 1 in alphabetical order under the heading "Plants" and the sub-heading "Poaceae" the matter:

Plinthanthesis rodwayi (C.E. Hubb) S.T. Blake

**Schedule 2** to the *Threatened Species Conservation Act 1995* is amended by omitting the following matter under the heading "Plants" and the sub-heading "Poaceae":

\*Plinthanthesis rodwayi (C.E. Hubb) S.T. Blake

## **OFFICIAL NOTICES**

## **Appointments**

#### **EXOTIC DISEASES OF ANIMALS ACT 1991**

Appointment Under Section 66

I, Richard Frederick SHELDRAKE, Director-General of Agriculture, pursuant to section 66 of the Exotic Diseases of Animals Act 1991, hereby:

- REVOKE all previous appointments of Chief Veterinary Officer; and
- 2. APPOINT Bruce Morgan CHRISTIE as Chief Veterinary Officer.

Note: Bruce Morgan Christie, a registered veterinary surgeon is an employee of the Department of Agriculture who currently holds the position of Program Manager (Quality Assurance).

Dated this 28th day of October 2002.

RICHARD FREDERICK SHELDRAKE, Director-General

### LANDLORD AND TENANT (RENTAL BONDS) ACT 1977

Rental Bond Board Appointment of Member

PURSUANT to sub-section 6 (1) (d) of the Landlord and Tenant (Rental Bonds) Act 1977, I hereby appoint Ms Katrina HARRISON as a member of the Rental Bond Board.

The appointment is made for a period commencing on this day and concluding on 30 June 2003.

Dated this 9th day of September 2002.

J. J. AQUILINA, M.P., Minister for Fair Trading

## **NSW Agriculture**

#### STOCK DISEASES ACT 1923

Notification No. 1754 — OJD

Rosedale and Wyoming Quarantine Areas — Temora

I, RICHARD AMERY, M.P., Minister for Agriculture, pursuant to section 10 of the Stock Diseases Act 1923 ('the Act'), declare the land described in the Schedule to be a quarantine area on account of the presence or suspected presence of Johne's disease in sheep, goats and deer (other than fallow deer) ("the stock").

**Note:** It is an offence under section 20C (1) (c) of the Act to move any of the stock or cause or permit any of the stock to be moved out of a quarantine area, unless they are moved in accordance with a permit under section 7 (6) or an order under section 8 (1) (b) or when all of the conditions set out in section 20C (3) are satisfied.

The course of action to be taken by the owner or occupier of the land in the quarantine area or the owner or person in charge of the stock in the quarantine area shall be as ordered by an inspector.

#### **SCHEDULE**

Owner: Raymond Michael KEITH and

Yvonne Marilyn KEITH.

Shire: Temora.
County: Bourke.
Parish: Quandary.

Land: Lots 69, 81 and 82 in DP 750859.

County: Bland.
Parish: Culingerai.

Land: Lots 36, 37 and 53 in DP 750595 and Lot 139

in DP 802584.

Dated this 20th day of October 2002.

RICHARD AMERY, M.P., Minister for Agriculture

#### **EXOTIC DISEASES OF ANIMALS ACT 1991**

#### **ORDER**

Declaration of Exotic Diseases for the Purposes of the Exotic Diseases of Animals Act 1991

- I, RICHARD AMERY, M.P., Minister for Agriculture, pursuant to section 3 of the Exotic Diseases of Animals Act 1991, revoke:
  - (a) the Order published in the *Government Gazette* No. 11 of 24 January 1997, at page 199, declaring *bat lyssavirus infection* to be an exotic diseases for the purposes of the Act;
  - (b) the Order published in the *Government Gazette* No. 91 of 15 August 1997, at page 6338, declaring *paramyxoviridae infection* of pigs to be an exotic disease for the purpose of the Act; and

(c) the Order published in the Government Gazette No. 196 of 21 December 2001, at pages 10673-10674, declaring exotic diseases for the purposes of the Act.

**Note:** The list of exotic diseases declared for the purposes of the Exotic Diseases of Animals Act 1991, is published in the *Government Gazette* No. 119 of 19 July 2002, at page 5475

Dated this 20th day of October 2002.

RICHARD AMERY, M.P., Minister for Agriculture

### PLANT DISEASES ACT 1924

#### PROCLAMATION P129

PROCLAMATION to regulate the importation, introduction and bringing into New South Wales of lupin plant material, used agricultural equipment and used packaging on account of the disease Lupin Anthracnose.

Her Excellency Professor MARIE BASHIR AC, Governor

- I, Professor MARIE BASHIR AC, Governor of the State of New South Wales, with the advice of the Executive Council, and pursuant to section 4 (1) of the Plant Diseases Act 1924:
- A. revoke Proclamation P93 published in *Government Gazette* No. 39 of 24 March 2000, at pages 2313-2314, and any Proclamation revived as a result of that revocation; and
- B. regulate in the manner set out in this proclamation the importation, introduction or bringing into New South Wales of the following **regulated items**:
  - lupin plant material;
  - · used agricultural equipment; and
  - · used packaging

as the regulated items are in my opinion likely to introduce the disease Lupin Anthracnose *Colletotrichum* gloeosporioides into New South Wales.

A regulated item may only be imported, introduced or brought into New South Wales if **either** condition 1 or condition 2 is complied with.

#### **Conditions**

 The regulated item is labelled or otherwise clearly identified with the name of the town nearest to the locality where the plants from which the lupin plant material was derived were grown or the used agricultural equipment or used packaging were last used, as the case may be;

and

the Chief, Division of Plant Industries of the New South Wales Department of Agriculture has previously been provided with a current Area Freedom Certificate, issued by or under the authority of the Department responsible for agriculture for the area (the **originating area**) where the plants from which the lupin plant material was derived were grown or the used agricultural equipment or used

packaging were last used, as the case may be, which certifies that the originating area is free of the disease Lupin Anthracnose *Colletotrichum gloeosporioides*.

2. The Chief, Division of Plant Industries has previously given his written approval and all conditions subject to which the approval was given are complied with.

#### **Definitions**

In this Proclamation:

Lupin plant material means plant or plant product of Lupinus species;

*Used agricultural equipment* means agricultural equipment that has been used in the harvesting or processing of Lupin plant material; and

*Used packaging* means any packaging in which Lupin plant material has been contained.

#### Notes.

- A person seeking the approval of the Chief, Division of Plant Industries must make written application on the form approved by the Chief for this purpose. Incomplete applications are likely to result in refusal of approval.
- It is an offence under section 26 of the Act to contravene a provision of this Proclamation. Maximum penalty \$11,000.
- P129 is the New South Wales Department of Agriculture's reference.
- For further information, contact the New South Wales Department of Agriculture on (02) 6391 3576.

Signed and sealed at Sydney this 23rd day of October 2002.

By Her Excellency's Command,

RICHARD AMERY, M.P., Minister for Agriculture

GOD SAVE THE QUEEN!

#### STOCK DISEASES ACT 1923

Notification No. 1734 — OJD

Wattle Park (Gilmandyke Stud) Quarantine Area — Triangle Flat

I, RICHARD AMERY, M.P., Minister for Agriculture, pursuant to section 10 of the Stock Diseases Act 1923 ('the Act'), declare the land described in the Schedule to be a quarantine area on account of the presence or suspected presence of Johne's disease in sheep, goats, and deer (other than fallow deer) ("the stock").

**Note:** It is an offence under section 20C (1) (c) of the Act to move any of the stock or cause or permit any of the stock to be moved out of a quarantine area, unless they are moved in accordance with a permit under section 7 (6) or an order under section 8 (1) (b) or when all of the conditions set out in section 20C (3) are satisfied.

The course of action to be taken by the owner or occupier of the land in the quarantine area or the owner or person in charge of the stock in the quarantine area shall be as ordered by an inspector.

#### **SCHEDULE**

Owner: E. G. BATEMAN.

Shire: Evans.

County: Georgianna.
Parish: Gilmandyke.

Land: Lots 4, 5, 8, 9, 10, 11, 12, 23, 55, 56, 66, 67, 80,

81, 85, 86, and 174 in DP 753029.

Parish: Mount Lawson.

Land: Lots 6 and 7 in DP 753029, Crown Lease

04/25 and 35435, Road Permit 13/12, 20/8 and

38/6 Land District Bathurst.

Dated this 20th day of October 2002.

RICHARD AMERY, M.P., Minister for Agriculture

#### STOCK DISEASES ACT 1923

Notification No. 1747 — OJD

"Wyworrie Trust" Quarantine Area — Numbla Vale

I, RICHARD AMERY, M.P., Minister for Agriculture, pursuant to section 10 of the Stock Diseases Act 1923 ('the Act'), declare the land described in the Schedule to be a quarantine area on account of the presence or suspected presence of Johne's disease in sheep, goats, and deer (other than fallow deer) ("the stock").

**Note:** It is an offence under section 20C (1) (c) of the Act to move any of the stock or cause or permit any of the stock to be moved out of a quarantine area, unless they are moved in accordance with a permit under section 7 (6) or an order under section 8 (1) (b) or when all of the conditions set out in section 20C (3) are satisfied.

The course of action to be taken by the owner or occupier of the land in the quarantine area or the owner or person in charge of the stock in the quarantine area shall be as ordered by an inspector.

#### **SCHEDULE**

Owner: Daniel Raymond WILSON and Jodie Marie

WILSON and Marilyn WILSON.

Shire: Snowy River.
County: Wallace.

Parish: Coonhoonbula.

Land: Lot 2 in DP 794303 and Lot A in DP 421050.

Dated this 20th day of October 2002.

RICHARD AMERY, M.P., Minister for Agriculture

#### STOCK DISEASES ACT 1923

Notification No. 1753 — OJD

Roselawn Quarantine Area — Temora

I, RICHARD AMERY, M.P., Minister for Agriculture, pursuant to section 10 of the Stock Diseases Act 1923 ('the Act'), declare the land described in the Schedule to be a quarantine area on account of the presence or suspected presence of Johne's disease in sheep, goats, and deer (other than fallow deer) ("the stock").

**Note:** It is an offence under section 20C (1) (c) of the Act to move any of the stock or cause or permit any of the stock to be moved out of a quarantine area, unless they are moved in accordance with a permit under section 7 (6) or an order under section 8 (1) (b) or when all of the conditions set out in section 20C (3) are satisfied.

The course of action to be taken by the owner or occupier of the land in the quarantine area or the owner or person in charge of the stock in the quarantine area shall be as ordered by an inspector.

#### **SCHEDULE**

Owner: Ronald Arthur NEALON.

Shire: Weddin.
County: Monteagle.
Parish: Brundah.

Land: Lots 1143, 1145, 1146 and 1147 in DP 754578,

Lot 6 in DP 112286, Lot 2 in DP 811453.

Dated this 20th day of October 2002.

RICHARD AMERY, M.P., Minister for Agriculture

## **NSW Fisheries**

F90/907B

#### FISHERIES MANAGEMENT ACT 1994

Section 8 Notification Seasonal Fishing Closure — Murray Cod

I, EDWARD OBEID, prohibit the taking of Murray Cod (*Maccullochella peeli*), by all methods of fishing from all freshwater as defined in the Fisheries Management Act 1994, during the months of September, October and November, inclusive.

This prohibition will be effective from 7 November 2002 to 6 November 2007, inclusive.

The Hon. EDWARD OBEID, OAM, M.L.C., Minister for Mineral Resources and Minister for Fisheries

F97/268

#### FISHERIES MANAGEMENT ACT 1994

Section 8 Notification Fishing Closure — Woody Bay

I, EDWARD OBEID, prohibit the taking of fish by means of a fish trap or lobster trap as prescribed by the Fisheries Management (General) Regulation 2002, from the waters described in the Schedule below.

This closure is effective from the date of gazettal for a period of five years.

The Hon. EDWARD OBEID, OAM, M.L.C., Minister for Mineral Resources and Minister for Fisheries

### **SCHEDULE**

All waters of Woody Bay enclosed by a line drawn from the broad arrow mark engraved in the rock at the north easterly end of the Woody Head camping ground, then in a northerly direction for approximately 300 metres to the broad arrow mark engraved in the rock labelled FD near Seagull Hole, then in a south westerly direction to the Waterways Authority navigation buoy, then in a south westerly direction to the post marked "NSWF" on the foreshore, then along mean high water mark to the point of commencement.

#### FISHERIES MANAGEMENT ACT 1994

## FISHERIES MANAGEMENT (AQUACULTURE) REGULATION 1995

Clause 33(3) — Notice of Granting of Class 1 Aquaculture Lease

THE Minister has granted the following Class One aquaculture lease:

AL02/009 within the estuary of Nelson Lagoon having an area of 1.7472 hectares to Gary Rodely and Peter Holdsworth of Tathra, NSW, for a term of 15 years expiring on 6 September 2017.

AL02/010 within the estuary of Nelson Lagoon having an area of 0.5039 hectares to Gary Rodely and Peter Holdsworth of Tathra, NSW, for a term of 15 years expiring on 6 September 2017.

AL02/011 within the estuary of Nelson Lagoon having an area of 0.3681 hectares to Gary Rodely and Peter Holdsworth of Tathra, NSW, for a term of 15 years expiring on 6 September 2017.

AL02/012 within the estuary of Nelson Lagoon having an area of 0.3106 hectares to Gary Rodely and Peter Holdsworth of Tathra, NSW, for a term of 15 years expiring on 6 September 2017.

Clause 35 (4) — Notice of Aquaculture Lease Renewal

THE Minister has renewed the following class 1 Aquaculture Lease:

OL71/383 within the estuary of the Macleay River having an area of 0.2529 hectares to Rueben Phillip Sutherland and Susan Margaret Sutherland of South West Rocks, NSW, for a term of 15 years expiring on 12 June 2017.

OL57/132 within the estuary of the Clyde River having an area of 0.1569 hectares to Graham Richard Ralston of Batemans Bay, NSW, for a term of 15 years expiring on 17 December 2017.

Clause 44A — Notice of Aquaculture Lease Subdivision

THE Minister has subdivided the following aquaculture leases:

OL63/007 within the estuary of Brisbane Waters having an area of 6.3539 hectares into e leases referred to as AL02/022 = 3.5261 hectares, AL02/023 = 0.8085 hectares and AL02/024 = 2.0134 hectares to Ross Ibbett and Joyce Ibbett of Empire Bay, NSW. The subdivided leases will expire on 10 August 2010.

The Hon. EDWARD OBEID, OAM, M.L.C., Minister for Mineral Resources and Minister for Fisheries

#### FISHERIES MANAGEMENT ACT 1994

Notification Under Section 8 — Fishing Closure Ocean Hauling Fishery

I, EDWARD OBEID, prohibit all fishers operating in the ocean hauling fishery (as described in Clause 9 of Schedule 1 to the Fisheries Management Act 1994), from taking garfish for sale as described in Schedule 1, from using general purpose hauling nets over seagrass as described in Schedule 2 and from ocean hauling in waters described in Schedule 3.

This notification is effective from 1 November 2002 to 31 December 2002, inclusive.

The Hon. EDWARD OBEID, OAM, M.L.C., Minister for Mineral Resources and Minister for Fisheries

**Note:** This notification is in addition to existing restrictions on fishing activities pursuant to the Fisheries Management Act 1994 and the Marine Parks Act 1997, including restrictions in regulations and instruments made under these Acts. For example, the s 8 closure notification published in *Government Gazette* No. 48 on 22 February 2002, relating to hauling on ocean beaches still applies.

#### SCHEDULE 1

#### The Taking of Garfish

It is prohibited to take garfish from midnight Friday to midnight Sunday in each week and on all public holidays.

It is prohibited to take garfish in all waters except those within a single region specified on the fisher's licence where they are permitted to haul to a beach.

This condition has effect despite the effect of Clause 262 of the Fisheries Management (General) Regulation 2002 and any endorsement on a fisher's licence indicating they can access more than one region while taking garfish from a boat.

#### SCHEDULE 2

### Hauling over Beds of Strapweed Seagrass

It is prohibited to take fish by means of the hauling net (general purpose) over strapweed seagrass (*Posidonia australis*).

#### SCHEDULE 3

### Hauling Adjacent to Ocean Beaches

It is prohibited to use a pilchard, anchovy and bait net, garfish net (bullringing) and garfish net (hauling) in the waters within 200 metres of the mean low water mark of the areas described in the Table below. An exception to this prohibition is that the nets can be used from a boat adjacent to headlands.

It is prohibited to use a hauling net (general purpose) in all State waters adjacent to the areas (that is, extending to the State border 3 nautical miles from shore) described in the Table below.

#### **TABLE**

**Region 1 – Upper North Coast** (the waters between the border of New South Wales and Queensland, and the parallel 29°15' south latitude)

Bogangar Beach	The whole of the waters adjacent to the beach from Norries Head generally northwest along the length of the beach for a distance of 400m (identified by a group of unnamed rocks).
Crabbes Creek Beach (also known as Golden Beach)	The whole of the waters adjacent to the beach from the intersection of the beach and an extension of Gloria Street, generally south along the beach for a distance of approximately 2.67 km to that part of the beach adjacent to the northern end of North Head Road.
Brunswick River	The whole of the waters adjacent to the shoreline on both sides of the mouth of the Brunswick River for a distance of 1,000m, as indicated by the sign posts on the breakwall.
Watego's Beach to Little Watego's Beach	The whole of the waters adjacent to the shoreline between Fisherman's Lookout and Cape Byron.

Broken Head	The whole of the waters adjacent to the shoreline between Cocked Hat Rock and Jews Point, including Kings Beach, Brays Beach and Whites Beach.
Seven Mile Beach to Boulder Beach	The whole of the waters adjacent to the shoreline between the intersection of Seven Mile Beach and an extension of Rutherford St (indicated by the Lennox Head boat channel) and Whites Head. The closed area does not include the boat channel.
Shelly Beach	The whole of the waters adjacent to the shoreline between Black Head and Ballina Head
Airforce Beach	The whole of the waters adjacent to the shoreline from the northern Evans River breakwall generally north for a distance of 400m (indicated by the 4WD access track onto the beach).

Region 2 – Clarence (the waters between the parallel 29°15' south latitude and the parallel 29°45' south latitude)

Woody Bay	The whole of the waters adjacent to the shoreline between the northeastern most extremity of Woody Head and the post marked "NSWF" on the foreshore (near the western end of the Woody Head camping ground) approximately 300m along the shoreline.
Turners Beach	The whole of the waters adjacent to the shoreline between the southern breakwall of the Clarence River and Clarence Head.
Yamba Beach	The whole of the waters adjacent to the shoreline between Clarence Head and the rock pool in the rock outcrop north of Convent Beach.
Angourie Bay south to Rocky Point (Lake Arragan entrance)	The whole of the waters adjacent to the shoreline between Angourie Point and Rocky Point (directly north of Red Cliff Beach) including Angourie Bay, Little Shelley Beach, Shelley Beach and Plumbago Beach.

**Region 3 – North Coast** (the waters between the parallel 29°45' south latitude and the parallel 31°44' south latitude)

Park Beach	The whole of the waters adjacent to the shoreline between Macauleys Headland and Coffs Creek.	
Hungry Head	The whole of the waters adjacent to the shoreline from the southern training wall of the Bellingen River for a distance 1km travelling generally south along the shoreline.	
Nambucca North Head	The whole of the waters adjacent to the shoreline between the northern end of Beilbys Beach and the southern end of Shelly Beach (Cliffy Point).	
Forster Beach	The whole of the waters adjacent to the shoreline from the southern side of the mouth of the Nambucca River for a distance of 1km travelling generally south westerly along the shoreline.	
Middle Beach and Grassy Beach	The whole of the waters adjacent to the shoreline between Scotts Head and Grassy Head.	
Smoky Cape	The whole of the waters adjacent to the shoreline between the northwestern most extremity of Laggers Point, following the shoreline to a point on South Smoky Beach 3km generally southwest from Smoky Cape (that is, adjacent to Black Rocks). The area includes Little Bay, Gap Beach and North Smoky Beach.	
Hat Head	The whole of the waters adjacent to the shoreline from the northern most extremity of Korogoro Point, following the shoreline to a point on Killick Beach 3km generally southwest of the Jew Bite. The area includes Gap Beach, O'Connors Beach and Third Beach.	
Crescent Head	The whole of the waters adjacent to the shoreline from Little Nobby at the southern end of Killick Beach for a distance along that beach of 1km.	
North Shore Beach	The whole of the waters adjacent to the shoreline between the eastern most extremity of Point Plomer to a point on North Shore Beach 3.5km generally north of the wall travelling along the beach at Pelican Point.	
Port Macquarie to Middle Rock Point	The whole of the waters adjacent to the shoreline between the southern wall of the entrance to the Hastings River and Middle Rock Point (south of Lighthouse Beach). The area includes Town Beach, Oxleys Beach, Rocky Beach, Flynns Beach, Nobbys Beach, Shelly Beach, Miners Beach and Lighthouse Beach.	

Grants Beach	The whole of the waters adjacent to the shoreline between the northern wall of Camden
	Haven Inlet and a point on Grants Beach 1km along the beach.

#### **Note: Solitary Islands Marine Park**

In addition to the prohibitions above, there are several beaches (or parts of beaches) within the Solitary Islands Marine Park where hauling is prohibited. The only beaches within the Marine Park where hauling is permitted are Arrawarra Beach, Park Beach (the area of south of Coffs Creek), Sandy Beach, Station Creek Beach (south of the access track to Station Creek Beach from Station Creek Road, approximately 1.8km from the southern end of the beach) and Woolgoolga Front Beach. Ocean hauling on these beaches is prohibited at night, on weekends and public holidays. Refer to Schedule 1 of the Marine Parks Regulation 1999.

**Region 4 – Central** (the waters between the parallel 31°44' south latitude and the parallel 33°25' south latitude)

Crowdy Head to Wallabi Point	The whole of the waters adjacent to the shoreline between the south western most point of Crowdy Head and Wallabi Point. The area includes the entrance to the Manning River and Old Bar Beach.
Shelly Beach	The whole of the waters adjacent to the shoreline of Shelly Beach (north of Red Head and Black Head Bay).
Wallis Lake entrance to Seven Mile Beach	The whole of the waters adjacent to the shoreline between the Wallis Lake entrance and the northern end of Seven Mile Beach. The area includes Forster Beach, Pebbly Beach, One Mile Beach, Burgess Beach, Lobster Pot Beach and McBrides Beach.
Boomerang Beach	The whole of the waters adjacent to the shoreline between Pimply Rock and Boomerang Point.
Blueys Beach	The whole of the waters adjacent to the shoreline between Boomerang Point and Blueys Point.
Treachery Beach	The whole of the waters adjacent to the shoreline between Treachery Head and Yagon Gibber Headland.
Bennetts Beach	The whole of the waters adjacent to the shoreline for 500m on either side of Bennetts Beach Surf Club.
Fingal Beach	The whole of the waters adjacent to the shoreline between Fingal Beach Surf Club and a point 1km generally northeast along the beach.
Stockton Beach	The whole of the waters adjacent to the shoreline between the sewerage treatment works and a point 500m north of the Signa shipwreck (a distance of approximately 6.5 km).
Nobbys Head to Nine Mile Beach.	The whole of the waters adjacent to the shoreline between the southern breakwall at Nobbys Head and the Waste Water Treatment Works at Belmont on Nine Mile Beach. The area includes Nobbys Beach, Newcastle Beach, Bar Beach, Dixon Park Beach, Merewether Beach, Dudley Beach, Redhead Beach and approximately 5km of Nine Mile Beach.
Deep Cave Bay	The whole of the waters adjacent to the shoreline between the northern end of Moonee Beach and Flat Rocks Point.
Frazer Beach	The whole of the waters adjacent to the shoreline between the eastern most point of Snapper Point and the eastern most point of Wybung Head. The area includes Bongon Beach, Frazer Beach, Gravelly Beach and Deadmans Beach.
Pebbley Beach	The whole of the waters adjacent to the shoreline between the eastern most point of Norah Head and the northern most point of Soliders Point.

Region 6 – Upper South Coast (the waters between the parallel 34°20' south latitude and the parallel 35°25' south latitude)

Coalcliff Beach	The whole of the waters adjacent to the beach (known as Coalcliff Beach) north of Coalcliff Harbour.
Scarborough Beach to Wombarra Beach	The whole of the waters adjacent to the shoreline between the rocks at the northern end of Scarborough Beach to the pool at the southern end of Wombarra Beach, including Noony's Gulf.

Austinmer Beach	The whole of the waters adjacent to the shoreline between the southeastern most extremity of Bell's Point to the pool at the southern end of Austinmer Beach.
Boyds Beach	The whole of the waters adjacent to the shoreline between the southern most extremity of Minnamurra Point and the northwestern most extremity end of Cathedral Rocks.
Culburra Beach	The whole of the waters adjacent to the shoreline between the southern end of Greenwell Point and the southeastern end of Culburra Beach, including Tilbury Cove.
Cudmirrah Beach to Monument Beach	The whole of the waters adjacent to the shoreline between the northern end of Cudmirrah Beach and the northern end of Monument Beach.

#### Note: Jervis Bay Marine Park

In addition to the prohibitions above, restrictions apply to ocean hauling within Jervis Bay Marine Park. Refer to Schedule 1 of the Marine Parks Regulation 1999. Ocean hauling within the Marine Park is prohibited at night, on weekends and public holidays.

**Region 7 – Lower South Coast** (the waters between the parallel 35°25' south latitude and the New South Wales and Victoria border)

Pebbly Beach	The whole of the waters adjacent to Pebbly Beach in Murramarang National Park.
Wimbie Beach to Rosedale Beach	The whole of the waters adjacent to the shoreline between the southern extremity of Wimbie Beach and the northern extremity of Rosedale Beach. The area includes Circuit Beach, Lilli Pilli Beach, Mosquito Bay, Garden Bay, Malua Bay, Pretty Point Bay and McKenzies Beach.
Bengello Beach	The whole of the waters adjacent to the shoreline between the Moruya River breakwall and a point 500m generally northeast along Bengello Beach.
Tarandore Point to Tuross Head	The whole of the waters adjacent to the shoreline between Tarandore Point and Tuross Head, including One Tree Beach.
Brou Beach (also known as Wilson Hall Beach)	For 300m on both sides of the first set of rocks south of the Lake Brou opening.
Mummaga Head to Glasshouse Rocks.	The whole of the waters adjacent to the shoreline between the northeastern most extremity of Mummaga Head (Dalmeny) and Glasshouse Rocks (south of Narooma Beach). The exception to this closure is the waters adjacent to the shoreline of Kianga Beach, between 1 May to 30 June each year. The area includes Joshs Beach, Yabbara Beach, Duesburys Beach, Kianga Beach (except as noted above), Carters Beach, Bar Beach and Narooma Beach.
Corunna Point to Boat Harbour Point	The whole of the waters adjacent to the shoreline between the southeastern most extremity of Corunna Point and the southeastern most extremity of Boat Harbour Point, including Mystery Bay.
Blue Point to Breakaway Beach	The whole of the waters adjacent to the shoreline between the northeastern most extremity of Blue Point and the southern end of Breakaway Beach. The area includes Jack Common Beach and Beares Beach.
Armonas Bay Beach to Murrah Head	The whole of the waters adjacent to the shoreline between the northern extremity of Armonas Bay and the southeastern extremity of Murrah Head
Goalen Head to Bunga Head	The whole of the waters adjacent to the shoreline between the eastern extremity of Goalen Head and the eastern extremity of Bunga Head, including Bunga Beach.
Bengunnu Point to Picnic Beach	The whole of the waters adjacent to the shoreline between the eastern extremity of Bengunnu Point and the northern end of Picnic Beach.
Merimbula Beach	The whole of the waters adjacent to the shoreline between the northern extremity of Merimbula Beach and a point 500m south along that beach.

## **Department of Land and Water Conservation**

#### **Land Conservation**

#### **DUBBO OFFICE**

Department of Land and Water Conservation 142 Brisbane Street (PO Box 865), Dubbo, NSW 2830 Phone: (02) 6841 5200 Fax: (02) 6841 5231

#### NOTIFICATION OF CLOSING OF ROADS

IN pursuance of the provisions of the Roads Act 1993, the roads hereunder specified are closed and the lands comprised therein are freed and discharged from any rights of the public or any other person to the same as highways.

JOHN AQUILINA, M.P., Minister for Land and Water Conservation and Minister for Fair Trading

#### Description

Land District of Dubbo; Local Government Area of Dubbo.

Lots 1 - 10, DP 1036797, Parishes of Coolbaggie and Wirrigai, County of Ewenmar and Lots 301 – 306, DP 1043040, Parish of Coolbaggie, County of Ewenmar (not being land under the Real Property Act).

File No.: DB98 H 72.

Note: On closing, the titles for Lots 1 – 10, DP 1036797 and Lots 301-306, DP 1043040, shall remain vested in the State of New South Wales as Crown Land.

#### **GOULBURN OFFICE**

#### Department of Land and Water Conservation 159 Auburn Street (PO Box 748), Goulburn, NSW 2580 Phono: (02) 4828 6725 Fax: (02) 4828 6730

Phone: (02) 4828 6725 Fax: (02) 4828 6730

**ROADS ACT 1993** 

**ERRATUM** 

**ORDER** 

**ORDER** 

Transfer of Crown Road to a Council

Correction of Defective Instrument

IN pursuance of the provisions of section 151 of the Act, the Crown road specified in Schedule 1 is transferred to the roads authority specified in Schedule 2 hereunder as from the date of publication of this notice and as from that date the road specified in Schedule 1 ceases to be a Crown road.

JOHN AQUILINA, M.P.,
Minister for Land and Water Conservation

IN pursuance of the provisions of the Roads Act 1993, section 257, the Instrument contained within *Government Gazette* No. 189, dated 25 October 2002, Folio 9166, under the heading "ROADS ACT 1993, ORDER, Transfer of Crown Road to a Council" the description is hereby amended. At the end of the description the words "east of Lot 68, DP 750013" is deleted and replaced with "Lot 6, DP 76748".

#### SCHEDULE 1

Parish—Jerrara; County — King; Land District — Crookwell; Shire — Crookwell.

Description: Crown road shown as Lot 1, DP 1042208.

SCHEDULE2

Roads Authority: The Council of the Shire of Crookwell. Council's Reference: TMCC:EH:3989 (Solicitors

Reference).

File No.: GB02 H 296:jk.

#### **GRAFTON OFFICE**

### **Department of Land and Water Conservation** 76 Victoria Street (Locked Bag 10), Grafton, NSW 2460

Phone: (02) 6640 2000 Fax: (02) 6640 2035

#### NOTIFICATION OF CLOSING OF PUBLIC ROADS

IN pursuance of the provisions of the Roads Act 1993, the roads hereunder described are closed and the lands comprised therein cease to be public roads and the rights of passage and access that previously existed in relation to the roads are extinguished.

> JOHN AQUILINA, M.P., Minister for Land and Water Conservation

#### Descriptions

Land District — Lismore; Shire — Byron.

Road Closed: Lot 1, DP 1045943, at Bangalow, Parish Byron, County Rous.

File No.: GF01 H 451.

Note: On closing, the land within Lot 1 remains vested in the State of New South Wales as Crown Land.

> Land District — Murwillumbah; Shire — Byron.

Road Closed: Lots 1 and 2, DP 1045498, at Mullumbimby, Parish Byron, County Rous.

File Nos: GF00 H 195 and GF01 H 201.

Note: On closing, the land within Lots 1 and 2 remain vested in the State of New South Wales as Crown Land.

#### ADDITION TO RESERVED CROWN LAND

PURSUANT to section 88 of the Crown Lands Act 1989, the Crown Land specified in Column 1 of the Schedule hereunder is added to the reserved land specified opposite thereto in Column 2 of the Schedule.

> JOHN AQUILINA, M.P., Minister for Land and Water Conservation

#### **SCHEDULE**

#### COLUMN 1

Land District: Grafton. Local Government Area: Maclean Shire Council. Locality: Maclean. Lot 274, DP 751388, Parish Taloumbi, County Clarence: Lot 7025, DP 1035703, Parish Taloumbi, County Clarence. Area: 277 square metres. File No.: GF99 R 50.

#### **COLUMN 2**

Reserve No.: 35921. Public Purpose: Public recreation. Notified: 13 June 1903. Lot 364, DP 751388, Parish Taloumbi, County Clarence; Lot 365, DP 751388, Parish Taloumbi, County Clarence: Lot 7022, DP 751388# Parish Taloumbi, County Clarence. New Area: 2737 square metres.

Disclaimer: Please note that the above Lot numbers marked # are for Departmental use only.

#### RESERVATION OF CROWN LAND

PURSUANT to section 87 of the Crown Lands Act 1989, the Crown Land specified in Column 1 of the Schedule hereunder is reserved as specified opposite thereto in Column 2 of the Schedule.

> JOHN AQUILINA, M.P., Minister for Land and Water Conservation

#### **SCHEDULE**

#### COLUMN 1

Land District: Grafton. Local Government Area: Coffs Harbour City

Council. Locality: Woolgoolga. Lot 117, DP 752853, Parish Woolgoolga, County Fitzroy. Area: 1009 square metres. File No.: GF01 R 35.

#### COLUMN 2

Reserve No.: 1003014. Public Purpose: Community purposes.

Note: Reserve 87659 for Girl Guides, notified 6 February 1970, is hereby revoked by this notification.

#### ESTABLISHMENT OF A RESERVE TRUSTS AND APPOINTMENT OF CORPORATION TO MANAGE RESERVE TRUSTS

- 1. PURSUANT to section 92 (1) of the Crown Lands Act 1989, the reserve trust specified in Column 2 of the Schedule is established under the name stated in that column and is appointed as trustee of the reserve specified in Column 1 of the Schedule.
- 2. PURSUANT to section 95 of the Crown Lands Act 1989, the corporation specified in Column 3 of the Schedule is appointed to manage the affairs of the reserve trust specified in Column 2.

JOHN AQUILINA, M.P., Minister for Land and Water Conservation

#### **SCHEDULE**

Citizens Centre

Reserve Trust.

#### COLUMN 1 COLUMN 2

Reserve No. 1003014 at Woolgoolga, for the public purpose of community

purposes, notified in the Government Gazette of today. File No.: GF02 R 77.

COLUMN 3 Woolgoolga Senior Coffs Harbour City Council.

#### **GRIFFITH OFFICE**

## Department of Land and Water Conservation 2nd Floor, Griffith City Plaza,

120–130 Banna Avenue (PO Box 1030), Griffith NSW 2680 Phone: (02) 6962 7522 Fax: (02) 6962 5670

#### **ERRATUM**

IN the notice appearing in the *Government Gazette* of 20 September 2002, Folio 8223, under the heading "RESERVATION OF CROWN LAND" the file number GH02R70 in Column 1 of the Schedule is hereby amended to GH02R13.

JOHN ACQUILINA, M.P., Minister for Land and Water Conservation

#### SYDNEY METROPOLITAN OFFICE

Department of Land and Water Conservation Level 12, Macquarie Tower, 10 Valentine Avenue, Parramatta, NSW 2150 PO Box 3935, Parramatta, NSW 2124

Phone: (02) 9895 7657 Fax: (02) 9895 6227

#### NOTIFICATION OF CLOSING OF ROAD

IN pursuance of the provisions of the Roads Act 1993, the road hereunder specified is closed and the road ceases to be public road and the rights of passage and access that previously existed in relation to the road are extinguished.

JOHN AQUILINA, M.P., Minister for Land and Water Conservation Description

Land District — Metropolitan; L.G.A. — Pittwater.

Lot 100, DP 1033864 at Newport, Parish Narrabeen, County Cumberland (being land in CT Vol. 3753, Folio 12).

File No.: MN00 H 309.

Note: On closing, title for the land in Lot 100 remains vested in Pittwater Council as operational land.

#### **TAMWORTH OFFICE**

Department of Land and Water Conservation 25-27 Fitzroy Street (PO Box 535), Tamworth, NSW 2340 Phone: (02) 6764 5100 Fax: (02) 6766 3805

#### **ROADS ACT 1993**

**ORDER** 

Transfer of Crown Road to a Council

IN pursuance of the provisions of section 151, Roads Act 1993, the Crown road specified in Schedule 1 is transferred to the roads authority specified in Schedule 2 hereunder as from the date of publication of this notice and as from that date the road specified in Schedule 1 ceases to be a Crown road.

JOHN AQUILINA, M.P., Minister for Land and Water Conservation

#### SCHEDULE 1

Land District — Quirindi; Local Government Area — Murrurundi; Parishes — Temi and Murrurundi; Counties — Buckland and Brisbane.

Part Crown public road north western corner of Reserve 23977 (Ardglen Common), Parish of Temi and County of Buckland and part Crown public road west of Reserve 600027 (Murrurundi Common), Parish of Murrurundi and County of Brisbane.

#### SCHEDULE2

Roads Authority: Murrurundi Shire Council.

File No.: TH02 H 191.

Council's Reference: R3-2/534.

#### **Water Conservation**

#### WATER ACT 1912

AN application under Part 2 of the Water Act 1912, being within a proclaimed (declared) local area under section 5 (4) of the Act.

An application for a licence under section 10 of Part 2 of the Water Act 1912, has been received as follows:

Murrumbidgee River Valley

John Ellis SHIPPEN for two pumps on the Billabong Creek on Crown Land south of Lot 20, DP 756549, Parish of Landale, County of Wakool, for water supply for stock and domestic purposes and irrigation (replacement licence due to additional pump — no increase in entitlement) (Reference: 57SL80035) (GA2:477251).

Any enquiries regarding the above should be directed to the undersigned (telephone: [03] 5881 9200).

Written objections to the application specifying the grounds thereof may be made by any statutory authority or a local occupier within the proclaimed area and must be lodged at the Department's Office at Deniliquin within twenty-eight (28) days of the date of this publication.

L. J. HOLDEN, A/Senior Natural Resource Officer, Murray Region.

Department of Land and Water Conservation, PO Box 205, Deniliquin, NSW 2710.

#### WATER ACT 1912

APPLICATION for a licence under Part 2 of the Water Act 1912 being within a Proclaimed (declared) local area under section 5 (4) of the Act.

An Application for a licence under section 10 of Part 2 of the Water Act has been received as follows:

Lachlan River Valley

Natalie Ann and Geoffrey Earl BARBY for a pump on the Lachlan River on Lot 33/704734, Parish of Kalinga, County of Cunningham for irrigation of 16.5 hectares (lucerne, silage and crops) (new licence – allocation obtained by way of permanent transfer scheme.) (GA2:512463) (Ref: 70SL090866).

Written Objections specifying grounds thereof, may be made by any statutory authority or local occupier within the proclaimed local area whose interests may be effected must be lodged with the Department within 28 days of the date of this publication as prescribed by the Act.

VIV RUSSELL, Resource Access Manager Central West Region

Department of Land and Water Conservation PO Box 136, FORBES NSW 2871

#### WATER ACT 1912

 $Notice\ Under\ Section\ 22B - Pumping\ Restrictions$ 

Bilambil Creek and its Tributaries

THE Department of Land and Water Conservation pursuant to section 22B of the Water Act 1912, is satisfied that the quantity of water available in Bilambil Creek and its tributaries is insufficient to meet all requirements and hereby gives notice to all holders of permits, authorities and licences under Part 2 of the Act that from Saturday, 26 October 2002 and until further notice, the right to pump water from Bilambil Creek and its tributaries is RESTRICTED to a maximum of six hours in any twenty four hour period between the hours of 4.00 p.m. to 10.00 a.m.

This restriction excludes water supply for town water supply, stock, domestic and farming (fruit washing and dairy washdown) purposes.

Any person who contravenes the restrictions imposed by this notice is guilty of an offence and is liable on conviction to a penalty not exceeding:

- a) where the offence was committed by a Corporation
   200 penalty units.
- b) where the offence was committed by any other person
   100 penalty units.

One penalty unit = \$110.00.

Dated this 26th day of October 2002.

G. LOLLBACK, Resource Access Manager, North Coast Region, Grafton.

GA2:464867.

#### **WATER ACT 1912**

Notice Under Section 22B — Pumping Suspensions

Clarence River above the Mann River Junction at Carnham including Timbarra River, Bookookoorara Creek, Maryland River, Boonoo Boonoo River and their Tributaries

THE Department of Land and Water Conservation pursuant to section 22B of the Water Act 1912, is satisfied that the quantity of water available in Clarence River above the Mann River Junction at Carnham including Timbarra River, Bookookoorara Creek, Maryland River, Boonoo Boonoo River and their tributaries is insufficient to meet all requirements and hereby gives notice to all holders of permits, authorities and licences under Part 2 of the Act that from Saturday, 26 October 2002 and until further notice, the right to pump water is SUSPENDED.

This suspension excludes water supply for town water supply, stock, domestic and farming (fruit washing and dairy washdown) purposes.

Any person who contravenes the restrictions imposed by this notice is guilty of an offence and is liable on conviction to a penalty not exceeding:

- a) where the offence was committed by a Corporation
   200 penalty units.
- b) where the offence was committed by any other person 100 penalty units.

One penalty unit = \$110.00.

Dated this 26th day of October 2002.

G. LOLLBACK, Resource Access Manager, North Coast Region, Grafton.

GA2:464865.

#### WATER ACT 1912

Notice Under Section 22B — Pumping Suspensions Alumy Creek, Southgate Creek, Franks Creek and their Tributaries

THE Department of Land and Water Conservation pursuant to section 22B of the Water Act 1912, is satisfied that the quantity of water available in Alumy Creek, Southgate Creek, Franks Creek and their tributaries is insufficient to meet all requirements and hereby gives notice to all holders of permits, authorities and licences under Part 2 of the Act that from Saturday, 26 October 2002 and until further notice, the right to pump water is SUSPENDED.

This suspension excludes water supply for town water supply, stock, domestic and farming (fruit washing and dairy washdown) purposes.

Any person who contravenes the restrictions imposed by this notice is guilty of an offence and is liable on conviction to a penalty not exceeding:

- a) where the offence was committed by a Corporation
   200 penalty units.
- b) where the offence was committed by any other person
   100 penalty units.

One penalty unit = \$110.00.

Dated this 26th day of October 2002.

G. LOLLBACK, Resource Access Manager, North Coast Region, Grafton.

GA2:464862.

#### WATER ACT 1912

Notice Under Section 22B — Pumping Suspensions

Coffs Coastal Creeks including Pine Creek, Bonville Creek, Cordwells Creek, Boambee Creek, Coffs Creek, Pine Brush Creek, Corindi River and their Tributaries

Orara River including Bucca Bucca Creek, Fridays Creek, Urumbilum River, Kangaroo River, Blaxlands Creek,

#### Dundoo Creek and their Tributaries

THE Department of Land and Water Conservation pursuant to section 22B of the Water Act 1912, is satisfied that the quantity of water available in Coffs Coastal Creeks including Pine Creek, Bonville Creek, Cordwells Creek, Boambee Creek, Coffs Creek, Pine Brush Creek, Corindi River and their tributaries, Orara River including Bucca Bucca Creek, Fridays Creek, Urumbilum River, Kangaroo River, Blaxlands Creek, Dundoo Creek and their tributaries is insufficient to meet all requirements and hereby gives notice to all holders of permits, authorities and licences under Part 2 of the Act that from Saturday, 26 October 2002 and until further notice, the right to pump water is SUSPENDED.

This suspension excludes water supply for stock, domestic and farming (fruit washing and dairy washdown) purposes.

Any person who contravenes the restrictions imposed by this notice is guilty of an offence and is liable on conviction to a penalty not exceeding:

- a) where the offence was committed by a Corporation
   200 penalty units.
- b) where the offence was committed by any other person
   100 penalty units.

One penalty unit = \$110.00.

Dated this 26th day of October 2002.

G.LOLLBACK, Resource Access Manager, North Coast Region, Grafton.

GA2:464864.

#### WATER ACT 1912

Notice Under Section 22B — Pumping Suspensions

Bellinger River, Never Never River, Upper Nymboida, Little Murray River, Bielsdown River, Little Plains Creek, Little Falls Creek and their Tributaries

THE Department of Land and Water Conservation pursuant to section 22B of the Water Act 1912, is satisfied that the quantity of water available in Bellinger River, Never Never River, Upper Nymboida, Little Murray River, Bielsdown River, Little Plains Creek, Little Falls Creek and their tributaries is insufficient to meet all requirements and hereby gives notice to all holders of permits, authorities and licences under Part 2 of the Act that from Monday, 28 October 2002 and until further notice, the right to pump water is SUSPENDED.

This suspension excludes water supply for town water supply, stock, domestic and farming (fruit washing and dairy washdown) purposes.

Any person who contravenes the restrictions imposed by this notice is guilty of an offence and is liable on conviction to a penalty not exceeding:

a) where the offence was committed by a Corporation
 200 penalty units.

b) where the offence was committed by any other person
 100 penalty units.

One penalty unit = \$110.00.

Dated this 28th day of October 2002.

G. LOLLBACK, Resource Access Manager, North Coast Region, Grafton.

GA2:464860.

#### WATER ACT 1912

Notice Under Section 22B — Pumping Restrictions

Bungawalbin Creek and its Tributaries

THE Department of Land and Water Conservation pursuant to Section 22B of the Water Act 1912, is satisfied that the quantity of water available in Bungawalbin Creek and its tributaries is insufficient to meet all requirements and hereby gives notice to all holders of permits, authorities and licences under Part 2 of the Act that from Saturday, 26 October 2002 and until further notice, the right to pump water from Bungawalbin Creek and its tributaries is RESTRICTED to a maximum of eight hours in any twenty four hour period between the hours of 4.00 p.m. to 10.00 a.m.

This restriction excludes water supply for town water supply, stock, domestic and farming (fruit washing and dairy washdown) purposes.

Any person who contravenes the restrictions imposed by this notice is guilty of an offence and is liable on conviction to a penalty not exceeding:

- a) where the offence was committed by a Corporation
   200 penalty units.
- b) where the offence was committed by any other person
   100 penalty units.

One penalty unit = \$110.00.

Dated this 26th day of October 2002.

G. LOLLBACK, Resource Access Manager, North Coast Region, Grafton.

GA2:464866.

#### WATER ACT 1912

AN application for a licence under Part 5 of the Water Act 1912, as amended, has been received as follows:

Murrumbidgee Valley

Trevor Hilton HOWELL and Helen Elizabeth HOWELL for a bore on Lot 301, DP 757226, Parish of Ellerslie, County of Wynyard, for a water supply for the irrigation of 8 hectares (lucerne) (new licence) (Reference: 40BL188930).

Written submissions of support or objections with grounds stating how your interest may be affected must be lodged before 29 November 2002, as prescribed by the Act.

S. F. WEBB, Resource Access Manager, Murrumbidgee Region.

Department of Land and Water Conservation, PO Box 156, Leeton, NSW 2705.

#### WATER ACT 1912

Notice Under Section 22B — Pumping Restrictions

#### Yass River

THE Water Administration Ministerial Corporation, pursuant to section 22B of the Water Act 1912, being satisfied that the quantity of water available or likely to be available in the Yass River is insufficient to meet all requirements with respect to the taking of water from that section of the river hereby gives notice to:

Holder of licences issued under Part 2 of the Water Act 1912, other than for stock and domestic water supply purposes.

That from Wednesday, 30 October 2002, until further notice, the taking of water from the Yass River is restricted as follows:

Upstream of Yass Weir all pumping is suspended.

Any person who contravenes the restrictions imposed by this notice is guilty of an offence and is liable on conviction to a penalty not exceeding:

- (a) where the offence was committed by a Corporation \$22,000: or in the case of a continuing offence to further penalty not exceeding \$2,200 per day.
- (b) where the offence was committed by any other person \$11,000: or in the case of a continuing offence to further penalty not exceeding \$1,100 per day.

Dated this 28th day of October 2002.

W. FORD, Regional Director, Murrumbidgee Region.

#### WATER ACT 1912

APPLICATIONS under Part 2 of the Water Act 1912, being within a proclaimed (declared) local area under section 5 (4) of the Act.

Applications for an authority under section 20 of Part 2 of the Water Act 1912, has been received as follows:

Murray River Valley

EUSTON CO-OPERATIVE RURAL SOCIETY LIMITED for 4 pumps on the Murray River, Lot 13/26023, Parish of Euston, County of Taila, for irrigation of 637 hectares (replacement authority — due to additional pumps) (Reference: 60SA008558) (GA2:499547).

MEILMAN EAST PTY LIMITED and CHALMERS NURSERIES PTY LIMITED for 2 pumps on the Murray River, Lot 5544/768454, Parish of Meilman, County of Taila, for domestic purposes and irrigation of 120.5 hectares (replacement authority — due to permanent interstate transfer — no increase in commitment to Murray River storages) (Reference: 60SA008559) (GA2:499548).

Angelo Frank MORELLO, Carlo Edward MORELLO and Joe Pat MORELLO for 1 pump on the Murray River, Lot 1035/756961, Parish of Mourquong, County of Wentworth, for irrigation of 1.5 hectares (fresh authority — due to change of ownership of lands — no increase in commitment to Murray River storages) (Reference: 60SA008560).

Kelvin James VOULLAIRE, Rodney James VOULLAIRE, Ernst Henry VOULLAIRE and Margaret Patricia VOULLAIRE for 5 pumps on the Murray River, Lot 9/756961, Parish of Paringi, County of Wentworth, for irrigation of 85.5 hectares (replacement authority — due to the separation of an existing authority — no increase in commitment to Murray River storages) (Reference: 60SA008561) (GA2:499549).

Written objections to the applications specifying the grounds thereof may be made by any statutory authority or local occupier within the proclaimed local area and must be lodged within the Department's Natural Resource Project Officer at Buronga within twenty-eight (28) days as provided by the Act.

P. WINTON,
Natural Resource Project Officer,
Murray Region,
Department of Land and Water Conservation.

#### WATER ACT 1912

AN application for a licence under the section 10 of Part 2 of the Water Act 1912, as amended, has been received as follows:

Jason HATTON for a pump on the Nepean River, 66//258766, Parish of Weromba, County of Camden, for the irrigation of 14 hectares (replacement licence — transfer of volumetric entitlements from 10SL27498 and part 10SL46131 — not subject to the 1995 Hawkesbury Nepean Embargo) (Reference: 10SL56473) (GA2:493363).

Written objections specifying grounds thereof must be lodged with the Department within twenty-eight (28) days of the date of this publication as prescribed by the Act.

WARREN MILLER, A/Natural Resource Project Officer, Sydney/South Coast Region.

Department of Land and Water Conservation, PO Box 3935, Parramatta, NSW 2124.

#### WATER ACT 1912

AN application under Part 2 being within a proclaimed (declared) local area under section 10 of the Water Act 1912, as amended.

An application for a licence within a proclaimed local area as generally described hereunder has been received as follows:

#### Gwydir River Valley

MORETON PASTORAL CO for two (2) pumps on the Mehi River on Lot 11/751796 and Lot 20/751796, Parish of Whittaker, County of Courallie, for water supply for stock and irrigation of 841 hectares (cotton) (this application is a permanent transfer of 972 megalitres of Gwydir River entitlement) (LO Papers: 90SL100648) (GA2:460816).

Written objections to the application specifying the grounds thereof may be made by any statutory authority or local occupier within the proclaimed (declared) area, whose interest may be affected and must be lodged with the Department's Manager, Resource Access, Tamworth, within twenty-eight (28) days as specified in the Act.

GEOFF CAMERON, Manager, Resource Access.

Department of Land and Water Conservation, PO Box 550, Tamworth, NSW 2340.

## **Department of Planning**

# Blacktown Local Environmental Plan 1988 (Amendment No 176)

under the

Environmental Planning and Assessment Act 1979

I, the Minister for Planning, make the following local environmental plan under the *Environmental Planning and Assessment Act 1979*. (P92/00591/S69)

ANDREW REFSHAUGE, M.P., Minister for Planning

e02-133-p02.892 Page 1

Clause 1

Blacktown Local Environmental Plan 1988 (Amendment No 176)

# Blacktown Local Environmental Plan 1988 (Amendment No 176)

#### 1 Name of plan

This plan is *Blacktown Local Environmental Plan 1988* (Amendment No 176).

#### 2 Aim of plan

This plan aims to reclassify the land to which this plan applies from community land to operational land within the meaning of the *Local Government Act 1993*.

#### 3 Land to which plan applies

This plan applies to Lot 3, DP 869121, Rooty Hill Road North, Rooty Hill, as shown edged heavy black on the map marked "Classification Map No 21" deposited in the office of the Council of the City of Blacktown.

#### 4 Amendment of Blacktown Local Environmental Plan 1988

Blacktown Local Environmental Plan 1988 is amended as set out in Schedule 1.

Blacktown Local Environmental Plan 1988 (Amendment No 176)

Amendment Schedule 1

#### Schedule 1 Amendment

(Clause 4)

## Schedule 4 Classification or reclassification of public land as operational land

Insert in alphabetical order of locality in Part 3 of the Schedule:

Rooty Hill

Rooty Hill Road North

Lot 3, DP 869121, as shown edged heavy black on the map marked "Classification Map No 21".



## Narrabri Local Environmental Plan No 46

under the

Environmental Planning and Assessment Act 1979

I, the Minister for Planning, make the following local environmental plan under the *Environmental Planning and Assessment Act 1979*. (S02/01133/S69)

ANDREW REFSHAUGE, M.P., Minister for Planning

e02-230-p01.31 Page 1

Clause 1 Narrabri Local Environmental Plan No 46

#### Narrabri Local Environmental Plan No 46

under the

Environmental Planning and Assessment Act 1979

#### 1 Name of plan

This plan is Narrabri Local Environmental Plan No 46.

#### 2 Aims of plan

This plan aims to rezone the land to which this plan applies to Zone No 3 (b) (Neighbourhood Business Zone) under *Narrabri Local Environmental Plan No 2*.

#### 3 Land to which plan applies

This plan applies to Lots 1 and 2, DP 735269 and Lot 15B, DP 156077, as shown edged heavy black on the map marked "Narrabri Local Environmental Plan No 2 (Amendment No 46)" deposited in the office of the Narrabri Shire Council.

#### 4 Amendment of Narrabri Local Environmental Plan No 2

*Narrabri Local Environmental Plan No 2* is amended by inserting in appropriate order in the definition of *the map* in clause 5 the following words:

Narrabri Local Environmental Plan No 46

under the

Environmental Planning and Assessment Act 1979

Her Excellency the Governor, with the advice of the Executive Council, has made the following State environmental planning policy under the *Environmental Planning and Assessment Act 1979* in accordance with the recommendation made by the Minister for Planning.

ANDREW REFSHAUGE, M.P., Minister for Planning

e01-354-p01.802 Page 1

Contents

#### **Contents**

			Page	
Part 1	Preliminary			
	3 4	Name of Policy Aims of Policy Definitions Land to which Policy applies Relationship with other environmental planning instruments	4 4 5 7	
	6	Amendment of SEPP 4	7	
Part 2	Matters for consideration			
	7 8	Application of clause 8 matters Matters for consideration	8 8	
Part 3	Significant coastal development			
	9 10 11	Application of Part State significant development Determination by councils of applications for significant coastal development	10 10	
Part 4	Development control			
	13 14 15	Application of Part Flexible zone provisions Public access Effluent disposal Stormwater	12 12 12 12 12	
Part 5	Master plans			
	17 18	Definition of "master plan"  Master plan required before certain consents may be granted	13 13	
	19 20	Consent authority to consider master plan Preparation of master plans	13 13	

#### Contents

			Page
2	21	Consultation	14
2	22	Consideration of draft master plans	15
2	23	Amendment of master plans	15
2	24	Availability of master plans	15
Part 6 M	isc	cellaneous	
2	25	Transitional provision	16
Schedules			
	1	Coastal lakes	17
	2	Significant coastal development—specified development	18
	3	Significant coastal development—specified land	19

Part 1 Preliminary

#### State Environmental Planning Policy No 71— Coastal Protection

#### Part 1 Preliminary

#### 1 Name of Policy

This Policy is *State Environmental Planning Policy No 71—Coastal Protection*.

#### 2 Aims of Policy

- (1) This Policy aims:
  - (a) to protect and manage the natural, cultural, recreational and economic attributes of the New South Wales coast, and
  - (b) to protect and improve existing public access to and along coastal foreshores to the extent that this is compatible with the natural attributes of the coastal foreshore, and
  - (c) to ensure that new opportunities for public access to and along coastal foreshores are identified and realised to the extent that this is compatible with the natural attributes of the coastal foreshore, and
  - (d) to protect and preserve Aboriginal cultural heritage, and Aboriginal places, values, customs, beliefs and traditional knowledge, and
  - (e) to ensure that the visual amenity of the coast is protected, and
  - (f) to protect and preserve beach environments and beach amenity, and
  - (g) to protect and preserve native coastal vegetation, and
  - (h) to protect and preserve the marine environment of New South Wales, and
  - (i) to protect and preserve rock platforms, and
  - (j) to manage the coastal zone in accordance with the principles of ecologically sustainable development (within the meaning of section 6 (2) of the *Protection of the Environment Administration Act 1991*), and

Clause 2

Preliminary

Part 1

- (k) to ensure that the type, bulk, scale and size of development is appropriate for the location and protects and improves the natural scenic quality of the surrounding area, and
- (l) to encourage a strategic approach to coastal management.
- (2) This Policy:
  - (a) identifies State significant development in the coastal zone, and
  - (a) requires development applications to carry out development in sensitive coastal locations to be referred to the Director-General for comment, and
  - (b) identifies master plan requirements for certain development in the coastal zone.
- (3) This Policy aims to further the implementation of the Government's coastal policy.

#### 3 Definitions

(1) In this Policy:

**bed and breakfast establishment** means an establishment that provides accommodation and meals for commercial purposes within a dwelling house:

- (a) by the permanent residents of the dwelling house, and
- (b) on a short term basis, where not more than 6 paying guests or lodgers (exclusive of the proprietor and the proprietor's family) occupy the dwelling house.

*Coastal Council* means the Coastal Council of New South Wales constituted under the *Coastal Protection Act 1979*.

*coastal foreshore* means land with frontage to a beach, estuary, coastal lake, headland, cliff or rock platform.

coastal lake means a body of water specified in Schedule 1.

coastal zone has the same meaning as in the Coastal Protection Act 1979.

**Director-General** means the Director-General of the Department of Planning.

*farm stay* means the provision of accommodation and meals for commercial purposes on a farm:

(a) where the provision of the accommodation is secondary to primary production, and

Part 1 Preliminary

(b) on a short term basis for not more than 6 paying guests or lodgers (exclusive of the proprietor and the proprietor's family and people employed for the purposes of primary production).

*headland* includes a promontory extending from the general line of the coastline into a large body of water, such as a sea, coastal lake or bay.

*Minister* means the Minister for Planning.

sensitive coastal location means any of the following:

- (a) land within 100m above mean high water mark of the sea, a bay or an estuary,
- (b) a coastal lake,
- (c) a declared Ramsar wetland within the meaning of the *Environment Protection and Biodiversity Conservation Act 1999* of the Commonwealth,
- (d) a declared World Heritage property within the meaning of the *Environment Protection and Biodiversity Conservation Act 1999* of the Commonwealth,
- (e) land declared as an aquatic reserve under the *Fisheries Management Act 1994*,
- (f) land declared as a marine park under the *Marine Parks Act 1997*,
- (g) land within 100m of any of the following:
  - (i) the water's edge of a coastal lake,
  - (ii) land to which paragraph (c), (d), (e) or (f) applies,
  - (iii) land reserved or dedicated under the *National Parks* and *Wildlife Act 1974*,
  - (iv) land to which State Environmental Planning Policy No 14—Coastal Wetlands applies,
- (h) residential land (within the meaning of *State Environmental Planning Policy No 26—Littoral Rainforests*) that is within a distance of 100m from the outer edge of the heavy black line on the series of maps held in the Department of Planning and marked "State Environmental Planning Policy No 26—Littoral Rainforests (Amendment No 2)".

the Act means the Environmental Planning and Assessment Act 1979.

(2) Notes in this Policy do not form part of it.

Clause 4

Preliminary

Part 1

#### 4 Land to which Policy applies

- (1) This Policy applies to land the whole or any part of which is within the coastal zone, except as provided by this clause.
- (2) This Policy does not apply to:
  - (a) Lord Howe Island, or
  - (b) land to which *State Environmental Planning Policy No* 62—*Sustainable Aquaculture* applies.

#### 5 Relationship with other environmental planning instruments

In the event of an inconsistency between this Policy and another environmental planning instrument, whether made before or after this Policy, this Policy prevails to the extent of the inconsistency.

#### 6 Amendment of SEPP 4

State Environmental Planning Policy No 4—Development Without Consent and Miscellaneous Complying Development is amended by inserting after clause 10 (3) (f):

(f1) to land that is a sensitive coastal location within the meaning of State Environmental Planning Policy No 71—Coastal Protection, or

Part 2 Matters for consideration

#### Part 2 Matters for consideration

#### 7 Application of clause 8 matters

The matters for consideration set out in clause 8:

- (a) should be taken into account by a council, when it prepares a draft local environmental plan that applies to land to which this Policy applies, and
- (b) are to be taken into account by a consent authority when it determines a development application to carry out development on land to which this Policy applies.

#### 8 Matters for consideration

The matters for consideration are the following:

- (a) the aims of this Policy set out in clause 2,
- (b) existing public access to and along the coastal foreshore for pedestrians or persons with a disability should be retained and, where possible, public access to and along the coastal foreshore for pedestrians or persons with a disability should be improved,
- (c) opportunities to provide new public access to and along the coastal foreshore for pedestrians or persons with a disability,
- (d) the suitability of development given its type, location and design and its relationship with the surrounding area,
- (e) any detrimental impact that development may have on the amenity of the coastal foreshore, including any significant overshadowing of the coastal foreshore and any significant loss of views from a public place to the coastal foreshore,
- (f) the scenic qualities of the New South Wales coast, and means to protect and improve these qualities,
- (g) measures to conserve animals (within the meaning of the *Threatened Species Conservation Act 1995*) and plants (within the meaning of that Act), and their habitats,
- (h) measures to conserve fish (within the meaning of Part 7A of the *Fisheries Management Act 1994*) and marine vegetation (within the meaning of that Part), and their habitats
- (i) existing wildlife corridors and the impact of development on these corridors,

Clause 8

Matters for consideration

Part 2

- (j) the likely impact of coastal processes and coastal hazards on development and any likely impacts of development on coastal processes and coastal hazards,
- (k) measures to reduce the potential for conflict between landbased and water-based coastal activities,
- (l) measures to protect the cultural places, values, customs, beliefs and traditional knowledge of Aboriginals,
- (m) likely impacts of development on the water quality of coastal waterbodies,
- (n) the conservation and preservation of items of heritage, archaeological or historic significance,
- (o) only in cases in which a council prepares a draft local environmental plan that applies to land to which this Policy applies, the means to encourage compact towns and cities,
- (p) only in cases in which a development application in relation to proposed development is determined:
  - (i) the cumulative impacts of the proposed development on the environment, and
  - (ii) measures to ensure that water and energy usage by the proposed development is efficient.

**Note.** Clause 92 of the *Environmental Planning and Assessment Regulation 2000* requires the *Government Coastal Policy* (as defined in that clause) to be taken into consideration by a consent authority when determining development applications in the local government areas identified in that clause or on land to which the *Government Coastal Policy* applies.

Part 3 Significant coastal development

#### Part 3 Significant coastal development

#### 9 Application of Part

- (1) This Part applies to:
  - (a) development specified in Schedule 2, and
  - (b) development (other than development specified in Schedule 2) on, or partly on, land within a sensitive coastal location, and
  - (c) development (other than development specified in Schedule 2) within 100m below mean high water mark of the sea, a bay or an estuary, and
  - (d) development (other than development specified in Schedule 2) on land described in Schedule 3,

subject to subclause (2).

- (2) This Part does not apply to:
  - (a) development in relation to which, under another environmental planning instrument, development consent cannot be granted without the concurrence of the Minister or the Director-General, or
  - (b) development in relation to which, under another environmental planning instrument, the Minister or the Director-General is the consent authority.

#### 10 State significant development

- (1) Pursuant to section 76A (7) of the Act, development specified in Schedule 2 is declared to be State significant development.
- (2) Pursuant to section 76A (9) of the Act, the Minister is the consent authority for State significant development.

## 11 Determination by councils of applications for significant coastal development

- (1) This clause applies to development that is included in clause 9 (1) (b), (c) or (d).
- (2) A council must send a copy of a development application for consent to carry out development to which this clause applies to the Director-General within 2 days after the application is received by the council.

State Environmental Planning Policy No 71—Coastal Protection	Clause 11
Significant coastal development	Part 3

- (3) A council must not determine a development application for consent to carry out development to which this clause applies:
  - (a) within 28 days after a copy of the application is received by the Director-General pursuant to subclause (2), or
  - (b) if the Minister gives the council a direction under section 88A of the Act in respect of the development application.
- (4) During the 28-day period referred to in subclause (3) (a), the Director-General may specify matters, in addition to the matters set out in clause 8, that the council must take into consideration in determining the development application.
- (5) In addition to the matters set out in clause 8, a council must take into consideration any matters specified under subclause (4) in respect of a development application when it determines the application.

Part 4 Development control

#### Part 4 Development control

#### 12 Application of Part

This Part applies to all development on land to which this Policy applies.

#### 13 Flexible zone provisions

A provision of an environmental planning instrument that allows development within a zone to be consented to as if it were in a neighbouring zone, or a similar provision, has no effect.

#### 14 Public access

A consent authority must not consent to an application to carry out development on land to which this Policy applies if, in the opinion of the consent authority, the development will, or is likely to, result in the impeding or diminishing, to any extent, of the physical, land-based right of access of the public to or along the coastal foreshore.

#### 15 Effluent disposal

The consent authority must not consent to a development application to carry out development on land to which this Policy applies in which effluent is proposed to be disposed of by means of a non-reticulated system if the consent authority is satisfied the proposal will, or is likely to, have a negative effect on the water quality of the sea or any nearby beach, or an estuary, a coastal lake, a coastal creek or other similar body of water, or a rock platform.

#### 16 Stormwater

The consent authority must not grant consent to a development application to carry out development on land to which this Policy applies if the consent authority is of the opinion that the development will, or is likely to, discharge untreated stormwater into the sea, a beach, or an estuary, a coastal lake, a coastal creek or other similar body of water, or onto a rock platform.

Clause 17

Master plans

Part 5

#### Part 5 Master plans

#### 17 Definition of "master plan"

In this Part:

*master plan* means a document consisting of written information, maps and diagrams that outlines proposals for development of the land to which the master plan applies.

#### 18 Master plan required before certain consents may be granted

- (1) A consent authority must not grant consent for:
  - (a) subdivision of land within a residential zone, or a rural residential zone, if part or all of the land is in a sensitive coastal location, or
  - (b) subdivision of land within a residential zone that is not identified as a sensitive coastal location into more than 25 lots, or
  - (c) subdivision of land within a rural residential zone that is not identified as a sensitive coastal location into more than 5 lots,

#### unless:

- (d) the Minister has adopted a master plan for the land, or
- (e) the Minister, after consulting the Coastal Council, has waived the need for a master plan for the land under subclause (2).
- (2) The Minister may waive the need for a master plan to be adopted because of the nature of the development concerned, the adequacy of other planning controls that apply to the proposed development or for other such reasons as the Minister considers sufficient.

#### 19 Consent authority to consider master plan

A consent authority must not determine a development application for development on land to which this Policy applies unless the consent authority has taken into consideration the provisions of a master plan adopted under this Part.

#### 20 Preparation of master plans

(1) A draft master plan may be prepared by or on behalf of the owner or lessee of the land concerned.

Part 5 Master plans

- (2) A draft master plan is to illustrate and demonstrate, where relevant, proposals for the following:
  - (a) design principles drawn from an analysis of the site and its context,
  - (b) desired future locality character,
  - (c) the location of any development, considering the natural features of the site, including coastal processes and coastal hazards.
  - (d) the scale of any development and its integration with the existing landscape,
  - (e) phasing of development,
  - (f) public access to and along the coastal foreshore,
  - (g) pedestrian, cycle and road access and circulation networks,
  - (h) subdivision pattern,
  - (i) infrastructure provision,
  - (j) building envelopes and built form controls,
  - (k) heritage conservation,
  - (1) remediation of the site,
  - (m) provision of public facilities and services,
  - (n) provision of open space, its function and landscaping,
  - (o) conservation of water quality and use,
  - (p) conservation of animals (within the meaning of the *Threatened Species Conservation Act 1995*) and plants (within the meaning of that Act), and their habitats,
  - (q) conservation of fish (within the meaning of Part 7A of the *Fisheries Management Act 1994*) and marine vegetation (within the meaning of that Part), and their habitats.

#### 21 Consultation

- (1) After receiving a draft master plan, the Minister must cause it to be:
  - (a) advertised in a newspaper circulating in the locality, and
  - (b) exhibited for not less than 28 days for public comment.

Clause 21

Master plans

Part 5

(2) After receiving a draft master plan, the Minister must also submit it to the Coastal Council, the relevant council and such other public authorities as the Minister determines, for their comment. In doing so, the Minister must specify a date by which any comments are to be made.

#### 22 Consideration of draft master plans

- (1) In considering a draft master plan, the Minister must take into account:
  - (a) any written submissions made about the content of the draft master plan during the exhibition period under clause 21,
  - (b) any written comments of the Coastal Council, the relevant council or any of the public authorities to whom the draft plan has been submitted, that are made by the date specified under clause 21, and
  - (c) the matters for consideration set out in Part 2.
- (2) After considering a draft master plan, the Minister:
  - (a) may adopt the master plan without variation, or
  - (b) may adopt the master plan with such variations as the Minister considers appropriate, or
  - (c) may reject the draft master plan.
- (3) A draft master plan becomes a master plan if it is adopted by the Minister.
- (4) When a master plan is adopted, the Minister must cause the adoption of the master plan to be advertised in a newspaper circulating in the locality to which the master plan applies.

#### 23 Amendment of master plans

- (1) A master plan may be amended or replaced by a subsequent master plan.
- (2) An amendment to a master plan may be dealt with concurrently with a development application.

#### 24 Availability of master plans

A copy of each master plan adopted under this Part must be available for inspection at the relevant council, and at the principal office and relevant regional offices of the Department of Planning, during normal office hours.

Part 6 Miscellaneous

#### Part 6 Miscellaneous

#### 25 Transitional provision

This Policy does not apply to a development application made, but not finally determined, before the commencement of this Policy.

Coastal lakes Schedule 1

#### Schedule 1 Coastal lakes

(Clause 3 (1), definition of "coastal lake")

Avoca Lake Killalea Lagoon Back Lake/Lagoon Kioloa Lagoon Baragoot Lake Lake Ainsworth Bellambi Lagoon Lake Arragan Bingie (Kellys) Lake Lake Brou Bondi Lagoon Lake Brunderee Bournda Lagoon Lake Cakora Broadwater Lake Cathie Brush (Swan) Lagoon Lake Conjola (includes Bullengella Lake Berringer) Lake Hiawatha Bunga Lagoon **Burrill Lake** Lake Illawarra Candlagan Creek and Lake Innes Lagoon Lake Macquarie Cobaki-Terranora Lake Minnie Water Cockrone Lake Lake Mummuga Coila Lake (Dalmeny) Congo Creek and Lake Tarourga Lagoon Lake Wollumboola Corindi (Pipeclay) Lake Little Lake (Narooma) Corunna Lake Little Lake (near Wallaga) Cudgen Lake Long Swamp Curalo Lagoon Manly Lagoon Curl Curl Lagoon Merimbula Lake Cuttagee Lake Meringo Creek and Lagoon Dalhousie Creek and Lagoon Meroo Lake Dee Why Lagoon Middle (Tania) Lagoon Deep Creek and Lagoon Mullimburra Lagoon Durras Lake Murrah Lagoon Myall Lakes Goolawah Lagoon Hearns Lake Nangudga Lake Kianga Lake Nargal Lake

Narrabeen Lagoon Narrawallee Inlet Nelson Lagoon Oyster Creek and Lagoon Pambula Inlet/Lake **Oueens Lake** Saltwater Lagoon Saltwater Lake Smiths Lake St Georges Basin Swan Lake Tabourie Lake Termeil Lake Terrigal Lagoon The Broadwater (Clarence River) Tilba Tilba Lake Tuggerah Lake (includes Lakes Budgewoi and Munmorah) Tuross Lake Wagonga Inlet Wallaga Lake Wallagoot Lake Wallis Lake Wamberal Lagoon Wapengo Lagoon Watsons Taylor Lake Werri Lagoon Willinga Lake Wonboyn Lake Woolgoolga Lake

Wooloweyah Lagoon

Schedule 2 Significant coastal development—specified development

## Schedule 2 Significant coastal development—specified development

(Clauses 9 (1) (a) and 10 (1))

Development for any of the following purposes if all or any part of the development is on land to which this Policy applies:

mining, extractive industry, industry, landfill, recreational establishments, marinas, tourist facilities (except bed and breakfast establishments, and farm stays).

Structures greater than 13m in height, where the height is the greatest height measured from any point on the building to the natural ground level (being the ground level of the site as if the land comprising the site were undeveloped) immediately below that point.

Development comprising:

- (a) subdivision of land within a residential zone into more than 25 lots, or
- (b) subdivision of land within a rural residential zone into more than 5 lots, or
- (c) subdivision of land within any zone into any number of lots if effluent is proposed to be disposed of by means of a non-reticulated system.

Significant coastal development—specified land

Schedule 3

# Schedule 3 Significant coastal development—specified land

(Clauses 9 (1) (d) and 11)

## **Roads and Traffic Authority**

#### **ROADS ACT 1993**

#### Notice under the Road Transport (Mass, Loading and Access) Regulation, 1996

Greater Taree City Council, in pursuance of Divisions 1, 2 and 3 of Part 3 of the *Road Transport (Mass, Loading and Access) Regulation 1996*, by this Notice, specify the routes and areas on or in which those vehicles described in clause 4 may be used subject to any requirements or conditions set out in the Schedule.

PHIL PINYON

General Manager Greater Taree City Council (by delegation from the Minister for Roads)

#### **SCHEDULE**

#### PART 1 — GENERAL

#### 1. Citation

This Notice may be cited as the Greater Taree City Council 4.6 Metre High Vehicle Route Notice No 1, 2002.

#### 2. Commencement

This Notice takes effect on the date of gazettal.

#### 3. Effect

This Notice remains in force until December 2007 unless it is amended or repealed earlier.

#### 4. Application

This Notice applies to the vehicle classes specified in Part 2 of this Schedule.

#### 5. Limitations

The conditions or requirements set out in clauses 3.3 and 3.4 of Part 3 ('Vehicle Access'), Part 4 ('General Requirements') and Part 5 ('Special Requirements') of the Schedule to the '4.6 Metre High Vehicle Route Notice 1999' published in NSW Government Gazette No. 22 of 19 February, 1999, as amended by the Notice published in NSW Government Gazette No. 32 of 3 March, 2000, must be duly complied with.

#### PART 2 — VEHICLE CLASSES

#### 2.1 Class 1 vehicles

- a) a special purpose vehicle that exceeds 4.3 metres, but does not exceed 4.6 metres, in height;
- b) a vehicle or combination (including a low loader or load platform combination) that is specially designed for the carriage of a large indivisible item, or is carrying a large indivisible item, that together with any load, exceeds 4.3 metres but does not exceed 4.6 metres in height;

#### 2.2 Class 2 vehicles

- a) a combination carrying vehicles on more than one deck that together with any load, exceeds 4.3 metres but does not exceed 4.6 metres in height;
- b) a single motor vehicle, or a combination, that exceeds 4.3 metres but does not exceed 4.6 metres in height and is built to carry cattle, sheep, pigs or horses.

#### 2.3 Class 3 vehicles

- a) a single motor vehicle, or a combination, that, together with its load exceeds 4.3 metres but does not exceed 4.6 metres in height and is carrying wool, hay bales or other primary produce;
- b) a single motor vehicle carrying vehicles on more than one deck that, together with its load exceeds 4.3 metres but does not exceed 4.6 metres in height.
- a single motor vehicle, or a combination, that is constructed to exceed 4.3 metres in height, but does not exceed 4.6 metres in height and is carrying freight, other than cattle, sheep, pigs, horses, wool, hay bales, or other primary produce.
- d) a single motor vehicle or combination carrying a freight container that together with its load exceeds 4.3 metres in height, but does not exceed 4.6 metres in height

#### PART 3 - ROUTES

#### 5. Routes

# 4.6 metre high vehicle routes within the Greater Taree City Council

Route	Starting point	Finishing point	Conditions
Nowendoc Road, Gloucester Road (MR192)	Nowendoc	Wingham	

## **ROADS ACT 1993**

# Notice under Clause 17 of the Road Transport (Mass, Loading and Access) Regulation, 1996

Narromine Shire Council, in pursuance of Division 2 of Part 3 of the *Road Transport* (Mass, Loading and Access) Regulation 1996, by this Notice, specify the routes and areas on or in which Road Trains may be used subject to any requirements or conditions set out in the Schedule.

PAUL BENNETT
General Manager
Narromine Shire Council
(by delegation from the Minister for Roads)

#### Schedule

#### 1. Citation

This Notice may be cited as the Narromine Shire Council Road Train Notice No 2, 2002.

#### 2. Commencement

This Notice takes effect on the date of Gazettal.

#### 3. Effect

This Notice remains in force until and including 31 January 2003 unless it is amended or repealed earlier.

# 4. Application

4.1 This Notice applies to Road Trains which comply with Schedule 1 to the Road Transport (Mass, Loading and Access) Regulation 1996 and Schedule 4 to the Road Transport (Vehicle Registration) Regulation 1998.

#### 5. Routes

#### Road Train routes within the Narromine Shire Council

Туре	Road No	Road Name	Conditions
RT	000	Narromine Shire Council area.	All local roads within Narromine Shire Council area and to the west of the Newell Highway.
			There is no access from local roads to the Newell Highway.
			Travel not permitted during the following hours on school days: 7 am - 9 am 3:30 pm - 4:45 pm
			Routes will operate from 1 November 2002 to 31 January 2003.

#### **ROADS ACT 1993**

#### Section 10

Notice of Dedication of Land as Public Road at Singleton in the Singleton Shire Council area

THE Roads and Traffic Authority of New South Wales dedicates the land described in the schedule below as public road under section 10 of the Roads Act 1993.

D J Lorschy Manager, Statutory Processes, Roads and Traffic Authority of New South Wales.

# **SCHEDULE**

All that piece or parcel of land situated in the Singleton Shire Council area, Parish of Darlington and County of Durham, shown as Lot 2 Deposited Plan 1016169.

(RTA Papers: FPP 9/402.1133)

# **Other Notices**

#### **CASINO CONTROL ACT 1992**

#### **ORDER**

PURSUANT to section 66 (1) of the Casino Control Act 1992, the Casino Control Authority does, by this Order, approve the following amendments to the rules for the playing of the game of 'Roulette' in the casino operated by Star City Pty Limited under licence granted by the Casino Control Authority on 14 December 1994:

#### (1) Amendments to the rules for the playing of 'Roulette'

Roulette rules **6.2** and **6.3** are repealed and in substitution therefor, the following approved new rules 6.2, 6.3, 6.4 and 6.5 are inserted:

- 6.2 When the ball comes to rest in the compartment of the wheel marked "zero", all wagers shall lose other than those made straight up on the "zero" or made on any <u>available</u> combination (depending on the layout in use) of the "zero" with the numbers "double zero" and/or one and/or two and/or three.
- 6.3 When the ball comes to rest in the compartment of the wheel marked "double zero", all wagers shall lose other than those made straight up on the "double zero" or made on any <u>available</u> combination (depending on the layout in use) of the "double zero" with the numbers "zero" and/or one and/or two and/or three.
- 6.4 Winning wagers made straight up on the "zero" or made on any <u>available</u> combination (depending on the layout in use) of the "zero" with the numbers "double zero" and/or one and/or two and/or three shall be paid at the same odds as would apply in respect of the same type of wager as specified in rule 6.1.
- 6.5 Winning wagers made straight up on the "double zero" or made on any <u>available</u> combination (depending on the layout in use) of the "double zero" with the numbers "zero" and/or one and/or two and/or three shall be paid at the same odds as would apply in respect of the same type of wager as specified in rule 6.1.

This Order shall take effect on and from the date of publication in the New South Wales *Government Gazette*.

Signed at Sydney, this 29th day of October 2002.

BRIAN FARRELL, Chief Executive, for and on behalf of the Casino Control Authority.

# COMPENSATION COURT OF NEW SOUTH WALES

Practice Note — No. 3 of 2002

 $\label{eq:Application} Application for Variation of Listing in Order to Obtain \\ a Special Fixture$ 

THE attention of practitioners is drawn to Advice to Practitioners No. 5 of 2002, wherein it was stated that it is the aim of the Court to dispose of all pending matters by

31 December 2003 and that this would only be achieved with the active co-operation of practitioners, in particular by ensuring that cases are ready for hearing when listed.

Accordingly, when an application is made for a special fixture it is expected that practitioners will appear before the court fully prepared to support that application. In particular, all parties must be in a position to provide the court with the following information if required:

- confirmation that the parties are ready;
- an agreed estimate of the length of the hearing or, in default of agreement, competing estimates with reasons therefor;
- the number of lay and expert witnesses to be called;
- the number of primary medical reports to be tendered and whether these have been served;
- · whether wages schedules have been served;
- whether a hearing is sought on a particular day or days of the week due to e.g. the availability of medical witnesses;
- whether an interpreter is required;
- that the applicant has obtained from the respondent any necessary wages material;
- that all proper particulars requested by the respondent have been supplied;
- that all necessary subpoenas have been served;
- any other special circumstances e.g. overseas witnesses or parties.

Should this information not be available when a special fixture is sought, the Court may adjourn or dismiss the application and cost penalties may apply.

M. W. CAMPBELL, Chief Judge.

Dated: 9 October 2002.

# COMPENSATION COURT OF NEW SOUTH WALES

Practice Note - No. 4 of 2002

Amendment to Conciliation Guidelines in Respect of Coalminers' Claims

PURSUANT to Clause 99 (2) of the Workers Compensation (General) Regulation 1995 and section 87 (4) of the Workplace Injury Management and Workers Compensation Act 1998, the Conciliation Guidelines issued on 7 June 2002 are amended by insertion of the following provisions:

# "3A Consent conciliations

**3A.1** Any party to proceedings in respect of a coal miner's claim filed with the court prior to 1 January 2002, with the consent of all other parties, may make application to a conciliator for conciliation. Any such application may be made in writing or by telephone.

**3A.2** The conciliator shall, as soon as practicable after receipt of such an application, fix a conciliation date and notify the parties.

#### Referral to conciliation at any stage

A Judge may, at any stage of proceedings in respect of a coal miner's claim, refer the matter to a conciliator for conciliation or further conciliation.'

> M. W. CAMPBELL, Chief Judge.

Dated: 14 October 2002.

#### **DISTRICT COURT ACT 1973**

District Court of New South Wales Direction

PURSUANT to section 32 of the District Court Act 1973, I direct that the District Court shall sit in its civil jurisdiction at the place and time shown as follows:

Forbes, 10.00 a.m., 10 March 2003. In lieu of 24 March 2003.

Dated this 28th day of October 2002.

R. O. BLANCH, Chief Judge.

#### **GAMING MACHINES ACT 2001**

Division 1 — Part 10

Order

PURSUANT to section 141 of the Gaming Machines Act 2001, I, JACK RICHARD FACE, M.P., Minister for Gaming and Racing, do hereby declare the date below as the operative date for the inter-club linked gaming system licence for the purposes of Part 10 of the Gaming Machines Act 2001.

Dated this 17 day of October 2002.

J. RICHARD FACE, M.P., Minister for Gaming and Racing

#### **GEOGRAPHICAL NAMES ACT 1966**

PURSUANT to the provisions of section 8 of the Geographical Names Act 1966, the Geographical Names Board hereby notifies that it proposes to assign the names listed hereunder as geographical names.

Any person wishing to make comment upon these proposals may within one (1) month of the date of this notice, write to the Secretary of the Board with that comment.

Proposed Name: George Stanton Lookout.

Designation: Lookout.

L.G.A.: Lake Macquarie City Council.

Parish: Kahibah. County: Northumberland.

L.P.I. Map: Swansea. 1:100,000 Map:

Lake Macquarie 9231.

GNB 4914. Reference:

Proposed Name: Sarah Jeffery Reserve.

Designation:` Reserve.

L.GA.: Tumut Shire Council.

Parish: Tumut. County: Wynyard. L.P.I. Map: Tumut. Tumut 8527. 1:100,000 Map: GNB 4916. Reference:

Proposed Name: Ginninderra Falls.

Designation: Falls

L.GA.: Yarrowlumla Shire Council.

Parish: Weetangera. County: Murray. L.P.I. Map: Umburra. 1:100,000 Map: Brindabella 8627. Reference: GNB 4917.

Proposed Name: Lower Ginninderra Falls.

Designation:

L.GA.: Yarrowlumla Shire Council.

Parish: Weetangera. County: Murray. L.P.I. Map: Umburra. 1:100,000 Map: Brindabella 8627. GNB 4917. Reference:

Proposed Name: Charlie Bali Reserve.

Designation: Reserve.

L.GA.: Blacktown City Council.

Parish: Prospect. County: Cumberland. L.P.I. Map: Prospect. 1:100,000 Map: Penrith 9030. Reference: GNG 4918.

Proposed Name: Billy Goat Hill Reserve.

Designation: Reserve.

L.GA.: Blacktown City Council.

Parish: Prospect. Cumberland. County: L.P.I. Map: Prospect. 1:100,000 Map: Penrith 9030. GNB 4919. Reference:

Proposed Name: William Harvey Reserve.

Designation: Reserve.

L.GA.: Baulkham Hills Shire Council.

Parish: Castle Hill County: Cumberland. L.P.I. Map: Riverstone. 1:100,000 Map: Penrith 9030. Reference: GNB 4920.

Proposed Name: Pat Slaven Reserve.

Designation: Reserve.

L.GA.: Lake Macquarie City Council.

Parish: Wallarah.

County: Northumberland. L.P.I. Map: Catherine Hill Bay. 1:100,000 Map: Lake Macquarie 9231.

Reference: GNB 4921. Proposed Name: Owens Walkway.

Designation: Track.

L.G.A.: Lake Macquarie City Council.

Parish: Kahibah. Northumberland. County: L.P.I. Map: Swansea.

1:100,000 Map: Lake Macquarie 9231.

Reference: GNB 4922.

Progress Park. Proposed Name: Designation: Reserve.

L.G.A.: Shoalhaven City Council.

Parish: Wollumboola. County: St Vincent. L.P.I. Map: Huskisson. 1:100,000 Map: Jervis Bay 9027. Reference: GNB 4923.

Proposed Name: Clacks Creek. Designation: Gully.

L.G.A.: Lake Macquarie City Council.

Parish: Morisset. County: Northumberland. L.P.I. Map: Morisset. 1:100,000 Map: Gosford 9131. Reference: GNB 4924.

Proposed Name: Hely Creek. Designation: Gully.

L.G.A.: Lake Macquarie City Council.

Parish: Awaha

County: Northumberland. L.P.I. Map: Swansea.

1:100,000 Map: Lake Macquarie 9231.

Reference: GNB 4924.

Proposed Name: Little Flaggy Creek.

Designation: Creek.

L.G.A.: Lake Macquarie City Council. Parish: Kahibah.

Northumberland. County: L.P.I. Map: Wallsend. Newcastle 9232. 1:100,000 Map:

Reference: GNB 4924.

Proposed Name: Mullards Creek.

Designation: Creek.

L.G.A.: Lake Macquarie City Council. Parish: Mandolong.

County: Northumberland. L.P.I. Map: Morisset. Gosford 9131. 1:100,000 Map:

Reference: GNB 4924.

Postmistress Creek. Proposed Name:

Designation: Gully.

L.G.A.: Lake Macquarie City Council.

Parish: Morisset. Northumberland. County: L.P.I. Map: Swansea.

1:100,000 Map: Lake Macquarie 9231.

Reference: GNB 4924. Proposed Name: Stobbart Creek.

Designation: Gully.

L.GA.: Lake Macquarie City Council.

Parish: Kahibah. County: Northumberland. L.P.I. Map: Wallsend. Newcastle 9232. 1:100,000 Map: GNB 4924. Reference:

The position and the extent for these features are recorded and shown within the Geographical Names Register of New South Wales. This information can be accessed through the Board's Web Site at www.lpi.nsw.gov.au/geog/.

> WARWICK WATKINS, Chairperson.

Geographical Names Board, PO Box 143, Bathurst NSW 2795.

#### **GEOGRAPHICAL NAMES ACT 1966**

PURSUANT to the provisions of section 10 of the Geographical Names Act 1966, the Geographical Names Board has this day assigned the geographical names listed hereunder.

Assigned Name: Aquarelle. Designation: Creek.

L.GA.: Murrurundi Shire Council.

Parish: Murrurundi. County: Brisbane. L.P.I. Map: Towarri.

1:100,000 Map: Murrurundi 9034.

GNB 4884. Reference:

Assigned Name: Ben Hall. Designation: Peak

L.GA.: Murrurundi Shire Council.

Parish: Gregson. County: Buckland. L.P.I. Map: Towarri.

Murrurundi 9034. 1:100,000 Map:

Reference: GNB 4884.

Assigned Name: Ferntree Creek.

Designation: Creek

L.GA.: Murrurundi Shire Council.

Murrurundi. Parish: County: Brisbane. L.P.I. Map: Towarri.

Murrurundi 9034. 1:100,000 Map:

GNB 4884. Reference:

Assigned Name: Hensfoot Creek.

Designation: Creek L.GA.: Murrurundi Shire Council.

Parish: Murrurundi. County: Brisbane. L.P.I. Map: Towarri.

Murrurundi 9034. 1:100,000 Map:

Reference: GNB 4884.

GNB 4884.

High Valley Fall. Assigned Name: Towarri. L.P.I. Map: Designation: Waterfall. 1:100,000 Map: Murrurundi 9034. Reference: GNB 4884.

L.G.A.: Murrurundi Shire Council.

Parish: Murrurundi. County: Brisbane. L.P.I. Map: Towarri.

Assigned Name: The Mitre. Murrurundi 9034. 1:100,000 Map: Designation: Peak. GNB 4884. Reference:

L.GA.: Murrurundi Shire Council.

Parish: Gregson. County: Buckland. Assigned Name: Josephs Rest. L.P.I. Map: Towarri. Designation: Peak. Murrurundi 9034. 1:100,000 Map:

L.G.A.: Murrurundi Shire Council. Reference: Parish: Murrurundi.

County: Brisbane. L.P.I. Map: Towarri.

1:100,000 Map: Murrurundi 9034. Assigned Name: The Rampart. GNB 4884. Designation: Reference:

L.G.A.: Murrurundi Shire Council.

Parish: Murrurundi. County: Brisbane. Assigned Name: Watchman. Designation: L.P.I. Map: Towarri. Peak

Murrurundi 9034. L.G.A.: Murrurundi Shire Council. 1:100,000 Map:

Parish: Murrurundi. Reference: GNB 4884. County: Brisbane.

L.P.I. Map: Murrurundi 9034. 1:100,000 Map: Assigned Name: Wonnarua Ridge.

GNB 4884. Reference: Designation: Peak.

L.G.A.:

Murrurundi Shire Council. Parish: Murrurundi.

Assigned Name: Mount Constable. Brisbane. County: Designation: Peak. L.P.I. Map: Towarri. L.G.A.: Murrurundi Shire Council.

1:100,000 Map: Murrurundi 9034. Parish: Gregson. Reference: GNB 4884.

Buckland. County: L.P.I. Map: Towarri.

L.P.I. Map:

Towarri.

Towarri.

1:100,000 Map: Murrurundi 9034. Assigned Name: Kamilaroi Plateau.

Reference: GNB 4884. Designation: Peak.

L.GA.: Murrurundi. Parish: Murrurundi. Mount MacKillop. Assigned Name: County: Brisbane. Designation: Peak. L.P.I. Map: Towarri.

Murrurundi Shire Council. L.G.A.: 1:100,000 Map: Murrurundi 9034. Parish: Murrurundi.

Reference: GNB 4884. County: Brisbane. L.P.I. Map: Towarri.

1:100,000 Map: Murrurundi 9034. Assigned Name: Badangi Reserve.

Reference: GNB 4884. Designation: Reserve.

L.GA.: North Sydney Council.

Parish: Willoughby.

Assigned Name: Mount St Francis. County: Cumberland. Designation: Peak.

L.P.I. Map: Parramatta River. L.G.A.: Murrurundi Shire Council. 1:100,000 Map: Sydney 9130. Parish: Gregson. GNB 4908. Reference: Buckland. County:

Murrurundi 9034. 1:100,000 Map: Reference: GNB 4884.

Cadi Park. Assigned Name: Designation: Reserve.

L.G.A.: Sydney City Council.

Parish: St Andrew. Assigned Name: Mount Torreggiani.

Designation: County: Cumberland. Peak.

L.G.A.: Murrurundi Shire Council. L.P.I. Map: Parramatta River. Parish: Murrurundi. 1:100,000 Map: Sydney 9130. County: Brisbane. Reference: GNB 4889.

The position and the extent for these features are recorded and shown within the Geographical Names Register of New South Wales. This information can be accessed through the Board's Web Site at www.lpi.nsw.gov.au/geog/.

WARWICK WATKINS, Chairperson.

Geographical Names Board, PO Box 143, Bathurst NSW 2795.

#### **GEOGRAPHICAL NAMES ACT 1966**

PURSUANT to the provisions of section 7 (1) of the Geographical Names Act 1966, the Geographical Names Board has this day assigned the geographical names listed hereunder in the Grafton Local Government Area.

Braylesford Park, Beresford Park, Corcoran Park, Durrington Park, Induna Reserve, Meillon Park, Grafton Memorial Park, Pioneer Park, Grafton Girl Guide Place, Elsie Crisp Park, Grafton Jaycees Park, Jabour Park, Frank McGuren Field, Lane Boulevard.

The position and the extent for these features are recorded and shown within the Geographical Names Register of New South Wales. This information can be accessed through the Boards Web Site at www.lpi.nsw.gov.au/geog/ .

WARWICK WATKINS, Chairman.

Geographical Names Board, P O Box 143, Bathurst 2795.

#### **GEOGRAPHICAL NAMES ACT 1966**

PURSUANT to the provisions of section 7 (1) of the Geographical Names Act 1966, the Geographical Names Board has this day assigned the geographical names listed hereunder in the Strathfield Local Government Area.

Allen Street Reserve, Bark Huts Reserve, Begnell Park, Boden Reserve, Centennial Reserve, Chain of Ponds Reserve, Cosgrove Reserve, Coxs Creek Reserve, Dean Reserve, Drew Street Playground, Edwards Park, Elliott Reserve, Fitzgerald Reserve, Florence Reserve, Henley Reserve, Humphries Reserve, Inveresk Park, Ismay Reserve, Laker Reserve, Lowes Gardens, Maria Reserve, Marlene Reserve, Mathews Park, Mt Royal Reserve, Palmer Reserve, Pemberton Reserve, Prentice Reserve, Slater Reserve, Southend Tennis Centre, St Annes Reserve, Strathfield Square, Thew Reserve, Todman Reserve, Wallis Reserve, Wentworth Reserve.

The position and the extent for these features are recorded and shown within the Geographical Names Register of New South Wales. This information can be accessed through the Boards Web Site at www.lpi.nsw.gov.au/geog/.

WARWICK WATKINS, Chairman.

Geographical Names Board, P O Box 143, Bathurst 2795.

#### **GEOGRAPHICAL NAMES ACT 1966**

PURSUANT to the provisions of section 10 of the Geographical Names Act 1966, the Geographical Names Board has this day assigned the following names in the Gloucester Local Government Area:

Copeland Heritage Reserve, Stratford Recreation Reserve.

The position and the extent for these features are recorded and shown within the Geographical Names Register of New South Wales. This information can be accessed through the Boards Web Site at www.lpi.nsw.gov.au/geog/

WARWICK WATKINS, Chairman.

Geographical Names Board, PO Box 143, Bathurst 2795.

#### **HERITAGE ACT 1977**

Direction Pursuant to Section 34 (1) (a) to List an Item on the State Heritage Register

The Igloo House SHR No. 1652

IN pursuance of section 34 (1) (a) of the Heritage Act 1977, I, the Minister for Planning, having considered a recommendation of the Heritage Council of New South Wales, direct the Council to list the item of the environmental heritage specified in Schedule "A" on the State Heritage Register. This listing shall apply to the curtilage or site of the item, being the land described in Schedule "B".

Dated: Sydney, 24th October 2002.

ANDREW REFSHAUGE, Minister for Planning

# SCHEDULE"A"

The property known as the Igloo House, 65 Parriwi Road, Mosman, situated on the land described in Schedule "B".

### SCHEDULE"B"

All those pieces or parcels of land known as Lot 17, DP 71366 in the office of the Heritage Council of New South Wales.

# **HERITAGE ACT 1977**

Direction Pursuant to Section 34 (1) (a) to List an Item on the State Heritage Register

The Golf House/Sharpies Golf House Sign SHR No. 1655

IN pursuance of section 34 (1) (a) of the Heritage Act 1977, I, the Minister for Planning, having considered a recommendation of the Heritage Council of New South Wales, direct the Council to list the item of the environmental heritage specified in Schedule "A" on the State Heritage Register. This listing shall apply to only to the the item, being the item described in Schedule "B".

Dated: Sydney, 24th October 2002.

ANDREW REFSHAUGE, Minister for Planning

#### SCHEDULE"A"

The property known as the Golf House/Sharpies Golf House sign, situated on the land described in Schedule "B".

#### SCHEDULE"B"

All of the sign including the metal support structure and fixtures attached to the roof of the building located at 216 - 220 Elizabeth Street, Sydney, NSW (but not including the building).

#### **HERITAGE ACT 1977**

Direction Pursuant to Section 34 (1) (a) to List an Item on the State Heritage Register

Graythwaite, 20 Edward Street, North Sydney SHR No. 1617

IN pursuance of section 34 (1) (a) of the Heritage Act 1977, I, the Minister for Planning, having considered a recommendation of the Heritage Council of New South Wales, direct the Council to list the item of the environmental heritage specified in Schedule "A" on the State Heritage Register. This listing shall apply to the curtilage or site of the item, being the land described in Schedule "B".

Dated: Sydney, 16th May 2002.

ANDREW REFSHAUGE, Minister for Planning

#### SCHEDULE"A"

The property known Graythwaite, 20 Edward Street, North Sydney, situated on the land described in Schedule "B".

#### SCHEDULE"B"

All those pieces or parcels of land known as Lot 2, DP 539853.

#### **LOCAL GOVERNMENT ACT 1993**

Nabiac Sewerage Vesting of Land in MidCoast County Council

THE Minister for Land and Water Conservation of the State of New South Wales, declares that the land described in the Schedule hereto, which was acquired for the purpose of the Nabiac Sewerage Scheme, is vested in MidCoast County Council.

JOHN JOSEPH AQUILINA, M.P., Minister for Land and Water Conservation and Minister for Fair Trading

#### **SCHEDULE**

Land

Lot 1 in Deposited Plan 1031013; Lot 2 in Deposited Plan 1031013.

DPWS Reference: 158.

# NSW NATIONAL PARKS AND WILDLIFE SERVICE

Notice of Exhibition of the Draft Plains-wanderer Recovery Plan

THE National Parks and Wildlife Service hereby gives notice of the exhibition of the Draft Plains-wanderer Recovery Plan. Public submissions are invited from 4 November to 15 December 2002. Exhibition details will be published on 1 November 2002 in the *Sydney Morning Herald*, 1 November 2002 in the *Deniliquin Pastoral Times* and *Griffith Area News*, and on 30 October 2002 in the *The Riverine Grazier* (Hay), and *Finley Southern Riverina News* and the NPWS Homepage.

JOSHUA GILROY,
Manager,
Conservation Programs and Planning,
Western Directorate.

# PROTECTION OF THE ENVIRONMENT OPERATIONS (WASTE) REGULATION 1996

General Approval of the Immobilisation of Contaminants in Waste

PURSUANT to the provisions in Clause 28 of the Protection of the Environment Operations (Waste) Regulation 1996, the New South Wales Environment Protection Authority has authorised the following general approval of the immobilisation of contaminants in waste:

#### A) Approval Number

2002/13.

## B) Specification of Waste to which this Approval Applies

This approval applies to waste consisting of used tar-treated timber arising from oyster farms (active or inactive) located in New South Wales waters and is restricted to such tar treated timber which has already been placed under water to cultivate oysters at the oyster farms prior to the date of this approval.

#### C) Contaminants Approved as Immobilised

 $\rm C_{10}$ - $\rm C_{36}$  Petroleum Hydrocarbons, Cresol (total), m-Cresol, o-Cresol, p-Cresol, Polycyclic aromatic hydrocarbons (PAHs), Benzo-a-pyrene (BaP) and Phenol (non-halogenated).

#### D) Type of Immobilisation

Natural.

#### E) Mechanism of Immobilisation

C<sub>10</sub>-C<sub>36</sub> Petroleum Hydrocarbons, Cresol (total), m-Cresol, o-Cresol and p-Cresol PAHs, BaP and Phenol (nonhalogenated) are impregnated and adsorbed into the woody tissue of the treated timbers.

## F) Conditions of Approval

Commencement/Expiry Date

This approval commences on the date of issue and expires on 31 December 2006, unless revoked prior to that time.

# Packaging Requirements None.

## • Waste Assessment Requirements

The total concentration (SCC) limits for  $\rm C_{10}$ - $\rm C_{36}$  Petroleum Hydrocarbons, Cresol (total), m-Cresol, o-Cresol and p-Cresol, PAHs, BaP and Phenol (non-halogenated) listed in Table A4 of the Environmental Guidelines: Assessment, Classification and Management of Liquid and Non-Liquid Wastes (Waste Guidelines – EPA 1999) do not apply to the assessment of tar-treated timber. With respect to Cresol (total), m-Cresol, o-Cresol and p-Cresol, BaP and Phenol (non-halogenated) tar treated timber may be classified according to their respective leachable concentration (TCLP) values alone.

Any contaminants listed in Table A4 of the Waste Guidelines (other than C<sub>10</sub>-C<sub>36</sub> Petroleum Hydrocarbons, Cresol (total), m-Cresol, o-Cresol and p-Cresol, PAHs, BaP and Phenol (non-halogenated)) that are contained within tar-treated timber must be assessed in accordance with Technical Appendix 1 of the Waste Guidelines.

#### Disposal Restrictions

Tar-treated timber waste subject to this approval that meets the requirements of the Waste Guidelines for classification as 'inert waste' or 'solid waste' may only be disposed of at solid waste landfills or industrial waste landfills which have currently operating leachate-management systems and which are licensed to receive that particular class of waste, and that have licence conditions to receive waste subject to immobilisation approvals with this type of disposal restriction. Tartreated timber waste subject to this approval that is classified as 'industrial waste' must be disposed of at industrial waste landfills.

The interpretation of the above disposal restrictions should be referred to Part 5 of Technical Appendix 2 of the Waste Guidelines.

#### Record keeping requirements

The responsible person is required to keep records of the management and disposal of tar-treated timber waste, which is assessed as industrial waste or hazardous waste, for a period of at least 4 years from the date which the timber waste is disposed of off site.

# • Waste Management Requirements

The responsible person must ensure that the landfill is permitted by conditions in its licence to receive waste subject to immobilisation approvals with the above disposal restrictions.

#### G) Responsible Person

The person or class of persons to whom this general approval relates is the person who carries out the assessment and classification for the purpose of this approval. The responsible person must comply with the conditions of this approval.

BILL GARA, Manager, Technical and Data Unit (by delegation).

Environment Protection Authority Dated: 25 October 2002.

#### SPORTING INJURIES INSURANCE ACT 1978

Order of Declaration Under Section 5

IN pursuance of section 5 of the Sporting Injuries Insurance Act 1978, I declare be this Order the WALLARAH BAY RECREATION CLUB FISHING CLUB to be a sporting organisation, for the purposes of the provisions of the Act, in respect of the activity of Fishing.

JOHN GARBUTT, Acting Chairperson.

Sporting Injuries Committee Dated: Sydney, 23 October 2002.

#### SPORTING INJURIES INSURANCE ACT 1978

Order of Declaration Under Section 5

IN pursuance of section 5 of the Sporting Injuries Insurance Act 1978, I declare be this Order the NORTH COAST ACADEMY OF SPORT to be a sporting organisation, for the purposes of the provisions of the Act, in respect of the activities of Canoe Slalom, Lawn Bowls, Netball, Rugby Union, Soccer, Softball, Squash, Triathlon and Yachting.

JOHN GARBUTT, Acting Chairperson.

Sporting Injuries Committee Dated: Sydney, 23 October 2002.

# THREATENED SPECIES CONSERVATION ACT 1995

NSW National Parks and Wildlife Service

Notice of Approval of the Zieria Iasiocaulis Recovery Plan

THE National Parks and Wildlife Service (NPWS), hereby gives notice of the approval of the *Zieria Iasiocaulis* Recovery Plan. Exhibition details will be published on 1 November 2002, in the *Sydney Morning Herald* and the *Port Macquarie News*. The NPWS web site <www.npws.nsw.gov.au> will also have exhibition information including a full version of the recovery plan.

GARY DAVEY,
Manager,
Conservation Programs and Planning Division,
Northern Directorate.

#### **SURVEYORS ACT 1929**

Registration of Surveyors

PURSUANT to the provisions of section 8 of the Surveyors Act 1929, the undermentioned persons have been Registered as Surveyors in New South Wales from the dates shown.

Name	Address	Effective Date
Rachel Katherine BROWN	175 Comur Street, Yass NSW 2582	14 October 2002
Michael Lindsay COLE	53 Scott Street, Muswellbrook NSW 2333	14 October 2002
Michael Gerard POIDEVIN	20 Clifford Street, Goulburn NSW 2580	14 October 2002
Matthew Bruce SMITH	60 South Tacooma Road, South Tacooma NSW 2259	14 October 2002
Craig Anthony TURNER	3 Dorahay Street, Dundas NSW 2117	21 October 2002
Michael David WARD	4/23 Bridge Street, Epping NSW 2121	9 October 2002
Martin Yameng XU	Unit 1, 18 Villiers Street, Kensington NSW 2033	14 October 2002
		W. A

W. A. WATKINS, President.

G. K. A. LEATHERLAND, Registrar.

#### **SURVEYORS ACT 1929**

Restoration to the Register of Surveyors

PURSUANT to the provisions of section 9B of the Surveyors Act 1929, the undermentioned persons have been restored to the Register of Surveyors with the effective dates of restoration as shown.

Name	Address	Effective Date of Restoration	Original Date of Registration
Matthew Peter FORSYTH	52 Turner Crescent, Orange NSW 2800	18 September 2002	25 March 1994
James Peter McCROHAN	119 Chappel Street, Wodonga VIC 3690	30 September 2002	29 November 1965
		,	W. A. WATKINS, President.
		G. K. A.	LEATHERLAND, Registrar.

## **SURVEYORS ACT 1929**

Removal of Name from the Register of Surveyors

PURSUANT to the provisions of section 9 of the Surveyors Act 1929, the undermentioned Surveyors have been removed from the Register of Surveyors for the reasons shown.

Name	<b>Date of Removal</b>	Reason	Original Registration Date
Philip John ATKINSON	16 September 2002	at own request	23 March 1984
Jonathon Craig BAUMANN	19 September 2002	at own request	27 November 1986
Michael John BRAITHWAITE	14 October 2002	at own request	3 October 1997
Russell John BROWNETT	10 September 2002	deceased 14/6/02	24 March 1966
Peter John FRENCH	25 September 2002	at own request	1April 1968
Kenneth John GRAF	12 September 2002	at own request	1April 1968
NoelOLIVER	17 October 2002	at own request	20February1974
Stephen RAWLING	30 September 2002	at own request	21 March 1978
Peter WILDEN	26 September 2002	at own request	25 March 1955

W. A. WATKINS, President.

G. K. A. LEATHERLAND, Registrar.

#### **SURVEYORS (GENERAL) REGULATION 1999**

Granting of Emeritus Status

PURSUANT to the provisions of Clause 32 (1) of the Surveyors (General) Regulation 1999, the undermentioned Surveyors have been granted Emeritus Status in recognition of their long service and contribution to the surveying profession in New South Wales, with effect 25 October 2002.

**Date of Original Registration** 

Peter Herbert BLUME	8 October 1958	4August 1996
Peter John FRENCH	1April 1968	25 September 2002
Kenneth John GRAF	1April 1968	12 September 2002
NoelOLIVER	20 February 1974	17 October 2002
Peter WILDEN	25 March 1955	26 September 2002
		W. A. WATKINS, President.
		G. K. A. LEATHERLAND, Registrar.

#### **SURVEYORS ACT 1929**

Superintendent of a Practice

PURSUANT to the provisions of section 28 of the Surveyors Act 1929, the undermentioned Surveyor has been approved as Superintendent of a practice.

Name of Surveyor Name of Deceased Surveyor

Name

Stephen Derek RUSSELL Russell John BROWNETT - deceased 14 June 2002

W. A. WATKINS, President. G. K. A. LEATHERLAND, Registrar.

Removed from Register

# **TENDERS**

# Department of Public Works and Services SUPPLIES AND SERVICES FOR THE PUBLIC SERVICE

TENDERS for the undermentioned Period Contracts, Supplies and Services, required for the use of the Public Service, will be received by the Department of Public Works and Services, Level 3, McKell Building, 2-24 Rawson Place, Sydney, N.S.W. 2000, up til 9.30 am on the dates shown below:

	12 November 2002		
036/252	DENTAL CONSUMABLES AND SUNDRY ITEMS. DOCUMENTS: \$110.00 PER SET		
	13 November 2002		
026/2033	NSW GOVERNMENT IT MASTER LEASE FACILITY. DOCUMENTS: \$330.00 PER SET		
	14 November 2002		
IT 02/2828	NSW GOVERNMENT COMPUTER REUSE PILOT. DOCUMENTS: \$0.00 PER SET		
IT 02/2940	INTELLIGENCE ANALYSIS NETWORK SOFTWARE. DOCUMENTS: \$220.00 PER SET		
	19 November 2002		
036/3009	MEDICALAND SURGICALAPRONS AND GOWNS. DOCUMENTS: \$110.00 PER SET		
036/801	FOOD SERVICE. DOCUMENTS: \$110.00 PER SET		
	20 November 2002		
025/7252	ELECTRICAL INSPECTION. DOCUMENTS: \$110.00 PER SET		
	27 November 2002		
025/7282	NSW FIRE BRIGADE - TOTAL APPAREL MANAGEMENT. DOCUMENTS: \$110.00 PER SET		
025/7295	PROCESS HOME WARRANTY INSURANCE CLAIMS FOR BIGCORP. DOCUMENTS: \$110.00 PER SET		
025/7269	MAINTENANCE OF AIRCRAFT. DOCUMENTS: \$110.00 PER SET		
28 November 2002			
027/7319	LAND VALUATION SERVICES. DOCUMENTS: \$110.00 PER SET		

#### TENDER DOCUMENT FEE

Tender documents for inspection and purchase, and application forms for Expression of Interest are available at the address above. Where charges apply for tender documents, they are not refundable, cheques and credit cards (Bankcard, Mastercard and Visa) only are acceptable, payable to Department of Public Works and Services. NO CASH payments will be accepted. Documents can be Express Posted on request at an extra cost. Non attendance of mandatory site meetings will render tenders informal.

Further Information is available on the Internet (http://www.dpws.nsw.gov.au/tenders).

# **Government Printing Service TENDERS FOR PRINTING**

TENDERS will be received up to 9.30 am on the date specified for the undermentioned printing. Envelopes containing tenders must be addressed to: Government Printer Unit 5 Block V 391 Park Road REGENTS PARK NSW 2143, and have legibly endorsed upon the face thereof the items and description of the printing for which the tender is submitted.

#### TENDER NO: 23923 ISSUE DATE: Friday the 18th October 2002

#### SECONDARY NUMERACY ASSESSMENT PROGRAM (SNAP)

Tenders are invited on the behalf of the NSW Department of Education and Training, for the production and implementation of the Secondary Numeracy Assessment Program (SNAP) project. The Tenderer must provide proper security facilities and resources to undertake all tasks as specified in the tender document. The Secondary Numeracy Assessment Program (SNAP) is a written test administered to Year 7 and Year 8 students throughout NSW.

The Tender is broken down into four parts.

These parts are:

Part A Production of test material and electronic data capture (including scanning and editing)

Part B Manual marking of extended response tasks

Part C Report preparation

Part D Pack and distribution of test material and reports

Tenderers may submit prices for the complete tender or one or more of the Parts.

Tenderers must nominate any subcontractors.

ENQUIRIES: Gavin Potter 9743 8777

Lodgement of Tenders:

Tenders must be in a plain envelope endorsed as follows:

Tender Number: 29489

Closing Date: Monday the 11th November 2002

Mailed or hand delivered to:

NSW Government Printing Service Tender Box Unit 5, Block V Regents Park Estate 391 Park Road Regents Park NSW 2143

> Job No.: 33340 Tender Closing: 18th November 2002

Tenders are invited for the Count Me In Too – 2003 Edition Kits. Tender consists of binders, text, duplicating cd's and VHS videos for 1,800 kits. Full details are available from Gavin Potter 9743 877.

Job No.: 33341 Tender Closing: 25th November 2002

Tenders are invited for the Developing Efficient Numeracy Strategies Stage 2 Booklet. Tender consists of 300pp + cover for 20,000 copies wire bound A4 book printed in various pms colours. Full details are available from Gavin Potter 9743 877.

# PRIVATE ADVERTISEMENTS

# **COUNCIL NOTICES**

#### **ALBURY CITY COUNCIL**

Local Government Act 1993

Land Acquisition (Just Terms Compensation) Act 1991 Notice of Compulsory Acquisition of Land

THE Albury City Council declares, with the approval of Her Excellency the Governor, that the lands described in the Schedule below, excluding mines and deposits of minerals within the land, is acquired by compulsory process in accordance with the provisions of the Land Acquisition (Just Terms Compensation) Act 1991, for the purpose of public buildings in conjunction with adjoining civic, cultural and public recreation purposes. Dated at Albury this 4th day of August 2002. M. HENDERSON, General Manager, Albury City Council, PO Box 323, Albury, NSW 2640.

#### **SCHEDULE**

Lots 2 and 3 in DP 1037933 and Lot 3 in DP 578518.

[0891]

#### HAY SHIRE COUNCIL

Local Government Act 1 993

Land Acquisition (Just Terms Compensation) Act 1991 Notice of Compulsory Acquisition of Land

THE Hay Shire Council declares, with the approval of Her Excellency the Governor, that the land described in the Schedule below, excluding mines and deposits of minerals within the land, is acquired by compulsory process in accordance with the provisions of the Land Acquisition (Just Terms Compensation) Act 1991, for the purpose of residential development and resale. Dated at Hay this 31st day of October 2002. ROBERT BEHL, General Manager, Hay Shire Council, PO Box 141, Hay, NSW 2711

#### **SCHEDULE**

Portion 169, Parish of Hay, Country of Waradgery.

[0892]

# **QUEANBEYAN CITY COUNCIL**

Roads Act 1993, Section 10

Notice of Dedication of Land as Public Road in the Queanbeyan City Council Area

THE Queanbeyan City Council dedicates the land described in the Schedule below as public road under section 10 of the Roads Act 1993. HUGH A. PERCY, General Manager, Queanbeyan City Council, PO Box 90, Queanbeyan, NSW 2620.

## **SCHEDULE**

All that piece or parcel of land situated in the Queanbeyan City Council area, Parish of Queanbeyan and County of Murray, shown as Lots 1 and 2, Deposited Plan 1046640. [0893]

#### SOUTH SYDNEY CITY COUNCIL

Roads Act 1993, Part 9, Division 1

Footway Restaurant Licences in King Street, Newtown and Erskineville

THE Council has adopted a policy, to be reviewed in twelve (12) months, of allowing footway restaurant licences in King Street, Newtown. The proposed licence fee is \$7.15 per square metre per week. Further details can be obtained by contacting Council's Road and Land Services Surveyor, Mervyn Baxter on (02) 9288 5444 or baxtermj@sscc.nsw.gov.au. In accordance with the Local Government Act 1993, this fee is being advertised for a minimum of twenty-eight (28) days for public comment. Comments should be forwarded to Council by 30th November, 2002. MICHAEL WHITTAKER, General Manager, South Sydney City Council, Locked Bag 5000, Strawberry Hills, NSW 2012. (Ref: GRL/DJC/430929).

[0894]

#### WYONG SHIRE COUNCIL

Notice of a proposed compulsory acquisition and statement regarding the conferral of rights and interests in relation to land and/or waters so acquired on the Wyong Shire Council

Water Management Act 2000

Land Acquisition (Just Terms Compensation) Act 1991

NOTICE is hereby given to Edward Walmsley and The Land Company of Australasia Limited their successors and assigns.

# Description of the Area that may be affected by the Compulsory Acquisition

The Wyong Shire Council, pursuant to the Water Management Act 2000 and the Land Acquisition (Just Terms Compensation) Act 1991 ("the LAJTC Act"), intends to acquire by compulsory process for the purpose of water supply, land at Glen Road, Ourimbah described in Schedule 1 hereunder said to be in the ownership of Edward Walmsley and The Land Company of Australasia Limited.

# Period within which the land will be Compulsorily Acquired

The compulsory acquisition will occur by Acquisition Notice published in the NSW Government Gazette under section.19 of the LAJTC Act declaring the land to be acquired by compulsory process. That notice will appear in the Government Gazette not less than ninety (90) days after the giving of this notice. The compulsory acquisition will have effect from the date of publication of the Acquisition Notice in the Government Gazette and will continue to have effect thereafter.

#### Compensation

The Acquisition Notice will vest the land in the Wyong Shire Council freed of all interests. Section 55 of the LAJTC Act states that regard must be had to the following matters in determining the amount of compensation:

- (a) the market value of the land on the date of its acquisition;
- (b) any special value of the land to the person on the date of its acquisition;
- (c) any loss attributable to severance;
- (d) any loss attributable to disturbance;
- (e) solatium; and
- (f) any increase or decrease in the value of any other land of the person at the date of acquisition which adjoins or is severed from the acquired land by reason of the carrying out of, or the proposal to carry out, the purpose for which the land was acquired.

#### **Claim for Compensation Form**

A Claim for Compensation Form may be obtained from Wyong Shire Council by any person or body who claims to be an owner in the terms of the LAJTC Act.

Any owner who wishes to claim compensation for the acquisition is requested to lodge with Wyong Shire Council a Claim for Compensation within sixty (60) days after the date of this notice.

Dated at Wyong, 29th October, 2002. E. J. Burgess, Director, Corporate and Community Services, Wyong Shire Council, PO Box 20, Wyong, NSW 2259.

For further information contact Dominic Varde, Property Officer, Tel.: (02) 4350 5213, Fax: (02) 4351 2098. WYONG SHIRE COUNCIL, PO Box 20, Wyong, NSW 2259

#### SCHEDULE 1

Description of Land: Lot 3, DP 1039752 at Ourimbah.

[0895]

#### SINGLETON COUNCIL

Local Government Act 1993

Sale of Land for Overdue Rates and Charges

NOTICE is hereby given to the persons named hereunder that the Singleton Council has resolved in pursuance of section 713 of the Local Government Act 1993 to sell the land described hereunder (of which the persons named hereunder appear to be the owners or in which they appear to have an interest) and on which the amount of rates and charges stated in each case at 30 June, 2002 is due:

Owners or persons having an interest in land	Description of Land (Lot Section and Deposited Plan Nos, Street)	Amount of rates and charges overdue for more than five (5) years	Interest accrued on amount in column (c)	Amount of all other rates and charges due and in arrears	Interest accrued on amount in column (e)	Total \$
(a)	(b)	(c)	(d)	(e)	(f)	(g)
Estate of Late Catherine Matilda MERRICK	Part Lot 4, DP 32694, 11 Glenridding Road, GLENRIDDING	6,135.68	2,705.81	3,073.66	4,028.58	15,943.73
Estate of Late James Alex TULLOCH	Lots 3-4, section 10, DP 758214, Dyrring Street, CAMBERWELL	1,883.03	1,568.10	1,549.22	1,319.05	6,319.40
Helen Julie STEPHENSON	Lot 2, DP 217095, Glennie Street, CAMBERWELL.	3,110.87	1,184.59	928.08	1,399.27	6,622.81
Margaret Rose SPARK National Australia Bank Limited. Mortgage No. 3030851	Lot 33, DP 247540, 743 Hermitage Road, POKOLBIN.	4,238.44	1,219.05	5,627.50	3,291.29	14,376.28
Stella May MONAGHAN	Lot 1, section 6, DP 758078, Branxton Street, BELFORD	1,122.63	368.30	734.77	765.29	2,990.99
Estate of Late Gladys HARRIS.	Lot 60, DP 755214, Putty Road, HOWES VALLEY.	2,212.71	1,936.77	580.90	1,266.37	5,996.75
Timothy Archer GAUNT Sylvia Marion GAUNT Saunbru Pty Limited Mortgage No. X113228.	Lot 1, DP 734176, 32 Pagan Street, JERRYS PLAINS	2,164.51	1,750.84	1,105.63	1,384.72	6,405.70

In default of payment to the Council of the amount stated in column (g) above and any other rates (including extra charges) becoming due and payable after publication of this notice, or any arrangements satisfactory to the Council for payment of all such rates being entered into by the rateable person before the time fixed for sale, the said land will be offered for sale by Public Auction by Century 21 Neil Stocks Singleton at the Council Auditorium, Civic Centre, Queen Street, Singleton on Friday, 14th March, 2003 at 11.00 a.m. S. McGRATH, General Manager, Singleton Council, PO Box 314, Singleton, NSW 2330.

## **ESTATE NOTICES**

NOTICE of intended distribution of estate.-Any person having any claim upon the estate of HERBERT JAMES HOUSE, late of Bateau Bay, in the State of New South Wales, who died on or about 16th August, 2002 must send particulars of his claim to the executrix, Sharon Lee Walker, c.o. Newnhams, Solicitors, 122 Castlereagh Street, Sydney, within one (1) calendar month from publication of this notice. After that time the executrix may distribute the assets of the estate having regard only to the claims of which at the time of distribution she has notice. Probate was granted in New South Wales on 8th October, 2002. NEWNHAMS, Solicitors, 122 Castlereagh Street, Sydney, NSW 2000 (DX 665, Sydney), tel.: (02) 9264 7788.

NOTICE of intended distribution of estate.-Any person having any claim upon the estate of KENNETH MICHAEL BYRNES, late of 175 Guildford Road, Guildford, in the State of New South Wales, pensioner, who died on 26th June, 2002 must send particulars of his claim to the executor, Trevor Patrick Byrnes, c.o. Maclarens, Solicitors, 232 Merrylands Road, Merrylands, within one (1) calendar month from publication of this notice. After that time the executor may distribute the assets of the estate having regard only to the claims of which at the time of distribution he has notice. Letters of Administration were granted in New South Wales on 15th October, 2002. MACLARENS, Solicitors, 232 Merrylands Road, Merrylands, NSW 2160 (DX 25406, Merrylands), tel.: (02) 9682 3777.

NOTICE of intended distribution of estate.-Any person having any claim upon the estate of MERVYN THOMAS STRATTON, late of Manly, in the State of New South Wales, retired, who died on 25th August, 2002 must send particulars of his claim to the executrices, Robyn Catherine Stratton and Gai Frances MacPherson, c.o. Anthony J. E. Gould, Solicitor, 3 Manning Road, Hunters Hill, within two (2) calendar months from publication of this notice. After that time the executrices may distribute the assets of the estate having regard only to the claims of which at the time of distribution they have notice. Probate was granted in New South Wales on 26th September, 2002. ANTHONY J. E. GOULD, Solicitor, 3 Manning Road, Hunters Hill, NSW 2110, tel.: (02) 9817 5681.

NOTICE of intended distribution of estate.-Any person having any claim upon the estate of GWENDOLINE GERTRUDE BURGESS, late of 27/78-82 Albert Road, Strathfield, in the State of New South Wales, who died on 20th July, 2002 must send particulars of his claim to the executors, c.o. Bowles & Company, Solicitors, Suite 13, 20-24 Gibbs Street, Miranda, within one (1) calendar month from publication of this notice. After that time the executors may distribute the assets of the estate having regard only to the claims of which at the time of distribution they have notice. Probate was granted in New South Wales on 2nd October, 2002. BOWLES & COMPANY, Solicitors, Suite 13, 20-24 Gibbs Street, Miranda, NSW 2228 (PO Box 985, Miranda, NSW 1490) (DX 25612, Miranda), tel.: (02) 9524 7500. [0900]

NOTICE of intended distribution of estate.-Any person having any claim upon the estate of JOSEF MIKALAUSKAS, late of 1/12-16 Jersey Avenue, Mortdale, in the State of New South Wales, who died on 10th March, 2001 must send particulars of his claim to the executor, Colin J. Duff, c.o. Colin J. Duff, Solicitor, 7 Morts Road, Mortdale, within one (1) calendar month from publication of this notice. After that time the executor may distribute the assets of the estate having regard only to the claims of which at the time of distribution he has notice. Probate was granted in New South Wales on 21st May, 2002. COLIN J. DUFF, Solicitor, 7 Morts Road, Mortdale, NSW 2223 (DX 11307, Hurstville), tel.: (02) 9570 2022.

NOTICE of intended distribution of estate.-Any person having any claim upon the estate of JOHN JAMES DUNN, late of Pretty Beach, in the State of New South Wales, retired fisherman, who died on 18th September, 2001 must send particulars of his claim to the executor, Donald Anderson, c.o. Peninsula Law, Solicitors, 103-105 Blackwall Road, Woy Woy or their agents Turner Whelan, Solicitors, Level 2, 162 Goulburn Street, Sydney, within one (1) calendar month from publication of this notice. After that time the executor may distribute the assets of the estate having regard only to the claims of which at the time of distribution he has notice. Probate was granted in New South Wales on 18th October, 2002. PENINSULA LAW, Solicitors, 103-105 Blackwall Road, Woy Woy, NSW 2256 (DX 8806, Woy Woy), tel.: (02) 4342 1111. [0902]

NOTICE of intended distribution of estate.-Any person having any claim upon the estate of BETTY PATRICIA SAINSBURY, late of 7 San Remo Place, Guildford, in the State of New South Wales, widow, who died on 13th August, 2002 must send particulars of his claim to the executor, Michael William Sainsbury, c.o. Maclarens, Solicitors, 232 Merrylands Road, Merrylands, within one (1) calendar month from publication of this notice. After that time the executor may distribute the assets of the estate having regard only to the claims of which at the time of distribution he has notice. Probate was granted in New South Wales on 17th October, 2002. MACLARENS, Solicitors, 232 Merrylands Road, Merrylands, NSW 2160 (DX 25406, Merrylands), tel.: (02) 9682 3777. [0903]

# **COMPANY NOTICES**

NOTICE of final meeting.—DAVWREN PTY LIMITED (In voluntary liquidation), ACN 003 606 853.—Notice is hereby given that a general meeting of members of the company will be held at 9.30 a.m. on Monday, 25th November, 2002 at Level 5, 14 Martin Place, Sydney. Agenda: To hold the final meeting of the company and receive an account of how the winding up has been conducted. Dated 29th October, 2002. STEPHEN B. HUMPHRYS, Liquidator, c.o. Moore Stephens WI Pty Limited, CML Building, Level 5, 14 Martin Place, Sydney, NSW 2000, tel.: (02) 9229 7999.

[0904]

NOTICE of final meeting of members.—D. E. & E. COOPER RECREATIONS PTY LIMITED (In liquidation), ACN 001 662 308.—Notice is hereby given in pursuance of section 509 of the Corporations Law that a general meeting of the company will be held at 24 Bay Street, Rockdale, NSW on Friday, 6th December, 2002 at 9.30 a.m. for the purpose of laying before the members the final accounts of the winding up of the company and to give any explanation thereof. P. R. DE MARIA, Liquidator, c.o. Hales Redden, Registered Company Auditors, 24 Bay Street, Rockdale, NSW 2216, tel.: (02) 9567 0545. [0905]

NOTICE of final meeting of members.—GARDEN CITY FRANCHISING PTY LIMITED (In liquidation), ACN 068 288 997.—Notice is hereby given in pursuance of section 509 of the Corporations Law that a general meeting of the company will be held at 24 Bay Street, Rockdale, NSW on Friday, 6th December, 2002 at 10.00 a.m. for the purpose of laying before the members the final accounts of the winding up of the company and to give any explanation thereof. P. R. DE MARIA, Liquidator, c.o. Hales Redden, Registered Company Auditors, 24 Bay Street, Rockdale, NSW 2216, tel.: (02) 9567 0545. [0906]

NOTICE of final meeting of members.—D. E. & E. COOPER HOLDINGS PTY LIMITED (In liquidation), ACN 000 523 133.—Notice is hereby given in pursuance of section 509 of the Corporations Law that a general meeting of the company will be held at 24 Bay Street, Rockdale, NSW on Friday, 6th December, 2002 at 9.00 a.m. for the purpose of laying before the members the final accounts of the winding up of the company and to give any explanation thereof. P. R. DE MARIA, Liquidator, c.o. Hales Redden, Registered Company Auditors, 24 Bay Street, Rockdale, NSW 2216, tel.: (02) 9567 0545. [0907]

## **OTHER NOTICES**

NOTICE under section 42 of the Anglican Church of Australia Trust Property Act 1917.—ANGLICAN CHURCH PROPERTY TRUST DIOCESE OF SYDNEY.—By Clause 2 of the Robertson (Sproules Lane) Vesting and Transfer Ordinance 2002, passed on 9th September, 2002 under section 19 of the Anglican Church of Australia Trust Property Act 1917, the Standing Committee of the Synod of the Diocese of Sydney consented to the vesting of the land in the Schedule in the corporate trustee of the Diocese, Anglican Church Property Trust Diocese of Sydney, DR PETER F. JENSEN, Archbishop of Sydney, St Andrew's House, Sydney Square, NSW 2000, tel.: (02) 9265 1555.

#### **SCHEDULE**

Land comprising 1 acre, 2 roods, 34 perches being the whole of the land referred to in Deed of Conveyance dated 13th January, 1862 Registered Deed Book 77 Number 260. [0908]