

Government Gazette

OF THE STATE OF NEW SOUTH WALES

Number 38

Friday, 8 February 2002

Published under authority by the Government Printing Service

LEGISLATION

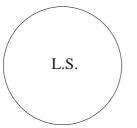
Proclamations

Transport Administration Amendment (Rail Access) Act 2001 No 131— Proclamation

MARIE BASHIR, Governor

I, Professor Marie Bashir AC, Governor of the State of New South Wales, with the advice of the Executive Council, and in pursuance of section 2 of the *Transport Administration Amendment (Rail Access) Act 2001*, do, by this my Proclamation, appoint 18 February 2002 as the day on which that Act commences.

Signed and sealed at Sydney, this 6th day of February 2002.



By Her Excellency's Command,

CARL SCULLY, M.P., Minister for Transport

GOD SAVE THE QUEEN!

Regulations

Mining (General) Amendment Regulation 2002

under the

Mining Act 1992

Her Excellency the Governor, with the advice of the Executive Council, has made the following Regulation under the *Mining Act 1992*.

The Hon EDWARD OBEID, M.L.C., Minister for Mineral Resources

Explanatory note

The object of this Regulation is to amend the Mining (General) Regulation 1997:

- (a) to increase penalties currently prescribed for offences that may be dealt with by penalty notice, and
- (b) to prescribe certain matters for the purposes of section 390 of the *Mining Act 1992*, and
- (c) to prescribe a requirement for the lodgment of security deposits for opal prospecting licences, and
- (d) to revise the definition of "mining purposes" in the Regulation, and
- (e) to vary the quantity of minerals that may lawfully be taken in the course of fossicking and to require fossickers to replace material that has been disturbed in the course of fossicking.

This Regulation is made under the *Mining Act 1992*, including section 388 and Schedule 4 (the general power to make regulations) and sections 12, 13, 228, 248, 375A, 382 and 390.

r01-114-p03.818

Clause 1 Mining (General) Amendment Regulation 2002

Mining (General) Amendment Regulation 2002

1 Name of Regulation

This Regulation is the Mining (General) Amendment Regulation 2002.

2 Amendment of Mining (General) Regulation 1997

The *Mining (General) Regulation 1997* is amended as set out in Schedule 1.

Amendments

Schedule 1

Schedule 1 Amendments

(Clause 2)

[1] Clause 6 Meaning of "mining purpose"

Omit clause 6 (a) (vii).

[2] Clause 6 (f)

Insert at the end of clause 6 (e):

- (f) the construction, maintenance and use (in or in connection with mining operations) of any drillhole or shaft for:
 - (i) drainage of gas, or
 - (ii) drainage or conveyance of water, or
 - (iii) ventilation, or
 - (iv) conveyance of electricity, or
 - (v) conveyance of materials, or
 - (vi) communications, or
 - (vii) emergency access to underground workings.

[3] Clause 10 Fossicking: section 12

Omit clause 10 (1) (b).

[4] Clause 10 (1) (d)

Omit the paragraph. Insert instead:

- (d) in the course of fossicking for minerals, remove more than:
 - (i) 25 kilograms of minerals (other than gold or gemstones), or
 - (ii) 50 grams of gold (except where found as nuggets of 10 grams or greater), or
 - (iii) 100 grams of gemstones

during any single period of 48 hours.

Schedule 1 Amendments

[5] Clause 10 (1) (e)

Insert at the end of clause 10 (1) (d):

, or

(e) fail to replace any soil, rock or other material that has been disturbed in the course of fossicking for minerals.

[6] Clause 10 (1)

Omit "10 penalty units". Insert instead "50 penalty units".

[7] Clause 10 (2)

Omit "Group 3,".

[8] Clause 11 Applications: section 13

Insert after clause 11 (2):

(3) The requirements of this clause that an application be accompanied by a standard map or diagram are satisfied if the map or diagram (accompanied by particulars of the application to which it relates) is lodged, in the same manner as an application is lodged under clause 44, so as to be received by the Director-General, or other person nominated by the Director-General as referred to in clause 44 (2), within 10 working days after lodgment of the application.

[9] Clauses 21 (3), 22 (8) and 31 (3)

Omit "5 penalty units" wherever occurring. Insert instead "20 penalty units".

[10] Clause 25 Power of mining registrar in relation to applications: section 190

Omit clause 25 (1) (a) (ii). Insert instead:

(ii) in the form of a security instrument of a kind approved by the Minister, being an instrument issued by an authorised deposit-taking institution, or

Amendments

Schedule 1

[11] Clause 34B

Insert after clause 34A:

34B Securities to be lodged: section 228

For the purposes of section 228 (4) of the Act, the security to be lodged with the mining registrar:

- (a) must be:
 - (i) in the form of cash, or
 - (ii) in the form of a security instrument of a kind approved by the Minister, being an instrument issued by an authorised deposit-taking institution, or
 - (iii) in such other form as the Director-General may approve, and
- (b) must be of such amount as the Director-General may determine.

[12] Clause 40 Returns: section 289

Omit "Maximum penalty: 10 penalty units." from clause 40 (2). Insert instead:

Maximum penalty:

- (a) 100 penalty units, in the case of an offence committed by a corporation, or
- (b) 50 penalty units, in the case of an offence committed by an individual.

[13] Clause 46 Mining statistics, returns

Omit "Maximum penalty (subclause (4)): 10 penalty units." from clause 46 (4).

Insert instead:

Maximum penalty (subclause (4)):

- (a) 100 penalty units, in the case of an offence committed by a corporation, or
- (b) 50 penalty units, in the case of an offence committed by an individual.

Schedule 1 Amendments

[14] Clause 49 Penalty notices for contraventions of conditions of mining title: section 375A

Omit clause 49 (1). Insert instead:

- (1) For the purposes of section 375A (2) of the Act, the prescribed penalty for an offence under section 374A of the Act that consists of a contravention of or failure to comply with a condition described in Column 2 of Schedule 7 in respect of a mining title referred to in Column 1 of that Schedule is:
 - (a) in the case of a penalty payable by an individual, the penalty specified in Column 4 of that Schedule opposite the description of the condition, and
 - (b) in the case of a penalty payable by a corporation, the penalty specified in Column 5 of that Schedule opposite the description of the condition.

[15] Clause 49 (2)

Omit "Columns 1 and 2 of Schedule 7". Insert instead "Column 2 of Schedule 7 in respect of a mining title referred to in Column 1 of that Schedule".

[16] Clause 49A

Insert after clause 49:

49A References to officers in mining titles

Pursuant to section 390 of the Act, a reference in any authority, mineral claim or opal prospecting licence to any of the following officers is, for the purpose of the performance of a function involving rehabilitation or environmental requirements, taken to be a reference to the Minister:

Chief Inspector of Mines,

Chief Inspector of Coal Mines,

Senior Inspector of Mines,

Regional Inspector of Mines,

District Inspector of Mines,

Mining Occupations Officer,

Amendments

Schedule 1

Regional Mining Officer, Mine Safety Officer, Regional Mining Engineer, Mining Registrar, Opal Field Management Officer.

[17] Schedule 6 Forms

Omit the following matter from Form 1A:

- (a) the power to enter premises occupied by the holder of an authority or a mineral claim,
- (b) the power to inspect, and take extracts from, any documents that are found on those premises and that appear to the royalty officer to relate to minerals recovered under the authority or mineral claim,

Insert instead:

- (a) the power to enter:
 - (i) any premises occupied by the holder of an authority or mineral claim, or
 - (ii) any premises where the royalty officer reasonably believes documents, of the kind referred to in paragraph (b), of or relating to the holder are kept,
- (b) the power to inspect, and take extracts or copies from, any documents that are found on those premises and that appear to the royalty officer to relate to minerals recovered under the authority or mineral claim,

Schedule 1 Amendments

[18] Schedule 7

Omit the Schedule. Insert instead:

Schedule 7 Penalty notice offences

(Clause 49)

Column 1	Column 2	Column 3	Column 4	Column 5
Type of mining title	Nature of condition	Short description of contravention or failure to comply	Penalty for individual's contravention or failure to comply	Penalty for corporation's contravention or failure to comply
Mineral claim	Requirement to maintain marks defining area of claim	Not maintain area marks	\$550	\$550
Mineral claim	Prohibition on keeping more than one dog on claim	Keep more than one dog on claim	\$550	\$550
Mineral claim	Requirement to comply with direction given by Mining Registrar, Inspector of Mines, Mine Safety Officer or Environment- al Officer	Not comply with direction of Registrar/ Inspector/Officer	\$2,200	\$2,200

Amendments

Schedule 1

Column 1	Column 2	Column 3	Column 4	Column 5
Type of mining title	Nature of condition	Short description of contravention or failure to comply	Penalty for individual's contravention or failure to comply	Penalty for corporation's contravention or failure to comply
Mineral claim	Requirement to dispose of soil, rock and tailings in accordance with Opal Field Management Plan or as directed	Disposal not in accordance with plan/direction	\$2,200	\$2,200
Mineral claim	Requirement to maintain claim in clean and tidy condition	Claim not clean/ tidy	\$2,200	\$2,200
Mineral claim	Prohibition on erection of unauthorised structures	Unauthorised structure	\$5,500	\$5,500
Mineral claim	Requirement to ensure operations are conducted so as to provide safety to persons and stock	Unsafe operations	\$5,500	\$5,500
Mineral claim	Requirement to fill in or make safe shafts and excavations	Unsafe shaft/ excavation	\$5,500	\$5,500
Exploration licence or assessment lease	Requirement to lodge report of exploration activity	Not report exploration	\$2,750	\$5,500

Schedule 1 Amendments

Column 1	Column 2	Column 3	Column 4	Column 5
Type of mining title	Nature of condition	Short description of contravention or failure to comply	Penalty for individual's contravention or failure to comply	Penalty for corporation's contravention or failure to comply
Exploration licence or assessment lease	Requirement to leave exploration site in clean and tidy condition	Site not clean/ tidy	\$2,750	\$5,500
Exploration licence or assessment lease	Requirement to make safe any drillholes or other excavations	Unsafe excavation	\$2,750	\$5,500
Exploration licence or assessment lease	Requirement to comply with direction given by Inspector or Environme- ntal Officer	Not comply with direction of Inspector/Officer	\$5,500	\$5,500
Mining lease	Requirement to prevent slurry or silt flowing outside lease boundary	Not contain slurry/silt	\$5,500	\$5,500
Mining lease	Requirement to lodge report	Not report	\$2,750	\$5,500
Mining lease	Requirement to comply with direction given by Inspector or Environme- ntal Officer	Not comply with direction of Inspector/Officer	\$5,500	\$5,500
Mining lease	Prohibition on erection of unauthorised structures	Unauthorised structure	\$5,500	\$5,500

Amendments

Schedule 1

Column 1	Column 2	Column 3	Column 4	Column 5
Type of mining title	Nature of condition	Short description of contravention or failure to comply	Penalty for individual's contravention or failure to comply	Penalty for corporation's contravention or failure to comply
Mining lease	Requirement to ensure operations are conducted so as to provide safety to persons and stock	Unsafe operations	\$5,500	\$5,500
Mining lease	Requirement to fill in or make safe shafts and excavations	Unsafe shaft/ excavation	\$5,500	\$5,500
Mining lease	Requirement to maintain lease area in clean and tidy condition	Area not clean/ tidy	\$5,500	\$5,500
Mining lease	Requirement to mine in accordance with mining operations plan	Not mine in accordance with plan	\$5,500	\$5,500

745

Petroleum (Onshore) Amendment Regulation 2002

under the

Petroleum (Onshore) Act 1991

Her Excellency the Governor, with the advice of the Executive Council, has made the following Regulation under the *Petroleum (Onshore) Act 1991*.

The Hon EDWARD OBEID, M.L.C., Minister for Mineral Resources

Explanatory note

The object of this Regulation is to amend the *Petroleum (Onshore) Regulation 1997*:

- (a) to specify penalties for certain offences against that Regulation and to increase the penalties for certain other offences, and
- (b) to make it clear that the provisions of certain clauses of that Regulation constitute conditions of a petroleum title, and
- (c) to provide for the issue of, and to prescribe the penalties for, penalty notices for breaches of the conditions of a petroleum title, and
- (d) to prescribe certain matters for the purposes of section 138B of the *Petroleum* (*Onshore*) *Act 1991*.

This Regulation is made under the *Petroleum (Onshore) Act 1991*, including sections 138 and 138B.

r01-115-p03.818

Clause 1 Petro

Petroleum (Onshore) Amendment Regulation 2002

1 Name of Regulation

This Regulation is the *Petroleum (Onshore) Amendment Regulation 2002.*

2 Amendment of Petroleum (Onshore) Regulation 1997

The *Petroleum (Onshore) Regulation 1997* is amended as set out in Schedule 1.

Amendments

Schedule 1

Schedule 1 Amendments

(Clause 2)

[1] Clause 9 Commencement of exploration activity

Omit "20 penalty units". Insert instead "100 penalty units".

[2] Clause 10 Work program to be adhered to

Insert ", and only the operations," before "described".

[3] Clause 12 Report on operations in accordance with agenda

Insert at the end of the clause:

Maximum penalty: 100 penalty units.

[4] Clause 13 Geological plans and records: section 131

Omit "5 penalty units" from clause 13 (4). Insert instead "100 penalty units".

[5] Clause 23 Environmental practices

Insert after clause 23 (1):

(1A) It is a condition of every petroleum title that the holder of the title will comply with the requirements of subclause (1).

[6] Clause 24 Safety practices

Insert after clause 24 (1):

(1A) It is a condition of every petroleum title that the holder of the title will comply with the requirements of subclause (1).

Schedule 1 Amendments

[7] Clauses 28 and 29

Insert after clause 27:

28 Penalty notices for contravention of petroleum title: section 137A

- (1) For the purposes of section 137A (2) of the Act, the prescribed penalty for an offence under section 136A of the Act that consists of a contravention of or failure to comply with a condition described in Column 2 of Schedule 2 in respect of a petroleum title referred to in Column 1 of that Schedule is the penalty specified in Column 4 of that Schedule opposite the description of the condition.
- (2) For the purposes of section 145B of the *Justices Act 1902*, the prescribed expression for an offence under section 136A of the Act that consists of a contravention of or failure to comply with a condition described in Column 2 of Schedule 2 in respect of a petroleum title referred to in Column 1 of that Schedule is:
 - (a) the expression specified in Column 3 of that Schedule, or
 - (b) if a choice of words is indicated in that expression, the words remaining after the omission of the words irrelevant to the offence.

29 References to officers in petroleum titles

Pursuant to section 138B of the Act, a reference in any petroleum title to any of the following officers is, for the purpose of the performance of a function involving rehabilitation or environmental requirements, taken to be a reference to the Minister:

District Inspector,

Inspector of Petroleum.

[8] Schedule 1 Fees

Insert at the end of the Schedule:

On registration of a transfer	\$180
On lodgment of a caveat	\$250

Amendments

Schedule 1

[9] Schedule 2

Insert after Schedule 1:

Schedule 2 Penalty notice offences

(Clause 28)

Column 1	Column 2	Column 3	Column 4
Type of petroleum title	Nature of condition	Short description of contravention or failure to comply	Penalty for contravention or failure to comply
Exploration licence or assessment lease	Requirement to lodge report of exploration activity	Not report exploration	\$5,500
Exploration licence or assessment lease	Requirement to leave exploration site in clean and tidy condition	Site not clean/tidy	\$5,500
Exploration licence or assessment lease	Requirement to make safe any drillholes or other excavations	Unsafe excavation	\$5,500
Exploration licence or assessment lease	Requirement to comply with direction given by Inspector or Environmental Officer	Not comply with direction of Inspector/Officer	\$5,500
Production lease	Requirement to lodge report	Not report	\$5,500
Production lease	Requirement to comply with direction given by Inspector or Environmental Officer	Not comply with direction of Inspector/Officer	\$5,500
Production lease	Requirement to ensure operations are conducted so as to provide safety to persons and stock	Unsafe operations	\$5,500

Schedule 1 Amendments

Column 1	Column 2	Column 3	Column 4
Type of petroleum title	Nature of condition	Short description of contravention or failure to comply	Penalty for contravention or failure to comply
Production lease Requirement to maintain lease area in clean and tidy condition		Area not clean/tidy	\$5,500

751

Public Authorities (Financial Arrangements) Amendment (ARRB Transport Research Limited) Regulation 2001

under the

Public Authorities (Financial Arrangements) Act 1987

Her Excellency the Governor, with the advice of the Executive Council, has made the following Regulation under the *Public Authorities (Financial Arrangements) Act 1987.*

MICHAEL EGAN, M.L.C., Treasurer

Explanatory note

The object of this Regulation is to expand the investment powers of the Roads and Traffic Authority, an authority declared, for the purposes of section 24 of the *Public Authorities (Financial Arrangements) Act 1987*, by clause 48 of the *Public Authorities (Financial Arrangements) Regulation 2000* to have the investment powers described in Part 2 of Schedule 4 to that Act. This Regulation prescribes an additional investment power under Schedule 4 to that Act to give the Roads and Traffic Authority the power to invest in shares in ARRB Transport Research Limited on terms and conditions approved by the Treasurer.

This Regulation is made under the *Public Authorities (Financial Arrangements)Act* 1987, including section 43 (the general regulation-making power) and clause 3 (f) of Schedule 4.

r01-380-p01.822

Clause 1 Public Authorities (Financial Arrangements) Amendment (ARRB Transport Research Limited) Regulation 2001

Public Authorities (Financial Arrangements) Amendment (ARRB Transport Research Limited) Regulation 2001

1 Name of Regulation

This Regulation is the *Public Authorities (Financial Arrangements)* Amendment (ARRB Transport Research Limited) Regulation 2001.

2 Amendment of Public Authorities (Financial Arrangements) Regulation 2000

The *Public Authorities (Financial Arrangements) Regulation 2000* is amended as set out in Schedule 1.

Schedule 1 Amendment

(Clause 2)

Clause 52F

Insert before clause 53:

52F Additional investment—Roads and Traffic Authority

The following additional investment is prescribed in respect of the Roads and Traffic Authority for the purposes of clause 3 (f) of Schedule 4 to the Act:

Investment, made on terms and conditions approved by the Treasurer, in shares in ARRB Transport Research Limited.

753

OFFICIAL NOTICES

Appointments

MOTOR VEHICLE REPAIRS ACT 1980

I, Professor Marie Bashir AC, Governor of the State of New South Wales, with the advice of the Executive Council and pursuant to section 8 (1) of the Motor Vehicle Repairs Act 1980, hereby appoint the persons listed below as members of the Motor Vehicle Repair Industry Council for the period from the date of the Governor's approval to 31 March 2002.

> Margaret Thompson Marjory Edna Bollinger Brian Alexander Given Francis John Ward Jim Gibbons Cecil Bodnar Frank Reginald Burgess Garry George Hingle Brian Mark Sidney Fredrick Arthur James

Dated at Sydney this 23rd day of January 2002.

M. BASHIR, Governor

By Her Excellency's Command

JOHN JOSEPH AQUILINA, Minister for Fair Trading

MOTOR VEHICLE REPAIRS ACT 1980

I, Professor Marie Bashir AC, Governor of the State of New South Wales, with the advice of the Executive Council and pursuant to section 8 (1) of the Motor Vehicle Repairs Act 1980, hereby appoint the persons listed below as members of the Motor Vehicle Repair Industry Council for the period from 1 January 2002 to the date of the Governor's approval.

> Margaret Thompson Marjory Edna Bollinger Brian Alexander Given Francis John Ward Jim Gibbons Cecil Bodnar Frank Reginald Burgess Garry George Hingle Brian Mark Sidney Fredrick Arthur James

Dated at Sydney this 23rd day of January 2002.

M. BASHIR, Governor

By Her Excellency's Command

JOHN JOSEPH AQUILINA, Minister for Fair Trading

NSW Agriculture

STOCK DISEASES ACT 1923

Notification No. 1679-OJD

"Lynlea Park" Quarantine Area - Frogmore

I, RICHARD AMERY MP, Minister for Agriculture, pursuant to section 10 of the Stock Diseases Act 1923 ('the Act'), declare the land described in the Schedule to be a quarantine area on account of the presence or suspected presence of Johne's disease in sheep, goats, and deer (other than fallow deer) ("the stock").

Note: It is an offence under section 20C(1)(c) of the Act to move any of the stock or cause or permit any of the stock to be moved out of a quarantine area, unless they are moved in accordance with a permit under section 7(6) or an order under section 8(1)(b) or when all of the conditions set out in section 20C(3) are satisfied.

The course of action to be taken by the owner or occupier of the land in the quarantine area or the owner or person in charge of the stock in the quarantine area shall be as ordered by an inspector.

SCHEDULE

Owner: Peter Francis GORHAM and Heather GORHAM County: King

County. King

Parish: Graham Land: Lot 1 in DP 739880 Enclosure Permit 336904

Dated this 29th day of January 2002.

RICHARD AMERY, M.P., Minister for Agriculture

STOCK DISEASES ACT 1923

Notification No. 1675 – OJD

"Wandara" Quarantine Area - Breadalbane

I, RICHARD AMERY MP, Minister for Agriculture, pursuant to section 10 of the Stock Diseases Act 1923 ('the Act'), declare the land described in the Schedule to be a quarantine area on account of the presence or suspected presence of Johne's disease in sheep, goats, and deer (other than fallow deer) ("the stock").

Note: It is an offence under section 20C(1)(c) of the Act to move any of the stock or cause or permit any of the stock to be moved out of a quarantine area, unless they are moved in accordance with a permit under section 7(6) or an order under section 8(1)(b) or when all of the conditions set out in section 20C(3) are satisfied.

The course of action to be taken by the owner or occupier of the land in the quarantine area or the owner or person in charge of the stock in the quarantine area shall be as ordered by an inspector.

SCHEDULE

Owner:	Percival James Godfrey BELL
Shire:	Mulwaree
Parish:	Milbang
	0
Land:	Lots 5, 6, 7, 8, 9 and 10 in DP 732517
	Lots 45, 47, 48, 51, 187, 229 and 230 in DP 750031
Parish:	Breadalbane
Land:	Lots 3, 4 and 5 in DP 241353
	Lots 23, 45, 46, 47, 48, 50, 55 and 56 in DP 750006
	Lot 173 in DP 45193
	Lot 2 in DP 262680
	Lot 11 in DP 262681
	Lot 21 in DP 262682
	Lot 1 in DP 527016
	Enclosure Permit 139138
Parish:	Wologorong
Land:	Lot 134 in DP 750075
Dated th	his 29th day of January 2002.

RICHARD AMERY, M.P., Minister for Agriculture

STOCK DISEASES ACT 1923

Notification No. 1676-OJD

"Wandara" Quarantine Area - Breadalbane

I, RICHARD AMERY MP, Minister for Agriculture, pursuant to section 10 of the Stock Diseases Act 1923 ('the Act'), declare the land described in the Schedule to be a quarantine area on account of the presence or suspected presence of Johne's disease in sheep, goats, and deer (other than fallow deer) ("the stock").

Note: It is an offence under section 20C(1)(c) of the Act to move any of the stock or cause or permit any of the stock to be moved out of a quarantine area, unless they are moved in accordance with a permit under section 7(6) or an order under section 8(1)(b) or when all of the conditions set out in section 20C(3) are satisfied.

The course of action to be taken by the owner or occupier of the land in the quarantine area or the owner or person in charge of the stock in the quarantine area shall be as ordered by an inspector.

SCHEDULE

Owner:	Charles Robert BELL
Shire:	Mulwaree
Parish:	Breadalbane
Land:	Lots 10 and 11 in DP 111432
	Lot 2 in DP 592560
	Lot 30 in DP 657414
	Lot 24, Lots 31 and 32, part Lot 56,
	Lots 94 and 95, Lots 111 and 135, part
	Lot 139, part Lot 150, part Lot 158 and
	Lot 164 in DP 750006
	Lot 1 in DP 918498
	Lots 1, 2, 4, 5 and 6 in DP 1027870
	Enclosure Permit 311581

Dated this 29th day of January 2002.

RICHARD AMERY, M.P., Minister for Agriculture

deer) ("the stock").

STOCK DISEASES ACT 1923

Notification No. 1677 - OJD

"Thalaba Downs" Quarantine Area - Laggan

I, RICHARD AMERY MP, Minister for Agriculture, pursuant to section 10 of the Stock Diseases Act 1923 ('the Act'), declare the land described in the Schedule to be a quarantine area on account of the presence or suspected presence of Johne's disease in sheep, goats, and deer (other than fallow deer) ("the stock").

Note: It is an offence under section 20C(1)(c) of the Act to move any of the stock or cause or permit any of the stock to be moved out of a quarantine area, unless they are moved in accordance with a permit under section 7(6) or an order under section 8(1)(b) or when all of the conditions set out in section 20C(3) are satisfied.

The course of action to be taken by the owner or occupier of the land in the quarantine area or the owner or person in charge of the stock in the quarantine area shall be as ordered by an inspector.

SCHEDULE

Owner:	Kimble David CARTWRIGHT and Robyn Anne CARTWRIGHT
C1	•
Shire Area:	Crookwell
Parish:	Bolong
Land:	Lots 75, 89, 90, 101, 120, 121, 221 and
	234 in DP 753015
	Lot 10 in DP 1017006
	Enclosure Permits 205301 and 325823

Dated this 29th day of January 2002.

RICHARD AMERY, M.P., Minister for Agriculture

STOCK DISEASES ACT 1923

Notification No. 1678-OJD

"Terry-Hie" Quarantine Area – Goulburn

I, RICHARD AMERY MP, Minister for Agriculture, pursuant to section 10 of the Stock Diseases Act 1923 ('the Act'), declare the land described in the Schedule to be a quarantine area on account of the presence or suspected presence of Johne's disease in sheep, goats, and deer (other than fallow deer) ("the stock").

Note: It is an offence under section 20C(1)(c) of the Act to move any of the stock or cause or permit any of the stock to be moved out of a quarantine area, unless they are moved in accordance with a permit under section 7(6) or an order under section 8(1)(b) or when all of the conditions set out in section 20C(3) are satisfied.

The course of action to be taken by the owner or occupier of the land in the quarantine area or the owner or person in charge of the stock in the quarantine area shall be as ordered by an inspector.

SCHEDULE

Owner:Robert George MARTIN and
Stewart William Laing MARTINShire Area:MulwareeParish:CovanLand:Lot 92 in DP 750010Dated this 29th day of January 2002.

RICHARD AMERY, M.P., Minister for Agriculture

STOCK DISEASES ACT 1923

Notification No. 1674 – OJD "Homecroft" Quarantine Area – Laggan

I, RICHARD AMERY MP, Minister for Agriculture, pursuant to section 10 of the Stock Diseases Act 1923 ('the Act'), declare the land described in the Schedule to be a quarantine area on account of the presence or suspected presence of Johne's disease in sheep, goats, and deer (other than fallow

Note: It is an offence under section 20C(1)(c) of the Act to move any of the stock or cause or permit any of the stock to be moved out of a quarantine area, unless they are moved in accordance with a permit under section 7(6) or an order under section 8(1)(b) or when all of the conditions set out in section 20C(3) are satisfied.

The course of action to be taken by the owner or occupier of the land in the quarantine area or the owner or person in charge of the stock in the quarantine area shall be as ordered by an inspector.

SCHEDULE

Owner:Frances Geradine STARShire Area:CrookwellParish:Tyrl TyrlLand:Lot 1 in DP 105822

Dated this 29th day of January 2002.

RICHARD AMERY, M.P., Minister for Agriculture

STOCK DISEASES ACT 1923

Notification No. 1692

Revocation of "Macarthur Park" and "Phoenix Park" Quarantine Area – Cowra

I, RICHARD AMERY MP, Minister for Agriculture, pursuant to sections 3(2)(a) and 10 of the Stock Diseases Act 1923, revoke Notification No.1612 on account of Johne's disease published in *Government Gazette* No.28 of 25 January 2001 at page 323.

Dated this 30th day of January 2002.

RICHARD AMERY, M.P., Minister for Agriculture

STOCK DISEASES ACT 1923

Notification No. 1682-OJD

"Greendale" Quarantine Area - Breadalbane

I, RICHARD AMERY MP, Minister for Agriculture, pursuant to section 10 of the Stock Diseases Act 1923 ('the Act'), declare the land described in the Schedule to be a quarantine area on account of the presence or suspected presence of Johne's disease in sheep, goats, and deer (other than fallow deer) ("the stock").

Note: It is an offence under section 20C(1)(c) of the Act to move any of the stock or cause or permit any of the stock to be moved out of a quarantine area, unless they are moved in accordance with a permit under section 7(6) or an order under section 8(1)(b) or when all of the conditions set out in section 20C(3) are satisfied.

8 February 2002

The course of action to be taken by the owner or occupier of the land in the quarantine area or the owner or person in charge of the stock in the quarantine area shall be as ordered by an inspector.

SCHEDULE

Owner:	Philip Digby Godfrey BELL and Andrew Percival Godfrey BELL
Shire:	Gunning and Mulwaree
Parish:	Milbang
Land:	Lot 100 in DP 806316, Lot 169 in DP 750031, Lot 2 in DP 836459, Lot 1 in DP 32438, Lot 1 in DP 186540, Lot 1 in DP 186541 Lots 12 and 13 in DP 732517, Lot 30 in DP 732518 Lots 10, 11 and 12 in DP 732519 Lots 14, 15, 16, 17, 18, 19, 22, 23, 25, 26, 27, 28, 29, 30, 104, 105, 134, 135, 172, 173 and 212 in DP 750031 Lot 1 in DP 836459, Lot 40 in DP 133960 Lots 5 and 6 in DP 134048 Lot 1 in DP 197912, Lot 1 in DP 126134, Lot 52 in DP 133905, Lot 1 in DP 227529
Parish:	Wologorong Lots 45, 62, 63, 64 and 71 in DP 750057 Lot 1 in DP 32437

Dated this 29th day of January 2002.

RICHARD AMERY, M.P., Minister for Agriculture

STOCK DISEASES ACT 1923

Notification No. 1683

Revocation of "Ellendon" Quarantine Area – Bungendore I, RICHARD AMERY MP, Minister for Agriculture, pursuant to sections 3(2)(a) and 10 of the Stock Diseases Act 1923, revoke, in respect of "Ellendon" Bungendore only, part of Notification No.1495 on account of Johne's disease published in *Government Gazette* No.27 of 5 March 1999 at page 1774 and 1775.

Dated this 30th day of January 2002.

RICHARD AMERY, M.P., Minister for Agriculture

STOCK DISEASES ACT 1923

Notification No. 1684-OJD

"Springvale" Quarantine Area - Boorowa

I, RICHARD AMERY MP, Minister for Agriculture, pursuant to section 10 of the Stock Diseases Act 1923 ('the Act'), declare the land described in the Schedule to be a quarantine area on account of the presence or suspected presence of Johne's disease in sheep, goats, and deer (other than fallow deer) ("the stock").

Note: It is an offence under section 20C(1)(c) of the Act to move any of the stock or cause or permit any of the stock to be moved out of a quarantine area, unless they are moved in accordance with a permit under section 7(6) or an order under section 8(1)(b) or when all of the conditions set out in section 20C(3) are satisfied.

The course of action to be taken by the owner or occupier of the land in the quarantine area or the owner or person in charge of the stock in the quarantine area shall be as ordered by an inspector.

SCHEDULE

Owner: Andrew James MITCHELL and Carolyn Anne MITCHELL

County: King

Parish: Onley

Land: Lots 80, 209, 215, 303, 304 and 305 in DP 754135

Lots 6, 7, 12, 13, 14, 15, DP 113988

Parish: Taunton

Lots 95, 247 and 250 in DP 754143

Dated this 30th day of January 2002.

RICHARD AMERY, M.P., Minister for Agriculture

STOCK DISEASES ACT 1923

Notification No. 1685 – OJD

"Woodleigh" Quarantine Area - Crookwell

I, RICHARD AMERY MP, Minister for Agriculture, pursuant to section 10 of the Stock Diseases Act 1923 ('the Act'), declare the land described in the Schedule to be a quarantine area on account of the presence or suspected presence of Johne's disease in sheep, goats, and deer (other than fallow deer) ("the stock").

Note: It is an offence under section 20C(1)(c) of the Act to move any of the stock or cause or permit any of the stock to be moved out of a quarantine area, unless they are moved in accordance with a permit under section 7(6) or an order under section 8(1)(b) or when all of the conditions set out in section 20C(3) are satisfied.

The course of action to be taken by the owner or occupier of the land in the quarantine area or the owner or person in charge of the stock in the quarantine area shall be as ordered by an inspector.

SCHEDULE

Owner: LONGNOSE CREEK PTY LTD

Shire: Crookwell

Parish: Thalaba

Land: Lot 1 in DP 122377 Lot 2 in DP 573077 Lots 30, 31, 36, 37, 40, 41, 50, 60, 77, 78, 83, 84, 94, 95, 97, 99, 102, 116, 120, 122, 127, 132 and 138 in DP 753055 Enclosure Permit 27408

Dated this 30th day of January 2002.

RICHARD AMERY, M.P., Minister for Agriculture

STOCK DISEASES ACT 1923

NOTIFICATION NO. 1687

"The Towers" Footrot Quarantine Area - FROGMORE

I, RICHARD AMERY MP, Minister for Agriculture, pursuant to section 10 of the Stock Diseases Act 1923, declare the land described in the following schedule ("the land") to be a Quarantine Area on account of the presence or suspected presence of the disease footrot in sheep and goats ("the stock").

Note: It is an offence under section 20C(2)(c) of the Act to move any of the stock or cause or permit any of the stock to be moved of a quarantine area, unless they are moved in accordance with a permit under section 7(6) or an order under section 8 (1)(b) or when all the conditions set out in section 20C(3) are satisfied.

The course of action to be taken by the owner or occupier of the land in the quarantine area or the owner or person in charge of the stock in the quarantine area shall be as ordered by an inspector.

Dated this 30th day of January 2002.

RICHARD AMERY, M.P., Minister for Agriculture

SCHEDULE

"The Towers", Reids Flat Road, Frogmore

Owner:Peter Francis GORHAM and
Heather Gai GORHAMCounty:KingParish:Graham

Land: Lot 2 in DP 739880 Lot 2 in DP 787169

STOCK DISEASES ACT 1923

NOTIFICATION NO. 1688

"Kurrajong Heights" Footrot Quarantine Area – FROGMORE

I, RICHARD AMERY MP, Minister for Agriculture, pursuant to section 10 of the Stock Diseases Act 1923, declare the land described in the following schedule ("the land") to be a Quarantine Area on account of the presence or suspected presence of the disease footrot in sheep and goats ("the stock").

Note: It is an offence under section 20C(2)(c) of the Act to move any stock or cause or permit any of the stock to be moved out of a quarantine area, unless they are moved in accordance with a permit under section 7(6) or an order under section 8(1)(b) or when all the conditions set out in section 20C(3) are satisfied.

The course of action to be taken by the owner or occupier of the land in the quarantine area or the owner or person in charge of the stock in the quarantine area shall be as ordered by an inspector.

Dated this 30th day of January 2002.

RICHARD AMERY, M.P., Minister for Agriculture

SCHEDULE

"Kurrajong Heights", Reids Flat Road, Frogmore

Owner.	Heatilei Gai GOKHAM
County:	King
Parish:	Graham
Land:	Lots 122 and 123 in DP 754116

STOCK DISEASES ACT 1923

Notification No. 1689 "Part Lynlea Park" Footrot Quarantine Area – FROGMORE

I, RICHARD AMERY MP, Minister for Agriculture, pursuant to section 10 of the Stock Diseases Act 1923, declare the land described in the following schedule ("the land") to be a Quarantine Area on account of the presence or suspected presence of the disease footrot in sheep and goats ("the stock").

Note: It is an offence under section 20C(2)(c) of the Act to move any of the stock or cause or permit any of the stock to be moved out of a quarantine area, unless they are moved in accordance with a permit under section 7(6) or an order under section 8(1)(b) or when all of the conditions set out in section 20C(3) are satisfied.

The course of action to be taken by the owner or occupier of the land in the quarantine area or the owner or person in charge of the stock in the quarantine area shall be as ordered by an inspector.

Dated this 30th day of January 2002.

RICHARD AMERY, M.P., Minister for Agriculture

SCHEDULE

"Part Lynlea Park", Reids Flat Road, Frogmore

Owner:	Peter Francis GORHAM and Heather Gai GORHAM
County:	King
Parish:	Graham
Land:	Lot 1 in DP 739880

STOCK DISEASES ACT 1923

NOTIFICATION NO. 1690

"The Corridor" Footrot Quarantine Area - FROGMORE

I, RICHARD AMERY MP, Minister for Agriculture, pursuant to section 10 of the Stock Diseases Act 1923, declare the land described in the following schedule ("the land") to be a Quarantine Area on account of the presence or suspected presence of the disease footrot in sheep and goats ("the stock").

Note: It is an offence under section 20C(2)(c) of the Act to move any stock or cause or permit any of the stock to be moved out of a quarantine area, unless they are moved in accordance with a permit under section 7(6) or an order under section 8(1)(b) or when all the conditions set out in section 20C(3) are satisfied.

8 February 2002

The course of action to be taken by the owner or occupier of the land in the quarantine area or the owner or person in charge of the stock in the quarantine area shall be as ordered by an inspector.

Dated this 30th day of January 2002.

RICHARD AMERY, M.P., Minister for Agriculture

SCHEDULE

"The Corridor", Reids Flat Road, Frogmore

Owner:	Peter Francis GORHAM
County:	King
Parish:	Graham
Land:	Lot 126 in DP 754116

STOCK DISEASES ACT 1923

NOTIFICATION NO. 1691

"Mount Darling" Footrot Quarantine Area - FROGMORE

I, RICHARD AMERY MP, Minister for Agriculture, pursuant to section 10 of the Stock Diseases Act 1923, declare the land described in the following schedule ("the land") to be a Quarantine Area on account of the presence or suspected presence of the disease footrot in sheep and goats ("the stock").

Note: It is an offence under section 20C(2)(c) of the Act to move any stock or cause or permit any of the stock to be moved out of a quarantine area, unless they are moved in accordance with a permit under section 7(6) or an order under section 8(1)(b) or when all the conditions set out in section 20C(3) are satisfied.

The course of action to be taken by the owner or occupier of the land in the quarantine area or the owner or person in charge of the stock in the quarantine area shall be as ordered by an inspector.

Dated this 30th day of January 2002.

RICHARD AMERY, M.P., Minister for Agriculture

SCHEDULE

"Mount Darling", Reids Flat Road, Frogmore

Owner:	Peter Francis GORHAM
County:	King
Parish:	Graham
Land:	Lots 40, 71, 72, 76, 80, 81, 85 and 86 in DP 754116 Enclosure Permit 021113

STOCK DISEASES ACT 1923

Notification No. 1681 - OJD

"Ex Feiss" Quarantine Area – Tarago

I, RICHARD AMERY MP, Minister for Agriculture, pursuant to section 10 of the Stock Diseases Act 1923 ('the Act'), declare the land described in the Schedule to be a quarantine area on account of the presence or suspected presence of Johne's disease in sheep, goats, and deer (other than fallow deer) ("the stock").

Note: It is an offence under section 20C(1)(c) of the Act to move any of the stock or cause or permit any of the stock to be moved out of a quarantine area, unless they are moved in accordance with a permit under section 7(6) or an order under section 8(1)(b) or when all of the conditions set out in section 20C(3) are satisfied.

The course of action to be taken by the owner or occupier of the land in the quarantine area or the owner or person in charge of the stock in the quarantine area shall be as ordered by an inspector.

SCHEDULE

Owner:	Noel Raymond MARSH and Lesley Patricia McEWAN	
Shire Area:	Mulwaree	
Parish:	Mulwaree	
Land:	Lot 21 in DP 750033	
	Road Permit 32/27	
Datad this 20th day of January 2002		

Dated this 29th day of January 2002.

RICHARD AMERY, M.P., Minister for Agriculture

RURAL LANDS PROTECTION ACT 1998 SECTION 202(3)

Accrual of interest on overdue rates, charges and other amounts

I, RICHARD AMERY MP, Minister For Agriculture hereby specify that the rate of interest set by a board or a person concerned, pursuant to section 202(3) of the Rural Lands *Protection Act 1998* must not exceed two per cent more than the Commonwealth Bank's overdraft index rate as at 1 January in each year.

Dated this 30th day of January 2002.

RICHARD AMERY, M.P., Minister for Agriculture

NSW Fisheries

FISHERIES MANAGEMENT ACT 1994 FISHERIES MANAGEMENT (AQUACULTURE) REGULATION 1995

Section 177(c) – Notice of Aquaculture Lease Cancellation

THE Minister has cancelled the following aquaculture lease:

OL86/145 within the estuary of the Manning River having an area of 0.1444 hectares formerly leased by Estate of Mr Leslie Frederick Hewitt.

OL91/028 within the estuary of the Manning River having an area of 0.309 hectares formerly leased by Estate of Mr Leslie Frederick Hewitt.

OL93/014 within the estuary of the Manning River having an area of 0.2986 hectares formerly leased by Estate of Mr Leslie Frederick Hewitt.

OL58/055 within the estuary of the Manning River having an area of 0.377 hectares formerly leased by Estate of Mr Leslie Frederick Hewitt.

OL77/190 within the estuary of the Manning River having an area of 0.0813 hectares formerly leased by Estate of Mr Leslie Frederick Hewitt.

Clause 33(3) – Notice of Granting of Class 1 Aquaculture Lease

THE Minister has granted the following Class 1 Aquaculture Lease:

OL99/021 within the estuary of the Macleay River having an area of 0.2275 hectares to Mr Oyster Pty Ltd of South West Rocks, NSW, for a term of 15 years expiring on 7 December 2016.

OL99/022 within the estuary of the Macleay River having an area of 0.3446 hectares to Mr Oyster Pty Ltd of South West Rocks, NSW, for a term of 15 years expiring on 7 December 2016.

AL01/019 within the estuary of the Port Stephens – Tea Gardens having an area of 0.4887 hectares to Mr & Mrs Crisp of Coopernook, NSW, 2426 for a term of 15 years expiring on 11 December 2016.

OL96/076 within the estuary of Port Stephens – Nelson Bay having an area of 7.6194 hectares to Mr Gregory James Bridge of Bangor, NSW, for a term of 15 years expiring on 4 December 2016.

Clause 35 (4) - Notice of Aquaculture Lease Renewal

THE Minister has renewed the following class 1 Aquaculture Lease:

OL71/216 within the estuary of Macleay River having an area of 0.6750 hectares to Reuben and Susan Sutherland of South West Rocks, NSW, for a term of 15 years expiring on 02 November 2016.

OL86/208 within the estuary of Hastings River having an area of 0.3027 hectares to Port Oyster Company Pty Ltd of Port Macquarie, NSW, for a term of 15 years expiring on 15 November 2016. OL71/225 within the estuary of Hastings River having an area of 0.0429 hectares to Port Oyster Company Pty Ltd of Port Macquarie, NSW, for a term of 15 years expiring on 8 November 2016.

OL86/205 within the estuary of Clyde River having an area of 0.2349 hectares to Garrett T G Leighton and Belinda J Leighton of Nelligen, NSW, for a term of 15 years expiring on 22 January 2017.

OL70/537 within the estuary of the Hastings River having an area of 0.6300 hectares to Mrs Pamela Albury Halpin of Northmead, NSW, for a term of 15 years expiring on 24 July 2016.

OL86/076 within the estuary of Wapengo Lake having an area of 2.0020 hectares to Andrew Burhop of Tathra, NSW, for a term of 15 years expiring on 25 May 2016.

OL85/086 within the estuary of Wagonga Inlet having an area of 1.7794 hectares to Brian J Coxon and Heather D Coxon of Narooma, NSW, for a term of 15 years expiring on 22 June 2016.

OL86/111 within the estuary of Moruya River having an area of 1.3410 hectares to Brian J Coxon and Heather D Coxon of Narooma, NSW, for a term of 15 years expiring on 05 June 2016.

OL71/156 within the estuary of Port Stephens having an area of 1.0330 hectares to Neville William Johnston of Illawong, NSW, for a term of 15 years expiring on 05 October 2016.

OL84/186 within the estuary of Brisbane Water having an area of 0.9175 hectares to Clift Oysters Pty Ltd of Forster, NSW, for a term of 15 years expiring on 25 August 2016.

OL71/253 within the estuary of Clyde River having an area of 0.3237 hectares to Rossel and Anna Wiggins of Batemans Bay, NSW, for a term of 15 years expiring on 17 August 2017.

OL57/014 within the estuary of Wallis Lake having an area of 0.4919 hectares to Tadeven Pty Ltd of Forster, NSW, for a term of 15 years expiring on 31 August 2017.

OL57/190 & OL71/173 within the estuary of the Manning River having an area of 0.3250 hectares & 3.3475 hectares to Mr Keith Hall of Mitchell's Island NSW for a term of 15 years expiring on 30 June 2017 and 31 October 2016 respectively.

OL84/068 within the estuary of Crookhaven River having an area of 0.8888 hectares to Annette and John Collison of Myola, NSW, for a term of 15 years expiring on 4 November 2016.

OL84/128 within the estuary of Clyde River having an area of 0.6586 hectares to Stefanos Paschalidis of Batemans Bay, NSW, for a term of 15 years expiring on 28 October 2016.

OL84/169 within the estuary of Tuross Lake having an area of 0.9034 hectares to Michael Andrew Kelly and Andrew Stewart Bush of Batemans Bay, NSW, for a term of 15 years expiring on 13 April 2016.

The Hon EDWARD OBEID, OAM, M.L.C., Minister for Mineral Resources and Minister for Fisheries

Department of Land and Water Conservation

Land Conservation

GRIFFITH OFFICE Department of Land and Water Conservation 2nd Floor, Griffith City Plaza, 120–130 Banna Avenue (PO Box 1030), Griffith, NSW 2680 Phone: (02) 6962 7522 Fax: (02) 6962 5670

ERRATUM

IN notice appearing in NSW *Government Gazette* No. 199 Folio 10831 dated 28th December 2001 under the "Grafton Office" and under the heading "Notification of Closing of Public Road" to be removed.

File No. GH99H95.

JOHN AQUILINA, M.P., Minister for Land and Water Conservation

SYDNEY METROPOLITAN OFFICE Department of Land and Water Conservation 2-10 Wentworth Street (PO Box 3935), Parramatta, NSW 2124 Phone: (02) 9895 7503 Fax: (02) 9895 6227

PLAN OF MANAGEMENT FOR CROWN RESERVES, AT FRENCHMANS BAY, UNDER PART 5 DIVISION 6 OF THE CROWN LANDS ACT 1989 AND CROWN LANDS REGULATION 2000

A draft plan of management has been prepared for the Crown reserves, at Frenchmans Bay, described hereunder some of which are under the trust management of Randwick City Council.

Inspection of the draft plan can be made at Randwick City Council Administrative Centre, 30 Frances Street, Randwick; Bowen Library, 699 Anzac Parade, Maroubra; Matraville Library, 1203 Anzac Parade Matraville during normal business hours.

Representations are invited from the public on the draft plan. The Plan will be on exhibition for a period of 63 days commencing from 14 December 2001. Submissions will be received up until 15 February 2002 and should be sent to The General Manager, Attention Kerry Colquhoun, Randwick City Council, 30 Frances Street, Randwick.

> JOHN AQUILINA, M.P., Minister for Land and Water Conservation

DESCRIPTION OF RESERVES

Frenchmans Bay Reserves

Land District – Metropolitan; LGA – Randwick; Parish – Botany; County – Cumberland

R77947 for Public Recreation notified 2 September 1955 R91547 for Public Recreation notified 31 August 1979 R71492 for Public Recreation notified 27 April 1945 R26569 for Public Recreation notified 2 August 1897 R62339 for Public Recreation notified 14 November 1930 Part R62422 for Public Recreation notified 9 January 1931 Closed Road

Location: Western side of La Perouse

File No.: MN00R5

PLAN OF MANAGEMENT FOR A CROWN RESERVE, LYNE PARK UNDER PART 5 DIVISION 6 OF THE CROWN LANDS ACT 1989 AND CROWN LANDS REGULATION 2000

A draft plan of management has been prepared for the Crown reserves described hereunder which is under the control of the Woollahra Municipal Council.

Inspection of the draft plan can be made at Woollahra Council Administrative Offices, 536 New South Head Road , Double Bay, Woollahra Council Library, 548 New South Head Road, Double Bay and at the Woollahra Council Libraries at Double Bay, Watsons Bay and Paddington during normal business hours.

Representations are invited from the public on the draft plan. The draft plan will be on exhibition for a period of 28 days commencing from 23 January 2002. Representations to the draft plan should be made in writing and will be received up until 8 March 2002. All representations should be sent to The General Manager, Woollahra Municipal Council, PO Box 61 Double Bay 1360.

> JOHN AQUILINA, M.P., Minister for Land and Water Conservation

DESCRIPTION OF RESERVES

Lyne Park

Land District – Metropolitan; LGA – Woollahra; Parish – Alexandria; County – Cumberland

Crown land dedicated for War Memorial D500326 on 10 August 1934 being Lot 7061 DP 752011.

Crown land dedicated for Public Recreation D500336 on 2 August 1905 being Lots 7066 and 7076 DP 752011.

Crown land dedicated for Public Recreation D500477 on 23 June 1939 being Lots 1537 and 1538 DP 40022.

Crown land reserved for Public Recreation R 1002262 on 12 February 1999 being Lot 1535 DP 400022 as an interim measure prior to addition to dedicated reserve D500477.

Location: On Sydney Harbour New South Head Road, Rose Bay.

File No: MN98R33

Water Conservation

WATER ACT 1912

AN APPLICATION for an authority under Part 2 of the Water Act 1912 being within a Proclaimed (declared) Local Area under section 5 (4) of the Act.

An Application for an Authority under section 20 of Part 2 of the Water Act, has been received as follows:

Lachlan River Valley

Eric Bruce TAYLOR for a pump on Goobang Creek on Lot 1/430923, Parish of Wolongong, County of Cunningham, for Water supply for irrigation of 25.00 hectares (New Licence –allocation obtained by way of Permanent Transfer Scheme.) (GA2:494395 and GA2:494396) (Ref:70SL90776).

Written Objections specifying grounds thereof, may be made by any statutory authority or local occupier within the proclaimed local area whose interests may be effected must be lodged with the Department within 28 days of the date of this publication as prescribed by the Act.

> D. THOMAS, A/Senior Natural Resource Officer, Central West Region

Department of Land and Water Conservation PO Box 136, Forbes NSW 2871 (02) 6852 1222

WATER ACT 1912

AN APPLICATION for an amended Joint Water Supply Authority under section 20E of the Water Act 1912 has been received from:

Frank Clarence and Joy Ann HATHAWAY, Norman Dudley and Allan Leslie PICCOLI and Alison FORD and John CAPERON for a pump on Topsy Creek and said pump on Rocky Creek Lot 1, DP 118985, Parish Dunoon, County Rous for water supply for farming (spraying) purposes and irrigation of 36 hectares (replacement application – new member, additional purpose, no increase in authorised area or allocation) (Our Ref: 6076559 – GA2: 343305).

Applications for Licences under Section 10 of the Water Act 1912, as amended, have been received from:

David Laurence and Suzanne Joan PEASLEY and PIGEON ORCHARDS PTY LIMITED for a pump on Fawcetts Creek, Lot 315, DP 869678, Parish Fairy Mount, County Rous for irrigation of 8 hectares (45 megalitres) (part replacement application – split of existing licence, no increase in authorised area or allocation) (Our Ref: 6111760).

MISTRAL PTY LIMITED and Gerda PINTER for a dam and a pump on an unnamed watercourse Lot 16, DP 746743, Parish Lismore, County Rous for conservation of water and irrigation of 53 hectares (replacement application to replace Joint Water Supply Authority, no increase in authorised area or allocation) (Our Ref: 6129546).

Any enquiries regarding the above should be directed to the undersigned (telephone (02) 6640 2000). Written objections specifying the grounds thereof must be lodged within 28 days of the date of this publication as prescribed by the Act.

> G. LOLLBACK, Resource Access Manager

North Coast Region Grafton

WATER ACT 1912

APPLICATIONS under Part 2 within a Proclaimed (declared) Local Area under section 5 (4) of the Water Act 1912.

An application for a licence under section 10 for works within a proclaimed (declared) local area as generally described hereunder has been received from:

Murrumbidgee Valley

SOUTHCORP WINES PTY LIMITED for a pump on the Murrumbidgee River, Lot 3, DP 757242, Parish of Mundarlo, County of Wymyard, for a water supply for irrigation of 42.50 hectares (vines). Licence application as a result of a permanent water transfer of 200 megalitres, no increase in valley allocation. Reference: 40SL70759.

Any enquiries regarding the above should be directed to the undersigned (telephone 0269 530700).

Formal objections to the application specifying the grounds thereof, may be made by any statutory authority or a local occupier within the proclaimed area and must be lodged with the Department's Regional Director at Leeton within the 28 days as fixed by the Act.

S. F. WEBB, Resource Access Manager Murrumbidgee Region

Department of Land and Water Conservation POBox 156, LEETON NSW 2705

WATER ACT 1912

APPLICATIONS for licences under section 10 of the Water Act 1912, as amended, have been received from:

Kim Maria WIDMER – HOARE for a pump on the Wilson River Part Portion 9 being Lot 2, DP 258448, County Macquarie, Parish Cogo for irrigation of 4 hectares (part replacement licence – no increase in authorised area or allocation) (Our Ref: 6127926–GA2: 343272).

David Peter MARKS and Heidi Barbara FALLDING for two pumps on South Arm Creek, Lot 102, DP 754402, County Macquarie, Parish Bulga for irrigation of 30 hectares (part replacement application – split of existing licence, no increase in authorised area or allocation) (Our Ref: 6110623).

Tania Diana FALZON and Vernon Mario FALZON for a dam and a pump on an unnamed watercourse Lot 59, DP 754402 and Part Lot 7, DP 707458 for conservation of water and irrigation of 2 hectares (10 megalitres) (new licence by way of permanent transfer – no increase in authorised area or allocation) (Our Ref: 6123646).

Any enquiries regarding the above should be directed to the undersigned (telephone (02) 6640 2000). Written objections specifying the grounds thereof must be lodged within 28 days of the date of this publication as prescribed by the Act.

> G. LOLLBACK, Resource Access Manager

North Coast Region Grafton

WATER ACT 1912

APPLICATIONS under Part 2 within a Proclaimed (declared) Local Area under section 5(4) of the Water Act 1912.

An application for a licence under section 10 for works within a proclaimed (declared) local area as generally described hereunder has been received from:

Murrumbidgee Valley

YANGA PTY LIMITED for a pump Talpee Creek, Lot 1, DP 548896 and a bywash dam on Talpee Creek, Lot 1, DP 548896 and Crown Land, all Parish of Talpee, County of Caira for a water supply for stock and domestic purposes and irrigation of 162 hectares (forage sorghum, oats). Replacement licence – increase in pump capacity. 40SL70754.

Peter Damien Joseph TUOHEY for a pump on the Murrumbidgee River, Lot 70, DP 750895, Parish of Mulburruga, County Boyd for irrigation of 0.5 hectares (corn, wheat, faba beans, canola). New Licence – allocation by way of permanent transfer. 40SL70755.

Henry Alan PURCELL for a dam on Brungle Creek, Lots 104 and 105, DP 750976 and a water race on Brungle Creek Lots 105 and 167, DP 750976, Parish of Brungle, County of Buccleuch for a water supply for stock and domestic purposes, irrigation of 1.5 hectares (pasture) and supply of water for stock and domestic purposes to the occupier of Lot 73, DP 750976. Replacement Licence. 40SL70732.

Any enquiries regarding the above should be directed to the undersigned (telephone 0269 530700).

Formal objections to the application specifying the grounds thereof, may be made by any statutory authority or a local occupier within the proclaimed area and must be lodged with the Department's Regional Director at Leeton within the 28 days as fixed by the Act.

S.F. WEBB, Water Access Manager Murrumbidgee Region

Department of Land and Water Conservation PO Box 156, LEETON NSW 2705

WATER ACT 1912

AN APPLICATION for a licence under Part 5 of the Water Act 1912, as amended, has been received as follows:

Murrumbidgee Valley

Catherine Mary and Brian Raymond GAIRN for a bore on Lot 11, DP 856812, Parish of Tumbarumba, County of Wynyard for a water supply for irrigation of 8.5 hectares (grapes) and farming purposes (frost protection). New Licence. 40BL188508.

Adam Gregory JENKINS, Leonard Claude JENKINS and Dianne JENKINS for a bore on Lot 2, DP 216075, Parish of Mundowy, County of Mitchell for a water supply for stock and domestic purposes, aquaculture and irrigation of approximately 60 hectares (lucerne). New Licence. 40BL188530.

Norman James WHYTE and Marian Therese HUBBARD for a bore on Lot 163, DP 754561, Parish Mundowy, County of Mitchell for a water supply for irrigation of 9 hectares (oates, lucerne, clover), recreation purposes (Collingullie Football Oval) and supply of stock and domestic water to properties "Ashburton", "Ballymoran", "Ballymoran West", Collengrove" and "Uri Park".

Bernard Murray JOHNSON and Deborah Jeanette JOHNSON for a bore on Lot 2, DP 802464, Parish of Nanima, County of Murray for a water supply for stock and domestic purposes and irrigation of 20 hectares (pasture, lucerne). New Licence. 40BL188529.

Ross Gordon and Fay Louise RAE for a bore on Lot 212, DP 786706, Parish of Hume, County of Murray for stock and domestic purposes and irrigation of 2 hectares (hazelnut and oak trees). New Licence. 40BL188513.

Written submissions of support or objections with grounds stating how your interest may be affected must be lodged before 8 March 2002 as prescribed by the Act.

> S.F. WEBB, Water Access Manager Murrumbidgee Region

Department of Land and Water Conservation PO Box 156, LEETON NSW 2705

Department of Mineral Resources

MINING ACT 1992

ORDER

I, Professor MARIE BASHIR, A.C., Governor of the State of New South Wales, with the advice of the Executive Council and in pursuance of the provisions of the Mining Act, 1992, do by this my Order, revoke, in part, the Order dated the 21st November 1990, published in the *Government Gazette* Special Supplement of 14th December 1990 on page 11144, particularised as Reserve No. 3200A as described in the Schedule below.

Signed at Sydney this 16th day of January 2002

MARIE BASHIR, Governor

By Her Excellency's Command,

EDWARD OBEID, M.L.C., Minister for Mineral Resources

SCHEDULE

Land District – Walgett North; Shire – Walgett

Map Sheet Lightning Ridge 8439 (1:100000)

All that piece or parcel of land having an area of about 2 hectares and shown as portion ML18 on plan catalogued M26954 in the Department of Mineral Resources.

RENEWAL OF A CERTAIN AUTHORITY

NOTICE is given that the following authority has been renewed:

(C92-0253)

Authorisation No. 459, COAL AND ALLIED OPERATIONS PTY LIMITED (ACN 000 023 656), Counties of Brisbane and Durham, Map Sheet (9033), area of 3320 hectares, for a further term until 8 April, 2003. Renewal effective on and from 14 January, 2002.

EDWARD OBEID, M.L.C., Minister for Mineral Resources

WITHDRAWAL OF AN APPLICATION FOR RENEWAL

NOTICE is given that the application for renewal in respect of the following authority has been withdrawn:

(T96-0370)

Mining Purposes Lease No. 1229 (Act 1906), DAVID MITCHELL (NSW) PTY LTD (ACN 004 776 989), Parish of Kullatine, County of Dudley, Map Sheet (9435-4-N), area of 3870 square metres. The authority ceased to have effect on 25 January, 2002.

EDWARD OBEID, M.L.C., Minister for Mineral Resources

Department of Planning

Albury Local Environmental Plan 2000 (Amendment No 6)

under the

Environmental Planning and Assessment Act 1979

I, the Minister for Planning, make the following local environmental plan under the *Environmental Planning and Assessment Act 1979*. (S00/01866/S69)

ANDREW REFSHAUGE, M.P., Minister for Planning Clause 1 Albury Local Environmental Plan 2000 (Amendment No 6)

Albury Local Environmental Plan 2000 (Amendment No 6)

1 Name of plan

This plan is Albury Local Environmental Plan 2000 (Amendment No 6).

2 Aims of plan

This plan aims to reclassify a number of parcels of land owned by Albury City Council from community to operational land.

This plan also aims to facilitate commercial development within the Albury Regional Centre Zone and to provide that development on certain parcels of land within that Zone must not be carried out unless the existing number of public car parking spaces on those parcels is preserved.

3 Land to which plan applies

This plan applies to Lot 2, DP 607859, Lot 1, DP 1007152 (being the plan of consolidation of Lot C, DP 37943, Lot 1, DP 581119, Lots 1 and 2, DP 538172, Lot 60, DP 602005, Lot 12, DP 532621, Lot 1, DP 784791, Lots A, B, C and D and ROW shown in DP 151339 (ROW being the residue of Conveyance No 4 Book 290), and ROWs shown in DP 37943, DP 155208 and DP 154602), Lot 1, DP 803753, Lot 2, DP 593932, Lot 1, DP 574825, Lot 2, DP 592880 and Lot 6, DP 758013.

4 Amendment of Albury Local Environmental Plan 2000

Albury Local Environmental Plan 2000 is amended as set out in Schedule 1.

Albury Local Environmental Plan 2000 (Amendment No 6)

Amendments

Schedule 1

Schedule 1 Amendments

(Clause 4)

[1] Clause 64A

Insert after clause 64:

64A Development of certain land bordered by Kiewa, Smollett and Olive Streets and Volt Lane

- (1) This clause applies to Lot 2, DP 607859 and Lot 1, DP 1007152 (being the plan of consolidation of Lot C, DP 37943, Lot 1, DP 581119, Lots 1 and 2, DP 538172, Lot 60, DP 602005, Lot 12, DP 532621, Lot 1, DP 784791, Lots A, B, C and D and ROW shown in DP 151339 (ROW being the residue of Conveyance No 4 Book 290) and ROWs shown in DP 37943, DP 155208 and DP 154602), being land bordered by Kiewa Street, Smollett Street, Olive Street and Volt Lane.
- (2) Despite any other provision of this plan the consent authority must not grant consent to development on land to which this clause applies that is public land (within the meaning of the *Local Government Act 1993*) unless the consent authority is satisfied that after the carrying out of the development the land will retain the same number of public car parking spaces as existed prior to the carrying out of the development.

[2] Schedule 7 Classification or reclassification of public land as operational

Insert at the end of Part 2 of Schedule 7:

Lot 2, DP 607859, Lot 1, DP 1007152 (being the plan of consolidation of Lot C, DP 37943, Lot 1, DP 581119, Lots 1 and 2, DP 538172, Lot 60, DP 602005, Lot 12, DP 532621, Lot 1, DP 784791, Lots A, B, C and D and ROW shown in DP 151339 (ROW being the residue of Conveyance No 4 Book 290), ROWs shown in DP 37943, DP 155208 and DP 154602), Lot 1, DP 803753, Lot 2, DP 593932, Lot 1, DP 574825, Lot 2, DP 592880 and Lot 6, DP 758013—Albury Local Environmental Plan 2000 (Amendment No 6).

Hornsby Shire Local Environmental Plan 1994 (Amendment No 69)

under the

Environmental Planning and Assessment Act 1979

I, the Minister for Planning, make the following local environmental plan under the *Environmental Planning and Assessment Act 1979*. (S96/01758/S69)

ANDREW REFSHAUGE, M.P., Minister for Planning

e01-148-p02.803

Clause 1

Hornsby Shire Local Environmental Plan 1994 (Amendment No 69)

1 Name of plan

This plan is *Hornsby Shire Local Environmental Plan 1994* (Amendment No 69).

2 Aims of plan

This plan aims to exclude accessways, rights of carriageway and the like from the site area for the purposes of calculating the floorspace ratio applicable to land within the low density residential zones under *Hornsby Shire Local Environmental Plan 1994*.

3 Land to which plan applies

This plan applies to all land within the Hornsby local government area that is within a low density residential zone.

4 Amendment of Hornsby Shire Local Environmental Plan 1994

Hornsby Shire Local Environmental Plan 1994 is amended by inserting at the end of clause 15 (Floorspace ratio):

- (4) **Exclusion of certain areas in low density residential zones** For the purposes of this clause, the area of any accessway, right of carriageway or the like is to be excluded from the site area for the purposes of calculating the floorspace ratio for land within any of the following zones:
 - (a) the Residential A (Low Density) Zone,
 - (b) the Residential AA (Low Density—Aquaculture) Zone,
 - (c) the Residential AM (Low Density—Medical Support) Zone,
 - (d) the Residential AR (Low Density—Rural Village) Zone,
 - (e) the Residential AS (Low Density—Sensitive Lands) Zone,
 - (f) the Residential AT (Low Density—Tourist Village) Zone.

770

Kempsey Local Environmental Plan 1987 (Amendment No 71)

under the

Environmental Planning and Assessment Act 1979

I, the Minister for Planning, make the following local environmental plan under the *Environmental Planning and Assessment Act 1979*. (G00/00039/PC)

ANDREW REFSHAUGE, M.P., Minister for Planning

e01-297-p01.809

Clause 1 Kempsey Local Environmental Plan 1987 (Amendment No 71)

Kempsey Local Environmental Plan 1987 (Amendment No 71)

1 Name of plan

This plan is *Kempsey Local Environmental Plan 1987 (Amendment No 71)*.

2 Aims of plan

This plan aims:

- (a) to allow, with the consent of Kempsey Shire Council, the carrying out of development on part of the land to which this plan applies for the purpose of a cemetery and crematorium, and
- (b) to introduce a new zone into *Kempsey Local Environmental Plan 1987*, being Zone No 7 (b) (the Environmental Protection (Habitat) Zone), and
- (c) to rezone the remainder of the land to the new zone so as to provide for the protection of the environmental qualities and values of natural habitats of that land.

3 Land to which plan applies

- (1) To the extent that this plan allows an additional use, it applies to so much of Lot 36, DP 1011989, Crottys Lane, Yarravel, as is within Zone No 1 (d) and shown coloured light brown, edged heavy black and lettered "1 (d)" on the map marked "Kempsey Local Environmental Plan 1987 (Amendment No 71)" deposited in the office of Kempsey Shire Council.
- (2) To the extent that this plan rezones land, it applies to so much of Lot 36, DP 1011989, Crottys Lane, Yarravel, as is within Zone No 7 (b) and shown coloured light green, edged heavy black and lettered "7 (b)" on that map.

4 Amendment of Kempsey Local Environmental Plan 1987

Kempsey Local Environmental Plan 1987 is amended as set out in Schedule 1.

Kempsey Local Environmental Plan 1987 (Amendment No 71)

Amendments

Schedule 1

Schedule 1 Amendments

(Clause 4)

[1] Clause 5 Interpretation

Insert in appropriate order in the definition of *the map* in clause 5 (1):

Kempsey Local Environmental Plan 1987 (Amendment No 71)

[2] Clause 8 Zones indicated on the map

Insert in appropriate order:

Zone No 7 (b) (Environmental Protection (Habitat) Zone)—coloured light green, edged heavy black and lettered "7 (b)".

[3] Clause 9 Zone objectives and development control table

Insert in appropriate order in the Table to the clause:

Zone No 7 (b) (Environmental Protection (Habitat) Zone)

1 Objectives of zone

The objectives are:

- (a) to protect the environmental qualities and values of natural habitats, and
- (b) to permit the roads and services to cross habitat areas in a manner that has minimal adverse impacts on habitat values.

2 Without development consent

Nil.

3 Only with development consent

Advertisements; recreation areas (other than sporting fields); roads; utility installations (other than radio or television transmission towers).

Kempsey Local Environmental Plan 1987 (Amendment No 71)

Schedule 1 Amendments

4 Prohibited

Any purpose other than a purpose included in Item 3.

[4] Clause 62

Insert in appropriate order:

62 Development at Crottys Lane, Yarravel

- (1) This clause applies to so much of Lot 36, DP 1011989, Crottys Lane, Yarravel, as is within Zone No 1 (d) and shown coloured light brown, edged heavy black and lettered "1 (d)" on the map marked "Kempsey Local Environmental Plan 1987 (Amendment No 71)".
- (2) Nothing in this plan prevents the Council from granting consent to the carrying out of development on the land to which this clause applies for the purpose of a cemetery and crematorium, subject to subclause (3).
- (3) Before granting consent under subclause (2), the Council must consider the impact of the proposed access route to the land on habitat trees identified in the document entitled *Threatened Species and SEPP 44—Koala Habitat Assessment of Proposed Cemetery and Associated Facilities* undertaken for the Council by Jason Berrigan and dated September 1999, that document being available for inspection from the office of the Council.

Liverpool Local Environmental Plan 1997 (Amendment No 73)

under the

Environmental Planning and Assessment Act 1979

I, the Minister for Planning, make the following local environmental plan under the *Environmental Planning and Assessment Act 1979*. (P99/00240/PC)

ANDREW REFSHAUGE, M.P., Minister for Planning

e01-362-p02.803

Clause 1

Liverpool Local Environmental Plan 1997 (Amendment No 73)

1 Name of plan

This plan is *Liverpool Local Environmental Plan 1997 (Amendment No 73)*.

2 Aim of plan

(1) This plan aims to allow ecologically sustainable development of the land at Voyager Point to which this plan applies and, in particular, to require development to be carried out subject to restrictions that will protect the natural environment at Voyager Point.

That land has been identified as having high ecological and conservation value. It supports a diverse range of native vegetation, including rare and threatened plants. The land is also the habitat of, and a refuge and corridor for, a number of species of native fauna.

- (2) The strategy used to achieve that aim is:
 - (a) to zone the land to which this plan applies to the Environment Protection—Bushland zone under *Liverpool Local Environmental Plan 1997* (the 1997 plan) so that the restrictions on land uses in that zone will apply, and
 - (b) to apply clause 16 (1) and (2) of the 1997 plan to the land, which will require the consent authority to have regard to conserving vegetation and protecting native animals, preserving the scenic qualities of the locality and other particular environmental impacts when granting consent for any development of the land.

Note. See clause 4 which amends the definition of *The Map* in the 1997 plan by adding the description of an overlay amending map. The overlay map shows the new zoning of the land and applies clause 16 (1) because it shows the land with vertical and horizontal hatching. Clause 16 (2) will apply because this plan adds the land to Schedule 9 to the 1997 plan.

Liverpool Local Environmental Plan 1997 (Amendment No 73)

Clause 3

3 Land to which plan applies

This plan applies to land adjacent to Sirius Road, Voyager Point, known as Lot 72, DP 661069 and Lot 75, DP 67236, and is shown edged heavy black and numbered "7 (b)" on the map marked "Liverpool Local Environmental Plan 1997 (Amendment No 73)" kept at the office of Liverpool City Council.

That land was excluded from *Liverpool Local Environmental Plan 1997* under section 70 (4) of the *Environmental Planning and Assessment Act 1979* before that plan was made, and is now being brought under the controls in the 1997 plan.

4 Amendment of Liverpool Local Environmental Plan 1997

Liverpool Local Environmental Plan 1997 is amended:

(a) by inserting in clause 6(1) in appropriate order in the definition of *The Map*:

Liverpool Local Environmental Plan 1997 (Amendment No 73)

(b) by inserting at the end of Schedule 9 the following matter:

Lot 72, DP 661069Sirius Road, Voyager PointLot 75, DP 67236Sirius Road, Voyager Point

776

under the

Environmental Planning and Assessment Act 1979

I, the Minister for Planning, make the following local environmental plan under the *Environmental Planning and Assessment Act 1979*. (W01/00065/PC)

ANDREW REFSHAUGE, M.P., Minister for Planning

e01-167-p02.811

Clause 1

City of Shoalhaven Local Environmental Plan 1985 (Amendment No 185)

1 Name of plan

This plan is *City of Shoalhaven Local Environmental Plan 1985* (*Amendment No 185*).

2 Aims of plan

This plan aims to set out the lot densities applicable to the development of certain land within zone No 1 (c) under *City of Shoalhaven Local Environmental Plan 1985*.

3 Land to which plan applies

This plan applies to certain land shown edged heavy black on the map marked "City of Shoalhaven Local Environmental Plan 1985 (Amendment No 185)" deposited in the office of the Council of the City of Shoalhaven.

4 Amendment of City of Shoalhaven Local Environmental Plan 1985

City of Shoalhaven Local Environmental Plan 1985 is amended as set out in Schedule 1.

Amendments

Schedule 1

Schedule 1 Amendments

(Clause 4)

[1] Clause 12A

Insert after clause 12:

12A Lot densities—Zone No 1 (c)

- (1) This clause applies to land within Zone No 1 (c) as shown edged heavy black on the map marked "City of Shoalhaven Local Environmental Plan 1985 (Amendment No 185)".
- (2) Despite clause 12 (3) (b) (iii), the Council must not grant consent to the subdivision of land within Zone No 1 (c) unless:
 - (a) the proposed subdivision is consistent with the specific objectives and performance criteria for the relevant land set out in Schedule 13, and
 - (b) each lot created by the proposed subdivision has a ratio of depth to frontage that is satisfactory to the Council, and
 - (c) there will be practical and legal access to each lot created by the proposed subdivision.
- (3) In Schedule 13, *holding* means that part of a lot, portion or parcel of land within Zone No 1 (c) existing on the date of commencement of *City of Shoalhaven Local Environmental Plan 1985 (Amendment No 127)* and, where a person owned two or more adjoining lots, portions or parcels of land on that day, the aggregation of those lots, portions or parcels.

Schedule 1 Amendments

[2] Schedule 13

Insert after Schedule 12:

Schedule 13

(Clause 12A)

1 BERRY—BEACH ROAD AREA

Specific objectives

Conservation

1 To retain the conservation values of the remnant coastal forest vegetation in the area and to ensure that development does not reduce those values.

Lifestyle and rural character

- 2 To recognise the presence of prime crop and pasture land in the area and to provide opportunities for small scale part time farming.
- 3 To prevent ribbon development along Beach Road and Agars Lane.

Services

4 To provide only a basic level of services to the area in keeping with its low development potential and the potential impact of reticulated water supply on waste water volumes.

Performance criteria

Performance criteria

- 1 To ensure that:
 - (a) no lot created is less than 10 hectares in area, and
 - (b) the overall density of lots to be created from a holding is no greater than 1 lot per 10 hectares of land.

Amendments

Schedule 1

2 BERRY-BUNDEWALLAH ROAD AREA

Specific objectives

Lifestyle and rural character

1 To provide for a primarily non-agricultural lifestyle.

Performance criteria

Performance criteria

- 1 To ensure that:
 - (a) no lot created is less than 1 hectare in area, and
 - (b) the overall density of lots to be created from a holding is no greater than 4 lots per 10 hectares of land or part of 10 hectares of land.

3 BOMADERRY—PRINCES HIGHWAY AREA

Performance criteria

1 To ensure that no lot created is less than 1 hectare in area.

4 EAST NOWRA—WORRIGEE ROAD AREA

Performance criteria

1 To ensure that no lot created is less than 1 hectare in area.

5 FALLS CREEK—PARMA ROAD AREA

Performance criteria

1 To ensure that no lot created is less than 1 hectare in area.

6 KANGAROO VALLEY—NUGENTS CREEK AREA

Performance criteria

1 To ensure that no lot created is less than 2 hectares in area.

7 LAKE CONJOLA—CONJOLA PARK AREA

Performance criteria

1 To ensure that no lot created is less than 2 hectares in area.

8 MILTON—GARRADS LANE AREA

Performance criteria

1 To ensure that no lot created is less than 10 hectares in area.

9 MILTON—LITTLE FOREST ROAD

Specific objectives

Bush fire

1 To recognise the potential for periodic bush fire in the locality particularly the western part of the area adjoining State forest and to ensure that adequate protection measures are provided.

Lifestyle and rural character

- 2 To provide opportunities for a non-agricultural lifestyle at low density north of Little Forest Road and higher densities south of Little Forest Road.
- 3 To retain the wooded character of the area.
- 4 To prevent ribbon development along Little Forest Road.

Catchment management

5 To retain as much vegetation cover as possible and avoid development on steep slopes so as to minimise erosion potential.

Performance criteria

Performance criteria

- 1 To ensure that:
 - (a) no lot created is less than 1 hectare in area, and

Amendments

Schedule 1

- (b) the overall density of lots created from each holding is no greater than 1 lot per 10 hectares of land or part of 10 hectares of land north of Little Forest Road, and 3 lots per 10 hectares of land or part of 10 hectares of land south of Little Forest Road, and
- (c) development does not occur on land with slope in excess of 20% (1:5).

10 MILTON—MATRON PORTER DRIVE

Performance criteria

1 To ensure that no lot created is less than 1 hectare in area.

11 SOUTH NOWRA—CENTRAL AVENUE AREA

Performance criteria

1 To ensure that no lot created is less than 2 hectares in area.

12 WANDANDIAN—WANDEAN ROAD AREA

Specific objectives

Bush fire

1 To recognise the potential for periodic bush fire in the locality and to ensure that adequate bush fire protection measures are provided for the area as a whole and for each individual development.

Flooding

2 To recognise that the broad stream valleys in the area are subject to periodic inundation and to ensure that these are kept free from development.

Water quality and catchment management

3 To recognise the sensitivity of St Georges Basin to increased sediment and nutrient loads and to maintain a high quality of surface run-off and ground water leaving the area.

Schedule 1 Amendments

4 To retain as much as possible of the natural vegetation in the area and to minimise soil disturbance.

Rural character

5 To provide for a low density of lots in a relatively isolated setting with a mixture of cleared and wooded sites.

Services

6 To provide for only a basic level of services consistent with the relative isolation of the area and the sensitivity of the catchment.

Performance criteria

Performance criteria

- 1 To ensure that no lot created is less than 2 hectares in area, and
 - (a) the overall density of lots created from each holding is not greater than 1 lot per 10 hectares of land, or
 - (b) in the case of a holding between 4 and 19 hectares, the holding is subdivided into no more than 2 lots.

13 TAPITALLEE (FORMERLY WEST CAMBEWARRA)— ILLAROO ROAD AREA

Specific objectives

Bush fire

1 To recognise the potential for periodic bush fire in the locality and to ensure that adequate bush fire protection measures are provided, particularly for the area south of Illaroo Road and for each individual development in that area.

Lifestyle and rural character

- 2 To recognise the presence of prime crop and pasture land and to provide opportunities for small scale part time farming.
- 3 To provide for a non-agricultural lifestyle primarily south of Illaroo Road.

784

Amendments

Schedule 1

4 To ensure that ribbon development does not occur along Illaroo Road.

Landscape and visual management

- 5 To retain as much as possible of the native vegetation in the area.
- 6 To maintain the agricultural landscape north of Illaroo Road.
- 7 To ensure that development does not take place on prominent ridges.

Conservation/Biodiversity

8 To recognise the need to conserve strategic vegetation communities and the presence of biodiversity habitat south of Illaroo Road.

Services

9 To provide only a basic level of services to the area in keeping with its low development potential and the potential impact of reticulated water supply on waste water volumes.

Performance criteria

Performance criteria

- 1 To ensure that:
 - (a) no lot created is less than 1 hectare in area, and
 - (b) the overall density of lots created from each holding is no greater than 1 lot per 10 hectares of land north of Illaroo Road, and 4 lots per 10 hectares south of Illaroo Road, or, if a holding is between 3 and 5 hectares in area and is located south of Illaroo Road, the overall number of lots created from the holding is no more than two lots, and
 - (c) development will not take place on land greater than 20% (1:5) in slope so as to minimise erosion potential, and
 - (d) development will not take place closer than 50 metres from Bangalee and Tapitallee Creeks and from Illaroo Road, and

Schedule 1 Amendments

(e) subdivision will not result in more than 86 additional lots since 16 July 1999.

14 WEST ULLADULLA—SLAUGHTERHOUSE ROAD AREA

Performance criteria

1 To ensure that no lot created is less than 1 hectare in area.

15 YATTE YATTAH—POINTER ROAD AREA

Specific objectives

Bush fire

1 To recognise the potential for periodic bush fire in the locality and to ensure that adequate bush fire protection measures are provided for the area as a whole and for each individual site.

Lifestyle and rural character

2 To provide for non-agricultural lifestyle opportunities in a timbered setting by clustering lots to maximise bush fire protection and reduce the amount of clearing of natural vegetation.

Performance criteria

Performance criteria

- 1 To ensure that:
 - (a) no lot created is less than 1 hectare in area,
 - (b) the overall density of lots created from a holding within the area is no greater than 1 lot per 10 hectares of land or part of 10 hectares of land.

Amendments

Schedule 1

16 TOMERONG—BATTUNGA DRIVE

Specific objectives

Bush fire

1 To recognise the potential for periodic bush fire in the locality and to ensure that adequate bush fire protection measures are provided for the area as a whole and for each individual development.

Services

2 To provide only a basic level of services to the area in keeping with its low development potential.

Performance criteria

Performance criteria

1 To ensure that no lot created is less than 1 hectare in area.

Sutherland Shire Local Environmental Plan 2000 (Amendment No 8)

under the

Environmental Planning and Assessment Act 1979

I, the Minister for Planning, make the following local environmental plan under the *Environmental Planning and Assessment Act 1979*. (S01/00397/S69)

ANDREW REFSHAUGE, M.P., Minister for Planning

e01-102-p02.809

Clause 1

Sutherland Shire Local Environmental Plan 2000 (Amendment No 8)

1 Name of plan

This plan is Sutherland Shire Local Environmental Plan 2000 (Amendment No 8).

2 Aims of plan

This plan aims to rezone the land to which this plan applies from Zone 2 (c) Residential to Zone 6 (a) Public Recreation under *Sutherland Shire Local Environmental Plan 2000*.

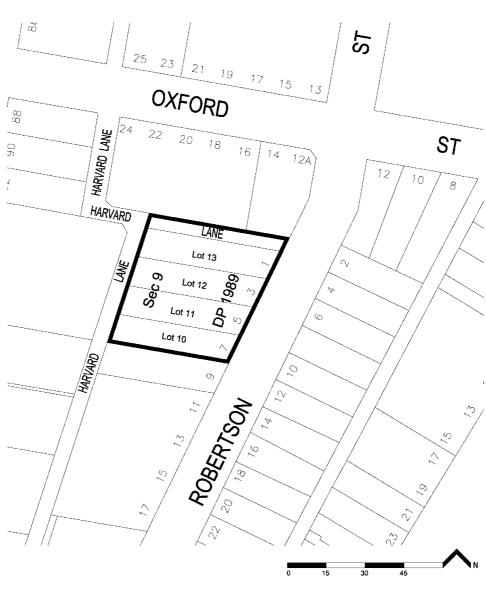
3 Land to which plan applies

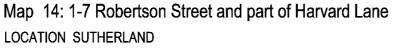
This plan applies to Lots 10–13, Section 9, DP 1989, known respectively as Nos 7, 5, 3 and 1 Robertson Street and part of Harvard Lane, Sutherland, as shown edged heavy black on the map marked "Map 14: 1–7 Robertson Street and part of Harvard Lane" deposited in the office of Sutherland Shire Council.

4 Amendment of Sutherland Shire Local Environmental Plan 2000

Sutherland Shire Local Environmental Plan 2000 is amended by inserting in Schedule 7 in numerical order of maps the following map:

Sutherland Shire Local Environmental Plan 2000 (Amendment No 8) Clause 4





6 (a) Public Recreation

Wingecarribee Local Environmental Plan 1989 (Amendment No 110)

under the

Environmental Planning and Assessment Act 1979

I, the Minister for Planning, make the following local environmental plan under the *Environmental Planning and Assessment Act 1979*. (W01/00062/S69)

ANDREW REFSHAUGE, M.P., Minister for Planning

e01-319-p03.811

Clause 1

Wingecarribee Local Environmental Plan 1989 (Amendment No 110)

This plan is Wingecarribee Local Environmental Plan 1989 (Amendment No 110).

2 Aim of plan

This plan aims to amend *Wingecarribee Local Environmental Plan 1989* to permit development for the purpose of refreshment rooms operated in conjunction with wineries on land to which this plan applies.

3 Land to which plan applies

This plan applies to land in the Wingecarribee local government area that is within Zone No 1 (b) (Rural "B" Zone), Zone No 7 (a) (Environmental Protection Zone) or Zone No 7 (b) (Environmental Protection (Landscape Conservation) Zone) under *Wingecarribee Local Environmental Plan 1989*.

4 Amendment of Wingecarribee Local Environmental Plan 1989

Wingecarribee Local Environmental Plan 1989 is amended as set out in Schedule 1.

¹ Name of plan

Wingecarribee Local Environmental Plan 1989 (Amendment No 110)

Amendments

Schedule 1

Schedule 1 Amendments

(Clause 4)

[1] Clause 9 Zone objectives and development control table

Omit "refreshment rooms;" from item 4 of the matter relating to Zone No 1 (b) in the Table to the clause.

[2] Clause 9, Table

Insert "refreshment rooms," in alphabetical order in item 3 of the matter relating to Zones Nos 7 (a) and 7 (b).

[3] Clause 16CB

Insert after clause 16CA:

16CB Refreshment rooms operated in conjunction with wineries within Zone No 1 (b), 7 (a) or 7 (b)

- (1) This clause applies to land within Zone No 1 (b), 7 (a) or 7 (b).
- (2) Despite any other provision of this plan, the Council may grant consent for the carrying out of development on the land to which this clause applies for the purpose of a refreshment room only if it is to be operated in conjunction with a winery on the same parcel of land, being a winery for which consent has been granted by the Council in accordance with clauses 16C and 16CA or for which consent has otherwise been granted by the Council before 31 August 2000.
- (3) The Council must not grant consent for the carrying out of development referred to in subclause (2) unless it is satisfied that adequate provision has been made for:
 - (a) the refreshment room to operate at all times only in conjunction with the winery, and
 - (b) the refreshment room to remain at all times ancillary to the winery in terms of the extent of activity, and

Schedule 1	Amendments
------------	------------

- (c) the disposal of all effluent water and stormwater runoff arising from the refreshment room without any risk of contamination to any watercourse or groundwater supply and in such a way as to ensure that there is a neutral or beneficial effect on surface water and groundwater quality, and
- (d) the operation of the refreshment room to be carried out in accordance with a water cycle management plan incorporating provisions for the control of soil erosion, and
- (e) the refreshment room to be separated from any watercourses or waterbodies located on the land or any adjoining land by the establishment of a vegetated riparian protection zone (planted with locally indigenous species) along the foreshores of those watercourses or waterbodies on the land, in such a way as to assist in preventing water quality degradation and to assist in the protection of fish habitats (as set out in the *Hawkesbury-Nepean River System Habitat Protection Plan No 3*), and
- (f) vehicular access to be provided to the refreshment room, being vehicular access that connects with the classified road network via a local road (where available) that has the capability to adequately accommodate such vehicular access, and
- (g) all car parking and vehicular manoeuvring areas associated with the refreshment room to be located wholly on the same parcel of land as the refreshment room and to be constructed of materials that ensure all weather access is available at all times, and
- (h) the proposal to not significantly impact, compromise or degrade the ecological, Aboriginal heritage, wetland, conservation, landscape, cultural or catchment values of the locality, and
- (i) restricting the hours of operation of the refreshment room so as to take account of neighbourhood amenity and the proximity and type of adjacent land uses, and
- (j) waste management, and
- (k) food hygiene.

Wingecarribee Local Environmental Plan 1989 (Amendment No 110)

Amendments

Schedule 1

- (4) The Council must not grant consent for the carrying out of development referred to in subclause (2) unless the refreshment room:
 - (a) has a total floor area of not more than 250 square metres, and
 - (b) has a floor area less than that of the winery building or complex on the same land, and
 - (c) does not exceed the height of the winery on the same land, and
 - (d) does not generate noise at a level greater than 5 dB(A) above existing ambient noise levels at the boundary of the land on which it is located.

ENVIRONMENTAL PLANNING AND ASSESSMENT ACT 1979 DECLARATION

I, the Minister for Planning, under section 76A(7) of the Environmental Planning and Assessment Act 1979, having formed the opinion that development on the land listed in the Schedule to this Declaration is of State environmental planning significance, declare it to be State significant development.

This declaration takes effect on the day the declaration is gazetted.

Michael Egan, M.L.C., Acting Minister for Planning

Sydney 5 February, 2002

Schedule 1

• All **urban and/or tourism development** on Lot 2 DP 1016146, Barlings Beach, Tomakin.

Roads and Traffic Authority

Roads Act 1993

Notice under Clause 17 of the Road Transport (Mass, Loading and Access) Regulation, 1996

Newcastle City Council, in pursuance of Division 2 of Part 3 of the *Road Transport (Mass, Loading and Access) Regulation 1996*, by this Notice, specify the routes and areas on or in which B-Doubles may be used subject to any requirements or conditions set out in the Schedule.

P Sylvester for Janet Dore General Manager Newcastle City Council (by delegation from the Minister for Roads)

Schedule

1. Citation

This Notice may be cited as the Newcastle City Council B-Doubles Notice No 1/2002.

2. Commencement

This Notice takes effect on the date of gazettal.

3. Effect

This Notice remains in force until 01/01/2007 unless it is amended or repealed earlier.

4. Application

4.1 This Notice applies to B-Doubles which comply with Schedule 1 to the Road Transport (Mass, Loading and Access) regulation 1996 and Schedule 4 to the Road Transport (Vehicle Registration) Regulation 1998.

1. Routes

B-Double routes within the Newcastle City Council

Туре	Road No	Road Name	Starting point	Finishing point	Conditions
25	000	The Avenue,	Hannell St	Milford St	
		Maryville			
25	000	Milford St, Islington	The Avenue	Annie St	

ROADS ACT 1993

Section 10

Notice of Dedication of Land as Public Road at Hollydeen in the Muswellbrook Shire Council area

THE Roads and Traffic Authority of New South Wales dedicates the land described in the schedule below as public road under section 10 of the Roads Act 1993.

D J Lorschy Manager, Statutory Processes, Roads and Traffic Authority of New South Wales.

SCHEDULE

All that piece or parcel of land situated in the Muswellbrook Shire Council area, Parish of Denman and County of Brisbane, shown as Lot 9 Deposited Plan 264517.

(RTA Papers: 305.134).

ROADS ACT 1993

Section 10

Notice of Dedication of Land as Public Road at Kankool in the Murrurundi Shire Council area

THE Roads and Traffic Authority of New South Wales dedicates the land described in the schedule below as public road under section 10 of the Roads Act 1993.

D J Lorschy Manager, Statutory Processes, Roads and Traffic Authority of New South Wales.

SCHEDULE

All that piece or parcel of land situated in the Murrurundi Shire Council area, Parish of Temi and County of Buckland, shown as Lot 2 Deposited Plan 538596.

(RTA Papers: 9/303.1166).

ROADS ACT 1993

Section 10

Notice of Dedication of Land as Public Road at Brummagen Creek in the Dubbo City and Narromine Shire Council areas

THE Roads and Traffic Authority of New South Wales dedicates the land described in the schedule below as public road under section 10 of the Roads Act 1993.

D J Lorschy Manager, Statutory Processes, Roads and Traffic Authority of New South Wales.

SCHEDULE

All those pieces or parcels of land situated in the Narromine Shire Council area, Parish of Narromine and County of Narromine, shown as Lots 10 and 11 Deposited Plan 802137; and

ALSO All those pieces or parcels of land situated in the Dubbo City Council area, Parish of Minore and County of Narromine, shown as Lots 15, 16, 17, and 18 Deposited Plan 802137.

(RTA Papers: 7/125.185).

ROADS ACT 1993

Section 10

Notice of Dedication of Land as Public Road at Bulahdelah in the Great Lakes Council area

THE Roads and Traffic Authority of New South Wales dedicates the land described in the schedule below as public road under section 10 of the Roads Act 1993.

D J Lorshy Manager, Statutory Processes, Roads and Traffic Authority of New South Wales.

SCHEDULE

All those pieces or parcels of land situated in the Great Lakes Council area, Parish of Booloombayt and County of Gloucester, shown as Lots 12, 13 and 14 Deposited Plan 251436.

(RTA Papers: 10/410.1344)

ROADS ACT 1993

LAND ACQUISITION (JUST TERMS COMPENSATION) ACT 1991

Notice of Compulsory Acquisition of Land at Casula and Liverpool in the Liverpool City Council area

THE Roads and Traffic Authority of New South Wales by its delegate declares, with the approval of Her Excellency the Governor, that the land described in the schedule below is acquired by compulsory process under the provisions of the Land Acquisition (Just Terms Compensation) Act 1991 for the purposes of the Roads Act 1993.

D J Lorcchy Manager, Statutory Processes Roads and Traffic Authority of New South Wales

SCHEDULE

ALL those pieces or parcels of Council public road situated in the Liverpool City Council area, Parish of St Luke and County of Cumberland, shown as:

Lot 6 Deposited Plan 846610, being part of the land in Certificates of Title Volume 4160 Folios 164, 165 and 166;

Lot 6 Deposited Plan 847277, being part of the land in Certificates of Title Volume 4160 Folios 164, 165 and 166;

Lot 2 Deposited Plan 863170; and

Lot 3 Deposited Plan 863170, being part of the land in Certificate of Title Volume 4207 Folio 212.

(RTA Papers FPP 1M3166; RO 259.12178)

ROADS ACT 1993

LAND ACQUISITION (JUST TERMS COMPENSATION) ACT 1991

Notice of Compulsory Acquisition and Dedication as Public Road of Land at Morundah in the Urana Shire Council area

THE Roads and Traffic Authority of New South Wales by its delegate declares, with the approval of Her Excellency the Governor, that the land described in the Schedule below is acquired by compulsory process under the provisions of the Land Acquisition (Just Terms Compensation) Act 1991 for the purposes of the Roads Act 1993 and further dedicates the land as Public Road under Section 10 of the Roads Act 1993.

D J Lorschy Manager, Statutory Processes Roads and Traffic Authority of New South Wales

SCHEDULE

ALL that piece or parcel of land situated in the Urana Shire Council area, Parish of Waugh and County of Urana, shown as Lot 1 Deposited Plan 1033293, being part of the land in Travelling Stock Reserve No 47691 notified in Government Gazette No 47 of 3 April 1912 on page 2209.

The land is said to be in the possession of the Crown and the Narrandera Rural Lands Protection Board.

(RTA Papers FPP 1M3455; RO 17/453.1152)

Sydney Water

SEWER MAINS

SYDNEY WATER

Sewer Mains

NOTICE is hereby given that sewer mains as described below and shown on plans which may be inspected at the Office shown below and at the Head Office of Sydney Water Corporation, have been laid and are available for connections.

Notice is also given that, in the opinion of Sydney Water, for the identified properties on the plans, it is reasonably practical for sewerage to be discharged.

CITY OF LIVERPOOL, AT CASULA, Contract Number 971995S7, Project Number 3002053. Sewer Lines 1 and 2, inclusive and their appurtenant junctions, serving PERINA CLOSE and KENDALL DRIVE.

CITY OF CAMPELLTOWN, AT GLENFIELD. Contract Number 976900S4, Project Number 3002859. Line 1, inclusive and its appurtenant junctions, sidelines and inlets serving identified properties in BELMONT ROAD.

Subject to the provisions of the Sydney Water Act 1994, the owners of all lands being identified properties on the plans will be liable for payment of sewerage service charges on and from the date of publication of this notice.

VALDIS VIKSNE, Developer Activity Officer, Liverpool Commercial Centre

Dated: 8 February 2002

SYDNEY WATER

Sewer Mains

NOTICE is hereby given that sewer mains as described below and shown on plans which may be inspected at the Office shown below and at the Head Office of Sydney Water Corporation, have been laid and are available for connections.

Notice is also given that, in the opinion of Sydney Water, for the identified properties on the plans, it is reasonably practical for sewerage to be discharged.

CITY/MUNICIPALITY OF DRUMMOYNE, AT FIVE DOCK. Contract Number 971457S6, Project Number 3002611. Property Connection Sewer Line 1, inclusive and its appurtenant junctions, sidelines and inlets serving ELIZABETH STREET.

CITY/MUNICIPALITY OF MANLY, AT SEAFORTH. Contract Number 972665S0, Project Number 3002526. Line 1, inclusive and its appurtenant junctions, sidelines and inlets serving SYDNEY ROAD.

Subject to the provisions of the Sydney Water Act 1994, the owners of all lands being identified properties on the plans will be liable for payment of sewerage

service charges on and from the date of publication of this notice.

MARTHA AMADOR,

Developer Activity Officer, Chatswood.

Dated: 8 February 2002.

WATER MAINS

SYDNEY WATER

Water Mains

NOTICE is hereby given that water mains as described below and shown on plans which may be inspected at the Office shown below and at the Head Office of Sydney Water Corporation, have been laid and are available for connections.

Notice is also given that, in the opinion of Sydney Water, for the identified properties on the plans, it is reasonably practical for water to be supplied.

CITY OF LIVERPOOL, AT HINCHINBROOK. Contract Number 971889W6, Project Number 1001172. Water mains are now laid and capable of serving identified properties in DOTTEREL STREET.

Subject to the provisions of the Sydney Water Act 1994, the owners of all lands being identified properties on the plans will be liable for payment of sewerage service charges on and from the date of publication of this notice.

VALDIS VIKSNE, Developer Activity Officer, Liverpool Commercial Centre

Dated: 8 February 2002

SYDNEY WATER

Water Mains

NOTICE is hereby given that water mains as described below and shown on plans which may be inspected at the Office shown below and at the Head Office of Sydney Water Corporation, have been laid and are available for connections.

Notice is also given that, in the opinion of Sydney Water, for the identified properties on the plans, it is reasonably practical for water to be supplied.

CITY/MUNICIPALITY OF NORTH SYDNEY, AT NORTH SYDNEY. Contract Number 965603W9, Project Number 1001039. Water mains are now laid and capable of serving identified properties in BERRY STREET.

Subject to the provisions of the Sydney Water Act 1994, the owners of all lands being identified properties on the plans will be liable for payment of sewerage service charges on and from the date of publication of this notice.

MARTHA AMADOR, Developer Activity Officer, Chatswood.

Dated: 8 February 2002.

Other Notices

ASSOCIATIONS INCORPORATION ACT 1984

Cancellation Pursuant to Section 55A

TAKE NOTICE that the incorporation of the following associations is cancelled by this notice pursuant to section 55A of the Associations Incorporation Act 1984. The cancellation is effective on 8 February, 2002.

1.Y1240946	Western Suburbs Cardinals Baseball Incorporated
2. Y2071837	Charlestown Multi-Purpose Centre Incorporated
3. Y1539124	Coleambally Land and Water Management Committee Incorporated
4. Y2104900	Wauchope Volleyball Association Incorporated
5. Y0389806	Wagga Wagga Community Transport Incorporated
6. Y2632330	Wah Wah Landcare Incorporated
7. Y0400125	Weethalle Basketball Association Inc
8. Y1554229	Voiceworks Inc
9. Y2024505	Christ is Coming Incorporated
10. Y2045102	Metropolitan East Technology Teachers Association Incorporated
11. Y2506727	Macarthur Women's Guild Incorporated
12. Y0606146	Students Association Sydney College of the Arts Inc
13. Y2729700	Temora and District Enterprise Development Incorporated
14. Y0954705	Tarago Tennis Club Inc
15. Y2317828	Seven Lakes Golf Club Incorporated
16. Y2093137	Kyogle Gymnastics Association Incorporated
17. Y0321805	Inverell Jaycees Inc
18. Y1495019	Mt Pleasant Neighbourhood Centre Incorporated
19. Y2330204	North Coast Disability, Information, Advocacy and Lifestyle Incorporated
20. Y2155534	Manning Swim & Leisure Centre Development Committee Incorporated
21. Y2423047	Marshals League of New South Wales Incorporated
22. Y2630434	The NSW Institute For Local Self Reliance Incorporated
23. Y2724911	The NSW Museums Foundation Incorporated
24. Y1915222	Macquarie Volunteer Rifles Incorporated
25. Y2296902	Narrandera Murrumbidgee Classic Association Incorporated
26. Y2242542	North-Western Sydney Regional Development Organisation Incorporated
27. Y2959727	Northern Beaches Learning Disabilities Support Group Incorporated
28. Y2500941	New South Wales Pasture Variety Committee Incorporated
29. Y2422246	The Seahorse Social Club Incorporated

30. Y1069431	Wagga Housewives Basketball Association Inc
31.Y2730527	Future of Arrawarra Mullaway Incorporated
32. Y2352141	Keren Mishpachot Hagiborim Incorporated
33. Y2759247	Southern Cross University Association of Alumni and Friends Incorporated
34. Y3055729	Youth in Crisis Incorporated
35. Y2866345	Exotic Farm Products Association Incorporated
36. Y1278812	Tamworth Radio Rural Watch Incorporated
	D. B. O'CONNOR , Director-General

Director-General Department of Fair Trading

DISTRICT COURT OF NEW SOUTH WALES

Direction

PURSUANT to section 173 of the District Court Act 1973, I direct that the District Court shall sit in its criminal jurisdiction at the place and time shown as follows:

East Maitland 10.00 a.m. 8 April 2002

Dated this 5th day of February 2002.

R. O. BLANCH, Chief Judge

GEOGRAPHICAL NAMES ACT 1966

Notice of Proposal to Assign Geographical Names and Determine the Extent of Localities Within Gunning Shire

PURSUANT to the provisions of section 8 of the Geographical Names Act 1966, the Geographical Names Board hereby notifies that it proposes to assign geographical names listed below to the areas indicated on map GNB3770. The map may be viewed at Gunning Shire Council Chambers, the Post Offices at Gunning, Gundaroo and Dalton, Collector General Store, Bushranger Hotel at Collector, Gundaroo Wine Bar and the office of the Geographical Names Board, Land and Property Information, Panorama Avenue, Bathurst.

The eighteen bounded Locality names proposed to be assigned, to be used as the address are:

Bellmount Forest, Bevendale, Biala, Blakney Creek, Breadalbane, Broadway, Collector, Cullarin, Dalton, Gundaroo, Gunning, Gurrundah, Jerrawa, Lade Vale, Lake George, Lerida, Merrill and Rye Park.

SUBSEQUENT to the determination of names and boundaries for Localities within Gunning Shire, the following names will be assigned and designated or redesignated as follows:

Village: Gunning. *Rural Place*: Bellmount Forest, Bevendale, Blakney Creek, Devils Elbow, Greendale, Jerrawa, Little Meadow, Narrawa and Oolong.

Historic Area: Fish River.

Historic Site: Lime Kilns.

Villages previously assigned will remain unchanged in the Geographical Names Register.

Any person objecting to this proposal may within one (1) month of the date of this notice, give to the Secretary of the Board notice in writing of the objection, setting out the grounds of the objection.

W. WATKINS, Chairperson

Geographical Names Board PO Box 143, BATHURST NSW 2795

GEOGRAPHICAL NAMES ACT 1966

Notice of Revised Proposal to Assign Geographical Names and Determine the Extent of Localities Within Great Lakes Council Area

PURSUANT to the provisions of section 8 of the Geographical Names Act 1966, the Geographical Names Board hereby notifies that it proposes to assign geographical names listed below to the areas indicated on map 'Part GNB3767'. The map may be viewed at Great Lakes Council Chambers, the Tourist Office at Bulahdelah, District Office at Stroud, District Office at Tea Gardens and the office of the Geographical Names Board, Land Information Centre, Panorama Avenue, Bathurst.

In the first proposal (61) bounded Locality names were proposed to be assigned, to be used as the address.

In this revised proposal four (4) additional bounded Localities are proposed to be assigned, to be used as the address, Charlotte Bay, Coomba Park, Sandbar and Wallingat. One (1) proposed name, Pacific Palms, is no longer proposed as a bounded Locality.

SUBSEQUENT to the determination of names and boundaries for localities within Great Lakes Council area, the following names will be assigned and designated or redesignated as follows:

Village: Coomba Park, Green Point, Smiths Lake, Wards River, Bundabah.

Urban Place: Forster Heights, Forster Keys, Limekilns, North Pindimar, Pipers Bay, Shearwater, South Pindimar.

Rural Place: Allworth Park, Brambles Green, Bullock Flat, Burraduc, Cellito, Cherry Tree, Clareval, Double Wharf, Gnahpeang, Johnsons Creek, Kataway, Legges Camp, Limestone, Middle Camp, Monkey Jacket, Nerong Waterholes, Nugra, Red Gums, Red Hill, Rosenthal, Strangers Corner, Tamboy, Tattersalls, Telegherry, Tickerabil, Upper Bunyah, Upper Monkerai, Wallingat, Winda Woppa, Yarric.

Historic Area: Pacific Palms.

The District, Pacific Palms, assigned 26 November 1982 and Towns and Villages previously assigned remain unchanged in the Geographical Names Register.

Any person objecting to this proposal may within one (1) month of the date of this notice, give to the Secretary of the Board notice in writing of the objection, setting out the grounds of the objection.

W. WATKINS, Chairperson

Geographical Names Board PO Box 143, BATHURST NSW 2795

GEOGRAPHICAL NAMES ACT 1966

ERRATUM

IN the notice referring to the assignment of the name and Yarolla Bay, *Government Gazette*, Folio 3558, 19 November 1976. The name was spelt incorrectly and should have read Yaralla Bay, this notice corrects that error.

> W. WATKINS, Chairperson

Geographical Names Board PO Box 143, BATHURST NSW 2795

GEOGRAPHICAL NAMES ACT 1966

ERRATUM

IN the notice proposing the locality name Casino for the entire Municipality of Casino in the *Government Gazette* of 28 May 1993, folio 2561 and the notice assigning the same, *Government Gazette* 17 May 1996, folio 2320, the file number quoted was GNB3762. It should have been GNB3746.

W. WATKINS, Chairperson

Geographical Names Board PO Box 143, BATHURST NSW 2795

GEOGRAPHICAL NAMES ACT 1966

ERRATUM

IN the Errata notice referring to Holbrook Council area and Wagga Wagga City Council area in the *Government Gazette* of 24 February 2000, folio 2383, the corrected spelling should read Reddalls Valley. A charting oversight had put a few land parcels of Holbrook and Little Billabong in Wagga Wagga City. The charting is now correct so localities Holbrook and Little Billabong lie wholly within Holbrook Council area.

> W. WATKINS, Chairperson

Geographical Names Board PO Box 143, BATHURST NSW 2795

NATIONAL PARKS AND WILDLIFE ACT 1974

PROCLAMATION

I, PROFESSOR MARIE BASHIR, A.C., Governor of the State of New South Wales, with the advice of the Executive Council and in pursuance of the powers vested in me under section 49 (2) of the National Parks and Wildlife Act 1974, do, on the recommendation of the Director-General of National Parks and Wildlife, by this my Proclamation dedicate the lands described hereunder as part of **Camerons Gorge Nature Reserve** for the purposes of section 49 (3) of that Act.

Signed and sealed at Sydney this 23rd day of January 2002.

MARIE BASHIR, Governor

By Her Excellency's Command,

BOB DEBUS, M.P., Minister for the Environment

GOD SAVE THE QUEEN!

Description

L.G.A. – Scone; Land District – Scone

County Brisbane, Parish Isis, about 38 hectares, being Lots 96 and 97, DP 750933 and Crown public roads separating Lot 190, DP 750933 from Lots 96 and 97, DP 750933 aforesaid, Pages River and Lot 182, DP 750933; inclusive of Crown public road within Lot 190, DP 750933. NPWS F/2655.

WITNESS PROTECTION ACT 1995

ORDER

(Relating to recognition of a complementary witness protection law)

I, MICHAEL COSTA, Minister for Police, in pursuance of section 3 of the Witness Protection Act 1995, do by this order, declare the Witness Protection Act 2000 of Queensland to be a complementary witness protection law for the purposes of the Witness Protection Act 1995.

> MICHAEL COSTA, M.L.C., Minister For Police

Sydney, 28 December 2001

WITNESS PROTECTION ACT 1995

ORDER

(Relating to recognition of an approved authority)

I, MICHAEL COSTA, Minister for Police, in pursuance of section 37 of the Witness Protection Act 1995, do by this order, declare the Queensland Crime and Misconduct Commission, to be an approved authority for the purposes of the Witness Protection Act 1995.

> MICHAEL COSTA, M.L.C., Minister For Police

Sydney, 28 December 2001

WITNESS PROTECTION ACT 1995

ORDER

(Relating to recognition of a complementary witness protection law)

I, MICHAEL COSTA, Minister for Police, in pursuance of section 3 of the Witness Protection Act 1995, do by this order, declare the Witness Protection Act 2000 of Tasmania to be a complementary witness protection law for the purposes of the Witness Protection Act 1995.

MICHAEL COSTA, M.L.C., Minister For Police

Sydney, 28 December 2001

WITNESS PROTECTION ACT 1995

ORDER

(Relating to recognition of an approved authority)

I, MICHAEL COSTA, Minister for Police, in pursuance of section 37 of the Witness Protection Act 1995, do by this order, declare the Commissioner, Tasmania Police, to be an approved authority for the purposes of the Witness Protection Act 1995.

> MICHAEL COSTA, M.L.C., Minister For Police

Sydney, 28 December 2001

TENDERS

Department of Public Works and Services

SUPPLIES AND SERVICES FOR THE PUBLIC SERVICE

TENDERS for the undermentioned Period Contracts, Supplies and Services, required for the use of the Public Service, will be received by the Department of Public Works and Services, Level 3, McKell Building, 2-24 Rawson Place, Sydney, N.S.W. 2000, up til 9.30 am on the dates shown below:

12 February 2002

993/846 (ADDITIONAL INTAKE) UNIX PLATFORMS, X TERMINALS, SYSTEM MGT SOFTWARE, & RELATED IT SERV.. DOCUMENTS: \$330.00 PER SET

20 February 2002

027/7235 INSURANCE BROKERAGE SERVICES. DOCUMENTS: \$110.00 PER SET

27 February 2002

016-7162 HIRE & OPERATION OF FIXED WING AIRCRAFT WITH REMOTE SENSING EQUIPMENT. DOCUMENTS: \$110.00 PER SET

5 March 2002

01/2788 CLIENT SYSTEM AND IMPLEMENTATION SERVICES. DOCUMENTS: \$220.00 PER SET

TENDER DOCUMENT FEE

Tender documents for inspection and purchase, and application forms for Expression of Interest are available at the address above. Where charges apply for tender documents, they are not refundable, cheques and credit cards (Bankcard, Mastercard and Visa) only are acceptable, payable to Department of Public Works and Services. NO CASH payments will be accepted. Documents can be Express Posted on request at an extra cost. Non attendance of mandatory site meetings will render tenders informal.

Further Information is available on the Internet (http://www.dpws.nsw.gov.au/tenders)

Government Printing Service TENDERS FOR PRINTING

Three weeks closing Monday 25th February 2002

Tender No. 25721

Tenders are invited on behalf of QStores for the production of QStores Catalogue. The Tender is broken into 2 parts (design and artwork, printing). This publication will be of the highest quality produced. Printing of the catalogue consists of 3 separate publications all produced at the same time. Design and Artwork is to design these 3 publications at the same time. Enquiries to Gavin Potter on phone number 9743 8777.

PRIVATE ADVERTISEMENTS

COUNCIL NOTICES

LITHGOW CITY COUNCIL

Roads Act 1993, Section 162

Naming of Public Roads

NOTICE is hereby given that in accordance with section 162 (1) and (2) of the Roads Act 1993, Council has named the following roads as described below:

Location Name

Off Robina Drive, being a subdivision **Bursaria** Place of Lot 86 DP 883634.

I. STEWART, General Manager, Lithgow City Council, PO Box 19, Lithgow, NSW 2790. [0095]

MIDCOAST COUNTY COUNCIL

(MidCast Water)

NOTICE is given that MidCoast Water has extended sewerage supplies to the following areas: Racecourse Estate, Tuncurry including Tulloch Road, Fleeting Place, Bernborough Close and Gunsynd Close. The northern side of Chapmans Road, Tuncurry. Properties on Tuncurry Road north of Chapmans Road, Tuncurry. Plans of the above extensions are available for inspection at the Forster office. The above lands are now liable for sewerage charges in accordance with section 553 of the Local Government Act. N. HANINGTON, General Manager, MidCoast County Council, Locked Bag 4000, Forster, NSW 2428.

[0096]

NARROMINE SHIRE COUNCIL

Roads Act 1993, Section 162

Naming of Public Roads

UNDER section 162 of the Roads Act 1993, Narromine Shire Council has named the following roads in the County of Narromine:

Location

Name

Park Hill Road. Parish of Coolbaggie. The road from Dulla Dulla Road running in a westerly direction and giving access to "Park Hill" and "Waikare", a distance of about 600 metres.

Parish of Cowal. The road from Barlings Road. Farrendale Road near "Carris Brook" running in a north-westerly direction to Backwater Road, a distance of about 5 kilometres.

Parish of Coolbaggie. The road Waikare Road. from Dulla Dulla Road to the Dubbo/Burroway Road running in a northerly direction and adjoining "Waikare" and "Dulla Dulla", a distance of about 3 kilometres.

Parish of Timbrebongie. The road Ceres Siding Road. to the south of and parallel to the Trangie/Narromine Railway line and extending between Mungeribar Lane and "Mungeribar" homestead, a distance of about 2.5 kilometres.

Parish of Goan. The road to the Sissian Road. south of and parallel to the Trangie/Narromine Railway line, running in a south-easterly direction from Westbury Road to "Silverdale", a distance of about 2.8 kilometres.

Parish of Wentworth. The road Wilsons Lane. from Main Road 354 at Backwater Cowal running in a northerly direction to Old Backwater Road for a distance of about 2.6 kilometres.

Parish of Mullah. The road from Foremans Lane running in a north-easterly direction to "Ralbi", a distance of about 2.9 kilometres.

Town of Narromine. Residential Crossley Drive. subdivision shown in DP 857298.

Authorised by resolution of Council on 19th December, 1995, 18th January, 1996, 20th February, 1996, 21st May, 1996 and 19th November, 1996. J. GARSIDE, General Manager, Narromine Shire Council, PO Box 115, Narromine, NSW 2821. [0097]

RYLSTONE SHIRE COUNCIL

Roads Act 1993

Land Acquisition (Just Terms Compensation) Act 1991

Notice of Compulsory Acquisition of Land

THE Rylstone Shire Council declares, with the approval of Her Excellency the Governor, that the land described in the Schedule below, excluding mines and deposits of minerals within the land, is acquired by compulsory process in accordance with the provisions of the Land Acquisition (Just Terms Compensation) Act 1991 for the purposes of the Roads Act 1993. Dated at Rylstone this 1st day of February 2002. JOHN A. SUMMERS, General Manager, Rylstone Shire Council.

Schedule

Lots 1-8 in Deposited Plan 1030302.

[0092]

Ralbi Road.

805

ESTATE NOTICES

NOTICE of intended distribution of estate.—Any person having any claim upon the estate of LEONORA SOLOMON, late of 5 Resthaven Road, Bankstown, in the State of New South Wales, who died on 27th November 2000, must send particulars of his/her claim to the executor, Paul Alice, c.o. Colquhoun & Colquhoun, Solicitors, 588 Darling Street, Rozelle, within one (1) calendar month from publication of this notice. After that time the executor may distribute the assets of the estate having regard only to the claims of which at the time of distribution he has notice. Letters of Administration were granted in New South Wales on 21st January 2002. COLQUHOUN & COLQUHOUN, Solicitors, 588 Darling Street, Rozelle NSW 2039 (DX 22402, Balmain), tel.: (02) 9818 2666. [0093]

WOULD any person holding or knowing the whereabouts of a will or any other document purporting to embody the testamentary intention of JAMARL MUTU JONES, late of 235 Wakaden Street, Griffith, who died on 8 April 2001 please contact Stewart Eric Michel, Solicitor, of S. E. MICHEL & CO., 27 Chandos Street, Gunnedah, NSW 2380 (DX 6203, Gunnedah), tel.: (02) 6742 3111, Fax: (02) 6742 3638. [0094]

NOTICE of intended distribution of estate.—Any person having any claim upon the estate of ETHEL JOYCE LUSTED, late of 47, 7-17 Waters Road, Neutral Bay, in the State of New South Wales, widow, who died on 22nd August, 2001, must send particulars of his claim to the executors, Ian Richard Lusted and Barbara Mary Kells, c.o. Toomey Pegg Drevikovsky, Lawyers, Level 9, 167 Macquarie Street, Sydney, within one (1) calendar month from publication of this notice. After that time the executors may distribute the assets of the estate having regard only to the claims of which at the time of distribution they have notice. Probate was granted in New South Wales on 25th January, 2002. TOOMEY PEGG DREVIKOVSKY, Lawyers, Level 9, 167 Macquarie Street, Sydney, NSW 2000 (DX 741, Sydney), tel.: (02) 9231 6000. [0098]

NOTICE of intended distribution of estate.—Any person having any claim upon the estate of FELICE CASARI, late of 81 The Avenue, Canley Vale, in the State of New South Wales, who died on 27th August, 2001, must send particulars of his claim to the executor, c.o. Bowles & Co, Solicitors, Suite 13, 20-24 Gibbs Street, Miranda, within one (1) calendar month from publication of this notice. After that time the executor may distribute the assets of the estate having regard only to the claims of which at the time of distribution he has notice. Probate was granted in New South Wales on 17th January, 2002. BOWLES & Co., Solicitors, Suite 13, 20-24 Gibbs Street (PO Box 985, Miranda, NSW 1490), Miranda, NSW 2228 (DX 25612, Miranda), tel.: (02) 9524 7500. [0099]

NOTICE of intended distribution of estate.-Any person having any claim upon the estate of DAVID EDWARD ALFRED ROGAN, late of 8 Prairie Vale Road, South Hurstville, in the State of New South Wales, who died on 9th August, 2001, must send particulars of his claim to the executor, c.o. Bowles & Co, Solicitors, Suite 13, 20-24 Gibbs Street, Miranda, within one (1) calendar month from publication of this notice. After that time the executor may distribute the assets of the estate having regard only to the claims of which at the time of distribution he has notice. Probate was granted in New South Wales on 24th January, 2002. BOWLES & Co., Solicitors, Suite 13, 20-24 Gibbs Street (PO Box 985, Miranda, NSW 1490), Miranda, NSW 2228 (DX 25612, Miranda), tel.: (02) 9524 7500. [0100]

NOTICE of intended distribution of estate.--Any person having any claim upon the estate of VIVIENNE OLIVE ALLAN, late of Umina, in the State of New South Wales, pensioner, who died on 26th July, 2001, must send particulars of his claim to the executors, Robert John Allan, Lynette Joyce Leighton and Robyn Eileen Salter, c.o. Peninsula Law, Solicitors, 103-105 Blackwall Road, Woy Woy or their agents Turner Whelan, Solicitors, Level 2, 162 Goulburn Street, Sydney, NSW 2000, within one (1) calendar month from publication of this notice. After that time the executors may distribute the assets of the estate having regard only to the claims of which at the time of distribution they have notice. Probate was granted in New South Wales on 3rd December, 2001. PENINSULA LAW, Solicitors, 103-105 Blackwall Road, Woy Woy, NSW 2256 (DX 8806 and 8807, Woy Woy), tel.: (02) 4342 1127. [0101]

NOTICE of intended distribution of estate.—Any person having any claim upon the estate of GRACE CATHERINE WOLSTENHOLME, late of Umina, in the State of New South Wales, home duties, who died on 17th October, 2001, must send particulars of his claim to the executrix, Carolyn Rita Pritchard-Wafford, c.o. Peninsula Law, Solicitors, 103-105 Blackwall Road, Woy Woy or their agents Turner Whelan, Solicitors, Level 2, 162 Goulburn Street, Sydney, NSW 2000, within one (1) calendar month from publication of this notice. After that time the executrix may distribute the assets of the estate having regard only to the claims of which at the time of distribution she has notice. Probate was granted in New South Wales on 27th December, 2001. PENINSULA LAW, Solicitors, 103-105 Blackwall Road, Woy Woy, NSW 2256 (DX 8806 and 8807, Woy Woy), tel.: (02) 4342 1127.

[0102]

NOTICE of intended distribution of estate.--Any person having any claim upon the estate of EVELYN CANVIN QUOLE, late of Bellevue Hill, in the State of New South Wales, company director, who died on 6th June, 2001, must send particulars of his claim to the executors, Rosemary Ann Shelia Allsopp and Paul Anthony Quoyle, c.o. Bennett, Stewart & Shirvington, Solicitors, Level 1, 1 York Street, Sydney, within one (1) calendar month from publication of this notice. After that time the executors may distribute the assets of the estate having regard only to the claims of which at the time of distribution they have notice. Probate was granted in New South Wales on 25th January, 2002. BENNETT, STEWART & SHIRVINGTON, Solicitors, Level 1, 1 York Street, Sydney, NSW 2000 (DX 10165, Sydney Stock Exchange), tel.: (02) 9247 5563. (Reference: P. Court). [0103]

807

NOTICE of intended distribution of estate.—Any person having any claim upon the estate of CATHERINE LUCIRE, late of 40 Beresford Road, Rose Bay, in the State of New South Wales, widow, who died on 27th November, 2000, must send particulars of his claim to the administrator, Yolande Lucire (in the Will called Yolande McDonell), c.o. Deacons, Lawyers, 1 Alfred Street, Sydney, within one (1) calendar month from publication of this notice. After that time the administrator may distribute the assets of the estate having regard only to the claims of which at the time of distribution she has notice. Probate was granted in New South Wales on 29th January, 2001. DEACONS, Lawyers, 1 Alfred Street, Circular Quay, Sydney, NSW 2000 (DX 368, Sydney), tel.: (02) 9330 8184. (Reference: MAJ:KBR 298686/1). [0104]

COMPANY NOTICES

NOTICE of final meeting.—FAL HOLDINGS PTY LIMITED (In voluntary liquidation), ACN 000 259 638.— Notice is hereby given that a general meeting of members of the company will be held at 10.00 a.m. on Tuesday, 12th March, 2002 at Level 5, 14 Martin Place, Sydney. Agenda: To hold the final meeting of the company and receive an account of how the winding up has been conducted. Dated 4th February, 2002. S. B. HUMPHRYS, Liquidator. [0090]

NOTICE of final meeting.—FRANK LINDSTROM PTY LIMITED (In voluntary liquidation), ACN 000 057 465.— Notice is hereby given that a general meeting of members of the company will be held at 10.30 a.m. on Tuesday, 12th March, 2002 at Level 5, 14 Martin Place, Sydney. Agenda: To hold the final meeting of the company and receive an account of how the winding up has been conducted. Dated 4th February, 2002. S. B. HUMPHRYS, Liquidator. [0091]

NOTICE of application for the winding up order in the Supreme Court of New South Wales No. 1210/2002.— MALAS DEVELOPMENTS PTY LIMITED, ACN 082 395 891.—A proceeding for the winding up of Malas Developments Pty Limited was commenced by the plaintiff, Peter Kell, David Burrows, Roger Downs, Paul Kean, David Potts, Paul Magagnino, Peter Chodat and Mario Quintiliani trading as Kells The Lawyers, on 22nd January, 2002 and will be heard by the Supreme Court of New South Wales, Equity Division, Law Courts Building, Queens Square, Sydney at 11.00 a.m. on 1st March, 2002. Copies of documents filed may be obtained from the plaintiff's address for service. The plaintiff's address for service is: Kells The Lawyers, Level 13, 99 Elizabeth Street, Sydney, NSW 2000 (DX 1040, Sydney), tel.: (02) 9233 7411. Any person intending to appear at the hearing must file a notice of appearance in accordance with the prescribed form together with any affidavit on which the person intends to rely and serve a copy of the notice and any affidavit on the plaintiff at the plaintiff's address for service a least three (3) days before the date fixed for the hearing. Name of Plaintiff or plaintiff's legal practitioner: Mario Quintiliani. KELLS THE LAWYERS, Level 13, 99 Elizabeth Street, Sydney, NSW 2000 (DX 1040, Sydney), tel.: (02) 9233 7411. [0105]

NOTICE of winding up.—GARDEN CITY FRANCHISING PTY LIMITED, ACN 068 288 997.—On 1st February, 2002 a members' resolution was passed that the company be wound up voluntarily and that Paul de Maria be appointed liquidator. P. R. DE MARIA, c.o. Hales Redden & Partners Pty Limited, Chartered Accountants, 24 Bay Street, Rockdale, NSW 2216, tel.: (02) 9567 0545. [0106]

NOTICE of voluntary liquidation pursuant to section 491 (2) of the Corporations Law.—PALMER & GOODSELL PTY LIMITED, ACN 000 043 309.—At a general meeting of members of the abovenamed company, duly convened and held at 18 Hampson Avenue, Maroubra on 31st January, 2002 the following special resolution was passed: "That the company be wound up as a members' voluntary liquidation and that the assets of the company may be distributed in whole or in part to the members in specie should the liquidator so desire". Dated 4th February, 2002. G. C. CHANNELL, Liquidator, c.o. Gordon Channell & Associates, Certified Practising Accountant, Unit 3 "Norberry Terrace", 177-199 Pacific Highway, North Sydney, NSW 2060, tel.: (02) 9923 1544. [0107]