

Government Gazette

OF THE STATE OF **NEW SOUTH WALES**

Number 42 Friday, 20 February 2004

Published under authority by the Government Printing Service

LEGISLATION

Proclamations



Proclamation

under the

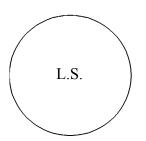
Food Act 2003 No 43

MARIE BASHIR, Governor

I, Professor Marie Bashir AC, Governor of the State of New South Wales, with the advice of the Executive Council, and in pursuance of section 2 of the Food Act 2003, do, by this my Proclamation, appoint 23 February 2004 as the day on which that Act (except sections 92 (2), 93, 96 and 102–106) commences.

Signed and sealed at Sydney, this 18th day of February 2004.

By Her Excellency's Command,



MORRIS IEMMA, M.P., Minister for Health

GOD SAVE THE QUEEN!

Explanatory note

The object of this Proclamation is to commence the *Food Act 2003* except for provisions relating to the implementation of a priority classification system for auditing food safety programs for food businesses and provisions relating to the registration of food businesses.

s03-774-06.p02 Page 1

Regulations



Food Regulation 2004

under the

Food Act 2003

Her Excellency the Governor, with the advice of the Executive Council, and with the approval of the Premier and certification of the Minister for Health under section 141 of the *Food Act 2003*, has made the following Regulation under that Act.

MORRIS IEMMA, M.P., Minister for Health

Explanatory note

The object of this Regulation is to prescribe a new Regulation for the purposes of the *Food Act 2003* that deals with the following matters:

- (a) the way in which certain references are to be read in the *Australia New Zealand Food Standards Code* of the Commonwealth (with which compliance is required by certain provisions of that Act),
- (b) an exemption to the notification provisions of that Act in relation to fundraising events for charities.
- (c) fees in relation to notifications and inspection of the list of food businesses under that Act,
- (d) specifying enforcement agencies for the purposes of that Act,
- (e) enabling the Director-General of the Department of Health to delegate functions under that Act to the Chief Executive Officer of Safe Food Production NSW,
- (f) enabling certain confidential information obtained under that Act to be disclosed to a person administering the *Food Production (Safety) Act 1998*,
- (g) savings and transitional provisions.

This Regulation is made under the *Food Act 2003*, including sections 4, 68, 109, 136, 139 (the general regulation-making power) and 141 and clause 1 of Schedule 2.

s03-775-06.p02 Page 1

Food Regulation 2004
1 000 Hegulation 2004
Explanatory note
This Regulation comprises matters arising under legislation that is substantially uniforn or complementary with legislation of the Commonwealth and other States.

Page 2

Food Regulation 2004

Contents

			Page
Part 1	Preliminary		
	1	Name of Regulation	4
	2	Commencement	4
	3	Definitions	4
Part 2	Provisions relating to Food Standards Code		
	4	Modification of Food Standards Code	5
	5	Notifications of food handling operations	5
Part 3	Administration		
	6	Enforcement agencies	7
	7	Delegations	7
Part 4	Miscellaneous		
	8	Payment for samples	8
	9	Disclosure of certain confidential information	8
	10	Savings and transitional provisions	8

Clause 1 Food Regulation 2004

Part 1 Preliminary

Food Regulation 2004

under the

Food Act 2003

Part 1 Preliminary

1 Name of Regulation

This Regulation is the Food Regulation 2004.

2 Commencement

This Regulation commences on 23 February 2004.

3 Definitions

In this Regulation:

Director-General means the Director-General of the Department of Health.

the Act means the Food Act 2003.

Food Regulation 2004

Clause 4

Provisions relating to Food Standards Code

Part 2

Part 2 Provisions relating to Food Standards Code

4 Modification of Food Standards Code

- (1) A reference in the Food Standards Code:
 - (a) to the relevant authority is to be read as a reference to the Director-General, and
 - (b) to the Act is to be read as a reference to the *Food Act 2003*, and
 - (c) to the appropriate enforcement agency is to be read as a reference to the Director-General, and
 - (d) to demonstrate is to be read as a reference to demonstrate to the satisfaction of the Director-General.
- (2) Standard 3.2.2 of the Food Standards Code is modified by inserting after clause 4 (4) the following subclause:
 - (5) Subclause (1) does not apply to a food business in relation to food handling operations for fundraising events, that is, events:
 - (a) that raise funds solely for community or charitable causes and not for personal financial gain, and
 - (b) at which all the food sold is not potentially hazardous or is to be consumed immediately after thorough cooking.

5 Notifications of food handling operations

- (1) Expressions used in this clause have the same meaning as in Standard 3.1.1 of the Food Standards Code.
- (2) The Director-General may make an arrangement with a local council for the council to accept notifications under clause 4 of Standard 3.2.2 of the Food Standards Code on behalf of the Director-General and forward those notifications to the Director-General.
- (3) A local council that performs the service of accepting and forwarding a notification under subclause (2) may charge a fee for that service not exceeding the following:
 - (a) if the notification relates to 5 food premises or less—\$50,
 - (b) if the notification relates to more than 5 food premises—\$10 per premises.

Clause 5 Food Regulation 2004

Part 2 Provisions relating to Food Standards Code

- (4) A notification under clause 4 of Standard 3.2.2 of the Food Standards Code may be made:
 - (a) in a written form—directly to the Director-General or to the Director-General through a local council (under an arrangement made in accordance with subclause (2)), or
 - (b) in an electronic form by way of the Internet—directly to the Director-General.
- (5) A notification that is made in a written form directly to the Director-General must be accompanied by a processing fee of:
 - (a) if the notification relates to 5 food premises or less—\$50, and
 - (b) if the notification relates to more than 5 food premises—\$10 per premises.
- (6) A notification under clause 4 of Standard 3.2.2 of the Food Standards Code is not duly made unless it is accompanied by any fee that is required under this clause.

Food Regulation 2004

Clause 6

Administration

Part 3

Part 3 Administration

6 Enforcement agencies

- (1) For the purposes of the definition of *enforcement agency* in section 4 (1) of the Act, the following are prescribed:
 - (a) Safe Food Production NSW constituted by the *Food Production (Safety) Act 1998*,
 - (b) each local council,
 - (c) in respect of the Kosciuszko National Park, the Director-General of the Department of Environment and Conservation,
 - (d) in respect of Lord Howe Island, the Lord Howe Island Board constituted by the *Lord Howe Island Act 1953*.
- (2) The Director-General is prescribed as the appropriate enforcement agency for the purposes of sections 93, 95 and 100 of the Act.

7 Delegations

For the purposes of section 109 (1) (c) of the Act, the following offices are prescribed:

- (a) the Chief Executive Officer of Safe Food Production NSW constituted by the *Food Production (Safety) Act 1998*,
- (b) the general manager of a local council.

Clause 8 Food Regulation 2004

Part 4 Miscellaneous

Part 4 Miscellaneous

8 Payment for samples

For the purposes of section 68 of the Act, if the current market value of a sample of food exceeds \$10, the amount payable for the sample concerned is \$10.

9 Disclosure of certain confidential information

For the purposes of section 136 (1) (e) of the Act, the *Food Production (Safety) Act 1998* is prescribed.

10 Savings and transitional provisions

- (1) A notification relating to a food business that was duly made for the purposes of Standard 3.2.2 of the Food Standards Code before the commencement of section 100 of the Act is taken to be a written notice in the approved form for the purposes of that section.
- (2) Until 12 months after the commencement of this Regulation, section 100 of the Act does not apply to the proprietor of a food business that is the subject of a licence under the *Food Production (Safety)* Act 1998.



under the

Passenger Transport Act 1990

Her Excellency the Governor, with the advice of the Executive Council, has made the following Regulation under the *Passenger Transport Act 1990*.

MICHAEL COSTA, M.L.C., Minister for Transport Services

Explanatory note

The object of this Regulation is to amend the *Passenger Transport (Taxi-cab Services)* Regulation 2001:

- (a) to include appropriately qualified members of the National Institute of Accountants in the definition of *qualified accountant* for the purposes of the Regulation, and
- (b) to prescribe further seating requirements as part of the accommodation standard for taxi-cabs, and
- (c) to modify a requirement to display registration details on taxi-cabs licensed to operate within the Metropolitan transport district, to extend the requirement to operators of taxi-cabs licensed to operate outside that district, and to extend the date by which the requirement must be complied with to 1 April 2004, and
- (d) to require operators of taxi-cabs to record the driver licence number of each person who drives them, and
- (e) to require applicants for an authorisation to drive taxi-cabs to have held an unrestricted Australian driver licence for a total of at least 12 months in the preceding 2 years and to have passed an examination in the taxi-cab driver training course that applicants are currently required to complete under the Regulation, and
- (f) to require taxi-cab drivers to record certain additional information on their worksheets when beginning and ending a driving shift, and

s04-015-43.p01 Page 1

Explanatory note

- (g) to remove a requirement for 3 yearly medical checks for taxi-cab drivers under 60 years of age, and
- (h) to remove an anomalous provision (relating to the proper operation of taxi-meters by taxi-cab drivers) and to correct certain references, and
- (i) to make it an offence (carrying a maximum penalty of 50 penalty units, that is, \$5,500) for a taxi-cab driver:
 - (i) to ply or stand a taxi-cab for hire outside the area within which the taxi-cab is authorised to ply for hire, or
 - (ii) to use a taxi-cab to carry out a pre-booked hiring to convey a passenger from a place outside that area unless to a place inside that area,

and to prescribe the offence as a penalty notice offence.

This Regulation is made under the *Passenger Transport Act 1990*, including sections 59 and 63 (the general regulation-making power).

Clause 1

Passenger Transport (Taxi-cab Services) Amendment (Miscellaneous Amendments) Regulation 2004

Passenger Transport (Taxi-cab Services) Amendment (Miscellaneous Amendments) Regulation 2004

under the

Passenger Transport Act 1990

1 Name of Regulation

This Regulation is the Passenger Transport (Taxi-cab Services) Amendment (Miscellaneous Amendments) Regulation 2004.

2 Amendment of Passenger Transport (Taxi-cab Services) Regulation 2001

The Passenger Transport (Taxi-cab Services) Regulation 2001 is amended as set out in Schedule 1.

Schedule 1 Amendments

Schedule 1 Amendments

(Clause 2)

[1] The whole Regulation

Omit "area of operations" wherever occurring.

Insert instead "area of operation".

[2] Clause 3 Definitions

Omit "either of the following" from the definition of *qualified* accountant.

[3] Clause 3, definition of "qualified accountant"

Insert at the end of paragraph (b):

, or

(c) a member of the National Institute of Accountants who holds a Public Practice Certificate issued by that Institute.

[4] Clause 3, definition of "vehicle tracking device" and clause 50 (a)

Omit "belongs" wherever occurring. Insert instead "is connected".

[5] Clause 9 Accommodation standard for taxi-cabs

Omit clause 9 (4). Insert instead:

(4) Subclauses (2) and (3) do not apply to a maxi-cab or wheelchair accessible taxi-cab.

[6] Clause 9 (10)–(12)

Insert after clause 9 (9):

- (10) A station-wagon that is used as a wheelchair accessible taxicab must not have any side-facing seat (whether fixed or folding) in the part of the station-wagon that is designed or intended for the conveyance of wheelchairs.
- (11) A taxi-cab (other than a station-wagon) that is required by a condition of its licence to be wheelchair accessible must not have any seat (other than a folding seat) installed in the part of the taxi-cab that is designed or intended for the conveyance of wheelchairs.

Amendments Schedule 1

(12) In this clause:

station-wagon includes a station-wagon that has been modified.

[7] Clause 22 Taxi-cabs to display registration details

Omit "that is authorised by its licence to ply for hire within the Metropolitan transport district must ensure that, on and from 1 January 2002" from clause 22 (1).

Insert instead "must ensure that, on and from 1 April 2004".

[8] Clause 22 (2) (a)

Insert "the upper half of" after "on".

[9] Clause 30 Records of drivers

Insert after clause 30 (2) (c):

(d) the person's driver licence number for the licence referred to in subclause (1) (b).

[10] Clause 33 Criteria for authorisation to drive taxi-cabs

Insert after clause 33 (2) (b):

(b1) must have held for a total of at least 12 months in the 2 years immediately preceding the date of the application, an Australian driver licence, and

[11] Clause 33 (2) (d) (ia)

Insert after clause 33 (2) (d) (i):

(ia) such part or parts of the taxi-cab driver training course referred to in paragraph (c) as may be required by the Director-General (or must have such competence as a driver of a taxi-cab as the Director-General considers appropriate),

[12] Clause 33 (3)

Insert in alphabetical order:

Australian driver licence means:

(a) a driver licence, or

Schedule 1 Amendments

(b) a licence issued under a law in force in a State or internal Territory authorising the holder to drive a motor vehicle on a road or road related area, excluding a conditional licence (other than a conditional licence the sole condition of which is that the holder must wear corrective lenses at all times while driving), probationary licence, provisional licence, restricted licence and driver licence receipt.

[13] Clause 38 Drivers' worksheets

Omit clause 38 (1) (a). Insert instead:

- (a) when beginning a driving shift:
 - (i) the driver's name, driver licence number and driver's authority card number, the registration number of the taxi-cab and the name of the taxicab network to which the taxi-cab is connected, and
 - (ii) the date and time the shift began and the odometer reading at that time, and
 - (iii) a notation that the driver has checked to see whether or not any security camera system fitted to the taxi-cab is operating, if that is the case, and

[14] Clause 38 (1) (d) (ii)

Insert "and the odometer reading at that time" after "ended".

[15] Clause 44 Medical condition of driver

Omit clause 44 (1) (but not the penalty). Insert instead:

(1) On attaining the age of 60 years and from then on at intervals of 12 months, the driver of a taxi-cab must, at the driver's own expense, furnish the Director-General with a certificate from a medical practitioner containing the medical practitioner's assessment, in accordance with any requirements of the Director-General, of the driver's medical condition.

[16] Clause 69 Operation of meter by taxi-cab driver

Omit clause 69 (4).

Amendments Schedule 1

[17] Clause 69A

Insert after clause 69:

69A Hirings outside area of operation

The driver of a taxi-cab must not:

- (a) ply or stand the taxi-cab for hire outside its area of operation, or
- (b) use the taxi-cab to carry out a pre-booked hiring to convey a passenger from a place outside the taxi-cab's area of operation unless to a place inside that area.

Maximum penalty: 50 penalty units.

[18] Schedule 2 Penalty notice offences

Insert in appropriate order in Part 2, in Columns 1 and 2, respectively:

Clause 69A (a) \$500 Clause 69A (b) \$500

Rules



Supreme Court Rules (Amendment No 388) 2004

under the

Supreme Court Act 1970

The Supreme Court Rule Committee made the following rules of court under the *Supreme Court Act 1970* on 16 February 2004.

Steven Jupp

Secretary of the Rule Committee

Explanatory note

The object of these Rules is to amend Form 10 of Schedule F to the *Supreme Court Rules* 1970 to clarify certain references to parties to a cross-claim.

s04-025-31.p01 Page 1

Rule 1 Supreme Court Rules (Amendment No 388) 2004

Supreme Court Rules (Amendment No 388) 2004

under the

Supreme Court Act 1970

1 Name of Rules

These Rules are the Supreme Court Rules (Amendment No 388) 2004.

2 Amendment of Supreme Court Rules 1970

The Supreme Court Rules 1970 are amended as set out in Schedule 1.

Page 2

Supreme Court Rules (Amendment No 388) 2004

Amendments Schedule 1

Schedule 1 Amendments

(Rule 2)

[1] Schedule F Forms

Omit "The second cross-claimant" from Form 10.

Insert instead "The cross-claimant to the second cross-claim".

[2] Schedule F, Form 10

Omit "Second Cross-claimant:".

Insert instead "Cross-claimant to the second cross-claim:".

[3] Schedule F, Form 10

Omit "First Cross-claimant's Address for Service:".

Insert instead "Address for Service for cross-claimant to the first cross-claim:".

[4] Schedule F, Form 10

Omit "First Cross-defendant's Address for Service:".

Insert instead "Address for Service for cross-defendant to the first cross-claim:".

[5] Schedule F, Form 10

Omit "Second Cross-claimant's Address for Service:".

Insert instead "Address for Service for cross-claimant to the second cross-claim:".

Other Legislation

NSW SCIENTIFIC COMMITTEE

Final Determination

ERRATUM

THE NSW Scientific Committee Final Determination published in the Government Gazette on the 13 February 2004, Gazette No. 35, folios 628 to 631 was published incorrectly. The full Final Determination is now republished in full.

NSW SCIENTIFIC COMMITTEE

Final Determination

THE Scientific Committee, established by the Threatened Species Conservation Act, has made a Final Determination to list the Entanglement in or ingestion of anthropogenic debris in marine and estuarine environments as a KEY THREATENING PROCESS in Schedule 3 of the Act. Listing of key threatening processes is provided for by Part 2 of the Act.

The Scientific Committee has found that:

- 1. Anthropogenic debris in marine and estuarine environments (usually known as marine debris) is defined as pollution by human-generated objects (Faris and Hart 1996). Marine debris is mostly comprised of fishing gear, packaging materials, convenience items and raw plastics (Pruter 1987). The major sources of marine debris are from ship waste, recreational activities, aquaculture industry and both urban and rural discharges into rivers, estuaries and coastal areas (Faris and Hart 1996, Frost and Cullen 1997, Herfort 1997).
- 2. There is an increasing quantity of marine debris entering the marine environment every year (Laist 1987, Jones 1995). In particular, the use of plastics in the fishing industry has become more widespread in the last four decades and this has resulted in large quantities of debris entering marine and estuarine environments (Henderson 2001).
- 3. Marine debris may be transported long distances by oceanic currents and is concentrated at convergence fronts and in coastal waters (Shaw and Mapes 1979, Carr 1987). These marine areas are also highly productive ecosystems that support high densities of marine species and leads to their exposure to marine debris (Carr 1987).
 - Marine debris is known to entangle and be ingested by marine, estuarine and pelagic vertebrate species. Entanglement and ingestion may occur either accidentally while feeding or scavenging, or deliberately if marine debris is mistaken for prey items (Laist 1987). It can also be regurgitated by adult birds as food for hatchlings (Cooper 1995, Huin and Croxall 1996). Sub-lethal effects of entanglement or ingestion of marine debris may reduce an individual's fitness and ability to successfully reproduce, catch prey and avoid predation (Ryan 1990, Pemberton *et al.* 1992).
- 4. Detrimental effects of entanglement with marine debris include strangulation, increased drag, lacerations, infection and loss of limbs. Ingestion of marine debris may lead to the blockage and/or perforation of an individual's digestive system (Prendergast and Johnson 1996), or potentially, poisoning by polychlorinated biphenyls (PCBs). High levels of PCBs can suppress an individual's immunity or reproductive ability (Hutchinson and Simmonds 1992), and amounts of ingested plastic have been positively correlated with levels of PCBs in seabirds (Ryan *et al.* 1988).
- 5. Several studies have investigated the impact of marine debris on seals in Australian waters. A study of the New Zealand Fur-seal, *Arctocephalus forsteri*, population on Kangaroo Island found 0.8% of the population suffers entanglements each year (Page *et al.* 2003). In Tasmanian waters between 1989 and 1993, 136 Australian Fur-seals, *A. pusillus*, were observed with plastic neck collars (Pemberton *et al.* 1992). Observations of juvenile Australian Fur-seals on Montague Island found entanglement around the neck by rope, strap or portions of trawl net on seven occasions (Shaughnessy *et al.* 2001).
- 6. Records of injured and dead marine wildlife are kept by NSW National Parks & Wildlife Service (K. Waples, pers. comm.) and Taronga Zoo (L. Hall, pers. comm.). These databases show a wide variety of marine vertebrates are impacted by entanglement in line, the presence of hooks in the mouth or gut, wounds caused by line or net and gastric impaction by plastic bodies. A study of 173 estuaries along the NSW coast found at least 10% of the Australian Pelican, *Pelicanus conspicillatus*, population to be suffering from entanglement by fishing line (L. Ferris pers. comm.). Overseas studies show that most albatross and giant-petrel species ingest plastic debris and regurgitate it as food for their offspring (Fry *et al.* 1987, Ryan 1987, Sileo *et al.* 1990, Huin and Croxall 1996, Robertson 1998).
- 7. Cases of entanglement with and ingestion of marine debris have been recorded in the following species and populations that are threatened in NSW:

Endangered Species

Caretta carettaLoggerhead TurtleDiomedea exulansWandering AlbatrossMacronectes giganteusSouthern Giant-petrel

Vulnerable Species

Chelonia mydas Green Turtle Dermochelys coriacea Leathery Turtle Gibson's Albatross Diomedea gibsoni Black-browed Albatross Diomedea melanophris Arctocephalus pusillus Australian Fur-seal New Zealand Fur-seal Arctocephalus forsteri Humpback Whale Megaptera novaeangliae Physeter catadon Sperm Whale

Endangered Population

Little Penguin, Eudyptula minor, population in the Manly Point Area.

8. Entanglements with and ingestion of marine debris are likely to affect the following species that are threatened in NSW:

Endangered Species Endangered Species

Caretta caretta
Diomedea exulans
Macronectes giganteus
Loggerhead Turtle
Wandering Albatross
Southern Giant-petrel

Vulnerable Species

Chelonia mydas Green Turtle Dermochelys coriacea Leathery Turtle Diomedea gibsoni Gibson's Albatross Diomedea melanophris Black-browed Albatross Arctocephalus pusillus Australian Fur-seal Arctocephalus forsteri New Zealand Fur-seal Megaptera novaeangliae Humpback Whale Physeter catadon Sperm Whale

Endangered Population

Little Penguin, Eudyptula minor, population in the Manly Point Area.

9. Entanglement with and ingestion of marine debris could cause the following species or populations that are not threatened to become threatened in NSW:

Numenius madagascariensis Eastern Curlew

Numenius phaeopus Whimbrel

Limosa lapponica Bar-tailed Godwit
Puffinus gavia Fluttering Shearwater

10. In view of the above the Scientific Committee is of the opinion that Entanglement in or ingestion of anthropogenic debris in marine and estuarine environments adversely affects two or more threatened species or populations, or could cause species or populations that are not threatened to become threatened.

Associate Professor PAUL ADAM, Chairperson Scientific Committee

References:

- Carr A (1987) Impact of non-degradable marine debris on the ecology and survival outlook of sea turtles. *Marine Pollution Bulletin* **18**, 352-356.
- Cooper JM (1995) Fishing hooks associated with albatrosses at Bird Island, South Georgia, 1992/1993. *Marine Ornithology* **23**, 17-21.
- Faris J, Hart K (1996) Seas of Debris: A Summary of the Third International Conference on Marine Debris. Miami, Florida, 8-13 May 1994. p54. National Oceanic and Atmospheric Administration, National Marine Fisheries Service, Seattle.
- Frost A, Cullen M (1997) Marine debris on northern New South Wales beaches (Australia): Sources and role of beach usage. *Marine Pollution Bulletin* **34**, 348-352.
- Fry DM, Fefer SI, Sileo L (1987) Ingestion of plastic debris by Laysan Albatrosses and Wedge-tailed Shearwaters in the Hawaiian Islands. *Marine Pollution Bulletin* **18**, 339-343.

- Jones MM (1995) Fishing debris in the Australian marine environment. Marine Pollution Bulletin 30, 25-33.
- Laist DW (1987) Overview of the biological effects of lost and discarded plastic debris in the marine environment. *Marine Pollution Bulletin* **18,** 319-326.
- Page B, McKenzie J, McIntosh R, Baylis A, Morissey A, Calvert N, Hasse T, Berris M, Dowie D, Shaughnessy PD, Goldsworthy SD (2003) A summary of Australian sea lion and New Zealand fur seal entanglements in marine debris pre- and post-implementation of Australian Government fishery bycatch policies. The Australian Marine Sciences Association Annual Conference 2003, Brisbane, Queensland, 9 11th July 2003.
- Pemberton D, Brothers NP, Kirkwood R (1992) Entanglement of Australian Fur Seals in man-made debris in Tasmanian waters. *Wildlife Research* **19**, 151-159.
- Prendergast R, Johnson S (1996) Plastic pollution and the Australian fur-seal (Arctocephalus pusillus doriferus): research and public education. In Proceedings of the ARAZPA/ASZK conference, Perth, Western Australia, April 1995. (Ed E. Read) pp. 148-155. (Perth Zoo, Perth)
- Pruter AT (1987) Sources, quantities and distribution of persistent plastics in the marine environment. *Marine Pollution Bulletin* **18**, 305-310.
- Robertson CJR (1998) Factors influencing breeding performance of the Northern Royal Albatross. In 'The Albatross: Biology and Conservation'. (Eds G Robertson and R Gales) pp. 99-104. (Surrey Beatty and Sons: Chipping Norton, NSW)
- Ryan PG (1987) The incidence and characteristics of plastic particles ingested by seabirds. *Marine and Environmental Research* **23**, 175-206.
- Ryan PG (1990) The effects of ingested plastic and other marine debris on seabirds. pp. 623-634 In 'Proceedings of the Second International Conference on Marine Debris', (Eds RS Shomura and ML Godfrey), April 2-7, 1989. Honululu, Hawaii. U.S. Department of Commerce, NOAA Technical Memorandum. NMFS, NOAA-TM-NMFS-SWFC-154.
- Ryan PG, Connell S, Gardner B (1988) Plastic ingestion and PCBs in seabirds: is there a relationship? *Marine Pollution Bulletin* **19**, 174-176.
- Shaughnessy PD, Briggs SV, Constable R (2001) Observations on seals at Montague Island, New South Wales. *Australian Mammalogy* 23, 1-7.
- Shaw DG, Mapes GA (1979) Surface circulation and the distribution of pelagic tar and plastic. *Marine Pollution Bulletin* **10**, 160-162.
- Sileo L, Sievert PR and Samuel MD (1990) Causes of mortality of albatross chicks at Midway Atoll. *Journal of Wildlife Diseases* **26**, 329-338.

Bibliography:

Derraik JGB (2002) The pollution of the marine environment by plastic debris: a review. *Marine Pollution Bulletin* **44**, 842–852.

OFFICIAL NOTICES

Appointments

GROWTH CENTRES (DEVELOPMENT CORPORATIONS) ACT 1974

Reappointment of Persons as Members of the Festival Development Corporation

HER Excellency the Governor, with the advice of the Executive Council, under section 6(3) of the Growth Centres (Development Corporations) Act 1974, approve the appointment of the persons listed in Annexure "A" to this Minute as members of the Festival Development Corporation from 23 February 2004 to 22 February 2007.

Annexure "A"

David KING and Georgia SIDIROPOULOS.

JOHN DELLA BOSCA, M.L.C., Special Minister of State, Minister for Commerce, Minister for Industrial Relations, Assistant Treasurer, and Minister for the Central Coast

GROWTH CENTRES (DEVELOPMENT CORPORATIONS) ACT 1974

Appointment of Persons as Members of the Honeysuckle Development Corporation under Section 6(1)(a)

I, CRAIG KNOWLES, M.P., Minister for Infrastructure and Planning, advise that Her Excellency the Governor, with the advice of the Executive Council, has approved the appointment of the following persons as members of the Honeysuckle Development Corporation from 27 February 2004 to 26 February 2007.

- David Le MARCHANT (Chair)
- John TATE, Lord Mayor of Newcastle
- Peter BARRACK, AM
- · William KIRKBY-JONES, AM
- · Gary KENNEDY
- Suzanne RYAN
- Glenn THORNTON
- · Neil BIRD, AM
- Megan MAYBURY
- Lynn MANGOVSKI

CRAIG KNOWLES, M.P., Minister for Infrastructure and Planning

NSW Fisheries

F03/4147

FISHERIES MANAGEMENT ACT 1994

Section 8 Notification - Fishing Closure

Prawn Counts, Incidental Catch Ratios and Closure to Prawning Nets – Clarence River Applies to All Commercial Fishers

I, STEVE DUNN, prohibit the taking of prawns from the Clarence River for sale by commercial fishers if the number of prawns taken is greater than a count of 180 prawns per half kilogram at the first point of sale.

I also prohibit the taking of prawns by specified methods and in specified parts of the Clarence River if (subject to the conditions attached to this notification):

- 1. The District Fisheries Officer determines in writing that the specified methods and specified parts of the estuary shall be temporarily closed, when any one of the following criteria are found:
 - a) the number of bream captured by endorsed estuary prawn trawl fishers averaged across four (4), fifteen (15) minute trawl net deployments equals thirty (30) or more individuals per net, or
 - b) the number of prawns captured by endorsed estuary prawn trawl fishers is greater than a count of 200 prawns per half kilogram of the vessel's unsorted catch (ie. during or immediately after the catch is removed from the cod-end of the net), or
 - c) the number of prawns captured by any commercial fisher is greater than a count of 180 prawns per half kilogram at the first point of sale.

This prohibition is effective from the date of publication for a period of five (5) years, unless sooner varied or revoked by the Director-General, NSW Fisheries.

STEVE DUNN, Director-General, NSW Fisheries.

Conditions:

- The District Fisheries Officer is not authorised to make a determination regarding specified closed waters unless first consulting a joint NSW Fisheries/ industry working group that has been formed for the purpose of overseeing the implementation of prawn counts and incidental catch levels that has been duly authorised to do so by the Director-General, NSW Fisheries.
- 2. A closure made through a determination by the District Fisheries Officer takes effect when a notice is placed or caused to be placed in prominent locations on or adjacent to the waters to which the fishing closure applies. The notice must clearly specify the date and location of the sample or inspection, the methods and/or waters that are closed and the period during which the closure applies.
- 3. A District Fisheries Officer may undertake samples of prawns from closed waters using any method to determine the size of prawns and whether those

waters, or parts thereof, should remain closed until the expiry of the closure or whether the closure should cease

Additional notes (not forming part of the closure notification)

- For the purpose of determining a closed area as provided for in this notification, a District Fisheries Officer may at any time take a sample of prawns to determine the size of prawns taken from those waters
- For the purpose of determining a closed area as provided for in this notification, a District Fisheries Officer may at any time inspect a vessel's (sorted or unsorted) catch to determine the level of incidental catch taken from those waters.

FISHERIES MANAGEMENT ACT 1994 FISHERIES MANAGEMENT (AQUACULTURE) REGULATION 2002

Clause 37(3) – Notice of Granting of Class 1 Aquaculture Lease

THE Minister has granted the following Class 1 Aquaculture Lease:

AL01/025 within the estuary of Wallis Lake, having an area of 2.4811 hectares to Graham James Moore BARCLAY of Forster, NSW, for a term of 15 years expiring on 18 February 2018.

AL02/033 within the estuary of the Kalang River, having an area of 0.3571 hectares to Anthony Owen SHIELDS, Christopher Douglas SHIELDS, Owen Douglas SHIELDS and Beverley June SHIELDS of Urunga, NSW, for a term of 15 years expiring on 21 November 2018.

AL02/025 within the estuary of Port Stephens, having an area of 0.7673 hectares to V C DIEMAR PTY LTD of Nelson Bay, NSW, for a term of 15 years expiring on 28 July 2018.

STEVE DUNN, Director-General, NSW Fisheries.

FISHERIES MANAGEMENT ACT 1994 FISHERIES MANAGEMENT (AQUACULTURE) REGULATION 2002

Clause 39(4) – Notice of Aquaculture Lease Renewal

THE Minister has renewed the following Class 1 Aquaculture Leases:

OL58/067 within the estuary of the Manning River, having an area of 0.1968 hectares to Mr Roger Clyde RIELLY and Ms Elaine RIELLY of Mitchells Island, NSW, for a term of 15 years expiring on 14 October 2018.

OL72/270 within the estuary of the Hastings River, having an area of 1.1284 hectares to Mr Robert SPRAGUE and Mrs Anne SPRAGUE of Port Macquarie, NSW, for a term of 15 years expiring on 9 February 2018.

OL73/396 within the estuary of Merimbula Lake, having an area of 0.3848 hectares to Jack COLE of Cobargo, NSW, for a term of 15 years expiring on 13 August 2019.

OL75/212 within the estuary of the Pambula River, having an area of 0.7517 hectares to Patrick Neville SKEERS of Gordon, ACT, for a term of 15 years expiring on 14 July 2019.

STEVE DUNN, Director-General, NSW Fisheries.

FISHERIES MANAGEMENT ACT 1994 FISHERIES MANAGEMENT (AQUACULTURE) REGULATION 2002

Clause 33(1) – Notice of Receipt of Application for Aquaculture Lease

THE following application for a Class 1 Aquaculture Lease.

NSW Fisheries advises that an application has been received for an aquaculture (oyster) lease over public water land for the purposes of cultivating Sydney rock oysters.

Location is at Manning River, for an area identical to former oyster lease OL56/158. Application by SHOESMITH OYSTERS PTY LTD of Mitchell Island, NSW, for an area to be known as AL03/027 (if granted) of approximately

0.4789 hectares, Parish of Oxley, County of Macquarie, Shire of Taree. If granted the lease will be subject to standard covenants and conditions of an aquaculture lease as imposed by NSW Fisheries.

NSW Fisheries is calling for written submissions from any person supporting or objecting to the oyster lease proposal, citing reasons for the support/objection.

NSW Fisheries is also calling for expressions of interest from persons or corporations interested in leasing the area specified above, for the purposes of aquaculture. An expression of interest must be in the form of a written response referring to lease number OL56/158, signed and dated with a return address.

Specific details of the proposed lease can be obtained, or enquiries made with NSW Fisheries, Aquaculture Administration Section, Port Stephens on (02) 4982 1232.

Objections or expressions of interest for consideration in the determination of the application must be received at the address below, within 40 days from the date of publication of this notification.

Director, NSW Fisheries, Aquaculture Administration Section, Port Stephens Fisheries Centre, Private Bag 1, Nelson Bay, NSW 2315.

If additional expressions of interest are received, NSW Fisheries may offer the area for leasing through a competitive public tender process.

STEVE DUNN, Director-General, NSW Fisheries.

Department of Infrastructure, Planning and Natural Resources

Infrastructure and Planning



State Environmental Planning Policy No 74—Newcastle Port and Employment Lands (Amendment No 1)

under the

Environmental Planning and Assessment Act 1979

Her Excellency the Governor, with the advice of the Executive Council, has made the following State environmental planning policy under the *Environmental Planning and Assessment Act 1979* in accordance with the recommendation made by the Minister for Infrastructure and Planning. (S04/00036/PC)

CRAIG KNOWLES, M.P., Minister for Infrastructure and Planning

e04-008-03.p01 Page 1

Clause 1

State Environmental Planning Policy No 74—Newcastle Port and Employment Lands (Amendment No 1)

State Environmental Planning Policy No 74—Newcastle Port and Employment Lands (Amendment No 1)

under the

Environmental Planning and Assessment Act 1979

1 Name of Policy

This Policy is State Environmental Planning Policy No 74—Newcastle Port and Employment Lands (Amendment No 1).

2 Aim of Policy

The aim of this Policy is to redefine the land to which State Environmental Planning Policy No 74—Newcastle Port and Employment Lands applies.

3 Land to which Policy applies

This Policy applies to land in the Port Stephens and Newcastle City local government areas as shown on the map marked "State Environmental Planning Policy No 74—Newcastle Port and Employment Lands (Amendment No 1)" held at the head office of the Department of Infrastructure, Planning and Natural Resources.

4 Amendment of State Environmental Planning Policy No 74— Newcastle Port and Employment Lands

State Environmental Planning Policy No 74—Newcastle Port and Employment Lands is amended as set out in Schedule 1.

State Environmental Planning Policy No 74—Newcastle Port and Employment Lands (Amendment No 1)

Amendments Schedule 1

Schedule 1 Amendments

(Clause 4)

[1] Clause 2 Aims of Policy

Insert "City" after "Newcastle" in clause 2 (a).

[2] Clause 3 Definitions

Omit the definition of *the map* from clause 3 (1). Insert instead:

the map means the map marked "State Environmental Planning Policy No 74—Newcastle Port and Employment Lands (Amendment No 1)" held at the head office of the Department of Infrastructure, Planning and Natural Resources.

[3] Clause 4 Land to which Policy applies

Insert "City" after "Newcastle".



Blacktown Local Environmental Plan 1988 (Amendment No 188)

under the

Environmental Planning and Assessment Act 1979

I, the Minister Assisting the Minister for Infrastructure and Planning (Planning Administration), make the following local environmental plan under the *Environmental Planning and Assessment Act 1979*. (P03/00368/S69)

DIANE BEAMER, M.P., Minister Assisting the Minister for Infrastructure and Planning (Planning Administration)

e03-317-09.p01 Page 1

Clause 1

Blacktown Local Environmental Plan 1988 (Amendment No 188)

Blacktown Local Environmental Plan 1988 (Amendment No 188)

under the

Environmental Planning and Assessment Act 1979

1 Name of plan

This plan is Blacktown Local Environmental Plan 1988 (Amendment No 188).

2 Aims of plan

This plan aims to rezone the land to which this plan applies from Zone No 5 (a) (the Special Uses—Water, Sewerage and Drainage Zone) to Zone No 2 (a) (the Residential "A" Zone) under *Blacktown Local Environmental Plan 1988*.

3 Land to which plan applies

This plan applies to Lot V, DP 411568, Flushcombe Road, Blacktown, as shown edged heavy black and lettered "2 (a)" on the map marked "Blacktown Local Environmental Plan 1988 (Amendment No 188)" deposited in the office of the Council of the City of Blacktown.

4 Amendment of Blacktown Local Environmental Plan 1988

Blacktown Local Environmental Plan 1988 is amended by inserting in appropriate order in the definition of **the map** in clause 6 (1) the following words:

Blacktown Local Environmental Plan 1988 (Amendment No 188)



Blacktown Local Environmental Plan 1988 (Amendment No 191)

under the

Environmental Planning and Assessment Act 1979

I, the Minister Assisting the Minister for Infrastructure and Planning (Planning Administration), make the following local environmental plan under the *Environmental Planning and Assessment Act 1979*. (P03/00352/S69)

DIANE BEAMER, M.P., Minister Assisting the Minister for Infrastructure and Planning (Planning Administration)

e03-331-09.p01 Page 1

Clause 1

Blacktown Local Environmental Plan 1988 (Amendment No 191)

Blacktown Local Environmental Plan 1988 (Amendment No 191)

under the

Environmental Planning and Assessment Act 1979

1 Name of plan

This plan is Blacktown Local Environmental Plan 1988 (Amendment No 191).

2 Aims of plan

This plan aims to rezone the land to which this plan applies from partly Zones Nos 2 (a) (the Residential "A" Zone), 3 (a) (the General Business Zone) and 6 (a) (the Public Recreation Zone) to partly the Residential "A" and General Business Zones under *Blacktown Local Environmental Plan 1988*.

3 Land to which plan applies

This plan applies to part of Lots 101 and 102, DP 1011110, known as 188–194 Walters Road, Arndell Park and part of Lot 1, DP 832346, known as 61 Holbeche Road, Arndell Park, as shown edged heavy black on the map marked "Blacktown Local Environmental Plan 1988 (Amendment No 191)" deposited in the office of the Council of the City of Blacktown.

4 Amendment of Blacktown Local Environmental Plan 1988

Blacktown Local Environmental Plan 1988 is amended by inserting in appropriate order in the definition of **the map** in clause 6 (1) the following words:

Blacktown Local Environmental Plan 1988 (Amendment No 191)



Liverpool Local Environmental Plan 1997 (Amendment No 80)

under the

Environmental Planning and Assessment Act 1979

I, the Minister Assisting the Minister for Infrastructure and Planning (Planning Administration), make the following local environmental plan under the *Environmental Planning and Assessment Act 1979*. (P02/00455/S69)

DIANE BEAMER, M.P., Minister Assisting the Minister for Infrastructure and Planning (Planning Administration)

e03-313-22.p01 Page 1

Clause 1

Liverpool Local Environmental Plan 1997 (Amendment No 80)

Liverpool Local Environmental Plan 1997 (Amendment No 80)

under the

Environmental Planning and Assessment Act 1979

1 Name of plan

This plan is Liverpool Local Environmental Plan 1997 (Amendment No 80).

2 Aims of plan

This plan aims to amend Liverpool Local Environmental Plan 1997:

- (a) to amend the definition of *local shop*, and
- (b) to provide that the Council of the City of Liverpool must not grant consent to development for the purpose of a local shop on land within the 2 (a) Residential zone under the *Liverpool Local Environmental Plan 1997* unless it is satisfied that no boundary of the site of the proposed local shop will front certain specified roads.

3 Land to which plan applies

This plan applies to land within the 2 (a) Residential zone under the *Liverpool Local Environmental Plan 1997*.

4 Amendment of Liverpool Local Environmental Plan 1997

Liverpool Local Environmental Plan 1997 is amended as set out in Schedule 1.

Liverpool Local Environmental Plan 1997 (Amendment No 80)

Amendments Schedule 1

Schedule 1 Amendments

(Clause 4)

[1] Clause 6 Definitions

Omit the definition of *local shop* from clause 6 (1). Insert instead:

local shop means a shop that:

- (a) operates primarily to service the surrounding residential area, and
- (b) trades principally in groceries, small goods and associated convenience items but that may also offer a post office facility or a newsagency facility, and
- (c) does not exceed 75 square metres in gross floor area.

[2] Clause 45B Local shops

Insert after clause 45B (2):

- (3) The Council must not grant a consent referred to in subclause (1) unless it is satisfied that no boundary of the site of the proposed local shop will front any of the following:
 - (a) the Northern Road,
 - (b) Elizabeth Drive,
 - (c) Bringelly Road,
 - (d) Camden Valley Way,
 - (e) Cowpasture Road,
 - (f) Hoxton Park Road,
 - (g) the Hume Highway,
 - (h) Newbridge Road,
 - (i) Heathcote Road,
 - (j) Cumberland Highway (Orange Grove Road),
 - (k) Memorial Avenue (Hume Highway to Scott Street),
 - (l) Moorebank Avenue (Newbridge Road to M5 Motorway),
 - (m) M5 Motorway,
 - (n) Terminus Street,
 - (o) Macquarie Street (Hume Highway to Terminus Street).



Muswellbrook Local Environmental Plan 1985 (Amendment No 96)

under the

Environmental Planning and Assessment Act 1979

I, the Minister Assisting the Minister for Infrastructure and Planning (Planning Administration), make the following local environmental plan under the *Environmental Planning and Assessment Act 1979*. (N03/00253/S69)

DIANE BEAMER, M.P., Minister Assisting the Minister for Infrastructure and Planning (Planning Administration)

e03-318-09.p01 Page 1

Clause 1

Muswellbrook Local Environmental Plan 1985 (Amendment No 96)

Muswellbrook Local Environmental Plan 1985 (Amendment No 96)

under the

Environmental Planning and Assessment Act 1979

1 Name of plan

This plan is Muswellbrook Local Environmental Plan 1985 (Amendment No 96).

2 Aims of plan

This plan aims:

- (a) to reclassify the land to which this plan applies from community land to operational land within the meaning of the *Local Government Act 1993 (the 1993 Act)*:
 - (i) to allow for the release and sale of Council-owned land, and
 - (ii) to allow for the erection of a water tower to service the Muswellbrook community.
- (b) to make further provision for the classification or reclassification of public land as operational land as a consequence of major changes to the statutory scheme in section 30 (Reclassification of community land as operational) of the 1993 Act.

3 Land to which plan applies

- (1) To the extent that this plan reclassifies land to allow for the release and sale of Council-owned land, it applies to Lot 16, DP 28425, Shaw Crescent, Muswellbrook, as shown edged heavy black on Sheet 1 of the map marked "Muswellbrook Local Environmental Plan 1985 (Amendment No 96)" deposited in the office of Muswellbrook Shire Council.
- (2) To the extent that this plan reclassifies land to allow for the erection of a water tower, it applies to so much of Lot 4095, DP 794059, Acacia Drive, Muswellbrook, as is shown edged heavy black on Sheet 2 of that map.

Clause 4

4 Amendment of Muswellbrook Local Environmental Plan 1985

Muswellbrook Local Environmental Plan 1985 is amended as set out in Schedule 1.

Schedule 1 Amendments

Schedule 1 Amendments

(Clause 4)

[1] Clause 52A

Omit the clause. Insert instead:

52A Classification and reclassification of public land as operational land

- (1) The public land described in Schedule 4 is classified, or reclassified, as operational land for the purposes of the *Local Government Act 1993*, subject to this clause.
- (2) Land described in Part 1 of Schedule 4 is not affected by the amendments made by the *Local Government Amendment* (Community Land Management) Act 1998 to section 30 of the Local Government Act 1993.
- (3) Land described in Part 2 of Schedule 4:
 - (a) to the extent (if any) that the land is a public reserve, does not cease to be a public reserve, and
 - (b) continues to be affected by any trusts, estates, interests, dedications, conditions, restrictions or covenants by which it was affected before its classification, or reclassification, as the case requires, as operational land.
- (4) Land described in Columns 1 and 2 of Part 3 of Schedule 4, to the extent (if any) that it is a public reserve, ceases to be a public reserve on the commencement of the relevant amending plan and, by the operation of that plan, is discharged from all trusts, estates, interests, dedications, conditions, restrictions and covenants affecting the land or any part of the land except:
 - (a) those (if any) specified for the land in Column 3 of Part 3 of Schedule 4, and
 - (b) any reservations that except land out of a Crown grant relating to the land, and
 - (c) reservations of minerals (within the meaning of the *Crown Lands Act 1989*).

Amendments Schedule 1

- (5) In this clause, *the relevant amending plan*, in relation to land described in Part 3 of Schedule 4, means the local environmental plan that inserted the land description in that Part.
- (6) Before the relevant amending plan inserted a description of land into Part 3 of Schedule 4, the Governor approved of subclause (4) applying to the land.

[2] Schedule 4

Omit the heading to the Schedule. Insert instead:

Schedule 4 Classification and reclassification of public land as operational land

(Clause 52A)

- Part 1 Land classified, or reclassified, under original section 30 of Local Government Act 1993
- [3] Schedule 4, Parts 2 and 3

Insert at the end of the Schedule:

Part 2 Land classified, or reclassified, under amended section 30 of Local Government Act 1993—interests not changed

Locality Description

Schedule 1 Amendments

Part 3 Land classified, or reclassified, under amended section 30 of Local Government Act 1993—interests changed

Column 1	Column 2	Column 3
Locality	Description	Any trusts etc not discharged
Muswellbrook		
Acacia Drive	So much of Lot 4095, DP 794059, as is shown edged heavy black on Sheet 2 of the map marked "Muswellbrook Local Environmental Plan 1985 (Amendment No 96)".	Nil.
Shaw Crescent	Lot 16, DP 28425, as shown edged heavy black on Sheet 1 of the map marked "Muswellbrook Local Environmental Plan 1985 (Amendment No 96)".	Nil.



North Sydney Local Environmental Plan 2001 (Amendment No 13)

under the

Environmental Planning and Assessment Act 1979

I, the Minister Assisting the Minister for Infrastructure and Planning (Planning Administration), make the following local environmental plan under the *Environmental Planning and Assessment Act 1979*. (S02/01900/PC)

DIANE BEAMER, M.P., Minister Assisting the Minister for Infrastructure and Planning (Planning Administration)

e03-308-43.p01 Page 1

Clause 1

North Sydney Local Environmental Plan 2001 (Amendment No 13)

North Sydney Local Environmental Plan 2001 (Amendment No 13)

under the

Environmental Planning and Assessment Act 1979

1 Name of plan

This plan is North Sydney Local Environmental Plan 2001 (Amendment No 13).

2 Aims of plan

The aims of this plan are:

- (a) to remove the land to which this plan applies from Schedule 9 (Local open space reservations) under *North Sydney Local Environmental Plan 2001* (the *principal plan*), and
- (b) to rezone the land to which this plan applies to Residential C under the principal plan, and
- (c) to establish an open space building line area on the land to which this plan applies.

3 Land to which plan applies

This plan applies to the land known as Nos 11, 13, 15, 29 and 31 Belmont Avenue, Wollstonecraft, and Nos 6–8 Rocklands Road, Wollstonecraft, as shown edged heavy black on the map marked "North Sydney Local Environmental Plan 2001 (Amendment No 13)", deposited at the office of North Sydney Council.

4 Amendment of North Sydney Local Environmental Plan 2001

North Sydney Local Environmental Plan 2001 is amended as set out in Schedule 1.

North Sydney Local Environmental Plan 2001 (Amendment No 13)

Amendments Schedule 1

Schedule 1 Amendments

(Clause 4)

[1] Clause 38A

Insert after clause 38:

38A Open space building line area

(1) Open space building line area objectives

The specific objectives of the open space building line area controls are:

- (a) to maintain the established open landscaped setting provided by the area, and
- (b) to recognise and retain the scenic, environmental and cultural qualities of Newlands Lane, and
- (c) to encourage a native bushland setting for surrounding areas, and
- (d) to minimise built development in the area.

(2) Open space building line area controls

Despite any other provision of this plan, development must not be carried out within the open space building line area except for the purpose of:

- (a) landscaping by means only of planting shrubs or trees,
- (b) fences with a height of no more than 900 millimetres, measured from existing ground level.
- (3) State Environmental Planning Policy No 1—Development Standards does not apply to a requirement made by subclause (2).

(4) **Definition**

In this clause:

open space building line area means the land shown hatched in green on the map.

North Sydney Local Environmental Plan 2001 (Amendment No 13)

Schedule 1 Amendments

[2] Schedule 2 Definitions

Insert in appropriate order in the definition of *map*:

North Sydney Local Environmental Plan 2001 (Amendment No 13)

[3] Schedule 9 Local open space reservations

Omit the matter relating to Nos 11, 13, 15, 29 and 31 Belmont Avenue, and Nos 6–8 Rocklands Road, Wollstonecraft.



City of Wollongong Local Environmental Plan 1990 (Amendment No 217)

under the

Environmental Planning and Assessment Act 1979

I, the Minister Assisting the Minister for Infrastructure and Planning (Planning Administration), make the following local environmental plan under the *Environmental Planning and Assessment Act 1979*. (W03/00028/S69)

DIANE BEAMER, M.P., Minister Assisting the Minister for Infrastructure and Planning (Planning Administration)

e03-170-09.p01 Page 1

Clause 1

City of Wollongong Local Environmental Plan 1990 (Amendment No 217)

City of Wollongong Local Environmental Plan 1990 (Amendment No 217)

under the

Environmental Planning and Assessment Act 1979

1 Name of plan

This plan is City of Wollongong Local Environmental Plan 1990 (Amendment No 217).

2 Aims of plan

This plan aims to reclassify the land to which this plan applies from community land to operational land within the meaning of the *Local Government Act 1993*, with the effect that any public reserve status affecting the land ceases to apply to the land.

3 Land to which plan applies

This plan applies to land situated in the City of Wollongong, being part of Lot 1, DP 502619, Waples Road, Unanderra, as shown edged heavy black on the map marked "City of Wollongong Local Environmental Plan 1990 (Amendment No 217)" deposited in the office of Wollongong City Council.

4 Amendment of City of Wollongong Local Environmental Plan 1990

The City of Wollongong Local Environmental Plan 1990 is amended by inserting at the end of Schedule 4B the following words:

Part of Lot 1, DP 502619, Waples Road, Unanderra, as shown edged heavy black on the map marked "City of Wollongong Local Environmental Plan 1990 (Amendment No 217)"



Woollahra Local Environmental Plan 1995 (Amendment No 47)

under the

Environmental Planning and Assessment Act 1979

I, the Minister Assisting the Minister for Infrastructure and Planning (Planning Administration), make the following local environmental plan under the *Environmental Planning and Assessment Act 1979*. (S03/01503/S69)

DIANE BEAMER, M.P., Minister Assisting the Minister for Infrastructure and Planning (Planning Administration)

e03-363-43.p02

Clause 1 Woollahra Local Environmental Plan 1995 (Amendment No 47)

Woollahra Local Environmental Plan 1995 (Amendment No 47)

under the

Environmental Planning and Assessment Act 1979

1 Name of plan

This plan is Woollahra Local Environmental Plan 1995 (Amendment No 47).

2 Aims of plan

The aims of this plan are:

- (a) to extend the boundary of the Watsons Bay Heritage Conservation Area, and
- (b) to correct anomalies relating to the identification of certain heritage items, and
- (c) to insert into *Woollahra Local Environmental Plan 1995* savings and transitional provisions with respect to applications lodged, but not finally determined, before the commencement of this plan.

3 Land to which plan applies

This plan applies to land within the local government area of Woollahra, being:

- (a) to the extent that it implements the aim referred to in clause 2 (a), the land shown edged heavy black on the map marked "Woollahra Local Environmental Plan 1995 (Amendment No 47)—Heritage Conservation Map", deposited in the office of Woollahra Municipal Council, and
- (b) to the extent that it implements the aim referred to in clause 2 (b), the land shown coloured orange and edged heavy black on that map, and
- (c) to the extent that it implements the aim referred to in clause 2 (c), to the land to which Woollahra Local Environmental Plan 1995 applies.

Woollahra Local Environmental Plan 1995 (Amendment No 47)

4 Amendment of Woollahra Local Environmental Plan 1995

Woollahra Local Environmental Plan 1995 is amended as set out in Schedule 1.

Clause 4

Woollahra Local Environmental Plan 1995 (Amendment No 47)

Schedule 1 Amendments

Schedule 1 Amendments

(Clause 4)

[1] Clause 37A

Insert after clause 37:

37A Further savings and transitional provisions

- (1) A development application lodged with the Council, but not finally determined, before the commencement of *Woollahra Local Environmental Plan 1995 (Amendment No 47)* is to be determined as if that plan had been exhibited but had not been made.
- (2) An application to modify a consent under section 96 of the *Environmental Planning and Assessment Act 1979* that is lodged but not finally determined before the commencement of *Woollahra Local Environmental Plan 1995 (Amendment No 47)* is to be determined as if that plan had been exhibited but had not been made.
- (3) An application to review a determination of an application under section 82A of the *Environmental Planning and Assessment Act 1979* that is lodged but not finally determined before the commencement of *Woollahra Local Environmental Plan 1995 (Amendment No 47)* is to be determined as if that plan had been exhibited but had not been made.

[2] Schedule 1 Definitions

Insert in appropriate order in the definition of *heritage conservation map*:

Woollahra Local Environmental Plan 1995 (Amendment No 47)—Heritage Conservation Map

Natural Resources

WATER ACT 1912

Order Under Section 113A

Embargo on any Further Applications for Sub Surface Water Licences – Deniliquin area.

THE Water Administration Ministerial Corporation, being satisfied that the Water Shortage Zone (Groundwater Management Area 016) as shown in the Schedule is unlikely to have any more water available than is sufficient to meet the requirements of the licensees of the bores situated within that area and such other possible requirements for water from the area as have been determined by the Ministerial Corporation, now declares that on and from the date of publication of this Order in the *Government Gazette* no application for a licence for a bore to take water under Part 5 of the Water Act 1912, may be made except as specified below.

This Order relates to all applications for licences other than applications for licences for:

- Private domestic water supply bores, town or village water supply bores, farming purpose water supply bores (for the purpose of this paragraph "farming purposes" means the washing down of a dairy or piggery, the hosing down of poultry sheds and the washing of fruit or vegetables prior to transport to market etc. where the usage does not exceed 5 megalitres per annum, subject to environmental assessment).
- Bores for stock water supply purposes (not associated with feedlots or piggeries), (for the purpose of this paragraph "stock" means stock of a number not exceeding the number depastured ordinarily on the land having regard to seasonal fluctuations in the carrying capacity of the land and not held in close concentration for a purpose other than grazing).
- Replacement production bore licences where no additional entitlement is sought.
- Bores (including spearpoints) of less than 12 metres depth where a test bore licence was active prior to the date of this gazettal if the production bore licence application is lodged within 12 months of the date of this gazettal.
- Bores for testing or monitoring purposes where there will be no extraction of groundwater, apart from that required for water quality sampling and no entitlement is sought.
- Bores (including spearpoints) for schemes specifically approved by the Department of Infrastructure, Planning and Natural Resources for de-watering and / or salt interception, salt harvesting or saline aquaculture purposes.
- Water supply bores for experimental, research and/or teaching purposes (where the usage does not exceed 20 megalitres per annum, subject to environmental assessment).

This Order replaces the previous order published in *Government Gazette* on 19 September 2003, which is hereby repealed.

Signed for the Water Administration Ministerial Corporation.

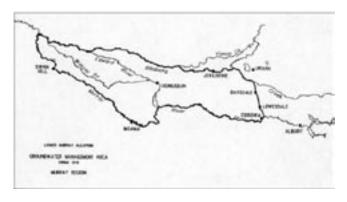
Dated this 8th day of January 2004.

JENNIFER WESTACOTT,
Director General,
Department of Infrastructure, Planning
and Natural Resources.

SCHEDULE

All the area of lands bounded by the heavy line on the diagram hereunder:

Groundwater Management Area 016.



WATER ACT 1912

AN application under Part 2 of the Water Act 1912, being within a proclaimed (declared) local area under section 5(4) of the Act.

An application for a licence under section 10 of Part 2 of the Water Act 1912, has been received as follows:

Murray River Valley

Darren Mark MAHON-SMITH and Julia Narelle MAHON-SMITH for a pump on the Murray River on Lot 49, DP 751152, Parish of Moama, County of Cadell, for stock and domestic purposes (new licence) (Reference: 50SL75613) (GA2:477295).

Any enquiries regarding the above should be directed to the undersigned (telephone: [03] 5881 9200).

Written objections to the application specifying the grounds thereof may be made by any statutory authority or a local occupier within the proclaimed area and must be lodged at the Department's Office at Deniliquin within twenty-eight (28) days of the date of this publication.

L. J. HOLDEN, Senior Natural Resource Officer, Murray Region.

Department of Infrastructure, Planning and Natural Resources, PO Box 205, Deniliquin, NSW 2710.

WATER ACT 1912

AN application for a licence under Part 2 of the Water Act 1912, being within a proclaimed (declared) local area under section 5(4) of the Act.

An application for a licence under section 10 of Part 2 of the Water Act 1912, has been received as follows:

Lachlan River Valley

Anthony Osborne McALARY for a pump on the Lachlan River on Lot 71/752329, Parish of Gurangully, County of Dowling, for water supply for irrigation of 16.66 hectares. (summer/winter grain, cereal and cotton) (new licence – entitlement obtained by way of permanent transfer scheme) (Reference: 70SL090959) (GA2:466303).

Written objections specifying grounds thereof, may be made by any statutory authority or local occupier within the proclaimed local area whose interests may be effected must be lodged with the Department within twenty-eight (28) days of the date of this publication as prescribed by the Act.

VIV RUSSELL, Resource Access Manager, Central West Region.

Department of Infrastructure, Planning and Natural Resources, PO Box 136, Forbes, NSW 2871, tel.: (02) 6852 1222.

WATER ACT 1912

APPLICATIONS for a licence under section 10 of the Water Act 1912, as amended, has been received from:

Edwin Joseph WALE for a pump on an unnamed watercourse, Lot 2, DP 342334, Parish Coff, County Fitzroy, for water supply for domestic purposes (new licence) (Reference: GRA6322263-1) (GA2:476071).

James Richard VOISEY and Joan Therese VOISEY for a pump on unnamed watercourses, Lot 2, DP 605944, Parish Condong, County Rous, for irrigation of 3 hectares (20 megalitres) (replacement application – relocation of pump site – no increase in authorised area or allocation) (Reference: GRA6068317-1) (GA2:476072).

Robert Eric McKAY and Gwenyth Ann McKAY for a dam on an unnamed watercourse and within Lot 1, DP 1053128, Parish Tyalgum, County Rous, for conservation of water for stock and domestic purposes (new licence) (Reference: GRA6322272-1).

James Michael DOWLING for a pump on South Arm Creek, Lot 200, DP 722630 and Lots 202, 203 and 204, DP 722634, Parish Bulga, County Macquarie, for irrigation of 5 hectares (24 megalitres) (new licence – entitlement by way of permanent transfer – in lieu of pervious advertisement) (Reference: 6133366) (GA2:476070).

C N S PTY LIMITED for a dam and two pumps on an unnamed watercourse, Lot 3, DP 852756 and Lot 4, DP 881884, for conservation of water and irrigation of 22 hectares (151 megalitres) (replacement application – additional work – increase in authorised area/allocation by way of permanent transfer – in lieu of previous advertisement) (Reference: 6134485).

Peter John ELLIS for a pump on Blaxlands Creek, Lot 2, DP 175302, Lots 55, 78, 79, 80 and 81, DP 752844 and a dam and a pump on an unnamed watercourse, Lot 2, DP 175302 and Lot 55, DP 752844, Parish Toothill, County Fitzroy, for conservation of water and irrigation of 40 hectares (60)

megalitres) (replacement application – additional works – no increase in authorised area or allocation) (Reference: GRA6322287-1) (GA2:476073).

Laurie Alan NEWMAN for a pump on unnamed watercourses, Lot 4, DP 703190 and Lot 14, DP 832764, Parish Bungawalbin, County Richmond, for irrigation of 31.5 hectares (47 megalitres) (replacement application – split of existing licence – no increase in authorised area or allocation) (Reference: GRA6322156) (GA2:476074).

Peter John Paul ROBINSON for a pump on an unnamed watercourse Lot 2, DP 703189, Parish Bungawalbin, County Richmond, for irrigation of 5 hectares (8 megalitres) (replacement application – split of existing licence – no increase in authorised area or allocation) (Reference: GRA6322158).

ROCHE GROUP PTY LIMITED for a dam on Jeogla Creek, Lot 13, DP 751459 and a dam on Rocky Creek, Lot 20, DP 751459, all Parish Jeogla, County Clarke, for conservation of water for stock purposes (new licence) (Reference: GRA6104161) (GA2:476075).

AN application for an authority for a joint water supply scheme under section 20 of the Water Act 1912, as amended, has been received from:

BORAL RESOURCES (COUNTRY) PTY LTD and ARMIDALE GOLF CLUB for a dam and two pumps on Martins Gully, Lot 4, DP 713213 and Pt Crown road north of Lot 4, DP 713213 (part Drew Street), for conservation of water, water supply for industrial purposes (concrete plant) and irrigation of 2 hectares (total 10 megalitres) (new licence – conversion to joint water supply authority – no increase in allocation) (Reference: GRA6322289).

Any enquiries regarding the above should be directed to the undersigned (telephone: [02] 6640 2000).

Written objections specifying the grounds thereof must be lodged within twenty-eight (28) days of the date of this publication as prescribed by the Act.

> G. LOLLBACK, Resource Access Manager, North Coast Region, Grafton.

WATER ACT 1912

AN application under Part 2 within a proclaimed (declared) local area under section 5(4) of the Water Act 1912.

Application for a licence under section 10 for works within a proclaimed (declared) local area as generally described hereunder have been received from:

Murrumbidgee Valley

IDAMENEO (No. 122) PTY LIMITED for an existing earthen dam on an unnamed watercourse, Lot 207, DP 753614, Parish of Cunningar, County of Harden, for conservation of water for domestic and stock purposes. (new licence) (Reference: 40SL70945).

Any inquiries regarding the above should be directed to the undersigned (telephone: [02] 6953 0700).

Formal objections to the application specifying the grounds thereof, may be made by any statutory authority or a local occupier within the proclaimed area and must be lodged with the Department's Regional Director at Leeton within the twenty-eight (28) days as fixed by the Act.

S. F. WEBB, Resource Access Manager, Murrumbidgee Region.

Department Infrastructure, Planning and Natural Resources, PO Box 156, Leeton, NSW 2705.

WATER ACT 1912

AN application for a licence under Part 5 of the Water Act 1912, as amended, has been received as follows:

Murrumbidgee Valley

Craig Allen McGRATH and Gayle Diane McGRATH for a bore on Lot 74, DP 757258, Parish of Willie Ploma, County of Wynyard, for stock, domestic and irrigation purposes (lucerne, cereals and vines) (readvertised – incorrect site description – new licence) (Reference: 40BL189293).

Written submissions of support or objections with grounds stating how your interest may be affected must be lodged before 22nd March 2004, as prescribed by the Act.

S. F. WEBB, Resource Access Manager, Murrumbidgee Region.

Department of Infrastructure, Planning and Natural Resources, PO Box 156, Leeton, NSW 2705.

WATER ACT 1912

Notice Pursuant to Section 20z

THE Water Administration Ministerial Corporation notifies the holders of entitlements (licences, authorities, irrigation corporations, group licences and rights under section 38B) used for the taking of General Security water, that water allocations under the Murray River Volumetric Water Allocations Scheme are limited to 55 percent (%) until further notice.

Dated this 16th day of February 2004.

Signed for the Water Administration Ministerial Corporation.

DAVID HARRISS, Regional Director, Murray/Murrumbidgee Region, Department of Infrastructure, Planning and Natural Resources (by delegation).

WATER ACT 1912

APPLICATIONS under Part 2 being within a proclaimed (declared) local area under section 10 of the Water Act 1912, as amended.

Applications for a licence for works within a proclaimed local area as generally described hereunder has been received as follows:

Gwydir River Valley

Francis Patrick MARSDEN for a pump on Roumalla Creek located on a Crown Land adjacent to Lot 92, DP 753641, Parish of Baldwin, County of Hardinge, for domestic purposes (new licence) (LO Papers: 90SL100741) (GA2: 472141).

Namoi River Valley

PECHELBA PTY LTD for two pumps on the Namoi River on Lot 39, DP 753929 and Lot 63, DP 753929, a bywash dam and a pump on an unnamed watercourse on Lot 62, DP 753929 and a pump on Myall Camp, Warrambool, on Lot 26, DP 753929, all Parish of Drildool, County of Jamison, for water supply for stock and domestic purposes and irrigation of 219.5 hectares (cotton, oilseed and grain) (this application seeks to permanently transfer and combine 245 megalitres of existing Namoi River entitlement) (LO Papers: 90SL100739) (GA2:472143).

Henry Arthur WALTERS and Carol Ann WALTERS for a pump on Quirindi Creek on a public road adjoining Lot 1, DP 615962, Parish of Wallabadah, County of Buckland, for stock and domestic purposes (new licence) (LO Papers: 90SL100735) (GA2:472142).

Written objections to the applications specifying the grounds thereof may be made by any statutory authority or local occupier within the proclaimed (declared) area, whose interest may be affected and must be lodged with the Department's Manager, Resource Access, Tamworth, within twenty-eight (28) days as specified in the Act.

GEOFF CAMERON, Manager, Resource Access.

Department of Infrastructure, Planning and Natural Resources, PO Box 550, Tamworth, NSW 2340.

Department of Lands

BOARD OF SURVEYING AND SPATIAL INFORMATION

Panorama Avenue (PO Box 143), Bathurst, NSW 2795 Phone: (02) 6332 8238 Fax: (02) 6332 8240

ERRATUM **SURVEYING ACT 2002**

Registration of Surveyors

IN the Government Gazette of 2 January 2004, the name of Mr Robert Ivan HORTON, was inadvertently removed from the Register of Surveyors. Mr Robert Ivan HORTON is a Land Surveyor registered under the Surveying Act 2002.

> G. K. A. LEATHERLAND, Registrar.

> > W. A. WATKINS, President.

DUBBO OFFICE

142 Brisbane Street (PO Box 865), Dubbo, NSW 2830 Phone: (02) 6841 5200 Fax: (02) 6841 5231

APPOINTMENT OF TRUST BOARD MEMBERS

PURSUANT to section 93 of the Crown Lands Act 1989, the persons whose names are specified in Column 1 of the Schedules hereunder are appointed, for the terms of office specified thereunder, as members of the trust board for the reserve trust specified opposite thereto in Column 2, which has been established and appointed as trustee of the reserve referred to opposite thereto in Column 3 of the Schedules.

> TONY KELLY, M.L.C., Minister Assisting the Minister for Natural Resources (Lands)

SCHEDULE 1

COLUMN 1 **COLUMN 3** COLUMN 2 Audrey NADEN Balladoran Public Reserve No.: 58160. (re-appointment), Hall Trust. Public Purpose: Public hall. Ralph NADEN Notified: 10 July 1925. (re-appointment), File No.: DB81 R 14/3. Deidrie NADEN (re-appointment), Kim NADEN (re-appointment).

Term of Office

For a term commencing this day and expiring 19 February 2009.

SCHEDULE 2

Pyramul Recreation

Reserve Trust.

COLUMN 1 Austin James **CROAKE** (re-appointment). Tony Clive PRICE (re-appointment), Darryl Lyle CROAKE (re-appointment).

COLUMN 2 **COLUMN 3**

> Dedication No.: 520117. Public Purpose: Public recreation.

Notified: 17 October 1876. File No.: DB80 R 183/3.

Term of Office

For a term commencing 1 May 2004 and expiring 30 April 2009.

SCHEDULE 3

COLUMN 3

recreation. Notified: 1 June 1997

Dedication No.: 1001355.

Public Purpose: Public

File No.: DB97 R 4/3.

COLUMN 1 COLUMN 2 Anthony James Lake Burrendong **FITZSIMMONS** State Park Trust. (re-appointment). Eris Patricia THORPE (re-appointment), John William NICHOLAS (re-appointment), Michael John MADDEN (re-appointment), Rosslyn Jean JOSEPH (re-appointment), Hazel Jean ALTHOFER (re-appointment). The person for the time being holding the office of Director, Technical Services, Wellington Council (ex-officio member).

For a term commencing 1 May 2004 and expiring 30 April 2009.

Term of Office

FAR WEST REGIONAL OFFICE

45 Wingewarra Street (PO Box 1840), Dubbo, NSW 2830 Phone: (02) 6883 3000 Fax: (02) 6883 3099

ALTERATION OF CONDITIONS OF A WESTERN LANDS LEASE

IT is hereby notified that in pursuance of the provisions of section 18J, Western Lands Act 1901, the conditions of the undermentioned Western Lands Lease have been altered as shown.

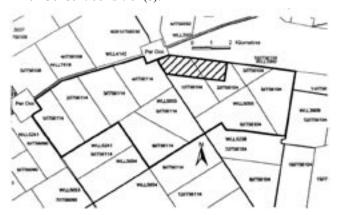
CRAIG KNOWLES, M.P., Minister for Infrastructure and Planning and Minister for Natural Resources

Administrative District – Balranald; Shire – Balranald; Parish – Coolena; County – Taila.

The conditions of Western Lands Leases No. 5055 being the lands contained within Folio Identifiers 2, 3 and 4/756084; 1, 2, 3, 5 and 6/756104; 1, 2, 3, 4, 5 and 8/756114 and 2, 7 and 8/756075, have been altered effective from 12 February 2004, by the inclusion of the special conditions following. The conservation area indicated in the special conditions comprises 353 hectares.

Special Conditions Attached To Western Lands Lease 5055

- 1. The lessee shall erect and maintain a domestic stock proof standard fence surrounding the areas shown hatched on the diagram hereunder and ensure the areas remain ungrazed by both domestic stock and feral animals.
- 2. The lessee shall not clear any vegetation or remove any timber within the areas shown hatched on the diagram hereunder unless written approval has been granted by either the Commissioner or the Minister.
- 3. The lessee shall manage the areas shown hatched on the diagram hereunder in accordance with best management practices specified in the document known as "Southern Mallee Regional Guidelines for the Development of Land Use Agreements".
- 4. Special Condition 1 above shall be revoked, upon application by the lessee, in the event of the revocation of Cultivation Consent for any reason other than a breach of Consent condition(s).



APPOINTMENT OF TRUST BOARD MEMBERS

PURSUANT to section 93 of the Crown Lands Act 1989, the persons whose names are specified in Column 1 of the Schedule hereunder are appointed, for the terms of office specified thereunder, as members of the trust board for the reserve trust specified opposite thereto in Column 2, which has been established and appointed as trustee of the reserve referred to opposite thereto in Column 3 of the Schedule.

TONY KELLY, M.L.C., Minister Assisting the Minister for Natural Resources (Lands)

SCHEDULE

COLUMN 2

COLUMN 1

Colleen Patricia PIPPIN (re-appointment), Patricia Mary WILLIAMS (new member), Aubrey Russell Keith NIELD (new member), Colin Aubrey ARMSTRONG (new member), Gary David BUTLER (re-appointment),

Amanda Jane

TRIPCONY

(new member)

Rex Henry SCOTT.

COLUMN 3

Hatfield Recreation
Reserve Trust.
Reserve Trust.
Reserve No.: 97368.
Public Purpose: Pubrecreation.

Public Purpose: Public recreation. Notified: 3 August 1984. File No.: WL90 R 25.

Term of Office

For a term commencing 21 February 2004 and expiring 20 February 2009.

GOULBURN OFFICE

159 Auburn Street (PO Box 748), Goulburn, NSW 2580

Phone: (02) 4828 6725 Fax: (02) 4828 6730

NOTIFICATION OF CLOSING OF A ROAD

IN pursuance of the provisions of the Roads Act 1993, the roads hereunder described are closed and the land comprised therein ceases to be a public road and the rights of passage and access that previously existed in relation to the roads are extinguished.

TONY KELLY, M.L.C., Minister Assisting the Minister for Natural Resources (Lands)

Description

Parish – Collector; County – Argyle; Land District – Goulburn; Council – Gunning Shire.

Lot 5, DP 1062152.

File No.: GB02 H 313:MB.

Note: On closing the land in Lot 5, DP 1062152 remains land vested in the Crown as Crown Land.

GRAFTON OFFICE

76 Victoria Street (Locked Bag 10), Grafton, NSW 2460 Phone: (02) 6640 2000 Fax: (02) 6640 2035

ESTABLISHMENT OF RESERVE TRUST

PURSUANT to section 92(1) of the Crown Lands Act 1989, the reserve trust specified in Column 1 of the Schedule hereunder, is established under the name stated in that Column and is appointed as trustee of the reserves specified opposite thereto in Column 2 of the Schedule.

TONY KELLY, M.L.C., Minister Assisting the Minister for Natural Resources (Lands)

SCHEDULE

COLUMN 1

Dorroughby Grass Reserve Trust.

COLUMN 2

Reserve No.: 58949. Public Purpose: Public recreation. Notified: 18 June 1926.

Reserve No.: 54361. Public Purpose: Quarantine. Notified: 14 January 1921. File No.: GF03 R 26.

ADDITION TO RESERVED CROWN LAND

PURSUANT to section 88 of the Crown Lands Act 1989, the Crown Land specified in Column 1 of the Schedule hereunder, is added to the reserved land specified opposite thereto in Column 2 of the Schedule.

TONY KELLY, M.L.C., Minister Assisting the Minister for Natural Resources (Lands)

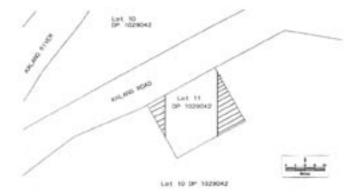
SCHEDULE

COLUMN 1

Land District: Bellingen.
Local Government Area:
Bellingen Shire Council.
Locality: Kalang.
Lot Part 11, DP No. 1029042,
Parish Belmore, County Raleigh,
as shown by hatching in the
diagram below.
Area: 414.7 square metres.
File No.: GF97 R 41.

COLUMN 2

Reserve No. 89336.
Public Purpose: Public hall.
Notified: 13 December 1974.
Lot 179, DP No. 755535,
Parish Belmore,
County Raleigh;
Lot Part 11, DP No. 1029042,
Parish Belmore,
County Raleigh.
New Area: 4467 square
metres



GRIFFITH OFFICE

2nd Floor, Griffith City Plaza,

120–130 Banna Avenue (PO Box 1030), Griffith NSW 2680 Phone: (02) 6962 7522 Fax: (02) 6962 5670

NOTIFICATION OF CLOSING OF PUBLIC ROAD

IN pursuance of the provisions of the Roads Act 1993, the road hereunder described is closed and the land comprised therein ceases to be a public road and the rights of passage and access that previously existed in relation to the road are extinguished.

TONY KELLY, M.L.C., Minister Assisting the Minister for Natural Resources (Lands)

Descriptions

Land District – Narrandera; Local Government Area – Murrumbidgee.

Road being Lot 1, DP 1063621, Parish Waddi, County Boyd.

File No.: GH00 H 77.

Council Reference: PG:EG.R5.

Note: On closing, the land within the former road remains vested in Murrrumbidgee Shire Council as operational land for the purposes of the Local Government Act

1993.

Land District – Narrandera; Local Government Area – Narrandera.

Road being Lot 1, DP 1060379, Parish Narrandera, County Cooper.

File No.: GH94 H 35.

Council Reference: 02848.

Note: On closing, the land within the former road remains vested in Narrandera Shire Council as operational land for the purposes of the Local Government Act 1993.

MAITLAND OFFICE

Newcastle Road (PO Box 6), East Maitland, NSW 2323 Phone: (02) 4937 9300 Fax: (02) 4934 2252

PLAN OF MANAGEMENT FOR CROWN RESERVE UNDER DIVISION 6 OF PART 5 OF THE CROWN LANDS ACT 1989 AND CROWN LANDS REGULATION 2000

A Draft Plan of Management has been prepared for the Crown Land described hereunder.

Inspection of the draft plan can be made at Gosford Council Customer Service Building – Mann Street, Gosford, Erina Library – Erina Fair, Woy Woy Library, Kincumber Library and at Department Lands, Cnr Newcastle Road and Banks Street, East Maitland, during normal business hours.

The draft plan will be on exhibition from 23 February 2004 to 22 March 2004, with a further two weeks provided for submission of comments (concluding 4:00 p.m., 9 April 2004). Comments on the draft plan are invited from the public and may be submitted in writing to John Ferguson, Recreation Services, Gosford City Council, PO Box 21, Gosford, NSW 2250.

TONY KELLY, M.L.C., Minister Assisting the Minister for Natural Resources (Lands)

Description of land

Land District – Gosford; Council Area – Gosford City; Parish – Kincumber; County – Northumberland.

Lot 7035, DP 102324 being the Crown Reserve 64760 for public recreation known as Saratoga Recreation Area and Wetland.

Location: Saratoga. File No.: MD81 R 60.

NOTIFICATION OF CLOSING OF ROAD

IN pursuance of the provisions of the Roads Act 1993, the road hereunder described is closed and the land comprised therein ceases to be a public road and the rights of passage and access that previously existed in relation to the road are extinguished.

TONY KELLY, M.L.C.; Minister Assisting the Minister for Natural Resources (Lands)

Description

Parish – Stowell; County – Gloucester; Land District – Newcastle; Local Government Area – Port Stephens.

Road Closed: Lot 1, DP 1061256 at Williamtown.

File No.: MD02 H 69.

Note: On closing, the land within Lot 1, DP 1061256 will remain land vested in the Crown as Crown Land.

ORANGE OFFICE

92 Kite Street (PO Box 2146), Orange NSW 2800 Phone: (02) 6393 4300 Fax: (02) 6362 3896

ROADS ACT 1993

ORDER

Transfer of Crown Road to a Council

IN pursuance of the provisions of section 151, Roads Act 1993, the Crown public roads specified in Schedule 1 are transferred to the Roads Authority specified in Schedule 2, hereunder, as from the date of publication of this notice and as from that date, the roads specified in Schedule 1 cease to be Crown public roads.

TONY KELLY, M.L.C., Minister Assisting the Minister for Natural Resources (Lands)

SCHEDULE 1

The Crown public road part east of Lot 73 in Deposited Plan 753078 in Parish Cadow, County Gipps and Land District of Forbes.

File No.: OE03 H 314.

SCHEDULE 2

Road Authority: Forbes Council.

NOTIFICATION OF CLOSING OF A ROAD

IN pursuance of the provisions of the Roads Act 1993, the road hereunder specified is closed and the road ceases to be public road and the rights of passage and access that previously existed in relation to the road are extinguished.

TONY KELLY, M.L.C., Minister Assisting the Minister for Natural Resources (Lands)

Descriptions

Land District and Shire of Lithgow

Road Closed: Lot 10, DP 1060003, Parish Kanimbla, County Cook.

File No.: OE03 H 222.

Note: On closing the land remains vested in the Crown as Crown Land.

Land District of Bathurst and L.G.A. – Oberon

Road Closed: Lot 4, Deposited Plan 1033555, Parish Kendale, County Westmoreland.

File No.: OE03 H 122.

Note: On closing, the land within Lot 4 in DP 1033555 remains vested in Oberon Council as operational land for the purposes of the Local Government Act 1993.

Council's Reference: PR59.397.

SYDNEY METROPOLITAN OFFICE

Level 12, Macquarie Tower, 10 Valentine Avenue, Parramatta 2150 (PO Box 3935), Parramatta, NSW 2124

Phone: (02) 9895 7657 Fax: (02) 9895 6227

DECLARATION OF LAND TO BE CROWN LAND

PURSUANT to section 138 of the Crown Lands Act 1989. the land described in the Schedule hereunder, is declared to be Crown Land within the meaning of that Act.

> TONY KELLY, M.L.C., Minister Assisting the Minister for Natural Resources (Lands)

insert the words "Lower Prospect Canal Reserve (R1009989, R1009991 & R1009992) Reserve Trust" in lieu thereof.

(R1009989, R1009991 & R1009992) Reserve Trust" and

File No.: MN03 R 27.

TONY KELLY, M.L.C., Minister Assisting the Minister for Natural Resources (Lands)

SCHEDULE

Description

Land District – Metropolitan; Parish – Narrabeen; Shire – Pittwater; County – Cumberland.

Consisting of about 651 square metres of land formally owned by Rydge Marine Pty Limited being Lot 1 in Deposited Plan 838087.

File No.: MN02 H 282.

ERRATA

IN the notifications appearing in the Government Gazette of the 6 February 2004, Folio 460, under the heading "Declaration of Land to be Crown Land" in the Schedule after the words "Property Description;" delete the words and numerals "Lots 2, 4, 6, 8, 10, 12, 14, 16 & 18 DP 221011; 2, 4, 6, 8, 10, 12, 14, 16 & 18 DP 221011" and insert in lieu thereof the following words and numerals "Lots 2, 4, 6, 8, 10, 12, 14, 16 & 18 DP 221011;".

File No.: MN03 R 27.

TONY KELLY, M.L.C., Minister Assisting the Minister for Natural Resources (Lands)

IN the notifications appearing in the Government Gazette of the 6 February 2004, Folio 461, under the heading "Reservation of Crown Land" and detailing Reservation No. 1009989 in Column 1 of the Schedules after the words "1, DP225809" insert the words "excluding road".

File No.: MN03 R 27.

TONY KELLY, M.L.C., Minister Assisting the Minister for Natural Resources (Lands)

IN the notifications appearing in the Government Gazette of the 6 February 2004, Folio 460, under the heading "Establishment of Reserve Trust" in Column 1 of the Schedules delete the words "Lower Prospect Canal

RESERVATION OF CROWN LAND

PURSUANT to section 87 of the Crown Lands Act 1989, the Crown Land specified in Column 1 of the Schedule hereunder, is reserved as specified opposite thereto in Column 2 of the Schedule.

> TONY KELLY, M.L.C., Minister Assisting the Minister for Natural Resources (Lands)

SCHEDULE

COLUMN 1

Land District: Metropolitan. L.G.A.: Pittwater Council. Locality: Pittwater.

Lot 1, DP 838087. Parish: Narrabeen. County: Cumberland. Area: 651 square metres. File No.: MN02 H 282.

COLUMN 2

Reserve No. 1010029. From Sale.

DECLARATION OF LAND TO BE CROWN LAND

PURSUANT to section 138 of the Crown Lands Act 1989, the land described in the Schedule hereunder, is declared to be Crown Land within the meaning of that Act.

> TONY KELLY, M.L.C., Minister Assisting the Minister for Natural Resources (Lands)

SCHEDULE

Land in Certificate of Title Folio Identifier 1/838087.

Land District: Metropolitan.

Local Government Area: Pittwater.

Parish: Narrabeen. County: Cumberland.

651 square metres being Lot 1, DP 838087.

File No.: MN02 H 282.

ROADS ACT 1993

ORDER

Transfer of a Crown Road to Council

IN pursuance of the provisions of section 151, Roads Act 1993, the Crown road specified in Schedule 1 is transferred to the Roads Authority specified in Schedule 2, hereunder, as from the date of publication of this notice and as from that date the road specified in Schedule 1 ceases to be a Crown road.

TONY KELLY, M.L.C., Minister Assisting the Minister for Natural Resources (Lands)

SCHEDULE 1

Land District – Metropolitan; Local Government Area – Randwick; Parish – Botany; County – Cumberland.

The pathway 3.05 metres wide extending southeasterly from Fenton Avenue, Maroubra, to the northwestern boundary of Lot 1020, DP 752015.

SCHEDULE 2

Roads Authority: Randwick City Council.

File No.: MN89 H 1194.

NOTIFICATION OF CLOSING OF ROAD

IN pursuance of the provisions of the Roads Act 1993, the road hereunder specified is closed and the road ceases to be public road and the rights of passage and access that previously existed in relation to the road are extinguished.

TONY KELLY, M.L.C., Minister Assisting the Minister for Natural Resources (Lands)

Description

Land District – Windsor; L.G.A. – Baulkham Hills.

Lots 1 and 2, DP 1063296 at Maroota, Parish Maroota, County Cumberland.

File No.: MN00 H 216.

Notes: 1] On closing, titles for the land in Lots 1 and 2 remain vested in the Crown.

2] The road is closed subject to Right of Carriageway 10 wide as shown in DP 1063296.

TAREE OFFICE 98 Victoria Street (PO Box 440), Taree, NSW 2430

Phone: (02) 6552 2788 Fax: (02) 6552 2816

ERRATUM

IN the notice appearing in the *Government Gazette* No. 35, dated 13 February 2004, Folio 679, under the heading 'Establishment of Reserve Trust' in Column 1 of the Schedule delete (R101008) and replace with (R1010008).

File No.: TE04 R 5.

TONY KELLY, M.L.C., Minister Assisting the Minister for Natural Resources (Lands)

ROADS ACT 1993

ORDER

Transfer of Crown Road to a Council

IN pursuance of the provisions of section 151 of the Act, the Crown road specified in Schedule 1 is transferred to the roads authority specified in Schedule 2 hereunder, as from the date of publication of this notice and as from that date the road specified in Schedule 1 ceases to be a Crown road.

TONY KELLY, M.L.C., Minister Assisting the Minister for Natural Resources (Lands)

SCHEDULE 1

The Crown public road commencing at Wingham Road and extending to a point 10 metres north of the northern boundary of Lot 1, DP 241890, Parish Taree, County Macquarie at Taree (known as Marie Avenue).

SCHEDULE 2

Roads Authority: Greater Taree City Council.

File No.: TE04 H 33.

Council Reference: R3170 RCL:

Department of Mineral Resources

NOTICE is given that the following applications have been received:

EXPLORATION LICENCE APPLICATIONS

(T04-0024)

No. 2288, PARADIGM NSW PTY LTD (ACN 099 477 979), area of 9 units, for Group 1, dated 9 February 2004. (Sydney Mining Division).

(T04-0025)

No. 2289, ROCKWELL RESOURCES PTY LIMITED (ACN 107 798 998), area of 100 units, for Group 1 and Group 6, dated 9 February 2004. (Broken Hill Mining Division).

(T04-0026)

No. 2290, SOUTHERN TITANIUM NL (ACN 063 389 079), area of 288 units, for Group 10, dated 12 February 2004. (Broken Hill Mining Division).

(T04-0028)

No. 2291, HERITAGE GOLD NZ LTD (ACN 009 474 702), area of 22 units, for Group 1, dated 13 February 2004. (Broken Hill Mining Division).

KERRY HICKEY, M.P., Minister for Mineral Resources

NOTICE is given that the following applications have been granted:

EXPLORATION LICENCE APPLICATIONS

(T03-0847)

No. 2170, now Exploration Licence No. 6188, PLATSEARCH NL (ACN 003 254 395) and EAGLEHAWK GEOLOGICAL CONSULTING PTY LTD (ACN 061 324 454), Counties of Farnell, Mootwingee and Yancowinna, Map Sheets (7234 and 7235), area of 44 units, for Group 1, dated 4 February 2004, for a term until 3 February 2006.

(T03-0855)

No. 2176, now Exploration Licence No. 6189, VIDORO PTY LTD (ACN 094 217 482), County of Farnell, Map Sheet (7135), area of 12 units, for Group 1, dated 4 February 2004, for a term until 3 February 2006.

(T03-0856)

No. 2177, now Exploration Licence No. 6190, VIDORO PTY LTD (ACN 094 217 482), County of Farnell, Map Sheets (7134 and 7135), area of 44 units, for Group 1, dated 4 February 2004, for a term until 3 February 2006.

KERRY HICKEY, M.P., Minister for Mineral Resources

RENEWAL OF CERTAIN AUTHORITIES

NOTICE is given that the following authorities have been renewed:

(C01-0591)

Exploration Licence No. 5573, ULAN COAL MINES LIMITED (ACN 000 189 248), County of Bligh, Map Sheet (8833), area of 5670 hectares, for a further term until 27 February 2007. Renewal effective on and from 9 February 2004.

(T01-0063)

Exploration Licence No. 5850, SPAR RESOURCES PTY LTD (ACN 066 309 528), County of Murray, Map Sheet (8727), area of 4 units, for a further term until 2 May 2005. Renewal effective on and from 12 February 2004.

(T01-0119)

Exploration Licence No. 5889, GOLDEN CROSS OPERATIONS PTY LTD (ACN 050 212 827), County of Wynyard, Map Sheet (8427), area of 23 units, for a further term until 6 September 2005. Renewal effective on and from 12 February 2004.

KERRY HICKEY, M.P., Minister for Mineral Resources

TRANSFERS

(T03-0959)

Mining Lease No. 1105 (Act 1973), formerly held by MINERALS CORPORATION LIMITED (ACN 002 529 160) has been transferred to UNIMIN AUSTRALIA LIMITED (ACN 000 971 844). The transfer was registered on 4 February 2004.

(T03-0959)

Mineral Lease No. 5065 (Act 1906), formerly held by MINERALS CORPORATION LIMITED (ACN 002 529 160) has been transferred to UNIMIN AUSTRALIA LIMITED (ACN 000 971 844). The transfer was registered on 4 February 2004.

(T03-0959)

Mineral Lease No. 5106 (Act 1906), formerly held by MINERALS CORPORATION LIMITED (ACN 002 529 160) has been transferred to UNIMIN AUSTRALIA LIMITED (ACN 000 971 844). The transfer was registered on 4 February 2004.

(T03-0959)

Mineral Lease No. 6001 (Act 1906), formerly held by MINERALS CORPORATION LIMITED (ACN 002 529 160) has been transferred to UNIMIN AUSTRALIA LIMITED (ACN 000 971 844). The transfer was registered on 4 February 2004.

(T03-0959)

Mineral Lease No. 6191 (Act 1906), formerly held by MINERALS CORPORATION LIMITED (ACN 002 529 160) has been transferred to UNIMIN AUSTRALIA LIMITED (ACN 000 971 844). The transfer was registered on 4 February 2004.

> KERRY HICKEY, M.P., Minister for Mineral Resources

Roads and Traffic Authority

ROADS ACT 1993

Notice under Clause 17 of the Road Transport (Mass, Loading and Access) Regulation 1996

Port Stephens Council, in pursuance of Division 2 of Part 3 of the Road Transport (Mass, Loading & Access) Regulation 1996, by this Notice specify the routes and areas on or in which B-Double s may be used subject to any requirements or condition set out in the Schedule.

Peter Gesling General Manager Port Stephens Council (By delegation from the Minister for Roads)

SCHEDULE

1. Citation

This Notice may be cited as the Port Stephens Council B-Double Notice No 1, 2004.

2. Commencement

This Notice takes effect from the date of gazettal.

3. Effect

This Notice remains in force unless it is amended or repealed.

4. Application

This Notice applies to B-Doubles which comply with Schedule 1 to the Road Transport (Mass, Loading & Access) Regulation 1996 and Schedule 4 to the Road Transport (Vehicle Registration) Regulation 1998.

5. Routes

B-Doubles routes within the Port Stephens Council

Type	Road No	Road Name	Starting Point	Finishing Point	Conditions
25	000	Port Stephens Street, Raymond Terrace	William Bailey Street - (MR104)	Bourke Street	

25	000	Clarencetown Road, Seaham	Brandy Hill Drive	Mooghin Road	
25	7754	Lemon Tree Passage Road, Salt Ash	Nelson Bay Road – (MR108)	H/No. 69 Ryan Poultry Farm entrance	
19	000	Clarencetown Road, Seaham to Clarencetown	Mooghin Road	Dungog / Port Stephens shire boundary	
19	000	Grahamstown Road, Campvale	Richardson Road – (MR104)	Lisadell Road	
19	000	Lisadell Road, Medowie	Grahamstown Road	Abundance Road	
19	000	Hinton Road, Hinton	Seaham Road - (MR301)	High Street	
19	000	Ralston Road, Nelsons Plains	Seaham Road - (MR301)	Ekert Poultry Farm entrance	
19	000	High Street, Wallalong	Hinton Road	McClymonts Swamp Road	
19	000	McClymonts Swamp Road, Wallalong	High Street	Flynn's Poultry Farm entrance	
19	000	Swan Bay Road, Swan Bay	Pacific Highway (SH10)	Lillies Road	
19	000	Lillies Road, Swan Bay	Swan Bay Road	Shalalo Poultry Farm entrance	

ROADS ACT 1993

Notice under Clause 17 of the Road Transport (Mass, Loading and Access) Regulation 1996

I, Paul Forward, Chief Executive of the Roads and Traffic Authority, in pursuance to Division 2 of Part 3 of the Road Transport (Mass, Loading and Access) Regulation 1996, specify the routes and areas on or in which B-Doubles may be used subject to any requirements or conditions set out in the Schedule.

	Paul Forward
	Chief Executive
	Roads and Traffic Authority
	_
SCHEDULE	

Citation

This Notice may be cited as the Roads and Traffic Authority 19 Metre B-Doubles Notice No 1/2004.

Commencement

This Notice takes effect from the date of gazettal.

Effect

This Notice remains in force until 1 January 2009 unless it is amended or repealed earlier.

Application

This Notice applies to those 19 metre B-Doubles whose gross weight exceeds 50 tonnes and which comply with Schedule 1 to the Road Transport (Mass, Loading and Access) Regulation 1996 and Schedule 4 to the Road Transport (Vehicle Registration) Regulation 1998.

Routes

19 Metre B-Double Routes Where Gross Weight Exceeds 50 Tonnes

Type	Rd No	Road Name	Starting Point	Finishing Point	Conditions
19			\mathcal{C}	Truck Parking areas at the top of Brown Mountain	

ROADS ACT 1993

Notice under Clause 17 of the Road Transport (Mass, Loading and Access) Regulation 1996

I, Paul Forward, Chief Executive of the Roads and Traffic Authority, in pursuance to Division 2 of Part 3 of the Road Transport (Mass, Loading and Access) Regulation 1996, specify the routes and areas on or in which B-Doubles may be used subject to any requirements or conditions set out in the Schedule.

Paul Forward Chief Executive Roads and Traffic Authority

SCHEDULE

Citation

This Notice may be cited as the Roads and Traffic Authority 25 metre B-Doubles Notice No 1/2004.

Commencement

This Notice takes effect from the date of gazettal.

Effect

This Notice remains in force for a period of six months after the date of gazettal unless it is amended or repealed earlier.

Application

This Notice applies to those 25 metre B-Doubles that comply with Schedule 1 to the Road Transport (Mass, Loading and Access) Regulation 1996 and Schedule 4 to the Road Transport (Vehicle Registration) Regulation 1998.

Routes

25 metre B-Double Routes in New South Wales – Sydney Region

Type	Road No	Road Name	Starting Point	Finishing Point	Conditions
		Western Distributor, Bathurst St off-ramp, Wheat Rd, Shelley St, Sussex St to Gate 8 (North) Hickson Rd. Exit via Hickson Rd, Sussex St Western Distributor on-ramp (Sussex/Market Sts), Western Distributor Travel only in described direction	Western Distributor at Pyrmont Bridge Rd, Pyrmont	Gate 8 'North' Hickson Rd Darling Harbour	See the Table below.

Conditions for B-Double travel on Hickson Rd:

- No operation between the hours of 10.30pm to 6.00am daily.
- Approval for B-Double access to and egress from the terminal (Gate 8 (North)) used by the *Spirit of Tasmania* is for a six-month trial only.
- Access/egress via Gate 8 (North) only.
- If any unsafe operations of B-Doubles on the approved route, or while going into or out of the terminal facilities on Hickson Rd are identified, B-Double access approval may be withdrawn until those unsafe practices have been addressed to the satisfaction of the RTA.

ROADS ACT 1993

LAND ACQUISITION (JUST TERMS COMPENSATION) ACT 1991

Notice of Compulsory Acquisition of Land the subject of a road widening order at Kellyville in the Baulkham Hills Shire Council area

THE Roads and Traffic Authority of New South Wales by its delegate declares, with the approval of Her Excellency the Governor, that the land described in the Schedule below is acquired, pursuant to Section 203 of the Roads Act 1993, by compulsory process under the provisions of the Land Acquisition (Just Terms Compensation) Act 1991. (The land is now public road by operation of Section 14 of the Roads Act 1993.)

T D Craig Manager, Compulsory Acquisition & Road Dedication Roads and Traffic Authority of New South Wales

SCHEDULE

ALL that piece or parcel of land situated in the Baulkham Hills Shire Council area, Parish of Castle Hill and County of Cumberland, shown as Lot 13 Deposited Plan 1033924, being the whole of the land in Certificate of Title 13/1033924.

The land is said to be in the possession of Mario Iezza and Silvana Iezza (registered proprietors) and St. George Bank Limited (mortgagee).

(RTA Papers FPP 3M6163; RO 31.12269)

ROADS ACT 1993

LAND ACQUISITION (JUST TERMS COMPENSATION) ACT 1991

Notice of Compulsory Acquisition of Land at Wollongbar and Alstonville in the Ballina Shire Council area

THE Roads and Traffic Authority of New South Wales by its delegate declares, with the approval of Her Excellency the Governor, that the land described in the Schedule below is acquired by compulsory process under the provisions of the Land Acquisition (Just Terms Compensation) Act 1991 for the purposes of the Roads Act 1993.

T D Craig Manager, Compulsory Acquisition & Road Dedication Roads and Traffic Authority of New South Wales

SCHEDULE

ALL those pieces or parcels of land situated in the Ballina Shire Council area, Parish of Tuckombil and County of Rous, shown as;

Lot 37 Deposited Plan 1059476, being part of the land in Certificate of Title 2/777630, excluding from the compulsory acquisition of Lot 37 the right of carriageway 20 wide created by Deposited Plan 777630 and shown designated (C) on sheet 4 of Deposited Plan 1059476;

Lot 38 Deposited Plan 1059476, being part of the land in Certificate of Title 82/800199; and

Lot 21 Deposited Plan 1059499, being part of the land in Certificate of Title 17/258150.

The land is said to be in the possession of Ballina Shire Council.

(RTA Papers FPP 3M5911; RO 16/23.1287)

ROADS ACT 1993

LAND ACQUISITION (JUST TERMS COMPENSATION) ACT 1991

Notice of Compulsory Acquisition of Land at Sandigo in the Narrandera Shire Council area

THE Roads and Traffic Authority of New South Wales by its delegate declares, with the approval of Her Excellency the Governor, that the land described in the Schedule below is acquired by compulsory process under the provisions of the Land Acquisition (Just Terms Compensation) Act 1991 for the purposes of the Roads Act 1993.

T D Craig Manager, Compulsory Acquisition & Road Dedication Roads and Traffic Authority of New South Wales

SCHEDULE

ALL that piece or parcel of public road situated in the Narrandera Shire Council area, Parish of Birrego and County of Mitchell, shown as Lot 22 Deposited Plan 1046486.

The land is said to be in the possession of Narrandera Shire Council.

(RTA Papers FPP 4M260; RO 14/321.1174)

ROADS ACT 1993

LAND ACQUISITION (JUST TERMS COMPENSATION) ACT 1991

Notice of Compulsory Acquisition of Land at Cumbalum in the Ballina Shire Council area

THE Roads and Traffic Authority of New South Wales by its delegate declares, with the approval of Her Excellency the Governor, that the land described in the Schedule below is acquired by compulsory process under the provisions of the Land Acquisition (Just Terms Compensation) Act 1991 for the purposes of the Roads Act 1993.

T D Craig Manager, Compulsory Acquisition & Road Dedication Roads and Traffic Authority of New South Wales

SCHEDULE

ALL those pieces or parcels of Crown land situated in the Ballina Shire Council area, Parish of Ballina and County of Rous, shown as:

Lot 27 Deposited Plan 1022777, being part of closed road notified in Government Gazette No 173 of 30 October 1936 on page 4544; and

Lots 31, 34 and 51 Deposited Plan 1022777, being parts of closed road notified in Government Gazette No 113 of 14 August 1942 on page 2374.

(RTA Papers FPP 3M5665; RO 10/23.1316)

Other Notices

APPRENTICESHIP AND TRAINEESHIP ACT 2001

Notice of making of a Vocational Training Order

NOTICE is given that the Commissioner for Vocational Training, in pursuance of section 6 of the *Apprenticeship and Traineeship Act 2001*, has made the following Vocational Training Order in relation to the recognised traineeship vocation of Pulp and Paper Manufacturing.

CITATION

The order is cited as the Pulp and Paper Manufacturing Order.

ORDER

A summary of the Order is given below.

(a) Term of Training

(i) Full-time

The nominal term of training by direct entry shall be as follows:

Qualification	Nominal Term
All Certificate II *	12 months
*except Certificate II in Pulp and	
Paper (General) by direct entry	18 months
All Certificate III	24 months
All Certificate IV	36 months

or until achievement of the relevant competencies to this Vocational Training Order is demonstrated.

(ii) Part-time

The nominal term for a part time traineeship is determined by the average weekly hours worked in the traineeship (including structured training) and the nominal full-time term for that traineeship.

School based traineeships

In the case of school-based part-time traineeships, where the nominal full-time term is twelve (12) months, training shall be for nominal terms up to 30 months within which period(s) trainees shall be required to demonstrate competencies relevant to the Vocational Training Order. Training may extend to 36 months where the Higher School Certificate is being delivered over a three (3) year period.

Students may work full-time during school vacations. They are not required to attend on-the-job or off-the-job training for more than 7.6 hours per week during examination periods or exam preparation periods.

The table below identifies the allowable hours that may be undertaken and the nominal terms for part-time traineeships.

Full-time Traineeship Term	6 mths	12 mths	18 mths	24 mths	30 mths	36 mths	48 mths
Weekly Hours		Nominal Term Required (Months)					
15	15	30	45	Not	Allowa	ıble	
16	15	29	44				
17	14	28	42				
18	14	27	41				
19	13	26	39				
20	13	25	38				
21	12	24	36	48			
22	12	23	35	46			
23	11	22	33	44	55		
24	11	21	32	42	53		
25	10	20	30	40	50	60	
26	10	19	29	38	48	57	
27	9	18	27	36	45	54	72
28	9	17	26	34	43	51	68
29	8	16	24	32	40	48	64
30	8	15	23	30	38	45	60
31		ot	22	28	35	42	56
32	Allov	wable	20	26	33	39	52

(b) Competency Outcomes

Trainees will be trained in and achieve competence in the units of competence specified in the Pulp and Paper Manufacturing Training Package (FPP01).

(c) Courses of Study to be Undertaken

Trainees will undertake the following courses of study:

FPP20101 Certificate II in Pulp and Paper Manufacturing

FPP20201 Certificate II in Pulp and Paper Services

FPP20301 Certificate II in Pulp and Paper General)

FPP30101 Certificate III in Pulp and Paper Manufacturing

FPP30201 Certificate III in Pulp and Paper Services

FPP40101 Certificate IV in Pulp and Paper Manufacturing

FPP40201 Certificate IV in Pulp and Paper Services

AVAILABILITY FOR INSPECTION

A copy of the Vocational Training Order may be inspected at any State Training Centre of the Department of Education and Training or on the Internet at http://apprenticeship.det.nsw.edu.au

ASSOCIATIONS INCORPORATION ACT 1984

Cancellation of incorporation pursuant to section 55A

TAKE NOTICE that the incorporation of the following associations is cancelled by this notice pursuant to section 55A of the Associations Incorporation Act, 1984.

Cancellation is effective as at the date of gazettal.

Wollumbin Community Development Association Incorporated

Quirindi District Arts Council Incorporated

Nicaraguan Community Association in Australia Incorporated

Hurricane – Working Class Productions Incorporated

CHRISTINE GOWLAND,
Delegate of the Commissioner
Registry of Co-operatives & Associations
Office of Fair Trading

Department of Commerce 10 November 2003

CONTAMINATED LAND MANAGEMENT ACT 1997

Environment Protection Authority

Declaration of remediation site

Section 21 of the Contaminated Land Management Act 1997

Declaration Number 21054

The Environment Protection Authority (the "EPA") declares the following land to be a remediation site under the Contaminated Land Management Act 1997 ("the Act"):

1. Land to which this declaration applies ("the site")

The former shale oil refinery at Hartley Vale (Lot 3 DP 836542 and part of Lot 52 DP 867197. A map which shows the site as the 'Refinery Operation Area' has been prepared and is available for inspection at the Department of Environment and Conservation's Head Office, Level 15, 59-61 Goulburn Street, Sydney.

2. Nature of the substances causing the contamination:

 Waste liquid tar. The chemical composition of liquid tar includes Polycyclic Aromatic Hydrocarbons and a wide range of Total Petroleum Hydrocarbons.

3. Nature of harm that the substance may cause:

The EPA has considered the matters in s.9 of the Act and found that:

• The site is impacted by poorly contained waste liquid tar

There is a significant risk that:

• Harm will be caused to humans from the increased risk of exposure to the contamination via inhalation or ingestion of, or dermal contact with, the tar related chemicals.

 Harm will be caused to the environment and particularly to the surface water and groundwater systems because the poorly contained waste tar has the potential to breach, or may have already breached, the containment pits.

4. Further action under the Act

The making of this declaration does not prevent the carrying out of a voluntary remediation of the site and any person may submit a voluntary remediation proposal for the site to the EPA. If the proposal satisfies the requirements of s.26 of the Act, the EPA may agree not to issue a remediation order to the person or persons bringing the proposal.

5. Submissions invited

The EPA advises that the public may make written submissions to the EPA on:

- Whether the EPA should issue a remediation order in relation to the site or
- Any other matter concerning the site.

Submissions should be made in writing to:

Director Contaminated Sites Environment Protection Authority PO Box A290 SYDNEY SOUTH NSW 1232

or faxed to: 02 9995 5930

by not later than 15 March 2004

CAROLYN STRANGE, Director Contaminated Sites

Department of Environment and Conservation

Date: 13 February 2004

NOTE:

Remediation order may follow

If remediation of the site or part of the site is required, the EPA may issue a remediation order under s.23 of the Act.

Variation/Revocation

This declaration remains in force until it is otherwise varied or revoked. A declaration may only be revoked when the EPA does not have reasonable grounds to believe that land is contaminated in such as way as to present a significant risk of harm (s.44 of the Act).

Information recorded by the EPA

S.58 of the Contaminated Land Management Act 1997 requires the EPA to maintain a public record. A copy of this remediation declaration will be included in the public record.

Information recorded by councils

S.59 of the Act requires the EPA to give a copy of this declaration to the relevant local council. The council is then required to note on its planning certificate issued pursuant to s.149 (2) of the Environmental Planning and Assessment Act that the land is currently within a declaration area. The EPA is required to notify council as soon as practicable when the declaration is no longer in force and the notation on the s.149 (2) certificate is removed.

CONTAMINATED LAND MANAGEMENT ACT 1997

Environment Protection Authority

Declaration of remediation site

Section 21 of the Contaminated Land Management Act 1997

Declaration Number 21011

The Environment Protection Authority (the "EPA") declares the following land to be a remediation site under the Contaminated Land Management Act 1997 ("the Act"):

1. Land to which this declaration applies ("the site")

- Lot 21 in DP 546139 and Lot 127 in DP 257531, owned by Port Kembla Copper Pty Ltd, located between Military and Darcy Roads, Port Kembla; and
- Lot 22 in DP 546139, owned by Orica IC Assets Ltd, located on Darcy Road, Port Kembla.

2. Nature of the substances causing the contamination

Groundwater beneath the site is contaminated by metal ions including arsenic, cadmium, copper, lead, zinc, nickel, manganese as well as elevated concentrations of sulphate and low pH as a result of historical copper smelting activities.

3. Nature of harm that the substances may cause

The EPA has considered the matters in s.9 of the Act and found that:

- Groundwater, which is migrating towards Port Kembla Harbour, located approximately 500 metres from the site, is contaminated with elevated levels of metal and sulphate ions and has a low pH; and
- The contaminated groundwater has migrated off-site into adjacent industrial land.

A significant risk of harm exists as the contaminants can be toxic to aquatic life, which would be a particular concern if the contaminated groundwater were to reach the Harbour. Also, the contamination has degraded the quality of the groundwater and has the potential to affect future beneficial uses of the groundwater (e.g. industrial uses).

4. Work already undertaken

Extraction of deeper groundwater and above ground treatment commenced in June 1997. To date, more than 20,000m³ of groundwater has been extracted. Remediation works have also been carried out in an open area of land in the northern section of the site, known as the Fume Storage Area. The works, which were completed in August 2000, included the removal of industrial residues for treatment and disposal, as well as the installation of a shallow groundwater interception system and remediation of the land.

5. Further action under the Act

The making of this declaration does not prevent the carrying out of a voluntary remediation of the site and any person may submit a voluntary remediation proposal for the site to the EPA. If the proposal satisfies the requirements of section 26 of the Act, the EPA may agree not to issue a remediation order to the person or persons bringing the proposal.

6. Submissions invited

The EPA advises that the public may make written submissions to the EPA on:

- Whether the EPA should issue a remediation order in relation to the site or
- Any other matter concerning the site.

Submissions should be made in writing to:

Director Contaminated Sites Department of Environment and Conservation PO Box A290 SYDNEY SOUTH NSW 1232

or faxed to: 02 9995 5930

by not later than 15 March 2004.

CAROLYN STRANGE, Director Contaminated Sites Environment and Conservation

Department of Environment and Conservation

Date: 13 February 2004

NOTE:

Remediation order may follow

If remediation of the site or part of the site is required, the EPA may issue a remediation order under s.23 of the Act.

Variation/Revocation

This declaration remains in force until it is otherwise varied or revoked. A declaration may only be revoked when the EPA does not have reasonable grounds to believe that land is contaminated in such as way as to present a significant risk of harm (s.44 of the Act).

Information recorded by the EPA

S.58 of the Contaminated Land Management Act 1997 requires the EPA to maintain a public record. A copy of this remediation declaration will be included in the public record.

Information recorded by councils

S.59 of the Act requires the EPA to give a copy of this declaration to the relevant local council. The council is then required to note on its planning certificate issued pursuant to s.149 (2) of the Environmental Planning and Assessment Act that the land is currently an area covered by a declaration issued under the Act. The EPA is required to notify council as soon as practicable when the declaration is no longer in force and the notation on the s.149 (2) certificate is removed.

DISTRICT COURT OF NEW SOUTH WALES

Direction

PURSUANT to section 32 of the District Court Act 1973, I direct that the District Court shall sit in its civil jurisdiction at the place and time shown as follows:

Bathurst	10.00 a.m.	24th May 2004 (1 week) In lieu of 17th May 2004 (2 weeks)
Coffs Harbour	10.00 a.m.	10th May 2004 (1 week) In lieu of 3rd May 2004 (3 weeks)

Dubbo	10.00 a.m.	17th May 2004 (1 week) In lieu of 10th May (2 weeks)
Maitland at East Maitland	10.00 a.m.	10th May 2004 (1 week) In lieu of 3rd May 2004 (2 weeks)
Nowra	10.00 a.m.	17th May 2004 (1 week) In lieu of 10th May 2004 (2 weeks)
Orange	10.00 a.m.	27th April 2004 (1 week) In lieu of 27th April 2004 (2 weeks)
Queanbeyan	10.00 a.m.	27th April 2004 (1 week) In lieu of 27th April 2004 (2 weeks)
Tamworth	10.00 a.m.	3rd May 2004 (1 week) In lieu of 3rd May 2004 (2 weeks)
Taree	10.00 a.m.	27th April 2004 (1 week) In lieu of 27th April 2004 (2 weeks)
Wagga Wagga	10.00 a.m.	22nd March 2004 (2 weeks) In lieu of 22nd March 2004 (3 weeks)
Wagga Wagga	10.00 a.m.	24th May 2004 (2 weeks) In lieu of 17th May 2004 (3 weeks)
Wollongong	10.00 a.m.	27th April 2004 (2 weeks) In lieu of 27th April 2004 (4 weeks)
Dated this 6 day	of February 20	004.

Dated this 6 day of February 2004.

R. O. BLANCH, Chief Judge

DISTRICT COURT OF NEW SOUTH WALES

Direction

PURSUANT to section 173 of the District Court Act 1973, I direct that the District Court shall sit in its criminal jurisdiction at the place and time shown as follows:

Grafton 10:00am

10 May 2004 (1 week) In lieu of 10 May 2004 (2 weeks)

Dated this 6th day of February 2004.

R. O. BLANCH, Chief Judge

DISTRICT COURT OF NEW SOUTH WALES

Direction

PURSUANT to section 173 of the District Court Act 1973, I direct that the District Court shall sit in its criminal jurisdiction at the place and time shown as follows:

Coonamble 10:00am

9 February 2004 (1 week) In lieu of 9 February 2004

(2 weeks)

Dated this 16th day of February 2004.

R. O. BLANCH, Chief Judge

DISTRICT COURT OF NEW SOUTH WALES

Direction

PURSUANT to section 32 of the District Court Act 1973, I direct that the District Court shall sit in its civil jurisdiction at the place and time shown as follows:

Newcastle

10.00 a.m.

10th May 2004 (4 weeks) In lieu of 27th April 2004

(6 weeks)

Dated this 12th day of February 2004.

R. O. BLANCH, Chief Judge

FORESTRY COMMISSION

Sydney 20 February, 2004

ERRATUM

Land District of Bathurst; Evans Shire Council; Macquarie Forestry Region

IT is hereby notified for public information, that in the notice appearing in Government Gazette No 154 of 20 December 1974, dedicating Sunny Corner State Forest No 806, No 30 Extension the words "TOGETHER WITH the part of portion 184 in the parish of Yetholme, north of the westerly prolongation of the northern boundary of portion 49" should read "TOGETHER WITH the part of portion 184, parish of Yetholme, within the following boundaries: Commencing at a point on the northern boundary of portion 184 about 46.07 metres east of its northwestern corner and bounded thence by part of the northern boundary of that portion east about 371.6 metres, a line bearing 150 degrees, about 173.8 metres to the eastern boundary of portion 184 aforesaid, thence by part of that boundary of that portion south about 220.1 metres, and lines bearing successively 185 degrees 4 minutes, about 172.4 metres, 240 degrees, about 119.9 metres and 330 degrees, about 695 metres to the point of commencement, and also being the whole of the land in Conveyance No 940 Book 3074.

> CRAIG KNOWLES, M.P., Minister for Natural Resources

HEALTH ADMINISTRATION ACT 1982

Order declaring approved

Quality Assurance Committee

I, MORRIS IEMMA, Minister for Health, in pursuance of section 20E(1) of the Health Administration Act 1982 do, by this my Order, declare the Point of Care Clinical Systems Committee of the Central Sydney Area Health Service to be an approved Quality Assurance Committee for the purposes of Division 6B of that Act.

Dated this fourteenth day of February 2004.

MORRIS IEMMA, M.P., Minister for Health

HERITAGE ACT, 1977

Direction pursuant to section 34(1)(a) to list an item on the State Heritage Register Oaklands, Princes Highway Pambula

SHR No 1686

IN pursuance of Section 34(1)(a) of the Heritage Act, 1977, I, the Minister Assisting the Minister for Infrastructure and Planning (Planning Administration), having considered a recommendation of the Heritage Council of New South Wales, direct the Council to list the item of environmental heritage specified in Schedule "A" on the State Heritage Register. This listing shall apply to the curtilage or site of the item, being the land described in Schedule "B". The listing is subject to the Heritage Council approved exemptions described in Schedule "C".

DIANE BEAMER, Minister Assisting the Minister for Infrastructure and Planning (Planning Administration)

Sydney, 12th January, 2004.

SCHEDULE "A"

The item known as Oaklands, Princes Highway, Pambula, situated on the land described in Schedule "B".

SCHEDULE "B"

All those pieces or parcels of land known as Lots 381 and 382 DP 1027113 in Parish of Pambula, County of Auckland, shown edged heavy black on the plan catalogued HC 1943 in the office of the Heritage Council of New South Wales.

SCHEDULE "C"

"Activities associated with the ongoing use of the land for pastoral and agricultural purposes, excluding any new development that may materially affect the significance of the item."

HERITAGE ACT, 1977

Direction pursuant to section 34(1)(a) to list an item on the State Heritage Register
Australiana Pioneer Village

SHR No 1683

IN pursuance of Section 34(1)(a) of the Heritage Act, 1977, I, the Minister Assisting the Minister for Infrastructure and Planning (Planning Administration), having considered a recommendation of the Heritage Council of New South Wales, direct the Council to list the item of environmental heritage specified in Schedule "A" on the State Heritage Register. This listing shall apply to the curtilage or site of the item, being the land described in Schedule "B".

DIANE BEAMER, Minister Assisting the Minister for Infrastructure and Planning (Planning Administration)

Sydney, 3rd February 2004.

SCHEDULE "A"

The item known as Australiana Pioneer Village, situated on the land described in Schedule "B".

SCHEDULE "B"

All those pieces or parcels of land known as Lot 22 DP 709166 in Parish of Wilberforce, County of Cook shown edged heavy black on the plan catalogued HC 1936 in the office of the Heritage Council of New South Wales.

PESTICIDES ACT 1999

Notice under Section 48 (4)

NOTICE is hereby given, pursuant to Section 48(4) of the Pesticides Act 1999, that I have granted a Pilot (Pesticide Rating) Licence, particulars of which are stated in the Schedule.

ALAN RITCHIE, Manager Dangerous Goods Environment Protection Authority by delegation

SCHEDULE

Pilot (Pesticide Rating) Licence

Name and address of Licensee
Mr GEORGE NOLAN ORSMOND

Date of Granting of Licence

17 February 2004

HANGAR 1, AERODROME ROAD DALBY QLD 4405

RURAL FIRES ACT 1997

Variation

PURSUANT to Section 82 of the Rural Fires Act 1997 as amended, the Commissioner of the NSW Rural Fire Service, following consultation with the local stakeholders, declares the following Local Bush Fire Danger Period Variation:

Area of Variation:

Clarence Valley Zone incorporating Grafton Local Government Area Maclean Local Government Area Copmanhurst Local Government Area Pristine Waters Local Government Area

The Local Bush Fire Danger period has been revoked for the period 16 February 2004 until 31 March 2004.

During this period permits pursuant to Section 87 of the Rural Fires Act 1997 as amended, will not be required for the lighting of fire for the purposes of land clearance or fire breaks.

MARK CROSWELLER, AFSM
Assistant Commissioner
Executive Director Operations & Regional
Management
Delegate

RURAL FIRES ACT 1997

Revocation

PURSUANT to the provisions of section 99 of the Rural Fires Act, 1997, the Total Fire Ban enforced for the 17 February 2004 for:

South West Slopes Riverina Lower Western

have now been revoked as at 6.00 a.m. on 17th February 2004.

PHIL KOPERBERG, AO AFSM BEM, Commissioner

SAFER COMMUNITY COMPACT

Order

I, the Honourable Bob Debus Attorney General of the State of New South Wales, in pursuance of section 39 (1) of the *Children (Protection and Parental Responsibility) Act* 1997, do, by this my Order, approve the Canterbury Crime Prevention Plan as a Safer Community Compact for the purposes of Division 3 of Part 4 of that Act.

This Order takes effect on 14 February 2004 and remains in force until 13 February 2005.

Signed at Sydney, this 4th day of February 2004.

BOB DEBUS, Attorney General

SAFER COMMUNITY COMPACT

Order

I, the Honourable Bob Debus Attorney General of the State of New South Wales, in pursuance of section 39 (1) of the *Children (Protection and Parental Responsibility) Act 1997*, do, by this my Order, approve the Canterbury Youth Crime Prevention Plan as a Safer Community Compact for the purposes of Division 3 of Part 4 of that Act.

This Order takes effect on 14 February 2004 and remains in force until 13 February 2005.

Signed at Sydney, this 4th February day of 2004.

BOB DEBUS, Attorney General

SAFER COMMUNITY COMPACT

Order

I, the Honourable Bob Debus Attorney General of the State of New South Wales, in pursuance of section 39 (1) of the *Children (Protection and Parental Responsibility) Act* 1997, do, by this my Order, approve the Auburn Council Community Safety and Crime Prevention Plan as a Safer Community Compact for the purposes of Division 3 of Part 4 of that Act.

This Order takes effect on 20 February 2004 and remains in force until 19 February 2007.

Signed at Sydney, this 10th day of February 2004.

BOB DEBUS, Attorney General

PRACTICE NOTE No 127

Use of Technology in Civil Litigation

This Practice Note replaces Practice Note No 105 and will apply from 1 March 2004.

PURPOSE

- 1. The aim of this practice note is to
 - (a) encourage the use of information technology as a means of improving the efficiency of civil litigation in general;
 - (b) emphasise the court's power to require the use of technology in particular cases or circumstances:
 - (c) offer guidelines on the matters parties in civil actions ought to take into account in deciding how to make use of technology;
 - (d) offer examples and suggested standards to assist parties in agreeing upon the extent and manner in which they will use technology to exchange information.

ENCOURAGING THE USE OF TECHNOLOGY

- 2. All parties in civil proceedings are required at all stages of their litigation to consider the prospect of using technology for the purposes of information exchange and at trial itself. In preparing a case for trial the parties are specifically encouraged to
 - (a) use electronic data to create lists of their discoverable documents;
 - (b) give discovery by exchanging databases created in accordance with an agreed protocol;
 - (c) exchange electronic versions of documents such as pleadings and statements;
 - (d) arrange for inspection of discovered material, and other material to be inspected by way of images if appropriate; and
 - (e) consider the use of electronic data at trial in accordance with the Court's requirements.

Glossary of technical terms

For the purposes of a better understanding of this practice note, some definitions of technical terms appear in the annexed Glossary.

COURT MAY DIRECT PARTIES

- 3. The Court retains the power to direct parties to use information technology in appropriate cases. Parties shall comply with any directions issued by the Court in relation to the use of technology and shall comply with any requirements published by the Court in relation to issues concerning the use of technology, such as document formats.
- 4. It should be noted that whilst this practice note is advisory in nature the Court may mandate the use of the technology standards it describes in cases where the parties fail to agree on exchange and presentation mechanisms within a reasonable time frame.

ELECTRONIC EXCHANGE OF COURT DOCUMENTS

- 5. Where a party serves a pleading, affidavit, statement, list of documents or interrogatory on another party, the recipient may ask the first party to also provide a copy of it in an electronic format.
- 6. The Court expects parties to accede to reasonable requests for copies of court documents in an electronic format. Before providing copies the parties shall make all reasonable efforts to agree upon:
 - (a) the word processing or other format in which electronic versions will be provided;
 - (b) the methods by which electronic versions will be exchanged; and
 - (c) any other terms and conditions of electronic exchange.

Document formats

7. Where appropriate the parties may wish to agree upon the preparation of a document in a structured format, such as HTML, so that hypertext links can be made where appropriate. For example, if a document refers to a document ID, a hypertext link can be made to the relevant document image.

Content of court documents

8. A court document provided by a party in electronic format shall contain the same text as the paper copy. Where a court document contains an annexure, however, the text of the annexure will be expected to be contained within the electronic copy only where the annexure was created for the purposes of the litigation by or on behalf of that party or that party's solicitor.

Risk of computer viruses

Generally it will not be regarded as unreasonable for a party to provide documents in electronic format subject to a condition that it is the responsibility of the recipient to test it for viruses.

Providing electronic copies to the Court itself

10. The Court may direct a party to provide the Court with copies of court documents in an electronic format. A party who provides a document to the Court in electronic format shall provide appropriate written warnings about the need to test for viruses.

ELECTRONIC EXCHANGE OF DISCOVERY LISTS AND DOCUMENTS:

11. As a general rule the Court will expect the parties to consider preferring the use of technology to exchange information where they believe more than 500 documents between them will be discoverable. Decisions about the appropriate use of technology will be better informed if the parties have identified early in the proceedings the scope of discovery and the categories of documents likely to be discovered.

Agreeing by written protocol

- 12. Where the parties agree that discovery should be given by exchange of electronic data they should:
 - (a) endeavour to reach agreement early in the proceedings on the protocol to be used and the scope of that protocol; and
 - (b) seek either consent orders or directions from the Court, if agreement is not reached, concerning the terms of the protocol.

Directions by the Court

- 13. The Court may make orders that parties:
 - (a) meet to discuss how best to use information technology to exchange information about their discoverable documents;
 - (b) make written submissions on how best to use technology with respect to discovery and the management of information in the proceedings generally.
- 14. As a general rule, by the second directions hearing the Court will expect each party:
 - (a) to have investigated the number and categories of documents likely to be discoverable by that party, taking into account any limits on discovery that may be agreed between the parties or are the subject of a direction by the Court;
 - (b) to have attempted to agree with the other parties on whether and how to use technology to exchange lists of their discoverable documents; and
 - (c) to be able to make informed submissions about whether and how technology should be used to exchange lists of their discoverable documents.

Technology checklist

15. In developing a protocol on electronic exchange the parties shall consider the matters described in the annexed Technology Check List. The checklist is a guide only and parties should feel free to agree on appropriate changes to it. However, if the parties are unable to agree on a protocol then the default options indicated in the checklist will apply as a minimum standard.

Recommended fields

16. The fields and associated guidelines described in the annexed Recommend Fields are those which ought to be used for the purpose of electronic exchange and which, in the absence of agreement to the contrary by the parties, may be mandated by the Court in a given case.

Verification of electronic lists

17. Each party shall consider how lists of documents shall be verified where data about those documents is to be exchanged electronically.

Orders to dispense with verifications by affidavit

18. Existing rules of Court presuppose that a hard copy list of documents will be verified by affidavit. Where a party believes that it is appropriate to dispense with verification of a hard copy list, that party should ask the Court for an appropriate direction.

Verification by reference to method of service

19. As an alternative to verification of a hard copy list, the parties may wish to consider asking for a direction that the verifying affidavit identify the documents by reference to the medium by which the data was served and the date of service. For example, the affidavit may refer, in a hypothetical case, to: the documents described in the database contained on the compact disks served on the defendant under cover of letters date 21 January, 24 January and 29 March 2003.

Providing electronic lists of documents to the Court itself

20. The parties shall consider whether data relating to their discoverable documents should be provided to the Court in addition to any hard copy list.

USE OF TECHNOLOGY DURING A HEARING

21. Where parties have used databases or databases and associated documents or images to facilitate discovery and inspection, the parties should consider and make submissions about how best to use technology at the hearing. For example, the parties' discovery databases might form the basis of an index to the agreed bundle, or for the creation of a database of documents admitted into evidence and rulings on the admissibility of documents.

Equipment at hearing

- 22. More generally, the parties should consider:
 - (a) the equipment and services that they and the Court may require at the trial including appropriate hardware, software and additional infrastructure; and
 - (b) the arrangements that may need to be made between the parties, the Court and any third party service providers to ensure that appropriate equipment and services are available at the hearing.

12 February 2004 Chief Justice

This Practice Note is available on the Supreme Court's website: www.lawlink.nsw.gov.au/sc

Technology Check List

Parties are encouraged to use this checklist to identify technology issues that may arise during proceedings. The default or minimum court options may be mandated in a given case if the parties cannot agree.

(** = default or minimum standard)

Pre-Trial

Document Exchange of	Electronic Document Format	Document Exchange Via
Court Documents and Witness Statements	ASCII text file**	DX
Hard copy only	MS Word Version	Courier
Electronic Copy only	WordPerfect version	Australia Post
Hard copy and electronic copy**	XML	Floppy Disk**
	RTF	Electronic mail
	HTML	CD Rom
	Other	Internet

Discovery

Exchange of Document Lists	Electronic Document List Format	Document Exchange Via
Hard copy only	Delimited ASCII text file**	Courier
Electronic Copy only	Word processing format	Australia Post
Hard copy and electronic copy**	Excel spreadsheet	Floppy Disk**
СОРУ	XML	Electronic mail
	Other	CD Rom
		Internet

Example Database Formats

MS Access

Lotus Notes

Filemaker Pro

MS SQL

Sybase

Excel Spreadsheet**

Oracle

Other

Document Inspection Format Hard copy only	Electronic Image Formats	Special Considerations
Electronic/image of hard copy	TIFF – Multi	Redacting (masking)
Hard copy and electronic/image	TIFF – Single**	Confidentiality
copy**	PDF	Other
Non-paper record for example,	GIF	
video/audio tape, database, microfiche, etc	Other	
Other Medium		

Trial

Bundle/Court Book Indexes Hard copy only Electronic/image of hard copy Experiments of the property of the p	tronic Document Index nat elimited ASCII text file** ford processing format accel spreadsheet ther	DX Courier Australia Post Floppy Disk** Electronic mail CD Rom Internet/Intranet
--	--	--

(a) Image Resolution

Images may be scanned in at around 200 dpi. Any greater file size may be unworkable.

(b) Filename Structure

Images may be named identically to the relevant Document ID or according to the agreed folder structure. If images are named in accordance with the naming convention of the full document ID then the dots within the Document ID may be omitted (other than the dot preceding the file extension).

(c) Special Considerations

Consideration should be given to

- whether there are any special requirements, such as redacting (masking).
- the implications of using technology in respect of information that may be subject to confidentiality orders or undertakings.

(d) Recommended fields and default fields**

The Court encourages the use of the field definitions in the attachment – **Recommended Fields**. Among the Recommended Fields the following are the default fields, i.e. those which the parties will be expected to use as a minimum standard unless otherwise agreed or ordered:

- Document ID
- Date
- Document type
- Author/ Author organisation
- Addressee/ Addressee organisation
- Title.

* * *

Recommended Fields

Fields that are identified as default fields are those that ought to be used as a minimum standard and which, in the absence of agreement to the contrary, may be mandated by Court order in a given case.

Field	Data type and length	Notes
Document id (Default field 1)		Each document should be uniquely identified. The field may be broken into different components such as First Page and Last Page providing the parties agree. The field or fields might comprise a four-part number in form AAA.NNN.NNN.NNNN where "AAA" represents alphabetic shorthand for the party name. The other three sets of numbers could be used to suit the convenience of the parties. It may be useful if the first set is used to refer to an archive box number, the second to the number of the folder within the box, and the third to the page number. Rules for the numbering hierarchy can be agreed prior to discovery and the above is to be used as a guide not the definitive form.
		The parties should consider whether each page should be individually numbered or agree on some other satisfactory arrangement. If agreement is not reached then the parties should seek the Court's direction.
		If the parties agree not to number each page, consideration should be given to an additional field recording the number of pages in each document.
		Attachments to documents can be separately listed and numbered. Attachments can be numbered sequentially following the host document. For example, a host document may be numbered XXX.001.001.0001 and its attachments would be numbered as XXX.001.001.0002, XXX.001.001.0003 and XXX.001.001.0004.
		If imaging is to be used the parties can agree to any additional information about document identification.
		It is recommended that the document id match the image file name i.e. where the document id is AAA.NNN.NNN.NNNN then the image file name should be AAA.NNN.NNN.NNNN.tiff
Attachments	Number, Length - depending on	Contains first and last pages of each document physically attached to a discovered document. Does not include documents that are only referred to in a discovered document. Each attachment should be listed separately, with its own discovery number and details. Multiple entries to be separated by commas.
Host Document Number	Text and Number, Length depending on the document id. structure	Contains First Page and - if agreed - Last Page of the host document to which an attachment is attached. Should never be multiple entries in this field, as each attachment should only ever have one host document.
Document Group	Text, 3	HWA Host with attachment HNA Host no attachment ATT Attachment
		This field may be required if parties agree to swap image files.

Date	Date, 11	Date can be inserted as:
(Default field	Bato, 11	DD/MMM/YYYY for example 05/Sep/1996
2)		DD = Day
		MMM = Month
		YYYY = Year
		<u>Undated documents:</u> = Documents with no discernible date should be coded to a standard agreed between the parties which the parties will recognise as "undated." For example, the date field may be left blank. (Where this option is selected the parties may choose to enter the word "undated" in an additional text field.) Alternatively, an agreed date format such as 01/Jan/1801 should be used. It is important to note that databases that use a Date Type format may not accept text such as 'Undated' or dates that include '00' in the field.
		If there is no way of ascertaining the date of the document*
		Documents with only the month and year (e.g. August 1997) can be coded with the first day of the month, the month and the year (e.g. 01/Aug/1997) and a 'Yes' an entry should be made in the next field - "Estimated Date". field.
		Documents with the day and month but no year are considered undated For example a document dated 04/Apr will should be coded as "undated." as the year cannot be identified.
		Documents with just the year (e.g. 1997) should be coded with the first day of January (e.g. 01/Jan/1997) and a 'Yes' entry should be made in the 'Estimated Date' field.
		*If there is no way of ascertaining the date of the document, then the parties may agree upon what naming convention to use, for example, "Undated", or 00/00/0000, however, it should be noted that some database formats may not recognise these codes.
Document type	Text, 254	This field is completed using commonly received document types e.g. letter, memo, deed.
(Default field 3)		Parties should endeavour to create a list of agreed document types prior to discovery.
,		If the document has been faxed, this field should include "facsimile".
		If a group of documents is being discovered as a bundle, this field should be completed as "Bundle of document type".
Privilege	Text, 6	This identifies whether a claim of privilege is made over the document. The permissible entries in this field are "YES", "NO" and "PART". If this field is completed with "YES" or "PART", the basis of privilege field must also be completed.
Basis of Privilege	Text, 50 (or combination of text and numbers)	Identifies basis of privilege claim. Parties should agree how they will identify privilege claims. One possibility is to set out here the basis of the claim that the document is privileged eg, the section or sections of the Evidence Act.
Status	Text, 10	"Copy" or 'Original' or "Fax". "Fax" should be used for a document that is either the original facsimile document (i.e. the document sent by the sender) or an original facsimile copy produced by the recipient's facsimile machine.

	Text, 254 or	Person or persons who wrote the document. To be completed using information on the face of the document. Last name First initial only eg. "Smith B". If more than one author enter as "Brown J; Jones J," etc. If more than one addressee for one company, enter as "Brown J; Jones J;" etc.
		Other ways of addressing multiple values can be agreed between the parties.
Author Organisation (Default field 4)	Text, 254 or as appropriate	Organisation from which the document emanated. To be completed from information on the face of the document. Multiple entries to be separated by commas. Parties should agree on standard spellings or abbreviations for organisations.
,		Other ways of addressing multiple values can be agreed between the parties.
Addressee (Default field 5)		Person or persons to whom the document is addressed. Includes persons to whom copies are circulated. To be completed from information on the face of the document. Last name First initial only eg. "Smith B". Multiple entries to be separated by commas.
		Other ways of addressing multiple values can be agreed between the parties.
	Text, 254 or as appropriate	Organisation receiving the document. To be completed from information on the face of the document. Multiple entries to be separated by commas.
		Parties should agree on standard spellings or abbreviations for organisations.
		Other ways of addressing multiple values can be agreed between the parties.
Parties		Identifies parties to an agreement or other legal document (not correspondence). Multiple entries to be comma delimited.
Title (Default field 6)	Text, 254 or as appropriate	Title of a document such as "Report on Technology".
Source		Parties may find this field useful to identify documents that have been obtained from someone other than the party giving discovery, e.g. documents obtained on subpoena or through some other compulsory process of obtaining access to documents.
		This field would identify the party from whom such documents were obtained.
Non-paper record	Text, 3	This field should be used to identify information recorded using media other than paper, where the relevant information has not been printed out and discovered in hard copy form, e.g. video and audio tapes, floppy disks and magnetic computer tapes. Permissible entries are "YES" and "NO".

Glossary

ASCII (American Standard Code for Information Interchange)

ASCII is the most common format for text files in computers and on the Internet. In an ASCII file, each alphabetic, numeric, or special character is represented with a 7-bit binary number

Database

A database is a collection of data that is organised so that its contents can easily be accessed, managed and updated

Delimiter

A delimiter is a character that identifies the beginning or the end of a character string (a contiguous sequence of characters).

Electronic Data

In computing, electronic data is information that has been translated into a form that is more convenient to move or process.

Field

A Field represents a column of data within a database. Each record (row) can be made up of a number of pieces of information and, therefore, consists of a number of fields. These fields may be displayed as a box to enter or display data (in a form or report).

GIF (Graphics Interchange Format)

A GIF is one of the two most common file formats for graphic images on the World Wide Web. The other is JPEG.

HTML (Hypertext Markup Language)

HTML is the set of "markup" symbols or codes inserted in a file intended for display on a World Wide Web browser.

Image

An image is a picture that has been created or copied and stored in electronic form, an electronic photocopy.

Medium

A medium is a third-party or element through which a message is communicated.

PDF (Portable Document Format)

PDF is a file format that has captured all the elements of a printed document. PDF is also an abbreviation for the Netware Printer Definition File but is not used in this document in this way.

RTF (Rich Text Format)

RTF is a file format that allows exchange of text files between different word processors in different operating systems.

SQL (Structured Query Language)

SQL is a standard interactive and programming language for getting information from and updating a database.

TIF or TIFF (Tagged Imaged File Format)

TIFF is a common format for exchanging raster (bitmapped) images between application programs, including those used for scanning images.

Virus

A virus is a piece of programming code inserted into other programming to cause some unexpected and, for the victim, usually undesirable event. Viruses can be transmitted by downloading programs from infected sites (including internet sites) or they may be present on a diskette received from an infected system.

* * *

TENDERS

Department of CommerceSUPPLIES AND SERVICES FOR THE PUBLIC SERVICE

Information in relation to the Department of Commerce proposed, current and awarded tenders is available on:

http://www.tenders.nsw.gov.au

PRIVATE ADVERTISEMENTS

COUNCIL NOTICES

BLACKTOWN CITY COUNCIL

Roads Act 1993, Sections 39 and 40

Closure and Transfer of Temporary Road

THE Council hereby declares pursuant to sections 39 and 40 of the Roads Act 1993, that the temporary road comprised in the lots described in the Schedule hereunder are closed and are to be transferred to A V Jennings Limited and the Department of Education and Training. GENERAL MANAGER, Blacktown City Council, 62 Flushcombe Road (PO Box 63), Blacktown, NSW 2148.

Schedule

Lot 2 in DP 883015 and Lot 111 in DP 883014, situated between Meurants Lane and Hungerford Drive, Glenwood. [0101]

CULCAIRN SHIRE COUNCIL

Roads Act 1993, Section 162.1

Naming of a Public Road

NOTICE is hereby given that in accordance with section 162.1 of the Roads Act 1993, as amended, Council has named the road shown hereunder

Description

Name

The unnamed court in the Macbean/Hamilton Streets. Culcairn Subdivision.

Lions Place.

No objections to the proposed renaming were received within the prescribed period of time. STEVEN PINNUCK, General Manager, Culcairn Shire Council, PO Box 94, Culcairn, NSW 2660. [0117]

GUNDAGAI SHIRE COUNCIL

Roads Act 1993

Naming of Road

GUNDAGAI Shire Council in pursuance of section 162 of the abovementioned Act and the Roads (General) Regulation 2000, has resolved to name the road as shown hereunder:

Description

Name

Neds Gully Lane.

The road that goes in a south westerly direction from Punch Street at Lot 124, DP 751421, Town of Gundagai, Parish of North Gundagai to the southern boundary of Lot 333, DP 751421.

The road that goes in a northerly direction from the Hume Highway at Coolac, proceeding through Muttama towards Cootamundra to the Gundagai and Cootamundra Shire boundaries.

Muttama Road.

Authorised by resolution of Council on 10 February 2004. G. A. J. TICKNER, General Manager, Gundagai Shire Council, Sheridan Street (PO Box 34), Gundagai, NSW 2722. [0096]

HASTINGS COUNCIL

Roads Act 1993

NOTICE is given that pursuant to section 10 of the Roads Act 1993, the land described in the Schedule below is hereby dedicated as public road. B. SMITH, General Manager, Hastings Council, corner Lord and Burrawan Streets, Port Macquarie, NSW 2444.

Schedule

Lot 1 in Deposited Plan 1055463 being part of Pacific Drive north of Home Street in Port Macquarie. [0104]

HASTINGS COUNCIL

Roads Act 1993

Land Acquisition (Just Terms Compensation) Act 1991

HASTINGS COUNCIL declares, with the approval of Her Excellency the Governor, that the land described in the Schedule below, excluding any mines or deposits of minerals in the land, is acquired by compulsory process in accordance with the provisions of the Land Acquisition (Just Terms Compensation) Act 1991, for the purposes of the Roads Act 1993. Dated at Port Macquarie this 16th day of February 2004. B. SMITH, General Manager, Hastings Council, corner Lord and Burrawan Streets, Port Macquarie, NSW 2444.

Schedule

Lot 1 in Deposited Plan 1055463 being part of Pacific Drive north of Home Street in Port Macquarie. [0105]

LIVERPOOL CITY COUNCIL

Roads Act 1993, Section 39

NOTICE is hereby given that The Council of the City of Liverpool closes the temporary road being the land described in the Schedule below under section 39 of the Roads Act 1993. GENERAL MANAGER, The Council of the City of Liverpool, Locked Bag 7064, Liverpool BC, NSW 1871.

Schedule

All that piece or parcel of land known as Lot 116 in DP 1025928 in The Council of the City of Liverpool, Parish of St Luke, County of Cumberland, and as described in Folio Identifier 116/1025928. [0097]

NEWCASTLE CITY COUNCIL

Roads Act 1993, Section 162

Roads (General) Regulation 2000, Part 2, Division 2

Renaming of Public Road

NEWCASTLE CITY COUNCIL gives notice that the following public road is hereby renamed.

Previous Name

New Name

Hannell Street at Newcastle West between Hunter Street and the Great Northern Railway. Bellevue Street.

Authorised by resolution of Council on 11 February 2003. GENERAL MANAGER, Newcastle City Council, PO Box 489, Newcastle, NSW 2300. [0107]

OBERON COUNCIL

Roads Act 1993, Section 10

Dedication of Land as Public Road

NOTICE is hereby given that The Oberon Council dedicates the land described in the Schedule hereunder as public road under the Roads Act 1993. BRUCE FITZPATRICK, General Manager, The Oberon Council, 137-139 Oberon Street (PO Box 84), Oberon, NSW 2787.

Schedule

Lot 1, 2, and 3 in DP 1036603.

[0103]

SHOALHAVEN CITY COUNCIL

Roads Act 1993, Section 10

Dedication of Land as Public Road

NOTICE is hereby given that the Council of the City of Shoalhaven at its meeting of 26 March 2002, Minute No. 02.312, resolved to dedicate as Council Public Road, the Council land described in the below Schedule. That land was reclassified from "Community" to "Operational" land on 11 July 2003 in the *New South Wales Government Gazette* No. 111 and is hereby dedicated as Council Public Road pursuant to section 10 of the Roads Act 1993. R. D. PIGG, General Manager, Shoalhaven City Council, Bridge Road (PO Box 42), Nowra, NSW 2541. File: SF 7936.

Schedule

Lot 11, DP 866737, Parish of Cambewarra, County of Camden. [0118]

SUTHERLAND SHIRE COUNCIL

Roads Act 1993

Roads (General) Regulation 1994

Naming of Road - Talara Lane, Gymea

NOTICE is hereby given that Sutherland Shire Council, has pursuant to Division 2 of the Roads (General) Regulation, notified the proponents by way of advertisement and written correspondence, for a period not less than one (1) month, of the intention to name an unnamed lane that runs between Talara Road and Milburn Road, Gymea to Talara Lane, Gymea. Having received no objection after giving

due consideration to all submissions, Council has resolved to proceed with the road naming effective from Friday, 20 February 2004. J. W. RAYNER, General Manager, Sutherland Shire Council, PO Box 17, Sutherland, NSW 2232.

TWEED SHIRE COUNCIL

Proposed Naming of Road in Subdivisions

IN pursuance of section 162(1) of the Roads Act 1993, as amended, Council proposes to name the road/s dedicated in a plan of subdivision of Lot B in DP 411041 at Banora Point in the Shire of Tweed as shown below:

Buncrana Terrace, Mourne Terrace and Mayo Place.

A period of fourteen days from the date of this notice is allowed for any person to lodge a written objection to the proposed naming. Any objections should state clearly the reasons for such objections. GENERAL MANAGER, Tweed Shire Council, PO Box 816, Murwillumbah, NSW 2484.

ESTATE NOTICES

NOTICE of intended distribution of estate.—Any person having any claim upon the estate of EILEEN ROSE BURGIN, late of Newtown, in the State of New South Wales, who died on 10 August 2003, must send particulars of his/her claim to the executor, John Francis Newnham, c.o. Newnhams, Solicitors, 122 Castlereagh Street, Sydney, NSW 2000, within one (1) calendar month from publication of this notice. After that time the executor may distribute the assets of the estate having regard only to the claims of which at the time of distribution he has notice. Probate was granted in New South Wales on 5 February 2004. NEWNHAMS, Solicitors, 7th Floor, Highmount House, 122 Castlereagh Street, Sydney, NSW 2000 (DX665, Sydney), tel.: (02) 9264 7788. Reference: BLM:MLH4993. [0098]

NOTICE of intended distribution of estate.—Any person having any claim upon the estate of ELVY BURGESS (also known as Elvera Elizabeth Burgess), late of Carlton, in the State of New South Wales, who died on 22 September 2003, must send particulars of his claim to the executor, Anthony J. E. Gould, c.o. Anthony J. E. Gould, Solicitor, 3 Manning Road, Hunters Hill, NSW 2110, within one (1) calendar month from publication of this notice. After that time the executor may distribute the assets of the estate having regard only to the claims of which at the time of distribution he has notice. Probate was granted in New South Wales on 20 January 2004. ANTHONY J. E. GOULD, Solicitor, 3 Manning Road, Hunters Hill, NSW 2110, tel.: (02) 9817 5681.

NOTICE of intended distribution of estate.—Any person having any claim upon the estate of JOSEPH ZAMMIT (also known as Joe), late of 4 Colac Place, Marayong, in the State of New South Wales, market gardener, who died on 10 December 2003, must send particulars of his/her claim to the executrix, Mary Rose Zammit, c.o. Low Doherty & Stratford, Solicitors, 9 Campbell Street, Blacktown, NSW 2148, within one (1) calendar month

from publication of this notice. After that time the assets of the estate may be conveyed and distributed having regard only to the claims of which at the time of distribution the executrix has notice. Probate was granted in New South Wales on 4 February 2004. LOW DOHERTY & STRATFORD, Solicitors, 9 Campbell Street (PO Box 147), Blacktown, NSW 2148 (DX8109, Blacktown), tel.: (02) 9622 4644. Reference: GPD:SC.

NOTICE of intended distribution of estate.—Any person having any claim upon the estate of EVELYN PIGOT, late of Marrickville, in the State of New South Wales, widow, who died on 22 August 2003, must send particulars of their claim to the executor, Timothy Fulton Edwards, c.o. Truman Hoyle, Lawyers, Level 18, 68 Pitt Street, Sydney, NSW 2000, within one (1) calendar month from publication of this notice. After that time the assets of the estate and the property may be conveyed and distributed having regard only to the claims of which at the time of conveyance or distribution the executors have notice. Probate was granted in New South Wales on 2 February 2004. TRUMAN HOYLE, Lawyers, Level 18, 68 Pitt Street, Sydney, NSW 2000 (DX263, Sydney), tel.: (02) 9232 5588. Reference: TFE(SR)3353. [0109]

NOTICE of intended distribution of estate.—Any person having any claim upon the estate of PHYLLIS NEWMAN, late of Dulwich Hill, in the State of New South Wales, retired, who died on 25 August 2003, must send particulars of their claim to the executor, David Leslie Scutts, c.o. Truman Hoyle, Lawyers, Level 18, 68 Pitt Street, Sydney, NSW 2000, within one (1) calendar month from publication of this notice. After that time the assets of the estate and the property may be conveyed and distributed having regard only to the claims of which at the time of conveyance or distribution the executors have notice. Probate was granted in New South Wales on 16 January 2004. TRUMAN HOYLE, Lawyers, Level 18, 68 Pitt Street, Sydney, NSW 2000 (DX263, Sydney), tel.: (02) 9232 5588. Reference: DLS(SR)3360.

NOTICE of intended distribution of estate.—Any person having any claim upon the estate of ELSIE DOREEN GALE (also known as Doreen Elsie Gale), late of Unit 7/34 Brittain Crescent, Hillsdale, in the State of New South Wales, who died on 28 November 2003, must send particulars of their claim to the executor, John Seymour Gale, c.o. Simpson & Co., Solicitors, 103A Anzac Parade, Kensington, NSW 2033, within one (1) calendar month from publication of this notice. After that time the assets of the estate and the property may be conveyed and distributed having regard only to the claims of which at the time of conveyance and distribution the executor has notice. Probate was granted in New South Wales on 29 January 2004. SIMPSON & CO., Solicitors, 103A Anzac Parade, Kensington, NSW 2033 (PO Box 340, Kensington 1465), tel.: (02) 9662 4381. Reference: IS:LB. [0113]

NOTICE of intended distribution of estate.—Any person having any claim upon the estate of ROSE STELLA JONES, late of Kilvinton Village, 284 Castle Hill Road, Castle Hill, in the State of New South Wales, company director, who died on 16 August 2003, must send

particulars of his/her claim to the executors, John Charles Jones, Stephen Robert Jones and Alan William Jones, c.o. Low Doherty & Stratford, Solicitors, 9 Campbell Street, Blacktown, NSW 2148, within one (1) calendar month from publication of this notice. After that time the assets of the estate may be conveyed and distributed having regard only to the claims of which at the time of distribution the executors have notice. Probate was granted in New South Wales on 5 February 2004. LOW DOHERTY & STRATFORD, Solicitors, 9 Campbell Street (PO Box 147), Blacktown, NSW 2148 (DX8109, Blacktown), tel.: (02) 9622 4644. Reference: GPD:SC.

NOTICE of intended distribution of estate.—Any person having any claim upon the estate of LESLIE RONALD JOFFRE CAVE, late of Dulwich Hill, in the State of New South Wales, retired, who died on 5 December 2003, must send particulars of their claim to the executor, David Leslie Scutts, c.o. Truman Hoyle, Lawyers, Level 18, 68 Pitt Street, Sydney, NSW 2000, within one (1) calendar month from publication of this notice. After that time the assets of the estate and the property may be conveyed and distributed having regard only to the claims of which at the time of conveyance or distribution the executors have notice. Probate was granted in New South Wales on 3 February 2004. TRUMAN HOYLE, Lawyers, Level 18, 68 Pitt Street, Sydney, NSW 2000 (DX263, Sydney), tel.: (02) 9232 5588. Reference: DLS(SR)3585.

COMPANY NOTICES

NOTICE voluntary winding up.—LOSURDO HOLDINGS PTY LIMITED, ACN 000 935 839.—Notice is hereby given pursuant to the Corporations Law that at a meeting of members of the abovenamed company, held on 9 January 2004, the following special and ordinary resolutions respectively were passed: "That the company be wound up voluntarily" and "that Anthony Peter Lo Surdo be appointed Liquidator of the Company". Dated this 29th day of January 2004. ANTHONY PETER LO SURDO, Liquidator, c.o. Lo Surdo Braithwaite & Co Pty Ltd, Certified Practising Accountants, 87-89 Lyons Road, Drummoyne, NSW 2047. Tel.: (02) 9819 7799. [0106]

NOTICE of members' voluntary liquidation.—GREAT HORIZON PTY. LIMITED, ACN 083 772 169.—Notice is hereby given that at an extraordinary general meeting of members of the abovenamed company held on 3 February 2004, it was resolved to wind up the company as a members' voluntary liquidation and that Bun Kiem Lee be appointed to act as liquidator. BUN KIEM LEE, Liquidator, c.o. Mitchell & Partners, Chartered Accountants, Suite 1, Level 2, 1 York Street, Sydney, NSW 2000, tel.: (02) 9251 3838. Reference: kl:mw.

NOTICE of final meeting.—GALVANO PLASTICS PTY LIMITED, ACN 000 201 990 (in voluntary liquidation).—A general meeting of the company being the final meeting will be held at the offices of Stewart Brown & Co., Level 4, 495 Victoria Avenue, Chatswood, NSW 2067, on 26 March 2004, at 10:00 a.m., for presentation of the final accounts of the company. E. G. BUTLER, Liquidator, c.o. Stewart Brown & Co., Chartered Accountants, Level 4, 495 Victoria Avenue, Chatswood, NSW 2067 (PO Box 5515, Chatswood West 1515), tel.: (02) 9412 3033.

NOTICE of general meeting of members.—NAVGRAND PTY LIMITED, ACN 003 738 234 (in liquidation).—Notice is hereby given in pursuance of subsection 509(3) and (4) of the Corporations Law that a general meeting of the members of the abovenamed company will be held on 19 March 2004, at 10:00 a.m., at the office of Crosbie Warren Sinclair, cnr Pacific Highway and Warabrook Boulevarde, Warabrook, NSW 2304, for the purpose of having an account laid before them showing the manner in which the winding up has been conducted and the property of the company disposed of and hearing any explanation that may be given by the liquidator. RICHARD JAMES SOUTH, Liquidator, c.o. Crosbie Warren Sinclair, Accountants, Box 29, Hunter Region Mail Centre, NSW 2310, tel.: (02) 4923 4000.

OTHER NOTICES

NOTICE of dissolution of partnership.—MEREWETHER VETERINARY HOSPITAL.—Notice is hereby given that the partnership previously subsisting between Graeme Kimble Brown and Ross Gordon Beatty carrying on business as Merewether Veterinary Hospital was dissolved on 3 December 2003 and Graeme Kimble Brown continues in practice from the premises at 190-192 Glebe Road, Merewether, under the name of Merewether Veterinary Hospital. LOCKHART QUINN & CO., Solicitors, 5 Library Lane (PO Box 373), Charlestown, NSW 2290 (DX12611, Charlestown), tel.: (02) 4942 3222. Reference: JPQ:KM:03 417.

ERRATUM

THE following notice replaces in full the notice that was published in *Government Gazette* No. 35 on 13 February 2004, Folio 697.

ENERGYAUSTRALIA

Electricity Supply Act 1995

Land Acquisition (Just Terms Compensation) Act 1991

Notice of Compulsory Acquisition of Land Nulkaba

ENERGYAUSTRALIA declares, with the approval of Her Excellency the Governor and the Executive Council, that the land described in Schedule 1 of this notice is acquired by compulsory process in accordance with the provisions of the Land Acquisition (Just Terms Compensation) Act 1991, for the purposes of the Electricity Supply Act 1995.

Dated at Sydney this 4th day of February 2004.

SIGNED, SEALED and DELIVERED for and on behalf of Energy Australia by GRANT KENNETH GREENE-SMITH its duly constituted Attorney pursuant to Power of Attorney registered Book 4368 No. 61 who declares that he holds the position set out beneath his signature

GRANT KENNETH GREENE-SMITH, Manager – Property Portfolio.

WARWICK WEEKLEY, Witness.

Schedule 1

All that piece or parcel of land at Nulkaba in the Local Government Area of Cessnock, Parish of Pokolbin, County Northumberland and State of New South Wales being Lot 101 shown in Deposited Plan number 803192. [0089]

Authorised to be printed R. J. MILLIGAN, Government Printer.

ISSN 0155-6320