

OF THE STATE OF NEW SOUTH WALES

Number 139 Friday, 11 November 2005

Published under authority by Government Advertising and Information

LEGISLATION

Proclamations



New South Wales

Proclamation

under the

Police Act 1990

MARIE BASHIR, Governor

I, Professor Marie Bashir AC, Governor of the State of New South Wales, with the advice of the Executive Council, and in pursuance of section 34 of the *Police Act 1990*, do, by this my Proclamation, amend Schedule 2 to that Act by omitting the matter "Deputy Commissioner (2 positions)" and by inserting instead the matter "Deputy Commissioner (3 positions)".

Signed and sealed at Sydney, this 2nd day of November 2005.

By Her Excellency's Command,

L.S.

CARL SCULLY, M.P., Minister for Police

GOD SAVE THE QUEEN!

s05-485-09.p03 Page 1

Rules



Uniform Civil Procedure Rules (Amendment No 4) 2005

under the

Civil Procedure Act 2005

The Uniform Rules Committee made the following rules of court under the *Civil Procedure Act 2005* on 7 November 2005.

Jennifer Atkinson Secretary of the Committee

s05-529-18.p01 Page 1

Rule 1 Uniform Civil Procedure Rules (Amendment No 4) 2005

Uniform Civil Procedure Rules (Amendment No 4) 2005

under the

Civil Procedure Act 2005

1 Name of Rules

These Rules are the *Uniform Civil Procedure Rules* (Amendment No 4) 2005.

2 Amendment of Uniform Civil Procedure Rules 2005

The *Uniform Civil Procedure Rules 2005* are amended as set out in Schedule 1.

Page 2

Uniform Civil Procedure Rules (Amendment No 4) 2005

Amendments Schedule 1

Schedule 1 Amendments

(Rule 2)

[1] Rule 4.2 Documents to be filed to contain certain information

Insert "address and the party's" after "the party's" in rule 4.2 (1) (g).

[2] Rule 4.2 (1) (h)

Omit "for service".

[3] Rule 4.3 Paper and writing

Insert ", and a top margin of 30 millimetres," after "25 millimetres" in rule 4.3 (2) (c).

[4] Rule 12.1 Discontinuance of proceedings

Omit rule 12.1 (1). Insert instead:

- (1) The plaintiff in any proceedings may, by filing a notice of discontinuance, discontinue the proceedings, either as to all claims for relief or as to the whole or any part of a claim for relief:
 - (a) with the consent of each other active party in the proceedings, or
 - (b) with the leave of the court.
- [5] Rule 12.1 (2) (b)

Insert "except where it is filed with the leave of the court," before "must".

[6] Rule 12.2 Discontinuance of claim by leave

Omit the rule.

[7] Rule 29.7

Omit the rule. Insert instead:

- **29.7** Procedure to be followed if party is absent (cf SCR Part 5, rule 9, Part 13, rule 5A, Part 34, rule 5; DCR Part 26, rule 5A; LCR Part 21, rule 2)
 - (1) This rule applies when a trial is called on.
 - (2) If any party is absent, the court:
 - (a) may proceed with the trial generally or so far as concerns any claim for relief in the proceedings, or
 - (b) may adjourn the trial.

Uniform Civil Procedure Rules (Amendment No 4) 2005

Schedule 1 Amendments

- (3) If, in relation to a liquidated claim, the plaintiff appears, but a defendant does not appear, the court may, without proceeding to trial, give judgment against that defendant on evidence of:
 - (a) the amount then due to the plaintiff in respect of the cause of action for which the proceedings were commenced, and
 - (b) any payments made or credits accrued since the commencement of the proceedings in reduction of the amount of the plaintiff's claim or costs.
- (4) If, in relation to any proceedings, the defendant appears, but the plaintiff does not appear, the court may dismiss the proceedings.
- (5) Subrules (3) and (4) do not limit the court's powers under subrule (2).

[8] Rule 31.2 Evidence of witnesses at other hearings

Omit "at an interlocutory hearing". Insert instead "at any hearing".

[9] Rule 36.11 Entry of judgments and orders

Insert after rule 36.11 (2):

- (2A) If the court directs that a judgment or order be entered forthwith, the judgment or order is taken to be entered:
 - (a) when a document embodying the judgment or order is signed and sealed by a registrar, or
 - (b) when the judgment or order is recorded as referred to in subrule (2),

whichever first occurs.

[10] Rule 42.13A

Insert after rule 42.13:

42.13A Where offer accepted

- (1) This rule applies if the offer concerned:
 - (a) is made by the plaintiff and accepted by the defendant, or
 - (b) is made by the defendant and accepted by the plaintiff.
- (2) Unless the court orders otherwise, the plaintiff is entitled to an order against the defendant for the plaintiff's costs in respect of the claim, assessed on the ordinary basis up to the time when the offer was made.

Uniform Civil Procedure Rules (Amendment No 4) 2005

Amendments Schedule 1

[11] Rule 42.19 Proceedings discontinued

Omit rule 42.19 (1). Insert instead:

(1) This rule applies to proceedings that are discontinued by the plaintiff, as referred to in rule 12.1.

[12] Rule 42.19 (2)

Omit "the claim".

Insert instead "each claim in respect of which the proceedings have been discontinued".

OFFICIAL NOTICES

Appointments

BOARD OF VOCATIONAL EDUCATION AND TRAINING ACT 1994

Notification of Appointments to the Board

I, CARMEL MARY TEBBUTT, Minister for Education and Training, pursuant to Cabinet approval and Part 2 of Board of Vocational Education and Training Act 1994, appoint the following people:

Mr Bert Evans AO

Dr Paolo Totaro AM

Mrs Kay Sharp AM

Mr Kevin Power

Ms Leslie Loble

Mr Bill Wooldridge

Ms Linda Simon

as Members of the Board of Vocational Education and Training for a period of three years ending on 31 December 2008.

CARMEL MARY TEBBUTT, M.P., Minister for Education and Training

UNIVERSITY OF NEW ENGLAND ACT 1993

Notification of Appointment to the Council

I, CARMEL TEBBUTT, M.P., Minister for Education and Training, in pursuance of section 9(1)(b) of the University of New England Act 1993, appoint the following person as member of the Council of the University of New England:

Richard TORBAY, M.P., for a term of office expiring on 16 August 2006.

CARMEL TEBBUTT, M.P., Minister for Education and Training

RURAL FIRES ACT 1997

Appointment of Member

Bush Fire Coordinating Committee and

NSW Rural Fire Service Advisory Council

I, TONY KELLY, MLC, Minister for Emergency Services, in pursuance of section 47 (1) (k) and section 123 (1) (f) of the Rural Fires Act 1997, appoint the following person as a Member of the Bush Fire Coordinating Committee and NSW Rural Fire Service Advisory Council:

Graham Brown

for the remainder of the five-year period expiring on 1 March 2008.

TONY KELLY, M.L.C., Minister for Emergency Services

VOCATIONAL EDUCATION AND TRAINING ACCREDITATION ACT 1990

Notification of Appointments to the Board

I, CARMEL MARY TEBBUTT, Minister for Education and Training, pursuant to Cabinet approval and Part 2 of Vocational Education and Training Accreditation Act 1990, appoint the following people:

Ms Pam GILL;

Ms Helen ZIMMERMAN;

Mr Kevin POWER;

Dr Paolo TOTARO, A.M.; and

Mr Doug WRIGHT,

as Members of the Vocational Education and Training Accreditation Board for a period of three years ending on 27 June 2008.

CARMEL MARY TEBBUTT, M.P., Minister for Education and Training

Department of Lands

ARMIDALE OFFICE

108 Faulkner Street, Armidale NSW 2350 Phone: (02) 6772 5488 Fax (02) 6771 5348

ROADS ACT 1993

ORDER

Transfer of a Crown road to a Council

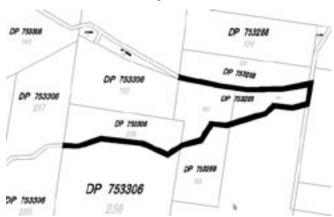
IN pursuance of the provisions of Section 151, Roads Act 1993, the Crown roads specified in each schedule 1 are transferred to the Roads Authority specified in the corresponding schedule 2 hereunder, as from the date of publication of this notice and as from that date, the roads specified in each schedule 1, cease to be Crown roads.

TONY KELLY, M.L.C., Minister for Lands.

SCHEDULE 1

Parishes – Rusden and Kingsgate; County – Gough; Land District- Glen Innes; L.G.A. – Glen Innes Severn

The Crown road known as the extension of Coopers Road, as shown shaded on the diagram hereunder.



SCHEDULE 2

Roads Authority: Glen Innes Severn Council.

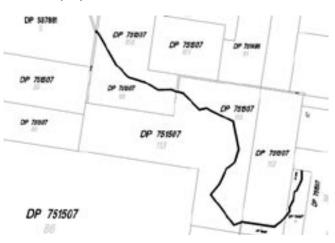
File No.: AE 05 H 136.

Councils Reference: Doc. # 78586.

SCHEDULE 1

Parish – Dickson; County – Clive; Land District and L.G.A. – Tenterfield

The Crown road known as the extension of Middle Creek Road, as shown shaded on the on the diagram hereunder.



SCHEDULE 2

Roads Authority: Tenterfield Shire Council.

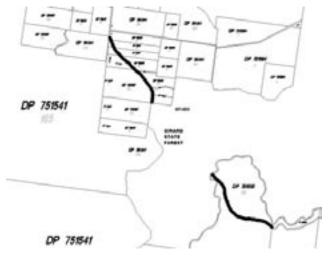
File No.: AE 05 H 136.

Councils Reference: Tony Larkin: Middle Creek Road.

SCHEDULE 1

Parishes – Timbarra and Cavendish; County – Clive; Land District and L.G.A. – Tenterfield

The Crown road known as McLeods Creek Road commencing at its intersection with the existing Council public road at lot 118 D.P. 751541 and extending south easterly to Girard State Forest then recommencing from Girard State Forest to the eastern boundary of lot 33 D.P. 751503, as shown shaded on the diagram hereunder.



SCHEDULE 2

Roads Authority: Tenterfield Shire Council.

File No.: AE 05 H 136.

Councils Reference: Tony Larkin: McLeods Creek Rd.

DUBBO OFFICE

142 Brisbane Street (PO Box 865), Dubbo NSW 2830 Phone: (02) 6841 5200 Fax: (02) 6841 5231

APPOINTMENT OF TRUST BOARD MEMBERS

PURSUANT to section 93 of the Crown Lands Act 1989, the persons whose names are specified in Column 1 of the Schedule hereunder are appointed, for the terms of office specified in that Column, as members of the trust board for the reserve trust specified opposite thereto in Column 2, which has been established and appointed as trustee of the reserve referred to opposite thereto in Column 3 of the Schedule.

TONY KELLY, M.L.C., Minister for Lands

SCHEDULE

COLUMN 1
Robert Leslie
Johnson
(new member)
Garrie Alan
Keevil
(new member)

COLUMN 2
Lake Burrendong
State Park Trust
Public Purpose:
Public Recreation
Notified: 1 June 1997
File Reference: DB97R4/4

For a term commencing this day and expiring 30 April 2009.

ROADS ACT 1993

ORDER

Transfer of a Crown Road to a Council

IN pursuance of the provisions of Section 151, Roads Act 1993, the Crown road specified in Schedule 1 is transferred to the Roads Authority specified in Schedule 2, hereunder, as from the date of publication of this notice and as from that date, the road specified in Schedule 1 ceases to be a Crown road.

TONY KELLY, M.L.C., Minister for Lands

SCHEDULE 1

The Crown Public Road east of Lot 2502 in DP600007, Lot 2492 in DP623366 and Lot 1 DP880413, Parish of Dubbo, County of Lincoln.

SCHEDULE 2

Road Authority: Dubbo City Council. File No: DB05H700. Council's Reference: D2005/532/1, TS2.63.

GOULBURN OFFICE

159 Auburn Street (PO Box 748), Goulburn NSW 2580 Phone: (02) 4828 6725 Fax: (02) 4828 6730

NOTIFICATION OF CLOSING OF A ROAD

IN pursuance of the provisions of the Roads Act 1993, the roads hereunder described are closed and the land comprised therein ceases to be a public road and the rights of passage and access that previously existed in relation to the roads are extinguished. Upon closing, title to the land, comprising the former public road, vests in the body specified in the Schedule hereunder.

TONY KELLY, M.L.C., Minister for Lands

DESCRIPTION

Parish – Uringalla; County – Argyle; Land District – Goulburn; Council – Goulburn Mulwaree

Lot 8 & 9 DP 1087302 (not being land under the Real Property Act).

File Reference GB 03 H 8 & 10 BA.

SCHEDULE

Note: On closing the land within Lot 8 & 9 DP 1087302 remains vested in the State of New South Wales as Crown land.

HAY OFFICE

126 Lachlan Street (PO Box 182), Hay NSW 2711 Phone: (02) 6993 1306 Fax: (02) 6993 1135

REVOCATION OF APPOINTMENT OF RESERVE TRUST

PURSUANT to section 92(3)(c) of the Crown Lands Act 1989, the appointment of the reserve trust specified in Column 1 of the Schedule hereunder, as trustee of the reserve(s), or part(s) of the reserve(s), specified opposite thereto in Column 2 of the Schedule, is revoked.

TONY KELLY M.L.C., Minister for Lands

SCHEDULE

COLUMN 1

Deniliquin Council Crown Reserves Reserve Trust COLUMN 2

Reserve No. 97595 Public Purpose:

Community Purposes Notified: 30 November 1984

Reserve No. 98089 Public Purpose:

KindergartenPre-School Notified: 14 February 1986 File Reference: HY86R5

ESTABLISHMENT OF RESERVE TRUST

PURSUANT to section 92(1) of the Crown Lands Act 1989, the reserve trust specified in Column 1 of the Schedule hereunder is established under the name stated in that Column and is appointed as trustee of the reserve specified opposite thereto in Column 2 of the Schedule.

TONY KELLY M.L.C., Minister for Lands

SCHEDULE

COLUMN 1

Deniliquin Childrens Centre Incorporation

tion Public Purpose:

Kindergarten Pre-School Notified: 14 February 1986

Reserve No. 97595 Public Purpose:

Reserve No. 98089

COLUMN 2

Community Purposes Notified: 30 November 1984 File Reference: HY84R81

MAITLAND OFFICE

Corner Newcastle Road and Banks Street (PO Box 6), East Maitland NSW 2323 Phone: (02) 4934 2280 Fax: (02) 4934 2252

DECLARATION OF LAND TO BE CROWN LAND

PURSUANT to Section 138 of the Crown Lands Act 1989, the land described in the Schedule hereunder, is declared to be Crown land within the meaning of that Act.

TONY KELLY, M.L.C., Minister for Lands

SCHEDULE

Description

Land District – Newcastle; Local Government Area – Newcastle; Parish – Newcastle; County – Northumberland; Locality – Hamilton

Lot 1 DP 795449 having an area of 1012 m2, also being the land in Folio Identifier 1/795449 held in the name of Her Most Gracious Majesty Queen Elizabeth II (Minister for Police).

File Reference: MD 05 H 96.

ROADS ACT 1993

ORDER

Transfer of a Crown Road to a Council

IN pursuance of the provisions of Section 151, Roads Act 1993, the Crown road specified in Schedule 1 is transferred to the Roads Authority specified in Schedule 2, hereunder, as from the date of publication of this notice and as from that date, the road specified in Schedule 1 ceases to be a Crown road.

TONY KELLY, M.L.C., Minister for Lands

SCHEDULE 1

Parish – Awaba; County – Northumberland; Land District – Newcastle;

Local Government Area - Lake Macquarie City Council

The Crown Public Road being Lot 7, DP 1031859 of variable width.

SCHEDULE 2

Roads Authority: Lake Macquarie City Council.

File No: MD04 H 342.

Council's Reference: 3/56/100/009.

ORANGE OFFICE

92 Kite Street (PO Box 2146), Orange NSW 2800 Phone: (02) 6393 4300 Fax: (02) 6362 3896

NOTIFICATION OF CLOSING OF A ROAD

IN pursuance of the provisions of the Roads Act 1993, the road hereunder specified is closed and the road ceases to be public road and the rights of passage and access that previously existed in relation to the road are extinguished.

TONY KELLY, M.L.C., Minister for Lands

Description

Land District and L.G.A. – Blayney

Road Closed: Lot 1, DP 1070889, Parish Lindsay, County Bathurst.

File No.: OE03 H 311.

Note: On closing, title to the land comprised in Lot 1 remains vested in the Crown as Crown Land.

TAMWORTH OFFICE

25-27 Fitzroy Street (PO Box 535), Tamworth NSW 2340 Phone: (02) 6764 5100 Fax: (02) 6766 3805

APPOINTMENT OF TRUST BOARD MEMBER

PURSUANT to section 93 of the Crown Lands Act 1989, the person whose name is specified in Column 1 of the Schedule hereunder, is appointed, for the term of office specified thereunder, as a member of the trust board for the reserve trust specified opposite thereto in Column 2, which has been established and appointed as trustee of the reserve referred to opposite thereto in Column 3 of the Schedule.

TONY KELLY, M.L.C., Minister for Lands

COLUMN 3

SCHEDULE

COLUMN 1
Ces BAYLISS
(new member).

COLUMN 2

Upper Manilla
Public Recreation
and Public Hall
Trust

Reserve No.: 89020. Public Purpose: Public recreation and public hall. Notified: 21 September 1973. Locality: Upper Manilla. File No.: TH90 R 08.

Term of Office

For a term commencing this day and expiring 15 January 2010.

APPOINTMENT OF A TRUST BOARD MEMBER

PURSUANT to section 93 of the Crown Lands Act 1989, the persons whose name is specified in Column 1 of the Schedule hereunder is appointed, for the term of office specified in that Column, as a member of the trust board for the reserve trust specified opposite thereto in Column 2, which has been established and appointed as trustee of the reserve referred to opposite thereto in Column 3 of the Schedule.

TONY KELLY, M.L.C., Minister for Lands

SCHEDULE

Column 1 Column 2 Column 3 The person for the Lake Keepit State Dedication No. 1001338 time being holding Park Trust Public Purpose: the office of Club Public Recreation Captain, Lake Keepit Notified: 1 June 1997 Family Fishing Club Locality: Lake Keepit Inc (ex-officio member) File Reference: TH98R5/4

For a term commencing the date of this notice and expiring 30 April 2007.

TAREE OFFICE

102-112 Victoria Street (PO Box 440), Taree NSW 2430 Phone: (02) 6552 2788 Fax: (02) 6552 2816

APPOINTMENT OF RESERVE TRUST AS TRUSTEE OF A RESERVE

PURSUANT to section 92(1) of the Crown Lands Act 1989, the reserve trust specified in Column 1 of the Schedule hereunder is appointed as trustee of the reserve specified opposite thereto in Column 2 of the Schedule.

TONY KELLY, M.L.C., Minister for Lands

SCHEDULE

COLUMN 1

North Coast Ministerial Corporation Reserve Trust COLUMN 2

Reserve No: 1011048 Public Purpose: Future Public Requirements

Notified: 21 October 2005

Reserve No: 64993 Public Purpose: Future Public Requirements

Notified: 14 December 1934

Reserve No: 71324 Public Purpose: Future Public Requirements

Notified: 13 October 1944 Reserve No: 1011028 Public Purpose: Future Public Requirements

Notified: 21 October 2005 Reserve No: 69040

Public Purpose: Future Public Requirements

Notified: 23 February 1940

File Ref: TE05R44, 99R10, 04R110, 05R43.

ROADS ACT 1993

ORDER

Transfer of Crown Public Road to a Council

IN pursuant of the provisions of section 151, Roads Act 1993, the Crown public road specified in Schedule 1 is transferred to the Roads Authority specified in Schedule 2 hereunder, as from the date of publication of this notice and as from that date, the road specified in Schedule 1 cease to be Crown public road.

TONY KELLY, M.L.C., Minister for Lands

SCHEDULE 1

Parish- Kalateenee; County-Dudley; Land District- Kempsey; Local Government Area – Kempsey Shire Council

Crown public road at Euroka being Marys Bay Road between the northern boundary of Lot 11 DP576944 and Gowings Hill Road.

SCHEDULE 2

Roads Authority: Kempsey Shire Council.

File: TE03H198.

Department of Natural Resources

WATER MANAGEMENT ACT 2000

Order Under Section 59

Available Water Determination

Gwydir Regulated River Water Source

PURSUANT to section 59(1)(a) of the Water Management Act 2000, the Minister for Natural Resources, by this Order, makes an available water determination having the terms set out in the attached Schedule for the Gwydir regulated river water source as defined in the Water Sharing Plan for the Gwydir Regulated River Water Source 2003 and currently in force. Each term in Column 2 applies to the adjacent category or subcategory of access licence in Column 1.

This Order takes effect on 1 November 2005.

Dated at Tamworth this 1st day of November 2005.

RANDALL HART, Regional Director, Barwon Region, Department of Natural Resources (by delegation)

SCHEDULE

COLUMN 1	COLUMN 2
Category or subcategory of access licence	Volume per each unit of access licence share component
Regulated river (general security)	0.0882 Megalitres

Explanatory Notes:

- The Water Sharing Plan for the Gwydir Regulated River Water Source commenced on 1 July 2004.
- This Available Water Determination (AWD) prescribes the volume of water for each unit of share component that may be extracted by Access Licence Holders during the 2005/6 Water Year. This volume of water is in addition to any amounts that were already held in water accounts on 1 July 2005.
- Further information may be obtained from your local Department of Natural Resources office or phone 1800 353 104 or email wma.info@dipnr.nsw.gov.au.

WATER MANAGEMENT ACT 2000

Order Under Section 59

Available Water Determination

Lower Namoi Regulated River Water Source

PURSUANT to section 59(1)(a) of the Water Management Act 2000, the Minister for Natural Resources, by this Order, makes an available water determination having the terms set out in the attached Schedule for the Lower Namoi regulated river water source as defined in the Water Sharing Plan for the Upper Namoi and Lower Namoi Regulated River Water Sources 2003 and currently in force. Each term in Column 2 applies to the adjacent category or subcategory of access licence in Column 1.

This Order takes effect on 1 November 2005. Dated at Tamworth this 1st day of November 2005.

> RANDALL HART, Regional Director, Barwon Region, Department of Natural Resources (by delegation)

SCHEDULE

COLUMN 1 Category or subcategory of access licence	COLUMN 2 Volume per each unit of access licence share component
Regulated river (general security)	0.1595 Megalitres

Explanatory Notes:

- The Water Sharing Plan for the Lower Namoi Regulated River Water Source commenced on 1 July 2004.
- This Available Water Determination (AWD) prescribes the volume of water for each unit of share component that may be extracted by Access Licence Holders during the 2005/6 Water Year. This volume of water is in addition to any amounts that may have been held in water accounts on 1 July 2005.
- Further information may be obtained from your local Department of Natural Resources office or phone 1800 353 104 or email wma.info@dipnr.nsw.gov.au.

WATER ACT 1912

APPLICATIONS for licences under section 10 of Part 2 of the Water Act 1912, have been received as follows:

Andrew Wentworth STEVENSON and Jane Alexandra STEVENSON for two pumps on the Paterson River on Lot 20//864827, Parish of Gresford, County of Durham, for irrigation of 12.0 hectares (improved pasture) (replacement licence – permanent water transfer from 20SL049868) (Reference: 20SL061529).

Stephen Bruce REICHEL and Jennifer Ann REICHEL for two pumps on Sandy Creek on Lot 2//802081 and Lot 302//1026063, Parish of Rowan, County of Durham, for irrigation of 23.0 hectares (improved pasture) (replacement licence – combining existing licences 20SL022287 and 20SL018431) (Reference: 20SL061528).

Charles Denham COOKE and Kerry Jean COOKE for a pump on the Pages River on an easement within Lot 1//624526, Parish of Gundy Gundy, County of Brisbane, for water supply for stock and domestic purposes (exempt from current embargo) (Reference: 20SL061593).

Ivan James CARTER and Dianne CARTER for a pump on the Pages River on part Road Reserve north of Lot 2//5//758490, Parish of Alma, County of Brisbane, for water supply for domestic purposes (exempt from current embargo) (Reference: 20SL061554).

Joyce Madeline BRUCE for a pump on the Pages River on part Road Reserve north of Lot 2//5//758490, Parish of Alma, County of Brisbane, for water supply for domestic purposes (exempt from current embargo) (Reference: 20SL061553).

Any inquiries regarding the above should be directed to Brian McDougall on telephone number (02) 4929 9817.

Written objections specifying grounds thereof must be lodged with the Department within 28 days of the date of this publication as prescribed by the Act.

VICKI McBRIDE, A/Resource Access Manager, Hunter Region

Department of Natural Resources, PO Box 2213, Dangar NSW 2309.

WATER ACT 1912

APPLICATIONS for licences under Part 5 of the Water Act 1912, as amended, have been received from:

QUABATHOO BORE WATER TRUST for an artesian bore, Lot 30, DP754245, Parish of Pier Pier, County of Leichhardt, for water supply for stock and domestic purposes to the occupiers of Lots 30, 31 and 32, DP 754245, Parish of Pier Pier, County Leichhardt; Lots 7, 8, 9, 10, 28, 29, 41, 45 and 49, DP 753485, Parish of Quabathoo, County of Gregory; Lots 1, 2, 19, 20, 22, 23, 24, 25, 27, 28 and 31, DP 754239 and Lot 18, DP 724634, Parish of Nimbia, County of Leichhardt; Lots 1, 3, 5, 9, 11, 12, 13, 15, 17, 18, 22, 23, 24, 25, 29, 31, 33, 40 and 42, DP 753453; Lot 3, DP 110608; Lots 16, 17, 19, 20 and 21, DP 724634 and Road Reserve, Parish of Girralong, County of Gregory; Lots 21, 23, 24, 25, 26, 27, 28, 30, 33, 35 and 36, DP 754279 and Lot 201, DP 607351, Parish of Yarrayin, County of Leichhardt (replacing abandoned Quabothoo No. 1, bore number 4449) (in lieu of advert on 27 June 2005) (Reference: 80BL242394).

Robert Donald John TUCK for a change of purpose for an existing bore, Lot 33, DP 755088, Parish of Algalah, County of Narromine, for water supply for stock and domestic purposes and irrigation of 800 hectares (citrus, cotton and wheat) (additional bore under existing property entitlement) (Reference: 80BL241740). GA2:306740.

Any inquiries regarding the above should be directed to the undersigned (telephone: 6884 2560).

Written objections to the applications specifying grounds of how your interests may be affected may be made by any statutory authority or local occupier within the proclaimed local (declared) area and must be lodged with the Departments Office at Dubbo, by the 2nd December 2005, as prescribed by the Act.

FRED HUNDY, Water Access Manager, Macquarie

Department of Natural Resources, PO Box 717, Dubbo NSW 2830.

WATER ACT, 1912

AN application for a Licence, under the Section 10 of Part 2 of the Water Act, 1912, as amended, has been received as follows:

A R MOXEY & SONS PTY LTD for a pump on the Hawkesbury River on Lot 25//663770, Parish of Ham Common, County of Cumberland for the irrigation of 59.0 hectares (improved pasture)(Part Replacement Licence – Part

Replaces 10SL056631)(no increase in authorised area – no increase in annual water entitlement)(Not subject to the 1995 Hawkesbury/Nepean Embargo)(Ref:10SL056689)(G A2:493330)

Any inquiries regarding the above should be directed to the undersigned (Phone: 9895-7194).

Written objections specifying grounds thereof must be lodged with the Department within 28 days of the date of this publication as prescribed by the Act.

WAYNE CONNERS, Natural Resource Project Officer Sydney/South Coast Region

Department of Natural Resources, PO Box 3720, PARRAMATTA NSW 2124

WATER ACT 1912

APPLICATION for a license under Part 2 of the Water Act 1912 being within a Proclaimed (declared) Local Area under section 5(4) of the Act.

An Application for a license Under Section 10 of Part 2 of the Water Act, has been received as follows;

Lachlan River Valley

Maxwell John Corcoran for an existing dam on Ryans Creek on Lot 8 DP 236227, Lot 39 754103 and a pump on Ryans Creek on Lots 124 and 125 DP 2493, Lot 39 236227 all Parish Boorowa, County King and a pump on the Boorowa River on Lot 1 DP 126999, Parish of Goorama, County of Harden for water supply for stock and domestic purposes and irrigation of 19 hectares (grape vines) (new licence – water obtained by way of permanent transfer scheme) (GA2:466393) (Ref: 70SL091045) (in Lieu of advert in Boorowa News on 4/8/05 and the Government Gazette on 29/7/05).

Written objections specifying grounds thereof, may be made by any statutory authority or local occupier within the proclaimed local area whose interests may be effected, must be lodged with the Department within 28 days of the date of this publication as prescribed by the Act.

VIV RUSSELL, Resource Access Manager

Department of Natural Resources, Central West Region PO Box 136 Forbes NSW 2871

WATER ACT 1912

Groundwater Allocation – Peel Valley Groundwater Management Area Sub-zone 1 Alluvium

Section 117E of the Water Act 1912

THE Water Administration Ministerial Corporation notifies groundwater entitlement holders that the Peel Valley Groundwater Sub-zone 1 Alluvium is unlikely to have sufficient water available to meet the requirements of persons authorised by law to take water from this water source or to meet other requirements for water previously determined by the Ministerial Corporation

Accordingly, except as provided for hereunder, all groundwater allocations will be reduced to 60% as from 11 November 2005 until a further notification varying this notification is published.

This reduction does not apply to the allocations under entitlements for town water supply and stock and domestic purposes.

Dated this 8th day of November 2005.

Signed for the Water Administration Ministerial Corporation:

RANDALL HART, Regional Director, Barwon Region Department of Natural Resources (by delegation)

WATER ACT 1912

Notice Under Section 22B

Water Extraction Suspension

Wallamore Anabranch of the Peel River

THE Water Administration Ministerial Corporation pursuant to section 22B of the Water Act, 1912, is satisfied that the quantity of water available or likely to be available in the Wallamore Anabranch of the Peel River and the tributaries and effluents of the aforementioned stream, is insufficient to meet all requirements with respect to the taking of water therefrom.

Accordingly, except as provided for hereunder, all holders of permits, authorities and licences issued under Part 2 of the Water Act 1912, are advised that as from 11 November 2005 all allocations within the Wallamore Anabranch will be reduced to 60%. This reduction will apply until further notice

Entitlement holders must also comply with their licence flow conditions.

This reduction does not apply to the allocations to entitlements:

- for stock and domestic purposes,
- that benefit from discharges from the Tamworth Regional Council Sewage Treatment Works.

Dated this 8th day of November 2005.

Signed for the Water Administration Ministerial Corporation:

RANDALL HART, Regional Director, Barwon Region Department of Natural Resources (by delegation)

WATER ACT 1912

Volumetric Water Allocation Scheme Section 20Z of the Water Act 1912

THE Water Administration Ministerial Corporation notifies entitlement holders (licences, authorities, group licences) that the Peel Regulated River water source is unlikely to have sufficient water available to meet the requirements of general security entitlements. Accordingly, water allocations

for general security entitlements will be reduced to 35% as from 11 November 2005 until a further notification varying this notification is published.

Dated this 8th day of November 2005.

Signed for the Water Administration Ministerial Corporation:

RANDALL HART, Regional Director Barwon Region Department of Natural Resources (By delegation)

WATER MANAGEMENT ACT 2000

Order under Section 59

AVAILABLE WATER DETERMINATION Gwydir Regulated River Water Source

PURSUANT to section 59(1)(a) of the Water Management Act 2000, the Minister for Natural Resources, by this Order, makes an available water determination having the terms set out in the attached Schedule(s) for the Gwydir regulated river water source as defined in the Water Sharing Plan for the Gwydir Regulated River Water Source 2003 and currently in force. Each term in Column 2 applies to the adjacent category or subcategory of access licence in Column 1.

This Order takes effect on 11 November 2005.

Dated at Tamworth this 8th day of November 2005.

RANDALL HART, Regional Director, Barwon Region Department of Natural Resources (by delegation)

SCHEDULE 1

COLUMN 1 COLUMN 2

Category or subcategory of access licence Volume per each unit of access licence share component

Supplementary water 1.25 Megalitres

Explanatory Notes:

- The Water Sharing Plan for the Gwydir Regulated River Water Source commenced on 1 July 2004.
- This Available Water Determination (AWD) prescribes the volume of water for each unit of share component that may be extracted by Access Licence Holders during the 2005/6 Water Year.
- Supplementary water (off allocation) may only be pumped when access is announced by State Water.
- Further information may be obtained from your local DNR office or phone 1800 353 104 or email wma. info@dipnr.nsw.gov.au.

DEPARTMENT OF NATURAL RESOURCES

Notice of Withdrawal of Pumping Restrictions under Section 22b of The Water Act 1912

Dungay Creek And Its Tributaries

THE Department of Natural Resources advises that the PUMPING RESTRICTIONS announced on Friday 14 October 2005 under Section 22B of the Water Act 1912

relating to Dungay Creek and its tributaries with respect to the taking of water therefrom hereby gives notice to all holders of permits, authorities and licenses under Part 2 of the Water Act that pumping restrictions so imposed are now cancelled. GA2:476138.

Dated this ninth day of November 2005.

G. LOLLBACK, Resource Access Manager

North Coast Region, GRAFTON

WATER ACT, 1912

Applications under Part 2, withinp proclaimed (declared) Local Areas under section 5 (4) of the Act, 1912

AN APPLICATION for a licence under section 10 for works within a proclaimed (declared) local area as generally described hereunder has been received from:

Macquarie River Valley

BRETT ROBERT MERRITT AND MEGAN NANETTE GLASS for a pump on the Talbragar River, Part Lot 7006 DP1019800 (Camping & Water Reserve 16478), Parish of Beni, County of Lincoln for water supply for stock and domestic purposes (new licence) (80SL96224).

Written objections to the applications specifying grounds thereof, may be made by any statutory authority or local occupier within the proclaimed local (declared) area and must be lodged with the Departments Regional Office at Dubbo, within twenty-eight (28) days as prescribed by the Act. GA2: 306742.

Any inquiries regarding the above should be directed to the undersigned (telephone 68 842 560).

FRED HUNDY, Water Access Manager, Macquarie

Department of Natural Resources, PO Box 717, DUBBO NSW 2830

Department of Planning



Albury Local Environmental Plan 2000 (Amendment No 13)

under the

Environmental Planning and Assessment Act 1979

I, the Minister for Planning, make the following local environmental plan under the *Environmental Planning and Assessment Act 1979*. (Q04/00006/S69)

FRANK SARTOR, M.P., Minister for Planning

e05-069-09.p01 Page 1

Clause 1 Albury Local Environmental Plan 2000 (Amendment No 13)

Albury Local Environmental Plan 2000 (Amendment No 13)

under the

Environmental Planning and Assessment Act 1979

1 Name of plan

This plan is Albury Local Environmental Plan 2000 (Amendment No 13).

2 Aims of plan

This plan aims to reclassify the land to which this plan applies from community land to operational land within the meaning of the *Local Government Act 1993*.

3 Land to which plan applies

This plan applies to part Lot 1, DP 820848, and known as part of the Kremur Street Reserve, West Albury, as shown edged heavy black on the map marked "Albury Local Environmental Plan 2000 (Amendment No 13)" deposited in the office of Albury City Council.

4 Amendment of Albury Local Environmental Plan 2000

Albury Local Environmental Plan 2000 is amended as set out in Schedule 1.

Albury Local Environmental Plan 2000 (Amendment No 13)

Amendments Schedule 1

Schedule 1 Amendments

(Clause 4)

[1] Clause 66 Classification or reclassification of public land as operational

Omit clause 66 (2) (a) and (b). Insert instead:

- (a) those (if any) specified for the land in Part 2 of Schedule 7, and
- (b) any reservations that except land out of a Crown grant relating to the land, and
- (c) reservations of minerals (within the meaning of the *Crown Lands Act 1989*).

[2] Clause 66 (4)

Omit "is the local environmental plan cited at the end of the description of the parcel".

Insert instead "means this plan or, if the description of the land is inserted in that Part by another local environmental plan, that plan".

[3] Schedule 7 Classification or reclassification of public land as operational

Insert at the end of Part 2 of the Schedule:

Part Lot 1, DP 820848, known as part of the Kremur Street Reserve, West Albury, as shown edged heavy black on the map marked "Albury Local Environmental Plan 2000 (Amendment No 13)"



Blacktown Local Environmental Plan 1988 (Amendment No 212)

under the

Environmental Planning and Assessment Act 1979

I, the Minister for Planning, make the following local environmental plan under the *Environmental Planning and Assessment Act 1979*. (SRW0000139/S69)

FRANK SARTOR, M.P., Minister for Planning

e05-137-09.p01 Page 1

Clause 1

Blacktown Local Environmental Plan 1988 (Amendment No 212)

Blacktown Local Environmental Plan 1988 (Amendment No 212)

under the

Environmental Planning and Assessment Act 1979

1 Name of plan

This plan is Blacktown Local Environmental Plan 1988 (Amendment No 212).

2 Aims of plan

This plan aims:

- (a) to rezone the land to which this plan applies from Zone No 6 (a) (the Public Recreation Zone) to Zone No 2 (a) (the Residential "A" Zone) under *Blacktown Local Environmental Plan 1988*, and
- (b) to reclassify the land from community land to operational land within the meaning of the *Local Government Act 1993*.

3 Land to which plan applies

This plan applies to Lot 121, DP 225173, Athabaska Avenue, Seven Hills, as shown edged heavy black and lettered "2 (a)" on the map marked "Blacktown Local Environmental Plan 1988 (Amendment No 212)" deposited in the office of the Council of the City of Blacktown.

4 Amendment of Blacktown Local Environmental Plan 1988

Blacktown Local Environmental Plan 1988 is amended as set out in Schedule 1.

Blacktown Local Environmental Plan 1988 (Amendment No 212)

Amendments Schedule 1

Schedule 1 Amendments

(Clause 4)

[1] Clause 6 Interpretation

Insert in appropriate order in the definition of *the map* in clause 6 (1):

Blacktown Local Environmental Plan 1988 (Amendment No 212)

[2] Schedule 4 Classification or reclassification of public land as operational land

Insert in alphabetical order of locality in Part 2 of the Schedule:

Seven Hills

Athabaska Avenue

Lot 121, DP 225173, as shown edged heavy black on the map marked "Classification Map No 27"—Blacktown Local Environmental Plan 1988 (Amendment No 212)



Lake Macquarie Local Environmental Plan 2004 (Amendment No 4)

under the

Environmental Planning and Assessment Act 1979

I, the Minister for Planning, make the following local environmental plan under the *Environmental Planning and Assessment Act 1979*. (NEW0003530/S69)

FRANK SARTOR, M.P., Minister for Planning

e05-251-09.p02 Page 1

Clause 1

Lake Macquarie Local Environmental Plan 2004 (Amendment No 4)

Lake Macquarie Local Environmental Plan 2004 (Amendment No 4)

under the

Environmental Planning and Assessment Act 1979

1 Name of plan

This plan is Lake Macquarie Local Environmental Plan 2004 (Amendment No 4).

2 Aims of plan

This plan aims to rezone the land to which this plan applies from Zone 5 Infrastructure Zone to Zone 2 (1) Residential Zone under *Lake Macquarie Local Environmental Plan 2004* to allow residential development on the land.

3 Land to which plan applies

This plan applies to part of Lot 1933, DP 1068282, Northlakes Drive, Cameron Park, and certain land being Crown road, as shown edged heavy black and lettered "2 (1)" on the map marked "Lake Macquarie Local Environmental Plan 2004 (Amendment No 4)" deposited in the office of the Council of the City of Lake Macquarie.

4 Amendment of Lake Macquarie Local Environmental Plan 2004

Lake Macquarie Local Environmental Plan 2004 is amended by inserting in appropriate order in the definition of *the map* in the Dictionary the following words:

Lake Macquarie Local Environmental Plan 2004 (Amendment No 4)



Orange Local Environmental Plan 2000 (Amendment No 4)

under the

Environmental Planning and Assessment Act 1979

I, the Minister for Planning, make the following local environmental plan under the *Environmental Planning and Assessment Act 1979*. (DUB0108027/S69)

FRANK SARTOR, M.P., Minister for Planning

e05-176-09.p01 Page 1

Clause 1 Orange Local Environmental Plan 2000 (Amendment No 4)

Orange Local Environmental Plan 2000 (Amendment No 4)

under the

Environmental Planning and Assessment Act 1979

1 Name of plan

This plan is Orange Local Environmental Plan 2000 (Amendment No 4).

2 Aims of plan

This plan aims to rezone the land to which this plan applies to Zone 2 (a) (the Urban Residential Zone) under *Orange Local Environmental Plan 2000*, part of the land currently being within Zone 1 (a) (the General Farming Zone) and the remaining land currently being within Zone 2 (d) (the Urban Transition Zone) under the 2000 plan.

3 Land to which plan applies

This plan applies to so much of the land in the City of Orange coloured pink, edged heavy black and lettered "2 (a)" on the map marked "Orange Local Environmental Plan 2000 (Amendment No 4)" deposited in the office of Orange City Council.

4 Amendment of Orange Local Environmental Plan 2000

Orange Local Environmental Plan 2000 is amended by inserting in appropriate order in the definition of *The Map* in clause 87 the following words:

Orange Local Environmental Plan 2000 (Amendment No 4)



Tweed Local Environmental Plan 2000 (Amendment No 72)

under the

Environmental Planning and Assessment Act 1979

I, the Minister for Planning, make the following local environmental plan under the *Environmental Planning and Assessment Act 1979*. (G92/00298/PC)

FRANK SARTOR, M.P., Minister for Planning

e05-255-09.p01 Page 1

Clause 1

Tweed Local Environmental Plan 2000 (Amendment No 72)

Tweed Local Environmental Plan 2000 (Amendment No 72)

under the

Environmental Planning and Assessment Act 1979

1 Name of plan

This plan is Tweed Local Environmental Plan 2000 (Amendment No 72).

2 Aims of plan

This plan aims to amend *Tweed Local Environmental Plan 2000* so as to align the Zone 2 (c) Urban Expansion zone boundary with that of an approved residential subdivision on land to which this plan applies.

3 Land to which plan applies

This plan applies to land situated in the local government area of Tweed, being part of the Seabreeze Estate at Pottsville, as shown coloured scarlet, edged heavy black and lettered "2 (c)" on the map marked "Tweed Local Environmental Plan 2000 (Amendment No 72)" deposited in the office of Tweed Shire Council.

4 Amendment of Tweed Local Environmental Plan 2000


Tweed Local Environmental Plan 2000 is amended by inserting in appropriate order in Part 2 of Schedule 6 the following words:

Tweed Local Environmental Plan 2000 (Amendment No 72)

ENVIRONMENTAL PLANNING AND ASSESSMENT ACT 1979

Notice of delegation under section 23 of the Environmental Planning and Assessment Act 1979 ('EP&A Act').

THE Director General of the Department of Planning gives notice of the delegation of certain powers and functions of the Minister for Planning under the EP&AAct, Environmental Planning and Assessment Regulation 2000 and associated environmental planning instruments to nominated officers of the Redfern-Waterloo Authority in respect of development in the Redfern-Waterloo operational area as defined from time to time in the Redfern-Waterloo Authority Act 2004.



ENVIRONMENTAL PLANNING AND ASSESSMENT ACT 1979

Notice of delegation under section 23 of the Environmental Planning and Assessment Act 1979 ('EP&A Act').

THE Director General of the Department of Planning gives notice of the delegation of certain powers and functions of the Director General under the EP&A Act, Environmental Planning and Assessment Regulation 2000 and associated environmental planning instruments to nominated officers of the Redfern-Waterloo Authority in respect of development in the Redfern-Waterloo operational area as defined from time to time in the Redfern-Waterloo Authority Act 2004.

SAM HADDAD, Acting Director General of the Department of Planning

Department of Primary Industries

STOCK (CHEMICAL RESIDUES) ACT 1975

Delegation

I, IAN MACDONALD MLC, Minister for Primary Industries, pursuant to section 13A of the Stock (Chemical Residues) Act 1975, do by this instrument delegate all my powers, authorities, duties and functions under section 12C(b) of the Stock (Chemical Residues) Act 1975 to the Director-General of NSW Department of Primary Industries.

Dated this 29th day of November 2005

IAN MACDONALD, M.L.C., Minister for Primary Industries

ERRATUM

IN the Government Gazette of 4 November 2005 No 137 pages 9333 to 9335 there appeared incorrect spelling of the minister's name in the following notices:

Plant Diseases Act 1924 – Section 5A page 9333; Plant Diseases Act 1924 – Section 13A page 9334; Exhibited Animals Protection Act 1986 page 9335; and

Plant Diseases Act 1924 – Section 5A page 9335.

The ministers name appeared as "Ian MacDonald, M.L.C." the correct spelling should be "Ian Macdonald, M.L.C." This erratum now amends that error.

MINERAL RESOURCES

NOTICE is given that the following applications have been received:

EXPLORATION LICENCE APPLICATIONS

(05-270)

No. 2589, WESTERN PLAINS GOLD LTD (ACN 109 426 502), area of 100 units, for Group 1, dated 6 October, 2005. (Cobar Mining Division).

(05-4020)

No. 2611, NORTHERN ENERGY CORPORATION LIMITED (ACN 081 244 395), area of 5193 hectares, for Group 9, dated 1 November, 2005. (Inverell Mining Division).

(05-295)

No. 2612, CLANCY EXPLORATION PTY LTD (ACN 105 578 756), area of 37 units, for Group 1, dated 3 November, 2005. (Orange Mining Division).

(05-296)

No. 2613, BOUNTY RESOURCES PTY LIMITED (ACN 108 458 420), area of 36 units, for Group 2, dated 7 November, 2005. (Orange Mining Division).

(05-297)

No. 2614, MOLY MINES LIMITED (ACN 103 295 521), area of 109 units, for Group 1, dated 7 November, 2005. (Sydney Mining Division).

MINING LEASE APPLICATION

(05-292)

No. 268, UNIMIN AUSTRALIA LIMITED (ACN 000 971 844), area of about 9.3 hectares, to mine for kaolin, dated 17 October, 2005. (Mining Division).

IAN MACDONALD, M.L.C.,

Minister for Natural Resources, Minister for Primary Industries and Minister for Mineral Resources

NOTICE is given that the following applications have been granted:

EXPLORATION LICENCE APPLICATIONS

(05-174)

No. 2492, now Exploration Licence No. 6471, DINGO RESOURCES PTY LIMITED (ACN 113 025 657), County of Darling, Map Sheet (9036 & 9037), area of 34 units, for Group 1, dated 20 October, 2005, for a term until 19 October, 2007.

(05-179)

No. 2498, now Exploration Licence No. 6470, TEN STAR MINING PTY LTD (ACN 113 022 914), County of Gough, Map Sheet (9239), area of 16 units, for Group 1, dated 20 October, 2005, for a term until 19 October, 2007.

(05-209)

No. 2527, now Exploration Licence No. 6468, MINING EXPLORATION PTY LTD (ACN 113 513 321), County of Farnell, Map Sheet (7135), area of 49 units, for Group 1, dated 19 October, 2005, for a term until 18 October, 2007.

(05-213)

No. 2531, now Exploration Licence No. 6472, JOHN LESLIE LOVE, Counties of Clive and Gough, Map Sheet (9239), area of 18 units, for Group 1 and Group 2, dated 27 October, 2005, for a term until 26 October, 2007. As a result of the grant of this title, Exploration Licence No. 6191 and Exploration Licence No. 6289 have ceased to have effect.

(05-215)

No. 2534, now Exploration Licence No. 6464, TURON GOLD PTY LTD (ACN 108 675 216), County of Young, Map Sheet (7434 & 7435), area of 100 units, for Group 1, dated 19 September, 2005, for a term until 18 September, 2007.

(05-216)

No. 2535, now Exploration Licence No. 6469, CURRA ZEOLITE PTY LTD (ACN 109 804 739), Counties of Buckland and Parry, Map Sheet (), area of 21 units, for Group 2, dated 25 October, 2005, for a term until 24 October, 2007.

IAN MACDONALD, M.L.C.,

Minister for Natural Resources, Minister for Primary Industries and Minister for Mineral Resources.

NOTICE is given that the following application has been withdrawn:

EXPLORATION LICENCE APPLICATION

(05-241)

No. 2558, SIBERIA MANAGEMENT PTY LTD (ACN 106608986), County of Sandon, Map Sheet (9236, 9237). Withdrawal took effect on 1 November, 2005.

IAN MACDONALD, M.L.C.,

Minister for Natural Resources, Minister for Primary Industries and Minister for Mineral Resources.

NOTICE is given that the following applications for renewal have been received:

(T90-0618)

Exploration Licence No. 4155, ALKANE EXPLORATION LTD (ACN 000 689 216), area of 23 units. Application for renewal received 7 November, 2005.

(T98-1181)

Exploration Licence No. 5645, GOLDEN CROSS OPERATIONS PTY. LTD. (ACN 050 212 827), area of 3 units. Application for renewal received 7 November, 2005.

(T98-1223)

Exploration Licence No. 5652, TRI ORIGIN MINERALS LTD (ACN 062 002 475), area of 6 units. Application for renewal received 4 November, 2005.

(T99-0122)

Exploration Licence No. 5654, HEEMSKIRK RESOURCES PTY LIMITED (ACN 085 881 232) AND ABLEX PTY LTD (ACN 008 600 422), area of 15 units. Application for renewal received 3 October, 2005.

(T03-0104)

Exploration Licence No. 6161, MOLY MINES LIMITED (ACN 103 295 521), area of 45 units. Application for renewal received 31 October, 2005.

(T03-0095)

Exploration Licence No. 6167, PERILYA BROKEN HILL LIMITED (ACN 099 761 289), area of 9 units. Application for renewal received 3 November, 2005.

(T03-0112)

Exploration Licence No. 6168, CULLEN EXPLORATION PTY LIMITED (ACN 077 371 165), area of 32 units. Application for renewal received 4 November, 2005.

(C03-0031)

Consolidated Coal Lease No. 712 (Act 1973), IVANHOE COAL PTY LIMITED (ACN 064 237 154), area of 1628 hectares. Application for renewal received 2 November, 2005.

(T98-0471)

Mining Purposes Lease No. 93 (Act 1973), REGINALD NORMAN CRUICKSHANK AND JOYCE WENDY CRUICKSHANK, area of 6580 square metres. Application for renewal received 26 October, 2005.

IAN MACDONALD, M.L.C.,

Minister for Natural Resources, Minister for Primary Industries and Minister for Mineral Resources.

RENEWAL OF CERTAIN AUTHORITIES

NOTICE is given that the following authorities have been renewed:

(T97-1341)

Exploration Licence No. 5527, JERVOIS MINING LIMITED (ACN 007 626 575), Counties of Bland & Monteagle, Map Sheet (8529), area of 26 units, for a further term until 5 October, 2006. Renewal effective on and from 25 October, 2005.

(T02-0415)

Exploration Licence No. 6054, EZY LIME PTY LIMITED (ACN 102 219 367), County of Gordon, Map Sheet (8632), area of 1 units, for a further term until 17 February, 2007. Renewal effective on and from 26 October, 2005.

(T02-0434)

Exploration Licence No. 6089, TRIAKO RESOURCES LIMITED (ACN 008 498 119), County of Mouramba, Map Sheet (8033, 8133), area of 46 units, for a further term until 17 June, 2007. Renewal effective on and from 3 November, 2005.

(T01-0692)

Mining Lease No. 554 (Act 1973), BORAL MONTORO PTY LIMITED (ACN 002 944 694), Parish of Munmorah, County of Northumberland, Map Sheet (9131-1-S), area of 57.2 hectares, for a further term until 20 December, 2023. Renewal effective on and from 26 October, 2005.

(T03-0733)

Mining Lease No. 1371 (Act 1992), CHADCOLE PTY LIMITED (ACN 059 068 709), Parish of Beranghi, County of Macquarie; and Parish of Kempsey, County of Macquarie, Map Sheet (9435-1-N), area of 98.9 hectares, for a further term until 5 June, 2026. Renewal effective on and from 26 October, 2005.

IAN MACDONALD, M.L.C.,

Minister for Natural Resources, Minister for Primary Industries and Minister for Mineral Resources.

TRANSFERS

(T03-1008)

Exploration Licence No. 6226, formerly held by SOUTHERN CROSS TECHNICAL & FIELD SERVICES PTY LTD (ACN 098 333 932) has been transferred to BIG SKY HOLDINGS PTY LIMITED (ACN 108 476 384). The transfer was registered on 22 September, 2004.

(04-4726)

Exploration Licence No. 6233, formerly held by STRAITS EXPLORATION (AUSTRALIA) PTY LTD (ACN 061 614 695) has been transferred to GOLDMINCO RESOURCES LIMITED (ACN 109 981 795). The transfer was registered on 3 November, 2005.

IAN MACDONALD, M.L.C.,

Minister for Natural Resources, Minister for Primary Industries and Minister for Mineral Resources.

Roads and Traffic Authority

ROAD TRANSPORT (GENERAL) ACT 2005

Notice Under Clause 20 the Road Transport (Mass, Loading and Access) Regulation 2005

WYONG SHIRE COUNCIL, in pursuance of Division 4 of Part 2 of the Road Transport (Mass, Loading, Access) Regulation 2005, by this Notice, specify the routes and areas on or in which B-Doubles may be used subject to any requirements or conditions set out in the Schedule.

	K. YATES
	General Manager,
	Wyong Shire Council
	(by delegation from the Minister for Roads)
	18 October 2005
SCHEDULE	

1. Citation

This Notice may be cited as the Wyong Shire Council B-Double Notice No. 2/2005.

2. Commencement

This Notice takes effect on the date of gazettal.

3. Effect

This Notice remains in force until 1 October 2010, unless it is amended or repealed earlier.

4. Application

This Notice applies to those B-Double vehicles which comply with Schedule 1 of the Road Transport (Mass, Loading and Access) Regulation 2005 and Schedule 4 of the Road Transport (Vehicle Registration) Regulation 1998.

5. Routes

Type	Road No.	Road Name	Starting Point	Finishing Point	Conditions
25	000	Dulmison Avenue, Wyong	Lucca Road	Dead End	

ROADS ACT 1993

Notice under Clause 17 of the Road Transport (Mass, Loading and Access) Regulation, 1996

GILGANDRA SHIRE COUNCIL, in pursuance of Division 2 of Part 3 of the Road Transport (Mass, Loading and Access) Regulation 1996, by this Notice, specify the routes and areas on or in which Road Trains may be used subject to any requirements or conditions set out in the Schedule.

PAUL MANN, General Manager Gilgandra Shire Council (by delegation from the Minister for Roads)

SCHEDULE

1. Citation

This Notice may be cited as the Gilgandra Shire Council Road Train Notice No 2, 2005.

2. Commencement

This Notice takes effect on the date of Gazettal.

3. Effect

This Notice remains in force until 31 December 2005 unless it is amended or repealed earlier.

4. Application

4.1 This Notice applies to Roads Trains which comply with Schedule 1 to the Road Transport (Mass, Loading and Access) Regulation 1996 and Schedule 4 to the Road Transport (Vehicle Registration) Regulation 1998.

5. Routes

Road train routes within the Gilgandra Shire Council

Type	Road No	Road Name	Conditions
RT	000	Gilgandra Shire Council area.	All local roads within the Gilgandra Shire Council area to the west of the Newell Highway.
			Travel is not permitted during the following hours on school days: 7:45 am to 9:00 am 3:30 pm to 4:45 pm
			There is no access from local roads to the Newell Highway north of Gilgandra.
			Restrictions apply on the Newell Highway south of Gilgandra.
			Routes will operate from 1 November 2005 to 31 December 2005.

ROAD TRANSPORT (GENERAL) ACT 2005

Notice Under the Roads Transport (Mass, Loading and Access) Regulation 2005

I, MIKE HANNON, Acting Chief Executive of the Roads and Traffic Authority, in pursuance of the Road Transport (Mass, Loading, Access) Regulation 2005, make the amendment in the Schedule to the routes and areas previously specified on or in which B-Doubles may be used.

MIKE HANNON, A/Chief Executive, Roads and Traffic Authority

SCHEDULE

1. Citation

This Notice may be cited as the Roads and Traffic Authority B-Double Notice No. 7/2005.

2. Commencement

This Notice takes effect on the date of gazettal.

3. Effect

This Notice remains in force until 30 September 2010, unless it is amended or repealed earlier.

4. Application

This Notice applies to those B-Double vehicles which comply with Schedule 1 of the Road Transport (Mass, Loading and Access) Regulation 2005 and Schedule 4 of the Road Transport (Vehicle Registration) Regulation 1998.

5. Routes

Type	Road No.	Road Name	Starting Point	Finishing Point	Conditions
25	83	Summerland Way	Gwydir Highway (SH12) at South Grafton	Duke Street, Grafton	Travel not permitted on the Grafton Bridge 7.30am to 9.30am and 3.00pm to 6.00pm, Monday to Friday.

ROAD TRANSPORT (GENERAL) ACT 2005

Notice under the Roads Transport (Mass, Loading and Access) Regulation, 2005

I, Mike Hannon, Acting Chief Executive of the Roads and Traffic Authority, in pursuance of the Road Transport (Mass, Loading, Access) Regulation 2005, make the amendment in the Schedule to the routes and areas previously specified on or in which B-Doubles may be used.

MIKE HANNON, A/Chief Executive Roads and Traffic Authority

SCHEDULE

1. Citation

This Notice may be cited as the Roads and Traffic Authority B-Double Notice No 7/2005

2. Commencement

This Notice takes effect on the date of gazettal.

3. Effect

This Notice remains in force until 30 September 2010 unless it is amended or repealed earlier.

4. Application

This Notice applies to those B-Double vehicles which comply with Schedule 1 of the Road Transport (Mass, Loading and Access) Regulation 2005 and Schedule 4 of the Road Transport (Vehicle Registration) Regulation 1998.

5. Routes

Type	Road No	Road Name	Starting Point	Finishing Point	Conditions
25	83	Summerland Way	Gwydir Hwy (SH12) at South Grafton	Duke St, Grafton	Travel not permitted on the Grafton Bridge 7.30am to 9.30am and 3.00pm to 6.00pm, Monday to Friday.

ROADS ACT 1993

Notice under Clause 17 of the Road Transport (Mass, Loading and Access) Regulation, 1996

NARRABRI SHIRE COUNCIL, in pursuance of Division 2 of Part 3 of the Road Transport (Mass, Loading and Access) Regulation 1996, by this Notice, specify the routes and areas on or in which B-Doubles may be used subject to any requirements or conditions set out in the Schedule.

IAN MCCALLUM,
General Manager
Narrabri Shire Council
(by delegation from the Minister for Roads)

SCHEDULE

1. Citation

This Notice may be cited as the Narrabri Shire Council B-Doubles Notice No 4/2005.

2. Commencement

This Notice takes effect on the date of Gazettal.

3. Effect

This Notice remains in force until 1 February 2006 unless it is amended or repealed earlier.

4. Application

4.1 This Notice applies to B-Doubles that comply with Schedule 1 to the Road Transport (Mass, Loading and Access) Regulation 1996 and Schedule 4 to the Road Transport (Vehicle Registration) Regulation 1998.

5. Routes

B-Double routes within the Narrabri Shire Council

Type	Road No	Road Name	Starting point	Finishing point	Conditions
25	MR7709	Grain Valley Road (Boggabri)	Intersection of Grain Valley Road (MR7709) & Blairmore Road (SR20)	Property entrance (left) – Milchengowrie Cattle Yards - 1.25 km from (SR20)	4 month trial period – commencing 1 October 2005

ROADS ACT 1993

Notice of Dedication of Land as Public Road at Lismore and Loftville in the Lismore City Council area

THE Roads and Traffic Authority of New South Wales, by its delegate, dedicates the land described in the schedule below as public road under section 10 of the Roads Act 1993.

T D Craig Manager, Compulsory Acquisition & Road Dedication Roads and Traffic Authority of New South Wales

SCHEDULE

ALL those pieces or parcels of land situated in the Lismore City Council area, Parish of South Lismore and County of Rous, shown as:

Lots 5 to 13 inclusive Deposited Plan 238512; and

Lot 60 Deposited Plan 1083436.

(RTA Papers: FPP 5M270; RO 16/179.1151)

Other Notices

ASSOCIATIONS INCORPORATION ACT 1984

Transfer of Incorporation pursuant to section 48(4)

TAKE NOTICE that the company "Brisbane Water Aqualung Club Ltd" formerly registered under the provisions of the Corporations Act 2001 is now incorporated under the Associations Incorporation Act 1984 as "BRISBANE WATER AQUALUNG CLUB INCORPORATED" effective 9 November 2005.

KERRI GRANT, Manager, Legal Delegate of Commissioner Office of Fair Trading

CONTAMINATED LAND MANAGEMENT ACT 1997

Environment Protection Authority Declaration of Remediation Site

Section 21 of the Contaminated Land Management Act 1997

File No.: HO7035/03. Declaration No.: 21084. Area No.: UB 3377.

THE Environment Protection Authority ("EPA") declares the following land to be a remediation site under the Contaminated Land Management Act 1997 ("the Act"):

1. Land to which this declaration applies

The land presently known as:

- 887-893 Bourke Street, Waterloo NSW, which is Lots A and B in DP 438772 and Lot 1 in DP89250;
- 895-899 Bourke Street, Waterloo NSW, which is Lot 1 in DP 88482;
- 901 Bourke Street, Waterloo NSW, which is Lot B in DP 88095;
- Parts of 207-229 Young Street, Waterloo NSW, which is Lot 3 in DP 775039; and
- Parts of Lot 2 in DP 800705,

as shown on the attached map. The land is located in the South Sydney Local Government Area.

2. Nature of the substances causing the contamination

Elevated levels of chlorinated hydrocarbons, including tetrachloroethene (PCE), trichloroethene (TCE), dichloroethene (DCE), and vinyl chloride have been detected in the groundwater on the land to which this declaration applies.

3. Nature of harm that the substances may cause

The EPA has considered the matters in section 9 of the Act and found that:

- Groundwater beneath the site is contaminated with volatile chlorinated compounds (including PCE, TCE, DCE, and vinyl chloride), at concentrations substantially exceeding relevant levels in the ANZECC Guidelines for Fresh and Marine Water Quality ('the guideline). Vinyl chloride concentrations substantially exceed the guideline levels for drinking purposes;
- Contaminated groundwater has migrated from the southwestern (down-gradient) boundary of the site at 887-893 Bourke Street, Waterloo, and impacted on the adjoining sites. The contaminated groundwater plume may continue to spread; and

• The offsite migration of contaminated groundwater may potentially put the users of groundwater at risk.

The extent of the off-site plume is not known and requires further investigation.

On this basis the EPA has determined that the land to which this declaration applies is contaminated with substances in such a way as to present a significant risk of harm to human health and the environment. In particular:

- Vinyl chloride is classified by the International Agency for Research on Cancer (IRAC) as a Group 1 human carcinogen (known human carcinogen);
- TCE and PCE are classified by IARC as Group 2A (probable human carcinogen); and
- DCE is classified by IARC as Group 2B (possibly carcinogenic to humans).

4. Further action under the Act

The making of this declaration does not prevent the carrying out of a voluntary remediation of the site and any person may submit a voluntary remediation proposal for the site to the EPA. If the proposal satisfies the requirements of section 26 of the Act, the EPA may agree to the proposal and not issue a remediation order.

5. Submissions invited

The EPA advises that the public may make written submissions to the EPA on:

- Whether it should issue a remediation order in relation to the site, and/or
- Any other matter concerning the site.

Submissions should be sent in writing to:

A/Director Contaminated Sites, NSW EPA,

PO Box A290, Sydney South NSW 1232,

or faxed to (02) 9995 5999, by no later than 4 weeks from the date of this notice.

CAROLYN STRANGE, Director, Contaminated Sites (by delegation)

Dated: 2 November 2005.

NOTE:

Remediation order may follow

If remediation of the site or part of the site is required, the EPA may issue a remediation order under s.23 of the Act.

Variation/Revocation

This declaration remains in force until it is otherwise varied or revoked. A declaration may only be revoked when the EPA does not have reasonable grounds to believe that land is contaminated in such as way as to present a significant risk of harm (s.44 of the Act).

Information recorded by the EPA

S.58 of the Contaminated Land Management Act 1997, requires the EPA to maintain a public record. A copy of this remediation declaration will be included in the public record.

Information recorded by councils

S.59 of the Act requires the EPA to give a copy of this declaration to the relevant local council. The council is then required to note on its planning certificate issued pursuant to s.149 (2) of the Environmental Planning and Assessment Act that the land is currently within a declaration area. The EPA is required to notify council as soon as practicable when the declaration is no longer in force and the notation on the s.149(2) certificate can be removed.

CONTAMINATED LAND MANAGEMENT ACT 1997

Environment Protection Authority
Notice to End Remediation Declaration
Section 22 of the Contaminated Land Management Act
1997

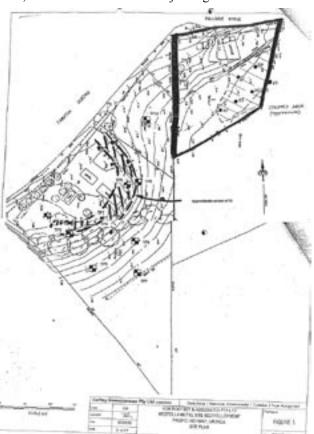
Notice No. 22004

The Environment Protection Authority ("EPA") is satisfied that it no longer has reasonable grounds to believe that the following land is contaminated in such a way as to present a significant risk of harm. As a result, remediation site declaration number 21020, dated 2 August 2002 and gazetted on 9 August 2002, in so far as it relates to the following land, ceases to be in force from the date on which this notice is published.

Land to which this notice applies

The north-west part of Lot 1, DP 874874, located adjacent to Hillside Drive, Urunga, as defined by the thick black line in Figure 1 (job number CH1112/1-AD dated 19 December 2003) by Coffey Geosciences Pty Ltd, a copy of which is attached.

The declaration of remediation site number 21020 remains in force for the remainder of Lot 1, DP 874874, for Lot 2, DP 874874 and for the adjoining Crown Land.



CAROLYN STRANGE,
Director,
Contaminated Sites,
Department of Environment and Conservation
(by delegation)

Dated: 7 November 2005.

NOTE:

Information recorded by councils

Section 59 of the Act requires the EPA to inform the relevant local council as soon as practicable after this notice is issued. The council may then make appropriate consequential modifications to the planning certificate issued in relation to the land to which this notice applies pursuant to s.149 of the Environmental Planning and Assessment Act 1979.

DAMS SAFETY ACT 1978 AND MINING ACT 1992

Order Under Section 369 of the Mining Act 1992

Narama Notification Area

THE Dams Safety Committee pursuant to section 369 of the Mining Act 1992, hereby declares that with regard to Ravensworth Inpit Storage Dam, being a prescribed dam under the Dams Safety Act 1978, the land described in the Schedule hereto is the notification area of the said dam.

SCHEDULE

The area bounded by straight lines joining the following 6 ordered points on map Camberwell 9133-III-S First Edition 1:25 000; the points are specified by Map Grid of Australia 1994 co-ordinates in Zone 56:

Point	MGA94 East	MGA94 North
1	315600	6405500
2	316700	6406700
3	318000	6406200
4	318100	6404800
5	316500	6404000
6	315500	6404700

Australian Map Grid and Integrated Survey Grid co-ordinates for the above points, as well as plan NA-58 showing the area, are available from the Department of Primary Industries and from the Dams Safety Committee.

L. A. McDONALD, Chairman

Dams Safety Committee, PO Box 3720, Parramatta NSW 2124

FORESTRY ACT, 1916

Proclamation

(L.S.) MARIE BASHIR, Governor

I, Professor Marie Bashir AC, Governor of the State of New South Wales in pursuance of the provisions of the Forestry Act, 1916, and with the advice of the Executive Council, do, by this my Proclamation, declare that the land described in the Schedule hereto is dedicated as a State Forest.

SCHEDULE

CENTRAL DIVISION

Land District of Hay; Hay Shire Council Area; Riverina Forestry Region

Maude State Forest No. 1053, No. 1 Extension. An area of about 45 hectares in the Parish of Maude, County of Waradgery, being the land within the parts of Portion 58 southwest of the reserved road 60.35 metres wide traversing that portion – Portion 58 is delineated on plan catalogued 1686-1839 in the Department of Lands, Sydney. (15069)

Signed and sealed at Sydney, this nineteenth day of October, 2005.

By Her Excellency's Command,

IAN MACDONALD, M.L.C., Minister for Primary Industries

GOD SAVE THE QUEEN!

FORESTRY ACT, 1916

Proclamation

(L.S.) MARIE BASHIR, Governor

I, Professor Marie Bashir AC, Governor of the State of New South Wales in pursuance of the provisions of the Forestry Act, 1916, and with the advice of the Executive Council, do, by this my Proclamation, declare that the land described in the Schedule hereto is dedicated as a State Forest.

SCHEDULE

CENTRAL DIVISION

Land District of Deniliquin; Murray Shire Council Area; Riverina Forestry Region

Yallakool State Forest No. 1072. An area of about 497.6 hectares in the Parishes of Colimo and Yallakool, County of Townsend, being FIRSTLY, in the Parish of Colimo, the land within Portions 71 and 74 delineated on plan catalogued 3095-1803 in the Department of Lands, Sydney, SECONDLY, in the Parish of Yallakool, the land within Portions 7, 8, 66, 67, 68 and 93 delineated on plans catalogued 4221, 4220, 4183, 3095 and 4038-1803 in the Department of Lands. (141)

Signed and sealed at Sydney, this nineteenth day of October. 2005.

By Her Excellency's Command,

IAN MACDONALD, M.L.C., Minister for Primary Industries

GOD SAVE THE QUEEN!

Note: The part of Reserve No 94002 for Future Public Requirements, notified 14 November 1980, within the abovedescribed land is revoked by this notification.

GEOGRAPHICAL NAMES ACT 1966

Notice of Proposal to Define Address Locality Names and Boundaries within Parramatta City Council Area

PURSUANT to the provisions of section 8 of the Geographical Names Act 1966, the Geographical Names Board hereby notifies that it proposes to define the address locality names and boundaries within the Parramatta Local Government Area as shown on map GNB3483/B

The Board is now calling for submissions from residents and interested people regarding the proposed boundaries which are shown on map GNB3483/B. All submissions received will be considered by the Board.

Map GNB3483/B may be viewed at Parramatta City Council Offices, Parramatta Library, Dundas Valley Branch, Ermington Branch, Granville Branch, Guilford Branch, Emma Crescent Branch, The Parramatta Heritage Centre, Holroyd Council Offices and the office of the Geographical Names Board, Land and Property Information, PO Box 143, Bathurst NSW 2795.

Details of this proposal may also be viewed on the Geographical Names Board's internet site at www.gnb.nsw. gov.au. Any person wishing to make comment upon this proposal may, by 31 December 2005, write to the Secretary of the Board with that comment.

WARWICK WATKINS, Chairperson

Geographical Names Board, PO Box 143, Bathurst NSW 2795.

NATIONAL PARKS AND WILDLIFE ACT 1974

Revocation of interim protection order - Section 91E National Parks and Wildlife Act 1974

IN the matter of Project 28 Pt Ltd v Minister for the Environment & Director-General of the Department of Environment and Conservation, Number 40047 of 2005, the Land and Environment Court, inter alia, made an order by consent and without admission, that the interim protection order made on 1 December 2004 affecting the land be revoked. This court order was made on 8 November 2005.

The interim protection order referred to above was made by the Minister for the Environment and appeared in the Government Gazette of the State of New South Wales on 1 December 2004 in relation to land referred to as Lot 76 in DP 755701, Lot 272 in DP755701 and Lot 326 in DP 755701.

This notice of revocation is given pursuant to section 91E(2) of the National Parks and Wildlife Act 1974.

LISA CORBYN,
Director-General of the Department of Environment
and Conservation

NATIONAL PARKS AND WILDLIFE ACT 1974

Kuma Nature Reserve

Central Monaro Reserves

Plans of Management

DRAFT PLANS of management for Kuma Nature Reserve and for the Central Monaro Reserves (Bobundara, Ironmungy, Myalla, Wullwye, Paupong, Ngadang and Nimmo Nature Reserves) have been prepared and are on exhibition until 20 February 2006.

Copies of the plans are available free of charge from the NPWS offices at Kosciuszko Road, Jindabyne (ph 6450 5555); 6 Rutledge Street, Queanbeyan (ph 6299 2929); and 119 Maybe Street, Bombala (ph 6458 4080). The plans are also on the NPWS website: www.nationalparks.nsw.gov.

Written submissions on these plans must be received by the National Parks and Wildlife Service, PO Box 2228, Jindabyne NSW 2627 by 20 February 2006.

All submissions received by NPWS are a matter of public record and are available for public inspection upon request to NPWS. Your comments on this draft plan may contain information that is defined as "personal information" under the NSW Privacy and Personal Information Protection Act 1998. The submission of personal information with your comments is voluntary.

NATIONAL PARKS AND WILDLIFE ACT, 1974

Notice of Reservation of National Park

I, Professor Marie Bashir AC, Governor of the State of New South Wales, with the advice of the Executive Council, reserve the land described in the Schedule below, as part of Wyrrabalong National Park, under the provisions of Section 30A(1) of the National Parks and Wildlife Act, 1974.

Signed and sealed at Sydney this 2nd day of November, 2005.

MARIE BASHIR, Governor

By Her Excellency's Command,

BOB DEBUS, M.P., Minister for the Environment

GOD SAVE THE QUEEN!

SCHEDULE

Land District – Gosford; LGA – Wyong Shire

County Northumberland, Parish Wallarah, at North Entrance, 0.417 hectares, being lots 637 & 638 DP48615: NPWS/02/03299.

Note: The above reservation is restricted to a depth of 50 metres below the surface.

NATIONAL PARKS AND WILDLIFE ACT, 1974

Notice of Reservation of a Nature Reserve

I, Professor Marie Bashir AC, Governor of the State of New South Wales, with the advice of the Executive Council, reserve the land described in the Schedule below, and assign to that land the name Saratoga Island Nature Reserve under the provisions of Section 30A(1) and Section 30A(2) of the National Parks and Wildlife Act, 1974.

Signed and sealed at Sydney this 2nd day of November, 2005.

MARIE BASHIR, Governor

By Her Excellency's Command
BOB DEBUS, M.P.,
Minister for the Environment

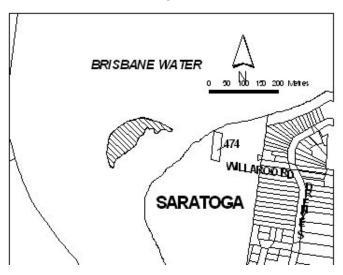
GOD SAVE THE QUEEN!

SCHEDULE

Land District – Gosford; LGA – Gosford City

County Northumberland, Parish Kincumber, about 2 hectares, being the island above mean high water within Brisbane Water, shown by hatching in the diagram following.: NPWS/02/03296.

DIAGRAM



Note: The above reservation is restricted to a depth of 50 metres below the surface.

NATIONAL PARKS AND WILDLIFE ACT, 1974

Notice of Reservation of a National Park

I, Professor Marie Bashir AC, Governor of the State of New South Wales, with the advice of the Executive Council, reserve the land described in the Schedule below, as part of Wollemi National Park, under the provisions of Section 30A(1) of the National Parks and Wildlife Act, 1974.

Signed and sealed at Sydney this 2nd day of November, 2005.

MARIE BASHIR, Governor

By Her Excellency's Command,
BOB DEBUS, M.P.,
Minister for the Environment

GOD SAVE THE QUEEN

SCHEDULE

Land District & LGA – Rylstone

County Phillip, Parish Coolcalwin, about 47 hectares, being lot 151 DP755423, inclusive of Crown Public road within lot 151; NPWS/03/09441.

NATIONAL PARKS AND WILDLIFE ACT, 1974

Notice of Reservation of a National Park

I, Professor Marie Bashir AC, Governor of the State of New South Wales, with the advice of the Executive Council, reserve the land described in the Schedule below, as part of Oxley Wild Rivers National Park, under the provisions of Section 30A(1) of the National Parks and Wildlife Act, 1974

Signed and sealed at Sydney this 2nd day of November, 2005.

MARIE BASHIR, Governor

By Her Excellency's Command,

BOB DEBUS, M.P., Minister for the Environment

GOD SAVE THE QUEEN

SCHEDULE

Land District & LGA – Walcha

County Vernon, Parish Benditi, about 8.3 hectares, being lot 7001 DP94224; NPWS/02/00493.

PESTICIDES ACT 1999

Notice Under Section 48(4)

NOTICE is hereby given, pursuant to Section 48(4) of the Pesticides Act 1999, that I have granted a Pilot (Pesticide Rating) Licence, particulars of which are stated in the Schedule.

ALAN RITCHIE, Manager, Dangerous Goods, Environment Protection Authority (by delegation)

SCHEDULE

Pilot (Pesticide Rating) Licence

Name and address of Licensee

Date of Granting of Licence

Mr TAKAFUMI KATO, 29 Edward Bennett Drive, Cherrybrook NSW 2126. 7 November 2005.

POISONS AND THERAPEUTIC GOODS ACT 1966

ORDER UNDER CLAUSE 171(1), POISONS AND THERAPEUTIC GOODS REGULATION 2002

Withdrawal of Drug Authority

IN accordance with the provisions of clause 171(1) of the Poisons and Therapeutic Goods Regulation 2002 an order has been made on Dr Howard Francis Smyth of 177 Grose Vale Road, North Richmond 2754 prohibiting him, until further notice, as a medical practitioner from having possession of and supplying drugs of addiction as authorised by clause 101 of the Regulation and issuing a prescription for a drug of addiction as authorised by clause 76 of the Regulation.

This order is to take effect on and from 8 November 2005.

ROBYN KRUK, Director-General

Department of Health, New South Wales Sydney, 4 November 2005

POISONS AND THERAPEUTIC GOODS ACT 1966 ORDER UNDER CLAUSE 171(1), POISONS AND THERAPEUTIC GOODS REGULATION 2002.

Withdrawal of Drug Authority

IN accordance with the provisions of clause 171(1) of the Poisons and Therapeutic Goods Regulation 2002 an order has been made on Dr Hastam Khan of Shop 5, 53 Discovery Avenue, Willmot Shopping Centre, Willmot, 2770 prohibiting him, until further notice, as a medical practitioner from having possession of and supplying drugs of addiction as authorised by clause 101 of the Regulation and issuing a prescription for a drug of addiction as authorised by clause 76 of the Regulation.

This order is to take effect on and from 14 November 2005.

ROBYN KRUK, Director-General

Department of Health, New South Wales Sydney, 9 November 2005

PUBLIC WORKS ACT 1912

LAND ACQUISITION (JUST TERMS COMPENSATION) ACT 1991

Compulsory Acquisition Shoalhaven Northern Reuse Effluent Management Scheme

Erratum

THE Compulsory Acquisition notice for Shoalhaven Northern Reuse Effluent Management Scheme, which appeared in the *Government Gazette* of the 4 November 2005, No. 137, page 9346 appeared incomplete. The Local Government Act 1993 – Shoalhaven Northern Reuse Effluent Management Scheme notice which appeared on page 9344 of the same *Government Gazette* should have followed on from the Public Works Act 1912 notice as they are the one notice. This erratum now amends that error and the gazettal date remains the 4 November 2005.

TOTALIZATOR ACT 1997

ORDER - SECTION 17A

I, GRANT ANTHONY McBRIDE, MP, Minister for Gaming and Racing, in pursuance of section 17A of the Totalizator Act 1997 (Trade Practices Act exemption), by this Order approve of the following arrangements for the purposes of that section:

- The Deed entitled "Third Inter-Code Agreement Deed" between NSW Racing Pty Ltd (trading as RACINGCORP), Racing New South Wales, Harness Racing New South Wales and Greyhound Racing New South Wales dated 16 August 2005.
- The Deed entitled "Fourth Inter-Code Agreement Deed" between NSW Racing Pty Ltd (trading as RACINGCORP), Racing New South Wales, Harness Racing New South Wales and Greyhound Racing New South Wales dated 16 August 2005.

This Order takes effect from the date of publication in the NSW Government Gazette.

GRANT MCBRIDE, M.P., Minister for Gaming and Racing

WATER MANAGEMENT ACT 2000

Proclamation

Addition of Certain Lands to the Narromine Trangie Private Domestic and Stock Water Supply and Irrigation District

Prof. M. BASHIR A.C., Governor

I, Professor Marie Bashir AC, Governor of the State of NSW, with the advice of the Executive Council, and in pursuance of the powers vested in me under section 145(1) of the Water Management Act 2000, do, by this my Proclamation, constitute the additional lands described in the petition lodged under section 144 of the said Act by the Narromine Irrigation Board of Management as being included within the redefined boundaries of the Narromine Trangie Private Domestic and Stock Water Supply and Irrigation District and I do declare that:

a. The Narromine Trangie Private Domestic and Stock Water Supply and Irrigation District as published in the Government Gazette of 23rd of February, 1979 is hereby replaced by the newly defined Private Irrigation District which includes the lands detailed in the Petition;

- b. the new Private Irrigation District shall be known as The Narromine Trangie Private Domestic and Stock Water Supply and Irrigation District 2005;
- c. plans of the new Private Irrigation District are held at the office of the Department of Natural Resources, 209 Cobra St, Dubbo;
- d. the boundaries of the Private Irrigation District shall be defined in the plan referred to in (c).

Signed and sealed at Sydney, this 6th day of November, 2005

MARIE BASHIR, A.C., Governor

By Her Excellency's Command

TENDERS

Department of Commerce

SUPPLIES AND SERVICES FOR THE PUBLIC SERVICE

Information in relation to the Department of Commerce proposed, current and awarded tenders is available on:

http://www.tenders.nsw.gov.au

PRIVATE ADVERTISEMENTS

COUNCIL NOTICES

ALBURY CITY COUNCIL

Local Government Act 1993

Land Acquisition (Just Terms Compensation) Act 1991

Notice of Compulsory Acquisition of an Easement

THE Albury City Council declares, with the approval of Her Excellency the Governor, that the easement described in Schedule A below, excluding the interest in land described in Schedule B below, is acquired by compulsory process in accordance with the provisions of the Land Acquisition (Just Terms Compensation) Act 1991, for the purpose of formalising an existing drainage pipeline. Dated at Albury this 21st day of October 2005. MARK CLIFFORD HENDERSON, General Manager, AlburyCity Council, PO Box 323, Albury NSW 2640.

SCHEDULE A

Easement for water drainage E1 - 5 wide and variable over Lots 2, 3, 4 in DP 1005404 and Crown Reserve No. 620083 as shown in DP 1066464.

SCHEDULE B

Easement for water supply E2 - 5 wide in DP 649360.

BALLINA SHIRE COUNCIL

ROADS ACT 1993

LAND ACQUISITION (JUST TERMS **COMPENSATION) ACT 1991**

NOTICE OF COMPULSORY ACQUISITION OF LAND

BALLINA Shire Council declares with the approval of Her Excellency the Governor, that the land described in the Schedule below, excluding any mines or deposit of minerals in that land, is acquired by compulsory process in accordance with the provisions of the Land Acquisition (Just Terms Compensation) Act 1991, for the purposes of the Roads Act 1993 (public road). Dated at Ballina this 2nd day of August 2005. JOHN CHRISTOPHERON, General Manager, Ballina Shire Council, PO Box 450, Ballina, NSW 2478.

SCHEDULE 1

Lot 1, DP 1081206.

[1747]

FAIRFIELD CITY COUNCIL

Roads Act 1993, Section 116

Proposed Traffic Management Measures in Larra and Whitaker Streets, Yennora

NOTICE is hereby given that Council proposes to implement the following traffic management measures to deter speeding and enhance road safety in Yennora:

• A single lane angled slow point outside property No. 10 Larra Street and modification of the existing median island at Junction Street; and

• A Speed Humps outside property No. 24 and No. 43 Whitaker Street.

Council is now seeking comments on the proposal from the public and interested organisations. Submissions, in writing, either by the way of support or objection to the proposal, must reach Council by Friday, 2nd December 2005 (please quote G10-05-130 in reply). For further information, please contact Council's Traffic and Road Safety Branch on 9725 0261. A. YOUNG, City Manager, Fairfield City Council, PO Box 21, Fairfield NSW 1860.

[1742]

FORBES SHIRE COUNCIL

Erratum

IN the notification appearing in the NSW Government Gazette of 26 August 2005 (Gazette No. 107) relating to Dedication of Land as Public Road in Farrand Lane, Forbes, delete the title "Lot 1 in Deposited Plan 1035807" and replace with "Lot 3 in Deposited Plan 1035807". Forbes Shire Council, PO Box 333, Forbes 2871

[1745]

TUMBARUMBA SHIRE COUNCIL

Roads Act 1993, Section 162

Naming of Public Lanes/Roads – McEachern Lane, Hammond Street.

NOTICE is hereby given that The Tumbarumba Shire Council has, pursuant to section 162 (1) of the Roads Act 1993, named the Lanes/Roads as follows:

Location Name

Street running parallel with Tumbarumba Creek in Tumbarumba, off Albury St (Lot 10//DP655047) and finishing at Selwyn St

Hammond Street

Formerly part of Albury St in Rosewood (now divided into two sections) and is a lane from shops (Lot 10/17/DP755887) to bridge over Mannus Creek (Lot 101//DP755860)

McEachern Lane

Authorised by Council on the 8th July 2005. BRIAN PEARSON, General Manager, Tumbarumba Shire Council, PO Box 61, Tumbarumba, NSW 2653. [1748]

TWEED SHIRE COUNCIL

Roads Act 1993, Section 10

Dedication of Land as Public Road

NOTICE is hereby given that the Tweed Shire Council, by resolution of Council dated 2 November 2005 has resolved to dedicate the land described hereunder as public road pursuant to Section 10 of the Roads Act, 1993. J.F. GRIFFIN, General Manager, Tweed Shire Council, PO Box 816, Murwillumbah, NSW, 2484.

SCHEDULE 1

Lot 2, DP 831562

[1746]

[1744]

ESTATE NOTICES

NOTICE of intended distribution of estate.—Any person having any claim upon the estate of ALMA ROSE LAWLESS, late of Manly, in the State of New South Wales, widow, who died on 6th September 2005, must send particulars of the claim to the executor, Ann Elizabeth Tomlinson, c.o. Mervyn Finlay, Thorburn & Marshall, "Windeyer Chambers", Level 2, 225 Macquarie Street, Sydney NSW 2000, within one (1) calendar month from publication of this notice. After that time assets of the estate and the property may be conveyed and distributed having regard only to the claims of which at the time of conveyance or distribution the executor has notice. Probate was granted in New South Wales on 3rd November 2005. MERVYN FINLAY, THORBURN & MARSHALL, Solicitors, Level 2, 225 Macquarie Street, Sydney NSW 2000 (DX 796, Sydney), tel.: (02) 9223 6544. Reference: DLT:226205.

IN the Supreme Court of New South Wales, Equity Division. After 14 days from publication of this notice an application for probate of the Will dated 10th July 1986 of JACK WOLFENDEN, late of 142 Upper Washington Drive, Bonnet Bay in the State of New South Wales, retired Chemical Engineer will be made by JILL VERONICA WOLFENDEN. Creditors are required to send particulars of their claim upon his estate to messrs Bennett Stewart & Shirvington, Solicitors, Level 1, 1 York Street, Sydney NSW 2000, tel.: (02) 9247 5563.

NOTICE of intended distribution of estate.—Any person having any claim upon the estate of MAVIS JOYCE LAMB, late of 27 Light Street, Newcastle, in the State of New South Wales, widow, who died on 13th September 2005, must send particulars of his/her claim to the executor, John William Lamb, c.o. Lockhart Quinn & Co., Solicitors, 5 Library Lane, Charlestown, NSW 2290, within one (1) calendar month from publication of this notice. After that time assets of the estate may be conveyed and distributed having regard only to the claims of which at the time of conveyance or distribution the executor has notice. Probate was granted in New South Wales on 27th October 2005. LOCKHART QUINN & CO., Solicitors, 5 Library Lane (PO Box 373), Charlestown, NSW 2290 (DX12611, Charlestown), tel.: (02) 4942 3222.

[1750]

NOTICE of intended distribution of estate.—Any person having any claim upon the estate of DOREEN MAY MACDONALD, late of Toukley in the State of New South Wales, retired, who died on 7th September, 2005 must send particulars of his claim to the executrix, Cheryl Ann Robinson, c.o. Peninsula Law, Solicitors, 103-105 Blackwall Road, Woy Woy within one (1) calendar month from publication of this notice. After that time the assets of the estate may be conveyed and distributed, having regard only to the claims of which at the time of distribution she has notice. Probate was granted in New South Wales on 1st November, 2005. PENINSULA LAW, Solicitors, 103-105 Blackwall Road, Woy Woy, (PO Box 162), Woy Woy (DX 8806 Woy Woy) tel.: (02) 4342 1277.

COMPANY NOTICES

NOTICE convening final meeting of creditors.—M O'NEILL NOMINEES PTY LTD, ACN 000 748 185 (in liquidation).—In accordance with section 509 of the Corporations Law, notice is hereby given that the final creditors meeting in the abovenamed company will be held at the office of Bondy, Mortimer & Co., 7/77 Albert Avenue, Chatswood NSW 2067, on 16th December 2005, at 10:00 a.m., for the purpose of having an account laid before them showing the manner in which the winding up has been conducted and the property disposed of. Persons claiming to be creditors are required to prove their debt by no later than 4 o'clock of the previous day. In default they will be excluded from the benefit of the dividend. Dated 10th October 2005. MARK MORTIMER, Liquidator, c.o. Bondy, Mortimer & Co., 7/77 Albert Avenue, Chatswood NSW 2067, tel.: (02) 9419 8155.

Authorised to be printed ROBERT J. GALLAGHER, Government Printer.

ISSN 0155-6320