

# Government Gazette

OF THE STATE OF NEW SOUTH WALES

Number 137 Friday, 4 November 2005

Published under authority by Government Advertising and Information

### **LEGISLATION**

### **Assent to Acts**

#### ACTS OF PARLIAMENT ASSENTED TO

Legislative Assembly Office, Sydney, 26 October 2005

IT is hereby notified, for general information, that Her Excellency the Governor has, in the name and on behalf of Her Majesty, this day assented to the undermentioned Acts passed by the Legislative Assembly and Legislative Council of New South Wales in Parliament assembled, viz.:

Act No. 74 2005 – An Act to amend the Crimes Act 1900 and various other Acts with respect to the obligations of drivers to stop and provide assistance where their vehicles are involved in accidents that cause death or injury. [Crimes Amendment (Road Accidents) (Brendan's Law) Bill]

Act No. 75 2005 – An Act to amend the Criminal Procedure Act 1986 to validate certain indictments issued on behalf of the Director of Public Prosecutions and criminal proceedings based on such indictments; and for other purposes. [Criminal Procedure Amendment (Prosecutions) Bill]

Act No. 76 2005 – An Act to amend the Civil Liability Act 2002 to provide for the satisfaction of personal injury damages claims by victims of crime from certain damages awarded to offenders; and for other purposes. [Civil Liability Amendment (Offender Damages Trust Fund) Bill]

Act No. 77 2005 – An Act to enact in New South Wales provisions to promote uniform laws of defamation in Australia; to repeal the Defamation Act 1974; to amend the Crimes Act 1900 in relation to criminal defamation; to amend the Limitation Act 1969 in relation to the limitation period for defamation actions; and for other purposes. [Defamation Bill]

Act No. 78 2005 – An Act to amend the Gaming Machines Act 2001 to make further provision with respect to the allocation and transfer of poker machine entitlements, the regulation of gaming machines in hotels and registered clubs and other administrative matters; to amend the Casino Control Act 1992 to restructure the casino community benefit levy and fund; and for other purposes. [Gaming Machines Amendment Bill]

Act No. 79 2005 – An Act to amend the Residential Tenancies Act 1987 to make further provision with respect to social housing tenancies; and for other purposes. [Residential Tenancies Amendment (Social Housing) Bill]

Act No. 80 2005 – An Act to amend the State Emergency and Rescue Management Act 1989 with respect to impersonation and other offences relating to emergency services organisations and the appointment of District and Local Emergency Operations Controllers; and for other purposes. [State Emergency and Rescue Management Amendment Bill]

RUSSELL D. GROVE, P.S.M., Clerk of the Legislative Assembly

### **Orders**



# Public Sector Employment and Management (Regatta Centre Staff) Order 2005

under the

Public Sector Employment and Management Act 2002

MARIE BASHIR, Governor

I, Professor Marie Bashir AC, Governor of the State of New South Wales, with the advice of the Executive Council, and in pursuance of Chapter 4 of the *Public Sector Employment and Management Act 2002*, make the following Order. Dated, this 26th day of October 2005.

By Her Excellency's Command,

MORRIS IEMMA, M.P., Premier

s05-504-35.p01 Page 1

Public Sector Employment and Management (Regatta Centre Staff) Order se 1 2005

Clause 1

# Public Sector Employment and Management (Regatta Centre Staff) Order 2005

under the

Public Sector Employment and Management Act 2002

#### 1 Name of Order

This Order is the *Public Sector Employment and Management (Regatta Centre Staff) Order 2005.* 

## 2 Transfer of Regatta Centre staff to Department of Tourism, Sport and Recreation

The group of staff in the Department of Planning who are employed primarily to carry out duties at or in relation to the Sydney International Regatta Centre at Penrith Lakes are removed from that Department and added to the Department of Tourism, Sport and Recreation.

### Other Legislation

#### **ERRATUM**

THIS Notice of Final Determination was published in *Government Gazette* No. 129 on 21 October 2005 on page 8866, the Final Determination was published on page 8920 of the same publication. These should have been published together. They are now reprinted together correctly:



### **Notice of Final Determination**

under the

Threatened Species Conservation Act 1995

The Scientific Committee established under the *Threatened Species Conservation Act 1995* has made a final determination to insert the following ecological community as an endangered ecological community under that Act and, accordingly, Schedule 1 to that Act is amended by inserting in Part 3 in alphabetical order:

Bangalay Sand Forest of the Sydney Basin and South East Corner Bioregions (as described in the final determination of the Scientific Committee to list the ecological community)

Dated, this 6th day of October 2005.

Dr Lesley Hughes Chairperson of the Scientific Committee

#### Copies of final determination and reasons

Copies of the final determination and the reasons for it are available to members of the public (free of charge) as follows:

- (a) on the Internet at www.nationalparks.nsw.gov.au,
- (b) by contacting the Scientific Committee Unit, by post C/- Department of Environment and Conservation, PO Box 1967, Hurstville, 2220, by telephone (02) 9585 6940 or by facsimile (02) 9585 6606,
- (c) in person at the Department of Environment and Conservation Information Centre, Level 14, 59-61 Goulburn St, Sydney.

s05-452-04.p01 Page 1

#### THREATENED SPECIES CONSERVATION ACT 1995

#### Final Determination

THE Scientific Committee, established by the Threatened Species Conservation Act, has made a Final Determination to list Bangalay Sand Forest of the Sydney Basin and South East Corner bioregions as an ENDANGERED ECOLOGICAL COMMUNITY in Part 3 of Schedule 1 of the Act. Listing of endangered ecological communities is provided for by Part 2 of the Act.

The Scientific Committee has found that:

- 1. Bangalay Sand Forest of the Sydney Basin and South East Corner bioregions is the name given to the ecological community associated with coastal sand plains of marine or aeolian origin. It occurs on deep, freely draining to damp sandy soils on flat to moderate slopes within a few kilometres of the sea and at altitudes below 100 m. Bangalay Sand Forest is characterised by the assemblage of species listed in paragraph 2 and typically comprises a relatively dense or open tree canopy, an understorey of mesophyllous or sclerophyllous small trees and shrubs, and a variable groundcover dominated by sedges, grasses or ferns.
- 2. Bangalay Sand Forest of the Sydney Basin and South East Corner bioregions is characterised by the following assemblage of species:

Acacia sophorae Acacia longifolia Allocasuarina littoralis Acmena smithii Astroloma pinifolium Banksia integrifolia subsp. integrifolia Billardiera scandens Banksia serrata Breynia oblongifolia Cassytha pubescens Carex longebrachiata Casuarina glauca Commelina cyanea Desmodium gunnii Dianella caerulea Dianella crinoides var. caerulea Dichondra repens Echinopogon ovatus Eucalyptus botryoides Entolasia marginata Eucalyptus pilularis Geranium potentilloides Glycine clandestina Gonocarpus teucrioides Hardenberia violacea Hibbertia scandens Imperata cylindrica Isolepis nodosa var. major Kennedia rubicunda Lagenifera stipitata Lepidosperma concavum Leptospermum laevigatum Lomandra longifolia Marsdenia rostrata Microlaena stipoides Monotoca elliptica var. *stipoides* Notelaea longifolia Oplismenus imbecillus Parsonsia straminea Pittosporum revolutum Pittosporum undulatum Pratia purpurascens Pteridium esculentum Ricinocarpus pinifolius Rubus parvifolius Solanum pungentium Stephania japonica Stellaria flaccida var. discolor

Themeda australis

3. The total species list of the community is larger than that given above, with many species present only in one or two sites, or in low abundance. The species composition of a site will be influenced by the size of the site, recent rainfall or drought conditions and by its disturbance (including grazing, land clearing and fire) history. The number and relative abundance of species will change with time since fire, and may also change in response to changes in fire frequency or grazing regime. At any one time, above-ground individuals of some species may be absent, but the species may be represented below ground in the soil seed banks or as dormant structures such as bulbs, corms, rhizomes, rootstocks or lignotubers. The list of species given above is mainly of vascular plant species, however the community also includes micro-organisms, fungi, cryptogamic plants and a diverse fauna, both vertebrate and invertebrate. These components of the community are poorly documented.

Viola hederacea

4. Bangalay Sand Forest of the Sydney Basin and South East Corner bioregions typically has a dense to open tree canopy, approximately 5–20 m tall, depending on exposure and disturbance history. The most common tree species include *Eucalyptus botryoides* (Bangalay) and *Banksia integrifolia* subsp. *integrifolia* (Coast Banksia), while *Eucalyptus pilularis* (Blackbutt) and *Acmena smithii* (Lilly Pilly) may occur in more sheltered situations, and *Casuarina glauca* (Swamp Oak) may occur on dunes exposed to salt-bearing sea breezes or where Bangalay Sand Forest adjoins Swamp Oak Floodplain Forest of the NSW North Coast, Sydney Basin and South East Corner bioregions, as listed under the *Threatened Species Conservation Act 1995*. The open shrub stratum may be dominated by sclerophyllous species, such as *Banksia serrata* (Old Man Banksia), *Leptospermum laevigatum* (Coast Teatree) and *Monotoca elliptica*, or mesophyllous, species, such as *Breynia oblongifolia* (Coffee Bush) and *Pittosporum undulatum* (Sweet Pittosporum),

or a combination of both. Shrubs may vary in height from one to ten metres tall. The groundcover varies from open to dense, and may be sparse where the tree canopy is dense or where there is a thick litter of leaves and branches. Dominant species include Dianella spp. (Blue Flax Lilies), Lepidosperma concavum, Lomandra longifolia (Spiny-headed Matrush), Pteridium esculentum (Bracken), and the grasses Imperata cylindrica var. major (Blady Grass), Microlaena stipoides var. stipoides (Weeping Grass) and Themeda australis (Kangaroo Grass), while herbs, such as Desmodium gunnii, Dichondra repens (Kidney Weed), Pratia purpurascens (Whiteroot) and Viola hederacea (Ivy-leaved Violet), are scattered amongst the larger plants. Vines of Glycine clandestina, Hardenbergia violacea (False Sarsparilla), Kennedia rubicunda (Running Postman), Marsdenia rostrata (Common Milk Vine) and Stephania japonica var. discolor (Snake Vine) scramble through the groundcover and occasionally over shrubs or tree trunks.

- 5. Bangalay Sand Forest of the Sydney Basin and South East Corner bioregions is currently known from parts of the Local Government Areas of Sutherland, Wollongong, Shellharbour, Kiama, Shoalhaven, Eurobodalla and Bega Valley but may occur elsewhere in these bioregions. Bioregions are defined in Thackway and Creswell (1995).
- 6. A number of vegetation surveys and mapping studies have been carried out across the range of Bangalay Sand Forest of the Sydney Basin and South East Corner bioregions. In the Sydney-South Coast region, this community includes 'Ecotonal Coastal Hind Dune Swamp Oak-Bangalay Shrub Forest' (ecosystem 27) excluding those stands that are dominated by *Casuarina glauca* and 'Coastal Sands Shrub/Fern Forest' (ecosystem 28) of Thomas *et al.* (2000); 'Littoral Thicket' (map unit 63) and part of 'Coastal Sand Forest' (map unit 64) of Tindall *et al.* (2004); 'Coastal Sand Bangalay-Blackbutt Forest' (map unit 25) of NPWS (2002); and 'Dry Dune Shrub Forest' of Keith and Bedward (1999). Bangalay Sand Forest of the Sydney Basin and South East Corner bioregions is included within the 'South Coast Sands Dry Sclerophyll Forests' vegetation class of Keith (2002, 2004). There may be additional or unmapped occurrences of Bangalay Sand Forest within and beyond these surveyed areas.
- 7. Near its northern limit in the Bundeena area, Bangalay Sand Forest co-occurs with Kurnell Dune Forest in the Sutherland Shire and City of Rockdale, which is listed as an Endangered Ecological Community in Part 3 of Schedule 1 of the Act. In this area, Bangalay Sand Forest is generally restricted to foredunes and hind dunes of beaches, while Kurnell Dune Forest generally occurs on sheltered sand flats further from the immediate influence of the sea. Characteristic species of Kurnell Dune Forest, such as Angophora costata, Banksia ericifolia, Cupaniopsis anacardioides, Endiandra sieberi, Eucalyptus robusta and Maclura cochinchinensis, are not common components of Bangalay Sand Forest. However, the two communities may intergrade where they co-occur. This Determination and the Determination of Kurnell Dune Forest collectively encompass all intermediate stands of vegetation between the two communities.
- 8. Another Endangered Ecological Community, Umina Coastal Sandplain Woodland in the Sydney Basin bioregion, occupies a similar sandplain habitat to the north of Sydney. However, this community occupies podsolised sands that are rich in iron (Burges & Drover 1952), as distinct from the humic podsols that characterise Bangalay Sand Forest, and is dominated by *Angophora floribunda* with *E. paniculata*, while *E. botryoides* predominates only in the vicinity of the beach. In addition, Umina Coastal Sandplain Woodland includes a greater diversity of mesic understorey species and *Acacia* species than Bangalay Sand Forest.
- 9. Bangalay Sand Forest of the Sydney Basin and South East Corner bioregions is threatened by land clearing; degradation and disturbance associated with heavy recreational use; frequent burning; rubbish dumping; and weed invasion. These threats are generally associated with existing and proposed urban development along the coast. However, areas of Bangalay Sand Forest within conservation reserves, including Royal, Seven Mile Beach, Conjola, Meroo, Murramarang, Eurobodalla and Biamanga National Parks, are exposed to degradation by visitor overuse due to their proximity to popular beaches and camping areas.
- 10. Available vegetation mapping indicates that Bangalay Sand Forest has suffered substantial levels of clearing. The coastline between Gerroa and Bermagui includes an estimated area of about 3450 ha, representing one-quarter of the estimated pre-1750 distribution of the community (ecosystems 27 and 28 of Thomas *et al.* 2000). Similarly, Tindall *et al.* (2004) map about 2200 ha of Littoral Thicket, representing about one-third of the its estimated pre-European distribution between Sydney and Moruya. South of Bermagui, Keith & Bedward (1999) mapped a further 650 ha, representing less than two-fifths of the estimated pre-1750 distribution. However, recent reconnaissance suggests that these studies may have over-estimated the remaining area of Bangalay Sand Forest (J. Miles, pers. comm.). North of Gerroa, only small fragments of the community persist, for example, on Minnamurra Spit (Mills 2000), around Primbee and Windang (NPWS 2002), Bundeena and Taren Point. Overall, these estimates indicate large reductions in the geographic distribution of the community. Clearing of native vegetation is listed as a Key Threatening Process under the *Threatened Species Conservation Act (1995)*.
- 11. Some areas of Bangalay Sand Forest are exposed to frequent burning, particularly around camping areas, towns and other sources of ignition. High frequency fire alters species composition by favouring fire-tolerant rhizomatous grasses, sedges and ferns at the expense of woody plants that are slow to regenerate after fire (Keith 1996). Elimination of woody species by frequent burning is likely to be accelerated by grazing. These processes of degradation represent large reductions in the ecological function of the community. High frequency fire resulting in disruption of life cycle processes in plants and animals and loss of vegetation structure and composition is listed as a Key Threatening Process under the *Threatened Species Conservation Act (1995)*.
- 12. Weed invasion occurs where Bangalay Sand Forest is exposed to disturbance and degradation. Common weed species include *Asparagus* spp., *Chrysanthemoides monilifera* subsp. *rotundata* (Bitou Bush), introduced forms of *Cynodon dactylon* (Couch), *Cirsium vulgare* (Spear Thistle), *Conyza bonariensis* (Fleabane), *Hypochaeris radicata* (Cats Ear),

- *Ipomea* spp. (Morning Glory spp.), *Lantana camara, Pennisetum clandestinum* (Kikuyu). These and other weed species may achieve considerable abundance within stands of Bangalay Sand Forest, indicating a large reduction in ecological function of the community. Invasion of native plant communities by exotic perennial grasses is listed as a Key Threatening Process under the *Threatened Species Conservation Act (1995)*.
- 13. Additions to the coastal reserve system and land use zoning have protected some stands of Bangalay Sand Forest from clearing. However, pressures associated with increasing human populations and recreational activity on the coast continue to intensify, especially where stands of the community occur in the vicinity of coastal villages and urban centres, and where new reserves involve the establishment of camping areas and other visitor infrastructure. Disturbance associated with increased human access contributes particularly to habitat degradation, increased frequencies of bushfire ignitions, and weed invasion, posing major threats even on land managed for conservation. In addition to the processes outlined above, activities such as illegal fire wood collection by campers and coastal residents may threaten habitat for vertebrate and invertebrate fauna and disrupt nutrient and carbon cycling. Removal of dead wood and dead trees is listed as a Key Threatening Process under the *Threatened Species Conservation Act (1995)*. These processes may result in a large reduction in ecological function of the community.
- 14. In view of the above, the Scientific Committee is of the opinion that Bangalay Sand Forest of the Sydney Basin and South East Corner bioregions it is likely to become extinct in nature in New South Wales unless the circumstances and factors threatening its survival cease to operate.

Dr LESLEY HUGHES, Chairperson, Scientific Committee

#### References

- Burges A, Drover, DP (1952) The rate of podzol development in sands of the Woy Woy district, N.S.W. Australian Journal of Botany 1, 83-95.
- Keith DA (1996) Fire-driven mechanisms of extinction in vascular plants: a review of empirical and theoretical evidence in Australian vegetation. Proceedings of the Linnean Society of New South Wales 116, 37-78.
- Keith DA, Bedward M (1999). Vegetation of the South East Forest region, Eden, New South Wales. Cunninghamia 6, 1-218.
- Mills K (2000) Rural lands study City of Shellharbour. Nature conservation study. Shellharbour City Council.
- Tindall D, Pennay C, Tozer MG, Turner K, Keith DA (2004) 'Native vegetation map report series. No. 4. Araluen, Batemans Bay, Braidwood, Burragorang, Goulburn, Jervis Bay, Katoomba, Kiama, Moss Vale, Penrith, Port Hacking, Sydney, Taralga, Ulladulla, Wollongong.' NSW Department of Environment and Conservation and NSW Department of Infrastructure, Planning and Natural Resources, Sydney.
- Thackway R, Creswell ID (1995) (eds) 'An interim biogeographic regionalisation of Australia: a framework for establishing the national system of reserves.' (Australian Nature Conservation Agency: Canberra).
- Thomas V, Gellie N, Harrison T (2000) 'Forest ecosystem classification and mapping for the southern Comprehensive Regional Assessment.' NSW National Parks and Wildlife Service, Queanbeyan.

#### **ERRATUM**

THIS Notice of Final Determination was published in *Government Gazette* No. 129 on 21 October 2005 on page 8872, the Final Determination was published on page 8919 of the same publication. These should have been published together. They are now reprinted together correctly:



### **Notice of Final Determination**

under the

Threatened Species Conservation Act 1995

The Scientific Committee established under the *Threatened Species Conservation Act 1995* has made a final determination to insert the following ecological community as an endangered ecological community under that Act and, accordingly, Schedule 1 to that Act is amended by inserting in Part 3 in alphabetical order:

Ribbon Gum – Mountain Gum – Snow Gum Grassy Forest/Woodland of the New England Tableland Bioregion (as described in the final determination of the Scientific Committee to list the ecological community)

Dated, this 6th day of October 2005.

Dr Lesley Hughes Chairperson of the Scientific Committee

#### Copies of final determination and reasons

Copies of the final determination and the reasons for it are available to members of the public (free of charge) as follows:

- (a) on the Internet at www.nationalparks.nsw.gov.au,
- (b) by contacting the Scientific Committee Unit, by post C/- Department of Environment and Conservation, PO Box 1967, Hurstville, 2220, by telephone (02) 9585 6940 or by facsimile (02) 9585 6606,
- (c) in person at the Department of Environment and Conservation Information Centre, Level 14, 59-61 Goulburn St, Sydney.

s05-453-04.p01 Page 1

#### THREATENED SPECIES CONSERVATION ACT 1995

#### Final Determination

THE Scientific Committee, established by the Threatened Species Conservation Act, has made a Final Determination to list Ribbon Gum – Mountain Gum – Snow Gum Grassy Forest/Woodland of the New England Tableland Bioregion as an ENDANGERED ECOLOGICAL COMMUNITY in Part 3 of Schedule 1 of the Act. Listing of endangered ecological communities is provided for by Part 2 of the Act.

The Scientific Committee has found that:

- 1. Ribbon Gum Mountain Gum Snow Gum Grassy Forest/Woodland of the New England Tableland Bioregion is the name given to the ecological community characterised by the assemblage of species listed in paragraph 2 that typically occurs at elevations of 700 1500 m, and is mainly confined to the high undulating basalt plateau with deep, chocolate or krasnozem loam soils (Benson and Ashby 2000). The structure of the community is typically open forest 20 30 m tall, although it may assume the structure of woodland, sometimes less than 12 m tall, in exposed sites or where subject to past clearing or thinning. The understorey contains a sparse stratum of shrubs and a continuous groundcover composed mostly of grasses and herbs.
- 2. Ribbon Gum Mountain Gum Snow Gum Grassy Forest/Woodland of the New England Tableland Bioregion is characterised by the following assemblage of species:

Acacia dealbata Acaena agnipila
Acaena novae-zelandiae Ajuga australis
Ammobium alatum Asperula conferta
Brachyscome Bracteantha bracteata

nova-anglica

Bulbine bulbosa Craspedia variabilis
Cullen tenax Cynoglossum australe
Desmodium varians Dichelachne micrantha
Dichondra repens Dichopogon fimbriatus

Diuris abbreviata Elymus scaber

Epilobium Eucalyptus dalrympleana billardierianum subsp. heptantha Eucalyptus pauciflora Eucalyptus stellulata Eucalyptus viminalis Euchiton gymnocephalus

Exocarpos Galium ciliare

cupressiformis

Geranium solanderi Glycine clandestina
Hybanthus monopetalus
Hypericum gramineum Lachnagrostis filiformis
Lomandra longifolia Luzula densiflora
Pimelea linifolia Poa labillardierei
var. labillardierei

Poa sieberiana Poranthera microphylla

var. sieberiana

Pteridium esculentum
Ranunculus lappaceus
Rumex brownii
Senecio bipinnatisectus
Senecio sp. E
Themeda australis
Veronica calycina

Pultenaea microphylla
Rubus parvifolius
Scleranthus biflorus
Senecio diaschides
Stellaria pungens
Thesium australe
Viola betonicifolia

Wahlenbergia stricta subsp. stricta

- 3. The total species list of the community is larger than that given above, with many species present only in one or two sites, or in low abundance. The species composition of a site will be influenced by the size of the site, recent rainfall or drought conditions and by its disturbance (including grazing, land clearing and fire) history. The number and relative abundance of species will change with time since fire, and may also change in response to changes in fire regimes. At any one time, above-ground individuals of some species may be absent, but the species may be represented below ground in the soil seed banks or as dormant structures such as bulbs, corms, rhizomes, rootstocks or lignotubers. The list of species given above is mainly of vascular plant species, however the community also includes micro-organisms, fungi, cryptogamic plants and a diverse fauna, both vertebrate and invertebrate. These components of the community are poorly documented.
- 4. Ribbon Gum Mountain Gum Snow Gum Grassy Forest/Woodland of the New England Tableland Bioregion is characterised by a tree layer usually c. 20 m tall, reaching up to 30 m in resource-rich sites, but considerably shorter than 20m on exposed or damp sites or where past clearing has removed mature trees. Common overstorey species include *Eucalyptus viminalis* (Ribbon Gum), *E. dalrympleana* subsp. *heptantha* (Mountain Gum), *E. pauciflora* (Snow Gum or White Sallee) and occasionally *E. stellulata* (Black Sallee). The understorey comprises a sparse layer of shrubs

including *Acacia dealbata*, *Pultenaea microphylla* and *Pimelea linifolia* and a dense to very dense grassy ground cover dominated by *Poa sieberiana* var. *sieberiana*, *P.labillardieri* var. *labillardieri*, *Themeda australis* and *Elymus scaber* with herbs such as *Acaena* spp. *Ammobium alatum*, *Asperula conferta*, *Geranium solanderi*, *Ranunculus lappaceus* and numerous other species (Benson and Ashby 2000).

- 5. Ribbon Gum Mountain Gum Snow Gum Grassy Forest/Woodland of the New England Tableland Bioregion provides important habitat for the nationally vulnerable plant species *Thesium australe*, commonly known as 'Austral Toadflax' (Benson and Ashby 2000).
- 6. Ribbon Gum Mountain Gum Snow Gum Grassy Forest/Woodland of the New England Tableland Bioregion is currently known from parts of the Local Government Areas of Armidale Dumaresq, Bellingen, Clarence Valley, Glen Innes Severn, Guyra, Inverell, Tenterfield, Uralla and Walcha but may occur elsewhere in this bioregion. Bioregions are defined in Thackway and Creswell (1995).
- 7. Ribbon Gum Mountain Gum Snow Gum Grassy Forest/Woodland of the New England Tableland Bioregion includes Communities 6 and 7 of Benson and Ashby (2000) and Tableland Grasslands and Woodlands on Basaltic Soils (Vegetation Type 1b, *Eucalyptus viminalis*) of Clarke *et al.* (1995). There may be additional occurrences of the community within and beyond these surveyed areas. Ribbon Gum Mountain Gum Snow Gum Grassy Forest/Woodland belongs to the Tableland Clay Grassy Woodlands vegetation classs (Keith 2004).
- 8. Ribbon Gum Mountain Gum Snow Gum Grassy Forest/Woodland of the New England Tableland Bioregion may co-occur with White Box Yellow Box Blakely's Red Gum Woodland, also listed under the *Threatened Species Conservation Act (1995)*. The two Endangered Ecological Communities may intergrade where they adjoin and in intermediate habitats such as occur in the vicinity of Armidale. All intermediate assemblages are collectively included within the two communities.
- 9. The extent of Ribbon Gum Mountain Gum Snow Gum Grassy Forest/Woodland of the New England Tableland Bioregion prior to European settlement has not been mapped across its entire range. However, in the Guyra District, Benson and Ashby (2000) estimate that 85% of their Map Units 6 and 7 have been cleared, leaving less than 8500 ha, of which less than half still retains a largely native understorey. This indicates a large reduction in geographic distribution of the community. Throughout the range of this community most of the understorey is highly modified, with many weeds present and a reduced native species richness (J. T. Hunter pers. comm.). An unknown area persists as native grassland where the woody component of the community has been eliminated by clearing. Of the area still wooded, much is regrowth after clearing or has had its understorey adversely affected by grazing or weed invasion.
- 10. The remaining stands are severely fragmented by past clearing and further threatened by continuing fragmentation and degradation, high grazing pressure, inappropriate fire regimes and invasion by introduced taxa (Benson and Ashby 2000, Keith 2004). Common introduced taxa include *Hypochaeris radicata*, *Trifolium repens*, *Cirsium vulgare*, *Taraxacum officinale*, *Arenaria leptoclados* and *Petrorhagia nanteullii* (Benson and Ashby 2000). Exotic perennial grasses such as *Eragrostis curvula* and *Andropogon virginicus* also threaten the community at higher altitudes (J. T. Hunter pers. comm.). Grazing pressure within remnant stands may be intense at certain times and high frequency (in some cases, annual) fires are a common management practice, leading to reduced understorey diversity. Most remnants are in poor condition, with some of the best examples now found along roadsides where they are often susceptible to gradual attrition due to road maintenance activities (J. T. Hunter pers. comm.). Collectively these processes represent a large reduction in the ecological function of the community. Clearing of native vegetation, High frequency fire resulting in disruption of life cycle processes in plants and animals and loss of vegetation structure and composition and Invasion of native plant communities by exotic perennial grasses are listed as Key Threatening Processes under the NSW *Threatened Species Conservation Act 1995*.
- 11. The community is poorly represented in conservation reserves with only 17 ha represented in Little Llangothlin Nature Reserve (Benson and Ashby 200).
- 12. In view of the above, the Scientific Committee is of the opinion that Ribbon Gum Mountain Gum Snow Gum Grassy Forest/Woodland of the New England Tableland Bioregion is likely to become extinct in nature in New South Wales unless the circumstances and factors threatening its survival cease to operate.

Dr LESLEY HUGHES, Chairperson, Scientific Committee

#### References

Benson JS, Ashby EM (2000) The natural vegetation of the Guyra 1:100 000 map sheet, New England Tableland Bioregion of New South Wales. Cunninghamia 6, 747-872.

Clarke PJ, White GJ, Beckers D, Williams JB, Whalley RDB, Bruhl JJ, Able E (1995) Survey and Assessment of plant species and vegetation along the proposed EASTLINK powerline corridor between Armidale, New South Wales and Gatton, Queensland. Botany Department, University of New England.

Keith DA (2004) 'Ocean shores to desert dunes: the native vegetation of New South Wales and the ACT'. Department of Environment and Conservation, Hurstville: New South Wales.

Thackway R, Creswell ID (1995) (eds) 'An interim biogeographic regionalisation of Australia: a framework for establishing the national system of reserves.' (Australian Nature Conservation Agency: Canberra).

#### **ERRATUM**

THIS Notice of Final Determination was published in *Government Gazette* No. 129 on 21 October 2005 on page 8874, the Final Determination was published on page 8917 of the same publication. These should have been published together. They are now reprinted together correctly:



### **Notice of Final Determination**

under the

Threatened Species Conservation Act 1995

The Scientific Committee established under the *Threatened Species Conservation Act 1995* has made a final determination to insert the following ecological community as an endangered ecological community under that Act and, accordingly, Schedule 1 to that Act is amended by inserting in Part 3 in alphabetical order:

Themeda grassland on seacliffs and coastal headlands in the NSW North Coast, Sydney Basin and South East Corner Bioregions (as described in the final determination of the Scientific Committee to list the ecological community)

Dated, this 6th day of October 2005.

Dr Lesley Hughes Chairperson of the Scientific Committee

#### Copies of final determination and reasons

Copies of the final determination and the reasons for it are available to members of the public (free of charge) as follows:

- (a) on the Internet at www.nationalparks.nsw.gov.au,
- (b) by contacting the Scientific Committee Unit, by post C/- Department of Environment and Conservation, PO Box 1967, Hurstville, 2220, by telephone (02) 9585 6940 or by facsimile (02) 9585 6606,
- (c) in person at the Department of Environment and Conservation Information Centre, Level 14, 59-61 Goulburn St, Sydney.

s05-454-04.p01 Page 1

#### THREATENED SPECIES CONSERVATION ACT 1995

#### Final Determination

THE Scientific Committee, established by the Threatened Species Conservation Act, has made a Final Determination to list Themeda grassland on seacliffs and coastal headlands in the NSW North Coast, Sydney Basin and South East Corner Bioregions as an ENDANGERED ECOLOGICAL COMMUNITY in Part 3 of Schedule 1 of the Act. Listing of endangered ecological communities is provided for by Part 2 of the Act.

The Scientific Committee has found that:

- 1. *Themeda* grassland on seacliffs and coastal headlands in NSW is an ecological community described by Adam *et al.* (1989). The community is found in the NSW North Coast, Sydney Basin and South East Corner Bioregions, on seacliffs and coastal headlands. The structure of the community is typically closed tussock grassland, but may be open shrubland or open heath with a grassy matrix between the shrubs. The community belongs to the Maritime Grasslands vegetation class of Keith (2004).
- 2. The community is characterised by the following assemblage of species:

Acacia sophorae Banksia integrifolia subsp. integrifolia Glycine clandestina Commelina cyanea Hibbertia scandens Glycine microphylla Isolepis nodosa Kennedia rubicunda Leptospermum laevigatum Lepidosperma spp. Lomandra longifolia Monotoca elliptica Opercularia aspera Pimelea linifolia Poranthera microphylla Sporobolus virginicus Themeda australis Viola banksii Westringia fruticosa

- 3. The total species list of the community is considerably larger than that given above, with many species present at only one or two sites, or in low abundance. The species composition of the site will be influenced by the size of the site, recent rainfall and drought conditions and by its disturbance history (including fire, grazing and land clearing). At any one time, above ground individuals of some species may be absent, but the species may be represented below ground in soil seed banks or as dormant structures such as bulbs, corms, rhizomes, rootstocks or lignotubers. The list of species given above is of the vascular plant species, the community also includes micro-organisms, fungi, cryptogamic plants and a diverse flora. These components of the community are poorly documented.
- 4. Themeda australis is the dominant species in the community. Themeda australis is an extremely widespread species, but in this community may have a distinctive appearance, being prostrate and having glaucous leaves. These features are retained in cultivation and the form is believed to be genetically distinct (SWL Jacobs, pers. comm.). Scattered shrubs occur in many stands, most frequently Pimelea linifolia, Banksia integrifolia and Westringia fruticosa. These and other woody species often have dwarf growth forms. Although a number of woody species are listed as part of the community, these are usually sparsely distributed and may be absent from some stands. Tussocks of Poa poiformis may be found in some stands of the community, but Poa poiformis-dominated tussock grassland is generally found lower on cliffs (closer to the sea and more exposed to spray) and on steeper slopes.
- 5. A number of threatened species occur in some stands of the community, including *Diuris* sp. aff. *chrysantha*, *Pultenaea maritima*, *Rutidosus heterogama*, *Thesium australe* (Cohn 2004) and *Zieria prostrata* (Hogbin 2001). The endangered population of the low growing form of *Zieria smithii* at Diggers Head is found in this community. The community is the major habitat for a number of other species, including *Chamaecrista maritima*, *Plectranthus cremnus* and *Stackhousia spathulata*. The presence of threatened species is a matter which will need to be addressed, on a stand by stand basis in management plans, but the presence of threatened species is not required for definition of the community.
- 6. The community is found on a range of substrates, although stands on sandstone are infrequent and small. Larger stands are found on old sand dunes above cliffs, as for example at Cape Banks and Henry Head in Botany Bay National Park (Adam *et al.* 1989), and on basalt headlands, as for example at Damerals Head in Moonee Beach National Park. Occurrences of the community in northern NSW are discussed by Griffith *et al.* (2003).
- 7. Individual stands of the community are often very small, a few square metres, but at some sites larger stands of up to several hectares or tens of hectares occur. Overall, the community therefore has a highly restricted geographic distribution comprising small, but widely scattered patches.
- 8. Themeda grassland on seacliffs and coastal headlands has been affected by pasture improvement to accommodate livestock grazing to varying degrees throughout its range (e.g. in the Coffs Harbour and Shellharbour-Kiama districts). More recently, the distribution has been depleted by coastal development. While some stands are protected from further land use change, a major threat to the community is posed by invasion by shrubs, both introduced species such as Chrysanthemoides monilifera and Lantana camara, and native species including Acacia sophorae, Banksia integrifolia and Westringia fruticosa. Although native shrubs are a feature of the community, invasion and conversion to dense shrubland has occurred at a number of sites in recent years and this may threaten the persistence of grassland elements in the community. This may reflect changed fire regimes and reduced grazing pressure (including by rabbits). A further major threat is associated with recreational use, with weed invasion and erosion occurring adjacent to footpaths and

- from use of off-road vehicles. Collectively, these processes may result in a large reduction of the ecological function of the community.
- 9. In view of the highly restricted distribution, small patch size and ongoing threats to the community, the Scientific Committee is of the opinion that Themeda grassland on seacliffs and coastal headlands in the NSW North Coast, Sydney Basin and South East Corner Bioregions is likely to become extinct in nature in New South Wales unless the circumstances and factors threatening its survival cease to operate.

Dr LESLEY HUGHES, Chairperson, Scientific Committee

#### References

- Adam P, Stricker P, Wiecek BM, Anderson DJ (1989) The vegetation of seacliffs and headlands in New South Wales, Australia. *Australian Journal of Ecology* **14**, 515-547.
- Cohn JS (2004) Effects of slashing and burning on *Thesium australe* R Brown (Santalaceae) in Coastal grasslands of NSW. Proceedings of the Linnean Society of New South Wales **125**, 57-65.
- Griffith SJ, Bale C, Adam P, Wilson R (2003) Wallum and related vegetation on the NSW North Coast: description and phytosociological analysis. *Cunninghamia* **8**, 202-252.
- Hogbin PM (2001) Conservation outcomes arising form research into the population genetics, taxonomy and reproductive ecology of the endangered plant *Zieria prostrata* PhD, the Australian National University, Australia.
- Keith DA (2004) 'Ocean shores to desert dunes: The native vegetation of New South Wales and the ACT.' NSW Department of Environment and Conservation. Sydney.

### **OFFICIAL NOTICES**

### **Appointments**

#### ABORIGINAL LAND RIGHTS ACT 1983

#### Notice

I, the Honourable Milton Orkopoulos, M.P., Minister for Aboriginal Affairs, following approval by the New South Wales Aboriginal Land Council, do, by this notice pursuant to section 231 (2) of the Aboriginal Land Rights Act 1983 (the Act), extend the appointment of Mr Terry LAWLER as Administrator to the Purfleet-Taree Local Aboriginal Land Council for a maximum period of six (6) calendar months, effective from 7 October 2005. During the period of his appointment, the Administrator will have all of the functions of a Local Aboriginal Land Council as specified in section 52 (1) of the Act and any other duties as specified by the agreed terms of appointment. The Administrator's remuneration is not to exceed \$60,000 dollars, excluding GST.

Signed and sealed this 26th day of October 2005.

MILTON ORKOPOULOS, M.P., Minister for Aboriginal Affairs

GOD SAVE THE QUEEN

#### ABORIGINAL LAND RIGHTS ACT 1983

Notice

I, the Honourable Milton Orkopoulos, M.P., Minister for Aboriginal Affairs, following approval by the New South Wales Aboriginal Land Council, do, by this notice pursuant to section 231 (1) of the Aboriginal Land Rights Act 1983 (the Act), appoint Mr Barry JAMESON as Administrator to the Ashford Local Aboriginal Land Council for a maximum period of six (6) calendar months effective from the 10 September 2005. During the period of his appointment, the Administrator will have all of the functions of a Local Aboriginal Land Council as specified in section 52 (1) of the Act and any other duties as specified by the agreed terms of appointment. The Administrator's remuneration is not to exceed \$50,000.00 dollars (excluding GST).

Signed and sealed this 29th day of October 2005.

MILTON ORKOPOULOS, M.P., Minister for Aboriginal Affairs

GOD SAVE THE QUEEN

#### **CARRINGTON CENTENNIAL TRUST**

Appointment of trustees

HER Excellency the Governor, with the advice of the Executive Council, pursuant to the provisions of the Deed of Gift of the Carrington Centennial Trust and the By-Laws and Rules of the Carrington Centennial Nursing Home, has approved the appointment of:

- Richard CLIFTON of 110 Cummins Road, Menangle NSW 2568; and
- Aleksander K. JANKOWSKI of 15 Crana Road, Camden NSW 2570

as trustees of the Carrington Centennial Trust with effect on and from 2 November 2005.

JOHN HATZISTERGOS, M.L.C., Minister for Health

#### CRIMES (ADMINISTRATION OF SENTENCES) ACT 1999

Parole Board Re-appointment of Member

HER Excellency the Governor, with the advice of the Executive Council and pursuant to the provisions of the Crimes (Administration of Sentences) Act 1999, has approved the re-appointment of John HAIGH as a community member of the Parole Board for a period of three (3) years dating on and from 15 September 2005 until 14 September 2008.

TONY KELLY, M.L.C., Minister for Justice

# LAW ENFORCEMENT (POWERS AND RESPONSIBILITIES) ACT 2002

Appointment of authorised officers

I, ROBERT JOHN DEBUS, Attorney General, pursuant to paragraph (c) of the definition of "authorised officer" contained in section 3 (1) of the Law Enforcement (Powers and Responsibilities) Act 2002, declare that the occupants of the following positions are authorised officers on and from 1 December 2005:

All officers employed within the Attorney General's Department, within a court registry, holding a position of Clerk Grade 5/6 and above.

BOB DEBUS, M.P., Attorney General

### **Department of Lands**

#### ARMIDALE OFFICE

108 Faulkner Street, Armidale NSW 2350 Phone: (02) 6772 5488 Fax (02) 6771 5348

#### **ROADS ACT 1993**

#### **ORDER**

Transfer of a Crown road to a Council

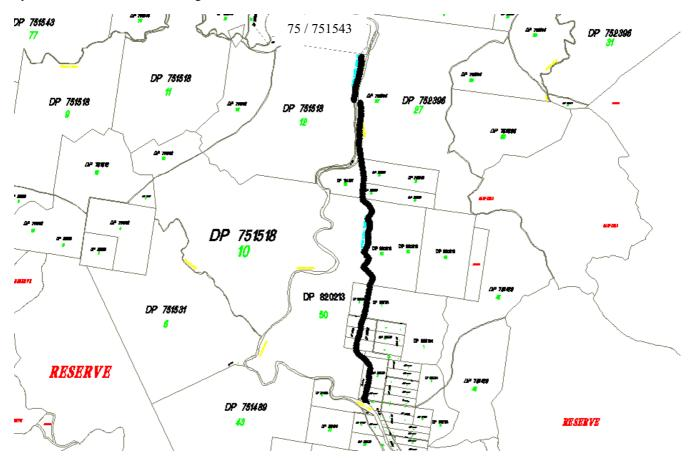
IN pursuance of the provisions of section 151, Roads Act 1993, the Crown roads specified in each schedule 1 are transferred to the Roads Authority specified in the corresponding schedule 2 hereunder, as from the date of publication of this notice and as from that date, the roads specified in each schedule 1, cease to be Crown roads.

TONY KELLY, M.L.C., Minister for Lands.

#### SCHEDULE 1

Parishes – Goolamanger, Sistova and Bajimba; Counties – Clive and Drake Land District and L.G.A. – Tenterfield

The Crown road known as Upper Rocky River Road commencing at the southern boundary of Lot 75, DP 751543 and extending in a generally southerly direction to its junction with the Timbarra River within Lot 38, DP 751489, as shown by black colour on the on the diagram hereunder.



SCHEDULE 2

Roads Authority: Tenterfield Shire Council

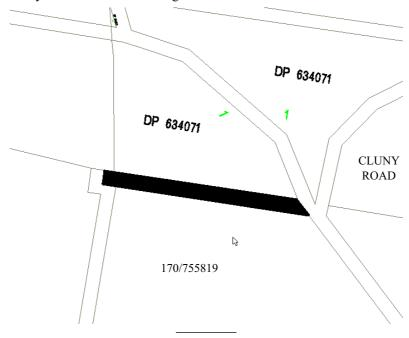
File No.: AE05 H 136

Councils Reference: Tony Larkin

#### SCHEDULE 1

Parish – Duval; County – Sandon Land District – Armidale; L.G.A. – Armidale Dumaresq

The Crown road known as Tallawong Lane commencing at its intersection with Cluny Road and extending westerly for about 310 metres, as shown by black colour on the diagram hereunder.



SCHEDULE 2

Roads Authority: Armidale Dumaresq Council

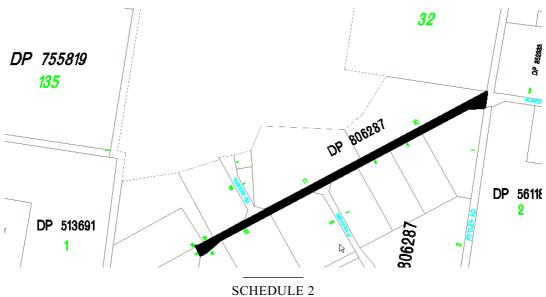
File No.: AE05 H 136

Councils Reference: ADH:TH:A05/2516

#### SCHEDULE 1

Parish – Duval; County – Sandon Land District – Armidale; L.G.A. – Armidale Dumaresq

The Crown road known as Coluche Road commencing at its intersection with Fittler Road and extending south westerly to its end, as shown by black colour on the on the diagram hereunder.



Roads Authority: Armidale Dumaresq Council

File No.: AE05 H 136

Councils Reference: ADH:TH:A03/1072-05/2789

#### **DUBBO OFFICE**

# 142 Brisbane Street (PO Box 865), Dubbo NSW 2830 Phone: (02) 6841 5200 Fax: (02) 6841 5231

# REVOCATION OF RESERVATION OF CROWN LAND

PURSUANT to section 90 of the Crown Lands Act 1989, the reservation of Crown land specified in Column 1 of the Schedule hereunder is revoked to the extent specified opposite thereto in Column 2 of the Schedule.

TONY KELLY, M.L.C., Minister for Lands.

### SCHEDULE

COLUMN 1 COLUMN 2
Land District: Dubbo The part being

Local Government Area: Lot PT 11, DP 1090052,
Dubbo City Council Parish Dubbo,
Locality: North Dubbo County Lincoln
Reserve No. 24307 of an area of 3188m<sup>2</sup>

Public Purpose: Police

Purposes

Notified: 27 June 1896 Lot 10, DP 1090052,

Parish Dubbo, County Lincoln Lot PT 11, DP 1090052, Parish Dubbo, County Lincoln File Reference: DB02 R 17/1

Note: It is proposed to Dispose of that Part of Lot 11 formerly

comrising part of Lot 701 in DP 1020026 to PCYC

# REVOCATION OF RESERVATION OF CROWN LAND

PURSUANT to section 90 of the Crown Lands Act 1989, the reservation of Crown land specified in Column 1 of the Schedule hereunder is revoked to the extent specified opposite thereto in Column 2 of the Schedule.

TONY KELLY, M.L.C., Minister for Lands.

#### **SCHEDULE**

COLUMN 1 COLUMN 2

Land District: Coonabarabran
Local Government Area:
Warrumbungle Shire Council
Locality: Neible
Reserve No. 94044

The part being
Lot 113, DP 724593,
Parish Neible,
County Napier
of an area of 164.4ha

Public Purpose: Future Public

Requirements

Notified: 12 December 1980

Lot 113, DP 724593,

Parish Neible, County Napier

Lot 26, DP 754978,

Parish Neible, County Napier

Lot 25, DP 754978,

Parish Neible, County Napier File Reference: DB88 H 275

Note: It is intended to dispose of Lot 113 by way of Private

Treaty Sale to W A McGrath

#### **GRAFTON OFFICE**

76 Victoria Street (Locked Bag 10), Grafton NSW 2460 Phone: (02) 6640 2000 Fax: (02) 6640 2035

#### **ROADS ACT 1993**

Order

Transfer of a Crown Road to a Council

IN pursuance of the provisions of section 151, Roads Act 1993, the Crown roads specified in Schedule 1 is hereby transferred to the Roads Authority specified in Schedule 2 hereunder, as from the date of publication of this notice and as from the date, the road specified in schedule 1, ceases to be Crown road.

TONY KELLY, M.L.C., Minister for Lands.

#### SCHEDULE 1

Parish – Woodford; County – Clarence Land District – Grafton; Shire – Clarence Valley Council

Description: Crown road commencing at the southeast boundary of Lot 51, DP 1082007 and extending southwesterly to the southwestern boundary of Lot 2, DP 1011955 and adjoining Woodford Dale Road.

#### **SCHEDULE 2**

Roads Authority: Clarence Valley Council (P00901) Department of Lands Reference: GF04 H 503

#### **ERRATUM**

IN the notice appearing in the NSW *Government Gazette* No. 126, Folio 8804, dated 14 October 2005 under the heading "Appointment of Corporation to Manage Reserve Trust", in Column 1 of the notice, replace "North Coast Ministerial Corporation Reserve Trust" with, "Lands Administration Ministerial Corporation".

TONY KELLY, M.L.C., Minister for Lands

#### MAITLAND OFFICE

Corner Newcastle Road and Banks Street (PO Box 6), East Maitland NSW 2323 Phone: (02) 4934 2280 Fax: (02) 4934 2252

#### REVOCATION FOR RESERVATION OF **CROWN LAND**

#### PURSUANT to section 90 (1) of the Crown Lands Act 1989, the reservation of Crown land specified in Column 1 of the Schedule hereunder is revoked to the extent specified

opposite thereto in Column 2 of the Schedule.

TONY KELLY, M.L.C., Minister for Lands.

#### REVOCATION FOR RESERVATION OF **CROWN LAND**

PURSUANT to section 90 (1) of the Crown Lands Act 1989, the reservation of Crown land specified in Column 1 of the Schedule hereunder is revoked to the extent specified opposite thereto in Column 2 of the Schedule.

> TONY KELLY, M.L.C., Minister for Lands

#### **SCHEDULE**

COLUMN 1

Land District: Newcastle Local Government Area:

Port Stephens Locality: Cromarty Bay Reserve No: 56146

Public Purpose: from Sale or

Lease Generally Notified: 11 May 1923

File Reference: MD01 H 239

#### COLUMN 2

That part being within: Lots 1 and 2, DP 1057448 Parish: Tomaree

County: Gloucester Area: 273.7 square metres

#### COLUMN 1

Land District: Newcastle Local Government Area: Port Stephens

Locality: Cromarty Bay Reserve No: 93630

Public Purpose: for Future **Public Requirements** 

Notified: 12 September 1980 File Reference: MD01 H 239

#### **SCHEDULE**

COLUMN 2

That part being within: Lot 387, DP 753204 Parish: Tomaree County: Gloucester Area: 556.4 square metres

#### NOWRA OFFICE 5 O'Keefe Avenue (PO Box 309), Nowra NSW 2541 Phone: (02) 4428 6900 Fax: (02) 4428 6988

#### WOONONA BULLI SCHOOL OF ARTS

#### Appointment of Trustee

IT is hereby notified for general information that the offices of Ms Carol Joy Fleming and Messrs Richard Owen Fleming and Christian Fleming as trustees of the land held for the purposes of a School of Arts at Woonona were declared vacant and that the undermentioned association was elected as the sole trustee at a special general meeting of members held in accordance with the provisions of section 14 of the Trustees of Schools of Arts Enabling Act 1902. I, therefore, as Minister for Lands, in pursuance of the powers given me in the same section, hereby approve of the undermentioned association to be the sole trustee of the aforesaid institution, namely: Woonona Bulli School of Arts Incorporated. File: NA89 R 4

> TONY KELLY, M.L.C., Minister for Lands

#### SYDNEY METROPOLITAN OFFICE

### Level 12, Macquarie Tower, 10 Valentine Avenue, Parramatta 2150 (PO Box 3935, Parramatta NSW 2124)

Phone: (02) 8836 5300 Fax: (02) 8836 5365

#### APPOINTMENT OF CORPORATION TO MANAGE RESERVE TRUST

PURSUANT to section 95 of the Crown Lands Act 1989, the corporation specified in Column 1 of the Schedule hereunder is appointed to manage the affairs of the reserve trust specified opposite thereto in Column 2, which is trustee of the reserve referred to in Column 3 of the Schedule.

> TONY KELLY, M.L.C.. Minister for Lands

#### **SCHEDULE**

COLUMN 3 COLUMN 1 COLUMN 2 Eramboo World Eramboo

Studies Centre (R1011068) Pty Limited Reserve Trust Reserve 1011068 for Public Recreation and **Environmental Protection** notified in the Government

Gazette this day. File No.: MN05 R 41

#### ESTABLISHMENT OF RESERVE TRUST

PURSUANT to section 92 (1) of the Crown Lands Act, 1989, the reserve trust specified in Column 1 of the Schedule hereunder is established under the name stated in that column and is appointed as trustee of the reserve opposite thereto in Column 2 of the Schedule.

> TONY KELLY, M.L.C., Minister for Lands

#### **SCHEDULE**

COLUMN 1 COLUMN 2

Eramboo (R1011068) Reserve 1011068 for Public

Reserve Trust Recreation and

> **Environmental Protection** notified in the Government

Gazette this day. File No.: MN05 R 41

#### APPOINTMENT OF COPORATION TO MANAGE RESERVE TRUST

PURSUANT to section 92 (6B) of the Crown Lands Act 1989, the corporation specified in Column 1 of the Schedule hereunder is appointed to manage the affairs of the reserve trust specified opposite thereto in Column 2 for that part of the reserve referred to in Column 3 of the Schedule.

This appointment acknowledges that the corporation that was appointed in the Government Gazette of 30 May 2003 to manage the affairs of the reserve trust specified in Column 2 hereunder will now have the function of managing the balance of Reserve 1004608 i.e. excluding the part referred to in Column 3 of the Schedule.

> TONY KELLY, M.L.C., Minister for Lands

#### **SCHEDULE**

COLUMN 1 COLUMN 2 COLUMN 3

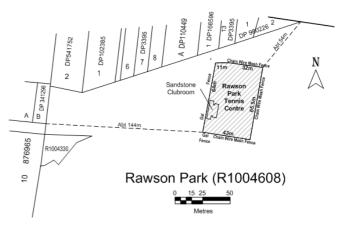
Lands Rawson Park Administration (R1004608) Ministerial Reserve Trust Corporation

Part Reserve No. 1004608 for the public purpose of public recreation and environmental protection notified in the Government Gazette of 30 May 2003 being the tennis court complex comprising four tennis courts, a clubhouse

and surrounding enclosed land having an area of about 2780m<sup>2</sup> as shown by hatching on diagram

hereunder.

File No.: MN81 R 85/3



#### RESERVATION OF CROWN LAND

PURSUANT to section 87 of the Crown Lands Act, 1989, the Crown land specified in Column 1 of the Schedule hereunder is reserved as specified opposite thereto in Column 2 of the Schedule.

> TONY KELLY, M.L.C., Minister for Lands

Reserve No. 1011068 for

**Environmental Protection** 

the purpose of Public

Recreation and

#### **SCHEDULE**

COLUMN 1 COLUMN 2

Land District: Metropolitan Parish: Broken Bay

County: Cumberland

Locality: Terrey Hills Local Government Area:

Warringah

Lot: 233, DP752017

Area: 1.335 ha

Torrens Title Identifier: 233/752017

File No.: MN05 R 41

Reserve No. 87558 notified 12 December 1969 for future public requirements is automatically revoked by this

#### NOTIFICATION OF CLOSING OF ROAD

IN pursuance of the provisions of the Roads Act, 1993, the road hereunder specified is closed and the road ceases to be public road and the rights of passage and access that previously existed in relation to the road are extinguished.

> TONY KELLY, M.L.C., Minister for Lands

#### **Descriptions**

Land District - Picton; L.G.A. - Campbelltown

Lot 1, DP 1086235 at Eschol Park, Parish St Peter (Sheet 1), County Cumberland. MN04 H 92

Notes: (1) On closing, title for the land in lot 1 remains vested in Campbelltown City Council as operational

> (2) The road is closed subject to the easement to drain water 3 wide as shown in DP 1086235.

#### APPOINTMENT OF TRUST BOARD MEMBERS

PURSUANT to section 93 of the Crown Lands Act 1989, the persons whose names are specified in Column 1 of the Schedule hereunder are appointed, for the terms of office specified in that Column, as members of the trust board for the reserve trust specified opposite thereto in Column 2, which has been established and appointed as trustee of the reserve referred to opposite thereto in Column 3 of the Schedule.

> TONY KELLY, M.L.C., Minister for Lands

> > COLUMN 3

#### **SCHEDULE**

COLUMN 1 Robert Edward McKEOWN (new member) John Joseph **MORRIS** 

(new member)

COLUMN 2 Wentworth Park Sporting Complex Trust

Area at Glebe proclaimed a public park in the Government Gazette of 10 November 1885 Dedication No: D500010 Torrens title identifier: 678/729635

For the period ending on 26 May 2010 (File: 04/1239)

#### **TAMWORTH OFFICE** 25-27 Fitzroy Street (PO Box 535), Tamworth NSW 2340 Fax: (02) 6766 3805 Phone: (02) 6764 5100

#### **ROADS ACT 1993**

Order

Transfer of Crown Road to Council

IN pursuance of provisions of section 151, Roads Act 1993, The Crown public roads specified in Schedule 1 are transferred to the Roads Authority specified in Schedule 2 hereunder, as from the date of publication of this notice and as from that date, the roads specified in Schedule 1 cease to be Crown public road.

> TONY KELLY, M.L.C., Minister for Lands

#### SCHEDULE 1

Parish - Nangahrah; County - Darling Land District - Tamworth; L.G.A – Tamworth Regional Council

Crown public road of 20.115 metres wide and described as within and separating Lot 56 from Lot 53 in DP 752195; North and East of Lot 54 in DP 752195; part separating Lot 9 in DP 752195 from Lot 22 in DP 801033 (that part not already Council Public Road).

#### SCHEDULE 2

Roads Authority: Tamworth Regional Council

File No: TH87 H 17

### **Department of Natural Resources**

#### WATER ACT 1912

AN application for a licence under Part 5 of the Water Act 1912, as amended has been received from:

RAYMOND JOHN HENWOOD for a proposed artesian bore, Lot 4196, DP766763, Parish of Braltchee, County of Narran for stock and domestic purposes (new license) 80BL242017

RAYMOND JOHN HENWOOD for a proposed artesian bore, Lot 3269, DP765494 Parish of Terra Walka, County of Narran for stock and domestic purposes (new license) 80BL243090

Any inquires regarding the above should be directed to the undersigned (telephone (02) 6764 6809).

Formal objections with grounds stating how your interests may be affected must be lodged by Thursday 1 December 2005, as prescribed by the Act. GA2:494472

TONY HALL,

Senior Natural Resource Officer (Resource Access)

Department of Natural Resources, PO Box 550, Tamworth NSW 2340

#### WATER ACT 1912

AN application under Part 2, being within a proclaimed (declared) local area under section 20E (2) of the Water Act 1912, as amended.

An application for an amended authority within a proclaimed local area as generally described hereunder has been received as follows:

MacIntyre-Dumaresq River Valley

William John SEERY, Ada SEERY, Richard James SEERY, Ian John SEERY, Stephen Paul SEERY, Michael William SEERY and Gregory John Arthur Morris for two (2) pumps and a diversion channel, pipe and gate on the Macintyre River on Lot 9, DP750503 and two (2) diversion pipes and gates on Part Lot 18, DP750503, all Parish of Tycawina, County of Benarba for water supply for stock and domestic purposes and irrigation of 2,918.5 hectares. This application seeks to amend 90SA11734 to include 81 hectares (486 megalitres) of existing Macintyre River entitlement. L.O. Papers 90SA11744. GA2472236.

Written objections to the application specifying the grounds thereof may be made by any statutory authority or local occupier within the proclaimed (declared) area, whose interest may be affected and must be lodged with the Department's Manager, Resource Access, Tamworth within 28 days as specified in the Act.

GEOFF CAMERON, Manager Resource Access

Department of Natural Resources, PO Box 550, Tamworth NSW 2340

#### WATER ACT 1912

APPLICATIONS under Part 2, within proclaimed (declared) local areas under section 5 (4) of the Water Act 1912.

Applications for a new authority for Joint Water Supply under section 20 for works within a proclaimed (declared) area as generally described hereunder have been received from:

#### Macquarie River Valley

GORDON WEDLOCK PRIESTLEY AND DUNCAN JAMES PRIESTLEY for a pump on the Macquarie River, Lot 10, DP 751574, Parish of Geera, County of Clyde for water supply for stock purposes and irrigation of 162 hectares (winter cereals and cotton) (replacing existing entitlement due to change to pump site location) (80SA10632).

WATERMAN PASTORAL CO PTY LIMITED and MARISMAS INVESTMENTS PTY LIMITED for a pump on the Macquarie River, Lot 25, DP 42186, Parish of Pullingarwarina, County of Gregory for water supply for stock and domestic purposes and irrigation of 648 hectares (summer and winter sown crops) (replacing existing entitlement due to a reduction from 3 pumps to 1 pump of the same extraction capacity) (80SA10633).

Written objections to the applications specifying grounds thereof, may be made by any statutory authority or local occupier within the proclaimed local (declared) area and must be lodged with the Departments Regional Office at Dubbo, within twenty-eight (28) days as prescribed by the Act.

AN application for a licence under Part 5 of the Water Act 1912, as amended has been received from:

MAX GEORGES LEFEBVRE AND LOUISE GRAY LEFEBVRE for a proposed artesian bore, Lot 11, DP604040, Parish of Yarragoora, County of Leichhardt for water supply for stock and domestic purposes to the occupiers of Lots 23, 44 and 47, DP 754203 and Lots 481 and 482, DP 817455, Parish of Dinoa, County of Leichhardt and Lots 1, 15, 20, 21, 33, 48, 49, 50, 51, 52, 53, 54 and 55, DP 754278, Lot 8, DP 604039, Lots 10 and 11, DP 604040, Lots 341 and 342, DP 827309, Parish of Yarragoora, County of Leichhardt. (replacing abandoned bore number 4059) (in lieu of advert dated 22 August 2005) (80BL242885).

Written objections to the applications specifying grounds of how your interests may be affected may be made by any statutory authority or local occupier within the proclaimed local (declared) area and must be lodged with the Departments Office at Dubbo, by the 18 November 2005 as prescribed by the Act.

Any inquiries regarding the above should be directed to the undersigned (telephone 6884 2560). GA2: 306738

FRED HUNDY, Water Access Manager, Macquarie

Department of Natural Resources, PO Box 717, Dubbo NSW 2830

#### WATER ACT 1912

AN application under Part 2, being within a proclaimed (declared) local area under section 10 of the Water Act 1912, as amended.

An application for a licence within a proclaimed local area as generally described hereunder has been received as follows:

#### MacIntyre River Valley

Douglas Howard JOHNSTON for a pump on Frying Pan Creek on Lot 138, DP 750079, Parish of Burgundy, County of Arrawatta for water supply for irrigation of 10.25 hectares (52 megalitres). Application seeks to split an existing entitlement into two (2) entitlements – no increase in entitlement. L.O. Papers 90SL100871. GA2472236

Written objections to the application specifying the grounds thereof may be made by any statutory authority or local occupier within the proclaimed (declared) area, whose interest may be affected and must be lodged with the Department's Manager, Resource Access, Tamworth within 28 days as specified in the Act.

GEOFF CAMERON, Manager Resource Access

Department of Natural Resources, PO Box 550, Tamworth NSW 2340

#### WATER ACT 1912

APPLICATION for a license under Part 2 of the Water Act 1912 being within a Proclaimed (declared) Local Area under section 5 (4) of the Act.

An application for a license under section 10 of Part 2 of the Water Act 1912, has been received as follows:

#### Lachlan River Valley

ALFALFA (CANOWINDRA) PTY LIMITED for 2 pumps on the Belubula River on Lots 196 and 34, DP 750175, Parish of Nanami, County of Ashburnham for irrigation of 100 hectares (lucerne) (existing works) (new licence – combining existing entitlements) (GA2:466391) (Ref: 70SL091054)

Written objections specifying grounds thereof, may be made by any statutory authority or local occupier within the proclaimed local area whose interests may be effected, must be lodged with the Department within 28 days of the date of this publication as prescribed by the Act.

VIV RUSSELL, Resource Access Manager

Department of Natural Resources, Central West Region, PO Box 136, Forbes NSW 2871

### **Department of Primary Industries**

#### **FISHERIES MANAGEMENT ACT 1994**

FISHERIES MANAGEMENT (AQUACULTURE)
REGULATION 2002

Clause 37 (3) – Notice of Granting of Class 1 Aquaculture Lease

THE Minister has granted the following Class 1 Aquaculture Lease:

OL96/051 within the estuary of Port Stephens having an area of 4.9519 hectares to Alldinga Pty Ltd of Oyster Cove NSW, for a term of 15 years expiring on 26 May 2020.

ANTHONY HURST,

A/Director, Fisheries Management, Agriculture and Fisheries Division, NSW Department of Primary Industries

#### **FISHERIES MANAGEMENT ACT 1994**

FISHERIES MANAGEMENT (AQUACULTURE)
REGULATION 2002

Clause 39 (4) – Notice of Aquaculture Lease Renewal

THE Minister has renewed the following class 1 Aquaculture Leases:

OL74/214 within the estuary of Merimbula Lake, having an area of 0.6078 hectares to Aquaculture Enterprises Pty Ltd of Pambula NSW, for a term of 15 years expiring on 7 July 2020.

OL56/062 within the estuary of the Clyde River, having an area of 0.9345 hectares to Constantinos Yiannaros of Surfside NSW, for a term of 15 years expiring on 11 April 2021.

OL75/003 within the estuary of Merimbula Lake, having an area of 8.4280 hectares to Jack Cole of Merimbula NSW, for a term of 15 years expiring on 4 August 2020.

OL60/153 within the estuary of the Bellinger River, having an area of 0.7812 hectares to Eric and Deborah Lindsay of Urunga NSW, for a term of 15 years expiring on 3 September 2020.

OL74/158 within the estuary of Wallis Lake, having an area of 0.7484 hectares to Polson Oysters Pty Ltd of Old Bar NSW, for a term of 15 years expiring on 31 March 2020.

OL96/057 within the estuary of the Manning River, having an area of 0.5538 hectares to Polson Oysters Pty Ltd of Old Bar NSW, for a term of 15 years expiring on 5 April 2020.

OL74/271 within the estuary of Wallis Lake, having an area of 0.7863 hectares to Polson Oysters Pty Ltd of Old Bar NSW, for a term of 15 years expiring on 1 December 2019.

OL68/205 within the estuary of Brisbane Waters, having an area of 1.0643 hectares to Gary and Dawn Hoare of Green Point NSW, for a term of 15 years expiring on 3 November 2020.

OL74/144 within the estuary of the Pambula River, having an area of 1.4889 hectares to Raymond and Christine Tynan of Eden NSW, for a term of 15 years expiring on 25 June 2020.

OL74/125 within the estuary of the Pambula River, having an area of 0.9224 hectares to Raymond and Christine Tynan of Eden NSW, for a term of 15 years expiring on 26 July 2020.

AL02/028 within the estuary of Merimbula Lake, having an area of 1.1642 hectares to Mervyn and Judith Hansen, Kellie Knight and Nicole Corone of Pambula NSW, for a term of 15 years expiring on 23 January 2020.

AL02/029 within the estuary of Merimbula Lake, having an area of 1.2057 hectares to Mervyn and Judith Hansen, Kellie Knight and Nicole Corone of Pambula NSW, for a term of 15 years expiring on 23 January 2020.

AL02/030 within the estuary of Merimbula Lake, having an area of 1.2051 hectares to Mervyn and Judith Hansen, Kellie Knight and Nicole Corone of Pambula NSW, for a term of 15 years expiring on 23 January 2020.

OL60/161 within the estuary of the Manning River, having an area of 1.6638 hectares to Clift Oysters Pty Ltd of Tuncurry NSW, for a term of 15 years expiring on 29 August 2020.

OL75/124 within the estuary of Wallis Lake, having an area of 0.8360 hectares to Graham Barclay of Forster NSW, for a term of 15 years expiring on 25 July 2021.

ANTHONY HURST,

A/Director, Fisheries Management, Agriculture and Fisheries Division, NSW Department of Primary Industries

#### PLANT DISEASES ACT 1924

Section 5A

Order OR89

Order lessening the risk posed by the pest potato cyst nematode

- I, Ian MacDonald, M.L.C., Minister for Primary Industries, pursuant to section 5A of the Plant Diseases Act 1924 ("the Act"), for the purpose of lessening the risk posed by the pest potato cyst nematode, by this Order, in regard to the part of the State specified in Schedule 1 ("the Property"):
- 1. require an appropriate person to prohibit:
  - (a) the excavation or disturbance of any part of the area of land that is described in Schedule 2, being the site at which certain potato waste was buried ("the Burial Site");
  - (b) the removal from the Property of any soil from the Burial Site; and
  - (c) from being grown on the Property, any plant that is a host plant for the pest potato cyst nematode, being any plant listed in Schedule 3 ("Host Plant");
- 2. require an appropriate person to give to an inspector written notice of a proposed change of ownership or occupancy of the Property at least 14 days before the change of ownership or occupancy of the Property.

**Definitions:** 

In this Order:

"appropriate person" means:

- (a) an owner or occupier of the Property;
- (b) a person in possession of any soil from the Burial Site.

"inspector" means an inspector appointed under the Act.

#### SCHEDULE 1 – The Property

The property described as 665 Bents Basin Road, Wallacia in the State of New South Wales and having Folio Identifier 2/814869.

#### SCHEDULE 2 - The Burial Site

The area of land on the Property bounded by the coordinates set out below:

Northing	Easting	Point
6243689.271	281489.2087	NW
6243650.81	281486.5681	SW
6243640.312	281539.4392	SE
6243677.197	281544.2867	NE

The above coordinates are in the UTM AMG Z56 projection, based on the 'Australian Geodetic Datum 1966' (commonly called 'AGD66') notified in the Commonwealth *Government Gazette* No. 84 on 6 October 1966 at page 4984.

#### SCHEDULE 3 - Host Plant

Potato (Solanum spp)

Tomato (Lycopersicon spp)

Egg Plant (Solanum melongena)

Night Shades (Solanum spp)

#### IAN MACDONALD, M.L.C., Minister for Primary Industries

Note: Pursuant to section 13 (1B) (c) of the Act, an inspector will conduct inspections of the Property for a period of 4 years from the date of this Order for the purpose of determining whether the obligations imposed by this Order have been discharged.

#### **PLANT DISEASES ACT 1924**

OR89: Order under section 13A

- I, Ian MacDonald, M.L.C., Minister for Primary Industries:
- 1. pursuant to section 3 (2) of the Plant Diseases Act 1924, revoke Order (OR87) published in *Government Gazette* of 15 April 2005, Gazette No. 47 on page 1437, and
- pursuant to section 13A of the Plant Diseases Act 1924, am of the opinion that this Order is necessary to avoid an adverse effect on trade in fruit:
  - (a) authorise an inspector to enter all land or premises with a frontage to or access from a street which is within an urban 60 km an hour or less speed limit zone in the towns specified in Schedule One to carry out the fruit fly treatment specified in Schedule Two, to control the pest Queensland Fruit Fly, and

(b) provide that the process for objecting to the carrying out of fruit fly treatment is as specified in Schedule Three.

# SCHEDULE 1 Specified towns

Barellan	Howlong
Barham	Jerilderie
Barooga	Kamarah
Berrigan	Leeton
Broken Hill	Mathoura
Corowa	Merriwagga
Darlington Point	Menindee
Deniliquin	Moama
Finley	Mulwala
Goolgowi	Narrandera
Griffith	Tocumwal
Grong Grong	Wamoon
Hay	Yanco
Hillston	Yenda

#### SCHEDULE 2

#### Fruit fly treatment

In this Order:

fruit fly treatment means any one or a combination of the following:

(a) Fruit fly bait spraying:

An insecticide plus protein autolysate extract is applied to plant foliage as a spot spray from a backpack spray unit.

Note: The registered insecticide is Hy-Mal® that has the active constituent "maldison". The protein autolysate extract is Natflav 500®. Australian Pesticides and Veterinary Medicines Authority permit number: PER7364.

(b) Cover spray of fruit trees:

An insecticide spray is applied to plant foliage and fruit as a mist spray from a backpack spray unit or by a powered spray unit.

Note: The registered insecticide is Lebaycid® that has the active constituent "fenthion".

(c) The release of sterile Queensland Fruit Fly.

#### SCHEDULE 3

Objection to fruit fly treatment authorised by order

- 1. An occupier of land or premises on which fruit fly treatment is authorised by this Order to be carried out may object to the carrying out of the fruit fly treatment.
- 2. An objection must:
  - (a) be in writing addressed to the Director-General of the NSW Department of Primary Industries, and
  - (b) identify the property concerned, the name and contact details of the person objecting.
- 3. An objection will only be considered if it is:
  - (a) received by the Regional Director of Agriculture and Fisheries (Murrumbidgee/Murray Region) NSW Department of Primary Industries, Yanco Agricultural Institute, Private Mail Bag, Yanco NSW, 2703 before the time that an inspector attends

the property to undertake the work and in any event by 18 November 2005, or

(b) given to an inspector who, for the purpose of carrying out the fruit fly treatment, has entered the land or premises of the person objecting to the fruit fly treatment being carried out.

Note: This Order remains in force for 6 months from the date of its making.

Dated this 29th day of October 2005.

IAN MACDONALD, M.L.C., Minister for Primary Industries

#### **EXHIBITED ANIMALS PROTECTION ACT 1986**

Appointment of Member Exhibited Animals Advisory Committee

I, Ian MacDonald, M.L.C., Minister for Primary Industries, pursuant to section 6 (3) and 6 (4) (a) of the Exhibited Animals Protection Act 1986, appoint Matthew CRANE to the Exhibited Animals Advisory Committee, for a three year term of office commencing 14 January 2006.

Dated this 23rd day of September 2005.

IAN MACDONALD, M.L.C., Minister for Primary Industries

#### **EXOTIC DISEASES OF ANIMALS ACT 1991**

Appointment of Chief Veterinary Officer and Deputy Chief Veterinary Officers

Delegated Chief Veterinary Officer Powers and Functions

- I, Barry Desmond Buffier, Director-General of the NSW Department of Primary Industries, for the purposes of the Exotic Diseases of Animals Act 1991 (the Act), hereby:
  - 1. pursuant to section 66 (1) of the Act revoke all previous appointments of Chief Veterinary Officer and Deputy Chief Veterinary Officer, and
  - pursuant to section 66 (1) of the Act appoint the officer employed in the NSW Department of Primary Industries listed in Schedule 1 to be Chief Veterinary Officer, and
  - 3. pursuant to section 66 (1) of the Act appoint the officers employed in the NSW Department of Primary Industries listed in Schedule 2 to be Deputy Chief Veterinary Officers, and
  - 4. pursuant to section 66 (2) of the Act declare that a Deputy Chief Veterinary Officer may exercise the powers and perform the functions of the Chief Veterinary Officer specified in Column 1 of the table set out in Schedule 3.

SCHEDULE 1 Chief Veterinary Officer

Bruce Morgan CHRISTIE

SCHEDULE 2

**Deputy Chief Veterinary Officers** 

Graeme Walter EGGLESTON Ian Stephen DENNEY Ian James ROTH

#### SCHEDULE 3

Functions of the Chief Veterinary Officer delegated to Deputy Chief Veterinary Officers

Column 1	Short description
Section 9	Possession or administration
	of exotic disease agents
Section 36	Duration of quarantine order
Section 38A	Undertaking in certain cases
Section 42	Seized animals and property
Section 55	Compensation of owners
Section 59	Settlement
Section 68	Appointment of inspectors
Section 69	Identity cards

Made this 27th day of October 2005.

B. D. BUFFIER, Director-General

#### PLANT DISEASES ACT 1924

Order OR88 pursuant to section 5A

Order prohibiting the sale of certain plants in New South Wales

I, Ian MacDonald, M.L.C., Minister for Primary Industries, pursuant to section 5A of the Plant Diseases Act 1924, for the purpose of treating a disease or pest or preventing the spread of disease or a pest, or for the purpose of eradicating or lessening the risk of disease or pest or to prevent any disease or pest attacking or being harboured, prohibit such acts or the taking of such measures as are specified in Schedule 1.

#### SCHEDULE 1

1. In this order:

appropriate person has the same meaning it has in section 5A of the Plant Diseases Act 1924.

Note: Section 5A of the Plant Diseases Act 1924 defines an appropriate person as:

- (a) an owner or occupier of land or premises,
- (b) a person in possession of plants, fruit, coverings or any other things, whether of the same or of a different kind or nature.
- 2. An appropriate person must not sell a parcel of seeds containing:
  - (a) Sclerote (that is, the whole or any part of an externally black resting body composed of a mass of fungal hyphae produced by *Sclerotinia spp*), but only when contained in a parcel of seeds of the species *Helianthus annuus*, or
  - (b) Anguina agrostis Steinbuch, (1799) Filipjev galls (a plant parasitic nematode that infects ryegrass).

Note: This order is revoked on the fifth anniversary of the date on which it was published in the *Government Gazette*.

Dated at 29th day of October 2005.

IAN MACDONALD, M.L.C., Minister for Primary Industries

#### MINERAL RESOURCES

NOTICE is given that the following applications have been received:

#### **EXPLORATION LICENCE APPLICATIONS**

(05-280)

No. 2598, CLANCY EXPLORATION PTY LTD (ACN 105 578 756), area of 61 units, for Group 1, dated 18 October, 2005. (Orange Mining Division).

(05-081)

No. 2599, CLANCY EXPLORATION PTY LTD (ACN 105 578 756), area of 67 units, for Group 1, dated 18 October, 2005. (Orange Mining Division).

(05-282)

No. 2600, CLANCY EXPLORATION PTY LTD (ACN 105 578 756), area of 51 units, for Group 1, dated 18 October, 2005. (Orange Mining Division).

(05-283)

No. 2601, CLANCY EXPLORATION PTY LTD (ACN 105 578 756), area of 18 units, for Group 1, dated 18 October, 2005. (Orange Mining Division).

IAN MACDONALD, M.L.C., Minister for Natural Resources, Minister for Primary Industries and Minister for Mineral Resources

NOTICE is given that the following applications for renewal have been received:

(04-3153)

Authorisation No. 171, MT ARTHUR COAL PTY LIMITED (ACN 000 181 902), area of 399 hectares. Application for renewal received 25 October, 2005.

(T92-0204)

Exploration Licence No. 4459, CENTRAL WEST GOLD NL (ACN 003 078 591), area of 1 unit. Application for renewal received 24 October, 2005.

(T01-0132)

Exploration Licence No. 5909, RONALD NORMAN LEES AND SUSAN NICOLA BORDER, area of 2 units. Application for renewal received 25 October, 2005.

(T03-0116)

Exploration Licence No. 6165, MINOTAUR OPERATIONS PTY LTD (ACN 108 925 284), area of 28 units. Application for renewal received 25 October, 2005.

IAN MACDONALD, M.L.C., Minister for Natural Resources, Minister for Primary Industries and Minister for Mineral Resources

#### RENEWAL OF CERTAIN AUTHORITIES

NOTICE is given that the following authorities have been renewed:

(T02-0029)

Exploration Licence No. 5974, TEMPLAR RESOURCES LIMITED (ACN 085 644 944), County of Kennedy , Map Sheet (8432 & 8532), area of 42 units, for a further term

until 18 August, 2006. Renewal effective on and from 25 October, 2005.

(T02-0030)

Exploration Licence No. 5987, TEMPLAR RESOURCES LIMITED (ACN 085 644 944), County of Ashburnham , Map Sheet (8431 & 8531), area of 50 units, for a further term until 2 September, 2006. Renewal effective on and from 25 October, 2005.

IAN MACDONALD, M.L.C., Minister for Natural Resources, Minister for Primary Industries and Minister for Mineral Resources

# CANCELLATION OF AUTHORITY AT REQUEST OF HOLDER

NOTICE is given that the following authority has been cancelled:

(T02-0018)

Exploration Licence No. 5996, PARADIGM NSW PTY LTD (ACN 099 477 979), County of Clarke, County of Gough and County of Hardinge, Map Sheet (9237, 9238), area of 30 units. Cancellation took effect on 18 October, 2005.

IAN MACDONALD, M.L.C., Minister for Natural Resources, Minister for Primary Industries and Minister for Mineral Resources

#### PART CANCELLATIONS

NOTICE is given that the following authorities have been cancelled in part:

(05-2454)

Exploration Licence No. 6168, CULLEN EXPLORATION PTY LIMITED (ACN 077 371 165).

Description of area cancelled:

An area of 34 units has been cancelled. For further information contact Titles Branch.

Part cancellation took effect on 21 October, 2005. The authority now embraces an area of 32 units.

(05-2454)

Exploration Licence No. 6206, CULLEN EXPLORATION PTY LIMITED (ACN 077 371 165).

Description of area cancelled:

An area of 100 units has been cancelled. For further information contact Titles Branch.

Part cancellation took effect on 21 October, 2005. The authority now embraces an area of 157 units.

(05-2454)

Exploration Licence No. 6207, CULLEN EXPLORATION PTY LIMITED (ACN 077 371 165).

Description of area cancelled:

An area of 161 units has been cancelled. For further information contact Titles Branch.

Part cancellation took effect on 21 October, 2005. The authority now embraces an area of 139 units.

(05-2454)

Exploration Licence No. 6227, CULLEN EXPLORATION PTY LIMITED (ACN 077 371 165).

Description of area cancelled:

An area of 32 units has been cancelled. For further information contact Titles Branch.

Part cancellation took effect on 21 October, 2005. The authority now embraces an area of 41 units.

(05-2454)

Exploration Licence No. 6256, CULLEN EXPLORATION PTY LIMITED (ACN 077 371 165).

Description of area cancelled:

An area of 36 units has been cancelled. For further information contact Titles Branch.

Part cancellation took effect on 21 October 2005. The authority now embraces an area of 64 units.

IAN MACDONALD, M.L.C., Minister for Natural Resources, Minister for Primary Industries and Minister for Mineral Resources

#### **EXPIRY**

Consolidated Coal Lease No. 742 (Act 1973), COALPAC PROPRIETARY LIMITED (ACN 003 558 914), Parish of Blackheath, County of Cook; Parish of Clwydd, County of Cook; Parish of Hartley, County of Cook; Parish of Lett, County of Cook; and Parish of Wollangambe, County of Cook. This title expired on 25 October 2005.

IAN MACDONALD, M.L.C., Minister for Natural Resources, Minister for Primary Industries and Minister for Mineral Resources

### Roads and Traffic Authority

#### **ROADS ACT 1993**

Notice under Clause 17 of the Road Transport (Mass, Loading and Access) Regulation 1996

NARRANDERA SHIRE COUNCIL, in pursuance of Division 2 of Part 3 of the Road Transport (Mass, Loading and Access) Regulation 1996, by this Notice, specify the routes and areas on or in which B-Doubles may be used subject to any requirements or conditions set out in the Schedule.

K. M MURPHY, General Manager, Narrandera Shire Council (by delegation from the Minister for Roads)

#### **SCHEDULE**

#### 1. Citation

This Notice may be cited as the Narrandera Shire Council B-Doubles Notice No. 1, 2005.

#### 2. Commencement

This Notice takes effect from the date of gazettal.

#### 3. Effect

This Notice remains in force for 5 years from date of gazettal unless it is amended or repealed earlier.

#### 4. Application

4.1 This Notice applies to B-Doubles which comply with Schedule 1 to the Road Transport (Mass, Loading and Access) regulation 1996 and Schedule 4 to the Road Transport (Vehicle Registration) Regulation 1998.

#### 5. Routes

B-Double routes within the Narrandera Shire Council.

Туре	Road No.	Road Name	Starting point	Finishing point	Conditions
25	000	Binya Stephensons Road	Burley Griffin Way (Main Road 84)	Geddes Road	
25	000	Curtis Road	Garoolgan Euratha Road	Bandys Road	
25	000	Ellis Road	Binya Erigolia Road	Garoolgan Euratha Road	
25	000	Clarks Road	Binya Erigolia Road	Bandys Road	
25	000	Wades Road	Burley Griffin Way (Main Road 84)	Dunns Curtis Road	
25	000	Loobys Road	Hughenden Road	Middle Road	
25	000	Dows Road	Main Road 7608	Middle Road	
25	000	Garoolgan Merribee Road	Burley Griffin Way (Main Road 84)	Barellan Merribee Road	
25	000	Binya Merribee Road	Burley Griffin Way (Main Road 84)	Barellan Merribee Road	
25	000	Barellan Merribee Road	Burley Griffin Way (Main Road 84)	Binya Merribee Road	
25	000	Hamel Road	Barellan Weethalle Road	Sandy Creek Road	
25	000	Udale Road	Hamel Road	Bland Shire Boundary	
25	000	Square Knob Road	Main Road 7608	End of Road	
25	000	Males Road	Main Road 7608	End of Road	
25	000	McKenzies Road	Main Road 7608	Colinroobie Leeton Road	
25	000	Irvins Road	Main Road 7608	End of Road	
25	000	Galore Park Road	Galore Hill Road	Galore Forest Road	

Туре	Road No.	Road Name	Starting point	Finishing point	Conditions
25	000	Connells Road	State Highway 17	Bogolong Road	
25	000	Gawnes Road	State Highway 17	End of Road	
25	000	Cove Road	Gawnes Road	Bulloak Tank Road	
25	000	Sandy Creek Road	Burley Griffin Way (Main Road 84)	Bland Shire Boundary	
25	000	Carrolls Road	Sandy Creek Road	End of Road	
25	000	McVickers Road	Main Road 84	Sandy Creek Road	
25	000	Willows Ardlethan Road	Kamarah Road	Coolamon Shire Boundary	
25	000	Moombooldool Sandy Creek Road	Main Road 84	Bland Shire Boundary	
25	000	Oaklands Road	Kamarah Road	Landervale Road	
25	000	Pinehope Road	Main Road 243	5.5kms South of Main Road 243	
25	000	Caringa Road	Main Road 243	End of Road	
25	000	Bicentennial Road	Federal Park Road	Pamandi Road	
25	000	Federal Park Road	Bogolong Street Grong Grong	Angle Road	
25	000	Angle Road	State Highway 17	Pamandi Road	
25	000	O'Sullivans Road	Sandy Creek Road	Moombooldool Sandy Creek Road	
25	000	Yalgogoring Road	Moombooldool Sandy Creek Road	Johns Road	
25	000	Grong Grong Station Road	Old Wagga Road	Boree Street Grong Grong	
25	000	Angle Road Kywong	Kywong Boree Creek Road	Kywong Faithfull Road	
25	000	Kywong Faithfull Road	Main Road 370	Sandigo Boree Creek Road	
25	000	Telephone Road	Axehandle Road	Urana Shire Boundary	
25	000	Miles Road	Sandigo Boree Creek Road	Faithfull Road	
25	000	Sandigo River Road	State Highway 14	Paintings Bridge Road Kywong	

#### **ROADS ACT 1993**

Notice under Clause 17 of the Road Transport (Mass, Loading and Access) Regulation 1996

GUNDAGAI SHIRE COUNCIL, in pursuance of Division 2 of Part 3 of the Road Transport (Mass, Loading and Access) Regulation 1996, by this Notice, specify the routes and areas on or in which B-Doubles may be used subject to any requirements or conditions set out in the Schedule.

G. A. J. TICKNER, General Manager, Gundagai Shire Council (by delegation from the Minister for Roads)

#### **SCHEDULE**

#### 1. Citation

This Notice may be cited as the Gundagai Shire Council B-Doubles Notice No. 1, 2005.

#### 2. Commencement

This Notice takes effect from the date of gazettal.

#### 3. Effect

This Notice remains in force until further notice unless it is amended or repealed earlier.

#### 4. Application

This Notice applies to B-Doubles which comply with Schedule 1 to the Road Transport (Mass, Loading and Access) Regulation 1996 and Schedule 4 to the Road Transport (Vehicle Registration) Regulation 1998.

#### 5. Routes

B-Double routes within the Gundagai Shire Council.

Туре	Road No.	Road Name	Starting Point	Finishing Point	Conditions
	000		Hume Highway southern access to the Dog on the Tuckerbox.		

#### **ROAD TRANSPORT (GENERAL) ACT 2005**

Notice under Clause 20 the Road Transport (Mass, Loading and Access) Regulation 2005

CLARENCE VALLEY COUNCIL, in pursuance of Division 4 of Part 2 of the Road Transport (Mass, Loading, Access) Regulation 2005, by this Notice, specify the routes and areas on or in which B-Double Vehicles may be used subject to any requirements or conditions set out in the Schedule.

STUART McPHERSON, General Manager, Clarence Valley Council (by delegation from the Minister for Roads) 31 October 2005

#### **SCHEDULE**

#### 1. Citation

This Notice may be cited as Clarence Valley Council 25 Metre B-Double Vehicle Route Notice No. 2005/1.

#### 2. Commencement

This Notice takes effect on the date of gazettal.

#### 3. Effect

This Notice remains in force unless it is amended or repealed earlier.

#### 4. Application

This Notice applies to those B-Doubles vehicles which comply with Schedule 1 of the Road Transport (Mass, Loading and Access) Regulation 2005 and Schedule 4 of the Road Transport (Vehicle Registration) Regulation 1998.

#### 5. Routes

Туре	Road No.	Road Name	Starting Point	Finishing Point	Conditions
BD 25	Local 59	Iolanthe Street	Spring Street	500m north of Spring Street	Nil

#### **ROAD TRANSPORT (GENERAL) ACT 2005**

Notice under Clause 20 the Road Transport (Mass, Loading and Access) Regulation 2005

SHOALHAVEN CITY COUNCIL, in pursuance of Division 4 of Part 2 of the Road Transport (Mass, Loading, Access) Regulation 2005, by this Notice, specify the routes and areas on or in which (B-Doubles) may be used subject to any requirements or conditions set out in the Schedule.

RUSSELL PIG, General Manager, Shoalhaven City Council (by delegation from the Minister for Roads) 28 October 2005

#### **SCHEDULE**

#### 1. Citation

This Notice may be cited as Shoalhaven City Council B-Double Route Notice No. 2/2005

#### 2. Commencement

This Notice takes effect from the date of gazettal.

#### 3. Effect

This Notice remains in force until 31 December 2010 unless it is amended or repealed earlier.

#### 4. Application

This Notice applies to those B-Double vehicles that comply with Schedule 1 of the Road Transport (Mass, Loading and Access) Regulation 2005 and Schedule 4 of the Road Transport (Vehicle Registration) Regulation 1998.

#### 5. Routes

B-Double routes within the Shoalhaven City Council

Туре	Road No.	Road Name	Starting Point	Finishing Point	Conditions
25	000	Norfolk Avenue, South Nowra	Flinders Road	Tom Thumb Avenue	Extension of existing route
25	000	Tom Thumb Avenue, South Nowra	Norfolk Avenue	Cumberland Avenue	
25	000	Cumberland Avenue, South Nowra	Flinders Road	Tom Thumb Avenue	Extension of existing route

#### **ROADS ACT 1993**

Notice of Dedication of Land as Public Road at Cooperabung in the Port Macquarie-Hastings Council area

THE Roads and Traffic Authority of New South Wales, by its delegate, dedicates the land described in the schedule below as public road under section 10 of the Roads Act 1993.

T D Craig Manager, Compulsory Acquisition & Road Dedication Roads and Traffic Authority of New South Wales

#### **SCHEDULE**

ALL that piece or parcel of land situated in the Port Macquarie-Hastings Council area, Parish of Prospect and County of Macquarie, shown as Lot 1 Deposited Plan 252808.

(RTA Papers: 10/196.1301)

#### **ROADS ACT 1993**

# LAND ACQUISITION (JUST TERMS COMPENSATION) ACT 1991

Notice of Compulsory Acquisition and Dedication as Public Road of Land at Bathampton in the Bathurst Regional Council area

THE Roads and Traffic Authority of New South Wales by its delegate declares, with the approval of Her Excellency the Governor, that the land described in the Schedule below is acquired by compulsory process under the provisions of the Land Acquisition (Just Terms Compensation) Act 1991 for the purposes of the Roads Act 1993 and further dedicates the land as public road under Section 10 of the Roads Act 1993.

T D Craig

Manager, Compulsory Acquisition & Road Dedication Roads and Traffic Authority of New South Wales

#### **SCHEDULE**

ALL that piece or parcel of Crown land situated in the Bathurst Regional Council area, Parish of Cole and County of Bathurst, shown as Lot 25 Deposited Plan 1076130.

(RTA Papers FPP 5M2040; RO 6/146.177)

#### ROADS ACT 1993

Notice of Dedication of Land as Public Road at Newrybar in the Ballina Shire Council area

THE Roads and Traffic Authority of New South Wales, by its delegate, dedicates the land described in the schedule below as public road under section 10 of the Roads Act 1993.

T D Craig Manager, Compulsory Acquisition & Road Dedication Roads and Traffic Authority of New South Wales

#### **SCHEDULE**

ALL that piece or parcel of land situated in the Ballina Shire Council area, Parish of Newrybar and County of Rous, shown as Lot 51 Deposited Plan 1080893.

(RTA Papers: 10/23.1326)

#### **ROADS ACT 1993**

Notice of Dedication of Land as Public Road at Moorebank in the Liverpool City Council area

THE Roads and Traffic Authority of New South Wales, by its delegate, dedicates the land described in the schedule below as public road under section 10 of the Roads Act 1993.

T D Craig Manager, Compulsory Acquisition & Road Dedication Roads and Traffic Authority of New South Wales

#### **SCHEDULE**

ALL those pieces or parcels of land situated in the Liverpool City Council area, Parish of Holsworthy, County of Cumberland, shown as Lots 5, 6 and 7 Deposited Plan 1063765.

(RTA Papers: F5/259.1690)

#### **ROADS ACT 1993**

# LAND ACQUISITION (JUST TERMS COMPENSATION) ACT 1991

Notice of Compulsory Acquisition of Land at Katoomba in the Blue Mountains City Council area

THE Roads and Traffic Authority of New South Wales by its delegate declares, with the approval of Her Excellency the Governor, that the land described in the Schedule below is acquired by compulsory process under the provisions of the Land Acquisition (Just Terms Compensation) Act 1991 for the purposes of the Roads Act 1993.

T D Craig Manager, Compulsory Acquisition & Road Dedication Roads and Traffic Authority of New South Wales

#### **SCHEDULE**

ALL those pieces or parcels of land situated in the Blue Mountains City Council area, Parish of Blackheath and County of Cook, shown as:

Lot 10 Deposited Plan 804749, being the whole of the land in Certificate of Title 10/804749; and

Lot 5 Deposited Plan 1066824, being part of the land in Certificate of Title 2/500674;

excluding any existing easements from the compulsory acquisition of the land described above.

The land is said to be in the possession of Blue Mountains City Council.

(RTA Papers FPP 5M1855; RO 5/44.12272)

### **Other Notices**

#### **ASSOCIATIONS INCORPORATION ACT 1984**

Cancellation of Incorporation Pursuant to Sections 55A and 55B

TAKE notice that the incorporation of the following association is cancelled by this notice pursuant to sections 55A and 55B of the Associations Incorporation Act 1984.

Cancellation is effective as at the date of gazettal.

The Grenfell Henry Lawson Festival of Arts Inc Y0711005

COLIN CROSSLAND, General Manager, Registry of Co-operatives and Associations, Office of Fair Trading, Department of Commerce 27 October 2005

# ELECTRICITY SUPPLY (EXEMPTION ORDER) 1998

#### Certificate

I, Morris Iemma, Treasurer of New South Wales, hereby certify under Clause 4 of the Electricity Supply (Exemption Order) 1998 made under the Electricity Supply Act 1995 and gazetted on 27 November 1998, that I am satisfied that the overall effect of the variation made through the Combined Port Kembla and Newcastle Supplementary Deed No. 1 of 2003, the Port Kembla Supplementary Deed No. 1 of 2003 and the Newcastle Supplementary Deed No. 1 of 2003 does not substantially vary the obligations of the customer under protected contract no 2 and protected contract no 3 referred to in that Order.

MORRIS IEMMA, M.P., Treasurer

#### **CASINO CONTROL ACT 1992**

#### Order

PURSUANT to section 66 (1) of the Casino Control Act 1992, the Casino Control Authority does, by this Order, approve the following amendments to the rules for the playing of the game of "Poker" in the casino operated by Star City Pty Limited under licence granted by the Casino Control Authority on 14 December 1994:

- (1) Amendments to the rules for the playing of "Poker"
  - (a) Within Poker sub-rule 1.1, the following new definition of "single shuffler" is approved:

"single shuffler" means a machine used for shuffling one (1) deck of cards in the game of Poker;

- (b) Existing Poker sub-rules 2.4 and 2.5 are renumbered as sub-rules 2.5 and 2.6 and the following rule is approved as new sub-rule 2.4:
  - 2.4 A single shuffler may be used.
- (c) Existing Poker sub-rules 5.2 and 5.3 are renumbered as sub-rules 5.3 and 5.4 and the following rule is approved as new sub-rule 5.2:
  - 5.2 Then a single shuffler is in use at a table:
    - 5.2.1 the single shuffler may be loaded with one deck of cards while another deck is used in play; and
    - 5.2.2 the backs of the deck of cards being used in play must be of a different colour to that of the backs of the other deck of cards in the single shuffler; and
    - 5.2.3 the dealer may perform a manual shuffle prior to inserting the cards into the single shuffler.

This Order shall take effect from the date of publication in the New South Wales Government Gazette.

Signed at Sydney, this 2nd day of November 2005.

BRIAN FARRELL, Chief Executive, for and on behalf of the Casino Control Authority

#### NATIONAL ELECTRICITY (NEW SOUTH WALES) (SAVINGS AND TRANSITIONAL) REGULATION 1998

#### Certificate

- I, Morris Iemma, Treasurer of New South Wales, hereby certify under Clause 7 of the National Electricity (New South Wales) (Savings and Transitional) Regulation 1998 that I am of the opinion that the variation made through the Combined Port Kembla and Newcastle Supplementary Deed No. 1 of 2003, the Port Kembla Supplementary Deed No. 1 of 2003 and the Newcastle Supplementary Deed No. 1 of 2003 does not:
  - (a) extend the period for which the BHP Port Kembla Slab and Plate Products Contract or the BHP Newcastle Rod and Bar Products Contract, referred to as protected contracts in Clause 6 of the Regulation, will remain in force; or
  - (b) substantially affect the operation of, or rights and liabilities under, the two protected contracts referred to above.

MORRIS IEMMA, M.P., Treasurer

#### **LOCAL GOVERNMENT ACT 1993**

Shoalhaven Northern Reuse Effluent Management Scheme

Vesting of Interests in Land in Shoalhaven City Council

THE Minister for Utilities, declares that the Interests in Land, which were acquired pursuant to the above notice for the purpose of the Shoalhaven Northern Reuse Effluent Management Scheme, are vested in the Shoalhaven City Council pursuant to s59(1)(a) of the Local Government Act 1993.

CARL SCULLY, M.P., Minister for Utilities

Schedule to Notices pursuant to Section 19 (1) of the Public Works Act and Section 59 (1) (a) of the Local Government Act 1993 in relation to the Shoalhaven Northern Reuse Effluent Management Scheme

#### **SCHEDULE**

Interest in land

Easement rights as described under the heading Sewer Pipeline in Memorandum E931212 filed in the Office of Land and Property Information NSW over the site shown in:

Deposited Plan 1066191 (SB55440) as:

'(A) PROPOSED EASEMENT FOR SEWER PIPELINE
8 WIDE AND VARIABLE' exclusive of those parts within
Lot 1 in Deposited Plan 863730, Lot 3 in Deposited Plan
870441, Vacant Crown Land adjacent to South Bank of
Crookhaven River, Part of Bed of Crookhaven River,
Part of Bed of Crookhaven Creek and 30.48 Reservation
adjacent to Crookhaven Creek from Mayfield Road to
Crookhaven River

in Deposited Plan 109900

'(D) PROPOSED EASEMENT FOR SEWER PIPELINE 8 WIDE'

Deposited Plan 1065113 (SB55444) as:

'(A) PROPOSED EASEMENT FOR SEWER PIPELINE 8 WIDE' exclusive of those parts within, Lot 102 in Deposited Plan 1015226, Lot 4 in Deposited Plan 620282, Lot 1 in Deposited Plan 5487, Drain Variable Width and Reserve 5.03 Wide

Deposited Plan 1065859 (SB55483) as:

'(A) PROPOSED EASEMENT FOR SEWER PIPELINE 6 & 8 WIDE AND VARIABLE 'exclusive of those parts within Vacant Crown Land adjacent to Greenwell Point Road, Part of the Bed of Crookhaven Creek, Lot 61 in Deposited Plan 2813 and Lot 81 in Deposited Plan 2813

Deposited Plan 1065841 (SB55484) as:

'(A) PROPOSED EASEMENT FOR SEWER PIPELINE 5 WIDE & VARIABLE' within Lot 12 in Deposited Plan 1014179

DoC Reference 239

#### **LOCAL GOVERNMENT ACT 1993**

Decrease in Number of Councillors Dubbo City Council

I, Kerry Hickey, M.P., Minister for Local Government, in pursuance of section 224A of the Local Government Act 1993, do hereby approve of the number of councillors of the Dubbo City Council being decreased from twelve to eleven.

#### Provided:

- 1. The decrease does not take place until the next ordinary election of the Council.
- A casual vacancy in civic office occurring during the period starting from the date of this approval and until the next ordinary election will not be required to be filled unless the vacancy would cause the number of councillors of the Council to become less than eleven.

Dated this 20th day of October 2005.

KERRY HICKEY, M.P., Minister for Local Government

#### **PESTICIDES ACT 1999**

Notice under Section 48 (4)

NOTICE is hereby given, pursuant to section 48 (4) of the Pesticides Act 1999, that I have granted a Pilot (Pesticide Rating) Licence, particulars of which are stated in the Schedule.

ALAN RITCHIE, Manager Dangerous Goods, Environment Protection Authority by delegation

#### **SCHEDULE**

Pilot (Pesticide Rating) Licence

Name and address of licensee
Mr MATHEW BAKER
66 Amaroo Drive

Moree NSW 2400

Date of granting oflicence

28 October 2005

#### **PESTICIDES ACT 1999**

Notice under Section 48 (4)

NOTICE is hereby given, pursuant to section 48 (4) of the Pesticides Act 1999, that I have granted an Aircraft (Pesticide Applicator) Licence, particulars of which are stated in the Schedule.

ALAN RITCHIE, Manager Dangerous Goods, Environment Protection Authority by delegation

#### **SCHEDULE**

Aircraft (Pesticide Applicator) Licence

N. 1 11 CH

Name and address of licensee

Date of granting officence 28 October 2005

PTY LTD

58 Fairfield Avenue

R-MACH AVIATION

Norman Gardens Old 4701

Note: This is a replacement card for the licence issued on 2 September 2004 due to change of name of licence holder.

#### POISONS AND THERAPEUTIC GOODS ACT 1966

Order Under Clause 171 (1), Poisons and Therapeutic Goods Regulation 2002

Withdrawal of Drug Authority

IN accordance with the provisions of clause 171 (1) of the Poisons and Therapeutic Goods Regulation 2002 an order has been made on Melise AMMIT of 137 Trafalgar Street Stanmore 2048 prohibiting her, until further notice, as a nurse from having possession of and supplying drugs of addiction as authorised by clauses 101 and 103 of the Regulation. This order is to take effect on and from 24 October 2005.

ROBYN KRUK, Director-General

Department of Health, New South Wales Sydney, 21 October 2005

#### **PUBLIC WORKS ACT 1912**

# LAND ACQUISITION (JUST TERMS COMPENSATION) ACT 1991

Compulsory Acquisition

Shoalhaven Northern Reuse Effluent Management Scheme

THE Minister for Utilities, with the approval of Her Excellency the Governor-in-Council, declares that the Interests in Land described in the Schedule hereto ("Interests in Land"), are acquired by compulsory process under s.19 of the Land Acquisition (Just Terms Compensation) Act 1991 for an authorised work within the meaning of the Public Works Act 1912.

On publication of this notice in the Government Gazette the Interests in Land are vested in the Minister for Utilities pursuant to section 4 of the Public Works Act, 1912.

CARL SCULLY, M.P., Minister for Utilities

#### **NSW SCIENTIFIC COMMITTEE**

Extension of Public Exhibition Period

THE public exhibition period for the Preliminary Determination supporting a proposal to list *Eucalyptus leucoxylon* F. Muell. subsp. *pruinosa* (F. Muell. Ex. Miq.) Boland, Yellow Gum as a VULNERABLE SPECIES in Schedule 2 of the Act, has been extended to 14 January 2006

A copy of the Determination, which contains the reasons for the determination, may be obtained free of charge on the Internet www.nationalparks.nsw.gov.au, by contacting the Scientific Committee Unit, PO Box 1967 Hurstville 2220. Tel: (02) 9585 6940 or Fax (02) 9585 6606, or in person at the Department of Environment and Conservation Information Centre, Level 14, 59-61 Goulburn Street, Sydney. Copies of the determination may also be obtained from National Parks and Wildlife Service Area Offices and Visitor Centres, subject to availability.

Any person may make a written submission regarding the Preliminary Determination. Send submissions to: Scientific Committee, PO Box 1967, Hurstville NSW 2220. Attention Suzanne Chate. Submissions must be received by 14 January, 2006.

Dr LESLEY HUGHES, Chairperson

#### **SHOPS AND INDUSTRIES ACT 1962**

#### **ORDER**

I, John Della Bosca, Minister for Industrial Relations, in pursuance of section 85 (2) of the Shops and Industries Act 1962 and being satisfied that to do so will be of benefit to the public, do, by this my Order, suspend the operation of section 85 (1) of that Act in relation to Tuesday, 27 December 2005 and Monday, 2 January 2006 (being public holidays within the meaning of section 78 (1) of that Act) so as to allow general shops within New South Wales to remain open on those days.

Dated at Sydney this 28th day of October 2005.

JOHN DELLA BOSCA, M.L.C., Minister for Industrial Relations

# STATUTORY AND OTHER OFFICES REMUNERATION TRIBUNAL

Conveyance Allowance

#### REPORT:

- The Tribunal's Determination of 28 September 2005 made determinations concerning judicial remuneration. It its Report of those Determinations the Tribunal advised that it had not made a determination on the Conveyance Allowance but that "... A determination will issue shortly on the Conveyance Allowance and will be effective on and from 1 October 2005."
- 2. The Tribunal's determination on the Conveyance Allowance is now set out below.
- 3. As noted in its Report dated 28 September 2005, the Tribunal has again received a number of submissions dealing with the Conveyance Allowance. These submissions have sought, inter alia, clarification of the purpose of the Allowance, an increase in the Allowance and its application, and one submission questions the legality of the Conveyance Allowance.
- 4. The Tribunal, better to inform itself on the evolution of this entitlement, has reviewed and now sets out the historical background to the Conveyance Allowance.
- In its determination of August 1990 SOORT considered the historical relationships between the Supreme Court Judges and Federal Court Judges since the creation of the Federal Court in 1976. SOORT concluded that
  - i. "... in terms of salaries and allowances, a constant factor has been that the remuneration of Judges of the Supreme Court of New South Wales has been somewhat higher than that of Judges of the Federal Court since that latter was first established. The higher remuneration for Judges of the Supreme Court of New South Wales has taken into account the greater benefits received by the Judges of the Federal Court.
  - ii The Tribunal considers that the matter of benefits is clearly relevant to the issue of salaries. Federal Judges receive a number of benefits not available to New South Wales Judges such as car and driver, reimbursement of home telephone costs, and first class air travel for the Judge's spouse when accompanying the Judge on official functions."
- The Tribunal in that determination introduced in addition to salary
  - i. "... an amount of \$10,362 which has regard to the benefits provided to Federal Court Judges."
- 7. The Tribunal, having noted the benefits enjoyed by Federal Court Judges which were additional to those provided to Supreme Court Judges, noted further that the cost at that time of providing a reasonably prestigious motor vehicle for 100 percent private use was approximately \$8,200 pa.
- 3. From 1990 onwards Judges' remuneration was expressed as a gross amount ie the remuneration of a Supreme Court Judge would be \$150,000 pa. This comprised basic salary of \$139,638 (the amount equivalent to the 85 percent nexus with the Judges of the High Court of Australia), plus an amount of \$10,362 which had regard to the benefits provided to a Federal Court Judge. Annual increases were based on the base amount and the \$10,362

was added to provide the Supreme Court Judge's total remuneration.

- 9. Remuneration of all related Office Holders at the time bore a percentage relationship to the salary of a Supreme Court Judge. The amount used to determine this percentage relationship was the gross amount. Thus all related Office Holders received a proportion of the additional amount provided to Supreme Court Judges.
- 10. In 1996 the Tribunal reviewed the additional amount and noted that it was predominantly intended to compensate Judges for the cost of motor vehicles. While the Tribunal noted the additional benefits accruing with this amount ie it counted towards Judges' pension scheme and superannuation schemes, the Tribunal decided that on balance it should be retained at its then level.
- 11. In 2000 the Tribunal increased the quantum of the additional amount from \$10,362 to \$13,400 to better reflect the then cost of salary sacrificing for a vehicle. The Tribunal noted that the amount counted for pension purposes and was discounted from the full salary sacrifice leasing rate in recognition of this.
- 12. For the first time this additional amount was shown separately in the determination.
- 13. In its decision made on 27 November 2002 the Federal Tribunal provided for special increases for Federal Judges of 7% from 1 July 2002 and 5% from 1 July 2003, and subsequently in 2003 Federal Judges received a total of 9 percent increase (5% special plus 4% cost of living)...
- 14. In 2003 the Tribunal undertook a fundamental review of judicial remuneration in New South Wales in light of the Federal Tribunal's 2002 decision.
- 15. The Tribunal considered that because of its nature (it was essentially a motor vehicle allowance) the additional amount should not count for Judges' pension purposes or Magistrates' superannuation purposes.
- 16. SOORT determined that part of the 9% 2003 Federal increase should be implemented by absorbing the additional amount into the base remuneration amount, and that a new non pensionable allowance should be created. The Tribunal introduced a new Conveyance Allowance for Judges and Magistrates ranging from \$18,000 to \$13,000 pa.
- 17. In its Report of 21 June 2003 the Tribunal stated:
  - "...Conveyance Arrangements:

The Tribunal agrees that the one entitlement available to Federal Judges which is significantly different to the entitlements of Supreme Court Judges is that relating to transport arrangements.

The Commonwealth scheme entitles a Judge to either: A Commonwealth Car with driver service for travel

A Commonwealth Car with driver service for trave to and from work; or

A Commonwealth provided private plated vehicle in accordance with Commonwealth Executive Vehicle Scheme (EVS) guidelines; or

Reimbursement of private vehicle running costs incurred by the Judge up to \$8,000 p.a. plus petrol costs.

Under the EVS guidelines a salary sacrifice or annual payment of \$750 is paid by the Judge.

The NSW scheme entitles a Judge to:

Free public transport.

Hire cars and taxis when travelling to suburban courts or on circuit.

\$400 p.a. for the use of hire cars or taxis.

An additional sum of \$13,400 p.a. which is substantially available for the use of a vehicle.

The acquisition of a car under the Judicial Car Scheme by way of salary sacrifice.

Unlike the Commonwealth Government the NSW Government no longer provides motor vehicles to senior public officials for whom vehicles are available only on a salary sacrifice basis.

The Tribunal acknowledges that the additional sum of \$13,400 to Supreme Court Judges is paid by way of salary and hence counts towards the calculation of pension under the Judges Pension Scheme. This is not the case for Commonwealth Judges or for Judges in any Australian State. Since the compensatory sum in this determination is solely to assist towards transport costs it is no longer appropriate that the compensation be by way of salary but instead by way of an allowance.

Further, it is not appropriate that retired judges be compensated in their pension indexation arrangements for transport costs incurred by serving Judges.

Presently less than half the number of Supreme Court Judges take advantage of the salary sacrifice scheme administered by the Attorney-General's Department. The remaining Judges may use the additional sum to make private car arrangements but the choice is their own as to how the additional sum is used.

The issue for the Tribunal is how to ensure equity between those Judges who acquire a vehicle under salary sacrifice, those who make private arrangements and for several who do not use a vehicle.

Having regard to the provisions abovementioned for transport for Supreme Court Judges the Tribunal has decided that an allowance of \$18,000 p.a. should be available to all Supreme Court Judges.

For District Court Judges an allowance of \$15,000 p.a. shall apply. Magistrates and other Office Holders shall be entitled to an allowance of \$13,000 p.a. This allowance will not count for pension or superannuation purposes."

- 18. In summary therefore, the Tribunal in 2003 introduced the Conveyance Allowance which as noted above replaced the former "additional amount" provided to Supreme Court Judges to compensate for the motor vehicle provided to Federal Court Judges. It should be noted that judicial officers receiving the additional amount were also reimbursed the cost of business travel.
- 19. To clarify the purpose of the Conveyance Allowance it should be noted that under the Commonwealth's Executive Vehicle Scheme Federal Court Judges are provided with a fully maintained private plated motor vehicle for a contribution of less than \$1,000 per year. While the vehicle may be used by a Federal Court Judge for business travel it is difficult to see how there would be any significant amount of such travel given that in New South Wales the Federal Court sits only in Sydney. It appears therefore that the vehicle provided to the Federal Court Judge would be principally available for and used for private purposes.

- 20. Further, it should be noted that other jurisdictions eg Victoria, Western Australia and Queensland also provide judges with fully maintained private plated motor vehicles.
- 21. So that Supreme Court Judges are not disadvantaged by comparison with Federal Court Judges, it is necessary to compensate NSW Supreme Court Judges for the private use motor vehicle benefits enjoyed by Federal Court Judges. The Conveyance Allowance is, as was the additional amount before it, intended to provide such compensation.
- 22. State judicial officers may (but are not obliged to) use the Conveyance Allowance towards the cost of leasing a motor vehicle through the State Government's leasing scheme. Vehicles can be leased on a 100 percent private use basis ie the officer meets all the lease costs, which include running and on road costs, from his/her salary. Alternatively, where the officer establishes a need to use the vehicle for business related travel eg circuit court work, the officer can take a business/private lease, where an agreed percentage of the lease costs is met by the Attorney General's Department.
- 23. The administrative arrangements surrounding the Tribunal's determinations are a matter for the Attorney General's Department. However, the Tribunal considers it is reasonable to expect that an officer who pays for a vehicle on a 100 percent private basis should be reimbursed for any business related travel undertaken in that vehicle. Conversely an officer who has a business component built into the vehicle lease might be expected not to claim business related motor vehicle travel costs except and to the extent that they exceed the business percentage agreed in the lease.
- 24. The Tribunal now turns to the question of the quantum of the Allowance.
- 25. The Federal model is simple, in that the Federal Judge chooses a car and all costs except for the nominal contribution of the Judge are met by the Court. In NSW the officer must personally bear these costs.
- 26. Costings for leasing of motor vehicles are based on the standard methodology used in the NSW public sector to determine annual costs to an officer who salary sacrifices to lease a motor vehicle. To determine the annual cost of the vehicle it is necessary to have the make and model of the vehicle, the percentage of private/business use and an estimate of the kilometres to be travelled in the relevant 12 month period.
- 27. The Tribunal in 2003 used a Holden Calais as the benchmark vehicle on which to base the quantum of the Conveyance Allowance.
- 28. As part of this review, the Tribunal has considered the appropriateness of using one make and model of motor vehicle to determine the quantum of the allowance.
- 29. Vehicles made available to and chosen by Federal Court Judges vary in make and model.
- 30. The Tribunal has sought from the NSW Attorney General's Department details of the current composition of the judicial fleet of vehicles. The vehicles presently leased by NSW Judges and Magistrates vary in make and model to the extent that there is no one vehicle that reasonably can be used as a benchmark for costings.

- 31. The Tribunal considers that a more appropriate approach to determining the quantum of the entitlement is to use the average of a range of costs, rather than to use one particular make and model. Using this approach the Tribunal considers that an amount of \$20,500 is presently appropriate for the Conveyance Allowance.
- 32. The Tribunal has given careful consideration to submissions that the Conveyance Allowance should be uniform across all NSW jurisdictions. The Tribunal acknowledges in particular that many District Court Judges and Magistrates in the course of their duties are likely to be involved in significantly more travel than are Judges of the Supreme Court. However, the Tribunal is informed that in other State jurisdictions there is a differential in the category of vehicles made available to Supreme Court Judges and those made available to District Court Judges and Magistrates. On balance the Tribunal considers it reasonable that the rates for District Court Judges and Magistrates should be proportional to the rate determined for the Judges of the Supreme Court.
- 33. Finally, the Tribunal referred to the Crown Solicitor a submission from a judicial officer which questioned the legality of certain aspects of the Tribunal's 21 June 2003 determination. The Crown Solicitor has advised the Tribunal that the amount determined as a Conveyance Allowance is in fact an allowance and is not invalid, and further has confirmed that in any event the Tribunal's determination is not affected by any error, whether jurisdictional or otherwise.
- 34. Having regard to this advice the Tribunal will take no further action in respect of the particular submission.

#### CONCLUSION

35. Having regard to the matters outlined above, and after considering the views of the Assessors, the Tribunal makes the following determination in respect of the Conveyance Allowance to take effect on and from 1 October 2005.

Dated: 25 October 2005

HELEN WRIGHT,

Statutory and Other Offices Remuneration Tribunal

#### **DETERMINATION No. 5**

CONVEYANCE ALLOWANCE effective on and from 1 October 2005

Full time Office Holders receiving salary as, or equivalent to a Supreme Court Judge or higher shall be entitled to a Conveyance Allowance of \$20,500 pa.

Full time Office Holders receiving salary as, or equivalent to a District Court Judge shall be entitled to a Conveyance Allowance of \$18,450 pa.

Full time Office Holders receiving salary below that of a District Court Judge shall be entitled to a Conveyance Allowance of \$16,400 pa.

The Conveyance Allowance here determined shall not count towards Judges' pension or for superannuation purposes.

Dated: 25 October 2005.

HELEN WRIGHT.

Statutory and Other Offices Remuneration Tribunal

# STATUTORY AND OTHER OFFICES REMUNERATION TRIBUNAL

Annual Report and Determination: Acting Deputy President of the Workers Compensation Commission

#### REPORT:

#### Background:

- On 18 January 2005, the Tribunal made its initial Report and Determination on the remuneration payable to the Acting Deputy Presidents of the Workers Compensation Commission. In its Report the Tribunal concluded that:
  - "... the remuneration for Acting Deputy Presidents of the Workers Compensation Commission should reflect the daily equivalent of the full Deputy President rate, noting that Acting Deputy Presidents will exercise the same functions as the full time Deputy Presidents."
- In its Report and Determination of 28 September 2005
  the Tribunal determined an increase of 4.1 percent for
  the full time Members of the Workers Compensation
  Commission effective on and from 1 October 2005.
  A similar increase is, therefore, appropriate for the
  Acting Deputy Presidents of the Workers Compensation
  Commission.

#### **DETERMINATION:**

Pursuant to section 13 of the Act, the Tribunal determines that the rate of remuneration for Acting Presidents of the Workers Compensation Commission shall be \$890 per day.

Dated: 31 October 2005

HELEN WRIGHT,

Statutory and Other Offices Remuneration Tribunal

#### STATUTORY AND OTHER OFFICES REMUNERATION ACT 1975

#### **ERRATUM**

THE Annual Report and Determination of the Judges Magistrates and Related Group of 28 September 2005 is amended as set out hereunder

#### Determination No. 4:

Acting Judge of the Supreme Court \$1,135 per day
Acting Judge of the District Court \$1,021 per day

HELEN WRIGHT,

Statutory and Other Offices Remuneration Tribunal

#### **SUBORDINATE LEGISLATION ACT 1989**

Podiatrists Regulation 2005

THE NSW Department of Health proposes to make the Podiatrists Regulation 2005. The objects of the proposed regulation are to, in conjunction with the Podiatrists Act 2003, provide minimum standards for the safe and effective delivery of podiatry services by:

- requiring the conscientious observance of infection control practices to ensure the safety of podiatrists, other health care providers, health care consumers and the general public; and
- setting minimum standards for the advertising and promotion of podiatry services.

In accordance with the requirements of the Subordinate Legislation Act 1989 a regulatory impact statement has been prepared to discuss the detail of the proposed Regulation and its costs and benefits.

To facilitate public consultation a copy of the regulatory impact statement and the draft Regulation may be obtained from the Department of Health's Internet site www.health. nsw.gov.au/legal/publications.html or by contacting the Department's Legal and Legislative Services Branch on (02) 9391 9616, or by email legal@doh.health.nsw.gov.au.

Comments and submissions will be accepted until 5.00 p.m. on Tuesday 22 November 2005.

#### TRANSPORT ADMINISTRATION ACT 1988

# LAND ACQUISITION (JUST TERMS COMPENSATION) ACT 1991

Notice of Compulsory Acquisition of Interest in Land for the Purposes of the Transport Infrastructure Development Corporation

THE Transport Infrastructure Development Corporation, with the approval of Her Excellency the Governor, declares that the interest in land described in the Schedule hereto is acquired by compulsory process under the provisions of the Land Acquisition (Just Terms Compensation) Act 1991 for the purposes of the Transport Infrastructure Development Corporation, as authorised by the Transport Administration Act 1988 being for the Epping to Chatswood Rail Line.

Dated this 20th day of May 2005.

JOHN MAHER, Acting Chief Executive

#### **SCHEDULE**

(Easement)

Easement rights as described hereunder over the site described as:

All that stratum of land situate at Chatswood West in the Local Government Area of Ku-Ring-Gai, Parish of Gordon, County of Cumberland and State of New South Wales, shown as '(A) PROPOSED EASEMENT FOR ROCK ANCHORS 2 and 4 WIDE' in Deposited Plan 1074385 and said to be in the possession of the State of New South Wales.

#### EASEMENT RIGHTS

#### 1. DEFINITIONS AND INTERPRETATION

#### 1.1 Definitions

These meanings, in any form, apply unless the contrary intention appears:

"Easement" means the Terms of Easement in clause 3 in relation to the Easement Site.

"Easement Site" means:

- (a) part of the Lot Burdened being approximately 125.5 square metres in area, on a horizontal plane of approximately 10 square metres and a depth of between 3 and 5 metres under the natural surface of the land; positioned on the north western boundary of the Lot Burdened; and
- (b) all items within the Easement Site which are the subject of the Easement.

"Grantee" means:

- (a) TIDC; and
- (b) any person who is at any time entitled to an estate or interest in possession of the Lot Benefited

"Grantor" means the registered proprietor of the Lot Burdened.

"Lot Benefited" means Lot 1 in Deposited Plan 1041540 and any other lot benefited by the Fasement

"Lot Burdened" means the land formerly in Lot 9 in Deposited Plan 1041540.

"TIDC" means Transport Infrastructure Development Corporation and its successors and assigns.

#### 1.2 References to certain terms

Unless a contrary intention appears, a reference in this instrument to:

- (a) a law, ordinance or code includes regulations and other instruments under it and consolidations, amendments, re-enactments or replacement of any of them;
- (b) the singular includes the plural and vice versa;
- (c) the words "include" and "including" are not used as, nor are they to be interpreted as, words of limitation.

#### 1.3 Headings

Headings do not affect the interpretation of this instrument.

#### 2. EASEMENT

The Easement comprises covenants and agreements between:

- (a) each Grantee for itself, its successors and assigns and every person who is at any time entitled to an estate or interest in possession of the Lot Benefited or any part of it with which the right is capable of enjoyment; and
- (b) each Grantor for itself, its successors and assigns and every person who is at any time entitled to an estate or interest in possession of the Lot Burdened or any part of it with which the right is capable of enjoyment,

to the intent that the benefit and burden of those covenants and agreements are annexed to and pass with the benefits and burdens of the Easement .

#### 3. TERMS OF EASEMENT FOR ROCK ANCHORS

#### 3.1 Installation

- (a) The Grantee may install and maintain on those parts of the Easement Site rock anchors (and associated cables and equipment) as are reasonably necessary to ensure the structural stability of the rock face near the boundary of the Lot Burdened.
- (b) The Grantee may do anything reasonably necessary to install the rock anchors, including:
  - (i) entering the Lot Burdened and remaining there for any reasonable time; and
  - (ii) carrying out work in connection with the installation and maintenance of the rock anchors; and
  - (iii) taking onto the Lot Burdened anything necessary for the installation of the rock anchors on the Easement Site.

#### 3.2 Exercise of rights

In exercising its rights under this easement, the Grantee must:

- (a) ensure that all work is done properly; and
- (b) cause as little inconvenience as possible to the Grantor and any occupier of the Lot Burdened; and
- (c) cause as little damage as is practicable to the Lot Burdened and any improvement on it; and
- (d) make good any collateral damage.

TIDC Reference: 89580v1

### **TENDERS**

# **Department of Commerce**

### SUPPLIES AND SERVICES FOR THE PUBLIC SERVICE

Information in relation to the Department of Commerce proposed, current and awarded tenders is available on:

http://www.tenders.nsw.gov.au

### PRIVATE ADVERTISEMENTS

#### **COUNCIL NOTICES**

#### SUTHERLAND SHIRE COUNCIL

#### Erratum

A notice published in *Government Gazette* No. 111 of 3rd October 1947, Folio 2338, Alterations to Names of Roads, is hereby withdrawn. This notice does not affect the roads named in *Government Gazette* No. 97 of 20 August 1948, Folio 2173, *Government Gazette* No. 86 of 10 July 1970, Folio 2769 and *Government Gazette* No. 161 of 13 November 1998, Folio 8891.

#### TWEED SHIRE COUNCIL

NOTICE is hereby given by Tweed Shire Council pursuant to section 50 of the Local Government Act 1993 that the land described in the schedule below is hereby vested in Council as Public Reserve. J. F. GRIFFIN, General Manager, Tweed Shire Council, PO Box 816, Murwillumbah NSW 2484.

#### SCHEDULE 1

Lot 21, Section 15, DP 28390, Corner of Hillcrest Avenue and Marie Street, Tweed Heads South. [1724]

#### **ESTATE NOTICES**

NOTICE of intended distribution of estate.—Any person having any claim upon the estate of PATRICIA KENNEDY, late of Woy Woy, in the State of New South Wales, retired, who died on 27 August 2005, must send particulars of his/her claim to the executors John Darryll Turnell and Paul Andrew Mereniuk, c.o. Peninsular Law, Solicitors, 103-105, Blackwall Road, Woy Woy NSW 2256, within one (1) calendar month from publication of this notice. After that time the assets may be conveyed and distributed having regard only to the claims which at the time of distribution they have notice. Probate was granted in New South Wales on 19 October 2005. PENINSULAR LAW, Solicitors, 103-105, Blackwall Road, Woy Woy NSW 2256 (DX 8806, Woy Woy), tel.: (02) 4342 1277.

NOTICE of intended distribution of estate.—Any person having any claim upon the estate of RAYMOND JOHN DENIS, late of 501/55 Walker Street, Redfern, in the State of New South Wales, retired, who died on 2 July 2004, must send particulars of his claim to the executor, Alan Jessop, c.o. Piper Alderman, Solicitors, Level 23, Governor Macquarie Tower, 1 Farrer Place, Sydney, NSW 2000, within one (1) calendar month from publication of this notice. After that time the assets of the estate may be conveyed and distributed having regard only to the claims of which at the time of distribution the Executors have notice. Probate was granted in New South Wales on 25 January 2005. PIPER ALDERMAN, Solicitors, Level 23, Governor Macquarie Tower, 1 Farrer Place, Sydney, NSW 2000 tel.: (02) 9253 9999.

NOTICE of intended distribution of estate.—Any person having any claim upon the estate of PATRICIA CASSIDY, late of 37 Clifton Street, Waverton, who died on 10 July 2005, must send particulars of his claim to the executors,

c.o. John S. Fordham, Solicitor, 12 Station Street, West Ryde, NSW 2114, within one (1) calendar month from publication of this notice. After that time the executor may distribute the assets of the estate having regard only to the claims of which at the time of distribution he has notice. Probate was granted in New South Wales on 26 October 2005. JOHN S. FORDHAM, Solicitor, 12 Station Street, West Ryde, NSW 2114 (PO Box 107, West Ryde 1685), (DX27551, West Ryde), tel.: (02) 9858 1533. Reference: JSF.KS.05177.

NOTICE of intended distribution of estate.—Any person having any claim upon the estate of DAVID ALAN DUROE late of Oyster Bay, in the State of New South Wales, retired ground engineer, who died on 29 July, 2005 must send particulars of his claim to the executor, c.o. Mervyn Finlay, Thorburn & Marshall, "Windeyer Chambers", Level 2, 225 Macquarie Street, Sydney within one calendar month from publication of this notice. After that time assets of the estate and the property may be conveyed and distributed having regard only to the claims of which at the time of conveyance or distribution the executors have notice. Probate was granted to Beryl Grace Duroe in New South Wales on 26 October, 2005. MERVYN FINLAY, THORBURN & MARSHALL, Solicitors, Level 2, 225 Macquarie Street, Sydney NSW 2000 (DX 796, Sydney), REF:DLT:224105, tel.: (02) 9223 6544. [1728]

NOTICE of intended distribution of estate.—Any person having any claim upon the estate of FRANCIS ALFRED SULLIVAN late of Daceyville, in the State of New South Wales, retired company representative, who died on 16 August, 2005 must send particulars of his claim to the executor, c.o. Mervyn Finlay, Thorburn & Marshall, "Windeyer Chambers", Level 2, 225 Macquarie Street, Sydney within one calendar month from publication of this notice. After that time assets of the estate and the property may be conveyed and distributed having regard only to the claims of which at the time of conveyance or distribution the executors have notice. Probate was granted to Diana Leslie Thorburn in New South Wales on 26 October, 2005. MERVYN FINLAY, THORBURN & MARSHALL, Solicitors, Level 2, 225 Macquarie Street, Sydney NSW 2000 (DX 796, Sydney), REF:DLT:224805, tel.: (02) 9223 6544.

NOTICE of intended distribution of estate.—Any person having any claim upon the estate of NORMA MARTHA PERFREMENT, late of Bankstown, in the State of New South Wales, widow, who died on 19 August 2005, must send particulars of his claim to the executrix, Camille Marie Knudsen, c.o. Olliffe & Co., Solicitors, 7/1-5 Jacobs Street, Bankstown NSW 2200, within one (1) calendar month from publication of this notice. After that time the executrix may distribute the assets of the estate having regard only to the claims of which at the time of distribution she has notice. Probate was granted in New South Wales on 10 October 2005. OLLIFFE & CO., Solicitors, 7/1-5 Jacobs Street, Bankstown NSW 2200 (DX 11213 Bankstown), tel.: (02) 9790 3903.

[1730]

#### **COMPANY NOTICES**

NOTICE of a General Meeting of members.—AI UNDERWRITERS, ACN 000 685 898 (in voluntary liquidation).—Notice is hereby given that the a General Meeting of members of the Company will be held at 10.15 a.m. on Thursday 1 December 2005 at Level 5, 14 Martin Place, Sydney. Agenda: To hold the Final Meeting of the Company and receive an account of how the winding up has been conducted. Dated 31 October 2005. By Order of the Board, S. B. HUMPHRYS, Liquidator, c.o. Moore Stephens Sydney Pty Limited, Chartered Accountants, Level 5, CML Building, 14 Martin Place, Sydney NSW 2000 tel. (02) 8236 7700

NOTICE of a General Meeting of members.—CBI INVESTMENTS LIMITED, ACN 053 352 202 (in voluntary liquidation).—Notice is hereby given that the a General Meeting of members of the Company will be held at 9.45 a.m. on Thursday 1 December 2005 at Level 5, 14 Martin Place, Sydney. Agenda: To hold the Final Meeting of the Company and receive an account of how the winding up has been conducted. Dated 31 October 2005. By Order of the Board, S. B. HUMPHRYS, Liquidator, c.o. Moore Stephens Sydney Pty Limited, Chartered Accountants, Level 5, CML Building, 14 Martin Place, Sydney NSW 2000 tel. (02) 8236 7700

[1732

NOTICE of a General Meeting of members.—LEWYHEIRS PTY LTD, ACN 003 956 608 (in voluntary liquidation).—Notice is hereby given that the a General Meeting of members of the Company will be held at 9.15 a.m. on Thursday 1 December 2005 at Level 5, 14 Martin Place, Sydney. Agenda: To hold the Final Meeting of the Company and receive an account of how the winding up has been conducted. Dated 31 October 2005. By Order of the Board, S. B. HUMPHRYS, Liquidator, c.o. Moore Stephens Sydney Pty Limited, Chartered Accountants, Level 5, CML Building, 14 Martin Place, Sydney NSW 2000 tel. (02) 8236 7700 [1733]

NOTICE of a General Meeting of members.—CHARLES ESTATE PTY LTD, ACN 000 029 452 (in voluntary liquidation).—Notice is hereby given that the a General Meeting of members of the Company will be held at 10.30 a.m. on Thursday 1 December 2005 at Level 5, 14 Martin Place, Sydney. Agenda: To hold the Final Meeting of the Company and receive an account of how the winding up has been conducted. Dated 31 October 2005. By Order of the Board, S. B. HUMPHRYS, Liquidator, c.o. Moore Stephens Sydney Pty Limited, Chartered Accountants, Level 5, CML Building, 14 Martin Place, Sydney NSW 2000 tel. (02) 8236 7700.

[1734]

NOTICE of a General Meeting of members.—MILTON NOMINEES PTY LTD, ACN 002 037 005 (in voluntary liquidation).—Notice is hereby given that the a General Meeting of members of the Company will be held at 9.30am on Thursday 1 December 2005 at Level 5, 14 Martin Place, Sydney. Agenda: To hold the Final Meeting of the Company and receive an account of how the winding up has been conducted. Dated 31 October 2005. By Order of the Board, S. B. HUMPHRYS, Liquidator, c.o. Moore Stephens Sydney Pty Limited, Chartered Accountants, Level 5, CML Building, 14 Martin Place, Sydney NSW 2000 tel. (02) 8236 7700.

NOTICE of a General Meeting of members.—AUSTRALIAN MORTGAGE CORPORATION PTY LTD, ACN 008 454 091 (in voluntary liquidation).—Notice is hereby given that the a General Meeting of members of the Company will be held at 10.00 a.m. on Thursday 1 December 2005 at Level 5, 14 Martin Place, Sydney. Agenda: To hold the Final Meeting of the Company and receive an account of how the winding up has been conducted. Dated 31 October 2005. By Order of the Board, S. B. HUMPHRYS, Liquidator, c.o. Moore Stephens Sydney Pty Limited, Chartered Accountants, Level 5, CML Building, 14 Martin Place, Sydney NSW 2000 tel. (02) 8236 7700.

NOTICE to declare dividend.—WYNJON PTY LIMITED, ACN 008 422 820 (in voluntary liquidation).— A dividend is to be declared on 12 December 2005 for the company. Creditors whose debts or claims have not already been admitted are required on or before 2 December 2005, to formally prove their debts or claims. If they do not, they will be excluded from the benefit of the dividend. Dated 31 October 2005. F. MACDONALD, Liquidator, c.o. K. B. Raymond & Co., 2/231 Clarence Street, Sydney, NSW 2000, tel.: (02) 9299 6521.

NOTICE to creditors.-FIDELITY ST GEORGE ADMINISTRATION CO-OPERATIVE LIMITED (in voluntary liquidation).-In the matter of Co-operation Act and The Corporations Law.-Notice is hereby given that all persons having any claims against the above Administration Society are required on or before 25 November 2005 to send their names and addresses and particulars of their debts and claims to Maree Emery, the Liquidator of the said Administration Society, at her office and if so required by notice in writing from the said Liquidator, are personally or by their Solicitors to come in and prove their debts or claims at such time and place as shall be specified in such notice, or in default thereof they shall be excluded from the benefits of any distribution made before such debts are so lodged or proved. dated at Newtown 27 October 2005. M. EMERY, Liquidator, c.o. Fidelity St George Administration Co-operative Limited, 43 Enmore Road, Newtown NSW 2042, tel.: (02) 9557 1898.

NOTICE of voluntary winding up.—FIDELITY ST GEORGE ADMINISTRATION CO-OPERATIVE LIMITED (in voluntary liquidation).—At a special meeting of the above Administration Society duly convened and held at Newtown on 15 September 2005 the subjoined special resolution was duly passed. It was resolved that: (1) the Administration Society be wound up voluntarily. (2) that Maree Emery, 43 Enmore Road, Newtown NSW 2042, be appointed Liquidator at a fee of One Thousand Dollars (\$1000.00) or such lesser fee as may be determined by the Co-operative Advisory Council. (3) that the Liquidator be empowered to compromise with debtors and/or creditors. D. L. SCUTTS, Director, A. R. Parker, Secretary, c.o. Fidelity St George Administration Co-operative Limited, 43 Enmore Road, Newtown NSW 2042, tel.: (02) 9557 1898.

[1735]

#### **OTHER NOTICES**

IN the District Court of New South Wales Murwillumbah No. 133 of 2004, Form 104 Notice of Sale of Land (Pt 36 r 4 (1).) between GREGORY GUSTAVE O'REILLY being a Solicitor/Director of and on behalf of O'Reilly & Sochacki Lawyers, 1 Little Queen Street, Murwillumbah NSW 2484, Judgement Creditor and RICHARD ANDREW SCUTTS of Lot 1, Snake Gully Road, Burringbar NSW 2483, Judgement Creditor. On 10 December 2005, at 11.00 a.m. all the right, title and interest of the judgement debtor in the land Lot 1, Snake Gully Road, Burringbar in the State of New South Wales being the whole of the land comprised in folio identifier 1/717964 will be sold under a writ of execution (unless the writ is previously satisfied) by public auction at L. J. HOOKER, 131 Murwillumbah Street, Murwillumbah. Dated 27 October 2005. O'REILLY & SOCHACKI LAWYERS, BGF House, 1 Little Queen Street, Murwillumbah NSW 2484, PO Box 84, Murwillumbah NSW 2484, tel: (02) 6672 2878.

Authorised to be printed ROBERT J. GALLAGHER, Government Printer.

ISSN 0155-6320