

689

Government Gazette of the state of NEW SOUTH WALES

Number 32

Friday, 11 March 2005

Published under authority by Government Advertising and Information

# LEGISLATION

# Regulations



New South Wales

## Public Authorities (Financial Arrangements) Amendment (Authorities) Regulation 2005

under the

Public Authorities (Financial Arrangements) Act 1987

Her Excellency the Governor, with the advice of the Executive Council, has made the following Regulation under the *Public Authorities (Financial Arrangements) Act 1987*.

ANDREW REFSHAUGE, M.P., Treasurer

### **Explanatory note**

The object of this Regulation is to prescribe the Clinical Excellence Commission and HealthQuest as authorities for the purposes of the *Public Authorities (Financial Arrangements) Act 1987*.

This Regulation is made under the *Public Authorities (Financial Arrangements) Act 1987*, including the definition of *authority* in section 3 (1) and section 43 (the general regulation-making power).

Clause 1 Public Authorities (Financial Arrangements) Amendment (Authorities) Regulation 2005

### Public Authorities (Financial Arrangements) Amendment (Authorities) Regulation 2005

under the

Public Authorities (Financial Arrangements) Act 1987

#### 1 Name of Regulation

This Regulation is the *Public Authorities (Financial Arrangements)* Amendment (Authorities) Regulation 2005.

# 2 Amendment of Public Authorities (Financial Arrangements) Regulation 2000

The *Public Authorities (Financial Arrangements) Regulation 2000* is amended as set out in Schedule 1.

Public Authorities (Financial Arrangements) Amendment (Authorities) Regulation 2005

Amendment

Schedule 1

(Clause 2)

### Schedule 1 Amendment

Schedule 4 Authorities specifically included Insert in alphabetical order: Clinical Excellence Commission HealthQuest



New South Wales

## Public Authorities (Financial Arrangements) Amendment (Cancer Institute) Regulation 2005

under the

Public Authorities (Financial Arrangements) Act 1987

Her Excellency the Governor, with the advice of the Executive Council, has made the following Regulation under the *Public Authorities (Financial Arrangements) Act 1987.* 

ANDREW REFSHAUGE, M.P.,

Treasurer

#### **Explanatory note**

The object of this Regulation is to confer additional investments powers on the Cancer Institute (NSW).

This Regulation is made under the *Public Authorities (Financial Arrangements) Act 1987*, including clause 2 (c) of Schedule 4 and section 43 (the general regulation-making power).

s04-668-35.p01

Public Authorities (Financial Arrangements) Amendment (Cancer Institute)Clause 1Regulation 2005

### Public Authorities (Financial Arrangements) Amendment (Cancer Institute) Regulation 2005

under the

Public Authorities (Financial Arrangements) Act 1987

#### 1 Name of Regulation

This Regulation is the *Public Authorities (Financial Arrangements)* Amendment (Cancer Institute) Regulation 2005.

# 2 Amendment of Public Authorities (Financial Arrangements) Regulation 2000

The *Public Authorities (Financial Arrangements) Regulation 2000* is amended as set out in Schedule 1.

Public Authorities (Financial Arrangements) Amendment (Cancer Institute) Regulation 2005

Amendment

Schedule 1

### Schedule 1 Amendment

(Clause 2)

#### Clause 52P

Insert after clause 52O:

#### 52P Additional investment powers—Cancer Institute (NSW)

The following additional investments are prescribed in respect of the Cancer Institute (NSW) (*the Institute*) for the purposes of clause 2 (c) of Schedule 4 to the Act:

- (a) any investment in a unit trust scheme within the meaning of the *Duties Act 1997*,
- (b) in the case of funds of or under the control of the Institute comprising property the subject of a gift, devise or bequest to the Institute—investment in such manner as will enable the property to be retained by the Institute in the form that the property was gifted, devised or bequeathed,
- (c) investment in such manner as may be necessary to enable the Institute to act as provided by section 16 (3) of the *Cancer Institute (NSW) Act 2003.*





New South Wales

### Public Authorities (Financial Arrangements) Amendment (NSW Businesslink Pty Limited) Regulation 2005

under the

Public Authorities (Financial Arrangements) Act 1987

Her Excellency the Governor, with the advice of the Executive Council, has made the following Regulation under the *Public Authorities (Financial Arrangements) Act 1987*.

ANDREW REFSHAUGE, M.P.,

Treasurer

### Explanatory note

The object of this Regulation is to prescribe NSW Businesslink Pty Limited as an authority for the purposes of the *Public Authorities (Financial Arrangements) Act 1987*. The prescription will, among other things, enable that company to obtain financial accommodation from the Treasury Corporation under the Act and allow the Treasurer to advance money to that company.

This Regulation is made under the *Public Authorities (Financial Arrangements) Act 1987*, including the definition of *authority* in section 3 (1) and section 43 (the general regulation-making power).

s05-045-16.p02

Clause 1 Public Authorities (Financial Arrangements) Amendment (NSW Businesslink Pty Limited) Regulation 2005

### Public Authorities (Financial Arrangements) Amendment (NSW Businesslink Pty Limited) Regulation 2005

under the

Public Authorities (Financial Arrangements) Act 1987

#### 1 Name of Regulation

This Regulation is the *Public Authorities (Financial Arrangements)* Amendment (NSW Businesslink Pty Limited) Regulation 2005.

# 2 Amendment of Public Authorities (Financial Arrangements) Regulation 2000

The *Public Authorities (Financial Arrangements) Regulation 2000* is amended as set out in Schedule 1.

Public Authorities (Financial Arrangements) Amendment (NSW Businesslink Pty Limited) Regulation 2005

Amendment

Schedule 1

(Clause 2)

### Schedule 1 Amendment

Schedule 4 Authorities specifically included Insert in alphabetical order: NSW Businesslink Pty Limited

Page 3



#### New South Wales

### Protection of the Environment Operations (General) Amendment (Luna Park) Regulation 2005

under the

Protection of the Environment Operations Act 1997

Her Excellency the Governor, with the advice of the Executive Council, has made the following Regulation under the *Protection of the Environment Operations Act* 1997.

BOB DEBUS, M.P., Minister for the Environment

#### **Explanatory note**

The object of this Regulation is to amend the *Protection of the Environment Operations* (General) Regulation 1998 to exempt certain activities carried out at the Luna Park site from the operation of certain provisions of the *Protection of the Environment Operations Act 1997* insofar as they relate to the emission of noise. The exemption is subject to compliance with the conditions of certain development consents granted under the *Environmental Planning* and Assessment Act 1979.

This Regulation is made under the *Protection of the Environment Operations Act 1997*, including sections 286 and 323 (the general regulation-making power).

s04-693-25.p01

Clause 1

Protection of the Environment Operations (General) Amendment (Luna Park) Regulation 2005

### Protection of the Environment Operations (General) Amendment (Luna Park) Regulation 2005

under the

Protection of the Environment Operations Act 1997

#### 1 Name of Regulation

This Regulation is the Protection of the Environment Operations (General) Amendment (Luna Park) Regulation 2005.

#### 2 Amendment of Protection of the Environment Operations (General) Regulation 1998

The Protection of the Environment Operations (General) Regulation 1998 is amended as set out in Schedule 1.

700

Protection of the Environment Operations (General) Amendment (Luna Park) Regulation 2005

Amendment

Schedule 1

### Schedule 1 Amendment

(Clause 2)

#### Clause 69

Insert after clause 68:

#### 69 Exemption for noise control and abatement provisions

- (1) Activities carried out at the Luna Park site are exempt from the following provisions of the Act:
  - (a) Part 4.3 of Chapter 4 (but only insofar as the provisions relate to the emission of noise),
  - (b) section 139,
  - (c) Part 8.6 of Chapter 8.
- (2) Subclause (1) applies only if the activities carried out at the Luna Park site are subject to one or more of the following development consents and are carried out in compliance with such of the conditions of those consents as are relevant to those activities:
  - (a) the consent to development application 154–06–01 granted by the Minister on 31 January 2002 under section 80 of the *Environmental Planning and Assessment Act* 1979,
  - (b) the consent to development application 151–5–2002 granted by the Minister on 21 January 2003 under section 80 of the *Environmental Planning and Assessment Act* 1979,
  - (c) the consent to development application 201–6–2002 granted by the Minister on 21 January 2003 under section 80 of the *Environmental Planning and Assessment Act* 1979.
- (3) In this clause:

*development application* has the same meaning as in the *Environmental Planning and Assessment Act 1979*.

*Luna Park site* has the same meaning as in the *Luna Park Site Act* 1990.

*Minister*, in relation to a consent to a development application, means the Minister who was consent authority for the development concerned under clause 10 of the *State Environmental Planning Policy No* 56—*Sydney Harbour Foreshores and Tributaries*.

## Orders



#### New South Wales

### Public Sector Employment and Management (Motor Vehicle Repair Industry Authority) Order 2005

under the

Public Sector Employment and Management Act 2002

#### MARIE BASHIR, Governor

I, Professor Marie Bashir AC, Governor of the State of New South Wales, with the advice of the Executive Council, and in pursuance of Chapter 4 of the *Public Sector Employment and Management Act 2002*, make the following Order. Dated, this 9th day of March 2005.

By Her Excellency's Command,

BOB CARR, M.P., Premier

s04-644-35.p02

Clause 1

Public Sector Employment and Management (Motor Vehicle Repair Industry Authority) Order 2005

# Public Sector Employment and Management (Motor Vehicle Repair Industry Authority) Order 2005

under the

Public Sector Employment and Management Act 2002

#### 1 Name of Order

This Order is the Public Sector Employment and Management (Motor Vehicle Repair Industry Authority) Order 2005.

# 2 Abolition of Motor Vehicle Repair Industry Authority (as a Department) and transfer of branches

- (1) All branches are removed from the Motor Vehicle Repair Industry Authority and added to the Department of Commerce.
- (2) The group of staff attached to the Motor Vehicle Repair Industry Authority are abolished as a Department of the Public Service.

#### 3 Amendment of Schedule 1 to Public Sector Employment and Management Act 2002

Schedule 1 (Departments) to the *Public Sector Employment and Management Act 2002* is amended by omitting the matter relating to the Motor Vehicle Repair Industry Authority.

### TRANS-TASMAN MUTUAL RECOGNITION ARRANGEMENT

### NOTICE

I, Robert John Carr, as the designated person for the State of New South Wales and in accordance with section 43 of the *Trans-Tasman Mutual Recognition Act* 1997 of the Commonwealth, endorse the proposed regulations set out in the Schedule to this notice for the purposes of sections 43 and 48 of that Act.

BOB CARR, Premier New South Wales

> Trans-Tasman Mutual Recognition Amendment Regulations 2005 (No.)



Trans-Tasman Mutual Recognition Amendment Regulations 2005 (No.)<sup>1</sup>

I, PHILIP MICHAEL JEFFERY, Governor-General of the Commonwealth of Australia, acting with the advice of the Federal Executive Council, make the following Regulations under the *Trans-Tasman Mutual Recognition Act* 1997.

Dated

2005

Governor-General

By His Excellency's Command

IAN MACFARLANE Minister for Industry, Tourism and Resources

> Trans-Tasman Mutual Recognition Amendment Regulations 2005 (No. )

Regulation 3

#### 1 Name of Regulations

These Regulations are the *Trans-Tasman Mutual Recognition* Amendment Regulations 2005 (No. ).

### 2 Commencement

These Regulations commence on the day after they are registered.

### 3 Amendment of *Trans-Tasman Mutual Recognition Regulations 1999*

Schedule 1 amends the *Trans-Tasman Mutual Recognition* Regulations 1999.

### Schedule 1 Amendment

(regulation 3)

[1] Regulation 5

*omit* 30 April 2005. *insert* 30 April 2006.

#### Note

1. All legislative instruments and compilations are registered on the Federal Register of Legislative Instruments kept under the Legislative Instruments Act 2003. See www.frli.gov.au

Trans-Tasman Mutual Recognition Amendment Regulations 2005 (No. )

# **OFFICIAL NOTICES**

### **Appointments**

#### **MACQUARIE UNIVERSITY ACT 1989**

Notification of Appointment to the Council

I, CARMEL TEBBUTT, Minister for Education and Training, in pursuance of section 9(4) of the Macquarie University Act 1989, appoint the following persons:

Mrs Barbara Perry, M.P.,

The Hon. Ian West, M.L.C.,

as members of the Council of Macquarie University for a term of office expiring on 31 December 2005.

CARMEL TEBBUTT, M.L.C., Minister for Education and Training

## Department of Infrastructure, Planning and Natural Resources

### **Infrastructure and Planning**



# Bankstown Local Environmental Plan 2001 (Amendment No 10)

under the

Environmental Planning and Assessment Act 1979

I, the Minister Assisting the Minister for Infrastructure and Planning (Planning Administration), make the following local environmental plan under the *Environmental Planning and Assessment Act 1979*. (P02/00096/S69)

DIANE BEAMER, M.P., Minister Assisting the Minister for Infrastructure and Planning (Planning Administration)

e04-209-43.p01

Clause 1 Bankstown Local Environmental Plan 2001 (Amendment No 10)

# Bankstown Local Environmental Plan 2001 (Amendment No 10)

under the

Environmental Planning and Assessment Act 1979

#### 1 Name of plan

This plan is Bankstown Local Environmental Plan 2001 (Amendment No 10).

#### 2 Aims of plan

This plan aims to allow development to be carried out for the purpose of high-tech industry on the land to which this plan applies with the consent of the Council of the City of Bankstown. The maximum floor space ratio for such development is to be 0.6:1.

#### 3 Land to which plan applies

This plan applies to land situated within the City of Bankstown, being Lots 1 and 2, DP 872124, and known as 52 and 60 Roberts Road, Greenacre, as shown edged heavy black on the map marked "Bankstown Local Environmental Plan 2001 (Amendment No 10)" deposited in the office of the Council of the City of Bankstown.

Bankstown Local Environmental Plan 2001 (Amendment No 10)

#### Clause 4

#### 4 Amendment of Bankstown Local Environmental Plan 2001

*Bankstown Local Environmental Plan 2001* is amended by inserting at the end of Schedule 2 an appropriate Item number in the first column and the following matter in the second and third columns, respectively:

Lots 1 and 2, DP 872124, known as 52 and 60 Roberts Road, Greenacre, as shown edged heavy black on the map marked "Bankstown Local Environmental Plan 2001 (Amendment No 10)"	High-tech industry—being an enterprise:	
	man proc	as as its primary function the facture, development, production, ssing or assembly of, or research any of the following:
	(i)	electronic and microelectronic systems and goods and components,
	(ii)	information technology, computer software and hardware,
	(iii)	instrumentation and instruments,
	(iv) (v)	biological, pharmaceutical, medical or paramedical systems, goods and components,
		other goods, systems and

- (v) other goods, systems and components intended for use in science and technology, and
- (b) that does not interfere with the amenity of the neighbourhood by reason of the emission of noise, vibration, smell, fumes, smoke, vapour, steam, soot, ash, waste water, waste products, grit or oil or otherwise.

The maximum floor space ratio for buildings used for the purpose of high-tech industry is 0.6:1.



# Lismore Local Environmental Plan 2000 (Amendment No 16)

under the

Environmental Planning and Assessment Act 1979

I, the Minister Assisting the Minister for Infrastructure and Planning (Planning Administration), make the following local environmental plan under the *Environmental Planning and Assessment Act 1979*. (G99/00121/S69)

DIANE BEAMER, M.P., Minister Assisting the Minister for Infrastructure and Planning (Planning Administration)

e04-193-09.p02

Clause 1 Lismore Local Environmental Plan 2000 (Amendment No 16)

# Lismore Local Environmental Plan 2000 (Amendment No 16)

#### under the

Environmental Planning and Assessment Act 1979

#### 1 Name of plan

This plan is Lismore Local Environmental Plan 2000 (Amendment No 16).

#### 2 Aims of plan

This plan aims to rezone the land to which this plan applies from partly Zone No 1 (r) (the Riverlands Zone) and partly Zone No 5 (the Special Uses Zone) to Zone No 4 (a) (the Industrial Zone) under *Lismore Local Environmental Plan 2000*.

#### 3 Land to which plan applies

This plan applies to part Lot 532, DP 825929 and part Lot 2, DP 577321, Bruxner Highway, South Lismore, as shown edged heavy black and lettered "4 (a)" on the map marked "Lismore Local Environmental Plan 2000 (Amendment No 16)" deposited in the office of Lismore City Council.

#### 4 Amendment of Lismore Local Environmental Plan 2000

*Lismore Local Environmental Plan 2000* is amended by inserting in appropriate order in the definition of *the map* in Schedule 7 the following words:

Lismore Local Environmental Plan 2000 (Amendment No 16)



# North Sydney Local Environmental Plan 2001 (Amendment No 18)

under the

Environmental Planning and Assessment Act 1979

I, the Minister Assisting the Minister for Infrastructure and Planning (Planning Administration), make the following local environmental plan under the *Environmental Planning and Assessment Act 1979*. (S04/01880/S69)

DIANE BEAMER, M.P., Minister Assisting the Minister for Infrastructure and Planning (Planning Administration)

e04-234-09.p02

Clause 1 North Sydney Local Environmental Plan 2001 (Amendment No 18)

# North Sydney Local Environmental Plan 2001 (Amendment No 18)

under the

Environmental Planning and Assessment Act 1979

#### 1 Name of plan

This plan is North Sydney Local Environmental Plan 2001 (Amendment No 18).

#### 2 Aims of plan

This plan aims to amend *North Sydney Local Environmental Plan 2001* (*the 2001 plan*):

- (a) to rezone part of the land to which this plan applies from the Residential C Zone to the Residential B Zone under the 2001 plan, and
- (b) to rezone part of the land from the Public Open Space Zone to the Special Use Zone under the 2001 plan, and
- (c) to rezone part of the land from the Public Open Space Zone to the Waterfront Zone under the 2001 plan, and
- (d) to remove part of the land from the application of clause 35 of, and Schedule 9 to, the 2001 plan (relating to the acquisition and development of land within the Public Open Space Zone or Bushland Zone reserved for local open space or bushland) and from Sheet 2 of the map marked "North Sydney Local Environmental Plan 2001".

#### 3 Land to which plan applies

- (1) In respect of the aim set out in clause 2 (a), this plan applies to land known as 2 French Street, McMahons Point, as shown edged heavy black and distinctively coloured on Sheet 1 of the map marked "North Sydney Local Environmental Plan 2001 (Amendment No 18)" deposited in the office of North Sydney Council.
- (2) In respect of the aim set out in clause 2 (b), this plan applies to land known as 74, 76 and 78 McDougall Street, Kirribilli, as shown edged heavy black, distinctively coloured and red lettered "Pumping Station", "Sydney Flying Squadron (Recreational)" and "Theatre", respectively, on Sheet 3 of that map.

North Sydney Local Environmental Plan 2001 (Amendment No 18) Clause 4

- (3) In respect of the aim set out in clause 2 (c), this plan applies to land known as 62 Willoughby Street, Kirribilli, as shown edged heavy black and distinctively coloured on Sheet 3 of that map.
- (4) In respect of the aim set out in clause 2 (d), this plan applies to so much of the land known as 564, 564A, 566 and 568 Miller Street, Cammeray, 74, 76 and 78 McDougall Street, Kirribilli and 62 Willoughby Street, Kirribilli, as is shown edged heavy black on Sheet 2 of that map.

#### 4 Amendment of North Sydney Local Environmental Plan 2001

*North Sydney Local Environmental Plan 2001* is amended as set out in Schedule 1.

715

North Sydney Local Environmental Plan 2001 (Amendment No 18)

Schedule 1 Amendments

### Schedule 1 Amendments

(Clause 4)

#### [1] Schedule 2 Definitions

Insert in appropriate order in the definition of *map*:

North Sydney Local Environmental Plan 2001 (Amendment No 18)

#### [2] Schedule 9 Local open space reservations

Omit from the Schedule all matter relating to 564, 564A and 566 Miller Street, Cammeray and 74, 76 and 78 McDougall Street, Kirribilli and the three entries relating to 62 Willoughby Street, Kirribilli.



New South Wales

# Severn Local Environmental Plan 2002 (Amendment No 2)

under the

Environmental Planning and Assessment Act 1979

I, the Minister Assisting the Minister for Infrastructure and Planning (Planning Administration), make the following local environmental plan under the *Environmental Planning and Assessment Act 1979*. (S03/03506/PC)

DIANE BEAMER, M.P., Minister Assisting the Minister for Infrastructure and Planning (Planning Administration)

e04-007-11.p03

Clause 1 Severn Local Environmental Plan 2002 (Amendment No 2)

# Severn Local Environmental Plan 2002 (Amendment No 2)

#### under the

Environmental Planning and Assessment Act 1979

#### 1 Name of plan

This plan is Severn Local Environmental Plan 2002 (Amendment No 2).

#### 2 Aim of plan

The aim of this plan is to rezone the land to which this plan applies to Zone No 2 (v) (the Village Zone) under *Severn Local Environmental Plan 2002*.

#### 3 Land to which plan applies

This plan applies to Part Lot 1 in DP 366697, Part Lot 1 in DP 542366, Lot 2 in DP 227580 and Part Lot 1 in DP 753272 within the village of Deepwater, as shown edged heavy black and lettered "2 (v)" on the map marked "Severn Local Environmental Plan 2002 (Amendment No 2)" deposited in the office of Glen Innes Severn Council.

#### 4 Amendment of Severn Local Environmental Plan 2002

Severn Local Environmental Plan 2002 is amended by inserting in appropriate order in the definition of *the map* in Schedule 1 the following words:

Severn Local Environmental Plan 2002 (Amendment No 2)



New South Wales

# Shoalhaven Local Environmental Plan 1985 (Amendment No 218)

under the

Environmental Planning and Assessment Act 1979

I, the Minister Assisting the Minister for Infrastructure and Planning (Planning Administration), make the following local environmental plan under the *Environmental Planning and Assessment Act 1979.* (W03/00041/S69)

DIANE BEAMER, M.P., Minister Assisting the Minister for Infrastructure and Planning (Planning Administration)

e04-242-09.p02

Clause 1 Shoalhaven Local Environmental Plan 1985 (Amendment No 218)

# Shoalhaven Local Environmental Plan 1985 (Amendment No 218)

under the

Environmental Planning and Assessment Act 1979

#### 1 Name of plan

This plan is Shoalhaven Local Environmental Plan 1985 (Amendment No 218).

#### 2 Aims of plan

This plan aims to replace a provision in *Shoalhaven Local Environmental Plan 1985* with a new provision to further ensure that:

- (a) emergency personnel and properties are adequately protected from bush fires, and
- (b) future development does not adversely affect existing bush fire protection strategies.

#### 3 Land to which plan applies

This plan applies to all land situated in the City of Shoalhaven to which *Shoalhaven Local Environmental Plan 1985* applies.

#### 4 Amendment of Shoalhaven Local Environmental Plan 1985

Shoalhaven Local Environmental Plan 1985 is amended as set out in Schedule 1.

Shoalhaven Local Environmental Plan 1985 (Amendment No 218)

Amendments

Schedule 1

### Schedule 1 Amendments

(Clause 4)

#### [1] Clause 6 Interpretation

Insert after clause 6 (3):

(4) Notes included in this plan do not form part of this plan.

#### [2] Clause 28

Omit the clause. Insert instead:

#### 28 Danger of bush fire

- (1) The Council must not grant consent to the carrying out of development on bush fire prone land if it is of the opinion that:
  - (a) the development may have a significant adverse effect on the implementation of:
    - (i) any strategies for bush fire hazard reduction or risk management adopted by the Council, or
    - (ii) any relevant provisions of the Act or the *Rural Fires Act 1997*, and
  - (b) the development, including the arrangements for access to and from the development, may constitute a significant threat to the lives of residents, visitors or emergency services personnel, and
  - (c) the development may give rise to an increased demand for emergency services during bush fire events that will result in a significant decrease in the ability of the emergency services to effectively control major bush fires.

**Note.** Section 146 of the Act provides that bush fire prone land is land recorded by the Council as such on a map certified by the Commissioner of the NSW Rural Fire Service as a bush fire prone land map for the area of the Council.

- (2) The Council must not grant consent to the carrying out of development on bush fire prone land unless it is satisfied that adequate measures are proposed to avoid or mitigate the threat from bush fire, having regard to:
  - (a) the siting of the development, and
  - (b) the design of, and the materials used in, any structures involved in the development, and
  - (c) the clearing of vegetation, and

721

Shoalhaven Local Environmental Plan 1985 (Amendment No 218)

Schedule 1 Amendments

- (d) the provision of asset protection zones, landscaping and fire control aids (such as roads and water supplies).
- (3) Before deciding to grant consent to any development on bush fire prone land, the Council:
  - (a) must have regard to the requirements set out in *Planning* for Bushfire Protection (ISBN 0 9585987 8 9), prepared by Planning & Environment Services, NSW Rural Fire Service in co-operation with the Department of Planning (as it then was), and published in December 2001, and
  - (b) must be satisfied that those requirements will be met as far as is practicable in the circumstances.
- (4) The Council must not consent to the erection of any building on the following land within the set-backs identified by building lines on the map describing that land:

Callala Beach, Griffin Street area—land shown as being within Zone No 2 (c) on the map marked "City of Shoalhaven Local Environmental Plan 1985 (Amendment No 77)".



New South Wales

# Tweed Local Environmental Plan 2000 (Amendment No 51)

under the

Environmental Planning and Assessment Act 1979

I, the Minister Assisting the Minister for Infrastructure and Planning (Planning Administration), make the following local environmental plan under the *Environmental Planning and Assessment Act 1979*. (G04/00035/PC)

DIANE BEAMER, M.P., Minister Assisting the Minister for Infrastructure and Planning (Planning Administration)

e04-303-09.p01

Clause 1 Tweed Local Environmental Plan 2000 (Amendment No 51)

# Tweed Local Environmental Plan 2000 (Amendment No 51)

under the

Environmental Planning and Assessment Act 1979

#### 1 Name of plan

This plan is Tweed Local Environmental Plan 2000 (Amendment No 51).

#### 2 Aims of plan

This plan aims to reclassify the land to which this plan applies from community land to operational land within the meaning of the *Local Government Act 1993*.

#### 3 Land to which plan applies

This plan applies to Lot 3, DP 842350, Rosewood Avenue, Bogangar, as shown cross-hatched and edged heavy black on the map marked "Tweed Local Environmental Plan 2000 (Amendment No 51)" deposited in the office of Tweed Shire Council.

#### 4 Amendment of Tweed Local Environmental Plan 1997

*Tweed Local Environmental Plan 1997* is amended by inserting in alphabetical order of street name under the heading "**Bogangar**" in Part 2 of Schedule 4 the following words:

Rosewood Avenue Lot 3, DP 842350, as shown cross-hatched and edged heavy black on the map marked "Tweed Local Environmental Plan 2000 (Amendment No 51)".



New South Wales

## Woollahra Local Environmental Plan 1995 (Amendment No 39)

under the

Environmental Planning and Assessment Act 1979

I, the Minister Assisting the Minister for Infrastructure and Planning (Planning Administration), make the following local environmental plan under the *Environmental Planning and Assessment Act 1979*. (S03/01031/S69)

DIANE BEAMER, M.P., Minister Assisting the Minister for Infrastructure and Planning (Planning Administration)

e04-252-43.p01

Clause 1 Woollahra Local Environmental Plan 1995 (Amendment No 39)

# Woollahra Local Environmental Plan 1995 (Amendment No 39)

under the

Environmental Planning and Assessment Act 1979

## 1 Name of plan

This plan is Woollahra Local Environmental Plan 1995 (Amendment No 39).

## 2 Aims of plan

The aims of this plan are:

- (a) to provide environmental planning controls that will result in the management of any disturbance to acid sulfate soils in the Woollahra local government area so as to minimise impacts on natural waterbodies, wetlands and harbour foreshores, and on fishing, urban and infrastructure activities, and
- (b) to require development consent for works that would disturb soils or groundwater levels in localities identified as having acid sulfate soils, and
- (c) to incorporate appropriate provisions for environmental assessment and management of certain development on land identified as being subject to risks associated with the disturbance of acid sulfate soils.

## 3 Land to which plan applies

This plan applies to land within the Woollahra local government area classified as Class 1, 2, 3, 4 or 5 on the map marked "Woollahra Local Environmental Plan 1995 (Amendment No 39)—Acid Sulfate Soils Planning Map" deposited in the office of Woollahra Municipal Council.

## 4 Amendment of Woollahra Local Environmental Plan 1995

This plan amends:

(a) *Woollahra Local Environmental Plan 1995* as set out in Schedule 1, and

Woollahra Local Environmental Plan 1995 (Amendment No 39)

Clause 4

- (b) State Environmental Planning Policy No 4—Development Without Consent and Miscellaneous Exempt and Complying Development by inserting at the end of Schedule 1 to that Policy:
  - Clause 25D of Woollahra Local Environmental Plan 1995.

727

Woollahra Local Environmental Plan 1995 (Amendment No 39)

Schedule 1 Amendments

## Schedule 1 Amendments

(Clause 4)

#### [1] Clause 25B Exempt and complying development

Insert "except for clause 25D (Acid Sulfate Soils)" after "this plan" in clause 25B (1).

## [2] Clause 25B (2) (c)

Insert at the end of clause 25B (2) (b):

, and

(c) it is not development that requires consent under clause 25D.

#### [3] Clause 25D

Insert after clause 25C:

## 25D Development on land identified on Acid Sulfate Soils Planning Map

(1) **Definitions** 

In this clause:

*acid sulfate soils* means actual acid sulfate soils or potential acid sulfate soils.

Acid Sulfate Soils Management Plan means a plan, prepared in accordance with the Acid Sulfate Soils Manual, which identifies the extent and nature of acid sulfate soils on a particular site, assesses the likely impacts of any proposed activity upon those acid sulfate soils (including the consequence of no action), and details the prescriptive measures to be taken to minimise environmental impacts resulting from interaction between the acid sulfate soils and the proposed activity or inaction.

*Acid Sulfate Soils Manual* means the *Acid Sulfate Soils Manual* as published from time to time by the NSW Acid Sulfate Soils Management Advisory Committee.

Acid Sulfate Soils Plan of Management means a plan prepared by the Council, a private drainage board, or public authority in accordance with the Acid Sulfate Soils Manual.

*Acid Sulfate Soils Planning Map* means the map marked "Woollahra Local Environmental Plan 1995 (Amendment No 39)—Acid Sulfate Soils Planning Map" deposited in the office of Woollahra Municipal Council.

728

Woollahra Local Environmental Plan 1995 (Amendment No 39)

Amendments

Schedule 1

*actual acid sulfate soils* are soils containing highly acidic soil horizons or layers resulting from the oxidation of soil materials that are rich in sulfides, primarily pyrite. This oxidation produces acidity in excess of the sediment's capacity to neutralise the acidity resulting in soils of pH 4 or less.

*emergency works* means the repair or replacement of any part of a utility installation or associated infrastructure:

- (a) to address or prevent malfunction or damage resulting from natural disaster, accident, vandalism or similar events, and
- (b) includes works reasonably necessary to prevent or limit any further damage or malfunction.

*potential acid sulfate soils* are soils which contain iron sulfides or sulphuric material which have not been exposed to air and oxidised. The filed pH of these soils in their unoxidised state is pH>4 and may be neutral or slightly alkaline.

*routine maintenance works* means works occurring on a regular basis which maintain public utility installations and associated infrastructure in good working order, but does not include works intended to increase the design capacity of an installation, extension of reticulation systems or works which involve the deepening of any drain. Such works include periodic inspection, replacement of existing pipes or cable, cleaning, or clearing of drains to a depth or profile specified in an Acid Sulfate Soils Plan of Management.

works includes:

- (a) any disturbance of more than one tonne of soil at or below the depth specified in the Table to subclause (2) (including, but not limited to, the construction or maintenance of drains, dredging, the construction of artificial waterbodies (including canals, dams and detention basins) or building foundations, or flood mitigation works), or
- (b) any other works that are likely to lower the watertable.

## (2) Works that require consent

A person must not, without the consent of the Council, carry out works described in Column 2 of the following Table on land of the class specified in Column 1 of that Table for those works, except as otherwise provided by this clause.

#### Woollahra Local Environmental Plan 1995 (Amendment No 39)

Schedule 1 Amendments

Column 1 Class of land as shown on Acid Sulfate Soils Planning Map	Column 2 Works
1	Any works
2	Works below existing ground level Works by which the watertable is likely to be lowered
3	Works beyond 1 metre below existing ground level
	Works by which the watertable is likely to be lowered beyond 1 metre below existing ground level
4	Works beyond 2 metres below existing ground level
	Works by which the watertable is likely to be lowered beyond 2 metres below existing ground level
5	Works within 500m of adjacent Class 1, 2, 3 or 4 land which are likely to lower the watertable below 1 metre AHD on adjacent Class 1, 2, 3 or 4 land

#### (3) Considerations for consent authority

The Council must not grant consent required by this clause unless it has considered:

- (a) the adequacy of an Acid Sulfate Soils Management Plan prepared for the proposed development in accordance with the *Acid Sulfate Soils Manual*, and
- (b) the likelihood of the proposed development resulting in the discharge of acid water, and
- (c) any comments received from the Department of Infrastructure, Planning and Natural Resources within 21 days of the Council having sent that Department a copy of the development application and the related Acid Sulfate Soils Management Plan, and

Woollahra Local Environmental Plan 1995 (Amendment No 39)

Amendments

Schedule 1

(d)where consent is sought for drainage works or maintenance of open drains-any comments from the Department of Primary Industries received within 21 days of the Council having sent that Department a copy of the development application and the related Acid Sulfate Soils Management Plan.

#### (4) Exceptions following preliminary assessment

This clause does not require consent for the carrying out of works as described in subclause (2) if:

- (a) a copy of a preliminary assessment of the proposed works undertaken in accordance with the Acid Sulfate Soils Manual has been given to the Council, and
- the Council has provided written advice to the person (b)proposing to carry out the works confirming that results of the preliminary assessment indicate the proposed works need not be carried out pursuant to an Acid Sulfate Soils Management Plan prepared in accordance with the Acid Sulfate Soils Manual.

#### (5) Routine maintenance and emergency works

Despite subclause (2), routine maintenance works may be carried out by the Council, a public authority or private drainage board without consent where an Acid Sulfate Soils Plan of Management relating to such works has been:

- (a) prepared in accordance with the Acid Sulfate Soils Manual,
- approved by the Council after considering any comments (b)received from the Department of Infrastructure, Planning and Natural Resources and the Department of Primary Industries within 21 days of the Council having sent those Departments a copy of the draft Acid Sulfate Soils Plan of Management.
- An Acid Sulfate Soils Plan of Management, as referred to in (6)subclause (5), must be reviewed at least every 5 years and only has effect for 5 years from the date on which it is made.
- (7)Despite subclause (2), the Council or a public authority may carry out emergency works without consent if the Council or public authority properly deals with those soils in accordance with the Acid Sulfate Soils Manual so as to minimise the actual or potential impacts to the environment arising from the disturbance of the soils.

## WATER ACT 1912, PART 9

Review of Sydney Water Corporation's Water Management Licence

Submissions are invited from the public to assist with the review of Sydney Water Corporation's (SWC) Water Management Licence (licence).

The licence entitles SWC to take and use water from the Hawkesbury River at North Richmond, and authorises the use of Manly Dam and weirs in Botany Wetlands for flood mitigation and recreational purposes.

The purpose of the review is to provide an opportunity for members of the community to comment on the licence and the activities of SWC under the licence during the period under review, being the first five years of the term of the licence (July 2000 – June 2005).

To obtain an information package, please telephone Richard Nevill or Scott Tinsley on 02 4722 1188 or visit What's New on the Department's website at www.dipnr.nsw.gov.au. The information package contains important material for consideration when providing input to this review. The closing date for submissions is Friday 15 April 2005. Written submissions should be forwarded:

by post to: Manager, Corporate Licence Development Department of Infrastructure, Planning and Natural Resources PO Box 651 PENRITH NSW 2751

or by fax to: 02 4722 6463

or by Email: CLU@dipnr.nsw.gov.au

731

## **Natural Resources**

#### WATER ACT 1912

AN application under Part 2 of the Water Act 1912, being within a proclaimed (declared) local area under section 5(4) of the Act.

An application for a licence, under section 10 of Part 2 of the Water Act 1912, has been received as follows:

Murray River Valley

URANA SHIRE COUNCIL for 2 pumps on Lot 2/756436, Parish of North Gunambil, County of Urana, for water supply for stock, domestic and recreational purposes (replacement licence due to additional works – no increase in entitlement) (Reference: 50SL75539) (GA2:469537).

Any inquiries regarding the above should be directed to the undersigned (telephone: [02] 6041 6777).

Written objections to the application specifying the grounds thereof, may be made by any statutory authority or local occupier within the proclaimed area whose interests may be affected, must be lodged with the Department's office at Albury by no later than the 9th April 2005.

C. PURTLE, Natural Resource Officer (Access), Murray-Murrumbidgee Region

Department of Infrastructure, Planning and Natural Resources, PO Box 829, Albury NSW 2640.

## WATER ACT 1912

APPLICATIONS for licences under section 10 of the Water Act 1912, as amended, have been received from:

Betty Joyce DEBRECENY, George William DEBRECENY, Ivan Royce DEBRECENY and Julie Anne DEBRECENY for a pump on Toms Creek, Lot 1, DP 754407, Parish Comboyne, County Macquarie, for irrigation of 5.5 hectares (20 megalitres) (split of existing license – no increase in authorised area or allocation) (Reference: GRA6322789-1).

George William DEBRECENY for a pump on Rock Creek, Lot 168, DP 754416, Parish Innes, County Macquarie, for irrigation of 5.5 hectares (20 megalitres) (split of existing license – no increase in authorised area or allocation) (Reference: GRA6322788-1).

#### GA2:476192.

Any enquiries regarding the above should be directed to the undersigned (telephone: [02] 6640 2000).

Written objections specifying the grounds thereof must be lodged within twenty-eight (28) days of the date of this publication as prescribed by the Act.

> G. LOLLBACK, Resource Access Manager, North Coast Region, Grafton

## **Department of Lands**

## BOARD OF SURVEYING AND SPATIAL INFORMATION Panorama Avenue (PO Box 143), Bathurst NSW 2795 Phone: (02) 6332 8238 Fax: (02) 6332 8240

## SURVEYING ACT 2002

Registration of Surveyors

PURSUANT to the provisions of the Surveying Act 2002, section 10(1)(a), the undermentioned person has been Registered as a Land Surveyor in New South Wales from the dates shown.

Name Chris Clifford COLMAN. Address

"Mirrabooka", 1711 Errowanbang Road, Millthorpe NSW 2798. Effective Date

2 February 2005.

W. A. WATKINS, President G. K. A. LEATHERLAND, Registrar

#### SURVEYING ACT 2002

**Registration of Surveyors** 

PURSUANT to the provisions of the Surveying Act 2002, section 10(1)(b), the undermentioned persons have been Registered as a Mining Surveyors (open cut) in New South Wales from the dates shown.

Name	Address	Effective Date
Edward James McENIERY.	1 Kensington Road, Bolwarra NSW 2320.	1 July 2004.

W. A. WATKINS, President

G. K. A. LEATHERLAND, Registrar

#### **SURVEYING ACT 2002**

#### Restoration of Name to the Register of Surveyors

PURSUANT to the provisions of the Surveying Act 2002, section 10(1)(a), the undermentioned Land Surveyors have been restored to the Register of Surveyors.

Name	Date of Original Registration	<b>Removal Date</b>	<b>Restoration Date</b>
Ian Douglas CROSS.	21 March 1978.	30 October 2004.	9 February 2005.
Robert Douglas DUNLOP.	3 October 1967.	1 November 2004.	17 January 2005.
Raymond GILMOUR.	14 March 1987.	1 November 2004.	6 January 2005.
Thierry Stephan Marcel GRABARA.	20 March 1992.	1 November 2004.	18 January 2005.
Robert Bruce RALSTON.	21 November 1972.	1 November 2004.	9 December 2004.
Anthony Damien TODARELLO.	11 September 1987.	1 November 2004.	24 January 2005.
Michael Andrew WATKINS.	26 October 1988.	1 November 2004.	4 January 2005.
Craig John WHITE.	23 July 1999.	1 November 2004.	17 December 2004.
David Mervyn YATES.	5 October 1965.	1 November 2004.	23 December 2004.
			W A WATZING

G. K. A. LEATHERLAND, Registrar

## **OFFICIAL NOTICES**

## **SURVEYING ACT 2002**

Restoration of Name to the Register of Surveyors

PURSUANT to the provisions of the Surveying Act 2002, section 10(1)(a), the undermentioned Mining Surveyors have been restored to the Register of Surveyors.

Name	Date of Original Registration	<b>Removal Date</b>	<b>Restoration Date</b>
Craig CLUDERAY.	22 September 2003.	1 November 2004.	10 December 2004.
Peter Henry Leonard EASON,	30 October 2003.	1 November 2004.	13 December 2004.
Daryl William JOLLIFFE.	3 October 2003.	1 November 2004.	27 January 2005.
Ricardo PERISSINOTTO.	31 October 2003.	1 November 2004.	15 December 2004.
Josẽ Maurico PIZARRO.	3 October 2003.	1 November 2004.	10 December 2004.
			W. A. WATKINS,

President

G. K. A. LEATHERLAND, Registrar

## **SURVEYING REGULATION 2001**

#### Certificate of Meritorious Service

PURSUANT to the provisions of Clause 4K of the Surveying Regulation 2001, the undermentioned Land Surveyor has been awarded a Certificate of Meritorious Service in recognition of his long service and contribution to the surveying profession in New South Wales, with effect 18 February 2005.

Name

Leslie Alan WALKER.

**Date of Original Registration** 2 August 1996. **Removed from Register** 1 April 1968.

W. A. WATKINS, President G. K. A. LEATHERLAND, Registrar

## DUBBO OFFICE 142 Brisbane Street (PO Box 865), Dubbo NSW 2830 Phone: (02) 6841 5200 Fax: (02) 6841 5231

#### ERRATUM

IN the *Government Gazette* of 25 February 2005, Folio 531, under the heading of "Appointment of Trust Board Members – Gulgong Showground Trust being Reserve No. 520111 for the public purpose of showground notified 8 January 1884" where it states the name of trust board member "James William McDONNELI (Reappointment)" should have read "James William McDONNELL (Re-appointment)".

File No.: DB80 R 158.

TONY KELLY, M.L.C., Minister for Lands

## NOTIFICATION OF CLOSING OF ROADS

IN pursuance of the provisions of the Roads Act 1993, the roads hereunder specified are closed and the lands comprised therein are freed and discharged from any rights of the public or any other person to the same as highways.

TONY KELLY, M.L.C., Minister for Lands

Description

Local Government Area of Wellington; Land District of Wellington.

Lot 1, DP 1075287, Parish of Nanima, County of Bligh (not being land under the Real Property Act).

File No.: DB93 H 302.

Note: On closing, the title for Lot 1 shall remain vested in The State of New South Wales as Crown Land.

# REVOCATION OF RESERVATION OF CROWN LAND

PURSUANT to section 90 of the Crown Lands Act 1989, the reservation of Crown Land specified in Column 1 of the Schedule hereunder, is revoked to the extent specified opposite thereto in Column 2 of the Schedule.

> TONY KELLY, M.L.C., Minister for Lands

## SCHEDULE

**COLUMN 2** 

#### COLUMN 1

Land District: Coonabarabran.

Local Government Area: Coonabarabran Shire Council.

Locality: Baradine. Reserve No.: 87573.

Purpose: Police purposes. Notified: 19 December 1969.

Lot 121, DP No. 1043866, Parish Baradine, County Baradine; Lot 122, DP No. 1043866,

Parish Baradine, County Baradine. File No.: DB01 H 356/1.

Note: For disposal.

The part being Lot 121, DP No. 1043866, Parish Baradine, County Baradine, of an area of 1278 square metres.

735

## FAR WEST REGIONAL OFFICE 45 Wingewarra Street (PO Box 1840), Dubbo NSW 2830 Phone: (02) 6883 3000 Fax: (02) 6883 3099

## ERRATUM

THIS notice replaces the notice in *Government Gazette* No. 30, of the 4 March 2005, Folio 653, under the heading REVOCATION OF RESERVATION OF CROWN LAND relating to the revocation of part R2084.

TONY KELLY, M.L.C., Minister for Lands

## REVOCATION OF RESERVATION OF CROWN LAND

PURSUANT to section 90 of the Crown Lands Act 1989, the reservation of Crown Land specified in Column 1 of the Schedule hereunder, is revoked to the extent specified opposite thereto in Column 2 of the Schedule.

> TONY KELLY, M.L.C., Minister for Lands

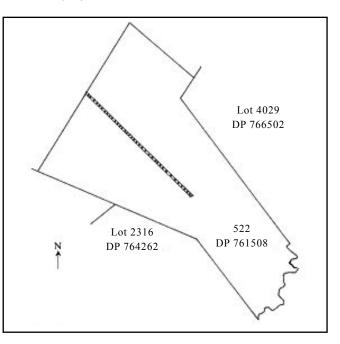
## SCHEDULE

## COLUMN 1

Local Government Area: Brewarrina Shire Council. Reserve No.: Part 2084. Public Purpose: Roadway. Notified: 31 July 1886. File No.: WL99 R 276.

## COLUMN 2

The part being within Lot 522, DP No. 761508, Parish Concord, County Narran, being an area of 44 hectares as shown hatched in diagram hereunder.



## GRAFTON OFFICE 76 Victoria Street (Locked Bag 10), Grafton NSW 2460 Phone: (02) 6640 2000 Fax: (02) 6640 2035

## ERRATUM

#### Correction of Defective Instrument

IN pursuance of the provisions of section 257 of the Roads Act 1993, the Order "Notification of Closing of Public Road" appearing in the *Government Gazette* of 4 March 2005, Folio 656, under the heading "Grafton Office" specifying "Road Closed: Lot 1 DP1076031" is corrected by deletion of the words and figures "Lot 1" and by insertion in lieu the words and figures "Lot 11."

Papers: GF03 H 44.

TONY KELLY, M.L.C., Minister for Lands

#### APPOINTMENT OF ADMINISTRATOR TO MANAGE A RESERVE TRUST

PURSUANT to section 117, Crown Lands Act 1989, the person specified in Column 1 of the Schedule hereunder, is appointed as administrator for the term also specified thereunder, of the reserve trust specified opposite thereto in Column 2, which is trustee of the reserve referred to in Column 3 of the Schedule.

## TONY KELLY, M.L.C., Minister for Lands

#### SCHEDULE

**COLUMN 1** Phillip Thomas FOGARTY.

s COLUMN 2 Lakes Road Reserve Trust. COLUMN 3 Reserve No.: 69040. Public Purpose: Future public requirements. Notified: 23 February 1940. Reserve No.: 83057. Public Purpose: Future public requirements. Notified: 24 February 1961. File No.: GF04 R 30/1.

#### Term of Office

For a term commencing the date of this notice and expiring 10 September 2005.

## ADDITION TO RESERVED CROWN LAND

PURSUANT to section 88 of the Crown Lands Act 1989, the Crown Land specified in Column 1 of the Schedule hereunder, is added to the reserved land specified opposite thereto in Column 2 of the Schedule.

TONY KELLY, M.L.C., Minister Assisting the Minister for Natural Resources (Lands)

#### **SCHEDULE**

#### Land District: Lismore. Local Government Area: Byron Shire Council. Locality: Byron Bay. Lot PT 393, DP No. 728539, Parish Byron, County Rous, being the area illustrated by

COLUMN 1

heavy outline on the diagram hereunder. Area: 3220 square metres. File No.: GF02 R 64/1. COLUMN 2 Reserve No.: 1002871. Public Purpose: Environmental protection. Notified: 29 October 1999. Lot 230, DP No. 755695, Parish Byron, County Rous. New Area: 2.464 hectares.



#### NOTIFICATION OF CLOSING OF ROAD

IN pursuance of the provisions of the Roads Act 1993, the road hereunder described is closed and the land comprised therein ceases to be a public road and the rights of passage and access the previously existed in relation to the road are extinguished. On road closing, title to the land comprising the former public road vests in the body specified in the Schedule hereunder.

> TONY KELLY, M.L.C., Minister for Lands

#### Description

Land District – Bellingen; L.G.A. – Bellingen Shire Council.

Roads Closed: Lot 7027, DP 1069241 at Bellingen, Parish South Bellingen, County Rous.

File No.: GF02 H 270.

#### SCHEDULE

On closing, the land within Lot 7027, DP 1069241 remains vested in the State of New South Wales as Crown Land and added to Reserve 140091 for accommodation, notified 25 August 1995.

#### ADDITION TO RESERVED CROWN LAND

PURSUANT to section 88 of the Crown Lands Act 1989, the Crown Land specified in Column 1 of the Schedule hereunder, is added to the reserved land specified opposite thereto in Column 2 of the Schedule.

> TONY KELLY, M.L.C., Minister for Lands

#### SCHEDULE

**COLUMN 2** 

#### COLUMN 1

Land District: Bellingen. Local Government Area: Bellingen Shire Council. Locality: Bellingen. Lot 7027, DP No. 1069241, Parish South Bellingen, County Raleigh. Area: 4800 square metres. File No.: GF99 R 74/2. Reserve No.: 140091. Public Purpose: Accommodation. Notified: 25 August 1995. Lot 601, DP No. 823605, Parish South Bellingen, County Raleigh. New Area: 2.051 hectares.

NEW SOUTH WALES GOVERNMENT GAZETTE No. 32

## GRIFFITH OFFICE 2nd Floor, Griffith City Plaza, 120–130 Banna Avenue (PO Box 1030), Griffith NSW 2680 Phone: (02) 6962 7522 Fax: (02) 6962 5670

COLUMN 1

Griffith City Council Crown

Reserves Reserve Trust.

## NOTIFICATION OF CLOSING OF ROAD

IN pursuance of the provisions of the Roads Act 1993, the road hereunder described is closed and the land comprised therein ceases to be a public road and the rights of passage and access that previously existed in relation to the road are extinguished.

> TONY KELLY, M.L.C., Minister for Lands

#### Description

#### Land of District – Wyalong; Shire – Bland.

Lot 1 in DP 1078262, Parish of Wyalong, County of Gipps.

File No.: GH03 H 30.

Notes: (1) On closing, title for the land comprised in Lot 1 will become vested in the Crown as Crown Land.

(2) The road is closed subject to the easements for electricity and drainage for sewage as shown on DP 1072548.

## APPOINTMENT OF RESERVE TRUST AS TRUSTEE OF A RESERVE

PURSUANT to section 92(1) of the Crown Lands Act 1989, the reserve trust specified in Column 1 of the Schedule hereunder, is appointed as trustee of the reserve specified opposite thereto in Column 2 of the Schedule.

> TONY KELLY, M.L.C., Minister for Lands

#### SCHEDULE

#### COLUMN 2

Reserve No.: 83393. Public Purpose: Racecourse and public recreation. Notified: 11 August 1961. File No.: GH02 R 9/1.

## MAITLAND OFFICE

## Cnr Newcastle Road & Banks Street (PO Box 6), East Maitland NSW 2323 Phone: (02) 4934 2280 Fax: (02) 4934 2252

## NOTIFICATION OF CLOSING OF ROAD

IN pursuance of the provisions of the Roads Act 1993, the road hereunder described is closed and the land comprised therein ceases to be a public road and the rights of passage and access that previously existed in relation to the road are extinguished. On road closing, title to the land comprising the former public road vests in the body specified in the Schedule hereunder.

> TONY KELLY, M.L.C., Minister for Lands

Description

Parish – Newcastle; County – Northumberland; Land District – Newcastle; Local Government Area – Newcastle.

Road Closed: Lots 1, 2 and 3, DP 1074080 at Wickham subject to easement for Right of Carriageway 7 wide and variable created by Deposited Plan 1074080.

File Reference: MD02 H 370.

#### SCHEDULE

On closing, the land within Lots 1, 2 and 3, DP 1074080 remains vested in Newcastle City Council as operational land for the purposes of the Local Government Act 1993.

Council's Reference: 13/79125/-/01.

## NOTIFICATION OF CLOSING OF ROAD

IN pursuance of the provisions of the Roads Act 1993, the road hereunder described is closed and the land comprised therein ceases to be a public road and the rights of passage and access that previously existed in relation to the road are extinguished. On road closing, title to the land comprising the former public road vests in the body specified in the Schedule hereunder.

> TONY KELLY, M.L.C., Minister for Lands

#### Description

Parish – Stowell; County – Gloucester; Land District – Newcastle; Local Government Area – Port Stephens.

Road Closed: Lot 1, DP 1079326 at Medowie subject to easement to Drain Water created by Deposited Plan 1079326.

File No.: MD04 H 70.

## SCHEDULE

On closing, the land within Lot 1, DP 1079326 remains vested in Port Stephens Council as operational land for the purposes of the Local Government Act 1993.

Council's Reference: A2004-0509.

#### NOTIFICATION OF CLOSING OF ROAD

IN pursuance of the provisions of the Roads Act 1993, the road hereunder described is closed and the land comprised therein ceases to be a public road and the rights of passage and access that previously existed in relation to the road are extinguished. On road closing, title to the land comprising the former public road vests in the body specified in the Schedule hereunder.

TONY KELLY, M.L.C., Minister for Lands

Description

Parish – Millfield; County – Northumberland; Land District – Maitland; Local Government Area – Cessnock.

Road Closed: Lot 3, DP 1078174 at Mount View.

File No.: MD04 H 81.

## SCHEDULE

In accordance with section 44 of the Roads Act 1993, the Crown consents to the land in Lot 3, DP 1078174 being vested in the Cessnock City Council as operational land, to be given by the Council as compensation for other land acquired by the Council for the purposes of the Roads Act.

Council's Reference: RD134/77Pt3.

## ORANGE OFFICE 92 Kite Street (PO Box 2146), Orange NSW 2800 Phone: (02) 6393 4300 Fax: (02) 6362 3896

## NOTIFICATION OF CLOSING OF A ROAD

IN pursuance of the provisions of the Roads Act 1993, the road hereunder specified is closed and the road ceases to be public road and the rights of passage and access that previously existed in relation to the road are extinguished.

TONY KELLY, M.L.C., Minister for Lands

Description

## Land District and L.G.A. – Lithgow

Road Closed: Lot 1, DP 1071788 at Oakey Park, Parish Marrangaroo, County Cook.

File No.: OE04 H 125.

Note: On closing, the land remains vested in the Crown as Crown Land.

## SYDNEY METROPOLITAN OFFICE Level 12, Macquarie Tower, 10 Valentine Avenue, Parramatta 2150 (PO Box 3935, Parramatta NSW 2124) Phone: (02) 9895 7657 Fax: (02) 9895 6227

#### **APPOINTMENT OF TRUST BOARD MEMBERS**

PURSUANT to section 14 of the Necropolis Act 1901, and section 93 of the Crown Lands Act 1989, the person whose name is specified in Column 1 of the Schedule hereunder is appointed, for the term of office specified below, as member of the trust board for the reserve trust specified opposite thereto in Column 2, which has been established and appointed as trustee of the reserve referred to opposite thereto in Column 3 of the Schedule.

> TONY KELLY, M.L.C., Minister for Lands

#### SCHEDULE

COLUMN 1 Barbara Mary HARDER. COLUMN 2COLUMN 3IndependentThe IndependentCemetery Trust,of RookwoodNecropolis.dedicated 7 A

The Independent portions of Rookwood Necropolis, dedicated 7 April 1868 and 2 December 1887, D500906. File No.: MN84 R 76.

## Term of Office

For a term commencing from the date of gazettal to 31 March 2008.

## WAGGA WAGGA OFFICE Corner Johnston and Tarcutta Streets (PO Box 60), Wagga Wagga NSW 2650 Phone: (02) 6937 2700

Fax: (02) 6921 1851

## NOTIFICATION OF CLOSING OF A ROAD

IN pursuance of the provisions of the Roads Act 1993, the road hereunder specified is closed, the road ceases to be a public road and the rights of passage and access that previously existed in relation to the road are extinguished.

> TONY KELLY, M.L.C., Minister for Lands

Description

Parish – Tooma; County – Selwyn; Land District – Tumbarumba; Shire – Tumbarumba.

Lot 5, 9 and 15 in DP 1078701 at Tooma.

File No.: WA02 H 93.

Note: On closing, the land within the former Council public road will remain vested in the Council of the Shire of Tumbarumba as operational land.

## **Department of Primary Industries**

## **NSW Fisheries**

#### NOTICE OF RECEIPT OF APPLICATION FOR AQUACULTURE LEASE

Notification under s.163 (7) of the Fisheries Management Act 1994 and cl.33 of the Fisheries Management (Aquaculture) Regulation 2002

NSW Department of Primary Industries (DPI) incorporating NSW Fisheries advises that four applications have been received from DRAKES OYSTERS PTY LTD, for new aquaculture (oyster) leases over submerged State land for the purposes of cultivating Pacific oysters. Location is Botany Bay in the vicinity of Quibray Bay – Towra Point Aquatic Reserve. Details are:

- AL04/047 approx 0.5160 hectares over former lease OL58/024
- AL04/048 approx 2.5548 hectares over former lease OL83/152
- AL04/049 approx 0.9110 hectares over former lease OL83/160
- AL04/050 approx 0.2989 hectares over former lease OL83/162

DPI is calling for written submissions from any person supporting or objecting to any of these oyster lease proposals, citing reasons for the support/objection. DPI is also calling for expressions of interest from persons or corporations interested in leasing any or all of the areas specified above, for the purposes of aquaculture. An expression of interest must be in the form of a written response referring to the relevant lease numbers as listed above, to be signed and dated with a return address. If additional expressions of interest are received, DPI may offer the areas for leasing through a competitive public tender process.

If granted the leases will be subject to standard covenants and conditions of an aquaculture lease and aquaculture permit, under the Fisheries Management Act 1994. Specific details of the proposed leases can be obtained, or enquiries made with DPI, Aquaculture Administration Section, Port Stephens on (02) 4982 1232. Objections or expressions of interest for consideration in the determination of the applications must be received at the address below, within 30 days from the date of publication of this notification.

Director, Fisheries Management, Agriculture and Fisheries Division, Aquaculture Administration Section, Port Stephens Fisheries Centre, Private Bag 1, Nelson Bay NSW 2315.

> NICK RAYNS, Director, Fisheries Management, Agriculture and Fisheries Division, NSW Department of Primary Industries

#### NOTICE OF RECEIPT OF APPLICATION FOR AQUACULTURE LEASE

Notification under s.163(7) of the Fisheries Management Act 1994 and cl.33 of the Fisheries Management (Aquaculture) Regulation 2002

NSW Department of Primary Industries incorporating NSW Fisheries (DPI) advises that an application has been received for an aquaculture (oyster) lease over submerged State land for the purposes of cultivating Sydney rock oysters.

Location is at Wonboyn River, for an area to be known as AL04/033 (if granted) of approximately 1.0904 hectares over former lease OL59/379. Application by Richard YOUNG and Shirley YOUNG of Langwarrin, Victoria. If granted the lease will be subject to standard covenants and conditions of an aquaculture lease as imposed by DPI, and any other conditions by Council or other approval body.

DPI is calling for written submissions from any person supporting or objecting to the oyster lease proposal, citing reasons for the support/objection.

DPI is also calling for expressions of interest from persons or corporations interested in leasing the area specified above, for the purposes of aquaculture. An expression of interest must be in the form of a written response referring to lease number AL04/033, signed and dated with a return address and telephone number.

Specific details of the proposed lease can be obtained, or enquiries made with the Aquaculture Administration Section, Port Stephens on (02) 4982 1232.

Written submissions including objections or expressions of interest to be considered in the determination of the application must be received at the address below, within 30 days from the date of publication of this notification.

Director, Fisheries Management, Agriculture and Fisheries Division, DPI, Aquaculture Administration Section, Port Stephens Fisheries Centre, Private Bag 1, Nelson Bay NSW 2315.

If additional expressions of interest are received, DPI may offer the area for leasing through a competitive public tender process.

NICK RAYNS, Director, Fisheries Management, Agriculture and Fisheries Division, NSW Department of Primary Industries

## **Roads and Traffic Authority**

## ROADS ACT 1993

Notice Under Clause 17 of the Road Transport (Mass, Loading and Access) Regulation 1996

TUMUT SHIRE COUNCIL, in pursuance of Division 2 of Part 3 of the Road Transport (Mass, Loading and Access) Regulation 1996, by this Notice, specify the routes and areas on or in which B-Doubles may be used subject to any requirements or conditions set out in the Schedule.

Mr JOHN MAXWELL, Manager Assets, Tumut Shire Council (by delegation from the Minister for Roads)

## SCHEDULE

## 1. Citation

This Notice may be cited as the Tumut Shire Council B-Doubles Notice No. 1, 2005.

## 2. Commencement

This Notice takes effect from the date of gazettal.

## 3. Effect

This Notice remains in force until 1 February 2010, unless it is amended or repealed earlier.

## 4. Application

This Notice applies to B-Doubles which comply with Schedule 1 to the Road Transport (Mass, Loading and Access) Regulation 1996 and Schedule 4 to the Road Transport (Vehicle Registration) Regulation 1998.

## 5. Routes

B-Double routes within the Tumut Shire Council.

Туре	Road No.	Road Name	Starting Point	Finishing Point	Conditions
25	000	Argalong Road.	Culbarra Road.	Stock Grid on Western Boundary of State Forest (2.4km west of Culbarra Road).	Nil.

Notice Under the Roads Transport (Mass, Loading and Access) Regulation 1996

PARKES SHIRE COUNCIL, in pursuance of the Road Transport (Mass, Loading, Access) Regulation 1996, makes the amendment in the Schedule to the routes and areas previously specified on or in which Road Trains may be used.

ALAN McCORMACK, General Manager, Parkes Shire Council (by delegation from the Minister for Roads)

## SCHEDULE

## 1. Citation

This Notice may be cited as the Parkes Shire Council (Road Trains) Repeal Notice No. 1/2005.

## 2. Commencement

This Notice takes effect on the date of gazettal.

## 3. Amendment

The Parkes Shire Council Road Trains Notice No. 1/2004 is amended by omitting the following from that Notice:

Туре	Road No.	Road Name	Starting Point	Finishing Point	Conditions
RT		Blaxland Street, Parkes.	Hartigan Avenue, Parkes.	Shire Road 51 (London Road).	Speed Restriction 80km/hr.
					Access prohibited 7.30am to 9am and 3pm to 4.30pm on school days.
					Daylight Hours Only (B-Doubles Exempt).
					During periods of wet weather, Parkes Shire Council to be consulted regarding possible road closures.
RT	SR 51	London Road.	Blaxland Street, Parkes.	Westlime Depot.	Speed Restriction 80km/hr.
					Access prohibited 7.30am to 9am and 3pm to 4.30pm on school days.
					Daylight Hours Only (B-Doubles Exempt).
					During periods of wet weather, Parkes Shire Council to be consulted regarding possible road closures.

Notice Under Clause 17 of the Road Transport (Mass, Loading and Access) Regulations 1996

PARKES SHIRE COUNCIL, in pursuance of Division 2 of Part 3 of the Road Transport (Mass, Loading and Access) Regulations 1996, by this Notice, specify the roads and road areas on or in which Road Trains may be used subject to any requirements or conditions set out in the Schedule.

ALAN McCORMACK, General Manager, Parkes Shire Council (by delegation from the Minister for Roads)

## SCHEDULE

## 1. Citation

This Notice may be cited as the Parkes Shire Council Road Trains Notice No. 2/2005.

#### 2. Commencement

This Notice takes effect on the date of Gazettal.

## 3. Effect

This Notice remains in force until further notice.

#### 4. Application

This Notice applies to the Road Trains which comply with Schedule 1 of the Road Transport (Mass, Loading and Access) Regulations 1996 and Schedule 4 to the Road Transport (Vehicle Registration) Regulation 1998.

## 5. Routes

Road Train routes within the Parkes Shire Council.

Туре	Road No.	Road Name	Starting Point	Finishing Point	Conditions
RT		Blaxland Street, Parkes.	Hartigan Avenue, Parkes .	Shire Road 51 (London Road).	Speed Restriction 80km/hr.
					Access prohibited 8.20am to 8.50am and 3.40pm to 4.10pm on school days.
					During periods of wet weather, Parkes Shire Council to be consulted regarding possible road closures.
RT	SR 51	London Road.	Blaxland Street, Parkes.	Westlime Depot.	Speed Restriction 80km/hr.
					Access prohibited 8.20am to 8.50am and 3.40pm to 4.10pm on school days.
					During periods of wet weather, Parkes Shire Council to be consulted regarding possible road closures.

Notice Under Clause 17 of the Road Transport (Mass, Loading and Access) Regulations 1996

PARKES SHIRE COUNCIL, in pursuance of Division 2 of Part 3 of the Road Transport (Mass, Loading and Access) Regulations 1996, by this Notice, specify the roads and road areas on or in which B-Doubles may be used subject to any requirements or conditions set out in the Schedule.

ALAN McCORMACK, General Manager, Parkes Shire Council (by delegation from the Minister for Roads)

## SCHEDULE

## 1. Citation

This Notice may be cited as the Parkes Shire Council Road Train Notice No. 1/2005.

## 2. Commencement

This Notice takes effect on Sunday, 24 April 2005.

## 3. Effect

This Notice remains in force until Tuesday, 26 April 2005.

## 4. Application

This Notice applies to Road Trains which comply with Schedule 1 of the Road Transport (Mass, Loading and Access) Regulations 1996 and Schedule 4 to the Road Transport (Vehicle Registration) Regulation 1998.

## 5. Routes

Road Train routes within the Parkes Shire Council.

Туре	Road No.	Road Name	Starting Point	Finishing Point	Conditions
RT	N/A	Narra Street, Peak Hill.	Caswell Street, Peak Hill.	Euchie Street, Peak Hill.	Duration of Road Closure for Anzac Day Ceremonies.
RT	N/A	Euchie Street, Peak Hill.	Narra Street, Peak Hill.	Ween Street, Peak Hill.	Duration of Road Closure for Anzac Day Ceremonies.
RT	N/A	Ween Street, Peak Hill.	Euchie Street, Peak Hill.	Caswell Street, Peak Hill.	Duration of Road Closure for Anzac Day Ceremonies.
RT	N/A	Edols Street, Bogan Gate.	Station Street, Bogan Gate.	Bogan Street, Bogan Gate.	Duration of Road Closure for Anzac Day Ceremonies.
RT	N/A	Lachlan Street, Parkes.	Welcome Street, Parkes.	May Street, Parkes.	Duration of Road Closure for Anzac Day Ceremonies.
RT	N/A	May Street, Parkes.	Lachlan Street, Parkes.	Currajong Street, Parkes.	Duration of Road Closure for Anzac Day Ceremonies.
RT	N/A	Currajong Street, Parkes.	May Street, Parkes.	Clarinda Street, Parkes.	Duration of Road Closure for Anzac Day Ceremonies.

Notice Under Clause 17 of the Road Transport (Mass, Loading and Access) Regulation 1996

LACHLAN SHIRE COUNCIL, in pursuance of Division 2 of Part 3 of the Road Transport (Mass, Loading and Access) Regulation 1996, by this Notice, specifies the roads and road related areas on or in which Road Trains may be used, subject to any requirements or conditions set out in the Schedule.

ROGER WILLIAM BAILEY, General Manager, Lachlan Shire Council (by delegation from the Minister for Roads)

## SCHEDULE

## 1. Citation

This Notice may be cited as the Lachlan Shire Council Road Train Notice No. 1/2005.

#### 2. Commencement

This Notice takes effect on 1 February 2005.

3. Effect

This Notice remains in force until 1 February, 2006, unless it is amended or repealed earlier.

## 4. Application

4.1 This Notice applies to Road Trains which comply with Schedule 1 to the Road Transport (Mass, Loading and Access) Regulation 1996 and Schedule 4 to the Road Transport (Vehicle Registration) Regulation 1998.

5. Routes

Road Train routes within the Lachlan Shire Council.

All local, regional and state roads within the Lachlan Shire.

## ROADS ACT 1993

Notice Under Clause 17 of the Road Transport (Mass, Loading and Access) Regulation 1996

GREAT LAKES COUNCIL, in pursuance of Division 2 of Part 3 of the Road Transport (Mass, Loading and Access) Regulation 1996, by this Notice, specify the routes and areas on or in which B-Doubles may be used subject to any requirements or conditions set out in the Schedule.

J. BARNES for K. O'Leary, General Manager, Great Lakes Council (by delegation from the Minister for Roads)

## SCHEDULE

#### 1. Citation

This Notice may be cited as the Great Lakes Council B-Doubles Notice No. 2/2005.

#### 2. Commencement

This Notice takes effect on the date of gazettal.

3. Effect

This Notice remains in force until 1 January 2007, unless it is amended or repealed earlier.

#### 4. Application

4.1 This Notice applies to B-Doubles which comply with Schedule 1 to the Road Transport (Mass, Loading and Access) Regulation 1996 and Schedule 4 to the Road Transport (Vehicle Registration) Regulation 1998.

## 5. Routes

B-Double routes within the Great Lakes Council.

Ţ	ype	Road No.	<b>Road Name</b>	Starting point	Finishing point	Conditions
25		000	The Branch Lane, Karuah.	Pacific Highway.	Crown road located on Lot 50, DP 1036893 [approximately 600 metres north of the Pacific Highway].	

Notice of Dedication of Land as Public Road at Carroll Gap in the Tamworth Regional Council area

THE Roads and Traffic Authority of New South Wales, by its delegate, dedicates the land described in the schedule below as public road under section 10 of the Roads Act 1993.

T D Craig Manager, Compulsory Acquisition & Road Dedication Roads and Traffic Authority of New South Wales

#### SCHEDULE

ALL those pieces or parcels of land situated in the Tamworth Regional Council area, Parish of Moorowara and County of Parry, shown as:

Lots 9 to 12 inclusive Deposited Plan 794278; and

Lot 6 Deposited Plan 774135.

(RTA Papers: 11/364.162)

## ROADS ACT 1993

Order - Section 31

#### Fixing or Varying of Levels of part of the Newell Highway North of Gilgandra in the Warrumbungles Shire Council area

The Roads and Traffic Authority of New South Wales, by this Order under section 31 of the Roads Act 1993, fixes or varies the levels of part of State Highway No 17– Newell Highway between 54.1 km to 58.5 km north of Gilgandra, as shown on Roads and Traffic Authority Plan No 0017.098.RC.3675.

> PJ Dearden Project Services Manager Roads and Traffic Authority of New South Wales 51-55 Currajong Street Parkes NSW 2870

(RTA Papers FPP 5M848; RO 01M5084-4)

## ROADS ACT 1993

Notice of Dedication of Land as Public Road at Tamworth , South Tamworth, Rocky Gully, Shanty Mountain and Carlisles Gully in the Tamworth Regional Council area

THE Roads and Traffic Authority of New South Wales, by its delegate, dedicates the land described in the schedule below as public road under section 10 of the Roads Act 1993.

T D Craig Manager, Compulsory Acquisition & Road Dedication Roads and Traffic Authority of New South Wales

#### SCHEDULE

ALL those pieces or parcels of land situated in the Tamworth Regional Council area, Parishes of Calala, Bendemeer and Tara, Counties of Parry and Inglis, shown as:

Lots 12, 13 and 14 Deposited Plan 809304;

Lots 11 to 14 inclusive Deposited Plan 831395;

Lot 6 Deposited Plan 774134;

Lots 3 and 4 Deposited Plan 831394;

Lots 13 and 14 Deposited Plan 836205; and

Lot 1 Deposited Plan 591071.

(RTA Papers: 9/425.1175)

## **Other Notices**

## **APPRENTICESHIP AND TRAINEESHIP ACT 2001**

Notice of Making of a Vocational Training Order

NOTICE is given that the Commissioner for Vocational Training, in pursuance of section 6 of the Apprenticeship and Traineeship Act 2001, has made the following Vocational Training Order in relation to the recognised traineeship vocation of Financial Services.

## Citation

The order is cited as the Financial Services Order.

## Order

A summary of the Order is given below.

- (a) Term of Training
  - (i) Full-time

Training shall be given for a nominal period of:

Qualification	Nominal Term
All Certificate II	12 months
All Certificate III* – By direct entry – Includes attainment of 4 industry core units from Certificate II in Financial Services FNS 20104	24 months 18 months
<ul> <li>All Certificate IV**</li> <li>By direct entry</li> <li>Includes attainment of 3 industry core units from Certificates III in Financial Services - FNS 30104, FNS 30204, FNS 30304, FNS 30404</li> </ul>	24 months 18 months

or until achievement of the relevant competencies to this Vocational Training Order is demonstrated.

\* The four industry core units from the Certificate II in Financial Services (FNSICIND301A, FNSICGEN301A, FNSICGEN302A and FNSICGEN304A) are the same as the industry core units in all the Certificates III in Financial Services. Therefore if a trainee has attained competence in the four industry core units from the Certificate II in Financial Services or has the equivalent industry experience the nominal term for all Certificates III in Financial Services will be reduced to 18 months.

\*\* The three of the four industry core units (FNSICGEN301A, FNSICGEN302A and FNSICGEN304A) from all of the Certificates III in Financial Services are the same as three of the industry core units in all of the Certificates IV in Financial Services. Therefore if a trainee has attained competence in the three industry core units from any of the Certificates III in Financial Services or has the equivalent industry experience the nominal term for all the Certificates IV in Financial Services will be reduced to 18 months.

(ii) Part-time

The nominal term for a part-time traineeship is determined by the average weekly hours worked in the traineeship (including structured training) and the nominal full-time term for that traineeship.

	The	table	below	identifies	the	allowable	hours	which
--	-----	-------	-------	------------	-----	-----------	-------	-------

Full-time Traineeship Term	6 mths	12 mths	18 mths	24 mths	30 mths	36 mths	48 mths		
Weekly Hours		Nominal Term Required (Months)							
15	15	153045Not Allowable							
16	15	29	44						
17	14	28	42						
18	14	27	41						
19	13	26	39						
20	13	25	38						
21	12	24	36	48					
22	12	23	35	46					
23	11	22	33	44	55				
24	11	21	32	42	53				
25	10	20	30	40	50	60			
26	10	19	29	38	48	57			
27	9	18	27	36	45	54	72		
28	9	17	26	34	43	51	68		
29	8	16	24	32	40	48	64		
30	8	15	23	30	38	45	60		
31	-	ot	22	28	35	42	56		
32	Allov	vable	20	26	33	39	52		

may be undertaken and the nominal terms for part-time traineeships.

(b) Competency Outcomes

Trainees will be trained in and achieve competence in the units of competence specified in the Financial Services Industry Training Package FNS04.

(c) Courses of Study to be undertaken

Trainees will undertake the following courses of study:

Certificate II in Financial Services (FNS20104) Certificate III in Financial Services (FNS30104) Certificate III in Insurance Services (FNS30204) Certificate III in Financial Services (Accounts Clerical) (FNS30304) Certificate III in Financial Services (Mercantile Agents) (FNS30404)

**Certificate IV in Financial Services (FNS40104)** 

Certificate IV in Financial Services (Personal Trust Administration) (FNS40204)

Certificate IV in Financial Services (Credit Management) (FNS40304)

Certificate IV in Insurance Services (FNS40404)

- Certificate IV in Financial Services (Insurance Assessment Services) (FNS40504)
- Certificate IV in Financial Services (Accounting) (FNS40604)
- Certificate IV in Financial Services (Financial Practice Support) (FNS40704)
- Certificate IV in Financial Services (Finance/ Mortgage Broking) (FNS40804)
- Certificate IV in Financial Services (Superannuation) (FNS40904)

#### Availability to Purchase/Inspect

A copy of the Vocational Training Order may be obtained from any State Training Centre of the Department of Education and Training or on the Internet at http:// apprenticeship.det.nsw.edu.

#### **CHARITABLE TRUSTS ACT 1993**

Notice Under Section 15

Proposed Scheme Relating to The Reg Waite Award Trust THE Reg Waite Award Trust was established in 1996 as a charitable trust for the promotion and encouragement of education. The focus of the Award scheme was founded on the late Mr Waite's commitment to education, training and encouraging young people to fulfil their potential and to recognise the achievements of young Australians which benefited the community as a whole.

The original Board of Governors are said to have agreed that more than one award could be made each year and that the awards could be funded from donations, sponsorship or other appropriate means. However, the Trust Deed specifies that only one award may be granted each year and that only the income of the trust fund be used for the provision of such award.

In 2004, the current Board of Governors became aware of the limitations of the original Deed, as drafted, in that it did not accurately reflect the intentions of the original Board of Governors. The current Board of Governors, acting in good faith, had since 1996 granted three awards per year, using the entirety of donations for the payment of these awards. The current Board of Governors has put the payment of any further awards on hold until the Deed is amended to reflect the intentions of the original Board of Governors, as it is not present workable in practice and does not reflect these intentions. It is claimed that the current means provided by the Deed, that is, income only, are insufficient for the practical application of the Trust Fund and its objectives.

The Trust has current assets of \$51,558 and no known liabilities.

The Trustees have submitted their proposed amendments to the Attorney General in a document entitled 'Draft Trust Deed the Reg Waite Award Trust'. The proposed amendments to the Deed would:

- Extend the powers of the Board of Governors to allow application of both capital and income of the Trust Fund to payment of expenses and the making of awards;
- Extend the powers of the Board of Governors so that it can grant more than one award in a given year; and
- Provide for the current Board of Governors to be replaced with a single corporate Trustee.

The Solicitor General, as delegate of the Attorney General in such matters, has determined that the Reg Waite Award Trust is a trust for a valid charitable purpose. Although to vary the Trust Deed clauses as proposed may result in a significant diminishing of the Trust Fund (depending on the amount of further donations received by the Trust Fund), the Solicitor General considers that the proposed amendments would not be contrary to the objectives and purpose of the Trust.

Accordingly, the Solicitor General, has approved the establishment of a scheme pursuant to section 12(1)(b) of the Charitable Trusts Act 1993 to enable the Trustees to amend the Reg Waite Award Trust Deed in accordance with the document entitled 'Draft Trust Deed the Reg Waite Award Trust' which has been submitted to the Attorney General.

Take note that within one month after the publication of this notice any person may make representations or suggestions to the Attorney General in respect of the proposed scheme.

A copy of the proposed scheme may be inspected, by appointment, during business hours at Level 9, Goodsell Building, 8-12 Chifley Square, Sydney. Please telephone (02) 9228-7799 for an appointment.

> LAURIE GLANFIELD, Director General, Attorney General's Department

Form 2

## CHURCHES OF CHRIST IN NEW SOUTH WALES INCORPORATION ACT 1947

#### Registration Certificate No. 135

IN accordance with the provisions of Part V of the above Act the Church of Christ at AGAPE INDONESIAN CHRISTIAN FELLOWSHIP having complied with the requirements of the said Act and made application for registration under the said Act and such application having been duly approved by the Churches of Christ Property Trust it is hereby certified that the said Church of Christ has been registered under the above Act as a church entitled to the benefits of the said Act.

Dated at Sydney this 20th day of January 2005.

PETER DIXON, Registrar

#### Form 4

#### CHURCHES OF CHRIST IN NEW SOUTH WALES INCORPORATION ACT 1947

Registration of Trustees – Certificate No. 160

IN accordance with the provisions of Part V of the above Act the Church of Christ at AGAPE INDONESIAN CHRISTIAN FELLOWSHIP having made application for the registration of the Churches of Christ Property Trust as Church Trustee under section 27 of the said Act and having done all things necessary for such registration it is hereby certified that the Church Trustee of the said Church of Christ as from the date of this certificate is the Churches of Christ Property Trust.

Dated at Marrickville this 20th day of January 2005.

PETER DIXON, Registrar

#### Form 4

#### CHURCHES OF CHRIST IN NEW SOUTH WALES INCORPORATION ACT 1947

#### Registration of Trustees - Certificate No. 161

IN accordance with the provisions of Part V of the above Act the Church of Christ at ARTARMON SAE JANG (NEW DIRECTION) CHURCH having made application for the registration of the Churches of Christ Property Trust as Church Trustee under section 27 of the said Act and having done all things necessary for such registration it is hereby certified that the Church Trustee of the said Church of Christ as from the date of this certificate is the Churches of Christ Property Trust.

Dated at Marrickville this 7th day of March 2005.

PETER DIXON,

Registrar

#### Form 4

#### CHURCHES OF CHRIST IN NEW SOUTH WALES INCORPORATION ACT 1947

Registration of Trustees - Certificate No. 162

IN accordance with the provisions of Part V of the above Act the Church of Christ at KURRABA MINISTRY CENTRE – BERKELEY VALE CHURCH OF CHRIST having made application for the registration of the Churches of Christ Property Trust as Church Trustee under section 27 of the said Act and having done all things necessary for such registration it is hereby certified that the Church Trustee of the said Church of Christ as from the date of this certificate is the Churches of Christ Property Trust.

Dated at Marrickville this 7th day of March 2005.

PETER DIXON, Registrar

#### Form 2

#### CHURCHES OF CHRIST IN NEW SOUTH WALES INCORPORATION ACT 1947

#### Registration Certificate No. 144

IN accordance with the provisions of Part V of the above Act the Church of Christ at KURRABA MINISTRY CENTRE – BERKELEY VALE CHURCH OF CHRIST having complied with the requirements of the said Act and made application for registration under the said Act and such application having been duly approved by the Churches of Christ Property Trust it is hereby certified that the said Church of Christ has been registered under the above Act as a church entitled to the benefits of the said Act.

Dated at Marrickville this 7th day of March 2005.

PETER DIXON, Registrar

#### **CONTAMINATED LAND MANAGEMENT ACT 1997**

**Environment Protection Authority** 

Notice to End Declaration and Order (Section 22 of the Contaminated Land Management Act 1997)

Notice Number 22003; Area Number 3374

#### Background

The land to which this notice applies was declared as a "remediation site" (Declaration No. 21045) and has been the subject of an agreement to a voluntary remediation proposal (Agreement No. 26054) issued by the Environment Protection Authority ("the EPA")\*. The proponent carried out remediation works under the agreement. The remediation has been completed and the results have been made available to the EPA.

#### Revocation

Having reviewed the results of the remediation, the EPA is satisfied that it no longer has reasonable grounds to believe that the land to which this notice applies is contaminated in such a way as to present a significant risk of harm.

Pursuant to section 22 of the Contaminated Land Management Act 1997, Declaration of remediation site number 21045, dated 3 June 2003, gazetted on 6 June 2003, cease to be in force on the date on which this notice is published in the NSW Government Gazette in so far as the Declaration applies to the land to which this notice applies.

#### Land to which this notice applies

Description	Address	
Factory premises Lot 1 in DP 721721.	60 Charlotte Street, Campsie NSW 2194.	

The section of Troy Lane immediately adjoining to the factory premises.

Dated: 7 March 2005.

CAROLYN STRANGE, Director, Contaminated Sites, Department of Environment and Conservation

#### NOTE:

#### Information recorded by the EPA

Section 58 of the Contaminated Land Management Act 1997, requires the EPA to maintain a public record. A copy of this notice will be included in the public record.

#### Information recorded by councils

Section 59 of the Act requires the EPA to give a copy of this notice to the relevant local council. In light of the notice, the council may choose to modify the planning certificate relating to the land concerned issued pursuant to s.149 of the Environmental Planning and Assessment Act 1979.

#### **Relationship to other regulatory instrument**

This revocation notice does not affect the provisions of any relevant environmental planning instruments which apply to the land or provisions of any other environmental protection legislation administered by the EPA.

\* The EPA is part of the Department of Environment and Conservation (NSW)

#### DUST DISEASES TRIBUNAL OF NEW SOUTH WALES

## Practice Note No. 1 of 2005 Single Expert Witness

#### 1. This practice note commences on 1 April 2005.

- 2. This practice note applies to all proceedings in the Tribunal commenced after its commencement.
- 3. "Single expert witness" means an expert witness jointly retained by the parties or appointed by the Tribunal pursuant to this Practice Note.
- 4. Unless cause is otherwise shown, a single expert direction will be made in every proceeding and at the earliest practicable time in the course of case management.
- 5. A "single expert direction", when made in those terms, means that the following directions are to be taken as having been made, with such variations as may be specified at that time or subsequently:
  - (a) Any expert evidence is confined to that of a single expert witness in relation to any one head of damages, including but not limited to the nature, extent and cost of required nursing care or domestic care (including claims under Griffiths v Kerkmeyer and under Sullivan v Gordon), physiotherapy, speech therapy, home modification, motor vehicle or aids and equipment, being evidence of the kind customarily given (by way of example) by rehabilitation consultants, occupational therapists, nursing and domestic care providers, architects, builders, motor vehicle consultants, and by aids and equipment suppliers.
  - (b) Evidence may be provided by the same single expert in relation to more than one head of damages provided the expert is appropriately qualified. It is contemplated, however that there may be a number of single expert witnesses retained or appointed in the one proceedings.
  - (c) In relation to any head of damages as to which any party wishes expert evidence to be adduced, the parties are to agree on a single expert to be retained and are to obtain the concurrence of the expert within 14 days from a date specified in the order, as the commencement date of the direction, otherwise within 14 days from the making of the direction.
  - (d) Failing agreement and concurrence within that time, the parties are to notify the Tribunal forthwith, and the Tribunal will, pursuant to Pt 39, appoint a court expert to be the single expert.
  - (e) Within 14 days from the selection or appointment of a single expert witness, the parties are to brief the expert, in such manner as the parties may agree, with materials sufficient to enable the expert to prepare a report. If the parties do not so agree, they are to notify the Tribunal forthwith and the Tribunal will give directions as to how the single expert witness is to be briefed.
  - (f) If the parties agree or the single expert witness so requests, the plaintiff in the proceedings is to submit to clinical examination by the single expert witness.

- (g) Within 21 days from the date on which a single expert witness is so briefed, the expert is to send his or her report to each of the parties to the proceedings, through their legal representatives.
- (h) A single expert witness may be requested to provide a supplementary report taking into account any new or omitted factual material. The provisions of this practice note to apply to such supplementary report mutatis mutandis.
- (i) Any party may, within 14 days from the receipt of the report, put a maximum of 10 written questions to the expert, but for the purpose only of clarifying matters in the report unless the Tribunal otherwise grants leave. The expert is to answer the questions within 14 days.
- (j) The report of a single expert witness and any question put to the expert and the expert's answer thereto may be tendered by any party at the trial subject to all just exceptions.
- (k) A single expert witness may be cross-examined at the trial by any party.
- (1) A single expert witness' fee for preparation of the report and any supplementary report and for attending the Tribunal, if required to do so, is to be paid by the parties equally, subject to other agreement or direction and subject to any later order concerning the costs of the proceedings. A single expert witness fee for answering questions put by a party is to be paid by the party, subject to the same qualification.
- (m) A single expert witness may apply to the Tribunal for directions.
- 6. Nothing in this Practice Note is intended to require the retaining or appointment of a single expert witness in relation to liability, the nature or extent of injury or disability, or the causation of injury or disability.

Dated: 23 February 2005.

J. L. DINEALLY, President

## **GEOGRAPHICAL NAMES ACT 1966**

PURSUANT to the provisions of section 10 of the Geographical Names Act 1966, the Geographical Names Board has this day assigned the geographical names listed hereunder:

Assigned Name:	The Rooty Hill.
Designation:	Reserve.
L.G.A.:	Blacktown City Council.
Parish:	Rooty Hill.
County:	Cumberland.
L.P.I. Map:	Prospect.
1:100,000 Map:	Penrith 9030.
Reference:	GNB 5033.
Assigned Name:	Mount Druitt Town Centre
Assigned Name:	Mount Druitt Town Centre Reserve.
Assigned Name: Designation:	_
	Reserve.
Designation:	Reserve. Reserve.
Designation: L.G.A.:	Reserve. Reserve. Blacktown City Council.
Designation: L.G.A.: Parish: County:	Reserve. Reserve. Blacktown City Council. Rooty Hill.
Designation: L.G.A.: Parish:	Reserve. Reserve. Blacktown City Council. Rooty Hill. Cumberland.
Designation: L.G.A.: Parish: County: L.P.I. Map:	Reserve. Reserve. Blacktown City Council. Rooty Hill. Cumberland. Prospect.

Assigned Name: Designation: L.G.A.: Parish: County: L.P.I. Map: 1:100,000 Map: Reference:

Assigned Name: Designation: L.G.A.: Parish: County: L.P.I. Map: 1:100,000 Map: Reference:

Assigned Name: Designation: L.G.A.: Parish: County: L.P.I. Map: 1:100,000 Map: Reference: Marayong Heights Reserve. Reserve. Blacktown City Council. Prospect. Cumberland. Riverstone. Penrith 9030. GNB 5033.

Wainwright Park. Reserve. Penrith City Council. Mulgoa. Cumberland. Prospect. Penrith 9030. GNB 5035.

George Thornton Reserve. Reserve. Baulkham Hills Shire. Field of Mars. Cumberland. Hornsby. Sydney 9130. GNB 5032.

Assigned Name:	Hemingway Creek.
Designation:	Creek.
L.G.A.:	Bega Valley Shire Council.
Parish:	Narrabarba.
County:	Auckland.
L.P.I. Map:	Narrabarba.
1:100,000 Map:	Eden 8823.
Reference:	GNB 5031.

The position and the extent for these features are recorded and shown within the Geographical Names Register of New South Wales. This information can be accessed through the Board's Web Site at www.gnb.nsw.gov.au.

> WARWICK WATKINS, Chairperson

Geographical Names Board, PO Box 143, Bathurst NSW 2795.

## LAND AND ENVIRONMENT COURT

Practice Direction No. 2 of 2005

Use of Electronic Documents and Images

- 1. This Practice Direction commences on 21 March 2005.
- 2. The purpose of this Practice Direction is to prescribe uniform standards for the form of electronic materials so as to facilitate the ready use of those materials in Court documents and processes.
- 3. Any electronic material that is filed or lodged with the Court (either at the instance of a party or at the direction of the Court) must only be in the form that conforms to the following standards or requirements—
  - (a) Documents other than those referred to in paragraphs(b) and (c)

Rich Text Format (RTF file).

(b) Images

JPG or JPEG File Interchange Format (\*.jpg or \*.jpeg files) or Graphics Interchange Format (\*.gif files) That do not exceed:

(i) 500 kilobytes (500 KB) in file size; and

(ii) 19 cm by 28 cm

(c) Spread sheets

Microsoft Excel (\*.xls file format)

4. Nothing in this Practice Direction affects the provisions of Part 19 of the Rules of Court as they apply to originating process commencing proceedings in the Court.

Dated this 28th day of February 2005.

The Honourable PETER DAVID McCLELLAN, Chief Judge

## NATIONAL PARKS AND WILDLIFE ACT 1974

Notice of Reservation of Nature Reserve

I, Professor MARIE BASHIR, A.C., Governor of the State of New South Wales, with the advice of the Executive Council, reserve the land described in the Schedule below, as part of Narran Lake Nature Reserve, under the provisions of section 30A(1) of the National Parks and Wildlife Act 1974.

Signed and sealed at Sydney this 9th day of February 2005.

MARIE BASHIR, Governor

By Her Excellency's Command,

BOB DEBUS, M.P., Minister for the Environment GOD SAVE THE QUEEN!

**SCHEDULE** 

Western Division Administrative District L.G.A. – Walgett

County Finch, about 2997 hectares, being Lot 1962, DP 763844 and the residue of Lot 3139, DP 765344 not reserved as part of Narran Lake Nature Reserve on 28 June 1999, inclusive of Crown public road within Lot 3139, DP 765344, exclusive of TSR 70549, notified 17 April 1942 and Western Division Roads 21; NPWS 92/P/9344.

## NATIONAL PARKS AND WILDLIFE ACT 1974

Notice of Reservation of Nature Reserve

I, Professor MARIE BASHIR, A.C., Governor of the State of New South Wales, with the advice of the Executive Council, reserve the land described in the Schedule below, as part of Ellerslie Nature Reserve, under the provisions of section 30A(1) of the National Parks and Wildlife Act 1974.

Signed and sealed at Sydney this 29th day of September 2004.

MARIE BASHIR, Governor

By Her Excellency's Command,

BOB DEBUS, M.P., Minister for the Environment GOD SAVE THE QUEEN!

## SCHEDULE

Land District – Wagga Wagga; L.G.A. – Gundagai and Tumut.

County Wynyard, Parishes Blanch, Ellerslie and Wallace, 599.31 hectares, being Lot 49, DP 757216 (Portion 49 Blanch), Lot 315, DP 757226 (Portion 315 Ellerslie) and Lot 1, DP 567880. NPWS/03/10352, 03/00852, 03/01019.

#### NATIONAL PARKS AND WILDLIFE ACT 1974

Notice of Reservation

I, Professor MARIE BASHIR, A.C., Governor of the State of New South Wales, with the advice of the Executive Council, reserve the lands described in the Schedule below under the provisions of section 30A(1) of the National Parks and Wildlife Act 1974.

Signed and sealed at Sydney this 20th day of October 2004.

MARIE BASHIR, Governor

By Her Excellency's Command,

BOB DEBUS, M.P., Minister for the Environment

#### GOD SAVE THE QUEEN!

#### **SCHEDULE**

Addition to Garawarra State Conservation Area

Land District - Metropolitan; L.G.A. - Wollongong.

County Cumberland, Parishes Heathcote and Bulgo, at Stanwell Tops, 49.34 hectares, being Lot 21, DP 260258; NPWS/01/00465.

Note: The reservation for Garawarra State Conservation Area is restricted to a depth of 20 metres below the surface.

Addition to Royal National Park

Land District – Metropolitan; L.G.A. – Wollongong.

County Cumberland, Parish Southend, at Stanwell Park, 11.31 hectares, being Lot 36, DP 245198; NPWS/01/00465.

Note: The reservation for Royal National Park is restricted to a depth of 30 metres below the surface.

Additions to Illawarra Escarpment State Conservation Area

Land District - Metropolitan; L.G.A. - Wollongong.

County Cumberland, Parish Southend, about 384 hectares, being Lot 35, DP 245198; Lots 22, 23 and 24, DP 601160; Lots 224 and 225, DP 5858; Lot 17, DP 658702; Lot 223, DP 664282; Lot 1, DP 1019453 and Lots 2, 5, 7, 9, 11, 13, 15 and 16, DP 836118, that part of Lot 32, DP 881726 west of railway line and the areas shown by hatching in diagrams "A" & "B" following: NPWS/01/00465.

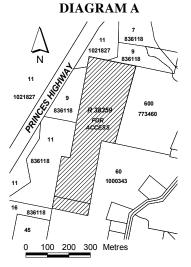
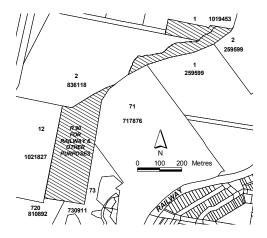


DIAGRAM B

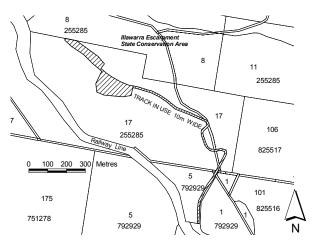


Hatched areas are subject to survey.

Land District – Kiama; L.G.A. – Wollongong.

County Camden, Parish Kembla, about 101 hectares, being Lot 17 DP 255285; Lot 2, DP 1061977 and Lot 5, DP 792929; exclusive of Council Public roads, railway and the area shown by hatching in the diagram "C" following: NPWS/03/05622.

#### **DIAGRAM C**



Hatched areas are subject to survey.

Note: The reservation for Illawarra Escarpment State Conservation Area is restricted to a depth of 15.24 metres below the surface. Notice of Reservation of a State Conservation Area

I, Professor MARIE BASHIR, A.C., Governor of the State of New South Wales, with the advice of the Executive Council, reserve the land described in the Schedule below, and assign to that land the name Nombinnie State Conservation Area under the provisions of section 30A(1) and section 30A(2) of the National Parks and Wildlife Act 1974.

Signed and sealed at Sydney this 11th day of August 2004.

MARIE BASHIR, Governor

By Her Excellency's Command,

BOB DEBUS, M.P., Minister for the Environment

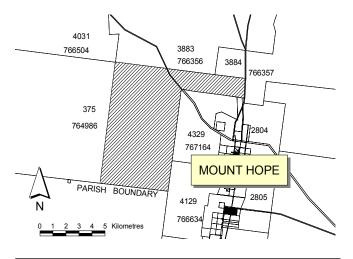
#### GOD SAVE THE QUEEN!

#### Description

#### Western Division Administrative District

#### L.G.A. - Cobar and Carrathool

County Blaxland, at Mount Hope, about 46,000 hectares, being Lot 8, DP 46707; Lots 2, 3 and 4, DP 750687; Lot 6608, DP 763990; Lot 6681, DP 769433 (WL6681) and the remainder of Lot 375, DP 764986 (WL375); Lot 4971, DP 768119 (WL4971) and Lot 4813, DP 769201 (WL4813) not reserved as part of Nombinnie Nature Reserve by notification in the NSW Government Gazette on the 16 December 1988; exclusive of Main Road 410 (The Kidman Way) 100m wide, Broken Hill–Orange Railway Line, TS&CR 13889, TS&CR 13890 and that part of lot 375 aforesaid, shown by hatching in the diagram following:



## NATIONAL PARKS AND WILDLIFE ACT 1974 PROCLAMATION

I, Professor MARIE BASHIR, A.C., Governor of the State of New South Wales, with the advice of the Executive Council and in pursuance of the powers vested in me under section 68 of the National Parks and Wildlife Act 1974, with the consent of every owner and occupier do, on the recommendation of the Director-General of the Department of Environment and Conservation, by this my Proclamation declare the lands described hereunder to be a wildlife refuge for the purposes of the abovementioned Act. To be known as "Micabil Wildlife Refuge".

Signed and sealed at Sydney this 9th day of February 2005.

MARIE BASHIR, Governor

By Her Excellency's Command,

BOB DEBUS, M.P., Minister for the Environment

## GOD SAVE THE QUEEN!

#### Description

Land District - Casino; Council - Clarence Valley.

County of Drake, Parish of Ewingar, 40.77 hectares, being Lot 84, DP 262687.

NPWS 05/00033.

#### NATIONAL PARKS AND WILDLIFE ACT 1974

## PROCLAMATION

I, Professor MARIE BASHIR, A.C., Governor of the State of New South Wales, with the advice of the Executive Council and in pursuance of the powers vested in me under section 68 of the National Parks and Wildlife Act 1974, with the consent of every owner and occupier do, on the recommendation of the Director-General of the Department of Environment and Conservation, by this my Proclamation declare the lands described hereunder to be a wildlife refuge for the purposes of the abovementioned Act.

To be known as "Demlane Farm Wildlife Refuge".

Signed and sealed at Sydney this 9th day of February 2005.

MARIE BASHIR, Governor

By Her Excellency's Command,

BOB DEBUS, M.P., Minister for the Environment

GOD SAVE THE QUEEN!

#### Description

Land District - Bellingen; Council - Bellingen.

County of Fitzroy, Parish of Leigh, 106.4 hectares, being Lot 4, DP 623411.

NPWS 04/11031.

#### **PESTICIDES ACT 1999**

#### Notice Under Section 48(4)

NOTICE is hereby given, pursuant to section 48(4) of the Pesticides Act 1999, that I have granted a Pilot (Pesticide Rating) Licence, particulars of which are stated in the Schedule.

ALAN RITCHIE, Manager, Dangerous Goods, Environment Protection Authority (by delegation)

## SCHEDULE

Pilot (Pesticide Rating) Licence

Name and address of Licensee Mr Justin Peter Tunnicliffe ROWLEY, 165 The Bend Road, Casino NSW 2470. Date of Granting of Licence 2 March 2005.

#### POISONS AND THERAPEUTIC GOODS ACT 1966

Order Under Clause 171(1) Poisons and Therapeutic Goods Regulation 2002

#### Withdrawal of Drug Authority

IN accordance with the provisions of Clause 171(1) of the Poisons and Therapeutic Goods Regulation 2002, an Order has been made on Maggie TAYLOR of 3/107 Castlereagh Street, Liverpool NSW 2170, prohibiting her, until further notice, as a nurse from having possession of and supplying drugs of addiction as authorised by Clauses 101 and 103 of the Regulation. This Order is to take effect on and from Wednesday, 9 March 2005.

ROBYN KRUK, Director-General

Department of Health, New South Wales. Sydney, Monday, 7 March 2005.

## **TENDERS**

## **Department of Commerce**

## SUPPLIES AND SERVICES FOR THE PUBLIC SERVICE

Information in relation to the Department of Commerce proposed, current and awarded tenders is available on:

http://www.tenders.nsw.gov.au

Netherby Close.

## **PRIVATE ADVERTISEMENTS**

## **COUNCIL NOTICES**

## ALBURY CITY COUNCIL

Roads Act 1993 and Local Government Act 1993

Land Acquisition (Just Terms Compensation) Act 1991

#### Notice of Compulsory Acquisition of Land

ALBURY CITY COUNCIL declares with the approval of Her Excellency the Governor, that the lands described in Schedule A and easements described in Schedule B below, excluding any mines or deposits of minerals in the land are acquired by compulsory process in accordance with the provisions of the Land Acquisition (Just Terms Compensation) Act 1991, for the purposes of an existing sewerage pumping station, expansion of existing drainage, expansion of existing drainage outfall, easements for water supply main and sewerage pipeline and for the purposes of the Roads Act 1993. Dated at Albury this 28th day of February 2005. MARK CLIFFORD HENDERSON, General Manager, AlburyCity Council, PO Box 323, Albury NSW 2640.

## SCHEDULE A

Lot 1, DP 1068693; Lot 2, DP 1068693; Lot 3, DP 1068693; Lot 4, DP 1068693 and Lot 5, DP 1068693.

## SCHEDULE B

Easements WS1, WS2 and WS3 for water supply affecting Lot 11, DP 1068693 as shown in DP 1068693.

Easement E1 for sewerage pipeline affecting Lot 11, DP 1068693 as shown in DP 1068693. [1076]

## **DUBBO CITY COUNCIL**

Local Government Act 1993

Land Acquisition (Just Terms Compensation) Act 1991

Notice of Compulsory Acquisition of Land

DUBBO CITY COUNCIL declares with the approval of Her Excellency the Governor, that the land described in the Schedule below, excluding any mines or deposits of minerals in the land, is acquired by compulsory process in accordance with the provisions of the Land Acquisition (Just Terms Compensation) Act 1991, for the purposes of operation of a Rural Fire Station. Dated at Dubbo this 17th day of November 2004. M. RILEY, General Manager, Dubbo City Council, PO Box 81, Dubbo NSW 2830.

## SCHEDULE

Lot 205, DP 48387.

[10

## GLEN INNES SEVERN COUNCIL Roads Act 1993, Section 162 ERRATUM

THE Glen Innes Municipal Council notice, which appeared in the *Government Gazette* No. 116 on 25th July 2003, appeared incorrectly. The renaming of East Furrucabad Road to Furrucabad Rd should have read the renaming of East Furracabad Rd to Furracabad Rd. This erratum amends that error. Naming of Public Roads

Greenaway Street, Windeyer Place and Netherby Close

NOTICE is hereby given that Glen Innes Severn Council, in pursuance to section 162 of the Roads Act 1993, has named the roads as described below:

Location	Name
Service Road immediately south of Fergusson Street between Dumeresq Street and Derby Street, Glen Innes.	Greenaway Street.
New Culdesac running eastwards off Cramsie Crescent (210m south of Heron Street), Glen Innes.	Windeyer Place.

New Culdesac running south from the junction of Hunter and Heron Street, Glen Innes.

R. N. LANGFORD, General Manager, Glen Innes Severn Council, PO Box 61, Glen Innes NSW 2370. [1073]

## **GOULBURN MULWAREE COUNCIL**

Local Government Act 1993

Land Acquisition (Just Terms Compensation) Act 1991

## **Compulsory Acquisition**

THE Goulburn Mulwaree Council declares, with approval of Her Excellency the Governor, that the land described in the Schedule hereto, excluding mines and minerals in the land, is acquired by compulsory process in accordance with the provisions of the Land Acquisition (Just Terms Compensation) Act 1991, for the purpose of a waste depot. LUKE JOHNSON, General Manager, Goulburn Mulwaree Council, Locked Bag 22, Goulburn NSW 2580.

#### **SCHEDULE**

Lot 1, Deposited Plan 1064103, Goulburn. [1080]

## **GREAT LAKES COUNCIL**

Local Government Act 1993

Land Acquisition (Just Terms Compensation) Act 1991

Notice of Compulsory Acquisition of Land

GREAT LAKES COUNCIL declares with the approval of Her Excellency the Governor, that the land described in the Schedule below excluding any mines or deposits of minerals in those lands, are acquired by compulsory process in accordance with the provisions of the Land Acquisition (Just Terms Compensation) Act 1991, for the purposes identified in the Schedule below. Dated at Forster this 22nd day of November 2004. KEITH O'LEARY, General Manager, PO Box 450, Forster NSW 2428.

## SCHEDULE

Lot 1 of DP 1004320 for the purposes of a waste transfer facility. Lot 3 of DP 1004320 for the purposes of the Roads Act 1993. [1084]

[1085]

## **GREATER TAREE CITY COUNCIL**

Roads Act 1993

#### Roads (General) Regulation 2000

#### Part 2 – Roads Division 2 – Naming of Roads

NOTICE is hereby given that Taree City Council, in pursuance of the above act and regulations, has named ten new roads within Tallwoods Estate, Hallidays Point: Eastern Valley Way, Clearview Crescent, Oceanview Place, Serenity Circuit, Rudders Creek Way, Eucalyptus Drive, Crestwood Avenue, Billabong Place, Azalea Crescent and Gum Blossom Place. PHIL PINYON, General Manager, Greater Taree City Council, PO Box 482, Taree NSW 2430. [1978]

#### PARRAMATTA CITY COUNCIL

Local Government Act 1993

Land Acquisition (Just Terms Compensation) Act 1991

#### Notice of Compulsory Acquisition of Land

PARRAMATTA CITY COUNCIL declares, with the approval of Her Excellency the Governor, that the land described in the Schedule below excluding any mines or deposits or minerals in that land, is acquired by compulsory process in accordance with the Land Acquisition (Just Terms Compensation) Act 1991, for the purpose of open space. Dated at Parramatta this 3rd day of March 2005. J. NEISH, General Manager, Parramatta City Council, PO Box 32, Parramatta NSW 2124.

#### **SCHEDULE**

Lot 209, DP 801146.

[1088]

#### SUTHERLAND SHIRE COUNCIL

Local Government Act 1993, Section 50

Notification of Vesting in Council of Land

THE Council hereby notifies that the drainage reserve set out in the Schedule hereunder is vested in Council for drainage purposes. Dated at Sutherland 2nd day of March 2005. J. W. RAYNER, General Manager, Sutherland Shire Council, Eton Street, Sutherland NSW 2232.

#### SCHEDULE

Land marked "Reserve for drainage and access 6.095 wide" in DP 12208 situated in the Parish of Sutherland, County of Cumberland, Local Government Area of Sutherland. [1072]

#### **SUTHERLAND SHIRE COUNCIL**

Roads Act 1993

Roads (General) Regulation 1994

Renaming of Roads at Caringbah, Cronulla, Grays Point, Heathcote and Kurnell

Notice is hereby given that Sutherland Shire Council, has pursuant to Division 2 of the Roads (General) Regulation, notified the proponents by way of advertisement and written correspondence, for a period not less than one (1) month, of the intention to rename the following roads:

The unnamed Lane that runs off Captain Cook Drive, Kurnell to Captain Cook Lane, Kurnell.

- The unnamed Lane that runs off Bildera Place, Grays Point to Bildera Place, Grays Point.
- The unnamed lane that runs south west between 8 and 10 - 12 Whitton Street, through to Short Street, Heathcote to Jack Lane, Heathcote.
- The unnamed lane that runs east off Surf Lane, Cronulla adjoining number 1-5 Gerrale Street, Cronulla to Surf Lane, Cronulla.
- The unnamed lane that runs east off Wilbar Avenue, Cronulla adjoining number 2 Wilbar Avenue, Cronulla to Wilbar Lane, Cronulla.
- The unnamed lane that runs south off Jibbon Street, Cronulla adjoining number 12 Jibbon Street, Cronulla to Jibbon Lane, Cronulla.
- The unnamed lane that runs west off Stacey Street, Cronulla adjoining number 8 Stacey Street, Cronulla to Stacey Street, Cronulla.
- The unnamed lane that runs north off President Avenue, Caringbah between 37-39 and 41-45 President Avenue Caringbah to President Lane, Caringbah.
- The unnamed lane that is a continuation of Park Lane at the rear of 29-35 and 37-39 President Avenue, Caringbah over Lot 2, DP 591559 and Lot 12, DP 539541, which was dedicated public road via *Government Gazette* on 20th March 1998, Folio 1775, but was not named at this time to Park Lane, Caringbah.
- The unnamed lane at the rear of 7-9 and 11-13 President Avenue, Caringbah to Park Lane, Caringbah.

Having given due consideration to all submissions, Council has resolved to proceed with the road naming effective from Friday, 11th March 2005. J. W. RAYNER, General Manager, Sutherland Shire Council, PO Box 17, Sutherland NSW 1499. [1074]

#### WOLLONGONG CITY COUNCIL

Local Government Act 1993

Land Acquisition (Just Terms Compensation) Act 1991

#### Notice of Compulsory Acquisition of Land

WOLLONGONG CITY COUNCIL declares with the approval of Her Excellency the Governor that the land described in the Schedule below, excluding any mines or deposits of minerals in the land, is acquired by compulsory process in accordance with the provisions of the Land Acquisition (Just Terms Compensation) Act 1991, for the purposes of creek restoration works as part of the 1998 Storm Event Restoration Program. Dated at Wollongong this 8th day of March 2005. MIKE HYDE, Acting General Manager, Wollongong City Council, Locked Bag 8821, South Coast Mail Centre NSW 2521.

#### **SCHEDULE**

Lot 10, DP 1067413.

[1091]

## WALCHA COUNCIL

#### Local Government Act 1993

#### Sale of Land for Overdue Rates and Charges

NOTICE is hereby given that Walcha Council has resolved in pursuance of section 713 of the Local Government Act 1993, to sell the land described hereunder (of which the persons named hereunder appear to be the owners or in which they appear to have an interest) and on which the amount of rates and charges stated in each as at 4th March 2005, is due:

Owners of persons having an interest in land	Description of Land (Lot, Section and Deposited Plan No, Street)	Amount of rates and charges (including extra charges) overdue for more than five (5) years (\$)	Amount of all other rates and charges (including extra charges) payable and unpaid (\$)	Total (\$)
(a)	(b)	(c)	(d)	(e)
Francis Max SLOAN	Lot 33, DP 746038 Parish Kangaroo Flat, County Vernon	\$769.03	\$2725.33	\$3494.36

In default of payment to the Council of the amount stated in column (e) above and any other rates and charges becoming due and payable after the publication of this notice, or an arrangement satisfactory to Council for payment of all such rates being entered into by the ratable person before the time fixed for the sale, the said land will be offered for sale by public auction by Landmark Boulton's of Walcha. The auction will take place at 2:00 p.m. on Thursday, 9th June 2005, at the Walcha Council Chambers, 2W Hamilton Street, Walcha. JACK O'HARA, General Manager, Walcha Council, PO Box 2, Walcha NSW 2354. ABN 24 780 320 847.

## **ESTATE NOTICES**

NOTICE of intended distribution of estate.—Any person having any claim upon the estate of MARJORIE MAY McCURDY, late of Bankstown, in the State of New South Wales, home duties, who died on 11th November 2004, must send particulars of his claim to the executor, Dian Juanita Burton, c.o. Olliffe & Co., Solicitors, 7/1-5 Jacobs Street, Bankstown NSW 2200, within one (1) calendar month from publication of this notice. After that time the executor may distribute the assets of the estate having regard only to the claims of which at the time of distribution he has notice. Probate was granted in New South Wales on 4th January 2005. OLLIFFE & CO., Solicitors, 7/1-5 Jacobs Street (PO Box 145), Bankstown NSW 2200, (DX11213, Bankstown), tel.: (02) 9790 3903. Reference: TDO.AB. [1086]

NOTICE of intended distribution of estate.-Any person having any claim upon the estate of JEAN BROGAN, late of Waverton, in the State of New South Wales, home duties, who died on 9th October 2004, must send particulars of the claim to the executors, Anne Margaret Ballantyne and Diana Leslie Thorburn, c.o. Mervyn Finlay, Thorburn & Marshall, Solicitors, Level 2, 225 Macquarie Street, Sydney NSW 2000, within one (1) calendar month from publication of this notice. After that time the assets of the estate may be conveyed and distributed having regard only to the claims of which at the time of conveyance or distribution the executors have notice. Probate was granted in New South Wales on 12th January 2005. MERVYN FINLAY, THORBURN & MARSHALL, Solicitors, Level 2, 225 Macquarie Street, Sydney NSW 2000, (DX796, Sydney), tel.: (02) 9223 6544. Reference: DLT:JD:214804. [1090]

## **COMPANY NOTICES**

NOTICE of voluntary liquidation.-WORLDWIDE CYBERTECH PTY LTD, ACN 001 414 599 (in liquidation).-Pursuant to section 491(2) of the Corporations Act 2001, a general meeting of the abovenamed company duly convened and held at Suite 12, Westlakes Arcade, 108-112 The Boulevarde, Toronto NSW 2283, on 28th February 2005, the following special resolution passed: "That the company be wound up as a members' voluntary liquidation and that the assets of the company may be distributed in whole or in part to the members in specie should the liquidators so desire". Dated this 28th day of February 2005. IAN HAMILTON PERRY, Liquidator, c.o. K. H. Perry & Co Pty Ltd., Chartered Accountants, Suite 12, Westlakes Arcade, 108-112 The Boulevarde (PO Box 20), Toronto NSW 2283, tel.: (02) 4958 5322. [1077]

NOTICE of voluntary winding up.–BAZCAN PTY LTD, ACN 090 045 962 (in voluntary liquidation).–At a general meeting of the abovementioned company duly convened and held at Level 5, 14 Martin Place, Sydney NSW 2000, on 1st March 2005, the following resolutions were passed: 1. Special resolution – "that the company be wound up voluntarily". 2. "that Mr Stephen Humphrys, who has consented to act, be appointed liquidator of the company". Duncan Hardie, Director. S. B. HUMPHRYS, Liquidator, c.o. Moore Stephens Wi, Chartered Accountants, CML Building, Level 5, 14 Martin Place, Sydney NSW 2000, tel.: (02) 8236 7700. [1081]

NOTICE of voluntary winding up.–LEWYHEIRS PTY LTD, ACN 003 959 608 (in voluntary liquidation).–At a general meeting of the abovementioned company duly convened and held at Level 5, 14 Martin Place, Sydney NSW 2000, on 4th March 2005, the following resolutions were passed: 1. Special resolution – "that the company be wound up voluntarily". 2. "that Mr Stephen Humphrys, who has consented to act, be appointed Liquidator of the Company". A. R. Davison, Director. S. B. HUMPHRYS, Liquidator, c.o. Moore Stephens Wi, Chartered Accountants, CML Building, Level 5, 14 Martin Place, Sydney NSW 2000, tel.: (02) 8236 7700. [1082]

NOTICE of voluntary winding up.–CHARLE ESTATE PTY LTD, ACN 000 029 452 (in voluntary liquidation).–At a general meeting of the abovementioned company duly convened and held at Level 5, 14 Martin Place, Sydney NSW 2000, on 4th March 2005, the following resolutions were passed: 1. Special resolution – "that the company be wound up voluntarily". 2. "that Mr Stephen Humphrys, who has consented to act, be appointed Liquidator of the Company". A. R Davison, Director. S. B. HUMPHRYS, Liquidator, c.o. Moore Stephens Wi, Chartered Accountants, CML Building, Level 5, 14 Martin Place, Sydney NSW 2000, tel.: (02) 8236 7700. [1083]

Notice convening final meeting of creditors.-A & L PAMPLIN EARTHMOVING & CONTRACTING PTY LTD, ACN 003 897 783 (in liquidation).-Notice is hereby given pursuant to section 509 of the Corporations Law that the final creditors meeting of the abovenamed company will be held at the office of Lower, Russell & Farr, 1st Floor, 81 Henry Street, Penrith, on the 8th April 2005, at 10:00 a.m., for the purpose of having an account laid before them showing the manner in which the winding up has been conducted and the property of the company disposed of. Persons claiming to be creditors are required to prove their debt by no later than 4 o'clock of the previous day. In default they will be excluded from the benefit of the dividend. Dated this 9th day of March 2005. STEPHEN HENRY LOWER, Liquidator, c.o. Lower, Russell & Farr, Chartered Accountants, 1st Floor, 81 Henry Street (PO Box 459), Penrith NSW 2751, tel.: (02) 4732 3033. Reference: SHL/JRC:LIQ164. [1089]

## **OTHER NOTICES**

NOTICE of dissolution of partnership.–Notice is hereby given that the partnership previously subsisting between Bosiljka Djokovic and Rajan Parhawk carrying on business as a café at 40 Harris Street, Pyrmont NSW under the style or firm of Cruising Caffe has been dissolved as from 3RD day of March 2005. Signed Rajan Parhawk. McCourts, Solicitors, Suite 1, "Solander", 42 Refinery Drive (PO Box 73), Pyrmont NSW 2009, tel.: (02) 9660 6611. Reference: RMC:601028. [1079] ISSN 0155-6320

Authorised to be printed ROBERT J. GALLAGHER, Government Printer.