

1529



NEW SOUTH WALES

Number 50 Friday, 29 April 2005

Published under authority by Government Advertising and Information

## **LEGISLATION**

## **Proclamations**



New South Wales

# **Proclamation**

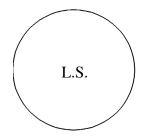
under the

Anti-Discrimination Amendment (Miscellaneous Provisions) Act 2004 No 79

#### MARIE BASHIR, Governor

I, Professor Marie Bashir AC, Governor of the State of New South Wales, with the advice of the Executive Council, and in pursuance of section 2 of the *Anti-Discrimination Amendment (Miscellaneous Provisions) Act 2004*, do, by this my Proclamation, appoint 2 May 2005 as the day on which that Act commences. Signed and sealed at Sydney, this 20th day of April 2005.

By Her Excellency's Command,



BOB DEBUS, M.P., Attorney General

GOD SAVE THE QUEEN!



# **Proclamation**

under the

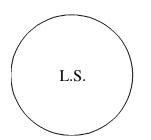
#### Home Building Amendment Act 2004 No 101

#### MARIE BASHIR, Governor

I, Professor Marie Bashir AC, Governor of the State of New South Wales, with the advice of the Executive Council, and in pursuance of section 2 of the *Home Building Amendment Act 2004*, do, by this my Proclamation, appoint 29 April 2005 as the day on which that Act other than the following provisions commences:

- (a) Schedule 1,
- (b) Schedule 3 [4]–[6] and Schedule 3 [8] and [9] to the extent to which those provisions insert sections 56 (h) and 56A (h), respectively, into the *Home Building Act 1989*,
- (c) Schedule 5,
- (d) Schedule 6 [6] and [7],
- (e) Schedule 9.4.

Signed and sealed at Sydney, this 27th day of April 2005.



By Her Excellency's Command,

#### JOHN HATZISTERGOS, M.L.C., Minister for Fair Trading

GOD SAVE THE QUEEN!

#### Explanatory note

The object of this Proclamation is to commence the provisions of the *Home Building Amendment Act 2004* relating to licensing and discipline (with some exceptions relating to grounds of disqualification to hold licences and for the taking of disciplinary action), offences

s05-200-19.p02

Proclamation

Explanatory note

and penalties and various miscellaneous matters. The other uncommenced provisions relate to home warranty insurance, the Home Warranty Insurance Scheme Board and the Home Building Advisory Council.



# **Proclamation**

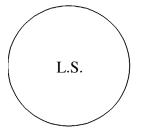
under the

Water Efficiency Labelling and Standards (New South Wales) Act 2005 No 12

#### MARIE BASHIR, Governor

I, Professor Marie Bashir AC, Governor of the State of New South Wales, with the advice of the Executive Council, and in pursuance of section 2 of the *Water Efficiency Labelling and Standards (New South Wales) Act 2005*, do, by this my Proclamation, appoint 29 April 2005 as the day on which that Act commences. Signed and sealed at Sydney, this 27th day of April 2005.

By Her Excellency's Command,



FRANK ERNEST SARTOR, M.P., Minister for Energy and Utilities

GOD SAVE THE QUEEN!

s05-188-25.p01

## Regulations



New South Wales

## Road Transport (Driver Licensing) Amendment (Safe-T-Cam) Regulation 2005

under the

Road Transport (Driver Licensing) Act 1998

Her Excellency the Governor, with the advice of the Executive Council, has made the following Regulation under the *Road Transport (Driver Licensing) Act 1998*.

MICHAEL COSTA, M.L.C., Minister for Roads

#### Explanatory note

Schedule 1 to the *Road Transport (Driver Licensing) Regulation 1999* (the *principal Regulation*) prescribes demerit points in relation to a number of offences. In certain cases the demerit points apply only if the offence is committed in a Safe-T-Cam zone (*Safe-T-Cam zone offences*). Currently, the demerit point scheme in relation to these Safe-T-Cam zone offences applies only in relation to class C motor vehicles. The object of this Regulation is to extend the demerit point scheme in relation to Safe-T-Cam zone offences to class B motor vehicles. This Regulation also extends the Safe-T-Cam zone for the purposes of the principal Regulation from 100 metres past a Safe-T-Cam zone sign to 300 metres past such a sign.

This Regulation is made under the *Road Transport (Driver Licensing) Act 1998*, including sections 15 (1) and 19 (the general regulation-making power).

s05-052-31.p01

Road Transport (Driver Licensing) Amendment (Safe-T-Cam) Regulation Clause 1 2005

# Road Transport (Driver Licensing) Amendment (Safe-T-Cam) Regulation 2005

under the

Road Transport (Driver Licensing) Act 1998

#### 1 Name of Regulation

This Regulation is the *Road Transport (Driver Licensing) Amendment (Safe-T-Cam) Regulation 2005.* 

#### 2 Amendment of Road Transport (Driver Licensing) Regulation 1999

The *Road Transport (Driver Licensing) Regulation 1999* is amended as set out in Schedule 1.

Road Transport (Driver Licensing) Amendment (Safe-T-Cam) Regulation 2005

Amendments

Schedule 1

#### Schedule 1 Amendments

(Clause 2)

#### [1] Schedule 1 Demerit points offences and penalties

Omit "(a) a class C motor vehicle, and" wherever occurring in Column 1 of Part 2.

Insert instead:

(a) a class B or class C motor vehicle, and

#### [2] Dictionary

Insert in alphabetical order:

#### class B motor vehicle means:

- (a) a motor vehicle with a GVM exceeding 4.5 tonnes but not exceeding 12 tonnes, or
- (b) a motor vehicle and trailer combination with a GCM exceeding 4.5 tonnes but not exceeding 12 tonnes.

#### [3] Dictionary

Omit the definition of *GVM*. Insert instead:

GCM and GVM have the same meanings as they have in the Road Transport (Safety and Traffic Management) Act 1999.

#### [4] Dictionary, definition of "Safe-T-Cam zone"

Omit "100 metres". Insert instead "300 metres".



## Road Transport (General) (Penalty Notice Offences) Amendment (Safe-T-Cam) Regulation 2005

under the

Road Transport (General) Act 1999

Her Excellency the Governor, with the advice of the Executive Council, has made the following Regulation under the *Road Transport (General) Act 1999*.

MICHAEL COSTA, M.L.C., Minister for Roads

#### **Explanatory note**

Schedule 2 to the *Road Transport (General) (Penalty Notice Offences) Regulation 2002* (the *principal Regulation*) prescribes the circumstances in which certain offences may be dealt with by way of a penalty notice. In certain cases penalty notices may only be given if the offence is committed in a Safe-T-Cam zone (*Safe-T-Cam zone offences*). Currently, penalty notices in relation to these Safe-T-Cam zone offences may only be given in relation to class C motor vehicles. The object of this Regulation is to extend the penalty notice scheme in relation to Safe-T-Cam zone offences to class B motor vehicles. This Regulation also extends the Safe-T-Cam zone for the purposes of the principal Regulation from 100 metres past a Safe-T-Cam zone sign to 300 metres past such a sign.

This Regulation is made under the *Road Transport (General) Act 1999*, including sections 15 (3) and 71 (the general regulation-making power).

s05-053-31.p01

Clause 1

Road Transport (General) (Penalty Notice Offences) Amendment (Safe-T-Cam) Regulation 2005

#### Road Transport (General) (Penalty Notice Offences) Amendment (Safe-T-Cam) Regulation 2005

under the

Road Transport (General) Act 1999

#### 1 Name of Regulation

This Regulation is the Road Transport (General) (Penalty Notice Offences) Amendment (Safe-T-Cam) Regulation 2005.

#### 2 Amendment of Road Transport (General) (Penalty Notice Offences) Regulation 2002

The Road Transport (General) (Penalty Notice Offences) Regulation 2002 is amended as set out in Schedule 1.

Road Transport (General) (Penalty Notice Offences) Amendment (Safe-T-Cam) Regulation 2005

Amendments

Schedule 1

(Clause 2)

#### Schedule 1 Amendments

[1] Clause 3 Definitions

Omit "100 metres" from the definition of *Safe-T-Cam zone* in clause 3 (1). Insert instead "300 metres".

#### [2] Schedule 2 Penalty notice offences

Insert "class B or" before "class C motor vehicle in a Safe-T-Cam zone" wherever occurring in Column 1 under the headings Australian Road Rules and Road Transport (Safety and Traffic Management) (Road Rules) Regulation 1999.

## Orders



New South Wales

## State Authorities Superannuation Amendment (Toll Pty Limited) Order 2005

under the

State Authorities Superannuation Act 1987

#### MARIE BASHIR, Governor

I, Professor Marie Bashir AC, Governor of the State of New South Wales, with the advice of the Executive Council, and in pursuance of section 46 of the *State Authorities Superannuation Act 1987*, make the following Order. Dated, this 27th day of April 2005.

By Her Excellency's Command,

JOHN DELLA BOSCA, M.L.C., Special Minister of State

#### **Explanatory note**

The object of this Order is to amend the *State Authorities Superannuation Act 1987* to provide for certain former employees of the Department of Commerce (in the business unit called State Mail) who became employees of Toll Pty Limited on 1 March 2005 to continue to be contributors to the State Authorities Superannuation Fund.

This Order is made under section 46 of the State Authorities Superannuation Act 1987.

Clause 1 State Authorities Superannuation Amendment (Toll Pty Limited) Order 2005

# State Authorities Superannuation Amendment (Toll Pty Limited) Order 2005

under the

State Authorities Superannuation Act 1987

#### 1 Name of Order

This Order is the *State Authorities Superannuation Amendment (Toll Pty Limited) Order 2005.* 

#### 2 Commencement

This Order is taken to have commenced on 1 March 2005.

#### 3 Amendment of State Authorities Superannuation Act 1987

The *State Authorities Superannuation Act 1987* is amended by inserting at the end of Part 1 of Schedule 1:

Toll Pty Limited—limited to those persons who:

- (a) immediately before 1 March 2005, were employed in the State Mail business unit of the Department of Commerce and were contributors to the Fund, and
- (b) on that date, became employees of Toll Pty Limited and did not cease to be contributors to the Fund





## State Authorities Non-contributory Superannuation Amendment (Toll Pty Limited) Order 2005

under the

State Authorities Non-contributory Superannuation Act 1987

#### MARIE BASHIR, Governor

I, Professor Marie Bashir AC, Governor of the State of New South Wales, with the advice of the Executive Council, and in pursuance of section 27 of the *State Authorities Non-contributory Superannuation Act 1987*, make the following Order. Dated, this 27th day of April 2005.

By Her Excellency's Command,

JOHN DELLA BOSCA, M.L.C., Special Minister of State

#### **Explanatory note**

The object of this Order is to amend the *State Authorities Non-contributory Superannuation Act 1987* to provide for certain former employees of the Department of Commerce (in the business unit called State Mail) who became employees of Toll Pty Limited on 1 March 2005 to continue to be employees for the purposes of that Act.

This Order is made under section 27 of the *State Authorities Non-contributory Superannation Act 1987*.

s05-125-09.p02

Clause 1 State Authorities Non-contributory Superannuation Amendment (Toll Pty Limited) Order 2005

#### State Authorities Non-contributory Superannuation Amendment (Toll Pty Limited) Order 2005

under the

State Authorities Non-contributory Superannuation Act 1987

#### 1 Name of Order

This Order is the *State Authorities Non-contributory Superannuation Amendment (Toll Pty Limited) Order 2005.* 

#### 2 Commencement

This Order is taken to have commenced on 1 March 2005.

# 3 Amendment of State Authorities Non-contributory Superannuation Act 1987

The *State Authorities Non-contributory Superannuation Act 1987* is amended by inserting at the end of Part 1 of Schedule 1:

Toll Pty Limited—limited to those persons who:

- (a) immediately before 1 March 2005, were employed in the State Mail business unit of the Department of Commerce and were employees for the purposes of this Act, and
- (b) on that date, became employees of Toll Pty Limited and did not cease to be employees for the purposes of this Act





# Superannuation Amendment (Toll Pty Limited) Order 2005

under the

Superannuation Act 1916

#### MARIE BASHIR, Governor

I, Professor Marie Bashir AC, Governor of the State of New South Wales, with the advice of the Executive Council, and in pursuance of section 92 of the *Superannuation Act 1916*, make the following Order. Dated, this 27th day of April 2005.

By Her Excellency's Command,

JOHN DELLA BOSCA, M.L.C., Special Minister of State

#### **Explanatory note**

The object of this Order is to amend the *Superannuation Act 1916* to provide for certain former employees of the Department of Commerce (in the business unit called State Mail) who became employees of Toll Pty Limited on 1 March 2005 to continue to be contributors to the State Superannuation Fund.

This Order is made under section 92 of the Superannuation Act 1916.

s05-126-09.p02

Clause 1 Superannuation Amendment (Toll Pty Limited) Order 2005

# Superannuation Amendment (Toll Pty Limited) Order 2005

under the

Superannuation Act 1916

#### 1 Name of Order

This Order is the Superannuation Amendment (Toll Pty Limited) Order 2005.

#### 2 Commencement

This Order is taken to have commenced on 1 March 2005.

#### 3 Amendment of Superannuation Act 1916

The *Superannuation Act 1916* is amended by inserting at the end of Part 1 of Schedule 3:

Toll Pty Limited—limited to those persons who:

- (a) immediately before 1 March 2005, were employed in the State Mail business unit of the Department of Commerce and were contributors to the Fund, and
- (b) on that date, became employees of Toll Pty Limited and did not cease to be contributors to the Fund

1544

### Rules



New South Wales

# Supreme Court Rules (Amendment No 402) 2005

under the

Supreme Court Act 1970

The Supreme Court Rule Committee made the following rules of court under the *Supreme Court Act 1970* on 18 April 2005.

Steven Jupp Secretary of the Rule Committee

#### Explanatory note

The object of these Rules is to make amendments to Part 76 of the *Supreme Court Rules 1970* which relate to protective business. The amendments are consequential on the enactment of the *Protected Estates Amendment (Missing Persons) Act 2004* and apply existing provisions of the rules to missing persons.

s05-033-25.p01

### Supreme Court Rules (Amendment No 402) 2005

under the

Supreme Court Act 1970

#### 1 Name of Rules

These Rules are the Supreme Court Rules (Amendment No 402) 2005.

#### 2 Amendment of Supreme Court Rules 1970

The Supreme Court Rules 1970 are amended as set out in Schedule 1.

Amendments

Schedule 1

(Rule 2)

#### Schedule 1 Amendments

[1] Part 76 Protective Business

Omit "section 13" from the definition of *subject person* in rule 1. Insert instead "section 13, 21C or 68".

[2] Part 76, Division 2, heading

Omit the heading to the Division. Insert instead:

#### Division 2 Applications under section 13, 21C or 68

[3] Part 76, rule 8

Omit "section 13 and section 68". Insert instead "section 13, 21C or 68".

#### [4] Part 76, rule 9

Omit the rule. Insert instead:

#### 9 Parties

- (1) Where an application is made under section 13 or 68 of the subject Act, the subject person shall be made a defendant.
- (2) Where an application is made under section 21C of the subject Act, the subject person shall be made a defendant but need not be served.

#### [5] Part 76, rule 11

Insert at the end of the rule:

(2) Subrule (1) (a) and (b) do not apply in respect of an application made under section 21C of the subject Act.

#### [6] Part 76, rule 13A

Insert after rule 13:

#### 13A "Usual orders", s 21C

Where, under section 21C of the subject Act the court makes a declaration that the defendant is a missing person and, with or without further order or orders, makes *the usual orders*, that expression means orders:

(a) that the estate of the defendant be subject to management under the subject Act, and

Schedule 1	Amendments	
	(b)	that, subject to the giving of security to the satisfaction of the Commissioner, the person proposed in the summons be appointed to be manager of the estate of the defendant to act in relation thereto under the order and direction of the Court or, where the Protective Commissioner is proposed, that the management of the estate be committed to the Protective Commissioner, and

- (c) (*where two or more are appointed*) that on the death or discharge of either (*one* or more) of the managers that custody of the estate of the defendant shall continue to the surviving or continuing manager (*or* managers), and
- (d) that the assessed costs of the plaintiff (and, *where the defendant appears*, of the defendant) of and incident to these proceedings be paid to the parties entitled thereto out of the estate of the defendant, and
- (e) all parties be at liberty to apply as they may be advised.

#### [7] Part 76, rule 17

Omit "section 13" from rule 17 (1) wherever occurring. Insert instead "section 13 or 21C".

#### [8] Part 76, Division 3A

Insert after rule 23:

#### Division 3A Applications under section 35A

#### 23A Mode of application

This Division applies to applications made under section 35A of the subject Act (which relates to orders when a person is no longer missing).

#### 23B Notice of Motion

- (1) The application is to be made by motion in the proceedings in which the declaration and order under section 21C of the subject Act were made.
- (2) Notice of the motion is to be served on the manager or on the person on whose application the declaration and order were made.

Amendments

Schedule 1

#### 23C Business in the absence of the public

Where, at the time fixed for the hearing of the motion, there is no attendance by any person opposing the claim, the Court may determine or deal with the application in the absence of the public and without any attendance by or on behalf of any person.

#### 23D Form of order

An order under section 35A may be made in or to the effect of Form 86A.

#### [9] Part 76, rule 30

Omit "section 13". Insert instead "section 13 or 21C".

#### [10] Part 76, rule 34

Omit "section 13" from rule 34 (1). Insert instead "section 13 or 21C".

#### [11] Schedule F Forms

Insert after Form 83:

#### Form 83A

(Order under section 21C)

P 76, r 13A.

#### ORDER

THE COURT DECLARES that the defendant is a missing person. THE COURT ORDERS that—

- 1. the estate of the defendant be subject to management under the subject Act.
- 2. (*name of manager(s)*) be appointed without security (*or*, subject to the giving of security to the satisfaction of the Commissioner (*name of manager(s)*) be appointed) manager(s) of the estate of the defendant to act in relation thereto under the order and direction of the Court;
- 3. (*where two or more persons are appointed*, on the death or discharge of either (*or* any one or more) of the said manager(s) the management of the estate shall continue to the surviving or continuing manager(s));
- 4. the assessed costs of the plaintiff (and, *where the defendant appears*, of the defendant) of and incident to these proceedings be paid to the parties entitled thereto out of the estate of the defendant;
- 5. all parties are at liberty to apply as they may be advised. (*Complete as in general form of minute of order under Part 41, rule 11 Form 51.*)

Schedule 1 Amendments

#### [12] Schedule F, Form 86A

Insert after Form 86:

#### Form 86A

(Order pursuant to section 35A)

P 76, r 23D.

#### ORDER

THE COURT DECLARES that it has been proved to its satisfaction that (*name of protected person*) is alive.

THE COURT ORDERS that-

- 1. (*name of manager*) is discharged from the office of manager of the estate of (*name of protected person*);
- 2. the said (*name of manager*) shall within (*state period of time*) file and pass his account in the registry in accordance with the rules;
- 3. the said (*name of manager*) shall, within days after the taking of the said account, hand over and transfer the residue, if any, of the said estate to the said (*name of protected person*);
- 4. The assessed costs of all parties be paid to the persons entitled thereto out of the estate of the said (*name of protected person*).

(Complete as in general form of order under Part 41, rule 11 Form 51.)

#### [13] Schedule F, Index of Forms

Insert after the matter relating to Form 83 in the Index of Forms at the end of the Schedule:

83A. Order under s 21C of the *Protected Estates Act 1983* (P 76, r 13A).

#### [14] Schedule F, Index of Forms

Insert after the matter relating to Form 86 in the Index of Forms at the end of the Schedule:

86A. Order under s 35A of the *Protected Estates Act 1983* (P 76, r 23D).



# Supreme Court Rules (Amendment No 403) 2005

under the

Supreme Court Act 1970

The Supreme Court Rule Committee made the following rules of court under the *Supreme Court Act 1970* on 18 April 2005.

Steven Jupp Secretary of the Rule Committee

#### **Explanatory note**

The object of these Rules is to amend the method of calculating the Australian dollar value of a foreign judgment in Part 59A of the *Supreme Court Rules 1970* in order to bring the Rules into line with the *Foreign Judgments Act 1991* of the Commonwealth.

These Rules are made under the *Supreme Court Act 1970*, including section 124 (the general rule-making power).

s05-169-31.p01

Rule 1 Supreme Court Rules (Amendment No 403) 2005

#### Supreme Court Rules (Amendment No 403) 2005

under the

Supreme Court Act 1970

#### 1 Name of Rules

These Rules are the Supreme Court Rules (Amendment No 403) 2005.

#### 2 Amendment of Supreme Court Rules 1970

The Supreme Court Rules 1970 are amended as set out in Schedule 1.

1553

Supreme Court Rules (Amendment No 403) 2005

Amendment

Schedule 1

(Rule 2)

#### Schedule 1 Amendment

#### Part 59A, rule 3 (3) (b)

Omit "based on the rate of exchange prevailing on the day of the application for registration".

Insert instead "calculated in accordance with section 6 (11) (b), (11A) and (11B) of the subject Act".

## **Other Legislation**



New South Wales

# **Notice of Final Determination**

under the

**Threatened Species Conservation Act 1995** 

The Scientific Committee established under the *Threatened Species Conservation Act 1995* has made a final determination to insert the following species as an endangered species under that Act and, accordingly, Schedule 1 to that Act is amended by inserting in Part 1 in alphabetical order under the heading "Orchidaceae" (under the heading "Plants"):

\* *Diuris ochroma* D.L. Jones

Dated, this 2nd day of April 2005.

Dr Lesley Hughes Chairperson of the Scientific Committee

#### Copies of final determination and reasons

Copies of the final determination and the reasons for it are available to members of the public (free of charge) as follows:

- (a) on the Internet at www.nationalparks.nsw.gov.au,
- (b) by contacting the Scientific Committee Support Unit, by post C/- Department of Environment and Conservation, PO Box 1967, Hurstville, 2220, by telephone (02) 9585 6940 or by facsimile (02) 9585 6606,
- (c) in person at the National Parks Centre, 102 George St, The Rocks, Sydney.

s05-131-04.p01



# **Notice of Final Determination**

under the

#### **Threatened Species Conservation Act 1995**

The Scientific Committee established under the *Threatened Species Conservation Act 1995* has made a final determination to insert the following population as an endangered population under that Act and, accordingly, Schedule 1 to that Act is amended by inserting in Part 2 under the heading "Fabaceae" (under the heading "Plants"):

Acacia pendula A. Cunn. ex G. Don

*Acacia pendula* population in the Hunter catchment

Dated, this 2nd day of April 2005.

Dr Lesley Hughes Chairperson of the Scientific Committee

#### Copies of final determination and reasons

Copies of the final determination and the reasons for it are available to members of the public (free of charge) as follows:

- (a) on the Internet at www.nationalparks.nsw.gov.au,
- (b) by contacting the Scientific Committee Support Unit, by post C/- Department of Environment and Conservation, PO Box 1967, Hurstville, 2220, by telephone (02) 9585 6940 or by facsimile (02) 9585 6606,
- (c) in person at the National Parks Centre, 102 George St, The Rocks, Sydney.

s05-132-04.p01



# **Notice of Final Determination**

under the

#### **Threatened Species Conservation Act 1995**

The Scientific Committee established under the *Threatened Species Conservation Act 1995* has made a final determination to insert the following population as an endangered population under that Act and, accordingly, Schedule 1 to that Act is amended by inserting in Part 2 under the heading "Myrtaceae" (under the heading "Plants"):

Eucalyptus camaldulensis Dehnh.

*Eucalyptus camaldulensis* population in the Hunter catchment

Dated, this 2nd day of April 2005.

Dr Lesley Hughes Chairperson of the Scientific Committee

#### Copies of final determination and reasons

Copies of the final determination and the reasons for it are available to members of the public (free of charge) as follows:

- (a) on the Internet at www.nationalparks.nsw.gov.au,
- (b) by contacting the Scientific Committee Support Unit, by post C/- Department of Environment and Conservation, PO Box 1967, Hurstville, 2220, by telephone (02) 9585 6940 or by facsimile (02) 9585 6606,
- (c) in person at the National Parks Centre, 102 George St, The Rocks, Sydney.

s05-133-04.p01



# **Notice of Final Determination**

under the

**Threatened Species Conservation Act 1995** 

The Scientific Committee established under the *Threatened Species Conservation Act 1995* has made a final determination to insert the following species as an endangered species under that Act and, as a consequence, to omit reference to it as a vulnerable species and, accordingly:

(a) Schedule 1 to that Act is amended by inserting in Part 1 in alphabetical order under the heading "Myobatrachidae" (under the headings "Animals", "Vertebrates" and "Amphibians"):

Philoria kundagungan (Ingram & Corben, 1975) Mountain Frog

(b) Schedule 2 to that Act is amended by omitting from Part 1 under the heading "Myobatrachidae" (under the headings "Animals", "Vertebrates" and "Amphibians"):

Philoria kundagungan (Ingram & Corben, 1975) Mountain Frog

Dated, this 2nd day of April 2005.

Dr Lesley Hughes Chairperson of the Scientific Committee

s05-134-04.p01

Notice of Final Determination

#### Copies of final determination and reasons

Copies of the final determination and the reasons for it are available to members of the public (free of charge) as follows:

- (a) on the Internet at www.nationalparks.nsw.gov.au,
- (b) by contacting the Scientific Committee Support Unit, by post C/- Department of Environment and Conservation, PO Box 1967, Hurstville, 2220, by telephone (02) 9585 6940 or by facsimile (02) 9585 6606,
- (c) in person at the National Parks Centre, 102 George St, The Rocks, Sydney.



# **Notice of Final Determination**

under the

#### **Threatened Species Conservation Act 1995**

The Scientific Committee established under the *Threatened Species Conservation Act 1995* has made a final determination to insert the following species as an endangered species under that Act and, as a consequence, to omit reference to it as a vulnerable species and, accordingly:

(a) Schedule 1 to that Act is amended by inserting in Part 1 in alphabetical order under the heading "Myobatrachidae" (under the headings "Animals", "Vertebrates" and "Amphibians"):

Philoria loveridgei Parker, 1940

Loveridge's Frog

(b) Schedule 2 to that Act is amended by omitting from Part 1 under the heading "Myobatrachidae" (under the headings "Animals", "Vertebrates" and "Amphibians"):

Philoria loveridgei Parker, 1940

Loveridge's Frog

Dated, this 2nd day of April 2005.

Dr Lesley Hughes Chairperson of the Scientific Committee

s05-135-04.p01

Notice of Final Determination

#### Copies of final determination and reasons

Copies of the final determination and the reasons for it are available to members of the public (free of charge) as follows:

- (a) on the Internet at www.nationalparks.nsw.gov.au,
- (b) by contacting the Scientific Committee Support Unit, by post C/- Department of Environment and Conservation, PO Box 1967, Hurstville, 2220, by telephone (02) 9585 6940 or by facsimile (02) 9585 6606,
- (c) in person at the National Parks Centre, 102 George St, The Rocks, Sydney.



# **Notice of Final Determination**

under the

#### **Threatened Species Conservation Act 1995**

The Scientific Committee established under the *Threatened Species Conservation Act 1995* has made a final determination to insert the following species as an endangered species under that Act and, accordingly, Schedule 1 to that Act is amended by inserting in Part 1 in alphabetical order under the heading "Myobatrachidae" (under the headings "Animals", "Vertebrates" and "Amphibians"):

*Philoria pughi* Knowles, Mahony, Armstrong and a frog Donnellan, 2004

Dated, this 2nd day of April 2005.

Dr Lesley Hughes Chairperson of the Scientific Committee

#### Copies of final determination and reasons

Copies of the final determination and the reasons for it are available to members of the public (free of charge) as follows:

- (a) on the Internet at www.nationalparks.nsw.gov.au,
- (b) by contacting the Scientific Committee Support Unit, by post C/- Department of Environment and Conservation, PO Box 1967, Hurstville, 2220, by telephone (02) 9585 6940 or by facsimile (02) 9585 6606,
- (c) in person at the National Parks Centre, 102 George St, The Rocks, Sydney.

s05-136-04.p01



# **Notice of Final Determination**

under the

#### **Threatened Species Conservation Act 1995**

The Scientific Committee established under the *Threatened Species Conservation Act 1995* has made a final determination to insert the following species as an endangered species under that Act and, accordingly, Schedule 1 to that Act is amended by inserting in Part 1 in alphabetical order under the heading "Myobatrachidae" (under the headings "Animals", "Vertebrates" and "Amphibians"):

*Philoria richmondensis* Knowles, Mahony, a frog Armstrong and Donnellan, 2004

Dated, this 2nd day of April 2005.

Dr Lesley Hughes Chairperson of the Scientific Committee

#### Copies of final determination and reasons

Copies of the final determination and the reasons for it are available to members of the public (free of charge) as follows:

- (a) on the Internet at www.nationalparks.nsw.gov.au,
- (b) by contacting the Scientific Committee Support Unit, by post C/- Department of Environment and Conservation, PO Box 1967, Hurstville, 2220, by telephone (02) 9585 6940 or by facsimile (02) 9585 6606,
- (c) in person at the National Parks Centre, 102 George St, The Rocks, Sydney.

s05-137-04.p01

## **OFFICIAL NOTICES**

### **Appointments**

#### AGRICULTURAL INDUSTRY SERVICES ACT 1998

Appointment of Members to the Wine Grapes Marketing Board

IN pursuance of the provisions of Clause 8(1)(b) of the Agricultural Industry Services (Wine Grapes Marketing Board )Regulation 2003, the following persons have been appointed to fill positions on the Wine Grapes Marketing Board:

Rodney ZUCCATO of Hanwood,

Eric BERTON of Hanwood,

for a term expiring on 2 February 2008.

Dated this 24th day of March 2005.

IAN MACDONALD, M.L.C., NSW Minister for Primary Industries

#### **EXHIBITED ANIMALS PROTECTION ACT 1986**

Appointment of Member to the Exhibited Animals Advisory Committee

IN pursuance of the provisions of section 6(4)(e) of the Exhibited Animals Protection Act 1986, I appoint Mr Michael KENNEDY of the Humane Society International as a member of the Exhibited Animals Advisory Committee in accordance with section 6(4)(e) of the Act from the date hereof and expiring three (3) years from the date of the appointment.

Dated this 4th day of April 2005.

IAN MACDONALD, M.L.C., NSW Minister for Primary Industries

#### **RURAL ASSISTANCE ACT 1989**

Appointment of Member to the New South Wales Rural Assistance Authority Board

I, IAN MACDONALD, M.L.C., NSW Minister for Primary Industries, in pursuance of section 9 of the Rural Assistance Act 1989, hereby appoint the following member to the New South Wales Rural Assistance Authority Board for a period commencing on the date hereof and expiring on 30 June 2006:

Rachel Claire COOPER of Dulwich Hill as a Member with experience in management and human resources education, pursuant to section 9(3)(c).

Dated this 18th day of March 2005.

IAN MACDONALD, M.L.C., NSW Minister for Primary Industries

## Department of Infrastructure, Planning and Natural Resources

#### **Natural Resources**

#### WATER ACT 1912

AN application for a licence under Part 2 of the Water Act 1912, being within a proclaimed (declared) local area under section 5(4) of the Act.

An application for a licence under section 10 of Part 2 of the Water Act 1912, has been received as follows:

#### Lachlan River Valley

Michael Patrick NEVILLE for a pump on the Belubula River on easement within Lot 1, DP 285610, Parish of Canowindra, County of Bathurst, for irrigation of 16.67 hectares (lucerne and wheat) (new licence – splitting of existing entitlement) (Reference: 70SL091037) (GA2:466366).

Written objections specifying grounds thereof, may be made by any statutory authority or local occupier within the proclaimed local area whose interests may be effected, must be lodged with the Department within 28 days of the date of this publication as prescribed by the Act.

> VIV RUSSELL, Resource Access Manager

Department of Infrastructure, Planning and Natural Resources, Central West Region, PO Box 136, Forbes NSW 2871.

#### WATER ACT 1912

AN application for a licence under the section 10 of Part 2 of the Water Act 1912, as amended, has been received as follows:

Dennis Bernard PETITH and Carol Helen PETITH for a pump on Little Cattai Creek on Pt 64 //752039, Parish of Maroota, County of Cumberland, for water supply for stock and domestic purposes (new licence) (not subject to the 1995 Hawkesbury/Nepean Embargo) (Reference: 10SL56642) (GA2:493397).

Any inquiries regarding the above should be directed to the undersigned (telephone: [02] 9895 7194).

Written objections specifying grounds thereof must be lodged with the Department within 28 days of the date of this publication as prescribed by the Act.

> WAYNE CONNERS, Natural Resource Project Officer, Sydney/South Coast Region

Department of Infrastructure, Planning and Natural Resources, PO Box 3720, Parramatta NSW 2124.

## **Department of Lands**

## **ARMIDALE OFFICE**

108 Faulkner Street, Armidale NSW 2350 Phone: (02) 6772 5488 Fax (02) 6771 5348

## **APPOINTMENT OF TRUST BOARD MEMBERS**

PURSUANT to section 93 of the Crown Lands Act 1989, the persons whose names are specified in Column 1 of the Schedules hereunder, are appointed for the terms of office specified thereunder, as members of the trust board for the reserve trust specified opposite thereto in Column 2, which has been established and appointed as trustee of the reserve referred to opposite thereto in Column 3 of the Schedules.

> TONY KELLY, M.L.C., Minister for Lands

> > COLUMN 3

## SCHEDULE 1

#### COLUMN 1

Michael Thomas MULLIGAN (new member), Roger Francis WHITE (new member), Dudley Stewart GRIMSTON (new member), Tania Louise MOORHEAD (new member). COLUMN 2 Ben Lomond War Memorial Hall Trust.

Reserve No.: 79468. Public Purpose: War Memorial (hall site). Notified: 29 March 1957. File No.: AE80 R 131/2. SCHEDULE 2

COLUMN 1COLUMN 2Trudi MargretYates Park Trust.

Trudi Margret Yates Pa TONKIN (re-appointment). COLUMN 3 Reserve No.: 63329. Public Purpose: Public recreation. Notified: 6 May 1932. File No.: AE83 R 28.

### Term of Office

For a term commencing the date of this notice and expiring 31 December 2009.

## Term of Office

For a term commencing the date of this notice and expiring 31 December 2006.

## FAR WEST REGIONAL OFFICE 45 Wingewarra Street (PO Box 1840), Dubbo NSW 2830 Phone: (02) 6883 3000 Fax: (02) 6883 3099

## ALTERATION OF CONDITIONS OF A WESTERN LANDS LEASE

IT is hereby notified that in pursuance of the provisions of section 18J, Western Lands Act 1901, the conditions of the undermentioned Western Lands Lease have been altered as shown.

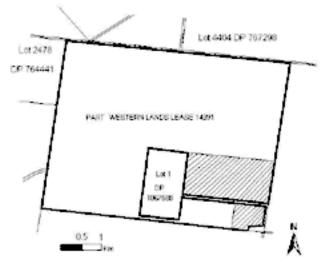
CRAIG KNOWLES, M.P., Minister for Infrastructure and Planning and Minister for Natural Resources

Administrative District – Wentworth; Shire – Balranald; Parish – Euston; County – Taila.

The conditions of Western Lands Lease No. 14391, being the land contained within Folio Identifier 2/1067588 have been altered effective from 14 April 2005, by the inclusion of the following special conditions.

## SPECIAL CONDITIONS ATTACHED TO WESTERN LANDS LEASE 14391

- 1. The lessee shall only conduct irrigated cultivation within the area of 231 hectares indicated by hatching on the diagram hereunder. Any other cultivation outside this area will only be allowable with the consent of the Commissioner or the Minister.
- 2. The lessee shall not clear any native vegetation or remove any timber within the area shown hatched on the diagram hereunder unless written approval has been granted by either the Commissioner or the Minister.



- 3. The lessee shall comply with the provisions of the Protection of the Environment Operations Act 1997, particularly in relation to disposal of tailwaters or waters which may be contaminated with fertiliser, herbicide or pesticide or similar chemicals.
- 4. The lessee shall ensure that cultivation and associated activities do not interfere with any road formation within the allowable area.

- 5. Incised drainage lines, other than man made structures, which carry water after storms shall be left uncultivated in the channels and for a distance of at least 20 metres on either side of the banks of the channels except when the Commissioner specifies otherwise.
- 6. Aboriginal sites are protected under the National Parks and Wildlife Act 1974, and are extremely vulnerable to many kinds of agricultural development.

Should any Aboriginal archaeological relics or sites be uncovered during the proposed works, work is to cease immediately. The lessee must consider the requirements of the National Parks and Wildlife Act 1974, with regard to Aboriginal relics. Under Section 90 it is an offence to damage or destroy relics without prior consent of the Director–General of the Department of Environment and Conservation.

If an Aboriginal site is found in this area, the subject of this alteration, the activity must cease until the consent holder has notified the Department of Environment and Conservation of the existence of the Aboriginal site. Contact details are: The Manager, Cultural Heritage Unit, Department of Environment and Conservation, Phone (02) 6883 5324 or at 58-62 Wingewarra Street, Dubbo.

- 7. Stubble shall be retained on the soil surface and shall not be burnt, except with the approval of the Commissioner or his delegate. Where such approval is granted and stubble burning is carried out with the approval as per requirements of the NSW Rural Fire Services.
- 8. The lessee shall establish windbreaks at his/her own expense as may be ordered by the Commissioner to provide adequate protection of the soil.
- 9. The lessee shall undertake any appropriate measures, at his/her own expense, ordered by the Commissioner to rehabilitate any degraded cultivated areas.
- 10. The lessee shall undertake any fuel management and/or provision of fire trail access in accordance with fire mitigation measures to the satisfaction of the NSW Rural Fire Services.
- 11. Irrigation water is not to be permanently transferred from the lease without the prior permission of the Western Lands Commissioner.
- 12. The lessee must ensure that if cotton is to be grown, only a maximum of two cotton crops can be grown on any one area in any six consecutive years. During other years the area may be fallowed or sown to pasture, fodder or grain crops.

## ERRATUM

IN the notification appearing in the *Government Gazette* of 18 March 2005, Folio 831, under the heading Granting of a Western Lands Lease (being Western Lands Lease 14455), the term of the lease should have read from 8.3.2005 to 7.3.2025.

## **GRANTING OF A WESTERN LANDS LEASE**

IT is hereby notified that under the provisions of section 28A of the Western Lands Act 1901, the Western Lands Leases specified in the following Schedule have been granted.

The leases are subject to the provisions of the Western Lands Act 1901 and the Regulations thereunder.

The land is to be used only for the purpose of Residence.

Initial rent will be \$100.00 per annum and re-assessed thereafter annually on 1 April of each year.

The Conditions and Reservations annexed to the leases are those published in the *Government Gazette* of 18 February 2005, Folios 434 and 435.

All amounts due and payable to the Crown MUST be paid to the Department of Lands by the due date.

CRAIG KNOWLES, M.P., Minister for Infrastructure and Planning and Minister for Natural Resources

WLL	Name of Lessee Lot Deposited Folio Plan Identifier	Lot	1 1		Area	Term of Lease	
No.		(m2)	From	То			
14449	Gladys Fanny O'NEIL	71	1066289	71/1066289	2627	27.4.2005	26.4.2025
14450	Gladys Fanny O'NEIL	72	1066289	72/1066289	2495	27.4.2005	26.4.2025
14478	Helen Jennifer CASTLE	57	1066289	57/1066289	2470	27.4.2005	26.4.2025
14405	Gary John MOORE	60	1057617	60/1057617	2496	27.4.2005	26.4.2025

Administrative District – Walgett North; L.G.A. – Walgett; Parish – Wallangulla; County – Finch.

#### ALTERATION OF PURPOSE OF A WESTERN LANDS LEASE

IT is hereby notified that in pursuance of the provisions of section 18J, Western Lands Act 1901, the purpose and conditions of the undermentioned Western Lands Lease have been altered as shown.

> CRAIG KNOWLES, M.P., Minister for Infrastructure and Planning and Minister for Natural Resources

Administrative District – Hillston; Shire – Carrathool; Parish – Merv; County – Franklin.

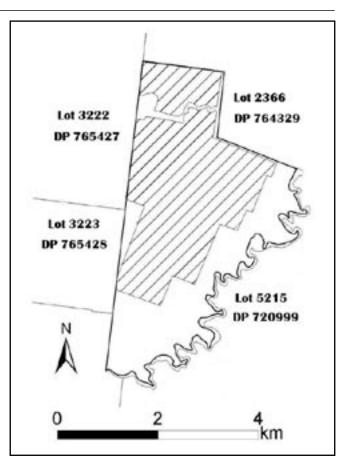
The purpose of Western Lands Lease 4530, being the land contained within Folio Identifier 2365/764328 has been altered from "Grazing" to "Grazing and Cultivation" effective from 27 April 2005.

As a consequence of the alteration of purpose rent will be assessed annually in line with the Western Lands Act 1901 and Regulations.

The conditions have been altered by the inclusion of the special conditions following.

## SPECIAL CONDITIONS ATTACHED TO WESTERN LANDS LEASE 4530

- 1. The lessee shall only conduct irrigated cultivation within the areas of 830 hectares indicated by hatching on the diagram hereunder. Any other cultivation outside this area will only be allowable with the consent of the Commissioner or the Minister.
- 2. The lessee shall not clear any native vegetation or remove any timber within the area shown hatched on the diagram hereunder unless written approval has been granted by either the Commissioner or the Minister.



 The lessee shall comply with the provisions of the Protection of the Environment Operations Act 1997, particularly in relation to disposal of tail waters or waters which may be contaminated with fertiliser, herbicide or pesticide or similar chemicals.

- 4. The lessee shall ensure that cultivation and associated activities do not interfere with any road formation within the allowable area.
- 5. Incised drainage lines, other than man made structures, which carry water after storms shall be left uncultivated in the channels and for a distance of at least 20 metres on either side of the banks of the channels except when the Commissioner specifies otherwise.
- 6. Aboriginal sites are protected under the National Parks and Wildlife Act 1974, and are extremely vulnerable to many kinds of agricultural development.

Should any Aboriginal archaeological relics or sites be uncovered during the proposed works, work is to cease immediately. The lessee must consider the requirements of the National Parks and Wildlife Act 1974, with regard to Aboriginal relics. Under Section 90 it is an offence to damage or destroy relics without prior consent of the Director–General of the Department of Environment and Conservation.

If an Aboriginal site is found in this area, the subject of this consent, the activity must cease until the consent holder has notified the Department of Environment and Conservation of the existence of the Aboriginal site. Contact details are: The Manager, Cultural Heritage Unit, Department of Environment and Conservation, Phone (02) 6883 5324 or at 58-62 Wingewarra Street, Dubbo.

- 7. Stubble shall be retained on the soil surface and shall not be burnt, except with the approval of the Commissioner or his delegate. Where such approval is granted and stubble burning is carried out with the approval as per requirements of the NSW Rural Fire Services.
- 8. The lessee shall establish windbreaks at his/her own expense as may be ordered by the Commissioner to provide adequate protection of the soil.
- 9. The lessee shall undertake any appropriate measures, at his/her own expense, ordered by the Commissioner to rehabilitate any degraded cultivated areas.
- 10. The lessee shall undertake any fuel management and/or provision of fire trail access in accordance with fire mitigation measures to the satisfaction of the NSW Rural Fire Services.
- 11. Irrigation water is not to be permanently transferred from the lease without the prior permission of the Western Lands Commissioner.
- 12. The lessee must ensure that if cotton is to be grown, only a maximum of two cotton crops can be grown on any one area in any six consecutive years. During other years the area may be fallowed or sown to pasture, fodder or grain crops.

## GOULBURN OFFICE 159 Auburn Street (PO Box 748), Goulburn NSW 2580 Phone: (02) 4828 6725 Fax: (02) 4828 6730

## APPOINTMENT OF TRUST BOARD MEMBERS

PURSUANT to section 93 of the Crown Lands Act 1989, the persons whose names are specified in Column 1 of the Schedule hereunder, are appointed for the terms of office specified thereunder, as members of the trust board for the reserve trust specified opposite thereto in Column 2, which has been established and appointed as trustee of the reserve referred to opposite thereto in Column 3 of the Schedule.

> TONY KELLY, M.L.C., Minister for Lands

## SCHEDULE

COLUMN 2

Berrima Court

House Trust.

### COLUMN 1

Kim JOHNSTON (new member).

#### COLUMN 3 Reserve No : 18000

Reserve No.: 180006. Public Purpose: Preservation of historical sites and buildings. Notified: 26 September 1986. File No.: GB91 R 29.

## Term of Office

For a term commencing the date of this notice and expiring 20 June 2007.

## GRAFTON OFFICE 76 Victoria Street (Locked Bag 10), Grafton NSW 2460 Phone: (02) 6640 2000 Fax: (02) 6640 2035

## NOTIFICATION OF CLOSING OF PUBLIC ROAD

IN pursuance of the provisions of the Roads Act 1993, the road hereunder described is closed and the land comprised therein ceases to be a public road and the rights of passage and access that previously existed in relation to the road are extinguished.

TONY KELLY, M.L.C., Minister for Lands

#### Description

#### Land District – Lismore; L.G.A. – Lismore City.

Road Closed: Lot 1, DP 1080888, at North Lismore, Parish North Lismore, County Rous.

File No.: GF03 H 74.

Note: On closing, the land within Lot 1, DP 1080888 remains vested in the State of New South Wales as Crown Land.

# REVOCATION OF RESERVATION OF CROWN LAND

PURSUANT to section 90 of the Crown Lands Act 1989, the reservation of Crown Land specified in Column 1 of the Schedule hereunder, is revoked to the extent specified opposite thereto in Column 2 of the Schedule.

> TONY KELLY, M.L.C., Minister for Lands

#### **SCHEDULE**

**COLUMN 2** 

#### COLUMN 1

Land District: Grafton. Local Government Area: Richmond Valley Council. Locality: Broadwater. Reserve No.: 56146. Public Purpose: From sale or lease generally. Notified: 11 May 1923. File No.: GF02 H 125. Part being Lot 12, DP 1074083, Parish Riley, County Richmond, an area of 563.2 square metres and comprised in torrens title folio identifier 12/1074083.

## GRIFFITH OFFICE 2nd Floor, Griffith City Plaza, 120–130 Banna Avenue (PO Box 1030), Griffith NSW 2680 Phone: (02) 6962 7522 Fax: (02) 6962 5670

## APPOINTMENT OF TRUST BOARD MEMBERS

PURSUANT to section 93 of the Crown Lands Act 1989, the persons whose names are specified in Column 1 of the Schedule hereunder, are appointed for the terms of office specified thereunder, as members of the trust board for the reserve trust specified opposite thereto in Column 2, which has been established and appointed as trustee of the reserve referred to opposite thereto in Column 3 of the Schedule.

> TONY KELLY, M.L.C., Minister for Lands

> > COLUMN 3

#### SCHEDULE

#### COLUMN 1

Peter BLORE (new member), Dean GILLIGAN (new member), Les RAVA (re-appointment).

#### COLUMN 2 Narrandera Pisciculture

Reserve Trust.

Reserve No.: 81230. Public Purpose: Pisciculture. Notified: 14 November 1958. File No.: GH89 R 34/1.

#### Term of Office

For a term commencing the date of this notice and expiring 28 April 2010.

#### NOTIFICATION OF CLOSING OF ROAD

IN pursuance of the provisions of the Roads Act 1993, the road hereunder described is closed and the land comprised therein ceases to be a public road and the rights of passage and access that previously existed in relation to the road are extinguished.

TONY KELLY, M.L.C., Minister for Lands

#### Description

Land of District – Narrandera; L.G.A. – Griffith.

Lot 10 in DP 1079941, Parish of Colaragang, County of Cooper.

File No.: GH04 H 63.

Note: On closing, title for the land comprised in Lot 10 remains vested in the Griffith City Council as Operational Land.

## HAY OFFICE 126 Lachlan Street (PO Box 182), Hay NSW 2711 Phone: (02) 6993 1306 Fax: (02) 6993 1135

## NOTIFICATION OF CLOSING OF PUBLIC ROAD

IN pursuance of the provisions of the Roads Act 1993, the road hereunder described is closed and the land comprised therein ceases to be a public road and the rights of passage and access that previously existed in relation to the road are extinguished. On road closure, title to the land comprising the former public road vests in the body specified in the Schedules hereunder.

> TONY KELLY, M.L.C., Minister for Lands

## SCHEDULE 1

Description

Land District of Deniliquin; Council of Murray.

Lot 721, DP 1077315, Parish of Mathoura, County of Cadell.

File No.: HY97 H 56.

Note: On closing, title for the land comprised in Lot 721, remains vested in the Murray Shire Council as operational land.

## SCHEDULE 2

Description

Land District of Deniliquin; Council of Wakool.

Lot 157, DP 1049554, Parish of Barham, County of Wakool.

File No.: HY01 H 16.

Note: On closing, title for the land comprised in Lot 157, remains vested in the Wakool Shire Council as operational land.

## MAITLAND OFFICE

## Cnr Newcastle Road & Banks Street (PO Box 6), East Maitland NSW 2323 Phone: (02) 4934 2280 Fax: (02) 4934 2252

#### **ROADS ACT 1993**

#### ORDER

#### Transfer of Crown Roads to a Council

IN pursuance of the provisions of section 151, Roads Act 1993, the Crown road specified in Schedule 1 is transferred to the Roads Authority specified in Schedule 2, hereunder, as from the date of publication of this notice and as from that date, the road specified in Schedule 1 cease to be a Crown road.

TONY KELLY, M.L.C., Minister for Lands

#### SCHEDULE 1

Parish – Liebeg; County – Durham; Land District – Singleton; Local Government Area – Singleton.

That part of the Crown public road 20.115 wide and variable width being Mount Royal Road, Mount Royal, commencing at the southern corner of Part Lot 68, DP 752471 (the road transfer boundary being the southerly prolongation of the eastern boundary of Part Lot 68, DP 752471), extending generally north westerly about 3 kilometres and terminating at its intersection with the boundary of Mount Royal National Park being the westerly prolongation of the northern boundary of Lot 971, DP 875386.

#### SCHEDULE 2

Roads Authority: Singleton Council. File No.: MD89 H 991.

Council's Reference: RD00116.

#### ROADS ACT 1993

#### ORDER

#### Transfer of Crown Roads to a Council

IN pursuance of the provisions of section 151, Roads Act 1993, the Crown road specified in Schedule 1 is transferred to the Roads Authority specified in Schedule 2, hereunder, as from the date of publication of this notice and as from that date, the road specified in Schedule 1 cease to be a Crown road.

TONY KELLY, M.L.C., Minister for Lands

#### SCHEDULE 1

Parish – Liebeg and Mount Royal; County – Durham; Land District – Singleton; Local Government Area – Singleton.

That part of the Crown public road 20.115 wide and variable width being Cassels Road, Mount Royal, commencing at its intersection with Mount Royal Road (generally bisecting Lot 30, DP 752471) and extending generally north westerly about 7 kilometres and terminating at its intersection with the boundary of Mount Royal National Park being the prolongation of the northern boundary of Part Lot 3, DP 752477.

## SCHEDULE 2

Roads Authority: Singleton Council.

File No.: MD89 H 991.

Council's Reference: RD00116.

#### **MOREE OFFICE** Frome Street (PO Box 388), Moree NSW 2400 Phone: (02) 6752 5055 Fax: (02) 6752 1707

COLUMN 1

the office of

Jockey Club

the office of President, Narrabri

Polocrosse Club (ex-officio member),

Christopher Henry

Catherine Carmen

Jamie Alan ROSS

(new member).

Paul Bedivere

Leslie Graham

Barry William

PERCIVAL (re-appointment),

DICKINSON (re-appointment),

REDDING (re-appointment),

FORD (re-appointment),

REDDING (new member).

RICHARDSON (re-appointment),

Robert Cecil

President, Narrabri

(ex-officio member). The person for the

time being holding

## **APPOINTMENT OF TRUST BOARD MEMBERS**

PURSUANT to section 93 of the Crown Lands Act 1989, the persons whose names are specified in Column 1 of the Schedules hereunder are appointed, for the terms of office specified thereunder, as members of the trust board for the reserve trust specified opposite thereto in Column 2, which has been established and appointed as trustee of the reserve referred to opposite thereto in Column 3 of the Schedules.

> TONY KELLY, M.L.C., Minister for Lands

## SCHEDULE 1

#### COLUMN 1 Garry John

ROBERTS

(new member),

Rae ROBERTS

(new member).

Adam John

McGOWAN

James Lance

(new member).

Terence Edward

Susan Michele

ROBERTS (new member),

SHELLY (new member), Tasman Anthony

SKINNOR (new member),

WILSON (re-appointment).

COLUMN 2 Boggabilla Racecourse and

Reserve Trust

Public Recreation

Reserve No.: 7600. Public Purpose: Public recreation and racecourse. Notified: 27 October 1888. File No .: ME81 R 60.

COLUMN 3

## SCHEDULE 2

COLUMN 2 The person for the Narrabri time being holding Racecourse Trust. COLUMN 3 Dedication No.: 560025. Public Purpose: Racecourse and

showground. Notified: 15 May 1912. File No.: ME81 R 87.

### Term of Office

For a term commencing the date of this notice and expiring 28 April 2010.

## For a term commencing the date of this notice and expiring

Term of Office

28 April 2010.

## SYDNEY METROPOLITAN OFFICE Level 12, Macquarie Tower, 10 Valentine Avenue, Parramatta 2150 (PO Box 3935, Parramatta NSW 2124) Phone: (02) 9895 7657 Fax: (02) 9895 6227

## NOTIFICATION OF CLOSING OF ROAD

IN pursuance of the provisions of the Roads Act 1993, the road hereunder specified is closed and the road ceases to be public road and the rights of passage and access that previously existed in relation to the road are extinguished.

> TONY KELLY. M.L.C., Minister for Lands

#### Descriptions

Land District – Metropolitan; L.G.A. – Mosman.

Lot 20, DP 1079508 at Balmoral, Parish Willoughby (Sheet 4), County Cumberland.

File No.: MN04 H 64.

Note: On closing, title for the land in Lot 20 remains vested in Mosman Council as operational land.

## TAMWORTH OFFICE 25-27 Fitzroy Street (PO Box 535), Tamworth NSW 2340 Phone: (02) 6764 5100 Fax: (02) 6766 3805

## DECLARATION OF LAND TO BE CROWN LAND

PURSUANT to section 138 of the Crown Lands Act 1989, the land described in the Schedule hereunder, is declared land that may be dealt with as if it were Crown Land within the meaning of that Act.

> TONY KELLY, M.L.C., Minister for Lands

#### SCHEDULE

Land held in the name of Her Most Gracious Majesty Queen Elizabeth II (Minister for Police).

Land District: Tamworth.

Local Government Area: Liverpool Plains Shire Council.

Parish: Grenfell.

Town: Werris Creek.

County: Buckland.

Locality: Werris Creek.

Area: 996.5 square metres being Lot 1 in DP 581435 (Vol. 13348, Fol. 174 is current C.T.).

File No.: TH04 H 279.

## WAGGA WAGGA OFFICE Corner Johnston and Tarcutta Streets (PO Box 60), Wagga Wagga NSW 2650 Phone: (02) 6937 2700 Fax: (02) 6921 1851

# REVOCATION OF RESERVATION OF CROWN LAND

PURSUANT to section 90 of the Crown Lands Act 1989, the reservation of Crown Land specified in Column 1 of the Schedule hereunder, is revoked to the extent specified opposite thereto in Column 2 of the Schedule.

> TONY KELLY, M.L.C., Minister for Lands

#### SCHEDULE

#### COLUMN 1

## COLUMN 2

Land District: Wagga Wagga. Local Government Area: Wagga Wagga City Council. Locality: South Wagga Wagga. Reserve No.: 97906. Public Purpose: Public buildings. Notified: 6 September 1985. File No.: WA82 H 717. The whole being Lot 10, section 32, DP No. 759031, Parish South Wagga Wagga, County Wynyard, of an area of 809.4 square metres.

## **Department of Primary Industries**

## **NSW Fisheries**

## **FISHERIES MANAGEMENT ACT 1994**

Section 11 Notification - Fishing Closure

Freshwater Fishing – Murray Crayfish

I, RICHARD SHELDRAKE amend the notification, which prohibits the taking of Murray Crayfish (*Euastacus armatus*) by all methods from the waters described in Column 1 of the Schedule published in the *New South Wales Government Gazette* No. 246, dated 6 December 2002.

This notification is amended by deleting the title "Schedule" and adding the title "Schedule 1" and adding "Schedule 2, Blowering Dam".

Schedule 2 prohibition is effective for the 2005 fishing season from May to August inclusive and is effective from the date of publication of this notification, unless sooner varied or revoked by notification of the Deputy Director-General, Agriculture and Fisheries.

Note: The word 'Regulation', where appearing in this notification, refers to the Fisheries Management Act (General) Regulation.

R. F. SHELDRAKE, Deputy Director-General, Agriculture and Fisheries, Department of Primary Industries

## SCHEDULE 1

Column 1 Waters	Column 2 Period
All waters, except those specified below.	1 September to 30 April inclusive.
All notified trout waters as described in the "General Trout Closure" notification published in <i>Government Gazette</i> No. 146 on 28 September 2001, or as described in any subsequent notification amending that notification.	All year.

## SCHEDULE 2

### Blowering Dam

Column 1	Column 2
Waters	Period
The whole of the waters of Blowering Dam from upstream of the face of the dam to the confluence of running waters.	1 May to 31 August 2005 (inclusive).

## **Mineral Resources**

## **COAL MINES REGULATION ACT 1982**

Revocation of Approval

Revoked Approval No.: MCDA Ex d 2373. File No.: C91/0046. Date: 20 April 2005.

IT is hereby notified that the Chief Inspector of Coal Mines, pursuant to the provisions of Clause 70 of the Coal Mines (General) Regulation 1999, has REVOKED the approval number quoted herein. This means that the repair method to which that approval number applied is no longer deem to be an approved method of repair for new applications of the compound to flamepaths of flameproof apparatus used in the hazardous zones of underground coal mines in New South Wales.

*Description:* Repair method Type 1 with Belzona Super Metal.

This approval was issued to:

Name:	Joy Manufacturing Co Pty Ltd.
Address:	Vale Road, Moss Vale NSW 2577.

J. F. WAUDBY, Senior Inspector of Electrical Engineering for Chief Inspector of Coal Mines

Document No. Rev050418.	Page 1 of 2.
Prepared by: P. de Gruchy.	

## **Roads and Traffic Authority**

## ROADS ACT 1993

Notice Under Clause 17 of the Roads Transport (Mass, Loading and Access) Regulation 1996

AUBURN COUNCIL, in pursuance of Division 2 of Part 3 of the Road Transport (Mass, Loading, Access) Regulation 1996, by this Notice, specify the routes and areas on or in which B-Doubles may be used subject to any requirements or conditions set out in the Schedule.

PAUL DONOVAN, Manager, Engineering and Infrastructure, Auburn Council (by delegation from the Minister for Roads) 7 April 2005

## SCHEDULE

## 1. Citation

This Notice may be cited as the Auburn Council B-Double Notice No. 1/2005.

## 2. Commencement

This Notice takes effect from the date of gazettal.

## 3. Effect

This Notice remains in force until 1 July 2007, unless it is amended or repealed earlier.

## 4. Application

4.1 This Notice applies to B-Doubles which comply with Schedule 1 of the Road Transport (Mass, Loading and Access) Regulation 1996 and Schedule 4 of the Road Transport (Vehicle Registration) Regulation 1998.

## 5. Routes

B-Double routes within the Auburn Council area.

Type Road		Starting point	Finishing point	
25	Uhrig Road	Carter Street	Edwin Flack Avenue	

Notice Under Clause 17 of the Road Transport (Mass, Loading and Access) Regulation 1996

NEWCASTLE CITY COUNCIL, in pursuance of Division 2 of Part 3 of the Road Transport (Mass, Loading and Access) Regulation 1996, by this Notice, specify the routes and areas on or in which B-Doubles may be used subject to any requirements or conditions set out in the Schedule.

JANET DORE, General Manager, Newcastle City Council (by delegation from the Minister for Roads)

## SCHEDULE

### 1. Citation

This Notice may be cited as the Newcastle City Council B-Doubles Notice No. 1/2005.

## 2. Commencement

This Notice takes effect on the date of gazettal.

## 3. Effect

This Notice remains in force until 1 January 2010, unless it is amended or repealed earlier.

## 4. Application

4.1 This Notice applies to B-Doubles which comply with Schedule 1 to the Road Transport (Mass, Loading and Access) Regulation 1996 and Schedule 4 to the Road Transport (Vehicle Registration) Regulation 1998.

## 5. Routes

B-Double routes within the Newcastle City Council.

Туре	Road No. Road Name		Road Name Starting point		Conditions	
25	000	Sparke Street, Hexham	Pacific Highway	Entire length	Left turn only, Sparke Street onto Pacific Highway	

Notice Under Clause 17 of the Roads Transport (Mass, Loading and Access) Regulation 1996

HURSTVILLE CITY COUNCIL, in pursuance of Division 2 of Part 3 of the Road Transport (Mass, Loading, Access) Regulation 1996, by this Notice, specify the routes and areas on or in which B-Doubles may be used subject to any requirements or conditions set out in the Schedule.

VICTOR LAMPE, Director, Service Delivery, Hurstville City Council (by delegation from the Minister for Roads) 25 February2005

## SCHEDULE

## 1. Citation

This Notice may be cited as the Hurstville City Council B-Double Notice No. 1/2005.

## 2. Commencement

This Notice takes effect from the date of gazettal.

## 3. Effect

This Notice remains in force until 1 July 2007, unless it is amended or repealed earlier.

## 4. Application

4.1 This Notice applies to B-Doubles which comply with Schedule 1 of the Road Transport (Mass, Loading and Access) Regulation 1996 and Schedule 4 of the Road Transport (Vehicle Registration) Regulation 1998.

## 5. Routes

25 metre B-Double route within the Hurstville City Council.

Road	Starting point	Finishing point	
Kingsgrove Road	M5East	Commercial Road	
Commercial Road	Kingsgrove Road	Vanessa Street	
Vanessa Street	Commercial Road	The Crescent	
The Crescent, Beverly Hills	Vanessa Street	Exit via Kingsgrove Road	

Notice Under Clause 17 of the Road Transport (Mass, Loading and Access) Regulation 1996

LEETON SHIRE COUNCIL, in pursuance of Division 2 of Part 3 of the Road Transport (Mass, Loading and Access) Regulation 1996, by this Notice, specify the roads and road related areas on or in which B-Doubles may be used subject to any requirements or conditions set out in the Schedule.

R. C. PLUIS, General Manager, Leeton Shire Council (by delegation from the Minister for Roads)

## SCHEDULE

### 1. Citation

This Notice may be cited as the Leeton Shire Council B-Doubles Notice No. 01/2005.

## 2. Commencement

This Notice takes effect from the date of Gazettal.

#### 3. Effect

This Notice remains in force until April 2010, unless it is amended or repealed earlier.

## 4. Application

This Notice applies to B-Doubles which comply with Schedule 1 to the Road Transport (Mass, Loading and Access) Regulation 1996 and Schedule 4 to the Road Transport (Vehicle Registration) Regulation 1998.

## 5. Routes

B-Double Routes within the Leeton Shire Council.

Туре	Road No.	Road Name	Starting Point	Finishing Point	Conditions
25	000	Cudgel Street	Irrigation Way MR80	AJ Bush Abattoir, West of Back Yanco Road	B-Doubles not permitted along Cudgel Street (past Yanco School) between the hours of 8:00am and 9:30am and 2:30pm and 4:00pm.

Notice Under Clause 17 of the Road Transport (Mass, Loading and Access) Regulation 1996

NARRABRI SHIRE COUNCIL, in pursuance of Division 2 of Part 3 of the Road Transport (Mass, Loading and Access) Regulation 1996, by this Notice, specify the routes and areas on or in which B-Doubles may be used subject to any requirements or conditions set out in the Schedule.

IAN McCALLUM, General Manager, Narrabri Shire Council (by delegation from the Minister for Roads)

## SCHEDULE

## 1. Citation

This Notice may be cited as the Narrabri Shire Council B-Doubles Notice No. 1/2005.

## 2. Commencement

This Notice takes effect on the date of Gazettal.

## 3. Effect

This Notice remains in force until 30 June 2008, unless it is amended or repealed earlier.

## 4. Application

4.1 This Notice applies to B-Doubles that comply with Schedule 1 to the Road Transport (Mass, Loading and Access) Regulation 1996 and Schedule 4 to the Road Transport (Vehicle Registration) Regulation 1998.

## 5. Routes

B-Double routes within the Narrabri Shire Council.

Туре	Road No.	Road Name	Starting point	Finishing point	Conditions
25	000	Boston Street, Boggabri	Wee Waa Street	Walton Street	
25	000	Walton Street, Boggabri	Boston Street West	Grantham Street West	
25	MR7709	Grantham Street West, Boggabri	Walton Street	Blairmore Road	
25	SR20	Blairmore Road	Grain Valley Road	Boggabri Cotton Gin	

Notice Under Part 3 of the Road Transport (Mass, Loading and Access) Regulation 1996

I, PAUL FORWARD, Chief Executive of the Roads and Traffic Authority, in pursuance to the Road Transport (Mass, Loading and Access) Regulation 1996, make the Notice set forth hereunder.

PAUL FORWARD, Chief Executive, Roads and Traffic Authority

## AMENDMENTS

The 4.6 Metre High Vehicle Route Notice 2004, published in *Government Gazette* No. 197 of 19 December 2003, at pages 11490 – 11519, is amended:

Omit the section:

## 5.4 Hay bales

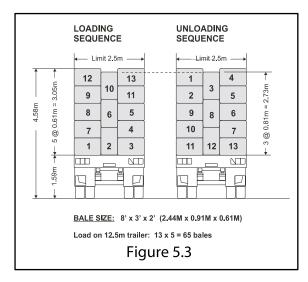
and all information included, and replace with:

### 5.4 Hay bales

A vehicle, or vehicle combination that exceeds 4.3 metres in height, but does not exceed 4.6 metres in height that is transporting Hay bales must comply with the load restraint requirements listed in either section 5.4.1 or 5.4.2.

## 5.4.1 Conventional Hay Bale Load Restraint

- (a) For hay bales 1.5 metres (or more) long, each group of bales laid transversely must be secured to the vehicle structure by webbing and webbing winches;
- (b) For hay bales less than 1.5 metres long laid transversely, at least every second group of bales and both end bale groups must be secured by webbing and webbing winches, and a cap tarpaulin must cover and secure the top of the entire load;
- (c) Gates must be provided at each end of the load and held upright by diagonal chains, or equivalent means, attached to the tie rails. (Ropes will not provide sufficient restraint for this purpose)
- (d) Angle or edge protectors must be placed between the webbing straps and the bales.
- Note: For hay bales 1.5 metres (or more) long, the following loading and unloading pattern and sequence should be followed to prevent accidents when loading and unloading the vehicle.



## 5.4.2 Certified Load Restraint System

A certified load restraint system compliant with the performance standards outlined in Section F of the Load Restraint Guide: Guidelines and performance standards for the safe carriage of loads on road vehicles, Second Edition and certified in accordance with Section I of the Load Restraint Guide: Guidelines and performance standards for the safe carriage of loads on road vehicles, Second Edition.

A copy of the certification, including all relevant reports and diagrams must be carried in the vehicle at all times when operated at a height exceeding 4.3 metres and must be presented to an authorised officer when requested.

## LAND ACQUISITION (JUST TERMS COMPENSATION) ACT 1991

Notice of Compulsory Acquisition of Land at Ourimbah in the Wyong Shire Council area

THE Roads and Traffic Authority of New South Wales by its delegate declares, with the approval of Her Excellency the Governor, that the land described in the Schedule below is acquired by compulsory process under the provisions of the Land Acquisition (Just Terms Compensation) Act 1991 for the purposes of the Roads Act 1993.

> T D Craig Manager, Compulsory Acquisition & Road Dedication Roads and Traffic Authority of New South Wales

#### SCHEDULE

ALL that piece or parcel of land situated in the Wyong Shire Council area, Parish of Ourimbah and County of Northumberland, shown as Lot 2 Deposited Plan 865923, being the whole of the land in Certificate of Title 2/865923.

The land is said to be in the possession of Arthur Geoffrey Thomas and Barbara Faye Thomas (registered proprietors), Citibank Pty Limited (mortgagee) and Roger McLoughlin and Annette McLoughlin (reputed tenants).

(RTA Papers: FPP 4M5448; RO 10/505.1812)

#### ROADS ACT 1993

## LAND ACQUISITION (JUST TERMS COMPENSATION) ACT 1991

Notice of Compulsory Acquisition of Land at Granville in the Holroyd City Council area

THE Roads and Traffic Authority of New South Wales by its delegate declares, with the approval of Her Excellency the Governor, that the land described in the Schedule below is acquired by compulsory process under the provisions of the Land Acquisition (Just Terms Compensation) Act 1991 for the purposes of the Roads Act 1993.

> T D Craig Manager, Compulsory Acquisition & Road Dedication Roads and Traffic Authority of New South Wales

## SCHEDULE

ALL that piece or parcel of land situated in the Holroyd City Council area, Parish of St John and County of Cumberland, shown as Lot 103 Deposited Plan 1077494, being part of land in Certificate of Title 10/865434, excluding from the compulsory acquisition of Lot 103 any existing easements.

The land is said to be in the possession of Rail Corporation New South Wales.

(RTA Papers FPP 5M193; RO F4/205.12076)

## 1583

## ROADS ACT 1993

# Notice of Dedication of Land as Public Road at Carlingford in the Baulkham Hills Shire Council area

THE Roads and Traffic Authority of New South Wales, by its delegate, dedicates the land described in the schedule below as public road under section 10 of the Roads Act 1993.

> T D Craig Manager, Compulsory Acquisition & Road Dedication Roads and Traffic Authority of New South Wales

#### SCHEDULE

ALL those pieces or parcels of land situated in the Baulkham Hills Shire Council area, Parish of Field of Mars and County of Cumberland, shown as:

Lot 15 Deposited Plan 537834; and

Lots 19 to 29 inclusive Deposited Plan 230389.

(RTA Papers: FPP 5M914; RO 31.1226)

# **Other Notices**

## APPRENTICESHIP AND TRAINEESHIP TRAINING ACT 2001

Notice of Making of a Vocational Training Order

NOTICE is given that the Commissioner for Vocational Training, in pursuance of section 6 of the Apprenticeship and Traineeship Act 2001, has made the following Vocational Training Order in relation to the recognised traineeship vocation of Caravan Operations.

## Citation

The Order is cited as the Caravan Operations Order.

## Order

A summary of the Order is given below.

- (a) Term of Training
  - (i) Full-time

Training shall be given for a nominal term of:

Qualification	Nominal Term
Certificate II	12 months
Certificate III (trainee holds Certificate III in same qualification or has attained the competencies through prior learning or industry experience)	12 months
Certificate III (direct entry)	24 months
Certificate III (trainee holds Certificate II in same qualification or has attained the competencies through prior learning or industry experience)	12 months
Certificate IV (direct entry)	36 months
Certificate IV (trainee holds Certificate III in same qualification or has attained the competencies through prior learning or industry experience)	12 months

or until achievement of the relevant competencies to this Vocational Training Order is demonstrated.

## (ii) Part-time

The nominal term for a part time traineeship is determined by the average weekly hours worked in the traineeship (including structured training) and the nominal full-time term for that traineeship.

The table below identifies the allowable hours which may be undertaken and the nominal terms for part-time traineeships.

Full-time Traineeship Term	6 mths	12 mths	18 mths	24 mths	30 mths	36 mths	48 mths		
Weekly Hours		Nominal Term Required (Months)							
15	15	30	45	Not	Allowa	ıble			
16	15	29	44						
17	14	28	42						
18	14	27	41						
19	13	26	39						
20	13	25	38						
21	12	24	36	48					
22	12	23	35	46					
23	11	22	33	44	55				
24	11	21	32	42	53				
25	10	20	30	40	50	60			
26	10	19	29	38	48	57			
27	9	18	27	36	45	54	72		
28	9	17	26	34	43	51	68		
29	8	16	24	32	40	48	64		
30	8	15	23	30	38	45	60		
31		ot	22	28	35	42	56		
32	Allowable		20	26	33	39	52		

(b) Competency Outcomes

Trainees will be trained in and achieve competence in the units of competence specified in the Caravan Training Package.

(c) Courses of Study to be undertaken

Trainees will undertake the following courses of study:

## **Recreational Vehicle Manufacturing**

- Certificate II in Recreational Vehicle Manufacturing THC20104
- Certificate III in Recreational Vehicle Manufacturing THC30104
- Certificate IV in Recreational Vehicle Manufacturing THC40104

## **Recreational Vehicle Servicing**

- Certificate II in Recreational Vehicle Servicing THC20204
- Certificate III in Recreational Vehicle Servicing THC30204
- Certificate IV in Recreational Vehicle Servicing THC40204

## **Recreational Vehicle and Accessories Retailing**

Certificate II in Recreational Vehicle and Accessories Retailing THC20304 Certificate III Recreational Vehicle and Accessories Retailing THC30304

Certificate IV in Recreational Vehicle and Accessories Retailing THC40304

## **Caravan Parks**

- Certificate II in Caravan Park Operations THC20404
- Certificate III in Caravan Park Operations THC30404
- Certificate IV in Caravan Park Operations THC40404

## Availability for Inspection

A copy of the Vocational Training Order may be inspected at any State Training Centre of the Department of Education and Training or on the Internet at http://apprenticeship.det. nsw.edu.au.

### CO-OPERATIVE HOUSING AND STARR-BOWKETT SOCIETIES ACT 1998

Transfer of Engagements and Dissolution

Greater Macarthur Co-operative Housing Society

PURSUANT to the transfer of engagements of the abovementioned society to South Western Co-operative Housing Society on 26 April 2005, the society has been dissolved in accordance with section 161 of the Co-operative Housing and Starr-Bowkett Societies Act 1998, effective from the date of transfer.

Dated this 26th day of April 2005.

Robyne Lunney, Delegate of the Registrar of Co-operative Housing Societies

## **FIRE BRIGADES ACT 1989**

## Order Under Section 5(2)

I, Professor MARIE BASHIR, A.C., Governor of the State of New South Wales, with the advice of the Executive Council and in pursuance of section 5(2) of the Fire Brigades Act 1989, do, by this my Order, vary the Orders published in Government Gazette No. 37 of 4 March 1983 (Bangalow, Barraba, Bingara, Bundanoon, Moss Vale and Werris Creek), No. 115 of 9 September 1994 (Ballina), No. 64 of 3 April 1998 (Bathurst), No. 154 of 26 September 2003 (Boggabri), No. 110 of 8 September 1995 (Bowral), No. 95 of 3 June 1988 (Cessnock), No. 161 of 7 December 1990 (Grafton), No. 180 of 23 November 2001 (Lower Hunter and Raymond Terrace), No. 12 of 17 January 1986 (Maclean), No. 143 of 18 October 1985 (Maitland and Mittagong), No. 40 of 15 February 1985 (Manilla and Murwillumbah), No. 12 of 17 January 1986 (Morisset), No. 35 of 9 March 1990 (Narrabri), No. 124 of 12 November 1993 (Sydney in Sutherland Shire), No. 137 of 13 October 2000 (Tamworth), No. 119 of 22 July 1988 (Warragamba) and No. 52 of 28 March 1991 (Yamba), and reconstitute the Fire Districts in the following Schedule and declare that the provisions of the Fire Brigades Act shall apply to the area described in the Schedule.

Signed at Sydney, this 20th day of April 2005.

By Her Excellency's Command,

TONY KELLY, M.L.C., Minister for Emergency Services

## SCHEDULE

In this Schedule, a reference to a local government area is a reference to that area with boundaries as at the date of publication of the Order in the *Government Gazette*.

## **Ballina Fire District**

Comprising the existing Fire District in Ballina Shire Council, with additions and an excision as delineated on Map No. 211/05/1 kept in the office of the NSW Fire Brigades.

### **Bangalow Fire District**

Comprising the existing Fire District in Byron Shire, with additions as delineated on Map No. 213/05/1 kept in the office of the NSW Fire Brigades.

## **Barraba Fire District**

Comprising the existing Fire District in Tamworth Regional Council, on Map No. 215/05/1 kept in the office of the NSW Fire Brigades.

## **Bathurst Fire District**

Comprising the existing Fire District in Bathurst Regional Council, with additions and excisions as delineated on Map No. 216/05/1 kept in the office of the NSW Fire Brigades.

## **Bingara Fire District**

Comprising the existing Fire District in Gwydir Shire, with additions as delineated on Map No. 225/05/1 kept in the office of the NSW Fire Brigades.

## **Boggabri Fire District**

Comprising the existing Fire District in Narrabri Shire, with additions as delineated on Map No. 229/05/1 kept in the office of the NSW Fire Brigades.

## **Bowral Fire District**

Comprising the existing Fire District in Wingecarribee Shire, with additions as delineated on Map No. 234/05/1 kept in the office of the NSW Fire Brigades.

### **Bundanoon Fire District**

Comprising the existing Fire District in Wingecarribee Shire, with additions as delineated on Map No. 242/05/1 kept in the office of the NSW Fire Brigades.

### **Cessnock Fire District**

Comprising the existing Fire District in Cessnock City, with additions and deletions as delineated on Map No. 254/05/1 kept in the office of the NSW Fire Brigades.

### **Grafton Fire District**

Comprising the existing Fire District in Clarence Valley Council area, with additions as delineated on Map No. 306/05/1 kept in the office of the NSW Fire Brigades.

### **Lower Hunter Fire District**

Comprising the existing Fire District in Newcastle City and the Shire of Port Stephens, and excluding those parts of the existing Fire District which are located inside Maitland City, leaving the Lower Hunter Fire District, as delineated on Map No. 454/05/1 kept in the office of the NSW Fire Brigades.

Note: The areas of the lower Hunter Fire District which lay inside the Maitland City Council area are being added to Maitland Fire District, below.

## **Maclean Fire District**

Comprising the existing Fire District in Clarence Valley Council area, with additions and an excision as delineated on Map No. 372/05/1 kept in the office of the NSW Fire Brigades.

## **Maitland Fire District**

Comprising the existing Fire District in Maitland City, with additions (including areas formerly included in the Lower Hunter Fire District) and excisions as delineated on Map No. 373/05/1 kept in the office of the NSW Fire Brigades.

## **Manilla Fire District**

Comprising the existing Fire District in Tamworth Regional Council, with additions as delineated on Map No. 375/05/1 kept in the office of the NSW Fire Brigades.

## **Mittagong Fire District**

Comprising the existing Fire District in Wingecarribee Shire, with additions and excisions as delineated on Map No. 378/05/1 kept in the office of the NSW Fire Brigades.

## **Morisset Fire District**

Comprising the existing Fire District in the City of Lake Macquarie, with additions and excisions as delineated on Map No. 383/05/1 kept in the office of the NSW Fire Brigades.

## **Moss Vale Fire District**

Comprising the existing Fire District in Wingecarribee Shire, with additions and an excision as delineated on Map No. 385/05/1 kept in the office of the NSW Fire Brigades.

## **Murwillumbah Fire District**

Comprising the existing Fire District in Tweed Shire, with additions as delineated on Map No. 391/05/1 kept in the office of the NSW Fire Brigades.

### Narrabri Fire District

Comprising the existing Fire District in Narrabri Shire, with additions and excisions as delineated on Map No. 399/05/1 kept in the office of the NSW Fire Brigades.

## **Raymond Terrace Fire District**

Comprising the existing Fire District in Maitland City, with an excision as delineated on Map No. 223/05/1 kept in the office of the NSW Fire Brigades.

### Sydney Fire District in Sutherland Shire

Comprising the existing Fire District in Sutherland Shire, with additions and excisions as delineated on Map No. 046/05/1 kept in the office of the NSW Fire Brigades.

### **Tamworth Fire District**

Comprising the existing Fire District in Tamworth Regional Council, with additions and excisions as delineated on Map No. 452/05/1 kept in the office of the NSW Fire Brigades.

### Warragamba Fire District

Comprising the existing Fire District in Wollondilly Shire, with an addition as delineated on Map No. 489/05/1 kept in the office of the NSW Fire Brigades.

## Werris Creek Fire District

Comprising the existing Fire District in Liverpool Plains Shire, with additions and excisions as delineated on Map No. 496/05/1 kept in the office of the NSW Fire Brigades.

### Yamba Fire District

Comprising the existing Fire District in Clarence Valley Council area, with additions as delineated on Map No. 510/05/1 kept in the office of the NSW Fire Brigades.

## NATIONAL PARKS AND WILDLIFE ACT 1974

Gibraltar Range Group of Parks Plan of Management

A plan of management for Barool, Capoompeta, Gibraltar Range, Nymboida and Washpool National Parks and Nymboida and Washpool State Conservation Areas was adopted by the Minister for the Environment on 8 February 2005.

Copies of the plan may be obtained from the NPWS office at 87 Faulkner Street, Armidale NSW 2350 (tel.: 6776 0000). The cost of the plan is \$8.50 each.

The plan is also available on the NPWS web site: www. nationalparks.nsw.gov.au.

### NATIONAL PARKS AND WILDLIFE ACT 1974

Notice of Reservation of State Conservation Area

I, Professor MARIE BASHIR, A.C., Governor of the State of New South Wales, with the advice of the Executive Council, reserve the land described in the Schedule below, as part of Banyabba State Conservation Area, under the provisions of section 30A(1) of the National Parks and Wildlife Act 1974.

Signed and sealed at Sydney this 13th day of April 2005.

MARIE BASHIR, Governor

By Her Excellency's Command,

BOB DEBUS, M.P., Minister for the Environment

### GOD SAVE THE QUEEN!

## SCHEDULE

Land District – Grafton; L.G.A. – Copmanhurst.

County Clarence, Parish Stuart, 495.74 hectares, being Lot 59, DP 751387, exclusive of public road.

NPWS F/4097.

## NATIONAL PARKS AND WILDLIFE ACT 1974

Notice of Reservation of National Park

I, Professor MARIE BASHIR, A.C., Governor of the State of New South Wales, with the advice of the Executive Council, reserve the land described in the Schedule below, as part of Biriwal Bulga National Park, under the provisions of section 30A(1) of the National Parks and Wildlife Act 1974.

Signed and sealed at Sydney this 13th day of April 2005.

MARIE BASHIR, Governor

By Her Excellency's Command,

BOB DEBUS, M.P., Minister for the Environment

GOD SAVE THE QUEEN!

## SCHEDULE

Land District – Port Macquarie; L.G.A. – Greater Taree. County Macquarie, Parish Myall, 409.1 hectares, being Lot 96, DP 754439 exclusive of public road.

NPWS 03/01216.

## NATIONAL PARKS AND WILDLIFE ACT 1974

Notice of Reservation of National Park

I, Professor MARIE BASHIR, A.C., Governor of the State of New South Wales, with the advice of the Executive Council, reserve the land described in the Schedule below, as part of Crowdy Bay National Park, under the provisions of section 30A(1) of the National Parks and Wildlife Act 1974.

Signed and sealed at Sydney this 13th day of April 2005.

MARIE BASHIR,

Governor

By Her Excellency's Command,

BOB DEBUS, M.P., Minister for the Environment

#### GOD SAVE THE QUEEN!

#### SCHEDULE

*Land District – Taree; L.G.A. – Taree.* 

County Macquarie, Parish Harrington, about 278 hectares, being Lots 269, 270, 277, 278, 294 and 337, DP 754415, Crown public roads separating Lots 269, 270, 277, 278 and 337, DP 754415 from Crowdy Bay National Park, inclusive of Crown public road within Lot 277, DP 754415.

NPWS F/1288.

## NATIONAL PARKS AND WILDLIFE ACT 1974

Notice of Reservation of National Park

I, Professor MARIE BASHIR, A.C., Governor of the State of New South Wales, with the advice of the Executive Council, reserve the land described in the Schedule below, as part of Guy Fawkes River National Park, under the provisions of section 30A(1) of the National Parks and Wildlife Act 1974.

Signed and sealed at Sydney this 13th day of April 2005.

MARIE BASHIR, Governor

By Her Excellency's Command,

BOB DEBUS, M.P., Minister for the Environment

#### GOD SAVE THE QUEEN!

### SCHEDULE

## Land District – Armidale; L.G.A. – Clarence Valley.

County Clarke, Parish Marengo, about 4850 hectares, being Lot 7, DP 751463; Lot 11, DP 822720 and Lot 91, DP 1054139; inclusive of Crown public road within the aforesaid lots and the bed of Pantons Creek within Lot 7, DP 751463 and Lot 91, DP 1054139.

NPWS 01/00432 and 02/03495.

Land District – Glen Innes; L.G.A. – Severn.

County Gresham, Parishes Newton Boyd and Sara, 589.8 hectares, being Lot 61, DP 753529 and Lot 102, DP 1047992; exclusive of Crown public road within Lot 102, DP 1047992.

NPWS 02/03494 and 04/02485.

## NATIONAL PARKS AND WILDLIFE ACT 1974

Notice of Reservation of National Park

I, Professor MARIE BASHIR, A.C., Governor of the State of New South Wales, with the advice of the Executive Council, reserve the land described in the Schedule below, as part of Guy Fawkes River National Park, under the provisions of section 30A(1) of the National Parks and Wildlife Act 1974.

Signed and sealed at Sydney this 13th day of April 2005

MARIE BASHIR, Governor

By Her Excellency's Command,

BOB DEBUS, M.P., Minister for the Environment

## GOD SAVE THE QUEEN!

#### **SCHEDULE**

Land District – Grafton; L.G.A. – Pristine Waters.

County Gresham, Parish Marengo, about 1,504 hectares, being the whole of the area vested in the Minister administering the National Parks and Wildlife Act 1974, by the National Park Estate (Reservations) Act 2003 No 24 and described in Clause 1 of Part 1 of Schedule 3 to that Act, as amended by notice published in *Government Gazette*, 30 December 2003, also being within the land shown by dark pink tint on the map catalogued MISC R 00244 (5th edition) held in the Department of Environment and Conservation and labelled V001 and V002 on the face of that map.

NPWS/03/06518.

## NATIONAL PARKS AND WILDLIFE ACT 1974

Notice of Reservation of Nature Reserve

I, Professor MARIE BASHIR, A.C., Governor of the State of New South Wales, with the advice of the Executive Council, reserve the land described in the Schedule below, as part of Mother Of Ducks Lagoon Nature Reserve, under the provisions of section 30A(1) of the National Parks and Wildlife Act 1974.

Signed and sealed at Sydney this 13th day of April 2005.

MARIE BASHIR, Governor

By Her Excellency's Command,

BOB DEBUS, M.P., Minister for the Environment

GOD SAVE THE QUEEN!

## SCHEDULE

Land District – Armidale; L.G.A. – Guyra. County Hardinge, Parish Elderbury, 83.629 hectares, being Lot 350, DP 39608 and Lot 22, DP 1050356. NPWS 02/03294 and 02/ 03322.

## NATIONAL PARKS AND WILDLIFE ACT 1974

Notice of Reservation of National Park

I, Professor MARIE BASHIR, A.C., Governor of the State of New South Wales, with the advice of the Executive Council, reserve the land described in the Schedule below, as part of Mungo National Park, under the provisions of section 30A(1) of the National Parks and Wildlife Act 1974.

Signed and sealed at Sydney this 13th day of April 2005.

MARIE BASHIR, Governor

By Her Excellency's Command,

BOB DEBUS, M.P., Minister for the Environment

## GOD SAVE THE QUEEN!

## SCHEDULE

Western Division Administrative District; L.G.A. – Wentworth.

County Perry, about 22,330 hectares, being Lot 1146, DP 762483; exclusive of Travelling Stock Reserve No. 24868, notified 10 October 1896, Travelling Stock and Camping Reserve No. 69841 (Lot 1040, DP 765280), notified 7 February 1941, Pooncarie Loop Road (60 metres wide) and Pooncarie to Pan Ban Road (60 metres wide) within aforesaid Lot 1146.

NPWS F/3582.

## NATIONAL PARKS AND WILDLIFE ACT 1974

Notice of Reservation of National Park

I, Professor MARIE BASHIR, A.C., Governor of the State of New South Wales, with the advice of the Executive Council, reserve the land described in the Schedule below, as part of Oxley Wild Rivers National Park, under the provisions of section 30A(1) of the National Parks and Wildlife Act 1974.

Signed and sealed at Sydney this 13th day of April 2005.

MARIE BASHIR, Governor

By Her Excellency's Command,

BOB DEBUS, M.P., Minister for the Environment

#### GOD SAVE THE QUEEN!

### SCHEDULE

Land District – Walcha; L.G.A. – Walcha.

County Vernon, Parishes Fitzroy, Junction, Kangaroo Flat, Mooraback, Styx and Trinidad, about 14,120 hectares, being Lot 6, DP 756478; Lots 5 and 10, DP 756498; Lot 27, DP 756485; Lot 2, DP 1061573; Lots 3 and 9, DP 756484; Lots 1, 2 and 4, DP 756490, that part if the bed of Apsley River separating Lots 5 and 10, DP 756490; Lot 2, DP 756490 and Lot 9, DP 756484 from Oxley Wild Rivers National Park, that part of the bed of Yarrowitch River separating Lot 2, DP 1061573 from Oxley Wild Rivers National Park and Crown public roads separating Lot 9 from Lot 3, DP 756484 and Lot 3, DP 756484 from Oxley Wild Rivers National Park; inclusive of Crown public roads within the aforementioned lots and the beds of Yarrowitch River, Green Gully Creek and Cedar Creek within the aforementioned lots.

NPWS F/3186, F/3996 and 02/08731.

#### NATIONAL PARKS AND WILDLIFE ACT 1974

Notice of Reservation of National Park

I, Professor MARIE BASHIR, A.C., Governor of the State of New South Wales, with the advice of the Executive Council, reserve the land described in the Schedule below, as part of Oxley Wild Rivers National Park, under the provisions of section 30A(1) of the National Parks and Wildlife Act 1974.

Signed and sealed at Sydney this 13th day of April 2005.

MARIE BASHIR, Governor

By Her Excellency's Command,

BOB DEBUS, M.P., Minister for the Environment

GOD SAVE THE QUEEN!

#### SCHEDULE

Land District – Armidale; L.G.A. – Armidale-Dumaresq.

County Sandon, Parish Merrigalah, about 1,268 hectares, being Lot 4, DP 755833 (Portion 4), that part of the bed of Macleay River within Lot 4 aforesaid and that part of the bed of Salisbury Waters separating Lot 4 aforesaid from Lot 22, DP 755813 (Portion 22 Cooney); inclusive of Crown public roads within Lot 4 aforesaid.

NPWS/P/8919.

## NATIONAL PARKS AND WILDLIFE ACT 1974

Notice of Reservation of National Park

I, Professor MARIE BASHIR, A.C., Governor of the State of New South Wales, with the advice of the Executive Council, reserve the land described in the Schedule below, as part of Yuraygir National Park, under the provisions of section 30A(1) of the National Parks and Wildlife Act 1974.

Signed and sealed at Sydney this 13th day of April 2005.

MARIE BASHIR, Governor

By Her Excellency's Command,

BOB DEBUS, M.P., Minister for the Environment

GOD SAVE THE QUEEN!

## **NEW SOUTH WALES GOVERNMENT GAZETTE No. 50**

## SCHEDULE

Land District – Grafton; L.G.A. – Clarence Valley.

- 1. County Clarence, Parish Candole, about 1,447 hectares being Lots 6 and 8, DP 751359 and the bed of Candole Creek above the tidal limit; inclusive of Crown public roads within Lots 6 and 8 aforesaid. NPWS/A/6803, A/6813.
- County Clarence, Parishes Candole and Scope, about 1,133 hectares, being Lots 3 and 13, DP 751384; Lot 3, DP 751359, Crown public road and the bed of Scope Watercourse (Creek) separating Lot 3, DP 751359 and Lot 3, DP 751384 from Yuraygir National Park, Crown public road separating Lot 13, DP 751384 from Lots 4, 5 and 3, DP 751359 and Lot 3, DP 751384; inclusive of Crown public roads within Lot 13 aforesaid. NPWS/03/09423.
- 3. County Clarence, Parish Scope, about 980 hectares, being Lot 14, DP 751384 and that part of the bed of Bookram Creek separating Lot 14 aforesaid from Lot 9, DP 751384; inclusive of Crown public roads; exclusive of Council public road, a strip 20 metres wide embracing the formation of Minnie Water Road and that part of Lot 14 aforesaid south east of the formation of Minnie Water Road aforesaid. NPWS/P/9312.
- 4. County Clarence, Parish Scope, about 168 hectares, being Lots 1 and 2, DP 751384; Lot 1, DP 122180, Crown public road and that part of the bed of Bookram Creek separating Lot 2, DP 751384 from Yuraygir National Park and Crown public road separating the southern boundaries of Lot 2, DP 751384 and Lot 1, DP 122180 from Yuraygir National Park. NPWS/02/08710.
- 5. County Clarence, Parish Wooli Wooli, about 640 hectares, being Lots 1, 2, 3, 4, 5, 6, 9 and 10, DP 751393, the reservations 30.48 metres wide separating Lots 25, 27 and 28, DP 751393 from Wooli Wooli River and Barcoongere River, that part of the bed of Barcoongere River above the tidal limit within Yuraygir National Park, that part of the bed of Wooli Wooli River above the tidal limit separating Lot 25. DP 751393 from Lot 29, DP 751393, Crown public roads within Lots 3, 5 and 9 aforesaid, Crown public road separating Lot 9 aforesaid from Lot 6 aforesaid, Crown public road separating Lots 9 and 10 aforesaid from Lots 13 and 14, DP 751393, reserves for access separating Lots 3 and 10 aforesaid from the mean high water mark of Wooli Wooli River; excluding Council Public road within Lots 1, 2, 3 and 4 aforesaid. NPWS/A/6827.

## PARENTS AND CITIZENS' ASSOCIATIONS INCORPORATION ACT 1976

Incorporation of Parents and Citizens' Associations

THE following associations are hereby incorporated under the Parents and Citizens' Associations Incorporation Act 1976.

- 1. Ashfield Public School
- 2. Bourke Public School
- 3. Clovelly Public School
- 4. East Hills Girls Technology High School
- 5. Hannam Vale Public School
- 6. Kororo Public School
- 7. Oyster Bay Public School

8. Ryde Secondary College

9. Wyrallah Public School

CARMEL TEBBUTT, M.L.C., Minister for Education and Training

## POISONS AND THERAPEUTIC GOODS ACT 1966

Restoration of Drug Authority

IN accordance with the provisions of Clause 171(1) of the Poisons and Therapeutic Goods Regulation 2002, a Direction has been issued that the Order prohibiting Dr Adrianna SCHEIBNER of 67 John Street, Woollahra NSW 2025, from supplying or having possession of drugs of addiction as authorised by Clause 101 of the Regulation and issuing a prescription for a drug of addiction as authorised by Clause 76 of the Regulation, for the purpose of her profession as a medical practitioner, shall cease to operate from Friday, 22 April 2005.

ROBYN KRUK, Director-General

Department of Health, New South Wales. Sydney, Wednesday, 20 April 2005.

## **RETENTION OF TITLE**

HER Excellency the Governor, by deputation of Her Majesty the Queen, has been pleased to approve of the retention of the title "Honourable" by Justice David Daniel LEVINE, RFD, following his retirement from judicial office on 31 March 2005.

### **SUBORDINATE LEGISLATION ACT 1989**

Proposed Guardianship Regulation 2005

Call for Submissions

ON 1 September 2005, the Guardianship Regulation 2000 as amended, will be repealed as a result of the operation of the Subordinate Legislation Act 1989. A draft regulation has been prepared together with a Regulatory Impact Statement.

The principal objective of the proposed regulation is to give effect to Part 5 of the Guardianship Act 1987, which relates to medical and dental treatment. The Act provides for a substitute consent to treatment to be obtained on behalf of a person who is incapable of giving their own consent. Under the regulation certain treatments are declared to be special medical treatment, major medical treatment and major dental treatment.

Comments on the proposed regulation are invited from the public and interested groups. A copy of the regulation and the Regulatory Impact Statement may be obtained by phoning Esther Cho on (02) 9552 8505 or by visiting the Guardianship Tribunal website at www.gt.nsw.gov.au.

Submissions or comments on any aspects of the proposed regulation are welcome and should be forwarded to:

The President, Guardianship Tribunal, Locked Bag 9, Balmain NSW 2041. Email: gt@gt.nsw.gov.au.

The final date for receipt of submissions is 17 June 2005.

## **TOW TRUCK INDUSTRY ACT 1998**

Tow Truck Authority of NSW - Fees and Charges - May 2005

ITEM	COST	NOTES		
Driver Certificate				
Driver Certificate	\$152 p/a	Includes \$90 non refundable administration fee		
Replacement D/C	\$25			
Reissue conditional D/C	\$25			
Re-application for Expired conditional D/C (within 5 business days)	\$90	Expired greater than 5 business days -full re-application will apply		
Operator License				
Operator licence – Metro	\$770 p/a	Includes \$260 non refundable administration fee		
Operator licence – Country	\$537 p/a	Includes \$260 non refundable administration fee		
Plate – Metro	\$290	Per TT plate - per annum		
Plate – Country	\$120	Per TT plate - per annum		
Amendment fee	ment fee \$50 Amendment / variation to operator licence			
Replacement O/L	\$25			
Reissue conditional O/L	\$25			
Re-application for Expired conditional O/L (within 5 business days)	\$260	Expired greater than 5 business days -full re-application will apply		
Other				
Investigation fee	At cost	Any further investigation by the TTA to verify suitability, requiring the purchase of information from another agency (eg interstate records)		

Note: Any refund that may be made by the TTA as a result of a refused or failed application will not be made until any internal reviews or appeals in respect of the application are finalised.

## **TOW TRUCK INDUSTRY ACT 1998**

Tow Truck Authority of NSW

Maximum Charges for Towing, Salvage and Storage of Motor Vehicles Not Having a Gross Vehicle Mass in Excess of 4 Tonnes

Effective from 14 January 2005

This Schedule of Maximum Charges Revokes any Previous Schedule.

UNDER section 54 of the Tow Truck Industry Act 1998 (the Act), the maximum charges for towing, salvage and storage of any accident towing work anywhere in NSW are as follows:

## (1) TOWING

## (A) Sydney – Newcastle – Wollongong Areas

On business days during business hours (8am to 5pm Mon to Fri excluding public holidays) in Sydney, Newcastle and Wollongong area as defined by the TTA:

The Maximum Charge

i.	For any accident towing work	\$155.00
ii.	For each subsequent tow	\$61.00
iii.	For each tow undertaken in excess of 8km via the most direct route	\$3.70 / km
iv.	A surcharge outside business hours of	20%

### (B) Other Area

On business days during business hours (8am to 5pm Mon to Fri excluding public holidays) in the other area: The Maximum Charge

i.	For any accident towing work	\$155.00
ii.	For each subsequent tow	\$61.00

20%

- iii. For each tow undertaken via the most direct route in excess of 16km \$1.85 / km
- iv. A surcharge outside business hours of

## (2) SALVAGE

For salvage operations involving the recovery of a motor vehicle involved in an accident, which is still within the vicinity proximate to the crash

- i. For the certified driver of the tow truck at the rate of \$45.00 per hour, proportional to the time taken in excess of 30 minutes actually required for salvage operations.
- ii. For an assistant, if required, at the rate of \$45.00 per hour, proportional to all the time involved.
- iii. For an additional tow truck (including the driver) used in the salvage operation, at the rate applicable for the first tow truck.
- iv. A surcharge outside business hours at a rate of 20%

Salvage involves the recovery of a motor vehicle from an area other than a road or road related area as defined under the Road Transport (General) Act 1999.

## (3) STORAGE

For storage within an authorised holding yard (as specified on the licensee's schedule) following the towing of a motor vehicle involved in an accident/crash and still within the vicinity of the accident/crash:

i.	For the first 72 hours	No charge
ii.	After 72 hours	At a rate advised in writing to the owner or driver of the vehicle prior to the expiration of 72 hours
iii.	If no advice of charges has been received	\$10.00 per day

Storage commences when the motor vehicle towed is at the holding yard, and at the time details of the motor vehicle are recorded in an "Approved Holding Yard Register".

## NOTES

The maximum charge for the towing work includes:

- 1. All activities required to undertake the towing work
- 2. Waiting time at the crash location
- 3. Cleaning of all glass / debris from the crash location relating to the motor vehicle towed
- 4. Disconnection of a battery, if required
- 5. Reasonable phone calls required to secure the towing work
- 6. All administration charges including
  - i. Any photographs required,
  - ii. One set of all documents pertaining to the tow, whether faxed or posted (i.e. invoice for payment, towing authorisation and contact details),
  - iii. Notifying the owner of the motor vehicle in writing of applicable storage fees
- 7. Relocation / removal of the vehicle to an accessible position in the holding yard for release
- 8. Any other requirement to comply with the Act or Regulations

Any charge for any work or expense deemed by the operator to require a charge above that as listed MUST be itemised on the invoice (eg. telephone calls). These MUST be listed as an incurred expense not on a generic basis and MUST be able to undergo audit probity.

Therefore, a receipt, account or photograph is required by the Tow Truck Authority (TTA), vehicle owner and insurance company to identify and justify any excess charge. If no documentation can be produced to substantiate the work no additional fee can be charged. In all cases the expense charged MUST not exceed the expense incurred (eg. If invoiced for an environmental clean of your tow truck from an EPA approved company for \$40, you can only bill the customer \$40)

Any time standing at the location of a crash, including awaiting Police / Emergency Services permission to remove a motor vehicle, by towing, is NOT a separate charge but is included in the total charge for the towing work.

If two or more vehicles are carried simultaneously on a subsequent tow, any applicable excess kilometre fee or applicable toll can only be applied to one vehicle. No fees are applicable for towing work which is undertaken in accordance with any direction of a police officer or an authorised officer to move a motor vehicle that is causing an unreasonable obstruction to the nearest place where it no longer causes an obstruction. A towing authorisation is not required for such towing work in accordance with such a direction. A towing authorisation is required for any subsequent towing work.

For tows conducted in the Other Area the tow charge includes kilometres travelled for both the journey to the scene of the accident and then to the destination specified on the towing authority. For tows conducted in the Defined Areas (Sydney, Newcastle, Wollongong) the tow charge includes kilometres travelled from the scene of the accident to the destination specified on the towing authority only.

## **Operators must comply with the following:**

- 1. Any invoice for towing, salvage and storage work MUST be in accordance with that as stated herein,
- 2. If any salvage work exceeds 30 minutes, a minimum of 2 photographs of the incident, clearly showing the position of the motor vehicle being salvaged MUST accompany the invoice, and be provided with the claim for salvage fees,
- 3. The owner, driver or their authorised representative MUST be provided access, free of charge, during business hours, to collect the motor vehicle or to retrieve personal possessions from the motor vehicle. If access is required outside business hours the owner / driver or their authorised representative is to be advised verbally and in writing of any applicable fees prior to such access being provided,
- 4. All operators MUST display a clearly visible sign in the operator's office and holding yard advising of any ongoing charge for storage after 72 hours,
- 5. The storage fee notification MUST be in the form of a separate document clearly specifying the applicable storage fees to be charged after the expiration of 72 hours and any after hours access charges. Such fees cannot be charged until after the owner of the motor vehicle has received notification in writing,
- 6. In the event that a police officer or authorised officer is the signatory of the towing authorisation, maximum storage charges of \$10 per day apply until the owner of the motor vehicle receives notification in writing of any additional storage charge/s,
- 7. No demand will be made to insurance companies for a cash only payment for vehicle collection. All operators are to ensure that vehicles to be collected by an insurer are placed in an easily accessible location upon payment for all towing, salvage, storage charges and any other itemised expense that are deemed to be within the charges as stated herein,
- 8. Any charge levied outside the Schedule of Maximum Charges MUST be justified. The levying of additional charges are a matter for each operator to determine, however, any additional charges:
  - i. MUST be unique, and relate to the towing/salvage/storage of the said vehicle
  - ii. can only be for what is clearly additional work to meet the requests of the user (whether insurer or vehicle owner)
  - iii. MUST be fully itemised with records (including receipts, invoices or accounts) to be kept at the operators premises (refer clause 65 Tow Truck Industry Regulation 1999)
  - iv. cannot be levied on a generic basis (eg a blanket \$25),
  - v. MUST be identified and itemised on an invoice. These charges are to be explained to the owner / driver prior to the service being provided,
  - vi. Invoices / receipts / accounts MUST be itemised and made available if requested by the TTA, owner / driver or insurance company prior to or at time of settlement of an invoice.
- 9. Levies such as fuel levies can not be charged.

## DEFINITIONS

Accident Towing Work means the towing or carrying of a motor vehicle that has been involved in a crash, from the site of the crash or within the vicinity proximate to the crash, by another motor vehicle.

Business Hours means the period commencing 8.00am and concluding 5.00pm on Business Day/s.

Business Day/s means Monday to Friday excluding Public Holidays.

**Crash** means a collision or impact involving a motor vehicle or motor vehicles where a motor vehicle or motor vehicles are damaged.

**Defined Areas** means the areas of Sydney, Newcastle and Wollongong as defined by the TTA and as shown on the attached map.

**Damaged Motor vehicle** means a motor vehicle unable to proceed for reasons other than mechanical and/or electrical break down.

Motor vehicle means a light vehicle, with a mass not exceeding 4 tonnes gross vehicle mass.

Other Area means that area of N.S.W other than the Defined Areas.

**Road** means an area that is open to or used by the public and is developed for, or has as one of its main uses, the driving or riding of motor vehicles.

## Road related area means:

- (a) an area that divides a road, or
- (b) a footpath or nature strip adjacent to a road, or
- (c) an area that is open to the public and is designated for use by cyclists or animals, or
- (d) an area that is not a road and that is open to or used by the public for driving, riding or parking vehicles, or

(e) a shoulder of a road, or

(f) any other area that is open to or used by the public and that has been declared by any other Act

Salvage means the recovery of a motor vehicle from an area other than a road or road related area.

Storage means storage within an authorised holding yard specified on the licensee's schedule and in accordance with the Act.

**Subsequent Tow** means towing by the operator specified on the original towing authorisation from a place of storage or repair to a further destination.

Towing means all activities involved with the securing, loading and transporting of a motor vehicle with the exception of salvage and storage



## **OFFICIAL NOTICES**

## **TOW TRUCK INDUSTRY ACT 1998**

Tow Truck Authority of New South Wales

Heavy Tow Truck and Associated Work and Equipment Charges as from 15 May 2000

EQUIPMENT/SERVICE	APPLICABLE FEE	REMARKS
1. Class 3 Conventional Tow True GCM 18 to 25 tonnes	ck First Hour: \$160 Thereafter: \$110 per hour	Inclusive of all travelling costs.
2. Class 4(A) Tow Truck GCM 25 45 tonnes	5 to First Hour: \$175 Thereafter: \$125 per hour	Inclusive of all travelling costs. Tow Truck must have dual rear axle
3. Class 4(B) Tow Truck GCM 45 60 tonnes	5 to First Hour: \$185 Thereafter: \$135 per hour	Inclusive of all travelling costs. Tow Truck must have dual rear axle
4. Class 4(C) Tow Truck GCM 60 tonnes	) + First Hour: \$240 Thereafter: \$190 per hour	Inclusive of all travelling costs. Tow Truck must have dual rear axle
5. 2nd Certified Driver	\$40 per hour - for the period at the accident site.	
6. For the cost of salvage operation after the first 30 minutes at the accident scene.	sons \$60 per hour - excluding the use of oxy acetylene equipment.	Excludes the use of a tow truck. Includes the use of Air Bags and Air Jacks.
7. Stand by rate.	To be calculated at 50% of the hourly rate applying to the type of tow truck	Includes any additional labour and equipment.
8. Administration/Site Co-ordinat rate.	ion \$40 per hour - for all site administration work.	Payable for one driver per accident/ incident in relation to arranging the salvage of the load/freight.
9. Surcharge for service outside business hours.	50% surcharge payable on labour costs only outside business hours	Business hours are 7am-5pm Monday- Friday excluding Public Holidays.
10. All additional equipment require to complete the tow/salvage/sit recovery.	red As per substantiated invoice plus e 10% gross on-cost only	Only applies if arranged and paid for by the tow truck operator.
11. Locked storage following a tow from the scene of an accident, f the first 72 hours		Applies upon arrival at the tow truck operators approved holding yard.
12. Storage after 72 hours.	\$68 per day. Payable only where the vehicle is stored awaiting collection.	Not claimable if the vehicle is awaiting repair at a smash repairers business or holding yard.

Note: Above listed charges exclude any applicable GST

## **Heavy Tow Truck Categories**

- Class 3 Can tow vehicles with a mass not exceeding 12 tonnes. It must have a minimum GCM of 18 tonnes & must have lifting apparatus with a SWL of 5 tonne or more.
- Class 4 Can tow vehicles with a mass exceeding 12 tonnes. It must have a minimum GCM of 25 tonnes & must have lifting apparatus with a SWL of 5 tonne or more.

To work out what Class is appropriate to a particular vehicle, you need to establish its Load Capacity (i.e. GVM minus tare mass), its SWL and its GCM.

N.B. - A tow truck cannot, under any circumstances, exceed its manufacturer's GCM when towing another vehicle.

## **Operational Conditions**

## Tow truck operators will:

- Attach at least two date-encrypted photographs to each invoice for towing/recovery work, which clearly show the accident scene before any recovery work has commenced.
- Invoice the owner/insurer, providing the information as stipulated by the Tow Truck Authority in accordance with Section 65, Tow Truck Industry Regulation 1999.

N.B – Class 4 tow trucks must have a tandem rear axle group, a power operated winch & air brakes which can be connected to the brakes of the towed vehicle(s)

## All insurers will:

- Meet all claims for payment that comply with the new invoicing schedule within 35 days of the, date of the claim being lodged by the insured and accepted by the insurer.
- In cases were the claim by the insured has not been lodged, the insurer will notify the tow operator within 7 working days of receipt of the towing invoice.
- Cease the current practice of amending claims without consultation with the tow operator and that any attempt to amend the invoice is completed in writing and also finalised within the 35 days period.
- Upon receipt of a claim of payment /invoice provide written notification to the tow operator of the correct policy and claim number for the accident.
- Provide tow operators with expedited advice in respect to any negative aspect of the claim within 10 working days of receipt.
- Pay interest at 5% per month on all appropriately invoiced claims that are delayed through mismanagement or improper application of this agreement by any insurers employee or contractor.
- Contact the TTA in writing if the insurer disputes any claim for an accident based tow, which cannot he resolved between the tow operator and the insurer.
- In cases of a claim of misrepresentation or an overstated account from a tow operator, the insurer may request that the TTA arbitrate to resolve the matter.
- In cases of complete avoidance of the correct invoicing procedures by a tow operator, the insurer may advise the tow operator in writing that because of the lack of supporting documentation the claim will be met at the insurers standard towing rate.

# **TENDERS**

# **Department of Commerce**

## SUPPLIES AND SERVICES FOR THE PUBLIC SERVICE

Information in relation to the Department of Commerce proposed, current and awarded tenders is available on:

http://www.tenders.nsw.gov.au

## **PRIVATE ADVERTISEMENTS**

## **COUNCIL NOTICES**

## **BEGA VALLEY SHIRE COUNCIL**

Local Government Act 1993, Section 50

#### Dedication of Land as Public Reserve

NOTICE is hereby given that pursuant to section 50 of the Local Government Act 1993, the land described in the Schedule is vested in the name of the Bega Valley Shire Council as Public Reserve. D. G. JESSON, General Manager, Bega Valley Shire Council, PO Box 492, Bega NSW 2550.

### SCHEDULE

Public garden and recreation space being Lot 35 in Deposited Plan 20943. [1235]

## **EUROBODALLA SHIRE COUNCIL**

## Roads Act 1993

Naming of Road

NOTICE is hereby given that Eurobodalla Shire Council, in pursuance of section 162 of the Roads Act 1993, has named the following road:

Present Name: Unnamed.

Location: Road running south west from Hawkins Road, Tuross Head, adjacent to Lot 12, DP 15425.

Name: Waights Place.

J. LEVY, General Manager, Eurobodalla Shire Council, PO Box 99, Moruya NSW 2537. [1232]

## **KYOGLE COUNCIL**

Roads Act 1993, Section 162

## Naming of Public Roads

NOTICE is hereby given that the Kyogle Council, in pursuance of section 162 of the Roads Act 1993 and the Roads (General) Regulation 2000, has resolved to make the road name listed below:

# Road No./Current Road Name New Name or Description

1106, un-named road off Highfield Rosewood Place. Road created by subdivision DA 1991-23.

K. H. DAVIES, General Manager, Kyogle Council, PO Box 11, Kyogle NSW 2474. [1236]

### LEICHHARDT MUNICIPAL COUCNIL

Roads Act 1993, Section 16

Dedication of Land as Public Road

HAVING given notice to the owner under section 17(1) and there being no application to the Court under section 17(2) of the Roads Act 1993, BY THIS NOTICE Leichhardt Municipal Council, pursuant to section 16(2) of the Roads Act 1993, dedicates the land described in the Schedule as public road. Signed at Leichhardt on 22nd April 2005. PETER HEAD, General Manager, Leichhardt Municipal Council, PO Box 45, Leichhardt NSW 2040.

#### SCHEDULE

The land is a lane off Moore Street, Leichhardt, running between Lot 14, Deposited Plan 806103 and Lot B, Deposited Plan 1033744, behind Lots A to F, Deposited Plan 27113 and Lot 10, Deposited Plan 67586 to the rear of Lot 10, Deposited Plan 1006844. The land was part of Little's Estate and is shown as a lane in Deposited Plan 27113 and Deposited Plan 67586, but excludes the part now comprising part of Lot 14, Deposited Plan 806103. [1228]

#### LISMORE CITY COUNCIL

Roads Act 1993

Naming of Roads

NOTICE is hereby given that the Lismore City Council has pursuant to section 162 of the Roads Act 1993, renamed part of Dunoon and Rosebank Roads as follows:

## Location

New Name Repentance

Creek Road.

Public road which is north easterly from the Rosebank Road – Eureka Road intersection to the eastern boundary of the Local Government Area in the Parish of Clunes and Whian Whian for approximately 5km.

Authorised by resolution of the Council on 8th March 2005. PAUL G. O'SULLIVAN, General Manager, Lismore City Council, PO Box 23A, Lismore NSW 2480. [1229]

### MAITLAND CITY COUNCIL

Naming of Public Roads

NOTICE is hereby given that Maitland City Council, in pursuance of section 162 of the Roads Act 1993 and Part 2 of The Roads (General) Regulation 2000, has approved the following new road name/s for gazettal:

<b>Deposited Plan/Location</b>	Road Name		
DP 233790/CP 041556, off Largs Avenue, Largs.	Cedrela Street.		
DP 559746/CP 041556, off Largs	Parklands Road.		

Avenue, Largs.

The above road names have been advertised and notified. No objections to the proposed name/s have been received during the prescribed 28 day period. DAVID EVANS, General Manager, Maitland City Council, High Street (PO Box 220), Maitland NSW 2320. [1227]

## PARRAMATTA CITY COUNCIL

Light Traffic Thoroughfare – Boronia Street, Ermington

THE Council hereby advises that pursuant to Roads Act 1993 and in accordance with the authority delegated to it by the Roads and Traffic Authority of NSW it proposes to impose a maximum load limit of three tonnes (3) on the entire length of Boronia Street, Ermington.

It should be noted that this load limit does not apply to buses, or to commercial vehicles in excess of the limit,

(a) wishing to gain access to properties in the road defined above and,

(b) which must use the street and there being no other street to gain access to the desired street.

A period of twenty eight (28) days from the date of this notice is allowed for persons to lodge a written objection to the proposal to impose a load limit. Telephone enquiries should be directed to Council's Traffic Engineer on 9806 5763. J. NEISH, General Manager, Parramatta City Council, PO Box 32, Parramatta NSW 2124. [1223]

## **TWEED SHIRE COUNCIL**

Roads Act 1993

Naming of Public Road

NOTICE is hereby given that the Tweed Shire Council, in pursuance of section 162 of the Roads Act 1993, has named the lane located between Anne Lane and Chinderah Road at Chinderah as CHADBURN LANE. Authorised by resolution of the Council on 20th April 2005. GENERAL MANAGER, Tweed Shire Council, Civic Centre, Tumbulgum Road, Murwillumbah NSW 2484. [1225]

## **TWEED SHIRE COUNCIL**

### Roads Act 1993

## Naming of Public Road

NOTICE is hereby given that the Tweed Shire Council, in pursuance of section 162 of the Roads Act 1993, has named the road which comes off Dungay Creek Road, Dungay as CAMPBELLS ROAD. Authorised by resolution of the Council on 20th April 2005. GENERAL MANAGER, Tweed Shire Council, Civic Centre, Tumbulgum Road, Murwillumbah NSW 2484. [1226]

## **CONARGO SHIRE COUNCIL**

Local Government Act 1993, Section 713

Sale of Land for Overdue Rates

NOTICE is hereby given to the persons named hereunder that the Council of Conargo has resolved in pursuance of section 713 of the Local Government Act 1993, to sell the land described hereunder of which the persons named appear to be the owners or in which they appear to have an interest and on which the amount of rates stated in each case, as at 14th April 2005.

Owner or person having interest in the land (a)	Description of Land (b)	Amount of rates (including extra charges) overdue for more than five years	Amount of all other rates (including extra charges) due and in arrears (d)	Total (e)
(a)	(0)	(c)	(u)	(6)
Mr Alan Norman BOURCHIER and Mrs Joyce E. CRIBB	Lot B, DP 179742; Lots 38, 39 and 40, DP 756301. Parish of Mundiwa		\$17,069.47	\$17,069.47

In default of payment to the Council of the amount stated in column (e) above and any other rates (including extra charges) becoming due and payable after publication of this notice, or an arrangement satisfactory to the Council for payment of all such rates being entered into by the rateable person, before the time fixed for the sale, the said land will be offered separately for sale by public auction at the Council Chambers, Pretty Pine Recreation Reserve, Pretty Pine, NSW 2710, on Friday, 15th July 2005, at 10:00 a.m. PETER J. JORGENSEN, General Manager, 122 End Street, Deniliquin NSW 2710.

## ESTATE NOTICES

NOTICE of intended distribution of estate.—Any person having any claim upon the estate of MARK SALLIS, late of 2 Pacific View Street, Forresters Beach, who died on 7th March 2005, must send particulars of his claim to the executor, c.o. John S. Fordham, Solicitor, 12 Station Street, West Ryde NSW 2114, within one (1) calendar month from publication of this notice. After that time the executor may distribute the assets of the estate having regard only to the claims of which at the time of distribution he has notice. Probate was granted in New South Wales on 14th April 2005. JOHN S. FORDHAM, Solicitor, 12 Station Street, West Ryde NSW 2114 [1230] NOTICE of intended distribution of estate.-Any person having any claim upon the estate of MAVIS DOREEN RICKWOOD (in the Will called MAVIS RICKWOOD), late of Woodport Nursing Home, The Entrance Road, Erina, in the State of New South Wales, deceased, who died on 9th September 2004, must send particulars of the claim to the executor, Susan Mary Singleton, at her Solicitors, Gary Cleary & Associates, Solicitors, 1/299 Brisbane Water Drive, West Gosford NSW 2250, within one (1) calendar month from publication of this notice. After that time the executor may distribute the assets of the estate having regard only to the claims of which at the time of distribution he has notice. Probate was granted in New South Wales on 25th November 2004. GARY CLEARY & ASSOCIATES, Solicitors, 1/299 Brisbane Water Drive, West Gosford NSW 2250 (DX 7279, Gosford), tel.: (02) 4324 5999. [1234]

## **COMPANY NOTICES**

NOTICE of final meeting of members.-GILLESPIE SERVICES PTY LIMITED, ACN 991 511 155.-Notice is hereby given pursuant to section 509 of the Corporations Law that the final meeting of members and creditors of the abovenamed company will be held at the office of Kevin Gordon Delbridge, Suite 5, 20 Bundaroo Street, Bowral NSW 2576, on 31st May 2005, to receive the liquidator's account showing how the winding up has been conducted and the property of the company has been disposed of and to hear any explanations that may be given by the liquidator. Dated 1st April 2005. KEVIN GORDON DELBRIDGE, Liquidator, c.o. Gillespies, Chartered Accountants, 20 Bundaroo Street (PO Box 1555), Bowral NSW 2576, tel.: (02) 4861 2205. [1231]

NOTICE of voluntary liquidation.–WALKER SMITH PROPERTIES PTY LTD, ACN 000 068 744 (in liquidation).– Notice is hereby given in accordance with section 509(2) of the Corporations Law, that the final meeting of the members of the abovenamed company will be held at 11th Floor, 155 Castlereagh Street, Sydney NSW 2000, on Wednesday, 1st June 2005, at 10:00 a.m., for the purpose of having laid before it by the liquidator an account showing how the winding up has been conducted and the manner in which the assets of the company have been disposed of in the course of the winding up. Dated at Sydney this 26th day of April 2005. R. D. ELLINSON, Liquidator, c.o. Selingers, Chartered Accountants, CitiSite House, Level 11, 155 Castlereagh Street, Sydney NSW 2000 (GPO Box 4961, Sydney 2001), tel.: (02) 9283 2444. [1233]

NOTICE of voluntary winding up.–MARCELLA KELLY PTY LTD, ACN 000 243 532 (in liquidation).–Notice is hereby given pursuant to section 491 of the Corporations Law that at a general meeting of members of the abovenamed company held on 26th April 2005, it was resolved that the company be wound up voluntarily and that for such purpose Graeme Baldwin be appointed Liquidator of the Company. Graeme Baldwin, Liquidator, c.o. Baldwin & Co, Chartered Accountants, 1st floor, 152-156 Argyle Street (PO Box 225), Camden NSW 2570, tel.: (02) 4655 7580. [1237] ISSN 0155-6320

Authorised to be printed ROBERT J. GALLAGHER, Government Printer.