

# Government Gazette

OF THE STATE OF NEW SOUTH WALES

Number 130 Friday, 3 November 2006

Published under authority by Government Advertising

### LEGISLATION

#### **Assents to Acts**

#### ACTS OF PARLIAMENT ASSENTED TO

Legislative Assembly Office, Sydney 27 October 2006

IT is hereby notified, for general information, that Her Excellency the Governor has, in the name and on behalf of Her Majesty, this day assented to the undermentioned Act passed by the Legislative Assembly and Legislative Council of New South Wales in Parliament assembled, viz.:

Act No 71, 2006 – An Act to amend the Bail Act 1978 to provide for a presumption against bail for persons on lifetime parole charged with offences carrying a penalty of imprisonment. [Bail Amendment (Lifetime Parole) Bill].

Act No 72, 2006 – An Act to amend the Business Names Act 2002 to make further provision with respect to the registration and use of business names; and for other purposes. [Business Names Amendment Bill].

Act No 73, 2006 – An Act to amend the Crimes Act 1900 in relation to the protection of persons from domestic and personal violence; and for other purposes. [Crimes Amendment (Apprehended Violence) Bill].

Act No 74, 2006 – An Act to amend the Crimes (Forensic Procedures) Amendment Act 2000 with respect to the carrying out of forensic procedures; and for other purposes. [Crimes (Forensic Procedures) Amendment Bill].

Act No 75, 2006 – An Act to amend the Election Funding Act 1981 to make further provision with respect to election funding and the disclosure of electoral expenditure. [Election Funding Amendment Bill].

Act No 76, 2006 – An Act to amend the Fair Trading Act 1987 with respect to an industry code of conduct for the motor vehicle insurance and repair industries; and for other purposes. [Fair Trading Amendment (Motor Vehicle Insurance and Repair Industries) Bill].

Act No 77, 2006 – An Act to amend the Passenger Transport Act 1990 to make further provision with respect to the accreditation of operators of public passenger services; and for other purposes. [Passenger Transport Amendment Bill].

Act No 78, 2006 – An Act to amend the Professional Standards Act 1994 with respect to schemes that limit the occupational liability of members of occupational associations. [Professional Standards Amendment (Defence Costs) Bill].

Act No 79, 2006 – An Act to amend the Road Transport (Safety and Traffic Management) Act 1999 and certain other Acts with respect to random roadside oral fluid drug testing, drug testing persons involved in fatal motor vehicle accidents, and offences relating to driving a motor vehicle with any presence of certain drugs in the driver's oral fluid, blood or urine; and for other purposes. [Road Transport Legislation Amendment (Drug Testing) Bill].

Act No 80, 2006 – An Act to restate, with reforms, the law relating to wills in New South Wales; and for other purposes. [Succession Bill].

Act No 81, 2006 – An Act to amend the Crimes (Administration of Sentences) Act 1999 with respect to the supervision of lifetime parolees and other miscellaneous matters; and for other purposes. [Crimes (Administration of Sentences) Amendment Bill].

Russell D. Grove PSM, Clerk of the Legislative Assembly

#### ACTS OF PARLIAMENT ASSENTED TO

Legislative Assembly Office, Sydney 30 October 2006

IT is hereby notified, for general information, that Her Excellency the Governor has, in the name and on behalf of Her Majesty, this day assented to the undermentioned Act passed by the Legislative Assembly and Legislative Council of New South Wales in Parliament assembled, viz.:

Act No 83, 2006 – An Act to amend the Electricity Supply Act 1995 with respect to greenhouse gas benchmarks; and for other purposes. [Electricity Supply Amendment (Greenhouse Gas Abatement Scheme) Bill].

Act No 84, 2006 – An Act to amend the Ports Corporatisation and Waterways Management Act 1995 with respect to the functions of the Maritime Authority, the name of the Act, operating licences of Port Corporations and delegations; and for other purposes. [Ports Corporatisation and Waterways Management Amendment Bill].

Russell D. Grove PSM, Clerk of the Legislative Assembly

#### ACTS OF PARLIAMENT ASSENTED TO

Legislative Council Office Sydney 27 October 2006

IT is hereby notified, for general information, that Her Excellency the Governor has, in the name and on behalf of Her Majesty, this day assented to the undermentioned Act passed by the Legislative Council and Legislative Assembly of New South Wales in Parliament assembled, viz.:

Act No. 82, 2006 -An Act to amend the Firearms Act 1996 to limit the disqualification of persons subject to good behaviour bonds from holding firearms licences or permits or from dealing in firearms. [Firearms Amendment (Good Behaviour Bonds) Act 2006].

John Evans Clerk of the Parliaments

## Regulations



# Public Finance and Audit Amendment (Superannuation Services Company Pty Limited) Regulation 2006

under the

Public Finance and Audit Act 1983

Her Excellency the Governor, with the advice of the Executive Council, has made the following Regulation under the *Public Finance and Audit Act 1983*.

MICHAEL COSTA, M.L.C.,

Treasurer

#### **Explanatory note**

Section 45 of the *Public Finance and Audit Act 1983* enables the Auditor-General, if requested to do so, to inspect and audit the accounts and records of financial transactions relating to statutory bodies to which section 44 of the Act applies.

The object of this Regulation is to amend the *Public Finance and Audit Regulation 2005* to remove the Superannuation Services Company Pty Limited from the list of statutory bodies prescribed under section 44 (1) of the Act.

This Regulation is made under the *Public Finance and Audit Act 1983*, including sections 44 (1) and 64 (the general regulation-making power).

s06-443-32.p01 Page 1

Clause 1

Public Finance and Audit Amendment (Superannuation Services Company Pty Limited) Regulation 2006

# Public Finance and Audit Amendment (Superannuation Services Company Pty Limited) Regulation 2006

under the

Public Finance and Audit Act 1983

#### 1 Name of Regulation

This Regulation is the *Public Finance and Audit Amendment* (Superannuation Services Company Pty Limited) Regulation 2006.

#### 2 Amendment of Public Finance and Audit Regulation 2005

The *Public Finance and Audit Regulation 2005* is amended by omitting clause 17 (1) (z).

# **OFFICIAL NOTICES**

## **Appointments**

#### FISHERIES MANAGEMENT ACT 1994

Appointment of nominated industry representatives to the Aquaculture Research Advisory Committee

I, IAN MACDONALD MLC. Minister for Primary Industries, pursuant to Section 157(4) of the Fisheries Management Act 1994 and Clause 1 of Schedule 1 of the Fisheries Management (Aquaculture) Regulations 2002 hereby appoint the following persons as industry representatives to the Aquaculture Research Advisory Committee for three years from the date of this appointment.

TROUP, Tony BOYTON, Dominic DIEMAR, Geoff THORS, Audrey CHARLES, Ian McCORMACK, Robert

Dated this 27th day of September 2006.

IAN MACDONALD, M.L.C., Minister for Primary Industries

#### **INTERNAL AUDIT BUREAU ACT 1992**

Appointments

HER Excellency the Governor, with the advice of the Executive Council pursuant to section 6 of the Internal Audit Bureau Act 1992, has approved the reappointment of Deborah Ruth PAGE, AM, to the Board of Management of the Internal Audit Bureau of New South Wales for a term of 3 years commencing from 27 October 2006 until 26 October 2009.

MICHAEL COSTA, M.L.C., Treasurer

# **Department of Lands**

#### ARMIDALE OFFICE 108 Faulkner Street (PO Box 199A), Armidale NSW 2350 Phone: (02) 6772 5488 Fax (02) 6771 5348

#### **ROADS ACT 1993**

**ORDER** 

Transfer of a Crown Road to a Council

IN pursuance of the provisions of section 151, Roads Act 1993, the Crown roads specified in each schedule 1 are transferred to the Roads Authority specified in the corresponding schedule 2 hereunder, as from the date of publication of this notice and as from that date, the roads specified in each schedule 1, cease to be Crown roads.

TONY KELLY, M.L.C., Minister for Lands.

#### SCHEDULE 1

Parish – Winterbourne; County – Vernon Land District and LGA – Walcha

The Crown road known as the extension of Bark Hut Road, being the road within Lot 105, DP 756504 (and also being Lot 1 in DP 48086).

#### SCHEDULE 2

Roads Authority: Walcha Shire Council

File No.: AE06 H 175

Councils Reference: TRCRUR 01571:Steve McCoy

#### FAR WEST REGIONAL OFFICE

45 Wingewarra Street (PO Box 1840), Dubbo NSW 2830 Phone: (02) 6883 3000 Fax: (02) 6883 3099

# REVOCATION OF RESERVATION OF CROWN LAND

PURSUANT to section 90 of the Crown Lands Act 1989, the reservation of Crown Land specified in Column 1 of the Schedule hereunder, is revoked to the extent specified opposite thereto in Column 2 of the Schedule.

TONY KELLY, M.L.C, Minister for Lands

#### **SCHEDULE**

COLUMN 1

Crown Land reserved for future public requirements by notification in the *Government Gazette* of 31 March 2006 and 11 August

March 2006 and 11 August 2006, as Reserve No. 1011448 File No: Lands 06/367

COLUMN 2

Part of Reserve 1011448 comprising the whole of Lot 5985, DP722930 at

Broken Hill

#### ADDITION TO RESERVED CROWN LAND

PURSUANT to section 88 of the Crown Lands Act 1989, the Crown land specified in Column 1 of the Schedule hereunder is added to the reserved land specified opposite thereto in Column 2 of the Schedule.

TONY KELLY, M.L.C, Minister for Lands

#### **SCHEDULE**

COLUMN 1

Administrative District:

Walgett

Local Government Area:

Walgett

Locality: Walgett No. 1011448. Parish: Kigwigil

County: Finch Lot 1952, DP 763834 Area: 1579 hectares File No: WL06 R 17 COLUMN 2

Crown land reserved for future public requirements by notification in the *Government Gazette* of 31 March 2006 as Reserve

#### GRANTING OF A WESTERN LANDS LEASE

IT is hereby notified that under the provisions of section 28A of the Western Lands Act 1901, the Western Lands Leases specified in the following Schedule have been granted.

The leases are subject to the provisions of the Western Lands Act 1901 and the Regulations thereunder.

The land is to be used only for the purpose of Residence.

Initial rent will be \$100.00 per annum and re-assessed thereafter annually on 1 April of each year.

The Conditions and Reservations annexed to the leases are those published in the *Government Gazette* of 18 February 2005, Folios 434 and 435.

All amounts due and payable to the Crown must be paid to the Department of Lands by the due date.

IAN MACDONALD, M.L.C., Minister for Natural Resources

Administrative District – Walgett North; LGA – Walgett Parish – Wallangulla; County – Finch

	Name of Lessee	Lot	Deposited Plan	Folio Identi er		Term of Lease	
WLL No.					Area (m²)	From	То
WLL14684	Anthony John BOWER	13	1073508	13/1073508	2593m <sup>2</sup>	31-10-2006	30-10-2026
WLL14755	Margot Lillian RINGLAND and Alan RINGLAND as Joint Tenants	280	1076808	280/1076808	2532m²	31-10-2006	30-10-2026
WLL14771	Morris Donald BOWLES	162	1073508	162/1073508	2636m <sup>2</sup>	31-10-2006	30-10-2026
WLL14782	James Rex WORDEN	329	1076808	329/1076808	2200m <sup>2</sup>	31-10-2006	30-10-2026
WLL14669	Barry William SHEIL and Thomas James SHEIL as Joint Tenants	9	1066289	9/1066289	2657m <sup>2</sup>	31-10-2006	30-10-2026
WLL14724	Sandor PAL	169	1073508	169/1073508	2474m <sup>2</sup>	31-10-2006	30-10-2026
WLL14706	Wilfried-Horst BRILSKY	176	1073508	176/1073508	2541m <sup>2</sup>	31-10-2006	30-10-2026

#### **GOULBURN OFFICE**

#### 159 Auburn Street (PO Box 748), Goulburn NSW 2580 Phone: (02) 4824 3700 Fax: (02) 4822 4287

#### NOTIFICATION OF CLOSING OF A ROAD

IN pursuance of the provisions of the Roads Act 1993, the road hereunder described is closed and the land comprised therein ceases to be public road and the rights of passage and access that previously existed in relation to the road are extinguished. Upon closing, title to the land comprising the former public road, vests in the body specified hereunder.

> TONY KELLY, M.L.C., Minister for Lands

#### Description

*Parish – Colo; County – Camden; Land District – Moss Vale;* L.G.A. – Wingecarribee Shire Council.

Lot 1, DP 1090393 (being part of C.T. Vol. 526, Folio191).

File No.: GB04 H 47.JK.

Note: On closing, the title for the land in Lot 1 remains vested in Wingecarribee Shire Council as operational land.

#### RESERVATION OF CROWN LAND

PURSUANT to section 87 of the Crown Lands Act 1989, the Crown land specified in Column 1 of the schedule hereunder is reserved as specified opposite thereto in Column 2 of the Schedule.

> TONY KELLY, M.L.C., Minister for Lands

Reserve No. 1012688

#### **SCHEDULE**

COLUMN 1 COLUMN 2

Land District: Goulburn Local Government Area:

Public Purpose: Goulburn Mulwaree Council **Environmental Protection** 

Locality: Goulburn

Lot 160, DP 821713, Parish Narrangarril, County Argyle Area: About 15.36ha

File Reference: GB91 H 207/1

#### ESTABLISHMENT OF RESERVE TRUST

PURSUANT to section 92 (1) of the Crown Lands Act 1989, the reserve trust specified in Column 1 of the Schedule hereunder is established under the name stated in that Column and is appointed as trustee of the reserve specified opposite thereto in Column 2 of the Schedule.

> TONY KELLY, M.L.C., Minister for Lands

#### **SCHEDULE**

COLUMN 1 COLUMN 2

Goulburn Woodlands Reserve No. 1012688 Reserve Trust Public Purpose:

**Environmental Protection** 

Notified: This Day

### File Reference: GB91 H 207

#### APPOINTMENT OF TRUST BOARD MEMBERS

PURSUANT to section 93 of the Crown Lands Act 1989, the persons whose names are specified in Column 1 of the Schedule hereunder are appointed, for the terms of office specified in that Column, as members of the trust board for the reserve trust specified opposite thereto in Column 2, which has been established and appointed as trustee of the reserve referred to opposite thereto in Column 3 of the Schedule.

> TONY KELLY, M.L.C., Minister for Lands

#### **SCHEDULE**

COLUMN 1 COLUMN 2 David John Collector **HADLOW** Bushrangers (new member) Reserve Trust

Victoria ARNALL (new member)

COLUMN 3 Reserve No. 1004628 Public Purpose: Public Recreation Tourist Facilities

and Services Protection

> Notified: 30 May 2003 File Reference: GB03 R 58

For a term commencing the date of this notice and expiring 8 April 2009.

#### SCHEDULE 2

COLUMN 1 COLUMN 2

Laurie Percival Berrima Sports BANFIELD **Ground Trust** (re-appointment) Margaret Noelene

McGRATH (re-appointment) Kenneth George COATES (re-appointment)

For a term commencing the date of this notice and expiring 9 November 2011. COLUMN 3

Reserve No. 86234 Public Purpose: Public

Recreation

Notified: 7 April 1967 File Reference: GB91R96

#### **GRAFTON OFFICE**

76 Victoria Street (Locked Bag 10), Grafton NSW 2460 Phone: (02) 6640 3400 Fax: (02) 6642 5375

#### APPOINTMENT OF ADMINISTRATOR TO MANAGE A RESERVE TRUST

PURSUANT to section 117 of the Crown Lands Act 1989, the person specified in Column 1 of the Schedule hereunder is appointed as administrator for the term also specified in Column 1, of the reserve trust specified opposite thereto in Column 2, which is trustee of the reserve referred to in Column 3 of the Schedule.

> TONY KELLY, M.L.C., Minister for Lands

#### **SCHEDULE**

COLUMN 1 Geoff Firkin COLUMN 2

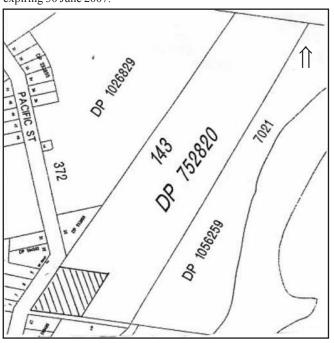
Corindi Beach Caravan Park Reserve Trust

COLUMN 3 Reserve No. 55008 Public Purpose: Public

Recreation

The whole being Lot 7021, DP 1056259 and Part Lot 143, DP 752820, excludes that part shown by hatching on diagram of approximately 1400 square metres adjacent to Pacific Street.

For a term commencing 1 January 2007 and expiring 30 June 2007.



#### **GRIFFITH OFFICE**

#### 2nd Floor, Griffith City Plaza,

120–130 Banna Avenue (PO Box 1030), Griffith NSW 2680 Phone: (02) 6962 7522 Fax: (02) 6962 5670

#### ADDITION TO RESERVED CROWN LAND

PURSUANT to section 88 of the Crown Lands Act 1989, the Crown Land specified in Column 1 of the Schedule hereunder, is added to the reserved land specified opposite thereto in Column 2 of the Schedule.

TONY KELLY, M.L.C., Minister for Lands

#### **SCHEDULE**

Column 1

Land District: Mirrool.
Local Government Area:
Griffith City Council.
Locality: Jondaryan.
Lot 7039, DP No. 751709,
Parish Jondaryan,
County Cooper;
Lot 7013, DP No. 751743,
Parish Wyangan,
County Cooper.
Area: 527.32 hectares.
File No.: GH88 R 9.

Column 2 Reserve No.: 56353. Public Purpose: Preservation and growth of timber. Notified: 31 August 1923. Lot DB, DP No. 751709, Parish Jondaryan, County Cooper; Lot 7024, DP No. 1024377, Parish Jondaryan, County Cooper; Lot 1, DP No. 232976, Parish Jondaryan, County Cooper; Lot 7006, DP No. 1023976, Parish Wyangan, County Cooper; Lot 1274, DP No. 751709, Parish Jondaryan, County Cooper; Lot 7032, DP No. 1076174, Parish Jondaryan, County Cooper; Lot 7021, DP No. 1024372, Parish Jondaryan,

Parish Jondaryan, County Cooper; Lot 7020, DP No. 1076175, Parish Jondaryan, County Cooper; Lot 7008, DP No. 1024076, Parish Wyangan, County Cooper; Lot 7007, DP No. 1024033, Parish Wyangan, County Cooper. New Area: 527.5 hectares.

County Cooper; Lot 1305, DP No. 751709,

#### NOWRA OFFICE

#### 5 O'Keefe Avenue (PO Box 309), Nowra NSW 2541 Phone: (02) 4428 9100 Fax: (02) 4421 2172

#### RESERVATION OF CROWN LAND

PURSUANT to section 87 of the Crown Lands Act 1989, the Crown Land specified in Column 1 of the Schedule hereunder, is reserved as specified opposite thereto in Column 2 of the Schedule

> TONY KELLY, M.L.C., Minister for Lands

Reserve No. 1012608 for

and public requirements,

rural services, tourism

the public purpose of access

purposes and environmental

and heritage conservation.

#### **SCHEDULE**

COLUMN 2

COLUMN 1

Land District: Kiama. Local Government Area:

Kiama.

Parishes: Kiama, Broughton, Terragong, Jamberoo, Wallaya, Coolangatta and Towns of Kiama and

Gerringong. County: Camden.

Locality: Kiama, being the Crown Land within the Kiama LGA as depicted on the plan of R.1012608 held by the Department of Lands.

Area: About 11,393 hectares. File No.: NA06 R 20.

Note: Existing reservations under the Crown Lands Act are not revoked.

#### RESERVATION OF CROWN LAND

PURSUANT to section 87 of the Crown Lands Act 1989, the Crown land specified in Column 1 of the Schedule hereunder is reserved as specified opposite thereto in Column 2 of the Schedule.

> TONY KELLY, M.L.C., Minister for Lands

Reserve No. 1012628 for

and public requirements,

rural services, tourism

the public purpose of access

purposes and environmental

and heritage conservation.

#### **SCHEDULE**

COLUMN 1

COLUMN 2

Land District: Kiama. Local Government Area: Shellharbour.

Parishes: Terragong, Jamberoo, Wollongong and Calderwood

County: Camden.

Locality: Shellharbour, being the Crown land within the Shellharbour LGA as depicted on the plan of R.1012628 held by the Department of Lands. Area: About 7600 hectares. File No.: NA06 R 21.

Note: Existing reservations under the Crown Lands Act are

not revoked.

#### NOTIFICATION OF CLOSING OF ROAD

IN pursuance of the provisions of the Roads Act 1993, the road hereunder specified is closed and the road ceases to be public road and the rights of passage and access that previously existed in relation to the road are extinguished.

> TONY KELLY, M.L.C., Minister for Lands

#### Description

Land District – Nowra; L.G.A. – Shoalhaven City.

Lot 1, DP 1103609 at Barringella, Parish Buangla and County St Vincent.

File No.: NA05 H 235.

Note: On closing, the land remains vested in Shoalhaven City Council as "Operational land" (31654).

#### **ORANGE OFFICE**

#### 92 Kite Street (PO Box 2146), Orange NSW 2800 Phone: (02) 6391 4300 Fax: (02) 6362 3896

#### **ERRATUM**

Notification

Declaration of Hunting on Public Lands Red Hill Crown Land

IN reference to the Notice which appeared in the Government Gazette No. 98 on 4 August 2006 at Folio 6092, the notification omitted the words "Schedule 1" in relation to the last dot point of the text. The dot point should have read:

Have written permission pursuant to the Game and Feral Animal Control Regulation 2004, Schedule 1, Clause 1 (1) from the Game Council of NSW.

This erratum now amends this error.

TONY KELLY, M.L.C., Minister for Lands

#### SYDNEY METROPOLITAN OFFICE

Level 12, Macquarie Tower, 10 Valentine Avenue, Parramatta 2150 (PO Box 3935, Parramatta NSW 2124)

> Phone: (02) 8836 5300 Fax: (02) 8836 5365

#### **ERRATUM**

IN the notification appearing in the Government Gazette of the 28 April 2006, Folio 2465, under the heading "Notification of Closing of Roads" in notes should read [1] On closing title for the land in Lot 1 remains vested in Sydney City Council as operational land.

> TONY KELLY, M.L.C., Minister for Lands

File No.: MN05H269.

#### APPOINTMENT OF CORPORATION TO MANAGE A RESERVE TRUST

PURSUANT to Section 95 of the Crown Lands Act, 1989, the corporation specified in Column 1 of the Schedule hereunder is appointed to manage the affairs of the reserve trust specified opposite thereto in Column 2, which is trustee of the reserve referred to in Column 3 of the Schedule.

> TONY KELLY, M.L.C., Minister for Lands

#### ESTABLISHMENT OF RESERVE TRUST

PURSUANT to Section 92(1) of the Crown Lands Act, 1989, the reserve trust specified in Column 1 of the Schedule hereunder is established under the name stated in that Column and is appointed as trustee of the reserve specified opposite thereto in Column 2 of the Schedule.

> TONY KELLY, M.L.C., Minister for Lands

#### **SCHEDULE**

Column 1 Billarong Park (Pt R71235) Reserve Trust

Column 2

Part Reserve 71235 at Narrabeen Lagoon (comprising Lot 7193 DP 752038) for Public Recreation

notified 16 June 1944. File Ref: MN02R42

#### **SCHEDULE**

Column 1

Column 2 Pittwater Council Billarong Park (Pt R71235) Reserve Trust

Column 3 Part Reserve 71235 at Narrabeen Lagoon (comprising Lot 7193 DP 752038) For Public Recreation notified 16 June 1944. File Ref: MN02R42

#### **TAMWORTH OFFICE**

25-27 Fitzroy Street (PO Box 535), Tamworth NSW 2340 Phone: (02) 6764 5100 Fax: (02) 6766 3805

#### NOTIFICATION OF CLOSING OF A ROAD

IN pursuance to the provisions of the Roads Act 1993, the road hereunder specified is closed and the land comprised therein ceases to be a public road and the rights of passage and access that previously existed in relation to the road are extinguished.

TONY KELLY, M.L.C., Minister for Lands

#### Description

Land District – Quirindi; L.G.A. – Liverpool Plains.

Road Closed: Lots 1, 2, 3, 4, 5, 6, 7 and 8 in Deposited Plan 1102933, Parishes Telford and Warrah, County Buckland.

File No.: TH05 H 425.

Note: On closing, title to the land comprised in Lots 1, 2, 3, 4, 5, 6, 7 and 8 will remain vested in the State of New South Wales as Crown Land.

#### TAREE OFFICE

98 Victoria Street (PO Box 440), Taree NSW 2430 Phone: (02) 6591 3500 Fax: (02) 6552 2816

#### NOTIFICATION OF CLOSING OF PUBLIC ROAD

IN pursuance of the provisions of the Roads Act 1993, the road hereunder described is closed and the land comprised therein ceases to be a public road and the rights of passage and access that previously existed in relation to the road are extinguished.

TONY KELLY, M.L.C., Minister for Lands

#### Description

Land District – Taree Local Government Area – Greater Taree

Road closed: Lots 1 and 2, DP 1103926 at Bootawa, Parish of Tinonee, County of Gloucester. File No. TE05 H 116

On closing, the land within lots 1 and 2 remains vested in the State of New South Wales as Crown land.

#### NOTIFICATION OF CLOSING OF PUBLIC ROAD

IN pursuance of the provisions of the Roads Act 1993, the road hereunder described is closed and the land comprised therein ceases to be a public road and the rights of passage and access that previously existed in relation to the road are extinguished.

TONY KELLY, M.L.C., Minister for Lands

#### Description

Land District – Gloucester Local Government Area – Great Lakes

Road closed: Lot 1, DP 1102424 at Tea Gardens. Parish of Coweambah, County of Gloucester. File No. TE06 H 16

Note: On closing, the land within Lot 1, DP 1102424 remains vested in Council as operational land for the purposes of the Local Government Act 1993. Council's Reference: Doc 842483.

#### ASSIGNMENT OF NAME TO A RESERVE TRUST

PURSUANT to clause 4 (3) of Schedule 8 to the Crown Lands Act 1989, the name specified in Column 1 of the Schedule hereunder is assigned to the reserve trust constituted as trustee of the reserve specified opposite thereto in Column 2 of the Schedule.

TONY KELLY, M.L.C., Minister for Lands

#### **SCHEDULE**

COLUMN 1 COLUMN 2

Capel Street Community Reserve No: 91369

(R91369) Reserve Trust Public Purpose: Community

Centre

Notified: 26 January 1979 Parish: Tuncurry County: Gloucester File No: TE06 R 56

#### ASSIGNMENT OF NAME TO A RESERVE TRUST

PURSUANT to clause 4 (3) of Schedule 8 to the Crown Lands Act 1989, the name specified in Column 1 of the Schedule hereunder is assigned to the reserve trust constituted as trustee of the reserve specified opposite thereto in Column 2 of the Schedule.

TONY KELLY, M.L.C., Minister for Lands

#### **SCHEDULE**

COLUMN 1

Smithtown Oval Reserve (R61565) Trust

COLUMN 2

Reserve No: 61565 Public Purpose: Public

Recreation

Notified: 22 November 1929 Parish: Cooroobongatti County: Dudley File No: TE80 R 428

# **Department of Natural Resources**

#### WATER MANAGEMENT ACT 2000

Order under Section 71Z

Access Licence Dealing Principles Order

New South Wales Murray and Lower Darling Regulated Rivers

PURSUANT to section 71Z of the Water Management Act 2000, I, IAN MACDONALD, M.L.C., Minister for Natural Resources, do by this Order suspend the types of dealings set out in the Schedule to this Order which would otherwise be permitted under Access Licence Dealing Principles or Access Licence Dealing Rules.

This Order takes effect on gazettal and is repealed on the repeal of the section 323 Order.

In this Order a reference to the "Section 323 Order" means the Order made under section 323 of the Water Management Act 2000, dated 18 October 2006 and published in the *New South Wales Government Gazette* on 20 October 2006 and amended by the further order under section 323, dated 25 October 2006 and published in the *New South Wales Government Gazette* on 27 October 2006.

Dated at Sydney, this 25th day of October 2006.

IAN MACDONALD, M.L.C., Minister for Natural Resources

#### **SCHEDULE**

Any assignment dealing under section 71T or section 71V from a licence to which the section 323 order applies except where the taking of the water by the assignor would be permitted pursuant to the section 323 Order.

#### WATER ACT 1912

AN application for a licence under section 10 of Part 2 of the Water Act 1912, as amended, has been received as follows:

GOULBURN GOLF CLUB LIMITED for a proposed 7.0 megalitre earthen bywash dam and pump (not on a watercourse) on Lot 231//750050, Parish of Towrang, County of Argyle, for the conservation of water and water supply for recreation purposes (tees and greens) and the irrigation of 24.0 hectares (fairways) (new licence – dam in excess of the MHRDC – not subject to the Hawkesbury Nepean Embargo) (Reference: 10SL056739) (GA2:493346).

Any inquiries regarding the above should be directed to the undersigned (telephone: [02] 9895 7194).

Written objections specifying grounds thereof must be lodged with the Department within 28 days of the date of this publication as prescribed by the Act.

WAYNE CONNERS, Natural Resource Project Officer, Compliance and Licensing Division

Department of Natural Resources, PO Box 3720, Parramatta NSW 2124.

#### WATER ACT 1912

APPLICATIONS under Part 2, within proclaimed (declared) local areas under section 5(4) of the Water Act 1912.

Applications for licences under section 10 for works within a proclaimed (declared) local area as generally described hereunder have been received from:

Unregulated Narran River Valley

Douglas John CALEY and Pamela Sydnee CALEY for a pump on the Narran River, Lot 17, DP 755060, Parish of Mungiladh, County of Narran, for irrigation of 162 hectares (lucerne and cereal crops) (replacing existing entitlement 80SL043603 – new license 80SL096201 – this is a replacement licence – there is no additional annual volumetric allocation) (GA2:494478).

Macquarie William GEORGE for 1 pump on the Barwon River, Lot 153, DP 751553, Parish of Brewarrina, County of Clyde, for water supply for stock and domestic purposes (new licence 80SL096255) (GA2:494479).

Any enquiries regarding the above should be directed to the undersigned (telephone: [02] 6764 6809).

Written objections to the application specifying grounds thereof, may be made by any statutory authority or local occupier within the proclaimed area and must be lodged with the Department's Office at Dubbo within twenty-eight (28) days as prescribed by the Act.

TONY HALL, Senior Natural Resource Officer (Resource Access)

Department of Natural Resources, PO Box 550, Tamworth NSW 2340.

# **Department of Primary Industries**

# APPOINTMENT OF MEMBERS TO THE ABORIGINAL REFERENCE GROUP

I, IAN MACDONALD, M.L.C., Minister for Primary Industries; hereby appoint the following persons to the Aboriginal Reference Group for three years from the date of this appointment.

ANDERSON, Leonard BURGESS, Robert David VOLTZ Robert BURGESS Robert BURGESS Robert BURGESS Robert BURGESS Robert BURGESS COOMBES, Lindon DUNCAN, Phillip KERR, Richard MOSELEY, Lillian NOLAN, Michael NYE. Ron PHILLIPS, William RYAN, Stephen SULTER, Maureen VOLTZ, David WOODS, Ian Paul

Dated this 16th day of October 2006

IAN MACDONALD, M.L.C., Minister for Primary Industries

#### FISHERIES MANAGEMENT ACT 1994

# FISHERIES MANAGEMENT (AQUACULTURE) REGULATION 2002

Notification under Section 163(7) of the Fisheries Management Act 1994, and Clause 33 of the Fisheries Management (Aquaculture) Regulation 2002

Notice of Receipt of Application for Aquaculture Lease

NSW Department of Primary Industries (DPI) advises an application has been received for a new aquaculture lease over public water land for the purpose of cultivating Sydney rock oysters. Location is Pambula Lake, described as follows:

• 0.8275 hectares over former oyster lease OL81/215 (AL05/029, if granted).

DPI is calling for written submissions from any person supporting or objecting to the oyster lease proposal, citing reasons for the support/objection. DPI is also calling for expressions of interest from persons or corporations interested in leasing the area specified above, for the purpose of aquaculture. An expression of interest must be in the form of a written response referring to lease number AL05/029 to be signed and dated with a return address. If additional expressions of interest are received, DPI may offer the area for leasing through a competitive public tender process, auction or ballot.

If granted the lease will be subject to standard covenants and conditions of an aquaculture lease and aquaculture permit, under the Fisheries Management Act 1994. Specific details of the proposed lease can be obtained, or enquiries made with DPI, Aquaculture Administration Section, Port Stephens on (02) 4982 1232. Objections or expressions of interest for consideration in the determination of the application must be received at the address below, within 30 days from the date of publication of this notification:

Director

Fisheries Conservation and Aquaculture Branch, Aquaculture Administration Section, Port Stephens Fisheries Centre, Locked Bag 1, Nelson Bay NSW 2315.

BILL TALBOT,
Director,
Fisheries Conservation and Aquaculture Branch,
Department of Primary Industries

# FISHERIES MANAGEMENT ACT 1994 FISHERIES MANAGEMENT (AQUACULTURE) REGULATION 2002

Notification under Section 163(7) of the Fisheries Management Act 1994 and Clause 33 of the Fisheries Management (Aquaculture) Regulation 2002

Notice of Receipt of Application for Aquaculture Lease

NSW Department of Primary Industries (DPI) advises an application has been received for a new aquaculture lease over public water land for the purpose of cultivating Sydney rock oysters. Location is Port Stephens, described as follows:

• 2.25 hectares over former oyster leases OL65/152 and OL92/020 (AL06/005, if granted).

DPI is calling for written submissions from any person supporting or objecting to the oyster lease proposal, citing reasons for the support/objection. DPI is also calling for expressions of interest from persons or corporations interested in leasing the area specified above, for the purpose of aquaculture. An expression of interest must be in the form of a written response referring to lease number AL06/005 to be signed and dated with a return address. If additional expressions of interest are received, DPI may offer the area for leasing through a competitive public tender process, auction or ballot.

If granted the lease will be subject to standard covenants and conditions of an aquaculture lease and aquaculture permit, under the Fisheries Management Act 1994. Specific details of the proposed lease can be obtained, or enquiries made with DPI, Aquaculture Administration Section, Port Stephens on (02) 4982 1232. Objections or expressions of interest for consideration in the determination of the application must be received at the address below, within 30 days from the date of publication of this notification:

Director.

Fisheries Conservation and Aquaculture Branch, Aquaculture Administration Section, Port Stephens Fisheries Centre, Locked Bag 1, Nelson Bay NSW 2315.

BILL TALBOT, Director, Fisheries Conservation and Aquaculture Branch, Department of Primary Industries

#### MINERAL RESOURCES

NOTICE is given that the following applications have been received:

#### EXPLORATION LICENCE APPLICATIONS

#### (06-4175)

No. 2879, MALACHITE RESOURCES NL (ACN 075 613 268), area of 84 units, for Group 1, dated 18 October, 2006. (Coffs Harbour Mining Division).

#### (06-4176)

No. 2880, MINCOR COPPER PTY LTD (ACN 120 024 777), area of 159 units, for Group 1, dated 18 October, 2006. (Cobar Mining Division).

#### (06-4188)

No. 2892, ILUKA RESOURCES LIMITED (ACN 008 675 018), area of 216 units, for Group 1, dated 19 October, 2006. (Broken Hill Mining Division).

#### (06-4190)

No. 2894, IRONBARK GOLD LIMITED (ACN 118751027), area of 260 units, for Group 1, dated 24 October, 2006. (Sydney Mining Division).

#### (06-4191)

No. 2895, FOUR POINTS EXPLORATION LIMITED (ACN 101 168 343), area of 100 units, for Group 1, dated 24 October, 2006. (Cobar Mining Division).

#### (06-4192)

No. 2896, JOHN SCHIEMER, area of 2 units, for Group 2, dated 26 October, 2006. (Singleton Mining Division).

#### (06-4193)

No. 2897, IRONBARK GOLD LIMITED (ACN 118751027), area of 4 units, for Group 1, dated 26 October, 2006. (Sydney Mining Division).

#### (06-4194)

No. 2898, ACTWAY PTY LIMITED (ACN 090 165 174), area of 100 units, for Group 1, dated 27 October, 2006. (Cobar Mining Division).

#### (06-4195)

No. 2899, NEWCREST OPERATIONS LIMITED (ACN 009 221 505), area of 88 units, for Group 1, dated 30 October, 2006. (Orange Mining Division).

#### (06-4196)

No. 2900, ST BARBARA LIMITED (ACN 009 165 066), area of 100 units, for Group 1, dated 30 October, 2006. (Orange Mining Division).

#### (06-4197)

No. 2901, ST BARBARA LIMITED (ACN 009 165 066), area of 35 units, for Group 1, dated 30 October, 2006. (Cobar Mining Division).

IAN MACDONALD, M.L.C., Minister for Mineral Resources NOTICE is given that the following applications have been granted:

#### **EXPLORATION LICENCE APPLICATIONS**

#### (06-228)

No. 2746, now Exploration Licence No. 6643, TECK COMINCO AUSTRALIA PTY LTD (ACN 091 271 911), Counties of Ashburnham, Kennedy and Narromine, Map Sheets (8432, 8532), area of 43 units, for Group 1, dated 10 October, 2006, for a term until 9 October, 2008.

#### (06-228)

No. 2746, now Exploration Licence No. 6644, TECK COMINCO AUSTRALIA PTY LTD (ACN 091 271 911), Counties of Ashburnham, Kennedy and Narromine, Map Sheets (8531, 8532), area of 38 units, for Group 1, dated 10 October, 2006, for a term until 9 October, 2008.

#### (06-236)

No. 2754, now Exploration Licence No. 6645, TRITTON RESOURCES LIMITED (ACN 100 095 494), County of Cowper, Map Sheet (8137), area of 67 units, for Group 1, dated 10 October, 2006, for a term until 9 October, 2008.

#### (06-4071)

No. 2776, now Exploration Licence No. 6647, KINGSREEF PTY LTD (ACN 083 553 968), Counties of Buccleuch, Selwyn and Wynyard, Map Sheets (8526, 8527), area of 79 units, for Group 1, dated 19 October, 2006, for a term until 18 October, 2008.

#### (06-4095)

No. 2801, now Exploration Licence No. 6649, BLACK RANGE MINERALS LIMITED (ACN 009 079 047), Counties of Harden and King, Map Sheets (8628, 8629), area of 100 units, for Group 1, dated 19 October, 2006, for a term until 18 October, 2008.

#### MINING LEASE APPLICATIONS

#### (T02-0385)

Singleton No. 216, now Mining Lease No. 1584 (Act 1992), SONSHEL PTY LTD (ACN 079 550 431), Parish of Gloucester, County of Gloucester, Map Sheet (9333-4-N), area of 17.141 hectares, to mine for limestone, dated 16 August, 2006, for a term until 15 August, 2027.

#### (04-2177)

Singleton No. 254, now Mining Lease No. 1587 (Act 1992), CENTENNIAL NEWSTAN PTY LIMITED (ACN 101 508 865), Parish of Awaba, County of Northumberland, Map Sheet (9232), area of 3 hectares, to mine for coal, dated 23 October, 2006, for a term until 22 October, 2027.

IAN MACDONALD, M.L.C., Minister for Mineral Resources

NOTICE is given that the following applications have been withdrawn:

#### **EXPLORATION LICENCE APPLICATIONS**

(06-133)

No. 2711, AURORA RESOURCES PTY LTD (ACN 118 050 687), County of Gipps, Map Sheet (8230). Withdrawal took effect on 31 October, 2006.

(06-134)

No. 2712, AURORA RESOURCES PTY LTD (ACN 118 050 687), County of Harden, Map Sheets (8528, 8529). Withdrawal took effect on 31 October, 2006.

(06-4148)

No. 2851, ILUKA RESOURCES LIMITED (ACN 008 675 018), Counties of Caira and Taila, Map Sheets (7528, 7529). Withdrawal took effect on 18 October, 2006.

(06-4179)

No. 2883, ST BARBARA LIMITED (ACN 009 165 066), County of Gregory, Map Sheet (8335). Withdrawal took effect on 31 October, 2006.

(06-4180)

No. 2884, ST BARBARA LIMITED (ACN 009 165 066), County of Gregory, Map Sheets (8335, 8336, 8436). Withdrawal took effect on 31 October, 2006.

IAN MACDONALD, M.L.C., Minister for Mineral Resources

NOTICE is given that the following applications for renewal have been received:

(T98-1005)

Exploration Licence No. 5542, ILUKA RESOURCES LIMITED (ACN 008 675 018), area of 12 units. Application for renewal received 27 October, 2006.

(T98-1007)

Exploration Licence No. 5544, ILUKA RESOURCES LIMITED (ACN 008 675 018), area of 66 units. Application for renewal received 27 October, 2006.

(T02-0374)

Exploration Licence No. 6355, SUE DOLORES MARTIN, area of 19 units. Application for renewal received 25 October, 2006.

IAN MACDONALD, M.L.C., Minister for Mineral Resources

#### RENEWAL OF CERTAIN AUTHORITIES

NOTICE is given that the following authorities have been renewed:

(06-3543)

Exploration Licence No. 2033, CLIMAX AUSTRALIA PTY LIMITED (ACN 002 164 598), County of Bathurst, Map Sheets (8630, 8730), area of 42 units, for a further term until 6 July, 2007. Renewal effective on and from 24 October, 2006.

(T03-1007)

Exploration Licence No. 6221, NEW SOUTH RESOURCES LIMITED (ACN 119557416), Counties of Bligh, Lincoln and Wellington, Map Sheet (8733), area of 43 units, for a further term until 30 March, 2008. Renewal effective on and from 29 June, 2006.

(T03-0995)

Exploration Licence No. 6228, HELIX RESOURCES LIMITED (ACN 009 138 738), Counties of Cunningham and Kennedy, Map Sheets (8332, 8432), area of 52 units, for a further term until 14 April, 2008. Renewal effective on and from 24 October, 2006.

(T04-0023)

Exploration Licence No. 6313, AUZEX RESOURCES LIMITED (ACN 106 444 606), Counties of Clarke, Gough and Gresham, Map Sheets (9237, 9238, 9338), area of 50 units, for a further term until 30 September, 2008. Renewal effective on and from 26 October, 2006.

IAN MACDONALD, M.L.C., Minister for Mineral Resources

#### REFUSAL OF APPLICATION FOR RENEWAL

NOTICE is given that the application for renewal in respect of the following authority has been refused:

(T03-0972)

Exploration Licence No. 6222, AURICULA MINES PTY LIMITED (ACN 108 362 027), County of Blaxland, Map Sheet (8032), area of 46 units. The authority ceased to have effect on 31 October, 2006.

IAN MACDONALD, M.L.C., Minister for Mineral Resources

#### TRANSFER

(T03-1008)

Exploration Licence No. 6226, formerly held by BIG SKY HOLDINGS PTY LIMITED (ACN 108 476 384) has been transferred to DEFIANCE RESOURCES LTD (ACN 119 700 220). The transfer was registered on 27 October, 2006.

IAN MACDONALD, M.L.C., Minister for Mineral Resources

#### PLANT DISEASES ACT 1924

Revocation of Appointment and Reappointment

- I, B D BUFFIER, Director-General of New South Wales Department of Primary Industries:
- (a) pursuant to section 47(1)(b)(i) of the Interpretation Act 1987, hereby revoke that portion of the appointment published in New South Wales Government Gazette No. 51 of 6 May 2005 at page 1602 that relates to 'Herman HARFOD'; and
- (b) pursuant to section 11(1) of the Plant Diseases Act 1924 ('the Act'), hereby appoint Herman William HARFORD as an inspector under the Act.

Dated this 30th day of October 2006.

B. D. BUFFIER, Director-General NSW Department of Primary Industries

#### PLANT DISEASES ACT 1924

Revocation of Appointments and Reappointment

- I, B D BUFFIER, Director-General of New South Wales Department of Primary Industries:
- (a) pursuant to section 47(1)(b)(i) of the Interpretation Act 1987, hereby revoke those portions of the appointments published in New South Wales Government Gazette No. 122 of 7 October 2005 at pages 8672 and 8673 that relate to 'CAPPELLO, Ottopino' and 'McCAULEY, Gary' and any appointment revived as a result of their revocation;

- (b) pursuant to section 47(1)(b)(i) of the Interpretation Act 1987, hereby revoke that portion of the appointment published in New South Wales Government Gazette No. 154 of 27 September 2002 at page 8401 that relates to 'Emma LOWRIE', and any appointment revived as a result of its revocation; and
- (c) pursuant to section 11(1) of the Plant Diseases Act 1924 ('the Act'), hereby appoint the persons named in the Schedule as inspectors under the Act.

#### **SCHEDULE**

CAPPELLO, Ottorino Robert LOWRIE, Emma-Jane MACAULEY, Gary James

Dated this 30th day of October 2006.

B. D. BUFFIER, Director-General NSW Department of Primary Industries

#### **RURAL LANDS PROTECTION ACT 1998**

Appointment of Administrator to the Milparinka Rural Lands Protection Board

#### Order

I, IAN MACDONALD, M.L.C., Minister for Primary Industries, pursuant to section 218(1) of the Rural Lands Protection Act 1998, hereby appoint the HON GARRY BRUCE WEST as administrator of all the functions of the Milparinka Rural Lands Protection Board.

Dated this 1st day of November 2006.

IAN MACDONALD, M.L.C., Minister for Primary Industries

# Roads and Traffic Authority

#### ROADS ACT 1993

#### **ORDER**

#### Transfer of a Crown Road to a Council

IN pursuance of the provisions of Section 151, Roads Act 1993, the Crown road specified in Schedule 1 is transferred to the Roads Authority specified in Schedule 2, hereunder, as from the date of publication of this notice and as from that date, the road specified in Schedule 1 ceases to be a Crown road.

TONY KELLY, M.L.C., Minister for Lands

#### SCHEDULE 1

The Crown Public Road east of Lots 84, 59, 30, 65, 83 and 113 DP 755416 and north of Lots 30, 52 and 65 DP 755416, Parish of Botobolar, County of Phillip.

#### SCHEDULE 2

Road Authority: Mid-Western Shire Council. File Reference: W390985. Council's Reference: GG P1856211.

#### **ROADS ACT 1993**

#### **ORDER**

#### Transfer of a Crown Road to a Council

IN pursuance of the provisions of Section 151, Roads Act 1993, the Crown road specified in Schedule 1 is transferred to the Roads Authority specified in Schedule 2, hereunder, as from the date of publication of this notice and as from that date, the road specified in Schedule 1 ceases to be a Crown road.

TONY KELLY, M.L.C., Minister For Lands

#### SCHEDULE 1

The Crown Public Road south of Lot 78 DP 755427 and the section of Crown Road running east-west through Lot 78 DP 755427, Parish of Derale, County of Phillip.

#### SCHEDULE 2

Road Authority: Mid-Western Shire Council. File Reference: W390986. Council's Reference: GG P1856211.

#### **ROAD TRANSPORT (GENERAL) ACT 2005**

Notice under Clause 20 the Road Transport (Mass, Loading and Access) Regulation, 2005

TAMWORTH REGIONAL COUNCIL in pursuance of Division 4 of Part 2 of the Road Transport (Mass, Loading, Access) Regulation 2005, by this Notice, specify the routes and areas on or in which B-Doubles may be used subject to any requirements or conditions set out in the Schedule.

Signed by General Manager Tamworth Regional Council (by delegation from the Minister for Roads) 31 October 2006

**SCHEDULE** 

#### 1. Citation

This Notice may be cited as Tamworth Regional Council B-Double Route

Notice No 07/2006

#### 2. Commencement

This Notice takes effect on the date of gazettal.

#### 3. Effect

This Notice remains in force from 7.00am Saturday 4 November 2006 until 11.00 am Saturday 4 November 2006 unless it is amended or repealed earlier.

#### 4. Application

This Notice applies to those B-Double vehicles which comply with Schedule 1 of the Road Transport (Mass, Loading and Access) Regulation 2005 and Schedule 4 of the Road Transport (Vehicle Registration) Regulation 1998.

#### 5. Routes

Type	Road No	Road Name	Starting Point	Finishing Point	Conditions
25		Henry Street, Barraba	MR63	Fitzroy Street	7-11 am on 4/11/06
25		Fitzroy Street, Barraba	Henry Street	MR63	7-11 am on 4/11/06

#### **ROAD TRANSPORT (GENERAL) ACT 2005**

Notice under Clause 20 the Road Transport (Mass, Loading and Access) Regulation, 2005

CLARENCE VALLEY COUNCIL in pursuance of Division 4 of Part 2 of the Road Transport (Mass, Loading, Access) Regulation 2005, by this Notice, specify the routes and areas on or in which B-Doubles may be used subject to any requirements or conditions set out in the Schedule.

Signed by

Mr Stuart McPherson General Manager Clarence Valley Council (by delegation from the Minister for Roads) 31 October 2006

**SCHEDULE** 

#### 1. Citation

This Notice may be cited as Clarence Valley Council B-Double Route Notice No 01/2006

#### 2. Commencement

This Notice takes effect on the date of gazettal.

#### 3. Effect

This Notice remains in force until 30 April 2008 unless it is amended or repealed earlier.

#### 4. Application

This Notice applies to those B-Double vehicles which comply with Schedule 1 of the Road Transport (Mass, Loading and Access) Regulation 2005 and Schedule 4 of the Road Transport (Vehicle Registration) Regulation 1998.

#### 5. Routes

Type	Road No	Road Name	Starting Point	Finishing Point	Conditions
25		Pound Street, Grafton	Villiers Street	Duke Street	

#### **ROAD TRANSPORT (GENERAL) ACT 2005**

Notice under Clause 20 the Road Transport (Mass, Loading and Access) Regulation, 2005

CLARENCE VALLEY COUNCIL in pursuance of Division 4 of Part 2 of the Road Transport (Mass, Loading, Access) Regulation 2005, by this Notice, specify the routes and areas on or in which B-Doubles may be used subject to any requirements or conditions set out in the Schedule.

Signed by

Mr Stuart McPherson General Manager

31 October 2006

Clarence Valley Council

(by delegation from the Minister for Roads)

**SCHEDULE** 

#### 1. Citation

This Notice may be cited as Clarence Valley Council B-Double Route Notice No 02/2006

#### 2. Commencement

This Notice takes effect on the date of gazettal.

This Notice remains in force until 30 September 2010 unless it is amended or repealed earlier.

#### 4. Application

This Notice applies to those B-Double vehicles which comply with Schedule 1 of the Road Transport (Mass, Loading and Access) Regulation 2005 and Schedule 4 of the Road Transport (Vehicle Registration) Regulation 1998.

#### 5. Routes

Type	Road No	Road Name	Starting Point	Finishing Point	Conditions
25		Villiers Street, Grafton	Fitzroy Street	Dobie Street	
25		Dobie Street, Grafton	Villiers Street	Prince Street	

#### **ROADS ACT 1993**

# LAND ACQUISITION (JUST TERMS COMPENSATION) ACT 1991

Notice of Compulsory Acquisition of Land at Baulkham Hills, Carlingford, Winston Hills and West Pennant Hills in the Baulkham Hills Shire Council area

THE Roads and Traffic Authority of New South Wales by its delegate declares, with the approval of Her Excellency the Governor, that the land described in Schedule 1 and the interest in land described in Schedule 2 below are acquired by compulsory process under the provisions of the Land Acquisition (Just Terms Compensation) Act 1991 for the purposes of the Roads Act 1993.

T D Craig

Manager, Compulsory Acquisition & Road Dedication Roads and Traffic Authority of New South Wales

#### SCHEDULE 1

ALL those pieces or parcels of land situated in the Baulkham Hills Shire Council area, Parishes of Field of Mars and Castle Hill and County of Cumberland, shown as:

Lot 8 Deposited Plan 872526, being part of the land in Certificate of Title 1/842860;

Lot 2 Deposited Plan 1087470, being part of the land in Certificate of Title 15/237124;

Lot 25 Deposited Plan 875893, being part of the land in Certificate of Title 11/842944;

Lot 26 Deposited Plan 875893, being part of the land in Certificate of Title 11/842944; and

Lot 10 Deposited Plan 841778, being the whole of the land in Certificate of Title 10/841778;

excluding any existing easements from the compulsory acquisition of the lots listed above.

The land is said to be in the possession of Baulkham Hills Shire Council.

ALSO all those pieces or parcels of public road situated in the Baulkham Hills Shire Council area, Parishes of Field of Mars and Castle Hill and County of Cumberland, shown as:

Lot 6 Deposited Plan 872526, being part of the land remaining in Certificate of Title Volume 10256 Folio 11;

Lot 23 Deposited Plan 875893, being part of the land remaining in Certificates of Title Volume 4579 Folios 21 and 22;

Lot 14 Deposited Plan 875681, being part of the land remaining in Certificate of Title Volume 10107 Folio 110; and

Lot 18 Deposited Plan 879078, being part of the land remaining in Certificates of Title Volume 5235 Folio 157 and 1/632278.

The land is said to be in the possession of Baulkham Hills Shire Council.

AND ALSO all that piece of parcel of land situated in the Baulkham Hills Shire Council area, Parish of Field of Mars and County of Cumberland, shown as:

Lot 9 Deposited Plan 877235 unlimited in height and depth, being part of a public road notified in Government Gazette No 123 of 6 November 1963 on page 3629 and Crown land, and said to be in the possession of Baulkham Hills Shire Council and the Crown.

#### SCHEDULE 2

An easement in gross for access, as provided by Section 88A and Schedule 4A of the Conveyancing Act 1919, over the site shown as "proposed right of access variable width" and designated by the letter [S] on Deposited Plan 875893, affecting part of the land in Certificate of Title 11/842944.

The land is said to be in the possession of Baulkham Hills Shire Council.

(RTA Papers: FPP 6M2808; RO F2/31.12364 & F2/31.12363)

#### **Other Notices**

#### ASSOCIATIONS INCORPORATION ACT 1984

Cancellation of Incorporation pursuant to Sections 55A and 55B

TAKE notice that the incorporation of the following associations is cancelled by this notice pursuant to sections 55A and 55B of the Associations Incorporation Act 1984.

Cancellation is effective as at the date of gazettal.

Inner Wheel Club of Toukley Inc Y0381928

Range Riders Incorporated Inc9882684

Options Youth Housing Association Inc Y0421702

Ford 'F' Series Club of N.S.W. Incorporated Y2772407

Inner Wheel Club o Parkes Inc Y0371344

Lightning Ridge Meals on Wheels Service Inc Y1267721

Newcastle District Tenpin Bowling Association Incorporated Y2529220

Lutheran Primary School Wagga Wagga Incorporated Y0756415

Jewish Christian Bible Fellowship Incorporated Y2559845

Wagga Wagga Women's Refuge Committee Inc Y0157344

South Coast Begonia Society Incorporated Y2868143

Oakleigh Park Tennis Club Inc Y1203218

Far North West Cricket Council Inc Y0385034

Safety House Australia Incorporated Y1678302

Mulbring Valley Landcare Group Inc Y1610301

Neuromyotomy Society Incorporated Y1942709

New England Sporting Club Incorporated Y1730435

Dubbo Gymnastic Association Incorporated INC9875877

Bankstown Amateur Movie Makers Inc Y0911338

Coloured Mohair Goat Breeders of Australia Incorporated INC9875571

Central Coast Theatre Company Incorporated Y3059913

Tourism Singleton Incorporated INC3472984

Environmental Law Alliance Worldwide - Australia Incorporated Y1290632

Ladies' College Alumni Association NSW Incorporated INC9875668

Norcross Staff Social Club Incorporated Inc9875133

Tuncurry Pre School Incorporated Y1395416

Inner Wheel Club of Bankstown Inc Y0403312

Walcha Youth Hall Association Incorporated Y1740529

The Shop Women & Childrens Centre Incorporated Y0626040

Evans Head Garden Club Incorporated INC9876509

Dubbo City Church Incorporated Y2475805

Magnolia Committee Incorporated INC9876242

Middle Harbour Heron Sailing Club Incorporated Y2224544

Windsock Flying Club Incorporated Y1978728

Hunter Prime Stock Association Incorporated INC9879979

Glen Innes Fine Arts and Craft Society Incorporated INC9875283

Mentoring Missions International Incorporated INC9882884

Pacific Palms Promotional Group Incorporated Y2243343

Yarra Bay Eucharistic Prayer Community Inc Y0605541

Tweed Rivers Owners and Trainers Association Inc INC9875259

Australian Radio Amateurs Advancement Association Incorporated Y2214940

Aviation Futures (Coffs Harbour) Incorporated Y3025447

Coffs District Ex-naval & Mariners Association Incorporated INC9876083

Supermarket Association of Australia Incorporated Y2024848

Australian Hebei Association Incorporated INC9882418

Women's Bowls Australia Incorporated Y1242646

Upper Murray Catchment Network Incorporated Y2722525

Dated: 31 October 2006.

CHRISTINE GOWLAND,
Manager,
Financial Analysis Branch,
Registry of Co-operatives and Associations,
Office of Fair Trading,
Department of Commerce

#### **ASSOCIATIONS INCORPORATION ACT 1984**

Cancellation of Incorporation pursuant to Sections 55A and 55B

TAKE notice that the incorporation of the following associations is cancelled by this notice pursuant to sections 55A and 55B of the Associations Incorporation Act 1984.

Cancellation is effective as at the date of gazettal.

Inner Wheel Club of Young Inc Y0411412

Sapphire Lounge Singers Incorporated INC9881554

Parkes/forbes Youth Support Service Incorporated Y1978826

Burgoon Landcare Group Incorporated Y2735610

Animals Healing Humans Association Incorporated INC9882875

Sutherland District Chamber of Commerce & Industry Incorporated Y2404101

The Inverell Horticultural Garden Club Inc Y1720831

Forresters Beach Indoor Swim Club Incorporated INC9875194

Abalone Industry Association of New South Wales Incorporated Y2471523 Mt. George Landcare Association Incorporated Y2335140

Fairfield United Old Age & Invalid Pensioners Welfare Fund Incorporated Y2236926

Northaids Incorporated Y1976636

Yaraconie Indigenous Diving Association Incorporated INC9880754

Australia-Indonesia Association of Coffs Harbour Incorporated INC9882927

Shotball Australia Incorporated Y2982736

Dated: 1 November 2006.

# CHRISTINE GOWLAND, Manager, Financial Analysis Branch, Registry of Co-operatives and Associations, Office of Fair Trading, Department of Commerce

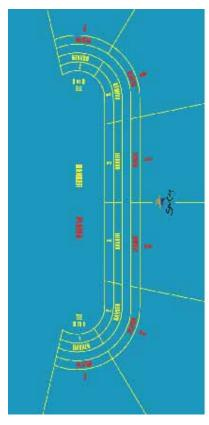
#### **CASINO CONTROL ACT 1992**

#### Order

PURSUANT to section 66(1) of the Casino Control Act 1992, the Casino Control Authority does, by this Order, approve the following amendments to the rules for the playing of the game of "Baccarat" in the casino operated by Star City Pty Limited under licence granted by the Casino Control Authority on 14 December 1994:

- (1) Amendments to the rules for the playing of "Baccarat"
  - (a) Baccarat sub-rule 2.2 is repealed and in substitution therefor, the following new sub-rule 2.2 is approved:
    - 2.2 The layout cloth covering the table shall display the name and/or logo of the casino, shall have areas designated for the placement of wagers by both seated and standing players and shall be marked in a manner substantially similar to that shown in diagram "A", "B", "C", "D", "E", "F", "G", "H", "I" or "J" and having numbered spaces for between 6 and 14 seated players.
  - (b) Baccarat sub-rule 5.5 is repealed and in substitution therefor, the following new sub-rule 5.5 is approved:
    - 5.5 Where the layout in use is A, B, C, D, F, G, H, I or J, a casino supervisor may permit up to three players to wager on any one wagering area of the layout.
  - (c) Baccarat sub-rule 8.2 is repealed and in substitution therefor, the following new sub-rule 8.2 is approved:
    - 8.2 The card shoe shall be retained by the dealer except when 'Method D' or 'Method E' is in use, providing that 'Method D' or 'Method E' are only conducted on a table layout marked in a manner substantially similar to that shown in diagrams 'C', 'E' or 'J' and Surveillance and an inspector are informed prior to either 'Method D' or "Method E' being used.
  - (d) The following new Diagram "J" is approved:

#### DIAGRAM J BACCARAT LAYOUT



This Order shall take effect on and from the date of publication.

Signed at Sydney, this 1st day of November 2006.

BRIAN FARRELL, Chief Executive, for and on behalf of the Casino Control Authority

#### **GAS SUPPLY ACT 1996**

Application for Gas Supplier Authorisation

Invitation to comment

THE Tribunal has received an application for a gas retail supplier's authorisation under the Gas Supply Act 1996 from Australian Power and Gas (NSW) Pty Ltd (ACN 116 613 435) to operate in New South Wales.

The Tribunal seeks public submissions on this application. Submissions should address the assessment criteria contained in the Gas Supply Act 1996.

All submissions should reach the Tribunal by Monday, 18 December 2006. Please direct enquiries to Mr Gary Drysdale on (02) 9290 8477. Ref No. 06/453

3 November 2006.

JAMES P. COX, Chief Executive Officer and Full Time Tribunal Member, Independent Pricing and Regulatory Tribunal

PO Box Q290, QVB Post Office NSW 1230

#### **GEOGRAPHICAL NAMES ACT 1966**

Notice of proposal to amend Address Locality Boundaries within the Cabonne Local Government Area

PURSUANT to the provisions of section 10 of the Geographical Names Act 1966, the Geographical Names Board hereby notifies that it has this day amended the address locality boundaries in the Cabonne Local Government Area as shown on map GNB3691-1.

The assigned names for fifty six address localities in the Cabonne Local Government Area are; Amaroo, Baldry, Belgravia, Bocobra, Boomey, Boree, Borenore, Bowan Park, Bumberry, Byng, Cadia, Canobolas, Canowindra, Cargo, Clergate, Clifton Grove, Cudal, Cumnock, Emu Swamp, Eugowra, Eurimbla, Forest Reefs, Four Mile Creek, Garra, Gooloogong, Gowan, Gumble, Guyong, Kangaroobie, Kerrs Creek, Larras Lee, Lewis Ponds, Lidster, Lower Lewis Ponds, Mandagery, Manildra, March, Molong, Moorbel, Mullion Creek, Mullundry, Murga, Nashdale, Nyrang Creek, Obley, Ophir, Orange, Spring Hill, Spring Terrace, Springside, Summer Hill Creek, Toogong, Vittoria, Waldegrave, Windera, Yeoval.

The position and extent of these features is recorded and shown within the Geographical Names Register of New South Wales. This information can be accessed through the Board's web site at www.gnb.nsw.gov.au.

WARWICK WATKINS, Chairperson

Geographical Names Board, PO Box 143, Bathurst NSW 2795

#### **GEOGRAPHICAL NAMES ACT 1966**

PURSUANT to the provisions of section 10 of the Geographical Names Act 1966, the Geographical Names Board has this day assigned the geographical name listed hereunder. GNB 5136

Assigned Name: Sir Roden Cutler VC Rest Area.

Designation: Reserve.

L.G.A.: Liverpool City Council.

Parish: St Luke.
County: Cumberland.
L.P.I. Map: Liverpool.
1:100,000 Map: Penrith 9030.
Reference: GNB 5136.

The position and the extent for this feature is recorded and shown within the Geographical Names Register of New South Wales. This information can be accessed through the Board's Web Site at www.gnb.nsw.gov.au.

> WARWICK WATKINS, Chairperson

Geographical Names Board, PO Box 143, Bathurst NSW 2795.

#### **LOCAL GOVERNMENT ACT 1993**

Mudgee Water Supply Augmentation

Vesting of land and interests in land in Mid-Western Regional Council

THE Minister for Energy and Utilities of the State of New South Wales, declares that the land and interests in land described in the Schedule hereto, which were acquired for the purpose of the Mudgee Water Supply Augmentation Scheme, are vested in Mid-Western Regional Council.

FRANK ERNEST SARTOR, M.P., Minister for Energy and Utilities

#### **SCHEDULE**

Land

Lot 1 in Deposited Plan 1048740.

Lot 1 in Deposited Plan 1054877.

Interest in Land

Easement rights as described under the heading Water Pipeline in Memorandum E931212 filed in the Office of Land and Property Information NSW over the site shown in:

Deposited Plan 1048739 (SB55298) as "C' PROPOSED EASEMENT FOR WATER PIPELINE 5 WIDE'.

Deposited Plan 1048740 (SB55299) as "C' PROPOSED EASEMENT FOR WATER PIPELINE 5 WIDE'.

"E' PROPOSED EASEMENT FOR WATER PIPELINE 5 WIDE'.

"D' PROPOSED EASEMENT FOR WATER PIPELINE 5 WIDE'.

DoC Reference: 244.

#### NATIONAL PARKS AND WILDLIFE ACT 1974

Wisemans Ferry Historic Site

Draft Plan of Management

A draft plan of management for Wisemans Ferry Historic Site has been prepared and is on public exhibition until 12 February 2007.

Copies of the plan are available free of charge from the Information Centre, Bobbin Head, Ku-ring-gai Chase National Park (ph 9472 9322). The plan may also be viewed at the Hornbsy Council offices, 28-44 George Street, Hornsby; Dural Library, Pellitt Lane, Dural; and on the NPWS website: www.nationalparks.nsw.gov.au.

Written submissions on the plan must be received by the Lower Hawkesbury Area Manager, Sydney North Region, NPWS, PO Box 3056, Asquith NSW 2077 by 12 February 2007.

All submissions received by NPWS are a matter of public record and are available for public inspection upon request to NPWS. Your comments on this draft plan may contain information that is defined as "personal information" under the NSW Privacy and Personal Information Protection Act 1998. The submission of personal information with your comments is voluntary.

#### SYDNEY WATER ACT 1994

# LAND ACQUISITION (JUST TERMS COMPENSATION) ACT 1991

Notice of Compulsory Acquisition of Land and Easements at Riverwood in the Local Government Area of Canterbury

SYDNEY Water Corporation declares, with the approval of Her Excellency the Governor, that the land described in the First Schedule hereto and that the interests in land described in the Second and Third Schedules hereto, are acquired by compulsory process under the provisions of the Land Acquisition (Just Terms Compensation) Act 1991, for the purpose of the Sydney Water Act 1994.

Dated at Sydney, this 26th day of October 2006.

Signed for Sydney Water
Corporation by its Attorneys
Jeffrey Francis COLENSO and
Kevin Andrew HANLEY who
hereby state at the time of executing this instrument have no notice of the revocation of the Power of Attorney
Registered No. 323, Book 4465,
under the Authority of which this
instrument has been executed.

Signed-J. Colenso
Signed-K. Hanley

#### SCHEDULE 1

All that piece or parcel of land in the Local Government Area of Canterbury, Parish of St George, County of Cumberland and State of New South Wales, having an area of 208.1 square metres, being that part of Lot 1, DP 818407 shown as Lot 1, Deposited Plan 1086017.

#### SCHEDULE 2

Easement for access purposes more fully described in Memorandum 7158333L lodged at the Department of Lands (Division of Land and Property Information) NSW, Sydney, over all that piece or parcel of land having an area of 2142 square metres in the Local Government Area of Canterbury, Parish of St George, County of Cumberland and State of New South Wales, as shown on Deposited Plan 1086017 as "(A) PROPOSED EASEMENT FOR ACCESS PURPOSES VARIABLE WIDTH 2142 square metres", being part of Lot 2 in Deposited Plan 1086017.

#### SCHEDULE 3

Easement for access and services more fully described in Memorandum 7158335G lodged at the Department of Lands (Division of Land and Property Information) NSW, Sydney over all that piece or parcel of land having an area of 58.6 square metres in the Local Government Area of Canterbury, Parish of St George, County of Cumberland and State of New South Wales, as shown on Deposited Plan 1086017 as "PROPOSED EASEMENT FOR SERVICES VARIABLE WIDTH 58.6 square metres", being part of Lot 2 in Deposited Plan 1086017.

Sydney Water Reference: 2003/06136F.

#### **SYDNEY WATER ACT 1994**

# LAND ACQUISITION (JUST TERMS COMPENSATION) ACT 1991

Notice of Compulsory Acquisition of Land and Easements at Blaxland in the Local Government Area of Blue Mountains

SYDNEY Water Corporation declares, with the approval of Her Excellency the Governor, that all of the estate and interests including native title interests, if any, in the land described in the First Schedule hereto and that the interests including to the extent necessary native title interests, if any, in land described in the Second, Third and Fourth Schedules hereto are acquired by compulsory process under the provisions of the Land Acquisition (Just Terms Compensation) Act 1991, for the purpose of the Sydney Water Act 1994.

Dated at Sydney, this 26th day of October 2006.

Signed for Sydney Water
Corporation by its Attorneys
Jeffrey Francis COLENSO and
Kevin Andrew HANLEY who
hereby state at the time of executing)
this instrument have no notice of the)
revocation of the Power of Attorney
Registered No. 323, Book 4465,
under the Authority of which this
instrument has been executed.

#### SCHEDULE 1

All that piece or parcel of land in the Local Government Area of Blue Mountains, Parish of Strathdon, County of Cook and State of New South Wales, being Lot 1 in Deposited Plan 1074482, having an area of 286 square metres, being part of Lot 2 in DP 703349.

#### SCHEDULE 2

An easement for access, electricity purposes, sewerage purposes, telecommunications purposes and water supply purposes more fully described in Memorandum 7158335G lodged at the Department of Lands (Division of Land and Property Information NSW), Sydney, over all that piece or parcel of land having an area of 1182 square metres in the Local Government Area of Blue Mountains, Parish of Strathdon, County of Cook and State of New South Wales, being the land shown on Deposited Plan 1074482 as "(A) PROPOSED EASEMENT FOR SEWERAGE PURPOSES AND SERVICES VARIABLE WIDTH" over Lot 1, DP 703349 and Lot 2, DP 1074482, being part of Lot 2, DP 703349.

#### SCHEDULE 3

An easement for sewerage purposes more fully described in Memorandum 7158328D lodged at the Department of Lands (Division of Land and Property Information NSW), Sydney, over all that piece or parcel of land having an area of 974 square metres in the Local Government Area of Blue Mountains, Parish of Strathdon, County of Cook and State of New South Wales, being the land shown on Deposited Plan 1074482 as "(B) PROPOSED EASEMENT FOR SEWERAGE PURPOSES 3 WIDE" over Lot 1, DP 703349.

#### **SCHEDULE 4**

An easement for access purposes more fully described in Memorandum 7158333L lodged at the Department of Lands (Division of Land and Property Information NSW), Sydney, over all that piece or parcel of land having an area of 6.6 square metres in the Local Government Area of Blue Mountains, Parish of Strathdon, County of Cook and State of New South Wales, being the land shown on Deposited Plan 1074482 as "(C) PROPOSED EASEMENT FOR ACCESS 4 WIDE" over Lot 2, DP 1074482, being part of Lot 2, DP 703349.

Sydney Water Reference: 2005/01453F.

#### **SYDNEY WATER ACT 1994**

# LAND ACQUISITION (JUST TERMS COMPENSATION) ACT 1991

Notice of Compulsory Acquisition of Land at Saint Helens Park in the Local Government Area of Campbelltown

SYDNEY Water Corporation declares, with the approval of Her Excellency the Governor, that the land described in the First Schedule hereto is acquired by compulsory process under the provisions of the Land Acquisition (Just Terms Compensation) Act 1991, for the purpose of the Sydney Water Act 1994.

Dated at Sydney, this 26th day of October 2006.

Signed for Sydney Water )	
Corporation) by its Attorneys )	
Jeffrey Francis COLENSO and )	
Kevin Andrew HANLEY who )	Signed-J. Colenso
hereby state at the time of executing)	
this instrument have no notice of the )	
revocation of the Power of Attorney )	Signed-K. Hanley
Registered No. 323, Book 4465,	
under the Authority of which this )	
instrument has been executed. )	

#### SCHEDULE 1

All that piece or parcel of land in the Local Government Area of Campbelltown City, Parish Menangle, County of Cumberland and State of New South Wales, being Lot 1, Deposited Plan 1072987, having a total area of 23.6 square metres, being part of Lot 7221 in Deposited Plan 868731.

Sydney Water Reference: 2004/01388F.

# **TENDERS**

# **Department of Commerce**

#### SUPPLIES AND SERVICES FOR THE PUBLIC SERVICE

Information in relation to the Department of Commerce proposed, current and awarded tenders is available on:

http://www.tenders.nsw.gov.au

# PRIVATE ADVERTISEMENTS

#### **COUNCIL NOTICES**

#### ALBURY CITY COUNCIL

Roads Act 1993

Land Acquisition (Just Terms Compensation) Act 1991 Notice of Compulsory Acquisition of Land

ALBURY City Council declares with the approval of Her Excellency the Governor, that the land described in the Schedule below excluding any mines or deposits of minerals in the land, is acquired by compulsory process in accordance with the provisions of the Land Acquisition (Just Terms Compensation) Act 1991, for the purpose of a road. Land described in the Schedule is required by Council to form part of an access road for its Wilson Street Car Park, Albury. Dated at Albury, this 23rd day of October 2006. LESLIE GEORGE TOMICH, General Manager, Albury City Council, PO Box 323, Albury NSW 2640.

#### **SCHEDULE**

Lot 1, DP 1090580.

[2444]

#### BATHURST REGIONAL COUNCIL

Roads Act 1993

Naming of Roads

NOTICE is hereby given that Bathurst Regional Council, in pursuance of section 162 of the Roads Act 1993, has named the roads as follows:

#### Location

New Street Name

For the road currently known as Irving Drive, off Corporation Avenue, Robin Hill.

Irving Place.

For the road currently known as Joubert Place, between Carlyle Avenue and Ophir Road, Llanarth.

Joubert Drive.

For the road currently known as Kenny Place, Windradyne.

Red Gum Place.

For the road currently known as Halliday Place, Windradyne.

Ribbon Gum Place.

For the new road created by the subdivision of Lots 1 and 4, DP 1042447, off Rivulet Road, Peel.

Tarella Road.

Authorised by resolution of the Council on 19th April 2006 and 19th July 2006. D. SHERLEY, General Manager, Bathurst Regional Council, PMB 17, Bathurst NSW 2795.

2445

#### CASTLEREAGH MACQUARIE COUNTY COUNCIL

Pesticide Use Notification Plan

CASTLEREAGH Macquarie County Council considered a draft Pesticide Use Notification Plan and in accordance with requirements duly advertised and placed the document on public exhibition for the prescribed 28 day period. No submissions were received and the Plan was formally adopted by Castlereagh Macquarie County Council on 18th October 2006.

A copy of the Plan is available for viewing, free of charge, at Castlereagh Macquarie County Council's Coonamble Office, 3 Buckley Drive, Coonamble NSW 2829, during business hours, or may be viewed on Coonamble Shire Council's website, www.coonamble.org. IAN KELLY, General Manager, Castlereagh Macquarie County Council. PO Box 227, Coonamble NSW 2829. [2446]

#### HAWKESBURY CITY COUNCIL

Roads Act 1993

Road Naming - Forest Place, South Windsor

NOTICE is given that Hawkesbury City Council in accordance with the Roads Act 1993 and by resolution dated 10th October 2006, has named the presently un-named public road bounded by Lots 1-9, 11-12, DP 1065214 and extending in a generally north-easterly direction from Woods Road, South Windsor, as Forest Place. G. FAULKNER, General Manager, Hawkesbury City Council, PO Box 146, Windsor NSW 2756.

#### COUNCIL OF THE MUNICIPALITY OF KIAMA

Pesticide Use Notification Plan for the Municipality of Kiama

THE Council of the Municipality of Kiama would like to advise the public that it has adopted a Pesticide Use Notification Plan. The plan was adopted by Council at its meeting held on the 17th October 2006.

This plan has been prepared as required under the Pesticides Regulation 1995. The plan explains how Council will notify members of the community about the use of pesticides in the public places that it owns or controls.

A copy of the plan may be obtained or viewed at the Council Administration Centre in Manning Street, Kiama or on Council's web site www.kiama.nsw.gov.au. M. A. FORSYTH, General Manager, Kiama Municipal Council, PO Box 75, Kiama NSW 2533 [2448]

#### LAKE MACQUARIE CITY COUNCIL

Naming of Roads

NOTICE is given in accordance with section 162.1 of the Roads Act 1993, as amended, Council has named the following roads:

#### **Location/Description**

Name

Lot 46, DP 17261, Tennent Road, Mount Hutton.

Merrivale Road.

Lot 454, DP 1043766, Wymeera Circuit, Wyee Point.

Halwin Close.

Lots 1 to 4, DP 7394; Lots 4 to 21/40 to 42, section 2, DP 5615; Lot 38, DP 755243 and Lot 8, DP 129377, Morisset Park Road, Morisset Park.

Trinity Point Drive. Celestial Drive. Springtide Place. Compass Drive.

Edgewater Drive.

Sundial Drive. Baysend Drive. Mirrabay Drive.

#### Location/Description

#### Name

Sailors Way. Bathers Way. Holiday Drive. Bluff Point Way.

Road renaming of Nine Acres

Nine Acres Way.

No objections to the proposed names were received within the advertising period. BRIAN BELL, General Manager, Lake Macquarie City Council, Box 1906 Hunter Region Main Centre NSW 2310. [2449]

#### LAKE MACQUARIE CITY COUNCIL

Roads Act 1993, Section 10

Dedication of Land as Public Road

IN accordance with section 10 of the Roads Act 1993, Council dedicates the land held by it and described in the Schedule below as Public Road. BRIAN BELL, General Manager, Lake Macquarie City Council, Administration Building, Main Road, Speers Point NSW 2284.

#### **SCHEDULE**

Lot 55 in Deposited Plan 1091893.

Lot 56 in Deposited Plan 1091893.

Lot 57 in Deposited Plan 1091893.

Lot 58 in Deposited Plan 1091893.

BRIAN BELL, General Manager, Lake Macquarie City Council, Box 1906 Hunter Region Main Centre NSW 2310. [2450]

#### MAITLAND CITY COUNCIL

Local Government Act 1993

Land Acquisition (Just Terms Compensation) Act 1991 Notice of Compulsory Acquisition of Land

MAITLAND City Council declares, with the approval of His Excellency the Lieutenant Governor, that the lands described in the Schedule below are acquired by compulsory process in accordance with the provisions of the Land Acquisition (Just Terms Compensation) Act 1991, for the purpose of car parking. Dated at Maitland, this 25th day of October 2006. D. EVANS, General Manager, Maitland City Council, PO Box 220, Maitland NSW 2320.

#### **SCHEDULE**

Lot 2, DP 1047287.

[2451]

#### WENTWORTH SHIRE COUNCIL

Local Government Act 1993

Land Acquisition (Just Terms Compensation) Act 1991 Notice of Compulsory Acquisition of Land

WENTWORTH Shire Council declares with the approval of Her Excellency the Governor, that the land described in Schedule 1 below with the exception of the interests in Schedule 2 below, excluding any mines or deposits of minerals in that land, are acquired by compulsory process in accordance with the provisions of the Land Acquisition (Just Terms Compensation) Act 1991, for the purpose of a rubbish depot. Dated at Wentworth, this 20th day of July 2006. M. A. BOYD, General Manager, Wentworth Shire Council, PO Box 81, Wentworth NSW 2648.

#### SCHEDULE 1

Lot 1, DP 1037845.

#### SCHEDULE 2

- Notification in the New South Wales Government Gazette, dated 5th October 1984, Folio 4928, easement for transmission line affecting the land shown so burdened in DP 623874 2008719 Easement vested in New South Wales Electricity Transmission Authority.
- 2. Notification in the *New South Wales Government Gazette*, dated 28th September 1990, Folio 8781, easement to flood affecting the part of the land above described shown so burdened in DP 802730 Vide PA 65626. [2452]

#### WINGECARRIBEE SHIRE COUNCIL

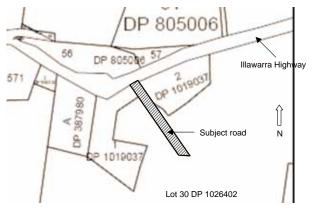
Roads Act 1993, Section 16

Dedication of Land as Public Road

NOTICE is hereby given that Wingecarribee Shire Council in pursuance of section 16 of the Roads Act 1993, dedicates the land described in the Schedule as public road. M. HYDE, General Manager, Wingecarribee Shire Council, PO Box 141, Moss Vale NSW 2577. (Council Reference.: RD 8025 0010 and PN 1720320).

#### **SCHEDULE**

Reserve road created by Transfer 78380 as DP 907402, dated 22nd November 1883 and reserved out of the following title V694 F39, as shown in the diagram below.



[2453]

#### WOOLLAHRA MUNICIPAL COUNCIL

#### Naming of Road

NOTICE is hereby given that Woollahra Municipal Council, in accordance with the Geographical Names Board Guidelines for Naming of Roads, has named the road described hereunder:

Access roadway through Cooper Park, from adjacent to 34 Suttie Road, Bellevue Hill, to the Cooper Park Tennis Centre. The access road is now named "Bunna Place".

G. JAMES, General Manager, Woollahra Municipal Council, PO Box 61, Double Bay NSW 1360. [2454]

#### **ESTATE NOTICES**

NOTICE of intended distribution of estate.-Any person having any claim upon the estate of THELMA ANNIE MABEL SMITH, late of 1-3 Gwea Street, Daceyville, in the State of New South Wales, who died on 8th September 2006, must send particulars of their claim to the executor, Beryl Maria Smith, c.o. Simpson & Co, Solicitors, 103A Anzac Parade, Kensington NSW 2033, within one (1) calendar month from publication of this notice. After that time the assets of the estate and the property may be conveyed and distributed having regard only to the claims of which at the time of conveyance or distribution the executor has notice. Probate was granted in New South Wales on 19th October 2006. SIMPSON & CO, Solicitors, 103A Anzac Parade, Kensington NSW 2033 (PO Box 340, Kensington 1465), tel.: (02) 9662 4381. Reference: IS:FS. [2455]

NOTICE of intended distribution of estate.-Any person having any claim upon the estate of JOHN GARLAND THURLING, late of Petersham, in the State of New South Wales, retired clerk, who died on 28th August 2006, must send particulars of the claim to the executor, Francis Mervyn Deane, c.o. Frank M. Deane & Co. (in association with Adam Raves Marsh & Co.), Solicitors, Level 9, 227 Elizabeth Street, Sydney NSW 2000, within one (1) calendar month from publication of this notice. After that time the assets of the estate will be distributed having regard only to the claims of which at the time of distribution the executor has notice. Probate was granted in New South Wales on 25th October 2006. FRANK M. DEANE & CO. (in association with Adam Raves Marsh & Co.), Solicitors, Level 9, 227 Elizabeth Street, Sydney NSW 2000 (DX 255, Sydney), tel.: (02) 9264 3066. Reference: FMD:V:THU.60192. [2456]

NOTICE of intended distribution of estate.—Any person having any claim upon the estate of ELSA DAGMAR ANDERSON, late of 18 Bardwell Road, Mosman, in the State of New South Wales, who died on 19th May 2006, must send particulars of his claim to the executor, c.o. John S. Fordham, Solicitor, 12 Station Street, West Ryde NSW 2114, within one (1) calendar month from publication of this notice. After that time the executor may distribute the assets of the estate having regard only to the claims of which at the time of distribution he has notice. Probate was granted in New South Wales on 17th October 2006. JOHN S. FORDHAM, Solicitor, 12 Station Street, West Ryde NSW 2114 (PO Box 107, West Ryde NSW 1685), (DX 27551, West Ryde), tel.: (02) 9858 1533. Reference: JSF.KS.06153.

NOTICE of intended distribution of estate.—Any person having any claim upon the estate of DONALD HAROLD HILL, late of 22 Maddecks Avenue, Moorebank, in the State of New South Wales, house painter, who died on 13th June 2006, must send particulars of his/her claim to the executrix, Janine Joan Carmody, c.o. Doherty Partners, Solicitors, Level 1, 171 Bigge Street, Liverpool NSW 2170, within one (1) calendar month from publication of this notice. After that time the assets of the estate may be conveyed and distributed having regard only to the claims of which at the time of conveyance or distribution the executrix has notice. Probate was granted in New South Wales on 16th October 2006. DOHERTY PARTNERS, Solicitors, Level 1, 171 Bigge Street, Liverpool NSW 2170. Reference: MSD:CJ:60545.

NOTICE of intended distribution of estate.—Any person having any claim upon the estate of LEONARD JOHN BAKER, late of Wesley Gardens, Belrose, in the State of New South Wales, wood machinist, who died on 8th July 2006, must send particulars of his/her claim to the executor, John Leonard Baker, c.o. Doherty Partners, Solicitors, Level 1, 171 Bigge Street, Liverpool NSW 2170, within one (1) calendar month from publication of this notice. After that time the assets of the estate may be conveyed and distributed having regard only to the claims of which at the time of conveyance or distribution the executor has notice. Probate was granted in New South Wales on 20th October 2006. DOHERTY PARTNERS, Solicitors, Level 1, 171 Bigge Street, Liverpool NSW 2170. Reference: MR DONOVAN:CJ:60549. [2459]

NOTICE of intended distribution of estate.—Any person having any claim upon the estate of VIOLET WINIFRED SHUTE, late of 16 Gilda Street, North Ryde, in the State of New South Wales, home duties, who died on 7th July 2006, must send particulars of his/her claim to the executors, Deborah Lynn Horan and Graeme Lindan Drinkall, The Treasurer of the Greater Sydney Conference of the Seventh-Day Adventist Church, c.o. Collins & Thompson, Solicitors, 8 Coronation Street, Hornsby NSW 2077, within one (1) calendar month from publication of this notice. After that time the assets of the estate may be conveyed and distributed having regard only to the claims of which at the time of conveyance or distribution the executors have notice. Probate was granted in New South Wales on 20th October 2006. COLLINS & THOMPSON, Solicitors, 8 Coronation Street, Hornsby NSW 2077. Reference: DJT:JAC:88547.

#### **COMPANY NOTICES**

NOTICE of appointment of reciever and manager.—PIRTEK (MILPERRA) PTY. LIMITED, ACN 003 264 480.—Stephen James Parbery of PPB Chartered Accountants, Level 15, 25 Bligh Street, Sydney NSW 2000 ("the receiver"), was appointed receiver on 18th October 2006, following default by Pirtek (Milperra) Pty Ltd, ACN 003 264 480, of Unit 2, 31 Ashford Avenue, Milperra NSW 2214, ("the chargor"), under the provisions of deed of equitable charge 8th May 1992 and registered No. 400807717 ("the deed") and entered in the Australian Register of Company Charges on 28th June 1994, with allocated charge number 446161 ("the charge"), Pirtek Fluid Systems Pty Limited (ACN 001 824 166) of Level 9, 5 Elizabeth Street, Sydney NSW 2000 ("the appointor") has appointed the receiver to be receiver and manager of the chargor. OWEN HODGE LAWYERS, Level 2, 12-14 Ormonde Parade, Hurstville NSW 2220. Reference: RSH: MXA:225304. [2461]

NOTICE of voluntary liquidation.—MOONEE INVESTMENTS PTY LIMITED, ACN 000 877 949 (in liquidation).—Notice is hereby given pursuant to section 491(2) of the Corporations Act 2001, that at a general meeting of the abovenamed Company duly convened at Level 5, 24 Moonee Street, Coffs Harbour, on 30th October 2006, the following special resolution was passed: "That the Company be wound up as a members' voluntary liquidation and that the assets of the Company may be distributed in whole or in part to the members in specie should the liquidator so desire". Dated this 4th day of November 2006. DENISE KELLY, Liquidator, c.o. MBT Accountants, Level 5, 24 Moonee Street, Coffs Harbour NSW 2450, tel.: (02) 6648 7673.

[2462]

NOTICE of members' voluntary liquidation.—MALAHYDE PTY LIMITED, ACN 000 404 008 (in liquidation).—At a general meeting of the abovenamed company, duly convened and held at "Malahyde", Cowra NSW 2794, on the 27th October 2006, the following special resolution was passed: "That the company be wound up as a members' voluntary liquidation and that the assets of the company be distributed in whole or in part to the members in specie should the liquidator so desire". Dated 19th October 2006. WILLIAM MICHAEL MURPHY, Chartered Accountant, 103 Kendal Street, Cowra NSW 2794, tel.: (02) 6342 1311.

#### **OTHER NOTICES**

#### CHURCHES OF CHRIST IN NEW SOUTH WALES INCORPORATION ACT 1947

Appointment of Registrar

NOTICE is hereby given that in accordance with the provisions of the above Act the Churches of Christ Property Trust has appointed John Alfred HOPPITT as Registrar under the above Act. This appointment shall take effect from the date of this notice. The registered address of the Registrar is 389 Illawarra Road, Marrickville NSW 2204. Dated at Marrickville, this 24th day of October 2006. By order of the Churches of Christ Property Trust. Peter DIXON, J. ASHLEY, David A. BENTLEY, A. BILLING, R. BROADY, N. COWDERY and Wilhelmus VAN DEN BERG, Members.

Form 2.

# CHURCHES OF CHRIST IN NEW SOUTH WALES INCORPORATION ACT 1947

Registration Certificate No. 150

IN accordance with the provisions of Part V of the above Act, the HAWKESBURY COMMUNITY CHURCH, a Church of Christ at Londonderry, having complied with the requirements of the said Act and made application for registration under the said Act and such application having been duly approved by the Churches of Christ Property Trust it is hereby certified that the said Church of Christ has been registered under the above Act as a church entitled to the benefits of the said Act. Dated at Marrickville, this 27th day of September 2006. PETER DIXON, Registrar. [2465]

Form 4.

# CHURCHES OF CHRIST IN NEW SOUTH WALES INCORPORATION ACT 1947

Registration of Trustees Certificate No. 168

IN accordance with the provisions of Part V of the above Act the HAWKESBURY COMMUNITY CHURCH, a Church of Christ at Londonderry, having made application for the registration of the Churches of Christ Property Trust as Church Trustee under section 27 of the said Act and having done all things necessary for such registration it is hereby certified that the Church Trustee of the said Church of Christ as from the date of this certificate is the Churches of Christ Property Trust. Dated at Marrickville this 27th day of September 2006. PETER DIXON, Registrar. [2466]