

Government Gazette

OF THE STATE OF NEW SOUTH WALES

Number 68 Friday, 26 May 2006

Published under authority by Government Advertising

LEGISLATION

Assents to Acts

ACTS OF PARLIAMENT ASSENTED TO

Legislative Assembly Office, Sydney 15 May 2006

IT is hereby notified, for general information, that Her Excellency the Governor has, in the name and on behalf of Her Majesty, this day assented to the undermentioned Acts passed by the Legislative Assembly and Legislative Council of New South Wales in Parliament assembled, viz.:

Act No. 18 2006 – An Act to amend the Fisheries Management Act 1994 to make further provision with respect to the management of fishery resources. [Fisheries Management Amendment Bill].

Act No. 19 2006 – An Act to amend the Jury Act 1977 to permit majority jury verdicts in criminal proceedings. [Jury Amendment (Verdicts) Bill].

Act No. 20 2006 – An Act to amend the Protection of the Environment Operations Act 1997 with respect to a local council waste reduction scheme. [Protection of the Environment Operations Amendment (Waste Reduction) Bill].

ACTS OF PARLIAMENT ASSENTED TO

Legislative Assembly Office, Sydney 17 May 2006

IT is hereby notified, for general information, that Her Excellency the Governor has, in the name and on behalf of Her Majesty, this day assented to the undermentioned Acts passed by the Legislative Assembly and Legislative Council of New South Wales in Parliament assembled, viz.:

Act No. 21 2006 – An Act to amend the Air Transport Act 1964 so as to provide for the deregulation of certain air transport service routes, abolish the Air Transport Council and establish the State Aviation Working Group; and for other purposes. [Air Transport Amendment Bill].

Act No. 22 2006 – An Act to appropriate additional amounts out of the Consolidated Fund for the years 2005–2006 and 2004–2005 for the purpose of giving effect to certain Budget variations required by the exigencies of Government. [Appropriation (Budget Variations) Bill].

Act No. 23 2006 – An Act to amend certain Acts with respect to courts, court procedures, judges' pensions and other matters. [Courts Legislation Amendment Bill].

Act No. 24 2006 – An Act to amend the Teaching Service Act 1980, the Technical and Further Education Commission Act 1990 and the Education (School Administrative and Support Staff) Act 1987 to provide for the termination of employment of educational staff who are prohibited from being employed in child-related employment and to make further provision with respect to the management of the conduct and performance of educational staff; and for other purposes. [Education Legislation Amendment (Staff) Bill].

Act No. 25 2006 – An Act to amend the Workers Compensation Act 1987 and the Workplace Injury Management and Workers Compensation Act 1998 to make further provision with respect to the grouping of employers for workers compensation insurance purposes; to provide for contributions to the WorkCover Authority Fund by certain employers licensed under Commonwealth workers compensation legislation; and for other purposes. [Workers Compensation Legislation Amendment Bill].

Russell D. Grove PSM, Clerk of the Legislative Assembly

Proclamations



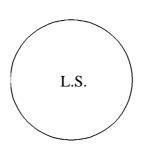
Proclamation

under the

Jury Amendment (Verdicts) Act 2006 No 19

JAMES JACOB SPIGELMAN, Lieutenant-Governor

I, the Honourable James Jacob Spigelman AC, Lieutenant-Governor of the State of New South Wales, with the advice of the Executive Council, and in pursuance of section 2 of the *Jury Amendment (Verdicts) Act 2006*, do, by this my Proclamation, appoint 26 May 2006 as the day on which that Act commences. Signed and sealed at Sydney, this 24th day of May 2006.



By His Excellency's Command,

BOB DEBUS, M.P., Attorney General

GOD SAVE THE QUEEN!

s06-235-16.p01 Page 1

Regulations



Criminal Records Amendment Regulation 2006

under the

Criminal Records Act 1991

His Excellency the Lieutenant-Governor, with the advice of the Executive Council, has made the following Regulation under the *Criminal Records Act 1991*.

BOB DEBUS, M.P., Attorney General

Explanatory note

The objects of this Regulation are:

- (a) to prescribe certain offences as sexual offences for the purposes of the *Criminal Records Act 1991*, and
- (b) to provide that a conviction for any of those offences, or for any of the offences that are already prescribed as sexual offences for the purposes of that Act, is taken never to have been spent or never to be capable of becoming spent.

This Regulation is made under the *Criminal Records Act 1991*, including paragraph (h) of the definition of *sexual offences* in section 7 (4) and section 25 (the general regulation-making power).

s06-070-28.p01 Page 1

Clause I Criminal Records Amendment Regulation 200	Clause 1	Criminal Records Amendment Regulation 2006
--	----------	--

Criminal Records Amendment Regulation 2006

under the

Criminal Records Act 1991

1 Name of Regulation

This Regulation is the Criminal Records Amendment Regulation 2006.

2 Amendment of Criminal Records Regulation 2004

The Criminal Records Regulation 2004 is amended as set out in Schedule 1.

Criminal Records Amendment Regulation 2006

Amendment Schedule 1

Schedule 1 Amendment

(Clause 2)

Clause 17

Omit the clause. Insert instead:

17 Offences prescribed as sexual offences for the purposes of section 7

- (1) For the purposes of paragraph (h) of the definition of *sexual offences* in section 7 (4) of the Act, the following offences are prescribed as sexual offences:
 - (a) an offence under section 61JA, 66EA, 80D, 80E, 91H, 578B or 578C (2A) of the *Crimes Act 1900*,
 - (b) an offence under section 11G, 21G or 21H of the *Summary Offences Act 1988*.
- (2) A conviction for an offence referred to in subclause (1) is taken never to have been spent or never to be capable of becoming spent.



Day Procedure Centres Amendment (Podiatrists) Regulation 2006

under the

Private Hospitals and Day Procedure Centres Act 1988

His Excellency the Lieutenant-Governor, with the advice of the Executive Council, has made the following Regulation under the *Private Hospitals and Day Procedure Centres Act 1988*.

JOHN HATZISTERGOS, M.L.C., Minister for Health

Explanatory note

The object of this Regulation is to amend the *Day Procedure Centres Regulation 1996* to permit a podiatrist, who is an accredited podiatrist within the meaning of the *Health Insurance Act 1973* of the Commonwealth, to perform procedures on a patient at a day procedure centre and to have charge of any such patient's care.

This Regulation is made under the *Private Hospitals and Day Procedure Centres Act 1988*, including sections 7 and 55 (the general regulation-making power).

806-014-31.p01 Page 1

Clause 1 Day Procedure Centres Amendment (Podiatrists) Regulation 2006

Day Procedure Centres Amendment (Podiatrists) Regulation 2006

under the

Private Hospitals and Day Procedure Centres Act 1988

1 Name of Regulation

This Regulation is the *Day Procedure Centres Amendment (Podiatrists)* Regulation 2006.

2 Amendment of Day Procedure Centres Regulation 1996

The *Day Procedure Centres Regulation 1996* is amended as set out in Schedule 1.

Day Procedure Centres Amendment (Podiatrists) Regulation 2006

Amendments Schedule 1

Schedule 1 Amendments

(Clause 2)

[1] Clause 4 Definitions

Insert in alphabetical order in clause 4 (1):

podiatrist means an accredited podiatrist within the meaning of the *Health Insurance Act 1973* of the Commonwealth.

[2] Schedule 1 Licensing standards

Insert ", and the approval of podiatrists," after "dentists" in clause 4 (3) (a).

[3] Schedule 1, clause 5

Omit the clause. Insert instead:

5 Responsibilities of health practitioners

- (1) Each procedure performed at the day procedure centre is to be performed by an appropriately accredited medical practitioner or dentist or by a podiatrist.
- (2) If a procedure involves the administration of a general, spinal, epidural, major field block or large field infiltration anaesthetic or intravenous sedative, the patient is to be attended throughout the procedure by an appropriately accredited medical practitioner who is not the person performing the procedure.
- (3) A medical practitioner, dentist or podiatrist is to be responsible for selecting patients suitable for treatment by the medical practitioner, dentist or podiatrist at the day procedure centre, subject to:
 - (a) the class or classes of the day procedure centre and the limitations (if any) on the services that may be provided there, and
 - (b) the clinical responsibilities of the medical practitioner, dentist or podiatrist, and
 - (c) the maintenance of high professional standards.

Day Procedure Centres Amendment (Podiatrists) Regulation 2006

Schedule 1 Amendments

[4] Schedule 1, clauses 9 (4) (b), 17 (2) (a), 21 (2) (k) and (3), 23 (3) (a) and 24 (3)

Omit "or dentist" wherever occurring. Insert instead ", dentist or podiatrist".

[5] Schedule 1, clause 21 (2) (h) and (3)

Omit "or dental" wherever occurring. Insert instead ", dental or podiatric".

Page 4



Energy and Utilities Administration (Water Savings) Regulation 2006

under the

Energy and Utilities Administration Act 1987

His Excellency the Lieutenant-Governor, with the advice of the Executive Council, has made the following Regulation under the *Energy and Utilities Administration Act* 1987.

DAVID CAMPBELL, M.P., Minister for Water Utilities

Explanatory note

The object of this Regulation is to amend the *Energy and Utilities Administration Regulation* 1999:

- (a) to prescribe Gosford City Council and Wyong Shire Council to be State water agencies for the purposes of the *Energy and Utilities Administration Act 1987*, and
- (b) to prescribe the local government areas of each of those councils to be water savings areas for the purposes of that Act.

This Regulation is made under the *Energy and Utilities Administration Act 1987*, including paragraph (b) in each of the definitions of *State water agency* and *water savings area* in section 3 (1) and section 53 (the general regulation-making power).

s06-234-94.p01 Page 1

Clause 1 Energy and Utilities Administration (Water Savings) Regulation 2006

Energy and Utilities Administration (Water Savings) Regulation 2006

under the

Energy and Utilities Administration Act 1987

1 Name of Regulation

This Regulation is the *Energy and Utilities Administration (Water Savings) Regulation 2006.*

2 Amendment of Energy and Utilities Administration Regulation 1999

The *Energy and Utilities Administration Regulation 1999* is amended as set out in Schedule 1.

Energy and Utilities Administration (Water Savings) Regulation 2006

Amendment Schedule 1

Schedule 1 Amendment

(Clause 2)

Clause 28

Insert after clause 27:

28 Prescribed State water agencies and water savings areas

- (1) The following State agencies are prescribed for the purposes of paragraph (b) of the definition of **State water agency** in section 3 (1) of the Act:
 - (a) Gosford City Council,
 - (b) Wyong Shire Council.
- (2) The following areas of the State are prescribed for the purposes of paragraph (b) of the definition of *water savings area* in section 3 (1) of the Act:
 - (a) the local government area of Gosford City Council under the *Local Government Act 1993*,
 - (b) the local government area of Wyong Shire Council under the *Local Government Act 1993*.



under the

Private Hospitals and Day Procedure Centres Act 1988

His Excellency the Lieutenant-Governor, with the advice of the Executive Council, has made the following Regulation under the *Private Hospitals and Day Procedure Centres Act 1988*.

JOHN HATZISTERGOS, M.L.C., Minister for Health

Explanatory note

The object of this Regulation is to amend the *Private Hospitals Regulation 1996* to permit a podiatrist, who is an accredited podiatrist within the meaning of the *Health Insurance Act 1973* of the Commonwealth, to perform procedures on a patient at a private hospital and to have charge of any such patient's care.

This Regulation is made under the *Private Hospitals and Day Procedure Centres Act 1988*, including sections 7 and 55 (the general regulation-making power).

s06-015-31.p01 Page 1

Clause 1	Private Hospitals Amendment (Podiatrists) Regulation 200	6

under the

Private Hospitals and Day Procedure Centres Act 1988

1 Name of Regulation

This Regulation is the *Private Hospitals Amendment (Podiatrists)* Regulation 2006.

2 Amendment of Private Hospitals Regulation 1996

The Private Hospitals Regulation 1996 is amended as set out in Schedule 1.

Amendments Schedule 1

Schedule 1 Amendments

(Clause 2)

[1] Clause 4 Definitions

Insert in alphabetical order in clause 4 (1):

podiatrist means an accredited podiatrist within the meaning of the *Health Insurance Act 1973* of the Commonwealth.

[2] Schedule 1 Licensing standards for all private hospitals

Insert ", and the approval of podiatrists," after "dentists" in clause 13 (3) (a).

[3] Schedule 1, clause 14

Omit the clause. Insert instead:

14 Responsibilities of health practitioners

- (1) Each procedure performed at the private hospital is to be performed by an appropriately accredited medical practitioner or dentist or by a podiatrist.
- (2) If a procedure involves the administration of a general, spinal, epidural, major field block or large field infiltration anaesthetic or intravenous sedative, the patient is to be attended throughout the procedure by an appropriately accredited medical practitioner who is not the person performing the procedure.
- (3) A medical practitioner, dentist or podiatrist is to be responsible for selecting patients suitable for treatment by the medical practitioner, dentist or podiatrist at the private hospital, subject to:
 - (a) the class or classes of the private hospital and the limitations (if any) on the services that may be provided there, and
 - (b) the clinical responsibilities of the medical practitioner, dentist or podiatrist, and
 - (c) the maintenance of high professional standards.

Schedule 1 Amendments

- [4] Schedule 1, clauses 18 (4) (b), 33 (5), 40 (2) (l) and (3), 42 (3) (a) and 43 (3) Omit "or dentist" wherever occurring. Insert instead ", dentist or podiatrist".
- [5] Schedule 1, clause 40 (2) (j) and (3)
 Omit "or dental" wherever occurring. Insert instead ", dental or podiatric".

OFFICIAL NOTICES

Appointments

COAL MINES REGULATION ACT 1982 MINES INSPECTION ACT 1901

Appointment of an Inspector of Electrical Engineering

His Excellency the Honourable JAMES JACOB SPIGELMAN, AC, Lieutenant Governor of the State of New South Wales

I, the Honourable JAMES JACOB SPIGELMAN, AC, Lieutenant Governor of the State of New South Wales, with the advice of the Executive Council, pursuant to section 32(1) of the Mines Inspection Act 1901 and pursuant to section 7(1)(f) of the Coal Mines Regulation Act 1982, appoint Steven Alfred BENTHAM as an Inspector of Electrical Engineering from the date of this approval.

Signed and sealed at Sydney, this 17th day of May 2006.

By His Excellency's Command,

IAN MACDONALD, M.L.C., Minister for Mineral Resources

GOD SAVE THE QUEEN!

COMMUNITY RELATIONS COMMISSION AND PRINCIPLES OF MULTICULTURALISM ACT 2000

Appointment of Part-Time Member

HER Excellency the Governor, with the advice of the Executive Council and pursuant to section 7 of the Community Relations Commission and Principles of Multiculturalism Act 2000, has appointed Mr Thomas BAENA Jr as a part-time Commissioner of the Community Relations Commission for a period of three years from 25 January 2006.

The Hon. M. IEMMA, M.P., Premier and Minister for Citizenship

COMMUNITY RELATIONS COMMISSION AND PRINCIPLES OF MULTICULTURALISM ACT 2000

Appointment of Part-Time Member

HER Excellency the Governor, with the advice of the Executive Council and pursuant to section 7 of the Community Relations Commission and Principles of Multiculturalism Act 2000, has appointed Ms Wajiha AHMED as a part-time Commissioner of the Community Relations Commission for a period of three years from 15 February 2006.

The Hon. M. IEMMA, M.P., Premier and Minister for Citizenship

PLANT DISEASES ACT 1924

Appointment of Inspector

I, B. D. BUFFIER, Director-General of the NSW Department of Primary Industries, pursuant to section 11(1) of the Plant Diseases Act 1924 ("the Act"), appoint the person named in Schedule 1 as an Inspector under the Act:

SCHEDULE 1

John HENDY.

Dated this 16th day of May 2006.

B. D. BUFFIER, Director-General, NSW Department of Primary Industries

Department of Lands

FAR WEST REGIONAL OFFICE 45 Wingewarra Street (PO Box 1840), Dubbo NSW 2830 Phone: (02) 6883 3000 Fax: (02) 6883 3099

GRANTING OF A WESTERN LANDS LEASE

IT is hereby notified that under the provisions of Section 28A of the Western Lands Act 1901, the Western Lands Leases specified in the following Schedule have been granted.

The leases are subject to the provisions of the Western Lands Act 1901 and the Regulations thereunder.

The land is to be used only for the purpose of Residence.

Initial rent will be \$100.00 per annum and re-assessed thereafter annually on 1st April of each year.

The Conditions and Reservations annexed to the leases are those published in the Government Gazette of 18 February 2005, Folios 434 and 435.

All amounts due and payable to the Crown must be paid to the Department of Lands by the due date.

IAN MACDONALD MLC, Minister for Natural Resources

Administrative District – Walgett North; LGA – Walgett; Parish – Wallangulla; County – Finch

WLL No.	Name of Lessee	Lot	Deposited Plan	Folio Identifier	Area(m2)	Term of Lease	
						From	То
WLL14582	Ricky Desmond SMALL	24	1066289	24/1066289	2237	19-05-2006	18-05-2026
WLL14472	Robert Neil EVANS	31	1066289	31/1066289	2488	19-05-2006	18-05-2026
WLL14461	Desmond John NORRIS	22	1066289	22/1066289	2508	19-05-2006	18-05-2026
WLL14549	Ilija VUCICEVIC	93	1057617	93/1057617	2355	19-05-2006	18-05-2026
WLL14546	Brian Godfrey DECAUX and Dudley Ross TURNER	51	1057617	51/1057617	2492	19-05-2006	18-05-2026
WLL14625	Keith Daniel HACKETT	59	1076808	59/1076808	2043	19-05-2006	18-05-2026
WLL14497	Jagoda LAZIC	61	1057617	61/1057617	2709	19-05-2006	18-05-2026
WLL14498	Branko LAZIC	63	1057617	63/1057617	2671	19-05-2006	18-05-2026

ALTERATION OF PURPOSE OF A WESTERN LANDS LEASE

IT is hereby notified that in pursuance of the provisions of section 18J, Western Lands Act 1901, the purpose and conditions of the undermentioned Western Lands Leases have been altered as shown.

IAN MacDONALD, M.L.C., Minister for Natural Resources

Administrative District – Cobar; Shire – Cobar; Parishes – Kruge & Middlesex; County –Mouramba

The purpose of Western Lands Leases 3214 and 3987, being the land contained within Folio Identifiers 889/762062 and 1844/763717 have been altered from "Grazing" to "Grazing and Recreational Hunting" effective from 23 May 2006.

Annual rental and lease conditions remain unaltered as a consequence of the change of purpose except for the addition of those special conditions published in the Government Gazette of 19 March 2004, Folios 1446-1451.

RESERVATION OF CROWN LAND

PURSUANT to section 87 of the Crown Lands Act 1989, the Crown land specified in Column 1 of the schedule hereunder is reserved as specified opposite thereto in Column 2 of the Schedule.

> TONY KELLY, M.L.C., Minister for Lands

SCHEDULE

COLUMN 1

Land District: Walgett North Local Government Area: Walgett Shire Council

Locality: Lightning Ridge Lot Sec. D.P. No. Parish 767720 Wallangulla Finch

Area: 5000m2

File Reference: WL06R12/1

COLUMN 2

Reserve No. 1011628

Public Purpose: Public Recreation

ESTABLISHMENT OF RESERVE TRUST

County

PURSUANT to section 92(1) of the Crown Lands Act 1989, the reserve trust specified in Column 1 of the Schedule hereunder is established under the name stated in that Column and is appointed as trustee of the reserve specified opposite thereto in Column 2 of the Schedule.

> TONY KELLY, M.L.C., Minister for Lands

SCHEDULE

COLUMN 1

Lightning Ridge Opal Sreet Park Reserve Trust

COLUMN 2

Reserve No. 1011628 Public Purpose: Public Recreation Notified: This Day

File Reference: WL06R12/1

APPOINTMENT OF CORPORATION TO MANAGE RESERVE TRUST

PURSUANT to section 95 of the Crown Lands Act 1989, the corporation specified in Column 1 of the Schedule hereunder is appointed to manage the affairs of the reserve trust specified opposite thereto in Column 2, which is trustee of the reserve referred to in Column 3 of the Schedule.

> TONY KELLY, M.L.C., Minister for Lands

SCHEDULE

COLUMN 1 Walgett Shire Council

COLUMN 2 Lightning Ridge Opal Street Park Reserve Trust

COLUMN 3 Reserve No. 1011628 Public Purpose: Public Recreation Notified: This Day File Reference: WL06R12/1

GRAFTON OFFICE

76 Victoria Street (Locked Bag 10), Grafton NSW 2460 Phone: (02) 6640 2000 Fax: (02) 6640 2035

APPOINTMENT OF TRUST BOARD MEMBERS

PURSUANT to section 93 of the Crown Lands Act 1989, the persons whose names are specified in Column 1 of the Schedule hereunder, are appointed for the terms of office specified thereunder, as members of the trust board for the reserve trust specified opposite thereto in Column 2, which has been established and appointed as trustee of the reserve referred to opposite thereto in Column 3 of the Schedule.

> TONY KELLY, M.L.C., Minister for Lands

> > Reserve No.: 1002621.

Notified: 23 April 1999. File No.: GF99 R 21.

purposes and

Public Purpose: Community

environmental protection.

COLUMN 3

SCHEDULE

COLUMN 1 COLUMN 2 Richard Latham Old Piggabeen **JOBSON** School (R1002621) (re-appointment), Reserve Trust.

Marlene Anne **PROTHEROE** (re-appointment), Geoffrey Allen **DAVIS** (re-appointment), Janice Margaret **FLETCHER** (re-appointment). Robin Cecil DAWES

(re-appointment), Stephanie SMITH (re-appointment),

Norman Leslie HUNT (re-appointment).

Term of Office

For a term commencing 1 June 2006 and expiring 31 May 2011.

ASSIGNMENT OF NAME TO A RESERVE TRUST

PURSUANT to Clause 4(3) of Schedule 8 to the Crown Lands Act 1989, the name specified in Column 1 of the Schedule hereunder, is assigned to the reserve trust constituted as trustee of the reserve specified opposite thereto in Column 2 of the Schedule.

> TONY KELLY, M.L.C., Minister for Lands

SCHEDULE

COLUMN 1

Crowley Village Reserve Trust.

COLUMN 2 Reserve No.: 94040.

Public Purpose: Homes for the aged.

Notified: 5 December 1980. File No.: GF82 R 93/1.

GRIFFITH OFFICE

2nd Floor, Griffith City Plaza,

120-130 Banna Avenue (PO Box 1030), Griffith NSW 2680 Phone: (02) 6962 7522 Fax: (02) 6962 5670

APPOINTMENT OF RESERVE TRUST AS TRUSTEE OF A RESERVE

PURSUANT to section 92(1) of the Crown Lands Act 1989, the reserve trust specified in Column 1 of the Schedule hereunder is appointed as trustee of the reserve specified opposite thereto in Column 2 of the Schedule.

> TONY KELLY, M.L.C., Minister for Lands

SCHEDULE

COLUMN 1

Lachlan Shire Council Crown Reserve No. 1011549 Reserves Reserve Trust

Public Purpose:

COLUMN 2

Environmental Protection Public Recreation Rural Services Tourist Facilities and Services Community

Purposes

Notified: 5 May 2006 File Reference: GH06H35/1

HEAD OFFICE

1 Prince Albert Road, Sydney NSW 2000 (PO Box 15, Sydney NSW 2001) Phone: (02) 9236 7764 Fax (02) 8236 7081

DECLARATION OF A PUBLIC PURPOSE PURSUANT TO SECTION 3 OF THE CROWN LANDS ACT 1989

PURSUANT to section 3 of the Crown Lands Act 1989, "access and public requirements, tourism purposes and environmental and heritage conservation," is declared to be a public purpose for the purposes of section 87 of the said Act.

TONY KELLY, M.L.C., Minister for Lands

MAITLAND OFFICE

Corner Newcastle Road and Banks Street (PO Box 6), East Maitland NSW 2323 Phone: (02) 4937 9300 Fax: (02) 4934 2252

ADDITION TO RESERVED CROWN LAND

PURSUANT to section 88 of the Crown Lands Act 1989, the Crown Land specified in Column 1 of the Schedule hereunder, is added to the reserved land specified opposite thereto in Column 2 of the Schedule.

> TONY KELLY, M.L.C., Minister for Lands

SCHEDULE

COLUMN 1

Land District: Maitland. Local Government Area: Maitland City Council. Locality: East Maitland. Lot 11, DP No. 1083841, Parish Maitland, County Northumberland. Area: 0.464 hectares. File No.: MD02 H 345/1.

COLUMN 2

Reserve No.: 89075. Public Purpose: Botanic Gardens. Notified: 2 November 1973. Lot 9, section 109, DP No. 758374, Parish Maitland, County Northumberland; Lot 1, section 52, DP No. 758374, Parish Maitland, County Northumberland; Lot 7017, DP No. 1050865, Parish Maitland, County Northumberland: Lot 7019, DP No. 1050866, Parish Maitland, County Northumberland; Lot 7018, DP No. 1050865, Parish Maitland, County Northumberland.

New Area: 4.497 hectares.

REVOCATION FOR RESERVATION OF CROWN LAND

PURSUANT to section 90(1) of the Crown Lands Act 1989, the reservation of Crown Land specified in Column 1 of the Schedule hereunder, is revoked to the extent specified opposite thereto in Column 2 of the Schedule.

> TONY KELLY, M.L.C., Minister for Lands

SCHEDULE

COLUMN 1

Land District: Gosford. Local Government Area: Wyong.

Locality: Bateau Bay. Reserve No.: 89423.

Purpose: Homes for the aged. Notified: 19 April 1975. File No.: MD90 H 617.

COLUMN 2

The part being within Lot 701, DP 1067163, Parish Tuggerah, County Northumberland. Area: 1.428 hectares.

REVOCATION FOR RESERVATION OF CROWN LAND

PURSUANT to Section 90(1) of the Crown Lands Act 1989, the reservation of Crown land specified in Column 1 of the Schedule hereunder is revoked to the extent specified opposite thereto in Column 2 of the Schedule.

> TONY KELLY, M.L.C.; Minister for Lands

SCHEDULE

COLUMN 1

Land District: Newcastle Local Government Area: Wyong Locality: Mannering Park

Reserve No: 75

Purpose: Public Purposes Notified: 19 April 1880 File Reference: MD05H106

COLUMN 2

The part being within: Lots 1 and 2 DP 1038683 Parish: Wallarah

County: Northumberland Area: 1375 square metres

PLANS OF MANAGEMENT FOR CROWN RESERVES UNDER DIVISION 6 OF PART 5 OF THE CROWN LANDS ACT 1989 AND CROWN LANDS **REGULATION 2000**

Draft plans of management have been prepared for the Crown Reserves described hereunder, that are under the trusteeship of Dungog Shire Council.

Inspection of the draft plans can be made at Dungog Council, 198 Dowling Street, Dungog and the Dept Lands, Cnr Newcastle Road and Banks Street, East Maitland during business hours.

The Draft Plans will be on exhibition from 31 May 2006 to 30 June 2006. Comments on the draft plan are invited from the public and may be submitted in writing to the Manager Community Services, PO Box 6, East Maitland NSW 2323 until 7 July 2006.

> TONY KELLY, M.L.C., Minister for Lands

Description of Lands

Land District - Dungog; Council Area – Dungog; Parish – Uffington; County - Durham

R81436 being Lots 7007-7009 DP1056819 (Bridge Reserve).

D610010 being Lots 7012, 7013 DP1057675 (Wharf Reserve).

Dedication for wharf reserve notified 22 Dec 1883 (Wharf Reserve).

Location: Clarence Town.

File No's: MD94 R34 and MD94 R 53.

NOWRA OFFICE

5 O'Keefe Avenue (PO Box 309), Nowra NSW 2541

Phone: (02) 4428 6900 Fax: (02) 4428 6988

PLAN OF MANAGEMENT FOR A CROWN RESERVE UNDER DIVISION 6 OF PART 5 OF THE CROWN LANDS ACT 1989 AND CROWN LANDS REGULATION 1990

A draft plan of management has been prepared for the Crown reserve described hereunder being the area within the Kiama Showground reserve.

Inspection of the draft plan can be made at Kiama Municipal Council's Administration Building, 11 Manning Street, Kiama and the Nowra District Office, Department of Lands, 5 O'Keefe Avenue, Nowra, during normal business hours.

Representations are invited from the public on the draft plan. These may be made in writing for a period of 28 days commencing from Wednesday, 24 May 2006 and should be sent to the Manager, South Coast, Nowra District Office, PO Box 309, Nowra NSW 2541.

> TONY KELLY, M.L.C., Minister for Lands

Description of Reserve

Land District – Kiama; Municipality – Kiama; Parish – Kiama; County – Cumberland; Location – Kiama.

Dedication No. 580000 for public recreation and showground, notified in the *Government Gazette* of 26 August 1908.

File No.: NA97 R 43.

ROADS ACT 1993

ORDER

Transfer of a Crown Road to a Council

IN pursuance of the provisions of section 151, Roads Act 1993, The Crown road specified in Schedule 1 is transferred to the Roads Authority specified in Schedule 2 hereunder, as from the date of publication of this notice and as from that date the road specified in Schedule 1 cease to be a Crown road.

TONY KELLY, M.L.C., Minister for Lands

SCHEDULE 1

Land District – Moruya; Council – Eurobodalla Shire; Parish – Conga; County – Dampier.

The Crown public road at Turlinjah adjoining the southern boundary of Lot 7004, DP 1032315, between the Princes Highway and Tuross Lake including Lots 387 and 388, DP 726777.

Crown Reference: NA04 H 102.

SCHEDULE 2

Roads Authority: Eurobodalla Shire Council.

Reference: 02.6179-44322.

DISSOLUTION OF RESERVE TRUST

PURSUANT to section 92(3) of the Crown Lands Act 1989, the reserve trust specified in Column 1 of the Schedules hereunder, which was established in respect of the reserve specified opposite thereto in Column 2 of the Schedules, is dissolved.

TONY KELLY, M.L.C., Minister for Lands

SCHEDULE 1

COLUMN 1

Bill Smyth Oval Reserve Trust.

COLUMN 2

Reserve No.: 80515. Public Purpose: Resting place and public recreation. Notified: 28 March 1958.

Notified: 28 March 1958 File No.: NA05 R 9/1.

SCHEDULE 2

COLUMN 1

Dalmeny (R86046) Reserve Trust.

COLUMN 2

Reserve No.: 86046.
Public Purpose: Public

recreation.

Notified: 4 November 1966. File No.: NA05 R 9/1.

SCHEDULE 3

COLUMN 1

Dedication (D580068) Reserve Trust.

COLUMN 2

Dedication No.: 580068. Public Purpose: Public recreation.

Notified: 11 October 1895. File No.: NA05 R 9/1.

SCHEDULE 4

COLUMN 1

Kianga Beach (R90979) Reserve Trust.

COLUMN 2

Reserve No.: 90979. Public Purpose: Public

recreation.

Notified: 16 December 1977. File No.: NA05 R 9/1.

SCHEDULE 5

COLUMN 1

Nangudga Lake (R86014) Reserve Trust.

COLUMN 2

Reserve No.: 86014. Public Purpose: Public

recreation.

Notified: 21 October 1966. File No.: NA05 R 9/1.

SCHEDULE 6

COLUMN 1

Narooma (R63051) Reserve Trust.

COLUMN 2

Reserve No.: 63051. Public Purpose: Public recreation and resting

place.

Notified: 13 November 1931. File No.: NA05 R 9/1.

SCHEDULE 7

COLUMN 1

COLUMN 2

Narooma (R91374) Reserve Trust.

Reserve No.: 91374. Public Purpose: Public recreation.

> Notified: 26 January 1979. File No.: NA05 R 9/1.

SCHEDULE 14

COLUMN 1 Wagonga Inlet (R95600)

Reserve Trust.

Reserve No.: 95600. Public Purpose: Public

recreation.

COLUMN 2

COLUMN 2

COLUMN 2

Notified: 25 September 1981. File No.: NA05 R 9/1.

SCHEDULE 8

COLUMN 1

Narooma (R91375) Reserve

Trust.

Reserve No.: 91375. Public Purpose: Public recreation.

COLUMN 2

COLUMN 2

Notified: 26 January 1979. File No.: NA05 R 9/1.

SCHEDULE 15

COLUMN 1

Wagonga Lookout Road (R69965) Reserve Trust. Reserve No.: 69965. Public Purpose: Public recreation and access. Notified: 21 March 1941. File No.: NA05 R 9/1.

SCHEDULE 9

COLUMN 1

Narooma (R91754) Reserve

Reserve No.: 91754. Trust. Public Purpose: Public

> place. Notified: 7 March 1980. File No.: NA05 R 9/1.

recreation and resting

COLUMN 1

Narooma (R85773) Reserve Trust.

Reserve No.: 85773. Public Purpose: Public

File No.: NA05 R 9/1.

SCHEDULE 16

COLUMN 1

Wallaga Lake (R58044) Reserve Trust.

Reserve No.: 58044. Public Purpose: Public recreation. Notified: 29 May 1925.

File No.: NA05 R 9/1.

SCHEDULE 10

COLUMN 2

recreation. Notified: 29 April 1966.

SCHEDULE 17

COLUMN 1

North Narooma (R1002286)

Reserve Trust.

COLUMN 2 Reserve No.: 1002286.

Public Purpose: Public recreation and

environmental protection. Notified: 9 July 1999. File No.: NA05 R 9/1.

SCHEDULE 11

COLUMN 1

Narooma (R95741) Reserve

Trust.

COLUMN 2

Reserve No.: 95741. Public Purpose: Community

centre

Notified: 18 December 1981. File No.: NA05 R 9/1.

REVOCATION OF APPOINTMENT OF RESERVE **TRUST**

PURSUANT to section 92(3)(c) of the Crown Lands Act 1989, the appointment of the reserve trust specified in Column 1 of the Schedule hereunder, as trustee of the reserve(s), or part(s) of the reserve(s), specified opposite thereto in Column 2 of the Schedule, is revoked.

SCHEDULE 12

COLUMN 1

COLUMN 2

North Narooma (R79308) Reserve Trust.

Reserve No.: 79308. Public Purpose: Public recreation.

Notified: 1 February 1957. File No.: NA05 R 9/1.

SCHEDULE 13

COLUMN 1

COLUMN 2

Wagonga Inlet (R52679) Reserve Trust.

Reserve No.: 52679. Public Purpose: Access and public recreation. Notified: 1 March 1918. File No.: NA05 R 9/1.

TONY KELLY, M.L.C., Minister for Lands

SCHEDULE

COLUMN 1

Eurobodalla (North) Reserve Trust.

COLUMN 2

Reserve No.: 89973. Public Purpose: Public

recreation.

Notified: 19 November 1976.

Reserve No.: 85364. Public Purpose: Access and public recreation. Notified: 18 June 1965. File No.: NA05 R 9/1.

APPOINTMENT OF RESERVE TRUST AS TRUSTEE **OF A RESERVE**

PURSUANT to section 92(1) of the Crown Lands Act 1989, the reserve trust specified in Column 1 of the Schedule hereunder, is appointed as trustee of the reserve specified opposite thereto in Column 2 of the Schedule.

> TONY KELLY, M.L.C., Minister for Lands

SCHEDULE

COLUMN 1

COLUMN 2

Eurobodalla (South) Reserve

Reserve No.: 85364. Public Purpose: Access and public recreation. Notified: 18 June 1965.

Reserve No.: 89973. Public Purpose: Public recreation.

Notified: 19 November 1976.

Reserve No.: 91374. Public Purpose: Public

recreation.

Notified: 26 January 1979.

Reserve No.: 1002286. Public Purpose: Public recreation and environmental protection.

Notified: 9 July 1999.

Reserve No.: 79308. Public Purpose: Public recreation.

Notified: 1 February 1957.

Reserve No.: 95600. Public Purpose: Public recreation.

Notified: 25 September 1981.

Reserve No.: 85773. Public Purpose: Public recreation.

Notified: 29 April 1966. Reserve No.: 86046. Public Purpose: Public recreation.

Notified: 4 November 1966.

Reserve No.: 58044. Public Purpose: Public recreation.

Notified: 29 May 1925.

Reserve No.: 69965. Public Purpose: Public recreation and access. Notified: 21 March 1941. Reserve No.: 63051. Public Purpose: Public recreation and resting place.

Notified: 13 November 1931.

Reserve No.: 91375. Public Purpose: Public recreation.

Notified: 26 January 1979.

Reserve No.: 95741.

Public Purpose: Community

centre.

Notified: 18 December 1981.

Reserve No.: 52679.

Public Purpose: Access and public recreation.

Notified: 1 March 1918.

Reserve No.: 80515. Public Purpose: Resting place and public recreation.

Notified: 28 March 1958.

Reserve No.: 90979. Public Purpose: Public recreation.

Notified: 16 December 1977.

Reserve No.: 91754. Public Purpose: Public recreation and resting place.

Notified: 7 March 1980.

Reserve No.: 86014. Public Purpose: Public

recreation.

Notified: 21 October 1966. Dedication No.: 580068. Public Purpose: Public

recreation.

Notified: 11 October 1895.

Reserve No.: 94365. Public Purpose: Cemetery

purposes.

Notified: 13 March 1981.

Reserve No.: 89110. Public Purpose: Bush Fire Brigade purposes.

Notified: 14 December 1973. Reserve No.: 79882.

Public Purpose: Cemetery purposes.

Notified: 13 September 1957.

File No.: NA05 R 9/1.

ORANGE OFFICE

92 Kite Street (PO Box 2146), Orange NSW 2800 Phone: (02) 6391 4300 Fax: (02) 6362 3896

ERRATUM

IN the notice appearing in the NSW Government Gazette of 8 April 2005, Folio 1310, under the heading 'NOTIFICATION OF CLOSING OF PUBLIC ROAD' (File No. OE02H94) the closed road (Lot 1 DP 1035807) will vest in Forbes Shire Council as operational land rather than the incorrectly stated 'community land'.

SYDNEY METROPOLITAN OFFICE

Level 12, Macquarie Tower, 10 Valentine Avenue, Parramatta 2150 (PO Box 3935, Parramatta NSW 2124)

Phone: (02) 8826 5200 Fox: (02) 8826 5265

Phone: (02) 8836 5300 Fax: (02) 8836 5365

PLAN OF MANAGEMENT FOR CROWN LAND AT CASTLE HILL, UNDER PART 5 DIVISION 6 OF THE CROWN LANDS ACT 1989 AND CROWN LANDS REGULATION 2000.

A draft plan of management has been prepared for Crown land at Castle Hill described below, which is under the trust management of Baulkham Hills Shire Council.

Inspection of the draft plan can be made at Council's Administration Centre, 129 Showground Road, Castle Hill.

The public is invited to make representations on the draft plan. The plan will be on exhibition from Friday 26 May 2006 to 2 August 2006. Submissions will be received up to 5pm Wednesday, 2 August 2006 and should be sent to the General Manager, Baulkham Hills Shire Council, PO Box 75, Castle Hill, NSW 1765.

TONY KELLY, M.L.C., Minister for Lands.

DESCRIPTION OF LAND

Land District – Metropolitan; LGA – Baulkham Hills; Parish – Castle Hill; County – Cumberland

Castle Hill Cemetery (D1000480) dedicated for General Cemetery on 21 July 1915, comprising Lot 7009 and Lot 7007, DP 752020, being about 8.094 hectares.

Location: Gilbert Road, Castle Hill.

File No: MN92R13.

TAREE OFFICE

102-112 Victoria Street (PO Box 440), Taree NSW 2430 Phone: (02) 6552 2788 Fax: (02) 6552 2816

ROADS ACT 1993

ORDER

Transfer of Crown Public Road to a Council

IN pursuant of the provisions of section 151, Roads Act 1993, the Crown public road specified in Schedule 1 is transferred to the Roads Authority specified in Schedule 2 hereunder, as from the date of publication of this notice and as from that date, the road specified in Schedule 1 cease to be Crown public road.

TONY KELLY, M.L.C., Minister for Lands

SCHEDULE 1

Parish – Yarrabandini; County – Dudley; Land District – Kempsey; Local Government Area – Kempsey Shire Council

Crown public road being part of Swan Lane from Collombatti Road to eastern boundary of lot 752 DP81835 ie east of lot 209 DP752437, east and south of lots 751 DP818352 & 74 DP793017.

SCHEDULE 2

Roads Authority: Kempsey Shire Council.

File: TE03H198.

ADDITION TO RESERVED CROWN LAND

PURSUANT to section 88 of the Crown Lands Act 1989, the Crown Land specified in Column 1 of the Schedule hereunder is added to the reserve specified opposite thereto in Column 2 of the Schedule.

TONY KELLY, M.L.C., Minister for Lands

SCHEDULE

COLUMN 1

Land District: Port Macquarie Local Government Area: Port Macquarie Hastings

Parish: Camden Haven County: Macquarie Locality: Laurieton Part Lot 336 DP1067572

Area: 4460 m2 File: TE06R14

COLUMN 2

Reserve No: 87917 Public Purpose: Future Public Requirements

Notified: 28 August 1970

CROWN LANDS ACT 1989

Declaration of land to be Crown Land

PURSUANT to Section 138 (1) of the Crown Lands Act 1989, the land described in the Schedule herewith, is declared to be Crown Land within the meaning of that Act.

Dated at Taree, this 23rd May 2006.

TONY KELLY, M.L.C., Minister for Lands.

Crown land containing 4460m2 fronting Ocean Drive, Laurieton in the State of New South Wales Parish of Camden Haven County of Macquarie Land District of Port Macquarie, Hastings Local Government Area being part of Lot 336 in Deposited Plan 1067572, registered at the Land Titles Office, Sydney. TE00H155

DRAFT ASSESSMENT OF LAND UNDER PART 3 OF THE CROWN LANDS ACT 1989 AND CROWN LANDS REGULATION 2000

THE Minister for Lands has prepared a draft land assessment for the Crown land described hereunder.

Inspection of this draft assessment can be made at the Department of Lands, 98 Victoria Street, Taree and at the Offices of Greater Taree City Council during normal business hours.

Representations are invited from the public on the draft assessment. These may be made in writing for a period commencing from 26 May 2006 to 23 June 2006 and should be sent to the Manager, Mid North Coast, Department of Lands, P.O. Box 440, Taree, 2430. Telephone enquiries should be directed to the Taree office on 02 6591 3500.

TONY KELLY, M.L.C., Minister for Lands

Description: Approximately 0.822 hectares of Crown

land fronting Church Street in the village of Krambach Parish of Kundibakh County of

Gloucester.

Reason: To determine appropriate future land use and

management options of the Crown land.

Contact Officer: Mr Bob Birse.

(File No. TE80H1672).

DRAFT ASSESSMENT OF LAND UNDER PART 3 OF THE CROWN LANDS ACT 1989 AND CROWN LANDS REGULATION 2000

THE Minister for Lands has prepared a draft land assessment for the Crown land described hereunder.

Inspection of this draft assessment can be made at the Department of Lands, 98 Victoria Street, Taree and at the Offices of Port Macquarie Hastings Council during normal business hours.

Representations are invited from the public on the draft assessment. These may be made in writing for a period commencing from 26 May 2006 to 23 June 2006 and should be sent to the Manager, Mid North Coast, Department of Lands, P.O. Box 440, Taree, 2430. Telephone enquiries should be directed to the Taree office on 02 6591 3500.

TONY KELLY, M.L.C., Minister for Lands

Description: Approximately 3.04 hectares of Crown land

fronting Cluleys Road at Herons Creek, Parish of Camden Haven County of Macquarie.

To determine appropriate future land use and

management options of the Crown land.

Contact Officer: Mr Bob Birse.

(File No. TE04H87).

Reason:

WAGGA WAGGA OFFICE

Corner Johnston and Tarcutta Streets (PO Box 60), Wagga Wagga NSW 2650 Phone: (02) 6937 2700 Fax: (02) 6921 1851

ROADS ACT 1993

ORDER

Transfer of Crown Road to a Council

IN pursuance of the provisions of section 151, Roads Act 1993, the Crown public roads specified in Schedule 1 are transferred to the Roads Authority specified in Schedule 2 hereunder, as from the date of publication of this notice and as from that date, the roads specified in Schedule 1 cease to be Crown public road.

TONY KELLY, M.L.C., Minister for Lands

SCHEDULE 1

Parish – Creighton; County – Hume; Land District – Albury; Shire – Greater Hume.

Crown public road 20.115 wide described as the road north of Lot 2, DP 1041776.

SCHEDULE 2

Roads Authority: Greater Hume Shire Council.

File No.: WA06 H 142.

SCHEDULE

COLUMN 1 COLUMN 2 Richard Norman Goobarragandra **HARGREAVES** Valley Reserves (re-appointment), Trust. Mark Antony LEES (re-appointment), Jenny OLIVER (re-appointment), Alan William **PERCIVAL** (re-appointment), Robert Owen MAKINSON

Robert Owen Reserve No.: 700048.
MAKINSON Public Purpose:
(re-appointment), Environmental protection.
Lola Margaret GREEN Notified: 10 October 1997.

(re-appointment), Robert Reginald IRWIN (re-appointment).

Reserve No.: 220011. Public Purpose: Public

recreation.

COLUMN 3

Reserve No.: 1004328.

Public Purpose: Public

Reserve No.: 220065.

Public Purpose: Public

recreation and access.

Notified: 6 September 1996.

recreation and access. Notified: 14 February 2003.

Notified: 20 March 1987. File No.: WA98 R 13/2.

Term of Office

For a term commencing the date of this notice and expiring 28 February 2011.

APPOINTMENT OF TRUST BOARD MEMBERS

PURSUANT to section 93 of the Crown Lands Act 1989, the persons whose names are specified in Column 1 of the Schedule hereunder, are appointed for the terms of office specified thereunder, as members of the trust board for the reserve trust specified opposite thereto in Column 2, which has been established and appointed as trustee of the reserve referred to opposite thereto in Column 3 of the Schedule.

TONY KELLY, M.L.C., Minister for Lands

Department of Natural Resources

WATER ACT 1912

AN application under Part 2 within a proclaimed (declared) local area under section 5(4) of the Water Act 1912.

Application for a licence under section 10 for works within a proclaimed (declared) local area as generally described hereunder have been received from:

Murrumbidgee Valley

BOAMBOLO PTY LTD for a pump on the Murrumbidgee River, Lot 20, DP 669280, Parish of Boambolo, County of Murray, for irrigation of 57 hectares (replacement licence – increase in irrigation entitlement via permanent transfer) (Reference: 40SL71097).

Any enquires regarding the above should be directed to the undersigned (telephone: (02) 6953 0700).

Formal objections to the application specifying the grounds thereof, may be made by any statutory authority or a local occupier within the proclaimed area and must be lodged with the Department's Regional Director at Leeton within the 28 days as fixed by the Act.

S. F. WEBB, Resource Access Manager, Murrumbidgee Region

Department Natural Resources, PO Box 156, Leeton NSW 2705.

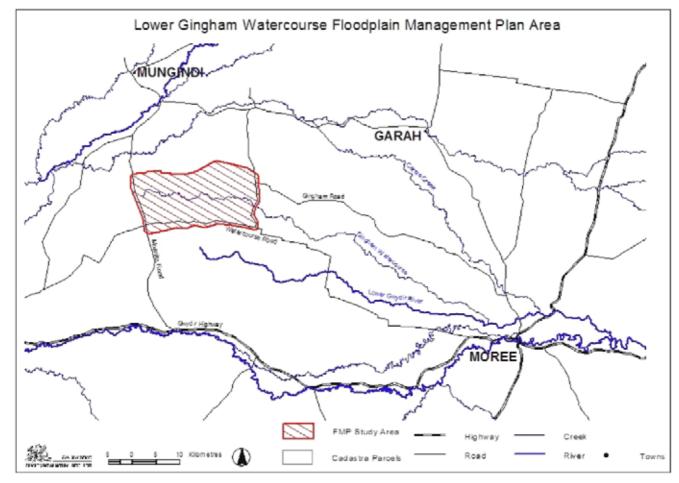
WATER ACT 1912

Notice under Section 166A of the Water Act 1912 Adoption of Floodplain Management Plan Lower Gingham Floodplain Management Plan

PURSUANT to section 166A of the Water Act 1912 and having considered the matters set out in section 166C of the Act, the Water Administration Ministerial Corporation has adopted the Lower Gingham Floodplain Management Plan as a floodplain management plan for the lands set out in the Schedule to this Notice.

SCHEDULE

That part of the Lower Gwydir Floodplain, designated as a floodplain by order published in the *Government Gazette* of 18 October 1984, being the area situated in New South Wales in the catchment of the Lower Gwydir, shown hatched on the map hereunder.



Larger maps of the area and exclusions to which this notice relates are available for public inspection during office hours at the Department's Tamworth and Moree offices.

WATER ACT 1912

Order under Section 166(1)

Amendment of Designation of Floodplain Area - Lower Gwydir Floodplain

THE Water Administration Ministerial Corporation, by this Order pursuant to Section 166(1) of Part 8 of the Water Act 1912, hereby amends the floodplain designation known as the Lower Gwydir Floodplain (18 October 1984), to exclude the lands set out in the Schedule to this Notice.

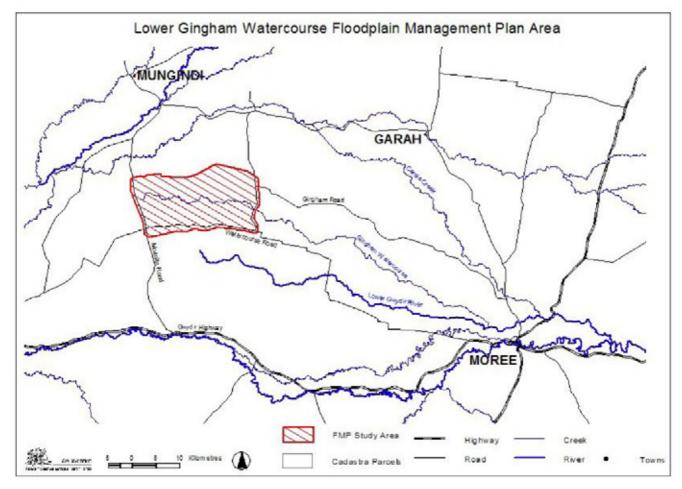
Dated at Sydney, this 9th day of May 2006.

RICHARD SHELDRAKE, Director-General, Department of Natural Resources (by delegation)

SCHEDULE

Those parts of that area situated in New South Wales and:

- (a) being within the Shire of Moree Plains;
- (b) shown hatched on the diagram hereunder; and
- (c) exclusive of all towns, villages and their environs.



Larger maps of the area and exclusions to which this Order relates are available for public inspection during office hours at the Department's Tamworth and Moree offices.

WATER ACT 1912

Order under Section 166(1)

Designation of Floodplain Area – Lower Gingham Watercourse Floodplain

THE Water Administration Ministerial Corporation, by this Order pursuant to Section 166(1) of Part 8 of the Water Act 1912, designates the lands set out in the Schedule to this Notice as a floodplain which is to be known as the Lower Gingham Watercourse Floodplain.

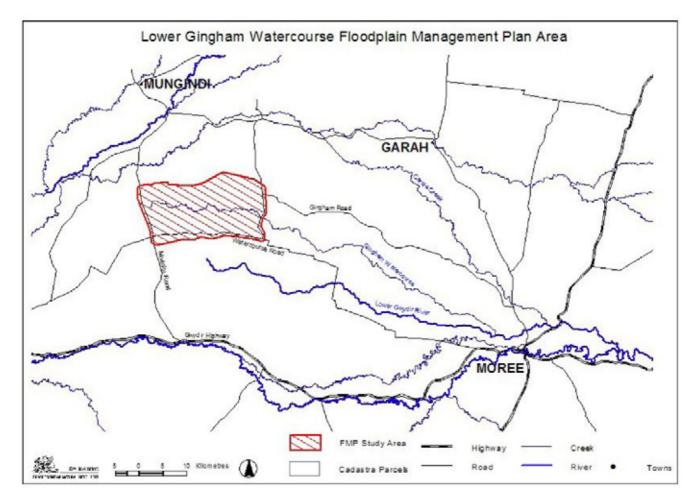
Dated at Sydney, this 9th day of May 2006.

RICHARD SHELDRAKE, Director-General, Department of Natural Resources (by delegation)

SCHEDULE

Those parts of that area situated in New South Wales and:

- (a) being within the Shire of Moree Plains;
- (b) shown hatched on the diagram hereunder; and
- (c) exclusive of all towns, villages and their environs.



Larger maps of the area and exclusions to which this Order relates are available for public inspection during office hours at the Department's Tamworth and Moree offices.

GA2:472385.

Department of Planning



Hurstville Local Environmental Plan 1994 (Amendment No 57)

under the

Environmental Planning and Assessment Act 1979

I, the Minister for Planning, make the following local environmental plan under the *Environmental Planning and Assessment Act 1979*. (S04/01751/S69)

FRANK SARTOR, M.P., Minister for Planning

e05-286-09.p01 Page 1

Clause 1

Hurstville Local Environmental Plan 1994 (Amendment No 57)

Hurstville Local Environmental Plan 1994 (Amendment No 57)

under the

Environmental Planning and Assessment Act 1979

1 Name of plan

This plan is *Hurstville Local Environmental Plan 1994 (Amendment No 57)*.

2 Aims of plan

This plan aims to rezone the land to which this plan applies from Zone No 6 (a) (the Open Space Zone) to Zone No 2 (the Residential Zone) under *Hurstville Local Environmental Plan 1994* so that the zoning of the land reflects its current use.

3 Land to which plan applies

This plan applies to land known as 51, 53 and 55 Pitt Street, Mortdale (Lots 8, 9 and 10, DP 2921, respectively), as shown distinctively coloured and edged heavy black on the map marked "Hurstville Local Environmental Plan 1994 (Amendment No 57)" deposited in the office of the Council of the City of Hurstville.

4 Amendment of Hurstville Local Environmental Plan 1994

Hurstville Local Environmental Plan 1994 is amended by inserting in appropriate order in the definition of *the map* in clause 5 (1) the following words:

Hurstville Local Environmental Plan 1994 (Amendment No 57)



Lake Macquarie Local Environmental Plan 2004 (Amendment No 15)

under the

Environmental Planning and Assessment Act 1979

I, the Minister for Planning, make the following local environmental plan under the *Environmental Planning and Assessment Act 1979*. (NEW0003915/S69)

FRANK SARTOR, M.P., Minister for Planning

e05-277-09.p01 Page 1

Clause 1

Lake Macquarie Local Environmental Plan 2004 (Amendment No 15)

Lake Macquarie Local Environmental Plan 2004 (Amendment No 15)

under the

Environmental Planning and Assessment Act 1979

1 Name of plan

This plan is Lake Macquarie Local Environmental Plan 2004 (Amendment No 15).

2 Aims of plan

This plan aims to amend Lake Macquarie Local Environmental Plan 2004 (the 2004 plan):

- (a) to rezone part of the land to which this plan applies from Zone 10 Investigation Zone to Zone 2 (1) Residential Zone to allow residential development on the land, and
- (b) to rezone part of the land from Zone 5 Infrastructure Zone to Zone 3 (2) Urban Centre (Support) Zone to allow urban development on the land, and
- (c) to remove the acquisition requirement under clause 55 of the 2004 plan (by omitting certain cross-hatching from the zoning map) in respect of part of the land so as to exclude that land from future acquisition by Lake Macquarie City Council, and
- (d) to adjust boundaries along subdivision and zoning boundaries between land within Zone 6 (1) Open Space Zone and Zone 2 (1) Residential Zone.

3 Land to which plan applies

- (1) In respect of the aim referred to in clause 2 (a), this plan applies to Lots 701–730, DP 1070859 and parts of Greystone Close, Bellevue Lane, Sandra Street, Bluerock Close and Harrington Street, Fennell Bay, as shown edged heavy black and lettered "2 (1)" on Sheet 1 of the map marked "Lake Macquarie Local Environmental Plan 2004 (Amendment No 15)" deposited in the office of Lake Macquarie City Council.
- (2) In respect of the aim referred to in clause 2 (b), this plan applies to Lot 3, DP 1012247 and part of Lots 1 and 2, DP 203907, Main Road, Cardiff, as shown edged heavy black and lettered "3 (2)" on Sheet 2 of that map.

Lake Macquarie Local Environmental Plan 2004 (Amendment No 15)

Clause 4

- (3) In respect of the aim referred to in clause 2 (c), this plan applies to parts of Lots 1 and 2, DP 203907, Main Road, Cardiff, as shown edged heavy black on Sheet 2 of that map.
- (4) In respect of the aim referred to in clause 2 (d), this plan applies to part of Lots 2, 3, 6, 19 and 20, DP 1072337, Victoria Street, Teralba, as shown edged heavy black on Sheet 3 of that map.

4 Amendment of Lake Macquarie Local Environmental Plan 2004

Lake Macquarie Local Environmental Plan 2004 is amended by inserting in appropriate order in the definition of *the map* in the Dictionary the following words:

Lake Macquarie Local Environmental Plan 2004 (Amendment No 15)

Department of Primary Industries

FISHERIES MANAGEMENT ACT 1994

FISHERIES MANAGEMENT (AQUACULTURE) REGULATION 2002

Clause 39 (4) – Notice of Aquaculture Lease Renewal

THE Minister has renewed the following class 1 Aquaculture Leases:

OL75/168 within the estuary of Port Stephens, having an area of 0.1286 hectares to Grahame Andrews and Anthony Ross Parsons of Oyster Cove, NSW, for a term of 15 years expiring on 4 January 2021

BILL TALBOT,

A/Director

Fisheries Conservation and Aquaculture Branch Agriculture, Fisheries and Regional Relations Division Department of Primary Industries

FISHERIES MANAGEMENT ACT 1994

FISHERIES MANAGEMENT (AQUACULTURE) REGULATION 2002

Clause 39 (4) – Notice of Aquaculture Lease Renewal

THE Minister has renewed the following class 1 Aquaculture Leases:

OL60/189 within the estuary of Wallis Lake, having an area of 0.1673 hectares to Michael David De Gioia of Tuncurry, NSW, for a term of 15 years expiring on 11 October 2020.

OL61/085 within the estuary of Wallis Lake, having an area of 0.0840 hectares to Michael David De Gioia of Tuncurry, NSW, for a term of 15 years expiring on 6 September 2020.

BILL TALBOT,

A/Director

Fisheries Conservation and Aquaculture Branch Agriculture, Fisheries and Regional Relations Division Department of Primary Industries

FISHERIES MANAGEMENT ACT 1994

FISHERIES MANAGEMENT (AQUACULTURE) REGULATION 2002

Clause 39 (4) – Notice of Aquaculture Lease Renewal

The Minister has renewed the following class 1 Aquaculture Leases:

OL76/034 within the estuary of Nambucca River, having an area of 0.8967 hectares to Rob Armstrong Oysters Pty Ltd of Laurieton, NSW, for a term of 15 years expiring on 18 June 2021.

BILL TALBOT,

A/Director

Fisheries Conservation and Aquaculture Branch Agriculture, Fisheries and Regional Relations Division Department of Primary Industries

MINERAL RESOURCES

NOTICE is given that the following applications have been received:

EXPLORATION LICENCE APPLICATIONS

(06-146)

No. 2723, BIG SKY HOLDINGS PTY LIMITED (ACN 108 476 384), area of 30 units, for Group 1, dated 24 April, 2006. (Orange Mining Division).

(06-147)

No. 2724, DIAMONEX LIMITED (ACN 091 951 978), area of 6 units, for Group 6, dated 1 May, 2006. (Sydney Mining Division).

(06-150)

No. 2726, SILVER MINES LIMITED (ACN 107 452 942), area of 15 units, for Group 1, dated 9 May, 2006. (Armidale Mining Division).

(06-153)

No. 2729, COPI HILL PTY LTD (ACN 093 462 527), area of 2 units, for Group 2, dated 11 May, 2006. (Cobar Mining Division).

(06-212)

No. 2730, JUDDS CREEK EXPLORATION PTY LIMITED (ACN 119 770 151), area of 97 units, for Group 1, dated 19 May, 2006. (Orange Mining Division).

(06-213)

No. 2731, JUDDS CREEK EXPLORATION PTY LIMITED (ACN 119 770 151), area of 100 units, for Group 1, dated 19 May, 2006. (Orange Mining Division).

(06-214)

No. 2732, SOUTHERN GOLD LIMITED (ACN 107 424 519), area of 95 units, for Group 1, dated 19 May, 2006. (Orange Mining Division).

(06-215)

No. 2733, JUDDS CREEK EXPLORATION PTY LIMITED (ACN 119 770 151), area of 99 units, for Group 1, dated 19 May, 2006. (Orange Mining Division).

(06-216)

No. 2734, JUDDS CREEK EXPLORATION PTY LIMITED (ACN 119 770 151), area of 100 units, for Group 1, dated 19 May, 2006. (Orange Mining Division).

(06-217)

No. 2735, CLANCY EXPLORATION PTY LTD (ACN 105 578 756), area of 49 units, for Group 1, dated 19 May, 2006. (Orange Mining Division).

(06-218)

No. 2736, CLANCY EXPLORATION PTY LTD (ACN 105 578 756), area of 31 units, for Group 1, dated 19 May, 2006. (Orange Mining Division).

(06-219)

No. 2737, COMET RESOURCES LIMITED (ACN 060 628 202), area of 40 units, for Group 1, dated 19 May, 2006. (Orange Mining Division).

MINING LEASE APPLICATIONS

(06-111)

No. 276, GRAHAM MURRAY RICHARDSON, area of about 25.64 square kilometres, to mine for gypsum, dated 10 March, 2006. (Broken Hill Mining Division).

(06-149)

No. 281, POLYMETALS MINING SERVICES PTY LTD (ACN 075 664 961), area of about 1.881 square kilometres, to mine for barite and silver, dated 4 May, 2006. (Cobar Mining Division).

IAN MACDONALD, M.L.C., Minister for Mineral Resources.

NOTICE is given that the following application has been granted:

EXPLORATION LICENCE APPLICATION

(05-309)

No. 2626, now Exploration Licence No. 6561, JOHN LESLIE LOVE, County of Harden, Map Sheet (8528), area of 2 units, for Group 1, dated 2 May, 2006, for a term until 1 May, 2008.

IAN MACDONALD, M.L.C., Minister for Mineral Resources.

NOTICE is given that the following application has been withdrawn:

EXPLORATION LICENCE APPLICATION

(06-142)

No. 2718, BIG SKY HOLDINGS PTY LIMITED (ACN 108 476 384), County of Kennedy, Map Sheet (8432). Withdrawal took effect on 5 May, 2006.

IAN MACDONALD, M.L.C., Minister for Mineral Resources.

NOTICE is given that the following applications for renewal have been received:

(T82-1711)

Exploration Licence No. 2033, CLIMAX AUSTRALIA PTY LIMITED (ACN 002 164 598), area of 42 units. Application for renewal received 17 May, 2006.

(T82-1488)

Exploration Licence No. 3767, CLIMAX AUSTRALIA PTY LIMITED (ACN 002 164 598), area of 19 units. Application for renewal received 17 May, 2006.

(T02-0012)

Exploration Licence No. 5959, RED METAL LIMITED (ACN 103 367 684), area of 12 units. Application for renewal received 18 May, 2006.

(T02-0438)

Exploration Licence No. 6258, TEMPLAR RESOURCES LIMITED (ACN 085 644 944), area of 80 units. Application for renewal received 16 May, 2006.

(T04-0030)

Exploration Licence No. 6274, SHERWOOD VENTURES PTY LTD (ACN 107 201 687), area of 39 units. Application for renewal received 23 May, 2006.

IAN MACDONALD, M.L.C., Minister for Mineral Resources.

RENEWAL OF CERTAIN AUTHORITIES

NOTICE is given that the following authorities have been renewed:

(T86-0932)

Exploration Licence No. 2934, ADANAK EXPLORATIONS PTY LIMITED (ACN 001 955 513), County of Georgiana, Map Sheet (8729), area of 12 units, for a further term until 22 October, 2006. Renewal effective on and from 11 May, 2006.

(T99-0122)

Exploration Licence No. 5654, CAPITAL MINING PTY LTD (ACN 104 551 171), County of Wellesley, Map Sheet (8723), area of 15 units, for a further term until 17 December, 2007. Renewal effective on and from 11 May, 2006.

(T98-1138)

Exploration Licence No. 5668, PEREGRINE MINERAL SANDS N.L. (ACN 009 307 591), County of Taila, Map Sheet (7328, 7428), area of 7 units, for a further term until 4 January, 2008. Renewal effective on and from 8 May, 2006.

(T99-0159)

Exploration Licence No. 5697, CAPITAL MINING PTY LTD (ACN 104 551 171), County of Beresford, Map Sheet (8725), area of 24 units, for a further term until 8 March, 2008. Renewal effective on and from 11 May, 2006.

(T01-0120)

Exploration Licence No. 5891, DENIS MICHAEL WALSH, County of Gipps, Map Sheet (8230), area of 1 units, for a further term until 20 September, 2007. Renewal effective on and from 12 April, 2006.

(T02-0095)

Exploration Licence No. 6017, MOLY MINES LIMITED (ACN 103 295 521), County of Roxburgh, Map Sheet (8830 & 8831), area of 4 units, for a further term until 27 October, 2006. Renewal effective on and from 27 April, 2006.

(T02-0414)

Exploration Licence No. 6057, LLOYD VINCENT CUDDEN, County of Gordan, Map Sheet (8632), area of 3 units, for a further term until 19 February, 2007. Renewal effective on and from 7 March, 2006.

(T03-0104)

Exploration Licence No. 6161, BIG ISLAND MINING LIMITED (ACN 112 787 470), Counties of Canbelego and Cowper, Map Sheet (8135), area of 45 units, for a further term until 20 November, 2007. Renewal effective on and from 9 May, 2006.

IAN MACDONALD, M.L.C., Minister for Mineral Resources.

REFUSAL OF APPLICATIONS FOR RENEWAL

NOTICE is given that the applications for renewal in respect of the following authorities have been refused:

(T99-0123)

Exploration Licence No. 5623, MILLENNIUM MINERALS (OPERATIONS) PTY LIMITED (ACN 077 507 521), County of Lincoln, Map Sheet (8633, 8733), area of 41 units. The authority ceased to have effect on 12 May, 2006.

(T01-0124)

Exploration Licence No. 5902, DIAMOND ROSE NL (ACN 075 860 472), County of Rous, Map Sheet (9540, 9541), area of 36 units. The authority ceased to have effect on 16 May, 2006.

IAN MACDONALD, M.L.C., Minister for Mineral Resources.

CANCELLATION OF AUTHORITIES AT REQUEST OF HOLDERS

NOTICE is given that the following authorities have been cancelled:

(04-569)

Exploration Licence No. 6369, GOLDEN CROSS OPERATIONS PTY. LTD. (ACN 050 212 827), County of Yancowinna, Map Sheet (7133), area of 3 units. Cancellation took effect on 18 May, 2006.

(04-570)

Exploration Licence No. 6371, GOLDEN CROSS OPERATIONS PTY. LTD. (ACN 050 212 827), County of Yancowinna, Map Sheet (7133, 7233, 7234), area of 51 units. Cancellation took effect on 18 May, 2006.

IAN MACDONALD, M.L.C., Minister for Mineral Resources.

PART CANCELLATION

NOTICE is given that the following authority has been cancelled in part:

(05-207)

Exploration Licence No. 6451, RADIANT SOLUTIONS PTY LTD (ACN 075 254 974).

Description of area cancelled:

An area of 14 units has been cancelled. For further information contact Titles Branch.

Part cancellation took effect on 16 March, 2006.

The authority now embraces an area of 21 units.

IAN MACDONALD, M.L.C., Minister for Mineral Resources.

ERRATUM NOTICE

Under the heading

NOTICE is given that the following applications have been granted:

EXPLORATION LICENCE APPLICATIONS

appearing in Government Gazette No 61, 5th May 2006 Folio 2760 the following entry appeared:

(05-277)

No. 2595, now Exploration Licence No. 6559, Donald John PERKIN and GOLDEN REEF ENTERPRISES PTY LTD (ACN 008 138 136), County of Monteagle, Map Sheet (8529, 8530), area of 18 units, for Group 1, dated 13 April 2006, for a term until 12 April 2008. As a result of the grant of this title, Exploration Licence No. 5152 has ceased to have effect.

This entry should be replaced with:

(05-277)

No. 2595, now Exploration Licence No. 6559, Donald John PERKIN and GOLDEN REEF ENTERPRISES PTY LTD (ACN 008 138 136), County of Monteagle, Map Sheet (8529, 8530), area of 18 units, for Group 1, dated 13 April 2006, for a term until 12 April 2008.

ERRATUM NOTICE

Under the heading

NOTICE is given that the following applications have been received:

EXPLORATION LICENCE APPLICATIONS

appearing in Government Gazette No 66, 19th May 2006 the following entries appeared:

(06-154)

No. 2730, TEST FRANCIS YOUNG (ACN 012345678), area of 2 units, for Group 1 and Group 2, dated 17 May, 2006. (Singleton Mining Division).

(06-155)

No. 2731, TEST FRANCIS YOUNG (ACN 012345678) AND TEST GARBAGE (ACN 999 888 777), area of 2 units, for Group 1, dated 17 May, 2006. (Armidale Mining Division).

These two applications were for testing purposes and have since been removed from the database and the numbers reallocated.

IAN MACDONALD, M.L.C., Minister for Mineral Resources.

RURAL LANDS PROTECTION ACT 1998

Appointment of Police Officers as Authorised Officers

I, B. D. BUFFIER, Director-General of NSW Department of Primary Industries, pursuant to sections 185 and 186 of the Rural Lands Protection Act 1998 ("the Act"), hereby:

1. revoke the instrument of appointment signed by the Director-General on 5 December 2002, in relation to the appointment of police officers as authorised officers under the Act and any appointment revived as a result of this revocation; and

2. appoint all police officers as authorised officers for the purposes of the following parts of the Act and of the Rural Lands Protection (General) Regulation 2001 ("the Regulation"):

Part 8 of the Act ("Travelling stock reserves and public roads"),

Part 9 of the Act ("Stock watering places"),

Part 10A of the Act ("Transportation of stock by vehicle"),

Part 12 of the Act ("Powers of authorised officers"),

Part 4 of the Regulation ("Travelling stock reserves and public roads"),

Part 5 of the Regulation ("Stock watering places"),

Part 6A of the Regulation ("Transportation of stock by vehicle"); and

Part 8 of the Regulation ("Stock identification").

Dated this 16th day of May 2006.

B. D. BUFFIER, Director-General, NSW Department of Primary Industries

Roads and Traffic Authority

ROADS ACT 1993

LAND ACQUISITION (JUST TERMS COMPENSATION) ACT 1991

Notice of Compulsory Acquisition of Land at North Ryde and Marsfield in the Ryde City Council area

THE Roads and Traffic Authority of New South Wales by its delegate declares, with the approval of Her Excellency the Governor, that the land described in the Schedule below is acquired by compulsory process under the provisions of the Land Acquisition (Just Terms Compensation) Act 1991 for the purposes of the Roads Act 1993.

T D Craig Manager, Compulsory Acquisition & Road Dedication Roads and Traffic Authority of New South Wales

SCHEDULE

ALL those pieces or parcels of public roads situated in the Ryde City Council area, Parish of Hunters Hill and County of Cumberland, shown as:

Lot 1 Deposited Plan 883883, being part of the land remaining in Certificate of Title Volume 1532 Folio 40 and said to be in the possession of the Ryde City Council; and

Lots 19 and 20 Deposited Plan 868513 unlimited in height and depth, being parts of public roads notified in Government Gazette No 77 of 19 June 1970 on page 2448 and Crown land, and said to be in the possession of Ryde City Council and the Crown.

(RTA Papers FPP 5M4361; RO F2/387.11091)

ROADS ACT 1993

LAND ACQUISITION (JUST TERMS COMPENSATION) ACT 1991

Notice of Compulsory Acquisition of Land at Cobaki Lakes in the Tweed Shire Council area

THE Roads and Traffic Authority of New South Wales by its delegate declares, with the approval of Her Excellency the Governor, that the land described in Schedule below is acquired by compulsory process under the provisions of the Land Acquisition (Just Terms Compensation) Act 1991 for the purposes of the Roads Act 1993.

T D Craig Manager, Compulsory Acquisition & Road Dedication Roads and Traffic Authority of New South Wales

SCHEDULE

ALL those pieces or parcels of land situated in the Tweed Shire Council area, Parish of Terranora and County of Rous, shown as:

Lots 4 to 7 inclusive Deposited Plan 1093882, being parts of the land in Reserve No 1011248 for Future Public Requirements notified in Government Gazette No 23 of 17 February 2006 on page 841 and said to be in the possession of the Crown and the Crown Lands Reserve Trust (trustee); and

Lot 8 Deposited Plan 1093882, being Crown public road.

(RTA Papers FPP 6M490)

ROADS ACT 1993

LAND ACQUISITION (JUST TERMS COMPENSATION) ACT 1991

Notice of Compulsory Acquisition of Land at Glenwood in the Blacktown City Council area

The Roads and Traffic Authority of New South Wales by its delegate declares, with the approval of Her Excellency the Governor, that the land described in the schedule below is acquired by compulsory process under the provisions of the Land Acquisition (Just Terms Compensation) Act 1991 for the purposes of the Roads Act 1993.

T D Craig Manager, Compulsory Acquisition & Road Dedication Roads and Traffic Authority of New South Wales

SCHEDULE

ALL those pieces or parcels of land situated in the Blacktown City Council area, Parish of Gidley and County of Cumberland, shown as Lots 102 and 103 Deposited Plan 1092236, being part of the land in Certificate of Title 300/1024047, excluding from the compulsory acquisition any existing easements.

The land is said to be in the possession of Almona Pty Limited (registered proprietor) and Westpac Banking Corporation (mortgagee).

(RTA Papers: FPP 5M4629)

ROADS ACT 1993

Notice under Clause 17 of the Road Transport (Mass, Loading and Access) Regulation 1996

HAY SHIRE COUNCIL, in pursuance of Division 2 of Part 3 of the Road Transport (Mass, Loading and Access) Regulation 1996, by this Notice, specify the routes and areas on or in which B-Doubles may be used subject to any requirements or conditions set out in the Schedule.

GENERAL MANAGER,
Hay Shire Council
(by delegation from the Minister for Roads)

SCHEDULE

1. Citation

This Notice may be cited as the Hay Shire Council Road Train Notice No. 1, 2006.

2. Commencement

This Notice takes effect from the date of gazettal.

3. Effect

This Notice remains in force until 1 July 2006, unless it is amended or repealed earlier.

4. Application

This Notice applies to Road Trains which comply with Schedule 1 to the Road Transport (Mass, Loading and Access) regulation 1996 and Schedule 4 to the Road Transport (Vehicle Registration) Regulation 1998.

5. Routes

Road Train routes within the Hay Shire Council.

Road Name	Starting Point	Finishing Point	Conditions
Murray Street.	Intersection of Lachlan Street.	Corner of Pine Street.	22 May 2006 – 1 July 2006.
Pine Street.	Corner of Murray Street.	Corner of Brunker Street.	22 May 2006 – 1 July 2006.
Brunker Street.	Corner of Pine Street.	Intersection of Lachlan Street.	22 May 2006 – 1 July 2006.

Road Transport (General) Act 2005 General Class 3 Concrete Pipe Carrier Notice under Division 5 of Part 2 of the Road Transport (Mass, Loading and Access) Regulation 2005

I, Brett Skinner, Acting Chief Executive of the Roads and Traffic Authority, in pursuance of Part 2, Division 5 of the *Road Transport (Mass, Loading and Access) Regulation 2005*, by this Notice, exempt vehicles carrying concrete pipes from the provisions of clause 75 of Schedule 4 to the Road Transport (Vehicle Registration) Regulation 1998, subject to the conditions and requirements set out in this Notice.

Brett Skinner
A/ Chief Executive
Roads and Traffic Authority

Index

Part 1 Preliminary

- **1.1** Citation
- **1.2** Commencement
- **1.3** Interpretations
- 1.4 Effect
- **1.5** Application

Part 2 Operating and travel requirements

- 2.1 Operating requirements
- 2.2 Travel requirements

Part 3 Dimension limits

- **3.1** Width of vehicles and loads
- **3.2** Compliance with other dimension limits

Part 4 Definitions

Part 1 – Preliminary

1.1 Citation

This Notice may be cited as the General Class 3 Concrete Pipe Carrier Notice 2006.

1.2 Commencement

This Notice takes effect on 1 June 2006.

1.3 Interpretations

- 1.3.1 Unless stated otherwise, words and expressions used in this Notice that are defined in Part 4 of this Notice or the Dictionary forming part of the Road Transport (Mass, Loading and Access) Regulation 2005 have the same meanings as those set out in that Part or that Dictionary.
- 1.3.2 Except where a contrary intention is indicated, the index, diagrams and notes in the text of this Notice do not form part of this Notice.

1.4 Effect

This Notice remains in force until 31 August 2006 unless it is amended or repealed earlier.

1.5 Application

- 1.5.1 This Notice applies provided that the motor vehicles, of the kind described in clause 1.5.2 are operated in accordance with the operation and travel requirements in Part 2 to this Notice.
- 1.5.2 This Notice applies to a Class 3 vehicle used to carry concrete pipes loaded transversely which does not, apart from its load of concrete pipes, exceed 2.5 metres in width.

Note: The concessional arrangements allowed by this Notice do not apply to B-doubles or road trains

Part 2 – Operating and travel requirements

2.1 Operating requirements

2.1.1 A copy of this Notice must be carried in the driving compartment whenever the vehicle is operating as a Class 3 vehicle carrying concrete pipes and must be produced to a police officer or an authorised officer when requested.

2.2 Travel requirements

- 2.2.1 A Class 3 vehicle carrying concrete pipes wider than 2.5 m must comply with the provisions of Part 4 Requirements for Class 1 Vehicles (Other than Agricultural Machines or Agricultural Implements) of the General Class 1 Oversize Notice 2002.
- 2.2.2 For the purposes of this Notice, the following roads in Emu Plains are deemed to be included in the Sydney Metropolitan Travel Zone for Overdimension Notices in Part 6 of the General Class 1 Oversize Notice 2002:

M4 Motorway, Russell Street, Old Bathurst Road, Great Western Highway.

Part 3 – Dimension limits

- 3.1 The width of any load of concrete pipes carried on a Class 3 vehicle operating under this Notice must not exceed 2.65 metres.
- 3.2 A Class 3 vehicle and its load must comply with all other dimension limits provided in the Regulations, including those relating to overhangs.

Part 4 – Definitions

"authorised officer" means a person employed by the RTA as an enforcement officer.

"Class 3 vehicle" means a restricted access vehicle other than a Class 1 vehicle or a Class 2 vehicle.

Other Notices

CASINO CONTROL ACT 1992

Order

PURSUANT to section 66(1) of the Casino Control Act 1992, the Casino Control Authority does, by this Order, approve the following amendments to the rules for the playing of the game of "Baccarat" in the casino operated by Star City Pty Limited under licence granted by the Casino Control Authority on 14 December 1994:

- (1) Amendments to the rules for the playing of "Baccarat"
 - (a) Within Baccarat sub-rule 1.1, the following new definition of "Dragon Bonus" is approved:
 - "Dragon Bonus wager" means an optional additional wager which may be made by a player in accordance with rule 10.4;
 - (b) Within Baccarat sub-rule 1.1, the definition of "Perfect Pairs wager" is repealed and in substitution therefor, the following new definition of "Perfect Pairs wager" is approved:
 - "Perfect Pairs wager" means an optional additional wager which may be made by a player in accordance with rule 10.3;
 - (c) Within Baccarat sub-rule 1.1, the following new definition of "standoff" is approved:
 - "standoff" means where a wager shall neither win nor lose:
 - (d) Baccarat sub-rule 2.2 is repealed and in substitution therefor, the following new sub-rule 2.2 is approved:
 - 2.2 The layout cloth covering the table shall display the name and/or logo of the casino, shall have areas designated for the placement of wagers by both seated and standing players and shall be marked in a manner substantially similar to that shown in diagram "A", "B", "C", "D", "E", "F", "G", "H" or "I" and having numbered spaces for between 7 and 14 seated players.
 - (e) The following new Baccarat sub-rule 2.6 is approved:
 - 2.6 Where the Dragon Bonus option is offered a sign indicating the payout odds shall be displayed on the table.
 - (f) Baccarat sub-rule 5.1 is repealed and in substitution therefor, the following new sub-rule 5.1 is approved:
 - 5.1 The wagers define in this rule shall be the permissible wagers at the game of Baccarat:
 - 5.1.1 a wager on the "Player's Hand" which shall
 - 5.1.1.1 win if the Player's Hand has a point count higher than that of the Banker's Hand;
 - 5.1.1.2 lose if the Player's Hand has a point count lower than that of the Banker's Hand;
 - 5.1.1.3 be declared a standoff if the point counts of the Player's Hand and the Banker's Hand are equal;

- 5.1.2 a wager on the "Banker's Hand" which shall
 - 5.1.2.1 win if the Banker's Hand has a point count higher than that of the Player's Hand;
 - 5.1.2.2 lose if the Banker's Hand has a point count lower than that of the Player's Hand;
 - 5.1.2.3 be declared a standoff if the point counts of the Banker's Hand and the Player's Hand are equal;
- 5.1.3 a "Tie" bet which shall win if the point counts of the Player's Hand and the Banker's Hand are equal and shall lose if such point counts are not equal.
- (g) Baccarat sub-rule 5.5 is repealed and in substitution therefor, the following new sub-rule 5.5 is approved:
 - 5.5 Where the layout in use is A, B, C, D, F, G, H or I, a casino supervisor may permit up to three players to wager on any one wagering area of the layout.
- (h) Baccarat rule 10 is repealed and in substitution therefor, the following new rule 10 is approved:
 - 10 Even Money Baccarat, Dragon Bonus and Perfect Pairs
 - 10.1 Where the game in play is Even Money Baccarat or the optional wager of Dragon Bonus or Perfect Pairs is offered, the approved rules of Baccarat shall apply, except where the rules are inconsistent with the rules of Even Money Baccarat, Dragon Bonus or Perfect Pairs, in which case the rules of Even Money Baccarat, Dragon Bonus or Perfect Pairs shall prevail.
 - 10.2 The casino operator may in its discretion offer players the opportunity to make Perfect Pairs wagers or Dragon Bonus wagers in accordance with this rule.
 - 10.3 Perfect Pairs
 - 10.3.1 Where the Perfect Pairs wager is offered, and the game of Baccarat is played at a table with a layout cloth marked in a manner substantially similar to that shown in diagram "F" or "G", any player may elect to place a Perfect Pairs wager on the Banker's Hand and/or the Player's Hand before the coup commences. Perfect Pairs wagers shall be placed in the appropriate playing area of the layout.
 - 10.3.2 The amount required to make a Perfect Pairs wager shall be shown on a sign at the table.
 - 10.3.3 A Casino Duty Manager may limit the placement of Perfect Pairs wagers

- to those players who have also placed an initial Baccarat wager in accordance with rule 5, providing:
- 10.3.3.1 prior notification of the restriction is given to Surveillance and an inspector; and
- 10.3.3.2 a sign advising players of the restriction is displayed at the table.
- 10.3.4 Where players are not required to have placed an initial wager in accordance with rule 5, there must be at least one initial wager placed on either the Banker's Hand, the Player's Hand or the Tie in accordance with rule 5 before a players(s) may make a Perfect Pairs wager and the cards are dealt for that coup.
- 10.3.5 Up to three Perfect Pairs wagers shall be allowed per playing area and a player may only place one Perfect Pairs wager on the Banker's Hand and/or Player's Hand per coup. Subject to rule 10.3.3, preference of wagering will be given to those players who have also placed an initial Baccarat wager in accordance with rule 5, with any available positions going to other players in the order that wagers are placed.
- 10.3.6 For the purposes of playing "Perfect Pairs" a pair shall mean a hand that comprises the first two cards dealt to either the Banker's Hand or the Player's Hand that are:
 - 10.3.6.1 of the same number, namely, Ace, 2, 3, 4, 5, 6, 7, 8, 9 or 10; or
 - 10.3.6.2 of the same picture type, namely jack, queen or king.
- 10.3.7 Where a Perfect Pairs wager is made on either the Banker's Hand or the Player's Hand and the initial two cards dealt to that particular hand in that coup are:
 - 10.3.7.1 A "Mixed Pair" being a pair that comprises two cards of the same number or picture type but of different colours (i.e. one red card and one black card), the player shall win and be paid at the odds of five to one;
 - 10.3.7.2 A "Coloured Pair" being a pair that comprises two cards of the same number or picture type and colour but of different suits (i.e. clubs and spades), the player shall win and be paid at the odds of ten to one:

- 10.3.7.3 A "Perfect Pair" being a pair that comprises of two cards of the same number or picture type and suit (i.e. two queens of spades or two 5 of clubs), the player shall win and be paid at the odds of thirty to one.
- 10.3.8 Losing Perfect Pairs wagers shall be collected and winning Perfect Pairs wagers paid by the dealer at settlement.

10.4 Dragon Bonus

- 10.4.1 Where the Dragon Bonus wager is offered, and the game of Baccarat is played at a table with a layout cloth marked in a manner substantially similar to that shown in diagram "H" or "I", a player may elect to place a Dragon Bonus wager on the Banker's Hand and/or the Player's Hand before the coup commences. Dragon Bonus wagers shall be placed in the appropriate playing area of the layout.
- 10.4.2 The amount required to make a Dragon Bonus wager shall be shown on a sign at the table.
- 10.4.3 A Casino Duty Manager may limit the placement of Dragon Bonus wagers to those players who have also placed an initial Baccarat wager in accordance with rule 5, providing:
 - 10.4.3.1 prior notification of the restriction is given to Surveillance and an inspector; and
 - 10.4.3.2 a sign advising players of the restriction is displayed at the table.
- 10.4.4 Where players are not required to have placed an initial wager in accordance with rule 5, there must be at least one initial wager placed on either the Banker's Hand, the Player's Hand or the Tie in accordance with rule 5 before any player may make a Dragon Bonus wager and the cards are dealt for that coup.
- 10.4.5 Up to three Dragon Bonus wagers shall be allowed per playing area and a player may only place one Dragon Bonus wager on the Banker's Hand and/or Player's Hand per coup. Subject to rule 10.4.3, preference of wagering will be given to those players who have also placed an initial Baccarat wager in accordance with rule 5, with any available positions going to other players in the order that wagers are placed.
- 10.4.6 A wager on the Dragon Bonus Banker's Hand shall:
 - 10.4.6.1 win if the point count total of the Banker's Hand forms a natural of eight or nine, and has a higher point count total than the Player's Hand; or

- 10.4.6.2 win if the point count total of the Banker's Hand does not form a natural and is four points higher than the Player's Hand; or
- 10.4.6.3 win if the point count total of the Banker's Hand does not form a natural and is five points higher than the Player's Hand;
- 10.4.6.4 win if the point count total of the Banker's Hand does not form a natural and is six points higher than the Player's Hand;
- 10.4.6.5 win if the point count total of the Banker's Hand does not form a natural and is seven points higher than the Player's Hand; or
- 10.4.6.6 win if the point count total of the Banker's Hand does not form a natural and is eight points higher than the Player's Hand; or
- 10.4.6.7 win if the point count total of the Banker's Hand does not form a natural and is nine points higher than the Player's Hand; or
- 10.4.6.8 be declared a standoff if the Banker's Hand and Player's Hand both form a natural with the same point count total; and
- 10.4.6.9 lose if the Banker's Hand and Player's Hand do not form a natural and have the same point count total.
- 10.4.7 A wager on the Dragon Bonus Player's Hand shall:
 - 10.4.7.1 win if the point count total of the Player's Hand forms a natural of eight or nine, and has a higher point count total than the Banker's Hand; or
 - 10.4.7.2 win if the point count total of the Player's Hand does not form a natural and is four points higher than the Banker's Hand;
 - 10.4.7.3 win if the point count total of the Player's Hand does not form a natural and is five points higher than the Banker's Hand; or
 - 10.4.7.4 win if the point count total of the Player's Hand does not form a natural and is six points higher than the Banker's Hand;
 - 10.4.7.5 win if the point count total of the Player's Hand does not form a natural and is seven points higher than the Banker's Hand; or

- 10.4.7.6 win if the point count total of the Player's Hand does not form a natural and is eight points higher than the Banker's Hand; or
- 10.4.7.7 win if the point count total of the Player's Hand does not form a natural and is nine points higher than the Banker's Hand; or
- 10.4.7.8 be declared a standoff if the Player's Hand and Banker's Hand both form a natural with the same point count total; and
- 10.4.7.9 lose if the Player's Hand and Banker's Hand do not form a natural and have the same point count total.
- 10.4.8 Winning Dragon Bonus wagers will be settled in accordance with one of the prize schedules approved by the Authority. The applicable odds will be displayed on a sign at the table.
- (i) The following new Diagram "H" and Diagram "I" are approved:

DIAGRAM H DRAGON BONUS LAYOUT

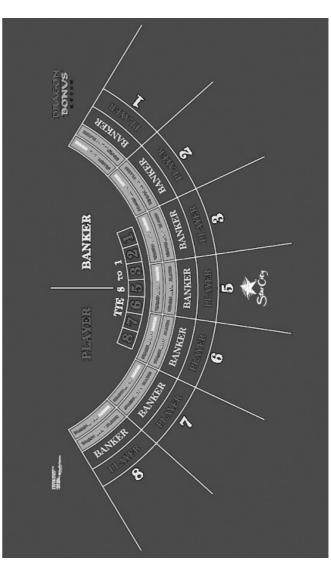
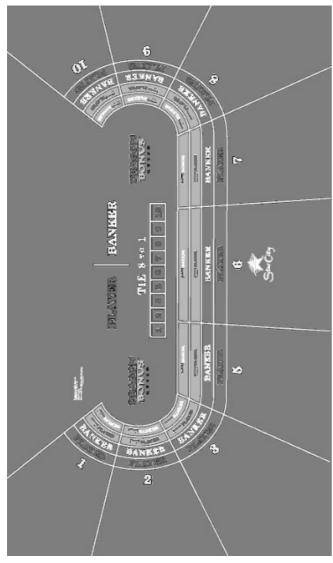


DIAGRAM I DRAGON BONUS LAYOUT



This Order shall take effect on and from the date of publication.

Signed at Sydney, this 24th day of May 2006.

BRIAN FARRELL, Chief Executive, for and on behalf of the Casino Control Authority.

CO-OPERATIVES ACT 1992

Notice under section 601AA of the Corporations Law as applied by section 325 of the Co-Operatives Act 1992

NOTICE is hereby given that the Co-operative mentioned below will be deregistered when two months have passed since the publication of this notice.

Junee ALIVE Youth & Community Development Co-operative Limited

Dated this twenty third day of May 2006.

C. GOWLAND, Delegate of The Registrar of Co-Operatives

DISTRICT COURT ACT 1973

District Court Amendment (Property Relationships) Rule 2006 under the District Court Act 1973

THE District Court Rule Committee made the following rule of court under the District Court Act 1973, on 16 May 2006.

A. R. GREW, Secretary to the District Court Rule Committee

Explanatory note

The object of this rule is to omit Part 51D rule 1 (Property (Relationships) Act 1984) of the District Court Rules 1973 as the procedural provisions which relate to proceedings under the Property (Relationships) Act 1984 are now dealt with in the Uniform Civil Procedure Rules 2005.

District Court Amendment (Property Relationships) Rule 2006 under the District Court Act 1973

1. Name of Rule

This rule is the District Court Amendment (Property Relationships) Rule 2006.

2. Amendment of District Court Rules 1973

The District Court Rules 1973 are amended as set out in Schedule 1.

SCHEDULE 1 – Amendment

(Clause 2)

Part 51D rule 1 Property (Relationships) Act 1984 Omit the rule.

ELECTRICITY SUPPLY ACT 1995

Independent Pricing and Regulatory Tribunal of New South Wales

Application for Licence to Supply Electricity (Reference: 06/208)

THE Tribunal has received an application for an electricity retail supplier's licence under the Electricity Supply Act 1995, from GREENTRICITY PTY LIMITED (ACN 116 613 435) to operate in New South Wales.

The Tribunal seeks public submissions on this application. Submissions should address the assessment criteria contained in the Electricity Supply Act 1995.

All submissions should reach the Tribunal by Thursday, 6 July 2006. Please direct enquiries to Mr Gary Drysdale on (02) 9290 8477.

JAMES COX, CEO, Full Time Member

Level 2, 44 Market Street, Sydney NSW 2000 (PO Box Q290, QVB Post Office NSW 1230). 26 May 2006.

ENERGY AND UTILITIES ADMINISTRATION (WATER CONTRIBUTIONS) ORDER 2006

I, DAVID CAMPBELL, MP, Minister for Water Utilities make the following Order under section 34J of the Energy and Utilities Administration Act 1987.

Dated at Sydney, this 26th day of May 2006.

DAVID CAMPBELL, M.P., Minister for Water Utilities

Explanatory Note

Section 34J of the Energy and Utilities Administration Act 1987 provides that the Minister may, by order published in the Gazette, require any one or more State water agencies to make an annual contribution for a specified financial year to the Water Savings Fund. The purpose of this Order is to require defined State Water agencies to make an annual contribution to the Water Savings Fund for the financial year commencing 1 July 2006.

1. Name of Order

This Order is the Energy and Utilities Administration (Water Contributions) Order 2006.

2. Commencement

This Order commences on the date that it is published in the Government Gazette.

3. Interpretation

The Explanatory Note to this Order does not form part of the Order.

4. Definitions

State water agency means a State water agency listed in column 1 of Schedule 1.

5. Annual contribution

- (1) A State water agency is required to make an annual contribution to the Water Savings Fund for the financial year commencing 1 July 2006.
- (2) The amount of the annual contribution to be paid by a State water agency is as set out in column 2 of Schedule 1.

6. Time for payment

The annual contribution is to be paid by quarterly instalments (each being equal to one-fourth of the annual contribution payable) on or before the first day of August 2006, November 2006, February 2007 and May 2007.

Schedule 1

Column 2	
Annual contribution	
\$1,050,000.00	
\$ 950,000.00	

FLUORIDATION OF PUBLIC WATER SUPPLIES ACT 1957

Notification of approval of addition of fluorine to a Public Water Supply (Tumbarumba)

PURSUANT to section 6 of the Fluoridation of Public Water Supplies Act 1957, I, Robyn Kruk, Director-General of the Department of Health, do by this notification hereby approve the addition of fluorine by the Tumbarumba Shire Council to the public water supply under its control to the town of Tumbarumba (in this notification referred to as the "Tumbarumba Water Supply").

This approval is subject to the following terms and conditions:

- 1. The Tumbarumba Shire Council may only add fluorine to the Tumbarumba Water Supply in accordance with this approval and any provisions, directions or approvals made or varied from time to time under the Fluoridation of Public Water Supplies Act 1957, the Code of Practice for the Fluoridation of Public Water Supplies made under that Act as in force from time to time, and the Fluoridation of Public Water Supplies Regulation 2002 or any subsequent Regulation made in its place; and
- 2. The Tumbarumba Shire Council shall maintain the content of fluorine in the Tumbarumba Water Supply at a target concentration level of 1.0 mg/L with an overall accuracy of +/- 5% and within an operating range of not more than 1.5 mg/L and not less than 0.9 mg/L and generally in accordance with the provisions of Part 10 of the Code of Practice for the Fluoridation of Public Water Supplies; and
- 3. The Tumbarumba Shire Council shall have commenced the upward adjustment of fluorine in the Tumbarumba Water Supply by no later than 30 May 2007, unless otherwise approved by the Chief Dental Officer of NSW Health or that officer's approved representative.

Signed at Sydney this twenty third day of May 2006.

ROBYN KRUK, Director-General

GEOGRAPHICAL NAMES ACT 1966

Notice of proposal to amend Address Locality Boundaries within the Cabonne Local Government Area

PURSUANT to the provisions of section 8 of the Geographical Names Act 1966, the Geographical Names Board hereby notifies that it proposes to amend the address locality boundaries in the Cabonne Local Government Area as shown on map GNB3691-1-C.

The map GNB3691-1-C may be viewed at Cabonne Council Administration Offices at Molong and Cudal, the Home and Community Office at Canowindra, the Business Enterprise Centre at Orange and the office of the Geographical Names Board, Land and Property Information, 346 Panorama Ave, Bathurst NSW 2795, for a period of one month from the publication of this notice.

Any person wishing to make comment upon this proposal may within one (1) month of the date of this notice write to the Secretary of the Board with that comment.

WARWICK WATKINS, Chairperson

Geographical Names Board, PO Box 143, Bathurst NSW 2795.

GEOGRAPHICAL NAMES ACT 1966

PURSUANT to the provisions of section 8 of the Geographical Names Act 1966, the Geographical Names Board hereby notifies that it proposes to assign the names listed hereunder as geographical names.

Any person wishing to make comment upon these proposals may within one (1) month of the date of this notice, write to the Secretary of the Board with that comment.

Proposed Name: Rosemarie Reserve.

Designation: Reserve.

L.G.A.: Wollongong City Council.

Parish: Wollongong.
County: Camden.
L.P.I. Map: Wollongong.
1:100,000 Map: Wollongong 9029.
Reference: GNB 5086.

Proposed Name: Pat Cullen Reserve.

Designation: Reserve.

L.G.A.: Upper Lachlan Shire Council.

Parish: Crookwell.
County: King.
L.P.I. Map: Crookwell.
1:100,000 Map: Crookwell 8729.
Reference: GNB 5104.

Proposed Name: James L Boyd Reserve.

Designation: Reserve.

L.G.A.: Lake Macquarie City Council.

Parish: Wallarah.
County: Northumberland.
L.P.I. Map: Swansea.

1:100,000 Map: Lake Macquarie 9231.

Reference: GNB 5100.

Proposed Name: Long Tan Reserve.

Designation: Reserve.

L.G.A.: Blacktown City Council.

Parish: Rooty Hill.
County: Cumberland.
L.P.I. Map: Riverstone.
1:100,000 Map: Penrith 9030.
Reference: GNB 5093.

Proposed Name: Laing Reserve.

Designation: Reserve.

L.G.A.: Blacktown City Council.

Parish: Prospect.
County: Cumberland.
L.P.I. Map: Riverstone.
1:100,000 Map: Penrith 9030.

Reference: GNB 5099.

Proposed Name: Mount Pleasant.
Designation: Mountain.
L.G.A.: Boorowa Council.

Parish: Wyangala. County: King. L.P.I. Map: Bigga.

1:100,000 Map: Crookwell 8729. Reference: GNB 5091.

Proposed Name: Judith Ambler Reserve.

Designation: Reserve.
L.G.A.: North Sydney Council.

Parish: Willoughby.
County: Cumberland.
L.P.I. Map: Parramatta River.
1:100,000 Map: Sydney 9130.
Reference: GNB 5103.

Proposed Name: Allen Brierley Reserve.

Designation: Reserve.

L.G.A.: Holroyd City Council.

Parish: St John.
County: Cumberland.
L.P.I. Map: Prospect.
1:100,000 Map: Penrith 9030.
Reference: GNB 5089.

Proposed Name: Barber Reserve.

Designation: Reserve.

L.G.A.: Campbelltown City Council.

Parish: St Peter.
County: Cumberland.
L.P.I. Map: Campbelltown.
1:100,000 Map: Wollongong 9029.
Reference: GNB 5094.

Proposed Name: Robinson Park. Designation: Reserve.

L.G.A.: Campbelltown City Council.

Parish: St Peter.
County: Cumberland.
L.P.I. Map: Campbelltown.
1:100,000 Map: Wollongong 9029.
Reference: GNB 5094.

Proposed Name: Eggleton Reserve.

Designation: Reserve.

L.G.A.: Campbelltown City Council.

Parish: St Peter.
County: Cumberland.
L.P.I. Map: Campbelltown.
1:100,000 Map: Wollongong 9029.
Reference: GNB 5094.

Proposed Name: Mujar Reserve.

Designation: Reserve.

L.G.A.: Holroyd City Council.

Parish: St John.
County: Cumberland.
L.P.I. Map: Prospect.
1:100,000 Map: Penrith 9030.
Reference: GNB 5096.

Proposed Name: Wallawa Reserve.

Designation: Reserve.

L.G.A.: Holroyd City Council.

Parish: St John.
County: Cumberland.
L.P.I. Map: Parramatta River.
1:100,000 Map: Sydney 9130.
Reference: GNB 5096.

Proposed Name: Warawara Reserve.

Designation: Reserve.

L.G.A.: Holroyd City Council.

Parish: St John. County: Cumberland. L.P.I. Map: Parramatta River. 1:100,000 Map: Sydney 9130. Reference: GNB 5096.

Proposed Name: Hugo Reserve. Designation: Reserve.

Newcastle City Council. L.G.A.:

Kahibah. Parish:

Reference:

County: Northumberland.

L.P.I. Map: Wallsend. 1:100,000 Map: Newcastle 9232. GNB 4678.

The position and the extent for these features are recorded and shown within the Geographical Names Register of New South Wales. This information can be accessed through the Board's Web Site at www.gnb.nsw.gov.au.

> WARWICK WATKINS, Chairperson

Geographical Names Board, PO Box 143, Bathurst NSW 2795.

GEOGRAPHICAL NAMES ACT 1966

Notice of proposal to Amend Address Locality Names and Boundaries within the Snowy River Local Government Area

PURSUANT to the provisions of section 8 of the Geographical Names Act 1966, the Geographical Names Board hereby notifies that it proposes amend address locality boundaries in the Snowy River Local Government Area as shown on map GNB3702.

The proposed amendments are necessary to enable the creation of a new address locality called Avonside.

The proposed boundaries for the address locality of Avonside as shown on map GNB3702-1-A may be viewed at Snowy River Shire Council Office at Berridale, Snowy River Shire Council Office at Razorback Plaza and at the office of the Geographical Names Board, Land and Property Information, 346 Panorama Avenue, Bathurst NSW 2795, for a period of one month from date of this notice.

Details of this proposal may also be viewed on the Boards web sit at www.gnb.nsw.gov.au.

Any person wishing to make comment upon this proposal may within one (1) month of the date of this notice write to the Secretary of the Board with that comment.

> WARWICK WATKINS, Chairperson

Geographical Names Board, PO Box 143, Bathurst NSW 2795.

GEOGRAPHICAL NAMES ACT 1966

Notice of proposal to Determine Address Locality Names and Boundaries within the Corowa Local Government Area

PURSUANT to the provisions of section 8 of the Geographical Names Act 1966, the Geographical Names Board hereby notifies that it proposes to define the address locality names and boundaries in the Corowa Local Government Area as shown on map GNB3758-1-A.

The map GNB3758-1-A may be viewed at Corowa Council Administration Offices and the office of the Geographical Names Board, Land and Property Information, 346 Panorama Avenue, Bathurst NSW 2795, for a period of one month from the publication of this notice.

This proposal may also be viewed and submissions lodged on the Geographical Names Board web site at www.gnb.nsw. gov.au during the one month consultation period.

Any person wishing to make comment upon this proposal may within one (1) month of the date of this notice write to the Secretary of the Board with that comment.

> WARWICK WATKINS, Chairperson

Geographical Names Board, PO Box 143, Bathurst NSW 2795.

HERITAGE ACT 1977

Direction Pursuant to Section 34(1)(a) to List an Item on the State Heritage Register

St Anne's Church Bondi SHR No. 1706

IN pursuance of section 34(1)(a) of the Heritage Act 1977, I, the Minister for Planning, having considered a recommendation of the Heritage Council of New South Wales, direct the Council to list the item of environmental heritage specified in Schedule "A" on the State Heritage Register. This listing shall apply to the curtilage or site of the item, being the land described in Schedule "B". The listing is subject to the site specific exemption from approval under section 57(2) of the Heritage Act 1977, described in Schedule "C", in addition to the standard exemptions.

> FRANK SARTOR, M.P., Minister for Planning

Dated: Sydney, 20th day of February 2006.

SCHEDULE "A"

The item known as St Anne's Church Bondi, situated on the land described in Schedule "B".

SCHEDULE "B"

All those pieces or parcels of land in part of Lot 1 of Deposited Plan 317699 in the Parish of Alexandria, County of Cumberland, shown on the plan catalogued HC 1957 in the office of the Heritage Council of New South Wales.

SCHEDULE "C"

Works and activities with a current and valid development consent issued by Waverley Council for Development Application number LD869/03 in accordance with the recommendations of the Heritage Council Approval Committee meeting of 4 February 2004.

HERITAGE ACT 1977

Direction Pursuant to Section 34(1)(a) to List an Item on the State Heritage Register

Bethanga Bridge SHR No. 1750

IN pursuance of section 34(1)(a) of the Heritage Act 1977, I, the Minister for Planning, having considered a recommendation of the Heritage Council of New South Wales, direct the Council to list the item of environmental heritage specified in Schedule "A" on the State Heritage Register. This listing shall apply to the curtilage or site of the item, being the land described in Schedule "B". The listing is subject to the standard exemptions under section 57(2) of the Heritage Act 1977.

FRANK SARTOR, M.P., Minister for Planning

Dated: Sydney, 19th day of February 2006.

SCHEDULE "A"

The item known as Bethanga Bridge, situated on the land described in Schedule "B".

SCHEDULE "B"

All those pieces or parcels of land known as Lot 1, DP 1066273 in Parish of Thurgoona, County of Goulburn, shown on the plan catalogued HC 2096 in the office of the Heritage Council of New South Wales.

LOCAL GOVERNMENT ACT 1993

Decrease in Number of Councillors Brewarrina Shire Council

I, KERRY HICKEY, M.P., Minister for Local Government, in pursuance of section 224A of the Local Government Act 1993, do hereby approve of the number of councillors of Brewarrina Shire Council being decreased from twelve to nine.

PROVIDED:

- 1. The decrease does not take place until the next ordinary election of the Council.
- 2. A casual vacancy in civic office occurring during the period starting from the date of this approval and until the next ordinary election is not to be filled unless the vacancy would cause the number of councillors of the Council to become less than nine.

Dated this 10th day of May 2006.

KERRY HICKEY, M.P., Minister for Local Government

LOCAL GOVERNMENT ACT 1993

DECREASE IN NUMBER OF COUNCILLORS

BLAYNEY SHIRE COUNCIL

I, KERRY HICKEY MP, Minister for Local Government, in pursuance of section 224A of the Local Government Act 1993, do hereby approve of the number of councillors of the Blayney Shire Council being decreased from nine to seven.

PROVIDED:

- 1. The decrease does not take place until the next ordinary election of the Council.
- 2. A casual vacancy in civic office occurring during the period starting from the date of this approval and until the next ordinary election is not to be filled unless the vacancy would cause the number of councillors of the Council to become less than seven.

Dated this 17th day of May 2006.

KERRY HICKEY, M.P., Minister for Local Government

LOCAL GOVERNMENT ACT 1993

DECREASE IN NUMBER OF COUNCILLORS GREATER TAREE CITY COUNCIL

I, KERRY HICKEY MP, Minister for Local Government, in pursuance of section 224A of the Local Government Act 1993, do hereby approve of the number of councillors of the Greater Taree City Council being decreased from twelve to nine.

PROVIDED:

- 1. The decrease does not take place until the next ordinary election of the Council.
- 2. Any future casual vacancies arising in the civic office of the Council after the date of this approval but before the next ordinary election should not be filled unless not filling the vacancy would result in less than the approved number of nine Councillors.

Dated this 15th day of May 2006.

KERRY HICKEY, M.P., Minister for Local Government

LOCAL GOVERNMENT ACT 1993

Corindi Sewerage

THE Minister for Water Utilities of the State of New South Wales, declares that all right, title and interest in the works described in the Schedule hereto, which were constructed for the purpose of Corindi Sewerage Scheme are vested in Coffs Harbour City Council.

DAVID CAMPBELL, M.P., Minister for Water Utilities

SCHEDULE

Works of sewerage comprising a new sewerage system for Corindi Beach including sewerage reticulation, four pumping stations, rising main, treatment plant, effluent storage pond, effluent irrigation system and all works incidental thereto.

LOCAL GOVERNMENT ACT 1993

White Cliffs Water Supply Augmentation Stage 2

THE Minister for Water Utilities of the State of New South Wales, declares that all right, title and interest in the works described in the Schedule hereto, which were constructed for the purpose of White Cliffs Water Supply Augmentation Stage 2 Scheme are vested in Central Darling Shire Council.

DAVID CAMPBELL, M.P., Minister for Water Utilities

SCHEDULE

Works of water supply for the town of White Cliffs and all works incidental thereto.

LOCAL GOVERNMENT ACT 1993

Baradine Water Supply Augmentation

THE Minister for Water Utilities of the State of New South Wales, declares that all right, title and interest in the works described in the Schedule hereto, which were constructed for the purpose of Baradine Water Supply Augmentation Scheme are vested in Warrumbungle Shire Council.

DAVID CAMPBELL, M.P., Minister for Water Utilities

SCHEDULE

Works of water supply for the town of Baradine comprising upgrade to the Baradine Water Treatment Plant and all works incidental thereto.

LOCAL GOVERNMENT ACT 1993

Cowra Sewerage

THE Minister for Water Utilities of the State of New South Wales, declares that all right, title and interest in the works described in the Schedule hereto, which were constructed for the purpose of Cowra Sewerage Scheme are vested in Cowra Shire Council.

DAVID CAMPBELL, M.P., Minister for Water Utilities

SCHEDULE

Works of sewerage for the town of Cowra comprising chemical phosphorus removal facilities and all works incidental thereto.

LOCAL GOVERNMENT ACT 1993

Yamba Sewerage Interim Works

THE Minister for Water Utilities of the State of New South Wales, declares that all right, title and interest in the works described in the Schedule hereto, which were constructed for the purpose of Yamba Sewerage Interim Works Scheme are vested in Clarence Valley Council.

DAVID CAMPBELL, M.P., Minister for Water Utilities

SCHEDULE

Works of sewerage for the town of Yamba comprising inlet balance tank, inlet works including step screen and grit arrester, deodorising bed, caustic dosing system, extended aeration tank, UV disinfection system, sludge pond and all works incidental thereto.

LOCAL GOVERNMENT ACT 1993

Pacific Palms Sewerage

THE Minister for Water Utilities of the State of New South Wales, declares that all right, title and interest in the works described in the Schedule hereto, which were constructed for the purpose of Pacific Palms Sewerage Scheme are vested in MidCoast County Council.

DAVID CAMPBELL, M.P., Minister for Water Utilities

SCHEDULE

Works of sewerage and all works incidental thereto for the locality of Pacific Palms and surrounding areas comprising:

- reticulated sewer pipes, Pumping Station and Rising Main T for the area of Tarbuck Bay.
- reticulated sewer pipes, Pumping Stations and Rising Mains J, L O, P, Q, R, W and Z for the urban area of Smith Lake including a micro tunnel under Tropic Gardens Drive containing a concrete encased 150mm diameter UPVC pipeline approximately 233 metres long.
- reticulated sewer pipes, Pumping Stations and Rising Mains I and X for the area of Charlotte Bay.
- reticulated sewer pipes, Pumping Stations and Rising Mains E, F and H for the area of Blueys Beach.
- reticulated sewer pipes, Pumping Stations and Rising Mains C and D for the area of Boomerang Beach.
- reticulated sewer pipes, Pumping Stations and Rising Mains A and B for the area of Elizabeth Beach.
- A 300mm diameter ductile iron effluent rising main approximately 17.7 kilometres long temporarily carrying raw sewage to the Forster Sewerage Treatment Works from Pumping Station H.
- Odour control facilities at the Forster Sewerage Treatment Works.
- Additions to the existing telemetry and SCADA control system.

LOCAL GOVERNMENT ACT 1993

Macksville Sewerage Augmentation

THE Minister for Water Utilities of the State of New South Wales, declares that all right, title and interest in the works described in the Schedule hereto, which were constructed for the purpose of Macsville Sewerage Augmentation Scheme are vested in Nambucca Shire Council.

DAVID CAMPBELL, M.P., Minister for Water Utilities

SCHEDULE

Works of sewerage for the town of Macksville comprising new sewerage treatment plant including sludge management and effluent management facilities, new sewerage transfer pumping station and associated gravity mains and rising mains and all works incidental thereto.

LOCAL GOVERNMENT ACT 1993

Brocklehurst Water Supply

THE Minister for Water Utilities of the State of New South Wales, declares that all right, title and interest in the works described in the Schedule hereto, which were constructed for the purpose of Brocklehurst Water Supply Scheme are vested in Dubbo City Council.

DAVID CAMPBELL, M.P., Minister for Water Utilities

SCHEDULE

Works of water supply for the town of Brocklehurst comprising of a trunk main, town reticulation pipelines and all works incidental thereto.

LOCAL GOVERNMENT ACT 1993

Parkes Water Supply Augmentation

THE Minister for Water Utilities of the State of New South Wales, declares that all right, title and interest in the works described in the Schedule hereto, which were constructed for the purpose of Parkes Water Supply Augmentation Scheme are vested in Parkes Shire Council.

DAVID CAMPBELL, M.P., Minister for Water Utilities

SCHEDULE

Works of water supply for the town of Parkes and all works incidental thereto.

LOCAL GOVERNMENT ACT 1993

Peak Hill Water Supply Augmentation

THE Minister for Water Utilities of the State of New South Wales, declares that all right, title and interest in the works described in the Schedule hereto, which were constructed for the purpose of Peak Hill Water Supply Augmentation Scheme are vested in Parkes Shire Council.

DAVID CAMPBELL, M.P., Minister for Water Utilities

SCHEDULE

Works of water supply for the town of Peak Hill and all works incidental thereto.

LOCAL GOVERNMENT ACT 1993

PROCLAMATION

J. J. SPIGELMAN, Lieutenant Governor

I, JAMES JACOB SPIGELMAN, AC, Lieutenant Governor of the State of New South Wales, with the advice of the Executive Council, and in pursuance of section 218B of the Local Government Act 1993, do hereby alter the boundary of the Area of Yass Valley as described by Proclamation in *Government Gazette* No. 42 of 8 April 2005 and the Area of Upper Lachlan Shire as described by Proclamation in *Government Gazette* No. 92 of 22 July 2005, by realigning the boundaries of the Areas of Yass Valley and Upper Lachlan Shire so that the boundaries of the Area of Yass Valley and the Area of Upper Lachlan Shire shall be as respectively described in Schedules "A" and "B" hereto (06/0029).

Signed and sealed at Sydney, this 17th day of May 2006.

By His Excellency's Command,

The Hon. KERRY HICKEY, M.P., Minister for Local Government

GOD SAVE THE QUEEN!

SCHEDULE A

Area of Yass Valley (as altered)

Area about 4089.38 square kilometres. Commencing at the intersection of the Murrumbidgee River and the boundary between the State of New South Wales and the Australian Capital Territory, near Cusacks Crossing: and bounded thence by that boundary, generally south-westerly to the source of Fastigata Creek; by a line westerly to Webbs Ridge; by that ridge generally north-easterly to the north-eastern corner of Lot 3, DP 751811; by part of the eastern boundary of Lot 4, DP 751811 northerly to the western prolongation of the eastmost northern boundary of the Parish of Cooree, County of Cowley; by that prolongation westerly to the Goodradigbee River; by that river downwards to Nottingham Creek; by that creek upwards to the south-eastern corner of Portion 19, Parish of Weejasper, County of Buccleuch; by the southern boundary of that portion, part of an eastern and the southernmost boundary of Portion 27, and the southern boundary of Portion 26, easterly, southerly and again westerly to the south-western corner of the said Portion 26; by the generally western boundary of the Parishes of Weejasper and West Goodradigbee generally northerly to the Murrumbidgee River; by that river downwards to the generally western boundary of the Parish of Talmo, County of Harden; by part of that boundary generally northerly, the western, southern and eastern boundaries of Lot A, D.P. 358100 southerly, easterly and northerly, again the generally western boundary of the Parish of Talmo generally northerly to the north-western corner of Portion 96; by the southernmost western boundary of Portion 347, Parish of Bookham and the former generally western boundary of that Parish generally northerly to the road forming part of the western boundary of Portion 344; by that road, part of the generally western boundary of that Parish and part of the generally western boundary of the Parish of Mylora generally northerly to the north-western corner of Portion 201; by part of the northern boundary of that Portion easterly to its intersection with a line along the western boundary of Portion 189; by that line and that boundary, and part of the southern and the western boundaries of Portion 80, northerly, westerly and again northerly to Jugiong Creek; by that creek downwards to the generally western boundary of the Parish of Mylora; by part of that boundary northerly, the southern, the western and part of the northern boundaries of Lot 102, D.P. 753618 westerly, northerly and easterly, the generally western and generally north-western boundaries of the Parish of Binalong generally northerly and generally north- easterly, part of the generally western boundary of the Parish of Eubindal, generally northerly to the range forming the generally south-western watershed of the Boorowa River; by that range generally south-easterly, the range forming the generally south-western watershed of Blakney Creek, generally south-easterly, Mundoonen range, generally south-easterly, to the generally northern boundary of Lot 1, DP 1002800: by part of that boundary, generally westerly, the western boundary of that lot and the generally south-western boundary of Lot 2, DP 245337, southerly and generally south-easterly to again the Mundoonen Range; by

part of that range, generally south-easterly to the western boundary of Lot 1, DP 1024315; by part of that boundary and the southern boundary of that lot, southerly and easterly, the generally western and northern boundaries of Lot 2, DP 1024315, generally northerly and easterly, part of the western boundary of Lot 1, DP 859196 and its prolongation, northerly, part of the generally south-eastern boundary of Lot 3, DP 1024315, generally north-easterly, the northern boundary of Lot 1, DP 859196 and its prolongation, easterly, the generally western boundaries of Lot 198 and 203, DP 754113 and Lot 225, DP 754132, generally southerly, the generally western and southern boundaries of Lot 209, DP 754132, generally southerly and easterly, the generally southern and part of the eastern boundaries of Lot 214, DP 754132, generally easterly and northerly, the southern boundary of Lot 223, DP 754132, easterly and the western and generally northern boundaries of Lot 61, DP 133825, northerly and generally easterly to the generally western side of Gundaroo Road; by that side of that road, generally northerly to the south-western prolongation of the generally south-eastern boundary of Lot 1, DP 815493; by that prolongation, boundary and the eastern boundary of that lot, generally north-easterly and northerly, part of the generally south-western boundary of Lot 181, DP 754127, generally south-easterly, the generally north-eastern boundary of Lot 227, DP 754132, generally south-easterly, the western boundary of Lot 1, DP 594328, southerly, part of the northern, the western and the generally south-western boundaries of Lot 180, DP 754127 and its prolongation, westerly, southerly and generally south-easterly, part of the generally western, the northern and part of the generally eastern boundaries of Lot 84, DP 754127, generally northerly, easterly and southerly, part of the generally northern, generally western and southern boundaries of Lot 83, DP 754127 and its prolongation, westerly, generally southerly and easterly, part of the western boundary of Lot 81, DP 754127 northerly, a line, the western boundaries of Lots 110 and 165, DP 754127, northerly, the western and northern boundaries of Lot 105, DP 754127, northerly and easterly, the northern and part of the eastern boundaries of Lot 106, DP 754127, easterly and southerly ,part of the generally northern and the eastern boundaries of Lot 111, DP 754127 and its prolongation, easterly and southerly, part of the northern and the generally eastern boundaries of Lot 81, DP 754127, easterly and generally southerly, the generally south-eastern boundary of Lot 159, DP 754127, generally north-easterly, the generally northern boundary of Lot 31, DP 754132, generally easterly, a line north-easterly, the generally southeastern boundaries of Lot 18, DP 754883 and Lot 122, DP 618106, generally north-easterly, part of the eastern boundary of Lot 122, DP 618106, the eastern boundary of Lot 59, DP 750008, again, part of the eastern boundary of Lot 122, DP 618106 and its prolongation, northerly to the road from Gunning to Collector; by that road, generally easterly to the northern prolongation of the western boundary of Lot 13, DP 750008; by that prolongation, boundary and the southern boundary of that lot and its prolongation, southerly and easterly to the Federal Highway; by that highway, generally south-westerly to the to the generally north-eastern boundary between the State of New South Wales and the Australian Capital Territory; by that boundary, and the north-western, aforesaid, boundary, generally north-westerly and southwesterly to the point of commencement.

SCHEDULE B

Area of Upper Lachlan Shire (as altered)

Area about 7217.04 square kilometres. Commencing at the confluence of the Lachlan and Abercrombie Rivers at

Lake Wyangala: and bounded thence by the former river and Old Man Gunyah Creek upwards to the generally western boundary of Portion 139, Parish of Opton, County of King; by that boundary and the generally western boundaries of Portions 151, a line, 141 and 143 generally southerly to the range forming the eastern watershed of Pudman Creek; by that range generally southerly to the generally western boundary of Portion 185, Parish of Blakney; by that boundary and the generally western boundaries of Portions 71, 134 and 182 (part) generally southerly to the eastern prolongation of the generally southern boundary of Portion 64; by that prolongation and part of that boundary generally westerly to the range forming the south-eastern watershed of Pudman Creek; by that range generally south-westerly to the eastern boundary of Lot 2, D.P. 211320; by part of that boundary southerly and part of the southern boundary of that lot westerly to the northern prolongation of the eastern boundary of Portion 68; by that prolongation and boundary southerly and the generally south-eastern boundary of that portion, a line and the generally south-eastern boundary of Portion 69, generally south-westerly, the generally south-eastern and generally south-western boundaries of Portion 27, generally south-westerly and generally north-westerly, the generally southern boundaries of Portions 49, 298, a line and 295, Parish of Crosby, generally westerly, the generally southern and generally western boundaries of Portion 234, generally westerly and generally northerly, the generally western boundary of Portion 264, generally northerly, the generally south-western boundaries of Portions 265, 309 and 48, and a line generally north-westerly, part of the southernmost southern and part of the generally western boundaries of Portion 301, westerly and generally northerly to the range forming the north-eastern watershed of Kangiara Creek; by that range generally north-westerly to the eastern boundary of Portion 224, Parish of Olney; by that boundary and the generally north-eastern boundary of that portion, northerly and generally north-westerly, part of the eastern and the northern boundaries of Portion 211, northerly and westerly, the easternmost eastern boundary of Portion 312, northerly, the southern and part of the western boundaries of Portion 184, westerly and northerly, the generally southern boundaries of Portions 310, 311, 314 and 315, generally westerly, the generally south-eastern boundaries of Portions 150, 317 and Portions 213 and 216, Parish of Taunton, generally southwesterly, part of the northern, the western and part of the southern boundaries of Portion 234, westerly, southerly and easterly, the northern prolongation of the eastern boundary of Portion 146, that boundary and its prolongation, southerly, part of the northern boundary of Portion 156, westerly, part of the eastern and the northern boundaries of Portion 147, northerly and westerly, a line, the northern boundaries of Portions 133 and 161 and their prolongation westerly, part of the eastern and southern boundaries of Portion 9, southerly and westerly, the easternmost eastern, the generally northern and part of the western boundaries of Portion 25, northerly, generally westerly and southerly, the eastern prolongation of the southern boundary of Portion 130, that boundary, the southern boundary of Portion 125 and its prolongation, westerly, part of the north-eastern, the eastern and the southern boundaries of Portion 124, south-easterly, southerly and westerly, the southern boundary of Portion 99 and its prolongation westerly to Boorowa River; by that river downwards to the generally northern boundary of the Parish of Eubindal, County of Harden; by that boundary and part of the generally western boundary of that parish, generally westerly and generally southerly to the range forming the generally south-western watershed of the Boorowa River;

by that range generally south-easterly, the range forming the generally south-western watershed of Blakney Creek, generally south-easterly, Mundoonen range, generally southeasterly, to the generally northern boundary of Lot 1, DP 1002800: by part of that boundary, generally westerly, the western boundary of that lot and the generally south-western boundary of Lot 2, DP 245337, southerly and generally south-easterly to again the Mundoonen Range; by part of that range, generally south-easterly to the western boundary of Lot 1, DP 1024315; by part of that boundary and the southern boundary of that lot, southerly and easterly, the generally western and northern boundaries of Lot 2, DP 1024315, generally northerly and easterly, part of the western boundary of Lot 1, DP 859196 and its prolongation, northerly, part of the generally south-eastern boundary of Lot 3, DP 1024315, generally north-easterly, the northern boundary of Lot 1, DP 859196 and its prolongation, easterly, the generally western boundaries of Lot 198 and 203, DP 754113 and Lot 225, DP 754132, generally southerly, the generally western and southern boundaries of Lot 209, DP 754132, generally southerly and easterly, the generally southern and part of the eastern boundaries of Lot 214, DP 754132, generally easterly and northerly, the southern boundary of Lot 223, DP 754132, easterly and the western and generally northern boundaries of Lot 61, DP 133825, northerly and generally easterly to the generally western side of Gundaroo Road; by that side of that road, generally northerly to the south-western prolongation of the generally south-eastern boundary of Lot 1, DP 815493; by that prolongation, boundary and the eastern boundary of that lot, generally north-easterly and northerly, part of the generally south-western boundary of Lot 181, DP 754127, generally south-easterly, the generally north-eastern boundary of Lot 227, DP 754132, generally south-easterly, the western boundary of Lot 1, DP 594328, southerly, part of the northern, the western and the generally south-western boundaries of Lot 180, DP 754127 and its prolongation, westerly, southerly and generally south-easterly, part of the generally western, the northern and part of the generally eastern boundaries of Lot 84, DP 754127, generally northerly, easterly and southerly, part of the generally northern, generally western and southern boundaries of Lot 83, DP 754127 and its prolongation, westerly, generally southerly and easterly, part of the western boundary of Lot 81, DP 754127 northerly, a line, the western boundaries of Lots 110 and 165, DP 754127, northerly, the western and northern boundaries of Lot 105, DP 754127, northerly and easterly, the northern and part of the eastern boundaries of Lot 106, DP 754127, easterly and southerly part of the generally northern and the eastern boundaries of Lot 111, DP 754127 and its prolongation, easterly and southerly, part of the northern and the generally eastern boundaries of Lot 81, DP 754127, easterly and generally southerly, the generally southeastern boundary of Lot 159, DP 754127, generally northeasterly, the generally northern boundary of Lot 31, DP 754132, generally easterly, a line north-easterly, the generally south-eastern boundaries of Lot 18, DP 754883 and Lot 122, DP 618106, generally north-easterly, part of the eastern boundary of Lot 122, DP 618106, the eastern boundary of Lot 59, DP 750008, again, part of the eastern boundary of Lot 122, DP 618106 and its prolongation, northerly to the road from Gunning to Collector; by that road, generally easterly to the northern prolongation of the western boundary of Lot 13, DP 750008; by that prolongation, boundary and the southern boundary of that lot and its prolongation, southerly and easterly to the Federal Highway; by that highway, generally north-easterly to the range forming the eastern watershed of Collector Creek; by that range and the

range forming the watershed between the Lachlan River and Collector Creek, generally north-westerly and generally westerly to the generally eastern boundary of the Parish of Milbang; by that boundary and the generally eastern boundaries of the Parishes of Mutmutbilly and Gurrunda generally northerly to Wollondilly River; by that river upwards and Oxley Creek, upwards to it's source in the range forming the generally south-eastern watershed of Pejar Dam; by that range, generally north-easterly to the generally southern boundary of the Parish of Upper Tarlo; by part of that boundary and part of the generally eastern boundary of that parish, generally easterly and generally northerly and the generally northern boundary of the Parish of Rhyana, generally easterly to the Tarlo River; by that river downwards to the generally northern boundary of the Parish of Norrong; by part of that boundary, generally easterly to the Wollondilly River, aforesaid: by that river, downwards and Guineacor; Mares Forest and Wombeyan Creeks upwards to the generally southern boundary of the Parish of St Columba, County of Westmoreland; by part of that boundary easterly and part of the generally eastern boundary of that parish generally northerly to the western prolongation of the northern boundary of Portion 60, Parish of Guineacor; by that prolongation easterly to the generally northern boundary of the parish; by part of that boundary generally easterly to Murruin Creek; by that creek, Shivering Creek and an eastern branch of Shivering Creek upward to the source of the last mentioned creek at Mount Shivering; by a ridge from that mount north-easterly and Murruin Range generally northwesterly to the eastern corner of Portion 2, Parish of Banshea; by the south-eastern boundaries of that portion and Portion 1 southerly to the generally south-western boundary of that parish; by part of that boundary and part of the generally south-western boundary of the Parish of Abercorn generally north-westerly to the western corner of Portion 8; by a line southerly to the source of a northern branch of Abercrombie River, aforesaid, and by that branch and river downwards to the point of commencement.

PARLIAMENTARY REMUNERATION ACT 1989

Report and Determination pursuant to section 12 of the Act

BACKGROUND:

- 1. On 20 February 2006 the Premier of New South Wales the Hon. Morris Iemma MP, issued a special reference to the Tribunal pursuant to section 12 of the Parliamentary Remuneration Act 1989, (the Act) requesting that the Tribunal consider adjusting the Electorate Mailout Account to permit Members of the Legislative Assembly to communicate with prospective constituents arising from the 2004 electoral boundary redistribution. The Premier advised the Tribunal that this request had arisen as a result of representations of the Speaker the Hon. John Aquillina MP
- 2. The Electorate Mailout Account (EMA) was created in 2002 by the Tribunal to permit Members of the Legislative Assembly to communicate with constituents in their respective electorates concerning electorate matters. A separate entitlement is provided to each Member for this purpose and the quantum of the entitlement is determined by the number of constituents in each electorate.
- 3. Upon receipt of the special reference from the Premier, the Tribunal sought the advice of the Crown Solicitor on whether the Tribunal had the statutory authority to make

such a determination. The Crown Solicitor in his advice of 11 April 2006 stated that:

- "...The only way to ensure that the Tribunal has authority to determine the additional entitlement would be if the duty in question were to be prescribed as being within the definition of "parliamentary duties in s.3(1) of the Act."
- 4. The Tribunal also wrote to the State Electoral Commissioner seeking advice on the nature and type of communication the State Electoral Office would be undertaking with those New South Wales residents affected by the 2004 redistribution.
- 5. The State Electoral Commissioner has responded advising that there are approximately 1.1 million electors who will change electoral districts as a result of redistribution. The Commissioner further advised that all electors in New South Wales (4.3 million) will be provided with key electoral information by the State Electoral Office.
- 6. The Tribunal sought the views of the NSW Coalition parties regarding the Premier's special reference. Advice from the NSW Opposition dated 24 April 2006 was that the Liberal/National Party Coalition had no objection to the EMA being used to communicate with prospective constituents arising from the Electorate redistribution. It was the view of the Coalition that the current formula based on population used to calculate the EMA would be sufficient and for this same formula to be applied to the new electorate areas. The Coalition Parties did not consider there was a need for any extra funds as a one-off allocation on top of the existing arrangements.
- 7. The Tribunal notes that Federal Members are already able to perform this function. In its Determination of Federal Members' entitlements (2005/9) the Remuneration Tribunal provides at 10.9 the following:

"From the date of formal determination of the new electoral divisions by the Australian Electoral Commission, a Member may use his or her communications allowance entitlement to communicate with residents of an adjoining or nearby area, if that area and part of the Member's existing electoral division are to become part of the same electoral division."

REVIEW:

8. Section 27(1)(c) of the Constitution Act 1902 requires that a redistribution of electoral boundaries take place after two elections have been conducted using the same electoral boundaries. Electoral redistributions are undertaken pursuant to the Parliamentary Electorates and Elections Act 1912(PE&E Act). Section 15 of the PE&E Act provides:

15 Report of commissioners to be proclaimed etc

- The commissioners shall report to the Governor the names and boundaries of the electoral districts determined by them under any provision of this Part.
- (2) The Governor shall thereupon cause a proclamation setting out the names of such electoral districts and the boundaries thereof to be published in the Gazette.
- (3) Upon publication of a proclamation under subsection (2), the electoral districts specified in the proclamation shall, until altered by a further distribution under the Constitution Act 1902, be the electoral districts of New South Wales.

- (4) Notwithstanding subsection (3), the electoral districts existing immediately before the publication of a proclamation under subsection (2) shall, for the purposes of any by-election to be held before the dissolution or expiry of the Assembly next succeeding that publication, be the electoral districts of New South Wales.
- 9. As noted above section 15(3) provides that the electoral districts come into effect at the time of the gazettal. The 2004 Redistribution Proclamation was published on 21 December 2004. Therefore the electorates come into existence from that date.
- 10. While the new electorates come into effect from that date, pursuant to section 15(4) of the PE&E Act the "former" electorates remain in place for the purposes of any byelections that may occur prior to the general election.
- 11. The Tribunal has statutory authority to determine additional entitlements for Members.
- 12. Section 10(1)(a) of the Act provides that
 - "...additional entitlements are provided for the purpose of facilitating the efficient performance of parliamentary duties of members and recognised office holders."
- 13. The Act defines "parliamentary duties" as:
 - "...parliamentary duties of a member or recognised office holder means the duties that attach to the office of a member or recognised office holder, and includes the duties that a member or recognised office holder is ordinarily expected to undertake, including participation in the activities of recognised political parties, and includes any duties prescribed as being within this definition, but does not include any duties prescribed as being outside this definition."
- 14. The Tribunal notes the Crown Solicitor's advice that to achieve certainty, the duty in question would have to be prescribed as being within the definition of parliamentary duties. The definition of parliamentary duties, in the Act, is broad and not all duties are prescribed. The Tribunal notes that in the Second Reading Speech for the Parliamentary Remuneration Amendment Bill 1998, the Minister stated the following:
 - "...Members are expected not only to perform their legislative duties in the Parliament, but also to represent their constituents and serve the State as a whole by listening to the concerns of the people, attending functions and meetings, making representations on behalf of people, investigating and resolving problems, and developing policies and, where possible implementing them. To perform these functions efficiently, members must be able to communicate, travel and have access to office facilities, staff and research facilities. These costs are similar to those involved in running a business. It is these costs that are covered by the additional allowances and entitlements which are set by the Parliamentary Remuneration Tribunal."
- 15. In the absence of prescribed duties the Tribunal in its annual determinations provides broad Guidelines on what it considers constitute "parliamentary duties". The establishment of the EMA to permit Members of the Legislative Assembly to communicate with their constituents reflects the Tribunal's view that

communication between a Member and his or her constituents about electorate matters would form part of a Member's parliamentary duties.

- 16. The question now arises as to whether communicating with prospective constituents about electorate matters would also form part of a Member's parliamentary duties.
- 17. The Crown Solicitor's advice on this matter was as follows:
 - "...There is a reasonable argument that in the context of a redistribution the member for a previous electoral district to which an area has been added or from which an area has been taken in order to create a new electoral district would be expected to communicate to constituents of the new electoral district who are not constituents the previous electoral district information about issues pertaining to the previous electoral district or the transferred area which affect them as constituents of the new electoral district and about which they need to be informed in order to vote at the next general election for the new electoral district."
- 18. Affected electors may or may not be aware that they have been listed on the roles of the new electorates. As noted above, the State Electoral Office will only provide all NSW electors with general information concerning the election.
- 19. It seems reasonable to the Tribunal that a Member should be able to communicate with prospective constituents about the electorate to which they have been enrolled. To not do so, it could be argued, would place the prospective constituents at a disadvantage vis-a-vis the existing constituents who remain within the new electorate boundaries and who receive correspondence from the local Member about matters affecting the electorate through letters and/or newsletters.
- 20. The Tribunal considers that in the context of an electoral redistribution, it is reasonable to expect that the local Member would communicate with prospective constituents about electorate matters. In these circumstances, therefore, the Tribunal considers communicating with each prospective constituent arising from electoral redistributions to be part of a Member's parliamentary duties.
- 21. Rather than determine a new entitlement the Tribunal considers that the EMA is the appropriate entitlement for this purpose and will amend it by this determination to allow for this new facility.
- 22. The form this communication will take shall be consistent with the broad Guidelines issued by the Tribunal from time to time about entitlements generally and the EMA specifically. Additional conditions will be added to the EMA for communications with prospective constituents.
- 23. The Tribunal will not be determining an additional allocation as part of this determination. It is considered that the current allocation can be used for this purpose. There will therefore, be no additional resources required. Further, as electoral redistributions take place at regular intervals the Tribunal will include an additional condition over and above the conditions currently in place for the EMA to accommodate communications with prospective constituents arising from future redistributions.

24. The effective date of the Determination will be the date of the Premier's letter to the Tribunal ie 20 February 2006

The Honourable Justice R. BOLAND, The Parliamentary Remuneration Tribunal

Date: 18 May 2006

DETERMINATION:

Pursuant to section 12 of the Act the Tribunal's determination in respect of the Electorate Mailout Account is amended as follows. The effective date of this Determination is 20 February 2006.

Electorate Mailout Account

Each Member of the Legislative Assembly will be provided with an amount as specified in the attached Schedule for the following specific purposes:

- A) For preparing and distributing letters/newsletters to each constituent in his/her electorate. Members are provided with an annual amount based on the cost of issuing two newsletters/letters per enrolled voter per annum. Members may issue additional newsletters/letters subject to available funds in their Electorate Mail-Out Account and the Legislative Assembly's administrative guidelines.
- B) Upon the gazettal of new electoral districts following an electoral redistribution (undertaken pursuant to s 27(1)(c) the Constitution Act 1902), Members may use their Electorate Mailout Account to communicate with prospective constituents from neighbouring electorates who at the time of the next election following the gazettal of the new electoral districts will become constituents of the Member's electorate.

Conditions

- The Electorate Mailout Account shall be established and maintained by the Clerk of the Legislative Assembly. Members should be advised by the Clerk each month as to the balance of their Account.
- 2. Members are to fund the cost of preparing, printing and distributing letters/Newsletters to each constituent in his/her electorate and for no other purpose.
- 3. All procurement by Members will be in accordance with the Parliament's purchasing policies.
- No supplementation to the allocation will be considered. Any additional costs are to be met from the Member's Logistic Support Allocation.
- 5. Unused funds are to be returned to the Consolidated Fund at the end of each financial year.
- 6. All accounts must be submitted to the Legislature for payment within 60 days of receipt.
- 7. Printing and distribution of newsletters/letters from the Electorate Mail-Out Account is to be in accordance with the Parliament's administrative guidelines.
- 8. Communication with prospective constituents following gazettal of electoral districts will be limited only to those electors who will transfer from adjoining electorates to the new electorate. Each Member is to receive the details of the prospective constituents from the State Electoral Office

9. Communications with constituents/prospective constituents will be limited to matters affecting the Member's electorate.

The Honourable Justice R. BOLAND, The Parliamentary Remuneration Tribunal

Date:18 May 2006.

ELECTORATE MAILOUT ACCOUNT SCHEDULE

ELECTORATE MAILOUT ACCOUNT SCHEDULE				
	CURRENT			
ELECTORAL	ENTITLEMENT	ANNUAL		
DISTRICT	(31 March 2005)	ENTITLEMENT		
	As provided by the			
	State Electoral Office			
1. ALBURY	44,031	\$57,240 \$62,542		
2. AUBURN 3. BALLINA	48,109 48,041	\$62,542 \$62,453		
4. BANKSTOWN	45,740	\$59,462		
5. BARWON	40,631	\$52,820		
6. BATHURST	45,292	\$58,880		
7. BAULKHAM HILLS	46,838	\$60,889		
8. BEGA	50,418 47,275	\$65,543 \$61,458		
9. BLACKTOWN 10. BLIGH	50,814	\$61,458 \$66,058		
11. BLUE MOUNTAINS	46,839	\$60,891		
12. BURRINJUCK	45,245	\$58,819		
13. CABRAMATTA	43,821	\$56,967		
14. CAMDEN	56,919	\$73,995 \$57,628		
15. CAMPBELLTOWN 16. CANTERBURY	44,329 44,851	\$57,628 \$58,306		
17. CESSNOCK	45,716	\$59,431		
18. CHARLESTOWN	44,919	\$58,395		
19. CLARENCE	45,385	\$59,001		
20. COFFS HARBOUR	47,366	\$61,576		
21. COOGEE 22. CRONULLA	42,785 45,156	\$55,621 \$58,703		
23. DAVIDSON	45,187	\$58,743		
24. DRUMMOYNE	50,300	\$65,390		
25. DUBBO	44,122	\$57,359		
26. EAST HILLS	44,720	\$58,136		
27. EPPING 28. FAIRFIELD	45,204 44,989	\$58,765 \$58,486		
29. GEORGES RIVER	46,418	\$58,486 \$60,343		
30. GOSFORD	50,277	\$65,360		
31. GRANVILLE	44,272	\$57,554		
32. HAWKESBURY	50,534	\$65,694		
33. HEATHCOTE 34. HEFFRON	45,682 46,677	\$59,387 \$60,680		
35. HORNSBY	47,438	\$61,669		
36. ILLAWARRA	46,618	\$60,603		
37. KEIRA	44,200	\$57,460		
38. KIAMA	50,262	\$65,341		
39. KOGARAH 40. KU-RING-GAI	45,873 44,632	\$59,635 \$58,022		
41. LACHLAN	44,478	\$58,022 \$57,821		
42. LAKE MACQUARIE	47,680	\$61,984		
43. LAKEMBA	43,138	\$56,079		
44. LANE COVE	45,133	\$58,673		
45. LISMORE 46. LIVERPOOL	43,911 49,169	\$57,084 \$63,920		
47. LONDONDERRY	44,436	\$63,920 \$57,767		
48. MACQUARIE FIELDS	57,153	\$74,299		
49. MAITLAND	52,781	\$68,615		
50. MANLY	44,186	\$57,442		
51. MAROUBRA 52. MARRICKVILLE	44,392 46,405	\$57,710 \$60,327		
53. MENAI	48,996	\$63,695		
54. MIRANDA	43,389	\$56,406		
55. MONARO	49,518	\$64,373		
56. MOUNT DRUITT	46,902	\$60,973		
57. MULGOA 58. MURRAY-DARLING	49,778 40,413	\$64,711 \$52,537		
59. MURRUMBIDGEE	43,804	\$56,945		
60. MYALL LAKES	48,882	\$63,547		
61. NEWCASTLE	46,038	\$59,849		
62. NORTH SHORE	46,916	\$60,991 \$56,215		
63. NORTHERN TABLELAN 64. ORANGE	NDS 43,242 44,812	\$56,215 \$58,256		
65. OXLEY	45,701	\$59,411		
66. PARRAMATTA	46,675	\$60,678		
67. PEATS	45,418	\$59,043		
68. PENRITH	44,267	\$57,547		

69. PITTWATER	46,039	\$59,851
70. PORT JACKSON	55,683	\$72,388
71. PORT MACQUARIE	49,304	\$64,095
72. PORT STEPHENS	48,588	\$63,164
73. RIVERSTONE	56,590	\$73,567
74. ROCKDALE	44,578	\$57,951
75. RYDE	45,848	\$59,602
76. SMITHFIELD	47,155	\$61,302
77. SOUTH COAST	50,385	\$65,501
78. SOUTHERN HIGHLANDS	49,179	\$63,933
79. STRATHFIELD	47,547	\$61,811
80. SWANSEA	48,126	\$62,564
81. TAMWORTH	45,250	\$58,825
82. THE ENTRANCE	46,818	\$60,863
83. THE HILLS	59,891	\$77,858
84. TWEED	51,948	\$67,532
85. UPPER HUNTER	42,628	\$55,416
86. VAUCLUSE	43,326	\$56,324
87. WAGGA WAGGA	44,603	\$57,984
88. WAKEHURST	45,664	\$59,363
89. WALLSEND	49,058	\$63,775
90. WENTWORTHVILLE	44,730	\$58,149
91. WILLOUGHBY	47,908	\$62,280
92. WOLLONGONG	43,447	\$56,481
93. WYONG	52,565	\$68,335

Advice of the Secretary of Treasury Pursuant to Section 12(A) of the Parliamentary Remuneration Act 1989

The following comments are provided by the Secretary of the Treasury in relation to the Parliamentary Remuneration Tribunal's special determination on the Electorate Mailout Account (EMA), pursuant to Section 12 (A) of the Parliamentary Remuneration Act 1989.

Financial Implications

The special determination introduces an additional condition that allows Members to use their EMA allocations to communicate with prospective constituents following electorate boundary changes arising from electoral redistributions.

The current amount determined for the EMA is \$5.67 million per year.

In making this determination the Tribunal has specified that current EMA allocations should be used to meet the cost of correspondence to prospective constituents. Therefore, no additional resources will be required.

Accountability and Control

I note that the Parliamentary Remuneration Tribunal has maintained strict guidelines to ensure proper accountability and transparency over the use of entitlements by Members.

JOHN PIERCE, Secretary

POISONS AND THERAPEUTIC GOODS ACT 1966

Restoration of Drug Authority

IN accordance with the provisions of Clause 171(1) of the Poisons and Therapeutic Goods Regulation 2002, a direction has been issued that the order prohibiting Mr Craig MOORE of 22 Berkeley Street, Stroud NSW 2425, from supplying or having possession of drugs of addiction as authorised by Clause 101 of the Regulation for the purpose of his profession as an ambulance officer, shall cease to operate from 19 May 2006.

ROBYN KRUK, Director-General

Department of Health, New South Wales, Sydney, 15 May 2006.

POISONS AND THERAPEUTIC GOODS ACT 1966

Order under Clause 171(1), Poisons and Therapeutic Goods Regulation 2002

Withdrawal of Drug Authority

IN accordance with the provisions of Clause 171(1) of the Poisons and Therapeutic Goods Regulation 2002, an Order has been made on Dr Lawrence Matthew FINLEY of 59 Silvermere Street, Culburra 2540, prohibiting him, until further notice, as a medical practitioner from having possession of and supplying drugs of addiction as authorised by Clause 101 of the Regulation and issuing a prescription for a drug of addiction as authorised by Clause 76 of the Regulation.

This Order is to take effect on and from 24 May 2006.

ROBYN KRUK, Director-General

Department of Health, New South Wales, Sydney, 19 May 2006.

WATER MANAGEMENT ACT 2000

Upper Parramatta River Catchment Trust

River Management Service Charges (as defined in Section 310(1)(G) of the Water Management Act 2000)

THE Upper Parramatta River Catchment Trust, in pursuance of section 315 of the Water Management Act 2000, and in accordance with the Water Supply Authorities (Upper Parramatta River Catchment Trust) Regulation 2000, do hereby make the following determination in respect of the Trust's charging year commencing 1 July 2006.

- A. It proposes to raise an amount of \$1,340,000 by way of river management service charges levied on land within its area of operations.
- B. It classifies land for the purposes of levying service charges according to the same factors on which current classifications of each parcel of land are made by, and appear in records of, the Sydney Water Corporation.
- C. It levies river management service charges on the basis of a flat rate for all land of a particular classification except that, in respect of industrial and commercial land larger than 1.000 hectare in area, the river management service charges relate to the area of the land.
- D. It levies service charges at rates set out in the following Schedule:
 - Industrial and Commercial Land; being all parcels of land with an industrial, commercial or residential/ commercial mixed development superior property type classification in records held by Sydney Water: The amount in respect of any such land shall be \$41.88 provided that in respect of any land:
 - (a) used as the site of two or more strata units, the amount shall be \$20.94 in respect of each strata unit;

- (b) between 1.001 hectares and 10.000 hectares in area, the amount shall be \$210.10;
- (c) between 10.001 hectares and 50.000 hectares in area, the amount shall be \$1,260.24;
- (d) between 50.001 hectares and 100.000 hectares in area, the amount shall be \$2,893.90;
- (e) over 100.000 hectares in area, the amount shall be \$4,200.40.
- Residential Land; being all parcels of land with the residential superior property type classification in records held by the Sydney Water Corporation:
 - The amount in respect of any such land shall be \$16.88 provided that in respect of any land used as the site of two or more strata units or flats, the amount shall be \$8.44 in respect of each strata unit or flat.
- 3. Vacant Land; being all parcels of land with a vacant land or occupied land superior property type classification in records held by Sydney Water: The amount in respect of any such land shall be

PLEASE NOTE that river management service charges will not apply to any land described in Schedule 4 to the Water Management Act 2000.

\$8.44.

Dated at Parramatta on this 7th day of April 2006.

The Seal of the Upper Parramatta River) R. JUNOR Catchment Trust was affixed on the above date pursuant to a resolution of the Trust in the presence of 2 Members) B. DOOLEY whose signatures are opposite hereto.) Member

TENDERS

Department of Commerce

SUPPLIES AND SERVICES FOR THE PUBLIC SERVICE

Information in relation to the Department of Commerce proposed, current and awarded tenders is available on:

http://www.tenders.nsw.gov.au

PRIVATE ADVERTISEMENTS

COUNCIL NOTICES

BEGA VALLEY SHIRE COUNCIL

Part of Road Cocora Street Renamed

NOTICE is hereby given that the Bega Valley Shire Council has pursuant to section 162(1) of the Roads Act has renamed the section of road as described hereunder as Museum Street:

Cocora Street which run off Albert Terrace in an easterly direction for approximately 200 metres towards Calle Calle Street, renamed as Museum Street.

Authorised by Council Resolution 165/06, dated 11 April 2006. D. G. JESSON, General Manager, Bega Valley Shire Council, Zingel Place, Bega NSW 2550. [2095]

GREAT LAKES COUNCIL

Roads Act 1993, Section 162

Roads (General) Regulation 2000

Naming of Roads

NOTICE is hereby given that Great Lakes Council, pursuant to the aforementioned Act and Regulation, has named the roads described hereunder.

Description Name

The lane that runs parallel to and between Booloombayt Street and Crawford Street, from the Myall River to Lee Street, Bulahdelah. Booloombayt Lane, Bulahdelah.

KEITH O'LEARY, General Manager, Great Lakes Council, Breese Parade, Forster NSW 2428. [2096]

HAWKESBURY CITY COUNCIL

Roads Act 1993

Road Naming - Kamrock Grove, Wilberforce

NOTICE is given that Hawkesbury City Council in accordance with the Roads Act 1993 and by resolution dated 12 October 2004, has named the presently un-named public road extending in a generally south-westerly direction from Moles Road, Wilberforce, for a distance of approximately 357 metres, give or take a little more or less, and bounded by DP Nos. 1073181 and 1074520, as Kamrock Grove. G. FAULKNER, General Manager, Hawkesbury City Council, PO Box 146, Windsor NSW 2756. [2097]

LITHGOW CITY COUNCIL

Roads Act 1993, Section 162

Naming of Public Roads

NOTICE is hereby given that in accordance with section 162(1) and (2) of the Roads Act 1993, Council has named the named the following roads as described below:

Location Names

Intersection of the Castlereagh Highway and Main Street, Wallerawang, to Wolgan Road. Wolgan Road.

Location

Names

Intersection of the old Castlereagh Highway and Wolgan Road, Lidsdale (near Pirtek), to the new section of the Castlereagh Highway. Ian Holt Drive.

Portion of Duncan Street, west of the new section of the Castlereagh Highway, joining to Brays Lane. Brays Lane.

P. ANDERSON, General Manager, Lithgow City Council, PO Box 19, Lithgow NSW 2790. [2098]

MUSWELLBROOK SHIRE COUNCIL

Roads Act 1993, Section 10

NOTICE is hereby given that Muswellbrook Shire Council dedicates the lands described in the Schedule below as public road under section 10 of the Roads Act 1993. S. McDONALD, General Manager, Muswellbrook Shire Council, PO Box 122, Muswellbrook NSW 2333.

SCHEDULE

Lots 11 to 20, DP 833145.

[2099]

MUSWELLBROOK SHIRE COUNCIL

Roads Act 1993, Section 10

NOTICE is hereby given that Muswellbrook Shire Council dedicates the lands described in the Schedule below as public road under section 10 of the Roads Act 1993. S. McDONALD, General Manager, Muswellbrook Shire Council, PO Box 122, Muswellbrook NSW 2333.

SCHEDULE

Lots 1-12 inclusive, DP 1072668.

[2100]

PARKES SHIRE COUNCIL

Roads Act 1993

Land Acquisition (Just Terms Compensation) Act 1991

Notice of Compulsory Acquisition of Land

PARKES SHIRE COUNCIL declares, with the approval of Her Excellency the Governor, that the land described in the Schedule below, excluding any mines or deposits of minerals in the land, are acquired by compulsory process in accordance with the provisions of the Land Acquisition (Just Terms Compensation) Act 1991, for public road purposes. Dated at Parkes, this 7th day of December 2005. ALAN McCORMACK, General Manager, Parkes Shire Council, PO Box 337, Parkes NSW 2870.

SCHEDULE

Lot 1, DP 1086234.

[2101]

PORT MACQUARIE-HASTINGS COUNCIL

Roads Act 1993, Section 10

Dedication of Land as Public Road

ERRATUM NOTICE

NOTICE is hereby given that the SCHEDULE of the Notice published by Port Macquarie-Hastings Council in *Government Gazette* No. 66. of 19 May 2006, on page 3151 should read as follows:

SCHEDULE

Lot 102, Deposited Plan 1083464, Parish Macquarie, County Macquarie and situate adjacent to Bay Street, Port Macquarie. [2102]

SHELLHARBOUR CITY COUNCIL

Roads Act 1993, Section 162

Naming of Public Roads

UNDER section 162 of the Roads Act 1993, Shellharbour City Council has named the following roads:

Location

Whistlers Run Estate, off Esperance Drive, Albion Park.

Name

Road No. 2, Waterford Terrace. Road No. 3, Bower Place. Road No. 4, Whistlers Run. Road No. 6, Valley View Crescent. Road No. 7, Red Gum Road. Road No. 8, Whipbird Place. Road No. 9, Headwater Place.

Authorised by resolution of the Council on 21 March 2006. Brian A. Weir, General Manager, Shellharbour City Council, PO Box 155, Shellharbour City Centre NSW 2529. [2103]

ESTATE NOTICES

NOTICE of intended distribution of estate.—Any person having any claim upon the estate of ALICE FLORENCE JEAN McWILLIAM, late of Hanwood, in the State of New South Wales, widow, who died on 27 December 2005, must send particulars of his claim to the executors, Ross James McWilliam, Maxwell Douglas McWilliam, Bette Ann Coburn and Peter Lyle McWilliam, c.o. Messrs Olliffe & McRae, Solicitors, PO Box 874, Griffith NSW 2680, within one (1) calendar month from publication of this notice. After that time the executors may distribute the assets of the estate having regard only to the claims of which at the time of distribution they have notice. Probate was granted in New South Wales on 12 May 2006. MESSRS OLLIFFE & McRAE, Solicitors, PO Box 874, Griffith NSW 2680, tel.: (02) 6962 1744.

NOTICE of intended distribution of estate.—Any person having any claim upon the estate of GEORGE COMBIS, late of Blacktown, in the State of New South Wales, retired labourer, who died on 26 May 2005, must send particulars of their claim to the executor, Antigoni Combis (also known as Anna Combis), c.o. Truman Hoyle Lawyers, Level 11, 68 Pitt Street, Sydney NSW 2000, within one (1) calendar month from the publication of this notice. After that time the assets of the estate and the property may be conveyed and distributed having regard only to the claims of which at the time of conveyance or distribution the executor had notice. Probate was granted in New South Wales on 17 May 2006. TRUMAN HOYLE LAWYERS, Level 11, 68 Pitt Street Sydney NSW 2000, (DX 263, Sydney), tel.: (02) 9226 9888. Reference: DLS(SR)4846.

NOTICE of intended distribution of estate.—Any person having any claim upon the estate of ANNIE BEATRICE BOURKE, late of Elizabeth Lodge Nursing Home, Willoughby, in the State of New South Wales, home duties, who died on 30 January 2006, must send particulars of his/her claim to the executors, Louise Snow and Dean Joseph Mitchelmore, c.o. C. P. White & Sons (Burwood), Solicitors, 15 Belmore Street, Burwood NSW 2134, within one (1) calendar month from publication of this notice. After that time the executors may distribute the assets of the estate having regard only to the claims of which at the time of distribution they have notice. Probate was granted in New South Wales on 2 May 2006. C. P. WHITE & SONS (BURWOOD), Solicitors, 15 Belmore Street, Burwood NSW 2134 (PO Box 36, Burwood 1805), (DX 8550, Burwood), tel.: (02) 9744 2198.

NOTICE of intended distribution of estate.—Any person having any claim upon the estate of MAUDE AGNES ROBINSON, late of Albert Road, Strathfield, in the State of New South Wales, home duties, who died on 7 March 2006, must send particulars of his/her claim to the executor, Dean Joseph Mitchelmore, c.o. C. P. White & Sons (Burwood), Solicitors, 15 Belmore Street, Burwood NSW 2134, within one (1) calendar month from publication of this notice. After that time the executor may distribute the assets of the estate having regard only to the claims of which at the time of distribution he has notice. Probate was granted in New South Wales on 27 April 2006. C. P. WHITE & SONS (BURWOOD), Solicitors, 15 Belmore Street, Burwood NSW 2134 (PO Box 36, Burwood 1805), (DX 8550, Burwood), tel.: (02) 9744 2198. [2107]

NOTICE of intended distribution of estate.—Any person having any claim upon the estate of DAPHNE NOELINE WILKINS (nee VEARING), late of 21 Kendee Street, Sadleir, in the State of New South Wales, retired, who died on 12 June 2004, must send particulars of his/her claim to the executrix, Jo-Ann Meagher, c.o. Doherty Partners, Solicitors, Level 1, 171 Bigge Street, Liverpool NSW 2170, within one (1) calendar month from the publication of this notice. After that time the assets of the estate may be conveyed and distributed having regard only to the claims of which at the time of conveyance or distribution the executrix has notice. Probate was granted in New South Wales on 12 May 2006. DOHERTY PARTNERS, Solicitors, Level 1, 171 Bigge Street, Liverpool NSW 2170 (PO Box 1163, Liverpool BC 1871), (DX 5034, Liverpool), tel.: (02) 9601 7300. [2108]

NOTICE of intended distribution of estate.—Any person having any claim upon the estate of BETTY JOAN BEER, late of Blacktown, in the State of New South Wales, widow, who died on 25 February 2006 (or in respect of the will dated 25 August 1978 and codicil dated 23 February 1994), must send particulars of the claim to the executor, Dawn Lillian Turner, c.o. Mervyn Finlay, Thorburn & Marshall, Solicitors, Level 2, 225 Macquarie Street, Sydney NSW 2000, within one (1) calendar month from the publication of this notice. After that time the assets of the estate may be conveyed and distributed having regard only to the claims of which at the time of conveyance or distribution the executor has notice. Probate was granted in New South Wales on 11 May 2006. MERVYN FINLAY, THORBURN & MARSHALL, Solicitors, Level 2, 225 Macquarie Street, Sydney NSW 2000, (DX 796, Sydney), tel.: (02) 9223 6544. Reference: DLT:22506.

NOTICE of intended distribution of estate.—Any person having any claim upon the estate of CEDRIC JOSEPH LARKIN, late of Ashfield, in the State of New South Wales, who died on 25 March 2006, must send particulars of their claim to the executors, Peter John Larkin and Cherie Christine Testor, c.o. Simpson & Co, Solicitors, 103A Anzac Parade, Kensington NSW 2033, within one (1) calendar month from publication of this notice. After that time, the assets of the estate and the property may be conveyed and distributed having regard only to the claims of which at the time of conveyance or distribution the executor has notice. Probate was granted in New South Wales on 18 May 2006. SIMPSON & CO., Solicitors, 103A Anzac Parade, Kensington NSW 2033 (PO Box 340, Kensington 1465), tel.: (02) 9662 4381.

COMPANY NOTICES

NOTICE of final general meeting.—NAROMA PTY LIMITED, ACN 000 344 614 (in voluntary liquidation).—In accordance with section 509 of the Corporations Act, notice is hereby given that the final general meeting of the abovenamed company will be held at Level 2, 131 Clarence Street, Sydney NSW 2000, on 28 June 2006, at 11:00 a.m., for the purpose of having laid before it by the liquidator an account showing how the winding up has been conducted and the manner in which the assets of the company have been distributed and a hearing of an explanation of the account by the liquidator and to authorise the liquidator to destroy all books and records of the company on completion of all duties. Dated 22 May 2006. F. MacDONALD, Liquidator, c.o. K. B. Raymond & Co., Level 2, 131 Clarence Street, Sydney NSW 2000 (GPO Box 4684, Sydney NSW 2001), tel.: (02) 9299 6521. [2111]

NOTICE of final meeting of members.—AUSTRALIAN PURIFIED OYSTERS & SHELLFISH PTY LTD, ACN 000 336 247 (in liquidation).—Notice is hereby given in pursuance of section 509 of the Corporations Law that a general meeting of the company will be held at 24 Bay Street, Rockdale NSW 2216, on Friday, 23rd June 2006, at 9:00 a.m., for the purpose of laying before the members the final accounts of the winding up of the company and to give any explanation thereof. JAMES HEESH, Liquidator, c.o. Hales Redden, Registered Company Auditors, 24 Bay Street (PO Box 54), Rockdale NSW 2216, tel.: (02) 9567 0545.

NOTICE of voluntary winding up.—DAHDAH & CO PTY LTD, ACN 000 198 989.—Notice is hereby given pursuant to the Corporations Law that by a special resolution passed at a meeting of shareholders of the abovenamed company, duly convened and held on 22 May 2006, it was resolved that the company be wound up voluntarily and that Bruce Walker be appointed liquidator. Notice is also given that creditors having claim against the company should furnish particulars of that claim to the liquidator within 21 days of this date, otherwise distribution of the assets will take place without regard to such claims. Dated this 23rd May 2006. B. WALKER, Liquidator, c.o. Walker Lynch Petersen, Chartered Accountants, 140 Victoria Street, Taree NSW 2430, tel.: (02) 6552 3533.

NOTICE of voluntary winding up.—PETER JOHN HOLDINGS (TAREE) PTY LTD, ACN 000 481 336.—Notice is hereby given pursuant to the Corporations Law that by a special resolution passed at a meeting of shareholders of the abovenamed company, duly convened and held on 22 May 2006, it was resolved that the company be wound up voluntarily and that Bruce Walker be appointed liquidator. Notice is also given that creditors having claim against the company should furnish particulars of that claim to the liquidator within 21 days of this date, otherwise distribution of the assets will take place without regard to such claims. Dated this 23rd May 2006. B. WALKER, Liquidator, c.o. Walker Lynch Petersen, Chartered Accountants, 140 Victoria Street, Taree NSW 2430, tel.: (02) 6552 3533.