

Government Gazette

OF THE STATE OF

NEW SOUTH WALES

Number 24 Friday, 2 February 2007

Published under authority by Government Advertising

LEGISLATION

Proclamations



Proclamation

under the

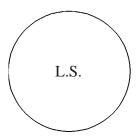
Aboriginal Land Rights Amendment Act 2006 No 111

MARIE BASHIR, Governor

- I, Professor Marie Bashir AC, CVO, Governor of the State of New South Wales, with the advice of the Executive Council, and in pursuance of section 2 of the Aboriginal Land Rights Amendment Act 2006, do, by this my Proclamation, appoint 7 February 2007 as the day on which the following provisions of that Act commence:
- sections 1-3 and 5, (a)
- Schedule 1 [2], [4], [5], [9]–[17], [32], [35], [45], [46], [49]–[51], [53]–[79], (b) [81], [83], [96]–[102], [104], [109]–[113], [116]–[118], [125], [129], [130], [132], [134], [135], [138] and [140],
- Schedule 1 [6], but only to the extent to which it inserts a definition of *Region* (c) into section 4(1),
- Schedule 1 [47], except to the extent to which it inserts sections 106 (3) (e), (d) 107 and 131,
- Schedule 1 [136], but only to the extent to which it inserts Part 3 of Schedule 3, (e)
- Schedule 1 [139], but only to the extent to which it inserts the heading to, and clauses 40, 43, 44 and 47 (3) and (4) of, Part 7 of Schedule 4.

Signed and sealed at Sydney, this 31st day of February 2007.

By Her Excellency's Command,



REBA MEAGHER, M.P., Minister for Aboriginal Affairs

GOD SAVE THE QUEEN!

s06-550-07.p01 Page 1

Explanatory note

Explanatory note

The object of this Proclamation is to commence certain provisions of the *Aboriginal Land Rights Amendment Act 2006* that amend the *Aboriginal Land Rights Act 1983* in relation to the following matters:

- (a) the functions of, and elections of councillors for, the New South Wales Aboriginal Land Council,
- (b) unlawful land dealings with land vested in an Aboriginal Land Council,
- (c) the abolition of Regional Aboriginal Land Councils,
- (d) the establishment of Regions for the purpose of elections for the New South Wales Aboriginal Land Council,
- (e) offences by corporations.



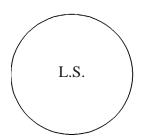
under the

Children and Young Persons (Care and Protection) Amendment (Parent Responsibility Contracts) Act 2006 No 67

MARIE BASHIR, Governor

I, Professor Marie Bashir AC, CVO, Governor of the State of New South Wales, with the advice of the Executive Council, and in pursuance of section 2 of the *Children and Young Persons (Care and Protection) Amendment (Parent Responsibility Contracts) Act 2006*, do, by this my Proclamation, appoint 30 March 2007 as the day on which that Act commences.

Signed and sealed at Sydney, this 31st day of February 2007.



By Her Excellency's Command,

GOD SAVE THE QUEEN!

REBA MEAGHER, M.P., Minister for Community Services

_____s06-575-11.p01 Page 1



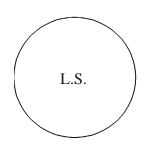
under the

Crimes and Courts Legislation Amendment Act 2006 No 107

MARIE BASHIR, Governor

I, Professor Marie Bashir AC, CVO, Governor of the State of New South Wales, with the advice of the Executive Council, and in pursuance of section 2 of the *Crimes and Courts Legislation Amendment Act 2006*, do, by this my Proclamation, appoint 2 February 2007 as the day on which Schedule 1.15 [1], [2] and [13] to that Act commence.

Signed and sealed at Sydney, this 31st day of February 2007.



By Her Excellency's Command,

BOB DEBUS, M.P., Attorney General

GOD SAVE THE QUEEN!

Explanatory note

The object of this Proclamation is to commence amendments to the *Drug Misuse and Trafficking Act 1985* made by Schedule 1.15 [1], [2] and [13] to the *Crimes and Courts Legislation Amendment Act 2006*.

The relevant amendments create a new offence in relation to possessing tablet presses, and extend the regulation-making power to include certain apparatus capable of being used in the manufacture or production of a prohibited drug.

s06-592-30.p01 Page 1



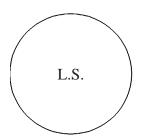
under the

National Parks and Wildlife Act 1974

MARIE BASHIR, Governor

I, Professor Marie Bashir AC, CVO, Governor of the State of New South Wales, with the advice of the Executive Council, and in pursuance of section 71BC of the *National Parks and Wildlife Act 1974*, do, by this my Proclamation:

- (a) reserve the land specified in Schedule 1 as part of the area leased under Part 4A of that Act as an addition to Worimi National Park, and
- (b) reserve the land specified in Schedule 2 as part of the area leased under Part 4A of that Act as an addition to Worimi Regional Park, and
- (c) reserve the land specified in Schedule 3 as part of the area leased under Part 4A of that Act as an addition to Worimi State Conservation Area. Signed and sealed at Sydney, this 10th day of January 2007.



By Her Excellency's Command,

BOB DEBUS, M.P., Minister for the Environment

GOD SAVE THE QUEEN!

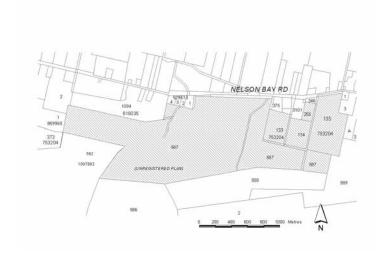
s07-010-42.p01 Page 1

Schedule 1 Land to be added to Worimi National Park

Schedule 1 Land to be added to Worimi National Park

Land in the vicinity of Stockton Bight near Newcastle comprising about 292.5 hectares, being the following land:

- (a) Lot 373 DP753204,
- (b) the area shown by hatching in the diagram following



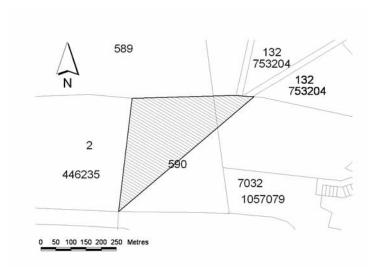
Land to be added to Worimi Regional Park

Schedule 2

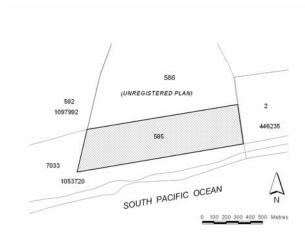
Schedule 2 Land to be added to Worimi Regional Park

Land in the vicinity of Stockton Bight near Newcastle comprising about 1,000 hectares, being the following land:

- (a) Lot 2 DP446235, Lot 7033 DP1053720 and Lot 4 DP233358 (exclusive of all land below mean high water mark),
- (b) the areas shown by hatching in the following diagrams:



Schedule 2 Land to be added to Worimi Regional Park



- (c) the area bounded by a line starting at the south-east corner of Lot 4 DP233358, then generally north east along the eastern boundary of that lot to its north-eastern corner, then generally west along the northern boundary of that lot to the boundary of Lot 20 DP828848, then generally north east along the south eastern boundary of Lot 20 DP828848 to the boundary of Mining Lease Portion 24, then generally south east, then north east, then north along the boundary of Mining Lease Portion 24 to the boundary of Lot 592 DP1097992, then generally north east along the southern boundary of Lot 592 DP1097992 to the boundary of Lot 7033 DP1053720, then generally south along the western boundary of Lot 7033 DP1053720 to the mean high water mark of the South Pacific Ocean, then generally south west along that mean high water mark to the starting point,
- (d) the area bounded by a line starting at the south-east corner of Lot 2 DP446235, then generally south to the mean high water mark of the South Pacific Ocean, then generally south west along that mean high water mark to the boundary of Lot 7033 DP1053720, then north along that boundary to the south-west corner of Lot 2 DP446235, then generally east along the southern boundary of that lot to the starting point.

Land to be added to Worimi State Conservation Area

Schedule 3

Schedule 3 Land to be added to Worimi State Conservation Area

Land in the vicinity of Stockton Bight near Newcastle comprising about 336.5 hectares, being the following land:

- (a) Lot 230 DP1097995 and Crown Public Road within Lots 225 and 230 DP1097995,
- (b) the area bounded by a line starting at the north-east corner of Lot 20 DP828848, then generally north east along the boundary of Lot 1 DP1006399, the boundary end of a road, Lots 224, 225 and 224 DP1097995 and Lot 218 DP1044608 (including the boundary end of another road) to the boundary of Lot 592 DP1097992, then along the boundary of Worimi Regional Park (including the land referred to in Schedule 2 above) generally south, then south west and north west to the boundary of Lot 20 DP828848, then generally north east along the boundary of that lot to the starting point.

Regulations



Aboriginal Land Rights Amendment Regulation 2007

under the

Aboriginal Land Rights Act 1983

Her Excellency the Governor, with the advice of the Executive Council, has made the following Regulation under the *Aboriginal Land Rights Act 1983*.

REBA MEAGHER, M.P., Minister for Aboriginal Affairs

Explanatory note

The object of this Regulation is to amend the *Aboriginal Land Rights Regulation 2002*, as a consequence of the partial commencement of the *Aboriginal Land Rights Amendment Act 2006*, as follows:

- (a) to omit provisions, and remove references, relating to Regional Aboriginal Land Councils and to transfer the assets and liabilities of those Councils to the New South Wales Aboriginal Land Council,
- (b) to provide for the procedure for electing councillors, representing Regions, to the New South Wales Aboriginal Land Council,
- (c) to transfer functions to the Chief Executive Officer and Chairperson of the New South Wales Aboriginal Land Council, as a result of the abolition of the offices of Secretary and Treasurer,
- (d) to provide for procedures for meetings of the New South Wales Aboriginal Land Council,
- (e) to remove the requirement to hold elections within 2 years of the appointment of an administrator to Aboriginal Land Councils and to provide for procedures for the holding of elections after such an appointment,
- (f) to enable the Registrar to delegate functions to members of staff of the New South Wales Aboriginal Land Council,
- (g) to make other minor and consequential amendments.

This Regulation is made under the *Aboriginal Land Rights Act 1983*, including sections 49 (3), 106 (2) and (9), 117 (2), 120 (7), 121 (2), 134, 165A, 177 (6), 226 (1) and (2) and 252 (the general regulation-making power) and clause 1A of Schedule 4.

s06-494-07.p01 Page 1

Clause 1	Aboriginal Land	Rights Amendment	Regulation 2007

under the

Aboriginal Land Rights Act 1983

1 Name of Regulation

This Regulation is the *Aboriginal Land Rights Amendment Regulation* 2007.

2 Commencement

This Regulation commences on 7 February 2007.

3 Amendment of Aboriginal Land Rights Regulation 2002

The Aboriginal Land Rights Regulation 2002 is amended as set out in Schedule 1.

Amendments Schedule 1

Schedule 1 Amendments

(Clause 3)

[1] Clause 7 Exemption of Aboriginal lands from the payment of rates

Insert "(or, in the case of the New South Wales Aboriginal Land Council, the Chief Executive Officer of the Council)" after "the Council" in clause 7 (4) (c).

[2] Clause 11 Notification of application for constitution of an area as a Local Aboriginal Land Council area

Omit clause 11 (1) (b). Insert instead:

(b) sent to the New South Wales Aboriginal Land Council.

[3] Clause 13 Consideration of objections by New South Wales Aboriginal Land Council

Omit "Regional Aboriginal Land Council for the area in which the Local Aboriginal Land Council area would be situated if the application were granted" from clause 13 (1).

Insert instead "New South Wales Aboriginal Land Council".

[4] Clause 13 (2)

Omit "a Regional Aboriginal Land Council".

Insert instead "the New South Wales Aboriginal Land Council".

[5] Clause 13 (3)

Omit "A Regional Aboriginal Land Council".

Insert instead "The New South Wales Aboriginal Land Council".

[6] Clause 14 Registrar's recommendation

Omit clause 14 (2) (a). Insert instead:

(a) allowing such period as seems to the Registrar to be reasonable for submissions to be made by the New South Wales Aboriginal Land Council in relation to the application, and

[7] Clause 15 Court's recommendation

Omit clause 15 (2) (c).

Schedule 1 Amendments

[8] Clause 17 Limitations on areas that may be constituted as Local Aboriginal Land Council areas

Omit clause 17 (1). Insert instead:

(1) An area must not be constituted as a Local Aboriginal Land Council area if it is wholly or partly within another area already so constituted.

[9] Clause 17 (2)

Omit "Subclause (1) (a)". Insert instead "Subclause (1)".

[10] Clause 20 Change of name of Local Aboriginal Land Council area

Omit clause 20 (3). Insert instead:

(3) On receipt of an application, the Registrar must cause a notice containing particulars of the proposal to be sent to the New South Wales Aboriginal Land Council.

[11] Clause 20 (4) (a)

Omit "Regional Aboriginal Land Council and the".

[12] Clause 24 Election of Regional and Alternate Representatives

Omit the clause.

[13] Part 4 Regional Aboriginal Land Councils

Omit the Part.

[14] Clause 42 Notice of election of New South Wales Aboriginal Land Council

Omit "section 121 (2)" from clause 42 (1). Insert instead "section 122 (2)".

[15] Clause 42 (2)

Omit "Regional Aboriginal Land Council area". Insert instead "Region".

[16] Clause 42 (2)

Omit "area" where secondly occurring. Insert instead "Region".

[17] Clause 42 (3) (a) and (b)

Omit "area" wherever occurring. Insert instead "Region".

Amendments Schedule 1

[18] Clause 43 Certification of roll

Omit "Secretary" from clause 43 (2) (a).

Insert instead "Chief Executive Officer".

[19] Clause 43 (2) (a) (ii)

Omit "Regional Aboriginal Council area".

Insert instead "Region".

[20] Clause 43 (2) (a) (ii)

Omit "that area". Insert instead "that Region".

[21] Clause 43 (3) and (5)

Omit "Regional Aboriginal Land Council area" wherever occurring. Insert instead "Region".

[22] Clause 43 (6)

Insert after clause 43 (5):

(6) If an election is to be held to elect councillors to hold office at the end of the term of appointment of an administrator to the New South Wales Aboriginal Land Council, the functions of the Chairperson, or a member of that Council, under this clause may be exercised by the administrator.

[23] Clause 44 Calling for nominations

Omit "Regional Aboriginal Land Council area" wherever occurring. Insert instead "Region".

[24] Clause 44 (1) (a)

Omit "area". Insert instead "Region".

[25] Clause 46 Officers to assist returning officer

Omit "Regional Aboriginal Land Council area" from clause 46 (1). Insert instead "Region".

Schedule 1 Amendments

[26] Clause 47 Manner of nominating candidates

Insert after clause 47 (1) (c):

(c1) be accompanied by a statutory declaration by the candidate, in a form approved by the returning officer, that the candidate is not disqualified from holding office under section 132 of the Act, and

[27] Clause 47 (2)

Omit "Regional Aboriginal Land Council area". Insert instead "Region".

[28] Clause 52 Contested election

Omit "Regional Aboriginal Land Council area" from clause 52 (2). Insert instead "Region".

[29] Clause 55 Directions to electors

Omit "placing" where secondly occurring. Insert instead "may, but is not required to, place".

[30] Clause 56 Applications to vote by post

Omit "Regional Aboriginal Land Council area" from clause 56 (1) (a). Insert instead "Region".

[31] Clause 65 Questions for challenged voters

Omit "Regional Aboriginal Land Council] area" from clause 65 (1) (d). Insert instead "Region]".

[32] Clause 71 Voting procedure—disputed votes

Omit clause 71 (5). Insert instead:

- (5) In order that the regional electoral officer may make inquiries of a kind referred to in subclause (4) (a), the Chairperson of the New South Wales Aboriginal Land Council must make available to the returning officer for the election copies of the certified copies of the membership rolls for Local Aboriginal Land Councils referred to in clause 43 (2).
- (6) Without limiting subclause (4) (a), the returning officer may make inquiries of the Chief Executive Officer of the New South Wales Aboriginal Land Council for the purposes of making inquiries under subclause (4) (a).

Amendments Schedule 1

[33] Clause 76

Omit the clause. Insert instead:

76 Counting of votes

- (1) The regional electoral officer must as soon as practicable after the close of the poll count the votes in accordance with this clause.
- (2) The votes are to be counted and the result of the election ascertained in accordance with the following procedures:
 - (a) the unrejected ballot-papers are arranged under the names of the respective candidates by placing in a separate parcel all those on which a first preference is indicated for the same candidate,
 - (b) the total number of first preferences given for each candidate on such ballot-papers is then counted,
 - (c) the candidate who has received the largest number of first preference votes is elected if that number constitutes an absolute majority of votes,
 - (d) if no candidate has received an absolute majority of first preference votes, a second count is made,
 - (e) on the second count the candidate who has received the fewest first preference votes is excluded, and each unexhausted ballot-paper counted to him or her is counted to the candidate next in the order of the voter's preference,
 - (f) if a candidate then has an absolute majority of votes, he or she is elected, but if no candidate then has an absolute majority of votes, the process of excluding the candidate who has the fewest votes and counting each of his or her unexhausted ballot-papers to the continuing candidate next in the order of the voter's preference is repeated until one candidate has received an absolute majority of votes,
 - (g) the candidate who has received an absolute majority of votes is elected.
- (3) If, on any count at which the candidate with the fewest number of votes has to be excluded, 2 or more candidates have an equal number of votes (that number being fewer than the number of votes that any other candidate has or those candidates being the only continuing candidates):
 - (a) the candidate who had the fewest votes at the last count before the equality occurred is excluded, or

Schedule 1 Amendments

- (b) if they had an equal number of votes at all preceding counts, the candidate whose name is on a slip drawn in accordance with subclause (4) is excluded.
- (4) For the purposes of subclause (3), the returning officer writes the names of the candidates who have an equal number of votes on similar slips of paper. The returning officer then folds the slips so as to prevent the names being seen, mixes them, and draws one slip at random.
- (5) In the process of counting under subclause (2) or (3), exhausted ballot-papers are set aside as finally dealt with and are not taken into account in the election of a candidate under the appropriate clause.
- (6) The process of counting each of the unexhausted ballot-papers of an excluded candidate to the continuing candidate next in the order of the voter's preference is not repeated if there is only one continuing candidate. Instead, that continuing candidate is elected.
- (7) In this clause:

absolute majority of votes means a greater number than one-half of the whole number of ballot-papers other than informal and exhausted ballot-papers.

continuing candidate means a candidate not already elected or excluded from the count.

exhausted ballot-paper means a ballot-paper on which there is no indication of a next preference for a continuing candidate.

next preference means the first of the subsequent preferences marked on a ballot-paper that is not given to an elected or excluded candidate. However, if there is a repetition or omission in the consecutive numbering of preferences marked on a ballot-paper (other than a repetition or omission that makes the ballot-paper informal), only those preferences preceding the repetition or omission can be taken into account.

unrejected ballot-papers means all ballot-papers not rejected as informal.

[34] Clause 84 Casual vacancy to be filled

Omit "Regional Aboriginal Land Council area" from clause 84 (1). Insert instead "Region".

Amendments Schedule 1

[35] Clause 84 (2) and (3)

Omit the subclauses. Insert instead:

- (2) The Minister is to appoint the person who, at the time of the count at which the councillor was declared elected, was the candidate for election with the second highest number of votes.
- (3) If no person is available for appointment in accordance with subclause (2), the Minister is, after consulting with the New South Wales Aboriginal Land Council, to appoint a person who is qualified to be a candidate for election to the position (whether or not the person was a candidate for election).

[36] Clause 85 Casual vacancy

Omit the clause.

[37] Part 5, Divisions 8 and 9

Omit Divisions 8 and 9 of Part 5. Insert instead:

Division 8 Meetings

86 Annual meetings of New South Wales Aboriginal Land Council

The New South Wales Aboriginal Land Council must hold an annual general meeting some time between 1 July and 30 September in each year.

87 Meeting place

- (1) Any meeting of the Council must be held within New South Wales.
- (2) A meeting of the Council must not be held in a residence unless a decision at a previous Council meeting allows for the meeting to be held at a residence.

88 Notice of meetings

- (1) Notice of a meeting of the New South Wales Aboriginal Land Council must:
 - (a) be published in a newspaper, magazine or periodical circulating generally throughout the State, or
 - (b) be given to all members of the Council by such other means as may appear to the Council to be efficient and practicable and are approved by the Council.

Schedule 1 Amendments

- (2) Notice of a meeting must specify a time and place for the meeting and the date on which it is to be held, not being a date earlier than 7 clear days after the notice is given.
- (3) Despite subclause (2), notice of a meeting may specify a date for the meeting that is not earlier than 2 clear days after the notice is given, if the Chairperson and the Chief Executive Officer of the New South Wales Aboriginal Land Council think it appropriate in the circumstances.

Division 9 Miscellaneous

89 Model rules

The rules set out in Schedule 4 are prescribed, for the purposes of section 117 (2) of the Act, as model rules for the New South Wales Aboriginal Land Council.

90 Community, land and business plans

For the purpose of section 137C (3) of the Act, a summary of a proposed community, land and business plan must contain a summary of each matter listed in section 137B (1) of the Act (under headings that correspond to the paragraphs set out in that subsection).

[38] Clause 94 Investment of money in Local Aboriginal Land Council Accounts (section 152)

Omit "Regional or Local Aboriginal Land Council under section 151 or 152". Insert instead "Local Aboriginal Land Council under section 152".

[39] Clause 95 Auditors

Omit "and Regional" from clause 95 (2).

[40] Clause 96 Documents to be furnished to New South Wales Aboriginal Land Council

Omit "or Regional" wherever occurring.

[41] Clause 97 Codes of conduct (section 177 (6))

Omit clause 97 (2).

Amendments Schedule 1

[42] Clause 98 Election of officers of Local Aboriginal Land Council following appointment of administrator

Omit clause 98 (1) and (2). Insert instead:

- (1) For the purposes of section 226 (1) of the Act, elections for officers of a Local Aboriginal Land Council are to be held at a meeting of the Local Aboriginal Land Council called for that purpose by the administrator.
- (2) The elections are to be held not less than 28 days before the end of the period of the administrator's term.
- (2A) Despite subclause (2), if an administrator of a Local Aboriginal Land Council held office immediately before the commencement of this subclause, an election may be held at any time before the end of the period of the administrator's term.
- (2B) The term of office of the officers elected at a meeting commences at the end of the period of administration.

[43] Clause 99

Omit the clause. Insert instead:

99 Election of councillors after administration

- (1) For the purposes of section 226 (2) of the Act, elections for councillors for Regions are to be held on a date determined by the Minister, after consulting with the administrator, being a date not less than 28 days before the end of the period of the administrator's term.
- (2) Despite subclause (1), if an administrator of the New South Wales Aboriginal Land Council held office immediately before the commencement of this subclause, elections for councillors may be held at any time before the end of the period of the administrator's term.
- (3) The term of office of the councillors elected commences at the end of the period of administration.
- (4) Division 1 of Part 5 applies to the election of councillors under this clause.

Note. Sections 121–129 of the Act apply to the election of councillors and the Chairperson and Deputy Chairperson of the New South Wales Aboriginal Land Council.

[44] Clause 101 Certain information on land register and consolidated membership roll to be made available

Omit "section 106 (1) (s)". Insert instead "section 106 (2) (g) and (9)".

Schedule 1 Amendments

[45] Clause 101A

Insert after clause 101:

101A Delegation by Registrar

For the purposes of section 165A of the Act, any member of staff of the New South Wales Aboriginal Land Council is authorised as a person to whom the Registrar may delegate any function of the Registrar.

[46] Clause 102 Copies of minutes to be made available in certain circumstances

Omit clause 102 (2). Insert instead:

(2) Despite subclause (1), a Local Aboriginal Land Council must not pass a resolution making such a request of another Local Aboriginal Land Council.

[47] Schedule 2 Model rules for Local Aboriginal Land Councils

Omit clause 22.

[48] Schedule 3 Model rules for Regional Aboriginal Land Councils

Omit the Schedule.

[49] Schedule 4 Model rules for the New South Wales Aboriginal Land Council

Omit clause 3 (1). Insert instead:

(1) A person appointed as minutes secretary for the meeting by the councillors present must keep full and accurate minutes of the proceedings of a meeting of the Council.

[50] Schedule 4, clause 3 (2)

Omit "Secretary". Insert instead "minutes secretary".

[51] Schedule 4, clause 3 (3)

Omit "Secretary". Insert instead "Chief Executive Officer of the Council".

[52] Schedule 4, clause 4

Omit "Secretary". Insert instead "Chief Executive Officer of the Council".

[53] Schedule 4, clause 4 (b)

Omit "Regional Aboriginal Land Council area". Insert instead "Region".

Amendments Schedule 1

[54] Schedule 4, clauses 5 (1), 9 (2) and (3), 10 (2) and (4) and 12 (3) (a) (i)

Omit "Secretary" wherever occurring.

Insert instead "Chief Executive Officer".

[55] Schedule 4, clause 6 (a)

Omit "either the Chairperson or the Secretary".

Insert instead "the Chairperson".

[56] Schedule 4, clause 8 (3)

Omit ", Secretary, Treasurer". Insert instead "and Deputy Chairperson".

[57] Schedule 4, clause 8 (5) and (6)

Omit the subclauses.

[58] Schedule 4, clause 13 Administrative duties of Chief Executive Officer

Omit "Secretary". Insert instead "Chief Executive Officer of the Council".

[59] Schedule 4, clause 13 (f)

Omit "prepared in consultation with the Treasurer and".

[60] Schedule 4, clause 14 Financial duties of Chief Executive Officer

Omit "Treasurer". Insert instead "Chief Executive Officer of the Council".

[61] Schedule 4, clause 14 (c)

Omit the paragraph. Insert instead:

(c) submit a financial statement at each Council meeting, and

[62] Schedule 4, clause 14 (e)

Omit "Treasurer's". Insert instead "Chairperson's".

[63] Schedule 4, clause 14 (e)

Omit "both, and". Insert instead "both.".

[64] Schedule 4, clause 14 (f)

Omit the paragraph.

[65] Schedule 6 Model code of conduct for Regional Aboriginal Land Councils

Omit the Schedule.

Schedule 1 Amendments

[66] Schedule 7 Model code of conduct for New South Wales Aboriginal Land Council

Omit "Regional and" from clause 6.

[67] Schedule 7, clauses 7 and 8

Omit "Regional or" wherever occurring.

[68] Schedule 8 Savings, transitional and other provisions

Insert after clause 6:

7 Transfer of assets and liabilities of Regional Aboriginal Land Councils

(1) In this clause:

assets means any legal or equitable estate or interest (whether present or future and whether vested or contingent) in real or personal property of any description (including money), and includes securities, choses in action and documents.

instrument means an instrument (other than the Act or this Regulation) that creates, modifies or extinguishes rights or liabilities (or would do so if lodged, filed or registered in accordance with any law), and includes any judgment, order or process of a court.

liabilities means any liabilities, debts or obligations (whether present or future and whether vested or contingent).

optimised deprival value means a value determined by the application of the Guidelines on Accounting Policy for Valuation of Government Trading Enterprises prepared by the Steering Committee on National Performance Monitoring of Government Trading Enterprises, agreed on by the Commonwealth and States and published in October 1994.

- (2) The assets, rights and liabilities of a Regional Aboriginal Land Council immediately before the commencement of this clause are transferred to the New South Wales Aboriginal Land Council on that commencement.
- (3) On the transfer, the following provisions have effect:
 - (a) the assets of the transferor vest in the transferee by virtue of this clause and without the need for any conveyance, transfer, assignment or assurance,
 - (b) those rights and liabilities of the transferor become by virtue of this clause the rights and liabilities of the transferee,

Amendments Schedule 1

- (c) all proceedings relating to those assets, rights or liabilities commenced before the transfer by or against the transferor or a predecessor of the transferor and pending immediately before the transfer are taken to be proceedings pending by or against the transferee,
- (d) any act, matter or thing done or omitted to be done in relation to those assets, rights or liabilities before the transfer by, to or in respect of the transferor is (to the extent that that act, matter or thing has any force or effect) taken to have been done or omitted by, to or in respect of the transferee,
- (e) a reference in any Act, in any instrument made under any Act or in any document of any kind to the transferor or a predecessor of the transferor is (to the extent that it relates to those assets, rights or liabilities), to be read as, or as including, a reference to the transferee.
- (4) The operation of this clause is not to be regarded:
 - (a) as a breach of contract or confidence or otherwise as a civil wrong, or
 - (b) as a breach of any contractual provision prohibiting, restricting or regulating the assignment or transfer of assets, rights or liabilities, or
 - (c) as giving rise to any remedy by a party to an instrument, or as causing or permitting the termination of any instrument, because of a change in the beneficial or legal ownership of any asset, right or liability, or
 - (d) as an event of default under any contract or other instrument.
- (5) No attornment to the transferee by a lessee from the transferor is required.
- (6) The Minister may specify the value or values at which the assets, rights or liabilities are transferred.
- (7) The value or values cannot exceed the optimised deprival value of those assets, rights or liabilities.
- (8) The Minister may, by notice in writing, confirm a transfer of particular assets, rights and liabilities by operation of this clause.
- (9) A notice given under subclause (8) is conclusive evidence of that transfer.



under the

Drug Misuse and Trafficking Act 1985

Her Excellency the Governor, with the advice of the Executive Council, has made the following Regulation under the *Drug Misuse and Trafficking Act 1985*.

BOB DEBUS, M.P., Attorney General

Explanatory note

The object of this Regulation is to make various amendments to the *Drug Misuse and Trafficking Regulation 2006* for the following purposes:

- (a) to make amendments consequential on the commencement of Schedule 1.15 [2] and [13] to the *Crimes and Courts Legislation Amendment Act 2006* (which relate to the regulation-making power in relation to the sale and storage of certain drug precursors and apparatus capable of being used in the manufacture or production of a prohibited drug) (**Schedule 1** [1], [2] and [11]),
- (b) to provide that the only proof of identity that may be used to comply with provisions relating to the supply of certain drug precursors is an Australian driver licence that displays a photograph, an Australian passport or a Photo Card issued under the *Photo Card Act 2005* (Schedule 1 [3], [4], [6] and [7]),
- (c) to provide that the end user declaration that is provided to a supplier of certain drug precursors by the receiver is to contain information setting out the intended use of the precursor (Schedule 1 [5] and [8]),
- (d) to provide for the regulation of the sale of certain listed drug manufacture or production apparatus in a similar manner to the regulation of the sale of certain drug precursors (**Schedule 1** [9] and [11]),
- (e) to prescribe certain interstate drug analysts so that they may give certificate evidence relating to their analyses under section 43 of the *Drug Misuse and Trafficking Act 1985* (**Schedule 1 [10]**).

This Regulation is made under the *Drug Misuse and Trafficking Act 1985*, including sections 24A, 43 and 45 (the general regulation-making power).

s06-492-42.p01 Page 1

Drug Misuse and Trafficking Amendment (Precursors) Regulation 2007

under the

Drug Misuse and Trafficking Act 1985

1 Name of Regulation

This Regulation is the *Drug Misuse and Trafficking Amendment* (*Precursors*) Regulation 2007.

2 Commencement

- (1) Subject to subclause (2), this Regulation commences on 2 February 2007.
- (2) Schedule 1 [3]–[9] to this Regulation commence on 1 March 2007.

3 Amendment of Drug Misuse and Trafficking Regulation 2006

The *Drug Misuse and Trafficking Regulation 2006* is amended as set out in Schedule 1.

Amendments Schedule 1

Schedule 1 Amendments

(Clause 3)

[1] Part 3, heading

Omit the heading to Part 3. Insert instead:

Part 3 Precursors and drug manufacture or production apparatus

[2] Clause 9

Omit the clause. Insert instead:

9 Precursors and drug manufacture or production apparatus

- (1) The substances listed in Schedule 1 are specified as precursors for the purposes of section 24A of the Act.
- (2) The substances listed in Schedules 1 and 2 are prescribed as precursors for the purposes of section 45 of the Act.
- (3) The types of apparatus listed in Schedule 3 are prescribed for the purposes of section 45 of the Act.

Note. The term **substance** is defined in section 3 of the Act as including preparation and admixture and all salts, isomers, esters or ethers of any substance and all salts of those isomers, esters and ethers.

[3] Clause 10 Sales and storage of Schedule 1 precursors

Omit "(for example, a driver licence or passport)" from clause 10 (1) (c).

[4] Clause 10 (8A)

Insert after clause 10 (8):

- (8A) The only proof of identity that may be used for the purposes of subclause (1) (including the provision of an end user declaration) is:
 - (a) an Australian driver licence held by the receiver that displays a photograph of the receiver, or
 - (b) an Australian passport, or
 - (c) a Photo Card held by a receiver and issued under the *Photo Card Act 2005*.

Schedule 1 Amendments

[5] Clause 10 (9)

Insert at the end of the definition of *end user declaration*:

(e) the intended use for the Schedule 1 precursor.

[6] Clause 11 Sales of Schedule 2 precursors

Omit clause 11 (1). Insert instead:

- (1) A person (*supplier*) must not supply any Schedule 2 precursor to a person (*receiver*) unless the receiver has furnished the supplier with proof of the receiver's identity and:
 - (a) payment for the supply is made through an account that the receiver has with the supplier, or
 - (b) the receiver has provided the supplier with an end user declaration.

[7] Clause 11 (4A)

Insert after clause 11 (4):

- (4A) The only proof of identity that may be used for the purposes of subclause (1) (including the provision of an end user declaration) is:
 - (a) an Australian driver licence held by the receiver that displays a photograph of the receiver, or
 - (b) an Australian passport, or
 - (c) a Photo Card held by a receiver and issued under the *Photo Card Act 2005*.

[8] Clause 11 (5)

Insert at the end of the definition of *end user declaration* in clause 11 (5):

(d) the intended use for the Schedule 2 precursor.

[9] Clause 11A

Insert after clause 11:

11A Sales of Schedule 3 apparatus

- (1) A person (*supplier*) must not supply any Schedule 3 apparatus to a person (*receiver*) unless the receiver has furnished the supplier with proof of the receiver's identity and:
 - (a) payment for the supply is made through an account that the receiver has with the supplier, or

Amendments Schedule 1

- (b) the receiver has provided the supplier with an end user declaration.
- (2) A supplier must not supply any Schedule 3 apparatus to a person unless the supplier has recorded:
 - (a) the name and quantity of the Schedule 3 apparatus supplied, and
 - (b) the date of supply of the Schedule 3 apparatus from the supplier's premises.
- (3) A supplier must make each end user declaration provided to the supplier in accordance with subclause (1) (b), and each record made under subclause (2), available for inspection on request by a police officer during business hours.
- (4) A supplier must keep each end user declaration provided to the supplier in accordance with subclause (1) (b), and each record made under subclause (2), for a period of at least 2 years.
- (5) The only proof of identity that may be used for the purposes of subclause (1) (including the provision of an end user declaration) is:
 - (a) an Australian driver licence held by the receiver that displays a photograph of the receiver, or
 - (b) an Australian passport, or
 - (c) a Photo Card held by a receiver and issued under the *Photo Card Act 2005*.
- (6) In this clause:

end user declaration means a document, completed by a proposed receiver of any Schedule 3 apparatus, that specifies the following:

- (a) the name and address of the receiver,
- (b) details of the receiver's proof of identity furnished to the supplier concerned,
- (c) the name and quantity of the Schedule 3 apparatus to be supplied,
- (d) the intended use for the Schedule 3 apparatus.

Schedule 3 apparatus means any apparatus listed in Schedule 3. Maximum penalty:

(a) in the case of a corporation—100 penalty units for a first offence or 150 penalty units for a second or subsequent offence, or

Schedule 1 Amendments

(b) in the case of an individual—30 penalty units for a first offence or 50 penalty units for a second or subsequent offence.

[10] Clause 21

Insert after clause 20:

21 Certificate evidence from interstate analysts: section 43

For the purposes of the definition of *analyst* in section 43 (6) of the Act, the following persons are prescribed:

- (a) an analyst within the meaning of the *Drugs of Dependence Act 1989* of the Australian Capital Territory,
- (b) an analyst within the meaning of the *Poisons and Drugs Act 1978* of the Australian Capital Territory,
- (c) an analyst within the meaning of the *Misuse of Drugs Act* of the Northern Territory,
- (d) an analyst within the meaning of the *Drugs Misuse Act* 1986 of Queensland,
- (e) an analyst within the meaning of the *Controlled Substances Act 1984* of South Australia,
- (f) an analyst within the meaning of the *Poisons Act 1971* of Tasmania,
- (g) an analyst within the meaning of section 120 of the *Drugs*, *Poisons and Controlled Substances Act 1981* of Victoria,
- (h) an analyst within the meaning of the *Misuse of Drugs Act* 1981 of Western Australia (being an analyst registered under section 203 of the *Health Act* 1911 of Western Australia).

[11] Schedule 3

Insert after Schedule 2:

Schedule 3 Drug manufacture or production apparatus—clause 11A

(Clauses 9 and 11A)

Hydrogen sulfide gas cylinder

Hydrogen chloride gas cylinder

Hydrogen gas cylinder

Amendments Schedule 1

Ammonia gas cylinder

Methylamine gas cylinder

Round bottom reaction flask (capacity 500ml or greater)

Condenser (joint size B19 or greater)

Splash head

Distillation head

Heating mantle (capacity 500ml or greater)

Pill or tablet press (whether manual or mechanical)

Rotary evaporator



under the

Parliamentary Electorates and Elections Act 1912

Her Excellency the Governor, with the advice of the Executive Council, has made the following Regulation under the *Parliamentary Electorates and Elections Act* 1912.

MORRIS IEMMA, M.P.,

Premier

Explanatory note

The object of this Regulation is to amend the *Parliamentary Electorates and Elections Regulation 2001* to prescribe the form of a child-related conduct declaration that is required to accompany the nomination of a candidate for election to the Legislative Assembly or Legislative Council.

This Regulation is made under the *Parliamentary Electorates and Elections Act 1912*, including section 81L and section 176 (the general regulation-making power).

s06-605-22.p02 Page 1

Clause 1

Parliamentary Electorates and Elections Amendment (Child-related Conduct Declaration) Regulation 2007

Parliamentary Electorates and Elections Amendment (Child-related Conduct Declaration) Regulation 2007

under the

Parliamentary Electorates and Elections Act 1912

1 Name of Regulation

This Regulation is the *Parliamentary Electorates and Elections Amendment (Child-related Conduct Declaration) Regulation 2007.*

2 Amendment of Parliamentary Electorates and Elections Regulation 2001

The Parliamentary Electorates and Elections Regulation 2001 is amended as set out in Schedule 1.

Amendments Schedule 1

Schedule 1 Amendments

(Clause 2)

[1] Clause 17A

Insert after clause 17:

17A Child-related conduct declaration

For the purposes of section 81L (3) of the Act, the prescribed form for a child-related conduct declaration is Form 9A.

[2] Schedule 1 Forms

Insert after Form 9:

Form 9A Child-related conduct declaration

(Clause 17A)

Parliamentary Electorates and Elections Act 1912 (Section 81L (3))

Notice to candidates

As part of the nomination process, all candidates for the Legislative Assembly and the Legislative Council are required by the *Parliamentary Electorates and Elections Act 1912* to make a child-related conduct declaration.

You are required to:

read the Notice to candidates and the Attachment,
sign the Notice to candidates acknowledging that you have read the Notice and the Attachment,
complete and sign Part A,
if required to because of an answer given in Part A—complete and sign Part B,
return the declaration to the New South Wales Electoral Commission with your nomination form and deposit.

If you do not complete, sign and return these forms, your nomination will not be valid.

Not legal advice

The Parliamentary Electorates and Elections Act 1912 specifies what must be declared in this declaration. The information contained in this form about what must be declared is intended as general guidance for candidates only. You should seek independent legal advice if you have any specific legal queries about whether any conviction, proceeding or order must be declared in your declaration.

Page 3

Schedule 1 Amendments

Guidance on which offences must be included in declaration

Your declaration must set out and describe any of the following convictions, proceedings or court orders:

- any conviction against you for a **child sexual offence**, which includes (but is not limited to) offences against children involving sexual activity or acts of indecency punishable by 12 months or more imprisonment, child pornography offences if punishable by 12 months or more imprisonment and similar offences committed outside New South Wales (see the definition set out in the Attachment),
- any conviction against you for **child murder**,
- any criminal proceedings ever commenced against you for child murder or child sexual offences. This includes criminal charges laid against you that were subsequently withdrawn for any reason or which did not lead to a conviction. This also includes proceedings where you were found not guilty or where your conviction was subsequently quashed on appeal, and
- any relevant apprehended violence order which has ever been made by a court against you, being an order made on the application of a police officer or other public official, for the protection of a child from sexual activity or acts of indecency.

A child is a person under 18 years of age.

You must include any convictions, proceedings or court orders against you in your current name or any former name.

Offence for false statement and disqualification

It is a **serious offence** for you to make a false statement on this form, **punishable by up to five (5) years imprisonment**. If you are elected as a member of either House of Parliament, and are convicted of such an offence, **your seat will become vacant because of that conviction.**

Declaration will be public

Your declaration will be made public by the New South Wales Electoral Commissioner, and if you are elected, it will be audited by the Commission for Children and Young People and a report will be prepared on the results of that audit and provided to the Presiding Officer of the House of Parliament to which you have been elected. That report will then be made public.

Criminal records check

A criminal records check will be carried out on the National CrimTrac Database for all candidates who are successful at the election. This check will identify offences or proceedings required to be disclosed as part of this form. This criminal records check is carried out at the request of the Commission for Children and Young People in accordance with the *Parliamentary Electorates and Elections Act 1912* and is carried out for the purpose of verifying that the information disclosed by you in this form is correct and accurate.

If a criminal records check is required to be carried out, you will be required to provide proof of identity in the form required by the Commission for Children and Young People.

Amendments Schedule 1

A report will be prepared for the Presiding Officer of the House of Parliament to which you have been elected using the information obtained from the criminal records check. That report will identify whether your declaration is accurate, and if not, details of any discrepancies. The report will only deal with those offences or proceedings that are required to be disclosed as part of this form. The report will be made public. In addition, if there are any discrepancies, information may also be provided to the NSW Police or the Director of Public Prosecutions for prosecution action.

This criminal records check is required to be carried out in accordance with the provisions of the *Parliamentary Electorates and Elections Act 1912*. A failure to sign the consent below will mean that your nomination to be a candidate for the election will not be valid

Which parts of the Declaration to complete

You must complete Part A of the declaration. If in Part A you declare that you have ever been subject to any of the relevant convictions, proceedings or orders, you must then provide sufficient details in Part B of the declaration to identify those offences, proceedings or orders.

How to complete the declaration

Other than your signature, you should print in BLOCK letters in black pen.

Acknowledgement and consent

Please sign below to indicate that you:

- have read and understood the information above and in the Attachment,
- 2 consent to the criminal records check using the National CrimTrac Database being carried out.

Surname Given names Signature of candidate

Date:

ATTACHMENT

For the purposes of Division 5A of Part 5 of the *Parliamentary Electorates and Elections Act 1912*, *child sexual offence* means:

- (a) an offence involving sexual activity or acts of indecency that was committed in New South Wales and that was punishable by penal servitude or imprisonment for 12 months or more, and that was committed against, with or in the presence of a child (including a child pornography offence that is so punishable), or
- (b) an offence involving sexual activity or acts of indecency, that was committed elsewhere and that would have been an offence punishable by penal servitude or imprisonment for 12 months or more if committed in New South Wales, and that was committed against, with or in the presence of a child (including a child pornography offence that is so punishable), or

Parliamentary Electorates and Elections Amendment (Child-related Conduct Declaration) Regulation 2007

Schedule 1 Amendments

- (c) an offence under section 80D or 80E of the *Crimes Act 1900*, where the person against whom the offence is committed is a child, or
- (d) an offence under sections 91D–91G of the *Crimes Act 1900* (other than if committed by a child prostitute) or a similar offence under a law other than a law of New South Wales, or
- (e) an offence under section 91H, 578B or 578C (2A) of the *Crimes Act* 1900 or a similar offence under a law other than a law of New South Wales, or
- (f) an offence an element of which is an intention to commit an offence referred to in the preceding paragraphs, or
- (g) an offence of attempting, or of conspiracy or incitement, to commit an offence referred to in the preceding paragraphs.

An offence that was a child sexual offence at the time of its commission is not a child sexual offence for the purposes of that Division if the conduct constituting the offence has ceased to be an offence in New South Wales.

An offence involving sexual activity or an act of indecency is not a child sexual offence for the purposes of that Division if the conduct constituting the offence:

- (a) occurred in a public place, and
- (b) would not have constituted an offence in New South Wales if the place were not a public place.

For the purposes of that Division, section 579 of the *Crimes Act 1900* (which relates to older convictions dealt with by way of recognizance) does not apply to or in respect of a child sexual offence.

Candidate declaration

Part A

(Answer questions 1-4 by ticking the relevant box in black pen)

1	Have you ever been convicted of a child sexual offence*? ☐ No
	Yes
2	Have you ever been convicted of the murder of a child?
	☐ No
	Yes
3	Have any criminal proceedings* ever been commenced against you for the murder of a child, or for a child sexual offence*, other than proceedings relating to a conviction disclosed under questions 1 or 2?
	☐ No
	Yes

Parliamentary Conduct Dec				s Amendment (Cl	nild-related	
Amendments	;					Schedule 1
	4		Have you made again No	ever had a releva inst you?	nt apprehended	l violence order*
	Parlia candi decla	<i>menta</i> dates ration.	ry Electore and the A	ates and Election Attachment to t	ns Act 1912, he notice tha	ve regard to the and the Notice to t are part of this
	a <i>rele</i> that l other	<i>vant a</i> nas be	<i>pprehended</i> en made by c official, fo	<i>violence order</i> i a court, on the	is an apprehe application o	terms. In particular, nded violence order f a police officer or m sexual activity or
	state	the m	atters requ		d under secti	Part to questions 1–4 on 81L (1) of the
	Surna	me		Given names	Sign	ature of candidate
	Date:					
	Part (Print		_OCK letters i	n black pen)		
	or or	ders in fy unde	my current	name and any	former name t	victions, proceedings hat I am required to torates and Elections
	1	Conv	igs of guilt		tion was recor	d offences, including ded, and name under
	2			ings for child mur h those charges w		d sexual offences, and
		(a)	Charges la	id against me tha	t are currently	before the courts:
						Page 7

Parliamentary Electorates and Elections Amendment (Child-related Conduct Declaration) Regulation 2007

Schedule 1 Amendments

Surn	ame	Given names	Signature of candidate
	(Plea	nse attach a further sheet if add	itional space is required.)
	•••••	•••••	•••••
	•••••		
		vant apprehended violence order rs were made:	is, and name under which the
2	D -1	uent enprehended vielence	ond name under which the
(f)	(f)	Any other charges or indictricategories:	nents not declared in the abo
(e)		Charges for which I was for subsequently pardoned:	ind guilty but for which I w
			1 . '14 1. 4 6 1 ! 1 7
(d)		guilty on appeal:	
	(d)	Charges for which I was tried a	and convicted but found to be n
(c)	(c)	Charges for which I was tried by	out found not guilty at trial:

OFFICIAL NOTICES

Appointments

THE UNIVERSITY OF WESTERN SYDNEY ACT 1997

Notification of Appointment to the Board of Trustees

I, CARMEL TEBBUTT, M.P., Minister for Education and Training, in pursuance of section 12(1)(b) of the University of Western Sydney Act 1997, appoint the following person:

Ms Vivienne JAMES,

as member of the Board of Trustees of the University of Western Sydney for a term of office expiring on 31 December

CARMEL TEBBUTT, M.P., Minister for Education and Training

Department of Lands

GOULBURN OFFICE

159 Auburn Street (PO Box 748), Goulburn NSW 2580 Phone: (02) 4824 3700 Fax: (02) 4822 4287

NOTIFICATION OF CLOSING OF A ROAD

IN pursuance of the provisions of the Roads Act 1993, the road hereunder described is closed and the land comprised therein ceases to be public road and the rights of passage and access that previously existed in relation to the road are extinguished. Upon closing, title to the land, comprising the former public road, vests in the body specified in the Schedule hereunder.

TONY KELLY, M.L.C., Minister for Lands

Description

SCHEDULE

Parish – Murringo; County – Monteagle; Land District – Young; L.G.A. – Young.

Lot 1, DP 1104459 (not being land under the Real Property Act).

File No.: GB06 H 101:JK.

Note: On closing, the title for the land in Lot 1, DP 1104459 remains vested in the State of New South Wales as Crown Land.

RESERVATION OF CROWN LAND

PURSUANT to section 87 of the Crown Lands Act 1989, the Crown Land specified in Column 1 of the Schedules hereunder, is reserved as specified opposite thereto in Column 2 of the Schedules.

TONY KELLY, M.L.C., Minister for Lands

Reserve No.: 1013108.

Public Purpose: Future public requirements.

SCHEDULE 1

Column 1 Column 2

Land District: Crookwell.
Local Government Area:
Upper Lachlan Shire.
Reserve No.: 1013088.
Public Purpose: Future
public requirements.

Locality: Laggan.
Lot 278, DP No. 727572,
Parish Belmore,
County Georgiana.
Area: About 11.72 hectares.

File No.: GB02 H 328.

SCHEDULE 2

Column 1 Column 2

Land District: Braidwood. Local Government Area: Palerang Council.

Locality: Majors Creek. Lot 69, DP No. 755934, Parish Elrington, County St Vincent.

Area: About 7866 square metres.

File No.: GB03 H 332.

GRAFTON OFFICE

76 Victoria Street (Locked Bag 10), Grafton NSW 2460 Phone: (02) 6640 3400 Fax: (02) 6642 5375

NOTIFICATION OF CLOSING OF ROAD

IN pursuance of the provisions of the Roads Act 1993, the roads hereunder described are closed and the land comprised therein cease to be public roads and the rights of passage and access that previously existed in relation to the roads are extinguished. On road closing, title to the lands comprising the former public roads vest in the bodies specified in the Schedules hereunder.

TONY KELLY, M.L.C., Minister for Lands

Description

Land District - Murwillumbah; L.G.A. - Tweed.

Road Closed: Lot 1, DP 1102753 at Nobbys Creek, Parish Kynnumboon, County Rous.

File No.: GF03 H 32.

SCHEDULE

On closing, the land within Lot 1, DP 1102753 remains vested in the State of New South Wales as Crown Land.

Description

Land District - Murwillumbah; L.G.A. - Tweed.

Road Closed: Lot 1, DP 1101688 at Mullumbimby Creek, Parish Mullumbimby, County Rous.

File No.: GF02 H 149.

SCHEDULE

On closing, the land within Lot 1, DP 1101688 remains vested in the State of New South Wales as Crown Land.

Description

Land District - Lismore; L.G.A. - Ballina.

Road Closed: Lot 1, DP 1099190 at Coolgardie, Parish Pimlico, County Rous.

File No.: GF03 H 58.

SCHEDULE

On closing, the land within Lot 1, DP 1099190 remains vested in the State of New South Wales as Crown Land.

ADDITION TO RESERVED CROWN LAND

PURSUANT to section 88 of the Crown Lands Act 1989, the Crown Land specified in Column 1 of the Schedule hereunder, is added to the reserved land specified opposite thereto in Column 2 of the Schedule.

TONY KELLY, M.L.C., Minister for Lands

SCHEDULE

Column 1

Land District: Bellingen. Local Government Area: Bellingen Shire Council. Locality: Bellingen. Lot 604, DP No. 1066291, Parish South Bellingen, County Raleigh.

Area: 5329 square metres. File No.: GF81 R 89/1.

Column 2

Reserve No.: 30812.

Public Purpose: Preservation of native flora and public recreation.

Notified: 11 April 1900. Lot 168, DP No. 755557, Parish South Bellingen, County Raleigh;

Lot 595, DP No. 728265, Parish South Bellingen, County Raleigh; Lot 165, DP No. 755557, Parish South Bellingen, County Raleigh;

Lot 166, DP No. 755557, Parish South Bellingen, County Raleigh;

Lot 606, DP No. 1066291, Parish South Bellingen, County Raleigh. New Area: 4.437 hectares.

Note: Lot 604, DP 1066291, being part of Reserve 1011448 for future public requirements, notified 31 March 2006, is hereby revoked by this notification.

ORANGE OFFICE

92 Kite Street (PO Box 2146), Orange NSW 2800

Phone: (02) 6391 4300 Fax: (02) 6362 3896

CROWN LANDS ACT 1989

Erratum

IN the notice appearing in the *New South Wales Government Gazette* No. 16 of the 25 January 2007, Folio 352, under the heading "REVOCATION OF RESERVATION OF CROWN LAND", "DP 1650" should be deleted from Column 2 and "DP 751650" inserted in lieu.

File No.: OE05 H 533.

ESTABLISHMENT OF RESERVE TRUST

PURSUANT to section 92(1) of the Crown Lands Act 1989, the reserve trust specified in Column 1 of the Schedule hereunder, is established under the name stated in that Column and is appointed as trustee of the reserve specified opposite thereto in Column 2 of the Schedule.

TONY KELLY, M.L.C., Minister for Lands

SCHEDULE

Column 1 Column 2

Burraga Tip Reserve Trust. Reserve No.: 79014.

Public Purpose: Rubbish

depot.

Notified: 26 October 1956. File No.: OE07 R 1/1.

APPOINTMENT OF CORPORATION TO MANAGE RESERVE TRUST

PURSUANT to section 95 of the Crown Lands Act 1989, the corporation specified in Column 1 of the Schedule hereunder, is appointed to manage the affairs of the reserve trust specified opposite thereto in Column 2, which is trustee of the reserve referred to in Column 3 of the Schedule.

TONY KELLY, M.L.C., Minister for Lands

SCHEDULE

Column 1 Column 2 Column 3

Oberon Council. Burraga Tip Reserve No.: 79014.
Reserve Trust. Public Purpose: Rubbish

depot.

Notified: 26 October 1956. File No.: OE07 R 1/1.

SYDNEY METROPOLITAN OFFICE

Level 12, Macquarie Tower, 10 Valentine Avenue, Parramatta 2150 (PO Box 3935, Parramatta NSW 2124)

Phone: (02) 8836 5300 Fax: (02) 8836 5365

PLAN OF MANAGEMENT FOR CABARITA PARK, UNDER PART 5, DIVISION 6, OF THE CROWN LANDS ACT 1989 AND CROWN LANDS REGULATION 2000

A draft plan of management has been prepared for Cabarita Park which in part comprises a Crown reserve described hereunder, which is under the trust management of City of Canada Bay Council.

The draft plan can be viewed at the Canada Bay Council's Civic Centre, 1A Marlborough Street, Drummoyne, Council's libraries and on Council's website http://www.canadabay.nsw.gov.au.

Representations are invited from the public on the draft plan.

The plan will be on exhibition from Friday, 2 February 2007, for a period of 38 days. Written submissions will be received up to Monday, 12 March, 2007 and should be sent to the General Manager, City of Canada Bay Council, Locked Bag 1470, Drummoyne NSW 2047, or can be sent by email to council@canadabay.nsw.gov.au.

TONY KELLY, M.L.C., Minister for Lands

Description of Land

Land District – Metropolitan; L.G.A. – Canada Bay; Parish – Concord; County – Cumberland.

Dedication No. 500118, notified in the *New South Wales Government Gazette* of 21 April 1880, for the public purpose of public recreation, wharfage and access and comprising Lot 291, DP 752023 and Lot 7081, DP 93923, having a total area of approximately 0.56 hectares.

Location: Cabarita Point. File No.: MN87 R 105.

RESERVATION OF CROWN LAND

PURSUANT to section 87 of the Crown Lands Act 1989, the Crown Land specified in Column 1 of the Schedule hereunder, is reserved as specified opposite thereto in Column 2 of the Schedule.

TONY KELLY, M.L.C., Minister for Lands

SCHEDULE

Column 2

 $Column\ 1$

Land District: Metropolitan. Local Government Area: Randwick City Council. Locality: Cape Banks at

Botany Bay.

Lot 1, DP No. 1095568.

Parish Botany.
County Cumberland.
Area 1.38 hectares.
File No.: MN03 H 213.

Reserve No.: 1013109.
Public Purposes: Community purposes and urban services

ESTABLISHMENT OF RESERVE TRUST

PURSUANT to section 92(1) of the Crown Lands Act 1989, the reserve trust specified in Column 1 of the Schedule hereunder, is established under the name stated in that Column and is appointed as trustee of the reserve specified opposite thereto in Column 2 of the Schedule.

TONY KELLY, M.L.C., Minister for Lands

SCHEDULE

Column 1 Column 2

Cape Banks Rescue Reserve No.: 1013109.
Helicopter Service Public Purposes: Community purposes and urban services.

Notified: This day. File No.: MN03 H 213.

APPOINTMENT OF CORPORATION TO MANAGE RESERVE TRUST

PURSUANT to section 95 of the Crown Lands Act 1989, the corporation specified in Column 1 of the Schedule hereunder, is appointed to manage the affairs of the reserve trust specified opposite thereto in Column 2, which is trustee of the reserve referred to in Column 3 of the Schedule.

TONY KELLY, M.L.C., Minister for Lands

SCHEDULE

Column 1 Column 2 Column 3 Southern Region Cape Banks Reserve No.: 1013109. Surf Life Saving Rescue Helicopter Public Purposes: Community purposes and urban Australia Service Helicopter Rescue (R1013109) services. Service Pty Ltd. Reserve Trust. Notified: This day. File No.: MN03 H 213.

ROADS ACT 1993

Dedication of Crown Lands for Public Road

PURSUANT to the provisions of section 12, Roads Act 1993, the Crown Lands hereunder described are dedicated as public road, such road particularised hereunder is hereby declared to be public road and dedicated to the public accordingly.

TONY KELLY, M.L.C., Minister for Lands

Description

Parish – South Colah; County – Cumberland; Land District – Metropolitan; Council – Hornsby Shire Council.

That part of Lot 876, DP 752053 also being part of Lot 18, DP 253607 and containing an area of 1777 square metres.

Roads Authority: Hornsby Shire Council.

File No.: MN06 H 308.

Department of Natural Resources

WATER MANAGEMENT ACT 2000

Order under Section 71Z

Access Licence Dealing Principles Order

PURSUANT to section 71Z of the Water Management Act 2000, I, IAN MACDONALD, M.L.C., Minister for Natural Resources, do by this Order repeal the order dated 18 October 2006 and published in the *New South Wales Government Gazette* on 20 October 2006.

Dated at Sydney, this 22nd day of January 2007.

IAN MACDONALD, M.L.C., Minister for Natural Resources

WATER ACT 1912

AN application for a licence under Part 2 of the Water Act 1912, being within a proclaimed (declared) local area under section 5(4) of the Act.

An application for a licence under section 10 of Part 2 of the Water Act 1912, has been received as follows:

Lachlan River Valley

Christopher Charles BRAID and Susan Maree EARL for 2 dams on Hovell's Creek and an unnamed tributary, one dam on Lot 10, DP 754100, Parish of Barnett, County of King, and one dam on Lot 33, DP 754120, Parish of Hovell, County of King, for conservation of water and water supply for stock, domestic purposes (new licence – stock and domestic only) (Reference: 70SL091096) (GA2:524318).

Written objections specifying grounds therefore, may be made by any statutory authority or local occupier within the proclaimed local area whose interests may be effected must be lodged with the Department within 28 days of the date of this publication as prescribed by the Act.

VIV RUSSELL, Licensing Manager, Forbes

Department of Natural Resources, PO Box 136, Forbes NSW 2871, telephone: (02) 6850 2800.

WATER ACT 1912

AN application under Part 2 within a proclaimed (declared) local area under section 5(4) of the Water Act 1912.

Application for a licence under section 10 for works within a proclaimed (declared) local area as generally described hereunder have been received from:

Murrumbidgee Valley

Bysiu KOVACS and Janine Mary KOVACS for a dam and diversion pipe on an unnamed watercourse on Lot 131, DP 757247, Parish of Selwyn, County of Wynyard, for a water supply for domestic purposes (Reference: 40SL71109).

Any enquiries regarding the above should be directed to the undersigned (telephone: [02] 6953 0700).

Formal objections to the application specifying the grounds thereof, may be made by any statutory authority or a local occupier within the proclaimed area and must be lodged with the Department's Regional Director at Leeton within the 28 days as fixed by the Act.

S. F. WEBB, Resource Access Manager, Murrumbidgee Region

Department of Natural Resources, PO Box 156, Leeton NSW 2705.

WATER ACT 1912

APPLICATIONS for a licence under Part 5 of the Water Act 1912, as amended, has been received as follows:

Murrumbidgee Valley

Kevin John HAWKE and Virginia Gail HAWKE for a bore on Lot 122, DP 757245, Parish of Oberne, County of Wynyard, for a water supply for stock and irrigation purposes, (oats, lucerne, pastures – 10 hectares) (new licence) (Reference: 40BL191245).

W B SCOTT NOMINEES PTY LTD for a bore on Lot 112, DP 753599, Parish of Coolac, County of Harden, for a water supply for stock, domestic and irrigation purposes, (oats, lucerne, – 20 hectares) (new licence) (Reference: 40BL191248).

Written submissions of support or objections with grounds stating how your interest may be affected must be lodged before 26 February 2007, as prescribed by the Act.

S. F. WEBB, Resource Access Manager, Murrumbidgee Region

Department of Natural Resources, PO Box 156, Leeton NSW 2705.

WATER ACT 1912

AN application for a licence under Part 5 of the Water Act 1912, as amended, has been received as follows:

Murrumbidgee Valley

Brett William HASSETT and Margaret Ellen HASSETT for a bore on Lot 1, DP 1103080, Parish of Blowering, County of Buccleuch, for a water supply for irrigation purposes (orchard – 13 hectares) (new licence) (Reference: 40BL191150) (GA2:532305).

Written submissions of support or objections with grounds stating how your interest may be affected must be lodged before 2 March 2007, as prescribed by the Act.

S. F. WEBB, Resource Access Manager, Murrumbidgee Region

Department of Natural Resources, PO Box 156, Leeton NSW 2705.

APPLICATIONS for licences under Part 2 of the Water Act 1912, being within a proclaimed (declared) local area under section 5(4) of the Act.

Applications for licences under section 10 of Part 2 of the Water Act 1912, have been received as follows:

Namoi River Valley

Wayne Robert KEEL for a pump on the Namoi River on Lot 1, DP 1085329, Parish of Fleming, County of Darling, for water supply for stock purposes and irrigation of 10 hectares (oats and lucerne) (new licence – splitting of existing entitlement) (Reference: 90SL100918) (GA2:472348).

Wayne Robert KEEL and Glenda Jane KEEL for a pump on the Namoi River on Lot 51, DP 752182, Parish of Fleming, County of Darling, for water supply for stock and domestic purposes and irrigation of 4 hectares (improved pastures) (new licence – splitting of existing entitlement) (Reference: 90SL100919) (GA2:472348).

Written objections specifying grounds thereof, may be made by any statutory authority or local occupier within the proclaimed local area whose interests may be effected, must be lodged with the Department within 28 days of the date of this publication as prescribed by the Act.

GEOFF CAMERON, Resource Access Manager, Licensing - North

Department of Natural Resources, PO Box 550, Tamworth NSW 2340.

WATER ACT 1912

Order under Section 113A

Embargo on any further Applications for Sub Surface Water Licences

Miscellaneous Alluvium of Barwon Region Water Shortage Zone GWMA 023

PURSUANT to section 113A of the Water Act 1912, the Water Administration Ministerial Corporation, being satisfied that the Water Shortage Zone, as shown in the Schedule, is unlikely to have more water available than is sufficient to meet requirements of the licensees of bores situated within the Water Shortage Zone and such other possible requirements from the Water Shortage Zone as are determined by the Ministerial Corporation, now declares that on and from the date of publication of this Order in the *New South Wales Government Gazette*, no further applications for a licence under Part 5 of the Water Act 1912, relating to the Water Shortage Zone may be made, except as specified below until this Order is revoked by a subsequent Notice published in the *New South Wales Government Gazette*.

This Order relates to all applications for licences made under Part 5 of the Water Act 1912, other than applications for licences for:

- 1. Water supply for stock purposes;
 - For the purpose of this order 'stock' means stock of a number not exceeding the number pastured ordinarily on the lands having regard to seasonal fluctuations in the carrying capacity of the land and not held in close concentration for a purpose other than grazing. This excludes intensive animal agriculture and/or husbandry;
- 2. Water supply for private domestic purposes;
- 3. Water supply for town or village water supply purpose;
- 4. Water supply for community recreational facilities; For the purposes of this order, 'community recreational facilities' includes, but is not limited to parks, hospital grounds, playgrounds, ovals and sporting grounds and excludes commercial operations such as golf courses;
- 5. Monitoring and test bores for groundwater investigation and/or environmental management purposes;
- 6. Bores on a property where:
 - (i) there is no increase in entitlement, and
 - (ii) there is no increase in casing diameter or equivalent size casing diameter if existing casing size no longer exists, and
 - (iii) there is no increase in depth of work, unless the deepening results in an improvement in environmental outcomes, and
 - (iv) the new work is located within 20 metres of the original work, unless moving the bore further results in an improvement in environmental outcomes, and
 - (v) the new work is to replace an existing work licensed under Part 5 of the Water Act 1912;

Notwithstanding paragraph 6(iv), the Water Administration Ministerial Corporation may permit the location of the replacement works to exceed 20m from the original work when deemed necessary for the protection of the water shortage zone, its groundwater-dependent ecosystems and/or base flows in streams;

7. Bores on a property which are the subject of a development consent that was granted prior to the date of this Order and which are consistent with the General Terms of Approval included in that consent;

Notwithstanding paragraphs 1-7, this Order does not apply to an application for a renewal of a licence or an application for a licence for a bore to produce water to satisfy a water allocation arising from the transfer of a water allocation under s. 117J.

Signed for the Water Administration Ministerial Corporation.

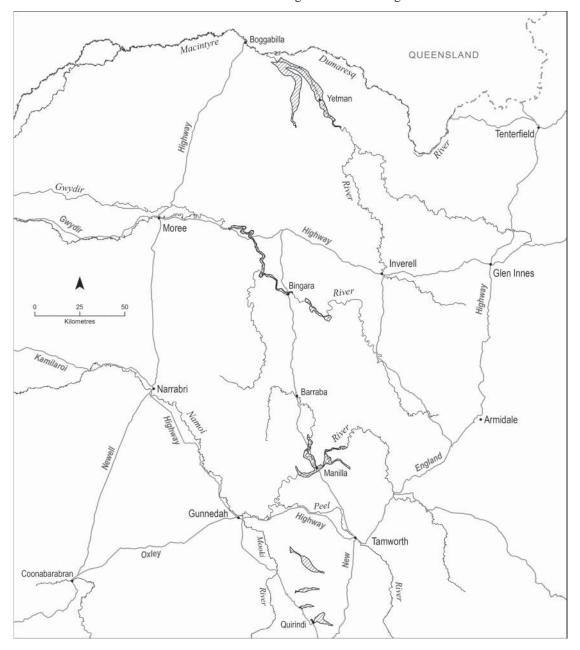
Dated this 10 January 2007.

DAVID HARRISS, Executive Director, Water Management, Department of Natural Resources

SCHEDULE

All the area of lands shown as constituting Miscellaneous Alluvium of Barwon Region Water Shortage Zone GWMA 023 - as shown hatched on the diagram hereunder.

Miscellaneous Alluvium of Barwon Region Water Shortage Zone GWMA 023



Order Under Section 113A

Embargo on any further Applications for Sub Surface Water Licences

Bega Alluvium Water Shortage Zone GWMA 039

PURSUANT to section 113A of the Water Act 1912, the Water Administration Ministerial Corporation, being satisfied that the Water Shortage Zone, as shown in the Schedule, is unlikely to have more water available than is sufficient to meet requirements of the licensees of bores situated within the Water Shortage Zone and such other possible requirements from the Water Shortage Zone as are determined by the Ministerial Corporation, now declares that on and from the date of publication of this Order in the *New South Wales Government Gazette*, no further applications for a licence under Part 5 of the Water Act 1912, relating to the Water Shortage Zone may be made, except as specified below until this Order is revoked by a subsequent Notice published in the *New South Wales Government Gazette*.

This Order relates to all applications for licences made under Part 5 of the Water Act 1912, other than applications for licences for:

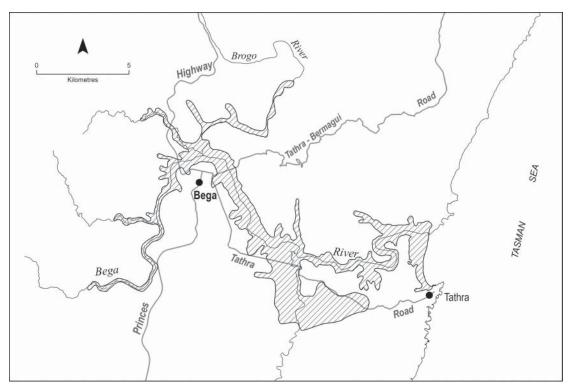
- 1. Water supply for stock purposes;
 - For the purpose of this order 'stock' means stock of a number not exceeding the number pastured ordinarily on the lands having regard to seasonal fluctuations in the carrying capacity of the land and not held in close concentration for a purpose other than grazing. This excludes intensive animal agriculture and/or husbandry;
- 2. Water supply for private domestic purposes;
- 3. Water supply for town or village water supply purpose;
- 4. Water supply for community recreational facilities;
 For the purposes of this order, 'community recreational facilities' includes, but is not limited to parks, hospital grounds, playgrounds, ovals and sporting grounds and excludes commercial operations such as golf courses;
- 5. Monitoring and test bores for groundwater investigation and/or environmental management purposes;
- 6. Bores on a property where:
 - (i) there is no increase in entitlement, and
 - (ii) there is no increase in casing diameter or equivalent size casing diameter if existing casing size no longer exists, and
 - (iii) there is no increase in depth of work, unless the deepening results in an improvement in environmental outcomes, and
 - (iv) the new work is located within 20 metres of the original work, unless moving the bore further results in an improvement in environmental outcomes, and
 - (v) the new work is to replace an existing work licensed under Part 5 of the Water Act 1912;
- 7. Bores on a property which are the subject of a development consent that was granted prior to the date of this order and which are consistent with the General Terms of Approval included in that consent;

Notwithstanding paragraphs 1-7, this order does not apply to an application for a renewal of a licence or an application for a licence for a bore to produce water to satisfy a water allocation arising from the transfer of a water allocation under s. 117J.

Signed for the Water Administration Ministerial Corporation.

Dated this 10 January 2007.

All the area of lands shown as constituting Bega Alluvium Groundwater Management Area 039 as shown hatched on the diagram hereunder.



Order under Section 113A

Embargo on any further Applications for Sub Surface Water Licences

Belubula Valley Alluvium Water Shortage Zone GWMA 021

PURSUANT to section 113A of the Water Act 1912, the Water Administration Ministerial Corporation, being satisfied that the Water Shortage Zone, as shown in the Schedule, is unlikely to have more water available than is sufficient to meet requirements of the licensees of bores situated within the Water Shortage Zone and such other possible requirements from the Water Shortage Zone as are determined by the Ministerial Corporation, now declares that on and from the date of publication of this Order in the *New South Wales Government Gazette*, no further applications for a licence under Part 5 of the Water Act 1912, relating to the Water Shortage Zone may be made, except as specified below until this Order is revoked by a subsequent Notice published in the *New South Wales Government Gazette*.

This Order relates to all applications for licences issued under Part 5 of the Water Act 1912, other than applications for licences for:

- 1. Water supply for stock purposes;
 - For the purpose of this order 'stock' means stock of a number not exceeding the number pastured ordinarily on the lands having regard to seasonal fluctuations in the carrying capacity of the land and not held in close concentration for a purpose other than grazing. This excludes intensive animal agriculture and/or husbandry;
- 2. Water supply for private domestic purposes;
- 3. Water supply for town or village water supply purposes;
- 4. Water supply for community recreational facilities;
 For the purposes of this order, 'community recreational facilities' includes, but is not limited to parks, hospital grounds, playgrounds, ovals and sporting grounds and excludes commercial operations such as golf courses;
- 5. Monitoring and test bores for groundwater investigation and/or environmental management purposes;
- 6. Bores on a property where:
 - (i) there is no increase in entitlement, and
 - (ii) there is no increase in casing diameter or equivalent size casing diameter if existing casing size no longer exists, and
 - (iii) there is no increase in depth of work, unless the deepening results in an improvement in environmental outcomes, and
 - (iv) the new work is located within 20 metres of the original work, unless moving the bore further results in an improvement in environmental outcomes, and
 - (v) the new work is to replace an existing work licensed under Part 5 of the Water Act 1912;

Notwithstanding paragraph 6(iv), the Water Administration Ministerial Corporation may permit the location of the replacement works to exceed 20m from the original work when deemed necessary for the protection of the water shortage zone, its groundwater-dependent ecosystems and/or base flows in streams;

7. Bores on a property which are the subject of a development consent that was granted prior to the date of this order and which are consistent with the General Terms of Approval included in that consent;

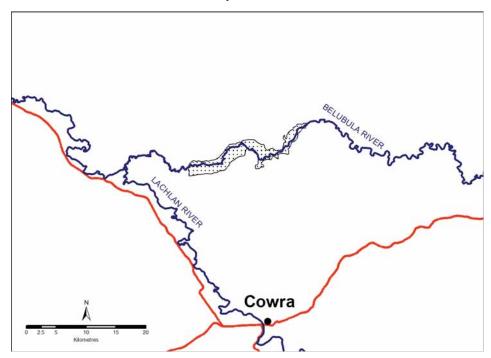
Notwithstanding paragraphs 1-7, this order does not apply to an application for a renewal of a licence or an application for a licence for a bore to produce water to satisfy a water allocation arising from the transfer of a water allocation under s. 117J.

Signed for the Water Administration Ministerial Corporation.

Dated this 10 January 2007.

All the area of lands shown as constituting Belubula Valley Alluvium Water Shortage Zone GWMA 021 as shown hatched on the diagram hereunder.

Belubula Valley Alluvium GWMA 021



Order under Section 113A

Embargo on any further Applications for Sub Surface Water Licences

Blue Mountains Sandstone Water Shortage Zone GWMA 606

PURSUANT to section 113A of the Water Act 1912, the Water Administration Ministerial Corporation, being satisfied that the Water Shortage Zone, as shown in the Schedule, is unlikely to have more water available than is sufficient to meet requirements of the licensees of bores situated within the Water Shortage Zone and such other possible requirements from the Water Shortage Zone as are determined by the Ministerial Corporation, now declares that on and from the date of publication of this Order in the *New South Wales Government Gazette*, no further applications for a licence under Part 5 of the Water Act 1912, relating to the Water Shortage Zone may be made, except as specified below until this Order is revoked by a subsequent Notice published in the *New South Wales Government Gazette*.

This Order relates to all applications for licences made under Part 5 of the Water Act 1912, other than applications for licences for:

- 1. Water supply for stock purposes;
 - For the purpose of this order 'stock' means stock of a number not exceeding the number pastured ordinarily on the lands having regard to seasonal fluctuations in the carrying capacity of the land and not held in close concentration for a purpose other than grazing. This excludes intensive animal agriculture and/or husbandry;
- 2. Water supply for private domestic purposes;
- 3. Water supply for town or village water supply purposes;
- 4. Water supply for community recreational facilities;
 For the purposes of this order, 'community recreational facilities' includes, but is not limited to parks, hospital grounds, playgrounds, ovals and sporting grounds and excludes commercial operations such as golf courses;
- 5. Monitoring and test bores for groundwater investigation and/or environmental management purposes;
- 6. Bores on a property where:
 - (i) there is no increase in entitlement, and
 - (ii) there is no increase in casing diameter or equivalent size casing diameter if existing casing size no longer exists, and
 - (iii) there is no increase in depth of work, unless the deepening results in an improvement in environmental outcomes, and
 - (iv) the new work is located within 20 metres of the original work, unless moving the bore further results in an improvement in environmental outcomes, and
 - (v) the new work is to replace an existing work licensed under Part 5 of the Water Act 1912;
- 7. Bores on a property which are the subject of a development consent that was granted prior to the date of this order and which are consistent with the General Terms of Approval included in that consent;

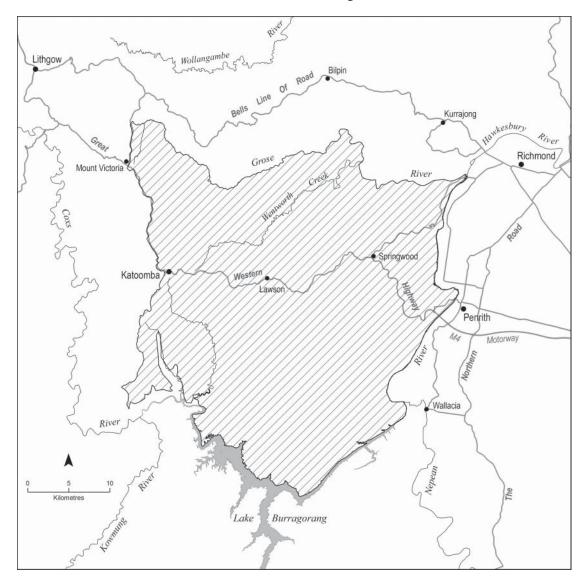
Notwithstanding paragraphs 1-7, this order does not apply to an application for a renewal of a licence or an application for a licence for a bore to produce water to satisfy a water allocation arising from the transfer of a water allocation under s. 117J.

Signed for the Water Administration Ministerial Corporation.

Dated this 10 January 2007.

All the area of lands shown as constituting Blue Mountains Sandstone Water Shortage Zone GWMA 606- as shown hatched on the diagram hereunder.

Blue Mountains Sandstone Water Shortage Zone GWMA 606



Order under Section 113A

Embargo on any further Applications for Sub Surface Water Licences

Bungendore Alluvium - GWMA 054

PURSUANT to section 113A of the Water Act 1912, the Water Administration Ministerial Corporation, being satisfied that the Water Shortage Zone, as shown in the Schedule, is unlikely to have more water available than is sufficient to meet requirements of the licensees of bores situated within the Water Shortage Zone and such other possible requirements from the Water Shortage Zone as are determined by the Ministerial Corporation, now declares that on and from the date of publication of this Order in the *New South Wales Government Gazette*, no further applications for a licence under Part 5 of the Water Act 1912, relating to the Water Shortage Zone may be made, except as specified below until this Order is revoked by a subsequent Notice published in the *New South Wales Government Gazette*.

This Order relates to all applications for licences issued under Part 5 of the Water Act 1912, other than applications for licences for:

- 1. Water supply for stock purposes;
 - For the purpose of this order 'stock' means stock of a number not exceeding the number pastured ordinarily on the lands having regard to seasonal fluctuations in the carrying capacity of the land and not held in close concentration for a purpose other than grazing. This excludes intensive animal agriculture and/or husbandry;
- 2. Water supply for town or village water supply purpose;
- 3. Private domestic purposes on land holdings larger than 12 hectares;
- 4. Monitoring and test bores for groundwater investigation and/or environmental management purposes;
- 5. Bores on a property where:
 - (i) there is no increase in entitlement, and
 - (ii) there is no increase in casing diameter or equivalent size casing diameter if existing casing size no longer exists, and
 - (iii) there is no increase in depth of work, unless the deepening results in an improvement in environmental outcomes, and
 - (iv) the new work is located within 20 metres of the original work, unless moving the bore further results in an improvement in environmental outcomes, and
 - (v) the new work is to replace an existing work licensed under Part 5 of the Water Act 1912;
- 6. Bores on a property which are the subject of a development consent that was granted prior to the date of this order and which are consistent with the General Terms of Approval included in that consent;

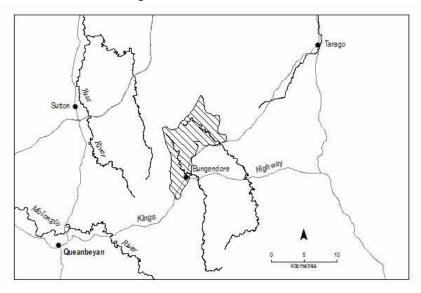
Notwithstanding paragraphs 1-5, this order does not apply to an application for a renewal of a licence or an application for a licence for a bore to produce water to satisfy a water allocation arising from the transfer of a water allocation under s. 117J.

Signed for the Water Administration Ministerial Corporation.

Dated this 10 January 2007.

All the area of lands shown as constituting Bungendore Alluvium - GWMA 054 as shown hatched on the diagram hereunder.

Bungendore Alluvium – GWMA 054



Order under Section 113A

Embargo on any further Applications for Sub Surface Water Licences

Castlereagh Alluvium Water Shortage Zone GWMA 066

PURSUANT to section 113A of the Water Act 1912, the Water Administration Ministerial Corporation, being satisfied that the Water Shortage Zone, as shown in the Schedule, is unlikely to have more water available than is sufficient to meet requirements of the licensees of bores situated within the Water Shortage Zone and such other possible requirements from the Water Shortage Zone as are determined by the Ministerial Corporation, now declares that on and from the date of publication of this Order in the *New South Wales Government Gazette*, no further applications for a licence under Part 5 of the Water Act 1912, relating to the Water Shortage Zone may be made, except as specified below until this Order is revoked by a subsequent Notice published in the *New South Wales Government Gazette*.

This Order relates to all applications for licences made under Part 5 of the Water Act 1912, other than applications for licences for:

- 1. Water supply for stock purposes;
 - For the purpose of this order 'stock' means stock of a number not exceeding the number pastured ordinarily on the lands having regard to seasonal fluctuations in the carrying capacity of the land and not held in close concentration for a purpose other than grazing. This excludes intensive animal agriculture and/or husbandry;
- 2. Water supply for private domestic purposes;
- 3. Water supply for town or village water supply purposes;
- 4. Water supply for community recreational facilities;
 For the purposes of this order, 'community recreational facilities' includes, but is not limited to parks, hospital grounds, playgrounds, ovals and sporting grounds and excludes commercial operations such as golf courses;
- 5. Monitoring and test bores for groundwater investigation and/or environmental management purposes;
- 6. Bores on a property where:
 - (i) there is no increase in entitlement, and
 - (ii) there is no increase in casing diameter or equivalent size casing diameter if existing casing size no longer exists, and
 - (iii) there is no increase in depth of work, unless the deepening results in an improvement in environmental outcomes, and
 - (iv) the new work is located within 20 metres of the original work, unless moving the bore further results in an improvement in environmental outcomes, and
 - (v) the new work is to replace an existing work licensed under Part 5 of the Water Act 1912;
- 7. Bores on a property which are the subject of a development consent that was granted prior to the date of this order and which are consistent with the General Terms of Approval included in that consent;

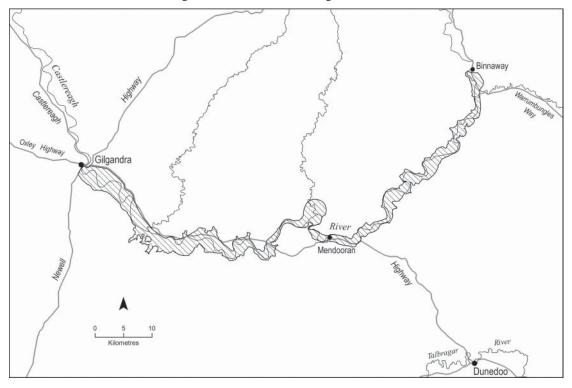
Notwithstanding paragraphs 1-7, this order does not apply to an application for a renewal of a licence or an application for a licence for a bore to produce water to satisfy a water allocation arising from the transfer of a water allocation under s. 117J.

Signed for the Water Administration Ministerial Corporation.

Dated this 10 January 2007.

All the area of lands shown as constituting Castlereagh Alluvium Water Shortage Zone GWMA 066 - as shown hatched on the diagram hereunder.

Castlereagh Alluvium Water Shortage Zone GWMA 066



Order under Section 113A

Embargo on any further Applications for Sub Surface Water Licences

Great Artesian Basin Alluvial Water Shortage Zone GWMA 063

PURSUANT to section 113A of the Water Act 1912, the Water Administration Ministerial Corporation, being satisfied that the Water Shortage Zone, as shown in the Schedule, is unlikely to have more water available than is sufficient to meet requirements of the licensees of bores situated within the Water Shortage Zone and such other possible requirements from the Water Shortage Zone as are determined by the Ministerial Corporation, now declares that on and from the date of publication of this Order in the *New South Wales Government Gazette*, no further applications for a licence under Part 5 of the Water Act 1912, relating to the Water Shortage Zone may be made, except as specified below until this Order is revoked by a subsequent Notice published in the *New South Wales Government Gazette*.

This Order relates to all applications for licences made under Part 5 of the Water Act 1912, other than applications for licences for:

- 1. Water supply for stock purposes;
 - For the purpose of this order 'stock' means stock of a number not exceeding the number pastured ordinarily on the lands having regard to seasonal fluctuations in the carrying capacity of the land and not held in close concentration for a purpose other than grazing. This excludes intensive animal agriculture and/or husbandry;
- 2. Water supply for private domestic purposes;
- 3. Water supply for town or village water supply purposes;
- 4. Water supply for community recreational facilities; For the purposes of this order, 'community recreational facilities' includes, but is not limited to parks, hospital grounds, playgrounds, ovals and sporting grounds and excludes commercial operations such as golf courses;
- 5. Monitoring and test bores for groundwater investigation and/or environmental management purposes;
- 6. Bores on a property where:
 - (i) there is no increase in entitlement, and
 - (ii) there is no increase in casing diameter or equivalent size casing diameter if existing casing size no longer exists, and
 - (iii) there is no increase in depth of work, unless the deepening results in an improvement in environmental outcomes, and
 - (iv) the new work is located within 20 metres of the original work, unless moving the bore further results in an improvement in environmental outcomes, and
 - (v) the new work is to replace an existing work licensed under Part 5 of the Water Act 1912;
- 7. Water supply bores (including spearpoints) for schemes specifically approved by the Department of Natural Resources for de-watering purposes;
- 8. Bores on a property which are the subject of a development consent that was granted prior to the date of this order and which are consistent with the General Terms of Approval included in that consent;

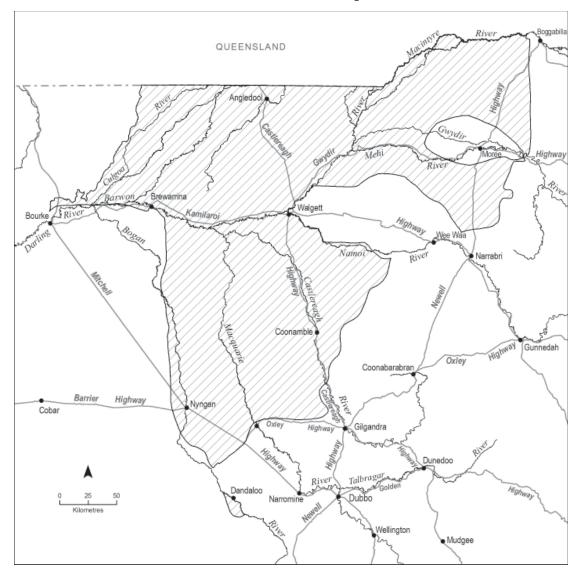
Notwithstanding paragraphs 1-8, this order does not apply to an application for a renewal of a licence or an application for a licence for a bore to produce water to satisfy a water allocation arising from the transfer of a water allocation under s. 117J.

Signed for the Water Administration Ministerial Corporation.

Dated this 10 January 2007.

All the area of lands shown as constituting Great Artesian Basin Alluvial Water Shortage Zone GWMA 063 - as shown hatched on the diagram hereunder.

Great Artesian Basin Alluvial Water Shortage Zone GWMA 063



Order under Section 113A

Embargo on any further Applications for Sub Surface Water Licences

Lower Darling Alluvium (Wilcannia to Buronga) Water Shortage Zone GWMA 045

PURSUANT to section 113A of the Water Act 1912, the Water Administration Ministerial Corporation, being satisfied that the Water Shortage Zone, as shown in the Schedule, is unlikely to have more water available than is sufficient to meet requirements of the licensees of bores situated within the Water Shortage Zone and such other possible requirements from the Water Shortage Zone as are determined by the Ministerial Corporation, now declares that on and from the date of publication of this Order in the *New South Wales Government Gazette*, no further applications for a licence under Part 5 of the Water Act 1912, relating to the Water Shortage Zone may be made, except as specified below until this Order is revoked by a subsequent Notice published in the *New South Wales Government Gazette*.

This Order relates to all applications for licences issued under Part 5 of the Water Act 1912, other than applications for licences for:

- 1. Water supply for stock purposes;
 - For the purpose of this order 'stock' means stock of a number not exceeding the number pastured ordinarily on the lands having regard to seasonal fluctuations in the carrying capacity of the land and not held in close concentration for a purpose other than grazing. This excludes intensive animal agriculture and/or husbandry;
- 2. Water supply bores for farming purposes.
 - For the purposes of this order 'farming purposes' means washing down of a dairy or piggery, the hosing down of poultry sheds and the washing of fruit or vegetables prior to transport to market where the usage does not exceed 5 megalitres per annum;
- 3. Water supply for private domestic purposes;
- 4. Water supply for town or village water supply purposes;
- 5. Water supply for community purposes. For the purposes of this order 'community' means domestic supply to a group of houses;
- 6. Water supply for school facilities;
- 7. Water supply for experimental research and/or teaching purposes where the usage does not exceed 20 megalitres per annum;
- 8. Monitoring and test bores for groundwater investigation and/or environmental management purposes;
- 9. Water supply bores (including spearpoints) for schemes specifically approved by the Department of Natural Resources for salt interception purposes;
- 10. Bores on a property where:
 - (i) there is no increase in entitlement, and
 - (ii) there is no increase in casing diameter or equivalent size casing diameter if existing casing size no longer exists, and
 - (iii) there is no increase in depth of work, unless the deepening results in an improvement in environmental outcomes,
 - (iv) the new work is located within 20 metres of the original work, unless moving the bore further results in an improvement in environmental outcomes, and
 - (v) the new work is to replace an existing work licensed under Part 5 of the Water Act 1912;
- 11. Bores on a property which are the subject of a development consent that was granted prior to the date of this Order and which are consistent with the General Terms of Approval included in that consent;

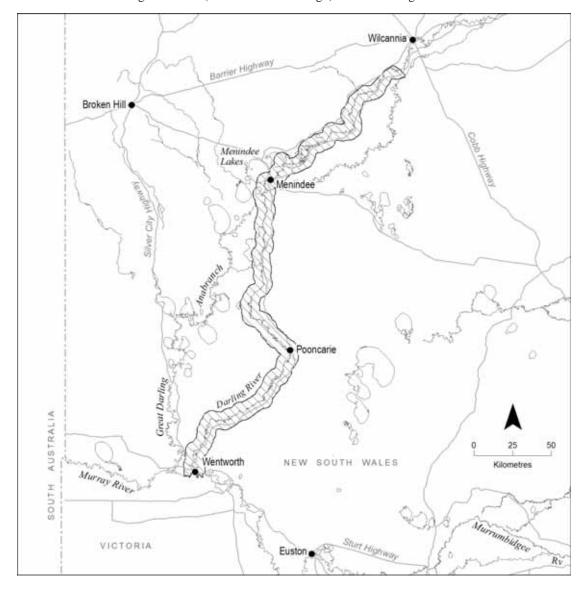
Notwithstanding paragraphs 1-11, this Order does not apply to an application for a renewal of a licence or an application for a licence for a bore to produce water to satisfy a water allocation arising from the transfer of a water allocation under s. 117J.

Signed for the Water Administration Ministerial Corporation.

Dated this 10 January 2007.

All the area of lands shown as constituting Lower Darling Alluvium (Wilcannia to Buronga) Water Shortage Zone GWMA 045 - as shown hatched on the diagram hereunder.

Lower Darling Alluvium (Wilcannia to Buronga) Water Shortage Zone GWMA 045



Order under Section 113A

Revocation of Embargoes on any Further Applications for Sub Surface Water Licences

Belubula Water Shortage Zone GWMA 021

THE Water Administration Ministerial Corporation, hereby revokes the following embargos declared pursuant to section 113A of the Water Act 1912:

 Water Shortage of the Belubula GWMA 021 as published in the New South Wales Government Gazette on 19 May 2003.

Signed for the Water Administration Ministerial Corporation.

Dated this 10 January 2007.

DAVID HARRISS, Executive Director, Water Management, Department of Natural Resources

WATER ACT 1912

Order under Section 113A

Revocation of Embargoes on any Further Applications for Sub Surface Water Licences

Lower Darling Water Shortage Zone GWMA 045

THE Water Administration Ministerial Corporation, hereby revokes the following embargos declared pursuant to section 113A of the Water Act 1912:

• Water Shortage of the Lower Darling GWMA 045 as published in the *New South Wales Government Gazette* on 8 January 2004.

Signed for the Water Administration Ministerial Corporation.

Dated this 10 January 2007.

DAVID HARRISS, Executive Director, Water Management, Department of Natural Resources

WATER ACT 1912

Order under Section 113A

Revocation of Embargoes on any Further Applications for Sub Surface Water Licences

Miscellaneous Barwon Alluvium Water Shortage Zone GWMA 023

THE Water Administration Ministerial Corporation hereby revokes the following embargos declared pursuant to section 113A of the Water Act 1912:

• Water Shortage of the Miscellaneous Barwon Alluvium GWMA 023 as published in the *New South Wales Government Gazette* on 2 July 1999.

Signed for the Water Administration Ministerial Corporation.

Dated this 10 January 2007.

Order under Section 113A

Revocation of Embargoes on any Further Applications for Sub Surface Water Licences

Upper Lachlan Water Shortage Zone GWMA 011

THE Water Administration Ministerial Corporation, hereby revokes the following embargo declared pursuant to section 113A of the Water Act 1912:

 Water Shortage of the Upper Lachlan GWMA 011 published in the New South Wales Government Gazette on 15 July 2005.

Signed for the Water Administration Ministerial Corporation.

Dated this 10 January 2007.

DAVID HARRISS, Executive Director, Water Management, Department of Natural Resources

WATER ACT 1912

Order under Section 113A

Embargo on any further Applications for Sub Surface Water Licences

Towamba Alluvium Water Shortage Zone GWMA 061

Pursuant to section 113A of the Water Act 1912, the Water Administration Ministerial Corporation, being satisfied that the Water Shortage Zone, as shown in the Schedule, is unlikely to have more water available than is sufficient to meet requirements of the licensees of bores situated within the Water Shortage Zone and such other possible requirements from the Water Shortage Zone as are determined by the Ministerial Corporation, now declares that on and from the date of publication of this Order in the *New South Wales Government Gazette*, no further applications for a licence under Part 5 of the Water Act 1912, relating to the Water Shortage Zone may be made, except as specified below until this Order is revoked by a subsequent Notice published in the *New South Wales Government Gazette*.

This Order relates to all applications for licences made under Part 5 of the Water Act 1912, other than applications for licences for:

- 1. Water supply for stock purposes;
 - For the purpose of this order 'stock' means stock of a number not exceeding the number pastured ordinarily on the lands having regard to seasonal fluctuations in the carrying capacity of the land and not held in close concentration for a purpose other than grazing. This excludes intensive animal agriculture and/or husbandry;
- 2. Water supply for private domestic purposes;
- 3. Water supply for town or village water supply purposes;
- 4. Water supply for community recreational facilities; For the purposes of this order, 'community recreational facilities' includes, but is not limited to parks, hospital grounds, playgrounds, ovals and sporting grounds and excludes commercial operations such as golf courses;
- 5. Monitoring and test bores for groundwater investigation and/or environmental management purposes;
- 6. Bores on a property where:
 - (i) there is no increase in entitlement, and
 - (ii) there is no increase in casing diameter or equivalent size casing diameter if existing casing size no longer exists, and
 - (iii) there is no increase in depth of work, unless the deepening results in an improvement in environmental outcomes, and
 - (iv) the new work is located within 20 metres of the original work, unless moving the bore further results in an improvement in environmental outcomes, and
 - (v) the new work is to replace an existing work licensed under Part 5 of the Water Act 1912;
- 7. Bores on a property which are the subject of a development consent that was granted prior to the date of this Order and which are consistent with the General Terms of Approval included in that consent;

Notwithstanding paragraphs 1-7, this Order does not apply to an application for a renewal of a licence or an application for a licence for a bore to produce water to satisfy a water allocation arising from the transfer of a water allocation under s. 117J.

Signed for the Water Administration Ministerial Corporation.

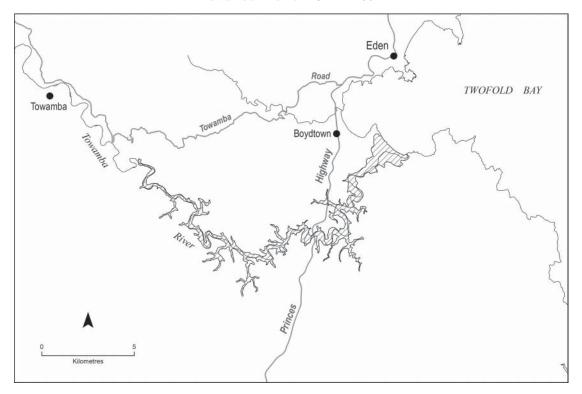
Dated this 10 January 2007.

DAVID HARRISS, Executive Director, Water Management, Department of Natural Resources

SCHEDULE

All the area of lands shown as constituting Towamba Alluvium Water Shortage Zone GWMA 061 as shown hatched on the diagram hereunder.

Towamba Alluvium GWMA 061



Order under Section 113A

Embargo on any further Applications for Sub Surface Water Licences

Upper Darling Alluvium (Upstream of Wilcannia) Water Shortage Zone GWMA 046

PURSUANT to section 113A of the Water Act 1912, the Water Administration Ministerial Corporation, being satisfied that the Water Shortage Zone, as shown in the Schedule, is unlikely to have more water available than is sufficient to meet requirements of the licensees of bores situated within the Water Shortage Zone and such other possible requirements from the Water Shortage Zone as are determined by the Ministerial Corporation, now declares that on and from the date of publication of this Order in the *New South Wales Government Gazette*, no further applications for a licence under Part 5 of the Water Act 1912, relating to the Water Shortage Zone may be made except as specified below until this Order is revoked by a subsequent Notice published in the *New South Wales Government Gazette*.

This Order relates to all applications for licences issued under Part 5 of the Water Act 1912, other than applications for licences for:

- 1. Water supply for stock purposes;
 - For the purpose of this order 'stock' means stock of a number not exceeding the number pastured ordinarily on the lands having regard to seasonal fluctuations in the carrying capacity of the land and not held in close concentration for a purpose other than grazing. This excludes intensive animal agriculture and/or husbandry;
- 2. Water supply bores for farming purposes.
 - For the purposes of this order 'farming purposes' means washing down of a dairy or piggery, the hosing down of poultry sheds and the washing of fruit or vegetables prior to transport to market where the usage does not exceed 5 megalitres per annum;
- 3. Water supply for private domestic purposes;
- 4. Water supply for town or village water supply purposes;
- 5. Water supply for community purposes. For the purposes of this order 'community' means domestic supply to a group of houses;
- 6. Water supply for school facilities;
- 7. Water supply for experimental research and/or teaching purposes where the usage does not exceed 20 megalitres per annum;
- 8. Monitoring and test bores for groundwater investigation and/or environmental management purposes;
- 9. Water supply bores (including spearpoints) for schemes specifically approved by the Department of Natural Resources for de-watering and/or salt interception purposes;
- 10. Bores on a property where:
 - (i) there is no increase in entitlement, and
 - (ii) there is no increase in casing diameter or equivalent size casing diameter if existing casing size no longer exists, and
 - (iii) there is no increase in depth of work, unless the deepening results in an improvement in environmental outcomes,
 - (iv) the new work is located within 20 metres of the original work, unless moving the bore further results in an improvement in environmental outcomes, and
 - (v) the new work is to replace an existing work licensed under Part 5 of the Water Act 1912;
- 11. Bores on a property which are the subject of a development consent that was granted prior to the date of this order and which are consistent with the General Terms of Approval included in that consent;

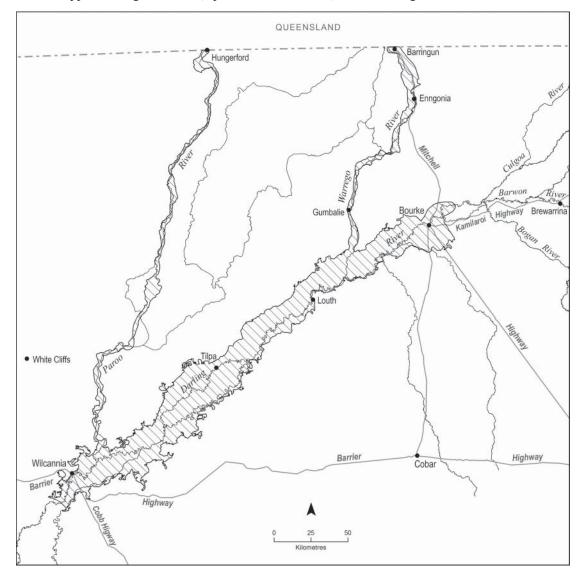
Notwithstanding paragraphs 1-11, this order does not apply to an application for a renewal of a licence or an application for a licence for a bore to produce water to satisfy a water allocation arising from the transfer of a water allocation under s. 117J.

Signed for the Water Administration Ministerial Corporation.

Dated this 10 January 2007.

All the area of lands shown as constituting Upper Darling Alluvium (Upstream of Wilcannia) Water Shortage Zone GWMA 046 - as shown hatched on the diagram hereunder.

Upper Darling Alluvium (Upstream of Wilcannia) Water Shortage Zone GWMA 046



Order under Section 113A

Embargo on any further Applications for Sub Surface Water Licences

Upper Lachlan Water Shortage Zone GWMA 011
Zone 1 Back Creek Cowra
Zone 2 North of the Western Hwy Cowra to Gooloogong
Zone 3 Gooloogong to Jemalong Gap
Zone 4 Mandagery Creek
Zone 5 Jemalong Gap to Condobolin
Zone 6 South of the Western Hwy Cowra
Zone 7 Bland Creek System
Zone 8 Condobolin to Lake Cargelligo

PURSUANT to section 113A of the Water Act 1912, the Water Administration Ministerial Corporation, being satisfied that the Water Shortage Zone, namely GWMA 011 zones 1 to 8, as shown in the Schedule, is unlikely to have more water available than is sufficient to meet requirements of the licensees of bores situated within the Water Shortage Zone and such other possible requirements from the Water Shortage Zone as are determined by the Ministerial Corporation, now declares that on and from the date of publication of this Order in the *New South Wales Government Gazette*, no further applications for a licence under Part 5 of the Water Act 1912, may be made except as specified below until this Order is revoked by a subsequent Notice published in the *New South Wales Government Gazette*.

This Order relates to all applications for licences issued under Part 5 of the Water Act 1912, other than applications for licences for:

- 1. Water supply for stock purposes;
 - For the purpose of this order 'stock' means stock of a number not exceeding the number pastured ordinarily on the lands having regard to seasonal fluctuations in the carrying capacity of the land and not held in close concentration for a purpose other than grazing. This excludes intensive animal agriculture and/or husbandry;
- 2. Water supply for private domestic purposes;
- 3. Water supply for town or village water supply purposes;
- 4. Water supply for community recreational facilities; For the purposes of this order, 'community recreational facilities' includes, but is not limited to parks, hospital grounds, playgrounds, ovals and sporting grounds and excludes commercial operations such as golf courses;
- 5. Monitoring and test bores for groundwater investigation and/or environmental management purposes;
- 6. Bores on a property where:
 - (i) there is no increase in entitlement, and
 - (ii) there is no increase in casing diameter or equivalent size casing diameter if existing casing size no longer exists, and
 - (iii) there is no increase in depth of work, unless the deepening results in an improvement in environmental outcomes, and
 - (iv) the new work is located within 20 metres of the original work, unless moving the bore further results in an improvement in environmental outcomes, and
 - (v) the new work is to replace an existing work licensed under Part 5 of the Water Act 1912;
- 7. Bores on a property which are the subject of a development consent that was granted prior to the date of this Order and which are consistent with the General Terms of Approval included in that consent;
- 8. Bores on any property where there is an existing Regulated Lachlan River (High Security) Water Access Licence in place to supply permanent plantings that are established at the date of this Notice and no allocation of groundwater is sought.

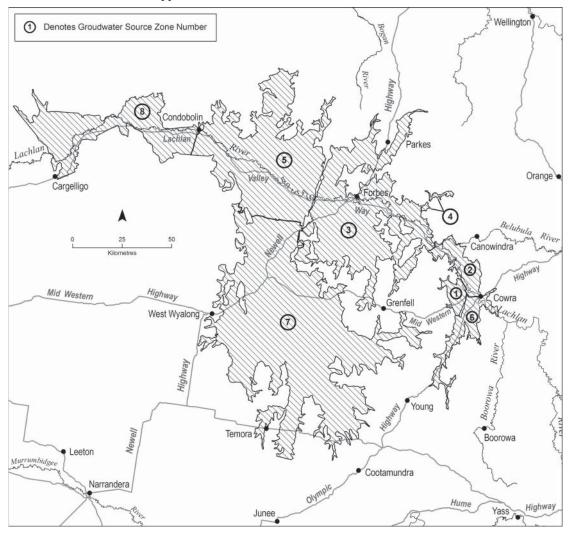
Notwithstanding paragraphs 1-8, this Order does not apply to an application for a renewal of a licence or an application for a licence for a bore to produce water to satisfy a water allocation arising from the transfer of a water allocation under s. 117J.

Signed for the Water Administration Ministerial Corporation.

Dated this 10 January 2007.

All the area of lands shown as constituting the Upper Lachlan Alluvium Water Shortage Zone - $GWMA\ 011$ zones 1 to 8 - as shown hatched on the diagram hereunder.

Upper Lachlan Alluvium GWMA 011 zones 1 to 8



Order under Section 113A

Embargo on any further Applications for Sub Surface Water Licences

Wollombi Brook Alluvium Water Shortage Zone GWMA 041

PURSUANT to section 113A of the Water Act 1912, the Water Administration Ministerial Corporation, being satisfied that the Water Shortage Zone, as shown in the Schedule, is unlikely to have more water available than is sufficient to meet requirements of the licensees of bores situated within the Water Shortage Zone and such other possible requirements from the Water Shortage Zone as are determined by the Ministerial Corporation, now declares that on and from the date of publication of this Order in the *New South Wales Government Gazette*, no further applications for a licence under Part 5 of the Water Act 1912, relating to the Water Shortage Zone may be made, except as specified below until this Order is revoked by a subsequent Notice published in the *New South Wales Government Gazette*.

This Order relates to all applications for licences made under Part 5 of the Water Act 1912, other than applications for licences for:

- 1. Water supply for stock purposes;
 - For the purpose of this order 'stock' means stock of a number not exceeding the number pastured ordinarily on the lands having regard to seasonal fluctuations in the carrying capacity of the land and not held in close concentration for a purpose other than grazing. This excludes intensive animal agriculture and/or husbandry;
- 2. Water supply for private domestic purposes;
- 3. Water supply for town or village water supply purposes;
- 4. Water supply for community recreational facilities;
 For the purposes of this order 'community recreational facilities' includes, but is not limited to parks, hospital grounds, playgrounds, ovals and sporting grounds and excludes commercial operations such as golf courses;
- 5. Monitoring and test bores for groundwater investigation and/or environmental management purposes;
- 6. Bores on a property where:
 - (i) there is no increase in entitlement, and
 - (ii) there is no increase in casing diameter or equivalent size casing diameter if existing casing size no longer exists, and
 - (iii) there is no increase in depth of work, unless the deepening results in an improvement in environmental outcomes, and
 - (iv) the new work is located within 20 metres of the original work, unless moving the bore further results in an improvement in environmental outcomes, and
 - (v) the new work is to replace an existing work licensed under Part 5 of the Water Act 1912;
- 7. Bores on a property which are the subject of a development consent that was granted prior to the date of this Order and which are consistent with the General Terms of Approval included in that consent;

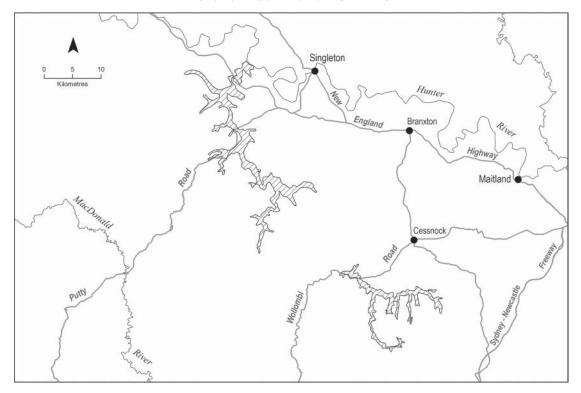
Notwithstanding paragraphs 1-7, this Order does not apply to an application for a renewal of a licence or an application for a licence for a bore to produce water to satisfy a water allocation arising from the transfer of a water allocation under s. 117J.

Signed for the Water Administration Ministerial Corporation.

Dated this 10 January 2007.

All the area of lands shown as constituting Wollombi Brook Alluvium $GWMA\,041$ - as shown hatched on the diagram hereunder.

Wollombi Brook Alluvium GWMA 041



Department of Planning



State Environmental Planning Policy (Major Projects) 2005 (Amendment No 11)

under the

Environmental Planning and Assessment Act 1979

Her Excellency the Governor, with the advice of the Executive Council, has made the following State environmental planning policy under the *Environmental Planning and Assessment Act 1979* in accordance with the recommendation made by the Minister for Planning. (606/00531–1)

FRANK SARTOR, M.P., Minister for Planning

e06-171-36.p01 Page 1

State Environmental Planning Policy (Major Projects) 2005 (Amendment No 11)

Clause 1

State Environmental Planning Policy (Major Projects) 2005 (Amendment No 11)

under the

Environmental Planning and Assessment Act 1979

1 Name of Policy

This Policy is State Environmental Planning Policy (Major Projects) 2005 (Amendment No 11).

2 Aims of Policy

The aims of this Policy are:

- (a) to identify the land to which this Plan applies as a State significant site under *State Environmental Planning Policy* (Major Projects) 2005, and
- (b) to establish appropriate zoning for that land, and
- (c) to provide for the redevelopment of that land in a manner consistent with the principles contained in the document entitled *Lower Hunter Regional Strategy*, published by the NSW Department of Planning in October 2006, and
- (d) to facilitate appropriate residential development on that land that provides a range of housing types to accommodate the needs of the community and that satisfies the principles of ecologically sustainable development, and
- (e) to identify and provide land for open space for recreational purposes, and
- (f) to identify and provide land for environmental protection and conservation purposes.

3 Land to which Policy applies

This Policy applies to land at 290 and 302 Minmi Road, Fletcher (Lot 11, DP 1044935 and Lot 2, DP 534168) in the local government area of Newcastle, as shown edged heavy black on Map 5 to Schedule 3 to *State Environmental Planning Policy (Major Projects) 2005* (to be inserted by Schedule 1 [2] to this Policy).

Clause 4

4 Amendment of State Environmental Planning Policy (Major Projects) 2005

State Environmental Planning Policy (Major Projects) 2005 is amended as set out in Schedule 1.

5 Amendment of Newcastle Local Environmental Plan 2003

Newcastle Local Environmental Plan 2003 is amended as set out in Schedule 2.

Schedule 1

Amendment of State Environmental Planning Policy (Major Projects) 2005

Schedule 1 Amendment of State Environmental Planning Policy (Major Projects) 2005

(Clause 4)

[1] Schedule 3 State significant sites

Insert at the end of the Schedule (before the maps):

Part 7 The Dan Land

The Dan Land

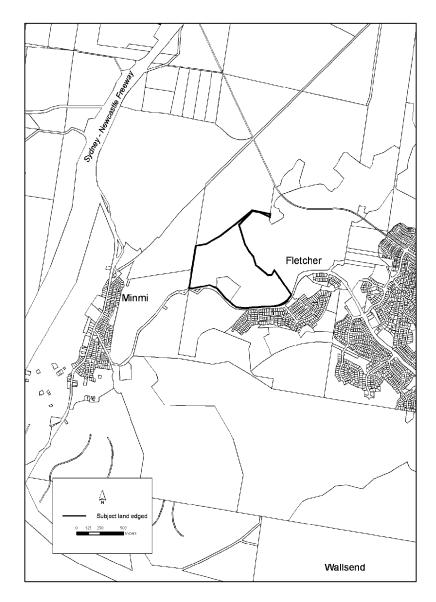
The Dan Land is land at 290 and 302 Minmi Road, Fletcher (Lot 11, DP 1044935 and Lot 2, DP 534168) in the local government area of Newcastle, as shown edged heavy black on Map 5 to this Schedule.

Note. Development on the Dan Land that is not a project to which Part 3A of the Act applies is subject to the provisions of *Newcastle Local Environmental Plan 2003*, among other instruments.

Amendment of State Environmental Planning Policy (Major Projects) 2005 Schedule 1

[2] Schedule 3

Insert at the end of the Schedule:



Map 5—Schedule 3—The Dan Land

Schedule 2 Amendment of Newcastle Local Environmental Plan 2003

Schedule 2 Amendment of Newcastle Local Environmental Plan 2003

(Clause 5)

[1] Clause 6 Method

Omit "and Steel River" from clause 6 (c).

Insert instead ", Steel River and the Dan Land".

[2] Part 5, heading

Omit the heading. Insert instead:

Part 5 Honeysuckle, Steel River and the Dan Land

[3] Clause 36A

Insert after clause 36:

36A The Dan Land

- (1) In this clause, *the Dan Land* means land at 290 and 302 Minmi Road, Fletcher (Lot 11, DP 1044935 and Lot 2, DP 534168) in the local government area of Newcastle, as shown edged heavy black on the zoning map.
- (2) Despite any other provision of this plan, development for any of the following purposes is prohibited on any part of the Dan Land that is within Zone 7 (b):
 - (a) agriculture,
 - (b) dwelling-houses,
 - (c) dwellings.

Note. The Dan Land is identified as a State significant site in Schedule 3 to *State Environmental Planning Policy (Major Projects) 2005.*

[4] Clause 37 Definitions

Insert at the end of the definition of *zoning map* in clause 37 (1) (before the note):

State Environmental Planning Policy (Major Projects) Amendment No 11)—The Dan Land—Zoning Map

BUILDING PROFESSIONALS ACT 2005

ORDER

I, the Minister for Planning, order, under clause 6(1) of Schedule 2 to the Building Professionals Act 2005, that the document referred to in the Schedule be adopted as the first accreditation scheme for the purposes of the Building Professionals Act 2005.

This order commences on 1 March 2007.

FRANK SARTOR, M.P., Minister for Planning

Sydney, 25 January, 2007.

SCHEDULE

Building Professionals Board Accreditation Scheme held at the offices of the Department of Planning and available on the Building Professionals Board website: www.bpb.nsw.gov.au.

Department of Primary Industries

COAL MINE HEALTH AND SAFETY ACT 2002

Notice under Clause 152 of Coal Mine Health and Safety Regulation 2006

Applications for Licence for Diesel Engine Exhaust Sampling and Analysis

- I, ROBERT REGAN, Chief Inspector, pursuant to Clause 152 of the Coal Mine Health and Safety Regulation 2006 (the Regulation), by this notice, specify that, in the case of an application for a licence in relation to the licensable activity referred to in Clause 149(1)(f) of the Regulation (ie sampling and analysis of diesel exhaust under Clause 74), the application must be in a form that includes evidence of the applicant's compliance with:
 - (a) section 7 ('External Audits and Reports'), and
- (b) section 8 ('Testing Equipment and Standards') of MDG29 DR070124 ("Guideline for the management of diesel engine pollutants in underground environments DRAFT January 2007").

Dated this 29th day of January 2007.

ROBERT REGAN, Chief Inspector, NSW Department of Primary Industries

COAL MINE HEALTH AND SAFETY ACT 2002

Instrument of Appointment

PURSUANT to section 145 of the Coal Mine Health and Safety Act 2002 (the Act), the Minister for Mineral Resources hereby appoints Rodney Dale MORRISON as an investigator.

Dated this 23rd day of January 2007.

ALAN COUTTS,
Deputy Director-General,
NSW Department of Primary Industries
– Mineral Resources
(by subdelegation under section 214(2) of the Act)

COAL MINE HEALTH AND SAFETY ACT 2002

Notice under Clause 73(1)(a) of Coal Mine Health and Safety Regulation 2006

Diesel Fuel Used Underground

I, ROBERT REGAN, Chief Inspector, pursuant to Clause 73(1)(a) of the Coal Mine Health and Safety Regulation 2006 (the Regulation), by this notice, specify the requirements set out in the Schedule below as the requirements to which the operator of a coal operation must ensure that diesel fuel used (or for use) in the underground parts of the coal operation (in this notice referred to as diesel fuel) conforms.

Dated this 24th day of January 2007.

ROBERT REGAN, Chief Inspector, NSW Department of Primary Industries

SCHEDULE

- All diesel fuel must comply with the Fuel Quality Standards Act 2000 of the Commonwealth (the Fuel Act), the Fuel Quality Standards Regulations 2001 under that Act and the National Fuel Standard (Automotive Diesel) Determination 2001 (the Determination), as amended, unless an approved variation under the Fuel Act has been permitted at the time of supply.
- The flash point of diesel fuel must not be less than 61.5°C when tested in accordance with either:
 - (a) Clause 67(3) of the Regulation, or
 - (b) the Determination.
- 3. With the exception of Fyrex CI in a mixture of 500 parts diesel fuel to one part Fyrex CI (500:1), only diesel fuel additives that have been registered by the Environmental Protection Agency of the United States of America, may be used.
- 4. Flammable liquids must not be added to diesel fuel.
- The mechanical engineering manager for the coal operation must ensure that sufficient testing of the diesel fuel is carried out so as to ensure compliance with this notice.
- 6. Records of tests required under clause 5 and all records required by the Fuel Act 2000 must be retained at coal operation for a minimum of 2 years.

COAL MINE HEALTH AND SAFETY ACT 2002

Notice under Clause 20(h) of Coal Mine Health and Safety Regulation 2006

Fire-Resistant Hydraulic Fluids

- I, ROBERT REGAN, Chief Inspector, pursuant to Clause 20(h) of the Coal Mine Health and Safety Regulation 2006, by this notice, specify that hydraulic oil or fluid used in the under ground parts of a coal operation must be of a fire-resistant type for:
 - hydraulic braking systems on mobile plant where the friction surfaces are designed to operate in a dry state.
 - fluid couplings and hydraulic torque converters except where designed to operate integrally with an oil filled gearbox,
 - 3. hydraulic self-advancing roof supports used in connection with longwall or shortwall faces, and
 - 4. hydraulic breaker line supports.

Testing must be carried out in accordance with MDG 3006 MRT2 Material testing for hydraulic fluids and aerosol products.

Dated this 25th day of January 2007.

ROBERT REGAN, Chief Inspector, NSW Department of Primary Industries

COAL MINE HEALTH AND SAFETY ACT 2002

Notice under Clauses 70 and 124(b) of Coal Mine Health and Safety Regulation 2006

Flame Resistant and Anti-Static (FRAS) Materials

I, ROBERT REGAN, Chief Inspector, pursuant to Clauses 70 and 124(b) of the Coal Mine Health and Safety Regulation 2006, by this notice, specify that all non-metallic ventilation appliances (including ventilation sheeting and non-metallic ventilation ducting), conveyor belt and non-metallic conveyor accessories in any underground mine must meet the requirements specified in MDG 3006 MTR 8, 'Testing of non-metallic solid materials for use in underground coal mines', December 2006.

Dated this 24th day of January 2007.

ROBERT REGAN, Chief Inspector, NSW Department of Primary Industries

COAL MINE HEALTH AND SAFETY ACT 2002

Notice under Clause 67(3) of Coal Mine Health and Safety Regulation 2006

Flash Point for Inflammable Materials

- I, ROBERT REGAN, Chief Inspector, pursuant to Clause 67(3) of the Coal Mine Health and Safety Regulation 2006, by this notice, specify the following manner of testing the flash point of inflammable material:
 - (a) the flash point must be tested in accordance with Australian Standard AS 2106.2-2005: Methods for the determination of the flash point of flammable liquids (closed cup) - Determination of flash point - Pensky-Martens closed cup method, and
 - (b) all such testing must be carried out by:
 - (i) a laboratory in Australia that is accredited for the test by the National Association of Testing Authorities Australia (NATA), or
 - (ii) a laboratory acceptable to the Chief Inspector.

Dated this 25th day of January 2007.

ROBERT REGAN, Chief Inspector, NSW Department of Primary Industries

COAL MINE HEALTH AND SAFETY ACT 2002

Notice under Clause 69 Coal Mine Health and Safety Regulation 2006

Fuelled Plant in Underground Mines

- I, ROBERT REGAN, Chief Inspector, pursuant to Clause 69 of the Coal Mine Health and Safety Regulation 2006 (the Regulation), by this notice, specify that plant used in the underground parts of any mine is to be fuelled only by fuel of the following type:
 - (a) for plant incorporating an internal combustion engine, diesel fuel complying with Clause 73 of the Regulation, or
 - (b) for plant not incorporating an internal combustion engine, fuel complying with the Regulation.

Dated this 24th day of January 2007.

ROBERT REGAN, Chief Inspector, NSW Department of Primary Industries

COAL MINE HEALTH AND SAFETY ACT 2002

Notice under Clause 3(1) of Coal Mine Health and Safety Regulation 2006

Powered Winding System

I, ROBERT REGAN, Chief Inspector, pursuant to Clause 3(1) (definition of "powered winding system") of the Coal Mine Health and Safety Regulation 2006, by this notice, specify that a powered winding system includes:

- (a) any mechanical winch, hoist or other winding plant powered by air, electricity, internal combustion, water, hydraulic power or other means or operated by a force of gravity, designed for the purpose of lifting or lowering persons or heavy materials to or from different levels within an underground mine and/or to the surface of the mine by means of a cable, wire or chain attached to a skip, cage, bucket or other type of conveyance, and
- (b) the associated energy supply, winding plant, winder control system, cable, wire or chain and associated attachments, conveyance and supporting structure.

The term does not include:

- (d) any manually operated winch or mechanical light portable winch, such as portable hand air winches, chain blocks, or the like, designed for lifting small materials and not people, or
- (e) any winch with a current design registration number under Subdivision 1 (Registration of plant design) of Division 3 of Part 5.2 of the Occupational Health and Safety Regulation 2001, provided the winch is being used in accordance with the design registration conditions and for the purpose that it was designed for.

Note: This is not an exhaustive list of types of winding systems.

Dated this 25th day of January 2007.

ROBERT REGAN, Chief Inspector, NSW Department of Primary Industries

COAL MINE HEALTH AND SAFETY ACT 2002

Notice under Clause 89(3) under Coal Mine Health and Safety Regulation 2006

Records of Plant

I, ROBERT REGAN, Chief Inspector, pursuant to Clause 89(3) of the Coal Mine Health and Safety Regulation 2006 (the Regulation), by this notice, specify the particulars and form set out in the Schedule below as the particulars that records of any plant of a kind referred to in Clause 89(1) of the Regulation must contain and the form in which such records must be kept.

Note: Clause 89(1) of the Regulation refers to the following kinds of plant used at a coal operation:

(a) mobile plant that has the capacity to transport one or more people (other than plant that is registrable under the Road Transport (Vehicle Registration) Act 1997) (referred to in this notice as mobile plant),

- (b) remotely controlled plant to which Australian Standards AS/NZS 4240:1994 Remote controls for mining equipment applies (referred to in this notice as remotely controlled plant), and
- (c) fixed gas monitoring plant.

Dated this 29th day of January 2007.

ROBERT REGAN, Chief Inspector,

NSW Department of Primary Industries

SCHEDULE

 The records must be kept in a form that can be directly imported into a published electronic format without any modification, and

Note: published means published by the Department of Primary Industries

- 2. The records must contain the following fields in the following order:
 - (i) Name of coal operator
 - (ii) Plant type, as per the Regulation ('mobile plant', 'remote controlled plant', 'fixed gas monitoring plant')
 - (iii) Legal name of the plant manufacturer
 - (iv) Model number of plant
 - (v) Serial number of plant
 - (vi) Legal name of owner of plant
 - (vii) Date plant was put to use by the coal operator or arrived at the mine site
 - (viii) Name of a competent person who has inspected the plant and who has confirmed that the plant is safe to operate at the mine
 - (ix) Date of such inspection referred to in (viii) above
 - (x) Legal name of the employer of the competent person referred to in (viii) above
 - (xi) Date plant was removed from use by the coal operator or removed from the mine site, if applicable
- 3. In the case of mobile plant, the records must contain the following additional fields:
 - (i) Description of the mobile plant, as described by the mobile plant manufacturer (for example; rear dump truck, six wheel drive articulated truck, load haul dump, wheeled loader, etc.)
 - (ii) Unladen mass of the mobile plant
 - (iii) Maximum payload of the mobile plant
 - (iv) Maximum number of people the mobile plant is designed to transport
 - (v) Design registration number of the diesel engine system, where applicable
 - (vi) Item registration number of the diesel engine system, where applicable
- 4. In the case of remotely controlled plant, the records must contain the following additional fields:
 - (i) Legal name of the remote control system manufacturer
 - (ii) Type of remote control system (radio, umbilical chord, infra red etc)
 - (iii) Model number of the remote control system

- (iv) Serial number of the remote control system receiver and ALL associated transmitters
- (v) Legal name of owner of the remote control system
- (vi) Date the remote control system was put to use by the coal operator or arrived at the mine site
- 5. In the case of fixed gas monitoring plant, the records must contain the following additional fields:
 - (i) Plant location
 - (ii) Type of gas detected

COAL MINE HEALTH AND SAFETY ACT 2002

Notice under Clause 76 of Coal Mine Health and Safety Regulation 2006

Requirements Before Use of Plant

- I, ROBERT REGAN, Chief Inspector, pursuant to Clause 76 of the Coal Mine Health and Safety Regulation 2006, by this notice, specify the requirements set out in the Schedule below (as applicable to the plant) as the requirements that must be met prior to the following plant being used at a coal operation:
 - (a) mobile plant that has the capacity to transport one or more people (other than plant that is registrable under the Road Transport (Vehicle Registration) Act 1997) (in this notice referred to as mobile plant),
 - (b) remotely controlled plant to which Australian Standard AS/NZS 4240:1994 Remote controls for mining equipment applies (in this notice referred to as remotely controlled plant),
 - (c) fixed gas monitoring plant.

Dated this 24th day of January 2007.

ROBERT REGAN, Chief Inspector NSW Department of Primary Industries (by delegation)

SCHEDULE

- 1. Mobile plant intended to be used only on the surface parts of a coal operation must be assessed against the relevant requirements (as applicable for the hazards at the particular coal operation) of MDG 15 Guideline for mobile and transportable equipment as amended and the applicable Australian Standards listed in Table 1 below.
- 2. Mobile plant intended to be used in the underground parts of a coal operation must be assessed against the relevant requirements (as applicable for the hazards at the particular coal operation) of the published guidelines applicable to the mobile plant and the applicable Australian Standards listed in Table 1 below.
 - Note: (i) published means published by the NSW Department of Primary Industries.
- 3. Remote controlled plant must be assessed against the relevant requirements (as applicable for the hazards at the particular coal operation) of the Australian Standards listed in the Table below.
- 4. Mobile plant, remotely controlled plant and fixed gas monitoring plant must be inspected by a competent person. The competent person must record in writing

that the plant is safe to use. Any record or report by the competent person must be kept in the plant safety file at the coal operation.

Table 1 – Australian Standards

AS 4242-1994	Earth-moving machinery and ancillary equipment for use in mines - Electrical wiring systems at extra-low voltage,
AS 60204.1-2005	Safety of machinery - Electrical equipment of machines - General requirements
AS 60204.11-2006	Safety of machinery - Electrical equipment of machines - Requirements for HV equipment for voltages above 1000 V a.c. or 1500 V d.c and not exceeding 36 kV
AS/NZS 4871.1:2002	Electrical equipment for coal mines, for use underground - General requirements
AS/NZS 4871.4:2002	Electrical equipment for coal mines, for use underground - Mains powered electrical mobile machines
AS/NZS 4871.5:2002	Electrical equipment for coal mines, for use underground - Battery powered electrical mobile machines

OCCUPATIONAL HEALTH AND SAFETY ACT 2000

Notice under Clause 112A of Occupational Health and Safety Regulation 2001

Requirements for Registration of Explosive-Powered Tool Design

I, ROBERT REGAN, Chief Inspector under the Coal Mine Health and Safety Act 2002, pursuant to Clause 112A of the Occupational Health and Safety Regulation 2001 (the Regulation), by this notice, specify the requirements set out in the Schedule below as the requirements that must be met prior to explosive-powered tools used in underground mines at a coal workplace (referred to in this notice as explosive-powered tools) being registered under Subdivision 1 of Division 3 of Part 5.2 (as modified by Schedule 4A) of the Regulation.

Dated this 29th day of January 2007.

ROBERT REGAN, Chief Inspector, NSW Department of Primary Industries (by delegation)

SCHEDULE

1. Design etc requirements

All explosive-powered tools including the characteristics of the explosive charges and the fastening tool system must be designed, manufactured, constructed and supplied in accordance with the following standards:

AS 1873.1:2003	Powder-actuated (PA) hand- held fastening tools - Selection,
	operation and maintenance

AS 1873.2:2003	Powder-actuated (PA) hand-held fastening tools - Design and construction
AS 1873.3:2003	Powder-actuated (PA) hand-held fastening tools - Charges
AS 1873.4:2003	Powder-actuated (PA) hand-held fastening tools - Fasteners

2. Testing requirements

- (1) The explosive-powered tool including its associated range of explosive charges and fasteners as intended for use in the underground mine at a coal operation must be tested to determine if the explosive-powered tool is likely to ignite an explosive atmosphere.
- (2) Such testing must be carried out:
 - (a) by TestSafe Australia or by an alternative testing authority acceptable to the Chief Inspector, and
 - (b) In a manner acceptable to the Chief Inspector in accordance with the following:
 - (i) the explosive tool is to be placed in a small flameproof test chamber which is filled with a mixture of 7.5% by volume ethylene in air.
 - (ii) the tool is to be loaded with the range of relevant strip-mounted cartridges and range of relevant sized fasteners for which registration is sought.
 - (iii) testing is to be performed at maximum and minimum power selections, using short and long fasteners firing into a range of target materials.
 - (iv) where applicable, the tool is to be tested with supplied extension trigger assembly fitted and magazine.
 - (v) when the explosive powered tool is fired in the test chamber, the surrounding ethylene environment must not ignite.

3. Matters for assessment

The following documents must be provided for assessment with the application under clause 107 of the Regulation for registration of plant design:

- (a) a detailed description and specification of the fastening tool system including tool, fasteners, charges, magazines(s) and extension trigger assembly where supplied,
- (b) identification of the explosive-powered tool and its components including number(s) for the tool and fastener(s) and the supplier whose name must be inscribed on a durable plate fixed in a prominent position on the tool,
- (c) detailed drawing(s) to clearly identify all component parts of the tool and system,
- (d) performance and testing certificates for the test stipulated in item 2.0 above and demonstrating the unit has passed all test criteria.
- (e) all documentation that will be supplied to users of the tool as required by clauses 105 and 122 of Regulation, and
- (f) evidence the explosive-powered tool is being manufactured in a recognised quality system.

OCCUPATIONAL HEALTH AND SAFETY ACT 2000

Notice under Clause 112A of Occupational Health and Safety Regulation 2001

Requirements for Design Registration of Braking System on Plant Used in Underground Transport (TBS)

I, ROBERT REGAN, Chief Inspector under the Coal Mine Health and Safety Act 2002, pursuant to Clause 112A of the Occupational Health and Safety Regulation 2001 (the Regulation), by this notice, specify the requirements set out in the Schedule below as the requirements that must be met prior to braking systems on plant used in underground transport in an underground mine at a coal workplace (referred to in this notice as braking systems) being registered under Subdivision 1 of Division 3 of Part 5.2 of the Regulation.

Dated this 29th day of January 2007.

ROBERT REGAN, Chief Inspector, NSW Department of Primary Industries (by delegation)

SCHEDULE

1. Design requirements

All braking systems must be designed, manufactured, tested and supplied in accordance with the relevant requirements of:

- (a) MDG 39:2001 Handbook for the assessment of transport braking systems on free-steered vehicles in underground coal mines, and
- (b) the Department of Primary Industries published amendment No. 1 to MDG 39, December 2006, and
- (c) MDG 2:1991 Design and construction of locomotives.

2. Assessment

The following documents must be provided for assessment with the application under clause 107 of the Regulation for registration of plant design:

- (a) a detailed description of the braking system,
- (b) all drawings and other documents as required to clearly identify the braking system, including the braking system compliance plate,
- (c) test certificates on the brake performance as required by MDG 2 or MDG 39 as amended,
- (d) documentation as specified in MDG 2 or Section 4 of MDG 39 as amended.
- (e) a design risk assessment and analysis of the failure modes of the braking systems.
- (f) a requirement by requirement assessment against MDG 2 or MDG 39 as amended by the design verifier which clearly shows how the braking system complies with the specified requirements.
- (g) details of operational instructions for the braking system, and
- (h) details of life cycle (within the meaning of the Coal Mine Health and Safety Regulation 2006) maintenance instruction for the braking system.

OCCUPATIONAL HEALTH AND SAFETY ACT 2000

Notice under Clause 112A of Occupational Health and Safety Regulation 2001

Requirements for Design Registration of Conveyor Belts used in Underground Mines

I, ROBERT REGAN, Chief Inspector under the Coal Mine Health and Safety Act 2002, pursuant to Clause 112A of the Occupational Health and Safety Regulation 2001 (the Regulation), by this notice, specify the requirements set out in the Schedule below, as the requirements that must be met prior to conveyor belts used in underground mines at a coal workplace (referred to in this notice as conveyor belts) being registered under Subdivision 1 of Division 3 of Part 5.2 (as modified by Schedule 4A) of the Regulation.

Dated this 24th day of January 2007.

ROBERT REGAN, Chief Inspector, NSW Department of Primary Industries (by delegation)

SCHEDULE

1.0 Design Requirements

All conveyor belting used in underground coal mines must meet the requirements of AS 4606:2000, 'Fire resistant and antistatic requirements for conveyor belting used in underground coal mines'.

2.0 Testing Requirements

All testing must be carried out by:

- (a) A laboratory or testing authority in Australia that is unrelated to the belting manufacturer/supplier and is accredited for the test by the National Association of Testing Authorities Australia (NATA), or
- (b) A laboratory or testing authority acceptable to the Chief Inspector.

3.0 Performance

The following tests must be carried out at intervals not exceeding five (5) years or whenever there is a change in the supply of the raw products or a change in the manufacturing process:

- (a) Combustion propagation characteristics (Gallery test), refer clause 7.1 of AS 4606:2000.
- (b) Ignition and maximum surface temperature of belting subject to friction (Drum friction test), refer clause 7.2 of AS 4606:2000.
- (c) Ignition and flame propagation characteristics (Finger burn test), refer clause 7.3 of AS 4606:2000.
- (d) Oxygen index, refer clause 7.4 of AS 4606:2000.
- (e) Resistivity, refer clause 7.5 of AS 4606:2000.

4.0 Assessment

The following documents (or documents containing the following information) must be provided for assessment with the application under clause 107 of the Regulation for registration of plant design:

- (a) identification of the conveyor belting including a reference to the conveyor belting formulation,
- (b) identification of the major constituents of the conveyor belting,

- (c) performance and testing certificates for each test stipulated in item 3.0 above,
- (d) certification that the belting complies with AS 4606:2000, and
- (e) evidence the conveyor belting is being manufactured in a recognised quality system.

OCCUPATIONAL HEALTH AND SAFETY ACT 2000

Notice under Clause 112A of Occupational Health and Safety Regulation 2001

Requirements for Registration of Diesel Engine System
Design

I, ROBERT REGAN, Chief Inspector under the Coal Mine Health and Safety Act 2002, pursuant to Clause 112A of the Occupational Health and Safety Regulation 2001(the Regulation), by this notice, specify the requirements set out in the Schedule below as the requirements that must be met prior to diesel engine systems used in underground mines at a coal workplace (referred to in this notice as diesel engine systems) being registered under Subdivision 1 of Division 3 of Part 5.2 (as modified by Schedule 4A) of the Regulation.

Dated this 29th day of January 2007.

ROBERT REGAN, Chief Inspector, NSW Department of Primary Industries (by delegation)

SCHEDULE

1. Design etc requirements

- (1) All explosion protected diesel engine systems must meet the requirements of AS 3584.2:2003 Diesel engine systems for underground coal mines, Part 2: Explosion protected.
- (2) All fire protected diesel engine systems must meet the requirements of AS 3584.1:2005 Diesel engine systems for underground coal mines, Part 1: Fire protected - Heavy Duty.
- (3) All diesel engine systems must also meet the following requirements:
 - (a) compliance with the gaseous and particulate emission requirements of clause 5.2 ('Type' Testing of New Diesel Engines) of MDG29 DR070124 Guideline for the management of diesel engine pollutants in underground environments – DRAFT January 2007.
 - (b) compliance with the Department of Primary Industries published document Diesel Engine Systems for Use in Underground Coal Mines

 Additional Requirements, December 2006.
 - (c) for all non-flameproof (fire protected) diesel engine systems, a fire risk assessment must be carried out and a fire protection system must be installed in accordance with the requirements of AS 5062:2006 Fire protection of mobile and transportable equipment.

2. Testing

All testing and certification required under clause 1 must be carried out by:

- (a) a laboratory or testing authority in Australia that is unrelated to the designer, manufacturer or supplier and is accredited for the test by the National Association of Testing Authorities Australia (NATA), or
- (b) a laboratory acceptable to the Chief Inspector.

3. Other matters for assessment

The following documents must be provided for assessment with the application under Clause 107 of the Regulation for registration of plant design:

- (a) all drawings and documents to clearly identify the diesel engine system,
- (b) all drawings and documents as specified in AS3584.1:2005 and AS 3584.2:2003 SECTION 5,
- (c) certificates for all tests as specified in AS 3584.2:2003 and AS3584.1:2005,
- (d) for explosion protected diesel engine systems, certificate(s) of conformity for all explosion protected electrical equipment,
- (e) the designated safety integrity level or safety category and the design risk assessment and analysis on the control system for the diesel engine system,
- (f) for all non-flameproof (fire protected) diesel engine systems, the designated safety integrity level or safety category and the design risk assessment and analysis on the control system to prevent the diesel engine entering locations that are not designated safe areas.
- (g) maintenance information as required to maintain the diesel engine over its life cycle (within the meaning of the Coal Mine Health and Safety Regulation 2006).
- (h) an assessment by the design verifier which clearly shows how the diesel engine system complies with each of the specified requirements,
- (i) risk assessments for any non-conformances to show an equivalent level of safety being provided,
- (j) all other documents as required by clauses 96 and 105 of the Regulation, and
- (k) any other documents specified on the application form.

MINERAL RESOURCES

NOTICE is given that the following applications have been received:

EXPLORATION LICENCE APPLICATIONS

(07-86)

No. 2984, ARASTRA EXPLORATION PTY LTD (ACN 085 025 798), area of 67 units, for Group 1, dated 23 January 2007. (Broken Hill Mining Division).

(07-100)

No. 2998, ST JUDE EXPLORATION PTY LTD (ACN 079 398 780), area of 90 units, for Group 1, dated 30 January 2007. (Orange Mining Division).

(07-101)

No. 2999, PLASMINEX PTY LTD (ACN 119 846 927), area of 6 units, for Group 1, Group 2 and Group 5, dated 29 January 2007. (Singleton Mining Division).

IAN MACDONALD, M.L.C., Minister for Mineral Resources

NOTICE is given that the following applications have been granted:

EXPLORATION LICENCE APPLICATIONS

(06-231)

No. 2749, now Exploration Licence No. 6675, WESTERN PLAINS GOLD LTD (ACN 109 426 502), County of Narromine, Map Sheet (8532), area of 11 units, for Group 1, dated 11 December 2006, for a term until 10 December 2008.

(06-4065)

No. 2769, now Exploration Licence No. 6698, SOUTHERN GOLD LIMITED (ACN 107 424 519), County of Ashburnham, Map Sheet (8531), area of 99 units, for Group 1, dated 10 January 2007, for a term until 9 January 2009.

(06-4080)

No. 2785, now Exploration Licence No. 6670, ICON RESOURCES LTD (ACN 115 009 106), County of Gipps, Map Sheet (8330), area of 24 units, for Group 1, dated 28 November 2006, for a term until 27 November 2008.

(06-4083)

No. 2788, now Exploration Licence No. 6678, PANGAEA MINERALS PTY LIMITED (ACN 120 631 316), Counties of Barrona and Landsborough, Map Sheet (7837), area of 99 units, for Group 1, dated 14 December 2006, for a term until 13 December 2008.

(06-4098)

No. 2805, now Exploration Licence No. 6680, ICON RESOURCES LTD (ACN 115 009 106), County of Darling, Map Sheet (9036, 9037), area of 95 units, for Group 1, dated 14 December 2006, for a term until 13 December 2008.

(06-4111)

No. 2817, now Exploration Licence No. 6700, ALKANE EXPLORATION LTD (ACN 000 689 216), Counties of Bligh and Lincoln, Map Sheet (8633, 8732, 8733), area of 33 units, for Group 1, dated 10 January 2007, for a term until 9 January 2009.

(06-4163)

No. 2866, now Exploration Licence No. 6702, NORVALE PTY LTD (ACN 009 333 742), PATHFINDER EXPLORATION PTY LTD (ACN 009 214 859) and SUPERSORB ENVIRONMENTAL NL (ACN 060 352 990), County of Raleigh, Map Sheet (9436, 9536), area of 41 units, for Group 1, dated 16 January 2007, for a term until 15 January 2009. As a result of the grant of this title, Exploration Licence No. 6237 has ceased to have effect.

(06-4171)

No. 2874, now Exploration Licence No. 6695, GOLDEN CROSS OPERATIONS PTY LTD (ACN 050 212 827), County of Blaxland, Map Sheet (8032), area of 59 units, for Group 1, dated 8 January 2007, for a term until 7 January 2009.

(06-4175)

No. 2879, now Exploration Licence No. 6701, MALACHITE RESOURCES NL (ACN 075 613 268), Counties of Buller and Drake, Map Sheet (9340, 9440), area of 84 units, for Group 1, dated 11 January 2007, for a term until 10 January 2009.

(06-4188)

No. 2892, now Exploration Licence No. 6703, ILUKA RESOURCES LIMITED (ACN 008 675 018), County of Wentworth, Map Sheet (7329, 7330, 7430), area of 216 units, for Group 1, dated 17 January 2007, for a term until 16 January 2009.

IAN MACDONALD, M.L.C., Minister for Mineral Resources

NOTICE is given that the following application has been refused:

EXPLORATION LICENCE APPLICATION

(04-589)

No. 2404, TOWNSHEND MINING PTY LTD (ACN 009 188 247), County of Argyle, Map Sheet (8828). Refusal took effect on 12 January 2007.

IAN MACDONALD, M.L.C., Minister for Mineral Resources

NOTICE is given that the following application has been withdrawn:

EXPLORATION LICENCE APPLICATION

(06-7084)

No. 2952, RIMFIRE AUSTRALIA PTY LTD (ACN 121 382 554), County of Phillip and County of Wellington, Map Sheet (8832, 8833). Withdrawal took effect on 30 January 2007.

IAN MACDONALD, M.L.C., Minister for Mineral Resources

RENEWAL OF CERTAIN AUTHORITIES

NOTICE is given that the following authorities have been renewed:

(T02-0047)

Exploration Licence No. 6003, BIG ISLAND MINING LIMITED (ACN 112 787 470), County of St Vincent, Map Sheet (8826, 8827), area of 29 units, for a further term until 2 October 2008. Renewal effective on and from 18 January 2007.

(05-3281)

Exploration Licence No. 6421, BEMAX RESOURCES LIMITED (ACN 009 247 858), Counties of Wentworth and Windeyer, Map Sheet (7330, 7331), area of 84 units, for a further term until 19 November 2008. Renewal effective on and from 18 January 2007.

IAN MACDONALD, M.L.C., Minister for Mineral Resources

COAL MINE HEALTH AND SAFETY ACT 2002

Notice under clause 74 of Coal Mine Health and Safety Regulation 2006

Diesel engine exhaust

- I, ROBERT REGAN, Chief Inspector, pursuant to clause 74 of the *Coal Mine Health and Safety Regulation 2006* (the Regulation), by this notice, specify
 - (a) the limits set out in the Schedule below as the limits referred to in clause 74(a) of the Regulation (limits on content of diesel engine exhaust used in underground parts of mine), and
 - (b) the the manner and frequency set out in that Schedule as the manner and frequency referred to in clause 74(b) (manner and frequency in which exhaust from each such diesel engine is to be sampled and analysed by a licensed person).

Dated this 29th day of January 2007.

ROBERT REGAN

Chief Inspector NSW Department of Primary Industries

Schedule

1.0 Specified Limits

1.1 Mine Atmosphere Limits

The maximum permissible diluted contents of the exhaust from a diesel engine, when measured in the mine atmosphere in accordance with 2.0 below, must not exceed those limits stipulated in *Table 1*.

Contaminant ⁽¹⁾	Time weighted average (TWA)		Short term exposure limit (STEL)	
	ppm	(%)	ppm	(%)
Carbon Monoxide (CO)	30	(0.003)	Se	e note
Nitric Oxide (NO)	25	(0.0025)	-	-
Nitrogen Dioxide (NO ₂)	3	(0.0003)	5	(0.0005)

Table 1 – Mine atmosphere exposure limits for diesel engine exhaust

Note: Refer to the hazardous substance information (HSIS) website (www.ascc.gov.au/ or www.nohsc.gov.au/applications/hsis) for guidance material in regards to short term carbon monoxide exposure.

1.2 Raw Exhaust Limits

The maximum permissible contents of the raw exhaust of an in-service diesel engine, when measured in accordance with clause 2.0 below, must not exceed:

- a) those limits stipulated in *Table 2* below, and
- b) 30% higher than the particular diesel engine baseline emissions for both CO and NO_x where the baseline emissions for both CO and NO_x is less than 500ppm, or
- c) 15% higher than the particular diesel engine baseline emissions for both CO and NO_x where the baseline emissions for both CO or NO_X is greater than 500ppm

Note: Points (b) and (c) above only apply to 'as new' diesel engines which are required to carry out a baseline test for item registration.

Contaminant	ppm	(%)
Carbon monoxide (CO)	1,100	(0.110)
Oxides of nitrogen (NO _x)	750	(0.075)
Nitrogen dioxide (NO ₂)	100	(0.01)

Table 2 – Diesel engine raw exhaust limit

Raw exhaust means diesel exhaust emissions (or fumes) that have not been affected by an exhaust conditioning system or catalytic converter and have not been diluted as part of a pollution control system.

2.0 Manner and Frequency of Exhaust Sampling

The manner and frequency of diesel engine exhaust emission sampling must be in accordance with MDG29 DR070124, 'Guideline for the management of diesel engine pollutants in underground environments – DRAFT January 2007'.

Any requirement to measure diesel particulate does not apply until the 1July 2007.

A diesel exhaust testing laboratory is not required to hold a license until the 1st July 2007, provided the laboratory has National Association of Testing Authorities Australia (NATA) accreditation for diesel exhaust analysis and was carrying out such analysis prior to the date of this notice.

The following clauses of MDG29 DR070124 are to be considered to be part of this notice:

- a) SECTION 1 'PURPOSE AND SCOPE'
 - (i) Clause 1.7, 'DEFINITIONS'
 - Clause 1.7.1, 'As new'
 - Clause 1.7.2, 'Competent person'
 - Clause 1.7.4, 'Diesel particulate'
 - Clause 1.7.5, 'Department'
 - Clause, 1.7.7, 'Diesel test station (DTS)'

- Clause 1.7.11, 'Heavy duty torque converter'
- Clause 1.7.12, 'Licensed laboratory'
- Clause 1.7.13, '*Load*'
- Clause 1.7.15, 'Raw exhaust'
- Clause 1.7.16, 'Shall'
 - 'Shall' means 'mandatory' for the purpose of this notice
- Clause 1.7.20, 'Undiluted exhaust'
- b) SECTION 5 'MONITORING OF DIESEL ENGINE POLLUTANTS'
 - (i) Clause 5.1, 'GENERAL'
 - (ii) Clause 5.3 ' BASELINE TESTING FOR EACH 'AS NEW' DIESEL ENGINE SYSTEM'

'As new' means an engine which is brand new or an engine which has been reconditioned

- (iii) Clause 5.4 'IN-SERVICE DIESEL ENGINE TESTING OF POLLUTANTS'
- (iv) Clause 5.5 'WORKPLACE ATMOSPHERIC MONITORING OF DIESEL ENGINE POLLUTANTS'
- c) SECTION 6 'TEST PROCEDURES'
 - (i) Clause 6.1, 'GENERAL'
 - (ii) Clause 6.2, 'PROCEDURES FOR GASEOUS EMISSIONS'

 Gas type detector tubes may be used for mine site exhaust gas analysis until the 1st July 2007.
 - (iii) Clause 6.3.2, 'Procedures for monitoring diesel particulate emissions'
- d) SECTION 7 'EXTERNAL AUDITS AND REPORTS'

This section applies after the 1st July 2007.

e) SECTION 8 – TESTING EQUIPMENT AND STANDARDS

OCCUPATIONAL HEALTH AND SAFETY ACT 2000

Notice under clause 112A of Occupational Health and Safety Regulation 2001

Requirements for design registration for gas detection and monitoring plant and items

I, ROBERT REGAN, Chief Inspector under the *Coal Mine Health and Safety Act 2002 (the Act)*, pursuant to clause 112A of the *Occupational Health and Safety Regulation 2001 (the Regulation)*, by this notice, specify the requirements set out in the Schedule below as the requirements that must be met prior to portable or hand held plant or items used to determine the presence of gases for the purposes of the Act and used in underground mines at a coal workplace being registered under Subdivision 1 of Division 3 of Part 5.2 (as modified by Schedule 4A) of the Regulation.

In this notice, "items used to determine the presence of gases" include both gas detection and monitoring equipment of fixed installations within a mine and installations on mobile or transportable plant.

Dated this 29th day of January 2007.

ROBERT REGAN

Chief Inspector NSW Department of Primary Industries (by delegation)

Schedule

1.0 Design and Performance Requirements

The following tests must be carried out at intervals not exceeding five (5) years or whenever there is a change in the design or a change in the location or method of manufacture.

Note: Electrically powered gas detection and monitoring plant and items that are required for use in the hazardous zone must also be of a gazetted type under clause 19(1)(c) of the Coal Mine Health and Safety Regulation 2006.

a) Flammable gas detection and monitoring plant and items

Only flammable gas detection and monitoring plant and items that conform to the following requirements in respect to construction and performance shall be considered suitable for design registration and permitted for use underground at a coal workplace. Flammable gas detection and monitoring plant must:

(i) conform to AS/NZS 61779.1:2000 Electrical apparatus for the detection and measurement of flammable gases Part 1: General requirements and test

methods, excluding clauses 4.4.4.2, 4.4.4.3, 4.4.7, 4.4.21.3, 4.4.24.1, 4.4.24.3 and 4.4.25; and

- (ii) conform to associated performance requirements given in AS/NZS 61779.2:2000 Part 2: Performance requirements for group I apparatus indicating a volume fraction up to 5% methane in air or AS/NZS 61779.3:2000 Part 3: Performance requirements for group I apparatus indicating a volume fraction up to 100% methane in air; and
- (iii) conform to the requirements of the following test criteria:
 - Long Term Stability (Fixed and transportable apparatus)

The test must be carried out over a period of four weeks. Each week of the test period, the apparatus shall be operated in clean air continuously for a period of eight hours per day. On the last day of each test week, the apparatus shall be exposed to a standard test gas (as defined in AS/NZS 617791.1:2000 clause 4.3.3) for 6 hours. A recovery period in clean air of approximately 30 minutes is permitted prior to the apparatus being exposed to at least four volume ratios evenly distributed over the measuring range. During this test, apparatus zero setting may be adjusted but span readjustments are not permitted. The following minimum acceptable performance requirements must be achieved:

For apparatus indicating 0-5% methane, indications shall not exceed a volume fraction of:

- a) $\pm 0.1\%$ methane for a test gas concentration less than or equal to 1% methane, or
- b) $\pm 10\%$ of test gas concentration or $\pm 5\%$ of the full scale measuring range whichever is the least for a test gas concentration greater than 1% methane

For apparatus indicating 0-100% methane, indications shall not exceed a volume fraction of:

- a) $\pm 0.3\%$ methane for a test gas concentration less than or equal to 3% methane, or
- b) $\pm 10\%$ of test gas concentration or $\pm 5\%$ of the full scale measuring range whichever is the least for a test gas concentration greater than 3% methane
- o Long Term Stability (Portable apparatus)

The apparatus shall be operated in clean air continuously for a period of eight hours per day for a total of four working days. The apparatus shall be switched off between test operations. On the fifth working day the apparatus shall be exposed to a standard test gas (as defined in AS/NZS 617791.1:2000 clause 4.3.3) for a 6 hour period. After recovery period in clean air of 30 minutes is permitted prior to the apparatus being exposed to at least four volume fractions evenly distributed over the measuring range. During this test, apparatus zero setting may be adjusted but span readjustments are not permitted. The following minimum acceptable performance requirements must be achieved:

For apparatus indicating 0-5% methane, indications shall not exceed a volume fraction of:

- a) $\pm 0.1\%$ methane for a test gas concentration less than or equal to 1% methane, or
- b) $\pm 10\%$ of test gas concentration or $\pm 5\%$ of the full scale measuring range whichever is the least for a test gas concentration greater than 1% methane

For apparatus indicating 0-100% methane, indications shall not exceed a volume fraction of:

- a) $\pm 0.3\%$ methane for a test gas concentration less than or equal to 3% methane, or
- b) $\pm 10\%$ of test gas concentration or $\pm 5\%$ of the full scale measuring range whichever is the least for a test gas concentration greater than 3% methane

o Temperature

The gas detection apparatus shall be calibrated with all parts of the apparatus at normal ambient temperature.

Temperature stability testing shall be performed at temperatures at 0°C ($\pm 2^{\circ}\text{C}$) and 40°C ($\pm 2^{\circ}\text{C}$). The apparatus shall be subjected to the test temperature for a period of three hours. When the apparatus has reached the test temperature specified, the sensor shall be exposed sequentially to air and a standard test gas (as defined in AS/NZS 617791.1:2000 clause 4.3.3) conditioned to the test temperature of the apparatus test chamber. The dew point of the air or standard test gas shall be below the lowest temperature of the test chamber and kept constant during testing. The following minimum acceptable performance requirements must be achieved:

For apparatus indicating 0-5% methane, indications shall not exceed a volume fraction of:

- a) $\pm 0.1\%$ methane for a test gas concentration less than or equal to 1% methane, or
- b) $\pm 10\%$ of test gas concentration or $\pm 5\%$ of the full scale measuring range whichever is the least for a test gas concentration greater than 1% methane

For apparatus indicating 0-100% methane, indications shall not exceed a volume fraction of:

- a) $\pm 0.3\%$ methane for a test gas concentration less than or equal to 3% methane, or
- b) $\pm 10\%$ of test gas concentration or $\pm 5\%$ of the full scale measuring range whichever is the least for a test gas concentration greater than 3% methane

Poisons

The apparatus shall be exposed to a volume fraction of 2% methane in air mixture containing a volume fraction of 50ppm hydrogen sulphide for 20 minutes for continuous duty apparatus or 100 tests for spot reading apparatus. The following minimum acceptable performance requirements must be achieved:

For apparatus indicating 0-5% methane, indications shall not exceed a volume fraction $\pm 0.2\%$ methane.

For apparatus indicating 0-100% methane, indications shall not exceed a volume fraction $\pm 0.3\%$ methane.

Effect of Other Gases

The apparatus shall be tested separately with the following gas mixtures:

0 1 '1	1 0 0 . 1 1
Carbon monoxide	a volume fraction of standard test gas +
	a volume fraction 0.1% CO in air
Carbon Dioxide	a volume fraction of standard test gas +
	a volume fraction 5% CO ₂ in air
Low Oxygen	a volume fraction of standard test gas +
	a volume 13% O ₂ in Nitrogen
Ethane	a volume fraction of standard test gas +
	a volume fraction 0.1%C ₂ H ₆ in air
Nitric oxide	a volume fraction of standard test gas +
	a volume fraction 25ppm NO in air
Nitrogen dioxide	a volume fraction of standard test gas +
	a volume fraction 10ppm NO ₂ in air

The standard test gas is as defined in AS/NZS 617791.1:2000 clause 4.3.3.

The following minimum acceptable performance requirements must be achieved:

For apparatus indicating 0-5% methane, indications shall not exceed a volume fraction of:

- a) $\pm 0.1\%$ methane for a test gas concentration less than or equal to 1% methane, or
- b) $\pm 10\%$ of test gas concentration or $\pm 5\%$ of the full scale measuring range whichever is the least for a test gas concentration greater than 1% methane

For apparatus indicating 0-100% methane, indications shall not exceed a volume fraction of:

- a) $\pm 0.3\%$ methane for a test gas concentration less than or equal to 3% methane, or
- b) $\pm 10\%$ of test gas concentration or $\pm 5\%$ of the full scale measuring range whichever is the least for a test gas concentration greater than 3% methane

b) Oxygen detection and monitoring plant and items

Only oxygen detection and monitoring plant and items that conform to the following requirements in respect to construction and performance shall be considered suitable for design registration and permitted for use underground at a coal workplace. Oxygen detection and monitoring plant must:

- (i) Conform to AS/NZS 4641(Int):2005 Electrical apparatus for detection of oxygen and other gases and vapours at toxic levels, excluding clauses 3.23(b); and
- (ii) Conform to the following pressure recovery test criteria:

The sensor or apparatus shall be tested in a chamber that permits the control of the pressure of clean air. Recovery tests are to be performed from pressures of 80 kPa and 120 kPa. Conditioning of sensor or apparatus at the test pressure is to occur for five minutes prior to a step change to atmospheric pressure and performance observation occurring. The indication shall return to 20.9%±0.3 within 60 seconds of pressure release.

c) Toxic gas detection and monitoring plant and items

Only toxic gas detection and monitoring plant and items that conform to the following requirements in respect to construction and performance shall be considered suitable for design registration and permitted for use underground at a coal workplace. Toxic gas detection and monitoring plant must conform to AS/NZS 4641(Int):2005 in respect to construction and performance.

2.0 Testing Requirements

All testing must be carried out by:

- a) a laboratory in Australia that is accredited by the National Association of Testing Authorities Australia (NATA), or
- b) an equivalent organisation acceptable to the Chief Inspector.

3.0 Registration Assessment

The following documents (or documents containing the following information) must be provided for assessment with the application under clause 107 of the Regulation for registration of plant design:

- a) testing certificate(s), accredited by NATA or by an otherwise acceptable equivalent, for each test design and performance criteria stipulated in 1.0 above,
- b) all supporting documentation specified in test certificate(s) that was used for product identification and performance evaluation,
- c) apparatus operating instructions,
- d) apparatus life cycle (within the meaning of the *Coal Mine Health and Safety Regulation 2006*) maintenance instructions.

- e) Where the plant is of a type as gazetted under clause 19(1)(c) of the *Coal Mine Health* and Safety Regulation 2006:
 - (i) A copy of the Certificate of Conformity, or Approval,
 - (ii) A copy of the test report(s) referenced in the Certificate of Conformity or approval, and
 - (iii) A copy of all the drawings referenced in the test report(s).

OCCUPATIONAL HEALTH AND SAFETY ACT 2000

Notice under clause 112A of Occupational Health and Safety Regulation 2001

Requirements for design registration of canopies on continuous miners

I, ROBERT REGAN, Chief Inspector under the *Coal Mine Health and Safety Act 2002*,, pursuant to clause 112A of the *Occupational Health and Safety Regulation 2001* (the Regulation), by this notice, specify the requirements set out in the Schedule below as the requirements that must be met prior to canopies on continuous miners used in underground mines at a coal workplace (referred to in this notice as canopies) being registered under Subdivision 1 of Division 3 of Part 5.2 (as modified by Schedule 4A) of the Regulation.

Dated this 29th day of January 2007.

ROBERT REGAN

Chief Inspector NSW Department of Primary Industries (by delegation)

Schedule

1.0 DESIGN REQUIREMENTS

Canopies must be designed by a qualified practicing structural or mechanical engineer who is registered on the National Professional Engineers Register (administered by Engineers Australia) or a qualified practicing engineer acceptable to the chief inspector and must be designed in accordance with the relevant Australian Standards, good engineering practice and the following requirements.

1.1 Definitions

For the purpose of these requirements, the following definitions apply:

Canopy roof means the platework and any associated bracing commonly utilised to

provide protection above the driver's enclosure

Lateral edge means the edge of the canopy roof usually located at 90 degrees to the

centreline running from the head to the tail of the continuous miner.

longitudinal edge means the edge of the canopy roof usually located parallel to the

centreline defined above

Support includes the support legs and any associated steel work, other than the

canopy roof, which interconnects the support legs.

Support leg means the vertical or near vertical member connecting the continuous miner

chassis or driver's enclosure to the canopy roof

1.2 Conceptual Aspects

In the event of the canopy being subjected to a fall of roof which exceeds the elastic limit of the canopy design then yielding should be progressive and limited to the extent that the driver can safely remain within the operator compartment i.e. 1000mm minimum headroom space remains between the seat and canopy roof.

Note: Consideration should be given to suspending the driver's seat from the underside of the canopy roof.

It is acknowledged that there are practical limitations in the design of canopies. However, each canopy design together with the operator compartment should endeavour to provide an enclosure which will prevent driver injury in the event of a fall from the roof.

The canopy design should consider access into the operator compartment and the driver's visibility in all directions particularly to the driver's front and rear and as far as reasonably practical to the sides.

1.3 Canopy Design Material and Loading Criteria

1.3.1 Materials

All main load bearing components used in the construction of protective canopies must be in accordance with Standards Australia AS 4100:1998 'Steel structures' as amended or AS 3990:1993 'Mechanical equipment – Steelwork'.

1.3.2 Welding

All welding carried out during the construction of protective canopies must be in accordance with AS 1554.21:2004, 'Structural steel welding – Welding of steel structure' and shall comply with Category SP welds.

All welded joints must be non-destructively examined in accordance with the above welding code.

There must be a minimum of four supports for the canopy roof.

It is preferred that the canopy roof be attached to the support legs by either bolted or welded-connections.

However, where pinned connections are used, maximum clearances must not exceed H7 and C9 to AS 1654.1:1995, 'ISO system of limits and fits'.

The base of the canopy support legs must be securely bolted or welded to the main frame of the continuous miner or driver enclosure.

The canopy roof must be constructed by utilising a substantial one piece solid plate devoid of uneven structural protrusions above the roof line (including cable support structures etc).

The design of the canopy roof and seat should be such that when the driver leans slightly to the right, as is customary by many drivers, the driver's head remains underneath the canopy roof.

2.0 TESTING CRITERIA

Continuous miner canopy load testing shall be undertaken in the presence of an independent competent person.

2.1 Vertical Load Test

The protective canopy is required to have a minimum structural capacity to support elastically a static uniform load of 8.2 tonnes or a force equivalent to a static load of 105 kilopascals distributed uniformly over the greatest plan view area of the canopy roof, whichever is the lesser.

An acceptable method of test provides for the test load to be distributed within the middle ninth of the roof's plan view area.

2.2 Horizontal Load Test

The protective canopy is required to have a minimum structural capacity to support elastically a static uniform load of two (2) tonnes applied horizontally to the edge of the canopy roof.

An acceptable method of test provides for the test load to be distributed along the middle third of the longitudinal and lateral edge of the roof separately.

The horizontal loading must be applied in both the longitudinal and lateral directions separately and the results must be satisfactory in both directions.

2.3 Permanent Set

For all the load tests as per 2.1 and 2.2 above, the permanent set shall be less than 10% of the maximum deflection measured with the load applied.

A dial indicator is suitable for measurement of the maximum deflection and the permanent set caused by the application of the test load.

3.0 TEST DATA SHEET

CONTINUOUS MINER PROTECTIVE CANOPIES

		Date
Organisation		
Organisation Address		
Test carried out at		
Canopy for continuous	s miner type:	
Model number		
Drawing Number(s)		
Manufacturer's stated	strength (based on U.T.S.)	
	in vertical direction	
	in lateral horizontal direction	
	in longitudinal horizontal dire	ction

Notes

1. A canopy will only be registered if it can elastically resist a minimum test load of 8.2 tonnes applied vertically and a minimum test load of 2.0 tonnes applied horizontally in both longitudinal and transverse directions independently.

2. Larger test loads should be considered by applicant where considered appropriate for conditions where canopy is to be used. The registration document will record the maximum load for which tests are successful.

3.1 Test Method

With canopy fully extended unless otherwise stated the following tests must be conducted:-

- 1. Apply vertical test load to middle ninth plan view area i.e. to one third span of width and length.
 - a) For fixed type canopy apply preload of between 300-500 Kg to remove slack from joints, set dial indicator to zero then apply test load. Record deflection "A" under the test load and the residual deflection "B" on removal of the test load.
 - "B" divided by "A" must be less than 10% for the canopy to be satisfactory.
 - Note: It may be necessary to repeat this test or other tests in order to further eliminate any initial movement in pinned or bolted connections.
 - b) For canopies initially supported by hydraulic cylinders measure pressure and load at hydraulic cylinders when full test load is applied then increase test load till cylinders yield, record yield pressure and load. Ensure that pressure relief system reseats when load is reduced i.e. reload a second time.
 - Note: If the yield testing of the hydraulics requires a load which is beyond the elastic limit of the canopy then separate bench testing of the hydraulics will be permitted.
 - With canopy lowered to its minimum height and oil removed from the support cylinders i.e. canopy resting on its mechanical stops apply test load and record deflections as for fixed canopy previously mentioned.
- 2. Re-extend canopy to maximum height and apply horizontal test load along the middle one third of the canopy edge directing the load away from the centreline of the machine.
 - Preload and deflection measurements are as in l(a) above.
- 3. Repeat test 2 but with the load applied towards the centreline of the machine. This test is only necessary if there is a significant difference in the strength of the canopy supports between the 2 directions.
- 4. Apply horizontal test load along the middle one third of the canopy edge directing the load from the rear to the front of the machine.
 - Preload and deflection are as in l(a) above. For canopies fitted with rear hydraulic cylinders the cylinder should not be the item that stops any upward movement that may occur i.e. a mechanical stop should prevent over extension of the canopy.
- 5. Repeat test 4 but with the load applied directed from the front to the back of the machine. This test is only necessary if there is a significant difference in the strength of the canopy supports between the 2 directions.

Note: Test l(b) above is only applicable for canopies with hydraulic height adjustment where the support cylinders are required to elastically support the test load without pressure relief occurring. Canopies having different philosophy of hydraulic system design will require an alternative test procedure. This procedure will be determined by the Senior Inspector of Mechanical Engineering Department of Primary Industries, Mine Safety upon request.

3.2 Test Results		<u>Test</u>	Remarks
1. Vertical test			
1	test load (KN)		
	initial deflection "A" (mm)		
	residual deflection "B" (mm)	I	
	<u>B</u> x 100 (%)		1
	A		1
Additional Vertical to	est-hydraulic supported canopies		
- test load (k	(N)		
pressure in	cylinders (kPa)		
effective an	rea of canopy cylinders mm ²		1
calculated	load on canopy cylinders (kN)		
yield press	ure on canopy cylinders (kPa)	I	
calculated yield load	d on canopy cylinders (kN)	1	
does relief	system reseat		
2. Horizontal test away	from machine centreline		
	test load - (KN)		
	initial deflection "A" (mm)		
	residual deflection "B" (mm)	1	
	<u>B</u> x 100 (%)		
	A		
3. Horizontal test towar	ds machine centreline		
	test load - (KN)		1
	initial deflection "A" m.m.		
	residual deflection "B" m.m.	1	
	<u>B</u> x 100 (%)		
	A		
4. Horizontal test towar	ds front of machine		
	test load - (KN)		
	initial deflection "A" m.m.	l	
	residual deflection "B" m.m.		}
	<u>B</u> x 100 (%)		
	A		

5.	Horizontal test towards rear of machine		
	test load - (KN)		
	initial deflection "A" m.m.		
	residual deflection "B" m.m.		
	<u>B</u> x 100 (%)		
	A		1
6.	Distance from underside of canopy in the vicinity of a man's horizontal section of the drivers seat with the canopy in its lowest property of the drivers are the canopy in its lowest property.		
	Comments		
7.	Welding specifications as per Design Guidelines.		
	Comments		
8.	Spatial and other relevant requirements as per Design Guidelines.		
	Comments		

Note: Pass or fail must be nominated in remarks column for each test.

4.0 CERTIFICATION

The design and testing must be certified to comply with these requirements by a qualified structural or mechanical engineer who is registered on the National Professional Engineers Register (administered by Engineers Australia).

5.0 Assessment

The following documents must be provided for assessment with the application under clause 107 of the Regulation for registration of plant design:

- a) detailed manufacturing drawings and technical specifications signed by a qualified engineer,
- b) performance and testing certificate, and
- c) a certification document stating that the design complies with these requirements by a qualified engineer.

OCCUPATIONAL HEALTH AND SAFETY ACT 2000

Notice under clause 112A of Occupational Health and Safety Regulation 2001

Requirements for design registration of powered winding systems

I, ROBERT REGAN, Chief Inspector under the Coal Mine Health and Safety Act 2002, , pursuant to clause 112A of the *Occupational Health and Safety Regulation 2001* (the Regulation), by this notice, specify the requirements set out in the Schedule below as the requirements that must be met prior to powered winding systems (of a type listed in the Table to clause 107 as modified by Schedule 4A of the Regulation) used in underground mines at a coal workplace (referred to in this notice as powered winding systems) being registered under Subdivision 1 of Division 3 of Part 5.2 (as modified by that Schedule) of the Regulation.

Dated this 29th day of January 2007.

ROBERT REGAN

Chief Inspector NSW Department of Primary Industries (by delegation)

Schedule

1.0 DESIGN REQUIREMENTS

All powered winding systems must be designed, manufactured, installed and commissioned in accordance with:

- a) MDG 33:1998, 'Guideline for design, commissioning & maintenance of drum winders', and
- b) MDG 2005:2003, 'Electrical technical reference for the approval of power winding system' as applicable.

In addition, the following guideline and standards must be used in the design, construction and commissioning, as applicable for relevant components which constitute the powered winding system.

Mine Design Guidelines

MDG 12:1992	Guideline for the construction of friction winders
MDG 26:1999	Guideline for the examination, testing and discard of mine winder ropes
MDG 33:1998	Guideline for design, commissioning & maintenance of drum winders
MDG 2005:2003	Electrical technical reference for the approval of power winding system

Australian Standards

AS	Structural steel welding - Welding of steel structures
1554.1:2004	

AS 3600:2001	Concrete structures
AS 3637.1:2005	Underground mining - Winding suspension equipment - General requirements
AS 3637.2:2005	Underground mining - Winding suspension equipment - Detaching hooks
AS 3637.3:1997	Underground mining - Winding suspension equipment - Rope cappings
AS 3637.4:2002	Underground mining - Winding suspension equipment - Drawbars and connecting links
AS 3637.5:2005	Underground mining - Winding suspension equipment - Rope swivels and swivel hooks
AS 3637.6:2005	Underground mining - Winding suspension equipment - Shackles and chains
AS 3751: 2005	Underground mining - Slope haulage - Couplings, drawbars, and safety chains
AS 3785.1:2006	Underground mining - Shaft equipment - Shaft overwind safety catch system
AS 3785.2:2006	Underground mining - Shaft equipment - Shaft winding arresting systems
AS 3785.3:2005	Underground mining - Shaft equipment - Drum winding gripper systems
AS 3785.4:2002	Underground mining - Shaft equipment - Conveyances for vertical shafts
AS 3785.5:1998	Underground mining - Shaft equipment - Headframes
AS 3785.6:1996	Underground mining - Shaft equipment – Guides and rubbing ropes for conveyances
AS 3785.7:2006	Underground mining - Shaft equipment – Sheaves
AS 3785.8:1994	Underground mining - Shaft equipment - Personnel conveyances in other than vertical shafts
AS 3990:1993	Mechanical equipment - Steelwork
AS 4100:1998	Steel structures
AS 4812:2003	Non-destructive examination and discard criteria for wire ropes in mine winding systems

2.0 CERTIFICATION

A qualified practicing engineer(s) registered on the National Professional Engineers Register (administered by Engineers Australia) or a qualified practicing engineer acceptable to the chief inspector must undertake the following:

- a) Confirm that the design of the powered winding system, as identified by a series of drawings, test certificates and other documents, meets the requirements of MDG 33 and MDG 2005, unless specifically stated.
 - Where a non-conformance to MDG 33 or MDG 2005 is identified the confirmation must state the non-conformance and how, in the qualified engineer's opinion, an equivalent level of safety is provided or the requirement is not relevant to the particular powered winding system.
- b) Identify and state any technical specifications as required for the manufacture, assembly, testing and commissioning of the powered winding systems and its components, to meet the above requirements and standards.
- c) Confirm the design of each safety critical component of the powered winding system identifying the component and stating the design loads, standards and conditions to with the certification is applicable.
- d) Review any alterations to the powered winding system.

Notes:

- 1. For existing winders, copies of previous apparatus approval documents and accompanying drawings may be considered satisfactory.
- 2. If the component is registered by Workcover for the same function, i.e. man lift box then design and item registration documents may be acceptable in lieu of certification and design calculations.

Where the powered winding system is subject to a functional safety approach, a Certified Functional Safety Expert (CFSE) shall undertake a complete review and provide a statement of compliance with AS61508, AS61511 or AS62061 as appropriate.

3.0 Installation

The installation and commissioning of the powered winding system must be carried out under the supervision of a qualified mechanical and electrical engineer.

An opportunity must be provided for witnessing of the commissioning process by engineering representatives of the Senior Inspector of Mechanical Engineering and Senior Inspector of Electrical Engineering of the Department of Primary Industries.

4.0 Assessment

4.1 Mechanical assessment

The following documents (or documents containing the following information) must be provided with the design registration application for mechanical assessment:

- a) A detailed description of the powered winding system including:
 - (i) Purpose and description of use.
 - (ii) Designed, winding loads and speeds for both men and materials.
 - (iii) A functional specification on the controls of the powered winding system including all designed control, their limits and set points.
 - (iv) Identification of each component which constitutes the powered winding system.

- (v) Operational requirements
- (vi) Any other information pertinent to the safe operation of the powered winding system.
- b) Representational drawings of the powered winding system including:
 - (i) General arrangement drawings
 - (ii) Winding plant and conveyance drawings
 - (iii) Drawings or identification of the cable (rope) and associated attachments
 - (iv) All hydraulic and pneumatic control system drawings.
 - (v) Another drawing as required to clearly identify the powered winding system
- c) Appropriate documentation on the design of each safety critical component of the powered winding systems including, but not limited to: the winding plant; the cable (rope) and associated attachments; the winder control system(s); the conveyances, and the supporting structures.

The documentation must include design calculations, drawings and certification as described above.

- d) A requirement by requirement assessment of the winding system against MDG 33 by a qualified mechanical engineer.
- e) A risk assessment to verify the integrity of the winding plant under all operational and maintenance conditions, including the failure of components. (FMEA on the control circuit).

Note: This risk assessment must be in a form which systematically analyses the failure of all components of the winding apparatus, e.g. Failure Modes Effect Analysis (FMEA), Fault Tree Analysis (FTA), Event Tree analysis (ETA), Quantitative Risk Assessment (QRA) etc.

- f) A design operational risk assessment on the use of the winding system in the mine. The risk assessment must include: commissioning, operation, examination and testing, maintenance, winch control, communication, competencies, training and emergency procedures.
- g) Details of the commissioning process.

Note:

- 1. This process will be required to be repeated every 5 years maximum.
- 2. Witnessing by DPI mechanical and electrical engineering officers is required.
- 3. Should include; static load testing of the conveyance and winding apparatus, static and dynamic brake testing, control function verification (limit switches).
- h) Additional documentation may be requested depending on the documentation submitted.

Note: Safety files to be kept and maintained on the powered winding system

4.2 Electrical Assessment

All documents, as specified in MDG 2005:2003 must be provided with the design registration application for electrical assessment.

OCCUPATIONAL HEALTH AND SAFETY ACT 2000

Notice under clause 112A of Occupational Health and Safety Regulation 2001

Requirements for design registration of shot firing apparatus used underground at a coal workplace

I, ROBERT REGAN, Chief Inspector under the *Coal Mine Health and Safety Act 2002*, pursuant to clause 112A of the *Occupational Health and Safety Regulation 2001* (the Regulation), by this notice, specify the requirements set out in the Schedule below as the requirements that must be met prior to shotfiring apparatus used in underground mines at a coal workplace (referred to in this notice as shotfiring apparatus) being registered under Subdivision 1 of Division 3 of Part 5.2 (as modified by Schedule 4A) of the Regulation.

In this notice:

Shotfiring apparatus is a collective term encompassing circuit testers, exploders and

exploder testing devices.

Exploder means a self-contained portable apparatus designed and constructed

for producing an electric current for firing detonators.

Exploder tester means apparatus for testing the output characteristics of an exploder

on a routine basis as a means of assessing its continued

ability to perform its design duty.

Circuit tester means apparatus for testing the continuity and indicating the

condition (resistance) of a detonator circuit.

Dated this 29th day of January 2007.

ROBERT REGAN

Chief Inspector NSW Department of Primary Industries

Schedule

1. Design and performance requirements

(1) The following tests must be carried out at intervals not exceeding five (5) years or whenever there is a change in the design or a change in the location or method of manufacture.

Note: Electrically powered shotfiring apparatus that are required for use in the hazardous zone must also meet the Chief Inspector's requirement for electrical plant.

(2) Only shotfiring apparatus that conforms to the following requirements in respect to construction and performance will be considered suitable for design registration and permitted for use underground at a coal workplace:

a) General shotfiring apparatus requirements

Shotfiring apparatus must be constructed to:

- (i) withstand without damage or impairment to correct operational performance the arduous nature of use below ground; and
- (ii) prevent its dismantling without the use of special tools; and
- (iii) provide an insulation resistance between the shotfiring circuit and the exploder case of greater than 50 M Ω at 1000 V when measured after conditioning for 24 hours in an ambient temperature of maximum 20 degrees C and relative humidity of at least 90%; and
- (iv) exclude external parts of the enclosure made of
 - aluminium or
 - an aluminium alloy containing more than 15% by mass of aluminium, magnesium and titanium, provided that the content of magnesium and titanium does not exceed 6% by mass; and
- (v) if constructed of non-metallic materials, be suitably anti-static or be contained within a leather carrying case having provision to prevent its unauthorized removal; and
- (vi) provide means of carrying that does not involve the use of hand. This may be incorporated on a case provided to contain the shotfiring apparatus; and
- (vii) display any essential operating and safety instructions via inscription on the apparatus.

b) Specific requirements for Exploders

Only exploders that conform to the following requirements in respect to construction and performance (in addition to the general requirements of clause 1(1) above) will be considered suitable for design registration and permitted for use underground at a coal workplace. Exploders must be constructed to:

- (i) limit shot firing capacity to 100 or less shots and be prominently inscribed with the shot limit; and
- (ii) where integrated with a continuity circuit testers, have a circuit tester which conforms with the requirements of clause 1(2)(c) below, in respect to the construction and performance of the circuit tester. The exploder circuits must also be adequately segregated from the circuit tester and prevent electrical leakage and/or interference to the circuit tester circuits; and

- (iii) initiate the firing current only by operation of a key or similar device. It must be possible to remove this key or other initiation device only in the "off" or "safe" position; and
- (iv) provide a mechanism that causes the firing key to return to the off position, when not physically held in the alternate position or contain equivalent safety features; and
- (v) provide output connection terminals that allow a convenient and secure attachment of the shotfiring cable and are arranged so that the exploder can be operated without making contact with the output connections; and
- (vi) allow the firing sequence to be abandoned at any point up to the final firing position without producing an output greater than 50 milliamperes; and
- (vii) ensure that removal of the firing handle / key causes all stored energy within the exploder, excluding supply batteries, to discharge within 12 milliseconds; and
- (viii) ensure capacitor-discharge type exploders prevent electric current being available to the output terminals until the capacitor is adequately charged and when fired provide a 4 milliseconds burst of firing current at 1.25 amperes ± 15%; and
- (ix) ensure rotating armature excited type exploders provide an RMS current that achieves 1.6 amperes and sustain an output current of 1.4 amperes for at least 1 millisecond; and
- (x) after initiation of the firing output, limit the output in the shotfiring circuit so that no firing currents exist for greater than 5 milliseconds and that no energy greater than two thirds of Group I intrinsically safe ignition energy exist after 12 milliseconds; and
- (xi) provide the required firing current with a connected resistance of 2.2n + 4L ohms, where n is the number of shots the unit is rated to fire and L is the number of 100 metre lengths (for test purposes L shall equal 12); and
- (xii) prevent any possible manipulation of the firing controls to produce a firing output less than specified in paragraph (xi); and
- (xiii) once fired, prevent additional firing charge being produced before the firing control is returned to the "off" position; and
- (xiv) ensure no output higher than continuity test levels is available at the firing terminals, when malfunction of less than three components occurs. For the purpose of this paragraph malfunction includes mechanical or electrical maloperation of a switch, an earth fault on any part of the equipment, and an open circuit or short circuit occurring on any component or any part of the electrical circuit; and
- (xv) ensure that any circuit or component contained within the exploder that produces open sparking during normal operation is intrinsically safe or contains equivalent explosion protection safeguards; and

(xvi) provide a test function, or test accessory, that unambiguously verifies a healthy exploder output.

c) Specific requirements for circuit testers

Only circuit testers that conform to the following requirements in respect to construction and performance shall be considered suitable for design registration and permitted for use underground at a coal workplace. Circuit tester must be constructed to:

- (i) be intrinsically safe, as defined in AS/NZS 60079.0:2005 *Electrical apparatus* for explosive gas atmospheres for Group I applications; and
- (ii) be incapable of firing a low tension detonator, that is a maximum short-circuit current output of less than 50 milliamperes; and
- (iii) be reliable in performance, accurate to 1 ohm or within 5% of true resistance and capable of indicating the condition of a detonator circuit and provide a suitable range to indicate an external resistance exceeding 3n ohms, where n is the maximum number of detonators the exploder is designed to fire; and
- (iv) ensure the electrical circuit is adequately insulated from the outer case; and
- (v) where housed within the same enclosure as the exploder ignition circuit, be constructed with adequate segregation to prevent electrical leakage or interference from a charged exploder circuit transferring to the terminals of the circuit tester. Simultaneous operation of the circuit tester and exploder output must be inhibited and fail safe design.

2. Testing requirements

- (1) The following examinations and tests shall be carried out on a sample of the shotfiring apparatus to ensure compliance with the above requirements:
 - (i) Each item of shotfiring apparatus and associated documentation will be examined to ensure compliance with manufacturing drawings and design requirements; and
 - (ii) Each item of shotfiring apparatus will be subjected to drop tests from heights of 1 metre onto a concrete floor. Each test will be carried out five times and as a result of each test the safety of the exploder is not to be impaired physically or electrically; and
 - (iii) Each item of shotfiring apparatus will be subjected to a vertical impact test with energy of 20 joules. As a result of this test the shotfiring apparatus must not sustain mechanical damage likely to affect the safe operation of the equipment; and
 - (iv) Each item of shotfiring apparatus case will be subject to suitable testing to ensure a degree of protection of not less than IP54; and
 - (v) The correct functioning of each item of shotfiring apparatus will be checked to ensure compliance with appropriate requirements of section 1 (a) to (c).

- (2) All testing and assessment must be carried out by:
 - (i) a laboratory in Australia that is accredited by the National Association of Testing Authorities Australia (NATA), or
 - (ii) an equivalent organisation acceptable to the Chief Inspector.

3. Registration assessment

The following documents must be provided for assessment with the application under clause 107 of the Regulation for registration of plant design:

- a) a technical description and specification of the apparatus; and
- b) an explanation of the manner of operation and the intended field of use of the apparatus; and
- c) details of the apparatus routine testing recommended by the manufacturer; and
- d) apparatus operating instructions; and
- e) apparatus life cycle (within the meaning of the *Coal Mine Health and Safety Regulation* 2006) maintenance instructions; and
- f) if the apparatus is designed to be field function tested by a separate device, details of this device; and
- g) a statement of any special or limiting conditions of use specified by the manufacturer; and
- h) testing certificate(s), accredited by NATA or by an otherwise acceptable equivalent, for each test design and performance criteria stipulated in section 1 and 2 above; and
- i) all supporting documentation specified in test certificate(s) that was used for product identification and performance evaluation; and
- *j)* Where the plant is of a type as gazetted under clause 19(1)(c) *Coal Mine Health and Safety Regulation 2006:*
 - a. A copy of the Certificate of Conformity, or Approval,
 - b. A copy of the test report(s) referenced in the Certificate of Conformity or approval, and
 - c. A copy of all the drawings referenced in the test report(s).

Roads and Traffic Authority

ROAD TRANSPORT (GENERAL) ACT 2005

Notice under Clause 20 of the Road Transport (Mass, Loading and Access) Regulation 2005

PARRAMATTA CITY COUNCIL, in pursuance of Division 4 of Part 2 of the Road Transport (Mass, Loading, Access) Regulation 2005, by this Notice, specify the routes and areas on or in which 19metre B-Doubles with up to 55.5 tonne gross mass may be used subject to any requirements or conditions set out in the Schedule.

ROD COOK, Manager, Technical Services, Parramatta City Council (by delegation from the Minister for Roads) 1 January 2007

SCHEDULE

1. Citation

This Notice may be cited as the Parramatta City Council Notice No. 1/2007.

2. Commencement

This Notice takes effect on the date of gazettal.

3. Effect

This Notice remains in force until 30 September 2010, unless it is amended or repealed earlier.

4. Application

This Notice applies to those B-Doubles vehicles which comply with Schedule 1 of the Road Transport (Mass, Loading and Access) Regulation 2005 and Schedule 4 of the Road Transport (Vehicle Registration) Regulation 1998.

5. Routes

Type	Road Name	Starting Point	Finishing Point
19m - 55.5 t.	Hassall Street.	James Ruse Drive.	113 Hassall Street.

ROAD TRANSPORT (GENERAL) ACT 2005

Notice under Clause 20 of the Road Transport (Mass, Loading and Access) Regulation 2005

HAY SHIRE COUNCIL, in pursuance of Division 4 of Part 2 of the Road Transport (Mass, Loading, Access) Regulation 2005, by this Notice, specify the routes and areas on or in which B-Doubles and Road Trains may be used subject to any requirements or conditions set out in the Schedule.

R. BEHL, General Manager, Hay ShireCouncil (by delegation from the Minister for Roads) 22 December 2006

SCHEDULE

1. Citation

This Notice may be cited as Hay Shire Council Road Train Notice No. 01/2006.

2. Commencement

This Notice takes effect on the date of gazettal.

3. Effect

This Notice remains in force until 30 September 2010, unless it is amended or repealed earlier.

4. Application

This Notice applies to those B-Double and Road Train vehicles which comply with Schedule 1 of the Road Transport (Mass, Loading and Access) Regulation 2005 and Schedule 4 of the Road Transport (Vehicle Registration) Regulation 1998.

5. Routes

Road Name	Starting Point	Finishing Point	Conditions
Lindsay Street, Hay.	Macauley Street, Hay.	Northern end at Boundary of Hay Shire Council Works Depot.	Nil.

ROAD TRANSPORT (GENERAL) ACT 2005

Notice under Clause 20 of the Road Transport (Mass, Loading and Access) Regulation 2005

ALBURY CITY COUNCIL, in pursuance of Division 4 of Part 2 of the Road Transport (Mass, Loading, Access) Regulation 2005, by this Notice, specify the routes and areas on or in which 4.6 metre High Vehicles may be used subject to any requirements or conditions set out in the Schedule.

LES TOMICH, General Manager, Albury City Council (by delegation from the Minister for Roads) 22 January 2007

SCHEDULE

1. Citation

This Notice may be cited as the Albury City Council 4.6 metre High Vehicle Route Notice No. 1/2007.

2. Commencement

This Notice takes effect on the date of gazettal.

3. Effect

This Notice remains in force until 1 February 2010, unless it is amended or repealed earlier.

4. Application

This Notice applies to those 4.6 metre High Vehicles which comply with Schedule 1 of the Road Transport (Mass, Loading and Access) Regulation 2005 and Schedule 4 of the Road Transport (Vehicle Registration) Regulation 1998.

5. Routes

Road No.	Road Name	Starting Point	Finishing Point
000.	Townsend Street.	Ebden Street.	Nurigong Street.
000.	Nurigong Street.	Townsend Street.	555 Nurigong Street.

ROADS ACT 1993

Order - Sections 46, 49, 54 and 67

Greater Taree City Council area

Dedication of Land as Public Road and Declaration as a Controlled Access Road of part of the Pacific Highway at Jones Island and Coopernook

I, the Minister for Roads, pursuant to Sections 46, 49, 54 and 67 of the Roads Act, 1993, by this order -

- 1. dedicate as public road the land described in Schedules 1 and 2 under;
- declare to be a main road the said public road described in Schedule 2 and the public road described in Schedule 3 under:
- 3. declare to be a controlled access road the said main road described in Schedules 2 and 3;
- 4. declare that access to the said controlled access road is restricted; and
- 5. specify in Schedule 4 under, the points along the controlled access road at which access may be gained to or from other public roads.

HON ERIC ROOZENDAAL MLC MINISTER FOR ROADS

SCHEDULE 1

ALL those pieces or parcels of land situated in the Greater Taree City Council area, Parishes of Cundle and Harrington and County of Macquarie shown as:

Lot 23 Deposited Plan 1011397;

Lots 45 to 49 inclusive, Deposited Plan 1099651; and

Lots 34 to 39 inclusive, Deposited Plan 1005626.

The above Lots are all shown in RTA Plan 0010 426 AC 4002.

SCHEDULE 2

ALL those pieces or parcels of land situated in the Greater Taree City Council area, Parishes of Cundle and Harrington and County of Macquarie shown as:

Lots 16 to 20 inclusive, Deposited Plan 1011397; and

Lots 24 to 31 inclusive, Deposited Plan 1005626.

The above Lots are all shown in RTA Plan 0010 426 AC 4002.

SCHEDULE 3

ALL those pieces or parcels of public road situated in the Greater Taree City Council area, Parishes of Cundle and Harrington and County of Macquarie shown as:

Lots 21 and 22 Deposited Plan 1011397; and

Lots 32 and 33 Deposited Plan 1005626.

The above Lots are all shown in RTA Plan 0010 426 AC 4002.

SCHEDULE 4

Between the points A and B;

between the points C and D;

between the points E and F;

between the points G and H; and

between the points J and K, all shown in RTA Plan 0010 426 AC 4002.

(RTA Papers FPP 99M3964, RO 10/426.1590)

ROADS ACT 1993

Order - Sections 46, 49, 54 and 67

Tenterfield Shire Council area

Dedication of Land as Public Road and Declaration as a Controlled Access Road of part of the New England Highway at Deepwater

I, the Minister for Roads, pursuant to Sections 46, 49, 54 and 67 of the Roads Act, 1993, by this order -

- 1. dedicate as public road the land described in Schedule 1 under;
- declare to be a main road the said public road described in Schedule 1 and the public road described in Schedule 2 under;
- 3. declare to be a controlled access road the said main road described in Schedules 1 and 2; and
- 4. declare that access to the said controlled access road is restricted.

HON ERIC ROOZENDAAL MLC MINISTER FOR ROADS

SCHEDULE 1

ALL those pieces or parcels of land situated in the Tenterfield Shire Council area, Parish of Angoperran and County of Clive shown as:

Lots 8, 9 and 11 Deposited Plan 773319; and

Lots 17, 18, 19, 22, 23 and 24 Deposited Plan 773320.

The above Lots comprise the whole of the land in the correspondingly numbered Certificates of Title and are all shown on RTA Plan 0009 430 AC 4002.

SCHEDULE 2

ALL those pieces or parcels of public road situated in the Tenterfield Shire Council area, Parish of Angoperran and County of Clive shown as:

Lots 12 and 13 Deposited Plan 773319; and

Lots 25 to 28 Deposited Plan 773320.

The above Lots are all shown on RTA Plan 0009 430 AC 4002.

(RTA Papers FPP 9/430.1332; RO 9/430.1332)

ROADS ACT 1993

LAND ACQUISITION (JUST TERMS COMPENSATION) ACT 1991

Notice of Compulsory Acquisition and Dedication as Public Road of Land at Lidsdale in the Lithgow City Council area

THE Roads and Traffic Authority of New South Wales by its delegate declares, with the approval of Her Excellency the Governor, that the land described in the Schedule below is acquired by compulsory process under the provisions of the Land Acquisition (Just Terms Compensation) Act 1991 for the purposes of the Roads Act 1993 and further dedicates the land as public road under Section 10 of the Roads Act 1993.

T D Craig

Manager, Compulsory Acquisition & Road Dedication Roads and Traffic Authority of New South Wales

SCHEDULE

ALL those pieces or parcels of land situated in the Lithgow City Council area, Parish of Lidsdale and County of Cook, shown as:

Lot 6 Deposited Plan 1087684, being part of the land in Certificate of Title 102/829410 and said to be in the possession of Delta Electricity (registered proprietor) and Centennial Springvale Pty Limited and Springvale SK Kores Pty Limited (lessees);

Lot 7 Deposited Plan 1087684, being part of the land vested in the Electricity Commission of New South Wales by notification in Government Gazette No 59 of 30 April 1976, page 1901 and said to be in the possession of Delta Electricity;

Lot 8 Deposited Plan 1087684, being part of the land in Deed of Conveyance Book 4169 No 195 and said to be in the possession of Delta Electricity;

Lot 9 Deposited Plan 1087684, being part of the land in Certificate of Title 33/827807 and said to be in the possession of Delta Electricity; and

Lot 10 Deposited Plan 1087684, being part of the land in Certificate of Title 31/827807 and said to be in the possession of Delta Electricity (registered proprietor) and Centennial Springvale Pty Limited and Springvale SK Kores Pty Limited (lessees).

(RTA Papers: FPP 6M1935; RO 18/258.154)

ROADS ACT 1993

LAND ACQUISITION (JUST TERMS COMPENSATION) ACT 1991

Notice of Compulsory Acquisition of Land at Thrumster in the Port Macquarie-Hastings Council area

THE Roads and Traffic Authority of New South Wales by its delegate declares, with the approval of Her Excellency the Governor, that the land described in the schedule below is acquired by compulsory process under the provisions of the Land Acquisition (Just Terms Compensation) Act 1991 for the purposes of the Roads Act 1993.

T D Craig Manager, Compulsory Acquisition & Road Dedication Roads and Traffic Authority of New South Wales

SCHEDULE

ALL those pieces or parcels of land situated in the Port Macquarie-Hastings Council area, Parish of Macquarie and County of Macquarie, shown as Lots 14 and 17 Deposited Plan 812130 being parts of the land in Certificate of Title 1/102553.

The land is said to be in the possession of Beryl June Smith.

(RTA Papers: FPP 6M3609; RO 11/196.1392)

Other Notices

CONTAMINATED LAND MANAGEMENT ACT 1997

Environment Protection Authority

Declaration of Remediation Site (Section 21 of the Contaminated Land Management Act 1997)

Declaration Number 21103; Area UB 3143.

THE Environment Protection Authority (EPA) declares the following land to be a remediation site under the Contaminated Land Management Act 1997 ("the Act"):

1. Land to which this declaration applies ("the site"):

The site is currently used for the manufacturing of bituminous products and is located at 33-35 Violet Street Revesby being Lot C of DP 379430 in the local government area of Bankstown City Council.

A drawing showing the land to which this declaration applies can be viewed on the public register at www.epa. nsw.gov.au/clm/aboutregister.aspx or can be inspected at the offices of the Department of Environment and Conservation at Level 14, 59-61 Goulburn Street, Sydney.

2. Nature of the substances causing the contamination

In areas of the site there are contaminants in the nearsurface soil and in the groundwater. These include volatile organic compounds (VOC) particularly in the form of toluene, ethyl benzene and xylene; alcohols and ketones; volatile chlorinated hydrocarbons (VHC) and to a lesser degree, naphthalene.

3. Nature of harm that the substance may cause

The EPA has considered the matters in s.9 of the Act and determined that the site is contaminated in such a way as to present a significant risk of harm for the following reasons:

- VOC and VHC including known carcinogens are present in groundwater at concentrations significantly exceeding the guideline values for the protection of aquatic ecosystems;
- There is potential for VOC and VHC to migrate beyond the boundaries of the site through groundwater flow. Regional groundwater is likely to flow towards the Georges River located approximately 3 km from the site.

4. Further action under the Act

The making of this declaration does not prevent the carrying out of a voluntary remediation of the site and any person may submit a voluntary remediation proposal for the site to the EPA. If the proposal satisfies the requirements of s.26 of the Act, the EPA may agree not to issue a remediation order to the person or persons bringing the proposal.

5. Submissions invited

The public may make written submissions to the EPA on:

- Whether the EPA should issue a remediation order in relation to the site; or
- Any other matter concerning the site.

Submissions should be made in writing to:

Manager, Contaminated Sites Department of Environment and Conservation PO Box A290, Sydney South NSW 1232.

or faxed to (02) 9995 5930

by not later than 23 February 2007.

NIALL JOHNSTON,
Acting Manager,
Contaminated Sites,
Department of Environment and Conservation
(by delegation)

Dated: 23 January 2007.

Note:

Remediation order may follow

If remediation of the site or part of the site is required, the EPA may issue a remediation order under s.23 of the Act.

Variation/Revocation

This declaration may be varied by subsequent declarations. It remains in force until it is otherwise revoked. A declaration may only be revoked when the EPA does not have reasonable grounds to believe that land is contaminated in such as way as to present a significant risk of harm (s.44 of the Act).

Information recorded by the EPA

Section 58 of the Contaminated Land Management Act 1997 requires the EPA to maintain a public record. A copy of this remediation declaration will be included in the public record.

Information recorded by councils

Section 59 of the Act requires the EPA to give a copy of this declaration to the relevant local council. The council is then required to note on its planning certificate issued pursuant to s.149 (2) of the Environmental Planning and Assessment Act that the land is currently within a remediation site. The EPA is required to notify council as soon as practicable when the declaration is no longer in force and the notation on the s.149 (2) certificate is no longer required.

Relationship to other regulatory instrument

This declaration does not affect the provisions of any relevant environmental planning instruments which apply to the land or provisions of any other environmental protection legislation administered by the EPA.

CO-OPERATIVES ACT 1992

Notice under Section 601AA of the Corporations Act 2001 as applied by Section 325 of the Co-operatives Act 1992

NOTICE is hereby given that the Co-operative mentioned below will be deregistered when two months have passed since the publication of this notice.

The Kangaroo Valley Perennial Rye Grass Seed Growers' Co-operative Limited.

Dated this 24th day of January 2007.

C. GOWLAND,

Delegate of the Registrar of Co-operatives

EDUCATION ACT 1990

LAND ACQUISITION (JUST TERMS COMPENSATION) ACT 1991

Notice of Compulsory Acquisition of Land for Public School

THE Minister for Education and Training, with the approval of Her Excellency the Governor, declares by delegate that the land described in the Schedule below is acquired by compulsory process under the provisions of the Land Acquisition (Just Terms Compensation) Act 1991, for the purposes of the Education Act 1990.

Dated at Sydney, this 25th day of January 2007.

CARMEL TEBBUTT, M.P., Minister for Education and Training

SCHEDULE

All that piece or parcel of land situated at Tempe in the Local Government Area of Marrickville, Parish of Petersham, County of Cumberland and State of New South Wales, having a frontage of 3.66 metres to Foreman Street and extending through to an unnamed Road to which it also has a frontage of 3.66 metres and containing an area of 352 square metres, being Lot 10 in Deposited Plan 1093086 and said to be in the possession of Marrickville Council.

GEOGRAPHICAL NAMES ACT 1966

Notice of proposal to determine Address Locality Names and Boundaries within the Lachlan Local Government Area

PURSUANT to the provisions of section 8 of the Geographical Names Act 1966, the Geographical Names Board hereby notifies that it proposes to define the address locality names and boundaries in the Lachlan Local Government Area as shown on map GNB3779-1.

The following thirteen names are proposed for address localities as shown on map GNB3779-1: Albert, Bobadah, Boona Mount, Burcher, Condobolin, Corinella, Curlew Waters, Derriwong, Euabalong, Fairholme, Fifield, Kiacatoo, Lake Cargelligo, Miamley, Ootha, Tottenham, Tullamore, Tullibigeal, Ungarie, Warroo.

The map GNB3779-1 may be viewed at Lachlan Shire Council Administration Offices, 58-64 Molong Street, Condobolin and the office of the Geographical Names Board, Land and Property Information, 346 Panorama Avenue, Bathurst NSW 2795, for a period of one month from the publication of this notice.

This proposal may also be viewed and submissions lodged on the Geographical Names Board web site at www.gnb.nsw. gov.au during the one month consultation period.

Any person wishing to make comment upon this proposal may within one (1) month of the date of this notice write to the Secretary of the Board with that comment.

WARWICK WATKINS, Chairperson

Geographical Names Board, PO Box 143, Bathurst NSW 2795.

MENTAL HEALTH ACT 1990

Order under Section 287A

I, ROBYN KRUK, Director-General of the NSW Department of Health, in pursuance of the provisions of section 287A of the Mental Health Act 1990, DO HEREBY appoint the person listed in Column 1 and employed by the public health organisation listed in Column 2 as an Accredited Person for the purposes of the Mental Health Act until 31 December 2007, provided:

- 1. That they exercise the function of an Accredited Person only during the course of their employment by the respective public health organisation listed in column 2 immediately opposite to their name; and
- That at all times they act in accordance with such Policies and Procedures applicable to Accredited Persons as may be issued from time to time by the NSW Department of Health or their respective public health organisation employer.

Column 1 Column 2

Elizabeth Martin. North Coast Area Health

Service.

Signed this 29th day of January 2007.

ROBYN KRUK, Director-General

NATIONAL PARKS AND WILDLIFE ACT, 1974

Proclamation

I, Professor MARIE BASHIR, A.C., C.V.O, Governor of the State of New South Wales, with the advice of the Executive Council and in pursuance of the powers vested in me under Section 68 of the National Parks and Wildlife Act, 1974, with the consent of every owner and occupier do, on the recommendation of the Director-General of the Department of Environment and Conservation, by this my Proclamation declare the lands described hereunder to be a wildlife refuge for the purposes of the abovementioned Act.

To be known as "Burrawang West Wildlife Refuge"

Signed and sealed at Sydney this 17th day of January 2007.

MARIE BASHIR, Governor

By Her Excellency's Command

BOB DEBUS, M.P., Minister for the Environment

GOD SAVE THE QUEEN!

Description

Land Districts – Condobolin and Forbes; Council – Forbes Shire

County of Cunningham, Parishes of Burrawong, Mulguthrie and Berewombenia, 3928 hectares, being lots 2 and 3 DP 598736; portion 34 DP 752070. NPWS 06/07398.

NATIONAL PARKS AND WILDLIFE ACT 1974

Notice of Reservation of a Regional Park

I, Professor MARIE BASHIR, AC, CVO, Governor of the State of New South Wales, with the advice of the Executive Council, reserve the land described in the Schedule below, as Worimi Regional Park and assign that land the name Worimi Regional Park under the provisions of section 30A of the National Parks and Wildlife Act 1974.

Signed and sealed at Sydney, this 24th day of January 2007.

MARIE BASHIR, Governor

By Her Excellency's Command,

BOB DEBUS, M.P., Minister for the Environment

GOD SAVE THE QUEEN!

SCHEDULE

Description

Land District - Newcastle; L.G.A. - Port Stephens.

County Gloucester, Parishes Tomaree and Stowell, about 250 hectares, being the area separating the mean high water mark from the low water mark of the South Pacific Ocean extending from the eastern boundary of Lot 2, DP 446235, south westerly to the easterly prolongation of the eastern most southern boundary of Lot 4, DP 233358.

NPWS/F/1025.

PARENTS AND CITIZENS' ASSOCIATIONS INCORPORATION ACT 1976

Incorporation of Parents and Citisens' Associations

THE following associations are hereby incorporated under the Parents and Citizens' Associations Incorporation Act 1976.

- 1. Maroota Public School
- 2. Bligh Park Public School
- 3. Wallsend Public School
- 4. Annandale Public School
- 5. Bellambi Public School
- 6. East Maitland Public School
- 7. Kurri Kurri Public School
- 8. Sir Henry Parks Memorial School
- 9. Jindabyne Central School

The Honourable CARMEL TEBBUTT, M.P., Minister for Education and Training

PESTICIDES REGULATION 1995

Sydney Olympic Park Authority

Final Pesticide Use Notification Plan

IN accordance with the requirements of the Pesticides Regulation 1995, Sydney Olympic Park Authority has finalised its Pesticide Use Notification Plan. The plan sets out how the Authority will notify members of the community of pesticide applications in the public places of Sydney Olympic Park that it owns or controls.

Copies of the plan can be obtained from:

- Sydney Olympic Park Authority website at www. sydneyolympic park.com.nsw.au
- Sydney Olympic Park Authority offices at 7 Figtree Drive, Sydney Olympic Park 2127.
- Manager Environment & Ecology on 9714 7300 or email at enquiries@sopa.nsw.gov.au

STATE RECORDS ACT 1998

PURSUANT to the provisions of section 13 of the State Records Act 1998, the State Records Authority of New South Wales ('State Records') hereby notifies that it proposes to approve the following records management standard:

Standard on the appraisal and disposal of State records

The standard may be viewed on State Records' website at www.records.nsw.gov.au/recordkeeping. Copies of the standards may also be consulted at the Sydney Records Centre, No. 2 Globe Street, The Rocks, Sydney, or at the Western Sydney Records Centre, 143 O'Connell Street, Kingswood, during business hours. More information may be obtained by contacting Catherine Robinson on (02) 8247 8631.

Any person may make a written submission which should be forwarded to:

Senior Project Officer, Standards and Regulation State Records

PO Box 516

Kingswood NSW 2747

Or via email to standards@records.nsw.gov.au

Or facsimile: (02) 8247 8626.

Submissions must be received by 9 March 2007.

DAVID ROBERTS Director

GEOGRAPHICAL NAMES ACT 1966

PURSUANT to the provisions of Section 8 of the Geographical Names Act 1966, the Geographical Names Board hereby notifies that it proposes to assign the names listed hereunder as geographical names.

Any person wishing to make comment upon these proposals may within one (1) month of the date of this notice, write to the Secretary of the Board with that comment.

Designation:

Reserve

Proposed Name: Margaret Greaves Walking Track Proposed Name: Bill Andriske Mollymook Oval

Designation: Track

L.G.A.: Willoughby City Council L.G.A.: Shoalhaven City Council

Willoughby Ulladulla Parish: Parish: County: Cumberland County: St Vincent L.P.I. Map: Parramatta River L.P.I. Map: Milton 1:100,000 Map: Sydney 9130 1:100,000 Map: Ulladulla 8927 Reference: GNB 5145 Reference: GNB 5152

Proposed Name: Moffitts Pagodas Proposed Name: Sutherland Shire Centenary Park

Designation: Rock Designation: Reserve

L.G.A.: Lithgow City Council L.G.A.: Sutherland Shire Council

Ben Bullen Parish: Parish: Sutherland County: Cook County: Cumberland L.P.I. Map: Ben Bullen L.P.I. Map: Port Hacking 1:100,000 Map: Wallerawang 8931 1:100,000 Map: Port Hacking 9129 GNB 5158 GNB 5159 Reference: Reference:

Proposed Name: Backhousia Reserve Proposed Name: Lyal Sarina Park

Designation: Reserve Designation: Reserve

L.G.A.: Parramatta City Council L.G.A.: Blacktown City Council

Parish: Parish: Rooty Hill St John County: Cumberland County: Cumberland L.P.I. Map: Prospect L.P.I. Map: Prospect 1:100,000 Map: Penrith 9030 1:100,000 Map: Penrith 9030 GNB 5155 **GNB 5143** Reference: Reference:

Proposed Name: Blanche Barkl Reserve Proposed Name: Sidings Park Designation: Reserve Designation: Reserve

L.G.A.: Bankstown City Council L.G.A.: Bankstown Shire Council

Parish: Bankstown Parish: Bankstown County: Cumberland County: Cumberland L.P.I. Map: **Botany Bay** L.P.I. Map: **Botany Bay** 1:100,000 Map: Sydney 9130 1:100,000 Map: Sydney 9130 Reference: GNB 5154 Reference: **GNB 5154**

Proposed Name: A C "Charlie" Moore Reserve Proposed Name: Tredinnick Park

Designation: Reserve Designation: Reserve

L.G.A.: Baulkham Hills Shire Council L.G.A.: Camden Council Parish: Field of Mars Parish: Narellan

Parish: Field of Mars Parish: Narellan County: Cumberland County: Cumberland L.P.I. Map: Camden

 1:100,000 Map:
 Sydney 9130
 1:100,000 Map:
 Wollongong 9029

 Reference:
 GNB 5142
 Reference:
 GNB 5151

Proposed Name: Blaxland Riverside Park Proposed Name: Charity Creek Cascades

Designation: Reserve Designation: Reserve

L.G.A.: Auburn Council L.G.A.: City of Ryde Council

Parish: St John Parish: **Hunters Hill** Cumberland Cumberland County: County: L.P.I. Map: L.P.I. Map: Parramatta River Parramatta River 1:100,000 Map: 1:100,000 Map: Sydney 9130 Sydney 9130 Reference: GNB 5149 Reference: GNB 5131

Fielder Park Proposed Name: Lavarack Park Proposed Name: Designation: Reserve Designation: Reserve

L.G.A.: City of Ryde Council L.G.A.: City of Ryde Council

Parish: **Hunters Hill** Parish: **Hunters Hill** County: Cumberland County: Cumberland L.P.I. Map: Parramatta River L.P.I. Map: Parramatta River 1:100,000 Map: Sydney 9130 1:100,000 Map: Sydney 9130 GNB 5131 GNB 5131 Reference: Reference:

Proposed Name: Lucinda Park Proposed Name: Princes Park Designation: Reserve Designation: Reserve

L.G.A.: City of Ryde Council L.G.A.: City of Ryde Council

Hunters Hill Hunters Hill Parish: Parish: County: Cumberland County: Cumberland L.P.I. Map: L.P.I. Map: Parramatta River Parramatta River 1:100,000 Map: Sydney 9130 1:100,000 Map: Sydney 9130 Reference: GNB 5131 Reference: **GNB 5131**

Proposed Name: Tasman Park Proposed Name: Top Ryde Park Reserve Reserve

Designation: Designation:

L.G.A.: City of Ryde Council L.G.A.: City of Ryde Council Hunters Hill Parish: **Hunters Hill** Parish: County: Cumberland County: Cumberland L.P.I. Map: Parramatta River L.P.I. Map: Parramatta River 1:100,000 Map: Sydney 9130 1:100,000 Map: Sydney 9130 Reference: GNB 5131 Reference: GNB 5131

Proposed Name: South Beach Park Proposed Name: Goonoowigall Designation: Reserve Assigned Name: Goonoowigal

L.G.A.: Byron Shire Council Designation: Historical Locality

Brunswick L.G.A.: Inverell Shire Council Parish: Parish: Inverell County: Rous

Brunswick Heads L.P.I. Map: Gough County: L.P.I. Map: Inverell 1:100,000 Map: Ballina 9640 Reference: GNB 5130 1:100,000 Map: Inverell 9138 Reference: GNB 3654

The position and the extent for these features are recorded and shown within the Geographical Names Register of New

South Wales. This information can be accessed through the Board's Web Site at www.gnb.nsw.gov.au Geographical Names Board

P O Box 143 **Bathurst NSW** WARWICK WATKINS Chairperson

TENDERS

Department of Commerce SUPPLIES AND SERVICES FOR THE PUBLIC SERVICE

Information in relation to the Department of Commerce proposed, current and awarded tenders is available on:

http://www.tenders.nsw.gov.au

PRIVATE ADVERTISEMENTS

COUNCIL NOTICES

BLUE MOUNTAINS CITY COUNCIL

Erratum

THE dedication of public road published on 22 December 2006, Folio 11927, incorrectly noted that the lands to be dedicated were all of that land in Deposited Plan 507 that is noted as road and named The Links Road, Jamison Street and Denison Street, Leura comprised in Certificate of Title Volume 2067 Folio 219.

This notice declares that the land to be dedicated as public road is all of that land in Deposited Plan 5078 that is noted as road and named The Links Road, Jamison Street and Denison Street, Leura comprised in Certificate of Title Volume 2067 Folio 219.

An erratum notice published on the 5 January 2007 in Folio 69 incorrectly noted the Government Gazette notice published on 22 December 2006 as Folio 1192.

MICHAEL WILLIS, General Manager, Blue Mountains City Council, Private Bag 1005, Katoomba NSW 2780.

[2935]

BOGAN SHIRE COUNCIL

Pesticide Use Notification Procedure Plan for Outdoor Public Places

BOGAN SHIRE COUNIL would like to advise the public that it has finalised a Pesticide Use Notification Procedure Plan for Outdoor Public Places. The procedure explains how Council will notify members of the community about the use of pesticides in outdoor public places that it owns or controls within the Bogan Local Government area. The procedure was prepared in accordance with Part 4B of the Pesticide Regulation 1995, as amended, and placed on public exhibition for the prescribed 28 day period. Council received no submissions and adopted the Plan at their meeting held on 14th December 2006.

A copy of the procedure is available for viewing, free of charge, at Council's Administration Building, 81 Cobar Street, Nyngan. ROBERT E CAMPBELL, General Manager, Bogan Shire Council, PO Box 221, Nyngan NSW 2825, tel: (02) 68 311 100. [2936]

BYRON SHIRE COUNCIL

Heritage Act 1977 Interim Heritage Order No 3 Ewingsdale Road, Ewingsdale (Part Lot 17 DP 816451)

Under Section 25 of the Heritage Act 1977 Byron Shire Council does by this order:

- i. make an interim heritage order to cover the item of the environmental heritage specified or described in Schedule 'A'; and
- ii. declare that the Interim Heritage Order shall apply to the curtilage or site of such item, being the land described in Schedule 'B'.

This Interim Heritage Order will lapse six months from the date that it is made unless the local council has passed a resolution before that date either:

- in the case of an item which, in the council's opinion, is of local significance, to place the item on the heritage schedule of a local environmental plan with appropriate provisions for protecting and managing the item; and
- 2. in the case of an item which in the council's opinion, is of State heritage significance, nominate the item for inclusion on the State Heritage Register.

PAMELA WESTING, General Manager, Byron Shire Council.

Dated: Mullumbimby 31 January 2007.

Schedule 'A'

The property known as Part Lot 17 DP 816451 situated at Ewingsdale Road, Ewingsdale on the land described in Schedule 'B'.

Schedule 'B'

Part of the parcel of land known as Lot 17 DP 816451 identified as Part Lot 17 DP 816451 and shown edged heavy black on the plan catalogued Interim Heritage Order No 3 in the office of the Byron Shire Council. [2960]

GREATER TAREE CITY

Council Pesticide Use Notification Plan

IN accordance with the requirements of the Pesticides Regulation 1995, Greater Taree City Council has complied a Pesticide Use Notification Plan, adopted by Council on 17 January 2007 to notify the public regarding the use of pesticides in public places including Council's Parks and Reserves. The plan will be displayed on Council's Website (www.gtcc.nsw.gov.au) and a copy is available from Council's Administration Centre. For further information contact Council's Senior Noxious Weeds Inspector, George Wisemantel on 6592 5277.

HAY SHIRE COUNCIL

Pesticide Use Notification Plan

HAY SHIRE COUNCIL considered a draft Pesticide Use Notification Plan and in accordance with the Pesticide Regulation 1995, placed the plan on public exhibition for the prescribed 28 day period. No submissions were received by Council and such the plan was adopted by Council at its Ordinary Meeting on 23rd January 2007. A copy of the plan is available for view at Council's office, 134 Lachlan Street, Hay. ROBERT BEHL, General Manager, Hay Shire Council, PO Box 141, Hay NSW 2711, tel: 02 6993 1003.

[2938]

LAKE MACQUARIE CITY COUNCIL

Notice of Finalisation of Pesticide Use Notification Plan

IN accordance with the requirements of the Pesticides Regulation 1995, notice is hereby given that Lake Macquarie City Council has prepared, finalised, and adopted its Pesticide Use Notification Plan.

The finalised plan is available on Lake Macquarie City Council's web site at www.lakemac.com.au or can be viewed at Council's Administration Building at 126-138 Main Road Speers Point. [2939]

LIVERPOOL CITY COUNCIL

Naming of Road/Public Facility

Roads (General) Regulation 1994. No. 466. Section 9

LIVERPOOL CITY COUNCIL has named a new Council road located off Medley Avenue, Liverpool, comprising of Lots 1, 2, 3, 4, 5, 6 CS 06/115. The name for this new road is "St Annes Place". Liverpool City Council, 1 Hoxton Park Road, Liverpool NSW 2170, tel.: 9821 9150. [2940]

MAITLAND CITY COUNCIL

Naming of Public Roads

NOTICE is hereby given that Maitland City Council, in pursuance of section 162 of the Roads Act 1993 and Part 2 of The Roads (General) Regulation 2000, has approved the following new road name/s for gazettal:

Deposited Plan	Location	Road Name
DP1100974	Off Dumore Road, Largs	Ayrshire Way
DP1100974	Off Dumore Road, Largs	Arran Circuit
DP1100974	Off Dumore Road, Largs	Alloway Circuit

The above road names have been advertised & notified. No objections to the proposed name / s have been received during the prescribed 28 day period. DAVID EVANS, General Manager, Maitland City Council, High Street (PO Box 220) MAITLAND NSW 2320. [2941]

PARRAMATTA CITY COUNCIL

Light Traffic Thoroughfare Arthur and Alfred Streets, Rosehill

THE Council hereby advises that pursuant to Roads Act 1993 and in accordance with the authority delegated to it by the Roads and Traffic Authority of NSW it proposes to impose a maximum load limit of three tonnes (3) in Arthur and Alfred Streets between Prospect and Harris Streets, Rosehill.

It should be noted that this load limit does not apply to buses, or to commercial vehicles in excess of the limit,

- (a) wishing to gain access to properties in the road defined above and,
- (b) which must use the street and there being no other street to gain access to the desired street.

A period of twenty eight (28) days from the date of this notice is allowed for persons to lodge a written objection to the proposal to impose a load limit.

Telephone enquiries should be directed to Council's Traffic and Transport Engineer on 9806 5645.

JOHN NEISH, General Manager, Administration Building, 30 Darcy Street, PO Box 32, Parramatta, NSW 2124.

[2942]

PORT MACQUARIE-HASTINGS COUNCIL

Roads Act 1993, Section 10.

Dedication of Land as Public Road

IN accordance with Section 10 of the Roads Act 1993, Port Macquarie-Hastings Council dedicates the land held by it and described in the Schedule below, as public road. B.SMITH, General Manager, Port Macquarie-Hastings Council, Corner Lord and Burrawan Streets, Port Macquarie, NSW, 2444.

SCHEDULE

Lots 2 and 4 Deposited Plan 1078748, Parish Comboyne, County Macquarie being situated on Lorne Road at Comboyne. [2943]

LOCAL GOVERNMENT ACT, 1993

Land Acquisition (Just Terms Compensation) Act 1991 Notice of Compulsory Acquisition of Interest in Land

PORT MACQUARIE - HASTINGS COUNCIL declares, with the approval of Her Excellency the Governor, that the easement described in the Schedule below is acquired by compulsory process in accordance with the provisions of the Land Acquisition (Just Terms Compensation) Act 1991 for water supply purposes.

Dated at Port Macquarie this 3rd day of October 2006.

GEOFF FREEMAN, A/General Manager

SCHEDULE

INTEREST IN LAND

Easement rights as described in the terms set out hereunder over the site shown in:

Deposited Plan 1085440 (SB55591) as:

'C PROPOSED EASEMENT FOR WATER PIPELINE, DRAINAGE OF WATER AND ASSOCIATED SLUDGE VARIABLE WIDTH' within the Reserved Road 20.115 wide which is within lot 33 Deposited Plan 1039508

Easement for water supply pipeline and drainage of water and associated sludge

- 1. The body having the benefit of this easement may:
 - (a) run water in pipes through each lot burdened, but only within the site of this easement and
 - (b) drain and pass water and associated sludge through each lot burdened, but only within the site of this easement, and
 - (c) do anything reasonably necessary for that purpose, including:
 - entering the lot burdened, and
 - · taking anything on to the lot burdened, and
 - using any existing line of pipes, and
 - carrying out work, such as constructing, placing, repairing or maintaining pipes, pits, channels, ditches and equipment.
- 2. In exercising those powers, the body having the benefit of this easement must:
 - (a) ensure all work is done properly, and
 - (b) cause as little inconvenience as is practicable to the owner and any occupier of the lot burdened, and

- (c) cause as little damage as is practicable to the lot burdened and any improvement on it, and
- (d) restore the lot burdened as nearly as is practicable to its former condition, and
- (e) make good any collateral damage.

[2944]

RIVERINA WATER COUNTY COUNCIL

Local Government Act 1993, Section 553

Extension of Watermains

NOTICE is hereby given pursuant to Section 553 of the Local Government Act 1993, that Riverina Water County Council's water mains have been extended to service the lands described hereunder:

Wagga Wagga

Hilltop – Stage 6 – Balala Cr: From hydrant in front of Lot No 629, south for a distance of 85 metres.

Drawing No: 1-2749-3

Dec 2006

Rural

Vincent Road, The Rock- Vincent Road: From last hydrant in front of property No2, south for a distance of 800 metres.

Drawing No: 3-3030

Dec 2006

Bruce Street, Holbrook- Bruce street: From hydrant in front of Lot No 5, south for a distance of 84 metres, turns west into Wallace Street for a distance of 126 metres and south across the street for a distance of 24 metres.

Drawing No: 3-461-5

Oct 2006

Bidgeemia – Pleasant Hills- From corner of Bidgeemia Road and Albury Road, south for a distance of 1680 metres. From corner of Albury Road and Bidgeemia Road, west for a distance of 17482 metres.

Spur Line F - From corner of Bidgeemia Road and Carns Road north for a distance of 874 metres.

Spur Line B - From corner of Bidgeemia Road and Albury Road, north for a distance of 8173 metres.

Spur Line H – From corner of Bidgeemia Road and Pietches Lane, south for a distance of 4821 metres. From corner of Pietches Lane and Fernadale Boundary Road, west for a distance of 1456 metres.

Spur Line G – From corner of Bidgeemia Road McLeans Road, south for a distance of 3436 metres.

Spur Line C – From corner of Bidgeemia Road and Jim McDonnells Lane, north for a distance of 4861 metres and then turns east for a distance of 240 metres.

Spur Line D – From corner of Bidgeemia Road and Soldier Settlement, west for a distance of 2872 metres. Drawing No: TBA

Dec 2006

The owners of all lands within the prescribed distance will be liable for water supply charges as from the expiration of twenty-one (21 days) after the publication of this notice, or the date of connection of the properties to the water main, whichever is the earlier date. G.W. PIEPER, General Manager, Riverina Water County Council, Box 456 PO, Wagga Wagga NSW 2650.

[2945]

SUTHERLAND SHIRE COUNCIL

Pesticide Use Notification Plan

IN accordance with the requirements of the Pesticides Regulation 1995, Sutherland Shire Council developed a Pesticide Use Notification Plan which was placed on public exhibition for the prescribed 28 days. No submissions were received and Council formally adopted the finalised Plan on 24 January 2007.

The Plan, which covers the Sutherland Shire Local Government Area, may be viewed at council's Administration Building 4-20 Eton Street Sutherland and on council's website www.sutherland.nsw,gov.au. John Rayner, General Manager, Locked Bag 17, Sutherland 1499. [2946]

TEMORA SHIRE COUNCIL

Pesticide Use Notification Plan

Pesticide Use Notification Plan for the Temora Shire Council. The Council of Temora would like to advise the public that it has adopted a Pesticide Use Notification Plan. This plan has been prepared as required under the Pesticides Regulation 1995. The plan explains how Council will notify members of the community about the use of pesticides in the public places that it owns or controls.

A copy of the plan may be obtained or viewed at the Council Offices at 105 Loftus Street, Temora or on Council's web site www.temora.nsw.gov.au <file:///\www.kiama.nsw.gov.au>. [2947]

TENTERFIELD SHIRE COUNCIL

Road Re-Naming

NOTICE is hereby given that Tenterfield Shire Council, as a roads authority under Part 10 Division 4 of the Roads Act 1993 and Division 2 of the Roads (General) Regulation 2000, has renamed the road as described in the following table:

Current Road Proposed Road Location
Name

Gibsons Road The Mill Lane From Scrub Road junction
13.5 km east of Tenterfield
northwards for a distance of
1 381 km

MARK ARNOLD, General Manager, Tenterfield Shire Council, PO Box 214, TENTERFIELD NSW 2372.

[2948]

TWEED SHIRE COUNCIL

Pesticide Use Notification Plan

TWEED SHIRE COUNCIL advises that the Tweed Shire Council Pesticide Use Notification Plan was adopted at Council's meeting of 23 January 2007. The plan was prepared in accordance with the NSW Pesticides Regulation Act 1995.

The plan may be viewed on Council's website www. tweed.nsw.gov.au, or at Council's office at Murwillumbah Civic Centre, Tumbulgum Rd, Murwillumbah. M. RAYNER, General Manager, Tweed Shire Council, PO Box 816, Murwillumbah NSW 2484.

[2949]

TWEED SHIRE COUNCIL

Roads Act 1993

Naming of Public Road

NOTICE is hereby given that the Tweed Shire Council, in pursuance of Section 162 of the Roads Act 1993, has named the road reserve which runs from Crown Reserve 81169 for approximately 320m, parallel with Kyogle Road, Uki, as:

Milsoms Lane

Authorised by resolution of the Council on 23 January 2007, General Manager, Tweed Shire Council, Civic Centre, Tumbulgum Road, Murwillumbah NSW 2484.

[2950]

TWEED SHIRE COUNCIL

Roads Act 1993, Section 162

Naming of Public Road

NOTICE is hereby given that the Tweed Shire Council, in pursuance of Section 162 of the Roads Act 1993, has approved the name of the road to be dedicated in plan of subdivision as follows:

Road in subdivision of Lot 13 DP 793985, Lot B DP 369706 and Lot 1 DP 392245, Murwillumbah, as Coral Fern Circuit

Authorised by the delegated officer. General Manager, Tweed Shire Council, Civic Centre, Tumbulgum Road, Murwillumbah, NSW, 2484. [2951]

WARREN SHIRE COUNCIL

Pesticide Use Notification Plan

WARREN SHIRE COUNCIL has finalised its Pesticide Use Notification Plan as required by and in accordance with the Pesticides Amendment (Notification) Regulation 2005. The Plan sets out how and when Warren Shire Council will notify the general public of any pesticide applications in prescribed public places under Council's control.

Copies of the Plan are available, free of charge, on Council's website www.warren.nsw.gov.au or at Council's administration offices at 115 Dubbo Street, Warren or by contacting Council during normal business hours on (02) 6847 4606 or via email council@warren.nsw.gov.au

[2952]

ESTATE NOTICES

NOTICE of intended distribution of estate.—Any person having any claim upon the estate of LEONARD PAUL EVANS, late of Pokolbin, Company Director, deceased, who died on 17 August 2006, must send particulars of his/her claim to Peter John Davidson, John Howard Hastings, Alan Douglas Charles Pears and Sally Patricia Waterson (aka Sally Patricia Evans) being the executors and the executrix appointed under the will, C/- John H. Hastings, Lawyer, Level 19, 207 Kent Street, Sydney NSW 2000, within one (1) calendar month from publication of this notice. After that time the executors may distribute the assets of the estate having regard only to the claims of which at the time of distribution he has notice. Probate was granted in New South Wales on 4 December 2006. JOHN H. HASTINGS, Lawyer, Level 19, 207 Kent Street, Sydney NSW 2000, tel.: 9251 2138.

[2953]

NOTICE of intended distribution of estate.—Any person having any claim upon the estate of JOY ELAINE DEWBERRY late of Camden in the State of New South Wales widow, who died on 7 November 2006 must send particulars of their claim to the executors, Glenn Colin Dewberry and Lyndal Alison Dewberry, care of Truman Hoyle Lawyers, Level 11, 68 Pitt Street Sydney within one calendar month from the publication of this notice. After that time the assets of the estate and the property may be conveyed and distributed having regard only to the claims of which at the time of conveyance or distribution the executors had notice. Probate was granted in New South Wales on 23 January 2007. TRUMAN HOYLE, Lawyers, Level 11, 68 Pitt Street Sydney NSW, DX 263 SYDNEY, ref: SR 5559.

NOTICE of intended distribution of estate.—Any person having any claim upon the estate of IRIS KATHLEEN TOMKINS late of West Pymble in the State of New South Wales widow, who died on 22 November 2006 must send particulars of their claim to the executor, Deanna Joan Smeal, care of Truman Hoyle Lawyers, Level 11, 68 Pitt Street Sydney NSW, within one calendar month from the publication of this notice. After that time the assets of the estate and the property may be conveyed and distributed having regard only to the claims of which at the time of conveyance or distribution the executor had notice. Probate was granted in New South Wales on 12 January 2007. TRUMAN HOYLE, Lawyers, Level 11, 68 Pitt Street Sydney NSW, DX 263 SYDNEY, ref: SR 5591.

[2955]

NOTICE of intended distribution of estate.-Any person having any claim upon the estate of BRONISLAWA KRAJEWSKI, late of Bankstown, in the State of New South Wales, widow, who died on 5 December 2005, must send particulars of the claim to the executors, Marie Ann Baran, Leon Michael Krajewski and Richard Joseph Kraski, c.o. Olliffe & Co, Solicitors, 7/1-5 Jacobs Street, Bankstown, 2200, within one calendar month from publication of this notice. After that time, the executors may distribute the assets of the estate having regard only to the claims of which at the time of distribution he has notice. Probate was granted in New South Wales on 2 January 2007. Olliffe & Co., Solicitors, 7/1-5 Jacobs Street, Bankstown, 2200, tel.: 9790 3903.

[2956]

COMPANY NOTICES

NOTICE of application relating to.—SIGN WAREHOUSE AUSTRALIA PTY LIMITED ACN 089 761 991.—Notice is hereby given that James Ian McLachlan and Simon James Winter will apply to the Supreme Court of New South Wales, Equity Division, Sydney Registry at 11.00 a.m. on 27 February 2007 for an Order that Sign Warehouse Australia Pty Limited be wound up in insolvency under section 459A of the Corporations Law and for an Order that Sign Warehouse Australia Pty Limited be wound up on the ground that it is just and equitable that it be wound up under section 461 of the Corporations Law. Any person intending to appear at the hearing must file a Notice of Appearance in the prescribed form and serve that Notice on the applicant's address for service shown below not later than two (2) days before that date. JOHN PATRICK QUINN, Solicitor for the Plaintiff, Lockhart Quinn & Co., 5 Library Lane, Charlestown, NSW 2290, PO Box 373, (DX12611, Charlestown), tel.: (02) 4942 3222. Reference: JPQ:KP:06 327. [2957]

OTHER NOTICES

COUNTRY ENERGY

Pesticides Act 1999

Pesticides Regulation 1995

Notice Of Final Pesticide Use Notification Plan

IN accordance with the provisions of the Pesticides Regulation 1995, the Country Energy Pesticide Notification Plan has now been finalised and published for public viewing. The plan applies to all public places within Country Energy's distribution area within New South Wales.

The plan can be found on display at Country Energy Regional Offices. To find your nearest Regional Office please call 13 23 56. An electronic copy of the plan can also be found on our website at www.countryenergy.com.au

For more information please call Brian Davidson (02) 6773 4763

Dated at Sydney this 25th day of January 2007.

CRAIG MURRAY, Managing Director, Country Energy, PO Box 718, Queanbeyan 2620.

OFFICE OF THE SHERIFF OF NSW

Notice of Real Estate Auction Sale

Erratum

THE notice of Real Estate Auction Sale which appeared in the Government Gazette of the 27 October 2006 No 127 on folio 9173 contained an error.

The date of auction is shown as the "10 February 2007" this should read

"17 February 2007"

This erratum now amends that error and the gazettal date remains the 27 October 2006.

[2959]

Authorised to be printed ROBERT J. GALLAGHER, Government Printer.

ISSN 0155-6320