

Government Gazette

OF THE STATE OF NEW SOUTH WALES

Number 90 Friday, 13 July 2007

Published under authority by Government Advertising

LEGISLATION

Assents to Acts

ACTS OF PARLIAMENT ASSENTED TO

Legislative Assembly Office, Sydney 4 July 2007

IT is hereby notified, for general information, that the Her Excellency the Governor has, in the name and on behalf of Her Majesty, this day assented to the undermentioned Acts passed by the Legislative Assembly and Legislative Council of New South Wales in Parliament assembled, viz.:

Act No. 14 2007 – An Act to give police officers special powers with respect to the provision of security for the series of meetings of the members of the Asia-Pacific Economic Cooperation group of economies in Sydney; and for other purposes. [APEC Meeting (Police Powers) Bill].

Act No. 15 2007 – An Act to amend certain Acts to clarify the way in which various references to public holidays are to be interpreted in respect of the public holiday appointed on 7 September 2007 in metropolitan Sydney to facilitate the holding of an APEC meeting on that day; and for other purposes. [Industrial and Other Legislation Amendment (APEC Public Holiday) Bill].

Act No. 16 2007 – An Act to amend the Human Cloning and Other Prohibited Practices Act 2003 to mirror changes made by the Commonwealth to nationally consistent legislation; and for other purposes. [Human Cloning and Other Prohibited Practices Amendment Bill].

Act No. 17 2007 – An Act to amend the Drug Misuse and Trafficking Act 1985 so as to extend the trial period established under Part 2A of that Act for the operation and use of the injecting centre licensed under that Part; and for other purposes. [Drug Summit Legislative Response Amendment (Trial Period Extension) Bill].

Act No. 18 2007 – An Act to appropriate out of the Consolidated Fund sums for the recurrent services and capital works and services of the Government for the year 2007–08 and to make additional appropriations to give effect to budget variations for the years 2006–07 and 2005–06. [Appropriation Bill].

Act No. 19 2007 – An Act to appropriate out of the Consolidated Fund sums for the recurrent services and capital works and services of the Legislature for the year 2007–08. [Appropriation (Parliament) Bill].

Act No. 20 2007 – An Act to appropriate out of the Consolidated Fund sums for the recurrent services and capital works and services of certain offices for the year 2007–08. [Appropriation (Special Offices) Bill].

Act No. 21 2007 – An Act to provide for a tax on employers in respect of certain wages, to harmonise payroll tax law with Victoria, to repeal the Pay-roll Tax Act 1971; and for other purposes. [Payroll Tax Bill].

Act No. 22 2007 – An Act to make miscellaneous amendments to State revenue legislation and other legislation in connection with the Budget for the year 2007–08. [State Revenue and Other Legislation Amendment (Budget) Bill].

Act No. 23 2007 – An Act to provide for a minimum ethanol content requirement in respect of the total volume of petrol sales in the State. [Biofuel (Ethanol Content) Bill].

Act No. 24 2007 – An Act to amend the Duties Act 1997 and the Land Tax Management Act 1956 to extend a duty and land tax concession to shared equity arrangements between first home owners and other persons. [Duties Amendment (First Home Plus One) Bill].

Act No. 25 2007 – An Act to amend the Police Association Employees (Superannuation) Act 1969 and the Police Regulation (Superannuation) Act 1906 with respect to the payment of compulsory employee superannuation contributions by way of salary sacrifice arrangements, the payment of incapacity benefits and the transfer of benefits to other superannuation schemes; and for other purposes. [Police Superannuation Legislation Amendment Bill].

Act No. 26 2007 – An Act to amend the Protection of the Environment Operations Act 1997 with respect to the contributions payable for liquid waste received at waste facilities. [Protection of the Environment Operations Amendment (Waste) Bill].

Act No. 27 2007 – An Act to repeal certain Acts and to amend certain other Acts and instruments in various respects and for the purpose of effecting statute law revision; and to make certain savings. [Statute Law (Miscellaneous Provisions) Bill].

Act No. 28 2007 – An Act to amend the Superannuation Act 1916, the State Authorities Superannuation Act 1987 and the State Authorities Non-contributory Superannuation Act 1987 with respect to the payment of compulsory employee superannuation contributions by way of salary sacrifice arrangements and the transfer of benefits to other superannuation schemes; to amend the Superannuation Administration Act 1996 with respect to the provision of indemnities by the SAS Trustee Corporation; and for other purposes. [Superannuation Legislation Amendment Bill].

Act No. 29 2007 – An Act to amend the Environmental Planning and Assessment Act 1979, the Restricted Premises Act 1943 and the Land and Environment Court Act 1979 with respect to the closure of disorderly or unlawful brothels; and for other purposes. [Brothels Legislation Amendment Bill].

Act No. 30 2007 – An Act to amend the Children (Criminal Proceedings) Act 1987 with respect to the prohibition against the publication and broadcasting of names in connection with criminal proceedings involving a child; and for related purposes. [Children (Criminal Proceedings) Amendment (Publication of Names) Bill].

Act No. 31 2007 – An Act to amend the Constitution Act 1902 to enable the Speaker to take part in debates or discussions, and to vote, when not presiding in the Legislative Assembly. [Constitution Amendment (Speaker) Bill].

Act No. 32 2007 – An Act to provide for the authorisation of an offender to travel to a foreign country for the purpose of giving evidence at a proceeding, or giving assistance in relation to an investigation, relating to a criminal matter. [Crimes (Administration of Sentences) Amendment (Assistance in Foreign Criminal Matters) Bill].

Act No. 33 2007 – An Act to amend the Summary Offences Act 1988, the Crimes (Administration of Sentences) Act 1999 and the Crimes (Administration of Sentences) Regulation 2001 to prohibit inmates using mobile phones in places of detention. [Crimes Legislation Amendment (Mobile Phones in Places of Detention) Bill].

Act No. 34 2007 – An Act to amend the Criminal Procedure Act 1986 in relation to the service of briefs of evidence by prosecutors; and for other purposes. [Criminal Procedure Amendment (Local Court Process Reforms) Bill].

Act No. 35 2007 – An Act to amend the Energy and Utilities Administration Act 1987 to establish the Climate Change Fund and to specify the purposes for which it may be applied; and for other purposes. [Energy and Utilities Administration Amendment (Climate Change Fund) Bill].

Act No. 36 2007 – An Act to amend the Fair Trading Act 1987 with respect to the provision to consumers of information about funeral goods and services; and for other purposes. [Fair Trading Amendment (Funeral Goods and Services) Bill].

Act No. 37 2007 – An Act to amend the Judicial Officers Act 1986 in relation to the appointment of non-legally qualified persons in addition to judicial officers to the Conduct Division of the Judicial Commission of New South Wales; and for other purposes. [Judicial Officers Amendment Bill].

RUSSELL D. GROVE, PSM, Clerk of the Legislative Assembly

OFFICIAL NOTICES

Appointments

GREYHOUND AND HARNESS RACING ADMINISTRATION ACT 2004

Appointment of Members of the Greyhound and Harness Racing Regulatory Authority and Appointment of Chairperson

HER Excellency the Governor, with the advice of the Executive Council, pursuant to sections 5 and 6 of the Greyhound and Harness Racing Administration Act 2004, has appointed Stephen James PRICE as a member of and as the Chairperson of the Greyhound and Harness Racing Regulatory Authority.

In addition, pursuant to section 5 of the Act, Her Excellency the Governor has appointed Peta Danielle HUDSON as a member of the Greyhound and Harness Racing Regulatory Authority.

Both appointments are for terms of office commencing on 27 June 2007 and expiring on 26 June 2011.

GRAHAM WEST, M.P., Minister for Gaming and Racing Minister for Sport and Recreation

Department of Lands

ARMIDALE OFFICE

108 Faulkner Street (PO Box 199A), Armidale NSW 2350 Phone: (02) 6772 2308 Fax (02) 6772 8782

ROADS ACT 1993

Notification of Closing of Roads

IN pursuance of the provisions of the Roads Act 1993, the roads hereunder described are closed and the lands comprised therein cease to be public road and the rights of passage and access that previously existed in relation to these roads are extinguished.

TONY KELLY, M.L.C., Minister for Lands

Descriptions

Land District - Walcha; L.G.A. - Walcha

Roads Closed: Lot 1, DP 1114706 at Niangala, Parish Ingleba, County Vernon.

File No.: AE06 H 71.

Note: On closing, the lands within Lot 1, DP 1114706 remains vested in the State of New South Wales as Crown Land.

Land District - Walcha; L.G.A. - Walcha

Roads Closed: Lots 1 and 2, DP 1114704 at Walcha, Parish Aberbaldie, County Vernon.

File No.: AE06 H 75.

Note: On closing, the lands within Lots 1 and 2, DP 1114704 remains vested in the State of New South Wales as Crown Land.

Land District - Walcha; L.G.A. - Walcha

Roads Closed: Lots 1 and 2, DP 1114701 at Yarrowitch, Parishes Enfield and Yarrowitch, County Vernon.

File No.: AE06 H 390.

Note: On closing, the lands within Lots 1 and 2, DP 1114701 remains vested in the State of New South Wales as Crown Land.

Land District – Armidale; L.G.A. – Armidale Dumaresq

Roads Closed: Lot 1, DP 1114699 at Hillgrove, Parish Urotah, County Sandon.

File No.: AE06 H 31.

Note: On closing, the lands within Lot 1, DP 1114699 remains vested in the State of New South Wales as Crown Land.

Land District – Armidale; L.G.A. – Armidale Dumaresq

Roads Closed: Lot 1, DP 1114710 at Wollomombi, Parish Snowy, County Clarke.

File No.: AE06 H 154.

Note: On closing, the lands within Lot 1, DP 1114710 remains vested in the State of New South Wales as Crown Land.

ROADS ACT 1993

ORDER

Transfer of a Crown Road to a Council

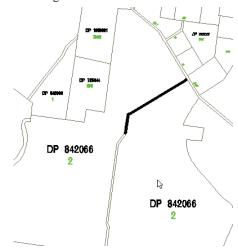
IN pursuance of the provisions of section 151, Roads Act 1993, the Crown roads specified in each Schedule 1 are transferred to the Roads Authority specified in the corresponding Schedule 2 hereunder, as from the date of publication of this notice and as from that date, the roads specified in each Schedule 1, cease to be Crown roads.

TONY KELLY, M.L.C., Minister for Lands

SCHEDULE 1

Parish – Wellington Vale; County – Gough; Land District – Tenterfield; L.G.A. – Tenterfield Shire

The Crown road known as the extension of Calthorpes Road within Lot 2, DP 842066 extending from the Torrington Road to the existing Council public road as shown shaded black on the diagram hereunder.



SCHEDULE 2

Roads Authority: Tenterfield Shire Council.

File No.: AE06 H 175. W394881.

Councils Reference: Brian Turner, Calthorpes Road.

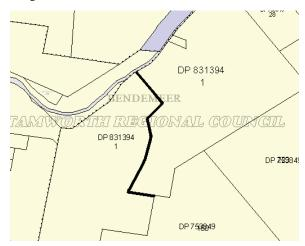
SCHEDULE 1

Parishes – Bendemeer and Tara; County – Inglis; Land District – Armidale; L.G.A. – Tamworth Regional

The Crown road known as Gunnalong Road extending from the New England Highway as shown shaded black on the diagram hereunder.



The Crown road known as Muswell Hill Road extending from the New England Highway as shown shaded black on the diagram hereunder.



SCHEDULE 2

Roads Authority: Tamworth Regional Council.

File No.: AE07 H 18. W399954 and W399957.

Councils Reference: GR/LP/LF15254 (relate 56574/2007).

GOULBURN OFFICE

159 Auburn Street (PO Box 748), Goulburn NSW 2580 Phone: (02) 4824 3700 Fax: (02) 4822 4287

ERRATUM

AS per the notification that appeared in *New South Wales Government Gazette* No. 83, dated 29 June 2007, Folio 4180, notification under the heading "Goulburn Office" and "Reservation of Crown Land" in the Parish of Araluen, County of St Vincent "DP 755901" is to be deleted and replaced with "DP 1114198" and "Area: About 7000m2" is to be deleted and replaced with "Area: About 8055m2."

File No.: GB79 H 499KW.

NOTIFICATION OF CLOSING OF A ROAD

IN pursuance of the provisions of the Roads Act 1993, the road hereunder described is closed and the land comprised therein ceases to be public road and the rights of passage and access that previously existed in relation to the road are extinguished. Upon closing, title to the land, comprising the former public road, vests in the body specified in the Schedules hereunder.

TONY KELLY, M.L.C., Minister for Lands

SCHEDULE 1

Description

Parish – Corang; County: – St Vincent; Land District: – Palerang; L.G.A. – Braidwood

Lot 1, DP 1112224 (not being land under the Real Property Act).

File No.: GB05 H 386:JK.

Note: On closing, the title for the land in Lot 1, DP 1112224 remains vested in the State of New South Wales as Crown Land

SCHEDULE 2

Description

Parish – Breadalbane; County – Argyle; Land District – Goulburn; L.G.A. – Goulburn Mulwaree

Lot 5, DP 1106501 (not being land under the Real Property Act).

FILE No.: GB04 H 664/2:JK.

Note: On closing, the title for the land in Lot 5, DP 1106501 remains vested in the State of New South Wales as Crown Land.

GRAFTON OFFICE

76 Victoria Street (Locked Bag 10), Grafton NSW 2460 Phone: (02) 6640 3400 Fax: (02) 6642 5375

APPOINTMENT OF TRUST BOARD MEMBERS

PURSUANT to section 93 of the Crown Lands Act 1989, the persons whose names are specified in Column 1 of the Schedule hereunder, are appointed for the terms of office specified thereunder, as members of the trust board for the reserve trust specified opposite thereto in Column 2, which has been established and appointed as trustee of the reserve referred to opposite thereto in Column 3 of the Schedule.

TONY KELLY, M.L.C., Minister for Lands

SCHEDULE

Column I
Patrick Joseph
MORRISEY
(new member),
Gabrielle
CONRAD
(new member),
John Linley
HELLMERS

(re-appointment),

Alan GOLDSTEIN (re-appointment), Valerie June HODGSON (re-appointment), Kevin James VIRGEN (re-appointment).

Column 2 Column 3

Byrangery Grass (R140088) Reserve Trust. Public Purp protecti

Reserve No.: 140088.
Public Purpose: Environmental protection.

Notified: 13 April 1995. File No.: GF95 R 35.

Term of Office

For a term commencing 26 July 2007 and expiring 25 July 2012.

HAY OFFICE

126 Lachlan Street (PO Box 182), Hay NSW 2711 Phone: (02) 6990 1800 Fax: (02) 6993 1135

NOTIFICATION OF CLOSING OF PUBLIC ROAD

IN pursuance of the provisions of the Roads Act 1993, the road hereunder described is closed and the land comprised therein ceases to be a public road and the rights of passage and access that previously existed in relation to the road are extinguished. On road closure, title to the land comprising the former public road vests in the body specified in the Schedule hereunder.

TONY KELLY, M.L.C., Minister for Lands

SCHEDULE

Description

Land District of Yanco; Council of Leeton

Lot 1 of DP 1113503, Parish of Tenningerie, County of Cooper.

File No.: GH05 H 171.

Note: On closing, title for the land comprised in Lot 1 remains vested in the Leeton Shire Council as

operational land.

MAITLAND OFFICE

Corner Newcastle Road and Banks Street (PO Box 6), East Maitland NSW 2323 Phone: (02) 4937 9300 Fax: (02) 4934 2252

PLAN OF MANAGEMENT FOR A CROWN RESERVE BEING PIONEER DAIRIES TRUST AT TUGGERAH UNDER PART 5 DIVISION 6 OF THE CROWN LANDS ACT 1989 AND CROWN LANDS REGULATION 2006

A draft plan of management has been prepared for the Crown Reserve being the Pioneer Dairies Reserve, described hereunder which is under the Trust management of the Lands Administration Ministerial Corporation administered by the Department of Lands.

Inspection of the draft plan is available to view on the Lands website www.lands.nsw.gov.au, Wyong City Council, 16 Hely Street, Wyong; Tuggerah Public Library, Westfield; the Offices of Wycare, 175 Pollock Avenue, Wyong and the Maitland Lands Office, Cnr Newcastle Road and Banks Street, East Maitland.

Representations are invited from the public on the draft plan. The draft plan will be on exhibition until 16 July 2007. Submissions will be received up until 4:00 p.m., 27 August 2007 and should be sent to The Program Manager, Department of Lands, PO Box 6, East Maitland NSW 2323. For additional details contact Mr Rob Micheli on 4937 9343.

TONY KELLY, M.L.C., Minister for Lands

Description of Reserves

Land District – Gosford; L.G.A. – Wyong; Parish – Tuggerah; County – Northumberland

Reserve R1003002 for public recreation and coastal environmental protection, notified 22 June 2001, being Lot 31, DP 1096069.

File No.: MD05 R 15.

ADDITION TO RESERVED CROWN LAND

PURSUANT to section 88 of the Crown Lands Act 1989, the Crown Land specified in Column 1 of the Schedule hereunder, is added to the reserved land specified opposite thereto in Column 2 of the Schedule.

TONY KELLY, M.L.C., Minister for Lands

SCHEDULE

Column 2

Column 1

Land District: Newcastle.
Local Government Area:
Lake Macquarie City
Council.
Locality: Hillsborough.
Lot 1, DP No. 1106068,
Parish Kahibah,
County Northumberland.
Area: 6000 square metres.

File No.: MD87 R 46/4.

Reserve No.: 88601.
Public Purpose: Public recreation.
Notified: 19 May 1972.
Lot 2072, DP No. 1072365,
Parish Kahibah,
County Northumberland;
Lot 2069, DP No. 48501,
Parish Kahibah,

County Northumberland. New Area: 57.03 hectares.

MOREE OFFICE

Frome Street (PO Box 388), Moree NSW 2400 Phone: (02) 6752 5055 Fax: (02) 6752 1707

NOTIFICATION OF CLOSING OF A ROAD

IN pursuance of the provisions of the Roads Act 1993, the road hereunder described is closed and the land comprised therein ceases to be public road and the rights of passage and access that previously existed in relation to this road is extinguished.

TONY KELLY, M.L.C., Minister for Lands

Description

Land District – Narrabri; Council – Narrabri Shire Council; Parish – Merah North; County – Jamison

Lot 1 in DP 1114271, Parish Merah North, County Jamison.

File No.: ME03 H 236.

Note: Upon closure the land remains vested in the Crown as Crown Land.

NOWRA OFFICE

5 O'Keefe Avenue (PO Box 309), Nowra NSW 2541 Phone: (02) 4428 6900 Fax: (02) 4428 6988

NOTIFICATION OF CLOSING OF PUBLIC ROAD

IN pursuance of the provisions of the Roads Act 1993, the road hereunder described is closed and the land comprised therein ceases to be public road and the rights of passage and access that previously existed in relation to the road are extinguished.

TONY KELLY, M.L.C., Minister for Lands

Description

Parish – Tantawangalo; County – Auckland; Land District – Bega; L.G.A. – Bega Valley

Lot 1 in DP 1112165 at Tantawangalo subject to an easement for electricity purposes created by DP 1112165.

File No.: NA05 H 236.

Note: On closing, the land will remain vested in the State of New South Wales as Crown Land.

ORANGE OFFICE

92 Kite Street (PO Box 2146), Orange NSW 2800 Phone: (02) 6391 4300 Fax: (02) 6362 3896

NOTIFICATION OF CLOSING OF PUBLIC ROAD

IN pursuance of the provisions of the Roads Act 1993, the road hereunder described is closed and the land comprised therein ceases to be a public road and the rights of passage and access that previously existed in relation to the road are extinguished. On road closing, title to the land comprising the former public road vests in the body specified in the Schedules hereunder.

TONY KELLY, M.L.C., Minister for Lands

SCHEDULE 1

Description

Parish – Collett; County – Ashburnham; Land District – Molong; Shire – Cabonne

Road Closed: Lot 1 in Deposited Plan 1114364 at Moorbel.

File No.: OE05 H 136.

Note: On closing, title to the land comprised in Lot 1 remains vest in the Crown as Crown Land.

SCHEDULE 2

Description

Parish – Coolamigal; County – Roxburgh; Land District – Bathurst; Shire – Lithgow

Road Closed: Lot 1 in Deposited Plan 1114234 at Portland.

File No.: OE05 H 200.

Note: On closing, title to the land comprised in Lot 1 remains vest in the Crown as Crown Land.

SCHEDULE 3

Description

Parish – Hartley; County – Cook; Land District – Lithgow; Shire – Lithgow

Road Closed: Lot 3 in Deposited Plan 1109464 at Hartley.

File No.: OE04 H 393.

Note: On closing, title to the land comprised in Lot 3 remains vest in the Crown as Crown Land.

SCHEDULE 4

Description

Parish – Peel; County – Roxburgh; Land District – Bathurst; Shire – Bathurst Regional

Road Closed: Lot 1 in Deposited Plan 1113821 at Peel.

File No.: OE86 H 655.

Note: On closing, title to the land comprised in Lot 1 remains vest in the Crown as Crown Land.

SYDNEY METROPOLITAN OFFICE

Level 12, Macquarie Tower, 10 Valentine Avenue, Parramatta 2150 (PO Box 3935, Parramatta NSW 2124)

Phone: (02) 8836 5300 Fax: (02) 8836 5365

ROADS ACT 1993

ORDER

Transfer of a Crown Road to a Council

IN pursuance of the provisions of section 151, Roads Act 1993, the Crown road specified in Schedule 1 is transferred to the roads Authority specified in Schedule 2 hereunder, as from the date of publication of this notice and as from that date the roads specified in Schedule 1 cease to be Crown roads.

TONY KELLY, M.L.C., Minister for Lands

SCHEDULE 1

Land District – Penrith; Local Government Area – Blue Mountains; Parish – Jamison; County – Cook

The part of Kent Street, Bullaburra, from Railway Parade extending north easterly to the northern boundary of the property known as 139 Kent Street, Bullaburra.

SCHEDULE 2

Roads Authority: Blue Mountains city Council.

File No.: 07/1802.

Council's Reference: Mr G. Price.

REVOCATION OF RESERVATION OF CROWN LAND

PURSUANT to section 90 of the Crown Lands Act 1989, the reservation of Crown Land specified in Column 1 of the Schedule hereunder, is revoked to the extent specified opposite thereto in Column 2 of the Schedule.

TONY KELLY, M.L.C., Minister for Lands

SCHEDULE

Column 1

Land District: Metropolitan. Local Government Area: Ryde City Council.

Locality: Ryde. Reserve No.: 37637.

Public Purpose: Preservation

of graves.

Notified: 7 May 1904. File No.: MN04 H 290/1. Column 2
The whole being Lot 1,
DRNo. 1005128

DP No. 1095128, Parish Hunters Hill,

County Cumberland, of an area of 448.9 square metres.

ESTABLISHMENT OF RESERVE TRUST

PURSUANT to section 92(1) of the Crown Lands Act 1989, the reserve trust specified in Column 1 of the Schedule hereunder, is established under the name stated in that Column and is appointed trustee of the reserves specified opposite thereto in Column 2 of the Schedule.

TONY KELLY, M.L.C., Minister for Lands

SCHEDULE

Column 1 Column 2

Yarrawarrah Community Reser Hall Reserve Trust. Public

Reserve No.: 65698. Public Purpose: Public Hall. Notified: 20 December 1935.

Reserve No.: 89364. Public Purpose: Children's

playground.

Notified: 31 January 1975. File No.: MN03 R 33.

APPOINTMENT OF CORPORATION TO MANAGE RESERVE TRUST

PURSUANT to section 95 of the Crown Lands Act 1989, the corporation specified in Column 1 of the Schedule hereunder, is appointed to manage the affairs of the reserve trust specified opposite thereto in Column 2, which is trustee of the reserves referred to in Column 3.

TONY KELLY, M.L.C., Minister for Lands

SCHEDULE

Column 1 Column 2
Sutherland Yarrawarrah

Shire Council. Community Hall Reserve Trust.

Reserve No.: 65698.
Public Purpose: Public hall.
Notified: 20 December 1935.

Reserve No.: 89364. Public Purpose: Children's

playground.

Column 3

Notified: 31 January 1975. File No.: MN03 R 33.

ROADS ACT 1993

ORDER

Transfer of a Crown Road to a Council

IN pursuance of the provisions of section 151, Roads Act 1993, the Crown road specified in Schedule 1 is transferred to the Roads Authority specified in Schedule 2 hereunder, as from the date of publication of this notice and as from that date the roads specified in Schedule 1 cease to be Crown roads.

TONY KELLY, M.L.C., Minister for Lands

SCHEDULE 1

Land District – Metropolitan; Local Government Area – Blacktown; Parish – Prospect; County – Cumberland

- (1) The full extent of School Parade, Doonside from its western intersection with Kildare Road to its eastern intersection with Kildare Road, Doonside.
- (2) The part of Doonside Road, Doonside from the intersection with Kildare Road extending south easterly to the intersection with Bungarribee Road.

- (3) The portion of Bungarribee Road, Doonside from Doonside Road extending easterly to the north western corner of Lot 629, DP 28022.
- (4) The part of Birdwood Avenue, Doonside from the south western corner of Lot 26, DP 634985 extending easterly to the north eastern corner of Lot 9, DP 865755.
- (5) The part of Kildare Road, Doonside from Doonside Road extending easterly to the south eastern corner of Lot 258, DP 752051.
- (6) The part of Rosenthal Street from the intersection with Bungarribee Road extending northerly to the intersection with Perigee Close, Doonside.
- (7) The northern most part of Rosenthal Street from the south eastern corner of Lot 73, DP 700507 extending northerly to the southern boundary of the Main Western Railway.

SCHEDULE 2

Roads Authority: Blacktown City Council.

File No.: 07/1892.

Councils Reference: Mr R. Radd.

TAMWORTH OFFICE

25-27 Fitzroy Street (PO Box 535), Tamworth NSW 2340 Phone: (02) 6764 5100 Fax: (02) 6766 3805

ROADS ACT 1993

ORDER

Transfer of Crown Road to Council

IN pursuance of provisions of section 151, Roads Act 1993, the Crown public roads specified in Schedule 1 are transferred to the Roads Authority specified in Schedule 2 hereunder, as from the date of publication of this notice and as from that date, the roads specified in Schedule 1 cease to be Crown public road.

TONY KELLY, M.L.C., Minister for Lands

SCHEDULE 1

Parish – Dight; County – Buckland; Land District – Gunnedah; L.G.A. – Gunnedah Shire Council

Crown public road described as part north of Lot 78 and 84 in DP 751013 (south half 20m wide); road part north of unsurveyed Crown Land for classification (south half 20m wide); road north of Lot 7003 in DP 1062646 being Reserve 54449 for travelling stock route.

SCHEDULE 2

Roads Authority: Gunnedah Shire Council.

File Nos: TH05 H 98 a nd TH80 H 78.

SCHEDULE 1

Parish – North Barraba and Tiabundie; County – Darling; Land District – Tamworth; L.G.A. – Tamworth Regional Council

Crown public road described as within Lot 238 in DP 131786; Lot 2 in DP 415633; Lot 153 in DP 752197 and within Lots 6 and 11 in DP 752200.

SCHEDULE 2

Roads Authority: Tamworth Regional Council.

File Nos: TH89 H 135 and TH86 H 141.

TAREE OFFICE

98 Victoria Street (PO Box 440), Taree NSW 2430 Phone: (02) 6591 3500 Fax: (02) 6552 2816

DRAFT ASSESSMENT OF LAND UNDER PART 3 OF THE CROWN LANDS ACT 1989 AND CROWN LANDS REGULATION 2006

THE Minister for Lands has prepared a draft land assessment for the Crown Land described hereunder.

Inspection of this draft assessment can be made at the Department of Lands, 98 Victoria Street, Taree and at the Offices of Kempsey Shire Council during normal business hours and on the Lands Department website at www.lands. nsw.gov.au > Crown Lands > Crown Land Assessments.

Representations are invited from the public on the draft assessment. These may be made in writing for a period commencing from 13 July 2007 to 10 August 2007 and should be sent to the Team Leader, Land Management, Department of Lands, PO Box 440, Taree NSW 2430. Telephone enquiries should be directed to the Taree office on (02) 6591 3503.

TONY KELLY, M.L.C., Minister for Lands

Description

Approximately 0.8 hectares of Crown Land fronting Kinchela Creek Road (Right Bank), Kinchela, located approximately 15 kilometres north-east of Kempsey, Parish of Kinchela, County of Macquarie.

Reason: To determine appropriate future land use and management options including possible sale of the Crown Land.

Contact Officer: Mr Glenn Barrett.

File No.: TE80 H 39.

DRAFT ASSESSMENT OF LAND UNDER PART 3 OF THE CROWN LANDS ACT 1989 AND CROWN LANDS REGULATION 2006

THE Minister for Lands has prepared a draft land assessment for the Crown Land described hereunder.

Inspection of this draft assessment can be made at the Department of Lands, 98 Victoria Street, Taree and at the Offices of Port Macquarie - Hastings Council during normal business hours and on the Lands Department website at www.lands.nsw.gov.au > Crown Land > Crown Land Assessments.

Representations are invited from the public on the draft assessment. These may be made in writing for a period commencing from 13 July 2007 to 10 August 2007 and should be sent to the Team Leader, Land Management, Department of Lands, PO Box 440, Taree NSW 2430. Telephone enquiries should be directed to the Taree office on (02) 6591 3503.

TONY KELLY, M.L.C., Minister for Lands

Description

Approximately 4800 square metres of Crown Land between Bold and Lord Streets, Laurieton, Parish of Camden Haven, County of Macquarie.

Reason: To determine appropriate future land use and management options of the Crown Land.

Contact Officer: Mr Glenn Barrett.

File No.: TE83 H 135.

NOTIFICATION OF CLOSING OF PUBLIC ROAD

IN pursuant of the provisions of the Roads Act 1993, the road hereunder described is closed and the land comprised therein ceases to be a public road and the rights of passage and access that previously existed in relation to the road are extinguished.

TONY KELLY, M.L.C., Minister for Lands

Description

Land District – Kempsey; Local Government Area – Kempsey

Road Closed: Lot 1, DP 1113816 at Millbank, Parish of Hickey, County of Dudley.

File No.: TE05 H 58.

On closing, the land within Lot 1 remains vested in the State of New South Wales as Crown Land.

Note: Lot 1 is subject to an Easement for Overhead Powerlines 20 wide (over whole width of closed road).

ROADS ACT 1993

ORDER

Transfer of Crown Public Road to a Council

IN pursuant of the provisions of section 151, Roads Act 1993, the Crown public road specified in Schedule 1 is transferred to the Roads Authority specified in Schedule 2 hereunder, as from the date of publication of this notice and as from that date, the road specified in Schedule 1 cease to be Crown public road.

TONY KELLY, M.L.C., Minister for Lands

SCHEDULE 1

County – Macquarie; Land District – Port Macquarie; Local Government Area – Port Macquarie Hastings Council

Crown public road being part of Thrumster Street on the northern boundary of Lot 102, DP 1106752 and Lot 2, DP 1108055 in the Parish of Macquarie.

SCHEDULE 2

Roads Authority: Port Macquarie Hastings Council.

File No.: TE03 H 108.

WESTERN REGION OFFICE

45 Wingewarra Street (PO Box 1840), Dubbo NSW 2830

Phone: (02) 6883 3000 Fax: (02) 6883 3099

ALTERATION OF PURPOSE/CONDITIONS OF A WESTERN LANDS LEASE

IT is hereby notified that in pursuance of the provisions of section 18J, Western Lands Act 1901, the purpose and conditions of the undermentioned Western Lands Lease have been altered as shown.

TONY KELLY, M.L.C., Minister for Lands

Administrative District – Wilcannia; Shire – Central Darling; Parishes – Arabi and Tilpa; County – Killara

The purpose/conditions of Western Lands Lease 14393, being the land contained within Folio Identifier 3/1092567 has been altered from "Grazing, Farm Tourism, Film Making and Recreational Hunting" to "Grazing, Farm Tourism, Film Making, Recreational Hunting and Cultivation" effective from 9 July 2007.

As a consequence of the alteration of purpose/conditions rent will be assessed annually in line with the Western Lands Act 1901 and Regulations.

The lease conditions have been altered by the inclusion of the special conditions following.

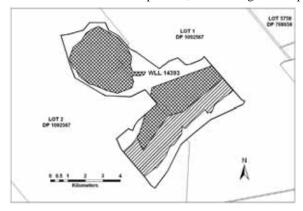
SPECIAL CONDITIONS ATTACHED TO WESTERN LANDS LEASE 14393

- The lessee shall only conduct irrigated cultivation within the area of 1,777 hectares indicated by cross hatching on the diagram hereunder. Any other cultivation outside this area will only be allowable with the consent of the Commissioner or the Minister.
- The lessee shall only conduct cultivation after receding floodwaters within the area of 805 hectares indicated by hatching on the diagram hereunder. Any other cultivation outside this area will only be allowable with the consent of the Commissioner or the Minister.
- 3. Cultivation after receding floodwaters may only be carried out in the year in which receding floodwaters provide soil moisture. Cropping frequency is limited to a single sowing after a receding floodwaters event.
- 4. The lessee shall not clear any native vegetation or remove any timber within the areas shown on the diagram hereunder unless written approval has been granted by the Western Catchment Management Authority.
- 5. The lessee shall comply with the provisions of the Protection of the Environment Operations Act 1997, particularly in relation to disposal of tailwaters or waters which may be contaminated with fertiliser, herbicide or pesticide or similar chemicals.
- The lessee shall ensure that cultivation and associated activities do not interfere with any road formation within the allowable area.
- 7. Incised drainage lines, other than man made structures, which carry water after storms shall be left uncultivated in the channels and for a distance of at least 20 metres on either side of the banks of the channels except when the Commissioner specifies otherwise.
- 8. Aboriginal sites are protected under the National Parks and Wildlife Act 1974, and are extremely vulnerable to many kinds of agricultural development.

Should any Aboriginal archaeological relics or sites be uncovered during the proposed works, work is to cease immediately. The lessee must consider the requirements of the National Parks and Wildlife Act 1974, with regard to Aboriginal relics. Under Section 90 it is an offence to damage or destroy relics without prior consent of the Director–General of the Department of Environment and Conservation.

If an Aboriginal site is found in this area, the subject of this consent, the activity must cease until the consent holder has notified the Department of Environment and Conservation of the existence of the Aboriginal site. Contact details are: The Manager, Cultural Heritage Unit, Department of Environment and Conservation, Phone (02) 6883 5324 or at 58-62 Wingewarra Street, Dubbo.

- 9. Stubble shall be retained on the soil surface and shall not be burnt, except with the approval of the Commissioner or his delegate. Where such approval is granted and stubble burning is carried out with the approval as per requirements of the NSW Rural Fire Services.
- 10. The lessee shall establish windbreaks at his/her own expense as may be ordered by the Commissioner to provide adequate protection of the soil.
- 11. Sandhills and other soils with a surface texture of loamy sand or coarser shall be left uncultivated unless specifically approved by the Commissioner.
- 12. Texture Contrast (or Duplex) soils are soil types which have a sandy to loamy topsoil abruptly overlying a clay subsoil and are prone to scalding (producing claypans and hummocks). Land within 60 metres of any texture contrast or duplex soil area shall not be cultivated except under guidance of the Department of Natural Resources.
- 13. The lessee shall undertake any appropriate measures, at his/her own expense, ordered by the Commissioner to rehabilitate any degraded cultivated areas.
- 14. The lessee shall undertake any fuel management and/or provision of fire trail access in accordance with fire mitigation measures to the satisfaction of the NSW Rural
- 15. Cultivation and cropping are not to alter the natural flood regime. Crops are not to be protected by levees.
- 16. The lessee must ensure that if cotton is to be grown on the 1,777 hectares approved for irrigation, only a maximum of two cotton crops can be grown on any one area in any six consecutive years. During other years the area may be fallowed or sown to pasture, fodder or grain crops.



Department of Planning



Baulkham Hills Local Environmental Plan 2005 (Amendment No 10)

under the

Environmental Planning and Assessment Act 1979

I, the Minister for Planning, make the following local environmental plan under the *Environmental Planning and Assessment Act 1979*. (P99/00091/S69)

FRANK SARTOR, M.P., Minister for Planning

e06-199-37.p02 Page 1

Clause 1

Baulkham Hills Local Environmental Plan 2005 (Amendment No 10)

Baulkham Hills Local Environmental Plan 2005 (Amendment No 10)

under the

Environmental Planning and Assessment Act 1979

1 Name of plan

This plan is Baulkham Hills Local Environmental Plan 2005 (Amendment No 10).

2 Aims of plan

The aims of this plan are:

- (a) to enable urban development within part of the area at Kellyville known as the Balmoral Road Release Area, and
- (b) to create sustainable residential neighbourhoods consisting of a mix of housing types including single detached dwellings, dual occupancies, villas, town-houses, shop-top housing and apartment buildings, and
- (c) to specify development that is permissible within the Residential 2 (b1) Zone of the *Baulkham Hills Local Environmental Plan* 2005.

3 Land to which plan applies

This plan applies to:

- (a) in relation to the amendments made by Schedule 1 [1], [2] and [6]—part Lots 35–39, DP 10702, part Lots 12–17, DP 17213, part Lot 1, DP 611501, part Lot 1, DP 538931 and part Lot 1, DP 543935, Kellyville, as shown on the map marked "Baulkham Hills Local Environmental Plan 2005 (Amendment No 10)" deposited in the office of Baulkham Hills Shire Council, and
- (b) in relation to the amendments made by Schedule 1 [3]–[5]—all land in the Residential 2 (b1) Zone of the *Baulkham Hills Local Environmental Plan 2005*.

4 Amendment of Baulkham Hills Local Environmental Plan 2005

Baulkham Hills Local Environmental Plan 2005 is amended as set out in Schedule 1.

Baulkham Hills Local Environmental Plan 2005 (Amendment No 10)

Amendments Schedule 1

Schedule 1 Amendments

(Clause 4)

[1] Clause 5 Definitions

Omit "purple-coloured or" from the definition of *development site* in clause 5 (1).

[2] Clause 5 (1), definition of "the map"

Insert in appropriate order:

Baulkham Hills Local Environmental Plan 2005 (Amendment No 10)

[3] Clause 13 Zone objectives and zoning controls

Omit "convenience stores;" from item 3 of the matter relating to Zone 2 (b1) in the Table to the clause.

[4] Clause 13, Table

Omit "1" and "0.6", wherever occurring, from item 3 of the matter relating to Zone 2 (b1).

Insert instead "0.5".

[5] Clause 13, Table

Insert "convenience stores;" after "apartment buildings;" in item 4 of the matter relating to Zone 2 (b1).

[6] Clause 58 Cumberland Plain Woodland Development Site

Omit the clause.



Berrigan Local Environmental Plan 1992 (Amendment No 6)

under the

Environmental Planning and Assessment Act 1979

I, the Minister for Planning, make the following local environmental plan under the *Environmental Planning and Assessment Act 1979*. (QUE0000227/PC)

FRANK SARTOR, M.P., Minister for Planning

e07-040-09.p01 Page 1

Clause 1

Berrigan Local Environmental Plan 1992 (Amendment No 6)

Berrigan Local Environmental Plan 1992 (Amendment No 6)

under the

Environmental Planning and Assessment Act 1979

1 Name of plan

This plan is Berrigan Local Environmental Plan 1992 (Amendment No 6).

2 Aims of plan

This plan aims to rezone the land to which this plan applies to Zone No 2 (v) (Village or Urban Zone) under *Berrigan Local Environmental Plan 1992*.

3 Land to which plan applies

This plan applies to land situated in the local government area of Berrigan, being certain land at Tocumwal and Barooga, as shown edged heavy black and lettered "V" on Sheets 1 and 2, respectively, of the map marked "Berrigan Local Environmental Plan 1992 (Amendment No 6)" deposited in the office of Berrigan Shire Council.

4 Amendment of Berrigan Local Environmental Plan 1992

Berrigan Local Environmental Plan 1992 is amended by inserting in appropriate order in the definition of *the map* in clause 5 (1) the following words:

Berrigan Local Environmental Plan 1992 (Amendment No 6)



Lake Macquarie Local Environmental Plan 2004 (Amendment No 10)

under the

Environmental Planning and Assessment Act 1979

I, the Minister for Planning, make the following local environmental plan under the *Environmental Planning and Assessment Act 1979*. (NEW0000259/S69)

FRANK SARTOR, M.P., Minister for Planning

e05-310-33.p01 Page 1

Clause 1

Lake Macquarie Local Environmental Plan 2004 (Amendment No 10)

Lake Macquarie Local Environmental Plan 2004 (Amendment No 10)

under the

Environmental Planning and Assessment Act 1979

1 Name of plan

This plan is Lake Macquarie Local Environmental Plan 2004 (Amendment No 10).

2 Aims of plan

This plan aims to rezone land from Zone 10 Investigation Zone to Zone 2 (1) Residential Zone to allow residential development on the land.

3 Land to which plan applies

This plan applies to Lot 9, DP 244002 and Lot 358, DP 755242, as shown edged heavy black on the map marked "Lake Macquarie Local Environmental Plan 2004 (Amendment No 10)" deposited in the office of the Council of the City of Lake Macquarie.

4 Amendment of Lake Macquarie Local Environmental Plan 2004

Lake Macquarie Local Environmental Plan 2004 is amended by inserting in appropriate order in the definition of *the map* in the Dictionary the following words:

Lake Macquarie Local Environmental Plan 2004 (Amendment No 10)



under the

Environmental Planning and Assessment Act 1979

I, the Minister for Planning, make the following local environmental plan under the *Environmental Planning and Assessment Act 1979*. (Q03/00268/S69)

FRANK SARTOR, M.P., Minister for Planning

e04-175-09.p04 Page 1

Clause 1

Queanbeyan Local Environmental Plan 1998 (Amendment No 38)

Queanbeyan Local Environmental Plan 1998 (Amendment No 38)

under the

Environmental Planning and Assessment Act 1979

1 Name of plan

This plan is Queanbeyan Local Environmental Plan 1998 (Amendment No 38).

2 Aims of plan

This plan aims to amend Queanbeyan Local Environmental Plan 1998 as follows:

- (a) to identify certain buildings (or other structures), places and archaeological sites as heritage items,
- (b) to extend the boundaries of the existing heritage conservation areas and merge them into one heritage conservation area (namely, the Queanbeyan Heritage Conservation Area),
- (c) to replace the existing heritage provisions and heritage definitions with heritage provisions and relevant definitions set out in the standard instrument contained in the *Standard Instrument (Local Environmental Plans) Order* 2006,
- (d) to make other consequential amendments, including the addition of a savings provision relating to certain development applications.

3 Land to which plan applies

This plan applies to all land under *Queanbeyan Local Environmental Plan 1998*.

4 Amendment of Queanbeyan Local Environmental Plan 1998

Queanbeyan Local Environmental Plan 1998 is amended as set out in Schedule 1.

Amendments Schedule 1

Schedule 1 Amendments

(Clause 4)

[1] Clause 2 Aims and general objectives of plan

Omit ", archaeological and natural heritage" from clause 2 (b). Insert instead "and archaeological heritage".

[2] Clause 5 Dictionary

Omit clause 5 (3). Insert instead:

(3) Notes included in this plan do not form part of this plan.

[3] Part 12

Omit the Part. Insert instead:

Part 12 Heritage conservation

56 Heritage conservation

(1) Objectives

The objectives of this clause are:

- (a) to conserve the environmental heritage of the City of Queanbeyan, and
- (b) to conserve the heritage significance of heritage items and heritage conservation areas including associated fabric, settings and views, and
- (c) to conserve archaeological sites, and
- (d) to conserve places of Aboriginal heritage significance.

(2) Requirement for consent

Development consent is required for any of the following:

- (a) demolishing or moving a heritage item or a building, work, relic or tree within a heritage conservation area,
- (b) altering a heritage item or a building, work, relic, tree or place within a heritage conservation area, including (in the case of a building) making changes to the detail, fabric, finish or appearance of its exterior,
- (c) altering a heritage item that is a building, by making structural changes to its interior,

Schedule 1 Amendments

- (d) disturbing or excavating an archaeological site while knowing, or having reasonable cause to suspect, that the disturbance or excavation will or is likely to result in a relic being discovered, exposed, moved, damaged or destroyed,
- (e) disturbing or excavating a heritage conservation area that is a place of Aboriginal heritage significance,
- (f) erecting a building on land on which a heritage item is located or that is within a heritage conservation area,
- (g) subdividing land on which a heritage item is located or that is within a heritage conservation area.

(3) When consent not required

However, consent under this clause is not required if:

- (a) the applicant has notified the consent authority of the proposed development and the consent authority has advised the applicant in writing before any work is carried out that it is satisfied that the proposed development:
 - (i) is of a minor nature, or is for the maintenance of the heritage item, archaeological site, or a building, work, relic, tree or place within a heritage conservation area, and
 - (ii) would not adversely affect the significance of the heritage item, archaeological site or heritage conservation area, or
- (b) the development is in a cemetery or burial ground and the proposed development:
 - (i) is the creation of a new grave or monument, or excavation or disturbance of land for the purpose of conserving or repairing monuments or grave markers, and
 - (ii) would not cause disturbance to human remains, relics, Aboriginal objects in the form of grave goods, or to a place of Aboriginal heritage significance, or
- (c) the development is limited to the removal of a tree or other vegetation that the Council is satisfied is a risk to human life or property, or
- (d) the development is exempt development.

Amendments Schedule 1

(4) Heritage impact assessment

The consent authority may, before granting consent to any development on land:

- (a) on which a heritage item is situated, or
- (b) within a heritage conservation area, or
- (c) within the vicinity of land referred to in paragraph (a) or (b),

require a heritage impact statement to be prepared that assesses the extent to which the carrying out of the proposed development would affect the heritage significance of the heritage item or heritage conservation area concerned.

(5) Heritage conservation management plans

The consent authority may require, after considering the significance of a heritage item and the extent of change proposed to it, the submission of a heritage conservation management plan before granting consent under this clause.

(6) Archaeological sites

The consent authority must, before granting consent under this clause to the carrying out of development on an archaeological site (other than land listed on the State Heritage Register or to which an interim heritage order applies):

- (a) notify the Heritage Council of its intention to grant consent, and
- (b) take into consideration any response received from the Heritage Council within 28 days after the notice is sent.

(7) Places of Aboriginal heritage significance

The consent authority must, before granting consent under this clause to the carrying out of development in a place of Aboriginal heritage significance:

- (a) consider the effect of the proposed development on the heritage significance of the place and any Aboriginal object known or reasonably likely to be located at the place, and
- (b) notify the local Aboriginal communities (in such way as it thinks appropriate) about the application and take into consideration any response received within 28 days after the notice is sent.

Schedule 1 Amendments

(8) Demolition of item of State significance

The consent authority must, before granting consent for the demolition of a heritage item identified in Schedule 4 as being of State heritage significance (other than an item listed on the State Heritage Register or to which an interim heritage order under the *Heritage Act 1977* applies):

- (a) notify the Heritage Council about the application, and
- (b) take into consideration any response received within 28 days after the notice is sent.

(9) Conservation incentives

The consent authority may grant consent to development for any purpose of a building that is a heritage item, or of the land on which such a building is erected, even though development for that purpose would otherwise not be allowed by this plan if the consent authority is satisfied that:

- (a) the conservation of the heritage item is facilitated by the granting of consent, and
- (b) the proposed development is in accordance with a heritage conservation management plan that has been approved by the consent authority, and
- (c) the consent to the proposed development would require that all necessary conservation work identified in the heritage conservation management plan is carried out, and
- (d) the proposed development would not adversely affect the heritage significance of the heritage item, including its setting, and
- (e) the proposed development would not have any significant adverse effect on the amenity of the surrounding area.

57 Saving of development applications under former Part 12

Part 12, as in force immediately before the commencement of *Queanbeyan Local Environmental Plan 1998 (Amendment No 38)*, continues to apply to any development application made under the former Part if the application was made but not finally determined before that commencement.

[4] Schedule 1 Dictionary

Omit the definitions of archaeological site, heritage conservation area, heritage item, heritage significance, natural heritage and potential archaeological site.

Amendments Schedule 1

[5] Schedule 1

Insert in alphabetical order:

Aboriginal object means any deposit, object or other material evidence (not being a handicraft made for sale) relating to the Aboriginal habitation of an area of New South Wales, being habitation before or concurrent with (or both) the occupation of that area by persons of non-Aboriginal extraction, and includes Aboriginal remains.

archaeological site means the site (as shown on the Heritage Map and listed in Schedule 4) of one or more relics.

curtilage, in relation to a heritage item or conservation area, means the area of land (including land covered by water) surrounding a heritage item, a heritage conservation area, or building, work or place within a heritage conservation area, which contributes to its heritage significance.

demolish, in relation to a heritage item, or a building, work, relic or tree within a heritage conservation area, means wholly or partly destroy, dismantle or deface the heritage item or the building, work, relic or tree.

heritage conservation area means:

- (a) an area of land that is shown as a heritage conservation area on the Heritage Map (including any heritage items situated on or within that conservation area), or
- (b) a place of Aboriginal heritage significance shown on the Heritage Map.

heritage conservation management plan means a document prepared in accordance with guidelines prepared by the Department of Planning that documents the heritage significance of an item, place or heritage conservation area and identifies conservation policies and management mechanisms that are appropriate to enable that significance to be retained.

heritage impact statement means a document consisting of:

- (a) a statement demonstrating the heritage significance of a heritage item, archaeological site, place of Aboriginal heritage significance or other heritage conservation area, and
- (b) an assessment of the impact that proposed development will have on that significance, and
- (c) proposals for measures to minimise that impact.

Schedule 1 Amendments

heritage item means a building, work, archaeological site, tree, place or Aboriginal object specified in an inventory of heritage items that is available at the office of the Council and the site and nature of which is described in Schedule 4 (and shown on the Heritage Map).

Heritage Map means the Queanbeyan Local Environmental Plan 1998 Heritage Map.

heritage significance means historical, scientific, cultural, social, archaeological, architectural, natural or aesthetic value.

local heritage significance, in relation to a place, building, work, archaeological site, tree or precinct, means its heritage significance to an area.

maintenance, in relation to a heritage item or a building, work, archaeological site, tree or place within a heritage conservation area, means ongoing protective care. It does not include the removal or disturbance of existing fabric, alterations, such as carrying out extensions or additions, or the introduction of new materials or technology.

place of Aboriginal heritage significance means an area of land shown on the Heritage Map that is:

- (a) the site of one or more Aboriginal objects or a place that has the physical remains of pre-European occupation by, or is of contemporary significance to, the Aboriginal people. It can (but need not) include items and remnants of the occupation of the land by Aboriginal people, such as burial places, engraving sites, rock art, midden deposits, scarred and sacred trees and sharpening grooves, or
- (b) a natural Aboriginal sacred site or other sacred feature. It includes natural features such as creeks or mountains of long-standing cultural significance, as well as initiation, ceremonial or story places or areas of more contemporary cultural significance.

relic means any deposit, object or other material evidence of human habitation:

- (a) that relates to the settlement of the area of the City of Queanbeyan, not being Aboriginal settlement, and
- (b) that is more than 50 years old, and
- (c) that is a fixture or is wholly or partly within the ground.

Amendments Schedule 1

[6] Schedule 4

Omit the Schedule. Insert instead:

Schedule 4 Environmental heritage

(Clause 56)

Note.

An asterisk (*) indicates the heritage item is an archaeological site and a hash (#) indicates the heritage item is listed on the State Heritage Register and is subject to the provisions of the *Heritage Act 1977*.

Column 2	Column 3	Column 4
Description	Address	Significance
H2: Open Air Motor Sport Track (shown on Sheet 3 of the Heritage Map)	Directly to the east of the Fraser Park Raceway complex	Local
H5: Shed Ruins (shown on Sheet 3 of the Heritage Map)	On the southern bank of Jerrabomberra Creek	Local
H8: Sheep Dip (shown on Sheet 3 of the Heritage Map)	200 metres to the northeast of the Tralee Homestead complex	Local
H9: Tralee Landing Ground (shown on Sheet 3 of the Heritage Map)	Directly to the east of Tralee Homestead Complex	Local
Mount Jerrabomberra (shown edged heavy black on Sheet 5 of the Heritage Map)	Jerrabomberra Hill Road	Local
The Poplars, site of endangered button wrinkleworts <i>rutiodosis leptorhynchoides</i> (shown on Sheet 6 of the Heritage Map)	Near corner of Lanyon Drive and Tompsitt Drive	Local
Group of cottages	2–6 Alice Street	Local
Cottage	9 Alice Street	Local
House	12 Alice Street	Local
	H2: Open Air Motor Sport Track (shown on Sheet 3 of the Heritage Map) H5: Shed Ruins (shown on Sheet 3 of the Heritage Map) H8: Sheep Dip (shown on Sheet 3 of the Heritage Map) H9: Tralee Landing Ground (shown on Sheet 3 of the Heritage Map) Mount Jerrabomberra (shown edged heavy black on Sheet 5 of the Heritage Map) The Poplars, site of endangered button wrinkleworts rutiodosis leptorhynchoides (shown on Sheet 6 of the Heritage Map) Group of cottages Cottage	H2: Open Air Motor Sport Track (shown on Sheet 3 of the Heritage Map) H5: Shed Ruins (shown on Sheet 3 of the Heritage Map) H8: Sheep Dip (shown on Sheet 3 of the Heritage Map) H8: Sheep Dip (shown on Sheet 3 of the Heritage Map) H9: Tralee Landing Ground (shown on Sheet 3 of the Heritage Map) Mount Jerrabomberra (shown edged heavy black on Sheet 5 of the Heritage Map) The Poplars, site of endangered button wrinkleworts rutiodosis leptorhynchoides (shown on Sheet 6 of the Heritage Map) Group of cottages Complex Address Directly to the east of 200 metres to the northeast of the Tralee Homestead complex Directly to the east of Tralee Homestead Complex Near corner of Lanyon Drive and Tompsitt Drive

Page 9

Schedule 1 Amendments

Column 1	Column 2	Column 3	Column 4
Locality	Description	Address	Significance
Queanbeyan	Cottage	30 Atkinson Street	Local
Queanbeyan	Cottage	38 Atkinson Street	Local
Queanbeyan	House	57 Atkinson Street	Local
Queanbeyan	House known as "Coroda"	58 Atkinson Street	Local
Queanbeyan	"Sir Murray Tyrrell's Cottage"	11 Blundell Street	Local
Queanbeyan	"Cantle Cottage"	3 Booth Street	Local
Queanbeyan	"Gabriel's Cottage"	26 Booth Street	Local
Queanbeyan	Cottage	21 Buttle Street	Local
Queanbeyan	House	49 Cameron Road	Local
Queanbeyan	House	55 Cameron Road	Local
Queanbeyan	Duplex house	57–59 Cameron Road	Local
Queanbeyan	House	61 Cameron Road	Local
Queanbeyan	House known initially as "Mimosa" and now as "Karabar"	71 Cameron Road	Local
# Queanbeyan	Dwelling, part of complex known as "Kawaree"	50 Canberra Avenue	State
# Queanbeyan	"Byrne's Mill" (currently used partly as a restaurant)	55 Collett Street	State
# Queanbeyan	"Byrne's Mill" (currently used partly as a craft shop)	57 Collett Street	State
# Queanbeyan	House known as "Hibernia Lodge"	69 Collett Street	State
Queanbeyan	Cottage	72 Collett Street	Local
# Queanbeyan	Building (former hospital known as "Rusten House")	87–105 Collett Street	State

Amendments Schedule 1

Column 1	Column 2	Column 3	Column 4
Locality	Description	Address	Significance
Queanbeyan	Greek Orthodox Church	120 Collett Street (northeast corner of Campbell and Collett Streets)	Local
Queanbeyan	Remnant house	126 Collett Street	Local
Queanbeyan	Remnant house	145 Collett Street	Local
Queanbeyan	Cottage	5 Collins Street	Local
Queanbeyan	House	22 Collins Street	Local
* Queanbeyan	Limestone Kilns (shown as HS3 on Sheet 4 of the Heritage Map)	Land bounded by Cooma Street and Wickerslack Lane, known as the Gale Precinct	Local
* Queanbeyan	Scarred tree sites (shown as GP8 on Sheet 4 of the Heritage Map)	Land bounded by Cooma Street and Wickerslack Lane, known as the Gale Precinct	Local
* Queanbeyan	Site GP8 (shown on Sheet 4 of the Heritage Map)	Land bounded by Cooma Street and Wickerslack Lane, known as the Gale Precinct	Local
Queanbeyan	Remnant house	46 Cooma Street	Local
Queanbeyan	Remnant house	48 Cooma Street	Local
Queanbeyan	Remnant house	58 Cooma Street	Local
Queanbeyan	Cottages	22–24 Crawford Street	Local
Queanbeyan	Hotel Queanbeyan	63 Crawford Street	Local
Queanbeyan	Building	76 Crawford Street	Local
Queanbeyan	Queanbeyan Recreation and Leisure Centre	121–147 Crawford Street	Local
Queanbeyan	Cottage	11 and 13 Derrima Road	Local
Queanbeyan	Cottage	21 Derrima Road	Local
Queanbeyan	Cottage	23 Derrima Road	Local

Schedule 1 Amendments

Column 1	Column 2	Column 3	Column 4
Locality	Description	Address	Significance
Queanbeyan	House	25 Derrima Road	Local
Queanbeyan	House	35 Derrima Road	Local
Queanbeyan	House	82 Derrima Road	Local
Queanbeyan	Homestead known as "Langdene"	17 Donald Road	Local
Queanbeyan	Cottage	25 Donald Road	Local
Queanbeyan	Cottage	36 Donald Road	Local
Queanbeyan	House	38 Donald Road	Local
Queanbeyan	House	41 Donald Road	Local
Queanbeyan	House	43 Donald Road	Local
Queanbeyan	House	12 Early Street	Local
Queanbeyan	Riverside Cemetery	Erin Street	Local
Queanbeyan	Tourist information centre (former municipal chambers) Lazarus sundial World War I Memorial William Farrer Memorial	1–3 Farrer Place	Local
Queanbeyan	Queanbeyan and District Historical Society Museum	8 Farrer Place	Local
Queanbeyan	Queanbeyan Showground	19–41 Farrer Place	Local
Queanbeyan	Remnant house	2 Federal Avenue	Local
Queanbeyan	Homestead	15 Fergus Road	Local
Queanbeyan	Cottage	31 Fergus Road	Local
Queanbeyan	Building	19 Hayes Street	Local
Queanbeyan	Group of cottages	21–25 Hayes Street	Local
Queanbeyan	Group of houses	34–36 Hayes Street	Local
Queanbeyan	Bull's Cottage	24 Henderson Road	Local
Queanbeyan	Railway worker's cottage	37 Henderson Road	Local

Page 12

Amendments Schedule 1

Column 1	Column 2	Column 3	Column 4
Locality	Description	Address	Significance
# Queanbeyan	Queanbeyan Railway Station	43 Henderson Road	State
# Queanbeyan	Station Master's Cottage	47 Henderson Road	State
Queanbeyan	House	76 Henderson Road	Local
Queanbeyan	House	101 Henderson Road	Local
Queanbeyan	Group of houses	1 and 5 Hirst Avenue	Local
Queanbeyan	Houses	6 and 8 Hirst Avenue	Local
Queanbeyan	Group of houses	26–30 Hirst Avenue	Local
Queanbeyan	Suspension bridge	Isabella Street	Local
Queanbeyan	House	11 Isabella Street	Local
Queanbeyan	Public schoolhouse	35 Isabella Street	Local
Queanbeyan	St Benedict's Convent	39 Isabella Street	Local
Queanbeyan	Houses	4–6 Kathleen Street	Local
Queanbeyan	Building	17–19 Kathleen Street	Local
Queanbeyan	Group of dwellings	28–34 Kathleen Street	Local
Queanbeyan	Boer War Memorial	Lowe Street	Local
Queanbeyan	St Raphael's Roman Catholic Church and St Gregory's School complex	47–59 Lowe Street	Local
Queanbeyan	Ye Olde Kent Hotel	2 MacQuoid Street	Local
Queanbeyan	Cottage known as "Dog and Stile Inn"	11–13 MacQuoid Street	Local
Queanbeyan	St Gregory's Roman Catholic Church	15–21 MacQuoid Street	Local
Queanbeyan	Cottage	33 MacQuoid Street	Local
Queanbeyan	"Lazarus Cottage"	38 MacQuoid Street	Local
Queanbeyan	"Torpy's Cottage"	51 MacQuoid Street	Local
Queanbeyan	Group of semi-detached dwellings	70–80 MacQuoid Street	Local

Schedule 1 Amendments

Column 1	Column 2	Column 3	Column 4
Locality	Description	Address	Significance
Queanbeyan	"Glenrock Cottage"	26 Malcolm Road	Local
Queanbeyan	House	1 McEwan Street	Local
Queanbeyan	Remnant cottage	3 McKeahnie Street	Local
Queanbeyan	House	14 McKeahnie Street	Local
Queanbeyan	Cottage	8 Moore Street	Local
Queanbeyan	Cottage	15 Moore Street	Local
Queanbeyan	St Stephen's Presbyterian Church	2 Morisset Street	Local
Queanbeyan	"Furlong House"	15 Morisset Street	Local
Queanbeyan	House	32 Morton Street	Local
Queanbeyan	House	33 Morton Street	Local
Queanbeyan	"Mill Thorpe House"	7 Mowatt Street	Local
# Queanbeyan	Queanbeyan Rail Bridge (over Queanbeyan River)	East of Queanbeyan Railway Station	State
Queanbeyan	Cottage	26 Ross Road	Local
Queanbeyan	House	27 Ross Road	Local
Queanbeyan	House	29 Ross Road	Local
Queanbeyan	House	66 Ross Road	Local
Queanbeyan	House	88 Ross Road	Local
Queanbeyan	House	132 Ross Road	Local
Queanbeyan	Parish Hall—Anglican Parish of Queanbeyan	19 Rutledge Street	Local
# Queanbeyan	Christ Church Anglican Church group, including rectory, former school and first extension, church hall and landscape	39 Rutledge Street	State
Queanbeyan	House (former Kinkora Private Hospital)	5 Stornaway Road	Local
Queanbeyan	Houses	17–19 Stornaway Road	Local
Queanbeyan	House	39 Stornaway Road	Local

Page 14

Amendments Schedule 1

Column 1	Column 2	Column 3	Column 4
Locality	Description	Address	Significance
Queanbeyan	Group of houses	41–45 Stornaway Road	Local
Queanbeyan	Group of houses	51–55 Stornaway Road	Local
Queanbeyan	House	57 Stornaway Road	Local
Queanbeyan	House	59 Stornaway Road	Local
Queanbeyan	House	73 Stornaway Road	Local
Queanbeyan	House	75 Stornaway Road	Local
Queanbeyan	House	91 Stornaway Road	Local
Queanbeyan	House	95 Stornaway Road	Local
Queanbeyan	House	97 Stornaway Road	Local
Queanbeyan	House	99 Stornaway Road	Local
Queanbeyan	House	105 Stornaway Road	Local
Queanbeyan	House	31 Surveyor Street	Local
Queanbeyan	Houses	1 and 3 Symonds Street	Local
Queanbeyan	Houses	5 and 7 Symonds Street	Local
Queanbeyan	House	1 The Crescent	Local
Queanbeyan	House	9 The Crescent	Local
Queanbeyan	House	19 The Crescent	Local
Queanbeyan	House	43 The Crescent	Local
Queanbeyan	"O'Neill's Cottage"	6 Trinculo Place	Local
Queanbeyan	House	24 Uriarra Road	Local
Queanbeyan	House	44 Uriarra Road	Local
Queanbeyan	House	57–59 Uriarra Road	Local
Queanbeyan	House	96 Uriarra Road	Local
Queanbeyan	House	17 White Avenue	Local
Queanbeyan	House	27 White Avenue	Local
Queanbeyan	Group of houses	36–38 White Avenue	Local
Queanbeyan	Group of houses	37–41 White Avenue	Local

Schedule 1 Amendments

Column 1	Column 2	Column 3	Column 4
Locality	Description	Address	Significance
Queanbeyan	House	42 White Avenue	Local
Queanbeyan	House	47 White Avenue	Local
Queanbeyan	House	48 White Avenue	Local
Queanbeyan	House	10 Young Street	Local
Queanbeyan	House	14 Young Street	Local



Sutherland Shire Local Environmental Plan 2006 (Amendment No 3)

under the

Environmental Planning and Assessment Act 1979

I, the Minister for Planning, make the following local environmental plan under the *Environmental Planning and Assessment Act 1979*. (S07/00741/PC)

FRANK SARTOR, M.P., Minister for Planning

e2007-108-28.d03 Page 1

Sutherland Shire Local Environmental Plan 2006 (Amendment No 3)

Clause 1

Sutherland Shire Local Environmental Plan 2006 (Amendment No 3)

under the

Environmental Planning and Assessment Act 1979

1 Name of plan

This plan is Sutherland Shire Local Environmental Plan 2006 (Amendment No 3).

2 Aim of plan

The aim of this plan is to correct an obvious error in *Sutherland Local Environmental Plan 2006*, namely a wrong cross-reference.

3 Land to which plan applies

This plan applies to the land to which *Sutherland Local Environmental Plan 2006* applies.

4 Amendment of Sutherland Shire Local Environmental Plan 2006

Sutherland Shire Local Environmental Plan 2006 is amended by omitting "39 (1)" from clause 8 (3) (e) and by inserting instead "39 (2)".



Tallaganda Local Environmental Plan 1991 (Amendment No 3)

under the

Environmental Planning and Assessment Act 1979

I, the Minister for Planning, make the following local environmental plan under the *Environmental Planning and Assessment Act 1979*. (Q02/00261/PC)

FRANK SARTOR, M.P., Minister for Planning

e06-196-09.p01 Page 1

Clause 1

Tallaganda Local Environmental Plan 1991 (Amendment No 3)

Tallaganda Local Environmental Plan 1991 (Amendment No 3)

under the

Environmental Planning and Assessment Act 1979

1 Name of plan

This plan is Tallaganda Local Environmental Plan 1991 (Amendment No 3).

2 Aims of plan

This plan aims to amend *Tallaganda Local Environmental Plan 1991* (*the 1991 plan*):

- (a) to allow, with development consent, the subdivision of part of the land to which this plan applies, being land within Zone No 1 (a) (General Rural), and
- (b) to rezone part of the land from Zone No 1 (f) (State Forest) to Zone No 1 (a) (General Rural), and
- (c) to rezone the remaining land from Zone No 1 (f) (State Forest) to Zone No 1 (a) (General Rural) and to identify the land as environmentally sensitive land under the 1991 plan, and
- (d) to update the name of the council, namely, Palerang Council.

3 Land to which plan applies

- (1) To the extent that this plan allows the subdivision of land, it applies to:
 - (a) Lot 3, DP 847375 and Lot 519, DP 755901, Parish of Araluen and Lot 13, DP 755957 and Lot 1, DP 125782, Parish of Seymour, Reidsdale, as shown edged heavy black on Sheet 1 of the map marked "Tallaganda Local Environmental Plan 1991 (Amendment No 3)" deposited in the office of Palerang Council, and
 - (b) Lot 3, DP 1003163 and Lot 12, DP 1087058, Parish of Jinero, Harolds Crossing, as shown edged heavy black on Sheet 2 of that map.
- (2) To the extent that this plan rezones land, it applies to Lot 19, DP 755948, Kings Highway, Parish of Monga, Monga, as shown edged heavy black and lettered "1 (a)" on Sheet 3 of that map.

Tallaganda Local Environmental Plan 1991 (Amendment No 3)

Clause 4

(3) To the extent that this plan rezones land and identifies the land as environmentally sensitive land under the 1991 plan, it applies to Lot 15, DP 882788, Parish of Jinglemoney, Bombay, as shown edged heavy black, lettered "1 (a)" and diagonally hatched with black lines on Sheet 4 of that map.

4 Amendment of Tallaganda Local Environmental Plan 1991

Tallaganda Local Environmental Plan 1991 is amended as set out in Schedule 1.

Tallaganda Local Environmental Plan 1991 (Amendment No 3)

Schedule 1 Amendments

Schedule 1 Amendments

(Clause 4)

[1] Clause 5 Interpretation

Omit "the Council of the Shire of Tallaganda" from the definition of *Council* in clause 5 (1).

Insert instead "Palerang Council".

[2] Clause 5 (1), definition of "the map"

Insert in appropriate order:

Tallaganda Local Environmental Plan 1991 (Amendment No 3)—Sheets 3 and 4

[3] Clause 45

Insert after clause 44:

45 Development of certain land—Lot 15, DP 882788 at Bombay

- (1) This clause applies to Lot 15, DP 882788, Parish of Jinglemoney, Bombay, as shown edged heavy black, lettered "1 (a)" and diagonally hatched with black lines on Sheet 4 of the map marked "Tallaganda Local Environmental Plan 1991 (Amendment No 3)".
- (2) Despite any other provision of this plan:
 - (a) consent may not be granted to the subdivision of the land to which this clause applies, and
 - (b) consent may not be granted to the erection of more than one dwelling-house on the land to which this clause applies, and
 - (c) grazing of domestic stock is not permissible on the land to which this clause applies, and
 - (d) consent may not be granted to the erection of a dwelling-house unless the consent authority is satisfied that:
 - (i) the dwelling-house is erected on land that has previously been disturbed, and
 - (ii) the dwelling-house will not require the construction of additional vehicle tracks, and
 - (iii) infrastructure connections to the proposed dwelling-house will follow existing vehicle tracks.

Tallaganda Local Environmental Plan 1991 (Amendment No 3)

Amendments Schedule 1

[4] Schedule 6 Development for certain additional purposes

Insert after item 2:

- Land known as Lot 3, DP 847375 and Lot 519, DP 755901, Parish of Araluen and Lot 13, DP 755957 and Lot 1, DP 125782, Parish of Seymour, Reidsdale, within Zone No 1 (a), as shown edged heavy black on Sheet 1 of the map marked "Tallaganda Local Environmental Plan 1991 (Amendment No 3)—subdivision to create 2 lots of approximately 57.41 hectares and 17.9 hectares, respectively, where:
 - (a) 2 of the 3 existing dwelling-houses will be situated within the larger lot, and
 - (b) the remaining existing dwelling-house will be situated within the smaller lot.
- 4 Land known as Lot 3, DP 1003163 and Lot 12, DP 1087058, Parish of Jinero, Harolds Cross, within Zone No 1 (a), as shown edged heavy black on Sheet 2 of the map marked "Tallaganda Local Environmental Plan 1991 (Amendment No 3)—subdivision to create 2 lots of approximately 25 hectares and 119.46 hectares, respectively, where the existing dwelling-house will be situated within the smaller lot.



Young Local Environmental Plan 1991—Urban Lands (Amendment No 26)

under the

Environmental Planning and Assessment Act 1979

I, the Minister for Planning, make the following local environmental plan under the *Environmental Planning and Assessment Act 1979*. (Q06/00006/S69)

FRANK SARTOR, M.P., Minister for Planning

e06-173-09.p01 Page 1

Clause 1

Young Local Environmental Plan 1991—Urban Lands (Amendment No 26)

Young Local Environmental Plan 1991—Urban Lands (Amendment No 26)

under the

Environmental Planning and Assessment Act 1979

1 Name of plan

This plan is Young Local Environmental Plan 1991—Urban Lands (Amendment No 26).

2 Aims of plan

This plan aims to amend *Young Local Environmental Plan 1991—Urban Lands* so as to rezone the land to which this plan applies from Zone No 5 (a) (Special Uses "A" Zone) (Council Chambers) to Zone No 3 (a) (General Business Zone) to ensure that the zoning of the land is compatible with existing land use and land use patterns in the surrounding locality.

3 Land to which plan applies

This plan applies to land within the local government area of Young, being Lot 2, DP 540486, Boorowa Street, Young, as shown edged heavy black and lettered "3 (a)" on the map marked "Young Local Environmental Plan 1991—Urban Lands (Amendment No 26)" deposited in the office of Young Shire Council.

4 Amendment of Young Local Environmental Plan 1991—Urban Lands

Young Local Environmental Plan 1991—Urban Lands is amended by inserting in appropriate order in the definition of *the map* in clause 5 (1) the following words:

Young Local Environmental Plan 1991—Urban Lands (Amendment No 26)

Department of Primary Industries

FISHERIES MANAGEMENT ACT 1994

FISHERIES MANAGEMENT (AQUACULTURE) REGULATION 2002

Notice of Receipt of Application for Aquaculture Lease

Notification under s.163 (7) of the Fisheries Management Act 1994 and cl.33 of the Fisheries Management (Aquaculture) Regulation 2002

NSW Department of Primary Industries (NSW DPI) advises two (2) applications have been received for new aquaculture leases over public water land for the purpose of cultivating Sydney rock oysters and triploid Pacific oysters. Location is the Hawkesbury River, described as follows:

- Approx. 1.3785 hectares over former oyster lease OL59/144.
- Approx 3.4404 hectares over former oyster leases OL75/044 and OL98/008 (AL07/002, if granted).

NSW DPI is calling for written submissions from any person supporting or objecting to the oyster lease proposals, citing reasons for the support/objection. NSW DPI is also calling for expressions of interest from persons or corporations interested in leasing the areas specified above, for the purpose of aquaculture. An expression of interest must be in the form of a written response referring to lease number OL59/144 and/or AL07/002 to be signed and dated with a return address. If additional expressions of interest are received, NSW DPI may offer the areas for leasing through a competitive public tender process, auction or ballot.

If granted the leases will be subject to standard covenants and conditions of an aquaculture lease and aquaculture permit, under the Fisheries Management Act, 1994. Specific details of the proposed leases can be obtained, or enquiries made with NSW DPI, Aquaculture Administration Section, Port Stephens on (02) 4982 1232. Objections or expressions of interest for consideration in the determination of the applications must be received at the address below, within 30 days from the date of publication of this notification:

Director

Fisheries Conservation and Aquaculture Branch, Aquaculture Administration Section, Port Stephens Fisheries Centre, Locked Bag 1, Nelson Bay NSW 2315.

> BILL TALBOT, Director,

Fisheries Conservation and Aquaculture Branch,
Department of Primary Industries

FISHERIES MANAGEMENT ACT 1994 FISHERIES MANAGEMENT (AQUACULTURE) REGULATION 2002

Clause 39 (4) - Notice of Aquaculture Lease Renewal

THE Minister has renewed the following class 1 Aquaculture Leases:

OL77/113 within the estuary of Wallis Lake, having an area 0.4158 hectares to Graham Barclay of Forster, NSW, for a term of 15 years expiring on 6 April 2023.

OL93/001 within the estuary of Wallis Lake having an area 1.4211 hectares to Paul, Anne and Andrew McRae of Rainbow Flat NSW, for a term of 15 years expiring on 07 December 2022.

OL75/130 within the estuary of the Hawkesbury River, having an area of 4.6874 hectares to Graham James Moore Barclay of Forster, NSW, for a term of 15 years expiring on 25 July 2021.

OL75/133 within the estuary of the Hawkesbury River, having an area of 0.8404 hectares to Graham James Moore Barclay of Forster, NSW, for a term of 15 years expiring on 25 July 2021.

OL76/100 within the estuary of Manning River, having an area 0.1532 hectares to John Macdonald of Harrington, NSW, for a term of 15 years expiring on 10 October 2021.

OL76/144 within the estuary of Manning River, having an area 0.3356 hectares to John Macdonald of Harrington, NSW, for a term of 15 years expiring on 19 December 2021.

OL77/085 within the estuary of the Clyde River, having an area 2.1436 hectares to Mc Ash Oysters Pty Ltd, of Moruya, NSW, for a term of 15 years expiring on 09 March 2022.

OL76/108 within the estuary of the Clyde River, having an area of 1.5372 hectares to Bay Rock Oysters Pty Ltd of Batemans Bay, NSW, for a term of 15 years expiring on 13 June 2021.

OL62/093 within the estuary of the Hawkesbury River, having an area 4.3574 hectares to Aglign Pty Ltd as Trustee for Mattamatta Oysters Trust of Brooklyn, NSW, for a term of 15 years expiring on 20 March 2023.

OL61/146 within the estuary of Port Stephens, having an area 1.4846 hectares to Colin and Kristine Lilley of Swan Bay via Karuah, NSW, for a term of 15 years expiring on 5 August 2021.

Notification under s.163 (7) of the Fisheries Management Act 1994, and cl.33 of the Fisheries Management (Aquaculture) Regulation 2002

OL84/131 within the estuary of the Hastings River, having an area of 0.4674 hectares to Graham and Jennifer Labone of Port Macquarie, NSW, for a term of 15 years expiring on 13 June 2022.

OL71/004 within the estuary of the Hastings River, having an area of 0.3809 hectares to Graham Richard Ralston of Batemans Bay, NSW, for a term of 15 years expiring on 13 June 2022.

BILL TALBOT,

Director, Fisheries Conservation and Aquaculture Agriculture, Fisheries and Regional Relations Department of Primary Industries

MINERAL RESOURCES

NOTICE is given that the following applications have been received:

EXPLORATION LICENCE APPLICATIONS

(07-296)

No. 3193, ORESEARCH PTY LTD (ACN 125 825 603), area of 51 units, for Group 1, dated 20 June 2007. (Cobar Mining Division).

(07-311)

No. 3208, SAN GREAL RESOURCES PTY LTD (ACN 123 764 269), area of 53 units, for Group 1, dated 4 July 2007. (Orange Mining Division).

(07-313)

No. 3210, NERRIGA MINING GROUP PTY LTD (ACN 115 845 942), area of 97 units, for Group 1, dated 6 July 2007. (Sydney Mining Division).

(07-314)

No. 3211, HILL END GOLD LIMITED (ACN 072 692 365), area of 2 units, for Group 1, dated 6 July 2007. (Orange Mining Division).

(07-315)

No. 3212, FORGE MINERALS PTY LTD (ACN 121 258 713), area of 38 units, for Group 1 and Group 10, dated 9 July 2007. (Singleton Mining Division).

(07-316)

No. 3213, KOKONG HOLDINGS PTY LTD (ACN 008 622 348), area of 100 units, for Group 1, dated 9 July 2007. (Armidale Mining Division).

IAN MACDONALD, M.L.C., Minister for Mineral Resources

NOTICE is given that the following applications have been granted:

EXPLORATION LICENCE APPLICATIONS

(06-4190)

No. 2894, now Exploration Licence No. 6793, IRONBARK GOLD LIMITED (ACN 118 751 027), Counties of Dampier, Murray and St Vincent, Map Sheets (8826, 8827), area of 264 units, for Group 1, dated 29 May 2007, for a term until 29 May 2009.

(06-4193)

No. 2897, now Exploration Licence No. 6793, IRONBARK GOLD LIMITED (ACN 118 751 027), Counties of Dampier and Murray, Map Sheets (8826, 8827), area of 264 units, for Group 1, dated 29 May 2007, for a term until 29 May 2009.

(07-106)

No. 3003, now Exploration Licence No. 6819, HIGHLAKE RESOURCES PTY LTD (ACN 062 487 585), County of Urana, Map Sheet (8027), area of 50 units, for Group 1, dated 4 July 2007, for a term until 4 July 2009.

(07-107)

No. 3004, now Exploration Licence No. 6820, HIGHLAKE RESOURCES PTY LTD (ACN 062 487 585), County of Urana, Map Sheet (8027), area of 72 units, for Group 1, dated 4 July 2007, for a term until 4 July 2009.

(07-121)

No. 3018, now Exploration Licence No. 6816, ILUKA RESOURCES LIMITED (ACN 008 675 018), Counties of Caira, Kilfera and Taila, Map Sheets (7529, 7530, 7630), area of 64 units, for Group 10, dated 26 June 2007, for a term until 26 June 2009.

IAN MACDONALD, M.L.C., Minister for Mineral Resources

NOTICE is given that the following application has been refused:

EXPLORATION LICENCE APPLICATION

(07-181)

No. 3076, SILVER MINES LIMITED (ACN 107 452 942), County of Westmoreland, Map Sheet (8929). Refusal took effect on 29 June 2007.

IAN MACDONALD, M.L.C., Minister for Mineral Resources

NOTICE is given that the following applications have been withdrawn:

EXPLORATION LICENCE APPLICATIONS

(06-4123)

No. 2829, SILVER MINES LIMITED (ACN 107 452 942), County of Gough, Map Sheet (9239). Withdrawal took effect on 9 July 2007.

(07-165)

No. 3060, Michael John SMITH, Adam Alston SMITH, Nerida Maia SMITH and Simon Lawson SMITH, County of Beresford, Map Sheet (8725). Withdrawal took effect on 3 July 2007.

(07-278)

No. 3175, Anthony Gilbert MARTIN, County of Beresford, Map Sheet (8725). Withdrawal took effect on 29 June 2007.

(07-305)

No. 3202, Anthony Gilbert MARTIN, County of Beresford, Map Sheet (8725). Withdrawal took effect on 5 July 2007.

(07-309)

No. 3206, NERRIGA MINING GROUP PTY LTD (ACN 115 845 942), County of Wakool, Map Sheet (7727). Withdrawal took effect on 3 July 2007.

IAN MACDONALD, M.L.C., Minister for Mineral Resources

NOTICE is given that the following applications for renewal have been received:

(T03-0050)

Exploration Licence No. 6108, PEREGRINE MINERAL SANDS NL (ACN 009 307 591), area of 56 units. Application for renewal received 10 July 2007.

(05-201)

Exploration Licence No. 6455, COLUMBINE RESOURCES PTY LTD (ACN 110 711 656), area of 17 units. Application for renewal received 9 July 2007.

(05-212)

Exploration Licence No. 6456, TOM'S WATERHOLE PTY LIMITED (ACN 111 557 807), area of 17 units. Application for renewal received 10 July 2007.

(05-210)

Exploration Licence No. 6459, SCORPIO RESOURCES PTY LTD (ACN 109 158 769), area of 100 units. Application for renewal received 9 July 2007.

IAN MACDONALD, M.L.C., Minister for Mineral Resources

RENEWAL OF CERTAIN AUTHORITIES

NOTICE is given that the following authorities have been renewed:

(06-1264)

Authorisation No. 278, DIRECTOR GENERAL NSW DEPT OF PRIMARY INDUSTRIES ON BEHALF OF THE CROWN, Counties of Camden and Westmoreland, Map Sheets (8929, 9029), area of 309.1 square kilometres, for a further term until 15 November 2011. Renewal effective on and from 28 June 2007.

(06-6587)

Exploration Licence No. 2743, PERILYA BROKEN HILL LIMITED (ACN 099 761 289), Counties of Menindee and Yancowinna, Map Sheet (7133), area of 68 units, for a further term until 6 November 2008. Renewal effective on and from 26 June 2007.

(05-1976)

Exploration Licence No. 5474, PROBO MINING LIMITED (ACN 079 938 819), IMPERIAL MINING (AUST) NL (ACN 062 193 266) and PEREGRINE MINERAL SANDS NL (ACN 009 307 591), Counties of Wentworth and Windeyer, Map Sheet (7331), area of 249 units, for a further term until 22 April 2009. Renewal effective on and from 13 June 2007.

(T97-1272)

Exploration Licence No. 5483, PROBO MINING LIMITED (ACN 079 938 819), IMPERIAL MINING (AUST) NL (ACN 062 193 266) and PEREGRINE MINERAL SANDS NL (ACN 009 307 591), County of Windeyer, Map Sheet (7232), area of 16 units, for a further term until 20 May 2009. Renewal effective on and from 4 July 2007.

(T00-0119)

Exploration Licence No. 5812, UNIVERSAL RESOURCES LIMITED (ACN 090 468 018), County of Argyle, Map Sheets (8728, 8828), area of 16 units, for a further term until 13 February 2009. Renewal effective on and from 6 July 2007.

(T00-0182)

Exploration Licence No. 5841, ILUKA RESOURCES LIMITED (ACN 008 675 018), County of Taila, Map Sheet (7429), area of 5 units, for a further term until 18 April 2009. Renewal effective on and from 6 July 2007.

(T02-0363)

Exploration Licence No. 6040, THE AUSTRALIAN LAND COMPANY PTY LTD (ACN 009 617 350), County of Bathurst, Map Sheet (8731), area of 29 units, for a further term until 21 January 2009. Renewal effective on and from 5 July 2007.

(04-0655)

Exploration Licence No. 6408, AUZEX RESOURCES LIMITED (ACN 106 444 606), Counties of Clive, Drake and Gough, Map Sheets (9238, 9239, 9338, 9339), area of 95 units, for a further term until 2 May 2009. Renewal effective on and from 26 June 2007.

IAN MACDONALD, M.L.C., Minister for Mineral Resources

CANCELLATION OF AUTHORITY AT REQUEST OF HOLDER

NOTICE is given that the following authority has been cancelled:

(05-3723)

Exploration Licence No. 6094, GOLDSEARCH LIMITED (ACN 006 645 754), County of Wellington, Map Sheet (8832), area of 19 units. Cancellation took effect on 29 June 2007.

IAN MACDONALD, M.L.C., Minister for Mineral Resources

TRANSFERS

(05-297)

Exploration Licence No. 6548, formerly held by MOLY MINES LIMITED (ACN 103 295 521) has been transferred to BIG ISLAND MINING LIMITED (ACN 112 787 470). The transfer was registered on 9 July 2007.

(06-4192)

Exploration Licence No. 6776, formerly held by John SCHIEMER has been transferred to ULAN STONE PTY LTD (ACN 123 199 191). The transfer was registered on 5 July 2007.

IAN MACDONALD, M.L.C., Minister for Mineral Resources

Roads and Traffic Authority

ROAD TRANSPORT (GENERAL) ACT 2005

Notice under Clause 20 of the Road Transport (Mass, Loading and Access) Regulation 2005

NARRABRI SHIRE COUNCIL, in pursuance of Division 4 of Part 2 of the Road Transport (Mass, Loading, Access) Regulation 2005, by this Notice, specify the routes and areas on or in which B-Doubles may be used subject to any requirements or conditions set out in the Schedule.

MAX KERSHAW, General Manager, Narrabri Shire Council (by delegation from the Minister for Roads)

SCHEDULE

1. Citation

This Notice may be cited as Narrabri Shire Council 25 Metre B-Double Notice No. 2/2007.

2. Commencement

This Notice takes effect on the date of gazettal.

3. Effect

This Notice remains in force until 30 September 2010, unless it is amended or repealed earlier.

4. Application

This Notice applies to those B-Double vehicles which comply with Schedule 1 of the Road Transport (Mass, Loading and Access) Regulation 2005 and Schedule 4 of the Road Transport (Vehicle Registration) Regulation 1998.

5. Routes

Туре	Road No.	Road Name	Starting Point	Finishing Point
25.	MR7709.	Grain Valley Road, Boggabri.	Intersection of SR20 (Blairmore Road).	Shire Boundary (5.3km south of SR20).
25.	SR10.	Old Gunnedah Road, Narrabri.	700m north of SR5 (Kaputar Road) Intersection.	Intersection of SR19 (Maules Creek Road).
25.	SR11.	Harparary Road, Maules Creek, Narrabri Shire.	Intersection of SR19 (Maules Creek Road).	Intersection of SR12 (Leards Forest Road).
25.	SR19.	Maules Creek Road, Narrabri.	Intersection of SR10 (Old Gunnedah Road).	Intersection of SR11 (Harparary Road).

ROAD TRANSPORT (GENERAL) ACT 2005

Notice under the Roads Transport (Mass, Loading and Access) Regulation 2005

I, LES WIELINGA, Chief Executive of the Roads and Traffic Authority, in pursuance of the Road Transport (Mass, Loading, Access) Regulation 2005, make the amendment in the Schedule to the routes and areas previously specified on or in which 25 Metre B-Doubles may be used.

LES WIELINGA, Chief Executive, Roads and Traffic Authority

SCHEDULE

1. Citation

This Notice may be cited as the Roads and Traffic Authority 25 Metre B-Double Route Notice No. 10/2007.

2. Commencement

This Notice takes effect from the date of gazettal.

3. Effect

This Notice remains in force until 30 September 2007, unless it is amended or repealed earlier.

4. Application

This Notice applies to those B-Double vehicles which comply with Schedule 1 of the Road Transport (Mass, Loading and Access) Regulation 2005 and Schedule 4 of the Road Transport (Vehicle Registration) Regulation 1998.

5. Routes

Туре	Road No.	Road	Starting Point	Finishing Point
25.	84.	Burley Griffin Way.	Hume Highway.	Yass/Harden Shire Boundary.

ROAD TRANSPORT (GENERAL) ACT 2005

Notice under the Road Transport (Mass, Loading and Access) Regulation 2005

I, LES WIELINGA, Chief Executive of the Roads and Traffic Authority, in pursuance of the Road Transport (Mass, Loading, Access) Regulation 2005, makes the amendment in the Schedule to the routes and areas previously specified on or in which B-Double vehicles may be used.

LES WIELINGA, Chief Executive, Roads and Traffic Authority

SCHEDULE

1. Citation

This Notice may be cited as the Roads and Traffic Authority B-Double Repeal Notice No. 14/2007.

2. Commencement

This Notice takes effect on the date of gazettal.

3. Amendment

Omit the following routes from Part 2 – B-Double Routes in New South Wales (excluding the Sydney Region) of Appendix 2 – B-Double Routes in New South Wales.

Туре	Road Name	Starting Point	Finishing Point
25.	Pile Road, Somersby.	Old Pacific Highway.	Australian Feed Company.

ROADS ACT 1993

LAND ACQUISITION (JUST TERMS COMPENSATION) ACT 1991

Notice of Compulsory Acquisition of Land at Mullengandra in the Greater Hume Shire Council area

THE Roads and Traffic Authority of New South Wales by its delegate declares, with the approval of Her Excellency the Governor, that the land described in the Schedule below is acquired by compulsory process under the provisions of the Land Acquisition (Just Terms Compensation) Act 1991 for the purposes of the Roads Act 1993.

T D Craig Manager, Compulsory Acquisition & Road Dedication Roads and Traffic Authority of New South Wales

SCHEDULE

ALL that piece or parcel of land situated in the Greater Hume Shire Council area, Parish of Mullengandra and County of Goulburn, shown as Lot 51 Deposited Plan 1001471, being part of the land in Travelling Stock and Camping Reserve No 6676, notified in the Government Gazette of 23 June 1888 on page 4409 and said to be in the possession of the Crown and Hume Rural Lands Protection Board.

ALSO, all that piece or parcel of land situated in the Greater Hume Shire Council area, Parish of Mullengandra and County of Goulburn, shown as Lot 60 Deposited Plan 1001471, being part of the land in Travelling Stock and Camping Reserve No 6676, notified in the Government Gazette of 23 June 1888 on page 4409 and said to be in the possession of the Crown, Hume Rural Lands Protection Board and Greater Hume Shire Council (occupant of part).

(RTA Papers FPP 7M1021; RO 2/202.1255)

ROADS ACT 1993

Notice of Dedication of Land as Public Road at Birriwa in the Mid-Western Regional Council area

THE Roads and Traffic Authority of New South Wales, by its delegate, dedicates the land described in the schedule below as public road under section 10 of the Roads Act 1993.

T D Craig Manager, Compulsory Acquisition & Road Dedication Roads and Traffic Authority of New South Wales

SCHEDULE

ALL those pieces or parcels of land situated in the Mid-Western Regional Council area, Parish of Rouse and County of Bligh, shown as:

Lots 13 to 25 inclusive Deposited Plan 1088464; and

Lot 2 Deposited Plan 1101501.

(RTA Papers: FPP 4M1885; RO 18/295.156)

ROADS ACT 1993

Notice of Dedication of Land as Public Road at Blayney in the Blayney Shire Council area

THE Roads and Traffic Authority of New South Wales, by its delegate, dedicates the land described in the schedule below as public road under section 10 of the Roads Act 1993.

T D Craig Manager, Compulsory Acquisition & Road Dedication Roads and Traffic Authority of New South Wales

SCHEDULE

ALL that piece or parcel of land situated in the Blayney Shire Council area, Parish of Torrens and County of Bathurst, shown as Lot 2 Deposited Plan 1081916.

(RTA Papers: FPP 1M3898; RO 6/43.1170)

Department of Water and Energy

WATER ACT 1912

Erratum

THE Embargo Order made under section 22BA of the Water Act 1912 for the Great Lakes Basin, Hunter River, Macquarie/ Tuggerah Lakes Water Source dated 13th June 2007 and published in the Gazette on 6 July 2007, No 87, folio 4430 contained a numerical error in the numbered paragraphs as number 3 was omitted. The numbered paragraphs should be re-ordered and numbered 1 to 8. This erratum now amends the error and the gazettal date remains 6 July 2007.

WATER ACT 1912

Erratum

THE Embargo Order made under section 22BA of the Water Act 1912 for the unregulated rivers, South Coast water sources dated 4 July 2007 and published in the Gazette on 6 July 2007, No 87, folio 4432 contained a numberical error in the numbered paragraphs as number 3 was omitted. The numbered paragraphs should be re-ordered and numbered 1 to 8. This erratum now amends the error and the gazettal date remains 6 July 2007.

WATER ACT 1912

Order under Section 117E

Groundwater Allocations for 2007/8 Water Year

Great Artesian Basin Zone 1A

THE Water Administration Ministerial Corporation notifies groundwater entitlement holders that the water shortage zone known as the Great Artesian Basin Zone 1A is unlikely to have sufficient water available to meet the requirements of persons authorised by law to take water from this water source or to meet other requirements for water previously determined by the Ministerial Corporation.

Accordingly, except as provided for hereunder, all groundwater allocations are reduced to 80% of licensed entitlement from 13 July 2007 to 30 June 2008.

This reduction does not apply to allocations under entitlements for town water supply.

This order takes effect from 13 July 2007 and will continue in force until 30 June 2008 unless it is repealed by Order before that date.

This Order revokes any previous Order published in the *New South Wales Government Gazette* under section 117E of the Water Act 1912, for the Great Artesian Basin Zone 1A.

Dated this 10th day of July 2007.

Signed for the Water Administration Ministerial Corporation:

PETER CHRISTMAS,

Director,

Water Management and Implementation,
Department of Water and Energy
(by delegation)

WATER ACT 1912

Order under Section 117E Groundwater Allocations for 2007/8 Water Year Peel Valley Alluvium 005

THE Water Administration Ministerial Corporation notifies groundwater entitlement holders that the water shortage zone known as the Peel Valley Alluvium 005 is unlikely to have sufficient water available to meet the requirements of persons authorised by law to take water from this water source or to meet other requirements for water previously determined by the Ministerial Corporation.

Accordingly, except as provided for hereunder, all groundwater allocations are reduced to 25% of licensed entitlement from 13 July 2007 to 30 June 2008.

This reduction does not apply to allocations under entitlements for town water supply.

This Order takes effect from 13 July 2007 and will continue in force until 30 June 2008 unless it is repealed by Order before that date.

This Order revokes any previous Order published in the *New South Wales Government Gazette* under section 117E of the Water Act 1912 for the Peel Valley Alluvium 005 [or the Peel Valley Groundwater Management Area Sub-zone 1 Alluvium].

Dated this 10th day of July 2007.

Signed for the Water Administration Ministerial Corporation:

PETER CHRISTMAS, Director, Water Management and Implementation, Department of Water and Energy (by delegation)

WATER ACT 1912

AN APPLICATION for a license under Part 5 of the Water Act, 1912, as amended, has been received as follows:

Murrumbidgee Valley

Frank Stephen SERGI, Barbara Lynne SERGI and Joseph Michael SERGi for a bore on Lot 121//751746, Parish of Yenda, County of Cooper for a water supply for irrigation of 160 hectares of grape vines. New License. 40BL191559.

PACE FARM PTY LTD for a bore on Lot 2//538925, Parish of Gorton, County of Cooper for water supply for commercial purposes (chicken farm). New License. 40BL191557.

Sergio PANAZZOLO and Sylvana PANAZZOLO for a bore on Lot 81//46268, Parish of Gibbs, County of Cooper for a water supply for irrigation of grain crops. New License. 40BL191558.

Written submissions of support or objections with grounds stating how your interest may be affected must be lodged before 10th August 2007 as prescribed by the Act.

S.F. WEBB, Licensing Manager Murray/Murrumbidgee Region

Department of Water and Energy PO Box 156, Leeton NSW 2705

Other Notices

CORPORATIONS ACT 2001

Notice under section 601AC of the Corporations Act 2001 as applied by section 325 of the Co-Operatives Act 1992

NOTICE is hereby given that the Co-operative mentioned below will be deregistered when three months have passed since the publication of this notice.

MULTICULTURAL HOUSING CO-OPERATIVE LIMITED

Dated this ninth day of July 2007.

C. GOWLAND, Delegate of the Registrar of Co-Operatives

CORPORATIONS ACT 2001

Notice under section 601AC of the Corporations Act 2001 as applied by section 325 of the Co-Operatives Act 1992

NOTICE is hereby given that the Co-operative mentioned below will be deregistered when three months have passed since the publication of this notice.

CATHERINE HILL BAY BOWLING, SPORTING AND SOCIAL CLUB CO-OPERATIVE LIMITED

Dated this ninth day of July 2007.

C. GOWLAND, Delegate of the Registrar of Co-Operatives

APPRENTICESHIP AND TRAINEESHIP ACT 2001

Notice of making a Vocational Training Order

NOTICE is given that the Commissioner for Vocational Training, in pursuance of section 6 of the Apprenticeship and Traineeship Act 2001, has made the following Vocational Training Order in relation to the recognised traineeship vocation of Automotive Services.

Citation

The order is cited as the Automotive Services Order.

Order

A summary of the Order is given below.

(a) Term of Training

(i) Full-time

Training shall be given for a nominal period of 12 months/24 months/36 months or until achievement of the relevant competencies to this Vocational Training Order is demonstrated. The appropriate nominal duration associated with a particular certificate outcome is identified under (c) below.

(ii) Part-time

(a) School based traineeships

In the case of school based part-time traineeships, trainees will undertake a minimum of 100 days on-the-job training across a twenty-four (24 month) period within which trainees shall be required to demonstrate competencies relevant to the Vocational Training Order.

While at school, training may extend to sixty (60) months where the Higher School Certificate is being delivered over a five (5) year period.

Students may work full-time during school vacations and/or weekends. They are not required to attend on-the-job and/or off-the-job training for more than one (1) day per week during examination periods or exam preparation periods.

The table below identifies the allowable hours which may be undertaken and the nominal terms for part-time traineeships.

Full-time Traineeship Term	6 mths	12 mths	18 mths	24 mths	30 mths	36 mths	48 mths
Weekly Hours		Nominal Term Required (Months)					
15	15	30	45	Not	Allowa	ıble	
16	15	29	44				
17	14	28	42				
18	14	27	41				
19	13	26	39				
20	13	25	38				
21	12	24	36	48			
22	12	23	35	46			
23	11	22	33	44	55		
24	11	21	32	42	53		
25	10	20	30	40	50	60	
26	10	19	29	38	48	57	
27	9	18	27	36	45	54	72
28	9	17	26	34	43	51	68
29	8	16	24	32	40	48	64
30	8	15	23	30	38	45	60
31	N		22	28	35	42	56
32	Allov	vable	20	26	33	39	52

(b) Competency Outcomes

Trainees will be trained in and learn the relevant competencies contained in the endorsed National Automotive Industry Competency Standards Levels 1-5 for the Retail Service and Repair Sector.

(c) Courses of Study to be undertaken

Trainees will undertake one of the following certificates:

Qualification	National Code	Duration of Traineeship
Certificate II in Automotive Aftermarket Manufacturing (Accessory Fitting)	AUR20205	12 months
Certificate II in Automotive Electrical Technology	AUR20405	12 months
Certificate II in Automotive Mechanical	AUR20705	12 months
Certificate II in Automotive Mechanical (Air Conditioning)	AUR20705	12 months
Certificate II in Automotive Mechanical (Driveline/Transmission)	AUR20705	12months
Certificate III in Automotive Specialist (Driveline)	AUR30605	36 months

Certificate III in Automotive Mechanical (Exhaust Fitting) Certificate II in Automotive Mechanical (Exhaust Fitting) Certificate II in Automotive Mechanical (Cooling System) Certificate II in Automotive Mechanical (Cooling System) Certificate II in Automotive Mechanical (Steering & Suspension) Certificate II in Automotive Specialist (Cylinder Head Reconditioning) Certificate II in Automotive Mechanical (Tyre Fitting Light) Certificate II in Automotive Mechanical (Tyre Fitting Light) Certificate II in Automotive Mechanical (Tyre Fitting Light) Certificate II in Automotive Specialist (Diesel Fitting) Certificate II in Automotive Specialist (Diesel Fitting) Certificate II in Automotive Specialist (Diesel Fitting) Certificate II in Automotive Specialist (Gas Vehicle) Certificate II in Automotive Specialist (Gas Vehicle) Certificate II in Automotive Vehicle AUR20505 12 months (Diesel Fuel) Certificate II in Automotive Vehicle AUR20505 12 months (Certificate II in Automotive Vehicle AUR20505 12 months (Afternarket Retail Operation) Certificate II in Automotive Sales (AUR21105 12 months (Afternarket Retail Operation) Certificate II in Automotive Sales (AUR21105 12 months (Nehicle) Certificate II in Automotive Sales (AUR21105 12 months (Nehicle) Certificate II in Automotive Sales (AUR21105 12 months (Nehicle) Certificate II in Automotive Sales (AUR2			
Certificate II in Automotive Mechanical (Exhaust Fitting) Certificate II in Automotive Mechanical (Cooling System) AUR20705 12 months (Steering & Suspension) Certificate II in Automotive Mechanical (Cylinder Head Reconditioning) AUR20705 12 months (Cylinder Head Reconditioning) AUR20705 12 months (Cylinder Head Reconditioning) AUR20705 12 months (Under body) Certificate II in Automotive Mechanical (Under body) AUR20705 12 months (Diesel Fitting Heavy) AUR30605 36 months (Diesel Fitting Light) AUR30605 36 months (Diesel Fitting) AUR30605 36 months (Diesel Fuel)	Certificate III in Automotive Specialist (Transmission)	AUR30605	36 months
Certificate II in Automotive Mechanical (Cooling System) (Crotificate II in Automotive Mechanical (Steering & Suspension) (Cretificate II in Automotive Specialist (Steering & Suspension) (Certificate II in Automotive Mechanical (Cylinder Head Reconditioning) (Certificate II in Automotive Mechanical (Under body) (Under body) (Under body) (Under body) (12 months (Tyre Fitting Heavy) (Certificate II in Automotive Mechanical (Under body) (Under body) (Certificate II in Automotive Mechanical (Tyre Fitting Heavy) (Certificate II in Automotive Mechanical (Tyre Fitting Heavy) (Certificate II in Automotive Mechanical (Tyre Fitting Heavy) (Certificate II in Automotive Specialist (Diesel Fitting) (Certificate III in Automotive Specialist (Diesel Fitting) (Certificate III in Automotive Specialist (Diesel Futting) (Certificate III in Automotive Specialist (Diesel Futting) (Certificate III in Automotive Vehicle AUR20505 (Cas Vehicle) (Certificate II in Automotive Vehicle AUR20505 (Certificate III in Automotive Vehicle Servicing (Heavy Vehicle) (Certificate III in Automotive Vehicle Servicing (Heavy Vehicle) (Certificate III in Automotive Sales (Altramarket Retail Operation) (Certificate III in Automotive Sales (Aftermarket Retail Operation) (Certificate II in Automotive Sales (Afternarket Retail Operation) (Certificate II in Automotive Sales (Service Station) (Certificate II in Automotive Sales (Aur21105 (Certificate II in Automotive Sales (Mehicle) (Certificate II in Automotive	Certificate II in Automotive Mechanical	AUR20705	12 months
Certificate II in Automotive Mechanical (Under body) 12 months (Universiting Heavy) 12 months (Under body) 13 months (Under body) 14 months (Under body) 15 months (Under body) 16 months (Under body) 17 months (Under body) 17 months (Under body) 18 mon	Certificate II in Automotive Mechanical	AUR20705	12 months
Certificate III in Automotive Specialist (Steering & Suspension) Certificate II in Automotive Mechanical (Cylinder Head Reconditioning) Certificate II in Automotive Mechanical (Under body) Certificate II in Automotive Mechanical (Tyre Fitting Heavy) Certificate II in Automotive Mechanical (Tyre Fitting Heavy) Certificate II in Automotive Mechanical (Tyre Fitting Light) Certificate II in Automotive Specialist (Diesel Fitting) Certificate III in Automotive Specialist (Diesel Futling) Certificate III in Automotive Specialist (Diesel Futling) Certificate III in Automotive Specialist (Diesel Futling) Certificate III in Automotive Specialist (Diesel Futle) Certificate III in Automotive Vehicle Servicing (Motorcycle) Certificate II in Automotive Vehicle AUR20505 Servicing (Light Vehicle) Certificate II in Automotive Vehicle Servicing (Light Vehicle) Certificate II in Automotive Vehicle Servicing (Heavy Vehicle) Certificate III in Automotive Sales (Aftermarket Retail Operation) Certificate II in Automotive Sales (Aftermarket Retail Operation) Certificate II in Automotive Sales (Replacement Parts and Accessories) Certificate II in Automotive Sales (Service Station) Certificate II in Automotive Sales (Service Station) Certificate II in Automotive Sales (Service Station) Certificate II in Automotive Sales (AUR21105 Certificate II in Automotive Sales (AUR31005 Certificate II in Automotive Sales (Heavy Vehicle) Certificate II in Automotive Sales (Heavy Vehicle) Certificate II in Automotive Sales (Heavy Vehicle Mobile Equipment) Certificate II in Automotive Sales (Farm Machinery) Certificate II in Automotive Sales (Farm Machinery) Certificate II in Automotive Sales (Farm Machinery) Certificate II in Automotive Vehicle Body (AUR20705	12 months
Certificate II in Automotive Mechanical (Cylinder Head Reconditioning) Certificate II in Automotive Mechanical (Under body) Certificate II in Automotive Mechanical (Tyre Fitting Heavy) Certificate II in Automotive Mechanical (Tyre Fitting Light) Certificate II in Automotive Mechanical (Tyre Fitting Light) Certificate II in Automotive Specialist (Diesel Fitting) Certificate II in Automotive Specialist (Diesel Fitting) Certificate II in Automotive Specialist (Diesel Fitting) Certificate II in Automotive Specialist (Gas Vehicle) Certificate II in Automotive Vehicle AUR20505 Certificate II in Automotive Vehicle AUR20505 Servicing (Motorcycle) Certificate II in Automotive Vehicle AUR20505 Certificate II in Automotive Sales (AUR21105 Certificate II in Automotive Sales (Service Station) Certificate II in Automotive Sales (Service Station) Certificate II in Automotive Sales (AUR21105 Certificate II in Automotive Sales (AUR2105) Certificate II in Automotive Sa	Certificate III in Automotive Specialist	AUR30605	36 months
Certificate II in Automotive Mechanical (Under body) Certificate II in Automotive Mechanical (Tyre Fitting Heavy) Certificate II in Automotive Mechanical (Tyre Fitting Heavy) Certificate II in Automotive Mechanical (Tyre Fitting Light) Certificate III in Automotive Specialist (Diseel Fitting) Certificate III in Automotive Specialist (Diseel Fitting) Certificate III in Automotive Specialist (Cas Vehicle) Certificate III in Automotive Specialist (Cas Vehicle) Certificate III in Automotive Vehicle Servicing (Motorcycle) Certificate II in Automotive Vehicle Servicing (Light Vehicle) Certificate II in Automotive Vehicle Servicing (Heavy Vehicle) Certificate II in Automotive Vehicle Servicing (Heavy Vehicle) Certificate II in Automotive Sales Certificate II in Automotive Sales AUR2105 Certificate II in Automotive Sales AUR2105 Certificate II in Automotive Sales AUR21105 Certificate II in Automotive Sales AUR31005 Certificate II in Automotive Sales AUR31005 Certificate II in Automotive Sales Certificate II in Automotive Sales AUR31005 Certificate II in Automotive Sales AUR31005 AUR21105 12 months Certificate II in Automotive Sales AUR31005 AUR21105 12 months Certificate II in Automotive Sales AUR31005 AUR310		AUR20705	12 months
Cretificate II in Automotive Mechanical (Tyre Fitting Light) Certificate II in Automotive Specialist (Diesel Fitting) AUR30605 36 months (Diesel Fitting) AUR30605 12 months (Diesel Fitting) AUR30605 12 months (Diesel Fitting) AUR31205 24 months (Diesel Fitting) AUR312205 24 months (Diesel Fitting) AUR312205 32 months (Diesel Fitting) AUR3122205 32 months (Diesel Fitting) AUR3222205 32 months (Diesel Fitting) AUR322222 AUR312222 AUR312222 AUR312222 AUR312222 AUR312222 AUR312222 AUR312222 AUR312222		AUR20705	12 months
(Tyre Fitting Light) Certificate III in Automotive Specialist (Diesel Fitting) Certificate III in Automotive Specialist (Diesel Fitting) Certificate III in Automotive Specialist (Diesel Fuel) Certificate III in Automotive Specialist (Gas Vehicle) Certificate III in Automotive Vehicle Servicing (Motorcycle) Certificate II in Automotive Vehicle AUR20505 Certificate II in Automotive Vehicle AUR20505 Servicing (Light Vehicle) Certificate II in Automotive Vehicle AUR20505 Servicing (Heavy Vehicle) Certificate III in Automotive Vehicle Servicing (Heavy Vehicle) Certificate III in Automotive Sales (Alexandre III in Automotive Sales (Aftermarket Retail Operation) Certificate III in Automotive Sales (Aftermarket Retail Operation) Certificate III in Automotive Sales (Aur21105 Certificate III in Automotive Sales (Service Station) Certificate III in Automotive Sales (Service Station) Certificate III in Automotive Sales (Aur21105 Certificate III in Automotive Sales (Aur31005 Certificate II in Automotive Sales (Aur31005 Certificate		AUR20705	12 months
Certificate III in Automotive Specialist (Dissel Fuel) AUR30605 36 months (Dissel Fuel) Certificate III in Automotive Specialist (Gas Vehicle) AUR20505 12 months (Servicing (Motorcycle) AUR20505 12 months (Servicing (Motorcycle) AUR20505 12 months (Servicing (Light Vehicle) AUR20505 12 months (Servicing (Heavy Vehicle) AUR20505 12 months (Servicing (Heavy Vehicle) AUR20505 12 months (Aftermarket Retail Operation) AUR21105 12 months (Replacement Parts and Accessories) AUR21105 12 months (Replacement Parts and Accessories) AUR21105 12 months (Replacement Parts and Accessories) AUR21105 12 months (Service Station Operations) AUR21105 12 months (Service Station) AUR21105 12 months (Service) AUR21105 12 months (Service Station) AUR21105 12 months (Service Statio		AUR20705	12 months
Certificate II in Automotive Specialist (Gas Vehicle)		AUR30605	36 months
Certificate II in Automotive Vehicle Servicing (Motorcycle)	1	AUR30605	36 months
Servicing (Motorcycle) Certificate II in Automotive Vehicle Servicing (Light Vehicle) Certificate II in Automotive Vehicle Servicing (Heavy Vehicle) Certificate III in Automotive Retail, Service and Repair Certificate III in Automotive Sales (Aftermarket Retail Operation) Certificate III in Automotive Sales (Aftermarket Retail Operation) Certificate III in Automotive Sales (Aftermarket Retail Operation) Certificate II in Automotive Sales (Aftermarket Retail Operation) Certificate II in Automotive Sales (Antermarket Retail Operation) Certificate II in Automotive Sales (Seplacement Parts and Accessories) Certificate II in Automotive Sales (Service Station Operations) Certificate III in Automotive Sales (Service Station) Certificate III in Automotive Sales (Vehicle) Certificate III in Automotive Sales (Vehicle) Certificate III in Automotive Sales (AUR31005 (Vehicle) Certificate III in Automotive Sales (AUR31005 (Bicycle) Certificate III in Automotive Sales (Bicycle) Certificate II in Automotive Sales (Heavy Vehicle Mobile Equipment) Certificate II in Automotive Sales (AUR31005 (AUR31005 Certificate II in Automotive Sales (Heavy Vehicle Mobile Equipment) Certificate III in Automotive Sales (AUR31005 (AUR31005 Certificate III in Automotive Sales (AUR31005 Certificate III in Automotive Vehicle Body (Vehicle Dismantling) Certificate II in Automotive Vehicle Body (Vehicle Dismant		AUR30605	36 months
Certificate II in Automotive Vehicle Servicing (Light Vehicle) Certificate II in Automotive Vehicle Servicing (Heavy Vehicle) Certificate II in Automotive Vehicle Servicing (Heavy Vehicle) Certificate II in Automotive Retail, Service and Repair Certificate II in Automotive Sales (Aftermarket Retail Operation) Certificate III in Automotive Sales (Aftermarket Retail Operation) Certificate II in Automotive Sales (Aftermarket Retail Operation) Certificate II in Automotive Sales (Aftermarket Retail Operation) Certificate II in Automotive Sales (Replacement Parts and Accessories) Certificate II in Automotive Sales (Service Station Operations) Certificate II in Automotive Sales (Service Station) Certificate II in Automotive Sales (Service Station) Certificate II in Automotive Sales (Vehicle) Certificate II in Automotive Sales (Vehicle) Certificate II in Automotive Sales (Nebicle) Certificate II in Automotive Sales (Nebicle) Certificate II in Automotive Sales (Heavy Vehicle) Certificate II in Automotive Sales (Heavy Vehicle Mobile Equipment) Certificate II in Automotive Sales (Outdoor Power Equipment) Certificate II in Automotive Sales (Outdoor Power Equipment) Certificate II in Automotive Sales (Farm Machinery) Certificate II in Automotive Sales (Farm Auralioos 24 months (Outdoor Power Equipment) Certificate II in Automotive Sales (Farm Auralioos 24 months (Outdoor Power Equipment) Certificate II in Automotive Sales (Farm Auralioos 24 months (Outdoor Power Equipment) Certificate II in Automotive Sales (Farm Auralioos 24 months (Outdoor Power Equipment) Certificate II in Automotive Vehicle Body (Vehicle Presentation) Certificate II in Automotive Vehicle Body (Vehicle Dismantling) Certificate II in Automotive Vehicle Body (Vehicle Glazing) Certificate II in Automotive Vehicle Body (Vehicle Dismantling) Certificate II in Automotive Vehicle Body (Vehicle Glazing) Certificate II in Automotive Vehicle Body (Vehicle Dismantling) Certificate II in Automotive Vehicle Body (Vehicle Glazing) Certificate II in Automotive Vehicle		AUR20505	12 months
Certificate II in Automotive Vehicle Servicing (Heavy Vehicle) Certificate III in Automotive Retail, Service and Repair Certificate III in Automotive Sales (Aftermarket Retail Operation) Certificate III in Automotive Sales (Aftermarket Retail Operation) Certificate III in Automotive Sales (Aftermarket Retail Operation) Certificate II in Automotive Sales (Aftermarket Retail Operation) Certificate II in Automotive Sales (Aftermarket Retail Operation) Certificate II in Automotive Sales (Replacement Parts and Accessories) Certificate II in Automotive Sales (Service Station Operations) Certificate III in Automotive Sales (Service Station) Certificate II in Automotive Sales (Service Station) Certificate II in Automotive Sales (Vehicle) Certificate III in Automotive Sales (Vehicle) Certificate III in Automotive Sales (Sieycle) Certificate III in Automotive Sales (Bicycle) Certificate III in Automotive Sales (Heavy Vehicle Mobile Equipment) Certificate II in Automotive Sales (Outdoor Power Equipment) Certificate III in Automotive Vehicle Body (Vehicle Presentation) Certificate II in Automotive Vehicle Body (Vehicle Dismantling) Certificate II in Automotive Vehicle Body (Vehicle Dismantling) Certificate II in Automotive Vehicle Body (Vehicle Dismantling) Certificate II in Automotive Vehicle Body (Vehicle Glazing) Certificate II in Automotive Vehicle Body (Vehicle Preparation) Certificate II in Automotive	Certificate II in Automotive Vehicle	AUR20505	12 months
Certificate III in Automotive Retail, Service and Repair Certificate II in Automotive Sales (Aftermarket Retail Operation) Certificate III in Automotive Sales (Aftermarket Retail Operation) Certificate II in Automotive Sales (Aftermarket Retail Operation) Certificate II in Automotive Sales (Replacement Parts and Accessories) Certificate II in Automotive Sales (Service Station Operations) Certificate III in Automotive Sales (Service Station) Certificate III in Automotive Sales (Service Station) Certificate III in Automotive Sales (Vehicle) Certificate III in Automotive Sales (Vehicle) Certificate III in Automotive Sales (Bicycle) Certificate III in Automotive Sales (Bicycle) Certificate II in Automotive Sales (Heavy Vehicle Mobile Equipment) Certificate III in Automotive Sales (Outdoor Power Equipment) Certificate III in Automotive Sales (Outdoor Power Equipment) Certificate III in Automotive Sales (AUR31005 Certificate III in Automotive Sales (AUR21105 Demoths Certificate III in Automotive Sales (Heavy Vehicle Mobile Equipment) Certificate III in Automotive Sales (Outdoor Power Equipment) Certificate III in Automotive Sales (AUR31005 Certificate III in Automotive Vehicle Body (Vehicle Presentation) Certificate II in Automotive Vehicle Body (Vehicle Dismantling) Certificate II in Automotive Vehicle Body (Vehicle Glazing) Certificate II in Automotive Vehicle Body (Vehicle Glazing) Certificate II in Automotive Vehicle Body (Vehicle II in Automotive Vehicle Body (Vehicle II in Automotive Vehicle Body (Vehicle Preparation) Certificate II in Automotive Vehicle Body (Vehicle II in Automotive Vehicle Body (V	Certificate II in Automotive Vehicle	AUR20505	12 months
Certificate II in Automotive Sales (Aftermarket Retail Operation) Certificate III in Automotive Sales (Aftermarket Retail Operation) Certificate III in Automotive Sales (Aftermarket Retail Operation) Certificate III in Automotive Sales (Replacement Parts and Accessories) Certificate III in Automotive Sales (Service Station Operations) Certificate III in Automotive Sales (Service Station Operations) Certificate III in Automotive Sales (Service Station) Certificate III in Automotive Sales (Service Station) Certificate III in Automotive Sales (Service Station) Certificate III in Automotive Sales (AUR31005 24 months (Vehicle) Certificate III in Automotive Sales (AUR31005 24 months (Bicycle) Certificate III in Automotive Sales (Heavy Service) Certificate III in Automotive Sales (AUR31005 12 months (Outdoor Power Equipment) Certificate III in Automotive Sales (Farm AUR31005 24 months (Outdoor Power Equipment) Certificate III in Automotive Sales (Farm AUR31005 24 months (Cortificate III in Automotive Sales (Farm AUR31005 12 months (Certificate III in Automotive Sales AUR31005 12 months (Certificate III in Automotive Vehicle Body AUR20905 12 months (Certificate II in Automotive Vehicle Body (Vehicle Presentation) Certificate II in Automotive Vehicle Body (Vehicle Dismantling) Certificate II in Automotive Vehicle Body (Vehicle Glazing) Certificate II in Automotive Vehicle Body (Paint Preparation)	Certificate III in Automotive Retail,	AUR31205	24 months
Certificate III in Automotive Sales (Aftermarket Retail Operation) Certificate II in Automotive Sales (Replacement Parts and Accessories) Certificate III in Automotive Sales (Service Station Operations) Certificate III in Automotive Sales (Service Station) Certificate III in Automotive Sales (Service Station) Certificate III in Automotive Sales (Vehicle) Certificate III in Automotive Sales (Vehicle) Certificate III in Automotive Sales (Vehicle) Certificate III in Automotive Sales (Nebicle) Certificate III in Automotive Sales (Heavy Vehicle Mobile Equipment) Certificate III in Automotive Sales (Outdoor Power Equipment) Certificate III in Automotive Sales (AUR31005 24 months (Outdoor Power Equipment) Certificate III in Automotive Sales (AUR31005 24 months (Outdoor Power Equipment) Certificate III in Automotive Vehicle Body (Vehicle Presentation) Certificate II in Automotive Vehicle Body (Vehicle Presentation) Certificate II in Automotive Vehicle Body (Vehicle Glazing) Certificate II in Automotive Vehicle Body (Vehicle Glazing) Certificate II in Automotive Vehicle Body (Vehicle II in	Certificate II in Automotive Sales	AUR21105	12 months
Certificate II in Automotive Sales (Replacement Parts and Accessories) Certificate II in Automotive Sales (Service Station Operations) Certificate III in Automotive Sales (Service Station) Certificate III in Automotive Sales (Service Station) Certificate III in Automotive Sales (Service Station) Certificate III in Automotive Sales (Vehicle) Certificate III in Automotive Sales (Vehicle) Certificate III in Automotive Sales (Bicycle) Certificate III in Automotive Sales (Bicycle) Certificate III in Automotive Sales (Bicycle) Certificate II in Automotive Sales (Bicycle) Certificate II in Automotive Sales (Bicycle) Certificate II in Automotive Sales (Heavy Vehicle Mobile Equipment) Certificate III in Automotive Sales (Outdoor Power Equipment) Certificate III in Automotive Sales (Outdoor Power Equipment) Certificate III in Automotive Sales (Farm AUR31005) Certificate III in Automotive Sales (Farm AUR31005) Certificate III in Automotive Sales (AUR31005) Certificate III in Automotive Vehicle Body (Vehicle Presentation) Certificate II in Automotive Vehicle Body (Vehicle Dismantling) Certificate II in Automotive Vehicle Body (Vehicle Glazing) Certificate II in Automotive Vehicle Body (Vehicle Glazing) Certificate II in Automotive Vehicle Body (Vehicle Glazing) Certificate II in Automotive Vehicle Body (Panel Preparation)	Certificate III in Automotive Sales	AUR31005	24 months
Certificate II in Automotive Sales (Service Station Operations) Certificate III in Automotive Sales (Service Station) Certificate II in Automotive Sales (Vehicle) Certificate III in Automotive Sales (AUR31005	Certificate II in Automotive Sales	AUR21105	12 months
Certificate III in Automotive Sales (Service Station) Certificate II in Automotive Sales (Vehicle) Certificate III in Automotive Sales (Vehicle) Certificate III in Automotive Sales (Vehicle) Certificate II in Automotive Sales (Bicycle) Certificate III in Automotive Sales (Bicycle) Certificate III in Automotive Sales (Bicycle) Certificate III in Automotive Sales (Bicycle) Certificate II in Automotive Sales (Heavy Vehicle Mobile Equipment) Certificate II in Automotive Sales (Outdoor Power Equipment) Certificate III in Automotive Sales (Outdoor Power Equipment) Certificate III in Automotive Sales (Farm Machinery) Certificate III in Automotive Sales (Farm Aurionative Vehicle Body Vehicle Presentation) Certificate II in Automotive Vehicle Body (Vehicle Dismantling) Certificate II in Automotive Vehicle Body (Vehicle Glazing) Certificate II in Automotive Vehicle Body (Paint Preparation) Certificate II in Automotive Vehicle Body (Panel Preparation)	Certificate II in Automotive Sales (Service	AUR21105	12 months
Certificate II in Automotive Sales (Vehicle) Certificate III in Automotive Sales (Vehicle) Certificate III in Automotive Sales (Vehicle) Certificate II in Automotive Sales (Bicycle) Certificate III in Automotive Sales (Bicycle) Certificate II in Automotive Sales (Bicycle) Certificate II in Automotive Sales (Heavy Vehicle Mobile Equipment) Certificate II in Automotive Sales (Outdoor Power Equipment) Certificate III in Automotive Sales (Outdoor Power Equipment) Certificate III in Automotive Sales (Outdoor Power Equipment) Certificate III in Automotive Sales (Farm AUR31005 24 months (Outdoor Power Equipment) Certificate III in Automotive Sales (Farm AUR31005 24 months Certificate III in Automotive Vehicle Body AUR20905 12 months Certificate II in Automotive Vehicle Body AUR20905 12 months (Vehicle Presentation) Certificate II in Automotive Vehicle Body AUR20905 12 months (Vehicle Dismantling) Certificate II in Automotive Vehicle Body AUR20905 12 months (Vehicle Glazing) Certificate II in Automotive Vehicle Body AUR20905 12 months (Vehicle Glazing) Certificate II in Automotive Vehicle Body AUR20905 12 months (Paint Preparation) Certificate II in Automotive Vehicle Body AUR20905 12 months (Paint Preparation) Certificate II in Automotive Vehicle Body AUR20905 12 months (Panel Preparation) Certificate II in Automotive Vehicle Body AUR20905 12 months (Panel Preparation)	Certificate III in Automotive Sales	AUR31005	24 months
Certificate III in Automotive Sales (Vehicle) Certificate II in Automotive Sales (Bicycle) Certificate III in Automotive Sales (Bicycle) Certificate III in Automotive Sales (Bicycle) Certificate II in Automotive Sales (Heavy Vehicle Mobile Equipment) Certificate II in Automotive Sales (Outdoor Power Equipment) Certificate III in Automotive Sales (Farm AUR31005 24 months Machinery) Certificate III in Automotive Sales Certificate III in Automotive Vehicle Body Certificate II in Automotive Vehicle Body (Vehicle Presentation) Certificate II in Automotive Vehicle Body (Vehicle Dismantling) Certificate II in Automotive Vehicle Body (Vehicle Glazing) Certificate II in Automotive Vehicle Body (Paint Preparation) Certificate II in Automotive Vehicle Body (Panel Preparation)	Certificate II in Automotive Sales	AUR21105	12 months
Certificate II in Automotive Sales (Bicycle) Certificate III in Automotive Sales (Bicycle) Certificate III in Automotive Sales (Bicycle) Certificate II in Automotive Sales (Heavy Vehicle Mobile Equipment) Certificate II in Automotive Sales (Outdoor Power Equipment) Certificate III in Automotive Sales (Outdoor Power Equipment) Certificate III in Automotive Sales (Outdoor Power Equipment) Certificate III in Automotive Sales (Farm AUR31005 24 months (Outdoor Power Equipment) Certificate III in Automotive Sales (Farm AUR31005 24 months Machinery) Certificate III in Automotive Vehicle Body AUR20905 12 months Certificate II in Automotive Vehicle Body AUR20905 12 months (Vehicle Presentation) Certificate II in Automotive Vehicle Body AUR20905 12 months (Vehicle Dismantling) Certificate II in Automotive Vehicle Body AUR20905 12 months (Vehicle Glazing) Certificate II in Automotive Vehicle Body AUR20905 12 months (Vehicle Glazing) Certificate II in Automotive Vehicle Body AUR20905 12 months (Paint Preparation) Certificate II in Automotive Vehicle Body AUR20905 12 months (Paint Preparation) Certificate II in Automotive Vehicle Body AUR20905 12 months (Panel Preparation) Certificate II in Automotive Vehicle Body AUR20905 12 months	Certificate III in Automotive Sales	AUR31005	24 months
Certificate III in Automotive Sales (Bicycle) Certificate II in Automotive Sales (Heavy Vehicle Mobile Equipment) Certificate II in Automotive Sales (Outdoor Power Equipment) Certificate III in Automotive Sales (Farm AUR31005 24 months Machinery) Certificate III in Automotive Sales Certificate II in Automotive Vehicle Body AUR20905 12 months Certificate II in Automotive Vehicle Body AUR20905 12 months (Vehicle Presentation) Certificate II in Automotive Vehicle Body AUR20905 12 months (Vehicle Dismantling) Certificate II in Automotive Vehicle Body AUR20905 12 months (Vehicle Glazing) Certificate II in Automotive Vehicle Body AUR20905 12 months (Vehicle Glazing) Certificate II in Automotive Vehicle Body AUR20905 12 months (Paint Preparation) Certificate II in Automotive Vehicle Body AUR20905 12 months (Paint Preparation) Certificate II in Automotive Vehicle Body AUR20905 12 months (Panel Preparation) Certificate II in Automotive Vehicle Body AUR20905 12 months (Panel Preparation) Certificate II in Automotive Vehicle Body AUR20905 12 months	Certificate II in Automotive Sales	AUR21105	12 months
Certificate II in Automotive Sales (Heavy Vehicle Mobile Equipment) Certificate II in Automotive Sales (Outdoor Power Equipment) Certificate III in Automotive Sales (Outdoor Power Equipment) Certificate III in Automotive Sales (Outdoor Power Equipment) Certificate III in Automotive Sales (Farm AUR31005 24 months Machinery) Certificate III in Automotive Sales (Farm AUR31005 24 months Machinery) Certificate III in Automotive Sales AUR31005 24 months Certificate II in Automotive Vehicle Body AUR20905 12 months Certificate II in Automotive Vehicle Body AUR20905 12 months (Vehicle Presentation) Certificate II in Automotive Vehicle Body AUR20905 12 months (Vehicle Dismantling) Certificate II in Automotive Vehicle Body AUR20905 12 months (Vehicle Glazing) Certificate II in Automotive Vehicle Body AUR20905 12 months (Paint Preparation) Certificate II in Automotive Vehicle Body AUR20905 12 months (Paint Preparation) Certificate II in Automotive Vehicle Body AUR20905 12 months (Panel Preparation) Certificate II in Automotive Vehicle Body AUR20905 12 months	Certificate III in Automotive Sales	AUR31005	24 months
Certificate II in Automotive Sales (Outdoor Power Equipment) Certificate III in Automotive Sales (Outdoor Power Equipment) Certificate III in Automotive Sales (Outdoor Power Equipment) Certificate III in Automotive Sales (Farm AUR31005 24 months Machinery) Certificate III in Automotive Sales Certificate II in Automotive Vehicle Body AUR20905 12 months Certificate II in Automotive Vehicle Body AUR20905 12 months (Vehicle Presentation) Certificate II in Automotive Vehicle Body AUR20905 12 months (Vehicle Dismantling) Certificate II in Automotive Vehicle Body AUR20905 12 months (Vehicle Glazing) Certificate II in Automotive Vehicle Body AUR20905 12 months (Vehicle Glazing) Certificate II in Automotive Vehicle Body AUR20905 12 months (Paint Preparation) Certificate II in Automotive Vehicle Body AUR20905 12 months (Panel Preparation) Certificate II in Automotive Vehicle Body AUR20905 12 months (Panel Preparation) Certificate II in Automotive Vehicle Body AUR20905 12 months	Certificate II in Automotive Sales (Heavy	AUR21105	12 months
Certificate III in Automotive Sales (Outdoor Power Equipment) Certificate III in Automotive Sales (Farm Machinery) Certificate III in Automotive Sales Certificate III in Automotive Sales Certificate II in Automotive Vehicle Body Certificate II in Automotive Vehicle Body (Vehicle Presentation) Certificate II in Automotive Vehicle Body (Vehicle Dismantling) Certificate II in Automotive Vehicle Body (Vehicle Glazing) Certificate II in Automotive Vehicle Body (Vehicle Glazing) Certificate II in Automotive Vehicle Body (Vehicle Glazing) Certificate II in Automotive Vehicle Body (Paint Preparation) Certificate II in Automotive Vehicle Body (Panel Preparation) Certificate II in Automotive Vehicle Body AUR20905 12 months	Certificate II in Automotive Sales	AUR21105	12 months
Certificate III in Automotive Sales (Farm Machinery) Certificate III in Automotive Sales Certificate III in Automotive Vehicle Body Certificate II in Automotive Vehicle Body (Vehicle Presentation) Certificate II in Automotive Vehicle Body (Vehicle Dismantling) Certificate II in Automotive Vehicle Body (Vehicle Dismantling) Certificate II in Automotive Vehicle Body (Vehicle Glazing) Certificate II in Automotive Vehicle Body (Vehicle Glazing) Certificate II in Automotive Vehicle Body (Paint Preparation) Certificate II in Automotive Vehicle Body (Panel Preparation)	Certificate III in Automotive Sales	AUR31005	24 months
Certificate III in Automotive Sales Certificate II in Automotive Vehicle Body Certificate II in Automotive Vehicle Body (Vehicle Presentation) Certificate II in Automotive Vehicle Body (Vehicle Dismantling) Certificate II in Automotive Vehicle Body (Vehicle Dismantling) Certificate II in Automotive Vehicle Body (Vehicle Glazing) Certificate II in Automotive Vehicle Body (Paint Preparation) Certificate II in Automotive Vehicle Body (Panel Preparation)	Certificate III in Automotive Sales (Farm	AUR31005	24 months
Certificate II in Automotive Vehicle Body (Vehicle Presentation) Certificate II in Automotive Vehicle Body (Vehicle Dismantling) Certificate II in Automotive Vehicle Body (Vehicle Dismantling) Certificate II in Automotive Vehicle Body (Vehicle Glazing) Certificate II in Automotive Vehicle Body (Paint Preparation) Certificate II in Automotive Vehicle Body (Panel Preparation)		AUR31005	24 months
Certificate II in Automotive Vehicle Body (Vehicle Presentation) Certificate II in Automotive Vehicle Body (Vehicle Dismantling) Certificate II in Automotive Vehicle Body (Vehicle Dismantling) Certificate II in Automotive Vehicle Body (Vehicle Glazing) Certificate II in Automotive Vehicle Body (Paint Preparation) Certificate II in Automotive Vehicle Body (Panel Preparation)	Certificate II in Automotive Vehicle Body	AUR20905	12 months
Certificate II in Automotive Vehicle Body (Vehicle Dismantling) Certificate II in Automotive Vehicle Body (Vehicle Glazing) Certificate II in Automotive Vehicle Body (Vehicle Glazing) Certificate II in Automotive Vehicle Body (Paint Preparation) Certificate II in Automotive Vehicle Body (Panel Preparation)	Certificate II in Automotive Vehicle Body	AUR20905	12 months
Certificate II in Automotive Vehicle Body (Vehicle Glazing) Certificate II in Automotive Vehicle Body (Paint Preparation) Certificate II in Automotive Vehicle Body (Panel Preparation) Certificate II in Automotive Vehicle Body (Panel Preparation) Certificate II in Automotive Vehicle Body AUR20905 Certificate II in Automotive Vehicle Body AUR20905 12 months	Certificate II in Automotive Vehicle Body	AUR20905	12 months
Certificate II in Automotive Vehicle Body (Paint Preparation) Certificate II in Automotive Vehicle Body (Panel Preparation) Certificate II in Automotive Vehicle Body (Panel Preparation) Certificate II in Automotive Vehicle Body AUR20905 12 months	Certificate II in Automotive Vehicle Body	AUR20905	12 months
Certificate II in Automotive Vehicle Body AUR20905 12 months (Panel Preparation) 12 months Certificate II in Automotive Vehicle Body AUR20905 12 months	Certificate II in Automotive Vehicle Body	AUR20905	12 months
Certificate II in Automotive Vehicle Body AUR20905 12 months	Certificate II in Automotive Vehicle Body	AUR20905	12 months
	Certificate II in Automotive Vehicle Body	AUR20905	12 months

Certificate II in Automotive Vehicle Body (Vehicle Trimming)	AUR20905	12 months
Certificate II in Bicycles	AUR20305	12 months
Certificate III in Bicycles	AUR30205	36 months
Certificate II in Marine	AUR20605	12 months
Certificate II in Motorsport	AUR21005	12 months
Certificate III in Motorsport	AUR30905	36 months
Certificate II in Outdoor Power Equipment	AUR20805	12 months
Certificate III in Outdoor Power Equipment	AUR30705	36 months
Certificate II in Automotive Administration	AUR20105	12 months
Certificate III in Automotive Administration	AUR30105	24 months
Certificate II in Automotive Warehousing/ Distribution Operations	AUR21205	12 months
Certificate III in Automotive Warehousing/Distribution Operations	AUR31105	24 months
Certificate II in Automotive Manufacturing	AUM20100	24 months

Availability for inspection

A copy of the Vocational Training Order may be inspected at any State Training Centre of the Department of Education and Training or on the Internet at http://apprenticeship.det.nsw.edu.au

PROPOSED CONSUMER CLAIMS REGULATION 2007

Invitation to comment

THE current Consumer Claims Regulation 1999 is due to be repealed on 1 September 2007. A proposed replacement regulation, the Consumer Claims Regulation 2007, has been drafted for public comment.

The purpose of the proposed Regulation is to enable the Consumer Claims Act 1998 to be effectively administered and to support its objectives.

The draft Regulation, along with a Regulatory Impact Statement which discusses the costs and benefits of the proposed requirements, is being released for consultation.

The Regulation includes requirements for:

- the process for lodgement of an application for determination of a consumer claim; and
- the limits to the jurisdiction of the Consumer, Trader and Tenancy Tribunal in relation to consumer claims.

Comments and submissions are invited from interested individuals and organisations. The draft Regulation will then be amended, if necessary, based on comments received during this consultation process, before coming into effect on 1 September 2007.

The Regulatory Impact Statement and the proposed Regulation can be requested from the Office of Fair Trading by telephone on (02) 9338 8925 or can be downloaded from the Office of Fair Trading website at www.fairtrading.nsw. gov.au.

Comments and submissions should be mailed, e-mailed or faxed by Wednesday 8 August 2007 to:

Consumer Claims Regulation 2007

Policy & Strategy Division

Office of Fair Trading, Department of Commerce PO Box 972

PARRAMATTA NSW 2124

Email: policy@oft.commerce.nsw.gov.au

Fax: (02) 9338 8918

CONTAMINATED LAND MANAGEMENT ACT 1997

Environment Protection Authority

Notice to End Remediation Declaration (Section 22 of the Contaminated Land Management Act 1997)

Notice Number 22014; Area Number 3340

Background

The land to which this notice applies was declared as a "remediation site" (declaration no. 21011) and has been the subject of an agreement to a voluntary remediation proposal (agreement no. 26027) issued by the Environment Protection Authority ("the EPA")*. The proponent carried out remediation works under the agreement. The remediation has been completed and the results have been made available to the EPA.

Revocation

Having reviewed the results of the remediation, the EPA is satisfied that it no longer has reasonable grounds to believe that the land to which this notice applies is contaminated in such a way as to present a significant risk of harm.

Pursuant to section 22 of the Contaminated Land Management Act 1997, declaration of remediation site number 21011, dated 13 February 2004 ceases to be in force on the date on which this notice is published in the *New South Wales Government Gazette*.

Land to which this notice applies

Description	Address
Lot 21 in DP 546139 Lot 22 in DP 546139 Lot 127 in DP 257531	Located between Military and Darcy Roads, Port Kembla NSW 2505.

NIALL JOHNSTON,

Acting Manager, Contaminated Sites,

Department of Environment and Climate Change

Dated: 11 July 2007

Note:

Information recorded by the EPA

Section 58 of the Contaminated Land Management Act 1997 requires the EPA to maintain a public record. A copy of this notice will be included in the public record.

Information recorded by councils

Section 59 of the Act requires the EPA to give a copy of this notice to the relevant local council. The council may then make appropriate consequential modifications to the planning certificate issued in relation to the land to which this notice applies pursuant to s.149 of the Environmental Planning and Assessment Act 1979.

Relationship to other regulatory instrument

This revocation notice does not affect the provisions of any relevant environmental planning instruments which apply to the land or provisions of any other environmental protection legislation administered by the EPA.

*The EPA is part of the Department of Environment and Climate Change (NSW)

DISTRICT COURT ACT 1973

District Court of New South Wales

Direction

PURSUANT to section 32 of the District Court Act 1973, I direct that the District Court shall sit in its civil jurisdiction at the place and time shown as follows:

Batemans Bay, 10:00 a.m., 2 June 2008 (1 week), in lieu of 16 June 2008 (1 week).

Tamworth, 10:00 a.m., 6 August 2007 (1 week), in lieu of 6 August 2007 (2 weeks).

Wollongong, 10:00 a.m., 13 August 2007 (2 weeks), in lieu of 6 August 2007 (3 weeks).

Dated this 2nd day of July 2007.

R. O. BLANCH, Chief Judge

DISTRICT COURT OF NEW SOUTH WALES

Direction

PURSUANT to section 32 of the District Court Act 1973, I direct that the District Court shall sit in its civil jurisdiction at the place and time shown as follows:

Albury 10.00am 13 August 2

13 August 2007 (1 week) In lieu of 13 August 2007 (2 weeks)

Dated this 11th day of July 2007.

R O BLANCH, Chief Judge

DISTRICT COURT OF NEW SOUTH WALES

Direction

PURSUANT to section 173 of the District Court Act 1973, I direct that the District Court shall sit in its criminal jurisdiction at the place and time shown as follows:

Griffith 10.00am 20 August 2007 (3 weeks) In lieu of 27 August 2007 (2 weeks)

Wagga Wagga 10.00am 27 August 2007 (5 weeks)

In lieu of 13 August 2007 (7 weeks)

Dated this 11th day of July 2007.

R O BLANCH, Chief Judge

GEOGRAPHICAL NAMES ACT 1966

Notice of proposal to amend Address Locality Boundaries

within the Albury City Local Government Area

PURSUANT to the provisions of section 8 of the Geographical Names Act 1966, the Geographical Names Board hereby notifies that it proposes to amend several address locality boundaries in the Albury City Local Government Area as shown on map GNB3729-1.

The proposed amended boundaries are shown on map GNB3729-1 and may be viewed at Albury City Council Administration Building, 553 Kiewa Street, Albury and the office of the Geographical Names Board, Land and Property Information, 346 Panorama Ave, Bathurst NSW 2795 for a period of one month from 14th July 2007.

Any person wishing to make comment upon this proposal may within one (1) month of the date of this notice write to the Secretary of the Board with that comment.

Details of this proposal may also be viewed and submissions lodged on the Geographical Names Board's internet site at www.gnb.nsw.gov.au under the heading of New Proposals.

WARWICK WATKINS, Chairperson

Geographical Names Board PO Box 143 BATHURST NSW 2795

GEOGRAPHICAL NAMES ACT 1966

Notice of proposal to Amend Address Locality Names and Boundaries

Within the Maitland City Local Government Area

PURSUANT to the provisions of section 8 of the Geographical Names Act 1966, the Geographical Names Board hereby notifies that it proposes amend address locality boundaries in the Maitland City Local Government Area as shown on map GNB3548-1-A.

The proposed amendments will enable the creation of a new address locality called Chisholm.

The proposed boundaries for the new address locality of Chisholm are shown on map GNB3548-1-A which may be viewed at Maitland City Council Administration Centre, 285-287 High Street, Maitland, the Maitland Library, Cnr High Street and Belmore Road, Maitland, Thornton Library, Taylor Avenue Thornton and at the office of the Geographical Names Board, Land and Property Information, 346 Panorama Ave, Bathurst NSW 2795 for a period of one month from date of this notice.

Details of this proposal may also be viewed and submissions lodged on the Boards web site at www.gnb. nsw.gov.au.

Any person wishing to make comment upon this proposal may within one (1) month of the date of this notice write to the Secretary of the Board with that comment.

WARWICK WATKINS, Chairperson

Geographical Names Board PO Box 143 BATHURST NSW 2795

GEOGRAPHICAL NAMES ACT 1966

Notice of proposal to determine Address Locality Names and Boundaries within the Cessnock Local Government Area

PURSUANT to the provisions of section 8 of the Geographical Names Act 1966, the Geographical Names Board hereby notifies that it proposes to determine address locality names and boundaries in the Cessnock City Local Government Area as shown on map GNB3567-1.

The following sixty two names are proposed for address localities as shown on map GNB3567-1: *Aberdare, Abermain, Abernethy, Allandale, Bellbird Heights, Bellbird, Bishops*

Bridge, Black Hill, Blaxlands Arm, Branxton, Brunkerville, Buchanan, Bucketty, Buttai, Cedar Creek, Cessnock, Cliftleigh, Congewai, Corrabare, Dairy Arm, East Branxton, Ellalong, Elrington, Fernances Crossing, Four Mile Creek, Greta Main, Greta, Heddon Greta, Kearsley, Keinbah, Kitchener, Kurri Kurri, Laguna, Lochinvar, Lovedale, Loxford, Millfield, Milsons Arm, Mount View, Mount Vincent, Mulbring, Murrays Run, Narone Creek, Neath, North Rothbury, Nulkaba, Olney, Paxton, Paynes Crossing, Pelaw Main, Pelton, Pokolbin, Quorrobolong, Richmond Vale, Rothbury, Sawyers Gully, Stockrington, Sweetmans Creek, Watagan, Weston, Wollombi, Yengo National Park.

Map GNB3567-1 may be viewed at Cessnock City Council Administration Building, Cessnock Library, Greta Post Office, Kurri Kurri Library, Laguna General Store, Mulbring General Store, Pokolbin General Store, Wollombi General Store, Paxton General Store and Millfield General Store from Monday 2 July 2007 until Friday 10 August 2007.

A copy of map GNB3567-1 will also be on display at the office of the Geographical Names Board, Land and Property Information, 346 Panorama Ave, Bathurst NSW 2795 during the above dates.

Any person wishing to make comment upon this proposal may prior to 17 August 2007 write to the Secretary of the Geographical Names Board with that comment. This proposal may also be viewed and submissions lodged on the Geographical Names Board web site at www.gnb.nsw.gov. au during the one month consultation period.

WARWICK WATKINS, Chairperson

Geographical Names Board PO Box 143 BATHURST NSW 2795

GREYHOUND AND HARNESS RACING ADMINISTRATION ACT 2002

ORDER

I, GRAHAM JAMES WEST, Minister for Gaming and Racing, pursuant to clause 5 of schedule 4 of the Greyhound and Harness Racing Administration Act 2002 do, by this my order, transfer the below mentioned asset of the Greyhound and Harness Racing Regulatory Authority to Harness Racing New South Wales on the conditions set out below.

ASSET

Land: Lot 1011 in Deposited Plan 847024 at Black Hill

Local Government Area: Newcastle

Parish of Hexham

County of Northumberland Land Title Diagram: DP847024

CONDITIONS

- (a) The transferee indemnifies the transferor against any outstanding liabilities such as Council rates, water rates and any other outgoings.
- (b) Any proceeds derived from the sale of the land, or commercial benefit from the development of the land, be directed towards the further development of harness racing in the Hunter Valley.

This order takes effect forthwith.

Dated this 28th day of June 2007.

GRAHAM WEST, M.P., Minister for Gaming and Racing Minister for Sport and Recreation

LEGAL PROFESSION ADMISSION RULES 2005

Amendments

- 1. Amendments to Rule 94
 - (i) Amend Rule 94(a) by deleting the word "and"
 - (ii) Amend Rule 94(b) by deleting the full stop and adding at the end the word "and"
 - (iii) Add Rule "94(c) such test of the English language competence as the Board from time to time by resolution prescribes."
- 2. Amendment to Second Schedule

Insert "OR Law, Lawyers and Society" after Macquarie University – Legal Ethics".

LOCAL GOVERNMENT ACT 1993

Proclamation

MARIE BASHIR, Governor

I, Professor Marie Bashir A C, CVO, Governor of the State of New South Wales, with the advice of the Executive Council, and in pursuance of section 218B of the Local Government Act 1993, hereby alter the boundaries of the Area of Goulburn Mulwaree, constituted as the Area of Greater Argyle by Proclamation in Government Gazette No. 32 of 11 February 2004 and renamed as Goulburn Mulawaree by proclamation in Government Gazette No. 166 of 22 October 2004 and the Area of Upper Lachlan Shire as described by Proclamation in Government Gazette No. 84 of 30 June 2006, by redefining the boundary of the Area of Goulburn Mulwaree with the Area of Upper Lachlan Shire so that they are respectively described as shown in Schedules A and B hereto.

Signed and sealed at Sydney, this 27th day of June 2007.

By Her Excellency's Command,

Hon PAUL LYNCH, M.P., Minister for Local Government

GOD SAVE THE QUEEN!

Schedule A:

Area of Goulburn Mulwaree (as altered)

Area about 3276.45 square kilometers. Commencing at the confluence of the Paddys River with the Wollondilly River: and bounded thence by the latter river upwards to the eastern prolongation, of the northern boundary of Lot 160, DP 750014; by that prolongation, boundary, the western boundary of that lot and its prolongation, westerly and southerly to, again the Wollondilly River; by that river, upwards to the northern prolongation of the generally southeastern boundary of Lot 18, DP 1056592; by that prolongation, part of that boundary and its prolongation, generally southwesterly and northerly to, again the Wollondilly River; by that river upwards to the eastern prolongation of the northern boundary of Lot 112, DP 750014; by that prolongation,

boundary and a line, westerly, part of the westmost eastern boundary of Lot 134, DP 750014, southerly and the northern and western boundaries of Lot 96, DP 750014 and its prolongation, westerly and southerly to, again, the Wollondilly River; by that river, upwards to the generally northern boundary of the Parish of Norrong, County of Argyle; by part of that boundary generally westerly, the westmost eastern, the southern and western boundaries of Lot 2, DP 849937 and its prolongation, southerly, westerly and northerly to the Tarlo River; by that river, upwards to the southern prolongation of the eastern boundary of Lot 171, DP 750048; by that prolongation, boundary and the northern boundary of that lot, northerly and westerly, the generally north-eastern, the generally northern, western and southern boundaries of Lot 7, DP 1022151 and its prolongation, generally north-westerly, generally westerly, southerly and easterly to, again, the Tarlo River; by that river, downwards to the northern prolongation of the eastern boundary of lot 3, DP 1080013; by that prolongation and boundary and the generally southern and part of the generally western boundaries of that lot, southerly, generally westerly and generally northerly, the southern, generally western and northern boundaries of Lot 2, DP 1080013 and its prolongation, westerly, generally northerly and easterly to, again, the Tarlo River; by that river, downwards to the south-western prolongation of the generally south-eastern boundary of Lot 1, DP 1080013; by that prolongation, boundary, the generally eastern and part of the northern boundaries of that lot, generally north-easterly, generally northerly and westerly, the eastern and the generally north-eastern boundaries of Lot 3, DP 804128, northerly and generally north-westerly to the generally south-eastern side of Holloways Road; by that side of that road, generally south-westerly to the eastern boundary of Lot 6, DP 250505; by that boundary and its prolongation, southerly to the Tarlo River, aforesaid; by that river, upwards to the north-eastern prolongation of the generally southeastern boundary of Lot 24, DP 750045; by that prolongation, boundary the generally southern and the western boundaries of that lot, generally south-westerly, generally westerly and northerly, part of the southern and the western boundaries of Lot 204, DP 750045, westerly and northerly, part of the southern, the western and northern boundaries of Lot 175, DP 750045, westerly, northerly and easterly, part of the western and the northern boundaries of Lot 77, DP 750045 and its prolongation, northerly and easterly to, again, the Tarlo River; by that river, upwards to the western prolongation of the southern boundary of Lot 159, DP 750048; by that prolongation, boundary, the eastern and northern boundaries of that lot and its prolongation, easterly, northerly and westerly to, again, the Tarlo River; by that river upwards to the eastern prolongation of the southern boundary of Lot 2, DP 574886; by that prolongation, boundary, the northeastern, northern and generally north-western boundaries of that lot and its western prolongation, easterly, north-westerly, westerly and generally south-westerly to, again, the Tarlo River; by that river upwards to the eastern prolongation of the southern boundary of Lot 42, DP 750045; by that prolongation, boundary and part of the western boundary of that lot, westerly and northerly, a line westerly, the generally northern boundary of Lot 2, DP 855861 and its prolongation, generally westerly, part of the generally south-eastern and the southern boundaries of Lot 3, DP 855861, generally south-westerly and westerly, part of the eastern boundary of Lot 138, DP 750045, southerly, part of the generally northeastern boundary of Lot 21, DP 717407, generally northwesterly, the generally south-eastern boundary of Lot 249, DP 750045, generally north-easterly, part of the generally northern boundary of the Parish of Rhyanna, generally westerly, part of the generally eastern and the generally southern boundaries of the parish of Upper Tarlo, generally southerly and generally westerly, the eastern boundary of Lot 290, DP 750052 and a line southerly, part of the generally northern and the eastern boundaries of Lot 191, DP 750054, generally easterly and southerly, the eastern and southern boundaries of Lot 3, DP 837115, southerly and westerly, the northern prolongation of the eastern boundary of Lot 86, DP 750054 and that boundary, southerly, the generally northern and generally western boundaries of DP 1070138, generally westerly and generally southerly and the southern boundary of Lot 91, DP 750054, westerly to the generally eastern side of Woodhouselee Road; by that side of that road, generally southerly to the north-eastern prolongation of the northwestern boundary of Lot 6, DP 248872; by that prolongation, boundary and its prolongation, south-westerly, the generally eastern, the southern and part of the generally south-western boundaries of Lot 2, DP 865464, generally southerly, westerly and generally north-westerly, the generally southern and part of the western boundaries of Lot 3, DP 1009265, generally westerly and northerly, the southern boundary of Lot 52, DP 750054, a line and the southern boundary of Lot 5, DP 537091, westerly and the generally north-eastern boundaries of Lot 4, DP 537091, and its prolongation, northerly and generally north-westerly to the Wollondilly River, aforesaid; by that river, downwards to the north-eastern prolongation of the south-eastern boundary of Lot 37, DP 701328; by that prolongation, boundary and part of the generally southern boundary of that lot, south-westerly and generally westerly, part of the generally eastern boundaries of the Parishes of Gurrundah and Mutmutbilly, generally southerly, part of the generally northern, eastern and southeastern boundaries of Lot 6, DP 569308, easterly, southerly and south-westerly, again, part of the eastern boundary of the Parishes of Mutmutbilly and Milbang, southerly, the north-eastern, eastern and south-eastern boundaries of Lot 1, DP 841406, south-easterly, southerly and south-westerly, a line southerly across the Hume Highway, the generally north-eastern boundary of Lot 12, DP 732519, generally south-easterly, the generally south-western boundary of Lot 94, DP 750057, generally south-easterly, part of the northwestern boundary of Lot 12, DP 732520, south-westerly, part of the northern and the north-western boundaries of Lot 1, DP 121945, westerly and south-westerly, the western boundary of Lot 1, DP 188898 and its prolongation, southerly, part of the northern, the western boundaries of Lot 93, DP 750057 and its prolongation, westerly and southerly, the generally north-western and western boundaries of Lot 2, DP 570401, generally south-westerly and southerly, the generally north-eastern side of internal roads running through Lot 2, DP 603300, generally south-easterly, part of the generally eastern boundary of the Parish of Milbang, aforesaid, generally northerly, the northern boundary of Lot 2, DP 603300, easterly to the range forming the eastern watershed of Collector Creek; by that range, generally southeasterly to the southern boundary of Lot 247, DP 750047; by part of that boundary and the northern boundary of Lot 183, DP 750047 and its prolongation, easterly, part of the generally western boundary of lot 169, DP 750047, southerly, the western, southern and eastern boundaries of Lot 162, DP 750047, southerly, easterly and northerly, part of the western boundary of Lot 2, DP 235058, northerly and the northern boundary of Lot 1, DP 1019018, easterly, to the generally north-western side of the Federal Highway; by that side of that highway, generally south-westerly to, again, the range forming the eastern watershed of Collector Creek; by that

range and the Great Dividing Range, generally southerly to the road from Bugendore to Goulburn; by that road northeasterly, the road forming the northern boundary of Portion 212, Parish of Merigan, the northern and an eastern boundary of Portion 213, a northern and a western boundary of Portion 282 easterly, southerly, again easterly and northerly to the southernmost generally southern boundary of Lot 1, D.P. 564552; by part of that boundary and part of the westernmost eastern boundary of Portion 294 and its prolongation generally easterly and northerly to the road forming the northernmost boundary of the lastmentioned portion; by that road easterly to the western boundary of the Goulburn to Bombala Railway Lands; by part of that boundary northerly to the western prolongation of the northern boundary of Portion 130; by that prolongation and boundary easterly to the road from Bungendore to Bungonia; by that road northeasterly of the range forming the eastern watershed of Merigan Creek; by that range generally northerly and a ridge within Portion 142 and its continuation generally southeasterly to Boro Creek; by that creek downwards to the eastern boundary of Portion 67; by part of the generally northeastern boundary of the Parish of Merigan generally southeasterly to Boro Creek of the western boundary of Portion 84, parish of Mulwaree, County of Argyle; again by Boro Creek and Shoalhaven River downwards and Kangaroo River and Bundanoon Creek upwards to a point approximately 150 metres north-west of the confluence of the last mentioned creek and Tallowa Gully; by a line westerly to the line of cliffs forming the northwestern escarpment of Tallowa Gully by that escarpment generally south-westerly to Bull Point Gully; by that gully downwards and Tallowa Gully, aforesaid, upwards to the generally western boundary of the Parish of Caoura, County of Camden; by part of that boundary generally northerly to the northern boundary of Portion 44, Parish of Bumballa; by that boundary westerly, part of the eastern and part of the northern boundaries of Portion 18 northerly and westerly part of the eastern and part of the northern boundaries of Portion 16 northerly and westerly and the eastern boundary of Portion 14 and its prolongation northerly to the generally southern boundary of the Parish of Wingello; by part of that boundary generally westerly to the generally northern boundary of Lot 2, D.P. 71717; by part of that boundary generally westerly, part of the generally western boundary of Portion 190 generally northerly, the southern and westernmost western boundaries of Portions 168 westerly and northerly and the northern boundaries of Portions 175 and 111 (and its prolongation) westerly to the eastern boundary of Portion 103; by part of that boundary and its prolongation generally northerly to the generally western boundary of the Parish of Wingello; by part of that boundary generally northerly to Paddys River, aforesaid and by that river downwards to the point of commencement.

Schedule B

Area of Upper Lachlan Shire (as altered)

Area about 7242.48 square kilometres. Commencing at the confluence of the Lachlan and Abercrombie Rivers at Lake Wyangala: and bounded thence by the former river and Old Man Gunyah Creek upwards to the generally western boundary of Portion 139, Parish of Opton, County of King; by that boundary and the generally western boundaries of Portions 151, a line, 141 and 143 generally southerly to the range forming the eastern watershed of Pudman Creek; by that range generally southerly to the generally western boundary of Portion 185, Parish of Blakney; by that boundary

and the generally western boundaries of Portions 71, 134 and 182 (part) generally southerly to the eastern prolongation of the generally southern boundary of Portion 64; by that prolongation and part of that boundary generally westerly to the range forming the south-eastern watershed of Pudman Creek; by that range generally south-westerly to the eastern boundary of Lot 2, D.P. 211320; by part of that boundary southerly and part of the southern boundary of that lot westerly to the northern prolongation of the eastern boundary of Portion 68; by that prolongation and boundary southerly and the generally south-eastern boundary of that portion, a line and the generally south-eastern boundary of Portion 69, generally south-westerly, the generally south-eastern and generally south-western boundaries of Portion 27, generally south-westerly and generally north-westerly, the generally southern boundaries of Portions 49, 298, a line and 295, Parish of Crosby, generally westerly, the generally southern and generally western boundaries of Portion 234, generally westerly and generally northerly, the generally western boundary of Portion 264, generally northerly, the generally south-western boundaries of Portions 265, 309 and 48, and a line generally north-westerly, part of the southernmost southern and part of the generally western boundaries of Portion 301, westerly and generally northerly to the range forming the north-eastern watershed of Kangiara Creek; by that range generally north-westerly to the eastern boundary of Portion 224, Parish of Olney; by that boundary and the generally north-eastern boundary of that portion, northerly and generally north-westerly, part of the eastern and the northern boundaries of Portion 211, northerly and westerly, the easternmost eastern boundary of Portion 312, northerly, the southern and part of the western boundaries of Portion 184, westerly and northerly, the generally southern boundaries of Portions 310, 311, 314 and 315, generally westerly, the generally south-eastern boundaries of Portions 150, 317 and Portions 213 and 216, Parish of Taunton, generally southwesterly, part of the northern, the western and part of the southern boundaries of Portion 234, westerly, southerly and easterly, the northern prolongation of the eastern boundary of Portion 146, that boundary and its prolongation, southerly, part of the northern boundary of Portion 156, westerly, part of the eastern and the northern boundaries of Portion 147, northerly and westerly, a line, the northern boundaries of Portions 133 and 161 and their prolongation westerly, part of the eastern and southern boundaries of Portion 9, southerly and westerly, the easternmost eastern, the generally northern and part of the western boundaries of Portion 25, northerly, generally westerly and southerly, the eastern prolongation of the southern boundary of Portion 130, that boundary, the southern boundary of Portion 125 and its prolongation, westerly, part of the north-eastern, the eastern and the southern boundaries of Portion 124, south-easterly, southerly and westerly, the southern boundary of Portion 99 and its prolongation westerly to Boorowa River; by that river downwards to the generally northern boundary of the Parish of Eubindal, County of Harden; by that boundary and part of the generally western boundary of that parish, generally westerly and generally southerly to the range forming the generally south-western watershed of the Boorowa River; by that range generally south-easterly, the range forming the generally south-western watershed of Blakney Creek, generally south-easterly, Mundoonen range, generally southeasterly, to the generally northern boundary of Lot 1, DP 1002800: by part of that boundary, generally westerly, the western boundary of that lot and the generally south-western boundary of Lot 2, DP 245337, southerly and generally south-easterly to again the Mundoonen Range; by part of

that range, generally south-easterly to the western boundary of Lot 1, DP 1024315; by part of that boundary and the southern boundary of that lot, southerly and easterly, the generally western and northern boundaries of Lot 2, DP 1024315, generally northerly and easterly, part of the western boundary of Lot 1, DP 859196 and its prolongation, northerly, part of the generally south-eastern boundary of Lot 3, DP 1024315, generally north-easterly, the northern boundary of Lot 1, DP 859196 and its prolongation, easterly, the generally western boundaries of Lot 198 and 203, DP 754113 and Lot 225, DP 754132, generally southerly, the generally western and southern boundaries of Lot 209, DP 754132, generally southerly and easterly, the generally southern and part of the eastern boundaries of Lot 214, DP 754132, generally easterly and northerly, the southern boundary of Lot 223, DP 754132, easterly and the western and generally northern boundaries of Lot 61, DP 133825, northerly and generally easterly to the generally western side of Gundaroo Road; by that side of that road, generally northerly to the south-western prolongation of the generally south-eastern boundary of Lot 1, DP 815493; by that prolongation, boundary and the eastern boundary of that lot, generally north-easterly and northerly, part of the generally south-western boundary of Lot 181, DP 754127, generally south-easterly, the generally north-eastern boundary of Lot 227, DP 754132, generally south-easterly, the western boundary of Lot 1, DP 594328, southerly, part of the northern, the western and the generally south-western boundaries of Lot 180, DP 754127 and its prolongation, westerly, southerly and generally south-easterly, part of the generally western, the northern and part of the generally eastern boundaries of Lot 84, DP 754127, generally northerly, easterly and southerly, part of the generally northern, generally western and southern boundaries of Lot 83, DP 754127 and its prolongation, westerly, generally southerly and easterly, part of the western boundary of Lot 81, DP 754127 northerly, a line, the western boundaries of Lots 110 and 165, DP 754127, northerly, the western and northern boundaries of Lot 105, DP 754127, northerly and easterly, the northern and part of the eastern boundaries of Lot 106, DP 754127, easterly and southerly ,part of the generally northern and the eastern boundaries of Lot 111, DP 754127 and its prolongation, easterly and southerly, part of the northern and the generally eastern boundaries of Lot 81, DP 754127, easterly and generally southerly, the generally southeastern boundary of Lot 159, DP 754127, generally northeasterly, the generally northern boundary of Lot 31, DP 754132, generally easterly, a line north-easterly, the generally south-eastern boundaries of Lot 18, DP 754883 and Lot 122, DP 618106, generally north-easterly, part of the eastern boundary of Lot 122, DP 618106, the eastern boundary of Lot 59, DP 750008, again, part of the eastern boundary of Lot 122, DP 618106 and its prolongation, northerly to the road from Gunning to Collector; by that road, generally easterly to the northern prolongation of the western boundary of Lot 13, DP 750008; by that prolongation, boundary and the southern boundary of that lot and a line, easterly, the western and northern boundaries of Lot 1, DP 88988, northerly and easterly, the northern boundary of Lot 1, DP 126009, easterly, a line north-easterly across Collector Road, part of the generally south-western and the generally northwestern boundaries of Lot 7004, DP 96216, generally northwesterly and generally north-easterly, part of the northern boundary of Lot A, DP 86342, easterly, the western and part of the north-western boundaries of Lot 204, DP 750008, northerly and north-easterly, the western and northern boundaries of Lot 203, DP 750008, northerly and easterly, a line, the northern boundaries of Lots 142, 126, 123 and 122,

DP 750008 and their prolongation, easterly, part of the western and part of the northern boundaries of Lot 257, DP 750008, northerly and easterly and part of the western boundary of Lot 8, DP 1022142, northerly the range forming the eastern watershed of Collector Creek; by that range, generally north-westerly to the generally north-western side of the Federal Highway; by that side of that highway, generally north-easterly to the northern boundary of Lot 1, DP 1019018; by that boundary, westerly, part of the western boundary Lot 2, DP 235058, southerly, the eastern, southern and western boundaries of Lot 162, DP 750047, southerly, westerly and northerly, part of the generally western boundary of Lot 169, DP 750047, northerly, the eastern prolongation of the northern boundary of Lot 163, DP 750047, that boundary and part of the southern boundary of Lot 247, DP 750047, westerly to, again, the range forming the eastern watershed of Collector Creek; by that range, generally northwesterly to the northern boundary of Lot 2, DP 603300; by that boundary westerly, part of the generally eastern boundary of the Parish of Milbang, generally southerly, the generally north-eastern side of the internal roads running through Lot 2, DP 603300, generally north-westerly, the western and generally north-western boundaries of Lot 2, DP 570401, northerly and generally north-easterly, the western and part of the northern boundaries of Lot 93, DP 750057, northerly and easterly, the southern prolongation of the western boundary of Lot 1, DP 188898 and that boundary, northerly, the north-western and part of the northern boundaries of Lot 1, DP 121945, north-easterly and easterly, part of the northwestern boundary of Lot 12, DP 732520, north-easterly, the generally south-western boundary of Lot 94, DP 750057, generally north-westerly, the generally north-eastern boundary of Lot 12, DP 732519, generally north-westerly, a line northerly across the Hume Highway, the south-eastern, eastern and north-eastern boundaries of Lot 1, DP 841406, north-easterly, northerly and north-westerly, part of the eastern boundaries of the Parishes of Milbang and Mutmutbilly, northerly, the south-eastern, eastern and part of the generally northern boundaries of Lot 6, DP 569308, north-easterly, northerly and westerly, part of the generally eastern boundaries of the Parishes of Mutmutbilly and Gurrundah, generally northerly, the southern and southeastern boundaries of Lot 37, DP 701328 and its prolongation, easterly and north-easterly to the Wollondilly River; by that river, upwards to the north-western prolongation of the generally north-eastern boundary of Lot 4, DP 537091; by that prolongation, boundary and the eastern boundary of that lot, generally south-easterly and southerly, the southern boundary of Lot 5, DP 537091, a line and the southern boundary of Lot 52, DP 750054, easterly, part of the western and the generally southern boundaries of Lot 3, DP 1009265, southerly and generally easterly, part of the generally southwestern, the southern and the generally eastern boundaries of Lot 2, DP 865464, generally south-easterly, easterly and generally northerly, the south-western prolongation of the north-western boundary of Lot 6, DP 248875, that boundary and its prolongation, north-easterly to the generally eastern side of Woodhouselee Road; by that side of the latter road, generally northerly to the southern boundary of Lot 91; DP 750054; by that boundary, easterly, the generally western and part of the generally northern boundaries of DP 1070138, generally northerly and generally westerly, the eastern boundary of Lot 86, DP 750054 and its prolongation, northerly, the southern and eastern boundaries of Lot 3, DP 837115, easterly and northerly, the eastern and part of the generally northern boundaries of Lot 191, DP 750054, northerly and generally westerly, the southern prolongation

of the eastern boundary of Lot 290, DP 750052 and part of that boundary northerly, the generally southern and part of the generally southern and part of the generally eastern boundaries of the Parish of Upper Tarlo, generally easterly and generally northerly, the generally northern boundary of the Parish of Rhyanna, generally easterly, the generally south-eastern boundary of Lot 249, DP 750045, generally south-westerly, part of the generally north-eastern boundary of Lot 21, DP 717407, generally south-easterly, part of the eastern boundary of Lot 138, DP 750045, northerly, thr southern and part of the generally south-eastern boundaries of Lot 3, DP 855861, easterly and generally north-easterly, the western prolongation of the generally northern boundary of Lot 2, DP 855861 and its prolongation, generally easterly, part of the western and southern boundaries of Lot 42, DP 750045 and its prolongation, southerly and easterly to the Tarlo River; by that river, downwards to the western prolongation of the generally north-western boundary of Lot 2, DP 574886; by that prolongation, boundary, the northern, north-eastern and southern boundaries of that lot and its prolongation, generally north-easterly, easterly, southeasterly and westerly to, again, the Tarlo River; by that river, downwards to the western prolongation of the northern boundary of Lot 159, DP 750048; by that prolongation, boundary, the eastern and southern boundaries of that lot, easterly, southerly and westerly to, again, the Tarlo River; by that river downwards to the eastern prolongation of the northern boundary of Lot 77, DP 750045; by that prolongation, boundary and part of the western boundary of that lot, westerly and southerly, the northern, western and part of the southern boundaries of Lot 175, DP 750045, westerly, southerly and easterly, the western and part of the southern boundaries of Lot 204, DP 750045, southerly and easterly, the western, southern and south-eastern boundaries of Lot 24, DP 750045 and its prolongation, southerly, easterly and north-easterly to. Again, the Tarlo River; by that river, downwards to the southern prolongation of the eastern boundary of Lot 6, DP 250505; by that prolongation and boundary, northerly to the generally south-eastern side of Holloways Road; by that side of that road, generally northeasterly to the generally north-eastern boundary of Lot 3, DP 804128; by that boundary and the eastern boundary of that lot, generally south-easterly and southerly, part of the northern, the generally eastern and the south-eastern boundaries of Lot 1, DP 1080013 and its prolongation, easterly, generally southerly and south-westerly to, again, the Tarlo River; by that river upwards to the eastern prolongation of the northern boundary of Lot 2, DP 1080013; by that prolongation, boundary, the generally western and southern boundaries of that lot, westerly, generally southerly and easterly, part of the generally western, the generally southern and the eastern boundaries of Lot 3, DP 1080013 and its prolongation, generally southerly, generally easterly and northerly to, again, the Tarlo River; by that river, upwards to the eastern prolongation of the southern boundary of Lot 7, DP 1022151; by that prolongation, boundary, the western, the generally northern and the generally north-eastern boundaries of that lot, westerly, northerly, generally easterly and generally south -easterly, the northern and eastern boundaries of Lot 171, DP 750048 and its prolongation, easterly and southerly to, again, the Tarlo River; by that river, downwards to the northern prolongation of the western boundary of Lot 2, DP 849937; by that prolongation, boundary, the southern and the westmost eastern boundaries of that lot, southerly, easterly and northerly, the generally northern boundary of the Parish of Norrong, generally easterly to the Wollondilly River, aforesaid; by that river,

downwards to the southern prolongation of the western boundary of Lot 96, DP 750014; by that prolongation, boundary and the northern boundary of that lot, northerly and easterly, part of the westmost eastern boundary of Lot 134, DP 750014, northerly, the western prolongation of the northern boundary of Lot 112, DP 750014, that boundary and its prolongation, easterly to, again, the Wollondilly River; by that river, downwards to the northern prolongation of the generally south-eastern boundary of Lot 18, DP 1056592; by that prolongation, boundary and its prolongation, southerly and generally north-easterly to, again, the Wollondilly River; by that river downwards to the southern prolongation of the western boundary of Lot 160, DP 750014; by that prolongation, boundary, the northern boundary of that lot and its prolongation, northerly and easterly to, again, the Wollondilly River; by that river, downwards and Guineacor; Mares Forest and Wombeyan Creeks upwards to the generally southern boundary of the Parish of St Columba, County of Westmoreland; by part of that boundary easterly and part of the generally eastern boundary of that parish generally northerly to the western prolongation of the northern boundary of Portion 60, Parish of Guineacor; by that prolongation easterly to the generally northern boundary of the parish; by part of that boundary generally easterly to Murruin Creek; by that creek, Shivering Creek and an eastern branch of Shivering Creek upward to the source of the last mentioned creek at Mount Shivering; by a ridge from that mount north-easterly and Murruin Range generally northwesterly to the eastern corner of Portion 2, Parish of Banshea; by the south-eastern boundaries of that portion and Portion 1 southerly to the generally south-western boundary of that parish; by part of that boundary and part of the generally south-western boundary of the Parish of Abercorn generally north-westerly to the western corner of Portion 8; by a line southerly to the source of a northern branch of Abercrombie River, aforesaid, and by that branch and river downwards to the point of commencement.

PARLIAMENTARY ELECTORATES AND ELECTIONS ACT 1912

Appointment of Returning Officers

PURSUANT to Section 21AR of the Parliamentary Electorates and Elections Act 1912, the following persons were appointed as Returning Officers for the NSW State General Election held on Saturday 24 March 2007.

DISTRICT	NAME
ALBURY	Peter MEARS
AUBURN	John NEELY
BALLINA	Jeffrey SMITH
BALMAIN	Malcolm WILSON
BANKSTOWN	Barry PITTMAN
BARWON	Sally JARDINE
BATHURST	Stuart EVENNETT
BAULKHAM HILLS	Trevor KIRK
BEGA	James HANLEY
BLACKTOWN	Carol RAY
BLUE MOUNTAINS	Andrew FRATER
BURRINJUCK	David CLARK
CABRAMATTA	Terry ALBREW
CAMDEN	Paul SWEENEY
CAMPBELLTOWN	Gay BZADOUGH
CANTERBURY	Pauline ZERBO

CASTLE HILL Lisé BELLAM **CESSNOCK** Graeme O'BRIEN **CHARLESTOWN** Yvonne ANDERSON **CLARENCE** Raymond ENDEAN **COFFS HARBOUR** Wendy DOUST COOGEE Patricia LEWIS Kevin CURBY **CRONULLA DAVIDSON** Max PURVIS **DRUMMOYNE** John ARNOLD **DUBBO** Russell SEAR **EAST HILLS** Michael MOORE **EPPING** James CLARKE **FAIRFIELD** Mazen ARIDAH **GOSFORD** Mark BROWNE **GOULBURN** Ross WHITTAKER **GRANVILLE** Garry MORTIMER Janine FORREST **HAWKESBURY HEATHCOTE** Craig DE PLATER **HEFFRON** Reinier JESSURUN **HORNSBY** Darrell FLANAGAN **KEIRA Greg GREENING KIAMA** Alan HARDY **KOGARAH** Paul WILCOCK **KU-RING-GAI** Neil BENJAMIN LAKE MACQUARIE Judith MCGOWAN **LAKEMBA** Jeanette FERGUSON LANE COVE Dick LEE LISMORE John ARTHUR LIVERPOOL Ted TOKARCZYK **LONDONDERRY** Maryanne ROSEN Maureen MORRIS MACQUARIE FIELDS MAITLAND Lloyd BEVAN **MANLY** Jane HARRIS Lindsay FREEMAN MAROUBRA **MARRICKVILLE Ross WILLIAMS** Robyn EVES MENAI **MIRANDA** John KIRKLAND **MONARO** Theresa HACKETT **MOUNT DRUITT** Ray POZZATO **MULGOA** Judith SHAW **MURRAY-DARLING** Carol ROWLANDS **MURRUMBIDGEE** David SARAH Noel DONNELLY **MYALL LAKES NEWCASTLE** Catherine COLE **NORTH SHORE** John WARD NORTHERN TABLELANDS Lynette SCHUH Victor GRASTY **OATLEY ORANGE** Ross BAKER OXLEY Paul WITTMAN **PARRAMATTA** Vicki GALLEN **PENRITH** Lou DEUTSCHER **PITTWATER** Chris MCGUCKIN PORT MACQUARIE Kerry CRAWFORD PORT STEPHENS Leanne SULLIVAN RIVERSTONE Wilfred VAN EMMERIK **ROCKDALE** John CLARKE **Bill PURDUE** RYDE Vic MIGLIONICO SHELLHARBOUR Sheree STUART **SMITHFIELD**

SOUTH COAST **STRATHFIELD SWANSEA SYDNEY TAMWORTH TERRIGAL** THE ENTRANCE **TOONGABBIE TWEED UPPER HUNTER VAUCLUSE** WAGGA WAGGA WAKEHURST WALLSEND WILLOUGHBY WOLLONDILLY WOLLONGONG **WYONG**

Grahame ALLEN Julie FOWLER Karynlee MOSSMAN David OATLEY Leanne COURTNEY Kevin STREET Karen ALCHIN Allan PETERSEN Len SPARREBOOM Paul OLIVER Kate HOWARD Marian COOMBS Roland GRIPLAS Terry COLLINS John FYFE Greg LEES Alison DUNN Catherine STARLING

COLIN BARRY, Electoral Commissioner

PARLIAMENTARY ELECTORATES AND ELECTIONS ACT 1912

Appointment of Polling Places

PURSUANT to Section 84 of the Parliamentary Electorates and Elections Act 1912, the following polling places were appointed for the NSW State General Election held on Saturday 24 March 2007.

ALBURY

ALBURY
ALBURY EAST
ALBURY HIGH SCHOOL
ALBURY NORTH
ALBURY NORTH
CENTRAL
ALBURY SOUTH
ALBURY WEST
BALLDALE
BROCKLESBY
BURRUMBUTTOCK
COROWA
COROWA HOSPITAL

COROWA SOUTH **CULCAIRN** DAYSDALE GEROGERY **GLENROY** HENTY **HOLBROOK HOWLONG HUME JINDERA** JINGELLIC KHANCOBAN LAVINGTON LAVINGTON EAST LOWESDALE MULLENGANDRA MULWALA

Albury Public School Albury Sports Stadium Albury High School Albury North Public School Albury Masonic Centre

Albury South Youth Club Hall Albury West Public School Balldale Public School Brocklesby Public School Burrumbuttock Public School Corowa Public School Corowa Health Service Physiotherapy Wing Corowa South Public School Culcairn Public School Daysdale Public Hall Gerogery Commemoration Hall Glenroy Public School Henty Public School Holbrook Public School Howlong Public School Hume Public School Jindera Public School Jingellic Showgrounds Khancoban Community Hall Lavington Public School Lavington East Public School Lowesdale Public School

Mullengandra Public School

Mulwala Civic Centre

ROSEWOOD SPRINGDALE HEIGHTS

SYDNEY (ALBURY)
TABLE TOP
THURGOONA
TOOMA
TUMBARUMBA
WALBUNDRIE
WALLA WALLA
WOOMARGAMA

AUBURN AUBURN AUBURN EAST

AUBURN NORTH

AUBURN WEST
BERALA
BERALA SOUTH
BIRRONG
CHESTER HILL
CHULLORA
LIDCOMBE
LIDCOMBE SOUTH
NEWINGTON CENTRAL
REGENTS PARK

SEFTON

SILVERWATER SYDNEY (AUBURN) TRINITY AUBURN

BALLINA

ALSTONVILLE
BALLINA
BALLINA EAST
BALLINA HOSPITAL
BALLINA NORTH
BALLINA WEST
BANGALOW
BILLINUDGEL

BRUNSWICK HEADS

BYRON BAY
BYRON BAY SOUTH
COORABELL
DURRUMBUL
EMPIRE VALE
EWINGSDALE
FERNLEIGH
LENNOX HEAD
McLEANS RIDGES
MEERSCHAUM VALE
MULLUMBIMBY
NEWRYBAR
OCEAN SHORES

PIMLICO ROUS SUFFOLK PARK SYDNEY (BALLINA) TINTENBAR

WARDELL

Springdale Heights Public School Sydney Town Hall Table Top Public School Thurgoona Public School Tooma Memorial Services Hall Tumbarumba High School Walbundrie Public School

Walla Walla Public School

Woomargama Community Hall

Rosewood Public School

Auburn Public School
St Joseph the Worker Primary
School
Auburn Girls High School
Auburn West Public School
Berala Public School
Jubilee Hall
Birrong Public School
Chester Hill Public School
Greenacre Baptist Church Hall
Lidcombe Public School
St Stephen's Church Hall
Newington Public School
Regents Park Community

Immaculate Heart of Mary Primary School Auburn North Public School Sydney Town Hall Trinity Catholic College

Centre

Alstonville High School
Ballina High School
Southern Cross School
Ballina Hospital
Lakeside Community Hall
Emmanuel Anglican College
A & I Hall
Billi Lids Long Day Care
Centre

Brunswick Heads Memorial Hall

Byron Bay Public School
Byron Bay High School
Coorabell Public School
Durrumbul Public School
Empire Vale Public School
Ewingsdale Hall
Fernleigh Public School
Lennox Head Public School
McLeans Ridges Hall
Meerschaum Vale Hall
St John's Multi-Purpose Centre
Newrybar Public School
Ocean Shores Community

Centre
Pimlico Hall
Rous Public School
Suffolk Park Community Hall
Sydney Town Hall
Tintenbar Public School
Wardell Memorial Hall

WOLLONGBAR	Wollongbar Public School	BREWARRINA	Brewarrina Community Centre
BALMAIN		BULLARAH	Bullarah Public School
ANNANDALE	Annandale Public School	BURREN JUNCTION	Burren Junction Public School
ANNANDALE NORTH	Annandale North Public	CARINDA	Carinda Public School
	School	COBAR COLLARENEBRI	Cobar Public School Collarenebri Central School
BALD ROCK	Inner City Montessori School	COLLIE	Collie CWA Hall
BALMAIN	Sydney Secondary College	COCLABAH	Coolabah School of Arts
	Balmain Campus	COOLABAII	Coolah Central School
BALMAIN EAST	Nicholson Public School	COONABARABRAN	Coonabarabran Youth Club
BALMAIN HOSPITAL	Balmain Hospital	COONAMBLE	Coonamble High School
BIRCHGROVE	Birchgrove Public School	CUMBORAH	Cumborah Recreation Reserve
DOBROYD POINT	Dobroyd Point Public School		Club
FOREST LODGE	Forest Lodge Public School	CURBAN	Curban Community Hall
GLADSTONE PARK GLEBE	Balmain Public School St John's Church Hall	DANGAR VILLAGE	Air League Hall
GLEBE EAST	Glebe Public School	DUNEDOO	Dunedoo Central School
GLEBE NORTH	Sydney Secondary College	EDGEROI	Edgeroi Coronation Hall
GLEBE WORTH	Blackwattle Bay Campus	ENNGONIA	Enngonia Public School
HABERFIELD	St Oswalds Anglican Church	EUABALONG	Euabalong West Public School
HABERFIELD WEST	Haberfield Public School	FIFIELD	Fifield Public Hall
KEGWORTH	Kegworth Public School	GARAH	Garah Public School
LEICHHARDT	Leichhardt Town Hall	GILGANDRA GIRILAMBONE	Gilgandra High School Girilambone Public School
LEICHHARDT EAST	Sydney Secondary College	GOODOOGA	Goodooga Central School
	Leichhardt Campus	GULARGAMBONE	Gulargambone Central School
LEICHHARDT SOUTH	St Fiacres Church Hall	GURLEY	Old Post Office Store
LILYFIELD	Orange Grove Public School	GWABEGAR	Gwabegar Public School
LILYFIELD NORTH	St Marks Church Hall	HERMIDALE	Hermidale Public School
ROZELLE CVDNEY (DALMAIN)	Rozelle Public School	LEADVILLE	Leadville Memorial Community
SYDNEY (BALMAIN) TOXTETH	Sydney Town Hall St Scholastica's College		Hall
TOXIETH	St Scholastica's College	LIGHTNING RIDGE	Lightning Ridge Central School
BANKSTOWN		LOUTH	Louth Public School
BANKSTOWN	Bankstown Public School	MENDOORAN	Mendooran Central School
BANKSTOWN CENTRAL	Bankstown Masonic Hall	MOREE	Moree Secondary College Albert
BANKSTOWN SOUTH	Bankstown South Infants	Street Campus	Police Citizens Youth Club
	School	MOREE EAST MOREE WEST	St Francis Xaviers Parish Hall
BANKSTOWN WEST	Bankstown West Public School	MUNGINDI	Mungindi Memorial Hall
BASS HILL	Bass Hill Public School	NARRABRI	Narrabri Public School
BASS HILL WEST	Bass High School	NARRABRI WEST	St Lawrence's Anglican Hall
BIRRONG CONDELL PARK	Birrong Public School Bankstown Senior College	NEVERTIRE	Nevertire Community Hall
SOUTH	Bankstown Semor Conege	NYMAGEE	Nymagee Community Hall
GEORGES HALL	Georges Hall Public School	NYNGAN	Nyngan High School
GOSLING PARK	Bankstown SES Headquarters	PALLAMALLAWA	Pallamallawa Public School
	- Gosling Park	PILLIGA	Pilliga Public School
GREENACRE	Greenacre YMCA Roberts Park	QUAMBONE	Quambone Public School
GREENACRE WEST	Greenacre Citizens Centre	ROWENA	Rowena Public School
MOUNT LEWIS	Mount Lewis Infants School	SYDNEY (BARWON)	Sydney Town Hall
PUNCHBOWL CENTRAL	Punchbowl Boys High School	TERRY HIE HIE	Terry Hie Hie Hall
ST PAULS	St Pauls Anglican Church Hall	TOOMELAH	Toomelah Public School
SYDNEY (BANKSTOWN)	Sydney Town Hall	TOORAWEENAH	Tooraweenah Public School
YAGOONA YAGOONA EAST	Yagoona Senior Citizens Centre Bankstown North Public School	TOTTENHAM	Tottenham Central School
YAGOONA WEST	St Marks Church Hall	TRANGIE TULLOONA	Trangie Central School Tulloona Public School
IAGOONA WEST	St Warks Church Han	WALGETT	Walgett Community College
BARWON		WALGETT	- High School
ASHLEY	Ashley Community Hall	WANAARING	Wanaaring Public School
BAAN BAA	Baan Baa Community Hall	WARREN	Warren Central School
BALLADORAN	Balladoran Public Hall	WEE WAA	Wee Waa Anglican Hall
BARADINE	Baradine Central School	WEILMORINGLE	Weilmoringle Public School
BELLATA	Bellata Hall	DAMILIDON	
BINNAWAY	Binnaway Central School	BATHURST	Darry Community Hell
BOGGABILLA	Boggabilla Central School	BARRY	Barry Community Hall Bathurst Public School
BOOMI	Boomi Public School	BATHURST BATHURST CENTRAL	Catholic Parish Centre

Bourke High School

BOURKE

BATHURST CENTRAL

Catholic Parish Centre

BATHURST CITY St Stephens Presbyterian Church MODEL FARMS Model Farms High School **BATHURST HIGH** Bathurst High School MUIRFIELD Muirfield High School "Daffodil Cottage, Bathurst Health BATHURST HOSPITAL NORTH ROCKS North Rocks Public School Northmead Public School **NORTHMEAD BATHURST SOUTH** Bathurst South Public School NORTHMEAD HIGH Northmead High School BATHURST ST VINCENTS St Vincent's Health & Community **RONDELAY** Excelsior Public School Services SYDNEY (BAULKHAM Sydney Town Hall **BATHURST WEST** Bathurst West Public School HILLS) **BLACK SPRINGS** Black Springs Public School THE HILLS PRIVATE The Hills Private Hospital **BLAYNEY** Blayney Public School HOSPITAL **BOWENFELS SOUTH** Presbyterian Church Hall WINSTON HEIGHTS Winston Heights Public School Burraga Public School WINSTON HILLS Winston Hills Public School **BURRAGA CAPERTEE** Capertee Public School WOODBERRY VILLAGE Woodberry Village CARCOAR Carcoar Public School COOERWULL Cooerwull Public School REGA **CULLEN BULLEN** Cullen Bullen Progress Hall **BATEHAVEN** Batemans Bay High School Eglinton Public School **BATEMANS BAY** Batemans Bay Community Centre **EGLINTON** Bega High School Glen Alice Public School **GLEN ALICE** REGA **HAMPTON BEGA CENTRAL** Bega Public School Hampton Public School Hartley Old Public School Bermagui Indoor Sports Stadium **HARTLEY** BERMAGUI Hermitage Progress Association Bimbimbie Retirement Village **HERMITAGE BIMBIMBIE** Hall **BODALLA** Bodalla Public School HILL END Hill End Public School **BROGO** Brogo Public Hall **ILFORD** Ilford Public School **BROULEE** Broulee Public School JENOLAN CAVES Jenolan Caves House Candelo Town Hall CANDELO Kandos High School KANDOS CENTRAL TILBA Central Tilba Hall Kelso Public School KELSO **COBARGO** Cobargo School of Arts LITHGOW Lithgow Public School DALMENY Dalmeny-Kianga Bush Fire LITTLETON La Salle Academy Brigade Hall MEADOW FLAT Meadow Flat Public School **EDEN** Eden Marine High School **MILLTHORPE** Millthorpe Public School LONG BEACH Fire Brigade Station MITCHELL CAMPUS Charles Sturt University - Student MALUA BAY Batemans Bay Surf Lifesaving Association Building C4 Club **NEVILLE** Neville Public School **MERIMBULA** Merimbula Public School **Boomerang Centre NEWBRIDGE** Newbridge Public School MOGO OAKEY PARK Zig Zag Public School **MORUYA** Moruya Public School **OBERON** Oberon High School NAROOMA Narooma Sport & Leisure Centre O'CONNELL O'Connell Public School **NELLIGEN** Nelligen Mechanics Institute Hall The Old School **PAMBULA** Pambula Public School **PEEL PERTHVILLE** Perthville Public School OUAAMA Ouaama School of Arts Portland Central School SOUTH DURRAS Durras Progress Hall **PORTLAND** Sunshine Bay Public School **RAGLAN** Raglan Public School SUNSHINE BAY **ROCKLEY** Rockley Public School SYDNEY (BEGA) Sydney Town Hall RYLSTONE Rylstone Memorial Hall **TANJA** Tanja Public School Sydney Town Hall Tathra Public School SYDNEY (BATHURST) **TATHRA** Tomakin Community Centre The Lagoon Public School THE LAGOON **TOMAKIN** Trunkey Public School TRUNKEY **TOWAMBA** Towamba Public School TWEED MILLS Fatima Hall **TURA BEACH** Bridge Club Room VALE OF CLWYDD Vale of Clwydd Community Hall **TUROSS HEAD** Tuross Head Youth & Sports Centre WALLERAWANG Wallerawang Public School Wallaga Lake Koori Village WALLAGA LAKE WATTLE FLAT Wattle Flat Public School WOLUMLA Wolumla Memorial Hall YETHOLME Yetholme Community Hall WYNDHAM Wyndham Public School **BAULKHAM HILLS BLACKTOWN AMINYA** Aminya Centre for Aged Care **BAULKHAM HILLS** The Hills School BLACKTOWN CITY Patrician Brothers College BAULKHAM HILLS HIGH Baulkham Hills High School BLACKTOWN EAST Mitchell High School **BAULKHAM HILLS** Baulkham Hills North Public BLACKTOWN HOSPITAL Blacktown Hospital NORTH School **BLACKTOWN NORTH** Blacktown Boys High School BELLA VISTA Village Green Community Centre **BLACKTOWN SOUTH** Blacktown South Public School **CRESTWOOD** Crestwood Public School BLACKTOWN WEST Blacktown West Public School CRESTWOOD HIGH Crestwood High School DOONSIDE Doonside Public School JASPER ROAD Jasper Road Public School DOONSIDE NORTH Doonside High School **KELLYVILLE** Kellyville Public School KINGS PARK Kings Park Childcare Centre MATTHEW PEARCE Matthew Pearce Public School LAWSON PARK St Johns Ambulance Hall

MARAYONG MARAYONG HEIGHTS MARAYONG SOUTH MARAYONG WEST **QUAKERS HILL** ST MICHAEL'S SYDNEY (BLACKTOWN) WALTERS ROAD WOODCROFT

Marayong Public School Marayong Heights Public School Marayong South Public School St Andrews College Quakers Hill Public School St Michael's Primary School Sydney Town Hall Evans High School Blacktown Christian Reform Church

Blackheath Public School

Blaxland East Public School

Bullaburra Volunteer Bush Fire

Blaxland High School

BLUE MOUNTAINS

BLACKHEATH

LEURA

BLAXLAND BLAXLAND EAST BULLABURRA Station **FAULCONBRIDGE HAZELBROOK** KATOOMBA KATOOMBA HIGH KATOOMBA NORTH KATOOMBA STREET LAWSON

Springwood High School Hazelbrook Public School Katoomba Public School Katoomba High School Katoomba North Public School Uniting Church Hall Mid Mountains Community Centre Leura Public School St Albans Anglican Hall Medlow Bath Bush Fire Brigade Mount Riverview Public School Mount Victoria Public School

MOUNT RIVERVIEW MOUNT VICTORIA MOUNT WILSON **SPRINGWOOD** SPRINGWOOD NORTH SPRINGWOOD SOUTH SYDNEY (BLUE MOUNTAINS) VALLEY HEIGHTS

WENTWORTH FALLS

LEURA CENTRAL

MEDLOW BATH

Blue Mountains Grammar Prep School Warrimoo Citizens Hall Wentworth Falls Public School Winmalee High School Woodford Rural Fire Brigade

Mount Wilson Village Hall

Springwood Civic Centre

Springwood Public School

Ellison Public School

Sydney Town Hall

BURRINJUCK

WARRIMOO

WINMALEE

WOODFORD

ADJUNGBILLY BENDICK MURRELL **BIGGA BILLIMARI BINALONG BINDA BOOROWA BOWNING BRIBBAREE** CARAGABAL COLLECTOR COOLAC COOTAMUNDRA COOTAMUNDRA HIGH COOTAMUNDRA SOUTH **COWRA** COWRA NORTH COWRA WEST CROOKWELL **DALTON**

FROGMORE

Bongongo Public School Bendick Murrell Public School Bigga Memorial Hall Billimari Public Hall Binalong Mechanics Institute Hall Binda Public School Boorowa Central School Bowning Community Hall Bribbaree Public School Caragabal Public Hall Collector Memorial Hall Coolac Memorial Hall Cootamundra Public School Cootamundra High School E A Southee Public School Cowra Public School Mulyan Public School Cowra Tennis Club Crookwell Public School Dalton Public School Frogmore Public Hall

GALONG GOOLOOGONG GRABBEN GULLEN **GREENETHORPE**

GRENFELL GUNDAGAI GUNDAGAI SOUTH

GUNDAROO GUNNING HARDEN ILLABO JUGIONG KOORAWATHA LAGGAN LYNDHURST **MANDURAMA** MILVALE MONTEAGLE MORONGLA CREEK MURRINGO **MURRUMBATEMAN**

MURRUMBURRAH NANGUS **QUANDIALLA** REIDS FLAT **RUGBY** RYE PARK STOCKINBINGAL SYDNEY (BURRINJUCK) TUENA **TUMBLONG** WALLENDBEEN WATTLE PARK WEE JASPER WOMBAT WOODSTOCK WYANGALA DAM

YASS YASS NORTH YOUNG YOUNG NORTH YOUNG SOUTH

Galong Public School Gooloogong War Memorial Grabben Gullen Public Hall Greenethorpe Soldiers Memorial

Grenfell Uniting Church Hall Gundagai High School Gundagai Sport & Recreation Club

Gundaroo Public School Gunning Public School Harden CWA Rooms Illabo Public School Jugiong Memorial Hall Koorawatha Public School Laggan Public School Lyndhurst Public School Mandurama Public School Milvale Church Hall Monteagle Public School Morongla Creek Public Hall Murringo Public School Murrumbateman Recreation Grounds Hall

Murrumburrah Old Court House Nangus Public School Quandialla Central School Reids Flat Public School Rugby Public School Rye Park Public School Stockinbingal Public School Sydney Town Hall Tuena Community Hall Tumblong War Memorial Hall Wallendbeen Memorial Hall Wattle Park Church Hall Wee Jasper Memorial Hall Soldiers Memorial Hall Woodstock Public School Wyangala Dam Public School Yass Memorial Hall Yass High School Young Town Hall Young North Public School Young Public School

Bonnyrigg Public School Bonnyrigg High School

> Cabramatta Public School Cabramatta High School Cabramatta West Public School Canley Heights Public School Canley Vale Public School Canley Vale High School Harrington Street Public School Lansvale Public School Lansvale East Public School Mount Pritchard Public School Mount Pritchard East Public

Cabramatta/Fairfield Police Youth

School

St Johns Park Public School

SYDNEY (CABRAMATTA) Sydney Town Hall

CABRAMATTA

BONNYRIGG BONNYRIGG HIGH CABRAMATTA Club CABRAMATTA EAST CABRAMATTA HIGH CABRAMATTA WEST **CANLEY HEIGHTS** CANLEY VALE CANLEY VALE HIGH HARRINGTON STREET LANSVALE LANSVALE EAST MOUNT PRITCHARD MOUNT PRITCHARD **EAST** ST JOHNS PARK

WAKELEY King Park Public School EARLWOOD SOUTH Earlwood Public School HARCOURT Harcourt Public School **CAMDEN** HARCOURT CENTRAL 1st Campsie Scout Hall BLAIRMOUNT Blairmount Public School Korean Presbyterian Church Hall HARCOURT NORTH Camden Public School **CAMDEN** HURLSTONE PARK St Stephanos Church Hall CAMDEN DOWNS Macarthur Pre-School Dulwich Hill Public School RIVERSIDE NORTH CAMDEN EAST Mawarra Public School SUMMER HILL St Andrew's Church Hall CAMDEN HOSPITAL Camden Hospital SUMMER HILL SOUTH Summer Hill Public School **CAMDEN SOUTH** Camden South Public School SUTTON PARK Church of Christ Hall CARRINGTON HOSPITAL Carrington Centennial Care SYDNEY (CANTERBURY) Sydney Town Hall CATHERINE FIELD Catherine Field Community Hall UNDERCLIFFE Undercliffe Public School Claymore Public School **CLAYMORE** Yeo Park Infants School YEO PARK **COBBITTY** Cobbitty Public School **CURRANS HILL** Currans Hill Public School **CASTLE HILL** EAGLE VALE Eagle Vale Neighbourhood Centre CARLINGFORD NORTH North Rocks Child Care Centre ESCHOL PARK Eschol Park Public School CASTLE HILL Castle Hill Public School HARRINGTON PARK Harrington Park Public School CASTLE HILL EAST Castle Hill House Leppington Public School CASTLE HILL HIGH Castle Hill High School LEPPINGTON Baulkham Hills Shire Council MOUNT ANNAN Mount Annan Public School CASTLE HILL WEST MOUNT ANNAN Mount Annan High School Cherrybrook Public School **CHERRYBROOK CENTRAL** Cumberland High School **CUMBERLAND NARELLAN** Narellan Public School **EURAMBIE PARK** Eurambie Park Child Care Centre NARELLAN VALE Elizabeth Macarthur High School **HOPETOUN** Hopetoun Village ROBERT TOWNSON Robert Townson Public School KILVINTON Kilvinton Village Rossmore Public School ROSSMORE Carlingford Public School MOBBS HILL Sydney Town Hall SYDNEY (CAMDEN) "Dover Hall, Mowll Village" **MOWLL** MURRAY FARM Murray Farm Public School **CAMPBELLTOWN** NORTH ROCKS North Rocks Public School Briar Road Public School AIRDS OAKHILL DRIVE Oakhill Drive Public School John Warby Public School AIRDS NORTH Samuel Gilbert Public School SAMUEL GILBERT **BRADBURY Bradbury Public School** Sherwood Ridge Public School SHERWOOD RIDGE CAMPBELLFIELD Campbellfield Public School Sydney Town Hall SYDNEY (CASTLE HILL) **CAMPBELLTOWN** St John the Evangelist THOMPSONS CORNER West Pennant Hills Public School Campbelltown East Public School CAMPBELLTOWN EAST WEST PENNANT HILLS West Pennant Hills Valley CAMPBELLTOWN NORTH Campbelltown Performing Arts Community Centre High School **INGLEBURN** Ingleburn Public School **CESSNOCK** INGLEBURN HIGH Ingleburn High School **ABERDARE** Cessnock High School **KENTLYN** Kentlyn Public School Abermain Plaza Hall ABERMAIN Salvation Army Hall **LEUMEAH** Barnsley Public School BARNSLEY LEUMEAH NORTH Leumeah Public School **BELLBIRD** Bellbird Public School Minto Public School MINTO **BERESFIELD** Beresfield Public School RUSE Ruse Public School BLACK HILL Black Hill Public School SACKVILLE STREET Sackville Street Public School **BRANXTON** Branxton Community Hall ST ANDREWS St Andrews Primary School **CESSNOCK** Cessnock Scout Hall ST ANDREWS SOUTH St Andrews Community Centre CESSNOCK EAST Cessnock East Public School **SYDNEY** Sydney Town Hall CESSNOCK NORTH North Cessnock Community Hall (CAMPBELLTOWN) Cessnock West Public School CESSNOCK WEST The Grange Public School THE GRANGE Edgeworth Memorial **EDGEWORTH** WEDDERBURN Wedderburn Resource Centre Neighbourhood Centre WOODBINE Woodbine Community Centre EDGEWORTH WEST Hunter Life Education Centre **ELLALONG** Ellalong Public School **CANTERBURY GRETA** Greta Public School **ASHBURY** Ashbury Public School HAWKINS VILLAGE Hawkins Masonic Retirement ASHFIELD CENTRAL Ashfield Town Hall Village BELMORE NORTH Belmore North Public School **KEARSLEY** Kearsley Public School Campsie Public School **CAMPSIE** KITCHENER Kitchener Public School CAMPSIE SOUTH Baptist Church Hall KURRI KURRI Kurri Kurri Community Centre Canterbury Uniting Church Hall CANTERBURY KURRI KURRI EAST Kurri Kurri Girl Guides Hall CANTERBURY HOSPITAL Canterbury Hospital LOWER BELFORD Kirkton Public School **CANTERBURY NORTH** Canterbury Public School **MILLFIELD** Millfield Public School **CANTERBURY SOUTH** Canterbury South Public School MINMI Minmi Progress Hall CLEMTON PARK Clemton Park Public School MOUNT VIEW Mount View High School CROYDON PARK Croydon Park Public School MULBRING Mulbring Public School Our Lady of Lourdes Church/ EARLWOOD NORTH **NEATH** Neath Rural Bush Fire Brigade

School Hall

NULKABA Nulkaba Public School JUNCTION HILL Junction Hill SES Building **PAXTON** Paxton Public School LAWRENCE Lawrence Public School PELAW MAIN Pelaw Main Public School MACLEAN Maclean Civic Centre MACLEAN HOSPITAL "Maclean Hospital, Community **POKOLBIN** Pokolbin Rural Bush Fire Brigade Health Conference Room" STANFORD MERTHYR Stanford Merthyr Infants School NYMBOIDA Nymboida Public School Sydney Town Hall SYDNEY (CESSNOCK) PALMERS ISLAND Palmers Island Public School **TARRO** Tarro Public School RAPPVILLE Rappville Public School WEST WALLSEND West Wallsend High School RED ROCK Red Rock Multi-Use Centre WESTON Weston Civic Centre SYDNEY (CLARENCE) Sydney Town Hall WOLLOMBI Wollombi Public School Tucabia Hall **TUCABIA CHARLESTOWN** Ulmarra Public School ULMARRA **ADAMSTOWN** St Columba's Parish Hall South Grafton Public School **VERE STREET** ADAMSTOWN HEIGHTS Kotara High School WESTLAWN Grafton Scout Hall **AMBLESIDE** Lakelands Community Hall WHIPORIE Whiporie Public Hall CARDIFF Cardiff Public School WOODBURN Woodburn CWA Rooms **CARDIFF EAST** Cardiff Senior Citizens Centre WOOLI Wooli Public Hall Cardiff South Public School CARDIFF SOUTH Woombah Bush Fire Brigade WOOMBAH **CHARLESTOWN** Charlestown Public School Building Charlestown East Public School CHARLESTOWN EAST YAMBA Yamba Public School CHARLESTOWN SOUTH Treelands Drive Community Charlestown South Public School YAMBA WEST Centre **DUDLEY Dudley Pensioners Hall COFFS HARBOUR ELEEBANA** Eleebana Public School Bayldon Public School BAYLDON **GARDEN SUBURB** Garden Suburb Public School Boambee Public School **BOAMBEE** Hunter Sports High School **GATESHEAD** Bonville Memorial Hall **BONVILLE GATESHEAD WEST** Gateshead West Public School COFFS HARBOUR Norm Jordan Pavilion HILLSBOROUGH Hillsborough Public School **KAHIBAH** Kahibah Public School COFFS HARBOUR Cavanbah Hall **CENTRAL KOTARA** Kotara Park Hall COFFS HARBOUR EAST Coffs Harbour Pre-School KOTARA SOUTH Kotara South Public School COFFS HARBOUR Coffs Harbour Health Campus Mount Hutton Public School MOUNT HUTTON **HOSPITAL** SYDNEY Sydney Town Hall COFFS HARBOUR JETTY Coffs Harbour High School (CHARLESTOWN) COFFS HARBOUR Narranga Public School Warners Bay High School WARNERS BAY NARRANGA WARNERS BAY CENTRAL Warners Bay Public School COFFS HARBOUR St Augustines Primary School WHITEBRIDGE Whitebridge High School ST AUGUSTINES WINDALE Windale Community Centre COFFS HARBOUR WEST Tyalla Public School Coramba Public School CORAMBA **CLARENCE** Karangi Public School KARANGI BARYULGIL. Baryulgil Public School Kororo Public School **KORORA BROADWATER** Broadwater Community Hall **LOWANNA** Lowanna Public School **BROOMS HEAD** Brooms Head Community Hall MOONEE BEACH Moonee Beach Community Hall Civic Hall **CASINO MULLAWAY** Mullaway Public School **CASINO HIGH** Casino High School MYLESTOM Mylestom Public Hall CASINO HOSPITAL Casino Hospital NANA GLEN Nana Glen Public School **CASINO SOUTH** St Michael's Centre **RALEIGH** Raleigh Public School CASINO WEST Casino West Public School Repton Public School REPTON CHATSWORTH ISLAND Chatsworth Island Public School Sandy Beach Public School SANDY BEACH **COPMANHURST** Copmanhurst Public School SAWTELL Sawtell Public School **CORAKI** Coraki Public School SYDNEY (COFFS Sydney Town Hall **CORINDI** Corindi Public School HARBOUR) **COUTTS CROSSING** Coronation Hall Coutts Crossing **TOORMINA** Toormina High School **COWPER** Cowper Public School **ULONG** Ulong Public School **DUNDURRABIN Dundurrabin Public School** UPPER ORARA Upper Orara Public School Evans River Community School **EVANS HEAD** URUNGA Urunga Public School **GILLWINGA** Gillwinga Public School WOOLGOOLGA Woolgoolga Public School **GLENREAGH** Glenreagh Public School **GRAFTON** Grafton High School **COOGEE GRAFTON EAST** Grafton Community Centre **BONDI** Bondi Public School **GRAFTON HOSPITAL** Grafton Base Hospital BONDI JUNCTION Senior Citizens Centre **GRAFTON NORTH** Clarence Village Community Hall Bronte Public School BRONTE **GRAFTON SOUTH** St Stephens Presbyterian Hall

Gulmarrad Public School

Iluka Community Hall

Harwood Island Public School

GULMARRAD

ILUKA

HARWOOD ISLAND

CASTLEFIELD

CLOVELLY

CHARING CROSS

CLOVELLY BEACH

Bondi Presbyterian Church Hall

St Clares College

Clovelly Surf Club

Clovelly Public School

CLOVELLY NORTH
COOGEE
St Nicholas Church
COOGEE BEACH
COOGEE CENTRAL
KENSINGTON
PETERS CORNER
PRINCE OF WALES
RANDWICK
St Nicholas Church
Eastward Senior Citize
Coogee Public School
Kensington Public Sch
Randwick Presbyterian
Blackett Building
Randwick Public Scho

RANDWICK
RANDWICK EAST
RANDWICK GIRLS HIGH
RANDWICK NORTH
SYDNEY (COOGEE)
THE RAINBOW
THE SPOT
WAVERLEY
WAVERLEY COLLEGE

St Nicholas Church Eastward Senior Citizens Hall Coogee Public School Kensington Public School Randwick Presbyterian Church Prince of Wales Hospital, Edmund Blackett Building Randwick Public School Randwick Town Hall Randwick Girls High School Randwick Literary Institute Sydney Town Hall Rainbow Street Public School Claremont College Waverley Public School Waverley College, Performing Arts Centre"

CRONULLA
BURRANEER BAY
CARINGBAH
CARINGBAH CENTRAL
CARINGBAH NORTH
CARINGBAH WEST
CRONULLA
CRONULLA CENTRAL
CRONULLA CENTRAL
CRONULLA SOUTH
CRONULLA SOUTH
CRONULLA SOUTH
CRONULLA
CRONULLA SOUTH
CRONULLA
CRONULLA SOUTH
CRONULLA
CRONULLA SOUTH
CRONULLA
CRON

SUTHERLAND HOSPITA SYDNEY (CRONULLA) SYLVANIA SYLVANIA WATERS TAREN POINT WANDA BEACH WOOLOOWARE YOWIE BAY

DAVIDSON

BELROSE BELROSE NORTH FORESTVILLE FRENCHS FOREST **GORDON GORDON EAST KAMBORA** KILLARA KILLARA EAST LINDFIELD LINDFIELD EAST MIMOSA **PYMBLE** PYMBLE NORTH **ROSEVILLE** ROSEVILLE CHASE ROSEVILLE EAST ST IVES ST IVES CENTRAL ST IVES CHASE ST IVES NORTH

Burraneer Bay Public School Caringbah Public School St Phillips Anglican Church Hall Caringbah High School Laguna Street Public School Cronulla Public School Thornton Hall Uniting Church Hall Cronulla South Public School Port Hacking Community Centre Kurnell Public School Lilli Pilli Public School Miranda North Public School Sydney Town Hall Sylvania Public School Kankinya Pre-School Taren Point Public School Cronulla High School Woolooware Public School Yowie Bay Public School

Wakehurst Public School Belrose Public School Forestville Public School Frenchs Forest Public School Ku-ring-gai Council Chambers Gordon East Public School Kambora Public School St Martins Anglican Church Hall Killara High School Cromehurst School Lindfield East Public School Mimosa Public School Sacred Heart Church Hall Pymble Public School Roseville Uniting Church Hall Roseville Chase Community Hall Roseville Public School St Ives Community Hall St Ives Community Access Service

St Ives North Scout Hall

St Ives North Public School

ST IVES PARK ST IVES SOUTH SYDNEY (DAVIDSON)

DRUMMOYNE ABBOTSFORD BREAKFAST POINT **CHISWICK CONCORD** CONCORD EAST CONCORD HOSPITAL CONCORD NORTH CONCORD WEST DRUMMOYNE DRUMMOYNE NORTH FIVE DOCK FIVE DOCK CENTRAL HOMEBUSH NORTH MORTLAKE. RHODES RUSSELL LEA

STRATHFIELD NORTH SYDNEY (DRUMMOYNE) WAREEMBA WELLBANK

DUBBO

ALECTOWN
BALLIMORE
BEDGEREBONG
BOGAN GATE
CANOWINDRA
DUBBO
DUBBO EAST
DUBBO GROVE
DUBBO NORTH
DUBBO SOUTH
DUBBO WEST
EMMAGOOL

EUGOWRA
EUMUNGERIE
FORBES
FORBES NORTH
FORBES SOUTH
LOURDES HOSPITAL
NARROMINE
ORANA HEIGHTS
PARKES

PARKES EAST
PARKES HIGH
PARKES HOSPITAL
PARKES SOUTH
PARKES WEST
PEAK HILL

SYDNEY (DUBBO) TOMINGLEY TRUNDLE TULLAMORE WIRRINYA

WONGARBON YEOVAL St Ives Park Public School St Ives High School Sydney Town Hall

Abbotsford Public School Breakfast Point Community Hall St Andrews Anglican Church Sydney Cheil Church Concord Public School Concord Hospital Concord West Public School Concord West Uniting Church Drummoyne Public School Drummoyne Community Centre Five Dock Public School Domremy College Strathfield District Guide Hall Mortlake Public School Former Rhodes Public School Russell Lea Infants School Strathfield North Public School Sydney Town Hall All Hallows Parish Hall Concord Senior Citizens Centre

Soldiers Memorial Hall
Ballimore Public School
Bedgerebong Public School
Bogan Gate Public School
Canowindra High School
Wesley Centre
Buninyong Public School
Dubbo College South Campus
Dubbo North Public School
Dubbo South Public School
Dubbo College Delroy Campus
Wambangalang Environmental
Education Centre
Eugowra Public School

Eumungerie Public School
Forbes Town Hall
Forbes High School
Forbes Tennis Club
Lourdes Hospital
Narromine Public School
Orana Heights Public School
Parkes Shire Library & Cultural
Centre, Coventry Room
Parkes East Public School
Parkes High School

Parkes High School
Parkes District Hospital
Middleton Public School
Assemblies of God Hall
Peak Hill Leisure Arts & Craft
Centre

Sydney Town Hall Tomingley Memorial Hall Trundle Central School Tullamore Central School Wirrinya Progress & Sports Association

Wongarbon Public School Yeoval Central School

E A CITE TITLE C		EMPAY ONG WEGE	W W G 1 D 1 !! G 1 1
EAST HILLS		ETTALONG WEST	Woy Woy South Public School
BANKSTOWN WEST	Bankstown West Public School	GOSFORD	Gosford Public School
CONDELL PARK	Condell Park Public School	GOSFORD EAST	Gosford East Public School
CONDELL PARK NORTH	St Clements Anglican Church	GOSFORD HOSPITAL	Gosford Hospital Volunteers
CONDELL PARK SOUTH	Bankstown Senior College	COSEOND WEST	Room
EAST HILLS	1st East Hills Scouts Hall	GOSFORD WEST	St Matthews Lutheran Church
MILPERRA	Milperra Public School	HENRY KENDALL	Henry Kendall High School
PADSTOW	Padstow Park Public School	KARIONG	Kariong Public School
PADSTOW NORTH	Padstow TAFE	MANGROVE MOUNTAIN	Mangrove Mountain Public Hall
PADSTOW SOUTH	Padstow Heights Public School	MOONEY MOONEY	Mooney Mooney Public School
PANANIA	Tower Street Public School	MOUNT WHITE	Mount White Bush Fire Brigade
PANANIA CENTRAL	2nd Panania Scouts Hall	OCEAN BEACH	Umina Public School
PANANIA NORTH	Panania North Public School	PATONGA	Patonga Progress Hall
PANANIA SOUTH	Panania Public School	PEARL BEACH	Pearl Beach Community Centre
PICNIC POINT NORTH	Picnic Point High School	PEATS RIDGE	Peats Ridge Public School
REVESBY	YMCA Centre	POINT CLARE	Point Clare Public School
REVESBY NORTH	Revesby Public School	SOMERSBY	Somersby Public School
REVESBY SOUTH	Revesby South Public School	SPENCER	Spencer Public School
	-	SPRINGFIELD	Chertsey Public School
SYDNEY (EAST HILLS)	Sydney Town Hall	SYDNEY (GOSFORD)	Sydney Town Hall
EPPING			Umina Beach Branch Library
BALACLAVA	Epping Boys High School		
BEECROFT	Beecroft Public School	UMINA CENTRAL	Brisbane Water Secondary
	Cheltenham Girls High School	TINATNIA NA ATT	College-Umina Campus
CHELTENHAM		UMINA MALL	Umina Uniting Church
CHERRYBROOK SOUTH	Cherrybrook Nursery & Preschool	WOY WOY	Brisbane Water Secondary
EASTWOOD	Eastwood Public School	WOYWOYDAY	College-Woy Woy Campus
EASTWOOD WEST	Brush Farm, Corrective Services	WOY WOY BAY	The Bays Community Hall
EDDING	Academy	WOY WOY SOUTH	South Woy Woy Progress Association
EPPING	Epping Church of Christ	WYOMING	
EPPING EAST	Epping Community Centre	WYOMING	Wyoming Public School
EPPING HEIGHTS	Epping Heights Public School	COLUBIDA	
EPPING NORTH	Epping North Public School	GOULBURN	H 1 M 1 1 1 H 11
EPPING WEST	Epping West Public School	BERRIMA	Holy Trinity Church Hall
MOBBS HILL	Carlingford Public School	BOWRAL	Bowral Memorial Hall
PENNANT HILLS	Pennant Hills High School -	BOWRAL EAST	East Bowral Community Centre
	Multi-Purpose Centre	BOWRAL SOUTH	Bowral High School
ROSELEA	Roselea Public School	BRADFORDVILLE	Bradfordville Public School
SYDNEY (EPPING)	Sydney Town Hall	BUNDANOON	Bundanoon Public School
THOMPSONS CORNER	West Pennant Hills Public School	BUNGONIA	Bungonia Progress Association
THORNLEIGH	Thornleigh Community Centre		Hall
WESTLEIGH	Thornleigh West Public School	COLO VALE	Colo Vale Community Hall
		EXETER	Exeter Public School
FAIRFIELD		GLENQUARRY	Glenquarry Public School
BADEN	Chester Hill Scout Hall	GOULBURN	Wesley Centre
CHESTER HILL	Chester Hill Public School	GOULBURN EAST	Goulburn East Public School
CHESTER HILL NORTH	Chester Hill High School	GOULBURN HIGH	Goulburn High School
FAIRFIELD	Senior Citizens Hall	GOULBURN NORTH	St Josephs Primary School
FAIRFIELD CENTRAL	Fairfield Public School	GOULBURN SOUTH	Goulburn Scout Hall
FAIRFIELD EAST	Fairfield City Leisure Centre	GOULBURN WEST	Goulburn West Public School
FAIRFIELD HEIGHTS	Fairfield Heights Public School	HILL TOP	Hill Top Public School
FAIRFIELD SOUTH	Fairvale Public School	MARULAN	Marulan Community Hall
FAIRFIELD WEST	Westfields Sports High School	MITTAGONG	Mittagong Public School
FAIRVALE HIGH	Fairvale High School	MITTAGONG SOUTH	Mittagong Pre-School
GUILDFORD	Guildford Public School		Kindergarten
GUILDFORD WEST	Guildford West Public School	MOSS VALE	Moss Vale Public School
SMITHFIELD EAST	Smithfield RSL Youth Club Hall	MOSS VALE CENTRAL	Council Theatrette
SYDNEY (FAIRFIELD)	Sydney Town Hall	PENROSE	Penrose Hall
VILLAWOOD	Carramar Public School	SUTTON FOREST	Sutton Forest Village Hall
VILLAWOOD EAST	Villawood East Public School	SYDNEY (GOULBURN)	Sydney Town Hall
VILLAWOOD NORTH	Villawood North Public School	TALLONG	Tallong Memorial Hall
YENNORA	Yennora Public School	TARAGO	Tarago Town Hall
LIMONA	Termora Facility Delitori	TARALGA	Taralga Memorial Hall
GOSFORD		WELBY	Welby Community Hall
BOOKER BAY			To j Community man
	Booker Bay Pre-School	WINGELLO	Wingello Public School
ETTALONG	Booker Bay Pre-School Ettalong Public School	WINGELLO YERRINBOOL	Wingello Public School Yerrinbool Community Hall

GRANVILLE COALCLIFF Coalcliff Community Hall BLAXCELL Blaxcell Street Public School COLEDALE BEACH Coledale Public School Cardinal Gilroy Retirement **CARDINAL GILROY** Engadine Public School **ENGADINE** VILLAGE Village ENGADINE EAST Engadine High School FOWLER ROAD Merrylands Public School ENGADINE SOUTH St John Bosco College Saint Raymond of Hadchit **GRANVILLE** Engadine West Public School ENGADINE WEST Community Hall **HEATHCOTE** Heathcote Public School **GRANVILLE NORTH** Salvation Army Hall HEATHCOTE EAST Heathcote High School **GRANVILLE SOUTH** Granville South Public School HELENSBURGH Helensburgh Community Centre **GUILDFORD EAST** St Marys Anglican Church Hall HELENSBURGH NORTH Helensburgh Public School HILLTOP ROAD Hilltop Road Public School Loftus Community Centre LOFTUS Holroyd High School **HOLROYD** Maianbar Community Hall MAIANBAR **MERRYLANDS** St Thomas Church Hall MARTON Marton Public School MERRYLANDS EAST Merrylands East Public School OTFORD Otford Public School MERRYLANDS NORTH 1st/2nd Merrylands Scout Hall **SCARBOROUGH** Scarborough Wombarra Surf Life PARRAMATTA HIGH Parramatta High School Saving Club PITT ROW Parramatta West Public School STANWELL PARK Stanwell Park Anglican Church Granville South High School RAWSON Sutherland Uniting Church Hall **SUTHERLAND** Ringrose Public School RINGROSE Presbyterian Church Hall SUTHERLAND EAST SHERWOOD GRANGE Coolibah Fitness Centre SUTHERLAND NORTH Sutherland North Public School Sydney Town Hall SYDNEY (GRANVILLE) SYDNEY (HEATHCOTE) Sydney Town Hall WENTWORTHVILLE Wentworthville Baptist Church Old Railway Institute THIRROUL. Hall SOUTH THIRROUL EAST Thirroul Neighbourhood Centre Inc. **HAWKESBURY** WATERFALL Waterfall Public School ANNANGROVE Annangrove Public School WOMBARRA Wombarra Pre-School Arcadia Public School ARCADIA WORONORA HEIGHTS Woronora Heights Community Beaumont Hills Public School **BEAUMONT HILLS** Centre **BILPIN** Bilpin Public School YARRAWARRAH Yarrawarrah Community Centre **CATTAI** Cattai Public School **HEFFRON COLO HEIGHTS** Colo Heights Public School Alexandria Park Community ALEXANDRIA COMLEROY ROAD Comleroy Road Public School School - Junior Campus **Dural Public School** DURAL BEACONSFIELD St James Anglican Church Hall Ebenezer Public School **EBENEZER** Daceyville Public School DACEYVILLE FREEMANS REACH Hawkesbury High School Horner Memorial Uniting Church **EASTLAKES GLENHAVEN** Glenhaven Public School Hall **GLENORIE** Glenorie Public School EASTLAKES EAST Eastlakes Community Hall GLOSSODIA Glossodia Public School **ERSKINEVILLE** Erskineville Public School HILLSIDE CENTRAL Hillside Public School Gardeners Road Public School **GARDENERS ROAD** Kellyville Public School **KELLYVILLE** KENSINGTON Kensington Public School KELLYVILLE EAST Kellyville High School KENSINGTON PARK Scout Hall **KENTHURST** Kenthurst Public School KENSINGTON WEST St Martins Hall **KURRAJONG EAST** Kurrajong East Public School Mascot Public School - Infants MASCOT MARAYLYA Maraylya Public School Department MAROOTA Maroota Public School MASCOT EAST J J Cahill Memorial High School MAROOTA SOUTH Maroota South Community Centre MASCOT NORTH Mascot Senior Citizens Hall MIDDLE DURAL Middle Dural Public School RACHEL FORSTER Redfern Community Health **OAKVILLE** Oakville Public School HOSPITAL Centre PITT TOWN Pitt Town Public School REDFERN Redfern Town Hall **ROUSE HILL** Rouse Hill Public School REDFERN EAST Redfern Centre SHERWOOD RIDGE Sherwood Ridge Public School ROSEBERY St Josephs Catholic School Hall ST ALBANS St Albans School of Arts ST PETERS St Peters Public School SYDNEY (HAWKESBURY) Sydney Town Hall SYDNEY (HEFFRON) Sydney Town Hall **TENNYSON** Tennyson Rural Fire Brigade Tempe High School **TEMPE** Vineyard Public School VINEYARD Gordon Ibbett Centre WATERLOO WILBERFORCE Wilberforce Public School **ZETLAND** Green Square School WISEMANS FERRY Wisemans Ferry & Districts Community Centre **HORNSBY ASOUITH** Asquith Public School **HEATHCOTE BEROWRA** Berowra Public School AUSTINMER Austinmer Anglican Church **BEROWRA HEIGHTS** Wideview Public School Bulli Public School BULLI BEROWRA WATERS Fish Café **BULLI CENTRAL** Police & Citizens Youth Club Brooklyn Public School **BROOKLYN**

COWAN

DANGAR ISLAND

Cowan Public School

Dangar Island Community Hall

(PCYC)

Bundeena Community Centre

BUNDEENA

DURAL Dural Public School KIAMA SOUTH Kiama High School **GALSTON** Galston Public School MAYFLOWER Mayflower Retirement Village Minnamurra Public School **HORNSBY** A Block, Hornsby College of MINNAMURRA Mount Terry Primary School MOUNT TERRY HORNSBY CENTRAL Hornsby Girls High School North Nowra Public School NOWRA NORTH HORNSBY EAST Hornsby Nursery & Pre-School **ROBERTSON** Robertson School of Arts HORNSBY HEIGHTS Hornsby Heights Public School SHELL COVE Shell Cove Public School HORNSBY HOSPITAL "Boardroom, Hornsby Ku-ring-gai SHOALHAVEN HEADS Shoalhaven Heads Community Centre HORNSBY NORTH Hornsby North Public School SYDNEY (KIAMA) Sydney Town Hall Hornsby South Public School HORNSBY SOUTH Werri Beach Progress Hall WERRI BEACH Hornsby War Memorial Hall HORNSBY WEST John Purchase Public School JOHN PURCHASE **KOGARAH** MIDDLE DURAL Middle Dural Public School Allawah District Senior Citizens **ALLAWAH** MOUNT COLAH Mount Colah Public School ALLAWAH SOUTH St Raphaels Church Hall MOUNT KURING-GAI Mount Kuring-gai Public School **BALD FACE** Bald Face Public School NORMANHURST WEST Normanhurst West Public School St Bede's Anglican Church Hall BEVERLY HILLS SYDNEY (HORNSBY) Sydney Town Hall Beverly Hills Public School BEVERLY HILLS SOUTH Waitara Public School WAITARA **BEXLEY** Bexley Masonic Hall BEXLEY CENTRAL St Gabriel's School KEIRA BEXLEY EAST Bexley Public School **BALGOWNIE** Balgownie Public School Bexley North Public School BEXLEY NORTH BALGOWNIE CENTRAL Balgownie Village Community Sydney Technical High School **BEXLEY SOUTH** Centre West Bexley Uniting Church Hall BEXLEY WEST Holy Spirit College BELLAMBI Blakehurst Uniting Church Hall BLAKEHURST **BULLI CENTRAL** Police & Citizens Youth Club Carlton Public School **CARLTON** Corrimal Anglican Church CORRIMAL CARLTON SOUTH Carlton South Public School CORRIMAL EAST Corrimal High School CARSS PARK Blakehurst Public School FAIRY MEADOW Fairy Meadow Demonstration CONNELLS POINT Connells Point Public School School GILCHRIST PARK Kingsgrove Bexley North FIGTREE Figtree High School Community Centre FIGTREE HEIGHTS Figtree Heights Public School HURSTVILLE EAST Hurstville Public School KEIRAVILLE Keiraville Public School Kingsway Scout Hall HURSTVILLE NORTH Lindsay Park Public School LINDSAY PARK Our Lady of Fatima Catholic KINGSGROVE Edmund Rice College MOUNT KEIRA Church Hall **Anglicare Community Services** MOUNT OUSLEY KINGSGROVE SOUTH Kingsgrove High School REIDTOWN Fernhill Guide Hall Kogarah Uniting Church Hall KOGARAH RUSSELL VALE Russell Vale Public School KOGARAH CENTRAL Kogarah High School SYDNEY (KEIRA) Sydney Town Hall Senior Citizens Centre KOGARAH WEST **TARRAWANNA** Tarrawanna Public School Beverly Hills Uniting Church Hall PONYARA ROAD Towradgi Public School **TOWRADGI** ST CUTHBERTS St Cuthberts Church Hall St Therese School Hall WOLLONGONG WEST SYDNEY (KOGARAH) Sydney Town Hall WOONONA Woonona Public School THE MALL St Marks Church Hall WOONONA CENTRAL Woonona Guide Hall Woonona East Public School WOONONA EAST **KU-RING-GAI BOWDEN BRAE** Bowden Brae Retirement Village KIAMA Ku-ring-gai Council Chambers GORDON Albion Park Public School ALBION PARK Gordon West Public School **GORDON WEST** ALBION PARK RAIL Albion Park Rail Public School HORNSBY CENTRAL Hornsby Girls High School ALBION PARK SOUTH Albion Park High School **KILLARA** St Martins Anglican Church Hall **AVOCA** Avoca Public School LINDFIELD Cromehurst School **BERRY** Berry Gateway Uniting Church LINDFIELD NORTH Lindfield Public School **BOMADERRY** Bomaderry Public School LINDFIELD WEST Beaumont Road Public School **BOMADERRY SOUTH** Nowra TAFE College NORMANHURST Normanhurst Public School **BURRAWANG** Burrawang Public School Sacred Heart Church Hall **PYMBLE CAMBEWARRA** Cambewarra Public School PYMBLE NORTH Pymble Public School **GERRINGONG** Gerringong Town Hall West Pymble Public School PYMBLE WEST **GERROA** Gerroa Neighbourhood Centre SYDNEY (KU-RING-GAI) Sydney Town Hall **ILLAROO** Illaroo Road Public School TURRAMURRA CENTRAL Turramurra Uniting Church Hall **JAMBEROO** Jamberoo School of Arts TURRAMURRA NORTH Turramurra North Public School KANGALOON Kangaloon Public School TURRAMURRA SOUTH Turramurra Public School KANGAROO VALLEY Kangaroo Valley Public School WAHROONGA Wahroonga Presbyterian Church KIAMA Kiama Showground Pavilion Hall KIAMA DOWNS WAHROONGA EAST North Kiama Neighbourhood Wahroonga Public School

WAITARA

Waitara Public School

Centre

AMBLESIDE Lakelands Community Hall GLADESVILLE CENTRAL Christ Church Hall ARCADIA VALE Arcadia Vale Public School GLADESVILLE NORTH Gladesville Scout Hall AWABA Awaba Public School GREENWICH Greenwich Memorial Comm BIRABAN Biraban Public School GREENWICH ORTH Greenwich Public School BIACKALLS Blackalls Park Public School GREENWICH NORTH Greenwich Public School	•
ARCADIA VALE Arcadia Vale Public School GLADESVILLE NORTH Gladesville Scout Hall AWABA Awaba Public School GREENWICH Greenwich Memorial Comm BIRABAN Biraban Public School Centre	•
ARCADIA VALE Arcadia Vale Public School GLADESVILLE NORTH Gladesville Scout Hall AWABA Awaba Public School GREENWICH Greenwich Memorial Comm BIRABAN Biraban Public School Centre	•
BIRABAN Biraban Public School Centre	•
BIRABAN Biraban Public School Centre	•
DI ACVALLS Disclosing Dark Dublic School GREENWICH NORTH Greenwich Dublic School	re
BLACKALLS Blackalls Park Public School GREENWICH NORTH Greenwich Public School	·e
BOLTON POINT Bolton Point Community Hall HENLEY Henley Long Day Care Centre	
BONNELLS BAY Bonnells Bay Public School HUNTERS HILL Hunters Hill Public School	
BOORAGUL Booragul Public School HUNTERS HILL WEST Villa Maria Primary School	
CARDIFF Cardiff Public School LANE COVE Lane Cove Public School	
CAREY BAY Carey Bay Scout Hall LANE COVE WEST Lane Cove West Bowling Clauser Cove West Bowlin	ıb
COAL POINT Coal Point Public School LONGUEVILLE St Andrews Uniting Church	Hall
COORANBONG Cooranbong Public School MOWBRAY Mowbray Public School	
DOORALONG Dooralong Public School PUTNEY Putney Public School	
DORA CREEK Dora Creek Hall ROYAL NORTH SHORE Royal North Shore Hospital	
FASSIFERN Fassifern Public School HOSPITAL	
FENNELL BAY Fennell Bay Public School RYDE EAST Ryde East Public School	
JILLIBY Jilliby Public School SYDNEY (LANE COVE) Sydney Town Hall	
KILLINGWORTH Killingworth Rural Fire Brigade WOOLWICH Marist Sisters' College	
KULNURA Kulnura Public Hall	
MORISSET Morisset Public School BENTLEY Bentley Hall	
RATHMINES Rathmines Public School BENTLEY Bentley Hall BEXHILL Bexhill Hall	
SPEERS POINT Lake Macquarie City Council BONALBO Bonalbo Central School	
SUNSHINE South Lake Macquarie Amateur CANIARA Carioba Public School	
Sailing Club CAWONGLA Couragle Pre School	
STEINET (LAKE Sydney Town Hall	
TENALDA Teratoa i unic scrioti	
TORONTO TOTORIO MUNICIPOSE CENTRE	
WANGI WANGI Wangi Tubic School	
Whitelets Bill Wallets Bay High School	
WOODKISHING WOODKISHING TOURING CENTER	
w TEE wyee Sports & Recreation Hair	
WIGHT CHEEK WORD BEROOF	
YARRAMALONG Yarramalong Public School FEDERAL Federal Hall GOOLMANGAR Goolmangar School of Arts	
LAKEMBA GOONELLABAH Goonellabah Public School	
CONFILADALISOUTH C. 11.1.C	ntre
BELMORE CENTRAL Belmore Senior Citizens Centre Belmore North Public School GOONELLABAH SOUTH Goonellabah Community Ce GREVILLIA Grevillia Public School	
BELMORE SOUTH Belmore South Public School HORSESHOE CREEK Horseshoe Creek Hall	
BEVERLY HILLS NORTH Beverly Hills North Public School JIGGI Jiggi Public School	
CANTERBURY HOSPITAL Canterbury Hospital KUNGHUR Kunghur Hall	
CLEMTON PARK Clemton Park Public School KYOGLE Kyogle Memorial Institute	
HANNANS ROAD Hannans Road Public School KYOGLE SOUTH Kyogle High School	
KINGSGROVE NORTH Kingsgrove North High School LEGUME Legume Hall	
LAKEMBA St Therese School LISMORE Lismore Presbyterian Church	Hall
LAKEMBA CENTRAL St Davids Presbyterian Church LISMORE CENTRAL Trinity Catholic College	
Hall LISMORE EAST Lismore High School	
LAKEMBA NORTH Hampden Park Public School LISMORE HEIGHTS Lismore Heights Public School	ol
McCallums Hill Public School LISMORE HOSPITAL Lismore Base Hospital	
PEAKHURST EAST Peakhurst Public School LISMORE NORTH Richmond River High School	1
PEAKHURST WEST Peakhurst West Public School LISMORE SOUTH Lismore South Public School	l
PUNCHBOWL Punchbowl Public School LISMORE ST VINCENTS St Vincent's	
RIVERWOOD NORTH Riverwood Public School LISTON Liston Hall	
RIVERWOOD SOUTH St Andrews Church Hall MALLANGANEE Mallanganee Memorial Hall	
SYDNEY (LAKEMBA) Sydney Town Hall MODANVILLE Modanville Public School	
WILEY PARK EAST Lakemba Public School MURWILLUMBAH Murwillumbah Civic Centre	
WILEY PARK WEST Wiley Park Public School MURWILLUMBAH SOUTH St Josephs Primary School	
MURWILLUMBAH WEST Wollumbin High School	
LANE COVE NIMBIN Nimbin Central School	
ARTARMON Artarmon Public School POUND HILL Lismore Public School	
BORONIA PARK Boronia Park Public School ROSEBANK Rosebank Public School	
CHATSWOOD NORTH St Pauls Anglican Church Hall STOKERS SIDING Stokers Siding Public School	<u> </u>

SYDNEY (LISMORE) Sydney Town Hall Tabulam Public School **TABULAM** THE CHANNON The Channon Hall **TREGEAGLE** Tregeagle Public School **TYALGUM** Tyalgum Public School Uki Public School UKI **URBENVILLE** Urbenville Public School WIANGAREE Wiangaree Hall WILSONS CREEK Wilsons Creek Hall WOODENBONG Woodenbong Central School Wyrallah Public School WYRALLAH LIVERPOOL

ASHCROFT Ashcroft High School **BONNYRIGG HEIGHTS** Cartwright Public School CARTWRIGHT CECIL HILLS Cecil Hills High School **GREEN VALLEY** Green Valley District Centre **HECKENBERG** Heckenberg Public School HINCHINBROOK Hoxton Park High School JAMES BUSBY James Busby High School KEMPS CREEK Kemps Creek Public School Liverpool Public School LIVERPOOL LIVERPOOL NORTH Liverpool Health Service LIVERPOOL SOUTH Uniting Church Hall LIVERPOOL WEST Liverpool West Public School MARSDEN ROAD

LONDONDERRY

WARWICK FARM

WEST HOXTON

SYDNEY (LIVERPOOL)

MILLER

BERKSHIRE PARK **CAMBRIDGE GARDENS** CAMBRIDGE PARK CAMBRIDGE PARK SOUTH **CASTLEREAGH CRANEBROOK** FREEMANS REACH **GROSE VIEW HOBARTVILLE**

KURMOND KURRAJONG KURRAJONG HEIGHTS LETHBRIDGE PARK LLANDILO

MOUNT DRUITT NORTH **RICHMOND**

LONDONDERRY

RICHMOND CENTRAL RICHMOND NORTH

SYDNEY (LONDONDERRY) **TREGEAR**

ST MARYS NORTH

WERRINGTON WERRINGTON COUNTY

WHALAN WINDSOR YARRAMUNDI Bonnyrigg Heights Public School Marsden Road Public School Miller Technology High School Sydney Town Hall

Berkshire Park Hall Cambridge Gardens Public School Cambridge Park Public School

Cambridge Park High School

Warwick Farm Public School

West Hoxton Union Church Hall

Castlereagh Public School Samuel Terry Public School Hawkesbury High School Grose View Public School Hobartville Public School Kurmond Public School Kurrajong Public School Uniting Church Hall Lethbridge Park Public School Llandilo Public School

Londonderry Neighbourhood Centre Mount Druitt Public School Richmond Public School School of Arts Richmond North Richmond Community

St Marys North Public School Sydney Town Hall

Tregear Public School Werrington Public School Werrington County Public School Whalan Public School Windsor Function Centre Yarramundi Community Centre

MACQUARIE FIELDS

AUSTRAL CASULA CASULA SOUTH DALMENY DRIVE **GLENFIELD** GLENFIELD EAST **GREENWAY PARK GUISE** HOXTON PARK INGLEBURN NORTH LIVERPOOL WEST **LURNEA** MACQUARIE FIELDS MACQUARIE FIELDS

NORTH PRESTONS PRESTONS WEST SYDNEY (MACQUARIE

FIELDS) WEST HOXTON

ASHTONFIELD

MAITLAND

BOLWARRA EAST MAITLAND EAST MAITLAND SOUTH

EASTVILLE GILLIESTON HEIGHTS

HINTON LARGS LOCHINVAR LORN MAITLAND MAITLAND HIGH

MAITLAND HOSPITAL MAITLAND WEST **METFORD**

MILLERS FOREST **MORPETH** MOUNT KANWARY

RAYMOND TERRACE **NORTH** RUTHERFORD

RUTHERFORD NORTH

RUTHERFORD WEST **SEAHAM**

SYDNEY (MAITLAND) **TELARAH TENAMBIT** THORNTON WOODBERRY WOODVILLE

MANLY

BALGOWLAH BALGOWLAH HEIGHTS CURL CURL DEE WHY CENTRAL **FAIRLIGHT FRESHWATER HARBORD**

Austral Public School Casula Public School Casula High School Dalmeny Public School Glenfield Public School Glenwood Public School Greenway Park Public School Guise Public School

Hoxton Park Public School Ingleburn North Public School Liverpool West Public School Lurnea Public School

Macquarie Fields Public School **Baptist Church Hall**

Prestons Public School William Carey Christian School Sydney Town Hall

West Hoxton Union Church Hall

Shamrock Hill Multi-Purpose Centre

Bolwarra Public School East Maitland Public School Maitland Church of Christ Bruce Street Community Hall Oakwood Village

Hinton Public School Largs Public School Lochinvar Public School Nillo Infants School Senior Citizens Hall Maitland High School Maitland Hospital CWA Hall

Metford Public School Millers Forest Public School Morpeth Uniting Church Mount Kanwary Public School Irrawang Public School

St Pauls Parish Hall Rutherford Technology High School

Rutherford Playtime Pre-School Seaham Public School Sydney Town Hall Telarah Public School Tenambit Public School Thornton Public School Woodberry Public School

All Saints Church Hall Balgowlah Heights Public School Harbord Public School

St Kevin's Church Hall William Street Studios Freshwater Surf Club "Waves" Harbord Diggers RSL

Woodville School of Arts

Youth and Creative Arts Centre Manly Village Public School

MANLY

MANLY CENTRAL	St Mary Immaculate Catholic	STANMORE NORTH	St Michaels School
MANLY HOSPITAL	Church Hall Manly Hospital	SYDNEY (MARRICKVILLE)	Sydney Town Hall
MANLY VALE	St Kieran's Parish Centre	THE WARREN	Marrickville Uniting Church Hall
MANLY WEST	Manly West Public School		
NORTH BALGOWLAH	Balgowlah North Public School	MENAI	
NORTH MANLY	Baptist Church Hall	ALFORDS POINT	Alfords Point Public School
QUEENSCLIFF	Queenscliff Surf Club	BANGOR	Bangor Public School
SEAFORTH	Seaforth Public School	BARDEN RIDGE	St Pauls Anglican Church
SEAFORTH EAST	Balgowlah Boys Campus Northern	CHIPPING NORTON	Chipping Norton Community Centre
SYDNEY (MANLY)	Beaches Secondary School Sydney Town Hall	HAMMONDVILLE	Hammondville Public School
WINGALA	Curl Curl North Public School	HOLSWORTHY	Holsworthy Public School
,,,,,,,,,,,,,,,,,,,,,,,,,,,,,,,,,,,,,,,		ILLAWONG	Illawong Public School
MAROUBRA		JANNALI WEST	The Jannali High School
BANKSMEADOW	Banksmeadow Public School	MENAI	Menai Primary School
DOTANY	(Pre-School Centre)	MENAI CENTRAL	Menai Community Centre
BOTANY BOTANY EAST	Botany Public School Pagewood Public School	MENAI NORTH	Tharawal Public School
BUNNERONG	St Agnes School	MOOREBANK	Nuwarra Public School
CHIFLEY	Chifley Public School	NEWBRIDGE HEIGHTS	Newbridge Heights Public School
COOGEE SOUTH	South Coogee Public School	SANDY POINT SUTHERLAND WEST	Sandy Point Community Centre Sutherland Masonic Hall
HILLSDALE	Matraville Public School	SYDNEY (MENAI)	Sydney Town Hall
KINGSFORD SOUTH	Holy Trinity Anglican Church Hall	VOYAGER POINT	Sales and Information Centre
LA PEROUSE	La Perouse Public School	WATTLE GROVE	Wattle Grove Community Centre
MALABAR	Malabar Public School	WATTLE GROVE SOUTH	Wattle Grove Public School
MAROUBRA DAY	St Johns Church Hall	WORONORA RIVER	Woronora River Public School
MAROUBRA BAY MAROUBRA EAST	Maroubra Bay Public School Uniting Church Hall		
MAROUBRA JUNCTION	The French School of Sydney Hall	MIRANDA	
MATRAVILLE	Matraville Soldiers Settlement	BONNET BAY	Bonnet Bay Public School
	Public School	COMO COMO WEST	Como Public School Como West Public School
NAGLE PARK	South Sydney High School	GRAYS POINT	Grays Point Community Hall
OCEAN VIEW PARK	St Mary & Joseph Primary School	GYMEA	Gymea Catholic Church Hall
CVDNEV (MADOLIDDA)	Hall Sydney Town Hall	GYMEA NORTH	Gymea North Public School
SYDNEY (MAROUBRA) THE RAINBOW	Rainbow Street Public School	GYMEA SOUTH	Gymea Bay Public School
THE RAIN BOW	Ramoow Street I ablie School	JANNALI EAST	Jannali East Public School
MARRICKVILLE		KAREELA	Kareela Public School
CAMDENVILLE	Camdenville Public School	KIRRAWEE	Kirrawee Public School
CAMPERDOWN	Bridge Road School	KIRRAWEE SOUTH MIRANDA	Kirrawee High School Port Hacking High School
CAMPERDOWN SOUTH	Australia Street Infants School	MIRANDA CENTRAL	Miranda Community Centre
DARLINGTON	Darlington Public School	OYSTER BAY	Oyster Bay Public School
DARLINGTON CENTRAL	Seymour Theatre Centre - Studio One	SUTHERLAND	Sutherland Uniting Church Hall
DULWICH HILL	Dulwich High School of Visual	SUTHERLAND NORTH	Sutherland North Public School
	Arts & Design	SYDNEY (MIRANDA)	Sydney Town Hall
DULWICH HILL WEST	Dulwich Hill Scout Hall	SYLVANIA HEIGHTS	Sylvania Heights Public School
ENMORE	Sydney Institute - Design Centre	SYLVANIA SOUTH	Frank Vickery Village Auditorium
ERSKINEVILLE	Erskineville Public School	MONADO	
LEWISHAM	Lewisham Public School	MONARO ADAMINABY	Adaminaby Public School
MARRICKVILLE MARRICKVILLE	Marrickville Town Hall Marrickville Public School	ARALUEN	Araluen Federal Hall
CENTRAL	Wallexville Lublic School	BEMBOKA	Bemboka Memorial Hall
MARRICKVILLE SOUTH	Ferncourt Public School	BERRIDALE	Berridale Community Centre
NEWINGTON	Wilkins Public School	BOMBALA	Bombala High School
NEWTOWN EAST	Newtown Public School	BRAIDWOOD	Braidwood Central School
NEWTOWN NORTH	Newtown Mission Chapel	BREDBO	Bredbo Public School
PETERSHAM	Petersham Town Hall	BUNGENDORE	Bungendore Public School
PETERSHAM EAST	Petersham TAFE College	CAPTAINS FLAT	Captains Flat Community Hall
PRINCE ALFRED HOSPITAL	Page Chest Clinic	COOMA HOSDITAL	Cooma Public School
RIVERSIDE	Marrickville West Public School	COOMA HOSPITAL COOMA NORTH	Cooma Health Service Cooma North Public School
RIVERSIDE NORTH	Dulwich Hill Public School	COOMA NORTH	Cooma Lambie Street Pre-School
ST CLEMENTS	St Clements Anglican Church	DALGETY	Dalgety Public School
STANMORE	Stanmore Public School	DELEGATE	Delegate Public School

ERIN STREET	2nd Queanbeyan Scout Group	MURRAY-DARLING	
JERANGLE	Jerangle Public School	ALMA	White House Convention Centre
JERRABOMBERRA	Jerrabomberra Public School	BALRANALD	Balranald Central School
JINDABYNE	Jindabyne Memorial Hall	BARHAM	Barham High School
LETCHWORTH	Letchworth Neighbourhood Centre	BAROOGA	Barooga Community Hall
MAJORS CREEK	Majors Creek Recreation Hall	BERRIGAN	Berrigan Public School
MICHELAGO	Michelago Public School	BLIGHTY	Blighty Public School
NIMMITABEL	Nimmitabel Public School	BOREE CREEK	Boree Creek Public School
NUMERALLA QUEANBEYAN	Numeralla Public School Queanbeyan Public School	BROKEN HILL BROKEN HILL HOSPITAL	Anzac Hall
QUEANBEYAN CENTRAL	-	BROKEN HILL NORTH	Broken Hill Base Hospital North Mine Hall
QUEANBEYAN EAST	Queanbeyan East Public School	BROKEN HILL WEST	Happy Day Pre-School
QUEANBEYAN HIGH	Queanbeyan High School	BUNNALOO	Bunnaloo Public School
QUEANBEYAN SOUTH	Karabar High School	BURONGA	Buronga Public School
QUEANBEYAN WEST	Queanbeyan West Public School	CONARGO	Conargo Public School
SUTTON	Sutton Public School	CURLWAA	Curlwaa Scout Hall
SYDNEY (MONARO)	Sydney Town Hall	DARETON	Dareton Public School
THREDBO	Thredbo Memorial Community	DENILIQUIN	Deniliquin High School
	Centre	DENILIQUIN HOSPITAL	Dental Clinic
WAMBOIN	Wamboin Community Assocation	DENILIQUIN NORTH	Deniliquin Scout Hall
	Hall	DENILIQUIN WEST	Edward Public School
MOUNT DRUITT		EUSTON	Euston Public School
BIDWILL	Bidwill Public School	EXCELSIOR	Burke Ward Public School
BLACKETT	Blackett Public School	FINLEY	Finley High School
DHARRUK	Dawson Public School	GOL GOL	Gol Gol Public School
EVANS ROAD	St Agnes Catholic High School	GOOLGOWI	Goolgowi Public School
GLENDENNING	Glendenning Public School	HAY	Hay War Memorial High School
HASSALL GROVE	Hassall Grove Public School	HAY HOSPITAL	Hay Hospital
HEBERSHAM	Hebersham Public School	HILLSIDE	Family Day Care Centre
LETHBRIDGE PARK	Lethbridge Park Public School	HILLSTON IVANHOE	Hillston Central School Ivanhoe Central School
MINCHINBURY	Minchinbury Public School	JERILDERIE	Jerilderie Civic Hall
MOUNT DRUITT	Mount Druitt Hospital	KORALEIGH	Koraleigh Public Hall
HOSPITAL		MATHOURA	Mathoura Shire Hall
MOUNT DRUITT NORTH	Mount Druitt Public School	MAYRUNG	Mayrung Public Hall
MOUNT DRUITT SOUTH	Colyton Public School	MENINDEE	Menindee Civic Hall
PLUMPTON	Plumpton Public School Rooty Hill Public School	MERRIWAGGA	Merriwagga Community Hall
ROOTY HILL NORTH ROOTY HILL SOUTH	Rooty Hill School of Arts	MOAMA	Moama Sporting Complex
SHALVEY	Shalvey Public School	MORGAN STREET	Morgan Street Public School
SYDNEY (MOUNT	Sydney Town Hall	MORUNDAH	Morundah Memorial Club Rooms
DRUITT)	Sydney Town Han	MOULAMEIN	Moulamein Public School
WILLMOT	Willmot Public School	MURRAY DOWNS	Murray Downs Fire Station
		OAIZI ANDG	Community Hall
MULGOA		OAKLANDS POONCARIE	Oaklands Central School Pooncarie Public School
BADGERYS CREEK	Badgerys Creek Public School	RAND	Rand Public School
BANKS DRIVE BENNETT ROAD	Banks Public School Bennett Road Public School	SYDNEY (MURRAY-	Sydney Town Hall
BLACKWELL	Blackwell Public School	DARLING)	Sydney Town Han
BRINGELLY	Bringelly Public School	TIBOOBURRA	Tibooburra Outback School of the
CLAIRGATE	Clairgate Public School		Air
CLAREMONT MEADOWS	_	TILPA	Tilpa Community Hall
	School	TOCUMWAL	Tocumwal Public School
GLENMORE PARK	Glenmore Park Public School	TOOLEYBUC	Tooleybuc Central School
GLENMORE PARK	Glenmore Park High School	URANA	Urana Central School
CENTRAL		WAKOOL	Wakool Public School
LUDDENHAM	Luddenham Public School	WANGANELLA	Wanganella Public Hall
MULGOA	Mulgoa Community Centre	WENTWORTH	Wentworth Public School,
ORCHARD HILLS	Orchard Hills Public School	WHITE CLIEBS	Homework Centre
OXLEY PARK	Oxley Park Public School	WHITE CLIFFS	White Cliffs Public School
REGENTVILLE	Regentville Public School	WILCANNIA	Central Darling Council Hall
ST CLAIR	St Clair Public School	MURRUMBIDGEE	
ST MARYS ST MARYS SOUTH	St Marys Public School St Marys South Public School	ARDLETHAN	Ardlethan CWA Hall
SYDNEY (MULGOA)	Sydney Town Hall	ARIAH PARK	Ariah Park Memorial Hall
WALLACIA	Wallacia Public School	BARELLAN	Barellan Central School

Wallacia Public School

WALLACIA

BARELLAN

Barellan Central School

BARMEDMAN Barmedman Community Centre HALLIDAYS POINT Hallidays Point Community Church BEELBANGERA Beelbangera Public School KRAMBACH Krambach Public School **BINYA** Binya Public School MANNING HOSPITAL Manning Rural Referral Hospital **BURCHER** Burcher Public School East's Ocean Shores Holiday Park CARRATHOOL Carrathool Public School MANNING POINT Coleambally Central School **COLEAMBALLY** MITCHELLS ISLAND Mitchell's Island Hall Condobolin Public School **CONDOBOLIN** MOUNT GEORGE Mount George Public School Coolamon Shire Hall **COOLAMON** NABIAC Nabiac Public School DARLINGTON POINT CWA Hall OLD BAR Old Bar Public School Wade High School **DRIVER** OXLEY ISLAND Oxley Island Literary Institute **GANMAIN** Ganmain Public School **GRALEE** Gralee School PACIFIC PALMS Pacific Palms Community Centre **GRIFFITH** Griffith Memorial Hall Purfleet Community Youth Centre **PURFLEET GRIFFITH EAST** Griffith East Public School SYDNEY (MYALL LAKES) Sydney Town Hall **GRIFFITH NORTH** Griffith North Public School TAREE Taree High School **GRIFFITH WEST** Griffith Public School TAREE CENTRAL Ormsby House **GRONG GRONG** Grong Grong Public School TAREE NORTH Manning Gardens Public School **HANWOOD** Hanwood Public School TAREE WEST Taree West Public School Junee High School JUNEE Tinonee Memorial School of Arts TINONEE LAKE CARGELLIGO Lake Cargelligo Central School Tuncurry Public School **TUNCURRY** Lake Wyangan Public School LAKE WYANGAN Great Lakes College - Tuncurry TUNCURRY NORTH LEETON Madonna Place Hall Campus LEETON HOSPITAL Leeton Hospital TUNCURRY SOUTH Tuncurry Salvation Army Hall Marrar Public School MARRAR WALLIS LAKE Green Point Community Centre Matong Public School MATONG WINGHAM Wingham Brush Public School Mirrool Community Hall MIRROOL WINGHAM WEST Wingham Town Hall Murrami Community Hall **MURRAMI** NARRANDERA John O'Brien Hall NEWCASTLE NARRANDERA EAST Narrandera High School **ADAMSTOWN** St Columba's Parish Hall NARRANDERA WEST Narrandera Public School ADAMSTOWN NORTH Adamstown Combined Pensioners Parkview Public School **PARKVIEW** Association BEAUMONT PARK **RANKINS SPRINGS** War Memorial Hall Hamilton South Community Hall **SYDNEY** Sydney Town Hall **CARRINGTON** St Thomas Anglican Church (MURRUMBIDGEE) COOKS HILL Newcastle School **TALLIMBA** Tallimba Public School COOKS HILL SOUTH St Johns Anglican Church Hall Temora Town Hall **TEMORA** Hamilton Public School **HAMILTON** TEMORA WEST St Johns Lutheran Church Hall HAMILTON CENTRAL Scots Kirk Hall TULLIBIGEAL Tullibigeal Central School Hamilton North Public School HAMILTON NORTH **UNGARIE** Ungarie Central School HAMILTON SOUTH Hamilton South Public School Wamoon Public School WAMOON **ISLINGTON** Islington Public School WANTABADGERY McDonald Memorial Hall Lambton High School LAMBTON EAST Weethalle Public School **WEETHALLE** St Marks Anglican Church Hall MARYVILLE-WICKHAM WEST WYALONG Bland Masonic Centre MAYFIELD St Andrews Anglican Church Hall WHITTON Whitton Public School MAYFIELD EAST Mayfield East Public School WYALONG Wyalong Public Hall MAYFIELD SOUTH Presbyterian Church Hall Yanco Public School YANCO Merewether Uniting Church Hall **MEREWETHER** YENDA Yenda Memorial Hall Merewether Heights Public School MEREWETHER HEIGHTS YOOGALI Yoogali Public School MEREWETHER SOUTH Holy Family Church Hall New Lambton Public School NEW LAMBTON MYALL LAKES NEW LAMBTON SOUTH New Lambton South Public BOORAL Booral Public School School Bulahdelah Central School **BULAHDELAH NEWCASTLE** Newcastle East Public School BUNGWAHL Bungwahl Public School Stockton Public School STOCKTON **BURRELL CREEK** Burrell Creek Hall STOCKTON SOUTH Uniting Church Hall **CHATHAM** Chatham High School SYDNEY (NEWCASTLE) Sydney Town Hall COOLONGOLOOK Coolongolook Public School THE JUNCTION St Josephs School Hall COOMBA PARK Coomba Park Community Hall TIGHES HILL Tighes Hill Public School **CUNDLETOWN** Cundletown Public School WARATAH Waratah Public School DIAMOND BEACH Hallidays Point Public School WARATAH EAST Callaghan College Waratah **DYERS CROSSING** St Johns Anglican Church Hall Technology Campus **FORSTER** Forster School of Arts WARATAH SOUTH Cameron Park School

NORTH SHORE

BEAUTY POINT

Balmoral Scout Hall

Beauty Point Public School

BALMORAL

Forster Public School

Great Lakes Council Administration Building

College

Forster Campus, Greeat Lakes

FORSTER EAST

FORSTER KEYS

FORSTER SOUTH

CREMORNE SOUTH SCEGGS Redlands SYDNEY (NORTHERN Sydney Town Hall **CROWS NEST** North Sydney Girls High School TABLELANDS) **TENTERFIELD** Tenterfield High School CROWS NEST EAST North Sydney Boys High School Tingha Public School St Aloysius Junior College **TINGHA** KIRRIBILLI UPPER HORTON Upper Horton Hall McMahons Point Community McMAHONS POINT Anglican Church Hall Centre **URALLA** MIDDLE HARBOUR Middle Harbour Public School WALCHA Anglican Church Hall MILSONS POINT St Aloysius Senior College WARIALDA Warialda Public School MOSMAN Mosman High School WOLLOMOMBI Chandler Public School MOSMAN BAY St Clements Church Hall WOOLBROOK Woolbrook Public School MOSMAN WEST Yarrowitch Public School Mosman Baptist Church Hall YARROWITCH **NEUTRAL BAY** Neutral Bay Public School Yetman Public School YETMAN NEUTRAL BAY WEST Forsyth Park Community Centre **OATLEY** North Sydney Demonstration NORTH SYDNEY BEVERLY HILLS SOUTH Beverly Hills Public School School HURSTVILLE Hurstville Senior Citizens Centre SPIT JUNCTION Mosman Square Seniors Centre HURSTVILLE CENTRAL Hurstville South Public School SYDNEY (NORTH SHORE) Sydney Town Hall HURSTVILLE GROVE St Aidans Anglican Church Hall WAVERTON Waverton Uniting Church Kingsway Scout Hall Community Centre HURSTVILLE NORTH WOLLSTONECRAFT Crows Nest Uniting Church Hall Lugarno Public School **LUGARNO** Mortdale Pensioners Association MORTDALE CENTRAL Hall NORTHERN TABLELANDS MORTDALE EAST Mortdale Public School **ARDING** Arding Uniting Church Hall Armidale Town Hall MORTDALE HEIGHTS Girl Guides Hall **ARMIDALE** NARWEE Narwee Public School ARMIDALE EAST Newling Public School Oatley Public School Hunter New England Health OATLEY ARMIDALE HOSPITAL Armidale Hospital Oatley West Public School **OATLEY WEST** ARMIDALE SOUTH Armidale City Public School PEAKHURST SOUTH Peakhurst South Public School "University of New England, Peakhurst West Public School ARMIDALE UNIVERSITY PEAKHURST WEST Austin College" **PENSHURST** Penshurst Public School ARMIDALE WEST Drummond Memorial Public PENSHURST CENTRAL Georges River College Penshurst School Girls Campus **ASHFORD** Ashford Central School PENSHURST WEST Penshurst West Public School Ben Lomond Public School BEN LOMOND Beverly Hills Uniting Church Hall PONYARA ROAD Ben Venue Public School BEN VENUE Sydney Town Hall SYDNEY (OATLEY) **BINGARA** Bingara Civic Centre **BLACK MOUNTAIN** Black Mountain Public School **ORANGE BONSHAW** Bonshaw Memorial Hall BLETCHINGTON Bletchington Public School **BUNDARRA** Bundarra Central School BORENORE Borenore Public School **COOLATAI** Coolatai Hall **BOWEN** Bowen Public School CROPPA CREEK Croppa Creek Public School CALARE SCHOOL Calare Public School Kelly's Plains Dangarsleigh CWA DANGARSLEIGH **CANOBOLAS** Canobolas Public School Cargo Public School **CARGO DEEPWATER** Deepwater Public School **CUDAL** Cudal Public School **DELUNGRA** Delungra Community Hall **CUMNOCK** Cumnock Community Hall DRAKE Drake Community Hall **ELONG ELONG** Elong Community Hall **EBOR** Ebor Public School Euchareena Public School **EUCHAREENA EMMAVILLE** Emmaville Central School **GEURIE** Geurie Public School **GLEN INNES** Glen Innes Public School Glenroi Heights Public School **GLENROI** GLEN INNES HOSPITAL Glen Innes Hospital GOLLAN Gollan Hall GLEN INNES WEST Cameron Memorial Hall **GOOLMA** Goolma Public School **GLENCOE** Glencoe Community Hall **GULGONG** Gulgong Memorial Hall **GRAMAN** Graman Rural Bush Fire Brigade **HARGRAVES** Hargraves Public School **GRAVESEND** Gravesend Public School LUCKNOW Lucknow Community Hall **GUYRA** Guyra Central School Lue Public School LUE **INVERELL** Inverell Masonic Hall MANILDRA Manildra Public School INVERELL EAST Inverell Public School MOLONG Anglican Parish Hall INVERELL WEST Ross Hill Public School MUDGEE Mudgee Police & Community Youth Club KENTUCKY Kentucky Public School MUDGEE HIGH Mudgee High School KINGSTOWN Kingstown Public School Cudgegong Valley Public School MINGOOLA Mingoola Public School MUDGEE SOUTH MULLION CREEK Mullion Creek Public School NORTH STAR North Star Community Hall Mumbil Public School NOWENDOC Nowendoc Memorial Hall **MUMBIL** Red Range Public School **NASHDALE** Nashdale Public School RED RANGE

ORANGE

Rocky River Public School

ROCKY RIVER

St Johns Uniting Church Hall

ORANGE EAST ORANGE HOSPITAL ORANGE NORTH ORANGE SOUTH **ORANGE WEST** SPRING HILL SPRING TERRACE STUART TOWN SYDNEY (ORANGE) WELLINGTON WELLINGTON EAST WINDEYER

OXLEY

ALDAVILLA

BEECHWOOD

BELLBROOK

BELLINGEN

BOSTOBRICK

BOWRAVILLE

BYABARRA

COMBOYNE

DEERVALE

DORRIGO

ELANDS

CRESCENT HEAD

EUNGAI CREEK

FREDERICKTON

GLADSTONE

GLENIFFER

HAT HEAD

KEMPSEY

HOLLISDALE

HUNTINGDON

KEMPSEY EAST

KEMPSEY HIGH

KEMPSEY SOUTH

KEMPSEY WEST

KILLABAKH

KUNDABUNG

KEMPSEY HOSPITAL

BELLINGEN HOSPITAL

St Barnabas Parish Hall Orange Hospital Kenna Hall Anson Street School Orange High School Spring Hill Public School Spring Terrace Public School Stuart Town Public School Sydney Town Hall Civic Hall Wellington Scout Hall

Windeyer Public School Aldavilla Public School Beechwood School of Arts Hall Bellbrook Public School Bellingen Anglican Church Hall

Bellingen Hospital

Bostobrick Bush Fire Brigade St James Anglican Church Hall Byabarra Public School Comboyne Public School Crescent Head Community Hall Deervale Community Hall Dorrigo Community Centre Elands Public School

Eungai Soliders Memorial Hall Frederickton School of Arts Hall

Gladstone Hall Gleniffer Hall

Hat Head Surf Club Hall Hollisdale Hall

Huntingdon Public School Kempsey CWA Hall Kempsey East Public School Kempsey High School

Kempsey Hospital

Melville Community Centre Kempsey West Public School Killabakh Community Hall Kundabung Recreation & Public

Hall

LONG FLAT Long Flat Public School **MACKSVILLE** Macksville Senior Citizens Centre MARLEE Marlee District Hall

MEDLOW Medlow Public School Missabotti Community Hall MISSABOTTI NAMBUCCA HEADS Nambucca Heads Entertainment Centre

NEWVILLE Frank Partridge VC Public School Pembrooke Public Hall PEMBROOKE

Rollands Plains School of Arts **ROLLANDS PLAINS** Hall

SCOTTS HEAD Scotts Head Surf Club **SMITHTOWN** Smithtown Public School SOUTH WEST ROCKS South West Rocks School of Arts Hall

SOUTH WEST ROCKS South West Rocks Anglican SOUTH Church Hall STUARTS POINT Stuarts Point Community Hall

SYDNEY (OXLEY) Sydney Town Hall TELEGRAPH POINT Telegraph Point Public School

THORA Thora Community Hall **UPPER LANSDOWNE** Upper Lansdowne Memorial Hall UTUNGUN VALLA BEACH WARRELL CREEK WAUCHOPE WAUCHOPE SOUTH

WHERROL FLAT WILLAWARRIN

PARRAMATTA

CUMBERLAND DUNDAS DUNDAS VALLEY ERMINGTON CENTRAL ERMINGTON WEST LAKE PARRAMATTA MACARTHUR HIGH MELROSE PARK **OATLANDS PARRAMATTA** PARRAMATTA EAST PARRAMATTA HIGH PARRAMATTA NORTH

ROSEHILL ROWLAND HASSALL RYDALMERE

SYDNEY (PARRAMATTA)

TELOPEA TOONGABBIE EAST WENTWORTHVILLE

WENTWORTHVILLE CENTRAL WESTMEAD

WESTMEAD HOSPITAL WESTMEAD NORTH

YATES AVENUE

PENRITH

BLAXLAND **BLAXLAND EAST BRADDOCK CRANEBROOK EMU HEIGHTS** EMU PLAINS **GLENBROOK JAMISONTOWN** KINGSWOOD KINGSWOOD PARK KINGSWOOD SOUTH LAPSTONE LEONAY

NEPEAN HIGH NEPEAN HOSPITAL **PENRITH** PENRITH NORTH

PENRITH SOUTH STUART STREET SYDNEY (PENRITH)

YORK

PITTWATER

AVALON BARRENJOEY **BAYVIEW**

BILGOLA PLATEAU

Utungun Community Centre Valla Beach Community Hall Warrell Creek Public Hall Wauchope High School Scout Hall

Wherrol Flat Public Hall Willawarrin Public School

Cumberland High School **Dundas Public School** St Bernadettes School Rydalmere East Public School

Ermington West Public School

Gospel Hall

Macarthur Girls High Melrose Park Public School Oatlands Public School Parramatta Town Hall Parramatta East Public School Parramatta High School Parramatta North Public School Rosehill Public School

Rowland Hassall School Rydalmere Public School Sydney Town Hall Telopea Public School Toongabbie East Public School Wentworthville Public School

OES Hall

Westmead Public School Westmead Hospital

Catherine McAuley High School Yates Avenue Public School

Blaxland High School Blaxland East Public School Braddock Public School Samuel Terry Public School Emu Heights Public School Emu Plains Public School Glenbrook Public School Jamisontown Public School Kingswood Public School Kingswood Park Public School Kingswood South Public School

Lapstone Public School Leonay Public School Nepean High School Nepean District Hospital Penrith High School St Dominic's College Penrith South Public School Uniting Church Hall Sydney Town Hall York Public School

Avalon Recreation Centre Barrenjoey High School Loquat Valley Anglican Prep

School

Bilgola Plateau Public School

4562 **OFFICIAL NOTICES** 13 July 2007 **ELANORA** Elanora Heights Public School LEMON TREE PASSAGE Tilligerry Community Centre LAGOON STREET MAYFIELD SOUTH Presbyterian Church Hall St Josephs Parish Hall Mayfield West Demonstration MAYFIELD WEST Mona Vale Community Centre MONA VALE School MONA VALE BEACH Mona Vale Surf Club **MEDOWIE** Medowie Public School MONA VALE HOSPITAL Mona Vale Hospital **NELSON BAY** Nelson Bay Baptist Church Hall MONA VALE NORTH Pittwater High School NELSON BAY CENTRAL Port Stephens Police & NARRABEEN Narrabeen Lakes Public School Community Youth Club NARRABEEN NORTH Narrabeen Sports High School NORTH ARM COVE North Arm Cove Community **NEWPORT** Newport Public School Centre NEWPORT BEACH Newport Surf Club RAYMOND TERRACE Raymond Terrace Public School Palm Beach Kindergarten PALM BEACH Shop Front RAYMOND TERRACE RSL RETIREMENT RSL Lifecare **CENTRAL** VILLAGE RAYMOND TERRACE Irrawang High School SCOTLAND ISLAND Scotland Island Community Hall **EAST** SYDNEY (PITTWATER) Sydney Town Hall RAYMOND TERRACE Irrawang Public School Terrey Hills Public School TERREY HILLS **NORTH** WARRIEWOOD Ted Blackwood Community SALAMANDER Tomaree Education Centre Centre Salamander Bay Social & Welfare SALAMANDER BAY Club PORT MACQUARIE SALT ASH Salt Ash Public School **BONNY HILLS** Bonny Hills Community Hall SHOAL BAY Shoal Bay Public School **COOPERNOOK** Coopernook Public Hall SOLDIERS POINT Soldiers Point Community Hall EMERALD DOWNS Emerald Downs Community SYDNEY (PORT Sydney Town Hall Centre STEPHENS) HANNAM VALE Hannam Vale Public School Tanilba Bay Public School TANILBA BAY HARRINGTON Harrington Memorial Hall TEA GARDENS Tea Gardens Public School HERONS CREEK Herons Creek Public School **TOMAGO** Tomago Recreation Club Lions Club Hall **HIBBARD** WARABROOK Warabrook Community Centre Johns River Public School JOHN RIVERS WILLIAMTOWN Williamtown Public School Kendall War Memorial Hall KENDALL WIRREANDA MEDOWIE Wirreanda Public School KING CREEK King Creek Rural Fire Station RIVERSTONE Lake Cathie Community Hall LAKE CATHIE Quakers Hill East Public School LANSDOWNE Lansdowne Public School ACACIA GARDENS Bligh Park Public School LAURIETON Laurieton School of Arts Hall **BLIGH PARK** Windsor Park Public School LORD HOWE ISLAND Lord Howe Island Central School **BLIGH PARK EAST LORNE** Lorne Recreation Centre **DEAN PARK** William Dean Public School **MOORLAND** Moorland Public School **GLENWOOD** Parklea Public School North Haven Community Hall GLENWOOD WEST Caddies Creek Public School NORTH HAVEN PORT MACQUARIE PCYC Port Macquarie Hambledon Public School HAMBLEDON PORT MACQUARIE KELLYVILLE RIDGE Kellyville Ridge Public School Port Macquarie Public School CENTRAL MARSDEN PARK Marsden Park Public School PORT MACQUARIE EAST Port Macquarie High School McGRATHS HILL McGraths Hill Community Centre PORT MACQUARIE Port Macquaire Base Hospital **OUAKERS HILL EAST Quakers Hill High School** HOSPITAL QUAKERS HILL NORTH Barnier Public School North Shore Rural Fire Station PORT MACQUARIE Sam Lane Community Complex RIVERSTONE NORTH SHORE Riverstone High School RIVERSTONE EAST PORT MACQUARIE Hastings Public School Schofields Public School **SCHOFIELDS** SOUTH SYDNEY (RIVERSTONE) Sydney Town Hall PORT MACQUARIE WEST Westport High School VINEYARD Vineyard Public School SETTLEMENT SHORES St Josephs High School Regional WINDSOR Windsor Function Centre Campus WINDSOR SOUTH Windsor South Public School SYDNEY (PORT Sydney Town Hall MACQUARIE) ROCKDALE TACKING POINT Tacking Point Public School Coronation Hall ARNCLIFFE St Peter The Fisherman Church WEST HAVEN

PORT STEPHENS

ANNA BAY Anna Bay Public School **BOBS FARM** Bobs Farm Public School **CORLETTE** Corlette Community Hall FERN BAY Fern Bay Community Hall Fingal Beach Surf Life Saving FINGAL BAY Club

Hall

HAWKS NEST Hawks Nest Community Hall **KARUAH** Karuah Public School

ARNCLIFFE CENTRAL ATHELSTANE BARDWELL PARK BEXLEY EAST BEXLEY NORTH **BRIGHTON NORTH BRIGHTON-LE-SANDS CARLTON SOUTH** KOGARAH BAY

KOGARAH EAST

KYEEMAGH

Arncliffe Public School Athelstane Public School Bardwell Park Infants School Bexley Public School Bexley North Public School St Marks Anglican Church Hall Brighton-Le-Sands Public School Carlton South Public School Congregational Church Hall St George School Kyeemagh Infants School

MONTEREY St George Archers Hall WARILLA SOUTH Warilla High School WEST DAPTO RAMSGATE Literary Institute Horsley Community Centre RAMSGATE BEACH Ramsgate Public School **SMITHFIELD** Rockdale Public School ROCKDALE **ABBOTSBURY** Abbotsbury Community Centre ROCKDALE CENTRAL Uniting Church Hall Bossley Park Public School **BOSSLEY PARK** ROCKDALE PARK St Dominic Savio School Bossley Park High School **BOSSLEY PARK HIGH** ROCKDALE WEST St Josephs Parish Centre EDENSOR PARK Edensor Park Public School SANDRINGHAM Sans Souci Community Pre-ERSKINE PARK James Erskine Public School School GOVERNOR PHILIP KING Governor Philip King Public SANS SOUCI Sans Souci Public School School SYDNEY (ROCKDALE) Sydney Town Hall **GREYSTANES** Greystanes Public School **TURRELLA** Arncliffe West Infants School GREYSTANES NORTH Beresford Road Public School RYDE Horsley Park Public School HORSLEY PARK **AGINCOURT** Skillseekers Community Access KEMPS CREEK Kemps Creek Public School Service **PRAIRIEVALE** Prairievale Public School BALACLAVA Epping Boys High School **PRAIRIEWOOD** Prairiewood Centre Baptist Church Hall DENISTONE Smithfield Public School **SMITHFIELD** DENISTONE EAST Denistone East Public School Smithfield West Public School SMITHFIELD WEST Marsden High School DENISTONE WEST St Johns Park High School ST JOHNS PARK HIGH Eastwood Public School **EASTWOOD** SYDNEY (SMITHFIELD) Sydney Town Hall **EASTWOOD HEIGHTS** Eastwood Heights Public School WIDEMERE Widemere Public School EASTWOOD WEST "Brush Farm, Corrective Services WILLIAM STIMSON William Stimson Public School Academy' KENT ROAD Kent Road Public School SOUTH COAST LYON PARK Morling College **BASIN VIEW** St Georges Basin Public School Kioloa Bawley Point Community BAWLEY POINT St Anthonys Parish Hall MARSFIELD Centre Meadowbank College of TAFE **MEADOWBANK** BURRILL LAKE Burrill Lake Community Hall Melrose Park Public School MELROSE PARK CALLALA BAY Callala Community Centre Ryde College of TAFE Banksia PARKES STREET **CUDMIRRAH** Cudmirrah-Berrara Community Building Hall Ryde Masonic Hall RYDE RYDE CENTRAL **CULBURRA** Culburra Public School Ryde Baptist Church hall CURRARONG Currarong Progress Hall Ryde East Public School RYDE EAST EROWAL BAY Erowal Bay Public Hall Meadowbank Public School RYDE HEIGHTS FALLS CREEK Falls Creek Public School RYDE HOSPITAL Ryde Hospital GREENWELL POINT Greenwell Point Public School North Ryde Public School RYDE NORTH HUSKISSON **Huskisson Community Centre SMALLS ROAD** Spastic Centre Ryde LAKE CONJOLA Lake Conjola Community Centre SYDNEY (RYDE) Sydney Town Hall Manyana Community Hall MANYANA Ryde Public School TOP RYDE MILTON Anglican Church Hall Truscott Street Public School TRUSCOTT MOLLYMOOK/ Milton Ulladulla Baptist Church The Living Way Church Hall WATER TANKS **NARRAWALLEE** West Ryde Public School WEST RYDE **NOWRA** Nowra Public School **SHELLHARBOUR** NOWRA CENTRE Wesley Centre ALBION PARK RAIL Albion Park Rail Public School NOWRA EAST Nowra East Public School BARRACK HEIGHTS Barrack Heights Public School NOWRA HILL Nowra Hill Public School Shellharbour City Centre Anglican Shoalhaven District Hospital **BLACKBUTT** NOWRA HOSPITAL Shoalhaven High School NOWRA SOUTH **BROWNSVILLE** St Lukes Anglican Church Hall ORIENT POINT Orient Point Community Centre Dapto Ribbonwood Centre DAPTO Sanctuary Point Public School SANCTUARY POINT **FLINDERS** Flinders Public School ST GEORGES BASIN St Georges Basin Community HAYES PARK Hayes Park Public School Centre KOONAWARRA Koonawarra Community Hall SUSSEX INLET Sussex Inlet Community Centre LAKE ILLAWARRA Lake Illawarra High School SYDNEY (SOUTH COAST) Sydney Town Hall Lakelands Public School Terara Public School LAKELANDS **TERARA** Mount Brown Public School Tomerong Public School MOUNT BROWN **TOMERONG** Ulladulla Civic Centre MOUNT WARRIGAL Mount Warrigal Public School ULLADULLA Oak Flats Public School Vincentia Public School OAK FLATS VINCENTIA OAK FLATS EAST **Balarang Public School** STRATHFIELD SHELLHARBOUR Shellharbour Public School ASHFIELD CENTRAL Ashfield Town Hall **SYDNEY** Sydney Town Hall ASHFIELD EAST Ashfield Boys High School (SHELLHARBOUR) ASHFIELD NORTH St Johns Anglican Church WARILLA Warilla Public School Burwood Public School BURWOOD WARILLA EAST 1st Warilla Scout Group

Warilla North Public School

WARILLA NORTH

BURWOOD CITY

Burwood Church of Christ

BURWOOD EAST Burwood Girls High School PADDINGTON Church of Christ Hall **BURWOOD PARK** Christian Brothers' College PADDINGTON SOUTH St Francis of Assisi Regional Burwood School Hall CROYDON Croydon Pre-School POTTS POINT Reginald Murphy Hall CROYDON PARK Croydon Park Public School Pyrmont Community Centre **PYRMONT CROYDON SOUTH** St James Anglican Church Hall ROSLYN GARDENS St Canices Church Hall **ENFIELD** Enfield Public School ST VINCENTS HOSPITAL St Vincents Hospital **ENFIELD SOUTH** 2nd Enfield Scout Hall **SURRY HILLS** KU John J Carroll Pre-School **ENFIELD WEST** Uniting Church Hall SURRY HILLS EAST St Michaels Church Hall Homebush West Public School **FLEMINGTON** SURRY HILLS NORTH Crown Street Public School Homebush Public School **HOMEBUSH** SURRY HILLS SOUTH Bourke Street Public School HOMEBUSH SOUTH St Patricks College Strathfield Sydney Town Hall SYDNEY (SYDNEY) INFANTS HOME The Infants Home ULTIMO Ultimo Public School MALVERN HILL Malvern Hill Uniting Church WOOLLAHRA Woollahra Public School Strathfield Girls High School STRATHFIELD WOOLLOOMOOLOO Woolloomooloo Activity Club STRATHFIELD CENTRAL Chalmers Road School STRATHFIELD SOUTH Strathfield South Public School **TAMWORTH** St Johns Anglican Church STRATHFIELD WEST **ATTUNGA** Attunga Public School St Andrew's Church Hall SUMMER HILL Bicentennial Centre **BARRABA** SYDNEY (STRATHFIELD) Sydney Town Hall Bendemeer CWA Hall BENDEMEER VISION AUSTRALIA Vision Australia **BOGGABRI** Boggabri Public School **ENFIELD BREEZA** Breeza Public Hall **CALALA** Carinya Christian School **SWANSEA** CARROLL Carroll Public School **BELMONT** St Francis Xavier's Church Hall Coledale Community Centre COLEDALE BELMONT CENTRAL Belmont Public School **CURLEWIS** Curlewis Public School BELMONT NORTH Belmont Neighbourhood Centre CURRABUBULA Currabubula Public School BELMONT WEST Belmont High School **DUNGOWAN** Dungowan Public School **BLACKSMITHS** Swansea-Belmont Surf Life **DURI** Duri Public Hall Saving Club **FAIRFAX** Fairfax Public School **BUDGEWOI** Budgewoi Public School **GUNNEDAH** Gunnedah Town Hall **BUDGEWOI CENTRAL** Halekulani Recreation Hall **GUNNEDAH HIGH** Gunnedah High School **BUFF POINT Buff Point Scout Hall** Gunnedah South Public School CATHERINE HILL BAY Catherine Hill Bay Surf Club **GUNNEDAH SOUTH** Hallsville Uniting Church **CAVES BEACH** Swansea High School **HALLSVILLE** Chain Valley Bay Community CHAIN VALLEY BAY HILLVUE Tamworth TREC Centre HILLVUE WEST Mary Help of Christians Hall CROUDACE BAY Valentine Scout Hall KELVIN Kelvin Hall **FLORAVILLE** Floraville Public School KOOTINGAL Kootingal Public School **GWANDALAN** Gwandalan Community Centre LOOMBERAH Loomberah Hall **JEWELLS** Jewells Public School Manilla Town Hall MANILLA. LAKE MUNMORAH Lake Munmorah Public School MOONBI Moonbi Public School MANNERING PARK Mannering Park Community MOORE CREEK Moore Creek Memorial Hall MULLALEY Mullaley Public School MARKS POINT Marks Point Community Hall **NEMINGHA** Nemingha Public School NORDS WHARF Nords Wharf Community Hall NIANGALA Niangala Public School **PELICAN** Pelican Flats RSL Hall NUNDLE Nundle Public School Redhead Guide Hall **REDHEAD OXLEY VALE** Oxley Vale Public School SUMMERLAND POINT Summerland Point Community PEEL HIGH Peel High School Multi-Purpose Hall Centre **SWANSEA** Swansea Workers Club Hall **SOMERTON** Somerton Public School SWANSEA CENTRAL The Swansea Centre SYDNEY (TAMWORTH) Sydney Town Hall SYDNEY (SWANSEA) Sydney Town Hall TAMBAR SPRINGS Tambar Springs Public School VALENTINE Valentine Progress Hall **TAMWORTH** Tamworth Community Centre **SYDNEY** TAMWORTH EAST Tamworth Public School BARCOM Darlinghurst Public School TAMWORTH NORTH McCarthy Catholic College CHIPPENDALE EAST Notre Dame University Hall Tamworth TAMWORTH SOUTH DARLINGHURST St Peters Playhouse Tamworth High School Forest House School TAMWORTH WEST Tamworth West Public School **EAST SYDNEY EDGECLIFF** St Joseph's Parish Centre **TIMBUMBURI** Timbumburi Public School **GLENMORE** St Georges Anglican Church Werris Creek Public School WERRIS CREEK **HOLDSWORTH** Holdsworth Street Community WESTDALE Westdale Public School Centre WOOLOMIN Woolomin Public School HYDE PARK Unitarian Church Hall KINGS CROSS St Johns Community Hall **TERRIGAL**

AVOCA BEACH

Avoca Beach Public School

Abraham Mott Hall

MILLERS POINT

COPACABANA Copacabana Public School METELLA ROAD Metella Road Public School DAVISTOWN Davistown Progress Hall **OLD TOONGABBIE** Toongabbie Public School EMPIRE BAY Empire Bay Public School Bert Oldfield Public School OLDFIELD ROAD Erina High School Assembly Hall **ERINA** PENDLE HILL Pendle Hill Public School PENDLE HILL CENTRAL **ERINA HEIGHTS** Erina Heights Public School Pendle Hill Baptist Church **ERINA SOUTH** Green Point Community Centre SEVEN HILLS Seven Hills Public School FORRESTERS BEACH Tuggerah Lakes Seecondary SEVEN HILLS HIGH Seven Hills High School College Tumbi Umbi Campus SEVEN HILLS NORTH Seven Hills North Public School GREEN POINT The Centre SEVEN HILLS WEST Seven Hills West Public School HARDYS BAY Killcare Bush Fire Brigade Sydney Town Hall SYDNEY (TOONGABBIE) HOLGATE Holgate Public School Kincumber Public School KINCUMBER TWEED KINCUMBER CENTRAL Kincumber High School BANORA POINT Banora Point Public School PRETTY BEACH Pretty Beach Public School BANORA POINT SOUTH Centaur Public School Saratoga Area Resident's **SARATOGA** BANORA POINT WEST St Josephs College Association Community Hall **BILAMBIL** Bilambil Public School SCAYSBROOK Brentwood Village **BOGANGAR** Bogangar Public School SYDNEY (TERRIGAL) Sydney Town Hall Burringbar Public School BURRINGBAR Terrigal Primary School TERRIGAL Carool Public School CAROOL TERRIGAL LAGOON Presbyterian Church Hall **CHINDERAH** Tweed Super Sport TERRIGAL WEST Terrigal Senior Citizens Centre CONDONG Condong Public School WAMBERAL Wamberal Memorial Hall CRABBES CREEK Crabbes Creek Public School WAMBERAL NORTH Wamberal Public School **CUDGEN** Cudgen Public School **DURANBAH** Duranbah Public School THE ENTRANCE HASTINGS POINT North Star Holiday Resort BATEAU BAY CENTRAL Nareen Gardens St Anthony's Parish Hall KINGSCLIFF BATEAU BAY EAST Bateau Bay Public School **PIGGABEEN** Piggabeen Hall **BATEAU BAY SOUTH** Banksia Centre POTTSVILLE BEACH Pottsville Beach Public School BATEAU BAY WEST The Cottage Youth Services SYDNEY (TWEED) Sydney Town Hall BERKELEY VALE Berkeley Vale Public School TERRANORA Terranora Public School FORRESTERS BEACH Tuggerah Lakes Seecondary Tumbulgum Public School TUMBULGUM College Tumbi Umbi Campus Tweed Heads PCYC (Police & TWEED HEADS KILLARNEY VALE Killarney Vale Public School Community Youth Club) Brooke Avenue Public School KILLARNEY VALE TWEED HEADS CENTRAL Tweed Heads Civic Centre SOUTH TWEED HEADS SOUTH Tweed River High School LISAROW Lisarow Public School TWEED HEADS WEST Seagulls Club Long Jetty & District Senior LONG JETTY Citizens Club Inc. UPPER HUNTER 1st Tuggerah Lakes Scout Hall LONG JETTY EAST **ABERDEEN** Aberdeen Public School Narara Uniting Church NARARA **BANDON GROVE** Bandon Grove School of Arts NARARA SOUTH Glenvale Special School **BARRINGTON** Barrington Public School Niagara Park Community Centre NIAGARA PARK Blackville Public School BLACKVILLE Ourimbah Public School **OURIMBAH BLANDFORD** Blandford Public School Tuggerah Lakes Secondary SHELLY BEACH College The Entrance Campus **BROKE** Broke Public School SYDNEY (THE Sydney Town Hall **BUNNAN** Bunnan Memorial Hall ENTRANCE) **BYLONG** Bylong Upper Public School THE ENTRANCE The Entrance Public School Caroona Mechanics Institute CAROONA THE ENTRANCE NORTH Glenvale Special School North Cassilis Community Hall **CASSILIS Entrance Campus** Clarence Town Public School CLARENCE TOWN **TUGGERAH** Tuggerah Public School **DENMAN** Denman Memorial Hall TUMBI UMBI Tumbi Umbi Community Hall DUNGOG Dungog Public School VALLEY VIEW Valley View Public School **ELDERSLIE** Elderslie Community Hall WYOMING Wyoming Public School GLEN WILLIAM Glen William Public School Glendon School of Arts Hall GLENDON **TOONGABBIE** GLENDON BROOK Glendon Brook Hall Toongabbie West Public School BALLANDELLA ROAD **GLOUCESTER** St Pauls Anglican Church Hall DARCY ROAD Reg Byrne Community Centre GLOUCESTER HOSPITAL Gloucester Community Health **GIRRAWEEN** Girraween Public School Service Centre **GRANTHAM** The Hills Sports High School **GREENLANDS** Mount Pleasant Public School **GRANTHAM HEIGHTS** Grantham Heights Uniting Church **GRESFORD** Gresford School of Arts Hall GUNDY Gundy Soldiers Memorial Hall KINGS LANGLEY Kings Langley Public School JERRYS PLAINS Jerrys Plains Public School

MARTINDALE

MERRIWA

MARTINS CREEK

Martindale Public School

Merriwa School of Arts

Martins Creek Public School

Jim Southee Community Centre

Lalor Park Public School

Lynwood Park Public School

KINGS LANGLEY NORTH

LALOR PARK

LYNWOOD PARK

MIL DDODALE	W.H. 11 D.H. C.I. 1	CHADLES STUDE	I II II CI I C
MILBRODALE	Milbrodale Public School Moonan Flat Public School	CHARLES STURT UNIVERSITY	Joyce Hall - Charles Sturt University
MOONAN FLAT		COLLINGULLIE	Collingullie Public School
MURRURUNDI MUSWELLBROOK	Murrurundi CWA Rooms Muswellbrook Police &	CURRAWARNA	Currawarna Community Centre
MOSWELLBROOK	Community Youth Club	EUBERTA	Euberta Community Centre
MUSWELLBROOK EAST	Muswellbrook Indoor Sport	FOREST HILL	Forest Hill Public School
Wes Wellskoon Ensi	Centre	GALORE	Galore Public Hall
MUSWELLBROOK NORTH	Stan Theiss Memorial Centre	GLENFIELD PARK	Glenfield Park Scout Hall
	Bowman Park Community Centre	GUMLY GUMLY	Gumly Gumly Public School
PATERSON	Paterson Public School	HUMULA	Humula Public School
PINE RIDGE	Pine Ridge Hall	KOORINGAL	Kooringal Public School
PREMER	Premer Public School	LACMALAC	Lacmalac Memorial Hall
QUIRINDI	Quirindi High School	LADYSMITH	Ladysmith Public School
SANDY HOLLOW	Sandy Hollow Public School	LAKE ALBERT	Lake Albert Public School
SCONE	Scone Public School	LOCKHART	Lockhart Central School
SCONE EAST	Senior Citizens Centre	MANGOPLAH	Mangoplah Public School
SCONE HIGH SCHOOL	Scone High School	MOUNT AUSTIN	Mount Austin Public School
SINGLETON	Singleton Public School	PLEASANT HILLS	Pleasant Hills Public School
SINGLETON EAST	St Catherine's Catholic College	SAN ISIDORE	Our Lady of Blessed Eucharist
SINGLETON HEIGHTS	Singleton Heights Public School		Church Hall
SINGLETON SOUTH	Singleton High School	STURT	Sturt Public School
SPRING RIDGE	Spring Ridge Public School	SYDNEY (WAGGA	Sydney Town Hall
STRATFORD	Stratford Public School	WAGGA)	
STROUD	Stroud Public School	TALBINGO	Talbingo Public School
STROUD ROAD	Stroud Road Public School	TARCUTTA	Tarcutta Memorial Hall
SYDNEY (UPPER HUNTER)	Sydney Town Hall	TATTON	Lutheran Primary School Wagga Wagga
ULAN	Ulan Public School	THE ROCK	The Rock Central School
UPPER ROUCHEL	Rouchel Public School	TOLLAND	Tolland Public School
VACY	Vacy Public School	TUMUT	Tumut Public School
WALLABADAH	Wallabadah Public School	TUMUT EAST	Tumut High School
WALLAROBBA	Wallarobba Community Hall	TURVEY PARK	Turvey Park Public School
WARDS RIVER	Wards River Community Hall	URANQUINTY	Uranquinty Public School
WILLOW TREE	Willow Tree Community Hall	WAGGA WAGGA NOPEN	Wesley Church Hall
WINGEN	Wingen School of Arts	WAGGA WAGGA NORTH	North Wagga Public School
WOLLAR	Wollar Public School	WAGGA WAGGA WEST	South Wagga Public School
THE TICK TICK		WAGGA WAGGA WEST	St Lukes Church Hall
VAUCLUSE		YERONG CREEK	Yerong Creek Public School
BELLEVUE HILL	Bellevue Hill Public School Bondi Public School	WAKEHURST	
BONDI DE A CH	Bondi Public School Bondi Beach Public School	ALLAMBIE	The Beach School
BONDI BEACH		ALLAMBIE HEIGHTS	Allambie Heights School
BONDI NORTH	St Anne's Parish Hall		Community Centre
BONDI SURF	Bondi Surf Club	BEACON HILL	Beacon Hill War Memorial Hall
CASTLEFIELD COOPER PARK	Bondi Presbyterian Church Hall	BROOKVALE	Brookvale Public School
	Cooper Park Community Hall	COLLAROY	Collaroy Masonic Hall
DARLING POINT	St Marks Church Hall	COLLAROY PLATEAU	Collaroy Plateau Public School
DOUBLE BAY	Double Bay Public School	COSTER STREET	Frenchs Forest Kindergarten
DOVER HEIGHTS	Rose Bay Secondary College	CROMER	Cromer Public School
EDGECLIFF BOSE BAY	St Joseph's Parish Centre	CROMER EAST	Northern Beaches Secondary
ROSE BAY CENTRAL	Rose Bay Public School		College - Cromer Campus
ROSE BAY CENTRAL	St Andrews Presbyterian Church Hall	DEE WHY DEE WHY CENTRAL	Dee Why Public School St Kevin's Church Hall
SYDNEY (VAUCLUSE)	Sydney Town Hall	DEE WHY EAST	Dee Why Surf Life Saving Club
VAUCLUSE	St Michael's Church Hall	FOREST HIGH	The Forest High School
VAUCLUSE EAST	Vaucluse Bowling Club	FORESTVILLE	Forestville Public School
WATSONS BAY	The Gunyah	FORESTVILLE EAST	Our Lady of Good Counsel
WOOLLAHRA	Woollahra Public School		Catholic School
WOOLLAHRA EAST	Reddam House	FRENCHS FOREST KILLARNEY HEIGHTS	Frenchs Forest Public School Killarney Heights Public School
WAGGA WAGGA		NARRAWEENA	Narraweena Public School
ADELONG	Adelong Community Health	SYDNEY (WAKEHURST)	Sydney Town Hall
A CHIMONIT	Centre	WHEELER HEIGHTS	Wheeler Heights Public School
ASHMONT	Ashmont Public School	THAT I CENTS	
BATLOW BRUNGLE	Batlow Technology School Brungle Memorial Hall	WALLSEND	A
PROMORE	Diangie Memoriai Hall	ARGENTON	Argenton Public School

BIRMINGHAM GARDLENS BIRMINGHAM GARDENS BIRMINGHAM CARDIFF HORTH CARDIFF HORTH CARDIFF HORTH CARDIFF NORTH CHARDEN CARDIFF HORTH CARDIFF NORTH CHARDEN GEROWAL ELERMORD VALE GLERNORE VIALE GLERNORE VIALE GLERNORE GLERNO				
CARDIFH HIGHTS CARDIFF HIGHTS CARDIFF HIGHTS CARDIFF HIGHTS CARDIFF NORTH CARDIFF NORT	BIRMINGHAM GARDENS	St Pauls Anglican Church Hall	BRADBURY SOUTH	Woodland Road Public School
CARDIFF NORTH		Shortland Uniting Church Hall	BUXTON	Buxton Public School
CARDIFF NORTH LERAMORE VALE LERMORE VALE GLERMORE GLERMORE GLENDORE GLENDORE GLENDORE GLENDORE KOTARA EAST GIGHAGE Fasts Pablic School JESMOND JESMOND JESMOND JESMOND JESMOND JESMOND JESMOND GARAGEVILLE Campus KOTARA EAST GIGHEN Steel, New Lamboon Uniting Church Hall' LAMBTON SLOhn the Baguist Alaquican Hall MARYLAND NEW LAMBTON NEW LAMBTON NEW LAMBTON NEW LAMBTON NEW LAMBTON NEW LAMBTON SOUTH NEW LAMBTON SOUTH NEW LAMBTON SOUTH NEW LAMBTON NEW LA			CAWDOR	Cawdor Public School
Elemore Vale				_
GLENDORE Glender Pablis School JESMOND NORTH KOTARA EAST Girnell Street, New Lambton Uniting Church Hall JESMOND Shoth the Baguist Analgican Hall MARYLAND SHOTH MARYLAND MEW LAMBTON NEW LAMBTON NEW LAMBTON SHOTH MARYLAND SCHOOL MEW LAMBTON CENTRAL All Saints Parish House NEW LAMBTON CENTRAL All Saints Parish House NEW LAMBTON SOUTH NEW Lambton Heights Infants School NEW LAMBTON SOUTH NEW Lambton Public School STRUCK SCHOOL MARYLAND SCHOOL MARYLAND MA				_
GLENDORE JESMOND JESMOND JESMOND NORTH Campis KOTARA EAST Campis KOTARA EAST Campis KOTARA EAST Campis Grissel Street, New Lambton Situiting Church Hall Campis Si John the Baptist Anglican Hall MARYI AND Maylund Public School NEW LAMBTON NEW LAMBTON NEW LAMBTON NEW LAMBTON NEW LAMBTON CENTRAL All Sains Parish House New Lambton Heights Infants School NEW LAMBTON NEW LAMBTON NEW Lambton Public School NEW LAMBTON NEW Lambton Heights Infants School NEW LAMBTON NEW Lambton South Public School NEW LAMBTON NEW LAM				
JESMOND NORTH Clapus Campus Compus Co				
ISAMOND NORTH			ORANGEVILLE	
KOTARA EAST			DICTON	
KOTAKA EAST	JESMOND NORTH			
LAMBTON S. John the Bupit's Anglicant Hall' MARYLAND Maryland Public School NEW LAMBTON New Lambton Public School NEW LAMBTON New Lambton Public School NEW LAMBTON CENTRAL. All Saints Parish House NEW LAMBTON HEIGHTS New Lambton Belghts Infrants NEW LAMBTON HEIGHTS New Lambton Belghts Infrants NEW LAMBTON HEIGHTS New Lambton Belghts Infrants NEW LAMBTON HEIGHTS New Lambton Heights Infrants NEW LAMBTON HEIGHTS New Lambton Heights Infrants NEW LAMBTON HEIGHTS New Lambton South Public School NEW LAMBTON ON HEIGHTS New Lambton South Public School NEW LAMBTON SOUTH NEW Lambton South Public School NEW LAMBTON SOUTH PITTOWN St Patricks Parish Hall PLATTSRUEG Callaghan College Wallsend Campus SHORTLAND Shortland Public School SILVER RIDGE SIVER RID	KOTARA EAST			
LAMBTON SI John the Baptist Anglican Hall MARYLAND MEW LAMBTON CENTRAL All Saints Parish House NEW LAMBTON CENTRAL All Saints Parish House NEW LAMBTON HEIGHTS New Lambton South Public School NEW LAMBTON SOUTH School Market Public School School School School Market Public School	110 11 11 11 12 12 1			
MARYLAND NEW LAMBTON NEW LAMBTON NEW LAMBTON CORTRAIL All Saints Parish House NEW LAMBTON HEIGHTS New Lambton South Public School NEW LAMBTON SOUTH New Low Set Public School New Lambton South Public School New Lembton South Public School New Lembton South Public School New Lembton South Public School Ne	LAMBTON	~		
NEW LAMBTON NEW LAMBTON CENTRAL AL Saints Parish House NEW LAMBTON CENTRAL AL Saints Parish House NEW LAMBTON HEIGHTS New Lambton South Public School NEW LAMBTON SOUTH New Lambton South Public School NEW LAMBTON SOUTH PITTOWN SI Patricks Parish Hall PILATTSRURG Callughan College Wallsend Campus SHORTLAND SILVER RIDGE SIVER RIDGE	MARYLAND	Maryland Public School		
NEW LAMBTON HEIGHTS School New Lambton Heights Infants School New Lambton South Public School WILTON Tim Blair Community Hall School WILTON Tim Blair Community Hall Syloney Campus Shortland Public School BERKELEY SUTH SUTH SUTH SUTH PUBLIC School CORDEAUX HEIGHTS Choise of Wallsend Community Pre-School WALLSEND EAST Wattah Public School Wartah Public School Wartah Public School Wartah Wilson School Wartah Public School Wartah Wilson School Cammenty Public School AMBARWALE AND SCHOOL AND SCHOOL WARD WARD AND SCHOOL WARD AND SCH	NEW LAMBTON	New Lambton Public School		
New Lambton South New Lambton South Public School S			THIRLMERE	Thirlmere Public School
NEW LAMBTON SOUTH School PITTOWN St Patricks Parish Hall PLATTSBURG Callaghan College Wallsend Campus SHORTLAND Shortland Public School Silver Ridge Community Hall Sydney Town Hall WALLSEND WALLSEND WALLSEND WALLSEND WALLSEND WALLSEND Wallsend Community Pre-School WARATAH WEST WARATAH WEST WARATAH WEST WATABH West Public School WARATAH WEST WATABH West Public School WARATAH WEST WILLOUGHBY ARTARMON CASTLEC COVE CASTLEC CAST CASTLEC CAST CASTLEC CAST CASTLEC CAST CASTLEC CAST CHATSWOOD D AST CHATSWOOD NORTH CHATSWOOD NORTH CHATSWOOD WEST CHATSWOOD SOUTH CHATSWOOD SOUTH CHATSWOOD SOUTH CHATSWOOD WEST CHATSWOOD SOUTH CHATSWOOD SOUTH CHATSWOOD SOUTH CHATSWOOD WEST CHATSWOOD SOUTH CHATSWOOD WEST CHATSWOOD WEST CHASWOOD WEST C	NEW LAMBTON HEIGHTS		THOMAS REDDALL	Thomas Reddall High School
School PLATTSBURG Callaghan College Wallsend Campus SHORTLAND SILVER RIDGE ST. Lukes Anglican Church Hall CONISTON CONISTON CONISTON CORDEAUX HEIGHTS CORDEAUX HEIGHTS CORNEAUX			WARRAGAMBA	
PTTOWN PLATTSBURG Callaghan College Wallsend Campus BERKELEY SOUTH Berkeley South Public School SHORTLAND Shortland Public School SHORTLAND Shortland Public School SHIVER RIDGE STIVER RIDGE ST	NEW LAMBTON SOUTH		WILTON	Tim Blair Community Hall
PLATTSBURG	DITTOWN	~		
SHORTLAND SHORTLAND SILVER RIDGE Conitor LAGION FALL CONISTON CORDEAUX HEIGHTS CRINGILA				
SHORTLAND Shortland Public School SILVER RIDGE Siver Ridge Community Hall SYDNEY (WALLSEND) Sydney Town Hall CONSTON Constoned Public School WALLSEND Wallsend Community Pre-School WALLSEND SOUTH Wallsend South Public School WARATAH Waratah Public School WARATAH Waratah Public School WARATAH Waratah Public School WARATAH WEST Waratah West Public School CRIMGILA CRI	TLATISBUKU			•
SILVER RIDGE SYDNEY (WALLSEND) SYDNEY (WALLSEND) SYDNEY (WALLSEND SYDNEY (WALLSEND SYDNEY) WALLSEND EAST WAllsend Community Pre-School WALLSEND EAST Wallsend Community Pre-School WALLSEND SOUTH Waratah Public School Waratah West Public School Waratah West Public School WARATAH WEST Waratah West Public School Wallsend Community Hall EARMBOROUGH ROAD Parmborough Road Public School Wollongong Senior Citizens Centre Port Kembla Mount Kembla Public School Mount Kembla Mount Kembla Public School Mount St Thomas Public School Mount St Thomas Public School Wollongon Senior Citizens Centre Port Kembla Central Port Kembla Central Port Kembla Central Port Kembla Central Warawong Mount Member Public School Warawong Public School Warawong Community Hall Warawong Public School Warawong Public School Warawong Community Hall Warawong Public School Warawong Community Hall Wollongong West W	SHORTLAND			-
SYDNEY (WALLSEND) WALLSEND WALLSEND WALLSEND EAST WAllsend Community Pre-School WARATAH WARATAH WARATAH WARATAH WEST Waratah West Public School WARATAH WEST WILLOUGHBY ARTARMON CASTLE COVE CASTLE COVE CASTLE COVE CASTLE COVE CASTLE COVE CHATSWOOD CHATSWOOD SOUTH CHATSWOOD NORTH CHATSWOOD NORTH CHATSWOOD WEST CRANGOR CHATSWOOD WEST CREMORNE CHATSWOOD WEST CREMORNE CHATSWOOD WEST CREMORNE CHATSWOOD NORTH CHATSWOOD WEST CREMORNE CHATSWOOD NORTH				-
WALLSEND Uniting Church Hall WALLSEND EAST Wallsend Community Pre-School WALLSEND SOUTH Wallsend South Public School WARATAH WARATAH WEST Waratah West Public School WARATAH WEST WILLOUGHBY ARTARMON Artarmon Public School CAMMERAY Cammeray Public School CASTLE COVE CASTLE COVE CASTLE CRAG CASTLECRAG CHATSWOOD CHATSWOOD BOATT CHARTSWOOD SOUTH CHATSWOOD NORTH CHATSWOOD SOUTH CHATSWOOD SOUTH CHATSWOOD WEST CREMORNE CREMORNE Si Peters Anglican Church Hall CHATSWOOD WEST CREMORNE Si Peters Anglican Church MIDDLE HARBOUR NAREMBURN NORTHBRIDGE NORT				_
WALLSEND SOUTH WARATAH WARATAH WARATAH WARATAH WARATAH WARATAH WEST Waratah Public School WARATAH WEST WILLOUGHBY WILLOUGHBY ARTARMON Artarmon Public School CASTLE COVE CASTLE COVE CASTLE COVE CASTLE COVE CASTLE COVE CHATSWOOD CHATSWOOD CHATSWOOD NORTH CHATSWOOD SOUTH CHATSWOOD WEST CHATSWOOD WEST CHATSWOOD WEST CHATSWOOD WEST CREWORN CHARBURN CHARBORO CREWORN MIDDLE HARBOUR MOUNT SCHOOL CHATSWOOD MIDDLE HARBOUR MIDDLE HAR				
WARATAH WARATA	WALLSEND EAST	-		
WARATAH WEST WARAWONG WARAWONG WARAWONG WARAWONG CENTRAL WINDANG WALLONGONG WOLLONGONG WEST ST Therese School Hall WYONG WYONG WYONG WYONG WYONG BERKELEY VALE	WALLSEND SOUTH	Wallsend South Public School		
WILLOUGHBY ARTARMON Artarmon Public School CAMMERAY Cammeray Public School CASTLE COVE Castle Cove Public School CASTLE COVE Castle Cove Public School CASTLE COVE CASTLE COVE Castle Cove Public School CASTLE COVE CHATSWOOD OUR Lady of Dolours Primary School CHATSWOOD BAST Chatswood/Willoughby Uniting Church Hall CHATSWOOD NORTH CHATSWOOD NORTH CHATSWOOD NORTH CHATSWOOD NORTH CHATSWOOD WEST Chatswood Public School CHATSWOOD WEST Chatswood Public School CHATSWOOD WEST Chatswood Public School CREMORNE St Peters Anglican Church CHATSWOOD WEST Chatswood Public School CREMORNE St Peters Anglican Church CHATSWOOD WEST Chatswood Public School CREMORNE NAREMBURN N	WARATAH	Waratah Public School		_
WILLOUGHBY HAYES PARK Hayes Park Public School ARTARMON Artarmon Public School LAKE HEIGHTS Lake Heights Public School CAMMERAY Cammeray Public School MOUNT KEMBLA Mount Kembla Public School CASTLE COVE Castle Cove Public School MOUNT ST THOMAS Mount St Thomas Public School CASTLECRAG Castlecrag Community Centre PORT KEMBLA Illawarra Senior College CHATSWOOD Ur Lady of Dolours Primary School PORT KEMBLA PORT KEMBLA CHATSWOOD EAST Chatswood/Willoughby Uniting Church Hall SMITHS HILL Smiths Hill High School CHATSWOOD NORTH St Pauls Anglican Church Hall SYVDNEY (WOLLONGONG Sydney Town Hall CHATSWOOD WEST Chatswood Public School WARRAWONG Warrawong Public School CREMORNE St Peters Anglican Church WARRAWONG Warrawong Community Hall FERNDALE Holy Trinity Chapel Hall WINDANG Windang Senior Citizens Centre MIDDLE HARBOUR Middle Harbour Public School WOLLONGONG Wollongong Hospital - Level 8 NORTHBRIDGE Northbridge Public School WOLLONGONG W	WARATAH WEST	Waratah West Public School	GWINNEVILLE	
ARTARMON Artarmon Public School CAMMERAY Cammeray Public School MOUNT KEMBLA Mount Kembla Public School MOUNT ST THOMAS Mount St Thomas MOUNT ST THOMA	WILLOUCHRY		HAYES PARK	
CAMMERAY Cammeray Public School CASTLE COVE Castle Cove Public School CASTLE CASTLE CAST Castle Cove Public School CASTLE CAST CASTLE CAST CASTLE CAST CASTLE CAST CASTLE CAST		Artarmon Public School	LAKE HEIGHTS	-
CASTLE COVE CASTLECRAG Castlecrag Community Centre CHATSWOOD CHATS			MOUNT KEMBLA	_
CASTLECRAG CHATSWOOD CHATSWOOD CHATSWOOD EAST Chatswood/Willoughby Uniting Church Hall CHATSWOOD NORTH CHATSWOOD SOUTH CHATSWOOD SOUTH CHATSWOOD WEST WINDANG WOLLONGONG Pioneer Hall WOLLONGONG CENTRAL WOLLONGONG WEST WOLLONGONG		-	MOUNT ST THOMAS	Mount St Thomas Public School
CHATSWOOD CHATSWOOD EAST Chatswood/Willoughby Uniting ChartsWOOD EAST Chatswood/Willoughby Uniting ChartsWOOD NORTH CHATSWOOD NORTH CHATSWOOD SOUTH CHATSWOOD SOUTH CHATSWOOD SOUTH CHATSWOOD WEST WINDANG WARRAWONG CENTRAL WARRAWONG CENTRAL WINDANG WOLLONGONG			PORT KEMBLA	Illawarra Senior College
CHATSWOOD EAST Chatswood/Willoughby Uniting Church Hall CHATSWOOD NORTH CHATSWOOD NORTH CHATSWOOD NORTH CHATSWOOD SUTH CHATSWOOD WEST Chatswood Public School CREMORNE CHORDALE MIDDLE HARBOUR NAREMBURN NAREMBURN NAREMBURN NORTHBRIDGE NORTHBRIDGE NORTHBRIDGE NORTHBRIDGE NORTHBRIDGE NORTHBRIDGE STORTH SHILL Smiths HILL Smiths Applie School Warrawong Community Hall SWOLLONGONG Warrawong Community Hall HONDING Warrawong Community Hall SWOLLONGONG Warrawong Connel Warrawong Community Hall SWOLLONGONG Warrawong Community Hall SWOLLONGONG Warrawong Community Hall SWOLLONGONG Warrawong Community Hall SWOLLONGONG Warrawong Community Holl NORLONGONG Warrawong Community Holl NORLONGONG WOLLONGONG WOLLONGONG WOLLONGONG WOLLONGONG WOLLONGONG WOLLONGONG WOLLONGONG WOLLONGONG WO		-	PORT KEMBLA CENTRAL	Port Kembla Senior Citizens
Church Hall Charswood North Charswood South Uniting Church Charswood South Uniting Church Charswood South Uniting Church Charswood South Uniting Church Charswood West Chatswood Public School CREMORNE St Peters Anglican Church Hall CHATSWOOD WEST Chatswood Public School CREMORNE St Peters Anglican Church Holy Trinity Chapel Hall Windang Senior Citizens Centre Winder Hall Windang Senior Citizens Centre Wollongong Windang Senior Citizens Centre Wollongong Central Windang Senior Citizens Centre Wollongong Central Wollongong West Wollongong Wollongong West Wollongong Wollongong West Wollongong Wollongong Wollongong Wollongong Wollongong Wollongong Wollongong Wollongo				Centre
CHATSWOOD NORTH CHATSWOOD SOUTH CHATSWOOD SOUTH CHATSWOOD SOUTH CHATSWOOD WEST Chatswood Public School CREMORNE St Peters Anglican Church MIDDLE HARBOUR MIddle Harbour Public School NAREMBURN NORTHBRIDGE NORTHBRIDGE NORTHBRIDGE NORTHBRIDGE NORTHBRIDGE NORTHBRIDGE WWOLLONGONG WWOLLONGONG WOOLLONGONG WOOLLONGON	CHATSWOOD EAST	Chatswood/Willoughby Uniting	PRIMBEE	Primbee Public School
CHATSWOOD SOUTH CHATSWOOD WEST Chatswood Public School CREMORNE St Peters Anglican Church WARRAWONG WARRAWONG CENTRAL WINDANG WOLLONGONG Pioneer Hall WOLLONGONG			SMITHS HILL	Smiths Hill High School
CHATSWOOD WESTChatswood Public SchoolWARRAWONGWarrawong Public SchoolCREMORNESt Peters Anglican ChurchWARRAWONG CENTRALWarrawong Community HallFERNDALEHoly Trinity Chapel HallWINDANGWindang Senior Citizens CentreMIDDLE HARBOURMiddle Harbour Public SchoolWOLLONGONGPioneer HallNAREMBURNNaremburn SchoolWOLLONGONG CENTRALTAFE NSW Illawarra InstituteNAREMBURN EASTNaremburn After School Care & Community CentreWOLLONGONG Wollongong WestWollongong WestNEUTRAL BAYNeutral Bay Public SchoolHOSPITALAuditorium Block CNORTHBRIDGENorthside Baptist Pre-SchoolWOLLONGONG WESTSt Therese School HallNORTHBRIDGE EASTNorthbridge Public SchoolWYONGPARKLANDSNew Apostolic Church HallWYONGSYDNEY (WILLOUGHBY)St Barnabas Anglican Church HallBERKELEY VALEBerkeley Vale Public SchoolSYDNEY (WILLOUGHBY)Willoughby Public SchoolHallWILLOUGHBY NORTHWilloughby Park CentreBLUE HAVENBlue Haven Public SchoolWOLLONDILLYCHARMHAVENCharmhaven Community HallWOLLONDILLYCHITTAWAY POINTChittaway Bay Public SchoolAMBARVALEAmbarvale Public SchoolGOROKANGorokan Public SchoolAPPINAppin Community HallGOROKAN CENTRALGorokan Pre-SchoolBARGOBargo Community HallKANWALKanwal Public School		_	SYDNEY (WOLLONGONG)	Sydney Town Hall
CREMORNE St Peters Anglican Church WARRAWONG CENTRAL Warrawong Community Hall FERNDALE Holy Trinity Chapel Hall WINDANG Windang Senior Citizens Centre MIDDLE HARBOUR Middle Harbour Public School WOLLONGONG Pioneer Hall WOLLONGONG Pioneer Hall WOLLONGONG CENTRAL TAFE NSW Illawarra Institute Wollongong West Community Centre WOLLONGONG WOllongong West Wollongong West Auditorium Block C NORTHBRIDGE Northside Baptist Pre-School HOSPITAL Auditorium Block C NORTHBRIDGE Northside Baptist Pre-School WOLLONGONG WEST St Therese School Hall NORTHBRIDGE EAST Northbridge Public School WOLLONGONG WEST St Therese School Hall WYONG SENTELLE SOUTH St Barnabas Anglican Church Hall SPANEY (WILLOUGHBY) WILLOUGHBY WILLOUGHBY WILLOUGHBY WILLOUGHBY WILLOUGHBY WILLOUGHBY WILLOUGHBY WOLLONGONG WEST SERKELEY VALE NORTH HALLOUGHBY WOLLONGONG WEST SERKELEY VALE NORTH HALLOUGHBY WILLOUGHBY WILLOUGHBY WILLOUGHBY WILLOUGHBY WILLOUGHBY WILLOUGHBY WILLOUGHBY WILLOUGHBY WILLOUGHBY WOLLONGONG WEST SERKELEY VALE NORTH HALLOUGHBY WOLLONGONG WEST SERKELEY VALE NORTH HALLOUGHBY WOLLONGONG WEST SERKELEY VALE NORTH HALLOUGHBY WILLOUGHBY WILLOUGHB				
FERNDALE Holy Trinity Chapel Hall WINDANG Windang Senior Citizens Centre MIDDLE HARBOUR Middle Harbour Public School WOLLONGONG Pioneer Hall NAREMBURN Naremburn School WOLLONGONG CENTRAL TAFE NSW Illawarra Institute Wollongong West Community Centre WOLLONGONG Wollongong West NEUTRAL BAY Neutral Bay Public School HOSPITAL WOLLONGONG WEST St Therese School Hall NORTHBRIDGE Northside Baptist Pre-School WOLLONGONG WEST St Therese School Hall NORTHBRIDGE EAST Northbridge Public School PARKLANDS New Apostolic Church Hall ROSEVILLE SOUTH St Barnabas Anglican Church Hall SYDNEY (WILLOUGHBY) Willoughby Public School WILLOUGHBY Willoughby Public School WILLOUGHBY Willoughby Park Centre WYONG BERKELEY VALE NORTH Hall WILLOUGHBY Willoughby Park Centre WOLLONDILLY AMBARVALE Ambarvale Public School APPIN Appin Community Hall BARGO WINDANG WENT TAFE NSW Illawarra Institute WOLLONGONG WEST St Therese School HOSPITAL BERKELEY VALE NORTH MYONG BERKELEY VALE NORTH Myrtle Brush Park Community Hall CHITTAWAY BAY Chittaway Bay Public School APPIN Appin Community Hall GOROKAN CENTRAL GOROKAN Pre-School BARGO				~
MIDDLE HARBOUR Middle Harbour Public School NAREMBURN Naremburn School NAREMBURN Naremburn School NAREMBURN EAST Naremburn After School Care & Community Centre NEUTRAL BAY Neutral Bay Public School NORTHBRIDGE NORTHBRIDGE AST PARKLANDS ROSEVILLE SOUTH SYDNEY (WILLOUGHBY) WILLOUGHBY WOLLONGONG WEST St Therese School Hall WYONG BERKELEY VALE BULE HAVEN Hall WILLOUGHBY WILLOUGHBY WILLOUGHBY WILLOUGHBY WILLOUGHBY WILLOUGHBY WILLOUGHBY WILLOUGHBY WOLLONDILLY AMBARVALE Ambarvale Public School CHARMHAVEN CHITTAWAY BAY Chittaway Bay Public School AMBARVALE AMBARVALE AMBARVALE AMBARVALE AMBARVALE Appin Community Hall GOROKAN CENTRAL KANWAL Kanwal Public School		_	WARRAWONG CENTRAL	
NAREMBURN NAREMBURN EAST Naremburn After School Care & Community Centre NEUTRAL BAY Neutral Bay Public School NORTHBRIDGE NORTHBRIDGE NORTHBRIDGE AST Northbridge Public School PARKLANDS ROSEVILLE SOUTH St Barnabas Anglican Church Hall WILLOUGHBY WILLOUGHBY WILLOUGHBY WILLOUGHBY WILLOUGHBY WILLOUGHBY WILLOUGHBY WILLOUGHBY WOLLONGONG WOLLONGONG WEST St Therese School Hall WYONG BERKELEY VALE BULE HAVEN CHITTAWAY BAY Chittaway Bay Public School CHARMHAVEN CHITTAWAY BAY Chittaway Bay Public School AMBARVALE Ambarvale Public School APPIN Appin Community Hall BARGO WOLLONGONG CENTRAL WOLLONGONG WOLLONGONG WOLLONGONG WOLLONGONG WEST St Therese School Hall WOLLONGONG WEST CHARMHAVEN CHITTAWAY BAY Chittaway Burke Community CHARMHAVEN CHITTAWAY BAY Chittaway Bay Public School APPIN Appin Community Hall GOROKAN GOROKAN GOROKAN Pre-School KANWAL KANWAL KANWAL				
NAREMBURN EAST Community Centre NEUTRAL BAY Neutral Bay Public School NORTHBRIDGE NORTHBRIDGE NORTHBRIDGE AST Northbridge Public School ROSEVILLE SOUTH SYDNEY (WILLOUGHBY) WILLOUGHBY WILLOUGHBY WILLOUGHBY NORTH Willoughby Park Centre WOLLONGONG BERKELEY VALE BERKELEY VALE BERKELEY VALE BLUE HAVEN CHARMHAVEN CHARMHAVEN CHITTAWAY BAY CHITTAWAY BAY CHITTAWAY POINT CHORAN PRE-School APPIN Appin Community Hall BARGO Bargo Community Hall KANWAL WOLLONGONG WEST Wollongong West Wollongong Hospital - Level 8 Wollongong Hospital - Level 8 Wollongong West Wollongong West Wollongong West Wollongong West Wollongong West Wollongong West Wollongong Hospital - Level 8 Auditorium Block C WOLLONGONG BERST St Therese School Hall WYONG BERKELEY VALE BERKELEY VALE BERKELEY VALE NORTH Myrtle Brush Park Community Hall BLUE HAVEN CHARMHAVEN Charmhaven Community Hall CHITTAWAY BAY Chittaway Bay Public School GOROKAN Gorokan Public School APPIN BARGO Bargo Community Hall KANWAL Kanwal Public School				
NEUTRAL BAY Neutral Bay Public School NORTHBRIDGE NORT			WOLLONGONG CENTRAL	
NEUTRAL BAY Neutral Bay Public School NORTHBRIDGE Northside Baptist Pre-School NORTHBRIDGE EAST Northbridge Public School PARKLANDS ROSEVILLE SOUTH St Barnabas Anglican Church Hall SYDNEY (WILLOUGHBY) Willoughby Public School WILLOUGHBY Willoughby Park Centre BLUE HAVEN CHARMHAVEN CHARMHAVEN CHITTAWAY BAY Chittaway Bay Public School AMBARVALE Ambarvale Public School Appin Community Hall BARGO Auditorium Block C WOLLONGONG WEST St Therese School Hall WUCLONGONG WEST St Therese School Hall WYONG BERKELEY VALE BERKELEY VALE BERKELEY VALE NORTH Myrtle Brush Park Community Hall CHARMHAVEN Charmhaven Community Hall CHITTAWAY BAY Chittaway Bay Public School GOROKAN Gorokan Public School APPIN BARGO Bargo Community Hall KANWAL Kanwal Public School	NAKEWIBUKN EAST		WOLLONGONG	
NORTHBRIDGENorthside Baptist Pre-SchoolWOLLONGONG WESTSt Therese School HallNORTHBRIDGE EASTNorthbridge Public SchoolWYONGPARKLANDSNew Apostolic Church HallWYONGROSEVILLE SOUTHSt Barnabas Anglican Church HallBERKELEY VALEBerkeley Vale Public SchoolSYDNEY (WILLOUGHBY)Sydney Town HallBERKELEY VALE NORTHMyrtle Brush Park CommunityWILLOUGHBYWilloughby Public SchoolHallWILLOUGHBY NORTHWilloughby Park CentreBLUE HAVENBlue Haven Public SchoolCHARMHAVENCharmhaven Community HallWOLLONDILLYCHITTAWAY BAYChittaway Bay Public SchoolAMBARVALEAmbarvale Public SchoolCHITTAWAY POINTChittaway Point Progress HallAMBARVALE WESTThomas Acres Public SchoolGOROKANGorokan Public SchoolAPPINAppin Community HallGOROKAN CENTRALGorokan Pre-SchoolBARGOBargo Community HallKANWALKanwal Public School	NEUTRAL BAY	-		
NORTHBRIDGE EAST Northbridge Public School PARKLANDS New Apostolic Church Hall ROSEVILLE SOUTH St Barnabas Anglican Church Hall SYDNEY (WILLOUGHBY) WILLOUGHBY WILLOUGHBY WILLOUGHBY Willoughby Public School WILLOUGHBY NORTH WILLOUGHBY WOLLONDILLY AMBARVALE Ambarvale Public School CHARMHAVEN CHITTAWAY BAY Chittaway Bay Public School APPIN Appin Community Hall GOROKAN Gorokan Public School BARGO WYONG WYONG WYONG WYONG BERKELEY VALE BERKELEY VALE NORTH BERKELEY VALE NORTH Myrtle Brush Park Community Hall CHARMHAVEN CHARMHAVEN CHITTAWAY BAY Chittaway Bay Public School GOROKAN GOROKAN GOROKAN Public School APPIN BARGO Bargo Community Hall KANWAL Kanwal Public School		-		
PARKLANDSNew Apostolic Church HallWYONGROSEVILLE SOUTHSt Barnabas Anglican Church HallBERKELEY VALEBerkeley Vale Public SchoolSYDNEY (WILLOUGHBY)Sydney Town HallBERKELEY VALE NORTHMyrtle Brush Park CommunityWILLOUGHBY NORTHWilloughby Park CentreBLUE HAVENBlue Haven Public SchoolWOLLONDILLYCHARMHAVENCharmhaven Community HallWOLLONDILLYCHITTAWAY BAYChittaway Bay Public SchoolAMBARVALEAmbarvale Public SchoolCHITTAWAY POINTChittaway Point Progress HallAMBARVALE WESTThomas Acres Public SchoolGOROKANGorokan Public SchoolAPPINAppin Community HallGOROKAN CENTRALGorokan Pre-SchoolBARGOBargo Community HallKANWALKanwal Public School		-	"OFFOLIOOMO MENI	5. Therese School Hall
ROSEVILLE SOUTH SYDNEY (WILLOUGHBY) Sydney Town Hall WILLOUGHBY Willoughby Public School WILLOUGHBY NORTH WILLOUGHBY NORTH WOLLONDILLY AMBARVALE AMBARVALE AMBARVALE AMBARVALE AMBARVALE BARGO BERKELEY VALE NORTH BERKELEY VALE NORTH BERKELEY VALE NORTH BLUE HAVEN CHARMHAVEN CHARMHAVEN CHITTAWAY BAY Chittaway Bay Public School CHITTAWAY POINT Chittaway Point Progress Hall GOROKAN GOROKAN GOrokan Public School APPIN BARGO Bargo Community Hall KANWAL BERKELEY VALE BARL BYTHE Brush Park Community Hall BERKELEY VALE BERKELEY VALE BYTHE BRUSH PARK COMMUNITY BYTHE BRUSH PARK COMMU		_	WYONG	
SYDNEY (WILLOUGHBY) Sydney Town Hall WILLOUGHBY Willoughby Public School WILLOUGHBY NORTH Willoughby Park Centre BLUE HAVEN CHARMHAVEN Charmhaven Community Hall WOLLONDILLY Ambarvale Public School CHITTAWAY BAY Chittaway Bay Public School CHITTAWAY POINT Chittaway Point Progress Hall AMBARVALE WEST Thomas Acres Public School APPIN BARGO Bargo Community Hall KANWAL BERKELEY VALE NORTH Myrtle Brush Park Community Hall BLUE HAVEN Charmhaven Community Hall CHITTAWAY BAY Chittaway Point Progress Hall GOROKAN Gorokan Public School KANWAL Kanwal Public School		-		Berkeley Vale Public School
WILLOUGHBY Willoughby Public School WILLOUGHBY NORTH Willoughby Park Centre BLUE HAVEN CHARMHAVEN Charmhaven Community Hall CHITTAWAY BAY Chittaway Bay Public School AMBARVALE Ambarvale Public School CHITTAWAY POINT Chittaway Point Progress Hall GOROKAN Gorokan Public School APPIN Appin Community Hall GOROKAN CENTRAL BARGO Bargo Community Hall KANWAL Kanwal Public School				
WILLOUGHBY NORTH Willoughby Park Centre BLUE HAVEN CHARMHAVEN Charmhaven Community Hall CHITTAWAY BAY Chittaway Bay Public School AMBARVALE Ambarvale Public School CHITTAWAY POINT Chittaway Point Progress Hall GOROKAN Gorokan Public School APPIN Appin Community Hall GOROKAN CENTRAL BARGO Bargo Community Hall KANWAL BLUE HAVEN Blue Haven Public School CHITTAWAY POINT Chittaway Point Progress Hall GOROKAN Gorokan Public School				
WOLLONDILLYCHITTAWAY BAYChittaway Bay Public SchoolAMBARVALEAmbarvale Public SchoolCHITTAWAY POINTChittaway Point Progress HallAMBARVALE WESTThomas Acres Public SchoolGOROKANGorokan Public SchoolAPPINAppin Community HallGOROKAN CENTRALGorokan Pre-SchoolBARGOBargo Community HallKANWALKanwal Public School	WILLOUGHBY NORTH		BLUE HAVEN	Blue Haven Public School
AMBARVALE Ambarvale Public School CHITTAWAY POINT Chittaway Point Progress Hall AMBARVALE WEST Thomas Acres Public School GOROKAN Gorokan Public School APPIN Appin Community Hall GOROKAN CENTRAL Gorokan Pre-School BARGO Bargo Community Hall KANWAL Kanwal Public School			CHARMHAVEN	
AMBARVALE WEST Thomas Acres Public School GOROKAN Gorokan Public School APPIN Appin Community Hall GOROKAN CENTRAL Gorokan Pre-School BARGO Bargo Community Hall KANWAL Kanwal Public School	WOLLONDILLY		CHITTAWAY BAY	
APPIN Appin Community Hall GOROKAN CENTRAL Gorokan Pre-School BARGO Bargo Community Hall KANWAL Kanwal Public School				
BARGO Bargo Community Hall KANWAL Kanwal Public School				
č ,				
BRADBURY Bradbury Public School LAKE HAVEN Gorokan High School				
	BRADBURY	Bradbury Public School	LAKE HAVEN	Gorokan High School

Unit 6

Shop 226, Castle

Centre

CESSNOCK Cnr Vincent &

Mall Shopping

Cessnock Streets

CHARLESTOWN

SPRINGWOOD

COOTAMUNDRA

SMEATON GRANGE

KATOOMBA

YASS

COWRA

LANSVALE

LEUMEAH

7 Salisbury Road

4-16 Terminus Street

CANTERBURY

CASTLE HILL

CASTLE HILL

CESSNOCK

MARDI	Woodbury Park Community Centre	BLUE MOUNTAINS 148 Macquarie Road	146 Katoomba Street
NORAH HEAD	Norah Head Community Hall	Katoomba Uniting Church	
SAN REMO	Northlakes Public School	Cnurcn	
SYDNEY (WYONG)	Sydney Town Hall	BURRINJUCK	
TACOMA	Tacoma Public School	197-205 Comur Street	
TOUKLEY	Toukley Senior Citizens Centre	Uniting Church Hall	Cnr Kendal & Darling
TOUKLEY EAST	Toukley Public School		Streets
TUGGERAWONG	Tuggerawong Progress Hall	Dickson Hall (Uniting Church)	Cnr Cooper & Adams Streets
WADALBA	Wadalba Community School	,	Succis
WARNERVALE	Warnervale Public School	CABRAMATTA	
WATANOBBI	Wyong Public School	146 Hume Highway	
WOONGARRAH	Woongarrah Public School	CAMDEN	
WYONG	Wyong Grove Public School	Unit 3	4 Orielton Road
WYONG EAST	Wyong Anglican Church	CAMPBELLTOWN	
WYONGAH	Wyongah Progress Hall	3/185 Airds Road	
	COLIN BARRY,	CANTERBURY	
	Electoral Commissioner	300-306 Canterbury Road	
		CASTLE HILL	

PARLIAMENTARY ELECTORATES AND ELECTIONS ACT 1912

Appointment of Pre Poll Voting Centres

PURSUANT to Section 114P of the Parliamentary Electorates and Elections Act 1912, the following pre poll voting centres were appointed for the NSW State General Election held on Saturday 24 March 2007.

h 2007.	erai Election neid on	2/387 Hillsborough Road		WARNERS BAY
	LAVINGTON	CLARENCE 149-151 Prince		GRAFTON
	AUBURN	Street Civic Hall	161 Canterbury Street	CASINO
32 Southern Cross Drive 69 Jonson Street	BALLINA BYRON BAY	COFFS HARBOUR Norm Jordan Pavilion, Coffs	123 Pacific Highway	MACLEAN COFFS HARBOUR
	LEICHHARDT	Showground		
	BANKSTOWN	COOGEE 74 Bronte Road		BONDI JUNCTION
100 Moitland Stuart		CRONULLA Level 1	191 Taren Point Road	CARINGBAH
Cnr Newell & Gwydir	MOREE	DAVIDSON Unit 8	20 Narabang Way	BELROSE
Miller Street	GILGANDRA	DRUMMOYNE 144 Great North Road		FIVE DOCK
Oxley Street 36 Linsley Street	COBAR	DUBBO		DUBBO
	BATHURST LITHGOW	Forbes Town Hall Parkes Shire Council, Coventry Room	Harold Street Bogan Street	FORBES PARKES
Oberon Street	OBERON	EAST HILLS Ground Floor	138 Tower Street	PANANIA
	BAULKHAM HILLS	EPPING Beecroft Community	111 Beecroft Road	BEECROFT
102 Main Street	BATEMANS BAY BEGA	FAIRFIELD Ground Floor	1-3 Hamilton Road	FAIRFIELD
103 Main Street	MERIMBULA	GOSFORD Dwyer Pavilion, Gosford	Showground Road	GOSFORD
Bluewater Drive	NAROOMA	Showground Clock Tower	1st Floor, Shop 8,	WOYWOY
Westpoint Blacktown Shopping Centre	BLACKTOWN	410 Auburn Street Mittagong Public School	21 Pioneer Street	GOULBURN MITTAGONG
	100 Maitland Street Cnr Newell & Gwydir Highways Miller Street Oxley Street 36 Linsley Street Oberon Street 103 Main Street Bluewater Drive Westpoint Blacktown	h 2007. LAVINGTON AUBURN 32 Southern Cross Drive 69 Jonson Street BALLINA BYRON BAY LEICHHARDT BANKSTOWN 100 Maitland Street Cnr Newell & Gwydir Highways Miller Street GILGANDRA Oxley Street 36 Linsley Street Oberon Street BATHURST LITHGOW OBERON BAULKHAM HILLS BATEMANS BAY BEGA MERIMBULA Bluewater Drive NAROOMA Westpoint Blacktown BLACKTOWN	h 2007. LAVINGTON AUBURN CLARENCE 149-151 Prince Street Civic Hall CooGEE 74 Bronte Road CRONULLA Level 1 DAVIDSON Unit 8 DRUMMOYNE 144 Great North Road DRUMMOYNE 145 Ground Floor EPPING Beecroft Community Centre EPPING Beecroft Community Centre Coordinate Coordi	h 2007. LAVINGTON LAVINGTON AUBURN CLARENCE 149-151 Prince Street Civic Hall Civer Lavier Cooffs Harbour Showground Cooffs Abround Harbour Showground Road COOGEE 74 Bronte Road CRONULLA Level 1 Dil Taren Point Road CRONULLA Level 1 Dil Taren Point Road CRONULA Level 1 Di

GRANVILLE 44 South Street		GRANVILLE	MONARO 1st Floor	34 Lowe Street	QUEANBEYAN
HAWKESBURY Unit 23	24 Calvert Boulevard	MULGRAVE	Memorial Library	Cnr Vale & Commissioner Streets	COOMA
HEATHCOTE Suite B1, Highpoint	674 Princes Highway	SUTHERLAND	MOUNT DRUITT 6-10 Mount Street		MOUNT DRUITT
HEFFRON 683 Gardeners Road		MASCOT	MULGOA 369 Great Western High	nway	STMARYS
International Terminal Domestic T2 Domestic T3 Factory 3	43 Leighton Place	HORNSBY	MURRAY-DARLING 24 Bromide Street Shop Front St John's Anglican	206 Cressy Street Darling Street	BROKEN HILL DENILIQUIN WENTWORTH
HORNSBY Suite 1	12-14 George Street	HORNSBY	Church MURRUMBIDGEE		
KEIRA 397 Princes Highway		WOONONA	Griffith Memorial Hall	167-185 Banna Avenue	GRIFFITH
KIAMA Unit 4 Family History Centre	23 Durgadin Drive 7 Railway Parade	ALBION PARK RAIL KIAMA	67-73 Brobenah Road West Wyalong Court House Junee Shire Council	35 Court Street Cnr Belmore & Stewart	LEETON WEST WYALONG JUNEE
KOGARAH				Streets	
2 Belgrave Street KU-RING-GAI		KOGARAH	MYALL LAKES 178 Victoria Street Tuncurry Memorial	7 Point Road	TAREE TUNCURRY
Ground Floor LAKE MACQUARIE	15 Bridge Street	PYMBLE	Hall NEWCASTLE		
Shop 1, Squash Courts	17 Laycock Street	CAREY BAY	Suite 2, 1st Floor	134 King Street	NEWCASTLE
Seminar Centre One	Cnr Freemans Drive & Central Road	COORANBONG	"Level 3, Suite 1"	1 James Place	NORTH SYDNEY
LAKEMBA 713 Canterbury Road		BELMORE	NORTHERN TABLE 176 Beardy Street Inverell Town Hall	LANDS Evans Street	ARMIDALE INVERELL
LANE COVE 383 Victoria Road		GLADESVILLE	Annex Glen Innes Community	268 Grey Street	GLEN INNES
LISMORE 126A Woodlark Street		LISMORE	Information Centre Sir Henry Parkes	203-205 Rouse Street	TENTERFIELD
Kyogle Memorial Institute	Stratheden Street	KYOGLE	Memorial School of Arts		
Murwillumbah Civic Centre, Canvas & Kettle Conference Room	Tumbulgum Road	MURWILLUMBAH	OATLEY 70 Roberts Avenue Shop 21A, Hurstville Centre	225H Forest Road	MORTDALE HURSTVILLE
LONDONDERRY	157-161 George Street	LIVERPOOL	ORANGE 211 Peisley Street The Stables Gallery	84 Market Street	ORANGE MUDGEE
LONDONDERRY Shops 6&7	139 Windsor Street	RICHMOND	Room Wellington Council	Cnr Nanima Crescent	WELLINGTON
MACQUARIE FIELD Crossroads Hommaker Centre, Unit SP 1009A	Cnr Beech Road & Camden Valley Way	CASULA	OXLEY 1 Verge Street	& Warne Street	KEMPSEY
MAITLAND Shop 1, Maitland Town Centre	31-45 Church Street	MAITLAND	Nambucca Senior Citizens Centre PARRAMATTA	11 Kent Street	NAMBUCCA HEADS
MANLY		PROCEEDING	Level 5 PENRITH	31-39 Macquarie Street	PARRAMATTA
724 Pittwater Road MAROUBRA		BROOKVALE	606 High Street		PENRITH
1371 Botany Road Bowen Library	669-673 Anzac Parade	BOTANY MAROUBRA	PITTWATER Shop 1	1785 Pittwater Road	MONA VALE
MARRICKVILLE 132 Marrickville		MARRICKVILLE	PORT MACQUARIE 143A Horton Street PORT STEPHENS		PORT MACQUARIE
Road MENAI	000 010 01177	MENA	29 Sturgeon Street TERRACE		RAYMOND
Unit 7 Wattle Grove Youth	800-812 Old Illawarra Road Australis Avenue	MENAI WATTLE GROVE	RIVERSTONE 3-5 Garfield Road		RIVERSTONE
Centre MIRANDA			ROCKDALE 564 Princes Highway		ROCKDALE
Miranda Businessmans Club	601 Kingsway (Enter from Central Road)	MIRANDA	RYDE Unit 4 Suite 3B	119-127 Wicks Road 10 Pope Street	NORTH RYDE RYDE

SHELLHARBOUR 56-60 Wattle Road		SHELLHARBOUR	PARLIAMENTARY ELECTORATES AND ELECTIONS ACT 1912
SMITHFIELD Unit 4, The Gateway	Cnr Justin & Victoria	SMITHFIELD	Appointment of Declared Institutions
Plaza SOUTH COAST 34 Quinns Lane Ulladulla Civic Centre	Streets Princes Highway	SOUTH NOWRA ULLADULLA	PURSUANT to Section 114ZN of the Parliamentary Electorates and Elections Act 1912, the following Declared Institutions were appointed for the NSW State General Election held on Saturday 24 March 2007.
STRATHFIELD Ground Floor	105-111 Liverpool Road	BURWOOD	ALBURY Albury Base Hospital
SWANSEA 136 Pacific Highway		SWANSEA	Albury Mercy Hospital Albury - Wodonga Private Hospital Borella House
SYDNEY Level 9, Bligh House Marconi Room, Town Hall	4-6 Bligh Street Druitt Street	SYDNEY SYDNEY	Holbrook Health Service Karinya Apartments "Lutheran Aged Care - "Dellacourt"
Level 5 (Suite 5.09) TAMWORTH	201 Kent Street	SYDNEY	"Lutheran Nursing Home - "Yallaroo" Marianella Nursing Home
Unit 11, Homespace	Cnr Greg Norman Drive & New England Highway	HILLVUE	AUBURN Auburn District Hospital
Gunnedah Shire Council Training Room	63 Elgin Street	GUNNEDAH	Canberra Nursing Home Ferguson Lodge - Old Lidcombe Hospital Glen Lynn Aged Care Facility
TERRIGAL Shops 4&5 Green Point Shopping Centre	Cnr Bayside & Avoca Drives	GREEN POINT	St Josephs Hospital St Josephs Village Ltd Studdy MS Centre Residential Unit
THE ENTRANCE Shops 2&3	96 The Entrance Road	THE ENTRANCE	BALLINA Baptist Community Services - Maranora Village
TOONGABBIE 115-121 Best Road		SEVEN HILLS	Byron District Hospital Coolamon Villa Aged Care Facility Crowley Care Centre
TWEED Units 2-6 St Cuthberts Anglican Church Hall	64 Machinery Drive Cnr Florence & Powell Streets	TWEED HEADS STH TWEED HEADS	Ex-Services Home Ballina Ferros Retirement Village Mullumbimby & District District War Memorial Hospital Pinehaven Community Aged Care
UPPER HUNTER 75-87 Bridge Street St Paul's Anglican Church Hall 82 John Street	Hume Street	MUSWELLBROOK GLOUCESTER SINGLETON	BALMAIN Aldersgate House Nursing Home Annesley House Crest Nursing Home
VAUCLUSE 755 New South Head Road		ROSE BAY	Minamurra Hostel R J Williams Lodge St Joan of Arc Villa Woodfield Lodge & Nursing Home
WAGGA WAGGA 86 Murray Street 24 Russell Street		WAGGA WAGGA TUMUT	BANKSTOWN Amity at Greenacre
WAKEHURST Unit E, Ground Floor McLeod House	5 Skyline Place 189 Allambie Road	FRENCHS FOREST ALLAMBIE HEIGHTS	Bankstown City Aged Care - Ern Vine Village Bankstown City Aged Care - Gillawarna Village Uniting Centre Hostel Yagoona Nursing Home
WALLSEND Units 3 & 4	9 Rogilla Close	MARYLAND	BARWON
WILLOUGHBY 2nd Floor, South Tower	1 Railway Street	CHATSWOOD	Bourke Health Service Brewarrina Health Service Cobar District Hospital
WOLLONDILLY 65 Bridge Street		PICTON	Collarenebri District Hospital Cooee Lodge Aged Care Facility Cooinda Hostel
WOLLONGONG 63 Burelli Street		WOLLONGONG	Cooinda Nursing Home Coolah Hostel
WYONG 4 Anzac Avenue		WYONG	Coolah Hospital Multi Purpose Centre Coonabarabran Hospital Dunedoo War Memorial Hospital
		COLIN BARRY, al Commissioner	Fairview Aged Care Facility Gilgandra Multi Purpose Service Jack Towney Hostel Aboriginal Corporation

Jessie Hunt Nursing Home Kookaburra Court Aged Hostel

Koonambil Hostel Lilliane Brady Village Mick Glennie Hostel

Moree District Health Service Namoi Valley Aged Care Complex Trangie Multi-Purpose Service

Walgett Health Service

Warren Multi-Purpose Health Service

Weeronga Aged Hostel

BATHURST

Bathurst Nursing Home Bathurst Rehabilitation Centre Blayney Health Service

Cheriton Cooinda Home

Ilumba Gardens Hostel

Lee Hostel Lithgow Hospital Macquarie Care Centre St Anne's Home

St Catherine's Aged Care Facility Portland Tabulam Health Centre Uralba Retirement Village

BAULKHAM HILLS

Constitution Hill Residential Aged Care Facility Constitution Hill Retirement Village

BEGA

Banksia Village

Bateman's Bay Hospital Bega District Hospital Crown Gardens Hostel

Edgewood Park Residential Aged Care Facility Illawarra Retirement Trust - Dalmeny Village

Imlay District Nursing Home

Marathana Lodge Mariner Park Lodge Moruya District Hospital Pambula District Hospital

BLACKTOWN

Holy Family Aged Care Services Mullauna Village Hostel

St Dominic's Hostel

St Hedwig Hostel & Nursing Home

BLUE MOUNTAINS

St Hedwig Hostel & Nursing Home

Blue Mountains District ANZAC Memorial Hospital

Springwood Hospital

BURRINJUCK

Banfield House Hostel Boorowa Hospital

Burrowa House Retirement Hostel

Cootamundra Hospital Cootamundra Nursing Home Cowra District Hospital Cowra Retirement Village Crookwell District Hospital

Grenfell Multi-Purpose Health Service

Gundagai District Hospital Gwen Warmington Lodge Harley Nursing Home Horton House

Linton RSL War Veterans Home

Mercy Care Centre Young Mount St Josephs Home

Murrumburrah-Harden District Hospital & Nursing Home

Southern Cross Care

Southern Cross Cootamundra Retirement Village

Weeroona Nursing Centre

Young District Hospital & Health Services

CAMDEN

Camden Nursing Home

CANTERBURY

Abrina Nursing Home Amity Aged Care Bethel Nursing Home

Cardinal Freeman Nursing Home Chow Cho-Poon Nursing Home

Sydney Private Hospital

CASTLE HILL

Flinders Village Warrina Village

CESSNOCK

Calvary Retirement Community Cessnock

Cessnock District Hospital Cessnock House Nursing Home

Cessnock Masonic Retirement Village - Westhaven Hostel

Jacaranda Grove Hostel Kurri Kurri Masonic Village Mountain View Lodge Hostel

CHARLESTOWN

Garden Suburb Aged Care Facility Lake Macquarie Private Hospital

Redhead Gardens (Whiddon Masonic Homes)

CLARENCE

Caroona Yamba Hostel Cedars Nursing Home Clarence Nursing Home

Clarence Village Association - Doughterty Villa

Grafton Aged Care Home

Lower Clarence Aged Care Village

Mareeba Nursing Home

Mid Richmond Residents Village

Ozanam Villa Grafton St Catherines Villa St Michael's Nursing Home **UPA Richmond Lodge**

Village Life Community Centre

COFFS HARBOUR

Baringa Private Hospital Coffs Harbour Nursing Centre Coffs Haven Aged Care Facility Legacy Nursing Home

Mater Christi Aged Care Facilty Ozanam Villa Coffs Harbour St Joseph's Aged Care

Woolgoolga Aged Care Centre

COOGEE

Amity At Queens Park **Bridgine House**

Eastern Suburbs Private Hospital Edina Nursing Home & Hostel

Milford Nursing Home Montifore House

Mount St Joseph's Nursing Home & Hostel - Little Sisters of the Poor

War Memorial Hospital

CRONULLA

Big Sister Movement for Aged Persons

Goodhew Gardens Hostel

Juilana Village

Kareena Private Hospital Miranda Nursing Home

Stella Maris Nursing Home & Hostel

DAVIDSON

Archbold House Belrose Country Club Fernbank Retirement Village Glenaeon Retirement Village

Killara Gardens Lady Gowrie Village Lindfield Gardens Lourdes Nursing Home Wesley Gardens Aged Care Whitehall Aged Care Facility

DRUMMOYNE

Concord Community Hostel St Marys Villa Nursing Home

DUBBO

Bracken House

Canowindra Soldiers Memorial Hospital

Dubbo Base Hospital Dubbo Nursing Home Dubbo Private Hospital Forbes District Hospital Jemalong Retirement Village

Mater Aged Care

Moyne Aged Care Facility Narromine District Hospital Orana Gardens Lodge Ozanam Villa - Dubbo

Rosedurnate Aged Care Facility

Southern Cross Village Timbrebongie House

Yeoval Multi-Purpose Health Centre

EAST HILLS

Bankstown - Lidcombe Hospital Beechwood Residential Aged Care Facility Casa Mia Aged Care Centre Ozanam Villa - Revesby

Southhaven Nursing Home & Hostel

Alan Walker Retirement Village Ashleigh Lodge Nursing Home Beecroft Nursing Home Bethshean Nursing Home

Elouera Gardens Retirement Village Lutanda Manor Retirement Village Woodlands Retirement Village

Yurana House

FAIRFIELD

Abel Tasman Village Holroyd Private Hospital The Salvation Army Weeroona Village

Rosary Village Hostel

GOSFORD

Aubrey Downer Memorial Orange Homes Boronia Court Age Care Facility Brisbane Waters Private Hospital Gosford RSL Leisure Living Limited

North Gosford Private Hospital Orana Centre for Aged Care

Peninsula Village

Veronica Nursing Home, Brentwood Village Woy Woy Community Aged Care Limited Woy Woy Hospital

GOULBURN

The Abbey Nursing Home

Bourke Street Health Service- Former St John of God Hospital

Bowral Hospital

Gill Waminda Aged Care Facility

Goulburn Base Hospital

Harbisoncare Harbisoncare Hostel Pencomas Lodge

The Phillip Chalker Sunset Lodge Southern Highlands Private Hospital

GRANVILLE

Brentwood Nursing Home Garden View Nursing Home Guildford Aged Care Facility

HAWKESBURY

Amity Grand at Dural Lady of Grace Nursing Home

HEATHCOTE

Bulli Hospital Coledale Hospital

John Paul Village & Nursing Home Lawrence Hargrave Private Hospital

McCauley Lodge

HEFFRON

Karlaminda Hostel

Missionholme Nursing Home

HORNSBY

Christophorus House Retirement Village Ku-ring-gai Gardens Nursing Home Masonic Towers Age Care Facility Mount Wilga Private Hospital

KEIRA

Anglicare Chesalon (Woonona) Nursing Home

Figtree Private Hospital

Illawarra Diggers Aged And Community Care Residence

Towradgi Park Age Care Facility Wollongong Nursing Home Woonona Retirement Village

KIAMA

Berry Masonic Village Clelland Lodge David Berry Hospital

Illaroo Co-operative Aboriginal Corporation John & Helen Robinson Nursing Home, Mayflower

Village

KOGARAH

Amity at Bexley

Bayside Park Retirement Village

Bethlehem House

Blakehurst Aged Care Centre Homewood Care Services

Huntingdon Gardens Aged Care Facility

The Laurels Aged Care Mary Andrews Village

St George Hospital St George Private Hospital

KU-RING-GAI

Amity Aged care

Belvedere Community Aged Care Centre

Bowden Brae Aged Care

Bramblewood

The Cotswolds Retirement Village Elizabeth Lodge Seniors Hostel Esther Somerville Nursing Home Horton House (Twilight House) Lady Davidson Private Hospital

McQuion Park Nursing Home & Hostel

Neringah Hospital

Netherby Aged Care Facility Northaven Retirement Village Southern Cross Residential Care Sydney Adventist Hospital

UPA - Sydney North (Redleaf Apartments) UPA - Sydney North(Agst Aged Care Service)

Wahroonga Nursing Home Wynwood House Nursing Home

LAKE MACQUARIE

Bethshan Aged Care Facility

C A Brown Village Carey Bay Hostel Carey Bay Nursing Home

Charles Harrison Memorial Nursing Home

Figtree Aged Care Facility

Kressville Lodge

Macquarie Shores Hostel

The Salvation Army Hunter Region Recovery Services

Centre

Toronto Nursing Home Toronto Private Hospital Warners Bay Private Hospital

LAKEMBA

Amity at Narwee

Lakemba Masonic Caring Centre Leigh Place Retirement Housing

Lourantos Village Peakhurst Lodge

LANE COVE

Calvary Retirement Community Ryde Caroline Chisholm Retirement Village Glades Bay Gardens Aged Care Facility

Greenwich Hospital

Hunters Hill Congregational Church Retirement Village

Hunters Hill Lodge

Hunters Hill Private Hospital

Kamilaroi

Longueville Private Hospital Royal Rehabilitation Centre Sydney St Columba's Retirement Centre Woolwich Retirement Village

LISMORE

Caroona Jarman Hostel

Caroona Marima Nursing Home

Greenhills Lodge U.P.A.

Heritage Lodge **Kyogle Court Hostel**

Kyogle Memorial Health Service Murwillumbah District Hospital Murwillumbah Nursing Home

Ozanam Villa Lismore Urbenville Health Service

MACQUARIE FIELDS

Frank Whiddon Masonic Nursing Homes Glenfield Scalabrini Village Hostel & Nursing Home

MAITLAND

Benhome Home for the Aged

Green Hills Lodge

Largs Lodge

Maitland Nursing Home Mount Carmel Village

MANLY

Drummond House Manly Nursing Home

Manly Vale Aged Care Facility Manly Waters Private Hospital South Pacific Private Hospital Wesley Heights Manly

MAROUBRA

Kildare Apartments Ozanam Villa - Matraville Sir Joseph Banks Nursing Home Southern Cross Care

MARRICKVILLE

Lewisham Hostel Lewisham Nursing Home Locke Haven Hostel Maybanke Hostel Thomas Roseby Lodge

MENAI

Hammond Village Lark Ellen Nursing Home

Scalabrini Village Chipping Norton Sir Thomas Mitchell Aged Care Facility

Warena Gardens Hostel (Warena Centre For Aged Care)

MIRANDA

Pacific Heights Nursing Home Thomas Holt Villages

MONARO

Bombala District Hospital

Braidwood Multipurpose Health Service

Currawarna Hostel for the Aged

George Forbes House

Kawaree Village

Sir William Hudson Memorial Centre

Queanbeyan Nursing Home

Yallambee Lodge

MOUNT DRUITT

Our Lady of Consolation Home

MURRAY-DARLING

Berrigan Aged Care Hostel Berrigan War Memorial Hospital Berriquin Nursing Home

Broken Hill War Veterans Hostel Hillston District Hospital

Murray Haven Home Inc Orana Southern Cross Homes St Annes Nursing Home

Shorty O'Neil Village

Tocumwal Lions Community Hostel

Tocumwal Hospital Ulupna Lodge Hostel

MURRUMBIDGEE

Amity at Griffith Assumption Villa

Condobolin Health Service Cooinda Court (Junee Hostel) Junee District Hospital

Narrandera Hospital

Pioneer Lodge Hostel & Nursing Home

Scalabrini Village (Griffith) Teloca House Narrandera Waratah Retirement Village Wyalong District Hospital

MYALL LAKES

Banyula Lodge (Manning Valley Senior Citizens Home)

Beaumont Terrace

Bulahdelah Community Hospital

Cape Hawke Community Private Hospital

Glaica House Aged Hostel Great Lakes Nursing Home

Manning Valley Senior Citizens Homes

Mayo Private Hospital

Storm Village

St Pauls Hostel for the Aged Wingham Community Hospital Wingham Court Nursing Home

NEWCASTLE

Courtman Hall Aged Care Facility Kara Centre for Aged Care Lindsay Gardens Aged Care Facility Westcott Nursing Home

NORTH SHORE

Amity Grand at Mosman Bougainvillea Retirement Village Garrison and Killarney Retirement Centre Georgian House Retirement Village James Milson Nursing Home Justinian House

The Mater Hospital Montana Nursing Home Mosman Private Hospital Onslow House

Sirius Cove Aged Care Facility Wybenia Nursing Home

NORTHERN TABLELANDS

Amity at Armidale Apsley Riverview Hostel Autumn Lodge Village Inc. Glenwood Gardens Hostel H N McLean Memorial Retirement Village Inverell District Hospital McMaugh Garden Hostel Naroo Age Care Hostel Roseneath Aged Care

OATLEY

Touriandi Lodge

Hillcrest Aged Care Facility Hurstville Gardens Nursing Centre Nunyara Aged Care Facility Shangri-La Nursing Home

ORANGE

Ascott Gardens (Astill House Aged Hostel & Westcott Lodge) Bloomfield Hospital

Calare Residential Aged Care Facility

Dudley Private Hospital Gulgong Health Service Kanandah Retirement Village

Maranatha House Mudgee Hospital Mudgee Nursing Home Ozanam Villa - Orange Parkwood Aged Care Facility

Prunus Lodge Wenonah Lodge Wontama Nursing Home

Autumn Lodge Nursing Home & Hostel

Bellorana Hostel

Booroongen Djugun Aged Care Facility

Bundaleer Care Services Ltd Cedar Place Aged Care Facility Dorrigo Health Campus Macksville District Hospital Riverside Gardens Hostel Vincent Court Hostel

Wauchope District Memorial Hospital

PARRAMATTA

Hayfield Court Hostel Lottie Stewart Hospital Mayflower Aged Care Centres Parramatta Nursing Home R E Tebbutt Lodge Westmead Private Hospital Yallambi Court

PENRITH

Edinglassie Caring Centres Governor Phillip Nursing Home Henry Fulton Nursing Home Jamison Gardens Aged Care Centre Lemongrove Gardens Hostel Mountainview Nursing Home Nepean Private Hospital

PITTWATER

WG Taylor Village Seaside Residential Aged Care Facility Terrey Hills Nursing Home

PORT MACQUARIE

Bethany Aged Care Facility Garden Village Port Macquarie Laurieton Haven Aged Care Complex Laurieton Lakeside Aged Care Residence Lourdes House Hostel Lourdes Nursing Home Mary Knoll House Mount Carmel House Port Macquarie Private Hospital

PORT STEPHENS

Bill King Aged Care Facility Harbourside Haven Village Myall Lodge Aged Care Facility Port Stephens Gardens Raymond Terrace Gardens St Joseph's Home Salamander Bay Aged Care Facility

Tanilba Shores Village (Hostel) Warabrook Centre for Aged Care

RIVERSTONE

Quakers Hill Nursing Home St Elizabeth Nursing Home

ROCKDALE

Calvary Healthcare Sydney (Kogarah) Endeavour Nursing Home Kogarah

Mayflower Retirement Village & Bruce Sharpe Lodge

Hostel

Rockdale Nursing Home Sans Souci Gardens Hostel

The Bexley Centre & Rockdale Centenary Village The Salvation Army Macquarie Lodge Aged Services

RYDE

Bethany Nursing Home & Hostel

Clermont Nursing Home
Dorothy Henderson Lodge
Fernleigh Nursing Home
Macquarie Hospital
Shalom Court Hostel
Southern Cross Apartments
Willandra Village

SHELLHARBOUR

Shellharbour District Hospital

SMITHFIELD

Braeside Hospital

Emmaus Retirement Village

Fairfield Hospital

Merrylands Aged Care Centre

SOUTH COAST

Basin View Masonic Village Chesalon Nursing Home

Culburra District Retirement Village

Jervis Bay Aged Care Facility Milton-Ulladulla Hospital Nowra Nursing Home Nowra Private Hospital Nowra Retirement Village

St Georges Basin Residential Care Facility

Sarah Claydon Retirement Village

Uniting Care Shoalhaven (Osborne Nursing Home)

STRATHFIELD

Ainsley Aged Care Facility

Amity at Ashfield

Holy Spirit Hostel and Nursing Home

Presbyterian Aged Care St John of God Health Services

Strathdale Care Centre

Strathfield Gardens Retirement Village

Wesley Private Hospital

SWANSEA

Belmont Hospital

Southern Cross Care - Aged Care

SYDNEY

Australian Nursing Home Foundation Australian Nursing Home Foundation

Elizabeth Lodge

Gertrude Abbott Nursing Home

Ozanam Villa

Presbyterian Aged Care Paddington

Ronald Coleman Lodge St Lukes Lulworth House

Sydney Hospital & Sydney Eye Hospital

TAMWORTH

Alblas Hostel Alkira Hostel Amity Aged Care

Lundie House - Gunnedah Nursing Home

Manellae Lodge

McAuley Aged Care Facility McKay Nursing Home Moonby House Nursing Home

Richardson House

St Andrews Village - McKay Nursing Home & Albas

Lodge

Tamara Private Hospital Tamworth Base Hospital Tamworth Cottage Homes

TERRIGAL

Taragal House Nursing Home

"Veronica Nursing Home, Brentwood Village" Woodport Retirement Village Nursing Home & Hostel

THE ENTRANCE

Adelene Hostel

Adelene Nursing Home

Amity Aged Care

Henry Kendall Serviced Apartments Killarney Court Aged Care Facility

Killarney Vale Residential Aged Care Facility

Long Jetty Hospital

Nareen Gardens Hostel & Nursing Home

Reynolds Court

Wyoming Residential Aged Care Facility

TOONGABBIE

Ashwood Aged Care Facility

Blacktown Aged Care

Crawford Lodge Living Care

Melrose Retirement Village & Hostel

Seventh Day Adventist Aged Care (Greater Sydney)

Shaw House

TWEED

Amaroo Nursing Home

Kingscliff Gardens Blue Care, "Eloura"

Raffles Assisted Aged Care

St Joseph's Apartments St Martha's Apartments (Southern Cross Care)

Tweed Heads Nursing Centre Winders Lodge (RSL Care) Wommin Bay Hostel

UPPER HUNTER

Cooinda Hostel

Denman Multi Purpose Service Dungog Community Hospital

Dungog & District Retirement Living Inc

Elizabeth Gates Nursing Home & Alroy House Hostel

Elmswood Hostel Gummun Place Hostel Mt Providence Hostel Mercy Nursing Home Merriwa District Hospital

Merton Court

Murrurundi Wilson Memorial Hospital Muswellbrook Aged Care Facility Muswellbrook District Hospital

Quirindi Health Service

Quirindi & District Nursing Home Scone (Scott Memorial) Hospital Singleton Health Service Strathearn Village Stroud Community Lodge

VAUCLUSE

Chapman House Jean Colvin Private Hospital Rose Bay Gardens Nursing Centre Rose Bay Towers Retirement Village Vaucluse Nursing Home

Wolper Jewish Hospital

WAGGA WAGGA

Amity at Tumut Blakeney Lodge

Caloola Centre for Aged Care

Calvary Health Centre (Riverina)

Loreto Home of Compassion

"Mary Potter Nursing Home, the Forrest Centre"

Remembrance Village Tumut District Hospital

Wagga Wagga Base Hospital

Wendy Hucker Nursing Home (The Haven)

Alexander Campbell House Alexander Nursing Home Delmar Private Hospital Elizabeth Jenkins Place (Salvation Army)

WALLSEND

The Hunter Valley Private Hospital Jenny MacLeod Retirement Village "John Hunter Hospital, Royal Newcastle Centre" Lynden Grove Retirement Village Maroba Nursing Home Newcastle Mater Misericordiae Hospital Newcastle Private Hospital Rankin Park Centre Wallsend Hospital

Woodlands Lodge

Waratah Mater Hospital

WILLOUGHBY

Ashley House Lodge

Bougainvillea Retirement Village

Castlecrag Private Hospital

Chatswood Community Nursing Home

Dougherty Apartments Retirement Village

Elizabeth Lodge

Paulian Villa Retirement Hostel

Willoughby Retirement Community Association

Willowood Centre

Window Gardens Retirement Village

WOLLONDILLY

Campbelltown Hospital Estonian Retirement Village & Hostel Oueen Victoria Memorial Home

WOLLONGONG

Coniston Nursing Home Port Kembla Hospital St Andrews Nursing Home - Olunda Unanderra Care Services

WYONG

Amity Group Pty Ltd Berkeley Vale Private Hospital Berkeley Village Residential Aged Care Facility Glenmere Residential Aged Care Facility

Lake Haven Masonic Village Legacy Hostel Norah Head Nursing Home Our Lady of Loreta Gardens Sandalwood Lodge Wyong Aged Care Facility Wyong Hospital

> COLIN BARRY, **Electoral Commissioner**

PESTICIDES ACT 1999

Notice under Section 48 (4)

NOTICE is hereby given, pursuant to Section 48(4) of the Pesticides Act 1999, that I have granted a Pilot (Pesticide Rating) Licence, particulars of which are stated in the Schedule.

> ALAN RITCHIE, Manager Dangerous Goods **Environment Protection Authority** by delegation

Schedule

Pilot (Pesticide Rating) Licence

Name and address of Licensee Date of Granting of Licence Mr ADAM LAWRENCE I'ANSON 9 July 2007 8 GRANDVIEW TCE ALBURY NSW 2640

PRACTICE NOTE SC CL 3

Supreme Court Common Law Division - Administrative Law List

Commencement

1. This Practice Note commences on 9 July 2007.

Application

2. This Practice Note applies to proceedings in, or to be entered in, the Administrative Law List.

Definitions

3. In this Practice Note:

List means the Administrative Law List SCA means the Supreme Court Act 1970 SCR means Supreme Court Rules 1970 UCPR means the Uniform Civil Procedure Rules 2005

Introduction

- 4. The purpose of this Practice Note is to explain the operation of the List which is provided for by UCPR r 45.3.
- 5. The Court exercises both common law and statutory jurisdiction with respect to public bodies and officials. The common law jurisdiction provides for judicial review of the actions and decisions of public bodies, officials and various tribunals. The statutory jurisdiction provides for appeals and applications to the Court from the decisions of various tribunals and quasi-judicial bodies.

Judicial review

- 6. The common law grounds for judicial review have been refined in recent years. They include:
 - "ultra vires" lack of jurisdiction;
 - lack of procedural fairness;
 - acting under dictation;
 - real or apprehended bias;
 - inflexible application of a policy;
 - taking into account irrelevant considerations;
 - failing to take into account relevant considerations;
 - extraneous (improper) purpose;
 - error of law on the face of the record;
 - no evidence:
 - bad faith; and
 - "Wednesbury" unreasonableness.

Statutory appeals and applications

- 7. UCPR Schedule 8 provides that proceedings under sections 65-67 of the Consumer, Trader and Tenancy Tribunal Act 2001 are assigned to the List.
- 8. Additionally, UCPR Schedule 8 assigns matters arising under a number of Acts to the List. These include:
 - Administrative Decisions Tribunal Act 1997, ss 118 and 119;
 - *Dividing Fences Act 1991*, s 19(2) or (3);
 - Freedom of Information Act 1989, s 58A(1);
 - Independent Commission Against Corruption Act 1988:
 - Motor Dealers Act 1974, ss 38(2), 38(3B)(a), Part 5A.
 - Ombudsman Act 1974, ss 21A, 35A, 35B;
 - Police Integrity Commission Act 1996;
 - Racial Discrimination Act 1975 (Cth);
 - Royal Commissions Act 1923, s 18B; and
 - Supreme Court Act 1970, s 70 (ouster of office).
- 9. As a general rule, all proceedings for review or in the nature of appeals from administrative bodies or administrative decision makers are assigned to the List, but not appeals from the Local Court, whether in committal proceedings, summary jurisdiction or civil claims, or from any other court presided over by a Magistrate, such as the Coroner's Court, Licensing Court or Mining Wardens' Court. Such matters are not assigned to the List.
- 10. Notwithstanding UCPR Schedule 8, proceedings in the nature of appeals from bodies presided over by a Judge (e.g. of the District Court) are not assigned to the List, but to the Court of Appeal (SCA, s 48).
- 11. Matters which were formerly assigned to the List under the Taxation Administration Act 1996 (e.g. stamp duty, payroll tax and land tax appeals) are assigned to the Equity Division (see UCPR r 1.19(f)). However, claims for debts under that Act are dealt with in the Common Law Division pursuant to UCPR r 1.18(a), but are not assigned to the List.
- 12. Judicial Proceedings with respect to environmental and planning laws are within the exclusive jurisdiction of the Land and Environment Court.
- 13. Grounds of appeal and applications from administrative tribunals depend on the terms of the statute setting up the particular tribunal, but invariably include excess of jurisdiction and denial of natural justice, whilst in some

cases (e.g. Administrative Decisions Tribunal Appeal Panel and the Consumer, Trader and Tenancy Tribunal) error of law is also available.

Commencing proceedings in the List

- 14. Proceedings appropriate for the List should be commenced in accordance with UCPR 6.2. Upon commencement, the proceedings are automatically entered in the List pursuant to UCPR r 45.3. If not so commenced, they may be transferred to that list pursuant to UCPR r 45.2 SCA s. 54. Proceedings are generally commenced by summons although on occasions where there is an extensive challenge to the decision of a public official or public body they may be commenced by statement of claim. In either case the words, "Administrative Law List" should be added immediately under the words, "Common Law Division" on the front page of the originating process. These words should also be included in the Appearance and all other documents filed in the proceedings. In either case they will be given a date for a directions hearing before the registrar on a weekday at 9.00 am.
- 15. As to proceedings for prerogative relief, it should be noted that the prerogative writs have been replaced by judgments and orders to a similar effect (SCA, s 69). Such applications often seek other administrative relief such as declarations or injunctions.
- 16. Proceedings by way of statutory appeal from an administrative tribunal pursuant to the provisions of the Act constituting the relevant tribunal are governed by UCPR Part 50.. Such appeals must be instituted within 28 days (UCPR r 50.3), and there must be served with the summons, a statement of the grounds relied on (UCPR r 50.4). Provision is also made for cross-appeals (UCPR r 50.10) and notices of contention (UCPR r 50.11). Where the appeal is only on a question of law and there is no allegation of denial of natural justice or procedural fairness or excess of jurisdiction, the only evidence necessary is an affidavit annexing or exhibiting a copy of the relevant judgment, and where appropriate, a transcript of the evidence before the tribunal and a copy of the exhibits (see UCPR 50.14).
- 17. In relation to both applications for prerogative or other administrative law relief and statutory appeals, the relevant tribunal, public body or official must be made a party to the proceedings and served with a copy of the summons, except in the case of the Administrative Decisions Tribunal Appeal Panel. Where such tribunal or public body or official files a submitting appearance save as to costs not less than 2 clear days before the first directions hearing, such tribunal, public body or official need not be represented at such directions hearing but will be automatically excused from further attendance. If another party wishes to seek an order for costs against a submitting defendant, it must prior to such directions hearing, or within such further time as the Court may allow, give notice in writing to such submitting defendant setting out the grounds upon which such costs order will be sought (UCPR r 6.11).

Urgent applications

18. Urgent applications, e.g. for ex-parte injunctions and/or leave to serve short notice of proceedings, which on commencement will be appropriate for entry in the List should be made to the Administrative Law List Judge or, if he or she is not available, the Judge designated to

- assist the List Judge, or if both are unavailable, to the Common Law Duty Judge for that week. Depending on the urgency of the matter, the Judge who deals with the urgent application will normally make the proceedings returnable in the ordinary directions list before the Registrar and will require a summons and affidavit to be filed and served.
- 19. Urgent interlocutory relief, including stays of orders for possession of the Consumer, Trader and Tenancy Tribunal normally require the plaintiff to give the usual undertaking as to damages under UCPR r 25.8.
- 20. In cases involving stays of execution in appeals from the Consumer, Trader and Tenancy Tribunal where the plaintiff is unrepresented, an order is commonly made for service of the summons, affidavit and notice of the stay on the estate agent who appeared for the landlord in the Tribunal. This generally has the effect of ensuring that the respondent is aware of the proceedings and someone appears on his or her behalf at the directions hearing.

Directions hearings

- 21. When the proceedings come before the Court for directions, all parties should be represented by someone familiar with the case so that the Court can give directions to enable the case to be prepared for hearing. Such directions will typically include dates for the filing of affidavits, discovery, particulars and/or production of documents (if necessary) and the determination of any interlocutory issues. In the ordinary case the only directions necessary are dates for the filing of affidavits. Any timetable fixed should be adhered to so as to avoid unnecessary appearances in the Directions List and the costs occasioned with such appearances. If a party is in default in adhering to the timetable set and such default necessitates additional appearances in the Directions List, consideration may be given to ordering the party in default to pay the costs of the additional appearances.
- 22. Only in exceptional cases will directions be given for the filing of Points of Claim and Points of Defence, but in appropriate cases, orders for particulars may be made e.g. where a plaintiff seeks orders in the nature of prohibition or certiorari but does not specify the grounds on which such relief is sought.
- 23. Where proceedings have been taken to challenge the decision of a public body or public official, because of the difficulties which at times arise in ascertaining the decision making process and the reasons for the decision, the Court may, at a directions hearing direct the body or person whose decision has been challenged to furnish to the plaintiff within a specified time, a statement in writing setting out the reasons for the decision including findings on material questions of fact referring to the evidence or other material on which those findings were based, the body's or person's understanding of the applicable law and the reasoning processes leading to the decision (compare Administrative Decisions Tribunal Act 1997 (NSW), s 49). Otherwise in appropriate cases, orders may be made for such matters to be ascertained by way of particulars, discovery or interrogatories. Subject to this, orders for discovery or interrogatories will only be made in exceptional cases, and such orders will then generally be confined to particular issues. Evidence in matters in the List is normally by affidavit.

- 24. Interlocutory motions such as for summary judgment, to strike out the claim or any part thereof or for an expedited hearing should be made by notice of motion returnable in the Directions List. Unless such orders are consented to, they will generally not be heard on the return date, but a date will be fixed for hearing, possibly before the Duty Judge, if that Judge is available. If they are going to be lengthy, or the Duty Judge will not be available within a reasonable time, they may be referred to the Common Law List Judge to obtain a special fixture.
- 25. When the proceedings are ready for a final hearing they are stood over to the next call-up before the Common Law List Judge for a hearing date to be allocated, although when the hearing has been expedited such matters will be referred to the Common Law List Judge to fix a hearing date. Except in cases of extreme urgency, this will not be done until all affidavits have prepared and the matter is otherwise ready for hearing.
- 26. There is express power in the to refer an appeal from, or an application for prerogative or declaratory relief relating to a tribunal to an Associate Judge. The List Judge will consider each matter on a case by case basis. An appeal from a Local Court, or an appeal from, or an application for prerogative relief or declaratory relief relating to the Consumer, Trader and Tenancy Tribunal will be heard by an Associate Judge (SCR Schedule D, Part 3, paragraph 5). In such cases the Registrar examines the issues in the case at the first directions hearing, gives directions for the preparation of the case and then lists the matter for further directions in the Associate Judge's List before the registrar at 9.00 am on a suitable day. When the matter is ready for a hearing, the registrar allocates a hearing date before the Associate Judge. In such cases there is no right of appeal from an Associate Judge to a Judge in the Division, but only to the Court of Appeal, and usually only by leave of the Court of Appeal (SCR) Pt 60 r 17 and UCPR r 49.4).
- 27. 6.7 Proceedings in the List will not be stood over generally, even by consent. If parties require time to consider their position or negotiate a possible settlement, proceedings may, with the Court's approval, be adjourned for a comparatively lengthy period, but always to a fixed date with (if appropriate) liberty to restore the matter to the Directions List within that time.

J J SPIGELMAN AC, Chief Justice of New South Wales 9 July 2007

Related Information

Practice Note SC CL 3 was issued and commenced on 9 July 2007.

See also:

Practice Note SC Gen 1 Supreme Court – Application of Practice Notes

Practice Note SC Gen 4 Supreme Court – Affidavits

Supreme Court Rules 1970

Supreme Court Act 1970

Uniform Civil Procedure Rules 2005

Amendment History

This Practice Note replaces SC CL 3 issued on 17 August 2005.

Practice Note SC CL 3 issued on 17 August 2005 replaced Former Practice Note No. 119.

SUBORDINATE LEGISLATION ACT 1989

Department of Commerce

Office of Industrial Relations

Proposed Shops and Industries (Trading) Regulation 2007

Notice Under Section 5(2)(a)

NOTICE is given, in accordance with the requirements of the Subordinate Legislation Act 1989, of the intention to make a Regulation under the Shops and Industries Act 1962 entitled 'Shops and Industries (Trading) Regulation 2007'.

The purpose of the proposed Regulation is to repeal and replace, without substantial alteration, the provisions of the Shops and Industries (Trading) Regulation 2002. The proposed Regulation is to be made in connection with the staged repeal of statutory rules under the Subordinate Legislation Act 1989.

The proposed Regulation has the objective of giving full, proper and practical effect to Parts 2 and 4 of the Shops and Industries Act and accordingly contains provisions in the following areas:

- · application fee for weekend opening by banks;
- classification of trades for particular shops;
- · classification of 'general shops';
- applications for exemption from shop trading hours restrictions; and
- partitioning off of goods in mixed shops.

A Regulatory Impact Statement has been prepared in relation to the proposed Regulation. A copy of the Regulatory Impact Statement and the proposed Regulation can be obtained by contacting Ms M Pantelelis, Legal Services Branch, Office of Industrial Relations, Department of Commerce, on telephone number (02) 9020 4627.

The Regulatory Impact Statement and the proposed Regulation are also accessible on the Office of Industrial Relations' website: www.industrialrelations.nsw.gov.au.

Written comments and submissions concerning the proposed Regulation are invited and must be forwarded to the Deputy Director-General, Office of Industrial Relations, Department of Commerce, by post (Level 23, McKell Building, 2-24 Rawson Place, Sydney NSW 2000), facsimile message ((02) 9020 4700) or email (legal@oir.commerce. nsw.gov.au). Correspondence should be marked 'Submission on Shops Regulation (Attention: Ms M Pantelelis)' and will be accepted prior to 5.00 pm on Friday, 10 August 2007.

SUBORDINATE LEGISLATION ACT 1989

LOTTERIES AND ART UNIONS REGULATION 2007

THE Department of the Arts, Sport and Recreation proposes to make the Lotteries and Art Unions Regulation 2007.

A Regulatory Impact Statement (RIS) has been prepared to discuss the detail of the proposed Regulation and its costs and benefits.

The RIS and the proposed Regulation can be obtained from www.olgr.nsw.gov.au, or by email directed to lottery. inquiries@olgr.nsw.gov.au, or by contacting the Department on (02) 9995 0666.

Comments and submissions will be accepted until 5:00 p.m., on 3 August 2007.

SYDNEY WATER ACT, 1994

Land Acquisition (Just Terms Compensation) Act, 1991

Notice of Compulsory Acquisition of Land and Easements at Lilli Pilli in the Local Government Area of Sutherland

SYDNEY WATER CORPORATION declares, with the approval of Her Excellency, the Governor, that the land described in the First Schedule hereto and that the interests in land described in the Second and Third Schedules hereto are acquired by compulsory process under the provisions of the Land Acquisition (Just Terms Compensation) Act, 1991 for the purpose of the Sydney Water Act 1994.

Dated at Sydney this 9th day of July 2007.

Signed for Sydney Water Corporation by its Attorneys)	Signed – J Colenso
JEFFREY FRANCIS COLENSO)	
KEVIN ANDREW HANLEY)))	
who hereby state at the time of executing this instrument have no notice of the revocation of the Power of Attorney Registered No. 323 Book 4465 under the Authority of which this instrument has been executed.	,))))))	Signed – K Hanley

Schedule 1

All that piece or parcel of land in the Local Government Area of Sutherland, Parish of Sutherland, County of Cumberland, and State of New South Wales, being Lot 2 in Deposited Plan 1088319, having an area of 82.2 m².

Schedule 2

An Easement for Access Purposes more fully described in Memorandum 7158333L lodged at the Department of Lands (Division of Land and Property Information NSW), Sydney over all that piece or parcel of land having an area of 616.5 m² in the Local Government Area of Sutherland, Parish of Sutherland, County of Cumberland, and State of New South Wales, being the land shown on Deposited Plan 1088319 as "(A) PROPOSED EASEMENT FOR ACCESS PURPOSES 4 WIDE".

Schedule 3

An Easement for Water Supply Purposes more fully described in Memorandum 7158329B lodged at the Department of Lands (Division of Land and Property Information NSW), Sydney over all that piece or parcel of land having an area of 334.7 m² in the Local Government Area of Sutherland, Parish of Sutherland, County of Cumberland, and State of New South Wales, being the land shown on Deposited Plan 1088319 as "(B) PROPOSED EASEMENT FOR WATER SUPPLY PURPOSES 2.5 WIDE".

[Sydney Water reference: 2003/10261F]

TOTALIZATOR ACT 1997

Notice of Approval

Fixed Price Group Race Betting by TAB Limited

I, GRAHAM JAMES WEST, Minister for Gaming and Racing, approve, in accordance with section 13 of the Totalizator Act 1997, of TAB Limited conducting fixed price "futures" win and place betting and multiples betting up until 30 minutes prior to the advertised start time of the first race of the race meeting at which the relevant fixed price betting race (or the first leg of a multiples bet) is to be conducted, in both cases being restricted to:

- Australian Group 1, 2 and 3 status thoroughbred racing, harness racing and greyhound racing events;
- "Listed" status Sydney and Melbourne metropolitan thoroughbred racing events;
- "Listed" status NSW non metropolitan thoroughbred racing events;
- 2 year old and 3 year old Magic Millions races held at the Gold Coast racecourse; and
- Major group status (or equivalent) thoroughbred racing, harness racing and greyhound racing events held outside of Australia, subject to the written approval of the NSW controlling body of the relevant code of racing and the approval of the Commissioner, Office of Liquor, Gaming and Racing or the Director, Policy and Research, Office of Liquor, Gaming and Racing.

This Notice of Approval takes effect from the date of publication in the *New South Wales Government Gazette* and supersedes the Notice published in the *New South Wales Government Gazette* on 22 June 2007.

Dated at Sydney, this 2 day of July 2007.

GRAHAM WEST, M.P., Minister for Gaming and Racing



Guidelines for the assessment of the degree of permanent impairment

1 October 2007

Guidelines for the assessment of the degree of permanent impairment of an injured person

Explanatory Note

These Motor Accidents Authority (MAA) Guidelines are issued pursuant to section 44(1)(c) of the Motor Accidents Compensation Act 1999 ("the Act") and apply in respect of a motor accident occurring on or after 5 October 1999. These Guidelines replace the MAA "Guidelines for the assessment of the degree of permanent impairment of an injured person" published in Government Gazette No 92 of 22 July 2005 at page 3858.

The Act requires that damages for non-economic loss only be awarded where the permanent impairment of the injured person caused by the motor accident is greater than 10%. Further, the assessment of the degree of permanent impairment is to be made in accordance with the MAA Medical Guidelines issued for that purpose.

These Guidelines have been developed to fulfil that role. They use the American Medical Association Guides to the Evaluation of Permanent Impairment, Fourth Edition, Third Printing (1995) (AMA 4 Guides) as their basis. The AMA 4 Guides are widely used as an authoritative source for the assessment of permanent impairment. However, these MAA Guidelines make significant changes to the AMA 4 Guides to align them with Australian clinical practice and to better suit them to the purposes of the Act.

These Guidelines commence on 1 October 2007

David Bowen
General Manager
Motor Accidents Authority

Table of Contents

Chapter 1 - Introduction to the MAA Guidelines	1
Chapter 2 - Upper Extremity Impairment	9
Chapter 3 - Lower Extremity Impairment	13
Chapter 4 - Spinal Impairment	22
Chapter 5 - Nervous System Impairment	32
Chapter 6 - Ear, Nose and Throat and Related Structures Impairment	37
Chapter 7 - Mental and Behavioural Disorders Impairment	40
Chapter 8 - Impairment of Other Body Systems	
The Respiratory System	50
The Cardiovascular System	51
The Haematopoietic System	52
The Visual System	52
The Digestive System	52
The Urinary and Reproductive Systems	53
The Endocrine System	53
The Skin	53

Chapter 1

Introduction to the MAA Guidelines

Introduction

- 1.1 These MAA Guidelines have been developed for the purpose of assessing the degree of permanent impairment arising from the injury caused by a motor accident, in accordance with section 133(2)(a) of the New South Wales Motor Accidents Compensation Act 1999.
- 1.2 The MAA Guidelines are based on the American Medical Association publication "Guides to the Evaluation of Permanent Impairment", 4th Edition, 3rd Printing (1995) (AMA 4 Guides). However, in these Guidelines there are some very significant departures from that document. Persons undertaking impairment assessments for the purposes of the NSW Motor Accidents Compensation Act 1999 must read these MAA Guidelines in conjunction with the AMA 4 Guides. These MAA Guidelines are definitive with regard to the matters they address. Where they are silent on an issue, the AMA 4 Guides should be followed. In particular, Chapters 1 and 2 of the AMA 4 Guides should be read carefully in conjunction with this Chapter of the MAA Guidelines. Some of the examples in AMA 4 are not valid for the assessment of impairment under the Motor Accidents Compensation Act 1999. It may be helpful for assessors to mark their working copy of the AMA 4 Guides with the changes required by these MAA Guidelines.
- 1.3 The convention used in these MAA Guidelines is that if the text is in bold, it is a directive as to how the assessment should be performed.

Application of Guidelines

- 1.4 Original Assessments These Guidelines apply to all assessments of the degree of permanent impairment (under s58(1)(d) of the Act) conducted by a medical assessor on or after the commencement date.
- 1.5 **Further Assessments** These Guidelines apply to a further medical assessment of the degree of permanent impairment (under s62 of the Act) conducted by a medical assessor on or after the commencement date.
 - If an original assessment under s58(1)(d) was conducted under a previous version of these Guidelines resulting in a certificate being issued that the claimant's injuries exceed the WPI threshold, an application may not be made under s62 for a further assessment if it is based solely on a change made in these Guidelines.
- 1.6 Reviews of Assessments These Guidelines apply in the review of an assessment (under s63 of the Act) as follows:
 - (a) Decisions of the Proper Officer under s63(1)(2)(3)

- Where the assessment by the single medical assessor in question was made in accordance with these Guidelines, these Guidelines apply; or
- Where the assessment by the single medical assessor in question was made in accordance with a previous version of these Guidelines, that previous version of these Guidelines apply;
- (b) Review Panel assessments under s63(4)

These Guidelines apply to all review panel assessments of the degree of permanent impairment (under s58(1)(d) of the Act) conducted by a review panel on or after the commencement date.

Causation of injury

- 1.7 An assessment of permanent impairment is as prescribed under section 58 (1)(d) of the Motor Accidents Compensation Act 1999. The assessment should determine the degree of permanent impairment of the injured person as a result of the injury caused by the motor accident. A determination as to whether the claimant's symptoms and impairment are related to the accident in question is therefore implied in all such assessments. Assessors should be aware of the relevant provisions of the AMA 4 Guides, as well as the common law principles that would be applied by a court (or claims assessor) in considering such issues.
- 1.8 Causation is defined in the Glossary at page 316 of the AMA 4 Guides as follows: "Causation means that a physical, chemical, or biologic factor contributed to the occurrence of a medical condition. To decide that a factor alleged to have caused or contributed to the occurrence or worsening of a medical condition has, in fact, done so, it is necessary to verify both of the following.
 - (a) The alleged factor *could have caused* or contributed to worsening of the impairment, which is a medical determination.
 - (b) The alleged factor *did cause* or contribute to worsening of the impairment, which is a non-medical determination".

This therefore involves a medical decision and a non-medical informed judgement.

1.9 There is no simple common test of causation that is applicable to all cases, but the accepted approach involves determining whether the injury (and the associated impairment) was caused or materially contributed to by the motor accident. The motor accident does not have to be a sole cause as long as it is a contributing cause, which is more than negligible. Considering the question "Would this injury (or impairment) have occurred if not for the accident?" may be useful in some cases, although this is not a definitive test and may be inapplicable in circumstances where there are multiple contributing causes.

Impairment and disability

- 1.10 It is critically important to clearly define the term *impairment* and distinguish it from the *disability* that may result.
- 1.11 *Impairment* is defined as an alteration to a person's health status. It is a deviation from normality in a body part or organ system and its functioning. Hence, impairment is a medical issue and is assessed by medical means.
- 1.12 This definition is consistent with that of the World Health Organisation (WHO) which has defined impairment as "any loss or abnormality of psychological, physiological or anatomical structure or function." (1)
- 1.13 *Disability*, on the other hand, is a consequence of an impairment. The WHO definition is "any restriction or lack of ability to perform an activity in the manner or within the range considered normal for a human being". (1)
- 1.14 Confusion between the two terms can arise because in some instances the clearest way to measure an impairment is by considering the effect on a person's 'activities of daily living' (that is, on the consequent disability). The AMA 4 Guides, in several places, refer to restrictions in the activities of daily living of a person. Hence the disability is being used as an indicator of severity of impairment.
- 1.15 Where alteration in activities of daily living forms part of the impairment evaluation, for example when assessing brain injury or scarring, refer to the Table of Activities of Daily Living on page 317 of AMA 4 Guides. The assessor should explain how the injury impacts on activities of daily living in the impairment evaluation report.
- 1.16 Two examples may help emphasise the distinction between impairment and disability.
 - (i) The loss of the little finger of the right hand would be an equal impairment for both a bank manager and a concert pianist and so, for these Guidelines, the impairment is identical. But the concert pianist has sustained a greater disability.
 - (ii) An upper arm injury might make it impossible for an injured person to contract the fingers of the right hand. That loss of function is an impairment. However, the consequences of that impairment, such as an inability to hold a cup of coffee, or button up clothes, constitute a disability.
- 1.17 A handicap is a further possible consequence of an impairment or disability, being a disadvantage that limits or prevents fulfilment of a role that is/was normal for that individual. The concert pianist in the example above is likely to be handicapped by his/her impairment.
- 1.18 It must be emphasised, in the context of these MAA Guidelines, that it is not the role of the assessor to determine disability, other than as described in 1.14 above.

Evaluation of impairment

- 1.19 The assessor should consider the available evidence and be satisfied that there:
 - (i) was an injury to the part being assessed caused by the accident;
 - (ii) is a defined diagnosis that can be confirmed by examination; and
 - (iii) is an impairment as defined at 1.11 of the MAA Guidelines.

- 1.20 An assessment of the degree of permanent impairment involves three stages:
 - (i) A review of medical and hospital records, including:
 - all available treating and medico-legal doctor notes and reports (general practitioner, specialist and allied health), both prior to and following the accident; and diagnostic findings from all available relevant investigations.
 - (ii) An interview and a clinical examination, wherever possible, to obtain the information specified in the MAA Guidelines and the AMA 4 Guides necessary to determine the percentage impairment; and
 - (iii) The preparation of a report using the methods specified in these MAA Guidelines which determines the percentage permanent impairment together with the evidence, calculations and reasoning on which the determination is based. The applicable parts of the MAA Guidelines and the AMA 4 Guides should be referenced.

Permanent impairment

- 1.21 Before an impairment evaluation is undertaken, it must be shown that the impairment has been present for a period of time, is static, well stabilised and unlikely to change substantially regardless of treatment. The AMA 4 Guides (page 315) state that permanent impairment is impairment that has become static or well stabilised with or without medical treatment and is not likely to remit despite medical treatment. A permanent impairment is considered to be unlikely to change substantially (i.e. by more than 3% whole person impairment) in the next year with or without medical treatment. If an impairment is not permanent, it is inappropriate to characterise it as such and evaluate it according to the Guidelines.
- 1.22 Generally, when an impairment is considered permanent, the injuries will also be stabilised. However, there could be cases where an impairment is considered permanent because it is unlikely to change in future months regardless of treatment, but the injuries are not stabilised because future treatment is intended and the extent of this is not predictable. Amputation and paraplegia are possible examples the impairment is permanent and may be able to be assessed soon after the injury, as it is not expected to change regardless of treatment. However the injuries may not be stabilised for some time as the extent of future treatment and rehabilitation are not known.
- 1.23 The evaluation should only consider the impairment as it is at the time of the assessment.
- 1.24 The evaluation should *not* include any allowance for a predicted deterioration, such as osteoarthritis in a joint many years after an intra-articular fracture, as it is impossible to be precise about any such later alteration. However, it may be appropriate to comment on this possibility in the impairment evaluation report.

Non-assessable injuries

1.25 Certain injuries may not result in an assessable impairment covered by the MAA Guidelines and AMA 4 Guides. For example, uncomplicated healed sternal and rib fractures do not result in any assessable impairment.

Impairments not covered by MAA Guidelines and AMA 4 Guides

1.26 A condition may present which is not covered in the MAA Guidelines or the AMA 4 Guides. If objective clinical findings of such a condition are present, indicating the presence of an impairment, then assessment by analogy to a similar condition is appropriate. Include the rationale for the methodology chosen in the impairment evaluation report.

Adjustments for effects of treatment or lack of treatment

- 1.27 The results of past treatment (e.g. operations) must be considered, since the claimant is being evaluated as they present at the time of assessment.
- 1.28 Where the effective long-term treatment of the effects of an injury result in apparent, substantial or total elimination of a physical permanent impairment, but the claimant is likely to revert to the <u>fully</u> impaired state if treatment is withdrawn, the assessor may increase the percentage of whole person impairment by 1, 2 or 3% whole person impairment. This percentage should be combined with any other impairment percentage using the Combined Values Chart (pp 322-324, AMA 4 Guides). An example might be long-term drug treatment for epilepsy. This paragraph does not apply to the use of analgesics or anti-inflammatory drugs for pain relief.
- 1.29 For adjustments for the effect of treatment on a permanent psychiatric impairment refer to 7.21 in Chapter 7 Mental and Behavioural Disorders Impairments of these Guidelines.
- 1.30 If a claimant has declined a particular treatment or therapy that the medical assessor believes would be beneficial, this should not change the impairment estimate. However, a comment on the matter should be included in the impairment evaluation report.
- 1.31 Equally, if the assessor believes substance abuse is a factor influencing the clinical state of the claimant that should be noted in the impairment evaluation report.

Adjustments for the effects of prostheses or assistive devices

1.32 Whenever possible, the impairment assessment should be conducted without assistive devices, except where these cannot be removed. However, the visual system should be assessed in accordance with 8.14 to 8.17.

Pre-existing impairment

1.33 The evaluation of the permanent impairment may be complicated by the presence of an impairment in the same region that existed prior to the relevant motor accident. If there is

- objective evidence of a pre-existing symptomatic permanent impairment in the same region at the time of the accident, then its value should be calculated and subtracted from the current whole person impairment value. If there is no objective evidence of pre-existing symptomatic permanent impairment, then its possible presence should be ignored.
- 1.34 The capacity of an assessor to determine a change in physical impairment will depend upon the reliability of clinical information on the pre-existing condition. To quote the AMA 4 Guides page 10, "For example, in apportioning a spine impairment, first the current spine impairment would be estimated, and then impairment from any pre-existing spine problem would be estimated. The estimate for the pre-existing impairment would be subtracted from that for the present impairment to account for the effects of the former. Using this approach to apportionment would require accurate information and data on both impairments". Refer to 7.18 for the approach to a pre-existing psychiatric impairment.
- 1.35 Pre-existing impairments should not be assessed if they are unrelated or not relevant to the impairment arising from the motor vehicle accident.

Subsequent injuries

1.36 The evaluation of permanent impairment may be complicated by the presence of an impairment in the same region that has occurred subsequent to the relevant motor accident. If there is objective evidence of a subsequent and unrelated injury or condition resulting in permanent impairment in the same region its value should be calculated. The permanent impairment resulting from the relevant motor accident should also be calculated. If there is no objective evidence of the subsequent impairment its possible presence should be ignored.

Psychiatric impairment

1.37 Psychiatric impairment is assessed in accordance with Chapter 7 of these MAA Guidelines.

Psychiatric and physical impairments

- 1.38 Impairment resulting from a physical injury is to be assessed separately from the impairment resulting from psychiatric or psychological injury.
- 1.39 When determining whether the degree of permanent impairment of the injured person resulting from the motor accident is greater than 10%, the impairment rating for a physical injury cannot be combined with the impairment rating for a psychiatric or psychological injury.

Pain

1.40 Some Tables require the pain associated with a particular neurological impairment to be assessed. Because of the difficulties of objective measurement, assessors should make no separate allowance for permanent impairment due to pain, and Chapter 15 of the AMA

4 Guides should not be used. However, each chapter of the AMA 4 Guides includes an allowance for associated pain in the impairment percentages.

Rounding up or down

1.41 The AMA 4 Guides (p 9) permit (but do not require) that a final whole person impairment may be rounded to the nearest percentage ending in 0 or 5. This could cause inconsistency between two otherwise identical assessments. For this reason assessors must not round whole person impairment values at any point of the assessment process. During the impairment calculation process however, fractional values might occur when evaluating the regional impairment (e.g. an upper extremity impairment value of 13.25%) and this should be rounded (in this case to 13%). Whole person impairment values can only be integers (not fractions).

Consistency

- 1.42 Tests of consistency, such as using a goniometer to measure range of motion, are good but imperfect indicators of claimants' efforts. The assessor must utilise the entire gamut of clinical skill and judgement in assessing whether or not the results of measurements or tests are plausible and relate to the impairment being evaluated. If, in spite of an observation or test result, the medical evidence appears not to verify that an impairment of a certain magnitude exists, the assessor should modify the impairment estimate accordingly, describing the modification and outlining the reasons in the impairment evaluation report.
- 1.43 Where there are inconsistencies between the assessor's clinical findings and information obtained through medical records and/or observations of non-clinical activities, the inconsistencies should be brought to the claimant's attention, e.g. inconsistency demonstrated between range of shoulder motion when undressing and range of active shoulder movement during the physical examination. The claimant will then have an opportunity to confirm the history and/or respond to the inconsistent observations to ensure accuracy and procedural fairness.

Assessment of children

1.44 The determination of the degree of permanent impairment in children may be impossible in some instances, due to the natural growth and development of the child (examples are injuries to growth plates of bones or brain damage). In some cases the effects of the injury may not be considered stable and the assessment of permanent impairment may be delayed until growth and development is complete.

Additional investigations

1.45 The claimant who is being assessed should attend with the results of all diagnostic tests. It is not appropriate for an assessor to order additional investigations such as further spinal

imaging other than those required as part of the impairment assessment. If it is strongly believed there are clinical reasons to order an investigation, the suggestion should be made in the impairment evaluation report.

1.46 There are some circumstances where testing is required as part of the impairment assessment e.g. respiratory, cardiovascular, ENT and ophthalmology. In these cases it is appropriate to conduct the prescribed tests as part of the assessment.

Combining values

In general, when separate impairment percentages are obtained for various impairments being assessed these are *not* simply added together, but must be combined using the Combined Values Chart (pp 322-324, AMA 4 Guides). This process is necessary to ensure the total whole person or regional impairment does not exceed 100% of the person or region. The calculation becomes straightforward after working through a few examples (for instance, see page 53 of the AMA 4 Guides). Note, however, that in a few specific instances, for example, for ranges of motion of the thumb joints, (AMA 4 Guides p 16), the impairment values are directly added. Multiple impairment scores should be treated precisely as the AMA 4 Guides or MAA Guidelines instruct.

Lifetime Care and Support Scheme

1.48 A claimant who has been accepted as a lifetime participant of the Lifetime Care and Support Scheme under section 9 of the Motor Accidents (Lifetime Care and Support) Act 2006 has a degree of permanent impairment greater than 10%.

References:

1. World Health Organisation. International Classification of Impairments, Disabilities and Handicaps. Geneva, 1980.

Chapter 2

Upper Extremity Impairment

Introduction

2.1 The hand and upper extremity is discussed in section 3.1 of Chapter 3 of the AMA 4 Guides (pp 15-74). This section provides guidelines on methods of assessing permanent impairment involving the upper extremity. It is a complex section that requires an organised approach with careful documentation of findings on a worksheet.

The approach to assessment of the upper extremity and hand

- 2.2 Assessment of the upper extremity involves a physical evaluation that can utilise a variety of methods. The assessment, in this Chapter, does not include a cosmetic evaluation, which should be done with reference to Chapter 13 of the AMA 4 Guides.
- 2.3 The assessed impairment of a part or region can never exceed the impairment due to amputation of that part or region. For an upper limb, therefore, the maximum evaluation is 60% whole person impairment.
- 2.4 Although range of motion appears to be a suitable method for evaluating impairment, it can be subject to variation because of pain during motion at different times of examination and/or possible lack of co-operation by the person being assessed.

Range of motion is assessed as follows:

- (i) A goniometer should be used where clinically indicated.
- (ii) Passive range of motion may form part of the clinical examination to ascertain clinical status of the joint, but impairment should only be calculated using active range of motion measurements.
- (iii) If the assessor is not satisfied that the results of a measurement are reliable, active range of motion should be measured with at least three consistent repetitions.
- (iv) If there is inconsistency in range of motion then it should not be used as a valid parameter of impairment evaluation. Refer to section 1.43 of these Guidelines.
- (v) If range of motion measurements at examination cannot be used as a valid parameter of impairment evaluation, the assessor should then use discretion in considering what weight to give other available evidence to determine if an impairment is present.
- 2.5 If the contralateral uninjured joint has a less than average mobility, the impairment value(s) corresponding with the uninjured joint can serve as a baseline and are subtracted from the calculated impairment for the injured joint only if there is a reasonable expectation the injured joint would have had similar findings to the uninjured joint before injury. The rationale for this decision should be explained in the impairment evaluation report.

- 2.6 To achieve an accurate and comprehensive assessment of the upper extremity, findings should be documented on a standard form. Figure 1 of the AMA 4 Guides (pp 16-17) is extremely useful to document findings and guide assessment of the upper extremity. Note however, that the final summary part of Figure 1 (pp 16-17, AMA 4 Guides) does not make it clear that impairments due to peripheral nerve injuries cannot be combined with other impairments in the upper extremities unless they are separate injuries.
- 2.7 The hand and upper extremity are divided into the regions of the thumb, fingers, wrist, elbow, and shoulder. Close attention needs to be paid to the instructions in Figure 1 (pp 16-17, AMA 4 Guides) regarding adding or combining impairments.
- 2.8 Table 3 (p 20, AMA 4 Guides) is used to convert upper extremity impairment to whole person impairment. Note that 100% upper extremity impairment is equivalent to 60% whole person impairment.
- 2.9 If the condition is not in the AMA 4 Guides it may be assessed using another like condition. For example, a rotator cuff injury may be assessed by impairment of shoulder range of movement or other disorders of the upper extremity (pp 58-65, AMA 4 Guides).

Specific Interpretation of the AMA 4 Guides

Impairment of the upper extremity due to peripheral nerve disorders

- 2.10 If an impairment results solely from a peripheral nerve injury the assessor should not evaluate impairment from Sections 3.1f to 3.1j (pp 24-45, AMA 4 Guides). Sections 3.1k and subsequent sections should be used for evaluation of such impairment. For peripheral nerve lesions use Table 15 (p 54, AMA 4 Guides) together with Tables 11a and 12a (pp 48-49, AMA 4 Guides) for evaluation. Table 16 (p 57, AMA 4 Guides) must not be used.
- 2.11 When applying Tables 11a and 12a (pp 48-49, AMA 4 Guides) the maximum value for each grade should be used unless assessing Complex Regional Pain Syndrome.
- 2.12 For purposes of interpreting Table 11 (p 48, AMA 4 Guides) "abnormal sensation" includes disturbances in sensation such as dysaesthesia, paraesthesia and cold intolerance. "Decreased sensibility" includes anaesthesia and hypoaesthesia.

Impairment of the upper extremity due to complex regional pain syndrome

- 2.13 The section, "Causalgia and Reflex Sympathetic Dystrophy" (p 56, AMA 4 Guides) should not be used. These conditions have been better defined since publication of the AMA 4 Guides. The current terminology is Complex Regional Pain Syndrome (CRPS) type I (referring to what was termed Reflex Sympathetic Dystrophy) and Complex Regional Pain Syndrome type II (referring to what was termed Causalgia).
- 2.14 For a diagnosis of Complex Regional Pain Syndrome at least eight (8) of the following 11 criteria must be present. The criteria are: skin colour that is mottled or cyanotic; cool skin temperature; oedema; skin dry or overly moist; skin texture that is smooth

- and non elastic; soft tissue atrophy (especially fingertips); joint stiffness and decreased passive motion; nail changes with blemished, curved or talon-like nails; hair growth changes with hair falling out, longer or finer; x-rays showing trophic bone changes or osteoporosis; bone scan showing findings consistent with CRPS.
- 2.15 When the diagnosis of Complex Regional Pain Syndrome has been established, impairment due to CRPS type I (previously Reflex Sympathetic Dystrophy) is evaluated as follows:
 - (i) Rate the upper extremity impairment resulting from the loss of motion of each individual joint affected by CRPS.
 - (ii) Rate the upper extremity impairment resulting from sensory deficits and pain according to the grade that best describes the severity of interference with activities of daily living as described in Table 11a (p 48, AMA 4 Guides). The maximum value is not applied in this case (see 2.11 above). The value selected represents the upper extremity impairment. A nerve multiplier is not used.
 - (iii) Combine the upper extremity value for loss of joint motion (step 1) with the value for pain and sensory deficits (step 2) using the Combined Values Chart (pp 322-324, AMA 4 Guides).
 - (iv) Convert the upper extremity impairment to whole person impairment by using Table 3 (p 20, AMA 4 Guides).
- 2.16 When the diagnosis of Complex Regional Pain Syndrome has been established, impairment due to CRPS type II (previously Causalgia) is evaluated as follows:
 - (i) Rate the upper extremity impairment resulting from the loss of motion of each individual joint affected by CRPS.
 - (ii) Rate the upper extremity impairment present resulting from sensory deficits and pain according to the methods described in section 3.1k (pp 46-56, AMA 4 Guides) and Table 11a (p 48, AMA 4 Guides).
 - (iii) Rate the upper extremity impairment resulting from motor deficits and loss of power of the injured nerve according to the determination method described in section 3.1k (pp 46-56, AMA 4 Guides) and Table 12a (p 49, AMA 4 Guides);
 - (iv) Combine the upper extremity impairment percentages for loss of joint motion (step 1), pain and sensory deficits (step 2) and motor deficits (step 3) using the Combined Values Chart (pp 322-324, AMA 4 Guides).
 - (v) Convert the upper extremity impairment to whole person impairment by using Table 3 (p 20, AMA 4 Guides).

Impairment due to other disorders of the upper extremity

2.17 The section, "Impairment Due to Other Disorders of the Upper Extremity" (section 3.1m, pp 58-65 AMA 4 Guides), should be rarely used in the context of motor vehicle injuries. The assessor must take care to avoid duplication of impairments.

- 2.18 Radiographs for carpal instability (p 61, AMA 4 Guides) should only be considered, if available, along with the clinical signs. X-ray examination should not be performed solely for the impairment evaluation.
- 2.19 Strength evaluations (pp 64-65, AMA 4 Guides) and Table 34 must <u>not</u> be used, as they are unreliable indicators of impairment. Where actual loss of muscle bulk has occurred the assessment can be completed by analogy, for example with a relevant peripheral nerve injury. Similar principles can be applied where tendon transfers have been performed or after amputation reattachment, if no other suitable methods of impairment evaluation are available.

Chapter 3

Lower Extremity Impairment

Introduction

3.1 The lower extremity is discussed in section 3.2 of Chapter 3 in the AMA 4 Guides (pp 75-93). This section provides a number of alternative methods of assessing permanent impairment involving the lower extremity. It is a complex section that requires an organised approach. Findings should be carefully documented on a worksheet.

The approach to assessment of the lower extremity

- 3.2 Assessment of the lower extremity involves a physical evaluation that can utilise a variety of methods. In general, the method that most specifically addresses the impairment present should be used. For example, impairment due to a peripheral nerve injury in the lower extremity should be assessed with reference to that nerve rather than by its effect on gait.
- 3.3 There are several different forms of evaluation that can be used as indicated in sections 3.2a to 3.2m (pp 75-89 AMA 4 Guides). Table 3.3 in these MAA Guidelines indicates which evaluation methods can and cannot be *combined* for the assessment of each injury. This table can only be used to assess one combination at a time. It may be possible to perform several different evaluations as long as they are reproducible and meet the conditions specified below and in the AMA 4 Guides. The most specific method, or combination of methods, of impairment assessment should be used. When more than one equally specific method or combination of methods of rating the same impairment is available, the method providing the highest rating should be chosen. Table 3.4 can be used to assist the process of selecting the most appropriate method(s) of rating lower extremity impairment.
- 3.4 If there is more than one injury in the limb, each injury is to be assessed separately and then the whole person impairments combined, for example a fractured tibial plateau and laxity of the medial collateral ligament are separately assessed and their whole person impairment combined.
- 3.5 If the contralateral uninjured joint has a less than average mobility, the impairment value(s) corresponding with the uninjured joint can serve as a baseline and are subtracted from the calculated impairment for the injured joint, only if there is a reasonable expectation the injured joint would have had similar findings to the uninjured joint before injury. The rationale for this decision should be explained in the impairment evaluation report.
- 3.6 The assessed impairment of a part or region can never exceed the impairment due to amputation of that part or region. For a lower limb, therefore, the maximum evaluation is 40% whole person impairment.

- 3.7 When the Combined Values Table is used, the assessor must ensure that the values all relate to the same system (i.e. whole person impairment, or lower extremity impairment, or foot impairment). Lower extremity impairment can then be combined with impairments in other parts of the body using the same Table and ensuring only whole person impairments are combined.
- 3.8 Table 3.3 should be referred to frequently in order to determine which impairments can be combined and which cannot.

Specific Interpretation of the AMA 4 Guides

Leg length discrepancy

- 3.9 When true leg length discrepancy is determined clinically (p 75, AMA 4 Guides) the method used must be indicated (for example, tape measure from anterior superior iliac spine to medial malleolus). Clinical assessment of leg length discrepancy is an acceptable method, but if computerised tomography films are available they should be used in preference. Such an examination should not be ordered solely for determining leg lengths.
- 3.10 Table 35 (p 75, AMA 4 Guides) should have the element of choice removed such that impairments for leg length should be read as the higher figure of the range quoted, being 0, 3, 5, 7, or 8 for whole person impairment, or 0, 9, 14, 19, or 20 for lower limb impairment.

Gait derangement

- 3.11 Assessment of impairment based on gait derangement should be used as the method of last resort (pp 75-76 AMA 4 Guides). Methods most specific to the nature of the disorder should always be used in preference. If gait derangement is used it cannot be combined with any other impairment evaluation in the lower extremity. It can only be used if no other valid method is applicable and reasons why it is chosen should be provided in the impairment evaluation report.
- 3.12 The use of any walking aid must be necessary and permanent.
- 3.13 In the application of Table 36 (p 76, AMA 4 Guides) Item b. is deleted as the Trendelenburg sign is not sufficiently reliable.

Muscle atrophy (unilateral)

- 3.14 This section (p 76, AMA 4 Guides) is not applicable if the limb other than that being assessed is abnormal (for example, if varicose veins cause swelling, or if there is other injury).
- 3.15 In the use of Table 37 (p 77, AMA 4 Guides) the element of choice should be removed in the impairment rating and only the higher figure used. Therefore, for the thigh, the whole person impairment should be assessed as 0, 2, 4, or 5 %, or lower limb impairment as 0, 8, 13, or 13 % respectively. For the calf, the equivalent figures have the same numerical values.

Manual muscle strength testing

The Medical Research Council (MRC) gradings for muscle strength are universally accepted. They are not linear in their application, but ordinal. Only six grades (0-5) should be used, as they are reproducible among experienced assessors. The descriptions in Table 38 (p 77, AMA 4 Guides) are correct. The results of electrodiagnostic methods and tests are not to be considered in the evaluation of muscle testing which can be performed manually. Table 39 (p 77, AMA 4 Guides) is to be used for this method of evaluation.

Range of motion

- 3.17 Although range of motion (pp 77-78, AMA 4 Guides) appears to be a suitable method for evaluating impairment, it can be subject to variation because of pain during motion at different times of examination and/or possible lack of co-operation by the person being assessed. Range of motion is assessed as follows:
 - (i) A goniometer should be used where clinically indicated.
 - (ii) Passive range of motion may form part of the clinical examination to ascertain clinical status of the joint, but impairment should only be calculated using active range of motion measurements.
 - (iii) If the assessor is not satisfied that the results of a measurement are reliable, active range of motion should be measured with at least three consistent repetitions.
 - (iv) If there is inconsistency in range of motion then it should not be used as a valid parameter of impairment evaluation. Refer to section 1.43 of these Guidelines.
 - (v) If range of motion measurements at examination cannot be used as a valid parameter of impairment evaluation, the assessor should then use discretion in considering what weight to give other evidence available to determine if an impairment is present.
- 3.18 If range of motion is used as an assessment measure, Tables 40 to 45 (p 78, AMA 4 Guides) are selected for the joint or joints being tested. Where a joint has more than one range of motion, and the impairment assessment is different (i.e. mild, moderate or severe) for the different directions, then only the highest level of impairment is selected.

Ankylosis

3.19 For the assessment of impairment when a joint is ankylosed (pp 79-82, AMA 4 Guides) the calculation to be applied is to select the impairment if the joint is ankylosed in optimum position, and then, if not anklylosed in the optimum position, by adding (not combining) the values of whole person impairment using Tables 46 - 61 (pp 79-82, AMA 4 Guides).

Note: The example listed under the heading "Hip" on p 79 AMA 4 Guides is incorrect.

JOINT	Whole Person	Lower Extremity	Ankle or Foot
HIP	20%	50%	
KNEE	27%	67%	
ANKLE	4%	10%	14%
FOOT	4%	10%	14%

Table 3.1 Impairment for ankylosis in the optimum position is:

3.20 Note that the whole person impairment from ankylosis of a joint, or joints, in the lower limb cannot exceed 40% whole person impairment or 100% lower limb impairment. If this figure is exceeded when lower limb impairments are combined then only 40% can be accepted as the maximum whole person impairment.

Arthritis

- 3.21 Impairment due to arthritis (pp 82-83, AMA 4 Guides) can be assessed by measuring the distance between the subchondral bone ends ("joint space") if radiography is performed in defined positions. It indicates the thickness of articular cartilage. No notice is to be taken of other diagnostic features of arthritis such as osteophytes, or cystic changes, in the bone. Hip radiography can be done in any position of the hip, but specified positions for the knee and ankle (p 82, AMA 4 Guides) must be achieved by the radiographer.
- 3.22 Table 62 (p 83, AMA 4 Guides) indicates the impairment assessment for arthritis based on articular cartilage thickness.
- 3.23 If arthritis is used as the basis for impairment assessment in this way, then the rating *cannot* be combined with gait derangement, muscle atrophy, muscle strength or range of movement assessments. It can be combined with a diagnosis-based estimate (See Table 3.3).
- 3.24 When interpreting Table 62 (p 83, AMA 4 Guides) if the articular cartilage interval is not a whole number, round to the higher impairment figure.

Amputation

3.25 Where there has been amputation of part of a lower extremity Table 63 (p 83, AMA 4 Guides) applies. In that Table the references to 3 inches for below the knee amputation should be converted to 7.5 centimetres.

Diagnosis-based estimates (lower extremity)

- 3.26 Section 3.2i (pp 84-88, AMA 4 Guides) lists a number of conditions that fit a category of diagnosis-based estimates. They are listed in Table 64 (pp 85-86, AMA 4 Guides). When using this Table it is essential to read the footnotes carefully. Only permanent impairments should be assessed (see section 1.21).
- 3.27 It is possible to *combine* impairments from Table 64 for diagnosis-based estimates with other components (e.g. nerve injury) using the Combined Values Chart (pp 322-324, AMA 4 Guides).

- 3.28 Pelvic fractures should be assessed using section 3.4 (p 131 AMA 4 Guides). Fractures of the acetabulum should be assessed using Table 64 (pp 85-86, AMA 4 Guides).
- 3.29 In interpreting Table 64 reference to the hindfoot, intra-articular fractures, the words *subtalar joint, talonavicular joint*, and *calcaneocuboid joint* imply that the bone is displaced on one or both sides of the joint mentioned.
- 3.30 In order to avoid the risk of double assessment, if avascular necrosis with collapse is used as the basis, it cannot be combined with intra-articular fracture of the ankle with displacement, or intra-articular fracture of the hind foot with displacement in Table 64, column 1 (p 86 AMA 4 Guides).
- 3.31 Table 65 and Table 66 (pp 87-88, AMA 4 Guides) use a different concept of evaluation. A point score system is applied, and then the total of points calculated for the hip or knee joint respectively, is converted to an impairment rating from Table 64. Tables 65 and 66 refer to the hip and knee joint replacement respectively. Note that, while all the points are added in Table 65, some points are deducted when Table 66 is used.
- 3.32 In Table 65 references to "distance walked" under "b. Function" should be construed as six blocks being 600 metres, and three blocks being 300 metres.

Skin loss (lower extremity)

3.33 **Skin loss** can only be included in the calculation of impairment if it is in certain sites and meets the criteria listed in Table 67 (p 88, AMA 4 Guides).

Impairment of the lower extremity due to peripheral nerve injuries

- 3.34 When assessing the impairment due to peripheral nerve injury (pp 88-89, AMA 4 Guides) assessors should read the text in this section. Note that the separate impairments for the motor, sensory and dysaesthetic components of nerve dysfunction in Table 68 (p 89, AMA 4 Guides) are to be *combined*.
- 3.35 Note that the (posterior) tibial nerve is not included in Table 68, but its contribution can be calculated by subtraction of common peroneal nerves from sciatic nerve ratings. The tibial nerve can be assessed as follows with reference to Table 68. The values in brackets are lower extremity impairment values.

	Motor	Sensory	Dysaesthesia
Sciatic nerve	30 (75)	7 (17)	5 (12)
Common peroneal nerve	15 (42)	2 (5)	2 (5)
Tibial nerve	15 (33)	5 (12)	3 (7)

- 3.36 Peripheral nerve injury impairments can be *combined* with other impairments, but <u>not</u> those for <u>muscle strength</u>, <u>gait derangement</u>, muscle <u>atrophy and CRPS</u>, as shown in Table 3.3.
- 3.37 When using Table 68 refer to Tables 11a and 12a (pp 48-49, AMA 4 Guides) and 2.10, 2.11 and 2.12 of MAA Guidelines.

Impairment of the lower extremity due to complex regional pain syndrome

- 3.38 The section, "Causalgia and Reflex Sympathetic Dystrophy" (p 89, AMA 4 Guides) should not be used. These conditions have been better defined since the publication of the AMA 4 Guides. The current terminology is Complex Regional Pain Syndrome type I (referring to what was termed Reflex Sympathetic Dystrophy) and Complex Regional Pain Syndrome type II (referring to what was termed Causalgia).
- 3.39 When complex regional pain syndrome occurs in the lower extremity it should be evaluated as for the Upper Extremity using 2.13 2.16, MAA Guidelines.

Impairment of the lower extremity due to peripheral vascular disease

- 3.40 Lower extremity impairment due to Peripheral Vascular Disease is evaluated from Table 69 (p 89, AMA 4 Guides). Table 14 (p 198, AMA 4 Guides) should not be used. In Table 69 there is a range of lower extremity impairments, not whole person impairment, within each of the Classes 1 to 5. As there is a clinical description of conditions that place a person's lower extremity impairment in a particular class, the assessor has a choice of impairment rating within a class, the value of which is left to the clinical judgment of the assessor.
- 3.41 Lower extremity impairment values from Table 69 (p 89, AMA 4 Guides) must be converted to whole person impairment using Table 3.2.

Table 3.2 Whole person impairment values calculated from lower extremity impairment

% lmr	airm	ent of	% Impa	airm	ent of	% Impa	airm	nent of	% Impa	irm	ent of
Lower		Whole	Lower	1111	Whole	Lower	1111	Whole	Lower		Whole
Extremit	v	Person	Extremity		Person	Extremity		Person	Extremity		Person
1	=	0	26	=	10	51	=	20	76	=	30
2	=	1	27	=	11	52	=	21	77	=	31
3	=	1	28	=	11	53	=	21	78	=	31
4	=	2	29	=	12	54	=	22	79	=	32
5	=	2	30	=	12	55	=	22	80	=	32
6	=	2	31	=	12	56	=	22	81	=	32
7	=	3	32	=	13	57	=	23	82	=	33
8	=	3	33	=	13	58	=	23	83	=	33
9	=	4	34	=	14	59	=	24	84	=	34
10	=	4	35	=	14	60	=	24	85	=	34
11	=	4	36	=	14	61	=	24	86	=	34
12	=	5	37	=	15	62	=	25	87	=	35
13	=	5	38	=	15	63	=	25	88	=	35
14	=	6	39	=	16	64	=	26	89	=	36
15	=	6	40	=	16	65	=	26	90	=	36
16		6	41		16	66		26	91		36
17	=	7	41	=	17	67	=	26 27	91	=	36 37
	=	7	42	=	17	68	=		92	=	37 37
18 19	=	8	43	=	18	69	=	27 28	93	=	37 38
20	=	8	44	=	18		=	26 28	94	=	38
20	=	0	45	=	10	70	=	20	95	=	30
21	=	8	46	=	18	71	=	28	96	=	38
22	=	9	47	=	19	72	=	29	97	=	39
23	_	9	48	=	19	73	_	29	98	_	39
24	=	10	49	=	20	74	=	30	99	_	40
25	=	10	50	=	20	75 75	_	30	100	_	40
20	_	10		_	20	, ,	_	00	100	_	40
			l						1		

20

Table 3.3 Permissible combinations of lower extremity assessment methods

	Limb Length Discrepancy	Gait Derangement	Muscle Atrophy	Muscle Strength	Range of Motion or Ankylosis	Arthritis	Amputations	Diagnosis -Based Estimates	Skin Loss	Peripheral Nerve Injuries	Complex Regional Pain Syndrome	Vascular Disorders
Limb Length Discrepancy			>	>	>	>		>	>	>	>	>
Gait Derangement												
Muscle Atrophy	>								>			>
Muscle Strength	>						>		>		0	>
Range of Motion or Ankylosis	`						>		>	>	0	>
Arthritis	>						>	>	>	>	>	>
Amputations				>	>	>		>	>	>	>	>
Diagnosis-Based Estimates	`					>	>	1	>	>	>	>
Skin Loss	`		>	>	>	>	>	>		>	>	>
Peripheral Nerve Injuries	`				>	>	>	>	>			>
Complex Regional Pain Syndrome	>			0	0	>	>	>	>		•	
Vascular Disorders	`		>	>	>	>	>	>	>	>		

See specific instructions for CRPS in lower extremity
 Source: American Medical Association, The Guides Newsletter, January/February, 1998; Lower Extremity Section, pp3/75-3/93, The AMA 4 Guides to the Evaluation of Permanent Impairment, Fourth Edition Organization – Format © 1992, Randall D. Lea MD, FAADEP
 Second Revision Feb 1998; Third Revision March 1999
 Anthony J. Dorto, MD, FAADEP
 Reprinted with permission of American Academy of Disability Evaluating Physicians, DISABILITY, May 1999, Vol. 8, No. 2

1 October 2007

MAA Permanent Impairment Guidelines

Table 3.4: Lower extremity worksheet

Line	Impairment	Table	AMA 4 page	Potential Impairment	Selected Impairment
1	Gait derangement	36	92		
2	Unilateral muscle atrophy	37	77		
33	True muscle weakness	39	77		
4	Range of motion	40-45	78		
5	Joint ankylosis	46-61	79-82		
9	Arthritis	62	83		
7	Amputation	63	83		
8	Diagnosis-based estimates	64	85-86		
6	Limb length discrepancy	35	75		
10	Skin loss	29	88		
11	Peripheral nerve deficit	89	89		
12	Peripheral vascular disease	69	89		
13	Complex Regional Pain Syndrome	See sections 3.38 and 3.39	AMA 4 not used		
	Combined Impairment Rating (refer to Table 3.3 for permissible combinations)	ations)			

21

Chapter 4

Spinal Impairment

Introduction

- 4.1 The spine is discussed in section 3.3 of Chapter 3 in the AMA 4 Guides (pp 94-138). That Chapter presents several methods of assessing impairments of the spine. Only the diagnosis-related estimate (DRE) method is to be used for evaluation of impairment of the spine, as modified by this Chapter. The AMA 4 Guides use the term 'Injury Model' for this method.
- 4.2 The "Injury Model" relies especially on evidence of neurological deficits and uncommon, adverse structural changes, such as fractures and dislocations. Under this model DREs are differentiated according to clinical findings that are verifiable using standard medical procedures.
- 4.3 The assessment of spinal impairment is made at the time a person is examined, provided the assessor is convinced the condition is stable and permanent. If surgery has been performed then the effect of the surgery, as well as the structural inclusions, must be taken into consideration when making the assessment of impairment. Refer also to section 1.22 in these MAA Guidelines.
- 4.4 The AMA 4 Guides use the terms cervicothoracic, thoracolumbar and lumbosacral for the three spine regions. These terms relate to the cervical, thoracic and lumbar regions respectively.

The approach to assessment of the spine

- 4.5 The Range of Motion (ROM) model is not to be used for spinal impairment evaluation. (Pages 112-130, AMA 4 Guides, including Table 75 are not to be used.)
- 4.6 The assessor should start with Table 4.1 of these MAA Guidelines to establish the appropriate category for the spine impairment. Its principal difference from Table 70 (p 108, AMA 4 Guides) is the removal of the term 'motion segment integrity' wherever it appears (see section 4.13 below).

Table 4.1: Assessing spinal impairment

	Diagno	osis-rela	ated esti	mate cat	tegory
Patient's condition	I	II	III	IV	V
Low back pain, neck pain [back pain (lumbago),					
WAD* I] complaints or symptoms	I				
Vertebral body compression, < 25%		II			
Low back pain or neck pain with guarding or non- verifiable radicular complaints or nonuniform range of motion (dysmetria)		II			
Posterior element fracture, healed, stable, no dislocation or radiculopathy		II			
Transverse or spinous process fracture with displacement of fragment, healed, stable		II			
Low back or neck pain with radiculopathy [WAD III]			III		
Vertebral body compression fracture 25–50%			III		
Posterior element fracture with spinal canal deformity or radiculopathy, stable, healed			III		
Radiculopathy			Ш		
Vertebral body compression > 50%				IV	V
Multilevel structural compromise				IV	V
Spondylolysis with radiculopathy			III	IV	V
Spondylolisthesis without radiculopathy	I	II			
Spondylolisthesis with radiculopathy			III	IV	V
Vertebral body fracture without radiculopathy		Ш	III	IV	
Vertebral body fracture with radiculopathy			III	IV	V
Vertebral body dislocation without radiculopathy		II	III	IV	
Vertebral body dislocation with radiculopathy			III	IV	V
Previous spine operation without radiculopathy		П	III	IV	
Previous spine operation with radiculopathy			III	IV	V
Stenosis, facet arthrosis or disease, or disc arthrosis	ı	II			
Stenosis, facet arthrosis or disease, or disc arthrosis with radiculopathy			III		

^{*}Whiplash associated disorder. WAD 1: Neck complaint of pain, stiffness or tenderness only. No physical sign(s). WAD II: Neck complaint AND musculoskeletal sign(s). Musculoskeletal signs include nonuniform range of motion and point tenderness. WAD III: Neck complaint AND neurological sign(s). Neurological signs include decreased or absent deep tendon reflexes, weakness and sensory deficits. WAD IV: Neck complaint AND fracture or dislocation. Motor Accidents Authority. Update of Quebec Task Force Guidelines for the Management of Whiplash-associated Disorders. January 2001: p5.

Note: DRE Categories VI, VII and VIII involve spinal cord injuries and should be assessed according to sections 4.41- 4.42 of these Guideslines.

- 4.7 The evaluation should not include any allowance for predicted long-term change. For example, a spinal stenosis syndrome after vertebral fracture, or increased back pain due to osteoarthritis of synovial joints after intervertebral disc injury should <u>not</u> be factored in to the impairment evaluation.
- 4.8 All impairments in relation to the spine should be calculated in terms of whole person impairment and assessed in accordance with this Chapter and Chapter 1 of these MAA Guidelines and Chapter 3.3 of AMA 4 Guides.
- 4.9 A chart similar to Figure 61 (pp 96-97, AMA 4 Guides) can be utilised for a summary of the spinal history.
- 4.10 The assessment should include: a comprehensive accurate history; a review of all pertinent records available at the assessment; a comprehensive description of the individual's current symptoms; a careful and thorough physical examination; and all findings of relevant laboratory, imaging, diagnostic and ancillary tests available at the assessment. Imaging findings that are used to support the impairment rating should be concordant with symptoms and findings on examination. The assessor should record whether diagnostic tests and radiographs were seen or whether they relied on reports.
- 4.11 While imaging and other studies may assist medical assessors in making a diagnosis, it is important to note that the presence of a morphological variation from what is called 'normal' in an imaging study in and of itself does not make the diagnosis. Several reports indicate that approximately 30% of persons who have never had back pain will have an imaging study that can be interpreted as 'positive' for a herniated disc, and 50% or more will have bulging discs. Further, the prevalence of degenerative changes, bulges and herniations increases with advancing age. To be of diagnostic value, imaging findings must be concordant with clinical symptoms and signs. In other words, an imaging test is useful to confirm a diagnosis, but an imaging result alone is insufficient to qualify for a DRE category.
- 4.12 The assessor should include in the report a description of how the impairment rating was calculated, with reference to the relevant Tables and/or figures used.

Specific Interpretation of the AMA 4 Guides

Loss of motion segment integrity

4.13 The section on Loss of Motion Segment Integrity (pp 98-99, AMA 4 Guides) and all subsequent references to it should not be applied, as all conditions in which it might be pertinent are considered to be covered by the "Injury Model" (DRE method).

Definitions of clinical findings used to place an individual in a DRE category

4.14 Definitions of clinical findings which are used to place an individual in a DRE category are provided in the box below.

Definitions of clinical findings

Muscle spasm

Muscle spasm is a sudden, involuntary contraction of a muscle or a group of muscles. Paravertebral muscle spasm is common after acute spinal injury but is rare in chronic back pain. It is occasionally visible as a contracted paraspinal muscle but is more often diagnosed by palpation (a hard muscle). To differentiate true muscle spasm from voluntary muscle contraction, the individual should not be able to relax the contractions. The spasm should be present standing as well as in the supine position and frequently causes scoliosis. The assessor can sometimes differentiate spasm from voluntary contraction by asking the individual to place all his or her weight first on one foot and then the other while the assessor gently palpates the paraspinal muscles. With this manoeuvre, the individual normally relaxes the paraspinal muscles on the weight-bearing side. If the assessor witnesses this relaxation, it usually means that true muscle spasm is not present.

Muscle guarding

Guarding is a contraction of muscle to minimise motion or agitation of the injured or diseased tissue. It is not true muscle spasm because the contraction can be relaxed. In the lumbar spine, the contraction frequently results in loss of the normal lumbar lordosis, and it may be associated with reproducible loss of spinal motion.

Nonuniform loss of spinal motion (dysmetria)

Nonuniform loss of motion of the spine in one of the three principle planes is sometimes caused by muscle spasm or guarding. To qualify as true nonuniform loss of motion, the finding must be reproducible and consistent and the assessor must be convinced that the individual is co-operative and giving full effort.

Non-verifiable radicular complaints

Non-verifiable radicular complaints are symptoms (e.g. shooting pain, burning sensation, tingling) that follow the distribution of a specific nerve root, but there are no objective clinical findings (signs) of dysfunction of the nerve root (e.g. loss or diminished sensation, loss or diminished power, loss or diminished reflexes).

Reflexes

Reflexes may be normal, increased, reduced or absent. For reflex abnormalities to be considered valid, the involved and normal limbs should show marked asymmetry on repeated testing. Abnormal reflexes such as Babinski signs or clonus may be signs of corticospinal tract involvement.

Weakness and loss of sensation

To be valid, the sensory findings must be in a strict anatomic distribution, i.e. follow dermatomal patterns. Motor findings should also be consistent with the affected nerve structure(s). Significant long-standing weakness is usually accompanied by atrophy.

Atrophy

Atrophy is measured with a tape measure at identical levels on both limbs. For reasons of reproducibility, the difference in circumference should be 2cm or greater in the thigh and 1 cm or greater in the arm, forearm or calf. The assessor can address asymmetry due to extremity dominance in the report. Measurements should be recorded to the nearest 0.5cm. The atrophy should be clinically explicable in terms of the relevant nerve root affected.

Sciatic nerve root tension signs

Sciatic nerve tension signs are important indicators of irritation of the lumbosacral nerve roots. While most commonly seen in individuals with a herniated lumbar disc, this is not always the case. In chronic nerve root compression due to spinal stenosis, tension signs are often absent. A variety of nerve tension signs have been described. The most commonly used is the straight leg raising test (SLR). When performed in the supine position, the hip is flexed with the knee extended. In the sitting position, with the hip flexed 90 degrees, the knee is extended. The test is positive when thigh and/or leg pain along the appropriate dermatomal distribution is reproduced. The degree of elevation at which pain occurs is recorded.

Research indicates that the maximum movement of nerve roots occurs when the leg is at an angle of 20 degrees to 70 degrees relative to the trunk. However, this may vary depending on the individual's anatomy. Further, the L4, L5, and S1 nerve roots are those that primarily change their length when straight leg raising is performed.

Thus, pathology at higher levels of the lumbar spine is often associated with a negative SLR. Root tension signs are most reliable when the pain is elicited in a dermatomal distribution. Back pain on SLR is not a positive test. Hamstring tightness must also be differentiated from posterior thigh pain due to root tension.

Diagnosis-related estimates (DRE) model

- 4.15 To determine the correct DRE category, the assessor should start with Table 4.1 (MAA Guidelines), and use this Table in conjunction with the DRE descriptors (pp 102-107 AMA 4 Guides), as clarified by the definitions in the box above with the following amendments to pp 102-107 of the AMA 4 Guides:
 - "or history of guarding" is deleted from DRE category I for the lumbosacral spine
 (p 102) and DRE category I for the cervicothoracic spine (p 103)

- "documented or" as it relates to muscle guarding is deleted from DRE category I for the thoracolumbar spine (p 106)
- replace "that has been observed and documented by a physician" with "that has been observed and documented by the assessor" in DRE category II for the lumbosacral spine (p 102)
- replace "observed by a physician" with "observed by the assessor" in the descriptors for DRE category II for the cervicothoracic spine (p 104) and thoracolumbar spine (p 106)
- replace "or displacement" with "with displacement" in the descriptors for DRE category II for the thoracolumbar spine (p 106).
- 4.16 If an assessor is unable to distinguish between two DRE categories, then the higher of those two categories should apply. The inability to differentiate should be noted in the assessor's report and explained.
- 4.17 Table 71 (p 109 AMA 4 Guides) is not to be used. The Definitions of Clinical Findings in the box above should be the criteria by which a diagnosis and allocation of a DRE category are made.

Applying the DRE method

- 4.18 The Specific Procedures and Directions Section (Section 3.3f, p 101, AMA 4 Guides) indicates the steps that should be followed. Table 4.1 (MAA Guidelines) is a simplified version of that section, and should be interpreted in conjunction with the amendments listed above.
- 4.19 DRE I applies when the injured person complains about symptoms but there are no objective clinical findings by the assessor. DRE II applies when there are clinical findings made by the assessor, as described in the sections "Description and Verification", (pp 102–107 AMA 4 Guides) with the amendments, for each of the three regions of the spine. Note that symmetric loss of movement is not dysmetria and does not constitute an objective clinical finding.
- 4.20 When allocating the injured person to a DRE category the assessor must reference the relevant differentiators and/or structural inclusions.
- 4.21 Separate injuries to different regions of the spine should be combined.
- 4.22 Do not combine multiple impairments **within** one spinal region. The highest DRE category within the region should be chosen.

Loss of structural integrity

4.23 The AMA 4 Guides (p 99) use the term 'structural inclusions' to define certain spine fracture patterns that may lead to significant impairment and yet not demonstrate any of the findings involving differentiators. Some fracture patterns are clearly described in the examples of DRE categories in sections 3.3g, 3.3h and 3.3i. They are not the only types of injury in which

there is a loss of structural integrity of the spine. In addition to potentially unstable vertebral body fractures, loss of structural integrity can occur by purely soft tissue flexion-distraction injuries.

Spondylolysis and spondylolisthesis

- 4.24 Spondylolysis and spondylolisthesis are conditions that are often asymptomatic and are present in 5-6% of the population. In assessing their relevance the degree of slip (anteroposterior translation) is a measure of the grade of spondylolisthesis and <u>not</u> in itself evidence of loss of structural integrity. To assess a claimant as having symptomatic spondylolysis or spondylolisthesis requires a clinical assessment as to the nature and pattern of the injury, the claimant's symptoms, and the assessor's findings on clinical examination. Table 4.1 can be used to allocate spondylolysis or spondylolisthesis to categories I V depending on the descriptor's clinical findings in the appropriate DRE. The patient's DRE must fit the description of clinical findings described in the box above.
- 4.25 Assessors should be aware that acute traumatic spondylolisthesis is a rare event.

Sexual functioning

- 4.26 Sexual dysfunction should only be assessed as an impairment related to spinal injury where there is <u>other</u> objective evidence of spinal cord, cauda equina or <u>bilateral</u> nerve root dysfunction (Table 19, p 149, AMA 4 Guides). There is no additional impairment rating system for impotence in the absence of objective clinical findings.
- 4.27 Chapter 11 (The Urinary and Reproductive System of the AMA 4 Guides) should only be used to assess impairment for impotence where there has been a direct injury to the urinary tract. If this occurs the impairment for impotence could be *combined* with a spine-related whole person impairment. An example is provided in the AMA 4 Guides (p 257) where there is a fracture and dissociation of the symphysis pubis and a traumatic disruption of the urethra.

Radiculopathy

- 4.28 Radiculopathy is the impairment caused by dysfunction of a spinal nerve root or nerve roots.

 To conclude that a radiculopathy is present two or more of the following signs should be found:
 - (i) loss or asymmetry of reflexes (see the definitions of clinical findings in the box above)
 - (ii) positive sciatic nerve root tension signs (see the definitions of clinical findings in the box above)
 - (iii) muscle atrophy and/or decreased limb circumference (see the definitions of clinical findings in the box above)
 - (iv) muscle weakness which is anatomically localised to an appropriate spinal nerve root distribution

- (v) reproducible sensory loss which is anatomically localised to an appropriate spinal nerve root distribution.
- 4.29 Note that complaints of pain or sensory features that follow anatomical pathways but cannot be verified by neurological findings do not by themselves constitute radiculopathy. They are described as 'non-verifiable radicular complaints' in the definitions of clinical findings in the box above.
- 4.30 Global weakness of a limb related to pain or inhibition or other factors <u>does not constitute</u> weakness due to spinal nerve malfunction.
- 4.31 Electrodiagnostic tests are rarely necessary investigations and a decision about the presence of radiculopathy can generally be made on clinical grounds if a competent examination is performed. The diagnosis of radiculopathy should not be made solely from electrodiagnostic tests.

Multilevel structural compromise

- 4.32 Multilevel structural compromise is mentioned in Table 70 (p 108, AMA 4 Guides) and refers to those DREs that are in categories IV and V. It is constituted by "structural inclusion", which by definition (p 99, AMA 4 Guides) is related to "spine fracture patterns" and is different from the differentiators and clinical findings in the box above.
- 4.33 Multilevel structural compromise is to be interpreted as fractures of more than one vertebra. To provide consistency of interpretation of the meaning of multiple vertebral fractures the definition of a vertebral fracture includes any fracture of the vertebral body, or of the posterior elements forming the ring of the spinal canal (the pedicle or lamina). It does not include fractures of transverse processes or spinous processes, even at multiple levels (see also 4.36 of these Guidelines).
- 4.34 Multilevel structural compromise also includes spinal fusion and intervertebral disc replacement.
- 4.35 Multilevel structural compromise or spinal fusion across regions are assessed as if they are in one region. The region giving the highest impairment value should be chosen. A fusion of L5 and S1 is considered to be an intervertebral fusion.
- 4.36 A vertebroplasty should be assessed on the basis of the fracture(s) for which it was performed.
- 4.37 Compression Fracture(s): In determining the percentage loss of height of a compression fracture, the loss of vertebral height should be measured at the most compressed part and must be documented in the impairment evaluation report. The estimated normal height of the compressed vertebra should be determined where possible by averaging the heights of the two adjacent (unaffected) vertebrae.
- 4.38 Fractures of transverse or spinous processes (one or more) with displacement within a spinal region are assessed as DRE category II because the fracture(s) does not disrupt the spinal canal (p 104, AMA 4 Guides), and they do not cause multilevel structural compromise.

- 4.39 One or more end plate fractures in a single spinal region without measurable compression of the vertebral body are rated as DRE category II.
- 4.40 In the application of Table 4.1 to persons with multilevel structural compromise:
 - Multiple vertebral fractures without radiculopathy are classed as Category IV; and
 - Multiple vertebral fractures with radiculopathy are classed as Category V.

Spinal cord injury

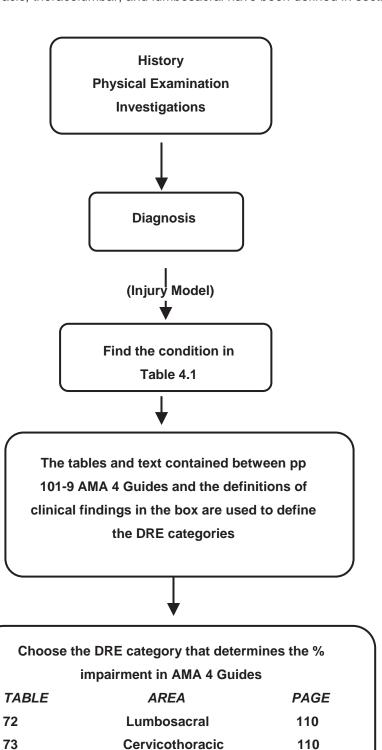
- 4.41 The assessment of spinal cord injury is covered in section 5.6 of these Guidelines.
- 4.42 Cauda equina syndrome: In the AMA 4 Guides this term does not have its usual medical meaning. For the purposes of the AMA 4 Guides a person with cauda equina syndrome has objectively demonstrated permanent, partial loss of lower extremity function bilaterally. This syndrome may, or may not, have associated objectively demonstrated bowel or bladder impairment.

Pelvic fractures

- 4.43 Pelvic fractures should be assessed using section 3.4 (p 131 AMA 4 Guides).
 Fractures of the acetabulum should be assessed using Table 64 (pp 85-86, AMA 4 Guides.
- 4.44 Multiple fractures of the pelvis should be assessed separately and then combined.

TABLE 4.2: Spine: Summary of spinal DRE assessment

(The terms cervicothoracic, thoracolumbar, and lumbosacral have been defined in section 4.4)



74

Thoracolumbar

111

Chapter 5

Nervous System Impairment

Introduction

- 5.1 Chapter 4 in the AMA 4 Guides (pp 139-152) provides guidelines on methods of assessing permanent impairment involving the central nervous system. Elements of the assessment of permanent impairment involving the peripheral nervous system can be found in relevant parts of the Upper Extremity, Lower Extremity and Spine sections.
- 5.2 Chapter 4 is logically structured and consistent with the usual sequence of examination of the nervous system. Cortical functions are discussed first, followed by the cranial nerves, the brain stem, the spinal cord and the peripheral nervous system.
- 5.3 Spinal cord injuries should be assessed using the Nervous System Chapter and the Musculoskeletal System Chapter of the AMA 4 Guides and MAA Guides. See section 5.6 of these Guidelines.
- 5.4 The relevant part of the Upper Extremity, Lower Extremity and Spine sections of the AMA 4 Guides should be used to evaluate impairments of the peripheral nervous system.

The approach to assessment of permanent neurological impairment

- 5.5 The introduction to Chapter 4 (the Nervous System) of the AMA 4 Guides is ambiguous in its statement about combining nervous system impairments. The most severe impairment in the categories of (1) disturbances of consciousness and awareness (permanent and episodic), (2) aphasia or communication disorders, (3) mental status and integrative functioning abnormalities, or (4) emotional and behavioural disturbances <u>only</u> should be assessed. Select the highest rating from categories 1 to 4. This rating can then be combined with ratings from other body regions.
- A different approach is taken in the assessment of spinal cord impairment (section 4.3, pp 147-148, AMA 4 Guides). In this case impairments due to this pathology can be combined using the Combined Values Chart (pp 322-324 AMA 4 Guides). It should be noted that section 4.3 The Spinal Cord should be used for motor or sensory impairments caused by a central nervous system lesion. Impairment evaluation of SCI should be combined with the associated DRE 1-5 from section 3.3 in the Musculoskeletal System Chapter (pp 101-107, AMA 4 Guides). Thus, this section covers hemiplegia due to cortical injury as well as spinal cord injury.
- 5.7 Headache or other pain potentially arising from the nervous system, including migraine, is assessed as part of the impairment related to a specific structure. The AMA 4 Guides state that the impairments percentages shown in the Chapters of the AMA 4 Guides make allowance for the pain that may accompany the impairing condition.

5.8 The Nervous System Chapter of the AMA 4 Guides lists many impairments where the range for the associated whole person impairment is from 0 to 9% or 0 to 14%. Where there is a range of impairment percentages listed, the assessor should nominate an impairment percentage based on the complete clinical circumstances revealed during the consultation.

Specific Interpretation of the AMA 4 Guides

The central nervous system - cerebrum or forebrain

- 5.9 For an assessment of Mental Status Impairments and Emotional and Behavioural Impairments there should be:
 - (i) evidence of a significant impact to the head, or a cerebral insult, or that the motor accident involved a high velocity vehicle impact; and
 - (ii) one or more significant medically verified abnormalities such as an abnormal initial post-injury Glasgow Coma Scale score, or Post Traumatic Amnesia, or brain imaging abnormality.
- 5.10 The results of psychometric testing, if available, should be taken into consideration.
- 5.11 Assessment of disturbances of Mental Status and Integrative Functioning

 The assessor should use Table 5.1 of these MAA Guidelines, the Clinical Dementia

 Rating (CDR) which combines cognitive skills and function.
- 5.12 When using the CDR the individual's cognitive function for each category should be scored independently. The maximum CDR score is 3. Memory is considered the primary category, the other categories are secondary. If at least three secondary categories are given the same numeric score as memory then the CDR = M. If three or more secondary categories are given a score greater or less than the memory score, CDR = the score of the majority of secondary categories unless three secondary categories are scored less than M and two secondary categories are scored greater than M. In this case CDR = M. Similarly if two secondary categories are greater than M, two are less than M and one is the same as M, CDR=M.
- 5.13 Corresponding impairment ratings for CDR scores are listed in Table 5.2 below.
- 5.14 Assessment of Emotional or Behavioural Disturbances is done using Table 3 of the AMA 4 Guides (p 142).
- 5.15 Assessment of Arousal and Sleep Disorders, (pp 143-144 and Table 6, p 143, AMA 4 Guides).
 - The assessor should make ratings of Sleep and Arousal Disorders based on the clinical assessment normally done for clinically significant disorders of this type.
- 5.16 Visual Impairment Assessment (p 144, AMA 4 Guides).
 An ophthalmologist should assess all impairment of visual acuity, visual fields or extra-ocular movements.

5.17 Trigeminal Nerve Assessment (p 145, AMA 4 Guides).

Sensory impairments of the trigeminal nerve should be assessed with reference to Table 9 (p 145, AMA 4 Guides). The words "or sensory disturbance" should be added to the Table after the words "neuralgic pain" in each instance. Impairment percentages for the three divisions of the trigeminal nerve should be apportioned with extra weighting for the first division (e.g. division 1 40%, and division 2 & 3 30% each). If present, motor loss for the trigeminal nerve should be assessed in terms of its impact on mastication and deglutition (p 231, AMA 4 Guides).

5.18 Assessment of Sexual Functioning, (p 149, AMA 4 Guides)

Sexual dysfunction is assessed as an impairment only if there is an associated objective neurological impairment. This is consistent with sections 4.26 and 4.27 in these MAA Guidelines.

5.19 Olfaction and Taste

The assessment of olfaction and taste is covered in sections 6.15 and 6.16 of these Guidelines.

Table 5.1 Clinical Dementia Rating

	Impairment Level and CDR Score	CDR Score			
	None 0	Questionable 0.5	Mild 1.0	Moderate 2.0	Severe 3.0
Memory (M)	No memory loss or slight inconsistent forgetfulness	Consistent slight forgetfulness; partial recollection of events; "benign" forgetfulness	Moderate memory loss; more marked for recent events; defect interferes with everyday activities	Severe memory loss; only highly learned material retained; new material rapidly lost	Severe memory loss; only fragments remain
Orientation (O)	Fully oriented	Fully oriented except for slight difficulty with time relationships	Moderate difficultly with time relationships; oriented in place at examination; may have geographic disorientation else where	Severe difficulty with time relationships; usually disoriented to time, often to place	Oriented to person only
Judgement and Problem Solving (JPS)	Solves everyday problems and handles business and financial affairs well; judgement good in relation to past performance	Slight impairment in solving problems, similarities and differences	Moderate difficulty in handling problems, similarities, and differences; social judgement usually maintained	Severely impaired in handling problems, similarities, and differences; social judgement usually impaired	Unable to make judgements or solve problems
Community Affairs (CA)	Independent function at usual level in job, shopping, volunteer and social groups	Slight impairment in these activities	Unable to function independently at these activities although may still be engaged in some; appears normal to casual inspection	No pretence of independent function outside home Appears well enough to be taken to functions outside a family home	No pretence of independent function outside home Appears too ill to be taken to functions outside a family home
Home and Hobbies (HH)	Life at home, hobbies and intellectual interests well maintained	Life at home, hobbies and intellectual interests slightly impaired	Mild but definite impairment of function at home; more difficult chores abandoned; more complicated hobbies and interests abandoned	Only simple chores preserved; very restricted interests, poorly maintained	No significant function at home
Personal Care (PC)	Fully capable of self care	Fully capable of self care	Needs prompting	Requires assistance in dressing, hygiene, keeping of personal effects	Requires much help with personal care; frequent incontinence

MAA Permanent Impairment Guidelines

35

Table 5.2 Criteria for rating impairment related to mental status

Class 1 1%-14% Impairment of the Whole Person	Class 2 15%-29% Impairment of the Whole Person	Class 3 30%-49% Impairment of the Whole Person	Class 4 50%-70% Impairment of the Whole Person
Impairment exists, but ability remains to perform satisfactorily most activities of daily living	Impairment requires direction of some activities of daily living	Impairment requires assistance and supervision for most activities of daily living	Unable to care for self and be safe in any situation without supervision
CDR = 0.5	CDR = 1.0	CDR = 2.0	CDR = 3.0

Chapter 6

Ear, Nose and Throat and Related Structures Impairment

Introduction

- 6.1 Chapter 9 in the AMA 4 Guides (pp 223-234) provides guidelines on methods of assessing permanent impairment involving the ear, nose and throat and related structures, including the face. The assessment of permanent impairment involving scarring of the face may be undertaken using Chapter 13, *The Skin*, in the AMA 4 Guides (pp 279-280) and/or section 9.2 (p 229-230 AMA 4 Guides) *The Face*.
- 6.2 Chapter 9 discusses the ear, hearing, equilibrium, the face, respiratory (air passage) obstruction, mastication and deglutition, olfaction and taste, and speech. There is potential overlap with other chapters, particularly the nervous system, in these areas.

The approach to assessment of ear, nose and throat and related structures

6.3 For assessment of impairment of the ear, nose and throat and related structures it is essential the injured person is interviewed by the assessor. While the assessment may be based principally on the results of audiological or other investigations, the complete clinical picture must be elaborated through direct consultation with the claimant by the medical assessor.

Specific Interpretation of the AMA 4 Guides

The ear and hearing

- 6.4 The Ear and Tinnitus (pp 223-224, AMA 4 Guides).
 - Tinnitus is only assessable in the presence of hearing loss. An impairment of up to 5% can be added, not combined, to the percentage binaural hearing impairment prior to converting to whole person impairment hearing loss if tinnitus is permanent and severe.
- 6.5 Hearing Impairment (pp 224 to 228, AMA 4 Guides).

 Sections 9.1a and 9.1b of the AMA 4 Guides are replaced with the following section.

Hearing impairment

- 6.6 Impairment of an injured person's hearing is determined according to evaluation of the individual's binaural hearing impairment.
- 6.7 <u>Permanent hearing impairment.</u> Hearing impairment should be evaluated when the impairment is permanent. Prosthetic devices (i.e. hearing aids) must not be used during evaluation of hearing sensitivity.
- 6.8 <u>Hearing threshold level for pure tones</u> is defined as the number of decibels above a standard audiometric zero level for a given frequency at which the listener's threshold

- of hearing lies when tested in a suitable sound attenuated environment. It is the reading on the hearing level dial of an audiometer calibrated according to Australian Standard AS 2586-1983 of Standards Australia.
- 6.9 <u>Evaluation of binaural hearing impairment.</u> Binaural hearing impairment is determined by means of the 1988 NAL tables "Improved Procedure for Determining Percentage Loss of Hearing" with allowance for presbyacusis according to the presbyacusis correction table in the same publication. (1)
- 6.10 Table 3 (p 228, AMA 4 Guides) is used to convert binaural hearing impairment to impairment of the whole person. For example, a person aged 50 with a total unilateral hearing loss in the right ear and no hearing loss in the left ear has 17% binaural hearing impairment less 0% presbyacusis correction which is equivalent to 6% whole person impairment.

Equilibrium

- 6.11 Assessment of impairment due to disorders of equilibrium (pp 228-229 of the AMA 4 Guides) is dependent on objective findings of vestibular dysfunction. Such data must be available to the assessor.
- 6.12 There is an error in the description of Classes 3, 4 and 5 Criteria of Vestibular Impairment (p 229, AMA 4 Guides). Class 3 of Impairment of Vestibular function is associated with a whole person impairment of 11% to 30%. Class 4 is 31 to 60% and Class 5, 61% to 95%.

The face

- 6.13 In Table 4 (p 230 AMA 4 Guides) "total" means all branches of the facial nerve.
- 6.14 Loss of the entire outer ear is 11% whole person impairment.

Olfaction and taste

- 6.15 There is a discrepancy in the AMA 4 Guides in the treatment of olfaction and taste between the Nervous System Chapter (pp 144, 146) and the ENT Chapter (pp 231-232). To resolve this difference, the assessor may assign a value of whole person impairment from 1 to 5% for loss of sense of taste and a value of whole person impairment from 1 to 5% for loss of sense of olfaction.
- 6.16 However, the very rare case of total permanent loss of taste and olfaction is deemed in these MAA Guidelines to constitute greater than 10% permanent impairment.

Scarring

6.17 Scarring, for example from burns, can be evaluated by applying Table 2 (p 280, AMA 4 Guides) or by applying criteria from other chapters based on the effect of the scarring. Facial scarring/disfigurement may also be assessed by reference to Table 4 (p 230,

AMA 4 Guides). Contractures can lead to decreased range of motion of a part, or might involve peripheral nerves, thereby requiring assessment of the associated impairment.

Teeth

- 6.18 An impairment assessment for loss of teeth should be done with the injured person wearing their dental prosthesis if this was normal for the injured person prior to the accident. If, as a result of the accident the injured person required a dental prosthesis for the first time, or a different dental prosthesis, the difference should be accounted for in the assessment of permanent impairment.
- 6.19 Damage to the teeth can only be assessed when there is a permanent impact on mastication and deglutition (p 231, AMA 4 Guides) and/or loss of structural integrity of the face (pp 229-230, AMA 4 Guides).
- 6.20 When using Table 6 (p 231, AMA 4 Guides) Relationship of Dietary Restrictions to Permanent Impairment the first category is to be 0-19%, not 5 –19%.
- 6.21 In some cases it will be necessary to access current dental x-rays to assess permanent impairment.

Respiration

6.22 When Table 5 (p 231, AMA 4 Guides) is used for the evaluation of air passage defects these MAA Guidelines allow 0-5% whole person impairment where there is significant difficulty in breathing through the nose and examination reveals significant partial obstruction of the right and/or left nasal cavity or nasopharynx or significant septal perforation.

Speech

6.23 When Table 7 Speech Impairment Criteria (p. 233, AMA 4 Guides) is used the percentage from the Table must be converted to whole person impairment using Table 9 (p 234, AMA 4 Guides).

References:

 Improved Procedure for Determining Percentage Loss of Hearing, NAL Report No. 118, National Acoustics Laboratory, Commonwealth of Australia, 1988.

Chapter 7

Mental and Behavioural Disorders Impairment

Introduction

- 7.1 Psychiatric disorders have complex effects on the individual, and impairment is multi-axial.
- 7.2 The AMA 4 Guides do not give percentages of psychiatric impairment in Chapter 14 (pp 291-302), which deals with Mental and Behavioural Disorders. The Guides' authors explain that medically determinable impairments in thinking, affect, intelligence, perception, judgment and behaviour are difficult to translate into functional limitations.
- 7.3 One of the ways to determine the degree of psychiatric impairment is to examine the level of disability produced by an equivalent degree of physical impairment. The compatibility between psychiatric and physical disability will minimize discrimination between persons suffering psychiatric injuries and persons suffering physical injuries.
- 7.4 The Assessment of Mental and Behavioural Disorders must be undertaken in accordance with the Psychiatric Impairment Rating Scale as set out in these MAA Guidelines. Chapter 14 of the AMA 4 Guides (pp 291-302) is to be used for background or reference only.
- 7.5 The Psychiatric Impairment Rating Scale (PIRS) has been developed drawing heavily on Chapter 14 of the AMA 4 Guides.
- 7.6 The AMA 4 Guides provide a framework to determine whether a motor vehicle accident has caused psychiatric impairment. They bridge the gap between impairment and disability by focusing on four areas or aspects of functioning:
 - 1. Activities of daily living (three aspects of ADL are used in the PIRS system)
 - 2. Social functioning
 - 3. Concentration, persistence and pace
 - 4. Adaptation

These areas are described in detail on pp 294-295, AMA 4 Guides.

- 7.7 Activities of daily living include self-care, personal hygiene, communication, ambulation, travel and social and recreational activities.
- 7.8 Social functioning refers to capacity to get along with others and communicate effectively.
- 7.9 Concentration, persistence and pace is defined as the ability to sustain focussed attention, long enough to permit the timely completion of tasks commonly found in work settings.
- 7.10 Adaptation (also called deterioration or de-compensation in work or work-like settings) refers to the repeated failure to adapt to stressful circumstances.
- 7.11 Impairment is divided into five classes ranging from no impairment to extreme impairment.
- 7.12 Mental and behavioural disorders resulting from an organic brain injury are most suitably assessed as an organic problem under the Nervous System Impairment Chapter of these MAA Guidelines (Chapter 5).

Approach to assessment of mental and behavioural disorders

- 7.13 The impairment must be attributable to a recognised psychiatric diagnosis in accordance with the Diagnostic Statistics Manual of Mental Disorders (4th Edition) [DSM IV], Internal Classification of Diseases (10th Edition) [ICD 10] or a substantial body of peer review research literature. The impairment evaluation report must specify the diagnostic criteria upon which the diagnosis is based.
- 7.14 Impairment due to physical injury, for example, deficits in self-care or travel caused by brain or spinal cord injury, is assessed using different criteria by nervous system impairment assessors.
- 7.15 The PIRS is not to be used to measure impairment due to pain or somatoform disorders.
- 7.16 Where cognitive deficits are suspected, the assessor must carefully consider the history of the injury, medical treatment and progress through rehabilitation. The assessor will also take into account results of CT and MRI scans, electroencephalograms (EEGs) and results of psychometric tests.
- 7.17 The scale is to be used by a properly trained assessor. Clinical judgment will be the most important tool in the application of the scale. The impairment rating must be consistent with a recognised psychiatric diagnosis, and clinical experience.
- 7.18 In order to measure impairment caused by a specific event, the assessor **must**, in the case of an injured person with a pre-existing psychiatric diagnosis or condition, estimate the overall pre-existing impairment using precisely the method set out in this Chapter, and subtract this value from the current impairment rating.

The Psychiatric Impairment Rating Scale

- 7.19 Behavioural consequences of psychiatric disorder are assessed on six 'Areas of Function', each of which evaluates an area of functional impairment:
 - Self-care and personal hygiene (Table 7.1)
 - Social and recreational activities (Table 7.2)
 - Travel (Table 7.3)
 - Social functioning (relationships) (Table 7.4)
 - Concentration, persistence and pace (Table 7.5)
 - Adaptation (Table 7.6).
- 7.20 Impairment in each area of function is rated using class descriptors. Classes range from 1 to 5 according to severity. The standard form (Figure 7.1) must be used when scoring the PIRS. The classes in each Area of Function are described by way of common examples. These are intended to be illustrative rather than literal criteria. The assessor should obtain a history of the injured person's pre-accident lifestyle, activities and habits and then assess the extent to which these have changed as a result of the psychiatric injury. The assessor should take into

account variations in lifestyle due to age, gender, cultural, economic, educational and other factors.

Adjustments for effects of treatment or lack of treatment

- 7.21 An adjustment for the effects of prescribed treatment may be made by the assessor if all of the following requirements are met:
 - There is research evidence demonstrating that the treatment prescribed is effective for the claimant's diagnosed psychiatric condition;
 - (ii) The assessor is satisfied that the treatment has been appropriate, for example, medication has been taken in the appropriate dose and duration;
 - (iii) There is clear clinical evidence that the treatment has been effective, that is, the claimant's symptoms have improved and/or functioning has improved; and
 - (iv) It is the clinical judgement of the assessor that ceasing treatment will result in deterioration of symptoms and/or a worsening in function.

The assessor may increase the percentage of whole person impairment by 0% whole person impairment (no or negligible treatment effect), 1% whole person impairment (a mild treatment effect), 2% whole person impairment (a moderate treatment effect) or 3% whole person impairment (a full remission). This paragraph does not apply to the use of analgesics, anti-inflammatory or anti-depressant drugs for analgesia or pain management.

	Table 7.1 Psychiatric Impairment Rating Scale Self-care and personal hygiene
Class 1	No deficit, or minor deficit attributable to normal variation in the general population.
Class 2	Mild impairment. Able to live independently and look after self adequately, although may look unkempt occasionally. Sometimes misses a meal or relies on take-away food.
Class 3	Moderate impairment. Cannot live independently without regular support. Needs prompting to shower daily and wear clean clothes. Cannot prepare own meals, frequently misses meals. Family member or community nurse visits (or should visit) 2-3 times per week to ensure minimum level of hygiene and nutrition.
Class 4	Severe impairment. Needs supervised residential care. If unsupervised, may accidentally or purposefully hurt self.
Class 5	Totally impaired. Needs assistance with basic functions, such as feeding and toileting.

	Table 7.2 Psychiatric Impairment Rating Scale Social and recreational activities
Class 1	No deficit, or minor deficit attributable to normal variation in the general population. Able to go out regularly to cinemas, restaurants or other recreational venue. Belongs to clubs or associations and is actively involved with these.
Class 2	Mild impairment. Able to occasionally go out to social events without needing a support person, but does not become actively involved, e.g. in dancing, cheering favourite team.
Class 3	Moderate impairment. Rarely goes to social events, and mostly when prompted by family or close friend. Unable to go out without a support person. Not actively involved, remains quiet and withdrawn.
Class 4	Severe impairment. Never leaves place of residence. Tolerates the company of family member or close friend, but will go to a different room or garden when others visit family or flat mate.
Class 5	Totally impaired. Cannot tolerate living with anybody, extremely uncomfortable when visited by close family member.

	Table 7.3 Psychiatric Impairment Rating Scale Travel
Class 1	No deficit, or minor deficit attributable to normal variation in the general population. Able to travel to new environments without supervision.
Class 2	Mild impairment. Able to travel without support person, but only in a familiar area such as local shops or visiting a neighbour.
Class 3	Moderate impairment. Unable to travel away from own residence without support person. Problems may be due to excessive anxiety or cognitive impairment.
Class 4	Severe impairment. Finds it extremely uncomfortable to leave own residence even with a trusted person.
Class 5	Totally impaired. Cannot be left unsupervised, even at home. May require two or more persons to supervise when travelling.

	Table 7.4 Psychiatric Impairment Rating Scale
	Social functioning
Class 1	No deficit, or minor deficit attributable to normal variation in the general population. No difficulty in forming and sustaining relationships, e.g. partner,
	close friendships lasting years.
Class 2	Mild impairment. Existing relationships strained. Tension and arguments with partner or close family member, loss of some friendships.
Class 3	Moderate impairment. Previously established relationships severely strained, evidenced for example by periods of separation or domestic violence. Partner, relatives or community services looking after children.
Class 4	Severe impairment. Unable to form or sustain long-term relationships. Pre- existing relationships ended, e.g. lost partner, close friends. Unable to care for dependants, e.g. own children, elderly parent.
Class 5	Totally impaired. Unable to function within society. Living away from populated areas, actively avoids social contact.

	Table 7.5 Psychiatric Impairment Rating Scale	
Concentration, persistence and pace		
Class 1	No deficit, or minor deficit attributable to normal variation in the general population. Able to operate at previous educational level e.g. pass a TAFE or university course within normal time frame.	
Class 2	Mild impairment. Can undertake a basic retraining course, or a standard course at a slower pace. Can focus on intellectually demanding tasks for up to thirty minutes e.g. then feels fatigued or develops headache.	
Class 3	Moderate impairment. Unable to read more than newspaper articles. Finds it difficult to follow complex instructions, e.g. operating manuals, building plans, make significant repairs to motor vehicle, type detailed documents, follow a pattern for making clothes, tapestry or knitting.	
Class 4	Severe impairment. Can only read a few lines before losing concentration. Difficulties following simple instructions. Concentration deficits obvious even during brief conversation. Unable to live alone, or needs regular assistance from relatives or community services.	
Class 5	Totally impaired. Needs constant supervision and assistance within an institutional setting.	

	Table 7.6 Psychiatric Impairment Rating Scale	
Adaptation		
Class 1	No deficit, or minor deficit attributable to normal variation in the general population. Able to work full time. Duties and performance are consistent with person's education and training. The person is able to cope with the normal demands of the job.	
Class 2	Mild impairment. Able to work full time in a different environment. The duties require comparable skill and intellect. Can work in the same position, but no more than 20 hours per week e.g. no longer happy to work with specific persons, work in a specific location due to travel required.	
Class 3	Moderate impairment. Cannot work at all in same position as previously. Can perform less than 20 hours per week in a different position, which requires less skill or is qualitatively different e.g. less stressful.	
Class 4	Severe impairment. Cannot work more than one or two days at a time, less than twenty hours per fortnight. Pace is reduced, attendance is erratic.	
Class 5	Totally impaired. Cannot work at all.	

Calculation of Whole Person Psychiatric Impairment

- 7.22 Rating psychiatric impairment using the PIRS is a three-step procedure:
 - (i) Determining the Median Class Score
 - (ii) Calculation of the Aggregate Score
 - (iii) Converting the Median Class and Aggregate Score to % whole person impairment
- 7.23 **Determining the Median Class Score:** Each area of function described in the PIRS is given an impairment rating ranging from Class 1 to 5. The six class scores are arranged in ascending order using the standard form (Figure 7.1). The median class is then calculated by averaging the two middle scores. For example:

Example A: 1, 2, 3, 3, 4, 5 Median Class = 3 Example B: 1, 2, 2, 3, 3, 4 Median Class = 2.5 = 3Example C: 1, 2, 3, 5, 5, 5 Median Class = 4

7.24 If a score falls between two classes it is rounded up to the next class. A Median Class Score of 2.5 thus becomes 3.

The Median Class Score method was chosen as it is not influenced by extremes. Each area of function is assessed separately. Whilst impairment in one area is neither equivalent to nor interchangeable with impairment in other areas, the median seems the fairest way to translate different impairments onto a linear scale.

- 7.25 Calculation of the Aggregate Score: The Aggregate Score is used to determine an exact percentage of impairment within a particular class range. The six class scores are added to give the aggregate score.
- **7.26 Converting the Aggregate Score:** The median class and aggregate score are converted to a percentage impairment score using the Conversion Table (Table 7.7).

Table 7.7: Conversion Table

												Agg	regat	te sc	ore										
	6	7	8	9	10	11	12	13	14	15	16	17	18	19	20	21	22	23	24	25	26	27	28	29	30
Class 1	0	0	1	1	2	2	2	3	3																
Class 2				4	5	5	6	7	7	8	9	9	10												
Class 3								11	13	15	17	19	22	24	26	28	30								
Class 4												31	34	37	41	44	47	50	54	57	60				
Class 5																61	65	70	74	78	83	87	91	96	100

Conversion Table – Explanatory Notes

A Distribution of aggregate scores

The lowest aggregate score that can be produced is: 1+1+1+1+1+1=6.

The highest score that can be produced is: 5+5+5+5+5=30.

The Table therefore has aggregate scores ranging from 6 to 30.

Each median class score has a range of possible aggregate scores and hence a range of possible impairment scores (e.g. class 3 = 11-30% whole person impairment).

The Conversion Table distributes the impairment percentages across the possible range of aggregate scores.

B Same aggregate score in different classes

The Conversion Table shows that the same aggregate score leads to different impairment percentages for different median classes. For example, an aggregate score of 18 is equivalent to an impairment rating of

- 10% in class 2
- 22% in class 3 and
- 34% in class 4


This is because a claimant whose impairment is in median class 2 is likely to have a lower score across most areas of function. The claimant may be significantly impaired in one aspect of their life, such as travel, yet have low impairment in social function, self-care or concentration. In contrast, someone whose impairment reaches median class 4 will experience significant impairment across most aspects of his or her life.

Examples

Example A

List classes in ascending order

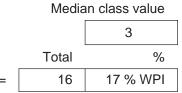
1	2	3	3	4	5
Aggregate	score				
1 +	2 +	3 +	3 +	4 +	5



Example B

List classes in ascending order

1	2	2	3	3	5
Aggregate	score				
1 +	2+	2+	3 +	3 +	5



Example C

List classes in ascending order

1	2	3	5	5	5
Aggregate	score	-		•	
1 +	2 +	3 +	5 +	5 +	5

	4
Total	%
21	44% WPI

Median class value

Figure 7.1	Psychiatric Impairment Rating Scale- Asse	ssment Form

Psychiatric diagnoses	1.	2.
	3.	4.
Psychiatric treatment		
Description		

Category	Class	Reason for decision
Self-care and personal		
hygiene		
Social and recreational		
activities		
Travel		
Social functioning		
Concentration,		
persistence and pace		
Adaptation		

List classes	s in ascendir	ng order				Median C	lass Value
Aggregate	score					Total	%
+	+	+	+	+	=		
					•		

Pre-existing impairment? If yes, determine % as above List classes in ascending order

	o iii acconiaii	.g 0.40.			
Aggregate	score	<u> </u>	<u> </u>	<u> </u>	<u> </u>
+	+	+	+	+	

	Median C	lass Value
	Total	%
=		

Final % whole person impairment _____

Chapter 8

Impairment of Other Body Systems

8.1 Permanent Impairment of other body systems is less common in the motor accident environment, but will occur. The following material provides commentary on the relevant sections of the AMA 4 Guides.

The Respiratory System

Introduction and approach to assessment

8.2 The system of respiratory impairment classification is straightforward and based on a combination of forced vital capacity (FVC), forced expiratory volume (FEV1) and diffusing capacity of carbon monoxide (DCO) or measurement of exercise capacity (VO2max). Chapter 5 of the AMA 4 Guides (pp 153-167) should be infrequently used in assessing impairment following motor vehicle accidents. Healed sternal and rib fractures do not result in any assessable impairment unless they result in a permanent impairment of respiratory function.

Specific Interpretation of the AMA 4 Guides

- 8.3 The claimant needs to bring to the assessment the results of investigations that have determined the lung function parameters listed above. It is anticipated that some claimants will also have had their maximum oxygen consumption assessed.
- 8.4 Table 8 (p 162, AMA 4 Guides) provides the classification of respiratory impairment. A footnote to the Table reinforces that conditions other than respiratory disease may reduce maximum exercise capacity and assessors must carefully interpret the clinical presentation of the claimant.
- 8.5 The assessor should provide a specific percentage impairment for permanent impairment due to respiratory conditions. Table 8 (p 162, AMA 4 Guides) should be used to classify the claimant's impairment. Classes 2, 3 and 4 define a range of whole person impairment percentages. The assessor should provide a specific percentage impairment within the range for the class that best describes the clinical status of the claimant. Class 2 (10 to 25% whole person impairment) will need careful consideration.

The Cardiovascular System

Introduction and approach to assessment

8.6 Chapter 6 of the AMA 4 Guides (pp 169-199) provides a clear explanation of the methods required for the assessment of the cardiovascular system.

Specific Interpretation of the AMA 4 Guides

- 8.7 It is particularly important that the claimant being assessed attends with results of all diagnostic tests performed that provide information on the cardiovascular impairment to be assessed. The important data to be brought to the impairment evaluation will include (where possible):
 - ECG (including an exercise ECG)
 - Standard and trans-oesophageal echocardiogram
 - Exercise Thallium scan, exercise echo scan
 - Coronary angiograms
 - Operative notes for coronary artery bypass grafts, coronary angioplasty or other surgery
 - Holter monitoring results
 - Electrodiagnostic studies
 - Serum urea/electrolytes and urinalysis (particularly if hypertensive).

Diagnostic tests should not be ordered for the purpose of rating of impairment. This is in keeping with the approach taken elsewhere in these MAA Guidelines.

- 8.8 <u>Functional Classification of Cardiovascular System Impairments.</u> Table 2 (p 171, AMA 4 Guides) should be used as an option if the assessor is not sure into which category the claimant should be placed based on specific pathology (Refer to Tables 4-12, pp 172-195 of the AMA 4 Guides). Table 2 can be used as a "referee" or "umpire" if there is doubt about the level of impairment that is obtained using the other recommended Tables in this section.
- 8.9 <u>Hypertensive Cardiovascular Disease</u> (section 6.4, pp 185-188, AMA 4 Guides)
 This type of cardiovascular disease (Table 9, p 187, AMA 4 Guides) requires previous
 documentation of the hypertension (from medical records). If the injured person's illness is
 controlled with medication, then he/she might not be assessable under this Table. The
 assessor should review all relevant tests that have been done by the claimant's treating
 physician(s).
- 8.10 <u>Vascular Diseases Affecting the Extremities</u> (pp 196-198, AMA 4 Guides)
 Impairments due to upper or lower extremity peripheral vascular disease due to vascular trauma are better assessed using the Musculoskeletal Chapter of the AMA 4 Guides. This section should not be used.

8.11 Impairment scores from Table 13 Impairment of the Upper Extremity Due to Peripheral Vascular Disease (p 197, AMA 4 Guides) and Table 14 Impairment of the Lower Extremity Due to Peripheral Vascular Disease (p 198, AMA 4 Guides) must be converted to whole person impairments.

The Haematopoietic System

Introduction and approach to assessment

- 8.12 Chapter 7 of the AMA 4 Guides (pp 201-207) will be infrequently used in the motor accident context. The methods of impairment assessment suggested in the Chapter should be used.
- 8.13 Splenectomy is covered in this Chapter (p 205, AMA 4 Guides). A claimant with post-traumatic splenectomy should be assessed as having 3% whole person impairment.

The Visual System

Introduction and approach to assessment

- 8.14 The visual system should be assessed by an ophthalmologist. Chapter 8 of the AMA 4 Guides (pp 210-222) is adopted for the MAA Guidelines without significant change.
- 8.15 Impairment of vision should be measured with the injured person wearing their corrective spectacles or contact lenses, if it was normal for the injured person prior to the motor vehicle accident, or if the need for such spectacles has become necessary due to normal physiological changes to the refractive error either in distance or near vision. If, as a result of the injury, the injured person has been prescribed corrective spectacles and/or contact lenses for the first time, or different spectacles and/or contact lenses than those prescribed preinjury, the difference should be accounted for in the assessment of permanent impairment.
- 8.16 As suggested elsewhere in the MAA Guidelines, the ophthalmologist should perform all tests necessary for the assessment himself/herself rather than relying on tests done by the orthoptist or optometrist.
- 8.17 Visual impairment should be assessed by an ophthalmologist. An exception is made for clear cut visual field impairments that can be assessed as part of the Nervous System Chapter.

The Digestive System

Introduction and approach to assessment

- 8.18 Assessments should be performed using the methods outlined in Chapter 10 of the AMA 4 Guides (pp 235-248).
- 8.19 Tables 2 to 7 in Chapter 10 of the AMA 4 Guides (pp 239-247) give details of the components to be assessed. Examples are given that assist by describing illustrative cases. Note that splenectomy is discussed in the Haematopoietic System Chapter.

8.20 Table 7 (p 247, AMA 4 Guides): In classes 1 and 2 the first criterion must be present, together with the second or third criterion. In class 3 all three criteria must be present.

The Urinary and Reproductive Systems

Introduction and approach to assessment

- 8.21 In general, Chapter 11 of the AMA 4 Guides (pp 249-262) provides clear methods for assessment of impairment in these systems.
- 8.22 For male and female sexual dysfunction, objective pathology should be present for an impairment percentage to be given.

The Endocrine System

Introduction and approach to assessment

- 8.23 Chapter 12 of the AMA 4 Guides (pp 263-275) will be used occasionally to assess impairment following motor vehicle accidents. Each endocrine organ or system is listed separately.
- 8.24 Where an impairment class defines a range of whole person impairment percentages the assessor should define a specific percentage impairment within the range described by the class that best describes the clinical status of the claimant.
- 8.25 Where injury has resulted in fat necrosis in the mammary glands this should be assessed using Chapter 13 (pp 278-289, AMA 4 Guides) The Skin.

Specific Interpretation of the AMA Guides

8.26 Section 12.8 (p 275, AMA 4 Guides) with the title of Mammary Glands is superseded by the MAA Guidelines. Total loss of one or both mammary glands is deemed to be an impairment of greater than 10% of the whole person.

The Skin

Introduction and approach to assessment

- 8.27 Chapter 13 of the AMA 4 Guides (pp 278-289) refers to skin diseases generally. In the context of injury, sections 13.4 Disfigurement (p 279, AMA 4 Guides) and 13.5 Scars and Skin Grafts, are particularly relevant.
- 8.28 Disfigurement, scars and skin grafts may be assessed as causing significant permanent impairment when the skin condition causes limitation in performance of activities of daily living. Assessment should include a history that sets out any alterations in activities of daily living. The AMA 4 Guides (p 317) contains a Table of Activities of Daily Living.
- 8.29 A scar may be present and rated 0% whole person impairment.

Specific Interpretation of the AMA Guides

- 8.30 Table 2 (p 280, AMA 4 Guides) provides the method of classification of impairment due to skin disorders. Three components, namely signs and symptoms of skin disorder, limitation of activities of daily living and requirements for treatment define five classes of impairment. The assessing physician should derive a specific percentage impairment within the range described by the class that best describes the clinical status of the claimant. All three criteria must be present. Impairment values are whole person impairment.
- 8.31 When using Table 2 (p 280, AMA 4 Guides) the assessor is reminded to consider the skin as an organ. The effect of scarring (whether single or multiple) is to be considered as the total effect of the scar(s) on the organ system as it relates to the criteria in Table 2.
- 8.32 Criteria for facial impairment are listed on page 229 of the AMA 4 Guides. Table 4 (p 230 AMA 4 Guides) provides whole person impairment scores for specific facial disfigurement.
- 8.33 For the purpose of assessing fat necrosis, Chapter 13 The Skin (pp 277-289), may be used by analogy, where appropriate.
- 8.34 The **T**able for the **E**valuation of **M**inor **S**kin **I**mpairment (**TEMSKI**) (Table 8.1) is an extension of Table 2 (p 280, AMA 4 Guides). The TEMSKI divides Class 1 into 5 categories of impairment. When an assessor determines a skin disorder falls into Class 1, the assessor must assess the skin disorder in accordance with the **TEMSKI** criteria.
- 8.35 The **TEMSKI** is to be used in accordance with the principle of 'best fit'. The assessor must be satisfied that the criteria within the chosen category of impairment best reflect the skin disorder being assessed. The skin disorder should meet most, but does not need to meet all, of the criteria within the impairment category in order to satisfy the principle of 'best fit'. The assessor must provide detailed reasons as to why this category has been chosen over other categories.
- 8.36 Where there is a range of values in the TEMSKI categories, the assessor should use clinical judgment to determine the exact impairment value.

Table 8.1 Table for the Evaluation of Minor Skin Impairment (TEMSKI)

Criteria	0% WPI	1% WPI	2% WPI	3 – 4% WPI	5 – 9% WPI
Description of the scar(s) and/or skin condition(s)	Claimant is not conscious or is barely conscious of the scar(s) or skin condition	Claimant is conscious of the scar(s) or skin condition	Claimant is conscious of the scar(s) or skin condition	Claimant is conscious of the scar(s) or skin condition	Claimant is conscious of the scar(s) or skin condition
(shape, texture, colour)	Good colour match with surrounding skin and the scar(s) or skin condition is barely distinguishable	Some parts of the scar(s) or skin condition colour contrast with the surrounding skin as a result of pigmentary or other changes	Noticeable colour contrast of scar(s) or skin condition with surrounding skin as a result of pigmentary or other changes	Easily identifiable colour contrast of scar(s) or skin condition with surrounding skin as a result of pigmentary or other changes	Distinct colour contrast of scar(s) of skin condition with surrounding skin as a result of pigmentary or other changes
	Claimant is unable to easily locate the scar(s) or skin condition	Claimant is able to locate the scar(s) or skin condition	Claimant is able to easily locate the scar(s) or skin condition	Claimant is able to easily locate the scar(s) or skin condition	Claimant is able to easily locate the scar(s) or skin condition
	No trophic changes	Minimal trophic changes	Trophic changes evident to touch	Trophic changes evident to touch	Trophic changes are visible
	Any staple marks or suture marks are barely visible	Any staple marks or suture marks are visible	Any staple marks or suture marks are clearly visible	Any staple marks or suture marks are clearly visible	Any staple marks or suture marks are clearly visible
Location	Anatomic location of the scar(s) or skin condition is not clearly visible with usual clothing/hairstyle	Anatomic location of the scar(s) or skin condition is not usually visible with usual clothing/hairstyle	Anatomic location of the scar(s) or skin condition is usually visible with usual clothing/hairstyle	Anatomic location of the scar(s) or skin condition is usually visible with usual dothing/hairstyle	Anatomic location of the scar(s) or skin condition is usually and clearly visible with usual clothing/hairstyle
Contour	No contour effect	Minor contour effect	Contour defect visible	Contour defect easily visible	Contour defect easily visible
ADL / Treatment	No effect on any ADL	Negligible effect on any ADL	Minor limitation in the performance of few ADL	Minor limitation in the performance of few ADL AND exposure to chemical or physical agents (for example, sunlight, heat, cold etc) may temporarily increase limitation	Limitation in the performance of few ADL (IN ADDITION TO restriction in grooming and dressing) AND exposure to chemical or physical agents (for example, sunlight, heat, cold etc) may temporarily increase limitation or restriction
	No treatment, or intermittent treatment only, required	No treatment, or intermittent treatment only, required	No treatment, or intermittent treatment only, required	No treatment, or intermittent treatment only, required	No treatment, or intermittent treatment only, required
Adherence to underlying structures	No adherence	No adherence	No adherence	Adherence to No adherence No adherence Some adherence Some adherence Some adherence	Some adherence

This Table uses the principle of 'best fit'. You should assess the impairment to the whole skin system against each criteria and then determine which impairment category best fits (or describes) the impairment. A skin impairment will usually meet most, but does not need to meet all, criteria to 'best fit' a particular impairment category.

1 October 2007

55

Appendix 1

The first version of these Guidelines was developed for the NSW Motor Accidents Authority by a consortium comprising Dr Jim Stewart, Associate Professor Ian Cameron, Associate Professor Malcolm Sim and Professor Peter Disler. The bulk of the task was undertaken by seven clinical Reference Groups, whose members are listed below. Particular mention should be made of the extensive contributions of Dr Dwight Dowda, Professor Sydney Nade and Dr Julian Parmegiani. A number of Victorian clinicians with experience in the use of the AMA Second and Fourth Edition Guides have provided valuable assistance. They are Dr Neil Cullen, Dr Michael Epstein, Dr Peter Lothian, Dr Gary Speck, Dr Richard Stark and Dr Nigel Strauss. Dr Alan Rosen provided valuable comment on the Psychiatric Scale.

Upper extremity

Professor Sydney Nade (chair)
Professor Bill Marsden
Associate Professor Bruce Conolly
Dr Lyn March
Dr David Duckworth
Dr Jim Stewart
Dr Dwight Dowda
Associate Professor Ian Cameron

Lower extremity

Professor Sydney Nade (chair)
Professor Bill Marsden
Dr Ken Hume
Dr Lyn March
Dr Jim Stewart
Dr Dwight Dowda
Associate Professor Ian Cameron

Spine

Professor Sydney Nade (chair)
Dr Michael Ryan
Dr John Yeo
Dr Jim Stewart
Dr Dwight Dowda
Associate Professor Ian Cameron

Nervous system

Dr Stephen Buckley (chair)
Dr Peter Blum
Dr Ivan Lorenz
Dr Keith Lethlean
Dr Jim Stewart
Dr Dwight Dowda
Associate Professor Ian Cameron

ENT and scarring

Dr Ray Carroll (chair)
Dr Brian Williams
Dr Victor Zielinski
Dr Dwight Dowda
Associate Professor Ian Cameron

Mental and behavioural disorders

Dr Julian Parmegiani (chair)
Dr Yvonne Skinner
Dr Rod Milton
Dr Derek Lovell
Dr Jim Stewart
Dr Dwight Dowda
Associate Professor Ian Cameron

Other body systems

Associate Professor Ian Cameron (chair)
Dr Dwight Dowda
Dr Jim Stewart

TENDERS

Department of Commerce SUPPLIES AND SERVICES FOR THE PUBLIC SERVICE

Information in relation to the Department of Commerce proposed, current and awarded tenders is available on:

http://www.tenders.nsw.gov.au

PRIVATE ADVERTISEMENTS

COUNCIL NOTICES

ALBURY CITY COUNCIL

Roads Act 1993, Section 162

NOTICE is hereby given that Albury City Council, pursuant to section 162(1) of the Roads Act 1993, has named the following roads:

Eyre Court, Lawson Circuit Leichhardt Lane Oxley Way

These (4) roads are in a proposed subdivision on the north side of the intersection of Desmond Street and Vickers Road, Lavington. L. G.TOMICH, General Manager, Albury City Council, 553 Kiewa Street, Albury NSW 2640. [3356]

BLACKTOWN CITY COUNCIL

Roads Act 1993, Sections 10(1)

Notice of Dedication of Land as Public Road

NOTICE is hereby given by the Blacktown City Council that in pursuance of Section 10(1), Division 1 of Part 2 of the Roads Act 1993, the land described in the Schedule below is hereby dedicated as public road. Dated at Blacktown, 3 July 2007. RON MOORE, General Manager, Blacktown City Council, PO Box 63, Blacktown, N.S.W. 2148.

SCHEDULE

Lots 3, 4, 7 and 8, DP 1074067.

[3357]

BURWOOD COUNCIL

Roads Act 1993, Section 10

Dedication of Land as Public Road

BURWOOD COUNCIL gives notice that pursuant to section 10 of the Roads Act 1993, the land described in the Schedule is dedicated as public road. P. ROMANO, General Manager, Burwood Council, PO Box 240, Burwood NSW 1805.

SCHEDULE

Lot 51, DP 1090097 to be known as Bennett Street.

[3358]

HURSTVILLE CITY COUNCIL

Pesticide Use Notification Plan

PESTICIDES REGULATION 1995 states that NSW public authorities that use pesticides in outdoor public places must prepare a Pesticide Use Notification Plan and give notice to the public according to the plan.

Copies of the Hurstville City Council Pesticide Use Notification Plan are now available from Council, or can be viewed on our website www.hurstville.nsw.gov.au under "About Council" in the Plans and Reports section. VICTOR LAMPE, General Manager, Hurstville City Council, PO Box 205, Hurstville BC NSW 1481.

INVERELL SHIRE COUNCIL

Pesticide Use Notification Plan

PESTICIDES Regulation 1995 states that NSW public authorities who use pesticides in outdoor public places must prepare a notification plan in relation to such pesticide use and give notice to the public according to the plan.

Copies of Inverell Shire Council's Pesticide Use Notification Plan are now available from council, or from its website www.inverell-online.com.au. P. J. HENRY, General Manager, Inverell Shire Council, 144 Otho Street, Inverell NSW 2360.

MID-WESTERN REGIONAL COUNCIL

Roads Act 1993, Section 162

Naming of Public Roads – Prosperity Lane.

NOTICE is hereby given that in accordance with section 162 of the Roads Act 1993, as amended, Council has named the road shown hereunder:

Location Name

Road running west off Barneys Reef Road, Gulgong.

Prosperity Lane.

WARWICK BENNETT, General Manager, PO Box 156, 86 Market Street, Mudgee NSW 2850, tel.: (02) 6378 2850. [3361]

MURRUMBIDGEE SHIRE COUNCIL

Pesticide Use Notification Plan

MURRUMBIDGEE SHIRE COUNCIL has finalised its Pesticide Use Notification Plan as required by, and in accordance with, the Pesticides Amendment (Notification) Regulation 2005. The plan sets out how the plan will operate in Murrumbidgee Shire Council's area.

The Plan may be viewed at Council's office, 21 Carrington Street, Darlington Point or at www.murrumbidgeeshire.com. au. P. J. GOODSALL, General Manager, Murrumbidgee Shire Council, PO Box 5, Darlington Point NSW 2706, tel.: (02) 6968 4166.

PALERANG COUNCIL

Erratum

THE notice published in the *New South Wales Government Gazette* of 28 October 2005, under Palerang Council has been withdrawn and the following notice replaces it:

PALERANG COUNCIL

Local Government Act 1993

Land Acquisition (Just Terms Compensation) Act 1991

Notice of Compulsory Acquisition of Land

PALERANG COUNCIL declares with the approval of His Excellency the Lieutenant Governor, that the land described in Schedule A below, excluding any mines or deposits of minerals in the land, is acquired by compulsory process in accordance with the provisions of the Land Acquisition (Just Terms Compensation) Act 1991, for the purposes of sewage

treatment. Dated at Bungendore this 29th day of June 2007. PETER BASCOMB, General Manager, Palerang Council, PO Box 348, Bungendore NSW 2621.

SCHEDULE A

Lot 10, DP 111968.

[3363]

PITTWATER COUNCIL

Roads Act 1993, Section 16

Notice of Dedication of Public Roads

NOTICE is given that pursuant to section 16 of the Roads Act 1993 the land set aside for the purposes of road access that was left in a plan of subdivision effected before 1 January 1907 as listed in the schedules below is vested in the name of Pittwater Council and dedicated Public Road. M. FERGUSON, General Manager, Pittwater Council, PO Box 882, Mona Vale NSW 1660.

SCHEDULE

That section of Queens Avenue between Elizabeth Street and Therry Street, Avalon being residue road shown on 1041(L) March 1881.

SCHEDULE

That part of Shore Brace Road, Avalon from the intersection of Cabarita Road to the foreshore of Pittwater to the east and that section of Shore Brace Road, Avalon from the intersection of Riverview Road to the foreshore of Pittwater to the west being residue road shown on 1041(L) March 1881.

PORT MACQUARIE-HASTINGS COUNCIL

Erratum

THE Schedule included in the Notice which appeared in the NSW Government Gazette No 76 folio 3712 published 8 June 2007 contained an inaccurate description of the road to be named. The description contained in the Schedule of this Erratum corrects that error. B. SMITH, General Manager, Port Macquarie-Hastings Council, PO Box 84, Port Macquarie NSW 2444.

SCHEDULE

Public road commencing between 27 and 29 Admirals Circle at Laurieton and running approximately 130 metres in a south westerly direction at the rear of 29 to 37 Admirals Circle at Laurieton is hereby named Crows Nest Close.

[3365]

SHELLHARBOUR CITY COUNCIL

Roads Act 1993, Section 162

Naming of Public Roads

UNDER section 162 of the Roads Act 1993, Shellharbour City Council has named the following roads:

Location

Name

Stage 6 estate off Killalea Drive, Shell Cove.

Fairways Drive
Knoll Drive
The Links Drive
Muirfield Avenue
Turnberry Close
St Andrews Parkway
Troon Avenue
Augusta Parkway
Pine Valley Way
Horizons Avenue
Bonville Parkway
National Avenue
Moonah Place
Glades Parkway
Laguna Close

[3367]

Authorised by resolution of the Council on 17 April 2007. BRIAN A. WEIR, General Manager, Shellharbour City Council, PO Box 155, Shellharbour City Centre NSW 2529.

TWEED SHIRE COUNCIL

Roads Act 1993

Land Acquisition (Just Terms Compensation) Act 1991

Notice of Compulsory Acquisition of Land

TWEED SHIRE COUNCIL declares, with the approval of Her Excellency the Governor, that the land described in the Schedule below, excluding any mines or deposits of minerals in the land, is acquired by compulsory process in accordance with the provisions of the Land Acquisition (Just Terms Compensation) Act 1991, for the purpose of refurbishment and upgrade of Bray Park Weir. Dated at Murwillumbah, this 13th day of February 2007. MIKE RAYNER, General Manager, Tweed Shire Council, PO Box 816, Murwillumbah NSW 2484.

SCHEDULE

Lot 1, DP 1092651 and Lot 2, DP 1092652.

THE COUNCIL OF THE CITY OF SYDNEY

Local Government Act 1993, Section 713

Sale of Land for Unpaid Rates and Charges

NOTICE is hereby given to the persons named hereunder, that the Council of the City of Sydney has resolved in pursuance of section 713 of the Local Government Act 1993, to sell the land described hereunder of which the persons named are known to the Council to be the owners or to have an interest in the land on which the amount of rates in each case as at 18 October 2007, is due:

Owners or person having interest in Land	Description of Land	Amount of Rates (including extra charges overdue for more than 5 years)	other Rates	Total
(a)	(b)	(c) \$	(d) \$	(e) \$
The Estate of Late Bridget Edgley and The Estate of Late Louise Edgley.	Lot 1, DP 811986, 45A Cooper Street, Surry Hills NSW 2010, Parish Alexandria, County Cumberland.	13,773.97	6,384.88	20,158.85
The Estate of Late Thomas Day.	5010 U/L Adj 79 John Street, Pyrmont NSW 2009, Parish St Andrew, County Cumberland.	13,708.50	6,378.81	20,087.31
The Estate of Late Bridget Edgley and The Estate of Late Louise Edgley.	Lot 2, DP 811986, 30 Holt Street, Surry Hills NSW 2010, Parish Alexandria, County Cumberland.	13,619.53	6,379.69	19,999.22
The Estate of Late Margaret Iredale.	Lot 1, DP 724851, 81A Union Street, Newtown NSW 2042, Parish Petersham, County Cumberland.	13,362.16	5,528.32	18,890.48
The Estate of Late Lewis Gordon.	19A Church Street, Camperdown NSW 2050, Parish Petersham, County Cumberland.	13,378.80	5,464.45	18,843.25
The Estate of Late William Smart.	Lot 1, DP 135294, 7A Sherbrooke Street, Darlinghurst, Parish Alexandria, County Cumberland.	13,373.64	5,465.49	18,839.13
The Estate of Late James Henning.	31A Oxford Street, Surry Hills NSW 2010, Parish Alexandria, County Cumberland.	11,823.18	6,168.45	17,991.63
The Estate of Late Ebenezer Beaumont.	33A Oxford Street, Surry Hills NSW 2010, Parish Alexandria, County Cumberland.	11,823.18	6,168.45	17,991.63

In default of payment to the Council of the amount stated in Column (e) above and any other rates (including extra charges) becoming due and payable after this notice or any arrangements satisfactory to the Council for payment of all such rates being entered into by the rateable person before the time fixed for the sale, the said land will be offered for sale by public auction by Colliers International, at Angel Place Conference Centre, Mezzanine Level, 123 Pitt Street, Sydney NSW 2000, on Thursday, 18 October 2007, at 10:30 a.m. THE COUNCIL OF THE CITY OF SYDNEY, 456 Kent Street, Sydney NSW 2000.

ESTATE NOTICES

NOTICE of intended distribution of estate. – Any person having any claim upon the estate of THOR RICKARD GUNNAR SUNDELL (in the Will called Thor Gunnar Rickard Sundell) late of Pyrmont, retired company director, who died on 23 December 2006, must send particulars of the claim to the executor, James Ralph Sundell c/o Ebsworth & Ebsworth, Solicitors, 126 Phillip Street, Sydney within one calendar month from the publication of this Notice. After that time the assets of the estate may be conveyed and distributed having regard only to the claims of which at the time of distribution the executor has notice. Probate was granted in New South Wales on 3 July 2007. EBSWORTH & EBSWORTH, Solicitors, 126 Phillip Street, Sydney, tel.: (02) 9234 2376.

NOTICE of intended distribution of estate. – Any person having any claim upon the estate of ANNUNZIATA VACCARELLA late of Bexley in the State of New South Wales, who died on 4 May 2007, must send particulars of his/her claim to the Executor C/- Mercuri & Co, Solicitors, PO Box 719, Rozelle NSW 2039 (DX 21014 Drummoyne) within one (1) calendar month from publication of this notice. After that time the Executor may distribute the assets of the estate having regard only to the claims of which at the time of distribution they have notice. Probate was granted in New South Wales on 2 July 2007. MERCURI & CO, Solicitors, PO Box 719, Rozelle NSW 2039 (DX 21014 Drummoyne), tel.: (02) 9818 8375.

NOTICE of intended distribution of estate. – Any person having any claim upon the Estate of ENID MERLE ALLEN late of Castle Hill, Widow who died on 18 March, 2007, must send particulars of the claim to the Executor, Gary Desmond Lynch, at c/- FRANK M. DEANE & CO. (in association with Adams Raves Marsh & Co)., Solicitors, Level 9, 227 Elizabeth Street, Sydney 2000 (DX 255 Sydney) within one calendar month from publication of this Notice. After that time, the assets of the Estate will be distributed having regard only to the claims of which at the time of distribution the executor has notice. Probate was granted in New South Wales on 15 June, 2007. FRANK M. DEANE & CO. (in association with Adams Raves Marsh & Co)., Solicitors, Level 9, 227 Elizabeth Street, Sydney 2000 (DX 255 Sydney), tel.: (02) 9264 3066. [3371]

NOTICE of intended distribution of estate. – Any person having any claim upon the Estate of PHYLLIS IVY HAY late of 22 Eastern Avenue, Kensington in the State of New South Wales, who died on 6 May 2007 must send particulars of their claim to the Executor Jill Irene Brown care of Simpson & Co, Solicitors, 103A Anzac Parade, Kensington 2033 within one calendar month from publication of this notice. After that time, the assets of the estate and the property may be conveyed and distributed having regard only to the claims of which at the time of conveyance or distribution the executor has notice. Probate was granted in New South Wales on 29 June 2007. SIMPSON & CO, Solicitors, 103A Anzac Parade, KENSINGTON 2033, tel.: 9662 4381, P.O. Box 340, KENSINGTON 1465.

NOTICE of intended distribution of estate.—Any person having any claim upon the estate of MARY CONSTANTINOUDI late of 18 Rawson Road, Fairfield West, in the State of New South Wales, home duties, who died on 28th March, 2007 must send particulars of his/her claim to the executors, Anthea Cassimatis and Costandina Constantinoudis also known as Tina Constantinoudi c.o. C. P. White & Sons (Burwood), Solicitors, 15 Belmore Street, Burwood, NSW 2134 within one calendar month from publication of this notice. After that time the assets of the estate may be conveyed and distributed having regard only to the claims of which at the time of conveyance or distribution the executors have notice. Probate was granted in New South Wales on 12th June, 2007. C. P. WHITE & SONS, Solicitors, 15 Burwood Street, Burwood, NSW 2134 (DX 8550, Burwood), tel.: (02) 9744 2198.

[3373]

NOTICE of intended distribution of estate – Any person having any claim upon the estate of AMY LILLIAN HEGGARTY, late of Erina, in the State of New South Wales, who died on 25 April 2007, must send particulars of his claim to the Executor, John Francis Newnham, care of Newnhams Solicitors, 122 Castlereagh Street, Sydney, within one calendar month from publication of this notice. After that time the Executor may distribute the assets of the estate having regard only to the claims of which at the time of distribution he has notice. Probate was granted in New South Wales on 25 June 2007. NEWNHAMS, Solicitors, 7th Floor, Highmount House, 122 Castlereagh Street, Sydney, NSW 2000 (DX665, Sydney), tel.: (02) 9264 7788. Reference: BLM:ME:5964.

OTHER NOTICES

IN THE LOCAL COURT OF NEW SOUTH WALES, LITHGOW FILE 89/05 Ceedive Pty Ltd –v- Donald Francis TIMMS. On 21st July 2007, unless the Writ for Levy of Property is previously satisfied, the Sheriff will cause to be sold by public auction at Century 21 Lithgow auction rooms, 166 Main Street, Lithgow NSW on the hour 2:00pm all the right, title and interest of Donald Francis Timms, the judgment debtor herein, of, in and to: All the right, title and interest of the said judgment debtor of, and to all the piece of land situated at Lot 22 DP 633083 (Folio Identifier 22/633083) the address of such being 542 Portland Road, Cullen Bullen and being land with a shed. Intending purchasers should make their own searches and enquiries. SERGEANT DARREN WOODS, Officer-in-Charge, Bathurst Sheriff's Office.

[3375]

Authorised to be printed ROBERT J. GALLAGHER, Government Printer.