

Government Gazette

OF THE STATE OF NEW SOUTH WALES

Number 92 Friday, 25 July 2008

Published under authority by Government Advertising

LEGISLATION

Proclamations



Commencement Proclamation

under the

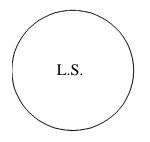
Motor Accidents Compensation Amendment (Claims and Dispute Resolution) Act 2007 No 95

MARIE BASHIR, Governor

I, Professor Marie Bashir AC, CVO, Governor of the State of New South Wales, with the advice of the Executive Council, and in pursuance of section 2 of the *Motor Accidents Compensation Amendment (Claims and Dispute Resolution) Act 2007*, do, by this my Proclamation, appoint 1 October 2008 as the day on which that Act commences.

Signed and sealed at Sydney, this 23rd day of July 2008.

By Her Excellency's Command,



ERIC ROOZENDAAL, M.L.C., Acting Minister Assisting the Minister for Finance GOD SAVE THE QUEEN!

s2008-242-30.d02 Page 1



Proclamation

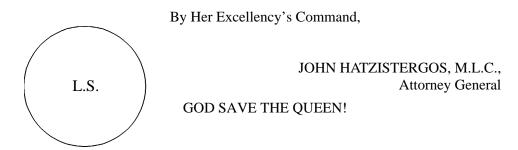
under the

Roman Catholic Church Communities' Lands Act 1942

MARIE BASHIR, Governor

I, Professor Marie Bashir AC, CVO, Governor of the State of New South Wales, with the advice of the Executive Council, and in pursuance of section 2 (2) of the *Roman Catholic Church Communities' Lands Act 1942*, do, by this my Proclamation, add the canonical name "Religious Sisters of Mercy of Alma." to Column 1 of Schedule 2 to that Act, and add to Column 2 of that Schedule opposite that name the corporate name "The Trustees of the Religious Sisters of Mercy of Alma.".

Signed and sealed at Sydney, this 16th day of July 2008.



Explanatory note

Schedule 2 to the *Roman Catholic Church Communities' Lands Act 1942* contains canonical and corporate names of certain Roman Catholic orders, congregations, communities, associations and societies. By virtue of being listed in that Schedule, each organisation is a community as defined in the Act and, by virtue of that Act, the trustees of the community land for each community become a body corporate and acquire the powers conferred by the Act in relation to property held by them.

The object of this Proclamation is to add the Religious Sisters of Mercy of Alma and the corporate name of the trustees of that community to Schedule 2 to the Act.

s2008-218-22.d02 Page 1



Commencement Proclamation

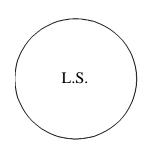
under the

Surveillance Devices Act 2007 No 64

MARIE BASHIR, Governor

I, Professor Marie Bashir AC, CVO, Governor of the State of New South Wales, with the advice of the Executive Council, and in pursuance of section 2 of the *Surveillance Devices Act* 2007, do, by this my Proclamation, appoint 1 August 2008 as the day on which that Act commences.

Signed and sealed at Sydney, this 23rd day of July 2008.



By Her Excellency's Command,

JOHN HATZISTERGOS, M.L.C., Attorney General

GOD SAVE THE QUEEN!

Explanatory note

The object of this Proclamation is to commence the Surveillance Devices Act 2007 (the 2007 Act). The commencement of section 8 of the 2007 Act also commences amendments made to the Children and Young Persons (Care and Protection) Act 1998 and the 2007 Act by Schedules 2 and 20, respectively, of the Courts and Crimes Legislation Amendment Act 2008 relating to the installation, use and maintenance of optical surveillance devices.

s2008-269-19.d04 Page 1

Regulations



Children (Protection and Parental Responsibility) Regulation 2008

under the

Children (Protection and Parental Responsibility) Act 1997

Her Excellency the Governor, with the advice of the Executive Council, has made the following Regulation under the *Children (Protection and Parental Responsibility) Act 1997.*

JOHN HATZISTERGOS, M.L.C., Attorney General

Explanatory note

The object of this Regulation is to remake, with minor changes, the provisions of the *Children (Protection and Parental Responsibility) Regulation 2003* which is repealed on 1 September 2008 by section 10 (2) of the *Subordinate Legislation Act 1989*.

This Regulation makes provision with respect to the following:

- (a) undertakings given under the *Children (Protection and Parental Responsibility) Act* 1997 (the Act) (clauses 4–6),
- (b) counselling services (clause 7),
- (c) protocols about the way functions conferred on police officers and other persons under Part 3 of the Act are to be exercised (clause 8),
- (d) records to be made by police officers who remove children from public places and escort them to other places (clause 9),
- (e) savings and formal matters (clauses 1–3 and 10).

This Regulation is made under the *Children (Protection and Parental Responsibility) Act* 1997, including sections 26 (2) and 46 (the general regulation-making power).

This Regulation comprises or relates to matters set out in Schedule 3 to the *Subordinate Legislation Act 1989*, namely matters that are not likely to impose an appreciable burden, cost or disadvantage on any sector of the public.

s2008-015-30.d08 Page 1

Children (Protection and Parental Responsibility) Regulation 2008

Contents

		гауе			
Preliminary					
1	Name of Regulation	3			
2	Commencement	3			
3	Interpretation	3			
Par	ental responsibility				
4	Enforcement of undertakings	4			
5	Forfeiture of security for undertakings	4			
6	Refund of security for undertakings	4			
7	Counselling	4			
Wel	lfare of children in public places				
8	Departmental protocols	5			
9	Records	5			
Miscellaneous					
10	Savings	7			
	1 2 3 Par 4 5 6 7 We 8 9 Mis	1 Name of Regulation 2 Commencement 3 Interpretation Parental responsibility 4 Enforcement of undertakings 5 Forfeiture of security for undertakings 6 Refund of security for undertakings 7 Counselling Welfare of children in public places 8 Departmental protocols 9 Records Miscellaneous			

Children (Protection and Parental Responsibility) Regulation 2008

Clause 1

Preliminary

Part 1

Children (Protection and Parental Responsibility) Regulation 2008

under the

Children (Protection and Parental Responsibility) Act 1997

Part 1 Preliminary

1 Name of Regulation

This Regulation is the *Children (Protection and Parental Responsibility) Regulation 2008.*

2 Commencement

This Regulation commences on 1 September 2008.

Note. This Regulation replaces the *Children (Protection and Parental Responsibility) Regulation 2003* which is repealed on 1 September 2008 by section 10 (2) of the *Subordinate Legislation Act 1989*.

3 Interpretation

(1) In this Regulation:

the Act means the Children (Protection and Parental Responsibility) Act 1997.

(2) Notes included in this Regulation do not form part of this Regulation.

Clause 4 Children (Protection and Parental Responsibility) Regulation 2008

Part 2 Parental responsibility

Part 2 Parental responsibility

4 Enforcement of undertakings

A court may use any information available to the court that it considers to be reliable to determine whether a parent or child should be required to attend before the court for failing to comply with an undertaking under Part 2 of the Act.

5 Forfeiture of security for undertakings

A court is not to forfeit any part of the security given by a parent under section 9 of the Act unless:

- (a) the parent is present before the court and has had an opportunity to be heard, or
- (b) a notice to show cause why the security should not be forfeited has first been given personally or by post to the parent and the parent has had an opportunity to show such cause.

6 Refund of security for undertakings

Security given by a person under Part 2 of the Act is to be refunded to the person at the end of the period of the undertaking concerned unless it appears to the court, from any information available to the court at the end of the period, that the person has failed to comply with the undertaking.

7 Counselling

- (1) Before a court requires a person to undergo counselling under Part 2 of the Act, the court must:
 - (a) identify an appropriate professional counsellor or body having counselling facilities to provide the counselling, and
 - (b) ascertain from the counsellor or a person representing the body whether or not the counsellor or body is able to provide, and consents to being nominated by the court as the provider of, the counselling, and
 - (c) determine whether the person will be charged a fee in respect of the counselling and, if a fee is payable, whether the person has the financial capacity to pay the fee or is eligible for government assistance in relation to the provision of the counselling.
- (2) A court is not to require a person to undergo counselling if, in the opinion of the court, the person would suffer undue financial hardship as a consequence of undergoing the counselling.

Children (Protection and Parental Responsibility) Regulation 2008

Clause 8

Welfare of children in public places

Part 3

Part 3 Welfare of children in public places

8 Departmental protocols

- (1) Protocols may be entered into by the Commissioner of Police and the Director-General of the Department of Community Services regarding the exercise of functions conferred on police officers and other persons under Part 3 of the Act.
- (2) Any such protocol is subject to the provisions of the Act and this Regulation.
- (3) A protocol may be amended, revoked or replaced from time to time.
- (4) A police officer or other person on whom a function is conferred under Part 3 of the Act must as far as practicable exercise the function in conformity with any relevant protocol. However, a failure to comply with a protocol does not invalidate anything done or omitted to be done by the police officer or person.

9 Records

- (1) A police officer who removes a person from a public place under Part 3 of the Act is to make a record of the following particulars:
 - (a) if known to the officer, the person's name and age,
 - (b) if the person expresses any wishes or feelings in relation to the place to which the person is to be escorted under section 22 of the Act—the wishes or feelings expressed,
 - (c) the address of the public place from which the person was
 - (d) the reason why the person was removed from the public place,
 - (e) if he or she arranges for another police officer to escort the person under section 19 (2) or 22 (1) of the Act—the name of that police officer.
- (2) A police officer who removes a person from a public place under Part 3 of the Act or, if another police officer escorts the person in accordance with arrangements made under section 19 (2) or 22 (1) of the Act, the police officer who escorts the person, is to make a record of the following particulars:
 - (a) if the person is escorted to and left at the residence of a parent or the person's care residence—the name of the parent and the address of the parent's residence or the address of the care residence (as the case may require),

Clause 9 Children (Protection and Parental Responsibility) Regulation 2008

Part 3 Welfare of children in public places

- (b) if the person is escorted to and left at the residence of a close relative—the name of the relative and the address of the residence,
- (c) if the person is left at the residence of a parent or close relative in the care of a person other than the parent or close relative—the name of the person in whose care he or she is left,
- (d) if the person is placed in the care of the Director-General of the Department of Community Services—the name of the person with whom the person is placed,
- (e) if the person is placed in the care of an approved person—the name and address of that person,
- (f) if for any reason the police officer was unable to escort the person to, or leave the person at, a residence of a parent or the person's care residence or the residence of a close relative (or was unable to arrange for another police officer to do so)—the reason.

Children (Protection and Parental Responsibility) Regulation 2008

Clause 10

Miscellaneous

Part 4

Part 4 Miscellaneous

10 Savings

Any act, matter or thing that, immediately before the repeal of the *Children (Protection and Parental Responsibility) Regulation 2003*, had effect under that Regulation continues to have effect under this Regulation.



Justices of the Peace Amendment (Code of Conduct) Regulation 2008

under the

Justices of the Peace Act 2002

Her Excellency the Governor, with the advice of the Executive Council, has made the following Regulation under the *Justices of the Peace Act 2002*.

JOHN HATZISTERGOS, M.L.C., Attorney General

Explanatory note

The object of this Regulation is to prescribe a code of conduct for justices of the peace appointed under the *Justices of the Peace Act 2002*.

This Regulation is made under the *Justices of the Peace Act* 2002, including section 8 (3) and section 14 (the general regulation-making power).

s2008-252-30.d04 Page 1

Clause 1

Justices of the Peace Amendment (Code of Conduct) Regulation 2008

Justices of the Peace Amendment (Code of Conduct) Regulation 2008

under the

Justices of the Peace Act 2002

1 Name of Regulation

This Regulation is the Justices of the Peace Amendment (Code of Conduct) Regulation 2008.

2 Commencement

This Regulation commences on 1 August 2008.

3 Amendment of Justices of the Peace Regulation 2003

The *Justices of the Peace Regulation 2003* is amended by inserting after clause 5:

5A Code of conduct

For the purposes of section 8 (3) of the Act, the code of conduct called *Code of Conduct for Justices of the Peace in NSW*, as published in the Gazette on 1 August 2008, is prescribed.

Code of Conduct for Justices of the Peace in NSW



This code establishes acceptable standards of conduct for Justices of the Peace (JPs) appointed in New South Wales under the *Justices of the Peace Act 2002*.

Access to services

- A JP must not unreasonably refuse to provide JP services and must treat all persons seeking JP services with courtesy, dignity and respect.
- 2) A JP must deal with requests for JP services in a timely manner.

Conduct and integrity

- A JP must not engage in dishonest activities or conduct themselves in such a way as to bring the office of JP into disrepute.
- 4) A JP must keep safe and must not reveal information which is private, confidential or commercially-sensitive and which the JP has obtained when providing JP services, unless authorised by law.
- 5) A JP must remain independent and impartial when providing JP services.
- 6) If a JP has a personal, family, financial or business interest in a matter before them, the JP must disclose the interest to the person seeking JP services or decline to provide JP services in that matter.
- 7) If a JP's term of appointment expires and the JP has not been reappointed or the appointment has been revoked by the Governor of NSW, the JP must immediately cease providing JP services.

Financial and personal benefit

- A JP must not charge a fee or accept a gift for providing JP services.
- 9) A JP must not use the title of JP to advance or appear to advance his/her own business, commercial or personal interests, but a JP may use the title of JP after his or her name on a business card or letterhead.

Knowledge and competence

- 10) A JP must be familiar with and follow the instructions for JP services outlined in the JP Handbook. The latest version of the JP Handbook is available at the website www.jp.nsw.gov.au.
- 11) When providing JP services, a JP must clearly record his/her current JP registration number with his/her full name and signature on the document.
- 12) A JP must never witness a document unless the JP is satisfied as to the identity of the person and the JP has seen the person sign the document in the JP's presence.
- 13) Where an Act of Parliament provides that a declaration or instrument be signed or attested by a JP, the JP must do so in accordance with any instructions under that Act and any requirements on the declaration or instrument.
- 14) A JP must not offer legal advice in his or her capacity as a JP.

Notifications

- 15) A JP must notify the Attorney General's Department of NSW in writing as soon as practicable of:
 - a) being convicted of a criminal offence
 - b) being found to have acted dishonestly by any court or tribunal
 - becoming bankrupt or applying for relief of a similar nature
 - d) being disqualified from being involved in the management of any company under the Corporations Act 2001.
- 16) A JP must provide written notification to the Attorney General's Department of NSW of a change of his/her:
 - a) name
 - b) postal and/or email address
 - c) telephone number on which the JP can be contacted in relation to JP services.

© State of New South Wales through the Attorney General's Department June 2008. You may freely deal with this work for any purpose other than for profit. For more information email jp@agd.nsw.gov.au, phone (02) 8688 7487 or visit www.jp.nsw.gov.au.

Issued under the Justices of the Peace Regulation 2003



Public Authorities (Financial Arrangements) Amendment (Eraring Energy) Regulation 2008

under the

Public Authorities (Financial Arrangements) Act 1987

Her Excellency the Governor, with the advice of the Executive Council, has made the following Regulation under the *Public Authorities (Financial Arrangements) Act* 1987.

MICHAEL COSTA, M.L.C.,

Treasurer

Explanatory note

The object of this Regulation is to confer additional investment powers on Eraring Energy and to confer certain investment powers on any subsidiary of Eraring Energy.

This Regulation is made under the *Public Authorities (Financial Arrangements) Act 1987*, including sections 24 and 43 (the general regulation-making power).

s2008-280-42.d03 Page 1

Clause 1

Public Authorities (Financial Arrangements) Amendment (Eraring Energy) Regulation 2008

Public Authorities (Financial Arrangements) Amendment (Eraring Energy) Regulation 2008

under the

Public Authorities (Financial Arrangements) Act 1987

1 Name of Regulation

This Regulation is the *Public Authorities (Financial Arrangements)* Amendment (Eraring Energy) Regulation 2008.

2 Amendment of Public Authorities (Financial Arrangements) Regulation 2005

The *Public Authorities (Financial Arrangements) Regulation 2005* is amended as set out in Schedule 1.

Public Authorities (Financial Arrangements) Amendment (Eraring Energy) Regulation 2008

Amendments Schedule 1

Schedule 1 Amendments

(Clause 2)

[1] Schedule 3 Authorities having Part 3 investment powers

Insert "(except for such funds in respect of Eraring Energy as are referred to in Schedule 4) and any subsidiary of Eraring Energy" after "Eraring Energy".

[2] Schedule 4 Authorities having Part 4 investment powers

Insert in alphabetical order:

Eraring Energy, in respect of such funds of or under the control of Eraring Energy as are determined by the Treasurer

OFFICIAL NOTICES

Appointments

ART GALLERY OF NEW SOUTH WALES ACT 1980

Appointment of Trustee

Art Gallery of New South Wales Trust

HER Excellency the Governor, with the advice of the Executive Council, has approved, pursuant to Section 6 of the Art Gallery of New South Wales Act 1980, the following person being appointed as trustee of the Art Gallery of New South Wales Trust from 16 July 2008 to 31 December 2010:

(i) Elenora TRIGUBOFF (new appointment)

FRANK SARTOR, M.P., Minister for Planning Minister for Redfern Waterloo Minister for the Arts

HE UNIVERSITY OF NEW SOUTH WALES ACT 1989

Notification of Appointment to the Council

I, John Hatzistergos, Acting Minister for Education and Training, in pursuance of sections 9(1)(b) and 9(3) of the University of New South Wales Act 1989, appoint the following persons as members of the Council of the University of New South Wales:

• Mr Paul Pearce MP - for a term of office expiring on 30 June 2012

• The Hon Susan Ryan - for a term of office expiring on 30 June 2010

JOHN HATZISTERGOS, M.L.C., Acting Minister for Education and Training

Department of Lands

DUBBO OFFICE

142 Brisbane Street (PO Box 865), Dubbo NSW 2830 Phone: (02) 6883 3300 Fax: (02) 6882 6920

ROADS ACT 1993

ORDER

Transfer of a Crown Road to a Council

IN pursuance of the provisions of section 151, Roads Act 1993, the Crown road specified in Schedules 1 is transferred to the Roads Authority specified in Schedules 2 hereunder, as from the date of publication of this notice and as from that date, the road specified in Schedules 1 ceases to be a Crown road.

TONY KELLY, M.L.C., Minister for Lands

SCHEDULE 1

The Crown public road between Lots 1 and 3, DP 752881, Parish of Grayrigg, County of Flinders, known as Trethowans Road.

SCHEDULE 2

Road Authority: Bogan Shire Council.

File No.: W408911. Council's Reference: KD.

SCHEDULE 1

The Crown public road within Lot 103, DP 555403, Parish of Caledonia, County of Lincoln.

SCHEDULE 2

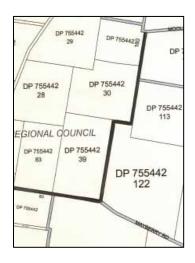
Road Authority: Dubbo City Council.

File No.: W393982.

Council's Reference: RR12.1, 918.06 SC.AF.

SCHEDULE 1

The Crown public road through Lot 83, DP 755442; south and east of Lots 39 and 30 in DP 755442; east of Lot 180, DP 755442, Parish of Moolarben, County of Phillip.



SCHEDULE 2

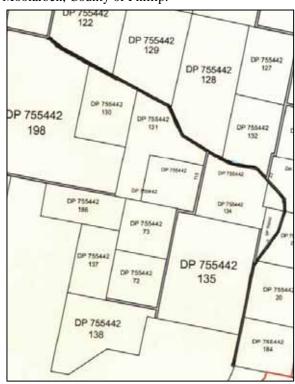
Road Authority: Mid-Western Regional Council.

File No.: W406915.

Council's Reference: Moolarben Rd.

SCHEDULE 1

The Crown public road north east of Lots 198, 130 and 131 in DP 755442, north and north east of Lot 134, DP 755442; through Lots 23 and 24 in DP 755442; west and north west of Lot 20, DP 755442; west of Lot 184 in DP 755442, Parish of Moolarben, County of Phillip.



SCHEDULE 2


Road Authority: Mid-Western Regional Council.

File No.: W406915.

Council's Reference: Mayberry Rd.

SCHEDULE 1

The Crown public road south of Lots 18 and 29, DP 251503 and intersection of abovementioned road and the Council road on the south western boundary of Lot 29, DP 251503, Parish of Moolarben, County of Phillip.



SCHEDULE 2


Road Authority: Mid-Western Regional Council.

File No.: W406915.

Council's Reference: Winchester Crescent.

SCHEDULE 1

The Crown public road north of Lot 14, DP 253765 and intersection of abovementioned road and the Council road on the eastern end of Lot 14, DP 253765, Parish of Moolarben, County of Phillip.



SCHEDULE 2

Road Authority: Mid-Western Regional Council.

File No.: W406915.

Council's Reference: Maiala Rd.

GRAFTON OFFICE

76 Victoria Street (Locked Bag 10), Grafton NSW 2460 Phone: (02) 6640 3400 Fax: (02) 6642 5375

APPOINTMENT OF TRUST BOARD MEMBERS

PURSUANT to section 93 of the Crown Lands Act 1989, the persons whose names are specified in Column 1 of the Schedules hereunder, are appointed for the terms of office specified, as members of the trust board for the reserve trust specified opposite thereto in Column 2, which has been established and appointed as trustee of the reserve referred to opposite thereto in Column 3 of the Schedules.

TONY KELLY, M.L.C., Minister for Lands

SCHEDULE 1

Column 1 Column 3 Column 2 Wayne Kingsford Dorrigo Dedication No.: 540031. **BURLEY** Showground and Public Purpose: Showground Public Recreation and public recreation. (re-appointment), Marie Patricia Trust. Notified: 27 July 1956. File No.: GF80 R 194/5. **STEELE** (re-appointment), Laurie Ann DARBY (re-appointment).

Term of Office

For a term commencing the date of this notice and expiring 24 July 2013.

SCHEDULE 2

Column 3

Reserve No.: 89178.

Public Purpose: Public hall.

Notified: 11 April 1974.

File No.: GF81 R 364/2.

Column 1 Column 2 Karen Tuntable Creek ALEXANDER Public Hall. (new member), Lina SVENSSON (new member), Peter Francis **BRENNAN** (new member), Lisa Robyn LARSEN (new member), Anthony Blake RODEN (re-appointment), Kenneth George BUCKIE (new member). Peter Wayne LARSEN (re-appointment).

Term of Office

For a term commencing the date of this notice and expiring 31 July 2013.

ADDITION TO RESERVED CROWN LAND

PURSUANT to section 88 of the Crown Lands Act 1989, the Crown Land specified in Column 1 of the Schedule hereunder, is added to the reserved land specified opposite thereto in Column 2 of the Schedule.

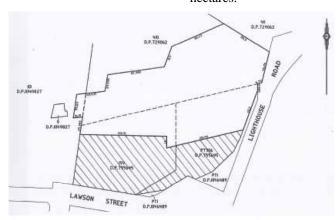
TONY KELLY, M.L.C., Minister for Lands

SCHEDULE

Column 2

Column 1
Land District: Lismore.
Local Government Area:
Byron Shire Council.
Locality: Byron Bay.
Lot PT 2, DP No. 1046489,
Parish Byron,
County Rous;
Lot PT 159, DP No. 755695,
Parish Byron,
County Rous,
Shown by black edging on
the diagram hereunder.
Area: 1.621 hectares.
File No.: GF82 R 60/1.

Reserve No.: 49122. Public Purpose: Public recreation and preservation of native flora. Notified: 30 July 1913. Lot 12, DP No. 111263, Parish Byron, County Rous; Lot 7009, DP No. 1026798, Parish Byron, County Rous; Lot 13, DP No. 112794. Parish Byron, County Rous; Lot PT 410, DP No. 729062, Parish Byron, County Rous; Lot 10, section 62, DP No. 758207, Parish Byron, County Rous; Lot 8, DP No. 112111, Parish Byron, County Rous; Lot 3, DP No. 248009, Parish Byron, County Rous; Lot 4, DP No. 248009, Parish Byron, County Rous; Lot 8, DP No. 248668, Parish Byron, County Rous. New Area: About 4.436 hectares.



Note: Part Reserve 755695 for the public purpose of future public requirements, notified 29 June 2007, shown by hatching on the diagram above, is hereby revoked by this addition.

GRIFFITH OFFICE

2nd Floor, Griffith City Plaza,

120–130 Banna Avenue (PO Box 1030), Griffith NSW 2680 Phone: (02) 6960 3600 Fax: (02) 6962 5670

NOTIFICATION OF CLOSING OF PUBLIC ROAD

IN pursuance of the provisions of the Roads Act 1993, the road hereunder described is closed and the land comprised therein ceases to be a public road and the rights of passage and access that previously existed in relation to the road are extinguished. Upon closing, title to the land, comprising the former public road, vests in the body specified in the Schedule hereunder.

TONY KELLY, M.L.C., Minister for Lands

SCHEDULE

Parishes – Curriba and Bygalore; County – Dowling; Land of District – Lake Cargelligo; L.G.A. – Lachlan

Road Closed: Lot 1 in DP 1123488.

File No.: GH07 H 59(MR).

Note: On closing, title to the land comprised in Lot 1 remains

vested the Crown as Crown Land.

MOREE OFFICE

Frome Street (PO Box 388), Moree NSW 2400 Phone: (02) 6750 6400 Fax: (02) 6752 1707

APPOINTMENT OF CORPORATION TO MANAGE RESERVE TRUST

PURSUANT to section 95 of the Crown Lands Act 1989, the corporation specified in Column 1 of the Schedule hereunder, is appointed to manage the affairs of the reserve trust specified opposite thereto in Column 2, which is trustee of the reserve referred to in Column 3 of the Schedule.

TONY KELLY, M.L.C., Minister for Lands

SCHEDULE

Column 1 Column 2

Wee Waa & Reserve 160031

District Aged for community

Hostel purposes.

Committee Inc.

Reserve 160031 Reserve No.: 160031. public Purpose: Community purposes.

Column 3

Notified: 30 December 1988.

File No.: 08/6182.

For a term commencing the date of this notice.

NOTIFICATION OF CLOSING OF ROADS

IN pursuance of the provisions of the Roads Act 1993, the roads hereunder described are closed and the land comprised therein ceases to be public road and the rights of passage and access that previously existed in relation to the roads is extinguished.

TONY KELLY, M.L.C., Minister for Lands

Description

Land District – Moree; Council – Moree Plains Shire; Parishes – Minnaminane; County – Courallie

Road Closed: Lots 1 and 2 in DP 1127214.

File No.: ME05 H 139.

Note: On closing, the land within Lots 1 and 2 in DP 1127214 remains vested in the State of New South Wales as Crown Land.

Description

Land District – Moree; Council – Moree Plains Shire; Parishes – Welbon; County – Stapylton

Road Closed: Lot 1 in DP 1129002.

File No.: ME05 H 80.

Note: On closing, the land within Lot 1 in DP 1129002 remains vested in the State of New South Wales as

NEWCASTLE OFFICE

437 Hunter Street, Newcastle NSW 2300 (PO Box 2185, Dangar NSW 2309)

Phone: (02) 4920 5000 Fax: (02) 4925 3489

NOTICE OF PUBLIC PURPOSE PURSUANT TO SECTION 34A(2)(B) OF THE CROWN LANDS ACT 1989

PURSUANT to section 34A(2)(b) of the Crown Lands Act 1989, the Crown reserve specified in Column 1 of the Schedule is to be occupied for the additional purpose specified in Column 2 of the Schedule.

TONY KELLY, M.L.C., Minister for Lands

SCHEDULE

Column 1 Column 2

Reserve No.: 4030. Communication Facilities.

Public Purpose: Trigonometrical

purposes.

Notified: 3 September 1887. Locality: West Wallsend.

Reserve No.: 84872. Communication Facilities.

Public Purpose: Public

recreation.

Notified: 15 May 1964.

Locality: Sugar Loaf Mountain.

Reserve No.: 19554. Communication Facilities.

Public Purpose: Trigonometrical

purposes.

Notified: 3 February 1894.

Locality: Denman.

Reserve No.: 93612. Communication Facilities.

Public Purpose: Future public

requirements.

Notified: 12 September 1980.

Locality: Brougham.

Reserve No.: 65411. Communication Facilities.

Public Purpose: Trigonometrical

purposes.

Notified: 9 August 1935. Locality: Little Duval.

Reserve No.: 21673. Communication Facilities.

Public Purpose: Trigonometrical

purposes.

Notified: 27 October 1894. Locality: Mount Mackenzie.

Reserve No.: 91741. Communication Facilities.

Public Purpose: Future public

requirements.

Notified: 29 February 1980. Locality: Strathearn.

Reserve No.: 1755. Communication Facilities.

Public Purpose: Travelling

stock.

Notified: 9 January 1882. Locality: Merah North. Column 1 Column 2

Reserve No.: 15024. Communication Facilities.

Public Purpose: Travelling

stock.

Notified: 9 January 1892.

Locality: Bogree.

Reserve No.: 66764. Communication Facilities.

Public Purpose: Public recreation and preservation

of native flora.

Notified: 28 May 1937. Locality: Cambewarra.

Reserve No.: 28486. Communication Facilities.

Public Purpose: Trigonometrical

purposes.

Notified: 19 November 1898.

Locality: Braidwood.

Reserve No.: 85322. Communication Facilities.

Public Purpose: Trigonometrical

purposes.

Notified: 7 May 1965. Locality: The Peak.

Reserve No.: 18001. Communication Facilities.

Public Purpose: Trigonometrical

purposes.

Notified: 1 July 1893. Locality: Bombala.

Reserve No.: 18000. Communication Facilities.

Public Purpose: Trigonometrical

purposes.

Notified: 1 July 1893. Locality: Mount Darragh.

Reserve No.: 620101. Communication Facilities.

Public Purpose: Public park. Notified: 18 October 1887. Locality: South Wagga Wagga.

Reserve No.: 89611. Communication Facilities.

Public Purpose: Public

recreation.

Notified: 10 October 1975. Locality: Willians Hill.

Reserve No.: 744. Communication Facilities.

Public Purpose: Trigonometrical

station.

Notified: 16 March 1875. Locality: Wheel of Fortune.

Reserve No.: 29195. Communication Facilities.

Public Purpose: Trigonometrical

purposes.

Notified: 8 April 1899. Locality: Mount Burrgooee.

Reserve No.: 26406. Communication Facilities.

Public Purpose: Trigonometrical

purposes.

Notified: 14 August 1897. Locality: Mount Beckham.

File No.: 08/6163.

NOWRA OFFICE

5 O'Keefe Avenue (PO Box 309), Nowra NSW 2541 Phone: (02) 4428 9100 Fax: (02) 4421 2172

ERRATUM

IN the notification appearing in the *New South Wales Government Gazette* of 27 June 2008, Folio 6357, under the heading of "AGGREGATION OF RESERVES AND ADDITIONAL RESERVE PURPOSES" in relation to Wallaga Lake State Park: Schedule 1 Item No. 2, insert "Lot 7304, DP 1128705" after "DP 1128704"; In relation to Schedule 1 Item No. 2, insert "Lot 7309, DP 1128982" after "DP 1128707"; In relation to Schedule 2 Item No. 4 delete "Lot 7302, DP 1128712" and insert "Lot 1, DP 595707; Lot 243, DP 752130; Lot 80, DP 752130; Lot 7069, DP 1108765; Lot 7064, DP 1120793; Lot 199, DP 752130; Lot 7014, DP 1020266" in lieu thereof.

TONY KELLY, M.L.C., Minister for Lands

ORANGE OFFICE 92 Kite Street (PO Box 2146), Orange NSW 2800 Phone: (02) 6391 4300 Fax: (02) 6362 3896

APPOINTMENT OF TRUST BOARD MEMBERS

PURSUANT to section 93 of the Crown Lands Act 1989, the persons whose names are specified in Column 1 of the Schedule hereunder, are appointed for the terms of office specified, as members of the trust board for the reserve trust specified opposite thereto in Column 2, which has been established and appointed as trustee of the reserve referred to opposite thereto in Column 3 of the Schedule.

TONY KELLY, M.L.C., Minister for Lands

SCHEDULE

Column 1 Column 2
Geoffrey Herbert Yetholme Public BROMFIELD Hall Trust.
(re-appointment),
Norman Christopher
BROMFIELD
(re-appointment),
Robert Bruce PORTER

(re-appointment).

Column 3

Reserve No.: 79540. Public Purpose: Public hall. Notified: 3 May 1957. File No.: OE80 R 141.

Term of Office

For a term commencing the date of this notice and expiring 24 July 2013.

NOTIFICATION OF CLOSING OF PUBLIC ROAD

IN pursuance of the provisions of the Roads Act 1993, the road hereunder described is closed and the land comprised therein ceases to be a public road and the rights of passage and access that previously existed in relation to the road are extinguished. On road closing, title to the land comprising the former public road vests in the body specified in the Schedule hereunder.

TONY KELLY, M.L.C., Minister for Lands

Description

Parish – Graham; County – Bathurst; Land District – Orange; Shire – Blayney

Road Closed: Lot 1 in Deposited Plan 1128078.

File No.: OE05 H 53.

Note: On closing, title to the land comprised in Lot 1 remains vest in the Crown as Crown Land.

SYDNEY METROPOLITAN OFFICE

Level 12, Macquarie Tower, 10 Valentine Avenue, Parramatta 2150 (PO Box 3935, Parramatta NSW 2124)

Phone: (02) 8836 5300 Fax: (02) 8836 5365

PLAN OF MANAGEMENT FOR CROWN RESERVES AT CHURCH POINT ON PITTWATER UNDER PART 5 DIVISION 6 OF THE CROWN **LANDS ACT 1989 AND CROWN LANDS REGULATION 2000**

A draft plan of management has been prepared for the Crown Reserves, at Church Point, described hereunder, which is under the trust management of Pittwater Council. The Plan also includes parcels of land leased and licenced by the Crown also described hereunder.

Inspection of the draft plan can be viewed at Mona Vale and Avalon Libraries and can be viewed on Pittwater Councils Website www.pittwater.nsw.gov.au or the Department of Lands website www.lands.nsw.gov.au.

Representations are invited from the public on the draft plan. The draft plan will be on exhibition from the 28 July 2008, for a period of 42 days. Submissions will be received up to 8 September 2008 and should be sent to The General Manager, Pittwater Council, PO Box 882, Mona Vale NSW 1660.

> TONY KELLY, M.L.C., Minister for Lands

Description of Reserves

Land District – Metropolitan; L.G.A. – Pittwater; Parish – Narrabeen; County – Cumberland

Crown Reserves:

- 1. Pittwater Regional Crown Reserve R1012329 for access and public requirements, rural services, environmental and heritage purposes. The bed of Pittwater and all Crown Land in the Church Point location
- 2. Rosstrevor Reserve R100084, Lot 7055, DP 93800, reserved for public recreation, 10 April 1987.
- 3. Thomas Stephens Reserve R100255, Lot 319, DP 824048, reserved for public access and recreation.
- 4. Church Point Reserve R100256, Lot 321, DP 824048. reserved for public recreation and urban services (car parking).

Crown Leases and Licences:

- 1. Lease 317742 for Marina Lot 308, DP 729621; Lot 285, DP 752046 and Lot 331, DP 102134.
- 2. Licence 156948 for jetty, reclamation and marina.
- 3. Lease 318276 for business purposes Lot 318, DP 824048.
- 4. Licence 192450 for waterfront business.

5. Licence 195721 waterfront business (ferrymaster).

6. Licence 192546 (Scotland Island Traders).

- 7. Lease 311606 parking and business Lot 320, DP 824048 (Pasadena).
- 8. Licence 312335 business purposes (Pasadena Jetty).

Location:

Church Point - Southern end of Pittwater.

File No.: MN91 R 41.

ASSIGNMENT OF NAME TO A RESERVE TRUST

PURSUANT to paragraph 4(3) of Schedule 8 of the Crown Lands Act 1989, the name specified in Column 1 of the Schedule is assigned to the reserve trust constituted as trustee for the reserve specified in Column 2 of the Schedule.

> TONY KELLY, M.L.C., Minister for Lands

SCHEDULE

Column 1

Column 2

Mount Riverview (R90952) Reserve Trust.

Reserve 90952 at Mount Riverview, notified for the purpose of Girl Guides and

Boy Scouts on 18 November 1977.

File No.: MN94 R 51.

APPOINTMENT OF CORPORATION TO MANAGE RESERVE TRUST

PURSUANT to section 95 of the Crown Lands Act 1989, the corporation specified in Column 1 of the Schedule hereunder, is appointed to manage the affairs of the reserve trust specified opposite thereto in Column 2, which is trustee of the reserve referred to in Column 3 of the Schedule.

> TONY KELLY, M.L.C., Minister for Lands

SCHEDULE

Column 1 Column 2 Girl Guides Mount Association Riverview (New South (R90952) Wales). Reserve Trust.

Column 3 Reserve No.: 90952. Public Purpose: Girl Guides and Boy Scouts.

Notified: 18 November 1977. File No.: MN94 R 51/1.

TAMWORTH OFFICE

25-27 Fitzroy Street (PO Box 535), Tamworth NSW 2340 Phone: (02) 6764 5100 Fax: (02) 6766 3805

REVOCATION OF RESERVATION OF CROWN LAND

PURSUANT to section 90 of the Crown Lands Act 1989, the reservation of Crown Land specified in Column 1 of the Schedule hereunder, is revoked to the extent specified opposite thereto in Column 2 of the Schedule.

> TONY KELLY, M.L.C., Minister for Lands

The part being Lot 2,

DP No. 1123418, Parish

an area of 4047 square

Willala, County Pottinger, of

SCHEDULE

Column 2

metres.

Column 1 Land District: Gunnedah. Local Government Area: Narrabri Shire Council. Locality: Willala. Reserve No.: 54980.

Public Purpose: Water supply. Notified: 11 November 1921. Lot 1, DP No. 1123418, Parish Willala, County Pottinger; Lot 2, DP No. 1123418,

Parish Willala, County Pottinger. File No.: 08/5652/5.

Note: Sale of Crown Land to the adjoining property owner

K. A. and L. J. Carslake.

APPOINTMENT OF CORPORATION TO MANAGE RESERVE TRUST

PURSUANT to section 95 of the Crown Lands Act 1989, the corporation specified in Column 1 of the Schedule hereunder, is appointed to manage the affairs of the reserve trust specified opposite thereto in Column 2, which is trustee of the reserves referred to in Column 3 of the Schedule.

> TONY KELLY, M.L.C., Minister for Lands

SCHEDULE

Column 1 Lands Administration Ministerial Corporation.

Column 2 Hanging Rock Soil Conservation Reserve Trust.

Column 3

Reserve No.: 70473, being Lot 413, DP 755335 Public Purpose: Soil conservation.

Notified: 30 January 1942. File No.: 08/5629.

Part Reserve 70442, being part Lot 440, DP 822503. Public Purpose: Soil conservation.

Notified: 9 January 1942. File No.: 08/5629.

ESTABLISHMENT OF RESERVE TRUST

PURSUANT to section 92(1) of the Crown Lands Act 1989, the reserve trust specified in Column 1 of the Schedule hereunder, is established under the name stated in that Column and is appointed as trustee of the reserve specified opposite thereto in Column 2 of the Schedule.

> TONY KELLY, M.L.C., Minister for Lands

SCHEDULE

Column 2

Column 1 Hanging Rock Soil Conservation Reserve

Reserve No. 70473 being Lot 413, DP 755335. Public Purpose: Soil Trust.

> Notified: 30 January 1942. File No.: 08/5629. Part Reserve No. 70442 being part of Lot 440,

conservation.

DP 822503 (included in hatched area on diagram below).

Public Purpose: Soil conservation.

Notified: 9 January 1942. File No.: 08/5629. (Area of Reserve excludes roads and includes races).

DP 822503 DP 822503 440

WITHDRAWAL OF RESERVE FROM CONTROL OF RURAL LANDS PROTECTION BOARD

IN pursuance of the provisions of section 86(1) of the Rural Lands Protection Act 1998, the reserve specified hereunder is withdrawn from the control of the Rural Lands Protection Board for the Rural Lands Protection District mentioned.

> TONY KELLY, M.L.C., Minister for Lands

Description

Rural Lands Protection District - Tamworth

Parish: Tamworth. County: Inglis.

Land District: Tamworth. L.G.A.: Tamworth Regional.

Reserve No.: 54087. Purpose: Travelling stock. Locality: Tamworth.

Notification: 13 August 1920. Lot/DP: 7002/1030074.

Area: 8.25 hectares. File No.: 08/5875.

APPOINTMENT OF ADMINISTRATOR TO MANAGE A RESERVE TRUST

PURSUANT to section 48(1) of the Commons Management Act 1989, the person specified in Column 1 of the Schedule hereunder, is appointed as administrator for the term also specified in Column 1, of the common trust specified in Column 2, which is trustee of the common described in Column 3 of the Schedule.

TONY KELLY, M.L.C., Minister for Lands

SCHEDULE

Column 1
Belinda Jane
KELLY.

Column 2 Boggabri

Common Trust.

Column 3

Dedication No.: 1000393. Public Purpose: Permanent

Common.

Notified: 31 July 1896.
Land District: Gunnedah.
Local Government Area:
Narrabri Shire.
Parish: Boggabri.
County: Pottinger.
Locality: Boggabri.
Lots: Lot 7018, DP 1028451;
Lot 7027, DP 1056690
and Lot 7016, DP 1056711.
Area: 110 hectares.
File No.: TH79 H 392/3.

Term of Office

For a term commencing 25 July 2008 and expiring 25 January 2009.

APPOINTMENT OF TRUST BOARD MEMBERS

PURSUANT to section 93 of the Crown Lands Act 1989, the persons whose names are specified in Column 1 of the Schedule hereunder, are appointed for the term of office specified, as members of the trust board for the reserve trust specified opposite thereto in Column 2, which has been established and appointed as trustee of the reserve referred to opposite thereto in Column 3 of the Schedule.

TONY KELLY, M.L.C., Minister for Lands

SCHEDULE

Column 1
Derek HILL
(re-appointment).

Column 2
Bowling Ally
Point Recreation

Reserve Trust.

Column 3
Reserve No.: 96568.
Public Purpose: Public

recreation.

Notified: 28 Jan 1983. Locality: Bowling Ally Point. File No.: TH89 R 16.

Term of Office

For a term commencing the date of this notice and expiring 12 June 2013.

TAREE OFFICE

98 Victoria Street (PO Box 440), Taree NSW 2430 Phone: (02) 6591 3500 Fax: (02) 6552 2816

ERRATUMS

IN the notification appearing in the *New South Wales Government Gazette* No. 76 of 27 June 2008, Folio 6361, under the heading Roads Act 1993, 'Transfer of Crown Road to a Council' in Schedule 1, Parish Talawahl, County Gloucester, the description for unnamed lane should be south Lots 4-5, section 9, DP 758747.

IN the notification appearing in the New South Wales Government Gazette No. 82 of 4 July 2008, Folio 6602, under the heading Roads Act 1993, 'Transfer of Crown Road to a Council' in Schedule 1, Parish of Tuncurry, County of Gloucester, the description for Beverleys Road should be on western boundary Lot 14, DP 570754 and not northern boundary.

IN the notification appearing in the *New South Wales Government Gazette* No. 87 of 11 July 2008, Folio 6942, under the heading Roads Act 1993, 'Transfer of Crown Road to a Council' in Schedule 1, Parish Boolambayte, County of Gloucester, part description for Myall Forest Road should be changed to south Lot 41, DP 1010568 and not south Lot 1, DP 1010568.

IN the notification appearing in the *New South Wales Government Gazette* No. 87 of 11 July 2008, Folio 6943, under the heading Roads Act 1993, 'Transfer of Crown Road to a Council' in Schedule 1, Parish Trevor, County of Gloucester, part description for Moores Road should be changed to northern boundary Lot 602, DP 608791 and not southern boundary Lot 602, DP 608791.

IN the notification appearing in the *New South Wales Government Gazette* No. 88 of 18 July 2008, Folio 7225, under the heading Roads Act 1993, 'Transfer of Crown Road to a Council' in Schedule 1, Parish Myall, County of Gloucester, the description for Rosenthal Lane should be amended to read "north west corner", not north east corner and "on southern boundary Lot 4" instead of within Lot 4.

IN the notification appearing in the *New South Wales Government Gazette* No. 88 of 18 July 2008, Folio 7225, under the heading Roads Act 1993, 'Transfer of Crown Road to a Council' in Schedule 1, Parish Alfred, Faulkland, Trevor, County Gloucester, part of the description 'north west corner Lot 31, DP 753206 should be replaced with 308 metres on northern boundary Lot 31, DP 753206 from south west corner Lot 32, DP 753206.

TONY KELLY, M.L.C., Minister for Lands

ROADS ACT 1993

ORDER

Transfer of Crown Road to a Council

IN pursuant of the provisions of section 151, Roads Act 1993, the Crown roads specified in Schedules 1 are transferred to the roads authority specified in Schedule 2 hereunder, as from the date of publication of this notice and as from that date the roads specified in Schedules 1 cease to be Crown roads.

TONY KELLY, M.L.C., Minister for Lands

SCHEDULE 1

Parish – Bulahdelah; County – Gloucester; Local Government Area – Great Lakes Council; Land District – Gloucester

Crown public road being Violet Hill Road between The Lakes Way at north west corner Lot 1, DP 245169 and western boundary Lot 751, DP 630195.

SCHEDULE 1

Parish – Curreeki; County – Gloucester; Local Government Area – Great Lakes Council; Land District – Taree

Crown public road being Wang Wauk Forest Way on eastern boundary Lot 62, DP 753160.

SCHEDULE 1

Parish – Tuncurry; County – Gloucester; Local Government Area – Great Lakes Council; Land District – Taree

Crown public roads being Wards Road between Ton O Fun Road (including intersection) and south west corner Lot 4121, DP 1117091.

Willow Point Road east Lot 235, DP 753207 and between south east corner Lot 222, DP 753207 and north west corner Lot 2, DP 753207.

SCHEDULE 1

Parish – Euther; County – Gloucester; Local Government Area – Great Lakes Council; Land District – Gloucester

Crown public road being Willbee Road between Upper Myall Road and north east corner Lot 162, DP 828071.

SCHEDULE 1

Parish – Kyle and Coolongolook; County – Gloucester; Local Government Area – Great Lakes Council; Land District – Taree

Crown public road being Willina Road between eastern boundary Lot 58, DP 753183 (Parish Kyle) and Bunyah Road (including intersection) at south east corner Lot 120, DP 1022338 (Parish Coolongolook).

SCHEDULE 1

Parish – Forster; County – Gloucester; Local Government Area – Great Lakes Council; Land District – Taree;

Crown public roads being Yarric Road on eastern boundary Lot 11, DP 245928.

SCHEDULE 1

Parish – Topi Topi; County – Gloucester; Local Government Area – Great Lakes Council; Land District – Taree

Crown public road being Newmans Road on north west boundary Lot 11, DP 814243 and northern boundary Lot 65, DP 753205.

SCHEDULE 1

Parish – Boolambayte; County – Gloucester; Local Government Area – Great Lakes Council; Land District – Gloucester

Crown public roads being Squires Hill Road between Wootton Way at north west corner Lot 42, DP 1028868 and The Lakes Way at south west corner Lot 59, DP 1083573.

SCHEDULE 1

Parish – Kyle; County – Gloucester; Local Government Area – Great Lakes Council; Land District – Taree

Crown public road being Wyses Road east Lot 186, DP 753183, within Lot 77, DP 753183 and Lot 101, DP 747495 and south Lot 100, DP 747495.

SCHEDULE 2

Roads Authority: Great Lakes Council.

File No.: TE03 H 191.

WAGGA WAGGA OFFICE

Corner Johnston and Tarcutta Streets (PO Box 60), Wagga Wagga NSW 2650 Phone: (02) 6937 2700 Fax: (02) 6921 1851

NOTIFICATION OF CLOSING OF A ROAD

IN pursuance of the provisions of the Roads Act 1993, the road hereunder specified is closed, the road ceases to be a public road and the rights of passage and access that previously existed in relation to the road are extinguished.

TONY KELLY, M.L.C., Minister for Lands

Description

Parish – Ellerslie; County – Wynyard; Land District – Wagga Wagga; Shire – Tumut

Road Closed: Lot 1 in DP 1126656 at Mount Adrah.

File No.: WA06 H 258.

Note: On closing, the land within Lot 1 in DP 1126656 remains vested in the State of New South Wales as Crown Land.

Description

Parish – Kinilibah; County – Bourke; Land District – Wagga Wagga; Shire – Coolamon

Road Closed: Lot 2 in DP 1128196 at Marrar.

File No.: WA05 H 252.

Note: On closing, the land within Lot 2 in DP 1128196 remains vested in the State of New South Wales as Crown Land.

Description

Parish – Bago; County – Wynyard; Land District – Tumbarumba; Shire – Tumbarumba

Road Closed: Lot 1 in DP 1124469 at Taradale.

File No.: WA05 H 338.

Note: On closing, the land within Lot 1 in DP 1124469 remains vested in the State of New South Wales as Crown Land.

ROADS ACT 1993

ORDER

Transfer of Crown Road to a Council

IN pursuance of the provisions of section 151, Roads Act 1993, the Crown public roads specified in Schedule 1 are transferred to the Roads Authority specified in Schedule 2 hereunder, as from the date of publication of this notice and as from that date, the roads specified in Schedule 1 cease to be Crown public road.

TONY KELLY, M.L.C., Minister for Lands

SCHEDULE 1

Parish –Tumut; County – Wynyard; Land District – Tumut; Shire – Tumut

Crown public road 20.115 wide described as the road west of Lot 190, DP 757252.

SCHEDULE 2

Roads Authority: Tumut Shire Council.

File No.: 08/5293.

WESTERN REGION OFFICE

45 Wingewarra Street (PO Box 1840), Dubbo NSW 2830 Phone: (02) 6883 3000 Fax: (02) 6883 3099

GRANTING OF A WESTERN LANDS LEASE

IT is hereby notified that under the provisions of section 28A of the Western Lands Act 1901, the Western Lands Leases of the lands specified in the following Schedule have been granted to the undermentioned persons.

The leases are subject to the provisions of the Western Lands Act 1901 and the Regulations thereunder.

The land is to be used only for the purpose of Residence.

Initial rent will be \$100.00 per annum and re-assessed thereafter annually on 1st April of each year.

The Conditions and Reservations annexed to such leases are those Conditions published in the *New South Wales Government Gazette* of 25 May 2007, Folios 2974 – 2975.

All amounts due and payable to the Crown MUST be paid to the Department of Lands by the due date.

TONY KELLY, M.L.C., Minister for Lands

SCHEDULE

Administrative District - Walgett North; Shire - Walgett; Parish - Wallangulla/Mebea; County - Finch

WLL No.	Name of Lessee	Lot	Deposited Plan No.	Folio Identifier	Area	Term of Lease	
						From	То
WLL14585	Maria Ivana HEWITT		1076808	18/1076808	2550m2	22-Jul-2008	21-Jul-2028
WLL14894	Kelly-Ann HAYWOOD		1076808	425/1076808	2608m2	22-Jul-2008	21-Jul-2028
WLL15077	Natasha EARL	410	1076808	410/1076808	1842m2	22-Jul-2008	21-Jul-2028
WLL14909	Miriam Ann MIDDLETON and James Paul MIDDLETON as Joint Tenants	19	1073508	19/1073508	2362m2	22-Jul-2008	21-Jul-2028
WLL14949	Thomas THIELE	73	1076808	73/1076808	1637m2	22-Jul-2008	21-Jul-2028
WLL14718	Jeffrey Lawrence FOX	108	1073508	108/1073508	2493m2	22-Jul-2008	21-Jul-2028
WLL14671	David BUCHANAN	67	1066289	67/1066289	2438m2	22-Jul-2008	21-Jul-2028
WLL14904	Robert Maxwell DUNCAN	23	1066289	23/1066289	2118m2	22-Jul-2008	21-Jul-2028
WLL14938	Paul Andrew GARZ	115	1076808	115/1076808	2377m2	22-Jul-2008	21-Jul-2028
WLL16005	Clarence George CHAMBERS	41	1120765	41/1120765	2082m2	22-Jul-2008	21-Jul-2028
WLL15062	Patrick BENTICK	215	1076808	215/1076808	2526m2	22-Jul-2008	21-Jul-2028
WLL15039	Nils Ernest Hammarstept TAPE	262	1076808	262/1076808	2516m2	22-Jul-2008	21-Jul-2028
WLL15094	Leslie Roy RUSSELL	326	1076808	326/1076808	2342m2	22-Jul-2008	21-Jul-2028
WLL14821	Bogdon ARSENOVIC	369	1076808	369/1076808	2527m2	22-Jul-2008	21-Jul-2028
WLL14820	Bogdon ARSENOVIC	368	1076808	368/1076808	2550m2	22-Jul-2008	21-Jul-2028
WLL14977	Francis Charles CARPENTER	82	1076808	82/1076808	2511m2	22-Jul-2008	21-Jul-2028
WLL15032	Jozef DER, Nada DER and Robert DER as Joint Tenants	378	1076808	378/1076808	2508m2	22-Jul-2008	21-Jul-2028
WLL14974	Desmond FARRELL	35	1066289	35/1066289	2498m2	22-Jul-2008	21-Jul-2028
WLL15092	Karen Lee PANDEL	257	1076808	257/1076808	1891m2	22-Jul-2008	21-Jul-2028
WLL15087	Stephanie PAZDJARA and Stanko PAZDJARA as Joint Tenants	361	1076808	361/1076808	2285m2	22-Jul-2008	21-Jul-2028
WLL14826	Walther NICOLAI	133	1076808	133/1076808	2727m2	22-Jul-2008	21-Jul-2028
WLL16044	Leon KOLARIC and Ida KOLARIC as Joint Tenants	33	1120765	33/1120765	2821m2	22-Jul-2008	21-Jul-2028
WLL14888	Annabelle Ada SMITH	35	1057617	35/1057617	2557m2	22-Jul-2008	21-Jul-2028
WLL15019	Thomas David EVANS	40	1057617	40/1057617	2382m2	22-Jul-2008	21-Jul-2028

Department of Primary Industries

DRUG MISUSE AND TRAFFICKING ACT 1985

Appointment of person to give certificates

I, Richard Frederick Sheldrake, Director-General of the NSW Department of Primary Industries, pursuant to Section 43(5) of the Drug Misuse and Trafficking Act 1985 ('the Act"), appoint the persons named in the Schedule below as suitably qualified persons to give a certificate in relation to the identification of cannabis plant or cannabis leaf for the purposes of Section 43 of the Act.

SCHEDULE

Johanne Maree Taylor Joanna Powells Wayne Stanley Norden Todd Sidney Andrews John Edward Smith John Ralph Fowler Craig Evan Muir Myles Kevin Parker Susan Marte

Dated 21st day of July 2008.

R. F. SHELDRAKE.

Director-General NSW Department of Primary Industries

MINERAL RESOURCES

NOTICE is given that the following applications have been received:

EXPLORATION LICENCE APPLICATIONS

(T08-0116)

No. 3510, RICHMOND MINING LIMITED (ACN 123 423 987), area of 43 units, for Group 1, dated 20 June 2008. (Sydney Mining Division).

(T08-0140)

No. 3534, AUGUR RESOURCES LTD (ACN 106 879 690), area of 28 units, for Group 1, dated 2 July 2008. (Cobar Mining Division).

(T08-0141)

No. 3535, ARASTRA EXPLORATION PTY LTD (ACN 085 025 798), area of 42 units, for Group 1, dated 14 July 2008. (Broken Hill Mining Division).

(T08-0142)

No. 3536, FERROMIN PTY LIMITED (ACN 113 079 691), area of 4 units, for Group 1, dated 15 July 2008. (Sydney Mining Division).

(T08-0143)

No. 3537, HOLLOMAN MINERALS PTY LTD (ACN 120 314 016), area of 69 units, for Group 1, dated 16 July 2008. (Coffs Harbour Mining Division).

(T08-0144)

No. 3538, HOLLOMAN MINERALS PTY LTD (ACN 120 314 016), area of 100 units, for Group 1, dated 16 July 2008. (Cobar Mining Division).

(T08-0145)

No. 3539, HOLLOMAN MINERALS PTY LTD (ACN 120 314 016), area of 98 units, for Group 1, dated 16 July 2008. (Cobar Mining Division).

(T08-0146)

No. 3540, HOLLOMAN MINERALS PTY LTD (ACN 120 314 016), area of 98 units, for Group 1, dated 16 July 2008. (Cobar Mining Division).

(T08-0147)

No. 3541, HOLLOMAN MINERALS PTY LTD (ACN 120 314 016), area of 100 units, for Group 1, dated 16 July 2008. (Cobar Mining Division).

(T08-0148)

No. 3542, HOLLOMAN MINERALS PTY LTD (ACN 120 314 016), area of 100 units, for Group 1, dated 16 July 2008. (Cobar Mining Division).

(T08-0149)

No. 3543, G D R MINES DEVELOPMENT PTY LTD (ACN 001 635 669), area of 90 units, for Group 8, dated 17 July 2008. (Sydney Mining Division).

(T08-0171)

No. 3544, John Leslie LOVE, area of 2 units, for Group 1, dated 18 July 2008. (Armidale Mining Division).

(T08-0172)

No. 3545, INCO RESOURCES (AUSTRALIA) PTY LTD (ACN 096 361 876), area of 152 units, for Group 1, dated 18 July 2008. (Broken Hill Mining Division).

(T08-0173)

No. 3546, INCO RESOURCES (AUSTRALIA) PTY LTD (ACN 096 361 876), area of 223 units, for Group 1, dated 18 July 2008. (Broken Hill Mining Division).

(T08-0174)

No. 3547, INCO RESOURCES (AUSTRALIA) PTY LTD (ACN 096 361 876), area of 161 units, for Group 1, dated 18 July 2008. (Broken Hill Mining Division).

MINING LEASE APPLICATION

(T08-0157)

No. 322, AUSTAR COAL MINE PTY LIMITED (ACN 111 910 822), area of about 469.32 hectares, to mine for coal, dated 8 July 2008. (Singleton Mining Division).

IAN MACDONALD, M.L.C., Minister for Mineral Resources

NOTICE is given that the following applications have been granted:

EXPLORATION LICENCE APPLICATIONS

(07-363)

No. 3261, now Exploration Licence No. 7178, ICON RESOURCES LTD (ACN 115 009 106), County of Wallace, Map Sheets (8625, 8626), area of 35 units, for Group 1, dated 15 July 2008, for a term until 15 July 2010.

(07-364)

No. 3262, now Exploration Licence No. 7179, ICON RESOURCES LTD (ACN 115 009 106), County of Wallace, Map Sheets (8625, 8725), area of 85 units, for Group 1, dated 15 July 2008, for a term until 15 July 2010.

(T07-0452)

No. 3309, now Exploration Licence No. 7175, LARMON PTY LTD (ACN 006 612 997), County of Wentworth, Map Sheet (7329), area of 6 units, for Group 2, dated 9 July 2008, for a term until 8 July 2010.

(T07-0499)

No. 3359, now Exploration Licence No. 7174, EAGLEHAWK GEOLOGICAL CONSULTING PTY LTD (ACN 061 324 454) and SILVER CITY DRILLING (NSW) PTY LTD (ACN 119783916), County of Yancowinna, Map Sheet (7134), area of 7 units, for Group 1, dated 15 July 2008, for a term until 15 July 2010.

(T07-0509)

No. 3369, now Exploration Licence No. 7180, RAPTOR MINERALS LIMITED (ACN 101 168 343), Counties of Fitzgerald and Ularara, Map Sheets (7537, 7538, 7637, 7638), area of 115 units, for Group 1, dated 15 July 2008, for a term until 15 July 2010.

(T07-0511)

No. 3371, now Exploration Licence No. 7163, OXLEY RESOURCES LIMITED (ACN 129 777 260), Counties of Wallace and Wellesley, Map Sheet (8725), area of 6 units, for Group 1, dated 23 June 2008, for a term until 23 June 2010.

(T07-0522)

No. 3384, now Exploration Licence No. 7176, CONRAD SILVER MINES PTY LTD (ACN 106 967 506), Counties of Hardinge and Murchison, Map Sheets (9037, 9038, 9137, 9138), area of 69 units, for Group 1, dated 15 July 2008, for a term until 15 July 2010. As a result of the grant of this title, Exploration Licence No. 6684 has ceased to have effect.

(T07-0533)

No. 3395, now Exploration Licence No. 7172, HORIZON PACIFIC MINES PTY LTD (ACN 128 772 903), Counties of Bland and Bourke, Map Sheet (8329), area of 75 units, for Group 1, dated 1 July 2008, for a term until 30 June 2010.

(T07-0534)

No. 3396, now Exploration Licence No. 7170, HORIZON PACIFIC MINES PTY LTD (ACN 128 772 903), Counties of Bligh and Wellington, Map Sheet (8732), area of 85 units, for Group 1, dated 30 June 2008, for a term until 30 June 2010.

(T07-0539)

No. 3401, now Exploration Licence No. 7168, HORIZON PACIFIC MINES PTY LTD (ACN 128 772 903), County of Yanda, Map Sheets (7936, 8036), area of 84 units, for Group 1, dated 27 June 2008, for a term until 27 June 2010.

(T07-0540)

No. 3402, now Exploration Licence No. 7173, HORIZON PACIFIC MINES PTY LTD (ACN 128 772 903), Counties of Ewenmar and Narromine, Map Sheet (8533), area of 90 units, for Group 1, dated 8 July 2008, for a term until 8 July 2010.

(T08-0060)

No. 3459, now Exploration Licence No. 7177, MALACHITE RESOURCES NL (ACN 075 613 268), Counties of Gough and Hardinge, Map Sheet (9138), area of 100 units, for Group 1 and Group 6, dated 15 July 2008, for a term until 15 July 2010.

PETROLEUM APPLICATIONS

(T08-0005)

No. 96, now Petroleum Exploration Licence No. 459, MACQUARIE ENERGY PTY LTD (ACN 113 972 473), area of 101 blocks, for petroleum, dated 8 July 2008, for a term until 8 July 2011. (Armidale Mining Division). For exact location details refer to the Department's NSW State Map of Petroleum Titles.

(T08-0006)

No. 97, now Petroleum Exploration Licence No. 460, MACQUARIE ENERGY PTY LTD (ACN 113 972 473), area of 66 blocks, for petroleum, dated 8 July 2008, for a term until 8 July 2011. (Orange Mining Division). For exact location details refer to the Department's NSW State Map of Petroleum Titles.

IAN MACDONALD, M.L.C., Minister for Mineral Resources

NOTICE is given that the following application has been refused:

PETROLEUM APPLICATION

(08-4511)

No. 35 lodged by PLATIGRAF PTY LIMITED (ACN 001 210 073), over 20 blocks in the (Armidale Mining Division). Refusal took effect on 18 July 2008.

IAN MACDONALD, M.L.C., Minister for Mineral Resources

NOTICE is given that the following applications have been withdrawn:

EXPLORATION LICENCE APPLICATION

(T08-0085)

No. 3487, VOLCAN ALUMINA CORPORATION PTY LTD (ACN 130 185 885), County of Arrawatta and County of Gough, Map Sheets (9138, 9238). Withdrawal took effect on 2 July 2008.

MINING LEASE APPLICATION

(C03-379)

Singleton No. 226, WAMBO COAL PTY LIMITED (ACN 000 668 057), Parish of Warkworth, County of Northumberland, (9132-4-N). Withdrawal took effect on 11 July 2008.

IAN MACDONALD, M.L.C., Minister for Mineral Resources

NOTICE is given that the following applications for renewal have been received:

(05-2830)

Assessment Lease No. 8 (Act 1992), XSTRATA MT OWEN PTY LIMITED (ACN 003 827 361), area of 287.18 hectares. Application for renewal received 9 July 2008.

(C03-0121)

Exploration Licence No. 5498, NEWCASTLE COAL COMPANY PTY LTD (ACN 074 900 208), area of 1475 hectares. Application for renewal received 16 July 2008.

(T99-0224)

Exploration Licence No. 5764, PLATSEARCH NL (ACN 003 254 395) and EAGLEHAWK GEOLOGICAL CONSULTING PTY LTD (ACN 061 324 454), area of 6 units. Application for renewal received 21 July 2008.

(T07-8984)

Exploration Licence No. 5765, PLATSEARCH NL (ACN 003 254 395) and EAGLEHAWK GEOLOGICAL CONSULTING PTY LTD (ACN 061 324 454), area of 24 units. Application for renewal received 17 July 2008.

(02-34)

Exploration Licence No. 5973, STRAITS (HILLGROVE) GOLD PTY LTD (ACN 102 660 506), area of 29 units. Application for renewal received 18 July 2008.

(02-57)

Exploration Licence No. 5979, TEMPLAR RESOURCES LIMITED (ACN 085 644 944), area of 8 units. Application for renewal received 22 July 2008.

(02-38)

Exploration Licence No. 5986, OMYA AUSTRALIA PTY LIMITED (ACN 001 682 533), area of 5 units. Application for renewal received 18 July 2008.

(04-45)

Exploration Licence No. 6286, PROTO RESOURCES AND INVESTMENTS LTD (ACN 108 507 517), area of 49 units. Application for renewal received 22 July 2008.

(04-57)

Exploration Licence No. 6290, SILVER STANDARD AUSTRALIA PTY LIMITED (ACN 009 250 051), area of 100 units. Application for renewal received 21 July 2008.

(06-61)

Exploration Licence No. 6597, BALRANALD GYPSUM PTY LTD (ACN 081 196 947), area of 2 units. Application for renewal received 9 July 2008.

(06-0113)

Exploration Licence No. 6611, TRI ORIGIN MINING PTY LIMITED (ACN 115 529 112), area of 5 units. Application for renewal received 9 July 2008.

(06-0152)

Exploration Licence No. 6613, PEEL EXPLORATION LIMITED (ACN 119 343 734), area of 42 units. Application for renewal received 21 July 2008.

(06-5579)

Exploration Licence No. 6614, PEEL EXPLORATION LIMITED (ACN 119 343 734), area of 8 units. Application for renewal received 21 July 2008.

(06-97)

Exploration Licence No. 6616, GLENELLA QUARRY PTY LTD (ACN 117 019 155), area of 14 units. Application for renewal received 17 July 2008.

(06-71)

Exploration Licence No. 6618, ICON RESOURCES LTD (ACN 115 009 106), area of 29 units. Application for renewal received 10 July 2008.

(06-73)

Exploration Licence No. 6620, ICON RESOURCES LTD (ACN 115 009 106), area of 9 units. Application for renewal received 10 July 2008.

(T86-0334)

Exploration (Prospecting) Licence No. 1094, Robert Patrick HEWETT, area of 2 units. Application for renewal received 8 July 2008.

IAN MACDONALD, M.L.C., Minister for Mineral Resources

RENEWAL OF CERTAIN AUTHORITIES

NOTICE is given that the following authorities have been renewed:

(04-4887)

Authorisation No. 263, DIRECTOR GENERAL NSW DEPT OF PRIMARY INDUSTRIES ON BEHALF OF THE CROWN, County of Northumberland, Map Sheet (9132), area of 197 square kilometres, for a further term until 13 May 2013. Renewal effective on and from 24 June 2008.

(M86-1111)

Authorisation No. 394, LIDDELL TENEMENTS PTY LIMITED (ACN 051 529 876), County of Durham, Map Sheet (9133), area of 172 hectares, for a further term until 18 December 2008. Renewal effective on and from 3 July 2008.

(06-7572)

Exploration Licence No. 4474, Noel Norman DENNIS, Counties of Clarke and Sandon, Map Sheet (9336), area of 4 units, for a further term until 12 January 2009. Renewal effective on and from 8 July 2008.

(C95-2367)

Exploration Licence No. 4948, DIRECTOR GENERAL NSW DEPT OF PRIMARY INDUSTRIES ON BEHALF OF THE CROWN, County of Bligh, Map Sheet (8833), area of 7898 hectares, for a further term until 27 February 2013. Renewal effective on and from 24 June 2008.

(L98-0254)

Exploration Licence No. 5560, GEODYNAMICS LIMITED (ACN 095 006 090), Counties of Durham and Hunter, Map Sheet (9033), area of 18 units, for a further term until 22 February 2011. Renewal effective on and from 30 June 2008.

(08-813)

Exploration Licence No. 5886, GEODYNAMICS LIMITED (ACN 095 006 090), Counties of Hunter and Northumberland, Map Sheets (9032, 9132), area of 46 units, for a further term until 22 February 2011. Renewal effective on and from 30 June 2008.

(02-85)

Exploration Licence No. 6008, Peter John ALSOP, County of Murchison, Map Sheet (9037), area of 2 units, for a further term until 13 October 2008. Renewal effective on and from 14 July 2008.

(05-267)

Exploration Licence No. 6513, MINOTAUR OPERATIONS PTY LTD (ACN 108 925 284), County of Yancowinna, Map Sheet (7134), area of 8 units, for a further term until 5 March 2010. Renewal effective on and from 14 July 2008.

(04-576)

Exploration Licence No. 6540, UNIMIN AUSTRALIA LIMITED (ACN 000 971 844), County of Gloucester, Map Sheet (9232), area of 1 units, for a further term until 21 March 2010. Renewal effective on and from 15 July 2008.

(05-279)

Exploration Licence No. 6551, TRI ORIGIN MINING PTY LIMITED (ACN 115 529 112), Counties of Argyle and Murray, Map Sheet (8827), area of 7 units, for a further term until 30 March 2010. Renewal effective on and from 8 July 2008.

(04-286)

Mining Lease No. 1136 (Act 1973), Gary John DEALY, John Chesterman DEALY and Maria Lucy DEALY, Parish of Nurung, County of Harden, Map Sheet (8629-3-S), area of 115.3 hectares, for a further term until 16 January 2027. Renewal effective on and from 10 July 2008.

(T07-8338)

Mineral Lease No. 6169 (Act 1906), A.J. BAKER (WINGHAM) PTY LIMITED (ACN 000 476 657), Parish of Lansdowne, County of Macquarie, Map Sheet (9434-4-S), area of 1.22 hectares, for a further term until 30 May 2019. Renewal effective on and from 10 July 2008.

IAN MACDONALD, M.L.C., Minister for Mineral Resources

CANCELLATION OF AUTHORITY AT REQUEST OF HOLDER

NOTICE is given that the following authority has been cancelled:

(06-98)

Exploration Licence No. 6602, VITAL METALS LIMITED (ACN 112 032 596), County of Roxburgh and County of Westmoreland, Map Sheet (8830), area of 27 units. Cancellation took effect on 19 July 2008.

IAN MACDONALD, M.L.C., Minister for Mineral Resources

TRANSFERS

(07-6082)

Exploration Licence No. 5864, formerly held by NEWCREST OPERATIONS LIMITED (ACN 009 221 505) has been transferred to TEMPLAR RESOURCES LIMITED (ACN 085 644 944). The transfer was registered on 8 July 2008.

(C04-75)

Exploration Licence No. 6243, formerly held by NARRABRI COAL PTY LTD (ACN 107 813 963) has been transferred to NARRABRI COAL PTY LTD (ACN 107 813 963) and UPPER HORN INVESTMENTS (AUSTRALIA) PTY LTD (ACN 129 190 281). The transfer was registered on 10 July 2008.

(00-406)

Gold Lease No. 5809 (Act 1906), formerly held by KEVIN MANSON PTY LIMITED (ACN 001 279 161) has been transferred to Gary Wayne WATERFORD. The transfer was registered on 9 July 2008.

(08-2964)

Mining Lease No. 1609 (Act 1992), formerly held by NARRABRI COAL PTY LTD (ACN 107 813 963) has been transferred to NARRABRI COAL PTY LTD (ACN 107 813 963) and UPPER HORN INVESTMENTS (AUSTRALIA) PTY LTD (ACN 129 190 281). The transfer was registered on 8 July 2008.

IAN MACDONALD, M.L.C., Minister for Mineral Resources

TRANSFER OF PART OF AN AUTHORITY

(06-912)

Consolidated Coal Lease No. 745 (Act 1973), held by GUJARAT NRE MINERALS LIMITED (ACN 111 244 896) has been transferred in part to ENDEAVOUR COAL PTY LTD (ACN 099 830 476). The transfer was registered on 9 July 2008.

Pursuant to section 123 of the Mining Act 1992:

- (1) Consolidated Coal Lease No. 745 (Act 1973) has been cancelled as to the area transferred; and
- (2) Mining Lease No. 1574 (Act 1992) has been granted to ENDEAVOUR COAL PTY LTD (ACN 099 830 476), over the area transferred for a period until 30 December 2023.

Description of area part transferred

An area of about 419.2 hectares. For further information contact Titles Branch.

(C06-0911)

Consolidated Coal Lease No. 768 (Act 1973), held by ILLAWARRA COAL HOLDINGS PTY LTD (ACN 093 857 286) has been transferred in part to GUJARAT NRE AUSTRALIA PTY LIMITED (ACN 111 244 896). The transfer was registered on 9 July 2008.

Pursuant to section 123 of the Mining Act 1992:

- (1) Consolidated Coal Lease No. 768 (Act 1973) has been cancelled as to the area transferred; and
- (2) Mining Lease No. 1575 (Act 1992) has been granted to GUJARAT NRE AUSTRALIA PTY LIMITED (ACN 111 244 896) over the area transferred for a period until 18 October 2010.

Description of area part transferred

An area of about 544.4 hectares. For further information contact Titles Branch.

IAN MACDONALD, M.L.C., Minister for Mineral Resources

STOCK MEDICINES ACT 1989

Order No. 2008/1 – Gudair Vaccine Order under Section 46

I, RICHARD FREDERICK SHELDRAKE, Director-General of the NSW Department of Primary Industries:

I. pursuant to section 46 of the Stock Medicines Act 1989 and section 43 of the Interpretation Act 1987, repeal "Order No 2003/2 - Gudair Vaccine" published in NSW Government Gazette No 198 of 24 December 2003 at pages 11693-11695 and "Order No 2004/1 - Gudair Vaccine" published in NSW Government Gazette No 111 of 1 July 2004 at page 5530; and

- II. pursuant to section 46 of the Stock Medicines Act 1989, being of the opinion that the supply and use of Gudair Vaccine is likely to have an adverse effect on trade in stock, make this Order to regulate the supply and use of Gudair Vaccine which includes:
 - the requirements for the supply of Gudair Vaccine, including records of supply – as specified in clause 1 of the Schedule;
 - 2. the requirements for the use of Gudair Vaccine as specified in clause 2 of the Schedule;
 - 3. the manner in which persons must vaccinate stock with Gudair Vaccine and restrictions on treatment of others species of stock as specified in clause 3 of the Schedule:
 - 4. the manner in which persons who vaccinate stock with Gudair Vaccine must identify the vaccinated stock as specified in clause 4 of the Schedule; and
 - the requirements for application and issue of an authority to use Gudair Vaccine in species other than sheep and/or goats, as specified in clause 5 of the Schedule.

SCHEDULE

1 Requirements for the supply of Gudair Vaccine, including records of supply

- A. Gudair Vaccine may be supplied to any person.
- **B.** A person, including a veterinary practitioner, who supplies Gudair Vaccine must:
 - (i) make a record in writing showing the name and address of the person to whom it is supplied, the date of the supply and the number of doses supplied and the Property Identification Code for the property on which the sheep and/or goats to be vaccinated are kept and must retain that record for 5 years from the date of the supply;
 - (ii) provide the information recorded in (i) to Pfizer.
 - (iii) advise the person to whom it is supplied that the information in (i) above may be provided to Pfizer, NSW Department of Primary Industries and/or Rural Lands Protection Boards for the purposes of monitoring and tracing the use of the Guidair Vaccine.
- C. Pfizer is required to provide the information in B(i) above to NSW Department of Primary Industries on request.

2 Requirements for the use of Gudair Vaccine

A. A person, including a veterinary practitioner, must not vaccinate any stock other than sheep and/or goats with Gudair Vaccine unless the person has an authority pursuant to clause 5 of this Schedule to vaccinate those stock.

3 The manner in which persons must vaccinate sheep with Gudair Vaccine, and restrictions on the treatment of other species of stock

- A. A person, including a veterinary practitioner, must use Gudair Vaccine in compliance with the directions for use on the registered label of the product, except that:
 - (i) sheep and/or goats less than 1 month of age may be vaccinated at marking time.

Note: Clause 3 excludes off label use by or under the prescription of a veterinary practitioner.

- 4 The manner in which persons who vaccinate stock with Gudair Vaccine must identify the vaccinated stock including identification for the purpose of movement from the property
 - **A.** A person who vaccinates stock with Gudair Vaccine must at the time the stock is vaccinated, identify the vaccinated stock in accordance with clauses 20 and 21 of the Stock Diseases Regulation 2004.
 - **B.** An owner or person in charge of stock must present vaccinated stock to an inspector for inspection or examination as required by an inspector.
- 5 Requirements for application and issue of an authority to use Gudair Vaccine in species other than sheep and/ or goats
 - A. An application for an authority to use Gudair Vaccine shall be made on a form approved by the Director, Animal and Plant Biosecurity.
 - **B.** The Director, Animal and Plant Biosecurity may issue an authority with or without conditions.
 - C. An authority remains in effect unless and until cancelled in writing by the Director, Animal and Plant Biosecurity, such cancellation being addressed to the holder of the authority at the address shown in the authority.
 - D. Where an authority has been cancelled by the Director, Animal and Plant Biosecurity, the person to whom the authority was issued must return the authority to the Director, Animal and Plant Biosecurity within 14 days of the cancellation.
 - E. The holder of an authority must notify the Director, Animal and Plant Biosecurity if any of the information provided in the application for an authority, such as the Property Identification Code, stock details or name of the person in charge of the stock, changes.

Definitions

In this Order:

APVMA means the Australian Pesticides and Veterinary Medicines Authority established by the Agricultural and Veterinary Chemicals (Administration) Act 1992 **authority** means an authority to use Gudair Vaccine issued under clause 5B of this Order.

Director, Animal and Plant Biosecurity means the Director, Animal and Plant Biosecurity of the NSW Department of Primary Industries.

Director-General means the Director-General of the NSW Department of Primary Industries or his or her delegate.

Gudair Vaccine means the stock medicine containing inactivated Mycobacterium paratuberculosis microorganisms and registered by the APVMA with the following particulars:

APVMA No Brand Full Product Name
53839 Pfizer Animal Health
A Division of Pfizer
Australia Pty Ltd

identify includes cause or permit to be identified.

inspector means an inspector appointed under the Stock Medicines Act 1989 or the Stock Diseases Act 1923.

Pfizer means Pfizer Animal Health, a division of Pfizer Australia Pty Ltd.

Property Identification Code means the code allotted to the property under Part 3 of the Stock Diseases (General) Regulation 1997.

vaccinate includes cause or permit to be vaccinated.

veterinary practitioner means a registered veterinary practitioner as defined in the Veterinary Practice Act 2003.

Signed this 8th day of July 2008.

R. F. SHELDRAKE, Director-General NSW Department of Primary Industries

Roads and Traffic Authority

ROAD TRANSPORT (GENERAL) ACT 2005

Notice under Clause 20 of the Road Transport (Mass, Loading and Access) Regulation 2005

GILGANDRA SHIRE COUNCIL, in pursuance of Division 4 of Part 2 of the Road Transport (Mass, Loading, Access) Regulation 2005, by this Notice, specify the routes and areas on or in which B Doubles may be used subject to any requirements or conditions set out in the Schedule.

P. A. MANN, General Manager, Gilgandra Shire Council (by delegation from the Minister for Roads) Dated: 21 July 2008.

SCHEDULE

1. Citation

This Notice may be cited as Gilgandra Shire Council's B Double Route Notice No. 3/2008.

2. Commencement

This Notice takes effect on the date of gazettal.

3. Effect

This Notice remains in force until 30th September 2010 unless it is amended or repealed earlier.

4. Application

This Notice applies to those B Double vehicles which comply with Schedule 1 of the Road Transport (Mass, Loading and Access) Regulation 2005 and Schedule 2 of the Road Transport (Vehicle Registration) Regulation 2007.

5. Routes

Туре	Road No.	Road Name	Starting Point	Finishing Point	Conditions
25	000	Gilgandra Shire	N/A	N/A	All local roads within Gilgandra Shire Council.
		Council area			Travel not permitted during the following hours on school days: 7.45am to 9.00am and 3.30pm to 4.45pm.
					Speed on gravel roads must not exceed 60kmph.
					The following locations are off limits to B Doubles: Bridge over the Terrabile Creek on National Park Road 450m 10km from the intersection with Curban Road, Gummin Bridge on Box Ridge Road 1070,m from the intersection with John Renshaw Parkway, Causeway over the Wallambarawang Creek on Ulungra Springs Road 740km from the intersection with Bearbung Road Regional Road 572, Eumungerie Road.

ROAD TRANSPORT (GENERAL) ACT 2005

Notice under the Road Transport (Mass, Loading and Access) Regulation 2005

URALLA SHIRE COUNCIL, in pursuance of Division 4 of Part 2 of the Road Transport (Mass, Loading, Access) Regulation 2005, by this notice, specify the routes and areas on or which 25 metre B-Double vehicles may be used subject to any requirements or conditions set out in the Schedule.

THOMAS PATRICK O'CONNOR, General Manager, Uralla Shire Council (by delegation from the Minister for Roads) Dated: 23 July 2008

SCHEDULE

1. Citation

This Notice may be cited as the. Uralla Shire Council 25metre B-Double route Notice No. 03/2008.

2. Commencement

This Notice takes effect on the date of gazettal.

3. Effect

This notice remains in force until 29th August 2008 unless it is amended or repealed earlier.

4. Application

This notice applies to those 25 metre B-Double vehicles which comply with Schedule 1 of the Road Transport (Mass, Loading and Access) Regulation 2005 and Schedule 2 of the Road Transport (Vehicle Registration) Regulation 2007.

5. Routes

Туре	Road Name	Starting Point	Finishing Point
25.	Rowan Avenue.	New England Highway.	MR 73 (Thunderbolts Way).

ROAD TRANSPORT (GENERAL) ACT 2005

Notice under Clause 20 of the Road Transport (Mass, Loading and Access) Regulation 2005

BALLINA SHIRE COUNCIL, in pursuance of Division 4 of Part 2 of the Road Transport (Mass, Loading, Access) Regulation 2005, by this Notice, specify the routes and areas on or in which 25 metre B-Doubles may be used subject to any requirements or conditions set out in the Schedule.

PAUL HICKEY, General Manager, Ballina Shire Council (by delegation from the Minister for Roads) Dated: 22 July 2008

SCHEDULE

1. Citation

This Notice may be cited as Ballina Shire Council 25 Metre B-Double route Notice No. 01/2008.

2. Commencement

This Notice takes effect on the date of gazettal.

3. Effect

This Notice remains in force until 30th September 2010 unless it is amended or repealed earlier.

4. Application

This Notice applies to those 25 metre B-Double vehicles which comply with Schedule 1 of the Road Transport (Mass, Loading and Access) Regulation 2005 and Schedule 2 of the Road Transport (Vehicle Registration) Regulation 2007.

5. Routes

Туре	Road Name	Starting Point	Finishing Point	Conditions
25m.	Boeing Avenue.	Intersection with Piper Drive.	Intersection with Stinson Street.	Vehicle must enter and leave in a forward direction from the destination property
25m.	Stinson Street.	Intersection with Boeing Avenue.	At the north-eastern corner of No. 12 Cessna Crescent (Lot 86, DP 1118585).	Vehicle must enter and leave in a forward direction from the destination property

ROADS ACT 1993

LAND ACQUISITION (JUST TERMS COMPENSATION) ACT 1991

Notice of Compulsory Acquisition of Land at Moree in the Moree Shire Council area

THE Roads and Traffic Authority of New South Wales by its delegate declares, with the approval of Her Excellency the Governor, that the land described in the Schedule below is acquired by compulsory process under the provisions of the Land Acquisition (Just Terms Compensation) Act 1991 for the purposes of the Roads Act 1993.

T D Craig

Manager, Compulsory Acquisition & Road Dedication Roads and Traffic Authority of New South Wales

SCHEDULE

ALL those pieces or parcels of land situated in the Moree Shire Council area, Parish of Moree and County of Courallie, shown as:

Lots 32, 37 and 39 Deposited Plan 1121103, being part of the land taken for making a railway between Narrabri and Moree, by notification in Government Gazette of 6 August 1895 on page 4986;

Lot 46 Deposited Plan 1121318, being part of the land taken for making a railway between Narrabri and Moree, by notification in Government Gazette of 6 August 1895 on page 4986;

Lots 43 and 49 Deposited Plan 1121318, being the whole of the land in Certificate of Title 3/829660;

Lot 45 Deposited Plan 1121318, being part of the land in Certificate of Title 6/836431;

Lot 47 Deposited Plan 1121318, being part of the land in Certificate of Title 1/845620:

Lot 8 Deposited Plan 825743, being the whole of the land in Certificate of Title 8/825743;

Lot 2 Deposited Plan 845620, being the whole of the land in Certificate of Title 2/845620;

Lot 3 Deposited Plan 845620, being the whole of the land in Certificate of Title 3/845620;

Lot 4 Deposited Plan 845620, being the whole of the land in Certificate of Title 4/845620; and

Lot 5 Deposited Plan 845620, being the whole of the land in Certificate of Title 5/845620.

The land is said to be in the possession of Rail Infrastructure Corporation.

(RTA Papers: FPP 8M2485; RO 17/291.1364)

ROADS ACT 1993

Notice of Dedication of Land as Public Road at Parkes in the Parkes Shire Council area

THE Roads and Traffic Authority of New South Wales, by its delegate, dedicates the land described in the schedule below as public road under section 10 of the Roads Act 1993.

T D Craig

Manager, Compulsory Acquisition & Road Dedication Roads and Traffic Authority of New South Wales

SCHEDULE

ALL those pieces or parcels of land situated in the Parkes Shire Council area, Parishes of Goobang and Currajong, County of Ashburnham, shown as:

Lots 7 to 12 inclusive Deposited Plan 1084009;

Lots 7 to 10 inclusive Deposited Plan 1088688;

Lot 3 Deposited Plan 1088691; and

Lot 2 Deposited Plan 1090368.

(RTA Papers: 17/353.1125)

ROADS ACT 1993

Notice of Dedication of Land as Public Road at Dunkeld in the Bathurst Regional Council area

THE Roads and Traffic Authority of New South Wales, by its delegate, dedicates the land described in the schedule below as public road under section 10 of the Roads Act 1993.

T D Craig

Manager, Compulsory Acquisition & Road Dedication Roads and Traffic Authority of New South Wales

SCHEDULE

ALL those pieces or parcels of land situated in the Bathurst Regional Council area, Parish of Mount Pleasant and County of Bathurst, shown as Lots 43 to 46 inclusive Deposited Plan 1112153.

(RTA Papers: FPP 7M1830; RO 7/30.188)

Other Notices

ANTI-DISCRIMINATION ACT 1977

Exemption Order

UNDER the provisions of Section 126 of the Anti-Discrimination Act 1977, and on the recommendation of the Anti-Discrimination Board, an exemption is given from sections 8 and 51 of the Anti-Discrimination Act to the Combined Community Legal Centre Group NSW (Aboriginal Legal Access Program) to advertise for and recruit an Aboriginal person to the position of the Aboriginal Legal Access Program Co-ordinator.

This exemption will remain in force for a period of ten (10) years from the date given.

Dated this 11 day of July 2008.

JOHN HATZISTERGOS, M.L.C., Attorney General

ASSOCIATIONS INCORPORATION ACT 1984

Reinstatement of Cancelled Association Pursuant to Section 54a

THE incorporation of Veterans Hall Moorings Association Incorporated cancelled on 11 July 2008 is reinstated pursuant to section 54A of the Associations Incorporation Act 1984.

Dated: 23rd day of July 2008.

CHRISTINE GOWLAND.

Manager
Financial Analysis Branch
Registry of Co-operatives & Associations
Office of Fair Trading
Department of Commerce

ASSOCIATIONS INCORPORATION ACT 1984

Cancellation of incorporation pursuant to section 54

TAKE NOTICE that the incorporation of the following associations is cancelled by this notice pursuant to section 54 of the Associations Incorporation Act, 1984.

Cancellation is effective as at the date of gazettal.

WINGHAM BAPTIST RETIREMENT VILLAGE INCORPORATED INC9876832

NEWPORT RUGBY CLUB INC Y0586511

ARMIDALE PERFORMING AND VISUAL ARTS ACADEMY INCORPORATED INC9878276

HUNTER MEDICAL ASSOCIATION

INCORPORATED INC9876120

INCORPORATED Y2460628 CHILDREN'S CANCER WELFARE SERVICES

INBATHAMIL OLI FANS CLUB (AUSTRALIA) INC. INC9877758

SYDNEY P.W.A. LIVING CENTRE

INCORPORATED Y2365324

TIDE INCORPORATED INC9886305

ANNA BAY BUSINESS & COMMUNITY ASSOCIATION INCORPORATED INC9884627

NSW ICL Computer User Association Incorporated INC9885272

GLENHAVEN AND HILLS DISTRICT SERVICES INCORPORATED INC9878973

ILLAWARRA MARKETING GROUP INCORPORATED INC9879003

LENNOX HEAD MEALS ON WHEELS GROUP INC. Y0621447

LIFE COMMUNITIES INCORPORATED INC9876953

AWSEM Inc INC9877027

ARMIDALE & NEW ENGLAND ABORIGINAL FAMILY & CHILDRENS AGENCY INC Y0409000

BROADWATER THE SUGARTOWN ON THE COAST TOURISM ASSOCIATION INC Y0626726

BADEN HOUSE ASSOCIATION INC Y0511603

BERKELEY VALE VACATION CARE PLAY CENTRE INC Y0190447

BATHURST COMPUTER GROUP INC Y0576907 THE BRITANNIA CLUB OF AUSTRALIA INC Y0569216

TIMESHARE OWNERS ASSOCIATION INC Y0104422

DISCIPLE-LIFE INC Y0151901

DENILIQUIN CLAY TARGET CLUB INC Y0542833

EAST TIMOR YOUTH ASSOCIATION OF NEW SOUTH WALES INC Y0208748

ENGADINE DAY & EVENING COLLEGE INC Y0080309

EMPLOYMENT OPPORTUNITY NETWORK INC Y0267629

EL-NAHDA ASSOCIATION FOR SOCIAL PROGRESS OF ALMINIH SYDNEY AUSTRALIA INC Y0372929

THE FISHER'S GHOST EQUESTRIAN CLUB INCORPORATED Y0298516

FRIENDS OF CAMERON PARK SPECIAL SCHOOL INC Y0484620

FAIRFIELD EVENING COLLEGE INC Y0037014 FIJIAN AUSTRALIAN RESOURCE CENTRE INC Y0580921

GHANA ASSOCIATION INC Y0475229

GUNNEDAH AUSTRALIAN RULES FOOTBALL CLUB INC. Y0468518

GLENREAGH CHARITY PICNIC RACE CLUB INC. Y0641047

GRAFTON SPORTS AND RECREATION COUNCIL INC. Y0555232

GREENE STREET COMMUNITY CENTRE INC Y0236301

GUNNEDAH BOWHUNTERS INC. Y0638128 GOULBURN DISTRIBUTION CENTRE SOCIAL CLUB INC Y0331948

AUSTRALIAN PRINTING HISTORICAL SOCIETY INC Y0214217

ABORIGINAL CORPORATION FOR

COMMUNITY AWARENESS OF ABORIGINAL

PEOPLE (A.C.C.A.A.P.) INCORPORATED Y0115807

CHILDBIRTH EDUCATION AND PARENTING ASSOCIATION NEWCASTLE INC Y0125803

AUSTRALIAN FISHING TACKLE ASSOCIATION INC Y0446826

THE BUILDING BRIDGES ASSOCIATION INC Y0481433

ASOCIACION ECUATORIANA INC Y0491625 ETCETERA THEATRE COMPANY INC Y0575420

FIGTREE PONY CLUB INC Y0312022

NORTHERN BEACHES WAVE SKI CLUB INCORPORATED INC9876138

UPPER MOUNTAINS JUNIOR AUSTRALIAN FOOTBALL LEAGUE INC INC9876498

NATIONAL SENIORS ASSOCIATION LOWER NORTH SHORE BRANCH INCORPORATED Y1773508

AUSTRALIAN KERALA INDIAN ASSOCIATION INCORPORATED INC9876177

HAWKESBURY EQUESTRIAN CENTRE FOR CHILDREN WITH SPECIAL NEEDS INCORPORATED Y3020511

THE JAPANESE CHIN CLUB OF NSW INCORPORATED Y3020413

BREWARRINA FESTIVAL OF THE FISHERIES ASSOCIATION INC Y0151509

HRVATSKA STRANKA PRAVA: ANTE PARADZIK: CROATION PARTY OF RIGHTS INCORPORATED INC9874176

Beitlif-Australia Charitable Society (BACS) Incorporated INC9884263

CAMDEN DISTRICT TENNIS ASSOCIATION INCORPORATED Y1795200

N.S.W. MAORI TOUCH ASSOCIATION INCORPORATED INC9886163

ROTARY CLUB OF BELLBRIDGE-LAKE HUME INC Y0837023

GREATER LITHGOW RURAL RESIDENTS ASSOCIATION INCORPORATED INC9876649

TOMINGLEY WEST LAND CARE

ASSOCIATION INCORPORATED INC9876834

H.T.A. Fundraising Incorporated INC9877567

PHILIPPINE AUSTRALIAN YOUTH COUNCIL INCORPORATED INC9876282

LIGHTNING RIDGE LITTLE ATHLETICS CENTRE INCORPORATED INC9876619

AUSTRALIAN HIGH SCHOOL RODEO ASSOCIATION INCORPORATED INC9876369

NON CUSTODIAL PARENTS GROUP INCORPORATED INC9878411

QANTAS VOLLEYBALL CLUB AUSTRALIA INCORPORATED INC9878092

TALLOWOOD MOUNTAIN ARTS INCORPORATED INC9877724

AUSTRALASIAN TIMBER DRYING GROUP INCORPORATED INC9876643

BLUE MOUNTAINS RARE AND ENDANGERED SPECIES GROUP INCORPORATED INC9876486

POKOLBIN & DISTRICT VIGNERONS ASSOCIATION INCORPORATED INC9877186

BOURKE ARTS COUNCIL INCORPORATED INC9876901

MEN & WOMEN OF DESTINY, NSW, AUSTRALIA MINISTRIES INCORPORATED INC9876458

FOLKLORNA SKUPINA KRALJEVA SUTJESKA INCORPORATED INC9876856

COLLEGIANS HOCKEY CLUB INCORPORATED INC9876460

NSW ABORIGINAL TEACHERS PROFESSIONAL ASSOCIATION INCORPORATED INC9876202

SOUTH WEST ELITE & AMATEUR TRIATHLON CLUB INCORPORATED INC9876946

NORTH SHORE KOREAN CHRISTIAN CENTRE INCORPORATED INC9876989

THE ROCK OF SALVATION WORSHIP CENTRE INCORPORATED INC9876697

YCM Junior Rugby Union Football Club Incorporated INC9876193

LIGHTNING RIDGE JUNIOR RUGBY UNION CLUB INCORPORATED INC9876570

BLUE CORNER GYM INCORPORATED INC9876516

AUSTRALIAN SOCIETY OF WANG USERS INCORPORATED INC9885620

PEOPLE IN NEED ACTION GROUP ALBURY/ WODONGA INC Y0306014

CANADA TOURISM COUNCIL OF AUSTRALIA INC Y0405600

BLUE MOUNTAINS COMMUNITY YOUTH ASSOCIATION INC Y0189522

CAMPBELLTOWN PUMA SOCCER CLUB INC INC9876802

KOREAN AUSTRALIAN WOMEN'S FORUM INCORPORATED INC9876794

TONGA ISLAND NURSES ASSOCIATION (TINA) INCORPORATED INC9876921

THE GREEK AUSTRALIAN ASSOCIATION OF MARRICKVILLE AND DISTRICTS INC. Y0556425

CRUSADE COUNSELLING SERVICES INC Y0005914

CHRISTINE GOWLAND, Manager, Financial Analysis Registry of Co-operatives & Associations Office of Fair Trading Department of Commerce 23 July 2008

ASSOCIATIONS INCORPORATION ACT 1984

Cancellation of incorporation pursuant to section 54

TAKE NOTICE that the incorporation of the following associations is cancelled by this notice pursuant to section 54 of the Associations Incorporation Act, 1984.

Cancellation is effective as at the date of gazettal.

SIGNPOSTS VOLUNTEER ADVISORY SERVICE INCORPORATED INC9877730

COROWA BLUE LIGHT DISCO INC Y0435637 "INSTITUTO CERVANTES" IN AUSTRALIA INCORPORATED Y2913320

DUNGOG PICNIC RACE CLUB INC Y0608630 ILLAWARRA RADIO CONTROLLED ELECTRIC

CAR CLUB INC Y0629521

GANMAIN GUN CLUB INCORPORATED Y0365728

HAWKESBURY PIONEER FAMILIES BI-CENTENNIAL ASSOCIATION INC Y0411706

HARGRAVES AND DISTRICT HISTORICAL SOCIETY INC Y0550737

HILLS HAWKS RUGBY LEAGUE CLUB INC Y0559808

JAPAN-AUSTRALIA ASSOCIATION INC Y0531007

HORNSBY DISTRICT JUNIOR BASEBALL ASSOCIATION INC Y0389610

I SHALL INC Y0542931

IRANIAN SOCIAL AND CULTURAL ORGANIZATION INC Y0595412

HUNTER HERITAGE CENTRE INC Y0004623

INTER-BANK FUN RUN INC Y0575224

IMPERIAL DARTS AND RECREATION CLUB INC Y0546625

HORIZONS, GLEBE INC Y0208405

HIBISCUS SOCIETY OF NSW INC Y0556327

JUMPSTART COMMUNITY YOUTH SUPPORT SCHEME INC Y0245839

HUNTER VALLEY SPRINT RACING CLUB INC Y0662428

JUNIOR DRIVERS EDUCATION COUNCIL OF AUSTRALIA INC Y0546331

KENTHURST PROGRESS ASSOCIATION INC Y0318739

KILLABAKH TRAIL RIDERS ASSOCIATION INC Y0577806

KEMPSEY COMMUNITY TRAINING PROGRAMME INC Y0382239

KIAMA & DISTRICT AUSTRALIAN FOOTBALL CLUB INC Y0529722

THE KOREAN DHARMAKAYA SOCIETY OF NEW SOUTH WALES INC Y0080211

KHALSA FEDERATION OF AUSTRALIA INC Y0027312

LORD HOWE ISLAND PRESERVATION MOVEMENT INC. Y0367428

LENNOX HOUSE PARENTS/CHILD CENTRE INC Y0173642

LANSDOWNE TENNIS CLUB INC Y0177336

LISMORE JAYCEES INC Y0348335

MACROBIOTICS AUSTRALIA INC Y0527728

MILO'S HUT INC Y0330804

MOUTI PROFESSIONAL TAE-KWON-DO ACADEMY INCORPORATED Y0375332

MATAUST INC Y0552829

MAITLAND AUSTRALIAN RULES FOOTBALL CLUB INC Y0576025

ASSOCIATION OF MAZRAAT ASSAF INC Y0608728

MOUNT COLAH SPORTS CLUB INCORPORATED Y0349430

MACALLA THEATRE GROUP INC Y0502114

MOREE PLAINS CYSS INC Y0191248

MINIMBAH COMMUNITY YOUTH SUPPORT SCHEME INC Y0144014

MOREE MUD TRIAL CLUB INC Y0650634

MACHINE KNITTERS OF AUSTRALIA INC Y0615341

CHRISTINE GOWLAND,

Manager Financial Analysis Registry of Co-operatives & Associations Office of Fair Trading Department of Commerce 14 July 2008

ASSOCIATIONS INCORPORATION ACT 1984

Reinstatement of Cancelled Association pursuant to Section 54a

THE incorporation of Lions Club of Narrabri Incorporated cancelled on 4 April 2008 is reinstated pursuant to section 54A of the Associations Incorporation Act 1984.

The incorporation of Manning Valley Kart Club Inc cancelled on 11 July 2008 is reinstated pursuant to section 54A of the Associations Incorporation Act 1984.

The incorporation of Richmond Before and After School Care Association Inc cancelled on 11 July 2008 is reinstated pursuant to section 54A of the Associations Incorporation Act 1984.

The incorporation of Quirindi Rugby League Football Club Inc cancelled on 11 July 2008 is reinstated pursuant to section 54A of the Associations Incorporation Act 1984.

The incorporation of Wolseley Car Club (NSW) Inc cancelled on 11 July 2008 is reinstated pursuant to section 54A of the Associations Incorporation Act 1984.

The incorporation of Avaiki Nui Polynesian Cultural Group Incorporated cancelled on 11 July 2008 is reinstated pursuant to section 54A of the Associations Incorporation Act 1984.

Dated: The 21st day of July 2008.

CHRISTINE GOWLAND,

Manager
Financial Analysis Branch
Registry of Co-operatives & Associations
Office of Fair Trading
Department of Commerce

DIRECTOR OF PUBLIC PROSECUTIONS ACT 1986

Order

IN pursuance of section 11(2) of the Director of Public Prosecutions Act 1986, I do, by this my Order, authorise the Director of Public Prosecutions to consent to prosecutions for the offences in respect of which my consent is required under section 56 of the Surveillance Devices Act 2007.

Dated this 21st day of July 2008.

JOHN HATZISTERGOS, M.L.C., Attorney General

ELECTORAL COMMISSION NSW

The Ports and Maritime Administration Act 1995

2008 ELECTION OF A STAFF DIRECTOR FOR EACH OF THE FOLLOWING:

SYDNEY PORTS CORPORATION NEWCASTLE PORT CORPORATION PORT KEMBLA PORT CORPORATION

IN accordance with the provisions of the Ports and Maritime Administration Regulation 2007, the Returning Officer will conduct an election for a Staff Director for each of the following Port Corporations:- Sydney Ports Corporation, Newcastle Port Corporation and Port Kembla Port Corporation.

NOMINATIONS

Nominations on the prescribed form (Form 1) are hereby invited. A person is entitled to be elected as the Staff Director of the Board of a Port Corporation whether or not the person is an employee of the Port Corporation. Candidates must give written consent to their nomination. Candidates must be nominated by at least two (2) persons (other than the candidate) who are employees of the respective Port Corporation.

For the purposes of the election "employee" means any member of the staff of the relevant Port Corporation, but does not include a person who is employed on a temporary or casual basis.

A statutory declaration in support of candidature (Form 2) may be completed by each candidate, details of which will be included in a Candidate Information Sheet which will accompany ballot papers should an election be necessary.

Nomination forms (Form 1) and statutory declarations for candidate information sheet (Form 2) are available from the New South Wales Electoral Commission, telephone (02) 9290 5947 or toll free 1300 135 736, and the office of the Chief Executive Officer of each Port Corporation.

CLOSE OF NOMINATIONS

Nominations and statutory declarations in support of candidature must be received by the Returning Officer, New South Wales Electoral Commission, not later than NOON, FRIDAY 15 AUGUST 2008. They may be hand delivered to the New South Wales Electoral Commission, Level 25, 201 Kent Street Sydney; posted to PO Box 693, Grosvenor Place NSW 1220, or faxed to (02) 9290 5939.

Any defect in a nomination or alterations or additions to a statutory declaration must be rectified by the candidate prior to the close of nominations ie; Noon, Friday 15 August 2008. A candidate may only withdraw his/her nomination in writing so as to be received by the Returning Officer prior to the close of nominations.

VOTING

Should more than the required number of nominations be received, a draw to determine the order of candidates' names on the ballot paper will be conducted at the New South Wales Electoral Commission at 2.00pm, Friday 15 August 2008. Candidates or their representatives are invited to witness the draw.

If required a postal ballot will be conducted to close at Noon, Friday 19 September 2008. The count will be conducted at the New South Wales Electoral Commission, commencing at 10.30am on Monday 22 September 2008. Voting material will be posted on Friday 22 August 2008 to all employees of the respective Port Corporation.

The method of voting to be observed is optional preferential.

Any inquiries concerning the election should be directed to Karen Whale at the New South Wales Electoral Commission, telephone (02) 9290 5947 or toll free 1300 135 736.

COLIN BARRY, Returning Officer

GA1 780104

ELECTRICITY (CONSUMER SAFETY) ACT 2004

Prohibition Notice

Section 21

- I, Lyn Baker, as Director-General under the Electricity (Consumer Safety) Act 2004 ("the Act"):
 - 1. pursuant to section 21(1) of the Act prohibit the sale of dishwashers of the particular models specified in Schedule 1 ("the Models"), from the date of publication of this notice in the Gazette; and
 - 2. issue this notice believing on reasonable grounds as specified in Schedule 2 that:
 - (a) the Models are, by reason of their design or construction, unsafe to use, and
 - (b) prohibiting the sale of the Models is warranted by reason of the risk of death or injury to any person or damage to any property arising out of the use of the Models.

Dated this eighteenth day of July 2008.

LYN BAKER, Commissioner for Fair Trading Department of Commerce

INTERPRETATION

"Director-General" has the same meaning as it has in the Fair Trading Act 1987: See section 3(1) of the Act. Under section 4(1) of the Fair Trading Act 1987, "Director-General" relevantly refers to "the Commissioner for Fair Trading, Department of Commerce".

SCHEDULE 1

- (a) Electrolux models EX401ISB and ESL6163;
- (b) Electrolux Dishlex models DX303SK and DX303WK; and
- (c) Westinghouse models SB908WK, SB908SK, SB916WK, SB916SK, SB926WK, SB926SK,

with a serial number range of 70700000 – 72400000.

SCHEDULE 2

The Models are unsafe to use because their design or construction can result in the Models catching on fire while in use.

Prohibition of the Models is warranted by reason of the risk of death or injury to persons and damage to property arising out of the use of the Models established by instances of the Models catching on fire while in use, and fire damage to the Models or fire damage to property surrounding the Models in use.

FORESTRY ACT, 1916

Land Acquisition (Just Terms Compensation) Act 1991

Notice of Compulsory Acquisition of Land

THE Minister for Primary Industries declares, with the approval of Her Excellency the Governor, that the land described in the Schedule below exclusive of all mines and deposits of minerals therein contained being part of the lands dedicated as East Boyd State Forest No. 127 are acquired by compulsory process under the provisions of the Land Acquisition (Just Terms Compensation) Act 1991, for the purposes of giving effect to an Agreement entered into pursuant to Section 16A of the Forestry Act, 1916.

Dated at Sydney this ninth day of July, 2008.

IAN MACDONALD, M.L.C., Minister for Primary Industries

SCHEDULE

All those pieces or parcels of land having a total area of 1.475 hectares or thereabouts situate in the Bega Valley Shire Council Area, Parish of Kiah, County of Auckland, being Lots 11, 12 and 14 in Deposited Plan 1066187 and being part of East Boyd State Forest No. 127 dedicated 4 November 1914 and part of No 4 Extension thereto, dedicated 19 March 1971, EXCLUSIVE OF any interests of the Commonwealth of Australia including without limitation any safeguarding arcs around the Navy and multipurpose wharf facility at Twofold Bay, Eden, being situated on Lot 1 Deposited Plan 1045865, together with any restrictions on user acquired by the Commonwealth under Section 51 of the Land Acquisition Act 1989 (Commonwealth) or as may be recorded or registered on title or in the general register of deeds or as may be notified by publication in the Commonwealth Government Gazette (vide Commonwealth of Australia Gazette No GN41 of 16 October 2002, in the land and interests in land being acquired by the Minister of Primary Industries hereinbefore mentioned. (04/0006)

LOCAL GOVERNMENT ACT 1993

Cancellation of Registration of Parties

IT is hereby notified that pursuant to Section 320 of the Local Government Act 1993 that the registration of the following parties is cancelled:

Community Before Developers – Stop Over Development

Leichhardt Council Community Independents No Politcs

> COLIN BARRY, Electoral Commissioner

New South Wales Electoral Commission Level 25, 201 Kent Street Sydney 2000 17 July 2008

MARITIME SERVICES ACT 1935

Section 38(4A)

Direction exempting certain vessels from the requirement that a registration number be displayed on each side of the vessel in accordance with clause 11(12) of the Water Traffic Regulations – NSW

DIRECTION

THE Maritime Authority of NSW (Trading as "NSW Maritime"), does pursuant to Section 38(4A) of the Maritime Services Act 1935 HEREBY DIRECT that Clause 11(12) of the Water Traffic Regulations – NSW ('the Regulation') which requires, inter alia, that a registrable vessel must have Registration Numbers displayed on each side of the vessel in figures at least 150mm high which are clearly distinguishable at a distance of at least 60 metres, DOES NOT APPLY to the vessels described in SCHEDULE 1, PROVIDED THAT there is full compliance with the conditions set out in SCHEDULE 2.

SCHEDULE 1

Description of Vessels

Jet Powered Surf Boards, or any motorised Surf Board.

SCHEDULE 2

Conditions To Which The Exempt Vessels are Subject

In order for a vessel described in Schedule 1 to be Exempt from the requirements of Clause 11(12) of the Regulation there must be full compliance with EACH of the following conditions:

- (a) The distinguishing number contained in the Certificate of Registration relating to the vessel, must be displayed in the following manner:
 - (i) in figures at least 100mm high which are manufactured from marine vinyl or similar product;
 - (ii) on each side of the front top leading surface of the vessel; and
 - (iii) securely attached and flush with the surface of the vessel.
- (b) Except in relation to the display of Registration Numbers, the vessel, and its owner and master, must comply with the all requirements for Personal Watercraft (PWC) under the Marine Legislation.

IT IS NOTED THAT:

If Schedule 2 is not adhered to, the vessel will be deemed to be in breach of Clause 11(13)(c) of the Water Traffic Regulations – NSW and both the Owner and Master are guilty of an offence under the Regulation.

REVOCATION OF THIS DIRECTION

This Direction may be revoked at any time by the Chief Executive of NSW Maritime or the General Manager, Recreational Boating and Regional Services, NSW Maritime.

DATE OF EFFECT AND EXPIRY

I have made this Direction after receiving an application from the Managing Director of Powerski Jetboards Australia Pty Ltd, a person affected by the Regulations, and being satisfied that compliance with the Regulations is unnecessary due to the physical construction of the vessel, the difficulty

which would be experienced if the vessels were required to display Registration Numbers as prescribed, and the adequate equivalent solution proposed above in Schedule 2.

This Direction is effective on and from 1 August 2008 until revoked by NSW Maritime

Dated this 17th day of July 2008.

BRETT MOORE, General Manager Recreational Boating & Regional Services

NATIONAL PARKS AND WILDLIFE ACT 1974

Corramy State Conservation Area

Bees Nest and Jerralong Nature Reserves

DRAFT plans of management for the above reserves have been prepared are available free of charge from the NPWS office at 55 Graham St, Nowra (phone 4423 2170) and on the website: www.environment.nsw.gov.au. Copies of the Corramy plan may also be viewed at Basin View Pharmacy, Shop 2/1 Tallyan Point Road, Basin View. Copies of the Bees Nest/Jerralong plan are also available from the park office at Bungonia State Conservation Area.

Written submissions on these plans must be received by The Planning Officer, National Parks and Wildlife Service, PO Box 707, Nowra NSW 2541 by 27th October 2008.

All submissions received by NPWS are a matter of public record and are available for public inspection upon request to NPWS. Your comments on these plans may contain information that is defined as "personal information" under the NSW Privacy and Personal Information Protection Act 1998. The submission of personal information with your comments is voluntary.

RACING ADMINISTRATION ACT 1998

Order

Sports Betting

I, Graham West, Minister for Gaming and Racing, in pursuance of sections 18 and 20 of the Racing Administration Act 1998, hereby amend the Schedule of Sports Betting Events and Approved Forms of Betting published in the Gazette of 3 January 2003 (as amended), by inserting the following additional Approved Form of Betting within the sport of Australian Rules Football:

Number of Disposals

Dated at Sydney this 9th day of July 2008.

GRAHAM WEST, M.P., Minister for Gaming and Racing

ST JOHN'S COLLEGE ACT, 1857

Notification of Consent

HON JAMES JACOB SPIGELMAN, Lieutenant-Governor.

I, THE HON JAMES JACOB SPIGELMAN, AC, Lieutenant-Governor of the State of New South Wales, with the advice of the Executive Council and in pursuant of Section 2 of

the Saint John's College Act, 1857, do, by this instrument, notify my consent to:

- (a) the land in the first schedule hereto, described as Lot 1 and Lot 2 DP1124852 being held by two corporate trustees, being the University of Sydney and the Rector and Fellows of Saint John's College as trustees for Saint John's College;
- (b) the trustees for Saint John's College (whether such corporate trustees or individual trustees) alienating to the University of Sydney and the University of Sydney accepting the revesting of the land in the first schedule hereto, described as Lot 1 in DP1124852 free of all trusts or obligations.

HON JAMES JACOB SPIGELMAN, Lieutenant-Governor

By His Excellency's Command,

JOHN HATZISTERGOS, M.L.C., Acting Minister for Education and Training

SCHEDULE

All that piece or parcel of land in the Local Government Area of Sydney, Parish of Petersham and the County of Cumberland being Lot 1 Deposited Plan 1124852.

All that piece or parcel of land in the Local Government Area of Sydney, Parish of Petersham and the County of Cumberland being Lot 2 Deposited Plan 1124852.

SYDNEY OLYMPIC PARK AUTHORITY ACT 2001

Land Acquisition (Just Terms Compensation) Act 1991

Notice of Compulsory Acquisition of Land at Sydney Olympic Park

SYDNEY OLYMPIC PARK AUTHORITY declares, with the approval of Her Excellency the Governor, that the land described in the Schedule below, is acquired by compulsory process under the provisions of the Land Acquisition (Just Terms Compensation) Act 1991 for the purposes of the Sydney Olympic Park Authority Act 2001.

(SOPA Road Closure M2008/006)

Dated at Sydney this 11th day of July 2008.

ALAN MARSH, Chief Executive Officer

SCHEDULE

All those pieces or parcels of land situated at Sydney Olympic Park in the Municipality of Auburn, Parish of Concord, County of Cumberland, being Lot 50 Deposited Plan 1045522, Lot 1 Deposited Plan 1122970 and Lot 1 Deposited Plan 1122971.

SYDNEY WATER ACT, 1994

Land Acquisition (Just Terms Compensation) Act, 1991

Notice of Compulsory Acquisition of Land and Easements at Silverdale in the Local Government Area of Wollondilly

SYDNEY WATER CORPORATION declares, with the approval of Her Excellency, the Governor, that the land described in the First and Second Schedules hereto, and the

interest in land described in the Third Schedule hereto are acquired by compulsory process under the provisions of the Land Acquisition (Just Terms Compensation) Act, 1991 for the purpose of the Sydney Water Act 1994.

Dated at Sydney this 17th day of July 2008.

Signed for Sydney Water Corporation	Signad M Dawley
by its Attorneys	Signed – M Rowley
Mark Rowley)))
Peter Byrne)	
······································	Signed – P Byrne
who hereby state at the time of executing this	o Signed – I Dyine
instrument have no notice of the revocation of	
· · · · · · · · · · · · · · · · · · ·	
the Power of Attorney Registered No. 606	
Book 4541 under the Authority of which this)
instrument has been executed.	

SCHEDULE 1

All that piece or parcel of land being Lot 141 in Deposited Plan 1107553 having an area of 466.3m2 being part Lot 14 DP264321 in the Local Government Area of Wollondilly Shire, Parish of Warragamba, County of Camden and State of New South Wales.

SCHEDULE 2

All that piece or parcel of land being Lot 1 in Deposited Plan 1107513 having an area of 288.7m2 being part of Lot 114 in Deposited Plan 251788 in the Local Government Area of Wollondilly Shire, Parish of Warragamba, County of Camden and State of New South Wales excepting thereout an Easement for Drainage 3 Wide more fully described in Part 3 Schedule 4A of the Conveyancing Act 1991 in favour of Wollondilly Shire Council as shown in DP 1107513 as "(B) PROPOSED EASEMENT FOR DRAINAGE 3 WIDE 63.2 m2".

SCHEDULE 3

An Easement for Access, Electricity Purposes, Sewerage Purposes, Telecommunications Purposes and Water Supply Purposes more fully described in Memorandum 7158335G over all that piece and parcel of land having a total of 546.5m2 in the Local Government Area of Wollondilly Shire, Parish of Warragamba, County of Camden and State of New South Wales, being the land shown on Deposited Plan 1107513 as "(A) PROPOSED EASEMENT FOR ACCESS AND SERVICES VARIABLE WIDTH".

[Sydney Water references: 2004/15201F and 2004/15205F]

TRANSPORT ADMINISTRATION ACT 1988

THE Minister for Transport has approved of the closure of the following railway level crossing under section 99B of the Transport Administration Act 1988:

Private Railway Level Crossing at Table Top (Gibbon) on the Main Southern Rail Line at rail kilometres 633.900

All rights, easements and privileges in relation to this railway level crossing are now extinguished.

JOHN ARTHUR WATKINS, M.P., Minister for Transport

SYDNEY WATER CATCHMENT MANAGEMENT (PROSPECT SPECIAL AREA) ORDER 2008

under the

Sydney Water Catchment Management Act 1998

1 Name of Order

This Order is the Sydney Water Catchment Management (Prospect Special Area) Order 2008.

2 Special area

Land at Prospect as shown edged red on the map marked "Declaration of Prospect Special Area", dated 6 December 2006 and deposited in the office of the Sydney Catchment Authority is declared to be a special area for the purposes of section 44 of the Sydney Water Catchment Management Act 1998.

NATIONAL PARKS AND WILDLIFE ACT, 1974

Yabbra Spring Aboriginal Place

IN pursuance of the powers vested in me under section 84 of the National Parks and Wildlife Act 1974, I, the Minister for Climate Change, Environment and Water, do, by this my order, declare such of the lands described hereunder as an Aboriginal Place.

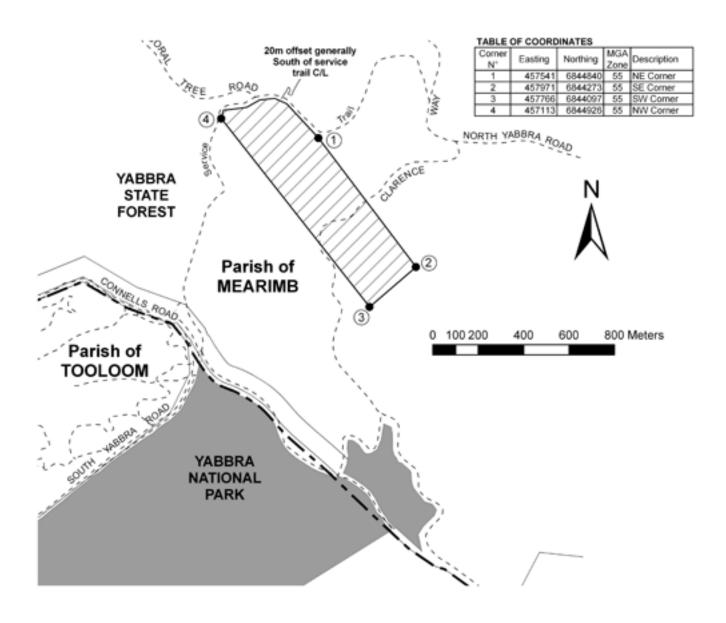
The values of the Aboriginal Place include natural mythological sites identified as *juribihl* (or spiritual) sites. Such sites are highly significant to the Githabul people, each of which is owned, used and protected by a particular Githabul family group

VERITY FIRTH, M.P., Minister for Climate Change and the Environment

DESCRIPTION

Land District – Casino; LGA – Kyogle

County Buller, Parish Mearimb, about 28ha, being area shown hatched in diagram hereunder: DECC/06/07276.



Protection of the Environment Operations (Waste) Regulation 2005 – General Exemption Under Part 6, Clause 51 and 51A

The food waste compost exemption 2008

Name

1. This exemption is to be known as 'The food waste compost exemption 2008'.

Commencement

2. This exemption commences on 25 July 2008. 'The food waste compost exemption 2008' which commenced 20 June 2008 is revoked from 25 July 2008.

Duration

3. This exemption is valid until revoked by the Environment Protection Authority (EPA) by notice published in the Government Gazette.

Legislation

- 4. Under the *Protection of the Environment Operations (Waste) Regulation 2005* (the Regulation):
- 4.1. Clause 51 (2) authorises the EPA to grant an exemption in relation to any matter or thing including an activity or class of activities, and
- 4.2. Clause 51A authorises the EPA to exempt a person from any of the following provisions in relation to an activity or class of activities relating to certain waste that is to be land applied or used as a fuel:
 - the provisions of sections 47 to 49 and 88 of the *Protection of the Environment Operations Act 1997* (the Act),
 - the provisions of Schedule 1 to the Act, either in total or as they apply to a particular activity, and
 - the provisions of Part 3 and clauses 45 and 47 of the Regulation.

Exemption

- 5. In this Notice of Exemption:
- 5.1. The responsible person listed in Column 1 of Table 1 is exempt from the provision/s listed in Column 2 of that table but only in relation to activities involving the relevant waste and only where the responsible person complies with the conditions set out in this Notice.
 - However, this Notice of Exemption does not exempt the responsible person from the provisions specified in Column 2 where the relevant waste is received at premises that are, despite this exemption, required to be licensed for waste disposal (application to land) activities under the provisions of the Act.
- 5.2. Where a responsible person complies with the conditions of this Notice of Exemption, the activity referred to in Schedule 1 from which that person is exempt is taken to be a non-scheduled activity for the purposes of the Act.

Table 1

Column 1	Column 2	
Responsible person	Provisions from which the responsible person is exempt	
Processor	section 48 of the Act in respect of clause 39 of Schedule 1 to the Act	
Consumer	section 48 of the Act in respect of clauses 34, 39, 41 and 42 of Schedule 1 to the Act	
	section 88 of the Act clause 47 of the Regulation	

This Notice of Exemption is a general exemption for the purposes of clause 51(3) of the Regulation.

Definitions

6. In this Notice of Exemption:

ARMCANZ means the *Australian Guidelines for Sewerage Systems - Biosolids Management*, published in 1995 by the ARMCANZ Water Technology Committee, Canberra and updated from time to time.

Composting means a process whereby the food waste and/or raw mulch, source separated garden organics, forestry and sawmill residues and urban wood residues, undergoes a process of managed biological transformation:

- (a) to achieve pasteurisation, and
- (b) for a period of not less than a total of 6 weeks of composting and curing and/or until an equivalent level of biological stability can be demonstrated.

Consumer means a person who applies, causes, or permits the application to land of food waste compost within the definitions of "application to land" in accordance with the Act. The consumer may be the landholder responsible for the land to which food waste compost is applied.

Engineered wood products means engineered or composite wood products such as particleboard, oriented strand board, plywood, laminated veneer lumber, glulam or fibreboard that are manufactured with glues, resins, water repellents, fire retardants, fungal inhibitors and/or other chemicals.

Food waste means waste from the manufacture, preparation, sale or consumption of food but does not include grease trap waste, animal waste or dissolved air flotation (DAF) sludges. This includes waste from the kerbside collection of source separated food waste.

Food waste compost means food waste that has undergone composting in combination with any of the following:

- (a) raw mulch,
- (b) source separated garden organics,
- (c) forestry and sawmill residues, and
- (d) urban wood residues.

Forestry and sawmill residues are untreated and uncontaminated plant materials from forestry operations such as logging, silviculture and sawmilling. Forestry and sawmill residues include materials such as bark, woodchip, sawdust and wood fibre that are collected as a source separated material stream for processing.

Pasteurisation means a process whereby the food waste and/or raw mulch, source separated garden organics, forestry and sawmill residues and urban wood residues, are treated to significantly reduce the numbers of plant and animal pathogens and plant propagules. It must undergo:

- (a) Appropriate turning of outer material to the inside of the windrow so that the whole mass is subjected to a minimum of 3 turns with the internal temperature reaching a minimum of 55°C for 3 consecutive days before each turn, or
- (b) An alternative process that guarantees the same level of pathogen reduction as required by ARMCANZ, and the elimination of plant propagules.

Preservative treated and coated wood residues means wood residues that are preservative treated with chemicals such as copper chrome arsenate (CCA), high temperature creosote (HTC), pigmented emulsified creosote (PEC) and light organic solvent preservative (LOSP) and/or coated with substances such as varnish or paint.

Processor means a person who processes, mixes, blends, or otherwise incorporates food waste compost into a material for supply to a consumer.

Raw mulch is any compostable organic plant material that is applied to land as a recycled organic product without having been subjected to an effective pasteurisation or composting process. Such materials may be shredded and/or screened to a preferred particle size grading for particular applications. Raw mulches include materials such as horticultural barks, leaf mulch and wood chip mulch produced from source separated garden organics, forestry and sawmill residues and urban wood residues

Relevant waste means food waste compost that meets the requirements of Section 7.

Source separated garden organics means garden vegetation and plant materials that are segregated at the point of generation and are collected as a separate material stream for processing. Source separated garden organics includes material from Council garden waste collections and public drop-off collections and can include materials such as branches, grass, leaves, plant trimmings, tree stumps, bark, and the like.

Urban wood residues means untreated and uncontaminated urban derived timber and wood material that is collected as a separate material stream for processing. Urban wood residues includes materials such as off-cuts, saw dust, wood shavings, packaging crates and pallets but does not include preservative treated and coated wood residues or engineered wood products..

General conditions

- 7. This Notice of Exemption is subject to the following conditions:
- 7.1. The food waste compost can only be applied to land as compost, a soil amendment material or for the purpose of biofiltration.
- 7.2. The processor of food waste compost must provide a written statement of compliance to the consumer with each transaction, certifying that the food waste compost complies with the relevant conditions of this exemption.
- 7.3. The consumer must land apply the food waste compost within a reasonable period of time.

Exemption Granted

Mark Gorta Manager, Waste Management Section Environment Protection Authority by delegation

Notes

The EPA may amend or revoke this exemption at any time. It is the responsibility of the generator, processor and consumer to ensure that they comply with all relevant requirements of the most current exemption. The current version of an exemption will be available on the EPA website: www.environment.nsw.gov.au

In gazetting this general exemption, the EPA is exempting the relevant waste from the specific requirements of the Act and Regulations as stated in this exemption. The EPA is not in any way endorsing the use of this substance or guaranteeing that the substance will confer benefit.

The use of exempted material remains subject to other relevant environmental regulations within the Act and Regulations. For example, a person who pollutes land (s142A) or water (s120), or does not meet the special requirements for asbestos waste (clause 42), regardless of having an exemption, is guilty of an offence and subject to prosecution.

For the purposes of arrangements between a generator, a processor and a consumer, a 'transaction' is taken to mean the contractual agreement between the two parties which specifies the exchange of waste material from one party to another. A 'statement of compliance' must be in writing and be provided with each transaction.

The conditions set out in this exemption are designed to minimise the risk of potential harm to the environment, human health or agriculture, however, neither this exemption nor these conditions guarantee that the environment, human health or agriculture will not be harmed.

It should be noted that other contaminants may be present in the relevant waste that can potentially cause harm. Application rates may need to be lower than those listed in the exemption depending on local circumstances and should be determined as appropriate to those circumstances prior to application. Plants may display symptoms of toxicity, and/or reductions in yield may occur at values below the maximum concentration limits specified in this exemption.

The consumer should assess whether or not the exempted material is fit for the purpose the material is proposed to be used and whether this use will cause harm. The consumer may need to seek expert engineering or technical advice.

This exemption does not apply to any material received at a premises that is required to be licensed for waste disposal (application to land) activities under the provisions of the Act. This exemption does not remove the need for a site at which processing occurs to be licensed, if required under Schedule 1 of the Act.

This exemption does not alter the requirements of any other relevant legislation that must be met in utilising this material, including for example, the need to prepare a Material Safety Data Sheet (MSDS).

Regardless of any exemption provided by the EPA, the person who causes or permits the application of the substance to land must ensure that the action is lawful and consistent with the development consent requirements of the land.

All records required to be kept under this exemption must be made available to authorised officers of the EPA upon request.

Failure to comply with the conditions of this Notice of Exemption may constitute an offence under clause 51 of the Regulation and the responsible person will be required to comply with the normal regulatory provisions.

Protection of the Environment Operations (Waste) Regulation 2005 – General Exemption Under Part 6, Clause 51 and 51A

The excavated natural material exemption 2008

Name

1. This exemption is to be known as 'The excavated natural material exemption 2008'.

Commencement

2. This exemption commences on 25 July 2008. 'The excavated natural material exemption 2008' which commenced 20 June 2008 is revoked from 25 July 2008.

Duration

3. This exemption is valid until revoked by the Environment Protection Authority (EPA) by notice published in the Government Gazette.

Legislation

- 4. Under the *Protection of the Environment Operations (Waste) Regulation 2005* (the Regulation):
- 4.1. Clause 51 (2) authorises the EPA to grant an exemption in relation to any matter or thing including an activity or class of activities, and
- 4.2. Clause 51A authorises the EPA to exempt a person from any of the following provisions in relation to an activity or class of activities relating to certain waste that is to be land applied or used as a fuel:
 - the provisions of sections 47 to 49 and 88 of the *Protection of the Environment Operations Act 1997* (the Act),
 - the provisions of Schedule 1 to the Act, either in total or as they apply to a particular activity, and
 - the provisions of Part 3 and clauses 45 and 47 of the Regulation.

Exemption

- 5. In this Notice of Exemption:
- 5.1. The responsible person listed in Column 1 of Table 1 is exempt from the provision/s listed in Column 2 of that table but only in relation to activities involving the relevant waste and only where the responsible person complies with the conditions referred to in Column 3 of the table.
 - However, this Notice of Exemption does not exempt the responsible person from the provisions specified in Column 2 where the relevant waste is received at premises that are, despite this exemption, required to be licensed for waste disposal (application to land) activities under the provisions of the Act.
- 5.2. Where a responsible person complies with the conditions of this Notice of Exemption, the activity referred to in Schedule 1 from which that person is exempt is taken to be a non-scheduled activity for the purposes of the Act.

Table 1

Column 1	Column 2	Column 3	
Responsible person	Provisions from which the responsible person is exempt	Conditions to be met by the responsible person	
Processor	section 48 of the Act in respect of clause 39 of Schedule 1 to the Act	all requirements specified in section 7 and 8	
Consumer	section 48 of the Act in respect of clauses 34, 39, 41 and 42 of Schedule 1 to the Act section 88 of the Act clause 47 of the Regulation	all requirements specified in section 7 and 9	

This Notice of Exemption is a general exemption for the purposes of clause 51(3) of the Regulation.

Definitions

6. In this Notice of Exemption:

Characterisation means sampling and testing that must be conducted on the excavated natural material for the range of chemicals and other attributes listed in Column 1 of Table 2.

Composite sample means a sample that combines 5 discrete sub-samples into a single sample for the purpose of analysis.

Consumer means a person who applies, causes, or permits the application to land of excavated natural material within the definitions of "application to land" in accordance with the Act. The consumer may be the landholder responsible for the land to which excavated natural material is applied.

Excavated natural material is naturally occurring rock and soil (including but not limited to materials such as sandstone, shale, clay and soil) that has:

- a) been excavated from the ground, and
- b) contains at least 98% (by weight) natural material, and
- c) does not meet the definition of Virgin Excavated Natural Material in the Act.

Excavated Natural Material does not include material that has been processed or contains acid sulphate soils (ASS) or potential acid sulphate soils (PASS).

Processor means a person who generates, processes, mixes, blends, or otherwise incorporates excavated natural material into a material for supply to a consumer.

Relevant waste means the waste excavated natural material that meets the requirements of Section 7.

Validation means ensuring that test results comply with the conditions of this exemption prior to supply to a consumer.

General conditions

- 7. This Notice of Exemption is subject to the following conditions:
- 7.1. The chemical concentration or other attribute of the excavated natural material listed in Column 1 of Table 2 must not exceed any of the following:
 - 7.1.1. the absolute maximum concentration or other value listed in Column 3 of Table 2,
 - 7.1.2. for characterisation tests, the maximum average (based on the arithmetic mean) concentration or other value listed in Column 2 of Table 2 and
- 7.2. The excavated natural material can only be applied to land as engineering fill or used in earthworks.

Processor responsibilities

- 8. The following conditions must be met by the processor for this exemption to apply:
- 8.1. Sampling must be undertaken in accordance with Australian Standard 1141 Methods for sampling and testing aggregates (or equivalent). Sampling and information on sample storage and preparation must be detailed in a written sampling plan.
- 8.2. Where the excavated natural material is generated as part of a continuous process, the processor must undertake characterisation sampling according to the requirements listed in Column 1 and Column 2 of Table 3.
- 8.3. Where there is a change in inputs that is likely to affect the properties in the excavated natural material, characterisation must be repeated.
- 8.4. The excavated natural material must be appropriately stored until the characterisation test results are validated, i.e., obtained and assessed as compliant with this exemption.
- 8.5. Processors must keep a written record of all characterisation test results for a period of three years.
- 8.6. The processor of excavated natural material must provide a written statement of compliance to the consumer with each transaction, certifying that the excavated natural material complies with the relevant conditions of this exemption.
- 8.7. The processor of excavated natural material must make information on the latest characterisation test results available to the consumer.

Consumer responsibilities

- 9. The following conditions must be met by the consumer for this exemption to apply:
- 9.1. Records of the quantity of the excavated natural material received by the consumer and the suppliers' name and address must be kept for a period of three years.
- 9.2. The consumer must land apply the relevant waste within a reasonable period of time.

Chemical and other material property requirements

10. This Notice of Exemption only applies to excavated natural material where the chemical and other attributes listed in Column 1 of Table 2 comply with the chemical concentrations and other values listed in Column 2 and Column 3 of Table 2, when analysed according to test methods specified in Column 4 of Table 2.

Table 2

Column 1	Column 2	Column 3	Column 4
Chemicals and other attributes	Maximum average concentration for characterisation (mg/kg 'dry weight' unless otherwise specified)	Absolute maximum concentration (mg/kg 'dry weight' unless otherwise specified)	Test method specified within Section
1. Mercury	0.5	1	12.1
2. Cadmium	0.5	1	12.2
3. Lead	50	100	12.2
4. Arsenic	20	40	12.2
5. Chromium (total)	50	100	12.2
6. Copper	50	100	12.2
7. Nickel	30	60	12.2
8. Zinc	100	200	12.2
9. Electrical Conductivity	1.5 dS/m	3 dS/m	12.3
10. pH *	6 to 9	5.5 to 10	12.3
11. Total Polycyclic Aromatic Hydrocarbons (PAHs)	20	40	12.4
12. Benzo(a)pyrene	0.5	1	12.4
13. Total Petroleum Hydrocarbons (TPHs)	250	500	12.5
14. Total Chlorinated Hydrocarbons	0.5	1	12.6
15. Rubber, plastic, bitumen, paper, cloth, paint and wood	0.05%	0.10%	12.7

^{*}Note: The ranges given for pH are for the minimum and maximum acceptable pH values in the excavated natural material.

Sampling and testing requirements

11. This Notice of Exemption only applies to excavated natural material sampled according to the requirements in Table 3.

Table 3

Column 1	Column 2
Characterisation frequency	Validation
10 composite samples per 4,000 tonnes.	Required

Test methods

- 12. All testing must be undertaken by analytical laboratories accredited by the National Association of Testing Authorities, or equivalent. All chemicals and other attributes listed in Column 1 of Table 2 must be measured in accordance with the test methods specified below:
- 12.1. Test methods for measuring the mercury concentration in excavated natural material:
 - 12.1.1. Particle size reduction & sample splitting may be required.
 - 12.1.2. Analysis using USEPA SW-846 Method 7471B Mercury in solid or semisolid waste (manual cold vapour technique), or an equivalent analytical method with a detection limit < 20% of the stated absolute maximum concentration in Table 2, Column 3 (i.e. 0.05 mg/kg dry weight).
 - 12.1.3. Report as mg/kg dry weight.
- 12.2. Test methods for measuring chemicals 2 8 in excavated natural material:
 - 12.2.1. Particle size reduction & sample splitting may be required.
 - 12.2.2. Sample preparation by digesting using USEPA SW-846 Method 3051A Microwave assisted acid digestion of sediments, sludges, soils, and oils.
 - 12.2.3. Analysis using USEPA SW-846 Method 6010C Inductively coupled plasma atomic emission spectrometry, or an equivalent analytical method with a detection limit < 10% of the stated absolute maximum concentration in Table 2, Column 3 (i.e. 10 mg/kg dry weight for lead).
 - 12.2.4. Report as mg/kg dry weight.
- 12.3. Test methods for measuring electrical conductivity and pH in excavated natural material:
 - 12.3.1. Sample preparation by mixing 1 part excavated natural material with 5 parts distilled water.
 - 12.3.2. Analysis using Method 103 (pH) and 104 (Electrical Conductivity). In Schedule B (3): Guideline on Laboratory Analysis of Potentially Contaminated Soils, National Environment Protection (Assessment of Site Contamination) Measure 1999 (or an equivalent analytical method).
 - 12.3.3. Report electrical conductivity in deciSiemens per metre (dS/m).
- 12.4. Test method for measuring PAHs and benzo(a)pyrene in excavated natural material:
 - 12.4.1. Analysis using USEPA SW-846 Method 8100 Polynuclear aromatic hydrocarbons (or an equivalent analytical method).
 - 12.4.2. Calculate the sum of all 16 PAHs for total PAHs.
 - 12.4.3. Report total PAHs as mg/kg dry weight.
 - 12.4.4. Report benzo(a)pyrene as mg/kg.
- 12.5. Test method for measuring TPHs in excavated natural material:
 - 12.5.1. Method 506 (Petroleum Hydrocarbons). *In* Schedule B (3): Guideline on Laboratory Analysis of Potentially Contaminated Soils, National Environment Protection (Assessment of Site Contamination) Measure 1999 (or an equivalent analytical method).
 - 12.5.2. Report as mg/kg dry weight.

- 12.6. Test methods for measuring total chlorinated hydrocarbons in excavated natural material:
 - 12.6.1. Analysis using USEPA SW-846 Method 8021B Aromatic and halogenated volatiles by gas chromatography using photoionization and/or electrolytic conductivity detectors (or an equivalent analytical method).
 - 12.6.2. Calculate the total sum of carbon tetrachloride, chlorobenzene, chloroform, 1,2-dichlorobenzene, 1,4-dichlorobenzene, 1,2-dichloroethane, 1,1-dichloroethene, 1,2-dichlorothene (2 isomers), dichloromethane (methylene chloride), 1,1,1,2-tetrachloroethane, 1,1,2,2-tetrachloroethane, 1,2,4-trichlorobenzene, 1,1,1-trichloroethane, 1,1,2-trichloroethane, trichloroethene, vinyl chloride and hexachlorobutadiene concentrations.
 - 12.6.3. Report total chlorinated hydrocarbons as mg/kg.
- 12.7. Test method for measuring 15 in excavated natural material:
 - 12.7.1. NSW Roads & Traffic Authority Test Method T276 Foreign Materials Content of Recycled Crushed Concrete (or an equivalent method).
 - 12.7.2. Report as %.

Exemption Granted

Mark Gorta Manager, Waste Management Section Environment Protection Authority by delegation

Notes

The EPA may amend or revoke this exemption at any time. It is the responsibility of the generator, processor and consumer to ensure that they comply with all relevant requirements of the most current exemption. The current version of an exemption will be available on the EPA website: www.environment.nsw.gov.au

In gazetting this general exemption, the EPA is exempting the relevant waste from the specific requirements of the Act and Regulations as stated in this exemption. The EPA is not in any way endorsing the use of this substance or guaranteeing that the substance will confer benefit.

The use of exempted material remains subject to other relevant environmental regulations within the Act and Regulations. For example, a person who pollutes land (s142A) or water (s120), or does not meet the special requirements for asbestos waste (clause 42), regardless of having an exemption, is guilty of an offence and subject to prosecution.

For the purposes of arrangements between a generator, a processor and a consumer, a 'transaction' is taken to mean the contractual agreement between the two parties which specifies the exchange of waste material from one party to another. A 'statement of compliance' must be in writing and be provided with each transaction.

The conditions set out in this exemption are designed to minimise the risk of potential harm to the environment, human health or agriculture, however, neither this exemption nor these conditions guarantee that the environment, human health or agriculture will not be harmed.

The consumer should assess whether or not the exempted material is fit for the purpose the material is proposed to be used and whether this use will cause harm. The consumer may need to seek expert engineering or technical advice.

This exemption does not apply to any material received at a premises that is required to be licensed for waste disposal (application to land) activities under the provisions of the Act. This exemption does not remove the need for a site at which processing occurs to be licensed, if required under Schedule 1 of the Act.

This exemption does not alter the requirements of any other relevant legislation that must be met in utilising this material, including for example, the need to prepare a Material Safety Data Sheet (MSDS).

Regardless of any exemption provided by the EPA, the person who causes or permits the application of the substance to land must ensure that the action is lawful and consistent with the development consent requirements of the land.

All records required to be kept under this exemption must be made available to authorised officers of the EPA upon request.

Failure to comply with the conditions of this Notice of Exemption may constitute an offence under clause 51 of the Regulation and the responsible person will be required to comply with the normal regulatory provisions.

PRIVATE ADVERTISEMENTS

COUNCIL NOTICES

ALBURYCITY COUNCIL

Roads Act 1993, Section 162

Naming of Roads

NOTICE is given that AlburyCity Council, in pursuance of section 162 of the Roads Act 1993, has named an unnamed road at Table Top as Landale Lane. This road is approximately 200m long. It runs off the eastern side of the Hume Highway opposite the recently closed east-west section of Perryman Lane that previously crossed the Great Southern Railway. LESLIE G. TOMICH, General Manager, AlburyCity Council, PO Box 323, Albury NSW 2640.

[4046]

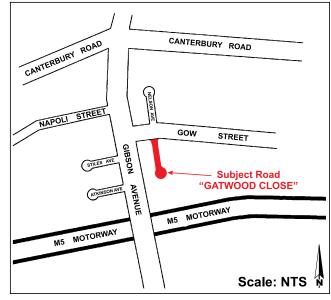
BANKSTOWN CITY COUNCIL

Roads Act 1993, No. 33

Naming of Road - Gatwood Close, Padstow

NOTICE is hereby given that Bankstown City Council, in pursuance of section 162 of the Roads Act 1993, No. 33, has named a new road in the subdivision located at 56 Gibson Avenue, Padstow, shown as Subject Road "Gatwood Close" on the map below.

Named: Gatwood Close.



WAYNE CARTER, General Manager, Bankstown City Council, PO Box 8, Bankstown NSW 1885.

[4047]

BURWOOD COUNCIL

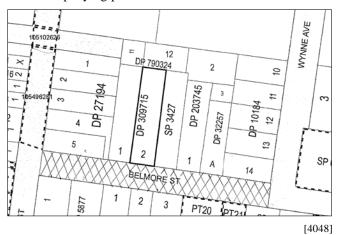
Roads Act 1993, Section 16

Dedication of Land as Public Road

NOTICE is hereby given that Burwood Council in pursuance of section 16 of the Roads Act 1993, dedicates the land described in the Schedule as public road. P. ROMANO, General Manager, Burwood Council, PO Box 240, Burwood NSW 1805.

SCHEDULE

That part of Belmore Street, Burwood, being the land contained in Deed of Conveyance Number 634 Book 48 and the land contained in Conveyance Book 45 Number 660, Parish of Concord, County of Cumberland and Local Government Area of Burwood, as shown cross-hatched on the accompanying plan.



COONAMBLE SHIRE COUNCIL

NOTICE is hereby given that Coonamble Shire Council, in pursuance of section 162 of the Roads Act 1993, has renamed roads as follows:

Location from	Designation	New Name
Coonamble		
50km south east	SR 6	BRAMBLE ROAD
27km north west	SR 7	WINGADEE ROAD
42km north west	SR 14	QUABATHOO ROAD
6km south east	SR 17 a	SHACKLINS ROAD
38km south east	SR 17 b	OLD WONGY ROAD
38km south east	SR 17 c	OAKWOOD LANE
33km north north east	SR 24	YARRANVILLE LANE
44km south east	SR 46	QUANDA ROAD
22km south west	SR 52	TALEGAR LANE
39km east	SR 53	ROSEWOOD ROAD
38km north	SR 54	FLODDENDIELD ROAD
4km south	SR 58	OLD DUBBO ROAD
36km north north west	SR 60 a	QUANDONG ROAD
52km west	SR 60 b	PERONNE ROAD
35km south south west	SR 64	WEST POINT ROAD
31km south east	SR 93	WALLA WALLA ROAD
45km north	SR 97	HOLLYWOOD LANE
46km north north east	SR 100	HOLLYWOOD LANE
36km west	SR 102	THURN ROAD
55km north west	SR 111	KEEWONG LANE
23km south	SR 119	NORTONGONG ROAD
53km south south east	SR 129	WARRAGWONG ROAD
43km west	SR 132	WOOL SHED ROAD
18km south	SR 140 b	ORWELL SOUTH ROAD
49km west	MR 202	MERRI MERRI ROAD
	(north of	
	Quambone)	
8km south	SR 203	WOODLANDS ROAD

No objections to the proposed names were received within the prescribed period of time. JOHN J. GRIFFITHS, General Manager, Coonamble Shire Council, PO Box 249, Coonamble NSW 2829. [4049]

BURWOOD COUNCIL

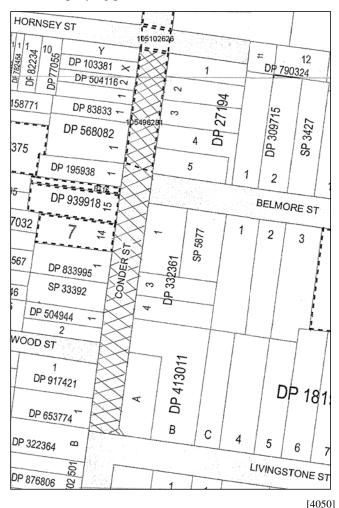
Roads Act 1993, Section 16

Dedication of Land as Public Road

NOTICE is hereby given that Burwood Council in pursuance of section 16 of the Roads Act 1993, dedicates the land described in the Schedule as public road. P. ROMANO, General Manager, Burwood Council, PO Box 240, Burwood NSW 1805.

SCHEDULE

That part of Conder Street, Burwood, being the land contained in Deed of Conveyance Number 634 Book 48, Parish of Concord, County of Cumberland and Local Government Area of Burwood, as shown cross-hatched on the accompanying plan.



LAKE MACQUARIE CITY COUNCIL

Naming of Roads

NOTICE is given by Council in pursuance of section 162.1 of the Roads Act 1993, as amended, Council has named the following roads:

Location/Description
Subdivision of Lot 11, DP 1027724,
John Darling Avenue, Belmont North.

New Road Names
John Fallins
Close, Belmont
North.

Subdivision of Lot 22, DP 1015155, Grasmere Way, Lakelands.

Warners Bay. Yuruga Street, Warners Bay. Paluna Street, Warners Bay. Inala Street, Warners Bay.

Kanangra Street,

Subdivision of Lot 2, DP 813855, Groves Road, Bennetts Green.

Templar Place, Bennetts Green.

No objections to the proposed names were received within the advertising period. BRIAN BELL, General Manager, Lake Macquarie City Council, Box 1906, Hunter Region Main Centre NSW 2310. [4051]

LAKE MACQUARIE CITY COUNCIL

Proposed Naming of Roads

NOTICE is given by Council in pursuance of section 162.1 of the Roads Act 1993, as amended, proposes to name the following roads:

Location Name

Subdivision of Lot 1, DP 343719 A R Cant Street, and Lot 1, DP 506708, Ocean Street, Dudley.

Dudley.

Subdivision of Lots 12 to 18, section 24, DP 758707 and Lot 488, DP 755242, Skye Street, Morisset.

Plummer Avenue, Morisset and Auburn Avenue, Morisset.

Written objections to the proposed naming will be accepted up to one month after publication date of this Notice. The reasons for objection need to be clearly stated. For further information contact Stephen Pichaloff on (02) 4921 0534. Brian Bell, General Manager, Lake Macquarie City Council, Box 1906, Hunter Region Main Centre NSW 2310.

[4052]

MIDCOAST COUNTY COUNCIL

Local Government Act 1993

Land Acquisition (Just Terms Compensation) Act 1991

Notice of Compulsory Acquisition of Land

MIDCOAST COUNTY COUNCIL declares with the approval of His Excellency the Lieutenant Governor, that the land described in the Schedule below, excluding any mines or deposits of minerals in the land, is acquired by compulsory process in accordance with the provisions of the Land Acquisition (Just Terms Compensation) Act 1991, for the purposes of the Forster Sewerage Augmentation Scheme. Dated at Taree, this 3rd day of April 2008. N. HANINGTON, General Manager, MidCoast County Council, PO Box 671, Taree NSW 2430.

SCHEDULE

Lot 126, DP 264330.

[4053]

MIDCOAST COUNTY COUNCIL

Local Government Act 1993

Land Acquisition (Just Terms Compensation) Act 1991

Notice of Compulsory Acquisition of Land

MIDCOAST COUNTY COUNCIL declares with the approval of His Excellency the Lieutenant Governor, that the land described in the Schedule below, excluding any mines or deposits of minerals in the land, is acquired by compulsory process in accordance with the provisions of the Land Acquisition (Just Terms Compensation) Act 1991, for the purposes of the Tea Gardens Water Supply Scheme. Dated at Taree, this 11th day of April 2008. N. HANINGTON, General Manager, MidCoast County Council, PO Box 671, Taree NSW 2430.

SCHEDULE

Lot 1, DP 804975.

[4054]

MOSMAN MUNICIPAL COUNCIL

Roads Act 1993, Section 10 Dedication of Public Road

NOTICE is hereby given that Mosman Municipal Council pursuant to section 10 of the Roads Act 1993, dedicates the Council owned land, detailed in the Schedule below as public road. Dated at Mosman, on 21 July 2008. V. H. R. MAY, General Manager, Mosman Municipal Council, PO Box 211, Spit Junction NSW 2088.

SCHEDULE

Lot 30, section B, DP 3558; Lot 11, section C, DP 3558 and Lot 12, section C, DP 3558. [4055]

MUSWELLBROOK SHIRE COUNCIL

Roads Act 1993, Section 10

NOTICE is hereby given that Muswellbrook Shire Council dedicates the lands described in the Schedule below as public road under section 10 of the Roads Act 1993. S. McDONALD, General Manager, Muswellbrook Shire Council, PO Box 122, Muswellbrook NSW 2333.

SCHEDULE

Lot 71, DP 748543.

[4056]

SHOALHAVEN CITY COUNCIL

Local Government Act 1993

Land Acquisition (Just Terms Compensation) Act 1991 Notice of compulsory acquisition of land

SHOALHAVEN CITY COUNCIL declares, with the approval of Her Excellency the Governor that the easements described in the Schedule below, excluding mines and deposits of minerals within the land, are acquired by compulsory process in accordance with the provisions of the Land Acquisition (Just Terms Compensation) Act 1991 for sewerage purposes.

Dated at Nowra this 22nd day of July 2008.

RUSS PIGG, General Manager

SCHEDULE

INTEREST IN LAND

Easement rights as described under the heading Sewer Pipeline (Shoalhaven) in the terms set out hereunder over the site shown in:

Deposited Plan 1119827 as:

'(A) PROPOSED EASEMENT FOR SEWER PIPELINE 7 WIDE AND VARIABLE' within Lot 24 in Deposited Plan 703426.

'(B) PROPOSED EASEMENT FOR SEWER PIPELINE VARIABLE WIDTH' within Lot 11 in Deposited Plan 703426.

Deposited Plan 1120003 as:

'(A) PROPOSED SEWERAGE EASEMENT 7 WIDE AND 10.06 WIDE 'within Lot 212 in Deposited Plan 884276, Lot 1 in Deposited Plan 785981, Lot 175 in Deposited Plan 755923, Lot 4 in Deposited Plan 785981 and Lot 22 in Deposited Plan 812707.

Deposited Plan 1119826 as:

'(A) PROPOSED EASEMENT FOR SEWER PIPELINE 7 WIDE within Lot 2 in Deposited Plan 553368.

Deposited Plan 1125068 as:

'(B) PROPOSED EASEMENT FOR SEWER PIPELINE 9 WIDE within Lot 37 in Deposited Plan 708730.

Rights to be Acquired:

Easement for drainage of sewage

- 1 The body having the benefit of this easement may:
 - (a) drain sewage, sullage and other fluid wastes in pipes through each lot burdened, but only within the site of this easement, and
 - (b) do anything reasonably necessary for that purpose, including:
 - entering the lot burdened, and
 - taking anything on to the lot burdened, and
 - · using any existing line of pipes, and
 - carrying out works, such as constructing, placing, repairing or maintaining pipes and equipment.
- 2 In exercising those powers, the body having the benefit of this easement must:
 - (a) ensure all work is done properly, and
 - (b) cause as little inconvenience as is practicable to the owner and any occupier of the lot burdened, and
 - (c) cause as little damage as is practicable to the lot burdened and any improvement on it, and
 - (d) restore the lot burdened as nearly as is practicable to its former condition, and
 - (e) make good any collateral damage.

SPA Reference 373.

[4057]

SUTHERLAND SHIRE COUNCIL

Real Property Act 1900, Section 31A(3)

Dedication of Land as Public Road

NOTICE is hereby given that Sutherland Shire Council in pursuance of section 31A(3) of the Real Property Act 1900, hereby resumes, as public reserve, the land held in the names of Henry A. Davey, Phillip Davey, Harry A. Colwill, William

E. Davey, Thomas Murdoch, William E. Berry and Alfred G. Berry and identified as "Reserve for Access", described in the Schedule below. Dated at Sutherland, 16th day of July 2008. J. W. RAYNER, General Manager, Sutherland Shire Council, Eton Street, Sutherland NSW 2232.

SCHEDULE

Lot 191, DP 16891 contained in Certificate of Title being Volume 3954, Folio 184, situated at 46R Mitchell Road, Cronulla, in the Parish of Sutherland, County of Cumberland, Local Government Area of Sutherland.

[4058]

URANA SHIRE COUNCIL

Renaming of Roads

NOTICE is given in accordance with Section 162 of the Roads Act 1993 as amended. Council has renamed the following roads:

Description of road	Road no	Previous name	New name
Part of Saffron-Oaklands-Jerilderie Road, that runs from Urana-Corowa Road to intersection of Daysdale Street, Oaklands.	MR 323	Saffron-Oaklands-Jerilderie Road	Corowa Road
Part of Urana-Albury Road, that runs from the, intersection of Urana-Bidgeemia Road to intersection of Urana-Albury Road and Rand Four Corners Road.	MR125	Urana-Albury Road	Mahonga Road
Part of Morundah-Coleambally Road, that	MR596	Morundah-Coleambally Road	Yamma Road
runs from the intersection of Browley Street, Morundah to Narrandera Shire boundary.			
Part of Coonong Road, that runs west from Newell Highway to the Property of Athole.	SR4	Coonong Road	Athole Road
Gums Road, that runs from Urana-Morundah Road to Spraydon Road.	SR34	Gums Road	West Gums Road
Urana-Boree Creek-Kywong Road, that runs from Lockhart Shire boundary to Urana-Morundah Road.	SR1014	Urana-Boree Creek-Kywong Road	Boree Creek Road
Boree Creek-Greenvale Road, that runs from Richmond Street, Boree Creek to Narrandera Shire Boundary	SR6	Boree Creek-Greenvale Road	Strontian Road
Boree Creek-Faithfull Road, that runs from Urana-Boree Creek-Kywong Road to Narrandera Shire Boundary.	SR8	Boree Creek-Faithfull Road	Sandigo Road
Narrandera Stock Route, that runs from the Intersection of the Yarrabee & Browley Street, Morundah to Narrandera Shire Boundary.	SR18	Narrandera Stock Route	Back Morundah Road

JOHN S HUNT, General Manager, Urana Shire Council, PO Box 55, Urana NSW 2645.

[4059]

ESTATE NOTICES

NOTICE of intended distribution of estate. – Any person having any claim upon the estate of KENNETH ALBERT BURNS, late of 20 Carina Road, Oyster Bay, in the State of New South Wales, retired, who died on the 5th December 2007, must send particulars of his claim to the executor, Joseph Kenneth Burns, c.o. Steve Masselos & Co., Solicitors, PO Box A988, Sydney South NSW 1235, within one (1) calendar month from the publication of this notice. After that time the executor may distribute the assets of the estate having regard only to the claims of which at the time of distribution he has notice. Probate was granted in New South Wales on 18th June 2008, as number 107950/08. STEVE MASSELOS & CO., A Solicitor Corporation, 2nd Floor, 114-120 Castlereagh Street, Sydney NSW 2000 (PO Box A988, Sydney South 1235), (DX 305, Sydney), tel.: (02) 9264 7022.

[4060]

NOTICE of intended distribution of estate. - Any person having any claim upon the estate of JESSIE MARIE LEONARD, late of 4 Crump Street, Mortdale 2223, in the State of New South Wales, widow, who died on the 26th October 2007, must send particulars of his claim to the executors, Graham Philip Leonard and Anne Barbara Leonard, c.o. Steve Masselos & Co., Solicitors, PO Box A988, Sydney South NSW 1235, within one (1) calendar month from the publication of this notice. After that time the executor may distribute the assets of the estate having regard only to the claims of which at the time of distribution they have notice. Probate was granted in New South Wales on 11th April 2008, as number 105627/08. STEVE MASSELOS & CO., A Solicitor Corporation, 2nd Floor, 114-120 Castlereagh Street, Sydney NSW 2000 (PO Box A988, Sydney South 1235), (DX 305, Sydney), tel.: (02) 9264 7022.

[4061]

NOTICE of intended distribution of estate. - Any person having any claim upon the estate of GEORGE EDWARD LAVELL, late of 17 Hudson Street, Whitebridge, in the State of New South Wales, retired Carrier, who died on 16 April 2008, must send particulars of his/her claim to the executrix, Wendy Cherie Vines c.o. Lockhart Quinn & Co, of 5 Library Lane, Charlestown NSW 2290, within one (1) calendar month from publication of this notice. After that time the assets of the estate may be conveyed and distributed having regard only to the claims of which at the time of conveyance or distribution the executor has notice. Probate was granted in New South Wales on 23 May 2008. LOCKHART QUINN & CO, Solicitor, 5 Library Lane, Charlestown NSW 2290 (PO Box 373) (DX 12611, Charlestown), tel.: (02) 4942 3222. Reference: JPQ:KP:08 105. [4062]

COMPANY NOTICES

NOTICE of final meeting of members. – J J FLETCHER CONTRACTORS PTY LTD, ACN 000 413 785 (in liquidation).—On 18th July 2008 a members' resolution was passed that the company be wound up voluntarily and that Mr Paul de Maria be appointed Liquidator. PAUL DE MARIA, Liquidator, c.o. Hales Redden, Registered Company Auditors, 24 Bay Street (PO Box 54), Rockdale, NSW 2216, tel.: (02) 9567 0545.

[4063]

OTHER NOTICES

COUNTRY ENERGY

Electricity Supply Act 1995

Land Acquisition (Just Terms Compensation) Act 1991 Notice of Compulsory Acquisition of Easement for Electricity Purposes at Nericon

COUNTRY ENERGY declares, with the approval of Her Excellency the Governor, with the advice of the Executive Council, that the Interest in Land described in Schedule 1 to this notice the terms of which are described in Schedule 2 to this notice is acquired by compulsory process in accordance with the provisions of the Land Acquisition (Just Terms Compensation) Act 1991, for the purposes of the Electricity Supply Act 1995.

Dated at Sydney, this 25th day of July 2008.

CRAIG MURRAY, Managing Director, Country Energy, PO Box 718, Queanbeyan NSW 2620

SCHEDULE 1

Locality: Nericon. L.G.A.: Griffith.

Title: Easement for electricity purposes 20 wide affecting Crown Land (being the Supply Reserve 60.35 wide as depicted in DP 1112285) and shown as "Proposed Easement for Electricity Purposes 20 wide" in DP 1112285.

Parish: Wyangan. County: Cooper.

SCHEDULE 2

Easement for electricity purposes 20 metres wide shown as "Proposed Easement for electricity purposes 20 wide" in DP 1112285 on the terms set out in Part A of Memorandum No. AA26009 registered at Land and Property Information.

[4064]

COUNTRY ENERGY

Electricity Supply Act 1995

Land Acquisition (Just Terms Compensation) Act 1991

Notice of Compulsory Acquisition of Easement for

Electricity Purposes at Tharbogang

COUNTRY ENERGY declares, with the approval of Her Excellency the Governor, with the advice of the Executive Council, that the Interest in Land described in Schedule 1 to this notice the terms of which are described in Schedule 2 to this notice is acquired by compulsory process in accordance with the provisions of the Land Acquisition (Just Terms Compensation) Act 1991, for the purposes of the Electricity Supply Act 1995.

Dated at Sydney, this 25th day of July 2008.

CRAIG MURRAY, Managing Director, Country Energy, PO Box 718, Queanbeyan NSW 2620

SCHEDULE 1

Locality: Tharbogang.

L.G.A.: Griffith.

Title: Proposed easement for electricity purposes over Crown Land being part Reserve 69836 for Travelling Stock Route as depicted in DP 1124411.

Parish: Ballingal. County: Sturt.

SCHEDULE 2

Easement for electricity purposes 20 metres wide as set out in DP1124411 and in Part A of Memorandum No. AA26009 registered at Land and Property Information.

[4065]

Authorised to be printed DENIS H. HELM, Government Printer.

ISSN 0155-6320