

OF THE STATE OF

Number 117 Friday, 12 September 2008

NEW SOUTH WALES

Published under authority by Government Advertising

LEGISLATION

Regulations



New South Wales

Annual Reports (Departments) Amendment (Action Plan for Women) Regulation 2008

under the

Annual Reports (Departments) Act 1985

Her Excellency the Governor, with the advice of the Executive Council, has made the following Regulation under the *Annual Reports (Departments) Act 1985*.

ERIC ROOZENDAAL, M.L.C.,

Treasurer

Explanatory note

The object of this Regulation is to amend Schedule 1 to the *Annual Reports (Departments) Regulation 2005* so as to remove a redundant reporting requirement. Schedule 1 prescribes certain matters and particulars that must be included in the annual report prepared by a Department. Schedule 1 includes particulars in relation to the NSW Government Action Plan for Women. This Regulation removes the requirement to report in relation to that plan as the plan expired in 2005.

This Regulation is made under the *Annual Reports (Departments) Act 1985*, including sections 11 and 20 (the general regulation-making power).

s2008-303-32.d03 Page 1

Clause 1

Annual Reports (Departments) Amendment (Action Plan for Women) Regulation 2008

Annual Reports (Departments) Amendment (Action Plan for Women) Regulation 2008

under the

Annual Reports (Departments) Act 1985

1 Name of Regulation

This Regulation is the Annual Reports (Departments) Amendment (Action Plan for Women) Regulation 2008.

2 Amendment of Annual Reports (Departments) Regulation 2005

The Annual Reports (Departments) Regulation 2005 is amended by omitting the matter relating to the "NSW Government Action Plan for Women" from Columns 1 and 2 of Schedule 1.



Annual Reports (Statutory Bodies) Amendment (Action Plan for Women) Regulation 2008

under the

Annual Reports (Statutory Bodies) Act 1984

Her Excellency the Governor, with the advice of the Executive Council, has made the following Regulation under the *Annual Reports (Statutory Bodies) Act 1984*.

ERIC ROOZENDAAL, M.L.C.,

Treasurer

Explanatory note

The object of this Regulation is to amend Schedule 1 to the *Annual Reports (Statutory Bodies) Regulation 2005* so as to remove a redundant reporting requirement. Schedule 1 prescribes certain matters and particulars that must be included in the annual report prepared by a statutory body. Schedule 1 includes particulars in relation to the NSW Government Action Plan for Women. This Regulation removes the requirement to report in relation to that plan as the plan expired in 2005.

This Regulation is made under the *Annual Reports (Statutory Bodies) Act 1984*, including sections 9 and 17 (the general regulation-making power).

s2008-304-32.d02 Page 1

Clause 1

Annual Reports (Statutory Bodies) Amendment (Action Plan for Women) Regulation 2008

Annual Reports (Statutory Bodies) Amendment (Action Plan for Women) Regulation 2008

under the

Annual Reports (Statutory Bodies) Act 1984

1 Name of Regulation

This Regulation is the Annual Reports (Statutory Bodies) Amendment (Action Plan for Women) Regulation 2008.

2 Amendment of Annual Reports (Statutory Bodies) Regulation 2005

The Annual Reports (Statutory Bodies) Regulation 2005 is amended by omitting the matter relating to the "NSW Government Action Plan for Women" from Columns 1 and 2 of Schedule 1.



Legal Profession Amendment (Fixed Costs) Regulation 2008

under the

Legal Profession Act 2004

His Excellency the Lieutenant-Governor, with the advice of the Executive Council, has made the following Regulation under the *Legal Profession Act 2004*.

JOHN HATZISTERGOS, M.L.C., Attorney General

Explanatory note

The object of this Regulation is to amend the *Legal Profession Regulation 2005* so as:

- (a) to enable the Local Court and District Court to make orders for costs in relation to aspects of certain enforcement proceedings other than those for which costs are fixed by Schedule 2, and
- (b) to fix the costs payable for attendance at an examination of a judgment debtor in the Local Court or District Court if the judgment debtor fails:
 - (i) to attend the examination, or
 - (ii) to produce requested documents at the examination.

This Regulation is made under the *Legal Profession Act 2004*, including sections 329, 330 and 738 (the general regulation-making power).

s2008-290-32.d12 Page 1

Clause 1

Legal Profession Amendment (Fixed Costs) Regulation 2008

Legal Profession Amendment (Fixed Costs) Regulation 2008

under the

Legal Profession Act 2004

1 Name of Regulation

This Regulation is the *Legal Profession Amendment (Fixed Costs)* Regulation 2008.

2 Amendment of Legal Profession Regulation 2005

The Legal Profession Regulation 2005 is amended as set out in Schedule 1.

Legal Profession Amendment (Fixed Costs) Regulation 2008

Amendments Schedule 1

Schedule 1 Amendments

(Clause 2)

[1] Clause 112 Prescribed costs for recovery of certain debts and enforcement of certain judgments—sections 329 (1) (c) and (d) and 330 (1) of the Act

Omit clause 112 (1). Insert instead:

- (1) The costs payable in respect of the following:
 - (a) the enforcement of a lump sum debt or liquidated sum for damages,
 - (b) the enforcement of a judgment by a judgment creditor,
 - (c) the enforcement of a judgment for the possession of land,

being costs of a legal service specified in Schedule 2, are fixed at the amount specified in that Schedule in respect of that service.

[2] Clause 112 (1A)

Insert after clause 112 (1):

(1A) This clause does not fix the costs of any other legal service in respect of a matter referred to in (1) (a), (b) or (c).

[3] Schedule 2 Costs for recovery of certain debts and enforcement judgments

Insert after item 6 of Part 2 of Schedule 2:

6A Failed examination of judgment debtor

Costs on attending examination of judgment debtor where \$231 the judgment debtor fails, without reasonable excuse:

- (a) to attend the examination, or
- (b) to produce documents at the examination as required under the order for examination.

Legal Profession Amendment (Fixed Costs) Regulation 2008

Schedule 1 Amendments

[4] Schedule 2, Part 3

Insert after item 6 of Part 3:

6A Failed examination of judgment debtor

Costs on attending examination of judgment debtor where \$165 the judgment debtor fails, without reasonable excuse:

- (a) to attend the examination, or
- (b) to produce documents at the examination as required under the order for examination.



Prevention of Cruelty to Animals (General) Amendment (Animal Trades) Regulation 2008

under the

Prevention of Cruelty to Animals Act 1979

Her Excellency the Governor, with the advice of the Executive Council, has made the following Regulation under the *Prevention of Cruelty to Animals Act 1979*.

IAN MACDONALD, M.L.C., Minister for Primary Industries

Explanatory note

Part 3 of the *Prevention of Cruelty to Animals (General Regulation) 2006* deals with the conduct of animals trades (such as pet shops and boarding kennels) and the care and treatment of animals used or kept in connection with animal trades.

The objects of this Regulation are:

- (a) to prescribe the 2008 *Animal Welfare Code of Practice—Animals in Pet Shops* (published by the Department of Primary Industries) as the relevant code of practice for pet shops, and
- (b) to allow an offence under clause 20 (which imposes certain obligations on people involved in animal trades and requires compliance with relevant codes of practice) to be dealt with by way of a penalty notice and to prescribe \$200 as the penalty for the offence when dealt with in that manner.

This Regulation is made under the *Prevention of Cruelty to Animals Act 1979*, including sections 33E and 35 (the general regulation-making power).

s2008-238-36.d06 Page 1

Clause 1

Prevention of Cruelty to Animals (General) Amendment (Animal Trades) Regulation 2008

Prevention of Cruelty to Animals (General) Amendment (Animal Trades) Regulation 2008

under the

Prevention of Cruelty to Animals Act 1979

1 Name of Regulation

This Regulation is the *Prevention of Cruelty to Animals (General)* Amendment (Animal Trades) Regulation 2008.

2 Amendment of Prevention of Cruelty to Animals (General) Regulation 2006

The Prevention of Cruelty to Animals (General) Regulation 2006 is amended as set out in Schedule 1.

Prevention of Cruelty to Animals (General) Amendment (Animal Trades) Regulation 2008

Amendments Schedule 1

Schedule 1 Amendments

(Clause 2)

[1] Schedule 2 Animal trades and Codes of Practice

Omit "Animal Welfare Code of Practice No 2—Animals in Pet Shops', published in 1996 by NSW Agriculture" from Column 2.

Insert instead "'Animal Welfare Code of Practice—Animals in Pet Shops', published in 2008 by the Department of Primary Industries".

[2] Schedule 3 Penalty notice offences

Insert in columns 1, 2 and 3, respectively, after the matter relating to clause 17P of the *Prevention of Cruelty to Animals (General) Regulation* 2006:

Clause 20 (1) \$200 —

OFFICIAL NOTICES

Department of Lands

DUBBO OFFICE

142 Brisbane Street (PO Box 865), Dubbo NSW 2830 Phone: (02) 6883 3300 Fax: (02) 6882 6920

REVOCATION OF RESERVATION OF CROWN LAND

PURSUANT to section 90 of the Crown Lands Act 1989, the reservation of Crown land specified in Column 1 of the Schedule hereunder is revoked to the extent specified opposite thereto in Column 2 of the Schedule.

TONY KELLY, M.L.C., Minister for Lands

SCHEDULE

Column 1

Land District:

Dunedoo Central

Local Government Area:

Warrumbungle Shire Council

Locality: Merrygoen

Reserve No. 78540

Column 2

The whole being

Lot 17, DP 754971,

Parish Mendooran,

County Napier

of an area of 30.55ha

Reserve No. 78540 Public Purpose: Future Public Requirements Notified: 27 April 1956 File Reference: DB04 H 301

Notes: Disposal of Perpetual Lease 107698 to R. Pisaturo.

SCHEDULE

Column 1 Column 2
Land District: The whole being

Dunedoo Central Lot 17, DP 754971, Local Government Area: Parish Mendooran, Warrumbungle Shire Council County Napier Locality: Merrygoen of an area of 30.55ha

Reserve No. 83065 Public Purpose: Generally Notified: 3 March 1961 File Reference: DB04 H 301

Notes: Disposal of Perpetual Lease 107698 to R. Pisaturo.

REVOCATION OF RESERVATION OF CROWN LAND

PURSUANT to section 90 of the Crown Lands Act 1989, the reservation of Crown land specified in Column 1 of the Schedule hereunder is revoked to the extent specified opposite thereto in Column 2 of the Schedule.

TONY KELLY, M.L.C., Minister for Lands

SCHEDULE

Column 1 Column 2

Land District: Walgett The part being
Local Government Area: Lot 9, DP 754277,
Walgett Shire Council Parish Wyabery,
Locality: Wyabery County Leichhardt
Reserve No. 95459 of an area of 1754ha

Public Purpose: Future
Public Requirements
Notified: 19 June 1981
Lot 26, DP 754277, Parish
Wyabery, County Leichhardt
Lot 8, DP 754277, Parish
Wyabery, County Leichhardt
Lot 22, DP 754277, Parish
Wyabery, County Leichhardt
Lot 9, DP 754277, Parish
Wyabery, County Leichhardt
Lot 9, DP 754277, Parish
Wyabery, County Leichhardt
File Reference: 07/3338

Notes: Disposal of Perpetual Lease 110519 to C. B. Priestley.

GOULBURN OFFICE

159 Auburn Street (PO Box 748), Goulburn NSW 2580 Phone: (02) 4828 6725 Fax: (02) 4828 6730

REVOCATION OF RESERVATIONS OF **CROWN LAND**

PURSUANT to section 90 of the Crown Lands Act 1989, the reservations of Crown land specified in Column 1 of the Schedules hereunder are revoked to the extent specified opposite thereto in Column 2 of the Schedules.

> TONY KELLY, M.L.C., Minister for Lands

SCHEDULE

Column 1 Column 2

Land District: Goulburn Part being Lot 203, DP 750008 comprising Local Government Area: Palerang an area of 118.2 ha

Parish: Collector County: Argyle Reserve No.: 90762 Purpose: Reserve from

sale generally Date of Notification: 15 April 1977

File Ref.: GB89 H 778

Notes: The purpose of this revocation is to facilitate conversion of Perpetual Lease 107990

SCHEDULE

Column 1 Column 2

Land District: Boorowa The whole, located within Lot 113, DP 753598 being a Shire: Yass Valley strip approximately 40.23 m Parish: Childowla County: Harden wide along the bank of the Reserve No: 66207 Murrumbidgee River

Purpose: Reserve for Access

Date of Notification: 4 September 1936

File Reference: GB03 H 174

Notes: This revocation is as a result of the conversion of

Perpetual Lease 106791

APPOINTMENT OF TRUST BOARD MEMBERS

PURSUANT to section 93 of the Crown Lands Act 1989, the persons whose names are specified in Column 1 of the Schedule hereunder are appointed, for the terms of office specified in that Column, as members of the trust board for the reserve trust specified opposite thereto in Column 2, which has been established and appointed as trustee of the reserve referred to opposite thereto in Column 3 of the Schedule.

> TONY KELLY, M.L.C., Minister for Lands

SCHEDULE

Column 1 Column 2 Column 3 Cathy HAMILTON Rugby Hall and Reserve No. 72269 (new member) Recreation William Leonard Reserve Trust recreation **COLLINS** Notified: 9 May 1947

(re-appointment) William Richard **KELLY** (re-appointment)

For a term commencing 3 October 2008 and expiring 2 October 2013 Public Purpose: Public

Dedication No. 530018 Public Purpose: Public Hall Notified: 7 September 1934 File Ref.: GB82 R 27/2

GRAFTON OFFICE

76 Victoria Street (Locked Bag 10), Grafton NSW 2460 Phone: (02) 6640 3400 Fax: (02) 6642 5375

NOTIFICATION OF CLOSING OF ROAD

IN pursuance of the provisions of the Roads Act 1993, the road hereunder described is closed and the land comprised therein ceases to be a public road and the rights of passage and access that previously existed in relation to the road are extinguished. On road closing, title to the land comprising the former public road vests in the body specified in the Schedule hereunder.

TONY KELLY, M.L.C., Minister for Lands

Description

Land District – Grafton; LGA – Clarence Valley

Road Closed: Lot 1, DP 1129111 at Townsend, Parish Taloumbi, County Clarence. File Reference: GF05 H 282

SCHEDULE

On closing, the land within Lot 1, DP 1129111 remains vested in the State of New South Wales as Crown Land.

TRUSTEES OF SCHOOLS OF ARTS ENABLING ACT 1902

Appointment of Trustees Wiangaree Literary Institute

IT is hereby notified for general information that the offices of Messrs Thomas WILSON, Ernest Alfred GREEN, John KEMP, Frederick George WALL, Oscar SCHOLE, George Stuart MACKRELL and John CAVANAGH as trustees of the land held for the purpose of a Literary Institute at Wiangaree have been declared vacant, and that the undermentioned persons have been elected to the positions as Trustees at a special general meeting of the members, held in accordance with the provisions of section 14 of the Trustees of Schools of Arts Enabling Act 1902.

I, therefore, as Minister for Lands, in pursuance of the power given me in the same section, hereby approve of the undermentioned persons to the positions of trustees of the aforesaid institution, namely, Lesleigh William HELLYAR, Gregory James MOORE, Robert Michael OLIVE and Vicki HILL.

TONY KELLY, M.L.C., Minister for Lands

TRUSTEES OF SCHOOLS OF ARTS ENABLING ACT 1902

Appointment of Trustees Caniaba Literary Institute

IT is hereby notified for general information that the offices of Messrs John BUONGIORNO, James Wilson FAIRFULL and Ronald BRYANT as trustees of the land held for the purpose of a Literary Institute at Caniaba have been declared vacant, and that the undermentioned persons have been elected to the positions as Trustees at a special general meeting of the members, held in accordance with the provisions of section 14 of the Trustees of Schools of Arts Enabling Act 1902.

I, therefore, as Minister for Lands, in pursuance of the power given me in the same section, hereby approve of the undermentioned persons to the positions of trustees of the aforesaid institution, namely, Jenny ROSE, Bobbie SHARP, Gordon CLARK, Alison CHAMBERLAIN and Michelle COLE.

TONY KELLY, M.L.C., Minister for Lands

GRIFFITH OFFICE

2nd Floor, Griffith City Plaza,

120–130 Banna Avenue (PO Box 1030), Griffith NSW 2680 Phone: (02) 6960 3600 Fax: (02) 6962 5670

NOTIFICATION OF CLOSING OF PUBLIC ROAD

IN pursuance of the provisions of the Roads Act 1993, the road hereunder described is closed and the land comprised therein ceases to be a public road and the rights of passage and access that previously existed in relation to the road are extinguished. Upon closing, title to the land, comprising the former public road, vests in the body specified in the Schedule hereunder.

TONY KELLY, M.L.C., Minister for Lands

SCHEDULE 1

Parish – Uroly; County – Boyd Land of District – Narrandera; L.G.A. – Narrandera

Road Closed: Lots 1 and 2 in DP 1124278. File Ref: GH04 H 95 (MR)

Note: On closing, title to the land comprised in Lots 1 and 2 remains vested the Crown as Crown land.

MAITLAND OFFICE

Corner Newcastle Road and Banks Street (PO Box 6), East Maitland NSW 2323 Phone: (02) 4937 9300 Fax: (02) 4934 2252

ROADS ACT 1993

ORDER

Transfer of a Crown Road to a Council

IN pursuance of the provisions of section 151, Roads Act 1993, the Crown roads specified in Schedule 1 are transferred to the Roads Authority specified in Schedule 2 hereunder, as from the date of publication of this notice and as from that date, the roads specified in Schedule 1 cease to be Crown roads.

TONY KELLY, M.L.C., Minister for Lands

SCHEDULE 1

Parish – Stanford; County – Northumberland; Land District – Maitland; Local Government Area – Cessnock

Crown public roads, being Lot 1, DP 1022185; part Ellalong Street, 30.175 metres wide, adjoining Lot 156, DP 755215 and part Wilson Street, 20.115 metres wide adjoining Lots 198 and 199, DP 755215 and Part Lot 197, DP 755215 (for a distance of 10 metres from the most southwestern corner of Lot 198, DP 755215) at Kearsley.

Note: Licence 400664 is affected by this notice.

SCHEDULE 2

Roads Authority: Cessnock City Council. Council's Reference: DA 8/2000/767. Lands File No.: MD00 H 239.

MOREE OFFICE

Frome Street (PO Box 388), Moree NSW 2400 Phone: (02) 6752 5055 Fax: (02) 6752 1707

RESERVATION OF CROWN LAND

PURSUANT to section 87 of the Crown Lands Act 1989, the Crown land specified in Column 1 of the schedule hereunder is reserved as specified opposite thereto in Column 2 of the Schedule.

TONY KELLY, M.L.C., Minister for Lands

SCHEDULE

Column 1 Column 2

Land District: Warialda Reserve No. 1015709
Local Government Area: Public Purpose: Public Gwydir Shire Council recreation

Locality: Warialda Lot PT 7002, DP 1124983,

Parish Hadleigh, County Burnett Lot 7001, DP 1124983, Parish Hadleigh, County Burnett Area: About 42.83ha*

File Reference: 08/6555/1

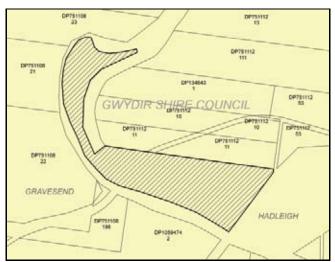
Notes:

It is not intended to revoke any current reserves within this area.

The location of Reserve 1015709 is shown by hatching on diagram hereunder (excluding roads and railways).

*Reserve area of 42.83ha includes Lot 7001 and Part 7002 (west of Gwydir Hwy), DP 1124983, and the bed and bank of the Gwydir River to the middle thread, including the island within the Gwydir River south of these lots as identified by the hatching in the diagram hereunder.

The boundary of the reserve, where formed by the Gwydir River and its channels, is taken to be the middle thread.



Location of Essy's Crossing Public Recreation Reserve shown by black hatching – excludes roads and railways.

ESTABLISHMENT OF RESERVE TRUST

PURSUANT to section 92 (1) of the Crown Lands Act 1989, the reserve trust specified in Column 1 of the Schedule hereunder is established under the name stated in that Column and is appointed as trustee of the reserve specified opposite thereto in Column 2 of the Schedule.

TONY KELLY, M.L.C., Minister for Lands

SCHEDULE

Column 1 Column 2

Essy's Crossing Public Reserve No. 1015709 Recreation (R1015709) Public Purpose: Public

Reserve Trust Recreation

Notified: This day

File Reference: 08/6555/1

APPOINTMENT OF CORPORATION TO MANAGE RESERVE TRUST

PURSUANT to section 95 of the Crown Lands Act 1989, the corporation specified in Column 1 of the Schedule hereunder is appointed to manage the affairs of the reserve trust specified opposite thereto in Column 2, which is trustee of the reserve referred to in Column 3 of the Schedule.

TONY KELLY, M.L.C., Minister for Lands

SCHEDULE

Column 1 Column 2 Column 3 Lands Essy's Crossing Reserve No. 1015709 Administration **Public Recreation** Public Purpose: Public Ministerial (R1015709) Recreation Corporation Reserve Trust Notified: This day File Reference: 08/6555/1

For a term

commencing this day.

NEWCASTLE OFFICE

437 Hunter Street, Newcastle NSW 2300 (PO Box 2185, Dangar NSW 2309 Phone: (02) 4920 5000 Fax: (02) 4925 3489

NOTICE OF PUBLIC PURPOSE PURSUANT TO SECTION 34A (2) (B) OF THE CROWN LANDS ACT 1989

PURSUANT to section 34A (2) (b) of the Crown Lands Act 1989, the Crown reserve specified in Column 1 of the Schedule is to be occupied for the additional purpose specified in Column 2 of the Schedule.

TONY KELLY, M.L.C., Minister for Lands

Communication Facilities

SCHEDULE

Column 1 Column 2

Reserve No. 9702 Communication Facilities

Public Purpose:

Trigonometrical Purposes Notified: 21/09/1889 Locality: Mitchell Hill

Reserve No. 755965 Communication Facilities

Public Purpose: Future Public Requirements Notified: 29/06/2007 Locality: Tomerong

Reserve No. 34080 Communication Facilities

Public Purpose:

Trigonometrical Purposes Notified: 8/03/1902 Locality: Narriah Mountain

Reserve No. 47881

Public Purpose:

Trigonometrical Purposes Notified: 19/06/1912 Locality: Tamaresq

Reserve No. 86601 Communication Facilities

Public Purpose: Public

Recreation

Notified: 26/01/1968 Locality: Cooma Reserve No. 1810 Communication Facilities

Public Purpose: Gravel, Trigonometrical Purposes Notified: 20/07/1877

Locality: South Wagga Wagga

Reserve No. 91074 Communication Facilities

Public Purpose: Preservation of Native Flora & Fauna Notified: 17/03/1978 Locality: Sunny Corner

Reserve No. 91075 Communication Facilities

Public Purpose: Preservation of Historical Sites & Buildings Notified: 17/03/1978

Locality: Sunny Corner

Reserve No. 1014349 Communication Facilities

Communication Facilities

Communication Facilities

Public Purpose: Government

Purposes

Notified: 21/12/2007 Locality: Sydney Reserve No. 86174 Public Purpose: Reservoir

Notified: 10/02/1967 Locality: Murwillumbah

Reserve No. 89552 Communication Facilities

Public Purpose: Public

Recreation

Notified: 22/08/1975 Locality: Bingara Lookout Reserve No. 751284

Public Purpose: Future
Public Requirements

Locality: Murrimba, Camden

File Reference: 08/6163

Notified: 29/06/2007

NOWRA OFFICE

5 O'Keefe Avenue (PO Box 309), Nowra NSW 2541 Phone: (02) 4428 9100 Fax: (02) 4421 2172

NOTIFICATION OF CLOSING OF ROAD

IN pursuance of the provisions of the Roads Act 1993, the road hereunder described is closed and the land comprised therein ceases to be public road and the right of passage and access that previously existed in relation to the road is extinguished. On road closing, title to the land comprising the former public road vests in the body specified in the Schedule hereunder.

TONY KELLY, M.L.C., Minister for Lands

Description

Parish – Illaroo; County – Camden; Land District – North Nowra; Local Government Area – Shoalhaven

Road Closed: Lot 1, DP 1128136 at Tapitallee. File No.: NA05 H 272.

SCHEDULE

On closing, the land within Lot 1, DP 1128136 remains vested in the State of New South Wales as Crown Land.

APPOINTMENT OF TRUST BOARD MEMBERS

PURSUANT to section 93 of the Crown Lands Act 1989, the persons whose names are specified in Column 1 of the Schedule hereunder, are appointed for the terms of office specified, as members of the trust board for the reserve trust specified opposite thereto in Column 2, which has been established and appointed as trustee of the reserve referred to opposite thereto in Column 3 of the Schedule.

TONY KELLY, M.L.C., Minister for Lands

SCHEDULE

Column 1 Column 2 Column 3 Reserve No.: 87047. Ronda Maree Rocky Hall **MARGETTS** Community Public Purpose: Public (new member), Centre Trust. recreation. Andrew MORRIS Notified: 17 January 1969. (new member), Lorraine DOUGLAS Reserve No.: 97303. (new member), Public Purpose: Community Anthony John WHITBY centre. (re-appointment), Notified: 8 June 1984. Joan WHITBY File No.: NA84 R 30/1. (re-appointment), Susan BRADLEY

Term of Office

(re-appointment).

For a term commencing 26 September 2008 and expiring 25 September 2013.

NOTIFICATION OF CLOSING OF PUBLIC ROAD

IN pursuance of the provisions of the Roads Act 1993, the road hereunder described is closed and the land comprised therein ceases to be public road and the rights of passage and access that previously existed in relation to the road are extinguished.

TONY KELLY, M.L.C., Minister for Lands

Description

Parish – Terragong; County – Camden; Land District – Kiama; LGA – Shellharbour

Lot 1 in DP 1119963 at Lake Illawarra. File No. NA04 H 117.

Note: On closing, the land will remain vested in Shellharbour City Council as operational land.

ROADS ACT 1993

Order

Transfer of a Crown Road to a Council

IN pursuance of the provisions of Section 151, Roads Act 1993, the Crown road specified in Schedule 1 is transferred to the Roads Authority specified in Schedule 2, hereunder, as from the date of publication of this notice and as from that date the road specified in Schedule 1 ceases to be a Crown road.

TONY KELLY, M.L.C., Minister for Lands

Description

Land District – Moruya Council – Eurobodalla Shire Parish – Bodalla County – Dampier

SCHEDULE 1

The Crown public road, being the continuation of Borang Lake Road at Bodalla, pt south of 12/864363, west of 1/701777, north of 109/752131 and east of 2/702313. Crown lands reference: NA04 H 102.

SCHEDULE 2

Roads Authority: Eurobodalla Shire Council. Ref 97.1371.D

ORANGE OFFICE

92 Kite Street (PO Box 2146), Orange NSW 2800 Phone: (02) 6391 4300 Fax: (02) 6362 3896

NOTIFICATION OF CLOSING OF PUBLIC ROAD

IN pursuance of the provisions of the Roads Act 1993, the road hereunder described is closed and the land comprised therein ceases to be a public road and the rights of passage and access that previously existed in relation to the road are extinguished. On road closing, title to the land comprising the former public road vests in the body specified in the Schedule hereunder.

TONY KELLY, M.L.C., Minister for Lands

SCHEDULE

Description

Parish – Lett; County – Cook; Land District – Lithgow; L.G.A. – Lithgow

Road Closed: Lots 1 and 2 in Deposited Plan 1127335. File No.: OE01 H 251.

Note: On closing, the land within Lots 1 and 2, DP 1127335 remains vested in Lithgow City Council as operational land for the purposes of the Local Government Act 1993.

NOTIFICATION OF CLOSING OF PUBLIC ROAD

IN pursuance of the provisions of the Roads Act 1993, the road hereunder described is closed and the land comprised therein ceases to be a public road and the rights of passage and access that previously existed in relation to the road are extinguished. On road closing, title to the land comprising the former public road vests in the body specified in the Schedule hereunder.

TONY KELLY, M.L.C., Minister for Lands

Description

Parish – Copper Hill; County – Wellington; Land District – Molong; Shire – Cabonne

Road Closed: Lot 1 in Deposited Plan 1122375. File No.: CL/00096

Note: On closing Title to the land comprised in Lot 1 remains vest in the Crown as Crown Land

NOTIFICATION OF CLOSING OF PUBLIC ROAD

IN pursuance of the provisions of the Roads Act 1993, the road hereunder described is closed and the land comprised therein ceases to be a public road and the rights of passage and access that previously existed in relation to the road are extinguished. On road closing, title to the land comprising the former public road vests in the body specified in the Schedule hereunder.

TONY KELLY, M.L.C., Minister for Lands

Description

Parish – Arkell; County – Bathurst; Land District – Bathurst; Shire – Bathurst Regional

Road Closed: Lot 1 in Deposited Plan 1126654. File No.: OE05 H 190

Note: On closing Title to the land comprised in Lot 1 remains vest in the Crown as Crown Land

NOTIFICATION OF CLOSING OF PUBLIC ROAD

IN pursuance of the provisions of the Roads Act 1993, the road hereunder described is closed and the land comprised therein ceases to be a public road and the rights of passage and access that previously existed in relation to the road are extinguished. On road closing, title to the land comprising the former public road vests in the body specified in the Schedule hereunder.

TONY KELLY, M.L.C., Minister for Lands

Description

Parish – Ponsonby; County – Bathurst; Land District – Bathurst; Shire – Bathurst Regional

Road Closed: Lot 1 in Deposited Plan 1126163. File No.: OE05 H 280

Note: On closing Title to the land comprised in Lot 1 remains vest in the Crown as Crown Land.

NOTIFICATION OF CLOSING OF PUBLIC ROAD

IN pursuance of the provisions of the Roads Act 1993, the road hereunder described is closed and the land comprised therein ceases to be a public road and the rights of passage and access that previously existed in relation to the road are extinguished. On road closing, title to the land comprising the former public road vests in the body specified in the Schedule hereunder.

TONY KELLY, M.L.C., Minister for Lands

Description

Parish – Waldegrave; County – Bathurst; Land District – Orange; Shire – Cabonne

Road Closed: Lot 1 in Deposited Plan 1128067. File No.: OE06 H 89

Note: On closing Title to the land comprised in Lot 1 remains vest in the Crown as Crown Land.

NOTIFICATION OF CLOSING OF PUBLIC ROAD

IN pursuance of the provisions of the Roads Act 1993, the road hereunder described is closed and the land comprised therein ceases to be a public road and the rights of passage and access that previously existed in relation to the road are extinguished. On road closing, title to the land comprising the former public road vests in the body specified in the Schedule hereunder.

TONY KELLY, M.L.C., Minister for Lands

Description

Parish – Cullen Bullen; County – Roxburgh; Land District – Lithgow; Shire – Lithgow

Road Closed: Lot 1 in Deposited Plan 1128086. File No.: OE05 H 78

Note: On closing Title to the land comprised in Lot 1 remains vest in the Crown as Crown Land.

NOTIFICATION OF CLOSING OF PUBLIC ROAD

IN pursuance of the provisions of the Roads Act 1993, the road hereunder described is closed and the land comprised therein ceases to be a public road and the rights of passage and access that previously existed in relation to the road are extinguished. On road closing, title to the land comprising the former public road vests in the body specified in the Schedule hereunder.

TONY KELLY, M.L.C., Minister for Lands

Description

Parish – Mead; County – Roxburgh; Land District – Rylstone; Shire – Mid-Western Regional

Road Closed: Lot 1 in Deposited Plan 1124590. File No.: OE05 H 79

Note: On closing Title to the land comprised in Lot 1 remains yest in the Crown as Crown Land.

NOTIFICATION OF CLOSING OF PUBLIC ROAD

IN pursuance of the provisions of the Roads Act 1993, the road hereunder described is closed and the land comprised therein ceases to be a public road and the rights of passage and access that previously existed in relation to the road are extinguished. On road closing, title to the land comprising the former public road vests in the body specified in the Schedule hereunder.

TONY KELLY, M.L.C., Minister for Lands

Description

Parish – Bindogundra; County – Ashburnham; Land District – Parkes; Shire – Parkes

Road Closed: Lot 1 in Deposited Plan 1123192. File No.: OE05 H 198

Note: On closing Title to the land comprised in Lot 1 remains vest in the Crown as Crown Land

NOTIFICATION OF CLOSING OF PUBLIC ROAD

IN pursuance of the provisions of the Roads Act 1993, the road hereunder described is closed and the land comprised therein ceases to be a public road and the rights of passage and access that previously existed in relation to the road are extinguished. On road closing, title to the land comprising the former public road vests in the body specified in the Schedule hereunder.

TONY KELLY, M.L.C., Minister for Lands

Description

Parish – Eusdale; County – Roxburgh; Land District – Bathurst; Shire – Bathurst Regional

Road Closed: Lot 1 in Deposited Plan 1118466. File No.: OE05 H 113

Note: On closing Title to the land comprised in Lot 1 remains vest in the Crown as Crown Land

SYDNEY METROPOLITAN OFFICE

Level 12, Macquarie Tower, 10 Valentine Avenue, Parramatta 2150 (PO Box 3935, Parramatta NSW 2124)

Phone: (02) 8836 5300 Fax: (02) 8836 5365

ESTABLISHMENT OF RESERVE TRUST

PURSUANT to section 92 (1) of the Crown Lands Act 1989, the reserve trust specified in Column 1 of the Schedule hereunder is established under the name stated in that Column and is appointed as trustee of the reserve specified opposite thereto in Column 2 of the Schedule.

> TONY KELLY, M.L.C., Minister for Lands

SCHEDULE

Column 1 Column 2

Christison Park (R53105) Reserve No. 53105 Reserve Trust

Public Purpose: Public

Recreation

Notified: 6 December 1918

File Ref.: 08/8047

SCHEDULE

Column 1 Column 2

Riverstone Park (R65390) Reserve No. 65390 Reserve Trust Public Purpose: Public

Recreation

Notified: 26 July 1935 File Ref.: MN96 R 74/2

TAMWORTH OFFICE

25-27 Fitzrov Street (PO Box 535), Tamworth NSW 2340 Phone: (02) 6764 5100 Fax: (02) 6766 3805

PROPOSED REVOCATION OF DEDICATION OF CROWN LAND FOR A PUBLIC PURPOSE

IT is intended, following the laying of a copy of this notification before each House of Parliament in the State of New South Wales in accordance with section 84 of the Crown Lands Act 1989, to revoke the dedication of Crown land specified in Schedule 1 hereunder to the extent specified in Schedule 2 with a view to dealing with the land as specified in Schedule 3.

> TONY KELLY, M.L.C., Minister for Lands

SCHEDULE 1

Land District: Gunnedah

Local Government Area: Narrabri Shire Council

Dedication No.: 100393 Notified: 31 July 1896

Public Purpose: Permanent Common

Area: 110ha

File Reference: TH79 H 392/3

SCHEDULE 2

The whole being

Lot 7016, DP 1056711, Parish Boggabri, County Pottinger Lot 7018, DP 1028451, Parish Boggabri, County Pottinger Lot 7027, DP 1056690, Parish Boggabri, County Pottinger of an area of 110ha

SCHEDULE 3

Licence issued to Paul Tailby for grazing.

NOTIFICATION OF CLOSING OF A ROAD

IN pursuance to the provisions of the Roads Act 1993, the road hereunder specified is closed and the land comprised therein ceases to be a public road and the rights of passage and access that previously existed in relation to the road are extinguished.

> TONY KELLY, M.L.C., Minister for Lands

Description

Locality - Yannergee Land District - Quirindi L.G.A. - Liverpool Plains

Road Closed: Lot 1 in Deposited Plan 1125429, Parish Mema, County Pottinger. File Reference: TH05 H 167

Note: On closing title to the land comprised in Lot 1 will remain vested in the State of New South Wales as

Crown Land.

TAREE OFFICE

98 Victoria Street (PO Box 440), Taree NSW 2430 Phone: (02) 6591 3500 Fax: (02) 6552 2816

APPOINTMENT OF RESERVE TRUST AS TRUSTEE OF A RESERVE

PURSUANT to section 92 (1) of the Crown Lands Act 1989, the reserve trust specified in Column 1 of the Schedule hereunder is appointed as trustee of part of the reserve specified opposite thereto in Column 2 to the extent specified in Column 3 of the Schedule.

> TONY KELLY, M.L.C., Minister for Lands

> > Column 3

Lot 308, DP 722578

County Gloucester

Parish Forster

SCHEDULE

Column 1 Crown Lands Reserve Trust File:TE06 R 30

Column 2 Reserve No.: 1011970 The part being Public Purpose:

Access and Public Requirements, Tourism Purposes

and Environmental and Heritage Conservation

Notified: 28 July 2006

APPOINTMENT OF TRUST BOARD MEMBERS

PURSUANT to section 93 of the Crown Lands Act 1989, the persons whose names are specified in Column 1 of the Schedule hereunder are appointed for the terms of office specified in that Column as members of the trust board for the reserve trust specified opposite thereto in Column 2, which has been established and appointed as trustee of the reserve referred to opposite thereto in Column 3 of the Schedule.

> TONY KELLY, M.L.C., Minister for Lands

SCHEDULE

Column 1 Philomena Patricia CURRY David SELVEY Glen Charles **BROWN**

Column 2 Hat Head Dune Management Trust

Column 3 Reserve No.: 210060 Public Purpose: **Environmental Protection** Notified: 8 July 1988

For a term commencing 12 September 2008 and expiring 11 September 2013.

File: TE93 R 18

DISSOLUTION OF RESERVE TRUST

PURSUANT to section 92 (3) of the Crown Lands Act 1989, the reserve trust specified in Column 1 of the Schedule hereunder, which was established in respect of the reserve specified opposite thereto in Column 2 of the Schedule is dissolved.

> TONY KELLY, M.L.C., Minister for Lands

SCHEDULE

Column 1

Column 2

Forster Public Recreation (R83636) Reserve Trust

Reserve No.: 83636 Public Purpose: Public

Recreation

Notified: 15 December 1961

File: TE80 R 442

ROADS ACT 1993

ORDER

Transfer of Crown Road to a Council

IN pursuant of the provisions of section 151, Roads Act 1993, the Crown roads specified in Schedules 1 are transferred to the roads authority specified in Schedule 2 hereunder as from the date of publication of this notice and as from that date the roads specified in Schedules 1 cease to be Crown roads.

> TONY KELLY, M.L.C., Minister for Lands

SCHEDULE 1

Parish – Fitzroy; County - Gloucester;

Local Government Area – Gloucester Shire Council; Land District - Gloucester

Crown public road within lot 100 DP43952.

SCHEDULE 2

Roads Authority: Gloucester Shire Council. File No.: TE06 H 136

WESTERN REGION OFFICE

45 Wingewarra Street (PO Box 1840), Dubbo NSW 2830

Phone: (02) 6883 3000 Fax: (02) 6883 3099

ALTERATION OF PURPOSE/CONDITIONS OF A WESTERN LANDS LEASE

IT is hereby notified that in pursuance of the provisions of section 18J, Western Lands Act 1901, the purpose and conditions of the undermentioned Western Lands Lease have been altered as shown.

TONY KELLY, M.L.C., Minister for Lands

Administrative District – Bourke; Shire – Bourke; Parish – Whakoo; County – Cowper

The purpose/conditions of Western Lands Lease 1046, being the land contained within Folio Identifier 6047/768904 has been altered from "Grazing" to "Grazing and Cultivation" effective from 03 September, 2008.

As a consequence of the alteration of purpose/conditions rent will be assessed annually in line with the Western Lands Act 1901 and Regulations.

The conditions previously annexed to Western Lands Lease 1046 have been revoked and the following conditions have been annexed thereto.

CONDITIONS AND RESERVATIONS ATTACHED TO WESTERN LANDS LEASE 1046.

- (1) In the conditions annexed to the lease, the expression "the Minister" means the Minister administering the Western Lands Act 1901, and any power, authority, duty or function conferred or imposed upon the Minister by or under those conditions may be exercised or performed either by the Minister or by such officers of the Department of Lands as the Minister may from time to time approve.
- (2) In these conditions and reservations the expression "the Commissioner" means the Commissioner charged with the administration of the Western Lands Act 1901 ("the Act") in accordance with section 4 (2) of the Act.
- (3) (a) For the purposes of this clause the term Lessor shall include Her Majesty the Queen Her Heirs and Successors the Minister and the agents servants employees and contractors of the Lessor Her Majesty Her Majesty's Heirs and Successors and the Minister.
 - (b) The lessee covenants with the Lessor to indemnify and keep indemnified the Lessor from and against all claims for injury loss or damage suffered by any person or body using or being in or upon the Premises or any adjoining land or premises of the Lessor arising out of the Holder's use of the Premises and against all liabilities for costs charges and expenses incurred by the Lessor in respect of the claim of any such person or body except to the extent that any such claims and demands arise wholly from any negligence or wilful act or omission on the part of the Lessor.
 - (c) The indemnity contained in this clause applies notwithstanding that this Lease authorised or

- required the lessee to undertake or perform the activity giving rise to any claim for injury loss or damage.
- (d) The lessee expressly agrees that the obligations of the Holder under this clause shall continue after the expiration or sooner determination of this Lease in respect of any act deed matter or thing occurring before such expiration or determination.
- (4) The rent of the lease shall be assessed in accordance with Part 6 of the Western Lands Act 1901.
- (5) The rent shall be due and payable annually in advance on 1 July in each year.
- (6) (a) "GST" means any tax on goods and/or services, including any value-added tax, broad-based consumption tax or other similar tax introduced in Australia.
 - "GST law" includes any Act, order, ruling or regulation, which imposes or otherwise deals with the administration or imposition of a GST in Australia.
 - (b) Notwithstanding any other provision of this Agreement:
 - (i) If a GST applies to any supply made by either party under or in connection with this Agreement, the consideration provided or to be provided for that supply will be increased by an amount equal to the GST liability properly incurred by the party making the supply.

If the imposition of a GST or any subsequent change in the GST law is accompanied by or undertaken in connection with the abolition of or reduction in any existing taxes, duties or statutory charges (in this clause "taxes"), the consideration payable by the recipient of the supply made under this Agreement will be reduced by the actual costs of the party making the supply that are reduced directly or indirectly as a consequence of the abolition of or reduction in taxes.

- (7) The lessee shall pay all rates and taxes assessed on or in respect of the land leased during the currency of the lease.
- (8) The lessee shall hold and use the land leased bona fide for the lessee's own exclusive benefit and shall not transfer, convey or assign the land or any portion thereof without having first obtained the written consent of the Minister.
- (9) The lessee shall not enter into a sublease of the land leased unless the sublease specifies the purpose for which the land may be used under the sublease, and it is a purpose which is consistent with the purpose for which the land may be used under this lease.
- (10) If the lessee enters into a sublease of the land leased, the lessee must notify the Commissioner of the granting of the sublease within 28 days after it is granted.
- (11) The land leased shall be used only for the purpose of Grazing and Cultivation.

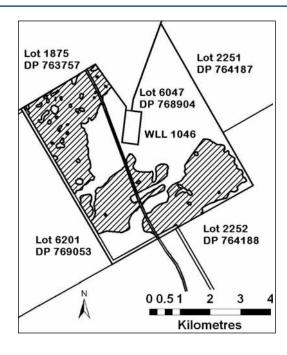
- (12) The lessee shall maintain and keep in reasonable repair all improvements on the land leased during the currency of the lease and shall permit the Minister or the Commissioner or any person authorised by the Minister or the Commissioner at all times to enter upon and examine the whole or any part of the land leased and the buildings or other improvements thereon.
- (13) All minerals within the meaning of the Mining Act 1992, and all other metals, gemstones and semiprecious stones, which may be in, under or upon the land leased are reserved to the Crown and the lessee shall permit any person duly authorised in that behalf to enter upon the land leased and search, work, win and remove all or any minerals, metals, gemstones and semiprecious stones in, under or upon the land leased.
- (14) Mining operations may be carried on, upon and in the lands below the land leased and upon and in the lands adjoining the land leased and the lands below those lands and metals and minerals may be removed therefrom and the Crown and any lessee or lessees under any Mining Act or Acts shall not be subject to any proceedings by way of injunction or otherwise in respect of or be liable for any damage occasioned by the letting down, subsidence or lateral movement of the land leased or any part thereof or otherwise by reason of the following acts and matters, that is to say, by reason of the Crown or any person on behalf of the Crown or any lessee or lessees, having worked now or hereafter working any mines or having carried on or now or hereafter carrying on mining operations or having searched for, worked, won or removed or now or hereafter searching for, working, winning or removing any metals or minerals under, in or from the lands lying beneath the land leased or any part thereof, or on, in, under or from any other lands situated laterally to the land leased or any part thereof or the lands lying beneath those lands, and whether on or below the surface of those other lands and by reason of those acts and matters or in the course thereof the Crown reserves the liberty and authority for the Crown, any person on behalf of the Crown and any lessee or lessees from time to time to let down without payment of any compensation any part of the land leased or of the surface thereof.
- (15) The lessee shall comply with the provisions of the Local Government Act 1993, and of the ordinances made thereunder.
- (16) The lessee shall comply with the provisions of the Water Management Act 2000 and any regulations made in pursuance of that Act.
- (17) The lessee shall not erect or permit any person to erect any buildings or extend any existing buildings on the land leased except to the satisfaction of the Commissioner.
- (18) The lessee shall ensure that the land leased is kept in a neat and tidy condition to the satisfaction of the Commissioner and not permit refuse to accumulate on the land.
- (19) Upon termination or forfeiture of the lease the Commissioner may direct that the former lessee shall remove any structure or material from the land at his own cost and without compensation. Where such a direction has been given the former lessee shall leave the land in a clean and tidy condition free from rubbish and debris.

- (20) The lessee shall, within 1 year from the date of commencement of the lease or such further period as the Commissioner may allow, enclose the land leased, either separately or conjointly with other lands held in the same interest, with a suitable fence to the satisfaction of the Commissioner.
- (21) The lessee shall not obstruct or interfere with any reserves, roads or tracks on the land leased, or the lawful use thereof by any person.
- (22) The lessee shall erect gates on roads within the land leased when and where directed by the Commissioner for public use and shall maintain those gates together with approaches thereto in good order to the satisfaction of the Commissioner.
- (23) The right is reserved to the public of free access to, and passage along, the bank of any watercourse adjoining the land leased and the lessee shall not obstruct access or passage by any member of the public to or along the bank.
- (24) Any part of a reserve for travelling stock, camping or water supply within the land leased shall, during the whole currency of the lease, be open to the use of bona fide travellers, travelling stock, teamsters and carriers without interference or annoyance by the lessee and the lessee shall post in a conspicuous place on the reserve a notice board indicating for public information the purpose of such reserve and, in fencing the land leased, the lessee shall provide gates and other facilities for the entrance and exit of travelling stock, teamsters and others. The notice board, gates and facilities shall be erected and maintained to the satisfaction of the Commissioner. The lessee shall not overstock, wholly or in part, the areas leased within the reserve, the decision as to overstocking resting with the Commissioner.
- (25) The Crown shall not be responsible to the lessee or the lessee's successors in title for provision of access to the land leased.
- (26) The lessee shall comply with the provisions of the Native Vegetation Act 2003 and any regulations made in pursuance of that Act.
- (27) The lessee shall comply with requirements of section 18DA of the Western Lands Act 1901 which provides that except in circumstances referred to in subsection (3) of that section, cultivation of the land leased or occupied may not be carried out unless the written consent of the Department has first been obtained and any condition to which the consent is subject under sub section (6) is complied with.
- (28) Notwithstanding any other condition annexed to the lease, the lessee shall, in removing timber for the purpose of building, fencing or firewood, comply with the routine agricultural management activities listed in the Native Vegetation Act 2003.
- (29) The lessee shall not interfere with the timber on any of the land leased which is within a State forest, timber reserve or flora reserve unless authorisation has been obtained under the provisions of the Forestry Act 1916 and shall not prevent any person or persons duly authorised in that behalf from taking timber on the land leased. The lessee shall not have any property right in

the timber on the land leased and shall not ringbark, kill, destroy or permit the killing or destruction of any timber unless authorised under the Forestry Act 1916 or unless approval has been issued in accordance with the Native Vegetation Act 2003, but the lessee may take such timber as the lessee may reasonably require for use on the land leased, or on any contiguous land held in the same interest, for building, fencing or firewood.

- (30) The lessee shall undertake any fuel management and/ or provision of fire trail access in accordance with fire mitigation measures to the satisfaction of the NSW Rural Fire Service.
- (31) The lessee shall, as the Commissioner may from time to time direct, foster and cultivate on the land leased such edible shrubs and plants as the Commissioner may consider can be advantageously and successfully cultivated.
- (32) Whenever so directed by the Commissioner, the lessee shall, on such part or parts of the land leased as shall be specified in the direction, carry out agricultural practices, or refrain from agricultural practices, of such types and for such periods as the Commissioner may in the direction specify.
- (33) The lessee shall not overstock, or permit or allow to be overstocked, the land leased and the decision of the Commissioner as to what constitutes overstocking shall be final and the lessee shall comply with any directions of the Commissioner to prevent or discontinue overstocking.
- (34) The lessee shall, if the Commissioner so directs, prevent the use by stock of any part of the land leased for such periods as the Commissioner considers necessary to permit of the natural reseeding and regeneration of vegetation and, for that purpose, the lessee shall erect within the time appointed by the Commissioner such fencing as the Commissioner may consider necessary.
- (35) The lessee shall furnish such returns and statements as the Commissioner may from time to time require on any matter connected with the land leased or any other land (whether within or outside the Western Division) in which the lessee has an interest.
- (36) The lessee shall, within such time as may be specified by the Commissioner take such steps and measures as the Commissioner shall direct to destroy vermin and such animals and weeds as may, under any Act, from time to time be declared (by declaration covering the land leased) noxious in the Gazette and shall keep the land free of such vermin and noxious animals and weeds during the currency of the lease to the satisfaction of the Commissioner.
- (37) The lessee shall not remove or permit any person to remove gravel, stone, clay, shells or other material for the purpose of sale from the land leased unless the lessee or the person is the holder of a quarry license under regulations made under the Crown Lands Act 1989 or, in respect of land in a State forest, unless the lessee or the person is the holder of a forest materials

- licence under the Forestry Act 1916, and has obtained the special authority of the Minister to operate on the land, but the lessee may, with the approval of the Commissioner, take from the land such gravel, stone, clay, shells or other material for building and other purposes upon the land as may be required by the lessee.
- (38) The lessee shall comply with the provisions of the Protection of the Environment Operations Act 1997 particularly in relation to disposal of tailwaters or waters which may be contaminated with fertiliser, herbicide or pesticide or similar chemicals.
- (39) The lessee shall not clear any native vegetation within the area shown cross-hatched on the diagram hereunder unless written approval has been granted by the local Catchment Management Authority.
- (40) The lessee shall only cultivate an area of 1,324 hectares as indicated by the hatched area on the diagram hereunder.
- (41) The lessee shall ensure that cultivation and associated activities do not interfere with any road formation within the allowable area.
- (42) The lessee shall not cultivate within the channel of incised drainage lines (other than man made structures) which carry water after storms in the channels, nor cultivate within a distance of 20 metres on either side of the banks of the channels, except when otherwise specified by the Western Lands Commissioner.
- (43) The lessee shall establish windbreaks at his/her own expense, as may be ordered by the Western Lands Commissioner to provide adequate protection of the soil
- (44) The lessee shall ensure that stubble and other crop residue is retained on the soil surface and shall not be burnt, except with the written approval of the Western Lands Commissioner or his delegate. Where such approval is granted, stubble burning shall be carried out with the approval as per requirements of the NSW Rural Fire Services.
- (45) The lessee shall undertake any appropriate measures, at his/her own expense, ordered by the Commissioner to rehabilitate any degraded cultivated areas.
- (46) The lessee shall not permanently transfer Irrigation water from the lease without the prior written permission of the Western Lands Commissioner.
- (47) The lessee shall contact the Environmental Protection Authority before disposing of any tailwater or water which may be contaminated with fertiliser, herbicide or pesticide. Disposal of tailwater into creeks and rivers is controlled by the Environment Protection Authority under the Clean Waters Act.
- (48) The lessee must ensure that sandhills and other soils with a surface texture of loamy sand or coarser are left uncultivated unless specifically approved by the commissioner.



APPOINTMENT OF TRUST BOARD MEMBERS

PURSUANT to section 93 of the Crown Lands Act 1989, the persons whose names are specified in Column 1 of the Schedule hereunder are appointed, for the terms of office specified in that Column, as members of the trust board for the reserve trust specified opposite thereto in Column 2, which has been established and appointed as trustee of the reserve referred to opposite thereto in Column 3 of the Schedule.

TONY KELLY, M.L.C., Minister for Lands

Reserve No. 34483

Public Purpose: Public

Notified: 17 May 1902

File Ref.: WL90 R 68/4

Column 3

Recreation

SCHEDULE

Column 1 Column 2 Penrose Park Anthony LANGDON Recreation (new member) Reserve Trust Robert MacDonald WILSON (new member) Rodney Lawrence **GRENFELL** (re-appointment) Christopher John **FRASER** (re-appointment) Debra Maria **JONES** (re-appointment) Maxine CROWLEY (re-appointment) For a term commencing the date of this notice and expiring 11 September 2013.

DECLARATION OF ADDITIONAL USE OF RESERVATION OF CROWN LAND

BY Order pursuant to section 121A of the Crown Lands Act 1989, the reserve specified in Column 1 of the Schedule hereunder, is authorised to be used for the additional purpose as specified opposite thereto in Column 2 of the Schedule.

TONY KELLY, M.L.C., Minister for Lands

SCHEDULE

Column 1

Column 2

Reserve No.: 89255

Notified: 2 August 1974 Public Purpose: Boy Scouts Lot 594 DP 756961

Locality: Buronga Local Government Area: Wentworth Shire Council

Papers: WL89 R 4

Community Purposes

ALTERATION OF CORPORATE NAME OF RESERVE TRUST

PURSUANT to section 92 (3) of the Crown Lands Act 1989, the corporate name of the reserve trust specified in Schedule 1 hereunder, which is trustee of the reserve referred to in Schedule 2, is altered to the corporate name specified in Schedule 3.

TONY KELLY, M.L.C., Minister for Lands

SCHEDULE 1

Buronga Boy Scouts (R89255) Reserve Trust

SCHEDULE 2

Reserve No. 89255

Public Purpose: Boy Scouts Notified: 2 August 1974 File Reference: WL89R4/1

SCHEDULE 3

Buronga Community Arts Reserve Trust

ERRATUM

IN the notification appearing in the Government Gazette of 22 August 2008, Folio 7919, under the heading Addition to Reserved Crown Land, Reserve 1013799, the Lot and DP in Column 1 should have read Lot 184, DP 1120765 and area should have read 75.08ha

ERRATUM

IN the notification appearing in the Government Gazette of 8 August 2008, Folio 7554, appearing under the heading "Granting of a Western Lands Lease", the purpose of Western Lands Lease 16024 should read "Community Purposes".

ALTERATION OF CONDITIONS OF A WESTERN LANDS LEASE

IT is hereby notified that in pursuance of the provisions of Section 18J, Western Lands Act 1901, and the conditions of the undermentioned Western Lands Lease have been altered as shown.

TONY KELLY, M.L.C., Minister for Lands

Administrative District – Balranald; Shire – Balranald; Parishes – Cooncoonburra and Narahquong; County – Caira

The conditions of Western Lands Leases 1469, 11490 and 11491, being the land contained within Folio Identifiers 2582/764610, 4372/767209 and 2581/764609 have been altered effective from 20 August 2008.

As a consequence of the alteration of conditions rent will be assessed annually in line with the Western Lands Act 1901 and Regulations.

SPECIAL CONDITION ATTACHED TO WESTERN LANDS LEASES 1469, 11490 and 11491

(1) The lessee shall permit the managers, supervisors, delegates, employees, agents and contractors of the Caira Stock Water Supply ("the Association") or its successors to enter the land for the purposes of constructing, maintaining, repairing and operating the Irrigation Pipeline and all associated facilities (such as pumping stations and bores) and the lessee shall not obstruct, impede or interfere with the operation of the Pipeline at any time without the prior written authority of the Association. In the event of any dispute arising between the lessee and the Association, the Association, the Lessee or the Minister can apply to have the matter determined by the Local Land Board.

Department of Planning



Coffs Harbour City Local Environmental Plan 2000 (Amendment No 17)

under the

Environmental Planning and Assessment Act 1979

I, the Minister for Planning, make the following local environmental plan under the *Environmental Planning and Assessment Act 1979*. (G97/00075/S69)

FRANK SARTOR, M.P., Minister for Planning

e2007-008-25.d17 Page 1

Clause 1

Coffs Harbour City Local Environmental Plan 2000 (Amendment No 17)

Coffs Harbour City Local Environmental Plan 2000 (Amendment No 17)

under the

Environmental Planning and Assessment Act 1979

1 Name of plan

This plan is Coffs Harbour City Local Environmental Plan 2000 (Amendment No 17).

2 Aims of plan

The aims of this plan are:

- (a) to rezone certain land to which this plan applies, and
- (b) to allow development, with consent, for the purposes of multi-unit housing on certain land within the Business 3F Neighbourhood Zone, and
- (c) to prohibit development for the purposes of bulky goods salesrooms and motor showrooms on certain land within the Business 3G Mixed Use Zone, and
- (d) to require satisfactory arrangements to be made for the provision of essential infrastructure, facilities and services before the subdivision of land within the urban release area.

3 Land to which plan applies

This plan applies:

- (a) in relation to the aim set out in clause 2 (a)—to the land at Boambee, as shown distinctively coloured on the map marked "Coffs Harbour City Local Environmental Plan 2000 (Amendment No 17)" deposited in the office of Coffs Harbour City Council, and
- (b) in relation to the aim set out in clause 2 (b)—to Lot 5, DP 733213, Stadium Drive, Boambee, and
- (c) in relation to the aim set out in clause 2 (c)—to Lots 2 and 3, DP 1037158, Stadium Drive, Boambee, and
- (d) in relation to the aim set out in clause 2 (d)—to land in the urban release area.

Coffs Harbour City Local Environmental Plan 2000 (Amendment No 17)	Clause 4

4 Amendment of Coffs Harbour City Local Environmental Plan 2000

 $Coffs\ Harbour\ City\ Local\ Environmental\ Plan\ 2000$ is amended as set out in Schedule 1.

Schedule 1 Amendments

Schedule 1 Amendments

(Clause 4)

[1] Clause 9 How does the development control table work?

Insert "multi-unit housing (only on land shown with cross-hatching on the map);" after "motels;" in item 3 of the matter relating to Business 3F Neighbourhood Zone in the Table to clause 9.

[2] Clause 9, Table

Insert "(except on land shown with cross-hatching on the map)" after "bulky goods salesrooms" in item 3 of the matter relating to Business 3G Mixed Use Zone.

[3] Clause 9, Table

Insert "(except on land shown with cross-hatching on the map)" after "motor showrooms" in item 3 of the matter relating to Business 3G Mixed Use Zone.

[4] Clause 25

Insert after clause 24:

25 Public infrastructure in urban release areas

(1) Aims

The aims of this clause are:

- (a) to allow for future urban development and the conservation of ecological and riparian corridors and areas of visual significance on land in urban release areas, and
- (b) to require satisfactory arrangements to be made for the provision of designated State public infrastructure before the subdivision of such land to satisfy needs that arise from development on the land, but only if the land is developed intensively for urban purposes, and
- (c) to ensure that development on such land occurs in a logical and cost-effective manner in accordance with a staging plan.

(2) Application

This clause applies to land in an urban release area, but does not apply to any such land if the whole or any part of it is in a special contributions area (as defined by section 93C of the Act).

(3) This clause prevails over any other provision of this plan to the extent of any inconsistency.

Amendments Schedule 1

(4) Designated State public infrastructure

Development consent must not be granted for the subdivision of land in an urban release area if the subdivision would create a lot smaller than the minimum lot size permitted on the land immediately before the land became, or became part of, an urban release area, unless the Director-General has certified in writing to the consent authority that satisfactory arrangements have been made to contribute to the provision of designated State public infrastructure in relation to that lot.

- (5) Subclause (4) does not apply to:
 - (a) any lot identified in the certificate as a residue lot, or
 - (b) any lot created by a subdivision consented to in accordance with subclause (4), or
 - (c) any lot that is proposed in the development application to be reserved or dedicated for public open space, public roads, public utilities, educational facilities, or any other public purpose, or
 - (d) a subdivision for the purpose only of rectifying an encroachment on any existing lot.
- (6) State Environmental Planning Policy No 1—Development Standards does not apply to the subdivision of land within the urban release area, other than:
 - (a) the subdivision of land referred to in subclause (5) (a)–(c), or
 - (b) subdivision of the type referred to in subclause (5) (d).

(7) Public utility infrastructure

Development consent must not be granted for development on land in an urban release area unless the consent authority is satisfied that any public utility infrastructure that is essential for the proposed development is available or that adequate arrangements have been made to make that infrastructure available when required.

(8) Subclause (7) does not apply to development for the purpose of providing, extending, augmenting, maintaining or repairing any public utility infrastructure.

(9) Development control plan

Development consent must not be granted for development on land in an urban release area unless a development control plan

Schedule 1 Amendments

that provides for the matters specified in subclause (10) has been prepared for the land.

- (10) The development control plan must provide for all of the following:
 - (a) a staging plan for the timely and efficient release of urban land making provision for necessary infrastructure and sequencing,
 - (b) an overall transport movement hierarchy showing the major circulation routes and connections to achieve a simple and safe movement system for private vehicles, public transport, pedestrians and cyclists,
 - (c) an overall landscaping strategy for the protection and enhancement of riparian areas and remnant vegetation, including visually prominent locations, and detailed landscaping requirements for both the public and private domain,
 - (d) a network of passive and active recreational areas,
 - (e) stormwater and water quality management controls,
 - (f) amelioration of natural and environmental hazards, including bushfire, flooding and site contamination,
 - (g) detailed urban design controls for significant development sites,
 - (h) measures to encourage higher density living around transport, open space and service nodes,
 - (i) measures to accommodate and control appropriate neighbourhood commercial and retail uses,
 - suitably located public facilities and services, including provision for appropriate traffic management facilities and parking.
- (11) Subclause (9) does not apply to any of the following development:
 - (a) a subdivision for the purpose of a realignment of boundaries that does not create additional lots,
 - (b) a subdivision of land if the lot that is proposed to be created is to be reserved or dedicated for public open space, public roads or any other public or environmental protection purpose,
 - (c) a subdivision of land within a zone in which the erection of structures is prohibited,

Amendments Schedule 1

(d) proposed development on land that is of a minor nature only, if the consent authority is of the opinion that the carrying out of the proposed development would be consistent with the objectives of the zone in which the land is situated.

(12) Interpretation

In this clause:

designated State public infrastructure means public facilities or services that are provided or financed by the State (or if provided or financed by the private sector, to the extent of any financial or in-kind contribution by the State) of the following kinds:

- (a) State and regional roads,
- (b) bus interchanges and bus lanes,
- (c) rail infrastructure and land,
- (d) land required for regional open space,
- (e) land required for social infrastructure and facilities (such as land for schools, hospitals, emergency services and justice purposes).

public utility infrastructure means infrastructure for any of the following purposes:

- (a) the supply of water,
- (b) the supply of electricity,
- (c) the disposal and management of sewage.

urban release area means the land in Zone 2A (Residential 2A Low Density Zone), as shown edged heavy black on the following maps:

Coffs Harbour City Local Environmental Plan 2000 (Amendment No 17)

[5] Dictionary

Insert in appropriate order in the definition of *the map*:

Coffs Harbour City Local Environmental Plan 2000 (Amendment No 17)



Rockdale Local Environmental Plan 2000 (Amendment No 44)

under the

Environmental Planning and Assessment Act 1979

I, the Minister for Planning, make the following local environmental plan under the *Environmental Planning and Assessment Act 1979*. (P06/00249/PC)

FRANK SARTOR, M.P., Minister for Planning

e2008-067-09.d03 Page 1

Clause 1

Rockdale Local Environmental Plan 2000 (Amendment No 44)

Rockdale Local Environmental Plan 2000 (Amendment No 44)

under the

Environmental Planning and Assessment Act 1979

1 Name of plan

This plan is Rockdale Local Environmental Plan 2000 (Amendment No 44).

2 Aims of plan

This plan aims to amend Rockdale Local Environmental Plan 2000:

- (a) to rezone part of the land to which this plan applies from Zone 2 (a) Low Density Residential zone to Zone 2 (c) Residential Flat Building Residential zone, and
- (b) to rezone the remaining land (being part of the Rockdale Public School) from Zone 5 Special Uses (Educational Establishment) zone to Zone 2 (a) Low Density Residential zone.

3 Land to which plan applies

- (1) With respect to the aim referred to in clause 2 (a), this plan applies to land known as 25–31 King Edward Street, Rockdale, being Lots 30 and 31, DP 5800 and land in SP 2298, as shown coloured pink with red edging and lettered "2 (c)" on Sheet 1 of the map marked "Rockdale Local Environmental Plan 2000 (Amendment No 44)" deposited in the office of Rockdale City Council.
- (2) With respect to the aim referred to in clause 2 (b), this plan applies to land known as part of the Rockdale Public School, 2 Pitt Street, Rockdale, being Lot 18 and part of Lots 16 and 17, Section 4, DP 1547, as shown coloured pink and lettered "2 (a)" on Sheet 2 of that map.

4 Amendment of Rockdale Local Environmental Plan 2000

Rockdale Local Environmental Plan 2000 is amended by inserting in appropriate order in the definition of *the map* in clause 8 (1) the following words:

Rockdale Local Environmental Plan 2000 (Amendment No 44)

Department of Primary Industries

NOTICE OF RECEIPT OF APPLICATION FOR AQUACULTURE LEASE

Notification under s.163 (7) of the Fisheries Management Act 1994, and cl.33 of the Fisheries Management (Aquaculture) Regulation 2007

NSW Department of Primary Industries (NSW DPI) advises an application has been received for a new aquaculture lease over public water land for the purpose of cultivating Sydney rock oysters. Location is the Pambula River, described as follows:

• 0.2647 hectares over former oyster lease OL90/023

NSW DPI is calling for written submissions from any person supporting or objecting to the oyster lease proposal, citing reasons for the support/objection. NSW DPI is also calling for expressions of interest from persons or corporations interested in leasing the area specified above, for the purpose of aquaculture. An expression of interest must be in the form of a written response referring to lease number OL90/023 to be signed and dated with a return address. If additional expressions of interest are received, NSW DPI may offer the area for leasing through a competitive public tender process, auction or ballot.

If granted the lease will be subject to standard covenants and conditions of an aquaculture lease and aquaculture permit, under the Fisheries Management Act, 1994. Specific details of the proposed lease can be obtained, or enquiries made with NSW DPI, Aquaculture Administration Section, Port Stephens on (02) 4982 1232. Objections or expressions of interest for consideration in the determination of the application must be received at the address below, within 30 days from the date of publication of this notification.

Director, Fisheries Conservation & Aquaculture Branch, Aquaculture Administration Section, Port Stephens Fisheries Centre, Locked Bag 1, NELSON BAY, NSW, 2315.

BILL TALBOT,

Director, Fisheries Conservation & Aquaculture Fisheries, Compliance and Regional Relations NSW Department of Primary Industries

NOTICE OF RECEIPT OF APPLICATION FOR AQUACULTURE LEASE

Notification under s.163 (7) of the Fisheries Management Act 1994, and cl.33 of the Fisheries Management (Aquaculture) Regulation 2007

NSW Department of Primary Industries (NSW DPI) advises an application has been received for a new aquaculture lease over public water land for the purpose of cultivating Sydney rock oysters. Location is the Hastings River, described as follows:

 0.645 hectares over former oyster leases OL73/366, OL75/026 & OL75/256 (to be known as AL08/018 if granted)

NSW DPI is calling for written submissions from any person supporting or objecting to the oyster lease proposal, citing reasons for the support/objection. NSW DPI is also calling for expressions of interest from persons or corporations interested in leasing the area specified above, for the purpose of aquaculture. An expression of interest must be in the form of a written response referring to lease number AL08/018 to be signed and dated with a return address. If additional expressions of interest are received, NSW DPI may offer the area for leasing through a competitive public tender process, auction or ballot.

If granted the lease will be subject to standard covenants and conditions of an aquaculture lease and aquaculture permit, under the Fisheries Management Act, 1994. Specific details of the proposed lease can be obtained, or enquiries made with NSW DPI, Aquaculture Administration Section, Port Stephens on (02) 4982 1232. Objections or expressions of interest for consideration in the determination of the application must be received at the address below, within 30 days from the date of publication of this notification.

Director, Fisheries Conservation & Aquaculture Branch, Aquaculture Administration Section, Port Stephens Fisheries Centre, Locked Bag 1, NELSON BAY, NSW, 2315.

BILL TALBOT,

Director, Fisheries Conservation & Aquaculture Fisheries, Compliance and Regional Relations NSW Department of Primary Industries

Roads and Traffic Authority

ROAD TRANSPORT (GENERAL) ACT 2005 ERRATUM

IN the New South Wales Government Gazette No. 97, dated 15 August 2008, Folios 7625-7627, the RTA document for Warren Shire Council was published with printing errors, the following replaces that in full and the gazettal date remains the same.

ROAD TRANSPORT (GENERAL) ACT 2005

Notice under the Road Transport (Mass, Loading and Access) Regulation 2005

WARREN SHIRE COUNCIL, in pursuance of the Road Transport (Mass, Loading, Access) Regulation 2005, makes the amendment in the Schedule to the routes and areas previously specified on or in which Road Trains and B-Doubles may be used.

ASHLEY WIELINGA, General Manager, Warren Shire Council (by delegation from the Minister for Roads) Dated: 5 August 2008

SCHEDULE

1. Citation

This Notice may be cited as the Warren Shire Council Road Train Repeal Notice No. 1/2008.

2. Commencement.

This Notice takes effect on the date of gazettal.

3. Amendment

The General Notice for the Operation of Road Trains 2005 is amended by omitting the following from that Notice:

Туре	Road	Starting point	Finishing point
RT.	SR 43 Armatree Road.	Intersection Pine Clump Soldiers Settlers Road.	Warren/Gilgandra Shire Boundary.
RT.	Banks Street, Warren.	Cook Street.	Bruce Street.
RT.	SR 27 Bealbah – Bullagreen Road.	MR 202.	MR 7516.
RT.	SR 29 Belah View.	SR 27 Bealbah – Bullagreen Road.	End of road.
RT.	Bloomfied Avenue, Warren.	Thomas Sullivan Crescent.	Entire length.
RT.	SR 58 Bogan Road.	SR 59 Tottenham Road.	SR 60 Nyngan – Dandaloo Road.
RT.	SR 9 Booka Road.	MR 424.	MR 7516.
RT.	Bruce Street, Warren.	Zora Street, Warren.	Banks Street, Warren.
RT.	SR 68 Bundemar Road.	SH 11 Oxley Highway.	Warren – Narromine Shire Boundary.
RT.	SR 65 Canonba Road.	SR 91 Industrial Access Road.	Warren/Bogan Shire Boundary.
RT.	MR 7516 Carinda – Brewarrina Road.	Intersection with Brewon Turnoff.	Billybingbone Bridge.
RT.	SR 33 Castlebar Lane.	SH 11 Oxley Highway.	SR 68 Bundemar Road.
RT.	SR 54 Cathundral – Bogan Road.	SH 11 Oxley Highway.	Warren/Narromine Shire Boundary.
RT.	SR 54 Cathundral – Bogan Road.	Warren/Narromine Shire boundary.	SR 60 Nyngan – Dandaloo Road.
RT.	SR 50 Christies Lane.	SR 43 Armatree Road.	Warren/Coonamble Shire Boundary.
RT.	SR 44 Coburg/Charlieville Road.	MR 202.	End of road Charlieville Gate.
RT.	Colley Place, Warren.	Thomas Sullivan Crescent.	Entire length.
RT.	SR 37 Collie Road.	MR 347 Collie – Trangie Road.	Warren/Gilgandra Shire Boundary.

Туре	Road	Starting point	Finishing point
RT.	SR 35 Collie – Bourbah Road.	Village of Collie.	Warren/Gilgandra Shire Boundary.
RT.	Cook Street, Warren.	Zora Street, Warren.	Mabel Street.
RT.	RR 424 Coolabah – Quambone.	Intersection of SR 98 Nyngan – Mundadoo.	MR 333.
RT.	Coonamble Street, Warren.	Oxley Highway (SH 11).	Entire length (to Marthaguy Creek).
RT.	SR 87 Cremorne Road.	SR 59 Tottenham Road.	End of road at Channel.
RT.	SR 25 Cullemburrawang Road.	MR 7515.	MR 202.
RT.	SR 41 Dicks Camp Cemetery Road.	Oxley Highway (SH 11).	End of Dicks Camp House.
RT.	SR 26 Drungalear Road.	MR 202.	End of road Drungalear.
RT.	SR 21 Duffity Road.	SR 23 Mt Harris – Gradgery Road.	End of road Bibberjibbery Gate.
RT.	SR 69 Eenaweena – Mullengudgery Road.	Oxley Highway (SH 11).	End of Hortons Ramp.
RT.	SR 64 Ellengerah Road.	Warren.	Warren/Narromine Shire Boundary.
RT.	SR 86 Ellerslie Road.	SR 27 Bealbah – Bullagreen Road.	End of road Ellerslie Gate.
RT.	SR 61 Elsinore Road.	SR 59 Tottenham Road.	End of road Zanzibar Gate.
RT.	SR 45 Emby West Road.	Warren/Coonamble Shire Boundary.	End of road Emby West Gate.
RT.	SR 36 Gibson Way.	MR 333.	Warren/Coonamble Shire Boundary.
RT.	SR 22 Gillendoon – Mt Harris Road.	Oxley Highway (SH 11).	End of road Gillendoon House.
RT.	SR 79 Greentree Road.	SR 35 Collie – Bourbah Road.	End of road Freeths Ramp.
RT.	SR 32 Gunnegaldra Road.	SR 91 Industrial Access Road.	End of road Gunnegaldra Ramp.
RT.	SR 95 Gunningba Road.	SR 65 Canonba Road.	End of road Gunningbar WeStreet
RT.	SR 24 Hatton Lane.	MR 202.	End of road Clontarf Gate.
RT.	SR 63 Heatherbrae Road.	SR 59 Tottenham Road.	End of road Rosedale Ramp.
RT.	SR 5 Illabunda Road.	Lemongrove Road.	Warren/Bogan Shire Boundary.
RT.	SR 91 Industrial Access Road.	SR 11 Oxley Highway south of Warren.	SH 11 Oxley Highway north of Warren
RT.	SR 90 Inglewood Road.	SR 35 Collie – Bourbah Road.	Warren/Gilgandra Shire Boundary.
RT.	SR 10 Killaloo Lane.	MR 424.	End of road Killaloo Ramp.
RT.	SR 17 Lamphs Road.	MR 333.	End of road Lamphs Ramp.
RT.	SR 94 Lauriston Road.	MR 202.	End of road Lauriston.
RT.	SR 89 Leeches Creek Road.	Inglewood Road.	Warren/Gilgandra Shire Boundary.
RT.	SR 12 Lemongrove Road.	MR 333.	MR 424.
RT.	Mabel Street.	Stafford Street.	Cook Street.
RT.	SR 40 Merrigal – Gular Road.	Warren/Gilgandra Shire Boundary.	Intersection with SR 75 Pine Clump Soldiers Road.
RT.	SR 23 Mt Harris – Gradgery.	SR 81 Mt Harris – Kiameron.	MR 202.
RT.	SR 81 Mt Harris – Kiameron Road.	MR 333.	End of road Kiameron Ramp.
RT.	SR 62 Mulla Road.	SH 11 Oxley Highway.	Warren/Bogan Shire Boundary.

Туре	Road	Starting point	Finishing point
RT.	SR 20 Nellievale Road.	MR 333.	End of road Nellievale Gate.
RT.	SR 60 Nyngan – Dandaloo Road.	Warren/Bogan Shire Boundary.	Warren/Narromine Shire Boundary.
RT.	SR 98 Nyngan – Mundadoo Road.	MR 424.	Warren/Bogan Shire Boundary.
RT.	SR 51 Oakley Road.	SH 11 Oxley Highway.	SR 34 Pleasant View Lane.
RT.	SR 1 Oxley Road.	MR 333.	Oxley Bridge.
RT.	SR 31 Pigeonbah Road.	MR 7515.	End of road at Old Bundilla.
RT.	SR 75 Pine Clump Soldiers Road.	MR 7515.	SR 40 Merrigal – Gular.
RT.	SR 3 Pine Ridge – Canonba Road.	MR 333.	Warren/Bogan Shire Boundary.
RT.	SR 34 Pleasant View Lane.	SR 35 Collie – Bourbah Road.	End of road.
RT.	SR 88 Quigley/Carroll Road.	SR 54 Cathundral – Bogan Gate Road.	End of road Muntham Gate.
RT.	SR 99 Radnedge Road.	Oxley Highway (SH 11).	End of road.
RT.	Railway Parade, Warren.	MR 333.	Silo Road, Warren.
RT.	SR 83 Rifle Range Road.	Oxley Highway (SH 11).	SR 64 Ellengerah Road.
RT.	SR 28 Rothsay Road.	MR 202.	"Nangheri" property.
RT.	Silo Row, Warren.	Railway Parade, Warren.	SR 91 Industrial Access Road.
RT.	SR 72 Snakes Lane.	SR 66 Wambianna Road.	End of road Ewenmar Gate.
RT.	Stafford Street, Warren.	Zora Street.	Mabel Street.
RT.	SR 4 Sullivans Road.	SR 98 Nyngan – Mundadoo Road.	End of road Yamba Gate.
RT.	SR 7 Sunshine Road.	Coonamble Street, Collie.	Warren/Gilgandra Shire Boundary.
RT.	SR 56 Tabratong Lane.	SR 58 Bogan Road.	SR 60 Nyngan – Dandaloo Road.
RT.	Thomas Sullivan Crescent, Warren.	Silo Row, Warren.	Silo Row, Warren.
RT.	SR 53 Thornton Road.	SR 59 Tottenham Road.	SR 54 Cathundral – Bogan Road.
RT.	SR 59 Tottenham Road.	Mitchell Highway (SH 7).	Warren/Lachlan Shire Boundary at Bogan River.
RT.	SR 73 Udora Road.	Oxley Highway (SH 11).	End of road at Jingara.
RT.	SR 66 Wambianna Road.	Oxley Highway (SH 11).	Warren/Narromine Shire Boundary.
RT.	MR 7515 Warren – Coonamble Road.	MR 202.	Warren/Coonamble Shire Boundary.
RT.	SR 46 Widgeree Road.	SR 54 Cathundral – Bogan Road.	Warren/Narromine Shire Boundary.
RT.	SR 30 Wonbobbie Road.	Oxley Highway (SH 11).	MR 7515.
RT.	SR 93 Yarrandale Road.	MR 202.	5.2km from Warren – Quambone Road (MR 202).
RT.	SR 38 Yungundi Road.	Collie Road.	Gilgandra/Warren Shire Boundary.
RT.	Zora Street, Warren.	Oxley Highway (SH 11).	Stafford Street, Warren.

ROAD TRANSPORT (GENERAL) ACT 2005

Notice under the Road Transport (Mass, Loading and Access) Regulation, 2005

I, Les Wielinga, Chief Executive of the Roads and Traffic Authority, in pursuance of the Road Transport (Mass, Loading, Access) Regulation 2005, makes the amendment in the Schedule to the routes and areas previously specified on or in which 25 metre B-Double vehicles may be used.

	LES WIELINGA,
	Chief Executive
	Roads and Traffic Authority
-	
SCHEDULE	

1. Citation

This Notice may be cited as the Roads and Traffic Authority B-Double Repeal Notice No 6/2008

2. Commencement

This Notice takes effect on the date of gazettal.

3. Amendment

Omit the following routes from Part 1-B-Double Routes within the Sydney Region of Appendix 2-B-Double Routes in New South Wales

Туре	Road No	Road Name	Starting Point	Finishing Point
25	158	Marsden Rd	Stewart St	Pennant Hills Rd
25	574	Stewart St	Marsden Rd	Silverwater Rd

ROAD TRANSPORT (GENERAL) ACT 2005

Notice under Clause 20 the Road Transport (Mass, Loading and Access) Regulation, 2005

GREATER TAREE CITY COUNCIL, in pursuance of Division 4 of Part 2 of the Road Transport (Mass, Loading, Access) Regulation 2005, by this Notice, specify the routes and areas on or in which *4.6 metre High Vehicles* may be used subject to any requirements or conditions set out in the Schedule.

Date: 8 September 2008.

GERARD JOSE, General Manager Greater Taree City Council (by delegation from the Minister for Roads)

SCHEDULE

1. Citation

This Notice may be cited as Greater Taree City Council 4.6 Metre High Vehicle Route Notice No 1/2008

2. Commencement

This Notice takes effect on the date of gazettal

3. Effect

This Notice remains in force until 31st December 2012 unless it is amended or repealed earlier.

4. Application

This Notice applies to those *4.6 metre high* vehicles which comply with Schedule 1 of the Road Transport (Mass, Loading and Access) Regulation 2005 and Schedule 2 of the Road Transport (Vehicle Registration) Regulation 2007.

5. Routes

Type	Road No	Road Name	Starting Point	Finishing Point	Conditions
4.6	7776	Victoria Street, Taree	Macquarie Street	Crescent Avenue	
4.6	7776	Crescent Avenue, Taree	Victoria Street	Oxley Street	
4.6	7776	Oxley Street, Taree	Crescent Avenue	Chatham Avenue	
4.6	7776	Chatham Avenue, Chatham	Oxley Street	Manning River Drive	
4.6	7776	Manning River Drive, Chatham to Cundletown	Chatham Avenue	Main Street	
4.6	7776	Main Street, Cundletown	Manning River Drive	Princes Street	
4.6	7776	Princes Street, Cundletown	Main Street	Pacific Highway HW10 (northern exit of Taree bypass)	

ROADS ACT 1993

LAND ACQUISITION (JUST TERMS COMPENSATION) ACT 1991

Notice of Compulsory Acquisition of Land at Molong in the Cabonne Council area

THE Roads and Traffic Authority of New South Wales by its delegate declares, with the approval of His Excellency the Lieutenant Governor, that the land described in the schedule below is acquired by compulsory process under the provisions of the Land Acquisition (Just Terms Compensation) Act 1991 for the purposes of the Roads Act 1993.

T D Craig

Manager, Compulsory Acquisition & Road Dedication Roads and Traffic Authority of New South Wales

SCHEDULE

ALL those pieces or parcels of land situated in the Cabonne Council area, Parish of Molong and County of Ashburnham, shown as:

Lot 5 Deposited Plan 1128297, being part of the land taken for making a railway extension between Orange and Forbes, part 1, by notification in Government Gazette of 29 April 1884 on page 2790 and part of the land in Deed of Conveyance No 938 Book 395; and

Lots 6 and 7 Deposited Plan 1128297, being part of the land taken for making a railway extension between Orange and Molong, part 2, by notification in Government Gazette of 17 July 1885 on page 4562.

The land is said to be in the possession of Rail Infrastructure Corporation.

(RTA Papers: FPP 8M4173; RO 7/72.1288)

ROADS ACT 1993

LAND ACQUISITION (JUST TERMS COMPENSATION) ACT 1991

Notice of Compulsory Acquisition and Dedication as Public Road of Land at Glenugie in the Clarence Valley Council area

THE Roads and Traffic Authority of New South Wales by its delegate declares, with the approval of His Excellency the Lieutenant Governor, that the land described in the schedule below is acquired by compulsory process under the provisions of the Land Acquisition (Just Terms Compensation) Act 1991 for the purposes of the Roads Act 1993 and further dedicates the land as public road under Section 10 of the Roads Act 1993.

T D Craig

Manager, Compulsory Acquisition & Road Dedication Roads and Traffic Authority of New South Wales

SCHEDULE

ALL that piece or parcel of land situated in the Clarence Valley Council area, Parish of Qwyarigo and County of Clarence, shown as Lot 21 Deposited Plan 1123940, being the whole of the land revoked from Glenugie State Forest No 26 by notification in Government Gazette No 43 of 18 April 2008 on page 2755, being also part of the land in Certificate of Title 12/751380.

The land is said to be in the possession of the Crown and Linden Maurice Chevalley (perpetual lessee).

(RTA Papers: FPP 8M3829; RO 10/86.1207 & 10/86.1208)

ROADS ACT 1993

LAND ACQUISITION (JUST TERMS COMPENSATION) ACT 1991

Notice of Compulsory Acquisition of Land at Wentworth Falls in the Blue Mountains City Council area

THE Roads and Traffic Authority of New South Wales by its delegate declares, with the approval of His Excellency the Lieutenant Governor, that the land described in Schedule 1 and the interest in land described in Schedule 2 below are acquired by compulsory process under the provisions of the Land Acquisition (Just Terms Compensation) Act 1991 for the purposes of the Roads Act 1993.

T D Craig Manager, Compulsory Acquisition & Road Dedication Roads and Traffic Authority of New South Wales

SCHEDULE 1

ALL those pieces or parcels of land situated in the Blue Mountains City Council area, Parish of Jamison and County of Cook, shown as:

Lots 401 and 409 Deposited Plan 1122777, being the whole of the land in Certificate of Title 63/1111831; and

Lot 328 Deposited Plan 1122778, being part of the land in Certificate of Title 46/1108372.

The land is said to be in the possession of Blue Mountains City Council.

SCHEDULE 2

A lease, as described in Memorandum AD849087 recorded at Land and Property Information NSW, of all that piece or parcel of land situated in the Blue Mountains City Council area, Parish of Jamison and County of Cook, shown as:

Lot 312 Deposited Plan 1122778, being part of the land in Certificate of Title 46/1108372.

The land is said to be in the possession of the Blue Mountains City Council.

(RTA Papers: FPP 8M3799; RO 5/44.12474)

ROADS ACT 1993

Variation of a road widening order applying to Windsor Road at Box Hill in the Baulkham Hills Shire Council area

The Roads and Traffic Authority of New South Wales, by its delegate and with the consent of the Minister for Roads, by this order under section 27 of the Roads Act 1993, varies the road widening order published in Government Gazette No 7 of 20 January, 1961 on page 156 applying to Windsor Road at Box Hill by excluding the land described in the schedule below from the operation of that order.

T D Craig Manager, Compulsory Acquisition & Road Dedication Roads and Traffic Authority of New South Wales

SCHEDULE

All that piece or parcel of land situated in the Baulkham Hills Shire Council area, Parish of St Matthew and County of Cumberland, shown as the area of 4 ³/₄ perches on Deposited Plan 446467 and partly comprising public road (being the whole of the land in Folio Identifier 10/572203) and partly comprising part of the land in Folio Identifier 10/1010615.

(RTA Papers: FPP 40.1184; RO 40.1184)

ROADS ACT 1993

Order - Section 31

Fixing of Levels
of part of the Mitchell Highway west of Nevertire
in the Warren Shire Council area

The Roads and Traffic Authority of New South Wales, by this Order under section 31 of the Roads Act 1993, fixes the levels of part of State Highway No 7 – Mitchell Highway between 114.085 km to 116.670 km west of Dubbo, as shown on Roads and Traffic Authority Plan No 0007.478.RC.3894.

Jeff Hall Project Services Manager Roads and Traffic Authority of New South Wales 51-55 Currajong Street Parkes NSW 2870

(RTA Papers: FPP 478.5357; RO 7/478.1151-1)

ROADS ACT 1993

ORDER - SECTION 46

Declaration of Windsor Flood Evacuation Route as a Main Road in the Hawkesbury City Local Government Area

I, the Minister for Roads, pursuant to Section 46 of the Roads Act, by this Order:

Declare as Main Road No 685, the road described in the schedule below.

ERIC ROOZENDAAL MLC MINISTER FOR ROADS

SCHEDULE

CLASS, NAME and NUMBER	DESCRIPTION	Administrative Category
Main Road No 685	From Windsor Road at Mulgrave via Groves Avenue, Windsor Flood Evacuation Route - Hawkesbury Valley Way, and Forbes Street to Macquarie Street at Windsor, With a branch from Windsor Flood Evacuation Route - Hawkesbury Valley Way, via Day Street to Macquarie Street at Windsor.	State Road

NMIM 901533 SB

Department of Water and Energy

WATER ACT 1912

APPLICATIONS for licenses under Section 10 of Part 2 of the Water Act has been received as follows:

Hunter

Anthony and Karen HORWOOD for a pump on the Wyong River on an easement within Lot 61 DP867170, Parish Eglington, County Northumberland, for water supply for stock and domestic puposes. Exempt from current embargo. (Ref:20SL061763)

Benjamin Mackay HOOKE for a pump on the Gloucester River on Lot 262 DP862473, Parish Gloucester, County Gloucester, for irrigation of 22 ha. Improved pasture, split of existing license 20SL060337. (Ref:20SL061762)

William and Elizabeth WATSON for 2 pumps on Dart Brook on Lot 1 DP596254, Parish Manbus, County Brisbane, for irrigation of 19 ha. Lucerne and oats, to combine and replace existing licenses 20SL017297 and 20SL037782, no increase in entitlement. (Ref:20SL061760)

North Coast

Allen SMITH and Maureen Elsie SMITH for a dam (existing work) and pump on Branch Creek on Lot 1, DP 1054852, Parish Comboyne, County Macquarie for conservation of water and irrigation of 6 ha. Replacement licence, relocation of pump site, no increase in allocation or authorised area. (Ref:30SL067030)

Julanne Mary SHEARER, Michael Steven PINTER, MISTRAL PTY LIMITED and Stephen Keith PREEN for two dams and two pumps on Unnamed Watercourses Parish Lismore, County Rous, for conservation of water and irrigation of 68ha (374 ML). Replacement license to replace joint water supply authority, no new works, no increase in area/allocation. (Ref:30SL067032)

Written objections to the applications specifying grounds thereof must be lodged with the Department of Water & Energy, PO Box 796, Murwillumbah NSW 2484 within 28 days of the date of publication.

DENNIS MILLING, Manager Licensing

Other Notices

APPRENTICESHIP AND TRAINEESHIP ACT 2001

NOTICE is given that the Commissioner for Vocational Training has made a Vocational Training Order for the recognised traineeship vocation of Cotton Ginning, under Section 6 of the Apprenticeship and Traineeship Act 2001.

The Order specifies a number of matters relating to the required training for this vocation, including the term/s of training, probationary period/s, competency outcome/s and course/s of study to be undertaken.

The Order will take effect from the date of publication in the NSW Government Gazette.

A copy of the Commissioner's Information Bulletin containing the Order may be inspected at any State Training Services Centre of the Department of Education and Training or on the Internet at http://apprenticeship.det.nsw.edu.au/html/cibs/377.htm.

ASSOCIATIONS INCORPORATION ACT 1984

Cancellation of incorporation pursuant to section 54

TAKE NOTICE that the incorporation of the following associations is cancelled by this notice pursuant to section 54 of the Associations Incorporation Act, 1984.

Cancellation is effective as at the date of gazettal.

Brewarrina and District Meals on Wheels Incorporated Y1795445

Coastal Skateboarders Association Inc INC9876920

Cudgegong Valley Truckers Association Inc Y1207647

Earlwood Adult Leisure Learning Centre Inc Y1247043

Foybrook-Howick Sporting and Social Club Inc Y1249821

Goodooga War Memorial Hall Inc Y0129938

Hunter Region Taxi Association Inc Y1136104

The Hat Association of Nsw Inc Y1126206

Hunter District Cycling Club Inc Y1221510

Institute Of Refrigeration and Air Conditioning Service Engineers of New South Wales Incorporated Y0797543

Komunik Inc Y1310512

Ku-Ring-Gai Chamber of Commerce Incorporated INC9882056

Morisset & Kanangra Staff Health & Recreation Club Incorporated Y1313111

North Shore United Football Club Inc Y0893501

North Rocks Rugby Union Incorporated Y0614344

Northern Rivers Mediation and Resource Centre Incorporated INC9886387

Parking Operators Association Inc Y1224746

Riverstone Meals on Wheels Inc Y1293917

St Clair Netball Club Incorporated Y1761420

Southern Tablelands County Council Social Club Inc Y0857407 Tenterfield UHF Repeater Association Inc Y1261641 Western Districts Equestrian Club Inc Y1266822 Wingham Hotel Rugby League Football Club Inc Y1073347

> CHRISTINE GOWLAND, Manager, Financial Analysis, Registry of Co-operatives and Associations, Office of Fair Trading, Department of Commerce 5 September 2008

ASSOCIATIONS INCORPORATION ACT 1984

Reinstatement of Cancelled Association Pursuant to Section 54A

THE incorporation of Aberdeen Bushman's Campdrafting and Roughriders Association Inc (Y0155007) cancelled on 22 February 2008 is reinstated pursuant to section 54A of the Associations Incorporation Act 1984.

Dated: 5th day of September 2008.

CHRISTINE GOWLAND, Manager, Financial Analysis, Registry of Co-operatives and Associations, Office of Fair Trading, Department of Commerce

ASSOCIATIONS INCORPORATION ACT 1984

Reinstatement of Cancelled Association Pursuant to Section 54A

THE incorporation of Young Australian Football Club Inc (Y0080946) cancelled on 11 July 2008 is reinstated pursuant to section 54A of the Associations Incorporation Act 1984.

Dated: 5th day of September 2008.

CHRISTINE GOWLAND,
Manager
inancial Analysis Branch
Registry of Co-operatives & Associations
Office of Fair Trading
Department of Commerce

ASSOCIATIONS INCORPORATION ACT 1984

Reinstatement of Cancelled Association Pursuant to Section 54A

THE incorporation of Tharpa Choeling Abbey Incorporated (INC9881478) cancelled on 22 February 2008 is reinstated pursuant to section 54A of the Associations Incorporation Act 1984.

Dated: 5th day of September 2008.

CHRISTINE GOWLAND, Manager, Financial Analysis, Registry of Co-operatives and Associations, Office of Fair Trading, Department of Commerce

ASSOCIATIONS INCORPORATION ACT 1984

Cancellation of incorporation pursuant to section 54

TAKE NOTICE that the incorporation of the following associations is cancelled by this notice pursuant to section 54 of the Associations Incorporation Act, 1984.

Cancellation is effective as at the date of gazettal.

Australian Icestock Shooters Association Inc Y0852716

Australia Heilongjiang Fellows Society Incorporated INC9878821

Berowra Junior Rugby League Football Club Inc Y1276230

Brookvale Chamber of Commerce and Industry Inc Y1286128

Eastern Suburbs Tenants Association Inc Y0867403

Eastern Suburbs Greens Known as The Greens Incorporated Y1140804

Friends of Fr Paras Inc Y1223602

Gunnedah Speedway Club Inc Y1294326

Hastings District Sportfishing Club Inc Y1254930

The Hotel & Hospitality Industries Training Foundation of New South Wales Inc Y1329334

Kooch Theatre Group (Persian Theatre) Inc Y1063106

Kiwi Ranch Munmorah Trust Incorporated Y0460836

Life Education Centres-Macarthur Region Inc. Y1343246

Liverpool Rugby Football Club Inc Y1116945

Narrabri Basketball Association Inc Y1527232

Old School House Crafts & Fibre Arts Association Inc Y1301513

PACIN: Philippines-Australia Cultural Interaction Network Inc Y1302608

Rowena Progress Association Inc Y1560237

The Sunderland Flying Boat Foundation Inc Y0801102

The Syriac Christian Association of Edessa Inc Y1311607

Spanish Speaking Catholic Fraternity Inc Y1187326

The Working Retriever Club Incorporated Y1189320

West Ryde Rovers Sports & Social Club Inc Y0827615

West Maitland Junior Rugby League Football Club Incorporated INC9877806

Wandandian and District Sport and Recreation Club Inc Y0469711

> CHRISTINE GOWLAND, Manager, Financial Analysis, Registry of Co-operatives and Associations, Office of Fair Trading, Department of Commerce 4 September 2008

CHARITABLE TRUSTS ACT 1993

Notice Under Section 15

Proposed Cy Pres Scheme relating to the will of the Late Samule Chandler

BY his Will dated 19 April 1971, Samuel Chandler left a gift of the residue of his estate, along with the proceeds of the sale of real estate at Rocky River, to the Foundation for Aboriginal Affairs 'for such purposes of the said Foundation as the managing body thereof may think fit'. There were also two successive rights of residence in the Rocky River property.

The Foundation for Aboriginal Affairs ('FAA') was placed in liquidation in 1976. In 1982, a cy près scheme was established by the Supreme Court for the distribution of FAA's remaining assets to 12 Aboriginal organisations in specified portions.

The Public Trustee became trustee of the estate in 2005 and, following the expiration of the second right of residence in the real property, sold the real property and contents. The value of the estate is approximately \$163,000.00.

The cy près scheme ordered by the Court in 1982 no longer provides an effective means of using the trust property because many of the organisations which made up that scheme no longer exist. Furthermore, the FAA no longer exists. Other Indigenous organisations have since been established having objects which closely resemble those of the FAA. The Public Trustee has suggested the New South Wales Aboriginal Land Council (NSWALC) as the most appropriate organisation for the cy près scheme. The objects of NSWALC readily fall within two of the four categories of charities, namely, trusts for the relief of poverty and for other purposes beneficial to the community.

A cy près scheme whereby the gift is given to NSWALC to be used for any or all of the following purposes has been recommended:

- Community benefit schemes under section 108 of the Aboriginal Land Rights Act 1993;
- 2. The Freddy Fricke Scholarship Fund;
- 3. The maintenance and enhancement of Aboriginal culture, identity and heritage.

Section 9 (1) of the Charitable Trusts Act 1993 permits the application of property cy pres where the spirit of the original trust can no longer be implemented.

The Solicitor General, under delegation from the Attorney General in and for the State of New South Wales, has formed the view that the gift from the Testator to the now deregistered Foundation for Aboriginal Affairs created a valid charitable trust. The Solicitor General has determined that it is appropriate in this matter for a cy-pres scheme to be ordered pursuant to section 12(1)(a) of the Charitable Trusts Act 1993 to apply the gift to the NSWALC for any or all of the purposes outlined above.

Take note that within one month after the publication of this notice any person may make representations or suggestions to the Attorney General in respect of the proposed scheme.

Signed 8 September 2008.

LAURIE GLANFIELD, Director General Attorney General's Department

CO-OPERATIVES ACT 1992

Notice under Section 601AB of the Corporations Act 2001 as applied by Section 325 of the Co-Operatives Act 1992

NOTICE is hereby given that the Co-operative mentioned below will be deregistered when two months have passed since the publication of this notice.

West Wallsend Bowling Club Co-op. Ltd.

Dated this eighth day of September 2008.

C. GOWLAND, Delegate of The Registrar of Co-Operatives

DISTRICT COURT ACT 1973

District Court Of New South Wales
Direction

PURSUANT to section 173 of the District Court Act 1973, I direct that the District Court shall sit in its criminal jurisdiction at the place and time shown as follows:

Goulburn 10.00am 17 November 2008 (2 weeks) Inverell 10.00am 27 January 2009 (3 weeks)

Dated this 5th day of September 2008.

R. O. BLANCH, Chief Judge

GEOGRAPHICAL NAMES ACT 1966

Erratum

Geurie 8633-S 1:50 000 topographic map, Dubbo 8633 1:100 000 topographic map

THE notice in *NSW Government Gazette* of 15 April1976, Folio 7464, refers to the assignment of a geographical name Cookabroo Creek. The correct name should be Cockabroo Creek. This notice corrects that error.

W. WATKINS, Chairman

Geographical Names Board PO Box 143 Bathurst NSW 2795

HOUSING ACT 2001 ROADS ACT 1993

Proclamation

Her Excellency Professor Marie Bashir, AC, CVO

I, Professor Marie Bashir, Companion of the Order of Australia, Commander of the Royal Victorian Order, Governor of the State of New South Wales in the Commonwealth of Australia, with the advice of the Executive Council, on the recommendation of the Minister for Housing, and in pursuance of section 13 of the Roads Act 1993, do, by this my Proclamation, dedicate as a public road the land referred to in the Schedule of this Proclamation.

Signed and sealed at Sydney, this 23rd day of July 2008.

By Her Excellency's Command,

MATT BROWN, Minister For Housing

GOD SAVE THE QUEEN!

SCHEDULE

The land shown as Wattle Way and the pathway between Lots 8 and 9, on the plan of land at West Albury, in the Local Government area of the Municipality of the City of Albury, Parish of Albury, County of Goulburn registered at Land and Property Information as Deposited Plan No. 809752.

NATIONAL PARKS AND WILDLIFE ACT 1974

Woodford Island Nature Reserve

A draft plan of management for the above reserve has been prepared and is available free of charge from the NPWS office at level 3, 49 Victoria Street, Grafton (phone 6641 1500) and on the website: www.environment.nsw.gov.au. Copies of the plan may also be viewed at the Government Access Centre, The Court House, Macnaughton Place, Maclean.

Written submissions on these plans must be received by the Ranger, Woodford Island NR, NPWS, PO Box 361, Grafton NSW 2460 by 15 December 2008.

All submissions received by NPWS are a matter of public record and are available for public inspection upon request to NPWS. Your comments on these plans may contain information that is defined as "personal information" under the NSW Privacy and Personal Information Protection Act 1998. The submission of personal information with your comments is voluntary.

NATIONAL PARKS AND WILDLIFE ACT 1974

LAND ACQUISITION (JUST TERMS COMPENSATION) ACT 1991

Notice of Compulsory Acquisition

THE Minister for Climate Change and the Environment, with the approval of Her Excellency the Governor, declares that the land described in the Schedule below is acquired by compulsory process under the provisions of the Land Acquisition (Just Terms Compensation) Act 1991, for the purposes of the National Parks and Wildlife Act 1974.

The land is, on publication of this notice, vested in the Minister administering the National Parks and Wildlife Act 1974.

VERITY FIRTH, M.P.,

Minister for Climate Change and the Environment

SCHEDULE

County of Georgiana, Parishes of Blackman, Bigga and Keverstone, Local Government Area of Upper Lachlan, 2726 hectares, being Lots 247, 251, 47 and 48, DP 753041; Lots 44 and 55, DP 753014 and the land bounded by Lots 189 and 188, DP 44450; Lot 138, DP 753011; Lot 247, DP 753041; Lot 1, DP 884273; Lot 137, DP 753011; end of road, Lots 81, 1, 103, 118, 136 and 65, DP 753011 and the left bank of Blackmans Creek, inclusive of road within Lot 251, DP 753041, exclusive of Crown public roads within Lot 247, DP 753041 and Lot 44, DP 753014; ALSO being the whole of Keverstone State Forest No. 860 and No. 1, 2 and 3 Extensions, dedicated by notices in the New South Wales Government Gazette dated 16 July 1937, 4 September 1959, 12 April 1990 and 17 May 1991.

2. County of Westmoreland, Parishes of Alfred, Ganbenang and Bindo, Local Government Areas of Oberon and Lithgow, about 4570 hectares, being the areas coloured dark pink and brown on map catalogued MISC R0193 in the Department of Environment and Climate Change and labelled 351-01, 16-01 and CR-01 on the face of that map; ALSO being part of Jenolan State Forest No. 631 and Nos. 2, 5, 8 and 10 Extensions thereto, dedicated by notices in the *New South Wales Government Gazette* dated 14 June 1918, 31 May 1940, 5 September 1958, 2 December 1977 and 20 March 1987.

Papers: DECC/FIL/08/5148.

SYDNEY CATCHMENT AUTHORITY ORDER 1999

ERRATUM

IN *New South Wales Government Gazette* No. 76 of 2 July 1999, Sydney Catchment Authority Order 1999, Folio 4728 under the heading of Appendix 1 – Description of Land, Corporation Fixed Asset Number 106560 Real Property Description should be amended to read Por 200 DP752054, not Por 200 DP751288 as previously published.

SYDNEY WATER ACT 1994

LAND ACQUISITION (JUST TERMS COMPENSATION) ACT 1991

Notice of Compulsory Acquisition of Land and Easement at Cabramatta in the Local Government Area of Fairfield

SYDNEY WATER CORPORATION declares, with the approval of Her Excellency, the Governor, that land described in the First Schedule and an interest in land described in the Second Schedule hereto are acquired by compulsory process under the provisions of the Land Acquisition (Just Terms Compensation) Act, 1991 for the purpose of the Sydney Water Act 1994.

Dated at Sydney this 10th day of September 2008.

Signed for Sydney Water Corporation by its Attorneys Mark ROWLEY

Peter Vincent BYRNE

who hereby state at the time of executing this instrument have no notice of the revocation of the Power of Attorney Registered No. 606 Book 4541 under the Authority of which this instrument has been executed.

SCHEDULE 1

All that piece or parcel of land in the Local Government Area of Fairfield, Parish of Saint Luke, County of Cumberland, and State of New South Wales, being Lot 241, Deposited Plan 1100488, having a total area of 130.7m², being part of Lot 24, Deposited Plan 869369, reserving out a Right of Carriageway more fully described in Schedule 8 Part 1 of the Conveyancing Act 1919 in favour of Lot 242, DP 1100488 over that part of Lot 241, DP 1100488 as shown on DP 1100488 as (P) "PROPOSED RIGHT OF CARRIAGEWAY 5.7 WIDE" having a total area of 92.6m²

SCHEDULE 2

An Easement for Access Purposes more fully described in Memorandum 7158333L lodged at the Department of Lands (Division of Land and Property Information NSW), Sydney over all that piece or parcel of land having an area of 107.7m² in the Local Government Area of Fairfield, Parish of Saint Luke, County of Cumberland, and State of New South Wales, being the land shown on Deposited Plan 1100488 as (C) "PROPOSED EASEMENT FOR ACCESS VARIABLE WIDTH" over Lot 24 in Deposited Plan 869369.

[Sydney Water reference: 2005/08173F]

PRIVATE ADVERTISEMENTS

COUNCIL NOTICES

BURWOOD COUNCIL

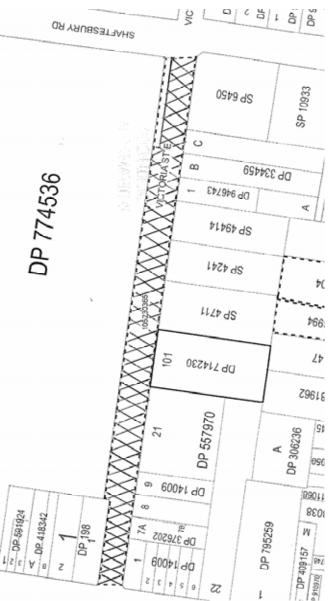
Roads Act 1993, Section 16

Dedication of Land as Public Road

NOTICE is hereby given that Burwood Council in pursuance of section 16 of the Roads Act 1993, dedicates the land described in the Schedule as public road. P. ROMANO, General Manager, Burwood Council, PO Box 240, Burwood NSW 1805.

SCHEDULE

That part of Victoria Street, Burwood, being the land contained in Certificate of Title Volume 243 Folio 35, Conveyance Book 45 No 660 and Conveyance Book 122 No 887 Parish of Concord, County of Cumberland and Local Government Area of Burwood, as shown cross-hatched on the accompanying plan.



BURWOOD COUNCIL

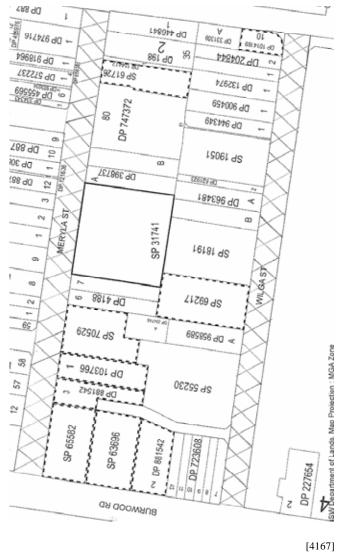
Roads Act 1993, Section 16

Dedication of Land as Public Road

NOTICE is hereby given that Burwood Council in pursuance of section 16 of the Roads Act 1993, dedicates the land described in the Schedule as public road. P. ROMANO, General Manager, Burwood Council, PO Box 240, Burwood NSW 1805.

SCHEDULE

That part of Meryla Street and Wilga Street, Burwood, being the land contained in Certificate of Title Volume 243 Folio 35, Parish of Concord, County of Cumberland and Local Government Area of Burwood, as shown cross-hatched on the accompanying plan.



[4166]

ALBURY CITY COUNCIL

Roads Act 1993, Section 162 Naming of Roads

NOTICE is given that AlburyCity Council, in pursuance of section 162 of the Roads Act 1993, has named the private road described hereunder:

Location Name Adopted

Existing approximately 160m long private road running north-east from Bruno Place Urana Road, Lavington. Entrance to this private road is approximately 100m north-west from the intersection of Lyne Street and Urana Road.

Mr Leslie G. TOMICH, General Manager, AlburyCity Council, PO Box 323, Albury NSW 2640.

[4168]

LIVERPOOL CITY COUNCIL

Roads Act 1993 - Section 162

COUNCIL has resolved to name and rename certain roads within the Middleton Grange, Prestons, Kemps Creek, Hoxton Park Aerodrome, Greenway Views Western Precinct, Pleasure Point and Voyager Point.

Middleton Grange

The following roads shall be renamed within Middleton Grange, for the entirety of the road.

Present Name	New Name
Melrose Street	Douglass Street
De Garis Avenue	Taylor Avenue
Jack Street	Gismondo Street
Purvis Avenue	Kelsey Avenue
Petre Close	Stante Close
Ewing St	Thomas Hassall Avenue
Hassell Avenue	Thomas Hassall Avenue

Prestons

Present Name	New Name
Illaroo Rd between	Spire Court
Hoxton Park road and	_

the M7 Motorway

Kemps Creek

An unnamed road off Cross Street between Devonshire Rd and Western Rd is to be named Plowes Court.

The following road names are for the new proposed subdivision at Pleasure Point

Coppins	Carson	Bull	Fearn
Marsh	Townsend	Patterson	Rendall
Cruickshank	Steale	Cahalan	Brown
Parkyn	Yates	Walcot	Leach
Klakey	Talty	Schell	Face
Devaney	Ferguson	Pascoe	Barker
Lindsay	Gough	Watt	Manny
Crawford	Donnan	Willis	Ayers
Rannard	Garard	Pender	Heeger
Ashon	Morris	Cullen	Lanetti
Mathews	Gray	Sharp	Grib

Hoxton Park Aerodrome

The following road names are for the new proposed subdivision at Hoxton Park Aerodrome

Truscott	Jack	De Garis	Custance
Lunn	Petre	Dunell	Melrose
Purvis	Maddocks	Blackbird	Treacy
Tavlor	Aviation	Goble	

Greenway Views

The following road names are for the new proposed subdivision at Greenway Views.

Moondarra	Warby	Conway	Dryander
Drive	Avenue	Avenue	Avenue
Byfield Avenue			

Voyager Point Site

The following road names are for the new proposed subdivision at Voyager Point.

Sassafras	Lilly Pilli	Willowie	Coachwood
Booyong	Craspedia	Clemisia	Waraburra
Bunya	Damun		

[4169]

PORT MACQUARIE-HASTINGS COUNCIL

Roads Act 1993

Notice of Dedication of Land as Public Road

NOTICE is hereby given by the Port Macquarie-Hastings Council that in pursuance of Section 10 of the Roads Act 1993 the land described in the Schedule below is hereby dedicated as public road. Dated at Port Macquarie this 9th day of September 2008. ANDREW ROACH, General Manager, Port Macquarie-Hastings Council, PO Box 84, Port Macquarie, N.S.W., 2444.

SCHEDULE

All that land being Lot 3 Deposited Plan 1078748, Parish of Comboyne, County Macquarie, being situated adjacent to 2528 Lorne Road at Comboyne. [4170]

QUEANBEYAN CITY COUNCIL

Roads Act 1993

Land Acquisition (Just Terms Compensation) Act 1991 Notice of Compulsory Acquisition of Land

QUEANBEYAN CITY COUNCIL declares, with the approval of Her Excellency the Governor that the land described in the Schedule below, excluding mines and deposits of minerals within the land, is acquired by compulsory process in accordance with the provisions of the Land Acquisition (Just Terms Compensation) Act 1991 for the purpose of a public road.

Dated at Queanbeyan this 23rd day of May 2008.

GARY CHAPMAN, General Manager

[4171]

SCHEDULE 1

Lot 2 in Deposited Plan 1117977.

SPA Reference 366.

QUEANBEYAN CITY COUNCIL

Local Government Act 1993

Land Acquisition (Just Terms Compensation) Act 1991 Notice of Compulsory Acquisition of Land

QUEANBEYAN CITY COUNCIL declares, with the approval of Her Excellency the Governor that the land described in the Schedule below, excluding mines and deposits of minerals within the land, is acquired by compulsory process in accordance with the provisions of the Land Acquisition (Just Terms Compensation) Act 1991 for the purpose of a public reserve.

Dated at Queanbeyan this 23rd day of May 2008.

GARY CHAPMAN, General Manager

SCHEDULE 1

Lot 1 in Deposited Plan 1117977.

SPA Reference 367.

[4172]

SHOALHAVEN CITY COUNCIL

ERRATUM

IN the *New South Wales Government Gazette* of 22 August 2008, Folio 7967, under the heading of "SHOALHAVEN CITY COUNCIL – Roads Act 1993, Section 10 – Dedication of Land as Public Road" the Schedule where it states "Lots 31, 31, 32 and 33, DP 861348" is replaced with "Lots 30, 31, 32 and 33, DP 861348". File 2372-02. R. D. PIGG, General Manager, Shoalhaven City Council, PO Box 42, Nowra NSW 2541.

TEMORA SHIRE COUNCIL

Roads Act 1993

Land Acquisition (Just Terms Compensation) Act 1991 Notice of Compulsory Acquisition of Land

TEMORA SHIRE COUNCIL declares with the approval of His Excellency the Lieutenant Governor, that the land described in the Schedule below, excluding any mines or deposits of minerals in the land, is acquired by compulsory process in accordance with the provisions of the Land Acquisition (Just Terms Compensation) Act 1991, for the purposes of the construction of a shed for the Rural Fire Service Brigade. Dated at Temora, this 4th day of September 2008. G. LAVELLE, General Manager, Temora Shire Council, PO Box 262, Temora NSW 2666.

SCHEDULE

Lot 1, DP 350515.

[4174]

TWEED SHIRE COUNCIL

Roads Act 1993

Naming of Public Bridge

NOTICE is hereby given that the Tweed Shire Council, in pursuance of Section 162 of the Roads Act 1993, has named the newly upgraded bridge over the Perch Creek, at Kunghur as:

Jack Hall Bridge

Authorised by resolution of the Council on 2 September 2008, General Manager, Tweed Shire Council, Civic Centre, Tumbulgum Road, Murwillumbah NSW 2484. [4175]

TWEED SHIRE COUNCIL

Erratum

IN the notification appearing in the New South Wales Government Gazette of 29 August 2008, Folio 9116, under the heading 'Roads Act 1993 Land Acquisition (Just Terms Compensation) Act 1991 Notice of Compulsory Acquisition', the schedule reads "Right of Public Access over Lot 7067 in DP 105029, as shown marked R on DP 1118747" and should be amended to read "Right of Public Access over Lot 7067 in DP 1053029 as shown marked R on DP 1118747". MIKE RAYNER, General Manager, Tweed Shire Council.

[4176]

ESTATE NOTICES

NOTICE of intended distribution of estate. – Any person having any claim upon the estate of RHONDA MICHELE McKAY (in the will called RHONDA MICHELLE McKAY) late of Kellyville in the State of New South Wales, widow deceased, who died on 18 June 2008 must send particulars of their claim to the executors, Colleen Michelle Kofron and Sharon Elizabeth McKay, care of Truman Hoyle Lawyers, Level 11, 68 Pitt Street Sydney NSW, DX 263 SYDNEY, ref: SR 8530 within one calendar month from the publication of this notice. After that time the assets of the estate and the property may be conveyed and distributed having regard only to the claims of which at the time of conveyance or distribution the executors have notice. Probate was granted in New South Wales on 27 August 2008.

NOTICE of intended distribution of estate. – Any person having any claim upon the estate of CEDRIC HILTON GALLAGHER late of 11 Marine Parade, Rocky Point, in the State of New South Wales (formerly of 20 Downshire Parade, Chester Hill in the said State), retired Mattress Maker, deceased who died on 26 April 2008, must send particulars of his claim to the executor Ian Keith Gallagher, C/- K. O'Malley Jones & Williamson, Solicitors, 142 Beamish Street, Campsie 2194, within one (1) calendar month from publication of this notice. After that time the executor may distribute the assets of the estate having regard only to the claims of which at the time of distribution she has notice. Probate was granted in New South Wales on 12 August 2008. K. O'MALLEY JONES & WILLIAMSON, Solicitors, 142 Beamish Street, Campsie 2194, tel.: 9718 2035.

[4178]

COMPANY NOTICES

NOTICE of final meeting – THE CAMPBELLTOWN TENNIS CLUB LTD (In Liquidation) ACN 000 551 691. – Notice is given that a final meeting of the creditors and members of the company will be held at RT Hospitality Solutions, Suite 71, 14 Narabang Way, Belrose NSW 2085 on 16 October 2008 at 11.00 am. The purpose of the meeting is to receive the Liquidator's account showing how the winding up has been conducted and the property of the company has been disposed of, and to receive any explanation of the account. ROBERT BRENNAN, Liquidator, RT Hospitality Solutions, PO Box 187, Belrose NSW 2085, tel: 02 9986 3166, administration@rthospitality.com

[4171]

NOTICE of voluntary liquidation under section 491(2) of the Corporations Act 2001, MILLAR SHARPE PTY LTD, (In Liquidation), A.C.N. 001 189 331. – Notice is hereby given that at a meeting of Shareholders of Millar Sharpe Pty Ltd duly convened and held on the 10 September 2008 it was resolved that the Company be wound up voluntarily as a Members Voluntary Liquidation and that the assets of the Company may be distributed in whole or in part to the members in specie should the Liquidator so desire and by ordinary resolution that Brent Antony Perkins be appointed Liquidator. Dated: 10 September 2008. BRENT ANTONY PERKINS, Liquidator, Brent.p@cws.biz, Box 29 Hunter Region Mail Centre NSW 2310, tel. (02) 4923 4000, fax. (02) 4923 4040.

NOTICE of voluntary liquidation under section 491(2) of the Corporations Act 2001, H V P V BUILDING CO PTY LTD, (In Liquidation), A.C.N. 003 380 961. – Notice is hereby given that at a meeting of Shareholders of H V P V Building Co Pty Ltd duly convened and held on the 10 September 2008 it was resolved that the Company be wound up voluntarily as a Members Voluntary Liquidation and that the assets of the Company may be distributed in whole or in part to the members in specie should the Liquidator so desire and by ordinary resolution that Brent Antony Perkins be appointed Liquidator. Dated: 10 September 2008. BRENT ANTONY PERKINS, Liquidator, Brent.p@cws.biz, Box 29 Hunter Region Mail Centre NSW 2310, tel. (02) 4923 4000, fax. (02) 4923 4040.

OTHER NOTICES

THE SALVATION ARMY (NEW SOUTH WALES) PROPERTY TRUST ACT OF 1929 (SECTION 17)

Appointment of New Secretary

PURSUANT to the provisions of Section 17 of The Salvation Army (New South Wales) Property Trust of 1929, I hereby give notice of the appointment on and from the 16th day of January 2007 of MERVYN ROSS HOLLAND as Secretary to The Salvation Army (Queensland) Property Trust. SHAW CLIFTON - General by his Attorney Linda Christene Diane Bond.

Authorised to be printed DENIS H. HELM, Government Printer.

ISSN 0155-6320