

# Government Gazette

OF THE STATE OF **NEW SOUTH WALES** 

Number 146 Friday, 16 October 2009

Published under authority by Government Advertising

# **LEGISLATION**

# Online notification of the making of statutory instruments

Week beginning 5 October 2009

THE following instruments were officially notified on the NSW legislation website (www.legislation.nsw.gov.au) on the dates indicated:

# **Proclamations commencing Acts**

Personal Property Securities (Commonwealth Powers) Act 2009 No 35 (2009-499) published LW 9 October 2009

# Regulations and other statutory instruments

Security Industry Amendment (Security Industry Council and Exempt Persons) Regulation 2009 (2009-500) — published LW 9 October 2009

Uniform Civil Procedure Rules (Amendment No 29) 2009 (2009-501) — published LW 9 October 2009

# **Environmental Planning Instruments**

Cessnock Local Environmental Plan 1989 (Amendment No 129) (2009-502) published LW 9 October 2009

# **Other Legislation**



# Notice of Determination for Provisional Listing on an Emergency Basis

under the

Threatened Species Conservation Act 1995

The Scientific Committee established under the *Threatened Species Conservation Act 1995* has made a determination for provisional listing, on an emergency basis, of the Desert Mouse, *Pseudomys desertor*, Troughton, 1932 as a critically endangered species under that Act, and, as a consequence, Schedule 1A to that Act is taken to have been amended by inserting in Part 1 after the matter relating to "Birds":

### **Mammals**

Muridae

Pseudomys desertor Troughton, 1932 Desert Mouse

This Notice commences on the day on which it is published in the Gazette. Dated, this 24th day of September 2009.

Dr Richard Major Chairperson of the Scientific Committee

# Copies of final determination and reasons

Copies of the final determination and the reasons for it are available to members of the public (free of charge) as follows:

- (a) on the Internet at www.environment.nsw.gov.au,
- (b) by contacting the Scientific Committee Unit, by post C/- Department of Environment, Climate Change and Water, PO Box 1967, Hurstville, 1481, by telephone (02) 9585 6940 or by facsimile (02) 9585 6606,
- (c) in person at the Department of Environment, Climate Change and Water Information Centre, Level 14, 59–61 Goulburn St, Sydney.

s2009-373-32.d04 Page 1

# **OFFICIAL NOTICES**

# **Department of Lands**

# BOARD OF SURVEYING AND SPATIAL INFORMATION

Panorama Avenue (PO Box 143), Bathurst NSW 2795 Phone: (02) 6332 8238 Fax: (02) 6332 8240

#### **SURVEYING ACT 2002**

Registration of Surveyors

PURSUANT to the provisions of the Mutual Recognition Act 1993, in accordance with the provisions of the Surveying Act 2002, section 10(1) (a), the undermentioned persons have been Registered as Land Surveyors in New South Wales from the dates shown.

NameAddressEffective DateFrancis Kah Heen THAM.42 Koornang Road, Scoresby VIC 3179.2 September 2009.

W. A. WATKINS, President S. G. GLENCORSE, Registrar

#### **SURVEYING ACT 2002**

Registration of Surveyors

PURSUANT to the provisions of the Surveying Act 2002, section 10(1) (a), the undermentioned persons have been Registered as Land Surveyors in New South Wales from the dates shown.

NameAddressEffective DateDavid Andrew LANG.36/1B Derby Street, Kingswood NSW 2747.22 September 2009.

W. A. WATKINS, President S. G. GLENCORSE, Registrar

# **SURVEYING ACT 2002**

Restoration of Name to the Register of Surveyors

PURSUANT to the provisions of the Surveying Act 2002, section 10 (1) (a), the undermentioned Land Surveyor has been restored to the Register of Surveyors.

Name	Date of Original Registration	Removal Date	Restoration Date
Kelvin Wilson ALEXANDER.	7 April 1954.	1 September 2009.	21 September 2009.
John Paul BALLENDEN.	25 March 1994.	1 September 2009.	23 September 2009.
Adam Geoffrey BRADLEY.	7 July 2006.	1 September 2009.	16 September 2009.
Phillip John BROWN.	9 September 1988.	1 September 2009.	16 September 2009.
Evan David CARMAN.	30 March 1990.	1 September 2009.	14 September 2009.
Raymond Paul DILLEY.	24 September 1982.	1 September 2009.	14September 2009.
Edward John GARVIN.	6 October 1976.	1 September 2009.	22 September 2009.
Gregory Ireton GIBSON.	24 March 1995.	1 September 2009.	14 September 2009.
Geoffrey Allan GOLLEDGE.	14 September 1984.	1 September 2009.	14 September 2009.
Brian Charles GOWEN.	6 October 1976.	1 September 2009.	16 September 2009.
Peter Robert HOWIE.	8 July 2002.	1 September 2009.	14 September 2009.
John Charles HUGHES.	13 September 1991.	1 September 2009.	21 September 2009.
Raymond Mervyn KEABLE.	22 December 1997.	1 September 2009.	22 September 2009.
James Robert McLAURIN.	11 August 2006.	1 September 2009.	22 September 2009.
Garth Alexander MOXON.	27 November 2006.	1 September 2009.	16 September 2009.
Edward PALAITIS.	17 March 1969.	1 September 2009.	16 September 2009.

Name	Date of Original Registration	Removal Date	Restoration Date
Stephen Derek RUSSELL.	8 April 1997.	1 September 2009.	14 September 2009.
Graeme Charles SAYER.	24 March 1995.	1 September 2009.	18 September 2009.
Mark Leslie SEARLES.	25 June 2001.	1 September 2009.	10 September 2009.
Philip Murray THOMAS.	14 August 1989.	1 September 2009.	16 September 2009.
Carol Joy WEEKES.	25 March 1994.	1 September 2009.	7 September 2009.
Keith Burton WESTBROOK.	12 November 2008.	1 September 2009.	16 September 2009.
Leslie Robert YOUNG.	29 September 1969.	1 September 2009.	16 September 2009.
			W. A. WATKINS, President S. G. GLENCORSE,
			Registrar

# **SURVEYING ACT 2002**

Restoration of Name to the Register of Surveyors

PURSUANT to the provisions of the Surveying Act 2002, section 10 (1) (a), the undermentioned Mining Surveyor Unrestricted has been restored to the Register of Surveyors.

Name	Date of Original Registration	Removal Date	Restoration Date
Ricki James CLIFFORD.	21 August 2003.	1 September 2009.	17 September 2009.
Gregory FRANKCOM.	25 November 2003.	1 September 2009.	21 September 2009.
Michael John FURNER.	29 October 2003.	1 September 2009.	21 September 2009.
Andrew James LOOMES.	28 July 2003.	1 September 2009.	9 September 2009.
			W. A. WATKINS, President
			S. G. GLENCORSE, Registrar

# **SURVEYING REGULATION 2006**

Certificate of Meritorious Service

PURSUANT to the provisions of Clause 83 of the Surveying Regulation 2006, the undermentioned Land Surveyors have been awarded a Certificate of Meritorious Service in recognition of their long service and contribution to the surveying profession in New South Wales with effect 1 September 2009.

Name	Removed from Register	Date of Original Registration
Edward Alan BRADY.	1 September 2009.	29 September 1969.
Francis Christopher COLLAERY.	1 September 2009.	8 October 1965.
Christopher John E. CRANE.	1 September 2009.	24 March 1966.
Chaim Ari DEN.	1 September 2009.	23 September 1955.
Malcolm Peter DUNWOODIE.	1 September 2009.	2 December 1976.
Kenneth James HOLDER.	1 September 2009.	3 October 1967.
Philip John HUNTER.	1 September 2009.	22 March 1976.
Paul KEEN.	1 September 2009.	30 September 1968.
Joachim Bruno Franz KOCH.	1 September 2009.	1 April 1980.
Laurance Cecil McDONALD.	1 September 2009.	20 September 1971.
Philip Henry NORTH.	1 September 2009.	23 September 1983.
Robert Douglas OBERMAN.	1 September 2009.	17 September 1973.
William Edward SAINSBERY.	1 September 2009.	1 April 1968.
Richard Mervyn STOKES	1 September 2009	8 November 1976 CMQB
John James TIERNEY.	1 September 2009.	10 April 1967.
John David Kershaw WALKER.	1 September 2009.	13 March 1959.

W. A. WATKINS, President S. G. GLENCORSE, Registrar

# **GOULBURN OFFICE**

# 159 Auburn Street (PO Box 748), Goulburn NSW 2580 Phone: (02) 4824 3700 Fax: (02) 4822 4287

#### NOTIFICATION OF CLOSING OF A ROAD

IN pursuance of the provisions of the Roads Act 1993, the road hereunder described is closed and the lands comprised therein cease to be public road and the rights of passage and access that previously existed in relation to the road is extinguished. Upon closing, title to the land, comprising the former public road, vests in the body specified in the Schedule hereunder.

TONY KELLY, M.L.C., Minister for Lands

#### Description

Parish – Urialla; County – Murray; Land District – Queanbeyan; L.G.A. – Palerang

Lot 1, DP 1141808 (not being land under the Real Property Act).

File No.: GB05 H 473.

#### Schedule

Note: On closing, the title for the land in Lot 1, DP 1141808 remains vested in the State of New South Wales as Crown Land.

#### Description

Parish – Bunton; County – King; Land District – Gunning; L.G.A. – Upper Lachlan Shire

Lots 1, 2 and 3, DP 1142926 (not being land under the Real Property Act).

File No.: GB05 H 305.

#### Schedule

Note: On closing, the title for the land in Lots 1, 2 and 3, DP 1142926 remains vested in the State of New South Wales as Crown Land.

### Description

Parish – Marulan; County – Argyle; Land District – Goulburn; L.G.A. – Goulburn Mulwaree

Lots 1, 2, 3, 4, 5 and 6, DP 1140546 (not being land under the Real Property Act).

File No.: GB065 H 453.

#### Schedule

Note: On closing, the title for the land in Lots 1, 2, 3, 4, 5 and 6, DP 1140546 remains vested in the State of New South Wales as Crown Land.

# **GRAFTON OFFICE**

# 76 Victoria Street (Locked Bag 10), Grafton NSW 2460 Phone: (02) 6640 3400 Fax: (02) 6642 5375

# NOTICE OF INTENTION TO GRANT A LICENCE OVER A CROWN RESERVE

PURSUANT to section 34A(2)(b) of the Crown Lands Act 1989, it is notified that the Minister for Lands intends to grant a licence for the purpose specified in Column 1 of the Schedules to the party specified in Column 2 of the Schedules in respect of the Reserves specified in Column 3 of the Schedules.

### TONY KELLY, M.L.C., Minister for Lands

Column 3

# SCHEDULE 1

Column 1
Existing
Emergency
Works.

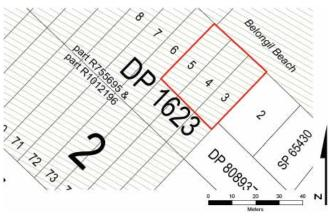
Column 2
Ralph Lauren
Pty Ltd.

Part Reserve No.: R755695. Public Purpose: Future public requirements. Notified: 29 June 2007.

Part Reserve No.: R1012196. Public Purpose: Access and public requirements, rural services, tourism purposes, and environmental and heritage conservation. Notified: 1 September 2006.

Being part Lots 3, 4 and 5, section 2, DP 1623, as shown by red edge on the diagram hereunder.

File No.: 09/07672.



#### **SCHEDULE 2**

Column 1
Existing
Emergency
Works.

Column 2
4 The Esplanade

Column 3

4 The Esplanade
Byron Bay Pty Ltd. Public Purpose: Access
and public requirements,
rural services, tourism
purposes, and
environmental and
heritage conservation.
Notified: 1 September 2006.
File No.: 09/07672.

Part Reserve No.: 96441. Public Purpose: Public recreation.

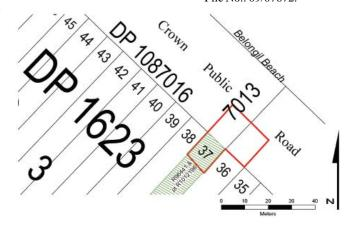
Notified: 12 November 1982.

Column 1

Column 2

Column 3

Being part Lot 37, section 3, DP 1623, as shown by red edge on the diagram hereunder. File No.: 09/07672.



#### NOTIFICATION OF CLOSING OF ROAD

IN pursuance of the provisions of the Roads Act 1993, the road hereunder described is closed and the land comprised therein ceases to be a public road and the rights of passage and access that previously existed in relation to the road are extinguished. On road closing, title to the land comprising the former public road vests in the body specified in the Schedule hereunder.

TONY KELLY, M.L.C., Minister for Lands

#### Description

Land District – Grafton; LGA – Coffs Harbour

Road Closed: Lot 1 DP 1141873 at Nana Glen, Parish Orara, County Fitzroy.

File Reference: GF05H794.

# Schedule

On closing, the land within Lot 1 DP 1141873 remains vested in the State of New South Wales as Crown Land.

# ASSIGNMENT OF CORPORATE NAME OF RESERVE TRUST

PURSUANT to Clause 4 (3), of Schedule 8 of the Crown Lands Act 1989, the name specified in Column 1 of the Schedule hereunder, is assigned to the reserve trust constituted as trustee for the reserve specified in Column 2 of the Schedule.

TONY KELLY, M.L.C., Minister for Lands

#### **SCHEDULE**

Column 1 Column 2

Woody Head (R63682) Reserve No.: 63682. Reserve Trust. For: Public recreation and

resting place.

Notified: 16 December 1932.

Lismore Homes for the Aged (R81558) Reserve Trust.

Reserve No.: 81558. For: Homes for the aged. Notified: 24 April 1959.

**Tunglebung Public Recreation** 

Reserve Trust.

Reserve No.: 83448. For: Public recreation.

Notified: 22 September 1961.

Lismore Crematorium Reserve Trust.

Reserve No.: 85840. For: Crematorium. Notified: 17 June 1966.

Ballina War Veteran's

Home Trust.

Dedication for War Veteran's

Home.

Notified: 30 October 1953

Lismore Police Boy's

Club Trust.

Dedication for Police Boy's Club.

Notified: 16 October 1970. Dedication for Public hall.

Woodenbong Public Hall Trust.

Notified: 3 October 1958. File No.: GF89 R 37.

# MAITLAND OFFICE

Corner Newcastle Road and Banks Street (PO Box 6), East Maitland NSW 2323 Phone: (02) 4937 9306 Fax: (02) 4934 8417

# NOTIFICATION OF CLOSING OF PUBLIC ROAD

IN pursuance of the provisions of the Roads Act 1993, the road hereunder described is closed and the land comprised therein ceases to be a public road and the rights of passage and access that previously existed in relation to the road are extinguished. On road closing, title to the land comprising the former public road vests in the body specified in the Schedule hereunder.

> TONY KELLY, M.L.C., Minister for Lands

### Description

Parish - Park; County - Brisbane; Land District - Scone; L.G.A. - Upper Hunter

Road Closed: Lots 1 and 2, DP 1143668 (not being land under the Real Property Act).

File No.: 07/5296.

Schedule

On closing, the land within Lots 1 and 2, DP 1143668 remains vested in the State of New South Wales as Crown Land.

# **MOREE OFFICE**

Frome Street (PO Box 388), Moree NSW 2400 Phone: (02) 6752 5055 Fax: (02) 6752 1707

#### NOTIFICATION OF CLOSING OF ROADS

IN pursuance of the provisions of the Roads Act 1993, the roads hereunder described are closed and the land comprised therein ceases to be public road and the rights of passage and access that previously existed in relation to the roads is extinguished.

TONY KELLY, M.L.C., Minister for Lands

### Description

Land District – Moree; Council – Moree Plains Shire; Parishes – Willimill and Yooloobil; County – Stapylton

Roads Closed: Lot 1 in DP 1143453.

File No.: ME05 H 411.

Note: On closing, the land within Lot 1 in DP 1143453

remains vested in the State of New South Wales as

Crown Land.

#### **ERRATUM**

IN the notice which appeared in the *New South Wales Government Gazette* No. 136, dated 25 September 2009, Folio 5217, under the heading of "APPOINTMENT OF TRUST BOARD MEMBERS", SCHEDULE 3, the following name should have been included under Column 1, regarding the Tareelaroi Weir Reserve Trust:

James VON DREHNEN (New member).

TONY KELLY, M.L.C., Minister for Lands

# **NEWCASTLE OFFICE**

437 Hunter Street, Newcastle NSW 2300 (PO Box 2185, Dangar NSW 2309 Phone: (02) 4920 5000 Fax: (02) 4925 3489

#### NOTICE OF PUBLIC PURPOSE PURSUANT TO SECTION 34A (2) (B) OF THE CROWN LANDS ACT 1989

PURSUANT to section 34A(2)(b) of the Crown Lands Act 1989, the Crown reserve specified in Column 1 of the Schedule is to be occupied for the additional purpose specified in Column 2 of the Schedule.

TONY KELLY, M.L.C., Minister for Lands

#### **SCHEDULE**

Column 1 Column 2

Reserve No.: 985. Communication Facilities.

Public Purpose: Trigonometrical. Notified: 12 December 1893. Locality: Jillamatong.

Reserve No.: 50226. Communication Facilities.

Public Purpose: Trigonometrical. Notified: 30 September 1914. Locality: Mount Coricudgy.

Reserve No.: 58658. Communication Facilities.

Public Purpose: Public purpose. Notified: 19 March 1926. Locality: Fairfield West. File No.: 08/6163.

#### **NOWRA OFFICE**

# 5 O'Keefe Avenue (PO Box 309), Nowra NSW 2541

# Phone: (02) 4428 9100 Fax: (02) 4421 2172

#### NOTIFICATION OF CLOSING OF ROAD

IN pursuance of the provisions of the Roads Act 1993, the road hereunder described is closed and the land comprised therein ceases to be public road and the rights of passage and access that previously existed in relation to the road are extinguished. On road closing, title to the land comprising the former public road vests in the body specified in the Schedule hereunder.

TONY KELLY, M.L.C., Minister for Lands

#### Description

Parish – Murrabrine; County – Dampier; Land District – Moruya; Local Government Area – Bega Valley

Road Closed: Lot 1, DP 1142385 at Yowrie.

File No.: NA06 H 37.

Schedule

On closing, the lands within Lot 1, DP 1142385 remain vested in State of New South Wales as Crown Land.

#### Description

Parish – Wyndham; County – Auckland; Land District – Bega; Local Government Area – Bega Valley

Road Closed: Lot 1, DP 1143426 at Wyndham.

File No.: 08/6064.

Schedule

On closing, the lands within Lot 1, DP 1143426 remain vested in State of New South Wales as Crown Land.

# ORANGE OFFICE 92 Kite Street (PO Box 2146), Orange NSW 2800

Phone: (02) 6391 4300 Fax: (02) 6362 3896

#### NOTIFICATION OF CLOSING OF ROAD

IN pursuance of the provisions of the Roads Act 1993, the road hereunder described is closed and the land comprised therein ceases to be a public road and the rights of passage and access that previously existed in relation to the road are extinguished. On road closing, title to the land comprising the former public road vests in the body specified in the Schedule hereunder.

TONY KELLY, M.L.C., Minister for Lands

# Description

Land District - Rylstone; L.G.A. - Lithgow

Road Closed: Lots 1, 2 and 3, DP 1141879 at Capertee, Parish Bandamora, County Roxburgh.

File No.: OE05 H 118.

Schedule

On closing, the land within Lots 1, 2 and 3, DP 1141879 remains vested in the State of New South Wales as Crown Land.

#### **ERRATUM**

IN the notice appearing in *New South Wales Government Gazette* No. 122, dated 26 July 2002, Folio 5590 and 5591, under the heading "Establishment of Reserve Trusts and Appointment of a Corporation to Manage a Reserve Trust", the whole of Schedule 2, concerning the "Baldrudgery Creek (R90687) Reserve Trust", is withdrawn.

# SYDNEY METROPOLITAN OFFICE

# Level 12, Macquarie Tower, 10 Valentine Avenue, Parramatta 2150 (PO Box 3935, Parramatta NSW 2124)

Phone: (02) 8836 5300 Fax: (02) 8836 5365

#### **ERRATUM**

IN the notifications appearing in the *New South Wales Government Gazette* of the 8 September 1900, Folio 2515 and detailing "the appointment of the Borough of Willoughby as Trustees of reserve 30309" delete the word "30309" and insert the word "31309" in lieu thereof.

File No.: MN94 H 123.

TONY KELLY, M.L.C., Minister for Lands

#### NOTIFICATION OF CLOSING OF ROAD

IN pursuance of the provisions of the Roads Act 1993, the roads hereunder specified are closed and the roads cease to be public roads and the rights of passage and access that previously existed in relation to the roads are extinguished.

TONY KELLY, M.L.C., Minister for Lands

#### Description

Land District - Penrith; L.G.A. - Blacktown

Lot 1, DP 114339 at Glendenning, Parish Rooty Hill, County Cumberland.

File No.: 09/00424.

Note: On closing, title for the land in Lot 1 remains vested in Blacktown City Council as operational land.

# APPOINTMENT OF TRUST BOARD MEMBERS

PURSUANT to section 93 of the Crown Lands Act 1989, the persons whose names are specified in Column 1 of the Schedules hereunder, are appointed for the terms of office specified, as members of the trust boards for the reserve trusts specified opposite thereto in Column 2, which have been established and appointed as trustee of the reserves referred to opposite thereto in Column 3 of the Schedules.

TONY KELLY, M.L.C., Minister for Lands

# SCHEDULE 1

Column 1 Column 2 Column 3 Gordon John Frenchs Forest Dedication No.: 500580. **McKENZIE** Bushland Trust. Public Purpose: General cemetery and crematorium. (re-appointment), Patrick James Notified: 8 October 1937. **BROWN** File No.: MN84 R 131/2. (re-appointment), Bruce Lawrence WALSH (re-appointment), Jennifer Beth MAHY (re-appointment), Thomas Kevin COLMAN (re-appointment), Pauline Margaret VAN DEN BERG

Term of Office

(new member),

(new member).

Margaret (Lyn) MOREHEN

For a term commencing 19 October 2009 and expiring 18 October 2014.

#### SCHEDULE 2

Column 3 Column 1 Column 2 Peter Colin Dedication No.: 500321. Rose Bay WESTWOOD (D500321) Public Purpose: War (re-appointment), Reserve Trust. Memorial. Notified: 18 October 1946. Joseph George **GIBÎAN** File No.: 09/09841/1. (re-appointment), Mellisa GILLIES (re-appointment), Lee STOCKLEY (new member), Rosemary STOCKLEY (new member), Darvill Alexander MALCOLM (new member), Sam BURSHTEIN

Term of Office

For a term commencing 16 October 2009 and expiring 15 October 2014.

#### **ERRATUM**

IN the notification appearing in the *New South Wales Government Gazette* of 28 August 2009, Folio 4890, under the heading "APPOINTMENT OF TRUST BOARD MEMBERS" Column 1 of the Schedule the name "Gary ROBERT" should read "Gary Robert POLLARD" in lieu thereof.

File No.: 07/4599.

(new member).

TONY KELLY, M.L.C., Minister for Lands

#### RESERVATION OF CROWN LAND

PURSUANT to section 87 of the Crown Lands Act 1989, the Crown Land specified in Column 1 of the Schedule hereunder, is reserved as specified opposite thereto in Column 2 of the Schedule.

TONY KELLY, M.L.C., Minister for Lands

#### **SCHEDULE**

Column 2

Column 1
Land District: Metropolitan.
Local Government Area:
Warringah Council.
Locality: North Narrabeen.
Lot 7301, DP No. 1140671#,
Parish Manly Cove,
County Cumberland.
Area: About 50 hectares.

File No.: 09/07384.

North Narrabeen National Surfing Reserve. Reserve No.: 1022908.

Public Purpose: Surfing recreation.

Note: No other reservations are revoked by notification of this reserve.

Disclaimer: Please note that the above Lot numbers marked # are for Departmental use only.

#### **TAMWORTH OFFICE**

# 25-27 Fitzroy Street (PO Box 535), Tamworth NSW 2340 Phone: (02) 6764 5100 Fax: (02) 6766 3805

#### NOTIFICATION OF CLOSING OF A ROAD

IN pursuance to the provisions of the Roads Act 1993, the road hereunder specified is closed and the land comprised therein ceases to be a public road and the rights of passage and access that previously existed in relation to the road are extinguished.

TONY KELLY, M.L.C., Minister for Lands

#### Description

Locality – Barraba; Land District – Tamworth; L.G.A. – Tamworth Regional

Road Closed: Lot 1 in Deposited Plan 1140527, Parishes North Barraba and Tiabundie, County Darling.

File No.: 06/8227.

Note: On closing, title to the land comprised in Lot 1 will remain vested in the State of New South Wales as Crown Land.

# Description

Locality – Gunnedah; Land District – Gunnedah; L.G.A. – Gunnedah Shire

Road Closed: Lots 1-2 in Deposited Plan 1135280, Parish Gunnedah, County Pottinger. File No.: TH05 H 328.

Note: On closing, title to the land comprised in Lots 1 and 2 will remain vested in the State of New South Wales as Crown Land.

#### Description

Locality – Barraba; Land District – Tamworth; L.G.A. – Tamworth Regional

Road Closed: Lot 1 in Deposited Plan 1140879, Parish North Barraba, County Darling. File No.: TH05 H 192.

Note: On closing, title to the land comprised in Lot 1 will remain vested in the State of New South Wales as Crown Land.

# REVOCATION OF RESERVATION OF CROWN LAND

PURSUANT to section 90 of the Crown Lands Act 1989, the reservation of Crown Land specified in Column 1 of the Schedule hereunder, is revoked to the extent specified opposite thereto in Column 2 of the Schedule.

TONY KELLY, M.L.C., Minister for Lands

# **SCHEDULE**

Column 1 Column 2

Land District: Warialda. Local Government Area: Gwydir Shire Council.

Locality: Warialda. Reserve No.: 751137. Public Purpose: Future public requirements. Notified: 29 June 2007. File No.: ME07 H 34. The whole being Lot 1, DP 1135782, Parish Warialda, County Burnett, of an area of 5068 square metres. Note: Sale of Land as Surplus Government Property.

#### DISSOLUTION OF RESERVE TRUST

PURSUANT to section 92(3) of the Crown Lands Act 1989, the reserve trust specified in Column 1 of the Schedule hereunder, which was established in respect of the reserve specified opposite thereto in Column 2 of the Schedule, is dissolved.

TONY KELLY, M.L.C., Minister for Lands

# **SCHEDULE**

Column 1 Column 2

Manilla Boy Scouts
(R90675) Reserve Trust.

Reserve No.: 90675.

Public Purpose: Boy Scouts.

Notified: 31 December 1976.

File No.: 08/426.

# REVOCATION OF RESERVATION OF CROWN LAND

PURSUANT to section 90 of the Crown Lands Act 1989, the reservation of Crown Land specified in Column 1 of the Schedule hereunder, is revoked to the extent specified opposite thereto in Column 2 of the Schedule.

TONY KELLY, M.L.C., Minister for Lands

# **SCHEDULE**

Column 1 Column 2

Land District: Tamworth.
Local Government Area:
Tamworth Regional
Council.
Locality: Manilla.
Reserve No.: 90675.
Public Purpose: Boy Scouts.

Notified: 31 December 1976. File No.: 08/0426.

The whole being Lot 18, section 26, DP No. 758644, Parish Manilla, County Darling and Lot 19, section 26, DP No. 758644, Parish Manilla, County Darling, of an area of 1220 square metres.

#### **ERRATUM**

IN the notice which appeared in the *New South Wales Government Gazette* No. 143 of 9 October 2009, Folio 5348, under the heading of "Transfer of Crown Road to Council" the notice is corrected by inserting "Deposited Plan 755492".

TONY KELLY, M.L.C., Minister for Lands

# TAREE OFFICE

# 98 Victoria Street (PO Box 440), Taree NSW 2430

Phone: (02) 6591 3500 Fax: (02) 6552 2816

#### NOTIFICATION OF CLOSING OF ROAD

IN pursuance of the provisions of the Roads Act 1993, the road hereunder described is closed and the land comprised therein ceases to be a public road and the rights of passage and access that previously existed in relation to the road are extinguished. On road closing, title to the land comprising the former public road vests in the body specified in the Schedule hereunder.

TONY KELLY, M.L.C., Minister for Lands

#### Description

Land District - Gloucester; L.G.A. - Great Lakes

Road Closed: Lots 1 and 2, DP 1141095 at Upper Karuah River, Parish Alfred, County Gloucester.

File No.: TE05 H 68.

#### Schedule

On closing, the land within Lots 1 and 2, DP 1141095 remains vested in the State of New South Wales as Crown Land.

# WAGGA WAGGA OFFICE

Corner Johnston and Tarcutta Streets (PO Box 60), Wagga Wagga NSW 2650 Phone: (02) 6937 2700 Fax: (02) 6921 1851

#### APPOINTMENT OF TRUST BOARD MEMBERS

PURSUANT to section 93 of the Crown Lands Act 1989, the persons whose names are specified in Column 1 of the Schedule hereunder, are appointed for the terms of office specified, as members of the trust board for the reserve trust specified opposite thereto in Column 2, which has been established and appointed as trustee of the reserve referred to opposite thereto in Column 3 of the Schedule.

TONY KELLY, M.L.C., Minister for Lands

#### **SCHEDULE**

Column 3 Column 1 Column 2 Ian BILNEY Corowa Reserve No.: 45694. (new member), Racecourse and Public Purpose: Public Sharon Anne Showground Recreation and MARDLING Trust. Racecourse. (new member), Notified: 31 August 1910. Janne McKECHNIE File No.: WA80 R 211/2. (re-appointment), Jack Lindsay FRENCH (re-appointment), Graham Robert HALL (re-appointment),

Geoffrey William SWASBRICK

(re-appointment), Patricia CULHANE (re-appointment).

Term of Office

For a term commencing the date of this notice and expiring 15 October 2014.

NEW SOUTH WALES GOVERNMENT GAZETTE No. 146

# WESTERN REGION OFFICE

# 45 Wingewarra Street (PO Box 1840), Dubbo NSW 2830

Phone: (02) 6883 3000 Fax: (02) 6883 3099

Column 1

# APPOINTMENT OF ADMINISTRATOR TO MANAGE A COMMON TRUST

PURSUANT to section 48, Commons Management Act 1989, the person specified in Column 1 of the schedule hereunder, is appointed as administrator for the term also specified in Column 1, of the trust specified opposite hereto in Column 2, which is trustee of the common referred to in Column 3 of the Schedule

#### TONY KELLY M.L.C., Minister for Lands

Column 1 Column 2 Sharon HAWKE Hillston Common Reserve No 4 For a six month Trust period commencing 17 October 2009

Column 3 Public Purpose: Temporary Common Notified: 16 January 1886 File Ref: WL87R10/2

# NOTICE OF INTENTION TO GRANT A LICENCE OVER A CROWN RESERVE

PURSUANT to section 34A(2)(b) of the Crown Lands Act 1989, it is notified that the Minister for Lands intends to grant a licence for the purpose specified in Column 1 of the Schedule to the party specified in Column 2 of the Schedule in respect of the Reserves specified in Column 3 of the Schedule.

#### TONY KELLY, M.L.C., Minister for Lands

# **SCHEDULE**

Column 1 Conservation Regeneration Column 2 Brewarrina Business Cooperative Ltd Column 3 Land District: Brewarrina Local Government Area: Brewarrina

Parish: Brewarrina County: Clyde Locality: Brewarrina Part Reserve No. 55713 Public Purpose: Temporary Common Notified: 13 October 1922

Land District: Brewarrina Local Government Area: Brewarrina

Parish: Brewarrina County: Clyde Locality: Brewarrina Part Reserve No. 68004 Public Purpose: Travelling Stock

Notified: 11 November 1938

Land District: Brewarrina Local Government Area: Brewarrina Parish: Brewarrina

County: Clyde Locality: Brewarrina Reserve No. 230001 Public Purpose: Museum Notified: 8 May 1987

Column 2

Column 3

Land District: Brewarrina Local Government Area:

Brewarrina Parish: Brewarrina County: Clyde Locality: Brewarrina Reserve No. 230074 Public Purpose: **Public Recreation** Notified: 26 July 1991

Land District: Brewarrina Local Government Area:

Brewarrina Parish: Brewarrina County: Clyde Locality: Brewarrina Reserve No. 35936 Public Purpose: **Public Recreation** Notified: 13 June 1903

Land District: Brewarrina Local Government Area:

Brewarrina Parish: Brewarrina County: Clyde Locality: Brewarrina Reserve No. 8503 Public Purpose: Access to Water Notified: 9 February 1889

Land District: Brewarrina Local Government Area:

Brewarrina Parish: Brewarrina County: Clyde Locality: Brewarrina Part Reserve No 1190 Public Purpose:

Special Purpose Lease Notified: 26 May 1884

Land District: Brewarrina Local Government Area: Brewarrina Parish: Brewarrina County: Clyde Locality: Brewarrina Part Reserve No 8502 Public Purpose:

Notified: 9 February 1889

Access to Water

# **Department of Planning**

# ORDER DECLARING DEVELOPMENT TO BE A PROJECT UNDER PART 3A OF THE ENVIRONMENTAL PLANNING AND ASSESSMENT ACT 1979

I, the Minister for Planning, having formed the opinion that the development described in Schedule 1 is of State and regional environmental planning significance, declare that development, pursuant to section 75B of the Environmental Planning and Assessment Act 1979, to be a project to which Part 3A of the Environmental Planning and Assessment Act 1979 applies.

The Hon. KRISTINA KENEALLY, M.P., Minister for Planning

Sydney, 7 September 2009.

#### SCHEDULE 1

The water and wastewater servicing of the West Dapto Urban Release Area and Adjacent Growth Areas comprising:

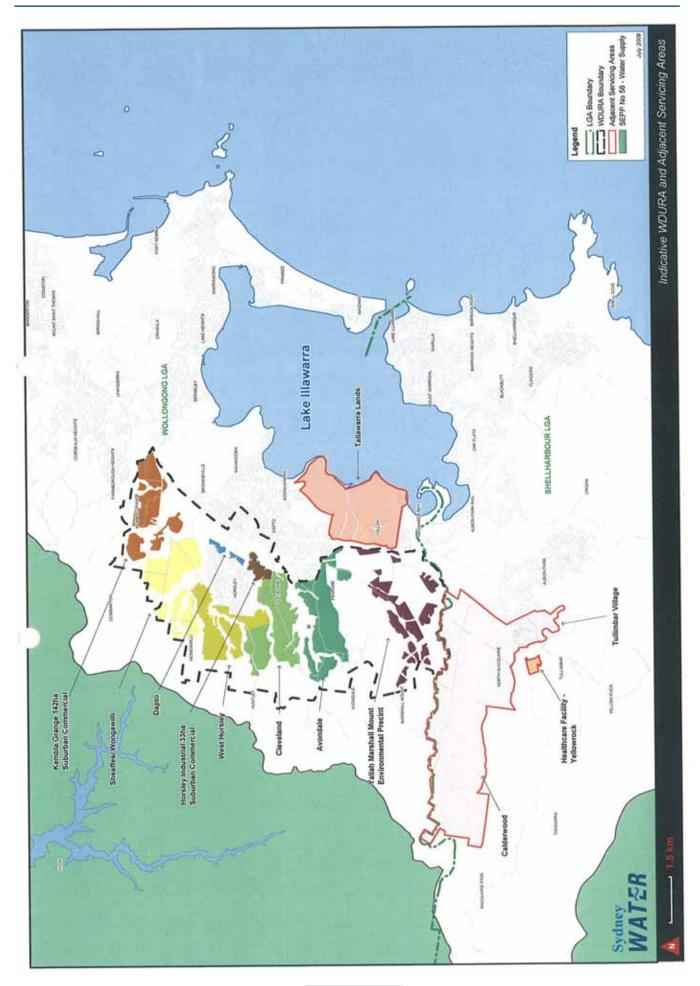
- the construction and operation of drinking water and wastewater pipelines, pumping stations, drinking water reservoirs and associated infrastructure; and
- upgrades to the Wollongong and Shellharbour sewage treatment plants.

The West Dapto Urban Release Area is defined as the suburbs of Kembla Grange, Sheaffes/Wongawilli, West Horsley, East Horsley, Cleveland, Avondale, Yallah/Marshall Mount and the Dapto Sub Regional Centre.

The Adjacent Growth Areas are defined as Tallawarra lands, Calderwood, Tullimbar Village and the Yellow Rock health care facility.

As generally shown on the indicative map prepared by Sydney Water dated July 2009 and titled Indicative WDURA and Adjacent Servicing Areas.

Note: The assessment of the project under Part 3A will include the consideration of one or more options for the alignment of the drinking water and wastewater pipelines and location of drinking water reservoirs.



# **Department of Primary Industries**

#### MINERAL RESOURCES

NOTICE is given that the following applications have been received:

#### EXPLORATION LICENCE APPLICATIONS

(T09-0182)

No. 3797, ILUKA RESOURCES LIMITED (ACN 008 675 018), area of 752 units, for Group 10, dated 9 October, 2009. (Broken Hill Mining Division).

(T09-0183)

No. 3798, GOLDEN CROSS OPERATIONS PTY. LTD. (ACN 050 212 827), area of 4 units, for Group 1, dated 12 October, 2009. (Cobar Mining Division).

IAN MACDONALD, M.L.C., Minister for Mineral Resources

NOTICE is given that the following applications have been granted:

#### EXPLORATION LICENCE APPLICATIONS

(T09-0087)

No. 3696, now Exploration Licence No. 7401, PLATSEARCH NL (ACN 003 254 395), County of Bland, Map Sheet (8429), area of 100 units, for Group 1, dated 6 October, 2009, for a term until 6 October, 2011.

(T09-0091)

No. 3700, now Exploration Licence No. 7399, CLANCY EXPLORATION LIMITED (ACN 105 578 756), Counties of Gordon and Wellington, Map Sheet (8632), area of 22 units, for Group 1, dated 28 September, 2009, for a term until 28 September, 2011. As a result of the grant of this title, Exploration Licence No. 6912 has ceased to have effect.

(T09-0103)

No. 3712, now Exploration Licence No. 7400, COOLAN YARD PTY LIMITED, Counties of Bland and Gipps, Map Sheet (8330), area of 74 units, for Group 1, dated 28 September, 2009, for a term until 28 September, 2011.

(T09-0104)

No. 3713, now Exploration Licence No. 7402, NEWMONT EXPLORATION PTY LTD (ACN 006 306 690), County of Narromine, Map Sheets (8433, 8533), area of 18 units, for Group 1, dated 6 October, 2009, for a term until 6 October, 2011.

#### MINING LEASE APPLICATION

(T00-0175)

Sydney No. 165, now Mining Lease No. 1636 (Act 1992), CSR BUILDING PRODUCTS LIMITED (ACN 008 631 356), Parish of Melville, County of Cumberland, Map Sheet (9030-2-N), area of 72 hectares, to mine for brick clay and clay shale, dated 21 September, 2009, for a term until 21 September, 2030.

IAN MACDONALD, M.L.C., Minister for Mineral Resources NOTICE is given that the following applications for renewal have been received:

(09-7083)

Assessment Lease No. 9 (Act 1992), XSTRATA MANGOOLA PTY LIMITED (ACN 127 535 755), area of 4139 hectares. Application for renewal received 6 October, 2009.

(09-7082)

Exploration Licence No. 5552, XSTRATA MANGOOLA PTY LIMITED (ACN 127 535 755), area of 229.3 hectares. Application for renewal received 6 October, 2009.

(T03-0099)

Exploration Licence No. 6147, BROKEN HILL OPERATIONS PTY LTD (ACN 054 920 893), area of 2 units. Application for renewal received 7 October, 2009.

(T03-0087)

Exploration Licence No. 6155, TRIAKO RESOURCES LIMITED (ACN 008 498 119), area of 6 units. Application for renewal received 12 October, 2009.

(05-225)

Exploration Licence No. 6475, PLATSEARCH NL (ACN 003 254 395), area of 9 units. Application for renewal received 9 October, 2009.

(05-247)

Exploration Licence No. 6478, ILUKA RESOURCES LIMITED (ACN 008 675 018), area of 631 units. Application for renewal received 9 October, 2009.

(05-243)

Exploration Licence No. 6482, COBAR CONSOLIDATED RESOURCES LIMITED (ACN 118 684 576), area of 146 units. Application for renewal received 13 October, 2009.

(07-310)

Exploration Licence No. 6919, COMMISSIONERS GOLD LIMITED (ACN 115 845 942), area of 36 units. Application for renewal received 13 October, 2009.

(07-307)

Exploration Licence No. 6920, COMMISSIONERS GOLD LIMITED (ACN 115 845 942), area of 33 units. Application for renewal received 13 October, 2009.

(07-313)

Exploration Licence No. 6921, COMMISSIONERS GOLD LIMITED (ACN 115 845 942), area of 48 units. Application for renewal received 13 October, 2009.

(07-308)

Exploration Licence No. 6922, COMMISSIONERS GOLD LIMITED (ACN 115 845 942), area of 43 units. Application for renewal received 13 October, 2009.

(07-193)

Exploration Licence No. 6936, SUNRISE MINERALS PTY LTD (ACN 122 063 129), area of 31 units. Application for renewal received 14 October, 2009.

(07-319)

Exploration Licence No. 6968, COMMISSIONERS GOLD LIMITED (ACN 115 845 942), area of 50 units. Application for renewal received 13 October, 2009.

#### (07-375)

Exploration Licence No. 6970, ILUKA RESOURCES LIMITED (ACN 008 675 018), area of 44 units. Application for renewal received 9 October, 2009.

#### (09-7090)

Coal Lease No. 352 (Act 1973), BLOOMFIELD COLLIERIES PTY LTD (ACN 000 106 972), area of 1814.7 hectares. Application for renewal received 7 October, 2009.

IAN MACDONALD, M.L.C., Minister for Mineral Resources

#### RENEWAL OF CERTAIN AUTHORITIES

NOTICE is given that the following authorities have been renewed:

#### (08-4430)

Exploration Licence No. 5497, DONALDSON COAL PTY LTD (ACN 073 088 945), County of Northumberland, Map Sheet (9232), area of 4690 hectares, for a further term until 21 July, 2012. Renewal effective on and from 7 October, 2009.

#### (05-682)

Exploration Licence No. 5939, CAPITAL MINING LIMITED (ACN 104 551 171), County of Beresford, Map Sheets (8725, 8726), area of 12 units, for a further term until 29 April, 2011. Renewal effective on and from 29 September, 2009.

#### (C04-0075)

Exploration Licence No. 6243, NARRABRI COAL PTY LTD (ACN 107 813 963), EDF TRADING AUSTRALIA PTY LIMITED (ACN 110 262 925), J-POWER AUSTRALIA PTY LTD (ACN 002 307 682) AND UPPER HORN INVESTMENTS (AUSTRALIA) PTY LTD (ACN 129190281), Counties of Pottinger and White, Map Sheets (8836, 8837), area of 8250 hectares, for a further term until 20 May, 2014. Renewal effective on and from 9 October, 2009.

# (05-212)

Exploration Licence No. 6456, TOM'S WATERHOLE PTY LIMITED (ACN 111 557 807), County of Ashburnham, Map Sheet (8631), area of 9 units, for a further term until 31 January, 2010. Renewal effective on and from 28 September, 2009.

IAN MACDONALD, M.L.C., Minister for Mineral Resources

# CANCELLATION OF AUTHORITIES AT REQUEST OF HOLDERS

NOTICE is given that the following authorities have been cancelled:

#### (T93-3003)

Mineral Claim No. 74 (Act 1992), WALTER RALPH JORDAN, Parish of Devon, County of Sandon; and Parish of Uralla, County of Sandon, Map Sheet (9136-1-S), area of 2325 square metres. Cancellation took effect on 6 October, 2009.

#### (T96-0086)

Mining Lease No. 421 (Act 1973), UNIMIN AUSTRALIA LIMITED (ACN 000 971 844), Parish of Yowaka, County of Auckland; and Parish of Yowaka, County of Auckland, Map Sheet (8824-2-S, 8824-2-S), area of 9.1 hectares. Cancellation took effect on 1 October, 2009.

IAN MACDONALD, M.L.C., Minister for Mineral Resources

#### PART CANCELLATION

NOTICE is given that the following authority has been cancelled in part:

(08-7826)

Petroleum Exploration Licence No. 238, EASTERN STAR GAS LIMITED (ACN 094 269 780).

#### Description of area cancelled:

An area of 12 blocks. For further information contact Titles Branch.

Part cancellation took effect on 7 October, 2009.

The authority now embraces an area of 109 blocks.

IAN MACDONALD, M.L.C., Minister for Mineral Resources

#### WITHDRAWAL OF TRANSFER APPLICATION

NOTICE is given that the following transfer has been withdrawn:

Mining Purpose Lease No. 274 (Act 1973), Gordon James Keppie and Sandra Lee Keppie, to Steve Combe and Jeff Smith, County Finch, Map Sheet (8439), area of 4.316 hectares. Withdrawal application received on 8 October 2009.

### **MINING REGULATION 2003**

Instrument of appointment of member of the Mine Safety
Advisory Council

I, IAN MACDONALD MLC, Minister for Mineral Resources, pursuant to clause 47(1)(b) of the Mining Regulation 2003, appoint Alan Coutts, a representative of Industry & Investment NSW nominated by the Director-General of the Department, as a member of the Mine Safety Advisory Council for the period of 3 years from the date of this instrument.

Dated this 30th day of September 2009.

IAN MACDONALD, M.L.C., Minister for Mineral Resources

#### MINISTER FOR ENERGY

Instrument of Delegation

I, JOHN ROBERTSON MLC, Minister for Energy, pursuant to the section specified in Column 1 of the Schedule, of the Act specified opposite in Column 2 of the Schedule, do by this instrument amend each instrument of delegation previously made by the Minister (if any) under each Act specified in Column 2 of the Schedule by inserting "Deputy Director-General, Minerals & Energy" after "Director-General" wherever it appears.

#### **SCHEDULE**

Column 1 -

Section number Column 2 – Name of Relevant Act
183 Electricity Supply Act 1995

45 Energy and Utilities Administration Act 1987

Dated this 3rd day of October 2009.

JOHN ROBERTSON, M.L.C., Minister for Energy

# PLANT DISEASES ACT 1924

#### Appointment of Inspectors

I, ANDREW SANGER, Manager, Agricultural Compliance, Department of Industry & Investment, pursuant to section 11(1) of the Plant Diseases Act 1924 ("the Act") with powers delegated under section 28C by the Acting Director—General as published in the NSW Government Gazette No.134 dated 24 October 2008, hereby appoint the persons named in Schedule 1 below to perform the functions of an inspector specified in Column 1 of Schedule 2 below subject to the limitations described opposite in Column 2 of Schedule.

#### SCHEDULE 1

Chris Adriaansen
Haikou Wang
James Daniel Woodman
Walter Spratt
Edward David Deveson
Heath David McRae
Peter Alfred Spurgin
Paul Geoffery Story
Ian David Wright
John Patrick Nolan
Scott Colin Mander
Clare Mulcahy
Andrew Keith Coleman
Laurie Tomas Sanchez
Robin Denis Graham

#### SCHEDULE 2

Column 1 -

Section of the Act

Column 2 – Limitations

13A

For the purposes of entering land and conducting survey work as authorised by Control Order OR105 published in the NSW Government Gazette of 4 September 2009

Dated this 17th day of September 2009.

ANDREW SANGER, Manager, Compliance Operations Department of Industry & Investment

# STOCK DISEASES ACT 1923

Appointment of Inspector

Notification No: 510

I, GEORGE DAVEY, Deputy Director-General, Primary Industries, with the delegated authority of the Director-General of the Department of Industry and Investment pursuant to section 22C of the Stock Diseases Act 1923 ("the Act"), and pursuant to section 6(1) of the Act, hereby appoint Matthew TAYLOR as an inspector for the purposes of the Act.

Dated this 9th day of October 2009.

GEORGE DAVEY,

Deputy Director-General, Primary Industries Department of Industry and Investment

# **Roads and Traffic Authority**

# **ROAD TRANSPORT (GENERAL) ACT 2005**

Notice under Clause 20 of the Road Transport (Mass, Loading and Access) Regulation 2005

BEGA VALLEY SHIRE COUNCIL, in pursuance of Division 4 of Part 2 of the Road Transport (Mass, Loading, Access) Regulation 2005, by this Notice, specify the routes and areas on or in which 4.6 metre High Vehicles may be used subject to any requirements or conditions set out in the Schedule.

Dated: 6 October 2009.

PETER TEGART, General Manager, Bega Valley Shire Council (by delegation from the Minister for Roads)

# **SCHEDULE**

#### 1. Citation

This Notice may be cited as Bega Valley Shire Council 4.6 Metre High Vehicle Route Notice No. 1/2009.

#### 2. Commencement

This Notice takes effect on the date of gazettal.

#### 3. Effect

This Notice remains in force until 31st December 2012 unless it is amended or repealed earlier.

# 4. Application

This Notice applies to those 4.6 metre high vehicles which comply with Schedule 1 of the Road Transport (Mass, Loading and Access) Regulation 2005 and Schedule 2 of the Road Transport (Vehicle Registration) Regulation 2007.

#### 5. Routes

Туре	Road No.	Road Name	Starting Point	Finishing Point
4.6m.		Wandella Road, Cobargo.	HW1 Princes Highway.	"Glenlivet" farm.
4.6m.		Yowrie Road, Cobargo.	Wandella Road.	Motbey Ferguson Road.
4.6m.	320.	Cobargo – Bermagui Road.	HW1 Princes Highway.	MR272 Bermagui to Tilba Road.
4.6m.		Verona Road, Quaama.	HW1 Princes Highway.	Upper Brogo Road.
4.6m.		Upper Brogo Road, Quaama.	Verona Road.	"Shipton's Dairy".
4.6m.		Stephensons Lane.	HW1 Princes Highway.	"Platt's Dairy".
4.6m.		Greendale Road, North Bega.	HW1 Princes Highway.	Pearces Road.
4.6m.		Jews Creek Road, North Bega.	Greendale Road.	Glen Oaks Road.
4.6m.		Glen Oaks Road, North Bega.	Jews Creek Road.	"Pearce's Dairy".
4.6m.		Upper Cobargo Road, North Bega.	HW1 Princes Highway.	HW4 Snowy Mountains Highway.
4.6m.		Hergenhans Lane, North Bega.	HW1 Princes Highway.	Angledale Road.
4.6m.		Angledale Road, North Bega.	Hergenghans Lane.	Ottonville Road.
4.6m.	272.	Carp Street, Bega.	HW1 Princes Highway.	East Street.
4.6m.	272.	East Street, Bega.	Carp Street.	Tathra Road.
4.6m.	272.	Tathra Road, Bega.	East Street.	Howard Avenue.
4.6m.	272.	Bega – Tathra Road, Bega.	Howard Avenue.	MR7621 Sapphire Coast Drive.
4.6m.		Tarraganda Lane, Bega.	MR272 East Street.	"Rosslynne Orchards Dairy".
4.6m.		Reedy Swamp Road, Bega.	Tarraganda Lane.	"Daisybank Dairy".

4.6m.		Boundary Road, Bega.	HW1 Princes Highway.	GH & SE Scarlett Mechanical Repairs.
4.6m.		Adams Street, Bemboka.	HW4 Snowy Mountains Highway.	Yankees Gap Road.
4.6m.		Yankees Gap Road, Bemboka.	Adams Street.	Pollacks Flat Road.
4.6m.		West Kameruka Road, Candelo.	MR275 Bega – Candelo Road.	HW4 Snowy Mountains Highway.
4.6m.	275	Bega – Candelo Road, Bega.	HW1 Princes Highway.	William Street.
4.6m.	275	William Street, Candelo.	Bega – Candelo Road.	Eden Street.
4.6m.	275	Eden Street, Candelo.	William Street.	Sharpe Street.
4.6m.	275	Sharpe Street, Candelo.	Eden Street.	Tantawangelo Mountain Road.
4.6m.	275	Tantawangelo Mountain Road, Candelo.	Sharpe Street, Myrtle Mountain Road.	"Willowdene" Farm.
4.6m.	7623	Candelo – Wolumla Road, Wolumla.	HW1 Princes Highway.	William Street.
4.6m.	7623	William Street, Candelo.	Candelo – Wolumla Road.	Eden Street.
4.6m.	7623	Sharpe Street, Candelo.	Eden Street.	Mogilla Road.
4.6m.	7623	Mogilla Road, Candelo.	Sharpe Street.	HW4 Snowy Mountains Highway.
4.6m.		Wyndham Lane, Wolumla.	MR275 Bega – Candelo Road.	MR7623 Candelo – Wolumla Road.
4.6m.		Myrtle Mountain Road, Wyndham.	MR91 Mount Darragh Road.	MR275 Tantawangelo Road.
4.6m.		Towridgee Lane, Candelo.	MR7623 Candelo – Wolumla Road.	Myrtle Mountain Road.
4.6m.		MR91 Mount Darragh Road, Pambula.	HW1 Princes Highway.	Bombala Council Shire Boundary.
4.6m.		West Street, Bega.	HW1 Princes Highway.	Buckajo Road.
4.6m.		Buckajo Road, Bega.	West Street.	"Roberts Dairy".

#### **ROADS ACT 1993**

Notice of Dedication of Land as Public Road at Blair Athol in the Campbelltown City Council area

THE Roads and Traffic Authority of New South Wales, by its delegate, dedicates the land described in the schedule below as public road under section 10 of the Roads Act 1993.

T D Craig

Manager, Compulsory Acquisition & Road Dedication Roads and Traffic Authority of New South Wales

#### **SCHEDULE**

ALL those pieces or parcels of land situated in the Campbelltown City Council area, Parish of St Peter and County of Cumberland, shown as:

Lot 1 Deposited Plan 234390;

Lot 8 Deposited Plan 234389; and

Lot 10 Deposited Plan 247902.

(RTA Papers: FPP 9M4051; RO 76.12068)

#### ROADS ACT 1993

Notice of Dedication of Land as Public Road at Mt Druitt in the Blacktown City Council area

THE Roads and Traffic Authority of New South Wales, by its delegate, dedicates the land described in the schedule below as public road under section 10 of the Roads Act 1993.

T D Craig

Manager, Compulsory Acquisition & Road Dedication Roads and Traffic Authority of New South Wales

#### **SCHEDULE**

ALL that piece or parcel of land situated in the Blacktown City Council area, Parish of Rooty Hill and County of Cumberland, shown as Lot 8 Deposited Plan 218374.

(RTA Papers: FPP 9M4049; RO 40.12636)

#### **ROADS ACT 1993**

Notice of Dedication of Land as Public Road at Shellharbour in the Shellharbour City Council area

THE Roads and Traffic Authority of New South Wales, by its delegate, dedicates the land described in the schedule below as public road under section 10 of the Roads Act 1993.

T D Craig

Manager, Compulsory Acquisition & Road Dedication Roads and Traffic Authority of New South Wales

#### **SCHEDULE**

ALL those pieces or parcels of land situated in the Shellharbour City Council area, Parish of Terragong and County of Camden, shown as:

Lot 54 Deposited Plan 1013688; and

Lot 16 Deposited Plan 867019.

(RTA Papers: FPP 1/401.1401)

#### **ROADS ACT 1993**

Notice of Dedication of Land as Public Road at Bow Bowing in the Campbelltown City Council area

THE Roads and Traffic Authority of New South Wales, by its delegate, dedicates the land described in the schedule below as public road under section 10 of the Roads Act 1993.

T D Craig

Manager, Compulsory Acquisition & Road Dedication Roads and Traffic Authority of New South Wales

#### **SCHEDULE**

ALL that piece or parcel of land situated in the Campbelltown City Council area, Parish of Minto and County of Cumberland, shown as Lot 54 Deposited Plan 706928.

(RTA Papers: FPP 9M4051; RO 76.12068)

# **ROADS ACT 1993**

Notice of Dedication of Land as Public Road at Riverstone and Rouse Hill in the Blacktown City Council area

THE Roads and Traffic Authority of New South Wales, by its delegate, dedicates the land described in the schedule below as public road under section 10 of the Roads Act 1993.

T D Craig

Manager, Compulsory Acquisition & Road Dedication Roads and Traffic Authority of New South Wales

#### **SCHEDULE**

ALL those pieces or parcels of land situated in the Blacktown City Council area, Parish of Gidley and County of Cumberland, shown as:

Lot 23 Deposited Plan 1035498;

Lot 20 Deposited Plan 1076228;

Lots 3 and 4 Deposited Plan 1034516;

Lot 2 Deposited Plan 1034517;

Lots 3 and 4 Deposited Plan 1033564; and

Lots 102 and 103 Deposited Plan 1049793.

(RTA Papers: FPP 9M4049; RO 40.12636)

# **ROADS ACT 1993**

Notice of Dedication of Land as Public Road at Campbelltown in the Campbelltown City Council area

THE Roads and Traffic Authority of New South Wales, by its delegate, dedicates the land described in the schedule below as public road under section 10 of the Roads Act 1993.

T D Craig Manager, Compulsory Acquisition & Road Dedication Roads and Traffic Authority of New South Wales

#### **SCHEDULE**

ALL those pieces or parcels of land situated in the Campbelltown City Council area, Parish of St Peter and County of Cumberland, shown as:

<u>Description</u>	Title Particulars
The area of 1 perch shown on Deposited Plan 445090, being the land referred to in Transfer dealing H277403 registered at Land and Property Information, being also part of Lot 1 Deposited Plan 7496	Certificate of Title Volume 2577 Folio 100
The area of 6 ¼ perches or thereabouts being the whole of the land described in the schedule of land referred to in Deed of Conveyance No 696 Book 2541 registered at Land and Property Information	Deed of Conveyance No 696 Book 2541
The area of 1 ¾ perches shown on shown on Deposited Plan 408634, being the land referred to in Transfer dealing H000005 registered at Land and Property Information, being also part of Lot A in plan annexed to Transfer dealing D792977	Certificate of Title Volume 5938 Folio 185

(RTA Papers: FPP 9M4051; RO 76.12068)

# **Department of Water and Energy**

#### WATER ACT 1912

APPLICATIONS under Part 2 within a proclaimed (declared) local area under section 5(4) of the Water Act 1912.

Application for a licence under section 10 for works within a proclaimed (declared) local area as generally described hereunder have been received from:

#### Murrumbidgee Valley

DEPARTMENT OF ENVIRONMENT, CLIMATE CHANGE AND WATER for three regulators on unnamed watercourses, on Lots 22, 24 and 47, DP 751206, Parish Monkem and two regulators on unnamed watercources on Lots 16 and 75, DP 751209, Parish Nap Nap, all County Caira, for conservation of water and water supply for environmental rehabilitation. (Reference: 40SL71184).

Any enquiries regarding the above should be directed to the undersigned on (02) 6953 0700.

Written objections, from any local occupier or statutory authority, specifying grounds and how their interests are affected, must be lodged with the NSW Office of Water, PO Box 156, Leeton NSW 2705, within 28 days of the date of this publication.

S. F. WEBB, Licensing Manager

#### **WATER ACT 1912**

AN application under Section 10 of Part 2 of the Water Act 1912 has been received from:

Robert James Olley and Debra Ann Olley for a 50mm pump on Unnammed watercourse, easement within Lot 16 DP 746743, Parish Lismore County Rous for water supply for domestic purposes. New licence Ref:30SL067081

An application for an approval for a controlled work under Section 167(1)(a) of the Water Act, 1912, as amended, has been received from:

Port Macquarie Hastings Council for levee on Camden Haven River on Lot 7004 DP 1001332 & Lot 7007 DP1026384, Parish Queens Lake, County Macquarie, for prevention of inundation of land by floodwater. Ref: 30CW803602

Written objections to the applications specifying the grounds thereof must be lodged with the NSW Office of Water, P.O. Box 796, Murwillumbah NSW 2484 within 28 days of the date of publication.

D MILLING, Manager Licensing

# **Other Notices**

#### APRENTICESHIP AND TRAINEESHIP ACT 2001

NOTICE is given of establishing a new Vocational Training Order for the recognised traineeship vocation of Community Services - Alcohol and Other Drugs Work under Section 6 of the Apprenticeship and Traineeship Act 2001.

The Order specifies a number of matters relating to the required training for this vocation, including the term/s of training, probationary period/s, competency outcome/s and course/s of study to be undertaken.

The Order will take effect from the date of publication in the NSW Government Gazette.

A copy of the Order may be inspected at any State Training Services Regional Office of the Department of Education and Training or on the Internet at http://apprenticeship.det.nsw.edu.au/html/cibs/431.htm

#### **ASSOCIATIONS INCORPORATION ACT 1984**

Cancellation of incorporation pursuant to section 54

TAKE NOTICE that the incorporation of the following associations is cancelled by this notice pursuant to section 54 of the Associations Incorporation Act, 1984.

Cancellation is effective as at the date of gazettal.

Australian Latin Alliance Incorporated Y2977627 Australian Synchrotron Research Program Incorporated Y2544423

Association of Gargaliani and Districts "O Tellos Agras" Incorporated Y2679342

Australia-Romania Chamber of Commerce Incorporated Y1877001

Australian Serbian Chamber of Commerce Incorporated Y1801635

Albury Hotspurs Soccer Club Inc Y0550345

The Avalon Beach Village Chamber of Commerce Incorporated Y2119244

Assyrian TV Sydney Incorporated Y2103805

The Australian Barbarian Rugby Club Inc Y2247821

Australian Jilu Association Incorporated Y2160937

The Amateur Beekeepers Association of N.S.W Nepean Branch Inc Y0637817

Australian Hypnotherapists' Accreditation Board Incorporated Y2457807

Australian Institute of Local Government Rangers Incorporated Y0034415

Association of Overseas Taiwan Alumni in Australia Incorporated Y2852606

Australian Gridiron Coaches Association Incorporated Y1969239

Dangar Island Bowling Club Incorporated Y1717520 Friends of Schools Performing Ensembles (FOSPE) Incorporated Y2545518

East Coast Open Employment Incorporated Y2539608

E.C.K. Eastern Creek Kart Racing Club Incorporated Y2775643

Eurobodalla Show Jumping Association Inc Y1079917 East Goulburn Junior Rugby League Football Club Inc. Y2120708

Dhuubuu Koori's of Achievement Incorporated Y2518031

Comboyne Pony Club Incorporated Y1654224

Western Suburbs Newcastle Junior Rugby League Football Club Incorporated Y2579837

Wingham Basketball Association Incorporated Y2082634

Westside Junior Rugby League Football Club Inc Y1526921

Sydney Sporting Clays Incorporated Y2417137

Australian African Sudanese Association Incorporated Y2861507

Australian Fijian Sports Association Incorporated Y2476508

Central Coast Basketball Association Incorporated Y2702435

Child Abuse Prevention Service – Central West Incorporated Y2742027

Australian Samoan Pentecostal Christian Church Incorporated Y2653123

The Australian Society of Cosmetic Laser Surgeons Incorporated Y2123601

Annandale Waratahs J.R.L.F.C. Incorporated Y2430836

Australian Indoor Soccer Referees Association Incorporated Y2396946

Alstonville Family Needs Action Group Incorporated Y2133107

Work Training & Employment Services Australasia Incorporated Y2848543

Blaxland Village Action Group Incorporated Y2623429

Burren Junction Polocrosse Club Inc Y1494610 Bombala Rugby Club Incorporated Y2627417

Bowls Albury-Wodonga Incorporated Y2837648

Barham-Koondrook Meals on Wheels Incorporated Y1866302

Batemans Bay Pre-School Kindergarten Association Inc Y0575518

Blue Mountains Regional Tourism Organisation Incorporated Y2374421

Bourke Chamber of Commerce Incorporated Y2373914

Bourke Community Network Committee Incorporated Y2336725

Blacktown/Mt Druitt Tongan Association Incorporated Y2370923

Binalong Rugby League Club Incorporated Y2354135

Boorowa Wool Week Incorporated Y2203408

Baghchehban Persian Ethnic School Incorporated Y2492218

Bronte School & Community Hall Incorporated Y2250201

Bungendore Lions Club Incorporated Y2144002

The Binnaway Rugby League Football Club Incorporated Y2288312

- Bradfordville Community Centre Incorporated Y2131309
- North Coast Life Saving Association Incorporated Y2498641
- Bellinger Valley Athletics Club Incorporated Y1856110
- Bundeena and Maianbar Community Aid Incorporated Y2678639
- Bathurst Turf Club Inc Y0656322
- Aboriginal Initiatives Consortium Incorporated Y2532923
- Armidale Local Industry Education Network Incorporated Y2888821
- The Australian-Bulgarian Chamber of Commerce Incorporated Y3048136
- Binnaway Meals on Wheels Incorporated Y2809507
- Australian Livestock Identification Association Incorporated Y2921420
- Bankstown Aboriginal Resource Centre Incorporated Y2949633
- Bega Harness Racing Club Incorporated Y3036538
- Cassino Disability Services Incorporated Y2533234
- Cranebrook Tenant Information and Maintenance Service (TIMS) Incorporated Y2539314
- Crookwell Business Development Association Incorporated Y2624034
- Nimbin Youth Centre Incorporated Y2431637
- New South Wales Polo Club Incorporated Y2451727
- Nepean Turkish School Incorporated Y2490420
- Grafton Junior Boys Hockey Association Incorporated Y2720433
- Gabriela Mistral Spanish School Incorporated Y2517230
- Gunnedah Hockey Association Incorporated Y2165628
- Glossodia Softball Club Incorporated Y2012319
- Goulburn Combined Motor Sports Club Incorporated Y2329720
- Goolawah Dhungutti Elders Incorporated Y2344237
- Group 17 Rugby League Incorporated Y2289015
- Goulburn City Wanderers Soccer Club Incorporated Y2308045
- Gateshead Rugby League Football Club Incorporated Y2187320
- St Fiacre's Out of School Hours Centre Incorporated Y2486406
- Newcastle Montessori Association Inc Y0847803
- Burraga Aboriginal History and Writing Group Inc Y1087135
- Sydney Matraville Chinese & English School Incorporated Y2871111
- A Wheelchair for Everyone Association Incorporated Y2974538
- Friends of the Willoughby Symphony Orchestra & Choir Incorporated Y2940317
- Balgownie Cricket Club Incorporated Y2876929
- Fitzroy Disability Services Incorporated Y2782844
- Friends of St Johns Park Public School Incorporated Y2578840
- Northern Beaches Junior Rugby League Club Incorporated Y2832516
- N.S.W. Association of Chinese Medicine & Acupuncture Incorporated Y2571420

- National Country Music Association of Australia Incorporated Y2600838
- Lakeside Hawks Rugby League Football Club Incorporated Y2154831
- Lions Club of Dural Inc Y0791708
- Lower Clarence Youth and Community Orchestra Incorporated Y2646216
- Maclean Basketball Association Incorporated Y2209831
- Metropolitan Sydney Volleyball League Incorporated Y2305740
- Matraville Saturday Turkish Ethnic School Incorporated Y2398744
- The Multiple Sclerosis Treatment and Support Fund Incorporated Y2440930
- Murwillumbah Interagency Group Incorporated Y0581036
- Moss Vale and Southern Villages Youth and Recreational Facility Incorporated Y2555220
- Medowie Early Childhood Learning Centre Incorporated Y2616816
- Murray Darling Community Care Incorporated Y2721430
- Maori Womens Welfare League Tairoto Central Coast Incorporated Y2755700
- Australia Pakistan Chamber of Commerce Incorporated Y2755210
- Thamil Study Centre, Mt. Druitt Incorporated Y1903918
- Kensington after School Care Inc Y1172443
- Tilligerry Rsl Sports Cricket Club Incorporated Inc9882495
- Options Community Training Inc Y0241018
- Treasure Chest Toy Library Incorporated Y2348715
- Orangutan Fund Australia Incorporated Y1516827
- Revesby Volleyball Association Incorporated Y1460242
- The Rotary Club of Dulwich Hill Incorporated Y2512147
- The Sydney Warriors Junior Rugby League Football Club Incorporated Y2514239
- Statewide Group Employment Training Incorporated Y2529906
- Stockton Rugby Union Football Club Incorporated Y2567112
- Sydney City Touch Association Incorporated Y2559943
- Sunshine O.O.S.H Centre Incorporated Y2743514
- St James School after Care Association Inc Y1201322
- South Coast Community Care Incorporated Y0163303
- The Australasian Law Access and Crime Prevention Association (ALACPA) Incorporated Y2852508
- Wollongong Symphony Orchestra Incorporated Y2542037
- Wellington Hockey Association Incorporated Y2240744
- Tingha Family Centre Inc Y1695401
- Australian Sporting and Recreational Shooting Association Incorporated Y2632918
- Alfaisal College Incorporated Y2527226

- Australian Croatian Youth Association Incorporated Y2536323
- Australia China Science Technology and Economic Trading Association Incorporated Y2589000
- Australian International Chinese Medicine Technology Academy Incorporated Y2612044
- The Australian Palestinian Chamber of Commerce Incorporated Y2660520
- Australian Ahl-Al-Bait Islamic Centre (Aabic) Incorporated Y2727118
- Access Committee of Blue Mountains Incorporated Y2847007
- Trangie Rugby League Football Club Incorporated Y2265917
- Tenambit Metford Schoolboys Rugby League Football Club Incorporated Y1529716
- Tamworth Parry Lions Club Incorporated Y2467901
- Sydney West Vocational Training College Incorporated Y2220409
- St Marys Netball Club Rydalmere Incorporated Y2455421
- St. George Chinese Language & Cultural Association Incorporated Y2443333
- Sporting Shooters Association of Australia (New South Wales) Kariong Branch Incorporated Y2124941
- Gunning Golf Club Inc Y2752317
- International Design Education Association Inc Y1485611
- The Institution of Fire Engineers N.S.W. Branch Inc Y1240211
- Inland Skills Enhancement Network Incorporated Y2227633
- Junee Smallbore and Air Rifle Club Incorporated Y2422442
- Jude 20 Fellowship Incorporated Y2439221
- The Integral Resource Association Incorporated Y2442238
- Insane Motorsport Incorporated Y2463129
- Iranian Club Incorporated Y2444134
- Inner City Women's Baseball League Incorporated Y2362333
- Inverell Sporting Car Club Incorporated Y2242836
- Inverell Heated Swimming Pool Committee Incorporated Y2148823
- Institute of Christian Living Australia Incorporated Y2314739
- Hamilton Azzurri Junior Soccer Club Incorporated Y2757841
- Hardys Bay Rsl & Citizens Fishing Club Incorporated Y2736705
- Harden's Own Grand Hotel Social Club Incorporated Y2697634
- 1998 Heritage Interpretation International Congress Incorporated Y2808118
- Hawkesbury Jets In-Line Hockey Club Incorporated Y2777000
- Holroyd City Chamber of Commerce & Industry Incorporated Y2990444
- Henty Chamber of Commerce Incorporated Inc9874297

- Hay Motor Cycle Club Incorporated Y3019635 Hastings District Water Ski Club Incorporated Y3047531
- Ho Yan Buddhist (Sydney) Association, Inc Y2921322
- Hotel Kempsey Fishing Club Incorporated Y2980644
- Hornsby Park Golf Club Incorporated Y2895140 Hands on Learnscapes Incorporated Y2721528
- Hunter Fresh Produce Inc Y1331207
- Heffron Hawks Sports Club Inc Y1516239
- Hanwood Catholic Club Soccer Sporting Club Incorporated Y1717716
- Huazhong University of Science and Technology Alumni Association in Australia Incorporated Inc9882704
- Hunter Roller Hockey Club Incorporated Y2190925
- Home in Macquarie Street Incorporated Y2848200
- Holbrook Kart Club Incorporated Y2778438
- Hodaka 125 Motorcycle Touring Club Incorporated Y2736901
- Hiep Hoi Dan Chu Hien Dinh Phap Tri Va Da Nguyen (Association for Constitutional Reforms in Vietnam) Incorporated Y2733812
- Hawke Dive Club Incorporated Y2730919
- Holsworthy Hunting Club Incorporated Y2662318
- Hunter Valley Drag Racing Association Incorporated Y2628512
- Hat Head Tourist Committee Incorporated Y2600642
- HQ Racing Association of NSW Inc Y1608722
- Hastings Telenet Incorporated Y2201414
- Harden Basketball Association Incorporated Y1581030
- Habitat For Humanity Redfern Incorporated Y1806522
- Huskisson and Districts Little Athletics Centre Inc Y1562133
- Hay Arts Council Incorporated Y2139628
- Harlequins Rubgy Football Club, Coffs Harbour Incorporated Y1832718
- Hunter Valley Line Dance Association Incorporated Y2399447
- Hermidale Scrubber's Ball Incorporated Y2344825
- Hawkesbury Touch Association Incorporated Y2445131
- Hastings District Tennis Association Incorporated Y2277711
- Hungarian Minority Fund of Australia Incorporated Y2171146
- Hrvatski Pravasi Ogranak "Ante Paradzik" –
  Croatians Rights Branch "Ante Paradzik" Sydney
- Hill Urbancare Incorporated Y2319430

Incorporated Y2230748

- Holsworthy Military Rifle Club Incorporated Y1944311
- Holbrook Hockey Club Inc Y1248138
- Hastings Valley Sporting Car Club Inc Y0939306
- Hamrun Association (NSW) Inc Y0693413
- Helensburgh Junior Rugby League Football Club Incorporated Y1916513
- Hay and District Campdraft Club Incorporated Y1948544
- Hurstville Clubs For Kids Incorporated Y2234344

Hay Pistol Club Inc Y1400707

Harden Rugby Union Club Inc Y0062703

Green Valley Little Athletics Centre Incorporated Y2302406

The Graduate Group Incorporated Y3007106

Gongolgon Landcare Group Incorporated Y2993729

Goulburn Aero Club Incorporated Y2980105

Glovers Community Garden Incorporated Y3024744

Gloucester Junior Touch Association Incorporated Y3017102

Gunning Rugby League Football Club Incorporated Y2978330

Growing Old Disgracefully Incorporated Y2944305

Gulgong Community Services Inc. Y0995441

Jamberoo Valley/Minnamurra River Landcare Group Incorporated Y1914813

Jesus for the Philippines Ministries Incorporated Y2940807

Jewish Folk Centre Incorporated Y2309042

International Folklore Foundation Incorporated Y2765010

The Illawarra Western Riding Club Inc Y1179030

Inverell Touch Association Incorporated Y2185620

Interfaith Education Australia Incorporated Inc9883040

The Junee Correctional Officers Benevolent Fund Incorporated Y2793445

Junee Brewers Baseball Club Incorporated Y2837501

Inverell Middle Eastern Dance & Health Group Incorporated Y2855744

Independent Dance Association Incorporated Y2902425

International Federation of Futsing Clan Australia Development Foundation Incorporated Y2827946

International Aromatherapy Association Incorporated Y2853309

Indigenous Surfing Incorporated Y2802136

Independent Regional Insurance Brokers Association Incorporated Y2841711

Islamic Religious Association of Ryde Incorporated Y2750421

International Islamic Propagation Centre Sydney Incorporated Y2748205

Immanuel Revival Christian Fellowship Incorporated Y2756844

Indo-Australian Institute of Prag-Vedic Educational Research & Training Incorporated Y2708417

The Islamic Assembly of Australia Incorporated Y2667401

Illawarra Gridiron Incorporated Y2658843

The International Music and Arts Society Incorporated Y2643323

Illawarra Road Safety Group Incorporated Y2647507 Jade Buddha Temple Incorporated Y2597835

Illawarra Social Group Bitola Incorporated Y2576748

Illawarra Mak Fest Incorporated Y2580517

Japan-Australia Music Goodwill Mission Incorporated Y2511003

Jazz Educators Association of NSW Inc Y0452246

Jump Start-Healthy Children Healthy Future Incorporated Inc9886769 Indofijian Welfare Association Incorporated Inc9885656

Indian Women's Cultural and Welfare Society of Australia "Teeyan" Incorporated Inc9886762

Jingellic District Landcare Group Incorporated Y1811141

Just Men Murwillumbah Incorporated Y2002911

Murrurundi Meals on Wheels Inc Y1065737

Kentucky Flying Club Incorporated Y2184721

K'naka'mal'ee Haus Incorporated Y2375712

The Kurri/Weston District Concerned Citizens Action Group Incorporated Y2185816

Kuna Zlatica Incorporated Y2241643

Kempsey Bellbrook Bulldogs RLFC Incorporated Y2285517

The Jack Russell Terrier Breeders and Workers Association of Australia Incorporated Y2608128

Indonesian Soccer Association of Sydney (INSAS) Incorporated Y2991833

Inner West TPI Social and Welfare Club Incorporated Inc9874294

Illawarra Inline Hockey Association Incorporated Y2943308

Khmer Krom and Australian Buddhist Association Incorporated Y2371724

The Messengers Prayer Fellowship Incorporated Y2686641

Macleay River Pirates Rowing Club Incorporated Y2715030

The Mowlood Kanani Cultural Foundation Incorporated Y2701928

Mt Carmel Junior Cricket Club Incorporated Y2701144

Murray Downs Landcare Group Incorporated Y2702533

Medical Savings Account Association of Australia Incorporated Y2765108

Morpeth Business Association Incorporated Y2759933

Orana Aquaculture Incorporated Y2251247

Orange Listing Service Incorporated Y2307930

Oznug Sydney Incorporated Y2247723

Ogaden Relief Association of Australia Incorporated Y2552915

Orara Valley and Eastern Dorrigo Residents Association Incorporated Y2720923

Orange Target Archers Incorporated Y2306933

The O'connell Social Club Incorporated Y0762129

Obley Landcare Incorporated Y2437325

Red Steer Sporting and Social Club Incorporated Y2579445

Trailerboat Sportfishing Tournament Incorporated Y2117348

Wentworthville Leagues Club Quinlan Shield Incorporated Y2035645

Warners Bay out of School Hours Care Centre Incorporated Y0523103

Youthmark Incorporated Inc9884883

Sutherland Shire Waterfront and Foreshore Owners Association Incorporated Y2140847

Arthurville Landcare Group Incorporated Y2260932

Illawarra Conservation Society Incorporated Y0697401

Alcheringa Basketball Club Incorporated Y2401404 Warwick Glenlogan Landcare Group Incorporated Y2766546

Windale and District Landcare Group Incorporated Y2722819

Union of Hellenic National Resistance Fighters 1941-1944 N.S.W. Incorporated Y2964934

United Deniliquin Aeromodellers Incorporated Y2798822

Underwater Visual Producers Association of Australia Inc Y1362339

Ulladulla Physical Culture Club Incorporated Y2406438

Upper Hunter Rural Counselling Service Inc. Y1710933

Liverpool Indian Social Club Incorporated Y2802626

Trundle Picnic Race Club Inc Y1339722

Urumbilum River Landcare Group Incorporated Y2699530

Nowra Bomaderry Squash Club Inc Y1469019

Rotary Club of Albion Park Incorporated Y3043739

Scarab Productions Incorporated Y2770707

Upper Wallamba Landcare Group Incorporated Y2832026

Upper Breeza Landcare Incorporated Y2801923

Women's Liberation House Sydney Inc Y0724727

Mid North Coast Arabian Club Inc Y0030035

Mid North Coast Australian Punjabi Incorporated Inc9874579

Mid North Coast Hairdressing Championships Incorporated Inc9878162

Mundowie Festivals Incorporated Inc9874605

Muslims Educational & Cultural Counselling Association Inc Inc9885493

Montenegrin Ethnic Association of Australia Incorporated Y2500010

Mkud Prilep Incorporated Y2557410

Merrigal Landcare Group Incorporated Y2590807

Machine for Making Sense Incorporated Y2633523

The M.I.A. Foundation Incorporated Y2648112

The Morphou Area Philanthropic Association of NSW Incorporated Y2628806

Mothers' Creative and Relaxation Centre Incorporated Y2653711

Marist Hockey Club Incorporated Y2668006

Tweed District Residents & Ratepayers Association Incorporated Y1914225

Tbags Tamworth Incorporated Y2307538

Thirlmere Wetlands & Landcare Group Incorporated Y2621533

Tatuali Landcare Group Incorporated Y2615525

Tareela Catchment Landcare Group Incorporated Y2618222

Toongi Landcare Group Inc Y1432101

Telegraph Point School of Arts Incorporated Y2173630

Marashel Incorporated Y2596446

Mookerawa Works Committee Incorporated Y2393612

Macleay Valley Touch Incorporated Y2806614 Marrickville R.S.L. Youth Swimming Club Incorporated Y2137928

Mid North Coast Endurance and Pleasure Riding Club Inc Y1206013

Murda Water Users Association Incorporated Y2812622

Myoora Road Residents Action Group Incorporated Y2660128

Peakhurst Scottish Social Club Inc Y1345534

Port Hacking Protection Society Incorporated Y1926705

Warringah Environmental Action Group Incorporated Y2232742

Walcha Radio Group Incorporated Y2418428

Wyagdon Valley Landcare Group Incorporated Y2119538

Maitland Thrift Support Group Incorporated Y2470526

Manning Valley Businessmens Association Incorporated Y2477505

Mercedes Club of Newcastle Incorporated Y2368217

Mitchells Island Liaison and Tourist Advancement Community Incorporated Y2368609

Mod 300 Users' Group Incorporated Y2442630

Macleay Wanderers Cricket Club Incorporated Y2297017

Maharlika Filipino & Friends Incorporated Inc9880089

Manilla Motor Cycle Club Inc Y1579500

Lions Club of Cabramatta Inc. Y0642044

Australian Syrian Chamber of Commerce Incorporated Y2045739

Ariana Language School Incorporated Y2597541

Mothers of Sexually Abused Children Support Group Incorporated Y2191236

Muhebbanul-Husain Islamic Association Incorporated Y2204944

ANTHONY DONOVAN,

A/Manager, Financial Analysis Branch Registry of Co-operatives & Associations Office of Fair Trading Department of Commerce 1 October 2009

# **DISTRICT COURT ACT 1973**

District Court of New South Wales

#### Direction

PURSUANT to section 32 of the District Court Act 1973, I direct that the District Court shall sit in its civil jurisdiction at the place and time shown as follows:

Albury 10.00am 24 May 2010 (1 week)

In lieu of 24 May 2010 (2 weeks)

Wagga Wagga 10.00am 21 June 2010 (1 week)

In lieu of 14 June 2010 (2 weeks)

Dated this 14th day of October 2009.

R. O. BLANCH, Chief Judge

#### **GEOGRAPHICAL NAMES ACT 1966**

PURSUANT to the provisions of section 7(1) of the Geographical Names Act 1966, the Geographical Names Board has this day assigned the geographical name listed hereunder.

Assigned Name: Chappell Park.

Designation: Reserve.
L.G.A.: Cessnock.
Parish: Heddon.

County: Northumberland.

L.P.I. Map: Cessnock.
100,000 Map: Cessnock 9132.
Reference: GNB 5317.

The position and extent for this feature is recorded and shown within the Geographical Names Register of New South Wales. This information can be accessed through the Board's website at www.gnb.nsw.gov.au.

WARWICK WATKINS, Chairperson

Geographical Names Board, PO Box 143, Bathurst NSW 2795.

#### **GEOGRAPHICAL NAMES ACT 1966**

Proposal to name a reserve "Kerryn McCann Athletic Centre"

PURSUANT to the provisions of Section 8 of the Geographical Names Act 1966, the Geographical Names Board hereby notifies that it proposes to assign the name listed hereunder as a geographical name.

Proposed Name: Kerryn McCann Athletic Centre

Designation: Reserve
L.G.A.: Wollongong
Parish: Wollongong
County: Camden
L.P.I. Map: Wollongong
1:100,000 Map: Wollongong 9029
Reference: GNB 5398

Any person wishing to make comment upon this proposal may, prior to 16 November 2009, write to the Secretary of the Board with that comment.

The position and the extent for this feature is recorded and shown within the Geographical Names Register of New South Wales. This information can be accessed through the Board's Web Site at www.gnb.nsw.gov.au Submissions made in accordance with Section 9 of the Geographical Names Act 1966 may be subject to a Freedom of Information application. GNB5398.

WARWICK WATKINS, Chairperson

Geographical Names Board PO Box 143 Bathurst NSW 2795

#### **GEOGRAPHICAL NAMES ACT 1966**

PURSUANT to the provisions of section 10 of the Geographical Names Act 1966, the Geographical Names Board has this day amended the name Narrabeen Lakes to Narrabeen Lagoon for a Lagoon fed by waters of Mullet Creek, Deep Creek, Middle Creek and South Creek with an entrance to the Tasman Sea on the south side of Narrabeen Head, within the suburb of Narrabeen.

The position and the extent for this feature is recorded and shown within the Geographical Names Register of New South Wales. This information can be accessed through the Board's Web Site at www.gnb.nsw.gov.au.

> WARWICK WATKINS, Chairperson

Geographical Names Board, PO Box 143, Bathurst NSW 2795.

#### **GEOGRAPHICAL NAMES ACT 1966**

Notice of Discontinuance of a Geographical Name

PURSUANT to the provisions of Section 14 of the Geographical Names Act 1966, the Geographical Names Board hereby notifies that it has this day discontinued the name below:

Discontinued Name: Mooball Beach Reserve
Assigned Name: Wooyung Nature Reserve

Designation:

L.G.A.:

Walgett
Parish:

County:

Denham

L.P.I. Map:

1:100,000 Map:

Reference:

Reserve

Unglett

Dungalear

Dungalear

GNB 5408

WARWICK WATKINS, Chairperson.

Geographical Names Board PO Box 143, Bathurst NSW 2795.

#### **GEOGRAPHICAL NAMES ACT 1966**

TAFE NSW - Western Sydney Institute

Renaming of TAFE College

NOTICE is hereby given that TAFE NSW - Western Sydney Institute, in pursuance of the Geographical Names Act 1966, has renamed TAFE NSW - Western Sydney Institute, Baulkham Hills College, "TAFE NSW - Western Sydney Institute, The Hills College".

"TAFE NSW - Western Sydney Institute, The Hills College, Baulkham Hills Campus" is located at 146-160 Old Northern Road, Baulkham Hills NSW 2153 and "TAFE NSW - Western Sydney Institute, The Hills College, Castle Hill Campus" is located at the corner of Showground and Green Roads, Castle Hill NSW 2154.

Authorised by the Geographical Names Board of New South Wales on 22 July 2009. SUSAN HARTIGAN, Institute Director, TAFE NSW - Western Sydney Institute, 2-10 O'Connell Street, Kingswood NSW 2760.

# **HOME BUILDING REGULATION 2004**

Clause 28

Qualification requirements for an endorsed contractor licence or supervisor certificate for general building work

- I, Brian Baker, Acting Director General, Department of Services, Technology and Administration, pursuant to clause 28(1) of the Home Building Regulation 2004:
  - (a) determine the possession of qualifications or the passing of examinations specified in Column 1 of the Table to the Schedule; and
  - (b) consider the possession of experience specified in Column 2 of that Table opposite the relevant matter in Column 1,

to be necessary for an applicant for the issue of a Certificate.

This Instrument commences on the Commencement Date.

Dated this 13th day of October 2009.

BRIAN BAKER, Acting Director General, Department of Services, Technology and Administration

#### **Definitions**

In this Instrument:

References to *Certificate* and *Licence* are respectively to a supervisor certificate, or endorsed contractor licence, to do or supervise general building work;

### Commencement Date means date of approval;

**Registered Training Organisation** has the same meaning as **Registered Provider** in the Vocational Education and Training Accreditation Act 1990;

**TAFE** means the New South Wales Technical and Further Education Commission;

the Act means the Home Building Act 1989;

the Regulation means the Home Building Regulation 2004.

#### Schedule 1

Table 1

Qualifications	
Column 1 Qualifications or Examinations	Column 2 Experience
Completion of Certificate IV in Building and Construction (BCG40106 Building) or (BCG40206 Contract Administration) or (BCG40306 Estimating) or (BCG40506 Site Management) including the units of competency listed in Schedule 2.  AND	At least two years relevant industry experience in a wide range of building construction work
a licence or qualification for Carpentry, Carpentry & Joinery or Bricklaying OR Diploma of Building and Construction (Building) BCG50206	

Completion of a Degree, Diploma or Advanced Diploma in Building, Construction, Construction Management, Construction Economics, Applied Science (Building) or Quantity Surveying from an Australian University.	At least two years relevant industry experience in a wide range of building construction work
Completion of a degree in Civil Engineering, Structural Engineering, Architecture or Bachelor of Housing from an Australian University  AND  Completion of Certificate IV in Building and Construction (BCG40106 Building) or (BCG40206 Contract Administration) or (BCG40306 Estimating) or (BCG40506 Site Management) including the units of competency listed in Schedule 2	At least two years relevant industry experience in a wide range of building construction work

Table 2

Table 2		
Transitional arrangements		
Column 1	Column 2	
Qualifications or Examinations	Experience	
1 Existing Licence or Certificate		
A Licence or Certificate held immediately before the Commencement Date.	N/A	
2 Licence or Certificate held before the Commencement Date		
A licence or certificate held within two years of the Commencement Date		
3 Qualifications before the Commencement Date		
Any qualification attained before the Commencement Date that was necessary immediately before the Commencement Date pursuant to clause 28(1) of the Regulation for the issue of a Certificate.	At least 2 years relevant industry experience in a wide range of building construction	
A list of superseded qualifications is set out in Schedule 3.	works.	
4 Transitional arrangements in respect of examinations		
The passing of any examination that was necessary immediately before the Commencement Date pursuant to clause 28(1) of the Regulation for the issue of a Certificate PROVIDED THAT immediately before the Commencement Date the applicant was enrolled in the course or program relating to that examination.	The experience relating to such examination that was necessary immediately before the Commencement Date pursuant to clause 28(1) of the Regulation for the issue of a Certificate.	

#### Schedule 2

#### Units of competency required for BCG40106 or BCG40206 or BCG40306 or BCG40506

The following units must be achieved and indicated in the applicants transcript of the qualification:

BCGBC4001A Apply building codes and standards to the construction process for low-rise building projects

BCGBC4002A Manage occupational health and safety in the building and construction workplace

BCGBC4003ASelect and prepare a construction contract

BCGBC4004A Identify and produce estimated costs for building and construction projects

BCGBC4005A Produce labour and material schedules for ordering

BCGBC4006A Select, procure and store construction materials

for low-rise projects

BCGBC4007A Plan building or construction work

BCGBC4008A Conduct on-site supervision of the building

and construction project

BCGBC4009A Apply legal requirements to building and

construction projects

BCGBC4010A Apply structural principles to residential low

rise constructions

BCGBC4011A Apply structural principles to commercial low

rise constructions

BSBSBM406A Manage finances

BCGBC4012A Read and interpret plans and specifications

BCGBC4018A Apply site surveys and set out procedures to

building and construction projects

BCGBC4024A Resolve business disputes

#### Schedule 3

#### **Superseded Qualifications**

- Certificate IV in Building (3477) conducted by a Registered Training Organisation PLUS either a – Carpentry, Carpentry & Joinery or Bricklaying Trade Course from TAFE or a Registered Training Organisation or hold a current Carpentry, Carpentry & Joinery or Bricklaying contractor licence or supervisor certificate.
- 2. Diploma in Building (3475) conducted by a Registered Training Organisation including TAFE.
- 3. Advanced Diploma in Building (3471) conducted by Registered Training Organisation including TAFE.
- 4. Certificate IV in Building Studies (1261) from TAFE AND either a Carpentry, Carpentry & Joinery or Bricklaying Trade Course from TAFE or a Registered Training Organisation or hold a current Carpentry, Carpentry & Joinery or Bricklaying contractor licence or supervisor certificate.
- 5. Diploma in Building Studies (1262) from TAFE.
- 6. Advanced Diploma in Building Studies (1263) from TAFE.
- 7. Advanced Diploma in Structural Engineering (6443) from
- 8. Degree, Diploma or Advanced Diploma in Building, Construction, Construction Management, Construction Economics, Applied Science (Building), Structural Engineering or Quantity Surveying from an Australian University.
- Certificate of Registration as an Architect under the Architects Act 2003.

- 10. A degree in Civil Engineering or Architecture from and Australian University PLUS Certificate IV in Building (3477 or TAFE Course 1261)
- 11. Diploma of Structural Engineering (2992) from TAFE.
- 12. Associate Diploma in Applied Science (Building) (5185) TAFE.
- 13. Certificate in Building (5102) TAFE.
- Certificate in Building Foreman & Clerk of Works (135) from TAFE.
- Advanced Certificate in Building Supervision (5189) from TAFE.
- 16. Advanced Building Studies Course Diploma in Building Studies Level V (2183) from TAFE.
- Advanced Building Studies Course Certificate IV in Building Studies – Residential Level IV (2182) from TAFE PLUS either a Carpentry, Carpentry & Joinery or Bricklaying Trade Course.
- 18. Certificate IV in Contractors Management Program conducted by Back to Basics Business Training Pty Ltd PLUS either a Carpentry, Carpentry & Joinery or Bricklaying Trade Course.

#### NATIONAL PARKS AND WILDLIFE ACT 1974

**Dural Nature Reserve** 

Plan of Management

A draft plan of management for Dural Nature Reserve has been prepared and is on exhibition until 18th January 2010

Copies of the plan are available free of charge from the Bobbin Head Information Centre at Bobbin Head in Kuring-gai Chase National Park (ph 9472 8949). The plan may also be viewed at Dural Library, Pellitt Lane, Dural; Galston Library, 357 Galston Road, Galston; Hornsby Library, 28-44 George Street, Hornsby; The Hills Shire Council, 129 Showground Road, Castle Hill; and on the website: www.environment.nsw.gov.au.

Written submissions on the plan must be received by the Ranger, Dural Nature Reserve, NPWS, PO Box 3056, Asquith NSW 2077 by 18th January 2010.

All submissions received by NPWS are a matter of public record and are available for inspection upon request. Your comments on this draft plan may contain information that is defined as "personal information" under the NSW Privacy and Personal Information Protection Act 1998. The submission of personal information with your comments is voluntary.

#### **RURAL FIRES ACT 1997**

Local Bush Fire Danger Period Variation

PURSUANT to section 82 of the Rural Fires Act 1997, as amended, the Commissioner of the NSW Rural Fire Service, following consultation with the local stakeholders, declares the following Local Bush Fire Danger Period Variation:

Area of Variation:

MIA Zone Incorporating:

Griffith City Council Leeton Shire Council Murrumbidgee Shire Council Narrandera Shire Council The Local Bush Fire Danger period has been extended for the period 19 October 2009, until 31 March 2010.

During this period permits pursuant to section 87 of the Rural Fires Act 1997, as amended, will be required for the lighting of fire for the purposes of land clearance or firebreaks.

> SHANE FITZSIMMONS, AFSM, Commissioner

#### **RURAL FIRES ACT 1997**

PURSUANT to Section 82 of the Rural Fires Act 1997 as amended, the Commissioner of the NSW Rural Fire Service, following consultation with the local stakeholders, declares the following Local Bush Fire Danger Period Variation:

Area of Variation:

Riverina Zone Incorporating:

Coolamon Shire Council Junee Shire Council Lockhart Shire Council Urana Shire Council Wagga Wagga City Council

The Local Bush Fire Danger period has been revoked for the period 19 October until 31 October 2009.

During this period permits pursuant to Section 87 of the Rural Fires Act 1997 as amended will be required for the lighting of fire for the purposes of land clearance or fire breaks.

ROB ROGERS, AFSM, Assistant Commissioner Director Operational Services Delegate

#### **SYDNEY WATER ACT, 1994**

Land Acquisition (Just Terms Compensation) Act, 1991

Notice of Compulsory Acquisition of easements at Jamberoo in the local government area of Kiama

SYDNEY WATER CORPORATION declares, with the approval of Her Excellency, the Governor, that the Interests in land described in the schedules hereto are acquired by compulsory process under the provisions of the Land Acquisition (Just Terms Compensation) Act, 1991 for the purpose of the Sydney Water Act 1994.

Dated at Parramatta this fourteenth day of October 2009.

Signed for Sydney Water Corporation by its Attorneys MARK ROWLEY and PETER VINCENT BYRNE who hereby state at the time of executing this instrument have no notice of the revocation of the Power of Attorney Registered No 4541, Book 606 under the Authority of which this instrument has been executed.

#### SCHEDULE 1

An Easement for Sewerage Purposes more fully described in Memorandum AE292292W lodged at the Land and Property Management Authority, over all that piece or parcel of land in the Local Government Area of Kiama, Locality of Jamberoo, Parish of Kiama, County of Camden and State of New South Wales being the land shown on Deposited Plan 1131469 as "(A) PROPOSED EASEMENT FOR SEWERAGE PURPOSES 2 WIDE AND VARIABLE (1156 m2)" affecting Lot 372 DP802199.

#### SCHEDULE 2

An Easement for Sewerage Purposes more fully described in Memorandum AE292292W lodged at the Land and Property Management Authority, over all that piece or parcel of land in the Local Government Area of Kiama, Locality of Jamberoo, Parish of Kiama, County of Camden and State of New South Wales being the land shown on Deposited Plan 1131464 as "(A) PROPOSED EASEMENT FOR SEWERAGE PURPOSES 2 WIDE" affecting land in plan 1808-3000.

#### TRANSPORT ADMINISTRATION ACT 1988

Land Acquisition (Just Terms Compensation) Act 1991

#### **ERRATUM**

In the notice published in the New South Wales Government Gazette No. 155 on 5 December 2008, on page 11845, for the Compulsory Acquisition of land for the Southern Sydney Freight Line, an error was made in the area to be acquired. The notice is amended as below.

# SCHEDULE 1 (right column)

In the second paragraph and on the fifth line the area of 1012.8 square metres should be replaced with the area of 1505 square metres.

ROB MASON, Chief Executive Officer, Rail Corporation, New South Wales.

# PRIVATE ADVERTISEMENTS

# **COUNCIL NOTICES**

#### INVERELL SHIRE COUNCIL

Fixing of Levels

NOTICE is hereby given that levels of:

Captain Cook Drive - Lawrence St to Mansfield St

as shown on plans exhibited at Council's Office and as advertised in the Inverell Times on 11th September,2009 have been duly approved and fixed by the authority delegated to me under Section 378 of the Local Government Act, 1993, as amended, in accordance with such plans, on 14th October,2009.

P. J. HENRY, General Manager, Administrative Centre, 144 Otho Street, INVERELL, NSW 2360. [4880]

#### KEMPSEY SHIRE COUNCIL

Section 10, Roads Act 1993

Dedication of Land as Public Road

NOTICE is hereby given that in accordance with the provisions of section 10 of the Roads Act 1993, the land held by Council as described in the Schedule below is hereby dedicated as public road. DAVID RAWLINGS, General Manager, Kempsey Shire Council, PO Box 78, West Kempsey NSW 2440.

#### **SCHEDULE**

Lot 2 in Deposited Plan 847708, Parish of Comara, County of Dudley, being land situated at Five Day Creek Road.

[4881]

#### LAKE MACQUARIE CITY COUNCIL

Naming of Roads

LAKE MACQUARIE CITY COUNCIL advises that in accordance with Section 162.1 of the Roads Act 1993 and Part 2 Division 2 Clause 9 Roads Regulations 2008 it has named the following road:

Location Name

Subdivision of Lot 293 Kimberley Place Macquarie

DP 1101219, Ripon Way Hil

Macquarie Hills

No objections to the proposed names were received within the advertising period.

BRIAN BELL, General Manager, Lake Macquarie City Council, Box 1906 HUNTER REGION MAIL CENTRE NSW 2310. [4882]

### PITTWATER COUNCIL

Amendments to the Tree Preservation and Management Order

NOTICE is hereby given that Pittwater Council at its meeting of 7 September 2009, has adopted changes to the Tree Preservation and Management Order. The order has been amended with the alteration of Clause 3 (trees to which this

Order applies); alteration to Clause 4 (definitions); alteration to Clause 5 (prohibition); alteration to Clause 6.3 (consents); alteration to Clause 7 (exemptions) and alteration to Clause 8.1 (list of undesirable plants in the Pittwater Council Area). The amended Tree Preservation and Management Order can be viewed at www.pittwater.nsw.gov.au/council/documents\_on\_exhibition. M. FERGUSON, General Manager, Pittwater Council, PO Box 882, Mona Vale NSW 1660. [4883]

#### **ORANGE CITY COUNCIL**

Making of Road Widening Order

NOTICE is hereby given pursuant to Section 25 of the Roads Act 1993 that the land described in the Schedule below is acquired for the purpose of road widening.

Part Lot 193 DP 75040, located on Huntley Road Orange

GARRY STYLES, General Manager, Orange City Council, PO Box 35, ORANGE NSW 2800, tel.: (02) 6393 8000, fax: (02) 6393 8199. [4885]

#### RANDWICK CITY COUNCIL

Roads Act 1993

Land Acquisition (Just Terms Compensation) Act 1991

Notice of Compulsory Acquisition of Land

RANDWICK CITY COUNCIL declares with the approval of Her Excellency the Governor, that the lands described in the Schedule below, excluding any mines or deposits of minerals in those lands, are acquired by compulsory process in accordance with the provisions of the Land Acquisition (Just Terms Compensation) Act 1991, for the creation of a public road. Dated at Randwick, this 16th day of October 2009. R. BROWNLEE, General Manager, Randwick City Council, 30 Frances Street, Randwick NSW 2031.

#### **SCHEDULE**

Lots 102, DP 1013114; Lots104, DP 1013114 and Lots109, DP 1013114. [4886]

# CITY OF RYDE

Roads Act 1993

Land Acquisition (Just Terms Compensation) 1991

Notice of Compulsory Acquisition of Land

THE City of Ryde Council declares, with the approval of Her Excellency the Governor, that the land described in the Schedule below, excluding any mines or deposits of minerals in the land, is acquired by compulsory process in accordance with the provisions of the Land Acquisition (Just Terms Compensation) Act 1991, for the purposes of road widening. Dated at Ryde, this 10th day of October 2009. MICHAEL WHITTAKER, General Manager, Ryde City Council, 1 Constitution Road, Ryde NSW 2112.

#### **SCHEDULE**

Lot 1, DP 1136073.

[4887]

#### TAMWORTH REGIONAL COUNCIL

#### Erratum

Roads Act 1993, Section 162 Naming of Public Roads

NOTICE is hereby given that the reference made to a road named "Gunters Lane" published by the Parry Shire Council, folio number 3967, NSW Government Gazette, dated 28th February 2003 is incorrect.

The notice below replaces Notice number 3967.

NOTICE is hereby given that the Tamworth Regional Council, in pursuance of Section 162 of the Roads Act 1993, has named the road intersecting the New England Highway at Lot 4 DP 537380, Kootingal locality, Roses Lane.

G. INGLIS, General Manager, Tamworth Regional Council, PO Box 555, Tamworth NSW 2340. [4888]

#### WOLLONGONG CITY COUNCIL

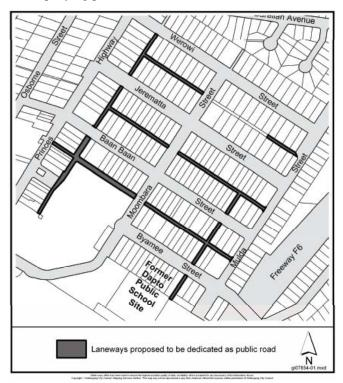
Section 16, Roads Act 1993

Notice of Dedication of Land as Public Road

NOTICE is hereby given that pursuant to section 16 of the Roads Act 1993, the land as described in the Schedule below is hereby dedicated as public road. D. FARMER, General Manager, Wollongong City Council, Locked Bag 8821, Wollongong NSW 2500.

#### **SCHEDULE**

Those portions of land shown shaded dark grey on the accompanying plan:



[4889]

#### WOLLONGONG CITY COUNCIL

Section 10, Roads Act 1993

Dedication of Land as Public Road

PURSUANT to section 10 of the Roads Act 1993, Wollongong City Council hereby dedicates the land in the Schedule below as public road. D. FARMER, General Manager, Wollongong City Council, Locked Bag 8821, Wollongong NSW 2500.

#### **SCHEDULE**

Lot 67, DP 4124, McMahon Street, Fairy Meadow.

[4890]

# **COMPANY NOTICES**

NOTICE by Receiver and Manager Appointed of Ceasing to Act.—DRUMMOYNE RSL MEMORIAL AND COMMUNITY CLUB LTD, ACN 001 054 164.—Under the Corporations Act, Section 427(4), I, Robert Michael Brennan, the former Receiver and Manager of the property of the company appointed under the powers contained in a Deed of Charge dated 27 June 2007, give notice that I ceased to act as such on 30 September 2009. Dated 7 October 2009. ROBERT MICHAEL BRENNAN, former Receiver and Manager, RT Hospitality Solutions, Suite 71, 14 Narabang Way, Belrose NSW 2085.

Authorised to be printed DENIS H. HELM, Government Printer.

ISSN 0155-6320