

OF THE STATE OF NEW SOUTH WALES

Number 152

Friday, 23 October 2009

Published under authority by Government Advertising

LEGISLATION

Online notification of the making of statutory instruments

Week beginning 12 October 2009

THE following instruments were officially notified on the NSW legislation website (<u>www.legislation.nsw.gov.au</u>) on the dates indicated:

Proclamations commencing Acts

Heritage Amendment Act 2009 No. 34 (2009-503) - published LW 16 October 2009

Wollongong Sportsground and Old Roman Catholic Cemetery Legislation Amendment (Transfer of Land) Act 2001 No. 103 (2009-504) — published LW 16 October 2009

Regulations and other statutory instruments

Annual Reports (Departments) Amendment (Multicultural Policies and Services Program) Regulation 2009 (2009-505) — published LW 16 October 2009

Road Transport (General) Amendment (Miscellaneous) Regulation 2009 (2009-506) — published LW 16 October 2009

State Property Authority Order (No. 2) 2009 (2009-507) - published LW 16 October 2009

23 October 2009

OFFICIAL NOTICES Department of Lands

ARMIDALE OFFICE 108 Faulkner Street (PO Box 199A), Armidale NSW 2350 Phone: (02) 6770 3100 Fax (02) 6771 5348

NOTIFICATION OF CLOSING OF ROAD

IN pursuance of the provisions of the Roads Act 1993, the road hereunder described is closed and the land comprised therein ceases to be a public road and the rights of passage and access that previously existed in relation to the road are extinguished. On road closing, title to the land comprising the former public road vests in the body speci ed in the Schedule hereunder.

> TONY KELLY, M.L.C., Minister for Lands

Description

Land District – Inverell; L.G.A. – Guyra

Road Closed: Lots 1-3, DP 1140310 at Tingha and Bassendean, Parish Copes Creek and New Valley, County Hardinge.

File No.: AE06 H 157.

Schedule

On closing, the land within Lots 1-3, DP 1140310 remains vested in the State of New South Wales as Crown Land.

DUBBO OFFICE 142 Brisbane Street (PO Box 865), Dubbo NSW 2830 Phone: (02) 6883 3300 Fax: (02) 6882 6920

APPOINTMENT OF TRUST BOARD MEMBERS

PURSUANT to section 93 of the Crown Lands Act 1989, the persons whose names are speci ed in Column 1 of the Schedules hereunder, are appointed for the terms of of ce speci ed, as members of the trust board for the reserve trust speci ed opposite thereto in Column 2, which has been established and appointed as trustee of the reserve referred to opposite thereto in Column 3 of the Schedules.

> TONY KELLY, M.L.C., Minister for Lands

SCHEDULE 1

Column 1	Column 2
Helen Mae DAVIS (new member),	Mogriguy Public Hall Trust.
Joan Daphne McGRATH	
(re-appointment), William Gerrard	
Stanley ELLIS (re-appointment),	
John Harry McCARTHY	
(re-appointment).	

Column 3 Reserve No.: 55707. Public Purpose: Public hall site. Noti ed: 6 October 1922.

Reserve No.: 85841. Public Purpose: Public recreation. Noti ed: 17 June 1966. File No.: DB80 R 95/3.

Term of Of ce

For a term commencing 29 October 2009 and expiring 4 September 2013.

Column 1 Column 2 Barry Keith Baradine **JOHNSTON** Recreation (new member), Reserve Trust. Robert James MADDEN (new member), Loretta Jane PERRINGTON (new member). Robert COSGROVE (new member).

SCHEDULE 2

Column 3 Dedication No.: 520062. Public Purpose: Community forest purposes. Noti ed: 14 April 1960.

Reserve No.: 68005. Public Purpose: Public recreation. Noti ed: 18 November 1938. File No.: DB81 R 203.

Term of Of ce

For a term commencing 29 October 2009 and expiring 2 April 2014.

GOULBURN OFFICE 159 Auburn Street (PO Box 748), Goulburn NSW 2580 Phone: (02) 4824 3700 Fax: (02) 4822 4287

NOTIFICATION OF CLOSING OF A ROAD

IN pursuance of the provisions of the Roads Act 1993, the road hereunder described is closed and the lands comprised therein cease to be public road and the rights of passage and access that previously existed in relation to the road is extinguished. Upon closing, title to the land, comprising the former public road, vests in the body speci ed in the Schedule hereunder.

> TONY KELLY, M.L.C., Minister for Lands

Description

Parish – Quidong and Delegate; County – Wellesley; Land District – Bombala; L.G.A. – Bombala

Lot 1, DP 1143530 (not being land under the Real Property Act).

File No.: GB05 H 181.

Schedule

On closing, the title for the land in Lot 1, DP 1143530 remains vested in the State of New South Wales as Crown Land.

GRAFTON OFFICE 76 Victoria Street (Locked Bag 10), Grafton NSW 2460 Phone: (02) 6640 3400 Fax: (02) 6642 5375

ERRATUM

Establishment of a Reserve Trust

Land District – Lismore; Council – Lismore

IN the notification appearing in the *New South Wales Government Gazette* of 27 August 1993, Folio 5128, under the heading "Establishment of a Reserve Trust in the preamble delete the words "Section 92 (1)" and insert in lieu "Clause 4 (3) of Schedule 8".

File No.: 09/15257.

TONY KELLY, M.L.C., Minister for Lands

ERRATUM

Land District – Lismore; Council – Lismore

THE notification appearing in the New South Wales *Government Gazette* of 27 August 1993, Folio 5128, under the heading "Establishment of Reserve Trust" in respect of Column 2, in the description, replace "Dedication No.: 540110" with, "Dedication".

File No.: GF92 R 52.

TONY KELLY, M.L.C., Minister for Lands

PLAN OF MANAGEMENT FOR CROWN RESERVES UNDER DIVISION 6 OF PART 5 OF THE CROWN LANDS ACT 1989 AND CROWN LANDS REGULATION 2006

A draft plan of management has been prepared for the dedicated Crown Land described hereunder, which is under the trusteeship of the Bellingen Showground Trust.

The draft plan may be inspected during normal business hours at:

- 1. Land and Property Management Authority, 76 Victoria Street, Grafton NSW;
- Bellingen Council Chambers, 33/39 Hyde Street, Bellingen NSW;
- Bellingen Public Library, 33/39 Hyde Street, Bellingen NSW.

The draft plan may also be viewed on the Land and Property Management Authority website: www.lpma.nsw. gov.au.

Representations in relation to the draft plan are invited from the public. These may be made in writing for a period of 28 days commencing 23 October 2009 and should be sent to the Manager, Land Management, Land and Property Management Authority, PO Box 272, Grafton NSW 2460.

> TONY KELLY, M.L.C., Minister for Lands

Description of Reserve

Land District – Bellingen; Parish – North Bellingen; Local Government Area – Bellingen; County – Raleigh

Bellingen Showground dedicated by noti cation in the *New South Wales Government Gazette* of 26 July 1911, comprising Lot 12, DP 112142.

Location: Bellingen NSW.

Public Purpose: Showground.

File No.: 09/03045.

NOTIFICATION OF CLOSING OF ROAD

IN pursuance of the provisions of the Roads Act 1993, the road hereunder described is closed and the land comprised therein ceases to be a public road and the rights of passage and access that previously existed in relation to the road are extinguished. On road closing, title to the land comprising the former public road vests in the body speci ed in the Schedule hereunder.

> TONY KELLY, M.L.C., Minister for Lands

Description

Land District – Grafton; L.G.A. – Clarence Valley

Road Closed: Lot 1, DP 1140316 at Ramornie, Parish Turville, County Fitzroy.

File No.: GF05 H 666.

Schedule

On closing, the land within Lot 1, DP 1140316 remains vested in the State of New South Wales as Crown Land.

Description

Land District – Lismore; L.G.A. – Ballina

Road Closed: Lot 1, DP 1129680 at Teven, Parish Teven, County Rous.

File No.: GF05 H 586.

Schedule

On closing, the land within Lot 1, DP 1129680 will vest in the State of New South Wales as Crown Land.

Description

Land District – Bellingen; L.G.A. – Bellingen

Road Closed: Lot 1, DP 1140321 at Gleniffer, Parish North Bellingen, County Raleigh.

File No.: GF04 H 272.

Schedule

On closing, the land within Lot 1, DP 1140321 remains vested in the State of New South Wales as Crown Land.

Description

Land District – Grafton; L.G.A. – Clarence Valley

Road Closed: Lot 1, DP 1140329 at Southampton, Parish Southampton, County Clarence.

Schedule

On closing, the land within Lot 1, DP 1140329 remains vested in the State of New South Wales as Crown Land.

Description

Land District – Murwillumbah; L.G.A. – Byron Road Closed: Lot 20, DP 1142528 at Middle Pocket, Parish Billinudgel, County Rous.

File No.: 08/1337.

Schedule

On closing, the land within Lot 20, DP 1142528 remains vested in the State of New South Wales as Crown Land.

APPOINTMENT OF TRUST BOARD MEMBERS

PURSUANT to section 93 of the Crown Lands Act 1989, the persons whose names are speci ed in Column 1 of the Schedules hereunder, are appointed for the terms of of ce speci ed, as members of the trust board for the reserve trust speci ed opposite thereto in Column 2, which has been established and appointed as trustee of the reserve referred to opposite thereto in Column 3 of the Schedules.

> TONY KELLY, M.L.C., Minister for Lands

Dedication No.: 540086.

Noti ed: 24 November 1972.

Public Purpose: Public

File No.: GF80 R 211/2.

recreation and

showground.

Column 3

SCHEDULE 1

Column 1 Column 2 Walter Michal Kyogle HABCHI Showground and (re-appointment), Public Recreation Robert Clive Trust. DWYER (new member). Janet WILSON (new member), Allan John TINDALL (re-appointment), Timothy Peter CARLILL (new member), Graham Arthur GORDON (new member), Kevin James DONAGHY (re-appointment).

Term of Of ce

For a term commencing 29 October 2009 and expiring 28 October 2014.

SCHEDULE 2

Column 3

Dedication No.: 540022.

Noti ed: 26 July 1911.

File No.: GF80 R 178/3.

Public Purpose: Showground.

Column 1 Column 2 Edward George Bellingen GREENAWAY Showground (new member), Trust. Paul Richard HOSCHKE (new member). **Richard Peter HOLLOWAY** (re-appointment), Bryony Ruth TAYLOR (re-appointment), Caroline Maria JOSEPH (re-appointment), Kenneth Graham LEADER (re-appointment).

Term of Of ce

For a term commencing 19 November 2009 and expiring 18 November 2014.

NOTIFICATION UNDER THE ROADS ACT 1993 OF RESUMPTION OF LANDS FOR ROAD AND OF CLOSING OF ROADS

IN pursuance of the provisions of the Roads Act 1993, the lands described are resumed for road, such roads are hereby declared to be Crown public roads and the roads speci ed are hereby closed.

TONY KELLY, M.L.C., Minister for Lands

Description

Parish – Billinudgel; County – Rous; Land District – Murwillumbah; L.G.A. – Byron

Realignment of Middle Pocket Road within Lot 3, DP 626519 (File No.: 08/1337 Grafton).

Lands Acquired for Road: Lot 14, DP 1137873.

Title Affected and Areas Acquired: Folio Identifier 3/626519 (6,048 square metres – in four parts).

Road Closed: Lots 13 and 15, DP 1137873, which will remain vested in the State of New South Wales as Crown Land.

DECLARATION OF LAND TO BE CROWN LAND

PURSUANT to section 138 of the Crown Lands Act 1989, the land described in the Schedule hereunder, is declared to be Crown Land within the meaning of that Act.

TONY KELLY, M.L.C., Minister for Lands

SCHEDULE

Land District – Bellingen; Local Government Area – Nambucca Heads; Parish – Buckra Bendinni; County – Raleigh

Lot 5 in Deposited Plan 879153 of 33 square metres at Argents Hill.

Note: It is intended to add this land to Reserve 140021 for the public purpose of public hall.

File No.: 08/8436.

NEW SOUTH WALES GOVERNMENT GAZETTE No. 152

OFFICIAL NOTICES

GRIFFITH OFFICE 2nd Floor, Griffith City Plaza, 120–130 Banna Avenue (PO Box 1030), Griffith NSW 2680 Phone: (02) 6960 3600 Fax: (02) 6962 5670

NOTIFICATION OF CLOSING OF PUBLIC ROAD

IN pursuance of the provisions of the Roads Act 1993, the road hereunder described is closed and the land comprised therein ceases to be a public road and the rights of passage and access that previously existed in relation to the road are extinguished. Upon closing, title to the land, comprising the former public road, vests in the body speci ed in the Schedules hereunder.

TONY KELLY, M.L.C., Minister for Lands

SCHEDULE 1

Parish – Wallandry North and Drumston; County – Cooper and Bourke; Land District – Wyalong; L.G.A. – Bland

Road Closed: Lot 1, DP 1142612, File Ref: 08/7004 (SV)

Note: On closing, title to the land comprised in Lot 1 remains vested in the Crown as Crown land.

SCHEDULE 2

Parish – Narriah; County – Cooper; Land District – Wyalong; L.G.A. – Bland

Road Closed: Lot 1, DP 1143531.

File No.: 09/05112 (MR).

Note: On closing, title to the land comprised in Lot 1 remains vested in the Crown as Crown Land.

APPOINTMENT OF CORPORATION TO MANAGE RESERVE TRUST

PURSUANT to section 95 of the Crown Lands Act 1989, the corporation specified in Column 1 of the Schedule hereunder, is appointed to manage the affairs of the reserve trust speci ed opposite thereto in Column 2, which is trustee of the reserve referred to in Column 3 of the Schedule.

TONY KELLY, M.L.C., Minister for Lands

SCHEDULE

Column 1Column 2LandsBarellanAdministrationShowgroundMinisterialTrust.Corporation.Trust.

Column 3 Reserve No.: 50481. Public purposes: Showground and racecourse. Noti ed: 20 January 1915. File No.: GH89 R 68/2.

For a term commencing the date of this notice.

MAITLAND OFFICE

Corner Newcastle Road and Banks Street (PO Box 6), East Maitland NSW 2323 Phone: (02) 4937 9306 Fax: (02) 4934 8417

NOTIFICATION OF CLOSING OF ROAD

IN pursuance of the provisions of the Roads Act 1993, the road hereunder described is closed and the land comprised therein ceases to be a public road and the rights of passage and access that previously existed in relation to the road are extinguished.

TONY KELLY, M.L.C., Minister for Lands

Description

Parish – Newcastle; County – Northumberland; Land District – Newcastle; Local Government Area – Newcastle

Road Closed: Lot 3, DP 1125941 at Carrington.

File No.: 09/10245.

Note: On closing, the land within Lot 3, DP 1125941 will remain vested in the Crown as Crown Land.

NOTIFICATION OF CLOSING OF PUBLIC ROAD

IN pursuance of the provisions of the Roads Act 1993, the road hereunder described is closed and the land comprised therein ceases to be a public road and the rights of passage and access that previously existed in relation to the road are extinguished. On road closing, title to the land comprising the former public road vests in the body speci ed in the Schedule hereunder.

> TONY KELLY, M.L.C., Minister for Lands

Description

Parish – Martindale; County – Hunter; Land District – Muswellbrook; L.G.A. – Muswellbrook

Road Closed: Lot 1, DP 1142431 (not being land under the Real Property Act).

File No.: 08/10409.

Schedule

On closing, the land within Lot 1, DP 1142431 remains vested in the State of New South Wales as Crown Land.

MOREE OFFICE Frome Street (PO Box 388), Moree NSW 2400 Phone: (02) 6750 6400 Fax: (02) 6752 1707

Column 1

Crown Lands Reserve Trust.

APPOINTMENT OF TRUST BOARD MEMBERS

PURSUANT to section 93 of the Crown Lands Act 1989, the persons whose names are speci ed in Column 1 of the Schedule hereunder, are appointed for the terms of of ce speci ed, as members of the trust board for the reserve trust speci ed opposite thereto in Column 2, which has been established and appointed as trustee of the reserve referred to opposite thereto in Column 3 of the Schedule.

> TONY KELLY, M.L.C., Minister for Lands

SCHEDULE

Column 1 Column 2 David Kenneth Gravesend SCHOUTEN Recreation (re-appointment), Reserve Trust. Joel Robert DALEY (re-appointment), Janelle DALEY (new member), Geoffrey William **STANBOROUGH** (new member), Belinda Jane BARWICK (new member), Kenneth Clyde BELL (re-appointment), Neil Anthony DALEY (re-appointment).

Column 3 Reserve No.: 81241. Public Purpose: Public recreation. Noti ed: 21 November 1958. File No.: ME81 R 57/2.

APPOINTMENT OF RESERVE TRUST AS TRUSTEE OF A RESERVE

PURSUANT to section 92(1) of the Crown Lands Act 1989, the reserve trust speci ed in Column 1 of the Schedule hereunder, is appointed as trustee of the part of the reserve speci ed opposite thereto in Column 2 of the Schedule.

> TONY KELLY, M.L.C., Minister for Lands

SCHEDULE

Column 2

Part Reserve No. 29608 for the public purpose of travelling stock, noti ed in the New South Wales Government Gazette of 15 July 1899, being an area of about 2.12 hectares and identi ed by Lots 336, 337 and 338, DP 822887, Parish of Bingara, County of Murchison. File No.: ME85 R 13.

Term of Of ce

For a term commencing 15 October 2009 and expiring 14 October 2014.

NOWRA OFFICE 5 O'Keefe Avenue (PO Box 309), Nowra NSW 2541 Phone: (02) 4428 9100 Fax: (02) 4421 2172

NOTIFICATION OF CLOSING OF ROAD

IN pursuance of the provisions of the Roads Act 1993, the road hereunder described is closed and the land comprised therein ceases to be public road and the rights of passage and access that previously existed in relation to the road are extinguished. On road closing, title to the land comprising the former public road vests in the body speci ed in the Schedule hereunder.

> TONY KELLY, M.L.C., Minister for Lands

Description

Parish – Bunberra; County – Camden; Land District – Nowra; Local Government Area – Shoalhaven

Road Closed: Lot 1, DP 1140091 at Beaumont.

File No.: NA06 H 170.

Schedule

On closing, the lands within Lot 1, DP 1140091 remain vested in State of New South Wales as Crown Land.

Description

Parish – Yurramie; County – Auckland; Land District – Bega; Local Government Area – Bega Valley

Road Closed: Lot 1, DP 1143358 at Myrtle Mountain.

File No.: NA07 H 205.

Schedule

On closing, the lands within Lot 1, DP 1143358 remain vested in State of New South Wales as Crown Land.

ORANGE OFFICE 92 Kite Street (PO Box 2146), Orange NSW 2800 Phone: (02) 6391 4300 Fax: (02) 6362 3896

ERRATUM

IN the notice appearing in the New South Wales Government Gazette of the 11 September 2009, Folios 5037-5038, under the heading "Appointment of Trust Board Members" to the Spring Hill Recreation Ground Trust, the "Term of Of ce" stated in the noti cation should be amended to the following: "For a term commencing this day and expiring 30 June 2013".

File No.: OE80 R 178/4.

TONY KELLY, M.L.C., Minister for Lands

ERRATUM

IN the notice appearing in the New South Wales Government Gazette of 5 June 2009, Folio 2557, under the heading "Appointment of Trust Board Members" to the Lowther War Memorial Reserve Trust, the appointment of Ian Mileham LITCHFIELD is hereby withdrawn. Ian Mileham Litch eld was previously appointed in the New South Wales Government Gazette of 8 February 2008, for a term commencing 21 March 2008 and expiring 20 March 2013.

File No.: OE80 R 300/2.

TONY KELLY, M.L.C., Minister for Lands

APPOINTMENT OF TRUST BOARD MEMBERS

PURSUANT to section 93 of the Crown Lands Act 1989, the persons whose names are speci ed in Column 1 of the Schedules hereunder, are appointed for the terms of of ce speci ed, as members of the trust board for the reserve trust speci ed opposite thereto in Column 2, which has been established and appointed as trustee of the reserve referred to opposite thereto in Column 3 of the Schedules.

> TONY KELLY, M.L.C., Minister for Lands

SCHEDULE 1

Column 1 Column 2 Ferntree Gully Margaret TURTON Reserve Trust. (new member), Mark Norman DICKSON (new member). Richard SIMSHAUSER (new member). Malcolm Paul STOKES (re-appointment), Hessel SAUNDERS (re-appointment), Theo CORNELISSEN (re-appointment).

Column 3 Reserve No.: 190113. Public Purpose: Environmental protection. Noti ed: 19 August 1994. File No.: OE94 R 7.

SCHEDULE 2

Column 1 Column 2 Stephen Harry Black Springs BUTTERFIELD Public Hall Trust. (new member). Lvnne Roslvn BUTTERFIELD (new member), Fay Jean RYAN (new member).

Column 3 Reserve No.: 86679. Public Purpose: Public hall. Noti ed: 5 April 1968. File No.: OE81 R 83/2.

Term of Of ce

For a term commencing the date of this notice and expiring 22 October 2014.

SCHEDULE 3

Column 1	Column 2	Column 3
Anthony	Sunny Corner	Dedication No.: 590103.
GORDON	Historic Reserve	Public Purpose: Public
(re-appointment),	Trust.	recreation.
Stanley Richard		Noti ed: 13 November 1894.
KOWALSKI		
(re-appointment),		Reserve No.: 91075.
Elizabeth Dale BR	ENNAN	Public Purpose: Preservation
(new member),		of historical sites and
Judy LANAGAN		buildings.
(new member),		Noti ed: 17 March 1978.
Iris May COLLINS	8	
(re-appointment).		Reserve No.: 91074.
· · · · · ·		Public Purpose: Preservation

of native ora and fauna. Noti ed: 17 March 1978.

Reserve No.: 83124. Public Purpose: Public hall. Noti ed: 14 April 1961. File No.: OE81 R 77/3.

Term of Of ce

For a term commencing the date of this notice and expiring 22 October 2014.

SCHEDULE 4

Column 1 Column 2 Kevin Lachlan Tarana Public WEBB Recreation (new member). Reserve Trust. Graham Donald FLETCHER (new member), Carol Fay SHAW (new member).

Column 3 Reserve No.: 60138. Public Purpose: Public recreation. Noti ed: 25 November 1927. File No.: OE80 R 17113.

Term of Of ce

For a term commencing the date of this notice and expiring 22 October 2014.

Term of Of ce

For a term commencing 23 October 2009 and expiring 22 October 2014.

REVOCATION OF RESERVATION OF CROWN LAND

PURSUANT to section 90 of the Crown Lands Act 1989, the reservation of Crown Land speci ed in Column 1 of the Schedule hereunder, is revoked to the extent speci ed opposite thereto in Column 2 of the Schedule.

> TONY KELLY, M.L.C., Minister for Lands

SCHEDULE

Column 1

Land District: Orange. Local Government Area: Cabonne Council. Locality: Lewis Ponds Lower. Reserve No.: 78987. Public Purpose: Public recreation. Noti ed: 19 October 1956. File No.: OE79 H 48. *Column 2* The whole being Lot 110, DP No. 750418, Parish Worcester, County Bathurst and Lot 98, DP No. 750418, Parish Worcester, County Bathurst, of an area of 3.743 hectares.

SYDNEY METROPOLITAN OFFICE Level 12, Macquarie Tower, 10 Valentine Avenue, Parramatta 2150 (PO Box 3935, Parramatta NSW 2124) Phone: (02) 8836 5300 Fax: (02) 8836 5365

ERRATUM

IN the notification appearing in the *New South Wales Government Gazette* of the 16 October 2009, Folio 5422, under the heading "Noti cation of Closing of Roads" delete "DP 114339" and replaced with "DP 1143391".

File No.: 09/00424.

TONY KELLY, M.L.C., Minister for Lands

TAMWORTH OFFICE 25-27 Fitzroy Street (PO Box 535), Tamworth NSW 2340 Phone: (02) 6764 5100 Fax: (02) 6766 3805

NOTIFICATION OF CLOSING OF A ROAD

IN pursuance to the provisions of the Roads Act 1993, the road hereunder speci ed is closed and the land comprised therein ceases to be a public road and the rights of passage and access that previously existed in relation to the road are extinguished.

TONY KELLY, M.L.C., Minister for Lands

Description

Locality – Warrah Creek; Land District – Liverpool Plains; L.G.A. – Liverpool Plains

Road Closed: Lots 1 and 2 in Deposited Plan 1142551, Parish Towarri, County Buckland.

File No.: TH05 H 232.

Note: On closing, title to the land comprised in Lots 1 and 2 will remain vested in the State of New South Wales as Crown Land.

Description

Locality – Halls Creek; Land District – Tamworth; L.G.A. – Tamworth Regional

Road Closed: Lot 1 in Deposited Plan 1142203, Parish Halloran, County Darling.

File No.: TH05 H 171.

Note: On closing, title to the land comprised in Lot 1 will remain vested in the State of New South Wales as Crown Land.

ROADS ACT 1993

ORDER

Transfer of Crown Road to Council

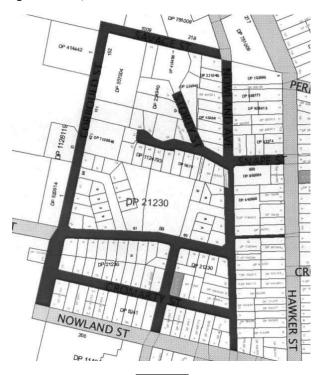
IN pursuance of provisions of section 151, Roads Act 1993, the Crown public roads speci ed in Schedule 1 are transferred to the Roads Authority speci ed in Schedule 2 hereunder, as from the date of publication of this notice and as from that date, the roads speci ed in Schedule 1 cease to be Crown public road.

TONY KELLY, M.L.C., Minister for Lands

SCHEDULE 1

Parish – Quirindi; County – Buckland; Land District – Quirindi; L.G.A. – Liverpool Plains

Crown public roads known locally as Corbould Street, Munro Street, Cromarty Street, Collarene Road, Savage Street, Storey Street, Nowland Avenue, Snape Street and Crown public road north Lot 12, DP 1124944 and Lot 1, DP 367469 (being the highlighted section shown on the diagram below).



SCHEDULE 2

Roads Authority: Liverpool Plains Shire Council. File No.: 09/08727.

TAREE OFFICE 98 Victoria Street (PO Box 440), Taree NSW 2430 Phone: (02) 6591 3500 Fax: (02) 6552 2816

NOTIFICATION OF CLOSING OF ROAD

IN pursuance of the provisions of the Roads Act 1993, the road hereunder described is closed and the land comprised therein ceases to be a public road and the rights of passage and access that previously existed in relation to the road are extinguished. On road closing, title to the land comprising the former public road vests in the body speci ed in the Schedule hereunder.

> TONY KELLY, M.L.C., Minister for Lands

Description

Land District – Gloucester; L.G.A. – Gloucester

Road Closed: Lots 1-3, DP 1140317 at Moppy, Parish Wawgan, County Gloucester.

File No.: TE05 H 128.

Schedule

On closing, the land within Lots 1-3, DP 1140317 remains vested in the State of New South Wales as Crown Land.

ESTABLISHMENT OF RESERVE TRUST AND APPOINTMENT OF CORPORATION TO MANAGE THE RESERVE TRUST

PURSUANT to sections 92 (1) and 95 of the Crown Lands Act 1989, the reserve trusts speci ed in Column 1 hereunder, is established under the name stated in that Column and is appointed as trustee of the reserves speci ed thereto in Column 3 and the corporation speci ed in Column 2 hereunder, is appointed to manage the affairs of the reserve trusts speci ed in Column 1 of the Schedules.

> TONY KELLY, M.L.C., Minister for Lands

SCHEDULE 1

Column 1 Column 2 Gloucester Shire Gloryvale Camping Reserve Council. (R87223) Trust.

Column 3 Reserve No.: 87223. Public Purpose: Resting

place. Noti ed: 20 June 1969. File No.: TE87 R 31.

SCHEDULE 2

Column 1 Column 2 Bretti Camping Gloucester Shire Reserve (R89537) Council. Trust

Column 3 Reserve No · 89537 Public Purpose: Public recreation. Noti ed: 8 August 1975. File No.: TE80 R 265.

SCHEDULE 3

Column 2

Gloucester Shire

Column 1 Copeland Camping Reserve Council.

(R89375) Trust.

Column 3 Reserve No.: 89375. Public Purpose: Public recreation. Noti ed: 14 February 1975. File No.: TE83 R 5.

WESTERN REGION OFFICE 45 Wingewarra Street (PO Box 1840), Dubbo NSW 2830 Phone: (02) 6883 5400 Fax: (02) 6884 2067

REVOCATION OF RESERVATION OF CROWN LAND

IN pursuance of section 61A of the Commons Management Act 1989, the setting aside of Crown Land speci ed in Column 1 of the Schedules hereunder, to the extent speci ed opposite thereto in Column 2 of the Schedules.

> TONY KELLY, M.L.C., Minister for Lands

SCHEDULE 1

Column 1

Reserve No.: 2421.

That part within Lot 1, DP Purpose: Temporary common. 1141672 for an area of 15.41 hectares.

Noti ed: 4 September 1886. Locality: Broken Hill. Parish: Picton. County: Yancowinna. File No.: 09/02419.

SCHEDULE 2

Column 1

Column 2

Column 2

Reserve No.: 23158. Purpose: Temporary common. and 4, DP 1141672 for an Noti ed: 8 November 1895. Locality: Broken Hill. Parishes: Picton and Bolaira. County: Yancowinna. File No.: 09/02419.

Those parts within Lots 1, 3 area of 13.87 hectares.

SCHEDULE 3

Column 1

County: Menindee.

File No.: 09/02419.

Reserve No.: 3. Noti ed: 17 April 1886. Locality: Menindee. Parish: Perry.

Column 2

That part within Lot 62, DP Purpose: Temporary common. 1141672 for an area of 8.61 hectares.

DEDICATION OF CROWN LAND AS PUBLIC ROAD

PURSUANT to section 12 of the Roads Act 1993, the Crown Land described hereunder is, from the date of publication of this notice, dedicated as public road. The public road hereby dedicated is declared not to be Crown road within the meaning of the Roads Act 1993.

> TONY KELLY, M.L.C., Minister for Lands

Description

Counties of Yancowinna, Tandora, Menindee and Windever; Administrative District of Broken Hill; L.G.A. of Unincorporated Area, Broken Hill and Central Darling

Lot 1, DP 1141672; Lot 3, DP 1141672; Lot 4, DP 1141672; Lot 16, DP 1141672; Lot 24, DP 1141672; Lot 30, DP 1141672; Lot 45, DP 1141672; Lot 46, DP 1141672; Lot 47, DP 1141672; Lot 48, DP 1141672; Lot 52, DP 1141672; Lot 62, DP 1141672 and Lot 63, DP 1141672.

Note: Affected parts of Crown Reserves 35035, 36623, 88472 and 1013810 are hereby revoked.

File No.: 09/2419.

RURAL LANDS PROTECTION ACT 1998

I, ANTHONY BERNARD KELLY, being the Minister administering the Crown Lands Act 1989, do hereby order that pursuant to section 129 of the Rural Lands Protection Act 1998, the establishment of the stock watering place (SWP) speci ed in Column 1 of the Schedule hereunder, is revoked to the extent speci ed opposite thereto in Column 2 of the Schedule.

> TONY KELLY, M.L.C., Minister for Lands

SCHEDULE

Column 1

Stock Watering Place No.: 437. Gazetted: 8 February 1904. Locality: Menindee. Administrative District: Broken Hill. Parish: Kars. County: Tandora. File No.: 09/02419.

Column 2

That part within Lot 24, DP 1141672 for an area of 9.191 hectares.

Department of Planning

ENVIRONMENTAL PLANNING AND ASSESSMENT ACT 1979

Declaration

I, the Minister for Planning, under clause 276 of the Environmental Planning and Assessment Regulation 2000, declare the precincts referred to in the Schedule to be released for urban development.

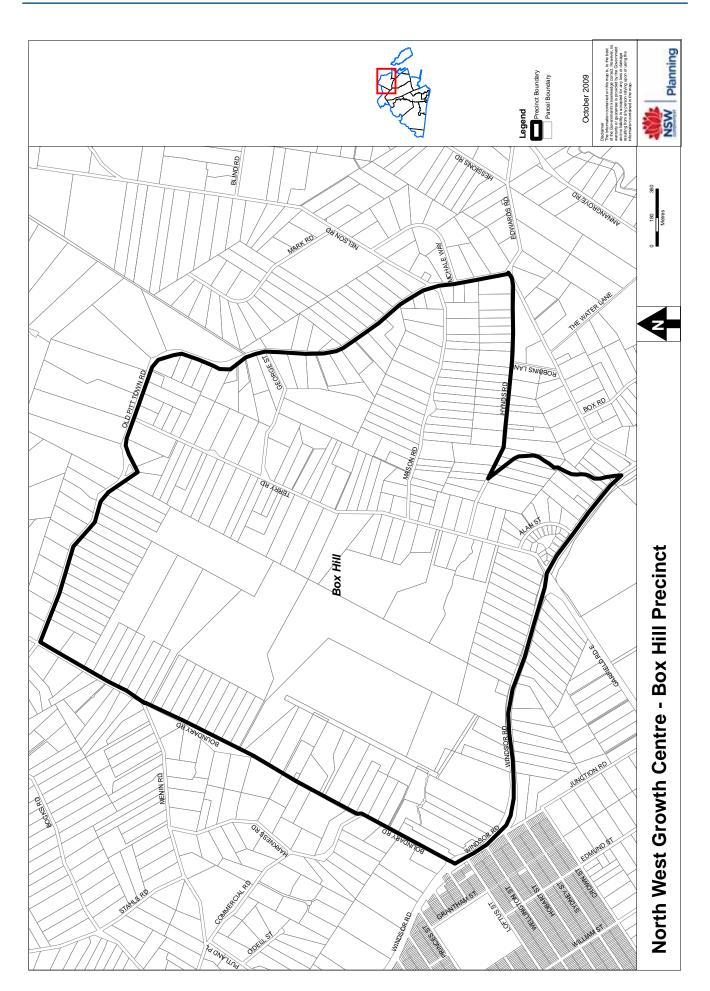
Dated at Sydney, 17th of October 2009.

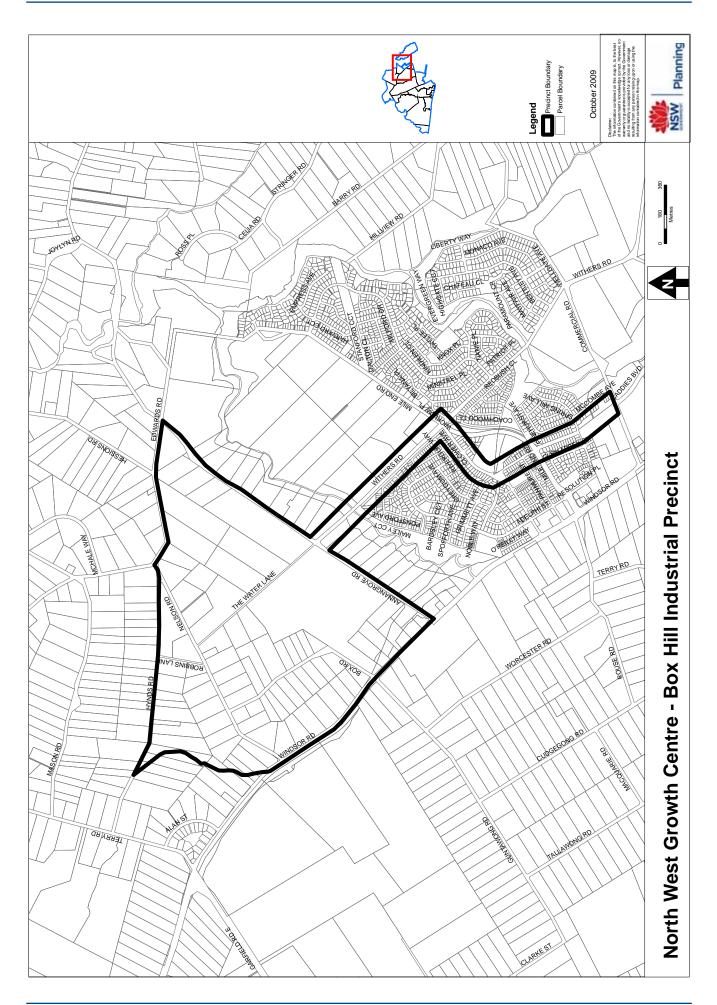
KRISTINA KENEALLY, M.P., Minister for Planning

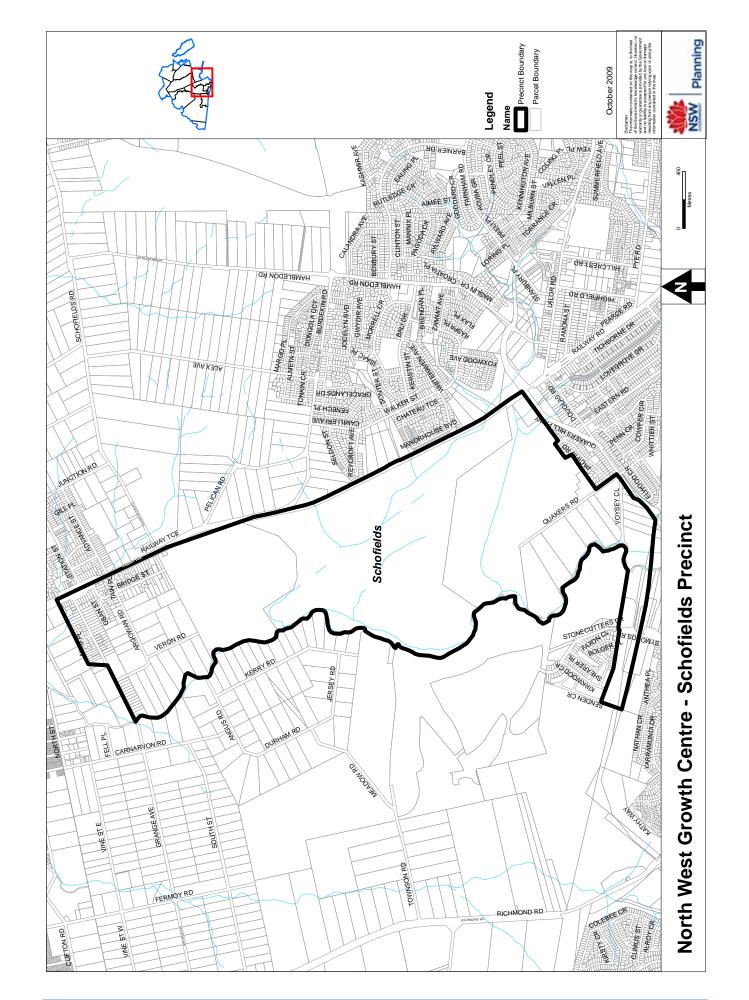
SCHEDULE

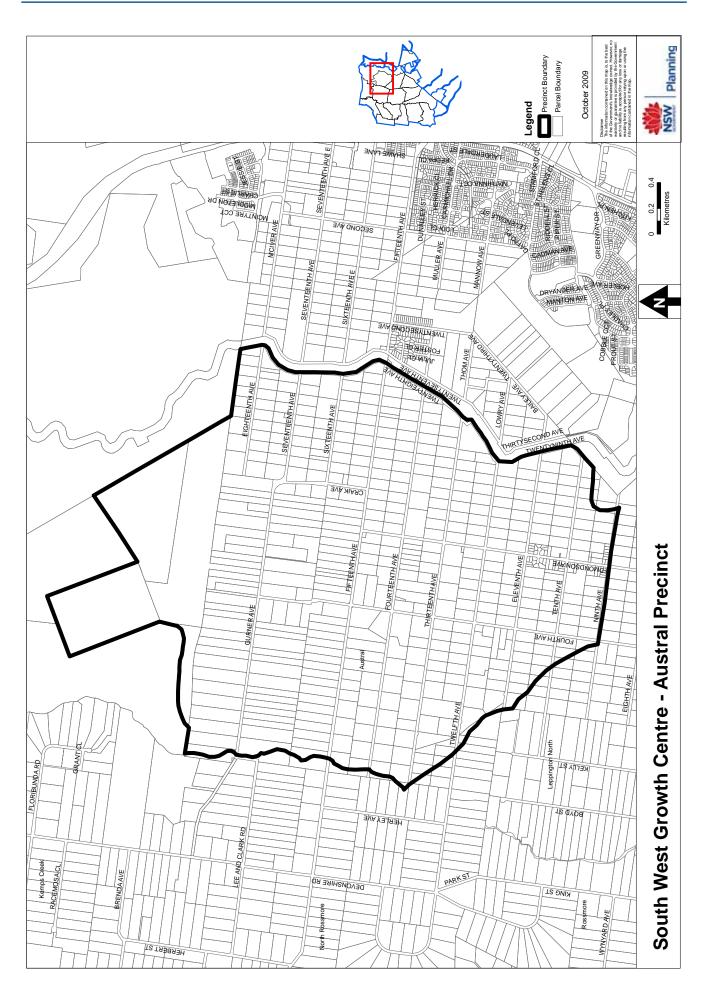
The precincts of the North West and South West Growth Centres shown on the maps edged in black held at the Department of Planning and marked:

North West Growth Centre – Box Hill Precinct North West Growth Centre – Box Hill Industrial Precinct North West Growth Centre – Scho elds Precinct South West Growth Centre – Austral Precinct South West Growth Centre – Leppington North Precinct

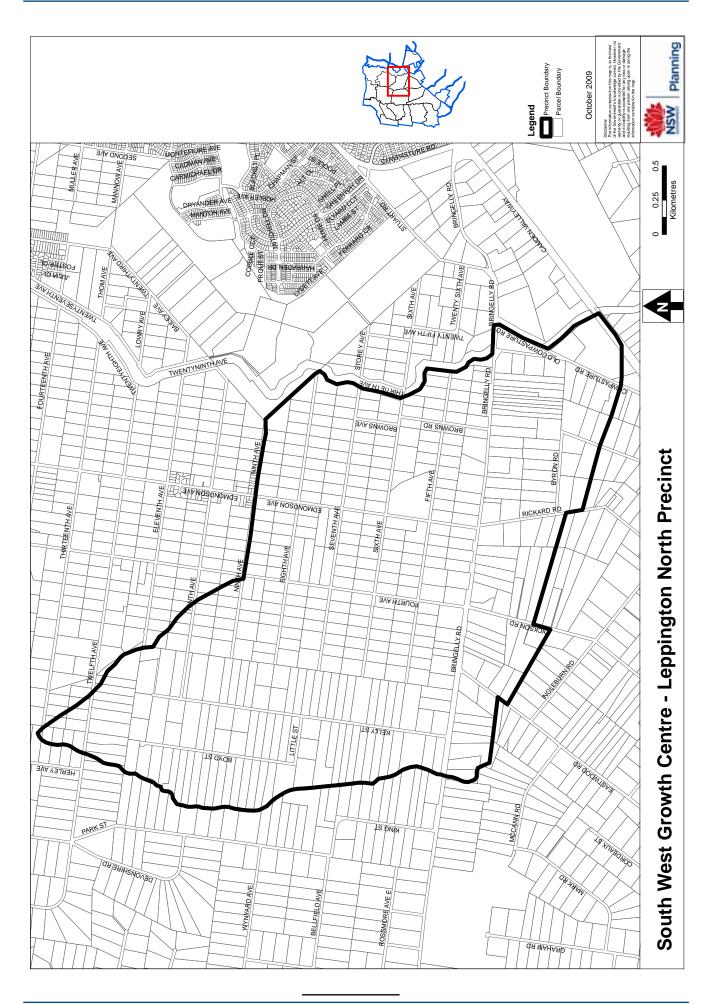








OFFICIAL NOTICES



Department of Primary Industries

FISHERIES MANAGEMENT ACT 1994

Section 228 Instrument of Delegation

I, BARRY BUFFIER, Acting Director-General of the Department of Industry and Investment, pursuant to section 228 of the Fisheries Management Act 1994, do by this instrument amend the instrument of delegation published in NSW Government Gazette No. 106 of 24 July 2009 at pages 4253 to 4307, by replacing any reference in that instrument to the position specified in Column 1 of the Schedule with a reference to the position specified opposite in Column 2 of the Schedule.

SCHEDULE

Column 1	Column 2
Executive Director, Fisheries, Compliance & Regional Relations	Principal Director, Fisheries & Compliance
Director, Fisheries Operations	Director, Fisheries Resource Management

Dated this 16th day of October 2009.

BARRY BUFFIER, Acting Director-General Department of Industry and Investment

FISHERIES MANAGEMENT ACT 1994

Section 8 Notification – Fishing Closure Ocean Waters Adjacent to the Clarence River

I, PAUL O'CONNOR, Principal Director, Fisheries & Compliance, with the delegated authority of the Minister for Primary Industries and the Director-General of the Department of Industry and Investment pursuant to sections 227 and 228 of the Fisheries Management Act 1994 ("the Act"), do by this notification pursuant to section 8 of the Act, prohibit the taking of all species of fish, by all endorsement holders in the Ocean Trawl Fishery, by the methods of fishing specified in Column 1 of the Schedule to this notification,

SCHEDULE

from the waters described opposite in Column 2 of that

Schedule.

Column 1	Column 2
Methods	Waters
Otter trawl net (prawns)	The whole of the waters within the area bounded by a line commencing at a point on the mean high water mark closest to 29°25.000'S and 153.21.848'E (east of the Iluka water tower), then generally south along the mean high water mark (and across the river entrance) to Angourie Point at 29°29.180'S and 153°22.200'E, then due east 0.5 nautical miles to a point 29°29.180'S and 153°22.720'E, then 0.7 nautical miles north to a point adjacent to Yamba Point at 29°26.480'S and 153°23.120'E, then to a point 0.6 nautical miles east of Iluka Breakwall at 29°25.600'S and 153°23.020'E, then generally north to a point at 29°25.000'S and 153°23.176'E, then due west to the point of commencement.

In this Schedule, latitude and longitude coordinates are in WGS84 datum.

The provisions of this fishing closure in respect of endorsement holders in the Ocean Trawl Fishery have effect despite any provisions in the Fisheries Management (Ocean Trawl Share Management Plan) Regulation 2006.

In this fishing closure, Ocean Trawl Fishery means the share management fishery of that name, as described in Schedule 1 to the Act.

This fishing closure is effective immediately until 18 November 2009 unless sooner amended or revoked, noting that this notification may be amended or revoked by way of a special supplement in the Government Gazette on any week day.

Dated this 21st day of October 2009.

PAUL O'CONNOR, Principal Director, Fisheries & Compliance Department of Industry and Investment

FISHERIES MANAGEMENT ACT 1994

Instrument of Appointment Industry Representative Members to the Aquaculture Research Advisory Committee

I, IAN MACDONALD MLC, Minister for Primary Industries, pursuant to section 157(4) of the Fisheries Management Act 1994 and clause 1 of Schedule 1 to the Fisheries Management (Aquaculture) Regulation 2007, appoint each person named in the Schedule as an industry representative member of the Aquaculture Research Advisory Committee commencing on 27 September 2009 for a term of three years.

Schedule

Name of member

Geoff Diemar Anthony Troup Ewan McAsh Michael Wright Milada Safarik

Dated this 13th day of October 2009.

IAN MACDONALD, M.L.C., Minister for Primary Industries

MINERAL RESOURCES

NOTICE is given that the following applications have been received:

EXPLORATION LICENCE APPLICATIONS

(T09-0013)

No. 3769, COALPAC PTY LIMITED (ACN 003 558 914), area of 18 square kilometres, for Group 9, dated 24 August, 2009. (Orange Mining Division).

(09-5736)

No. 3786, MONARO MINING N.L. (ACN 073 155 781), area of 4020 hectares, for Group 9, dated 21 September, 2009. (Singleton Mining Division).

(T09-0184)

No. 3799, AUSGOLD EXPLORATION PTY LTD (ACN 078 093 606), area of 86 units, for Group 1, dated 14 October, 2009. (Broken Hill Mining Division).

(T09-0185)

No. 3800, PANGAEA MINERALS PTY LIMITED (ACN 120 631 316), area of 105 units, for Group 1, dated 20 October, 2009. (Cobar Mining Division).

(T09-0186)

No. 3801, PANGAEA MINERALS PTY LIMITED (ACN 120 631 316), area of 136 units, for Group 1, dated 20 October, 2009. (Cobar Mining Division).

(T09-0187)

No. 3802, PANGAEA MINERALS PTY LIMITED (ACN 120 631 316), area of 100 units, for Group 1, dated 20 October, 2009. (Cobar Mining Division).

(T09-0188)

No. 3803, BLIGH RESOURCES PTY LTD (ACN 130 964 162), area of 38 units, for Group 1, dated 20 October, 2009. (Orange Mining Division).

(T09-0189)

No. 3804, PANGAEA MINERALS PTY LIMITED (ACN 120 631 316), area of 82 units, for Group 1, dated 20 October, 2009. (Cobar Mining Division).

(T09-0190)

No. 3805, BLIGH RESOURCES PTY LTD (ACN 130 964 162), area of 72 units, for Group 1, dated 20 October, 2009. (Orange Mining Division).

(T09-0191)

No. 3806, PANGAEA MINERALS PTY LIMITED (ACN 120 631 316), area of 117 units, for Group 1, dated 20 October, 2009. (Lightning Ridge Mining Division).

(T09-0192)

No. 3807, PANGAEA MINERALS PTY LIMITED (ACN 120 631 316), area of 122 units, for Group 1, dated 20 October, 2009. (Broken Hill Mining Division).

IAN MACDONALD, M.L.C., Minister for Mineral Resources

NOTICE is given that the following applications have been granted:

PETROLEUM APPLICATION

(T09-0001)

No. 40, now Petroleum Special Prospecting Authority No. 33, NSW GEO HELIUM PTY LTD (ACN 129 874 979), area of 135 blocks, for petroleum, dated 15 October, 2009, for a term until 15 October, 2010. (Cobar Mining Division). For exact location details refer to the Department's NSW State Map of Petroleum Titles.

IAN MACDONALD, M.L.C., Minister for Mineral Resources NOTICE is given that the following application has been withdrawn:

EXPLORATION LICENCE APPLICATION

(T09-0191)

No. 3806, PANGAEA MINERALS PTY LIMITED (ACN 120 631 316), County of Benarba, County of Denham and County of Finch, Map Sheets (8638, 8639). Withdrawal took effect on 20 October, 2009.

IAN MACDONALD, M.L.C., Minister for Mineral Resources

NOTICE is given that the following applications for renewal have been received:

(T03-0001)

Exploration Licence No. 6144, RIMFIRE PACIFIC MINING NL (ACN 006 911 744), area of 12 units. Application for renewal received 19 October, 2009.

(T03-0081)

Exploration Licence No. 6149, PEAK GOLD MINES PTY LIMITED (ACN 001 533 777), area of 8 units. Application for renewal received 15 October, 2009.

(05-216)

Exploration Licence No. 6469, CURRA ZEOLITE PTY LTD (ACN 109 804 739), area of 5 units. Application for renewal received 19 October, 2009.

(05-243)

Exploration Licence No. 6482, COBAR CONSOLIDATED RESOURCES LIMITED (ACN 118 684 576), area of 146 units. Application for renewal received 13 October, 2009.

(05-252)

Exploration Licence No. 6483, BIACIL HOLDINGS PTY LTD (ACN 114 218 549), area of 100 units. Application for renewal received 20 October, 2009.

(04-641)

Exploration Licence No. 6489, RESOURCE INVESTMENT GROUP PTY LTD (ACN 106 872 799), area of 49 units. Application for renewal received 19 October, 2009.

(07-178)

Exploration Licence No. 6914, TOU MINING PTY LTD (ACN 124 844 284), area of 38 units. Application for renewal received 16 October, 2009.

(07-203)

Exploration Licence No. 6917, TINAS GOLD EXPLORATION PTY LIMITED (ACN 063 779 420), area of 26 units. Application for renewal received 19 October, 2009.

(07-192)

Exploration Licence No. 6933, PANGAEA MINERALS PTY LIMITED (ACN 120 631 316), area of 19 units. Application for renewal received 19 October, 2009.

(07-193)

Exploration Licence No. 6936, SUNRISE MINERALS PTY LTD (ACN 122 063 129), area of 31 units. Application for renewal received 14 October, 2009.

(T07-0453)

Exploration Licence No. 6975, ILUKA RESOURCES LIMITED (ACN 008 675 018), area of 125 units. Application for renewal received 16 October, 2009.

IAN MACDONALD, M.L.C., Minister for Mineral Resources

RENEWAL OF CERTAIN AUTHORITIES

NOTICE is given that the following authorities have been renewed:

(T97-1201)

Exploration Licence No. 5323, NORTH MINING LIMITED (ACN 000 081 434), Counties of Ashburnham, Cunningham and Kennedy, Map Sheets (8431, 8531), area of 76 units, for a further term until 17 July, 2011. Renewal effective on and from 19 October, 2009.

(07-110)

Exploration Licence No. 6802, CLANCY EXPLORATION LIMITED (ACN 105 578 756), Counties of Clarendon and Wynyard, Map Sheets (8427, 8428), area of 24 units, for a further term until 6 June, 2011. Renewal effective on and from 15 October, 2009.

IAN MACDONALD, M.L.C., Minister for Mineral Resources

CANCELLATION OF AN AUTHORITY

NOTICE is given that the following application for cancellation has been received:

(07/235)

Exploration Licence No. 6944, WARATAH GOLD LIMITED (ACN 125 688 940), County of Bligh, Phillip and Wellington, Map Sheets (8733, 8833) area of 287 units.

Application for Cancellation received on 7 October 2009.

Roads and Traffic Authority

ROAD TRANSPORT (GENERAL) ACT 2005

Notice under the Road Transport (Mass, Loading and Access) Regulation 2005

BEGA VALLEY SHIRE COUNCIL, in pursuance of the Road Transport (Mass, Loading, Access) Regulation 2005, makes the amendment in the Schedule to the routes and areas previously speci ed on or in which 4.6 High Vehicles may be used.

Dated: 19 October 2009.

PETER TEGART, General Manager, Bega Valley Shire Council (by delegation from the Minister for Roads)

SCHEDULE

1. Citation

This Notice may be cited as the Bega Valley Shire Council 4.6 Metre High Vehicle Route Repeal Notice No. 1/2009.

2. Commencement

This Notice takes effect on the date of gazettal.

3. Amendment

The 4.6 high Vehicle Route Notice is amended by omitting the following from that Notice:

Туре	Road	Starting point	Finishing point
4.6m.	Wandella Road, Cobargo.	HW1 Princes Highway.	"Glenlivet" farm.
4.6m.Yowrie Road, Cobargo.Wandella Road.Motbey Ferguson Road.		Motbey Ferguson Road.	

OFFICIAL NOTICES

ROAD TRANSPORT (GENERAL) ACT 2005

Notice under Clause 20 of the Road Transport (Mass, Loading and Access) Regulation 2005

BEGA VALLEY SHIRE COUNCIL, in pursuance of Division 4 of Part 2 of the Road Transport (Mass, Loading, Access) Regulation 2005, by this Notice, specify the routes and areas on or in which 4.6 metre High Vehicles may be used subject to any requirements or conditions set out in the Schedule.

Dated: 19 October 2009.

PETER TEGART, General Manager, Bega Valley Shire Council (by delegation from the Minister for Roads)

SCHEDULE

1. Citation

This Notice may be cited as Bega Valley Shire Council 4.6 Metre High Vehicle Route Notice No. 2/2009.

2. Commencement

This Notice takes effect on the date of gazettal.

3. Effect

This Notice remains in force until 31st December 2012 unless it is amended or repealed earlier.

4. Application

This Notice applies to those 4.6 metre high vehicles which comply with Schedule 1 of the Road Transport (Mass, Loading and Access) Regulation 2005 and Schedule 2 of the Road Transport (Vehicle Registration) Regulation 2007.

5. Routes

Туре	Road Name	Starting Point	Finishing Point
4.6m.	Wandella Road, Cobargo.	HW1 Princes Highway.	Motbey Ferguson Road.
4.6m.Yowrie Road, Cobargo.Wandella Road."Glenlivet" farm.		"Glenlivet" farm.	

ROAD TRANSPORT (GENERAL) ACT 2005

Notice under the Roads Transport (Mass, Loading and Access) Regulation 2005

I, MICHAEL BUSHBY, Chief Executive of the Roads and Traffic Authority, in pursuance of the Road Transport (Mass, Loading, Access) Regulation 2005, by this Notice, specify the routes and areas on or in which 25 metre B-Doubles may be used subject to any requirements or conditions set out in the Schedule.

MICHAEL BUSHBY, Chief Executive, Roads and Traffic Authority

SCHEDULE

1. Citation

This Notice may be cited as the Roads and Traffic Authority B-Double Notice No. 24/2009.

2. Commencement

This Notice takes effect on the date of publication in the New South Wales Government Gazette.

3. Effect

This Notice remains in force until 30 September 2010 unless it is amended or repealed earlier.

4. Application

This Notice applies to those B-Double vehicles which comply with Schedule 1 of the Road Transport (Mass, Loading and Access) Regulation 2005 and Schedule 2 of the Road Transport (Vehicle Registration) Regulation 2007.

5. Routes

Туре	Road No	Road Name	Starting Point	Finishing Point
25.	HW10.	Sawtell Road southbound off-ramp, Boambee.	Pacific Highway.	Sawtell Road.
25.	HW10.	Sawtell Road southbound on-ramp, Boambee.	Sawtell Road.	Pacific Highway.
25.		Sawtell Road, Boambee.	Southbound on and off-ramp.	Lindsays Road.
25.		Lindsays Road, Boambee.	Sawtell Road.	Northbound on and off-ramp.
25.	HW10.	Lindsays Road northbound on-ramp, Boambee.	Lindsays Road.	Pacific Highway.
25.	HW10.	Lindsay Road northbound off-ramp.	Pacific Highway.	Lindsays Road.

ROAD TRANSPORT (GENERAL) ACT 2005

Notice under Road Transport (Mass, Loading and Access) Regulation 2005

I, Michael Bushby, Chief Executive, Roads and Traffic Authority of New South Wales, pursuant to Clause 25 of the *Road Transport (Mass, Loading and Access) Regulation 2005*, exempt the Class 3 vehicles speci ed in Part 2 of the Schedule to this Notice from the total mass limits speci ed in Clause 2(6)(a) and 2(6)(c), of Schedule 1 to the *Road Transport (Mass, Loading and Access) Regulation 2005*, subject to the conditions set out in the Schedule.

MICHAEL BUSHBY, Chief Executive Roads and Traffic Authority of New South Wales

SCHEDULE

PART 1 — PRELIMINARY

1.1 Citation

This Notice may be cited as the Metropolitan High Capacity Bus Mass Limit Exemption Notice 2009.

1.2 Commencement

This Notice takes effect from the date of publication in the NSW Government Gazette.

1.3 Repeal of Metropolitan High Capacity Bus Trial Mass Limit Exemption Notice 2008

The Metropolitan High Capacity Bus Trial Mass Limit Exemption Notice 2008 is repealed from the date of publication of this Notice.

1.4 Effect

This Notice remains in force until 1 September 2014 unless it is amended or repealed earlier or when a suitable pricing arrangement to recover the additional road wear becomes available.

1.5 Interpretation

- 1.5.1 Unless stated otherwise, words and expressions used in this Notice have the same meaning as those de ned in the Dictionary to the Road Transport (Mass, Loading and Access) Regulation 2005 (the **Regulation**).
- 1.5.2 Notes do not form part of this Notice.

PART 2 – APPLICATION

2.1 Application

- 2.1.1 This Notice applies to buses which are Class 3 vehicles operated by Sydney Buses as Metrobus Services on the metropolitan high capacity routes speci ed in Part 3 and that meet the mass limits in this Part.
- 2.1.2 Where the bus is a rigid ultra-low oor bus not longer than 14.5 metres that has a rear tandem axle group tted with single tyres on one axle and dual tyres on the other axle, the following mass limits:
 - (a) 6.5-tonnes on the front axle;
 - (b) 14.5-tonnes on the rear axle group; and
 - (c) 20.8 tonnes total when loaded.
- 2.1.3 Where the bus is an articulated ultra-low oor bus that has no axle groups and only three single axles, the following mass limits:
 - (a) 6-tonnes on the front axle;
 - (b) 9-tonnes on the central axle;
 - (c) 11.8 tonnes on the rear axle; and
 - (d) 26.8 tonnes total when loaded.

PART 3 – CONDITIONS AS TO OPERATION AND TRAVEL

3.1 Conditions as to Mass

2.1.4 The sum of the mass on the axle groups of an ultra-low oor bus to which this Notice applies must not exceed the total mass limit speci ed in Schedule 1 Clause 2(6)(a) and 2(6)(c) of the Regulation by more than 800kg.

3.2 Conditions as to Travel

3.2.1 Buses to which this Notice applies may operate only on the routes set out in following Tables.

Metropolitan High Capacity Bus Routes

Table 1

Route 10
William Street, Leichhardt (special only)
Marion Street, Leichhardt (terminus)
Foster Street, Leichhardt (special only)
Lords Road, Leichhardt (special only)
Flood Street, Leichhardt (special only)
right Norton Street, Leichhardt
left Parramatta Road, Leichhardt to Broadway
Broadway, Chippendale/Ultimo
George Street, Sydney
right Park Street, Sydney
right Castlereagh Street. Sydney
left Bathurst Street. Sydney
right Elizabeth Street, Sydney
left Liverpool Street, Sydney
Oxford Street, Darlinghurst
right Flinders Street, Darlinghurst
Anzac Parade, Moore Park to Maroubra Junction

Table 2

Route 20		
Southbound	Northbound (where differs)	
Campbell Street, Artarmon (terminus)		
left Reserve Road, Artarmon		
left Carlotta Street, Artarmon		
left Paci c Highway, Artarmon to North Sydney		
left Berry Street. North Sydney		
right Miller Street, North Sydney		
left Blue Street, North Sydney		
left Arthur Street, North Sydney	Miller Street, North Sydney	
right Mount Street, North Sydney	Blue Street, North Sydney	
right Brad eld Highway, Sydney Harbour Bridge	Paci c Highway. North Sydney	
York Street, Sydney	Clarence Street, Sydney (Druitt to Bridge)	
Clarence Street (Druitt Street to Harbour Bridge)		
left Druitt Street, Sydney		
Park Street, Sydney		
right Castlereagh Street, Sydney	Chalmers Street, Redfern to Sydney	
left Bathurst Street, Sydney	Redfern Street, Redfern	

Route 20	
Southbound	Northbound (where differs)
Elizabeth Street, Sydney to Redfern	
Chalmers Street, Redfern to Sydney	
Redfern Street, Redfern	
left Philip Street, Waterloo	
right Bourke Street, Waterloo	
left O'Dea Avenue, Waterloo	
right Joynton Avenue, Zetland	
right Epsom Road, Roseberry	
left Botany Road, Beacons eld to Mascot	
King Street, Mascot	
Sutherland Street, Mascot	
Wentworth Avenue, Mascot	

Table 3

Route 30		
Southbound	Northbound (where differs)	
Military Road, Spit Junction Mosman to Neutral Bay		
Falcon Street		
left Warringah Freeway		
Brad eld Highway, Harbour Bridge		
York Street, Sydney	Clarence Street, Sydney	
left Druitt Street, Sydney		
right George Street, Sydney		
Broadway		
left City Road, Chippendale		
King Street, Newtown		
right Enmore Road, Enmore to Marrickville		

Table 4

Route 40		
Southbound	Northbound (where differs)	
Help Street, Chatswood		
right Anderson Street, Chatswood		
left Victoria Avenue, Chatswood		
right Penshurst Street, North Willoughby		
left Mowbray Road, Willoughby		
right Willoughby Road, Willoughby to Crows Nest		
left Burlington Street, Crows Nest		

NEW SOUTH WALES GOVERNMENT GAZETTE No. 152

Route 40	
Southbound	Northbound (where differs)
right Alexander Street, Crows Nest	
left Paci c Highway, Crows Nest to North Sydney	
left Berry Street, North Sydney	
right Miller Street, North Sydney	
left Paci c Highway, North Sydney	
left Arthur Street. North Sydney	Miller Street, North Sydney
right Mount Street, North Sydney	Blue Street, North Sydney
left Brad eld Highway, Sydney Harbour Bridge	Paci c Highway, North Sydney
York Street, Sydney	Clarence Street, Sydney (Druitt to Bridge)
left Druitt Street, Sydney	
Park Street, Sydney	
right Castlereagh Street, Sydney	
left Bathurst Street, Sydney	
right Elizabeth Street, Sydney	
left Liverpool Street, Sydney	
right Oxford Street, Darlinghurst to Bondi Junction	
left Newland Street, Bondi Junction	

Table 5

Route 50	
Eastbound	Westbound
Victoria Road, Drummoyne (Lyons Road) to Glebe Island	
Anzac Bridge, Western Distributor	
Druitt Street, Sydney	
Park Street, Sydney	
right Castlereagh Street, Sydney	
left Bathurst Street, Sydney	
right Elizabeth street, Sydney	
left Cleveland Street, Surry Hills	
right Anzac Parade, Moore Park	
left Alison Road, Randwick	
right Belmore Road, Randwick	Avoca Street, Randwick
Perouse Road, Randwick	

PART 4 – NOTICE NOT REQUIRED TO BE CARRIED

A copy of this Notice is not required to be carried in the driving compartment of a vehicle, operating under this Notice.

PART 5 – DEFINITIONS

"Ultra-low floor bus" means a bus that:

- (a) is equipped with a stairless entry, and
- (b) is designed to be accessible by wheelchairs, and
- (c) is licensed to carry standing passengers

"Class 3 vehicle" means a restricted access vehicle other than a Class 1 vehicle or a Class 2 vehicle.

ROADS ACT 1993

Notice of Dedication of Land as Public Road at Broken Hill in an Unincorporated Area of New South Wales

THE Roads and Traffic Authority of New South Wales, by its delegate, dedicates the land described in the schedule below as public road under section 10 of the Roads Act 1993.

T D Craig Manager, Compulsory Acquisition & Road Dedication Roads and Traffic Authority of New South Wales

SCHEDULE

ALL that piece or parcel of land situated in an unincorporated area of New South Wales, Parish of Bolaira and County of Yancowinna, shown as the area of 5 acres 0 roods 33 ¼ perches on the Plan marked "A" annexed to Transfer dealing J183761 registered at Land and Property Information, being the whole of the land resumed by the Commissioner for Main Roads by notification in Government Gazette No 111 dated 7 November 1958, folio 3410, being also part of Portion 51 in the said Parish and being also the whole of the land remaining in Certificate of Title Volume 4934 Folio 44.

Note: The land is limited to a depth of 50 feet below the surface.

(RTA Papers: FPP 8/63.110; RO 8/63.1111)

ROADS ACT 1993

LAND ACQUISITION (JUST TERMS COMPENSATION) ACT 1991

Notice of Compulsory Acquisition of Land at Green Point in Gosford City Council area

THE Roads and Traffic Authority of New South Wales by its delegate declares, with the approval of Her Excellency the Governor, that the land described in the schedule below is acquired by compulsory process under the provisions of the Land Acquisition (Just Terms Compensation) Act 1991 for the purposes of the Roads Act 1993.

T D Craig Manager, Compulsory Acquisition & Road Dedication Roads and Traffic Authority of New South Wales

SCHEDULE

ALL that piece or parcel of land situated in the Gosford City Council area, Parish of Kincumber and County of Northumberland, shown as Lot 25 Deposited Plan 1137337, being part of the land in Certificate of Title 2/239218, exclusive of any existing easements pertaining to the said Lot 25.

The land is said to be in the possession of Garry Martin Nicholson and Jennifer Anne Lee (registered proprietors) and National Australia Bank Limited (mortgagee).

(RTA Papers: 9M2119; RO 184.1992)

ROADS ACT 1993

Notice of Dedication of Land as Public Road at Lithgow in the Lithgow City Council area

THE Roads and Traffic Authority of New South Wales, by its delegate, dedicates the land described in the schedule below as public road under section 10 of the Roads Act 1993.

T D Craig Manager, Compulsory Acquisition & Road Dedication Roads and Traffic Authority of New South Wales

SCHEDULE

ALL that piece or parcel of land situated in the Lithgow City Council area, Parish of Marangaroo and County of Cook, shown as the area of 35 ½ square feet on the Plan marked "A" annexed to Transfer dealing G211135 registered at Land and Property Information, being part of Portion 2 in the said Parish and being also the whole of the land remaining in Certificate of Title Volume 6713 Folio 124.

(RTA Papers: FPP 5/258.1140)

ROADS ACT 1993

Order - Section 159

Establishment of Public Reserve at North Kiama in the Kiama Municipal Council area

THE Roads and Traffic Authority of New South Wales, by this order, under Section 159 of the Roads Act 1993, places the land described in the following schedule under the control of Kiama Municipal Council.

T D Craig Manager, Compulsory Acquisition & Road Dedication Roads and Traffic Authority of New South Wales

SCHEDULE

ALL those pieces or parcels of land situate in the Kiama Municipal Council area, Parish of Kiama and County of Camden, being Lots 2 to 5 inclusive Deposited Plan 1115452.

(RTA Papers: FPP 8M10284; RO 1/236.1387)

ROADS ACT 1993

Order - Section 46

Redeclaration of roads in the Corowa area in association with the opening of the Federation Bridge over the Murray River near Corowa

I, the Minister for Transport, pursuant to Section 46 of the Roads Act, by this Order:

- a) Vary the routes of Main Road No 86, 314 and 550 by revoking the existing declarations of Main Roads Nos 86, 314 and 550 and declaring as Main Roads Nos 86, 314 and 550, the roads described in the schedule below, and
- b) Revoke the declaration of Main Road No 250.

DAVID CAMPBELL MP MINISTER FOR TRANSPORT

SCHEDULE

CLASS, NAME and NUMBER	DESCRIPTION	Administrative Category
Main Road No 86	From the Victorian border via Federation Bridge over the Murray River northeast of Corowa, to the Riverina Highway (HW20) northeast of Corowa.	State
Main Road No 314	From the Corowa – Albury Road (MR86) at Corowa to the Victorian border via Mulwala Bridge over the Murray River, at Mulwala.	State
Main Road No 550From the Corowa – Mulwala Road (MR314) north of Mulwala via Barooga to the Newell Highway (HW17) at Tocumwal.		Regional

IAM 901533 SB

Department of Water and Energy

WATER ACT 1912

AN application for a part replacement licence under section 10 of the Water Act 1912, as amended, has been received from:

North Coast

Timothy James DOUGHERTY for a portable pump on Clarence River on Lots 20, 21, 39 and 76, all DP 752368, Parish Chauvel, County Drake, for irrigation (20 hectares). (part replacement of existing licence – additional 20ML allocation by way of permanent transfer). (Reference: 30SL067084).

K. & D. LESLIE PTY LTD for a pump on Youngmans Creek on Lot 1, DP 1081712, Parish Tuckombil, County Rous, for irrigation of 2 hectares (6ML) (new licence – water entitlement by way of permanent transfer). (Reference: 30SL067091).

Written objections to the application specifying the grounds thereof must be lodged with the NSW Of ce of Water, PO Box 796, Murwillumbah NSW 2484, within 28 days of the date of publication.

D. MILLING, Manager Licensing

Other Notices

APRENTICESHIP AND TRAINEESHIP ACT 2001

NOTICE is given of establishing a new Vocational Training Order for the recognised trade vocation of Wall and Ceiling Lining under Section 6 of the Apprenticeship and Traineeship Act 2001.

The Order speci es a number of matters relating to the required training for this vocation, including the term/s of training, probationary period/s, competency outcome/s and course/s of study to be undertaken.

The Order will take effect from the date of publication in the NSW Government Gazette.

A copy of the Order may be inspected at any State Training Services Regional Of ce of the Department of Education and Training or on the Internet at <u>http://apprenticeship.det.nsw.</u> <u>edu.au/html/cibs/432.htm</u>

ASSOCIATIONS INCORPORATION ACT 1984

Cancellation of Incorporation pursuant to Section 54

TAKE notice that the incorporation of the following associations is cancelled by this notice pursuant to section 54 of the Associations Incorporation Act 1984.

Cancellation is effective as at the date of gazettal.

- Awareness of Chemicals in Foods Incorporated INC9887306
- Christ is the Answer Christian Ministries Incorporated Y2936401
- CWG Action Australia Incorporated INC9876507
- Deaf and Hearing Impaired Association Incorporated Y1679201
- Dover Heights Saphardi Synagogue Incorporated INC9888086
- French Festivals and 14 July Incorporated INC9884426
- Grace Pilgrim Church Incorporated Y3050401
- Heritage Country Speedway Association Incorporated INC9879332
- International Girmit Congress Inc INC9881415
- Kyogle & Richmond Valley 2000 Incorporated INC9874709
- Maitland District Tenpin Bowling Association Incorporated – Y2257033
- Non Religious God Believers Incorporated INC9882408
- North Dorrigo Hall Committee Inc Y1171005
- Sydney Blind Cricket Association Incorporated INC9890794
- Sydney Bulgarian Eastern Orthodox Church, St. Ivan Rilskii Incorporated – Y3005112
- Trevor Loveday Ministries, Partners in Faith Incorporated - Y2184623
- Well of Miriam Ministries Inc INC9879240
- Women's Rugby New South Wales Incorporated INC9879557

- Australian Domestic Violence Association Incorporated - INC9884619
- Australian Industrial Resources Development Association Incorporated – Inc9888210
- Australian Society Of Medico-Legal Consultants Incorporated – INC9879448
- Bangladesh Community Welfare Association Incorporated INC9883659
- Business Swap Coffs Harbour Incorporated INC9891609
- Byron Youth Project Incorporated INC9874550
- C.O.G. Hosanna Christian Ministries Incorporated Y2218928
- Community Emergency Services Incorporated INC9886640
- Community Vocational Guidance Incorporated INC9886059
- Coonabarabran Aboriginal Men's Association Incorporated INC9885884
- Cumboogle Water Scheme Association Incorporated INC9874334

Elouera Boardriders Club Incorporated – INC9885032

- Filipino Club Australia Incorporated INC9884793
- Grif n Coffs Harbour Incorporated INC9884995
- Gundaroo Social Soccer Incorporated INC9881642
- Guru Ramdas Sikh Society of Hillston Incorporated INC9882367
- Iannuzzelli Ministries International Incorporated Y2221945
- The Iraqi Association for Education and Arts Inc INC9887038
- Jamberoo Outside School Hours Care Incorporated INC9882198
- Korean Swimming Federation of Australia Incorporated - INC9885034
- Lite Foundation Incorporated INC9876760
- Litigation Lawyers Incorporated INC9884906
- Raging Bull Multisport Club Incorporated INC9884912
- Risala Incorporated INC9884911
- Sapphire Coast Community Church Incorporated Y2281235
- Software Engineering Development Foundation (SEDF) Incorporated – Y2714621
- South Western Jaguars Sports Club Incorporated INC9885036
- Transformation Ministry Sydney, Australia Incorporated INC9885069
- Tribesmans Collective Incorporated INC9885021
- 2CV Club Australia Incorporated INC9884991
- The Vanessa Grant School Support Association Incorporated – INC9877313
- Wahine Boardriders Club Incorporated INC9884972
- Women's Apex Club of Albury Wodonga Incorporated Y2462818

- Ukrainian Bandura Society (N.S.W.) Incorporated INC9883133
- Kiev Oblast New South Wales Art Society Incorporated – INC9883134
- Ukraine New South Wales Aviation Society Incorporated INC9883136
- Kiev Oblast New South Wales Literature Society Incorporated – INC9883137
- Kiev Oblast New South Wales Music Society Incorporated – INC9883161
- Kiev Oblast New South Wales Tourist Society Incorporated – INC9883162

Dated: 19 October 2009.

ANTHONY DONOVAN, A/Manager, Financial Analysis, Registry of Co-operatives and Associations, NSW Fair Trading, Department of Services and Administration

GEOGRAPHICAL NAMES ACT 1966

PURSUANT to the provisions of section 8 of the Geographical Names Act 1966, the Geographical Names Board hereby noti es that it proposes to assign the names listed hereunder as geographical names.

Any person wishing to make comment upon these proposals may within one (1) month of the date of this notice, write to the Secretary of the Board with that comment.

to the Secretary of the B	oura with that commen
Proposed Name:	Apple Tree Gully
Designation:	Gully
L.G.A.:	Gosford
Parish:	Mangrove
County:	Northumberland
L.P.I. Map:	Mangrove
1:100,000 Map:	Gosford 9131
Reference:	GNB 5379
Proposed Name:	Platypus Creek
Designation:	Creek
L.G.A.:	Gosford
Parish:	Narara
County:	Northumberland
L.P.I. Map:	Wyong
1:100,000 Map:	Gosford 9131
Reference:	GNB 5379
Proposed Name:	Moppity Creek
Designation:	Creek
L.G.A.:	Gosford
Parish:	Narara
County:	Northumberland
L.P.I. Map:	Mangrove
1:100,000 Map:	Gosford 9131
Reference:	GNB 5379
Proposed Name:	Willbrook Creek
Designation:	Creek
L.G.A.:	Gosford
Parish:	Narara
County:	Northumberland
L.P.I. Map:	Mangrove
1:100,000 Map:	Gosford 9131
Reference:	GNB 5379

Any person wishing to make comment upon this proposal may, prior to 23 November 2009, write to the Secretary of the Board with that comment.

The position and extent for these features are recorded and shown within the Geographical Names Register of New South Wales. This information can be accessed through the Board's Website at www.gnb.nsw.gov.au

Submissions made in accordance with Section 9 of the Geographical Names Act 1966 maybe subject to a Freedom of Information application GNB 5379.

WARWICK WATKINS, Chairperson

Geographical Names Board, PO Box 143, Bathurst NSW 2795

PRACTICE NOTE DC (CIVIL) NO. 2

Case Management in the Commercial List

THIS Practice Note is hereby rescinded.

Dated 21 October 2009.

The Hon. Justice R.O. BLANCH, A.M., Chief Judge

STATE OWNED CORPORATIONS ACT 1989

Direction under Section 20N

TO: Dr Thomas Parry AM Chairman of the Board Sydney Water Corporation

I, Phillip Costa, MP, Minister for Water, with the approval of the Treasurer, hereby direct Sydney Water Corporation to:

• Extend the Hawkesbury Heights and Yellow Rock service area to include non urban residential properties along Singles Ridge Road and Heather Glen Roads, Yellow Rock.

Reasons:

The Priority Sewerage Program provides improved sewerage services to villages in environmentally sensitive areas. These areas are typically near drinking water catchments, rivers, beaches or national parks. The program provides important environmental and social bene ts.

A signi cant number of on site systems fail to meet community expectations for public health protection and environmental standards. The Priority Sewerage Program eliminates these failing systems.

Yellow Rock predominantly drains to the east through Yellomundee Regional Park to the Nepean River at Castlereagh. A small portion of the suburb drains west to a tributary of Frasers Creek. Frasers Creek discharges to the Nepean River to the north of Yellow Rock. There are a number of natural drainage lines emanating from the residential area. These areas drain directly to the Nepean River through Yellomundee Regional Park. Due to the steep slopes, run-off is high. I am satis ed that these are exceptional circumstances that render it necessary to give the direction in the public interest.

Dated: 24 September 2009.

PHILLIP COSTA, M.P., Minister for Water

TRANSPORT ADMINISTRATION ACT 1988

Land Acquisition (Just Terms Compensation) Act 1991

Notice of Rescission of Compulsory Acquisition of Land and interest in land in the Local Government Area of Liverpool

IN pursuance of the provisions of Section 31 of the Land Acquisition (Just Terms Compensation) Act 1991, Her Excellency the Governor with the advice of the Executive Council, does by this notice rescind the Acquisition Notice published in the Government Gazette No. 155 of 5 December 2008, on page 11843 so far as such notice pertains to the land described in the schedule below.

Dated this 8th day of October 2009.

ROB MASON, Chief Executive Of cer

SCHEDULE 1

(LAND)

All that piece or parcel of land situate at Glen eld in the Local Government Area of Liverpool, Parish of Minto, County of Cumberland and State of New South Wales, being Lot 1 in Deposited Plan 1129316 having an area of 7158 square metres or thereabouts and said to be in the possession of J.C. & F.W. Kennett Pty Limited.

All that piece or parcel of land situate at Glen eld in the Local Government Area of Liverpool, Parish of Minto, County of Cumberland and State of New South Wales, being Lot 2 in Deposited Plan 1129316 having an area of 1,673 hectares or thereabouts and said to be in the possession of Figela Pty Limited.

SCHEDULE 2

(INTEREST IN LAND)

Easement rights as described hereunder over the site described as:

All that piece or parcel of land situate at Glen eld in the Local Government Area of Liverpool, Parish of Minto, County of Cumberland and State of New South Wales, shown as '(A) PROPOSED EASEMENT FOR SUPPORT OR BATTER VARIABLE WIDTH' in Deposited Plan 1129316 and said to be in the possession of J.C. & F.W. Kennett Pty Limited and Figela Pty Limited.

TRANSPORT ADMINISTRATION ACT 1988

Land Acquisition (Just Terms Compensation) Act 1991

Notice of Compulsory Acquisition of Land and interest in land for the purposes of Rail Corporation New South Wales

RAIL CORPORATION NEW SOUTH WALES, with the approval of Her Excellency the Governor, declares that the land described in Schedule 1 hereto and the interest in land described in Schedule 2 hereto are acquired by compulsory process under the provisions of the Land Acquisition (Just Terms Compensation) Act 1991 for the purposes of Rail Corporation New South Wales, as authorised by the Transport Administration Act 1988 being for rail facilities in connection with the Southern Sydney Freight Line.

The Minister responsible for Rail Corporation New South Wales is satis ed that Rail Corporation New South Wales requires immediate vacant possession of the land described in the Schedule.

Dated this 8th day of October 2009.

ROB MASON, Chief Executive Of cer

SCHEDULE 1

(LAND)

All that piece or parcel of land situate at Glen eld in the Local Government Area of Liverpool, Parish of Minto, County of Cumberland and State of New South Wales, being Lot 101 in Deposited Plan 1143827 having an area of 2392 square metres or thereabouts and said to be in the possession of J.C. & F.W. Kennett Pty Limited.

All that piece or parcel of land situate at Glen eld in the Local Government Area of Liverpool, Parish of Minto, County of Cumberland and State of New South Wales, being Lot 102 in Deposited Plan 1143827 having an area of 1.14 hectares or thereabouts and said to be in the possession of Figela Pty Limited.

SCHEDULE 2

(INTEREST IN LAND)

Easement rights as described hereunder over the site described as:

All that piece or parcel of land situate at Glen eld in the Local Government Area of Liverpool, Parish of Minto, County of Cumberland and State of New South Wales, shown as '(D) PROPOSED EASEMENT FOR SUPPORT VARIABLE WIDTH' in Deposited Plan 1143827 and said to be in the possession of J.C. & F.W. Kennett Pty Limited and Figela Pty Limited.

EASEMENT RIGHTS

Easement For Support Variable Width Limited In Height

1. Full, free and unencumbered right for the Authority and each of its Authorised Users to have the land comprised in the Bene ted Land and all Improvements to be supported laterally, vertically and horizontally by the Burdened Land and, without limiting the foregoing, for the Authority and each of its Authorised Users to have all Improvements on the Bene ted Land from time to time supported laterally, vertically and horizontally by the Burdened Land, each by means of the existence on the Easement Site (and wholly within the Easement Site) of a Relevant Support.

- 2. For the purposes of this easement, the Owner of the Burdened Land covenants to not do or allow to be done any act or thing (including by using the Easement Site or permitting the Easement Site to be used in a manner or for a purpose) which will, does or is likely to:
 - (a) injure or damage the means of support of the Bene ted Land or the Improvements or in any way affect the ef ciency or effectiveness of that means of support; or
 - (b) otherwise affect the use of the Bene ted Land for the purposes of rail infrastructure facilities or for railway purposes generally, including the operation of rail infrastructure facilities and the safe, ef cient and effective operation of railway passenger or freight services.
- 3. For the avoidance of doubt, the Owner of the Burdened Land may use or permit the use of the Easement Site and the land or airspace above the Easement Site for the purpose of land lling operations, including the drilling of boreholes of diameter no greater than 300mm for the purposes of monitoring potential gas or contamination on the Burdened Land or the Easement Site or its migration to the Bene ted Land, provided that such use does not constitute a breach of paragraph 2.
- 4. Where the Owner of the Burdened Land is in breach of paragraphs 1, 2 or 3 or any Relevant Support falls into disrepair, the Authority and each of its Authorised Users may enter onto the Easement Site and the land or airspace above the Easement Site upon reasonable written notice to the Owner of the Burdened Land (or without such notice in the event of emergency) and do such things as may be necessary or desirable for the purpose of maintaining or repairing the Relevant Support or rectifying the breach.

In exercising the rights in this paragraph 4, the relevant person must:

- (a) do so in a manner which causes as little inconvenience as possible to the Owner of the Burdened Land and any Authorised User of the Burdened Land; and
- (b) make good, at its cost, any damage caused in the exercise of such rights.
- 5. In this easement, the following de nitions apply:
 - (a) **Authorised User** means a person who is lawfully entitled to do anything on or in relation to the Bene ted Land or the Burdened Land (as the case may be) or the Easement Site, or in relation to any activity on that land or the Easement Site, and includes any person with an estate or interest in possession in, or other right to enter onto, that land or the Easement Site and any employee, agent, contractor, lessee or licensee of the Authority from time to time.

- (b) Authority means Rail Corporation New South Wales as constituted from time to time, and includes its successors and assigns and any administrator of it or other person appointed by or on behalf of the New South Wales Government or any Minister of the New South Wales Government and any body in which it is merged or which as at the relevant time substantially ful ls the functions of it insofar as they relate to the subject matter of this easement and, for the purposes of this easement, includes its Authorised Users.
- (c) **Benefited Land** means the land comprised in folio identi ers 101/1143827 and 102/1143827 or, if the context permits, any part of it.
- (d) **Burdened Land** means the land comprised in folio identi ers 103/1143827 and 104/1143827 or, if the context permits, any part of it.
- (e) **Easement Site** means the area denoted (D) on Deposited Plan 1143827.
- (f) **Improvements** means all structures, infrastructure or other improvements erected on the Bene ted Land from time to time, and includes rail infrastructure facilities.
- (g) **Owner of the Burdened Land** means the owner, from time to time, of the Burdened Land and that person's successors and permitted assigns and every person who is at any time entitled to an estate or interest in the Burdened Land, including any freehold or leasehold estate or interest in possession in the Burdened Land or any part of the Burdened Land.
- (h) **Relevant Support** means any means of physical support for the Bene ted Land, including any earth batter.
- 6. The following rules of interpretation apply to this easement:
 - (a) "includes" in any form is not a word of limitation;
 - (b) one provision of this easement does not limit the effect of another;
 - (c) a reference to conduct includes any omission, statement or undertaking, whether or not in writing; and
 - (d) any provision of, or wording in, this easement which is unenforceable or partly unenforceable is, where possible, to be severed to the extent necessary to make the easement enforceable.

The name of the person empowered to release, vary or modify the Easement:

Rail Corporation New South Wales

PRIVATE ADVERTISEMENTS

COUNCIL NOTICES

FAIRFIELD CITY COUNCIL

Dedication of Land as a Public Road

Section 10, Roads Act 1993

PURSUANT to section 10 of the Roads Act 1993, Fair eld City Council gives notice that land held by it at Wetherill Park and known as Lot 2 in DP 1126007 (being part of the land in Folio Identi er Auto Consol 4485-192), is hereby dedicated as a public road. Dated: 23 October 2009. ALAN YOUNG, City Manager, Fair eld City Council, PO Box 21, Fair eld NSW 1860.

[4892]

GREAT LAKES COUNCIL

Section 162, Roads Act 1993

Roads (General) Regulation 2000

Naming of Roads

NOTICE is hereby given that Great Lakes Council, pursuant to the aforementioned Act and Regulation, has named the roads described hereunder:

Name

Nabiac.

Carmichael Place.

Description

The north-eastern section of what is currently named Clarkson Street, Nabiac (cul-de-sac end, commencing at the frontage of Lot A, DP 442580), is being renamed.

KEITH O'LEARY, General Manager, Great Lakes Council, Breese Parade, Forster NSW 2428.

[4893]

LAKE MACQUARIE CITY COUNCIL

Renaming of Roads

LAKE MACQUARIE CITY COUNCIL advises that in accordance with section 162.1 of the Roads Act 1993 and Part 2, Division 2, Clause 9, Roads Regulations 2008, it has renamed the following roads:

Location	Name
Part of Gosford Road, Awaba, commencing at the intersection of Cessnock Road and terminating at the intersection of Kilaben Street.	Kilaben Street.
Part of Kilaben Street, Awaba, commencing at the intersection of Wilton Road and terminating at	Darwin Street.

the intersection of Copeland Street.

No objections to the proposed names were received within the advertising period. BRIAN BELL, General Manager, Lake Macquarie City Council, Box 1906, Hunter Region Mail Centre NSW 2310.

NAMBUCCA SHIRE COUNCIL

Roads Regulation 2008

Naming of Public Roads

COUNCIL resolved to name the under mentioned roads as follows:

Location – Macksville	Name
Between West and Wallace Street fronting Station Street.	Provost Lane.
Between Mary and Matilda Streets.	Little Mary Lane.
Off Yarrawonga Street.	Centra Park Street.
Off Wallace Street.	Fairway Cove.

MICHAEL COULTER, General Manager, Nambucca Shire Council, PO Box 177, Macksville NSW 2447, www. nambucca.nsw.gov.au.

[4895]

ORANGE CITY COUNCIL

ERRATUM

THE following notice replaces one advertised on page 5446 of the *Government Gazette* dated 16 October 2009:

Roads Act 1993

Making of Road Widening Order

NOTICE is hereby given pursuant to section 25 of the Roads Act 1993 that the land described in the Schedule below is acquired for the purpose of road widening.

Lot 2, DP 1142713, Parish of Orange, County of Bathurst (not Part Lot 193, DP 75040, located on Huntley Road Orange as previously advertised on Friday, 16 October 2009.)

GARRY STYLES, General Manager, Orange City Council, PO Box 35, Orange NSW 2800, tel.: (02) 6393 8000, fax: (02) 6393 8199.

[4896]

SHOALHAVEN CITY COUNCIL

Section 10, Roads Act 1993

NOTICE of dedication of land as Public Road at St Georges Basin, in the City of Shoalhaven Council area. Shoalhaven City Council dedicates the land described in the Schedule below as public road under section 10 of the Roads Act 1993. R. D. PIGG, General Manager, Shoalhaven City Council, PO Box 42, Nowra NSW 2541. File 39717

SCHEDULE

Lot 3, Deposited Plan 785956 situated in the City of Shoalhaven, Parish of Wandandian, County of St Vincent.

[4897]

WINGECARRIBEE SHIRE COUNCIL

Local Government Act 1993

Land Acquisition (Just Terms Compensation) Act 1991

Notice of Compulsory Acquisition of Easement

THE Wingecarribee Shire Council declares, with the approval of Her Excellency the Governor, that the easements described in the Schedule below, excluding mines and deposits of minerals within the land, are acquired by compulsory process in accordance with the provisions of the Land Acquisition (Just Terms Compensation) Act 1991, for sewerage purposes.

Dated at Moss Vale, this 6th day of July 2009.

MIKE HYDE, General Manager

SCHEDULE

Interest in Land

Easement rights as described under the heading Council easements for sewer pipeline in the terms set out hereunder over the site shown in Deposited Plan 1115429 as '(A) PROPOSED EASEMENT FOR SEWER PIPELINE 5 WIDE AND VARIABLE' within Part of the bed of Mittagong rivulet within Lot 3 in DP 1012113 of Parish Mittagong (DP 751282) and Part of the bed of Mittagong Rivulet within Lot 3 in DP 1012113 of Parish Berrima (DP 751252).

Easement rights as described under the heading Pipeline in the terms set out hereunder over the site shown in Deposited Plan 1128831 as '(A) PROPOSED EASEMENT FOR SEWER PIPELINE 5 WIDE'.

Terms of Easement

Easement for Sewer Pipeline

FULL AND FREE right for the Body having the bene t of this easement (being a public or local authority) and every person authorised by it from time to time and at all times to pass and convey sewage in any quantities through the servient tenement TOGETHER WITH the right to use for the purpose of the easement any line of pipes (including works ancillary thereto) already laid within the servient tenement for the purposes of the passage and conveyance of such sewage or any pipe or pipes (including works ancillary thereto) in replacement, substitution or duplication therefor and where no such line of pipes exists to lay place and maintain a line of pipes of suf cient internal diameter (including works ancillary thereto) beneath the surface of the servient tenement AND TO lay place and maintain upon the surface of the servient tenement any works ancillary to the said line of pipes AND TOGETHER WITH the right for the Body having the bene t of this easement (being a public or local authority) and every person authorised by it

with any tools, implements, or machinery, necessary for the purposes, to enter upon the servient tenement and to remain there for any reasonable time for the purposes of laying, inspecting, cleansing, repairing, maintaining, or renewing such pipeline or any part thereof (including works ancillary thereto) AND for any of the aforesaid purposes to open the soil of the servient tenement to such extent as may be necessary PROVIDED THAT the Body having the bene t of this easement (being a public or local authority) and every person authorised by it will take all reasonable precautions to ensure as little disturbance as possible to the surface of the servient tenement and will restore that surface as nearly as practicable to its original condition.

[4898]

WYONG SHIRE COUNCIL

Part 2, Section 10, Roads Act 1993

NOTICE is given pursuant to Part 2, section 10 of the Roads Act 1993, that the land in the Schedule below is hereby dedicated as public road. K. YATES, General Manager, PO Box 20, Wyong NSW 2259.

SCHEDULE

Lot 551, DP 1130653, Evans Road, Noraville.

[4899]

WYONG SHIRE COUNCIL

Part 2, Section 10, Roads Act 1993

NOTICE is given pursuant to Part 2, section 10 of the Roads Act 1993, that the land in the Schedule below is hereby dedicated as public road. K. YATES, General Manager, PO Box 20, Wyong NSW 2259.

SCHEDULE

Lot 3, DP 1128288, Brush Road, Ourimbah.

[4900]

WYONG SHIRE COUNCIL

Part 2, Section 10, Roads Act 1993

NOTICE is given pursuant to Part 2, section 10 of the Roads Act 1993, that the land in the Schedule below is hereby dedicated as public road. K. YATES, General Manager, PO Box 20, Wyong NSW 2259.

SCHEDULE

Lot 2, DP 1132863, Passage Road, Bateau Bay.

[4901]

ISSN 0155-6320

Authorised to be printed DENIS H. HELM, Government Printer.