

Government Gazette OF THE STATE OF

NEW SOUTH WALES

Number 118

Friday, 1 October 2010

Published under authority by Government Advertising

LEGISLATION

Online notification of the making of statutory instruments

Week beginning 20 September 2010

THE following instruments were officially notified on the NSW legislation website (<u>www.legislation.nsw.gov.au</u>) on the dates indicated:

Proclamations commencing Acts

Commercial Arbitration Act 2010 No. 61 (2010-541) – published LW 24 September 2010

Parliamentary Electorates and Elections Amendment (Automatic Enrolment) Act 2009 No. 102 (2010-542) – published LW 24 September 2010

Regulations and other statutory instruments

<u>Commercial Vessels Legislation Amendment (Fees, Expenses and Charges) Regulation 2010</u> (2010-544) – published LW 24 September 2010

Environmental Planning and Assessment (Burwood Town Centre Planning Panel) Amendment Order 2010 (2010-545) – published LW 24 September 2010

<u>Management of Waters and Waterside Lands Amendment (Fees) Regulation 2010</u> (2010-546) – published LW 24 September 2010

<u>Marine Safety (General) Further Amendment (Fees) Regulation 2010</u> (2010-547) – published LW 24 September 2010

National Parks and Wildlife Amendment (Aboriginal Objects and Aboriginal Places) Regulation 2010 (2010-548) – published LW 24 September 2010

Order under section 17 (1) of the Civil Liability Act 2002 (2010-543) – published LW 24 September 2010

Parliamentary Electorates and Elections Amendment (Transitional Provisions) Regulation 2010 (2010-549) – published LW 24 September 2010

Environmental Planning Instruments

Liverpool Local Environmental Plan 2008 (Amendment No. 7) (2010-550) – published LW 24 September 2010

Maitland Local Environmental Plan 1993 (Amendment No. 104) (2010-551) – published LW 24 September 2010

Maitland Local Environmental Plan 1993 (Amendment No. 105) (2010-552) – published LW 24 September 2010

Penrith Local Environmental Plan 2010 (2010-540) – published LW 22 September 2010

Singleton Local Environmental Plan 1996 (Amendment No. 71) (2010-553) – published LW 24 September 2010

<u>Wingecarribee Local Environmental Plan 2010 (Amendment No. 1)</u> (2010-554) – published LW 24 September 2010

Assents to Acts

ACTS OF PARLIAMENT ASSENTED TO

Legislative Assembly Office, Sydney 28 September 2010

IT is hereby notified, for general information, that Her Excellency the Governor has, in the name and on behalf of Her Majesty, this day assented to the undermentioned Acts passed by the Legislative Assembly and Legislative Council of New South Wales in Parliament assembled, viz.:

Act No. 68 2010 – An Act to amend the Electronic Transactions Act 2000 and related legislation to make further provision in respect of electronic transactions. [Electronic Transactions Amendment Bill].

Act No. 69 2010 – An Act to amend the Evidence Act 1995 to make further provision with respect to the privilege against self-incrimination and the unavailability of witnesses; and for other purposes. [Evidence Amendment Bill].

Act No. 70 2010 – An Act to amend the Plant Diseases Act 1924 with respect to orders to prevent the introduction or spread of diseases and pests affecting plants or fruit; and for other purposes. [Plant Diseases Amendment Bill].

Act No. 71 2010 – An Act to amend various Acts to provide for the Information and Privacy Commission and the Information and Privacy Advisory Committee, and to make further provision with respect to privacy protection principles and the office, role, functions and staff of the Information Commissioner and the Privacy Commissioner. [Privacy and Government Information Legislation Amendment Bill].

Act No. 72 2010 – An Act to amend the Terrorism (Police Powers) Act 2002 as a consequence of a review carried out under section 36 of that Act. [Terrorism (Police Powers) Amendment Bill].

RUSSELL D. GROVE, PSM, Clerk of the Legislative Assembly

ACTS OF PARLIAMENT ASSENTED TO

Legislative Assembly Office, Sydney 29 September 2010

IT is hereby notified, for general information, that Her Excellency the Governor has, in the name and on behalf of Her Majesty, this day assented to the undermentioned Act passed by the Legislative Assembly and Legislative Council of New South Wales in Parliament assembled, viz.:

Act No. 73 2010—An Act in relation to assumed identities; to repeal the Law Enforcement and National Security (Assumed Identities) Act 1998; and for other purposes. [Law Enforcement and National Security (Assumed Identities) Bill]

RUSSELL D. GROVE, PSM, Clerk of the Legislative Assembly

Other Legislation



New South Wales

Notice of Final Determination

under the

Threatened Species Conservation Act 1995

The Scientific Committee established under the *Threatened Species Conservation Act 1995* has made a final determination to insert the following matter as a key threatening process under that Act and, accordingly, Schedule 3 to that Act is amended by inserting in alphabetical order:

Invasion of native plant communities by African Olive *Olea europaea* L. subsp. *cuspidata* (Wall ex G.Don Cirferri)

This Notice commences on the day on which it is published in the Gazette. Dated, this 19th day of September 2010.

Dr Richard Major Chairperson of the Scientific Committee

Copies of final determination and reasons

Copies of the final determination and the reasons for it are available to members of the public (free of charge) as follows:

- (a) on the Internet at www.environment.nsw.gov.au,
- (b) by contacting the Scientific Committee Unit, by post C/- Department of Environment, Climate Change and Water, PO Box 1967, Hurstville BC, 1481, by telephone (02) 9585 6940 or by facsimile (02) 9585 6989,
- (c) in person at the Department of Environment, Climate Change and Water Information Centre, Level 14, 59–61 Goulburn Street, Sydney.

s2010-360-25.d04

Page 1

Appointments

CASINO, LIQUOR AND GAMING CONTROL AUTHORITY ACT 2007

Communities NSW

Appointment of members to the Casino, Liquor and Gaming Control Authority

HER Excellency the Governor, with the advice of the Executive Council, has appointed the following persons under section 7(1)(b) of the Casino, Liquor and Gaming Control Authority Act 2007 as a part-time member of the Casino, Liquor and Gaming Control Authority for the period specified against the name of each person:

- 1. Sharryn Dawn Brownlee (13 October 2010 to 12 October 2012 inclusive)
- 2. Kenneth Maxwell Brown AM (6 March 2011 to 5 March 2013 inclusive)

KEVIN GREENE, M.P., Minister for Gaming and Racing Minister for Major Events Minister for Sport and Recreation

RURAL FIRES ACT 1997

Appointment of Member

Bush Fire Coordinating Committee

I, STEVE WHAN MP Minister for Emergency Services, in pursuance of section 47 (1) (l) of the Rural Fires Act 1997, appoint the following person as a Member of the Bush Fire Coordinating Committee:

Wendy Graham

for the remainder of the five-year period expiring on 1 March 2013.

STEVE WHAN, M.P., Minister for Emergency Services

Department of Industry and Investment

FISHERIES MANAGEMENT ACT 1994

FISHERIES MANAGEMENT (AQUACULTURE) REGULATION 2007

Notification under Clause 33 (4)

Proposed Tender of Aquaculture Leases in the Manning River, Wallis Lake, Port Stephens, Brisbane Water, Clyde River and Tuross Lake

INDUSTRY & INVESTMENT NSW (I&I NSW) is offering by public tender eighteen (18) areas of public water land in various estuaries in NSW, for the purpose of oyster aquaculture.

Lease No.	Lease Area (ha)	Estuary / Location	OISAS Status	GIS Survey Available
OL57/209	0.7301	Manning River	POAA	Yes
OL81/258	0.1818	Manning River	POAA	Yes
OL86/145	0.1719	Manning River	POAA	Yes
OL60/189	0.1673	Wallis Lake	POAA	Yes
OL79/040	4.0806	Port Stephens	POAA	Yes
OL96/043	0.3499	Port Stephens	POAA	Yes
AL01/028	2.0566	Port Stephens	POAA	Yes
AL10/006	1.3041	Port Stephens (formerly OL65/152-2)	POAA	No
OL68/196	2.4912	Brisbane Water	POAA	Yes
OL88/076	0.8369	Brisbane Water	POAA	Yes
OL96/022	0.6986	Brisbane Water	POAA	Yes
OL96/035	2.4395	Brisbane Water	POAA	Yes
OL98/013	0.8239	Brisbane Water	POAA	Yes
AL02/022	3.5261	Brisbane Water	POAA	Yes
AL09/008	0.6 (approx.)	Clyde River	Non-POAA	No
OL65/006	1.5159	Tuross Lake	POAA	Yes
OL74/164	0.7244	Tuross Lake	POAA	Yes
OL81/031	0.0773	Tuross Lake	POAA	Yes

Proposed oyster lease AL09/008 applies to an area of water which is not in a priority oyster aquaculture area (Non-POAA) under the NSW Oyster Industry Sustainable Aquaculture Strategy (OISAS). As such, the successful tenderer(s) of this lease will be required to obtain development consent from Council under Part 4 of the Environmental Planning and Assessment Act 1979.

An approved GIS survey is not available for proposed leases AL10/006 and AL09/008. The successful tenderer(s) will be required to obtain an approved survey, to be completed by a registered surveyor at the expense of the successful tenderer(s).

All tenders must be marked 'Confidential' and submitted to: Tender Box, Industry & Investment NSW, Locked Bag 1, Nelson Bay, NSW, 2315. A completed application form must be submitted for each lease tendered for. Tenders must be received at this address no later than 4:30 pm on Tuesday, 2 November 2010.

Any lease granted as a result of the tender will be subject to standard covenants and conditions of an aquaculture lease and aquaculture permit as prescribed under the Fisheries Management Act 1994, including payment of prescribed annual fees and charges. Lease rent is charged annually, currently at \$49 per hectare (excl. GST), which is subject to an annual Consumer Price Index adjustment. Tenure of a lease will be up to 15 years.

Leases will be tendered "as is" condition. Any existing improvements have not been valued and will become the responsibility of the leaseholder. A 'Request for Tender', which details the Terms and Conditions and other relevant information, can be obtained by contacting an Aquaculture Officer at the Port Stephens Fisheries Institute on (02) 4982 1232 or by visiting the department's website at www.dpi.nsw.gov.au.

BILL TALBOT, Director, Fisheries Conservation and Aquaculture, Industry & Investment NSW

MINERAL RESOURCES

NOTICE is given that the following applications have been received:

EXPLORATION LICENCE APPLICATIONS

(T10-0219)

No. 4083, OAKLAND RESOURCES PTY LTD (ACN 137 606 476), area of 61 units, for Group 1, dated 21 September 2010. (Orange Mining Division).

(T10-0220)

No. 4084, TOU MINING PTY LTD (ACN 124 844 284), area of 38 units, for Group 1, dated 22 September 2010. (Orange Mining Division).

(T10-0221)

No. 4085, ANTHONY GILBERT MARTIN, area of 100 units, for Group 1, dated 22 September 2010. (Sydney Mining Division).

(T10-0222)

No. 4086, MUMMULGUM EXPLORATION PTY LTD (ACN 146 381 875), area of 100 units, for Group 1 and Group 2, dated 24 September 2010. (Inverell Mining Division).

(T10-0223)

No. 4087, MUMMULGUM EXPLORATION PTY LTD (ACN 146 381 875), area of 100 units, for Group 1 and Group 2, dated 24 September 2010. (Coffs Harbour Mining Division).

(T10-0224)

No. 4088, MUMMULGUM EXPLORATION PTY LTD (ACN 146 381 875), area of 100 units, for Group 1 and Group 2, dated 24 September 2010. (Coffs Harbour Mining Division).

(T10-0225)

No. 4089, GEODISCOVERY PTY LTD (ACN 141324423), area of 9 units, for Group 1, dated 27 September 2010. (Orange Mining Division).

MINING LEASE APPLICATION

(T10-0174)

No. 358, BALRANALD GYPSUM PTY LTD (ACN 081 196 947), area of about 474 hectares, to mine for gypsum, dated 4 August 2010. (Broken Hill Mining Division).

STEVE WHAN, M.P., Minister for Primary Industries

NOTICE is given that the following applications have been granted:

EXPLORATION LICENCE APPLICATIONS

(T09-0266)

No. 3860, now Exploration Licence No. 7618, NEWMONT EXPLORATION PTY LTD (ACN 006 306 690), County of Georgiana, Map Sheet (8729, 8730, 8829, 8830), area of 37 units, for Group 1, dated 10 September 2010, for a term until 10 September 2012.

(T10-0045)

No. 3915, now Exploration Licence No. 7620, THUNDERBOLT GOLD LTD (ACN 141 342 565), County of Gloucester, Map Sheet (9233, 9234, 9333), area of 34 units, for Group 1, dated 1 September 2010, for a term until 1 September 2012.

(T10-0068)

No. 3937, now Exploration Licence No. 7616, ST BARBARA LIMITED (ACN 009 165 066), Counties of Gregory and Oxley, Map Sheet (8334, 8434), area of 64 units, for Group 1, dated 6 September 2010, for a term until 6 September 2012.

(T10-0069)

No. 3938, now Exploration Licence No. 7617, ST BARBARA LIMITED (ACN 009 165 066), County of Oxley, Map Sheet (8334, 8434), area of 69 units, for Group 1, dated 6 September 2010, for a term until 6 September 2012.

(T10-0102)

No. 3971, now Exploration Licence No. 7619, OXLEY EXPLORATION PTY LTD (ACN 137 511 141), County of Flinders, Map Sheet (8234), area of 20 units, for Group 1, dated 10 September 2010, for a term until 10 September 2012.

STEVE WHAN, M.P., Minister for Primary Industries

NOTICE is given that the following application has been withdrawn:

PETROLEUM APPLICATION

(T08-0162)

No. 5 lodged by AUSTRALIAN COALBED METHANE PTY LIMITED (ACN 002 606 288) over 250 square kilometres in the (Armidale Mining Division).

> STEVE WHAN, M.P., Minister for Primary Industries

NOTICE is given that the following applications for renewal have been received:

(07-6427)

Exploration Licence No. 2934, SULTAN CORPORATION LIMITED (ACN 061 219 985), area of 6 units. Application for renewal received 22 September 2010.

(05-5222)

Exploration Licence No. 4911, KORES AUSTRALIA PTY LIMITED (ACN 063 786 087), area of 9200 hectares. Application for renewal received 22 September 2010.

(C94-2359)

Exploration Licence No. 4912, KORES AUSTRALIA PTY LIMITED (ACN 063 786 087), area of 5700 hectares. Application for renewal received 22 September 2010.

(C00-1571)

Exploration Licence No. 5903, KORES AUSTRALIA PTY LIMITED (ACN 063 786 087), area of 427 hectares. Application for renewal received 22 September 2010.

(04-0534)

Exploration Licence No. 6328, CLANCY EXPLORATION LIMITED (ACN 105 578 756) AND GOLD FIELDS AUSTRALASIA PTY LTD (ACN 087 624 600), area of 14 units. Application for renewal received 22 September 2010.

(T03-0901)

Exploration Licence No. 6336, AUGUR RESOURCES LTD (ACN 106 879 690), area of 100 units. Application for renewal received 22 September 2010.

(06-0218)

Exploration Licence No. 6662, CLANCY EXPLORATION LIMITED (ACN 105 578 756) AND GOLD FIELDS AUSTRALASIA PTY LTD (ACN 087 624 600), area of 15 units. Application for renewal received 22 September 2010.

(06-0248)

Exploration Licence No. 6664, THOMSON RESOURCES LTD (ACN 138 358 728), area of 68 units. Application for renewal received 22 September 2010.

(06-0247)

Exploration Licence No. 6668, THOMSON RESOURCES LTD (ACN 138 358 728), area of 32 units. Application for renewal received 22 September 2010.

(T08-0139)

Exploration Licence No. 7225, PERILYA BROKEN HILL LIMITED (ACN 099 761 289), area of 2 units. Application for renewal received 24 September 2010.

(T08-0054)

Exploration Licence No. 7231, IMPERIAL GOLD 1 PTY LTD (ACN 131 379 096), area of 12 units. Application for renewal received 28 September 2010.

(T08-0055)

Exploration Licence No. 7232, IMPERIAL GOLD 2 PTY LTD (ACN 131 379 103), area of 8 units. Application for renewal received 28 September 2010.

(T08-0112)

Exploration Licence No. 7242, AGRICULTURAL EQUITY INVESTMENTS PTY LIMITED (ACN 064 646 108), area of 23 units. Application for renewal received 28 September 2010.

> STEVE WHAN, M.P., Minister for Primary Industries

RENEWAL OF CERTAIN AUTHORITIES

NOTICE is given that the following authority has been renewed:

(T03-1007)

Exploration Licence No. 6221, NEW SOUTH RESOURCES LIMITED (ACN 119557416), County of Bligh, Map Sheet (8733), area of 6 units, for a further term until 30 March 2012. Renewal effective on and from 20 September 2010.

STEVE WHAN, M.P., Minister for Primary Industries

WITHDRAWAL OF APPLICATION FOR RENEWAL

Notice is given that the application for renewal in respect of the following authority has been withdrawn:

(T07-0470)

Exploration Licence No. 6998, BRIGHT PROSPECTS PTY LTD (ACN 127 841 543), County of Hardinge, Map Sheet (9136), area of 17 units. The authority ceased to have effect on 28 September 2010.

STEVE WHAN, M.P., Minister for Primary Industries

CANCELLATION OF AUTHORITIES AT REQUEST OF HOLDERS

NOTICE is given that the following authorities have been cancelled:

(06-7073)

Exploration Licence No. 6730, GOLD FIELDS AUSTRALASIA PTY LTD (ACN 087 624 600), County of Livingstone and County of Tandora, Map Sheet (7432, 7433, 7434), area of 324 units. Cancellation took effect on 24 September 2010.

(T07-0438)

Petroleum Exploration Licence No. 465 (Act 1991), NORWEST HYDROCARBONS PTY LTD (ACN 129 874 951), area of 138 blocks. Cancellation took effect on 24 September 2010. (Inverell Mining Division).

(T07-0440)

Petroleum Exploration Licence No. 466 (Act 1991), NORWEST HYDROCARBONS PTY LTD (ACN 129 874 951), area of 140 blocks. Cancellation took effect on 24 September 2010. (Cobar Mining Division).

> STEVE WHAN, M.P., Minister for Primary Industries

TRANSFERS

(10-6036)

Exploration Licence No. 6463, formerly held by REPUBLIC GOLD LIMITED (ACN 106 399 311) has been transferred to BURRAGA COPPER PTY LTD (ACN 144 885 165). The transfer was registered on 24 September 2010.

(10-6036)

Exploration Licence No. 6874, formerly held by REPUBLIC GOLD LIMITED (ACN 106 399 311) has been transferred to BURRAGA COPPER PTY LTD (ACN 144 885 165). The transfer was registered on 24 September 2010.

(T08-0214)

Exploration Licence No. 7255, formerly held by BANLONA PTY LIMITED (ACN 106 665 767) has been transferred to WHITE ROCK (NEW ENGLAND) PTY LIMITED (ACN 145 026 268). The transfer was registered on 22 September 2010.

> STEVE WHAN, M.P., Minister for Primary Industries

NOXIOUS WEEDS ACT 1993

Weed Control Order No. 26

Order Declaring Certain Plants to be Noxious Weeds

I, STEVE WHAN MP, Minister for Primary Industries, pursuant to sections 7 and 8 of the Noxious Weeds Act 1993 and section 43 of the Interpretation Act 1987 hereby amend the Order titled "Weed Control Order No. 20 – Order declaring certain plants to be noxious weeds" dated 30 August 2006 and published in the *NSW Government Gazette* on 31 August 2006 at pages 6828-7058 as follows:

1. Remove from Schedule 1, in alphabetical order and under the corresponding columns, the following

Common name	Scientific name	Alternate scientific name	Area to Which the Weed Control Order Applies	Control measures	Class
Spotted knapweed	Centaurea maculosa		Whole of NSW	The plant must be eradicated from the land and the land must be kept free of the plant	1
Witchweed	Striga species except native species and Striga parviflora		Whole of NSW	The plant must be eradicated from the land and the land must be kept free of the plant	1

2. Insert into Schedule 1, in alphabetical order and under the corresponding columns, the following

Common name	Scientific name	Alternate scientific name	Area to Which the Weed Control Order Applies	Control measures	Class
Spotted knapweed	Centaurea stoebe subspecies micranthos	Centaurea maculosa	Whole of NSW	The plant must be eradicated from the land and the land must be kept free of the plant	1
Witchweed	Striga species except the native Striga parviflora		Whole of NSW	The plant must be eradicated from the land and the land must be kept free of the plant	1

3. Remove from Schedule 2, in alphabetical order and under the corresponding columns, the following

Common name	Scientific name	Alternate scientific name	Area to Which the Weed Control Order Applies	Control measures	Class
Alligator weed	Alternanthera philoxeroides		Albury City Council	The plant must be eradicated from the land and the land must be kept free of the plant	2
Alligator weed	Alternanthera philoxeroides		Balranald Shire Council	The plant must be eradicated from the land and the land must be kept free of the plant	2
Alligator weed	Alternanthera philoxeroides		Bega Valley Shire Council	The plant must be eradicated from the land and the land must be kept free of the plant	2
Alligator weed	Alternanthera philoxeroides		Bellingen Shire Council	The plant must be eradicated from the land and the land must be kept free of the plant	2
Alligator weed	Alternanthera philoxeroides		Bland Shire Council	The plant must be eradicated from the land and the land must be kept free of the plant	2

			Area to Which		
Common name	Scientific name	Alternate scientific name	the Weed Control Order Applies	Control measures	Class
Alligator weed	Alternanthera philoxeroides		Blue Mountains City Council	The plant must be eradicated from the land and the land must be kept free of the plant	2
Alligator weed	Alternanthera philoxeroides		Bogan Shire Council	The plant must be eradicated from the land and the land must be kept free of the plant	2
Alligator weed	Alternanthera philoxeroides		Bombala Council	The plant must be eradicated from the land and the land must be kept free of the plant	2
Alligator weed	Alternanthera philoxeroides		Bourke Shire Council	The plant must be eradicated from the land and the land must be kept free of the plant	2
Alligator weed	Alternanthera philoxeroides		Brewarrina Shire Council	The plant must be eradicated from the land and the land must be kept free of the plant	2
Alligator weed	Alternanthera philoxeroides		Broken Hill City Council	The plant must be eradicated from the land and the land must be kept free of the plant	2
Alligator weed	Alternanthera philoxeroides		Cabonne Shire Council	The plant must be eradicated from the land and the land must be kept free of the plant	2
Alligator weed	Alternanthera philoxeroides		Carrathool Shire Council	The plant must be eradicated from the land and the land must be kept free of the plant	2
Alligator weed	Alternanthera philoxeroides		Castlereagh Macquarie County Council	The plant must be eradicated from the land and the land must be kept free of the plant	2
Alligator weed	Alternanthera philoxeroides		Central Darling Shire Council	The plant must be eradicated from the land and the land must be kept free of the plant	2
Alligator weed	Alternanthera philoxeroides		Central Murray County Council	The plant must be eradicated from the land and the land must be kept free of the plant	2
Alligator weed	Alternanthera philoxeroides		Cessnock City Council	The plant must be eradicated from the land and the land must be kept free of the plant	2
Alligator weed	Alternanthera philoxeroides		Clarence Valley Council	The plant must be eradicated from the land and the land must be kept free of the plant	2
Alligator weed	Alternanthera philoxeroides		Cobar Shire Council	The plant must be eradicated from the land and the land must be kept free of the plant	2
Alligator weed	Alternanthera philoxeroides		Coffs Harbour City Council	The plant must be eradicated from the land and the land must be kept free of the plant	2
Alligator weed	Alternanthera philoxeroides		Coolamon Shire Council	The plant must be eradicated from the land and the land must be kept free of the plant	2

Common name	Scientific name	Alternate scientific name	Area to Which the Weed Control Order Applies	Control measures	Class
Alligator weed	Alternanthera philoxeroides		Cooma- Monaro Shire Council	The plant must be eradicated from the land and the land must be kept free of the plant	2
Alligator weed	Alternanthera philoxeroides		Cootamundra Shire Council	The plant must be eradicated from the land and the land must be kept free of the plant	2
Alligator weed	Alternanthera philoxeroides		Corowa Shire Council	The plant must be eradicated from the land and the land must be kept free of the plant	2
Alligator weed	Alternanthera philoxeroides		Cowra Shire Council	The plant must be eradicated from the land and the land must be kept free of the plant	2
Alligator weed	Alternanthera philoxeroides		Dubbo City Council	The plant must be eradicated from the land and the land must be kept free of the plant	2
Alligator weed	Alternanthera philoxeroides		Dungog Shire Council	The plant must be eradicated from the land and the land must be kept free of the plant	2
Alligator weed	Alternanthera philoxeroides		Eurobodalla Shire Council	The plant must be eradicated from the land and the land must be kept free of the plant	2
Alligator weed	Alternanthera philoxeroides		Far North Coast County Council	The plant must be eradicated from the land and the land must be kept free of the plant	2
Alligator weed	Alternanthera philoxeroides		Forbes Shire Council	The plant must be eradicated from the land and the land must be kept free of the plant	2
Alligator weed	Alternanthera philoxeroides		Glen Innes Severn Shire Council	The plant must be eradicated from the land and the land must be kept free of the plant	2
Alligator weed	Alternanthera philoxeroides		Gloucester Shire Council	The plant must be eradicated from the land and the land must be kept free of the plant	2
Alligator weed	Alternanthera philoxeroides		Goulburn Mulwaree Council	The plant must be eradicated from the land and the land must be kept free of the plant	2
Alligator weed	Alternanthera philoxeroides		Great Lakes Council	The plant must be eradicated from the land and the land must be kept free of the plant	2
Alligator weed	Alternanthera philoxeroides		Greater Hume Shire Council	The plant must be eradicated from the land and the land must be kept free of the plant	2
Alligator weed	Alternanthera philoxeroides		Greater Taree City Council	The plant must be eradicated from the land and the land must be kept free of the plant	2
Alligator weed	Alternanthera philoxeroides		Griffith City Council	The plant must be eradicated from the land and the land must be kept free of the plant	2

Common name	Scientific name	Alternate scientific name	Area to Which the Weed Control Order Applies	Control measures	Class
Alligator weed	Alternanthera philoxeroides		Gundagai Shire Council	The plant must be eradicated from the land and the land must be kept free of the plant	2
Alligator weed	Alternanthera philoxeroides		Gunnedah Shire Council	The plant must be eradicated from the land and the land must be kept free of the plant	2
Alligator weed	Alternanthera philoxeroides		Gwydir Shire Council	The plant must be eradicated from the land and the land must be kept free of the plant	2
Alligator weed	Alternanthera philoxeroides		Hay Shire Council	The plant must be eradicated from the land and the land must be kept free of the plant	2
Alligator weed	Alternanthera philoxeroides		Inverell Shire Council	The plant must be eradicated from the land and the land must be kept free of the plant	2
Alligator weed	Alternanthera philoxeroides		Jerilderie Shire Council	The plant must be eradicated from the land and the land must be kept free of the plant	2
Alligator weed	Alternanthera philoxeroides		Junee Shire Council	The plant must be eradicated from the land and the land must be kept free of the plant	2
Alligator weed	Alternanthera philoxeroides		Kempsey Shire Council	The plant must be eradicated from the land and the land must be kept free of the plant	2
Alligator weed	Alternanthera philoxeroides		The Council of the Municipality of Kiama	The plant must be eradicated from the land and the land must be kept free of the plant	2
Alligator weed	Alternanthera philoxeroides		Lachlan Shire Council	The plant must be eradicated from the land and the land must be kept free of the plant	2
Alligator weed	Alternanthera philoxeroides		Leeton Shire Council	The plant must be eradicated from the land and the land must be kept free of the plant	2
Alligator weed	Alternanthera philoxeroides		Liverpool Plains Shire Council	The plant must be eradicated from the land and the land must be kept free of the plant	2
Alligator weed	Alternanthera philoxeroides		Lockhart Shire Council	The plant must be eradicated from the land and the land must be kept free of the plant	2
Alligator weed	Alternanthera philoxeroides		Lord Howe Island Board	The plant must be eradicated from the land and the land must be kept free of the plant	2
Alligator weed	Alternanthera philoxeroides		Mid-Western Regional Council	The plant must be eradicated from the land and the land must be kept free of the plant	2
Alligator weed	Alternanthera philoxeroides		Moree Plains Shire Council	The plant must be eradicated from the land and the land must be kept free of the plant	2

					1
Common name	Scientific name	Alternate scientific name	Area to Which the Weed Control Order Applies	Control measures	Class
Alligator weed	Alternanthera philoxeroides		Murrumbidgee Shire Council	The plant must be eradicated from the land and the land must be kept free of the plant	2
Alligator weed	Alternanthera philoxeroides		Nambucca Shire Council	The plant must be eradicated from the land and the land must be kept free of the plant	2
Alligator weed	Alternanthera philoxeroides		Narrabri Shire Council	The plant must be eradicated from the land and the land must be kept free of the plant	2
Alligator weed	Alternanthera philoxeroides		Narrandera Shire Council	The plant must be eradicated from the land and the land must be kept free of the plant	2
Alligator weed	Alternanthera philoxeroides		Narromine Shire Council	The plant must be eradicated from the land and the land must be kept free of the plant	2
Alligator weed	Alternanthera philoxeroides		New England Tablelands County Council	The plant must be eradicated from the land and the land must be kept free of the plant	2
Alligator weed	Alternanthera philoxeroides		Orange City Council	The plant must be eradicated from the land and the land must be kept free of the plant	2
Alligator weed	Alternanthera philoxeroides		Palerang Council	The plant must be eradicated from the land and the land must be kept free of the plant	2
Alligator weed	Alternanthera philoxeroides		Parkes Shire Council	The plant must be eradicated from the land and the land must be kept free of the plant	2
Alligator weed	Alternanthera philoxeroides		Port Macquarie- Hastings Council	The plant must be eradicated from the land and the land must be kept free of the plant	2
Alligator weed	Alternanthera philoxeroides		Queanbeyan City Council	The plant must be eradicated from the land and the land must be kept free of the plant	2
Alligator weed	Alternanthera philoxeroides		Shellharbour City Council	The plant must be eradicated from the land and the land must be kept free of the plant	2
Alligator weed	Alternanthera philoxeroides		Shoalhaven City Council	The plant must be eradicated from the land and the land must be kept free of the plant	2
Alligator weed	Alternanthera philoxeroides		Snowy River Shire Council	The plant must be eradicated from the land and the land must be kept free of the plant	2
Alligator weed	Alternanthera philoxeroides		Southern Slopes County Council	The plant must be eradicated from the land and the land must be kept free of the plant	2
Alligator weed	Alternanthera philoxeroides		Tamworth Regional Council	The plant must be eradicated from the land and the land must be kept free of the plant	2

Common name	Scientific name	Alternate scientific name	Area to Which the Weed Control Order Applies	Control measures	Class
Alligator weed	Alternanthera philoxeroides		Temora Shire Council	The plant must be eradicated from the land and the land must be kept free of the plant	2
Alligator weed	Alternanthera philoxeroides		Tenterfield Shire Council	The plant must be eradicated from the land and the land must be kept free of the plant	2
Alligator weed	Alternanthera philoxeroides		Tumbarumba Shire Council	The plant must be eradicated from the land and the land must be kept free of the plant	2
Alligator weed	Alternanthera philoxeroides		Tumut Shire Council	The plant must be eradicated from the land and the land must be kept free of the plant	2
Alligator weed	Alternanthera philoxeroides		Unincorporated, Western Lands Commission	The plant must be eradicated from the land and the land must be kept free of the plant	2
Alligator weed	Alternanthera philoxeroides		Upper Hunter County Council	The plant must be eradicated from the land and the land must be kept free of the plant	2
Alligator weed	Alternanthera philoxeroides		Upper Lachlan Shire Council	The plant must be eradicated from the land and the land must be kept free of the plant	2
Alligator weed	Alternanthera philoxeroides		Upper Macquarie County Council	The plant must be eradicated from the land and the land must be kept free of the plant	2
Alligator weed	Alternanthera philoxeroides		Urana Shire Council	The plant must be eradicated from the land and the land must be kept free of the plant	2
Alligator weed	Alternanthera philoxeroides		Wagga Wagga City Council	The plant must be eradicated from the land and the land must be kept free of the plant	2
Alligator weed	Alternanthera philoxeroides		The Council of the Shire of Wakool	The plant must be eradicated from the land and the land must be kept free of the plant	2
Alligator weed	Alternanthera philoxeroides		Weddin Shire Council	The plant must be eradicated from the land and the land must be kept free of the plant	2
Alligator weed	Alternanthera philoxeroides		Wellington Council	The plant must be eradicated from the land and the land must be kept free of the plant	2
Alligator weed	Alternanthera philoxeroides		Wentworth Shire Council	The plant must be eradicated from the land and the land must be kept free of the plant	2
Alligator weed	Alternanthera philoxeroides		Wingecarribee Shire Council	The plant must be eradicated from the land and the land must be kept free of the plant	2
Alligator weed	Alternanthera philoxeroides		Wollongong City Council	The plant must be eradicated from the land and the land must be kept free of the plant	2

Common name	Scientific name	Alternate scientific name	Area to Which the Weed Control Order Applies	Control measures	Class
Water hyacinth	Eichhornia crassipes		Albury City Council	The plant must be eradicated from the land and the land must be kept free of the plant	2
Water hyacinth	Eichhornia crassipes		The Council of the Municipality of Ashfield	The plant must be eradicated from the land and the land must be kept free of the plant	2
Water hyacinth	Eichhornia crassipes		Auburn Council	The plant must be eradicated from the land and the land must be kept free of the plant	2
Water hyacinth	Eichhornia crassipes		Balranald Shire Council	The plant must be eradicated from the land and the land must be kept free of the plant	2
Water hyacinth	Eichhornia crassipes		Bankstown City Council	The plant must be eradicated from the land and the land must be kept free of the plant	2
Water hyacinth	Eichhornia crassipes		Bega Valley Shire Council	The plant must be eradicated from the land and the land must be kept free of the plant	2
Water hyacinth	Eichhornia crassipes		Bland Shire Council	The plant must be eradicated from the land and the land must be kept free of the plant	2
Water hyacinth	Eichhornia crassipes		Blue Mountains City Council	The plant must be eradicated from the land and the land must be kept free of the plant	2
Water hyacinth	Eichhornia crassipes		Bogan Shire Council	The plant must be eradicated from the land and the land must be kept free of the plant	2
Water hyacinth	Eichhornia crassipes		Bombala Council	The plant must be eradicated from the land and the land must be kept free of the plant	2
Water hyacinth	Eichhornia crassipes		The Council of the City of Botany Bay	The plant must be eradicated from the land and the land must be kept free of the plant	2
Water hyacinth	Eichhornia crassipes		Bourke Shire Council	The plant must be eradicated from the land and the land must be kept free of the plant	2
Water hyacinth	Eichhornia crassipes		Brewarrina Shire Council	The plant must be eradicated from the land and the land must be kept free of the plant	2
Water hyacinth	Eichhornia crassipes		Broken Hill City Council	The plant must be eradicated from the land and the land must be kept free of the plant	2
Water hyacinth	Eichhornia crassipes		Burwood Council	The plant must be eradicated from the land and the land must be kept free of the plant	2
Water hyacinth	Eichhornia crassipes		Cabonne Shire Council	The plant must be eradicated from the land and the land must be kept free of the plant	2

Common name	Scientific name	Alternate scientific name	Area to Which the Weed Control Order Applies	Control measures	Class
Water hyacinth	Eichhornia crassipes		Camden Council	The plant must be eradicated from the land and the land must be kept free of the plant	2
Water hyacinth	Eichhornia crassipes		City of Canada Bay Council	The plant must be eradicated from the land and the land must be kept free of the plant	2
Water hyacinth	Eichhornia crassipes		Canterbury City Council	The plant must be eradicated from the land and the land must be kept free of the plant	2
Water hyacinth	Eichhornia crassipes		Carrathool Shire Council	The plant must be eradicated from the land and the land must be kept free of the plant	2
Water hyacinth	Eichhornia crassipes		Castlereagh Macquarie County Council	The plant must be eradicated from the land and the land must be kept free of the plant	2
Water hyacinth	Eichhornia crassipes		Central Darling Shire Council	The plant must be eradicated from the land and the land must be kept free of the plant	2
Water hyacinth	Eichhornia crassipes		Central Murray County Council	The plant must be eradicated from the land and the land must be kept free of the plant	2
Water hyacinth	Eichhornia crassipes		Cobar Shire Council	The plant must be eradicated from the land and the land must be kept free of the plant	2
Water hyacinth	Eichhornia crassipes		Coolamon Shire Council	The plant must be eradicated from the land and the land must be kept free of the plant	2
Water hyacinth	Eichhornia crassipes		Cooma- Monaro Shire Council	The plant must be eradicated from the land and the land must be kept free of the plant	2
Water hyacinth	Eichhornia crassipes		Cootamundra Shire Council	The plant must be eradicated from the land and the land must be kept free of the plant	2
Water hyacinth	Eichhornia crassipes		Corowa Shire Council	The plant must be eradicated from the land and the land must be kept free of the plant	2
Water hyacinth	Eichhornia crassipes		Cowra Shire Council	The plant must be eradicated from the land and the land must be kept free of the plant	2
Water hyacinth	Eichhornia crassipes		Dubbo City Council	The plant must be eradicated from the land and the land must be kept free of the plant	2
Water hyacinth	Eichhornia crassipes		Eurobodalla Shire Council	The plant must be eradicated from the land and the land must be kept free of the plant	2
Water hyacinth	Eichhornia crassipes		Fairfield City Council	The plant must be eradicated from the land and the land must be kept free of the plant	2

Common name	Scientific name	Alternate scientific name	Area to Which the Weed Control Order Applies	Control measures	Class
Water hyacinth	Eichhornia crassipes		Forbes Shire Council	The plant must be eradicated from the land and the land must be kept free of the plant	2
Water hyacinth	Eichhornia crassipes		Glen Innes Severn Shire Council	The plant must be eradicated from the land and the land must be kept free of the plant	2
Water hyacinth	Eichhornia crassipes		Goulburn Mulwaree Council	The plant must be eradicated from the land and the land must be kept free of the plant	2
Water hyacinth	Eichhornia crassipes		Greater Hume Shire Council	The plant must be eradicated from the land and the land must be kept free of the plant	2
Water hyacinth	Eichhornia crassipes		Griffith City Council	The plant must be eradicated from the land and the land must be kept free of the plant	2
Water hyacinth	Eichhornia crassipes		Gundagai Shire Council	The plant must be eradicated from the land and the land must be kept free of the plant	2
Water hyacinth	Eichhornia crassipes		Gunnedah Shire Council	The plant must be eradicated from the land and the land must be kept free of the plant	2
Water hyacinth	Eichhornia crassipes		Gwydir Shire Council	The plant must be eradicated from the land and the land must be kept free of the plant	2
Water hyacinth	Eichhornia crassipes		Hay Shire Council	The plant must be eradicated from the land and the land must be kept free of the plant	2
Water hyacinth	Eichhornia crassipes		Holroyd City Council	The plant must be eradicated from the land and the land must be kept free of the plant	2
Water hyacinth	Eichhornia crassipes		The Council of the Shire of Hornsby	The plant must be eradicated from the land and the land must be kept free of the plant	2
Water hyacinth	Eichhornia crassipes		The Council of the Municipality of Hunters Hill	The plant must be eradicated from the land and the land must be kept free of the plant	2
Water hyacinth	Eichhornia crassipes		Hurstville City Council	The plant must be eradicated from the land and the land must be kept free of the plant	2
Water hyacinth	Eichhornia crassipes		Inverell Shire Council	The plant must be eradicated from the land and the land must be kept free of the plant	2
Water hyacinth	Eichhornia crassipes		Jerilderie Shire Council	The plant must be eradicated from the land and the land must be kept free of the plant	2
Water hyacinth	Eichhornia crassipes		Junee Shire Council	The plant must be eradicated from the land and the land must be kept free of the plant	2

Common name	Scientific name	Alternate scientific name	Area to Which the Weed Control Order Applies	Control measures	Class
Water hyacinth	Eichhornia crassipes		Kogarah Municipal Council	The plant must be eradicated from the land and the land must be kept free of the plant	2
Water hyacinth	Eichhornia crassipes		Ku-ring-gai Council	The plant must be eradicated from the land and the land must be kept free of the plant	2
Water hyacinth	Eichhornia crassipes		Lachlan Shire Council	The plant must be eradicated from the land and the land must be kept free of the plant	2
Water hyacinth	Eichhornia crassipes		Lane Cove Municipal Council	The plant must be eradicated from the land and the land must be kept free of the plant	2
Water hyacinth	Eichhornia crassipes		Leeton Shire Council	The plant must be eradicated from the land and the land must be kept free of the plant	2
Water hyacinth	Eichhornia crassipes		Leichhardt Municipal Council	The plant must be eradicated from the land and the land must be kept free of the plant	2
Water hyacinth	Eichhornia crassipes		Liverpool City Council	The plant must be eradicated from the land and the land must be kept free of the plant	2
Water hyacinth	Eichhornia crassipes		Liverpool Plains Shire Council	The plant must be eradicated from the land and the land must be kept free of the plant	2
Water hyacinth	Eichhornia crassipes		Lockhart Shire Council	The plant must be eradicated from the land and the land must be kept free of the plant	2
Water hyacinth	Eichhornia crassipes		Manly Council	The plant must be eradicated from the land and the land must be kept free of the plant	2
Water hyacinth	Eichhornia crassipes		Marrickville Council	The plant must be eradicated from the land and the land must be kept free of the plant	2
Water hyacinth	Eichhornia crassipes		Mid-Western Regional Council	The plant must be eradicated from the land and the land must be kept free of the plant	2
Water hyacinth	Eichhornia crassipes		Moree Plains Shire Council	The plant must be eradicated from the land and the land must be kept free of the plant	2
Water hyacinth	Eichhornia crassipes		Mosman Municipal Council	The plant must be eradicated from the land and the land must be kept free of the plant	2
Water hyacinth	Eichhornia crassipes		Murrumbidgee Shire Council	The plant must be eradicated from the land and the land must be kept free of the plant	2
Water hyacinth	Eichhornia crassipes		Narrabri Shire Council	The plant must be eradicated from the land and the land must be kept free of the plant	2

Common name	Scientific name	Alternate scientific name	Area to Which the Weed Control Order Applies	Control measures	Class
Water hyacinth	Eichhornia crassipes		Narrandera Shire Council	The plant must be eradicated from the land and the land must be kept free of the plant	2
Water hyacinth	Eichhornia crassipes		Narromine Shire Council	The plant must be eradicated from the land and the land must be kept free of the plant	2
Water hyacinth	Eichhornia crassipes		New England Tablelands County Council	The plant must be eradicated from the land and the land must be kept free of the plant	2
Water hyacinth	Eichhornia crassipes		North Sydney Council	The plant must be eradicated from the land and the land must be kept free of the plant	2
Water hyacinth	Eichhornia crassipes		Orange City Council	The plant must be eradicated from the land and the land must be kept free of the plant	2
Water hyacinth	Eichhornia crassipes		Palerang Council	The plant must be eradicated from the land and the land must be kept free of the plant	2
Water hyacinth	Eichhornia crassipes		Parkes Shire Council	The plant must be eradicated from the land and the land must be kept free of the plant	2
Water hyacinth	Eichhornia crassipes		Parramatta City Council	The plant must be eradicated from the land and the land must be kept free of the plant	2
Water hyacinth	Eichhornia crassipes		Pittwater Council	The plant must be eradicated from the land and the land must be kept free of the plant	2
Water hyacinth	Eichhornia crassipes		Queanbeyan City Council	The plant must be eradicated from the land and the land must be kept free of the plant	2
Water hyacinth	Eichhornia crassipes		Randwick City Council	The plant must be eradicated from the land and the land must be kept free of the plant	2
Water hyacinth	Eichhornia crassipes		Rockdale City Council	The plant must be eradicated from the land and the land must be kept free of the plant	2
Water hyacinth	Eichhornia crassipes		Ryde City Council	The plant must be eradicated from the land and the land must be kept free of the plant	2
Water hyacinth	Eichhornia crassipes		Snowy River Shire Council	The plant must be eradicated from the land and the land must be kept free of the plant	2
Water hyacinth	Eichhornia crassipes		Southern Slopes County Council	The plant must be eradicated from the land and the land must be kept free of the plant	2
Water hyacinth	Eichhornia crassipes		Strathfield Municipal Council	The plant must be eradicated from the land and the land must be kept free of the plant	2

Common name	Scientific name	Alternate scientific name	Area to Which the Weed Control Order Applies	Control measures	Class
Water hyacinth	Eichhornia crassipes		Sutherland Shire Council	The plant must be eradicated from the land and the land must be kept free of the plant	2
Water hyacinth	Eichhornia crassipes		Council of the City of Sydney	The plant must be eradicated from the land and the land must be kept free of the plant	2
Water hyacinth	Eichhornia crassipes		Tamworth Regional Council	The plant must be eradicated from the land and the land must be kept free of the plant	2
Water hyacinth	Eichhornia crassipes		Temora Shire Council	The plant must be eradicated from the land and the land must be kept free of the plant	2
Water hyacinth	Eichhornia crassipes		Tumbarumba Shire Council	The plant must be eradicated from the land and the land must be kept free of the plant	2
Water hyacinth	Eichhornia crassipes		Tumut Shire Council	The plant must be eradicated from the land and the land must be kept free of the plant	2
Water hyacinth	Eichhornia crassipes		Unincorporated, Western Lands Commission	The plant must be eradicated from the land and the land must be kept free of the plant	2
Water hyacinth	Eichhornia crassipes		Upper Hunter County Council	The plant must be eradicated from the land and the land must be kept free of the plant	2
Water hyacinth	Eichhornia crassipes		Upper Lachlan Shire Council	The plant must be eradicated from the land and the land must be kept free of the plant	2
Water hyacinth	Eichhornia crassipes		Upper Macquarie County Council	The plant must be eradicated from the land and the land must be kept free of the plant	2
Water hyacinth	Eichhornia crassipes		Urana Shire Council	The plant must be eradicated from the land and the land must be kept free of the plant	2
Water hyacinth	Eichhornia crassipes		Wagga Wagga City Council	The plant must be eradicated from the land and the land must be kept free of the plant	2
Water hyacinth	Eichhornia crassipes		The Council of the Shire of Wakool	The plant must be eradicated from the land and the land must be kept free of the plant	2
Water hyacinth	Eichhornia crassipes		Warringah Council	The plant must be eradicated from the land and the land must be kept free of the plant	2
Water hyacinth	Eichhornia crassipes		Waverley Council	The plant must be eradicated from the land and the land must be kept free of the plant	2
Water hyacinth	Eichhornia crassipes		Weddin Shire Council	The plant must be eradicated from the land and the land must be kept free of the plant	2

Common name	Scientific name	Alternate scientific name	Area to Which the Weed Control Order Applies	Control measures	Class
Water hyacinth	Eichhornia crassipes		Wellington Council	The plant must be eradicated from the land and the land must be kept free of the plant	2
Water hyacinth	Eichhornia crassipes		Wentworth Shire Council	The plant must be eradicated from the land and the land must be kept free of the plant	2
Water hyacinth	Eichhornia crassipes		Willoughby City Council	The plant must be eradicated from the land and the land must be kept free of the plant	2
Water hyacinth	Eichhornia crassipes		Wingecarribee Shire Council	The plant must be eradicated from the land and the land must be kept free of the plant	2
Water hyacinth	Eichhornia crassipes		Woollahra Municipal Council	The plant must be eradicated from the land and the land must be kept free of the plant	2

4. Insert into Schedule 2, in alphabetical order and under the corresponding columns, the following

Common name	Scientific name	Alternate scientific name	Area to Which the Weed Control Order Applies	Control Measures	Class
Alligator weed	Alternanthera philoxeroides		Whole of NSW except the local control authorities listed by name in Schedule 3 of this Order for this species	The plant must be eradicated from the land and the land must be kept free of the plant	2
Water hyacinth	Eichhornia crassipes		Whole of NSW except the local control authorities listed by name in Schedules 3 and 4 of this Order for this species	The plant must be eradicated from the land and the land must be kept free of the plant	2

5. Remove from Schedules 3 and 4, the following scientific name for 'Prairie ground cherry' wherever occurring:

Scientific name Physalis viscosa

6. Insert instead into Schedules 3 and 4 the following scientific name for 'Prairie ground cherry' against all corresponding entries for 'Prairie ground cherry':

Physalis hederifolia	Scienți	fic name
neuergenu		

Г

Common name	Scientific name	Alternate scientific name	Area to Which the Weed Control Order Applies	Control measures	Class
Lantana	Lantana species		Bega Valley Shire Council	The plant must be fully and continuously suppressed and destroyed	3
Lantana	Lantana species		Eurobodalla Shire Council	The plant must be fully and continuously suppressed and destroyed	3
Lantana	Lantana species		Lord Howe Island Board	The plant must be fully and continuously suppressed and destroyed	3
Long-leaf willow primrose	Ludwigia longifolia		The Council of the Municipality of Ashfield	The plant must be fully and continuously suppressed and destroyed	3
Long-leaf willow primrose	Ludwigia longifolia		Auburn Council	The plant must be fully and continuously suppressed and destroyed	3
Long-leaf willow primrose	Ludwigia longifolia		Bankstown City Council	The plant must be fully and continuously suppressed and destroyed	3
Long-leaf willow primrose	Ludwigia longifolia		Blue Mountains City Council	The plant must be fully and continuously suppressed and destroyed	3
Long-leaf willow primrose	Ludwigia longifolia		The Council of the City of Botany Bay	The plant must be fully and continuously suppressed and destroyed	3
Long-leaf willow primrose	Ludwigia longifolia		Burwood Council	The plant must be fully and continuously suppressed and destroyed	3
Long-leaf willow primrose	Ludwigia longifolia		Camden Council	The plant must be fully and continuously suppressed and destroyed	3
Long-leaf willow primrose	Ludwigia longifolia		Campbelltown City Council	The plant must be fully and continuously suppressed and destroyed	3
Long-leaf willow primrose	Ludwigia longifolia		City of Canada Bay Council	The plant must be fully and continuously suppressed and destroyed	3
Long-leaf willow primrose	Ludwigia longifolia		Canterbury City Council	The plant must be fully and continuously suppressed and destroyed	3
Long-leaf willow primrose	Ludwigia longifolia		Fairfield City Council	The plant must be fully and continuously suppressed and destroyed	3
Long-leaf willow primrose	Ludwigia longifolia		Hawkesbury River County Council	The plant must be fully and continuously suppressed and destroyed	3
Long-leaf willow primrose	Ludwigia longifolia		Holroyd City Council	The plant must be fully and continuously suppressed and destroyed	3
Long-leaf willow primrose	Ludwigia longifolia		The Council of the Shire of Hornsby	The plant must be fully and continuously suppressed and destroyed	3

Common name	Scientific name	Alternate scientific name	Area to Which the Weed Control Order Applies	Control measures	Class
Long-leaf willow primrose	Ludwigia longifolia		The Council of the Municipality of Hunters Hill	The plant must be fully and continuously suppressed and destroyed	3
Long-leaf willow primrose	Ludwigia longifolia		Hurstville City Council	The plant must be fully and continuously suppressed and destroyed	3
Long-leaf willow primrose	Ludwigia longifolia		Kogarah Municipal Council	The plant must be fully and continuously suppressed and destroyed	3
Long-leaf willow primrose	Ludwigia longifolia		Ku-ring-gai Council	The plant must be fully and continuously suppressed and destroyed	3
Long-leaf willow primrose	Ludwigia longifolia		Lane Cove Municipal Council	The plant must be fully and continuously suppressed and destroyed	3
Long-leaf willow primrose	Ludwigia longifolia		Leichhardt Municipal Council	The plant must be fully and continuously suppressed and destroyed	3
Long-leaf willow primrose	Ludwigia longifolia		Liverpool City Council	The plant must be fully and continuously suppressed and destroyed	3
Long-leaf willow primrose	Ludwigia longifolia		Manly Council	The plant must be fully and continuously suppressed and destroyed	3
Long-leaf willow primrose	Ludwigia longifolia		Marrickville Council	The plant must be fully and continuously suppressed and destroyed	3
Long-leaf willow primrose	Ludwigia longifolia		Mosman Municipal Council	The plant must be fully and continuously suppressed and destroyed	3
Long-leaf willow primrose	Ludwigia longifolia		North Sydney Council	The plant must be fully and continuously suppressed and destroyed	3
Long-leaf willow primrose	Ludwigia longifolia		Parramatta City Council	The plant must be fully and continuously suppressed and destroyed	3
Long-leaf willow primrose	Ludwigia longifolia		Pittwater Council	The plant must be fully and continuously suppressed and destroyed	3
Long-leaf willow primrose	Ludwigia longifolia		Randwick City Council	The plant must be fully and continuously suppressed and destroyed	3
Long-leaf willow primrose	Ludwigia longifolia		Rockdale City Council	The plant must be fully and continuously suppressed and destroyed	3
Long-leaf willow primrose	Ludwigia longifolia		Ryde City Council	The plant must be fully and continuously suppressed and destroyed	3

Common name	Scientific name	Alternate scientific name	Area to Which the Weed Control Order Applies	Control measures	Class
Long-leaf willow primrose	Ludwigia longifolia		Strathfield Municipal Council	The plant must be fully and continuously suppressed and destroyed	3
Long-leaf willow primrose	Ludwigia longifolia		Sutherland Shire Council	The plant must be fully and continuously suppressed and destroyed	3
Long-leaf willow primrose	Ludwigia longifolia		Council of the City of Sydney	The plant must be fully and continuously suppressed and destroyed	3
Long-leaf willow primrose	Ludwigia longifolia		Warringah Council	The plant must be fully and continuously suppressed and destroyed	3
Long-leaf willow primrose	Ludwigia longifolia		Waverley Council	The plant must be fully and continuously suppressed and destroyed	3
Long-leaf willow primrose	Ludwigia longifolia		Willoughby City Council	The plant must be fully and continuously suppressed and destroyed	3
Long-leaf willow primrose	Ludwigia longifolia		Wollondilly Shire Council	The plant must be fully and continuously suppressed and destroyed	3
Long-leaf willow primrose	Ludwigia longifolia		Woollahra Municipal Council	The plant must be fully and continuously suppressed and destroyed	3

8. Insert into Schedule 3, in alphabetical order and under the corresponding columns, the following

Common name	Scientific name	Alternate scientific name	Area to Which the Weed Control Order Applies	Control measures	Class
Lantana	Lantana species		Bega Valley Shire Council	The plant must be fully and continuously suppressed and destroyed and the plant may not be sold or knowingly distributed	3
Lantana	Lantana species		Eurobodalla Shire Council	The plant must be fully and continuously suppressed and destroyed and the plant may not be sold or knowingly distributed	3
Lantana	Lantana species		Lord Howe Island Board	The plant must be fully and continuously suppressed and destroyed and the plant may not be sold or knowingly distributed	3
Long-leaf willow primrose	Ludwigia longifolia		The Council of the Municipality of Ashfield	The plant must be fully and continuously suppressed and destroyed and the plant may not be sold, propagated or knowingly distributed	3
Long-leaf willow primrose	Ludwigia longifolia		Auburn Council	The plant must be fully and continuously suppressed and destroyed and the plant may not be sold, propagated or knowingly distributed	3

Common name	Scientific name	Alternate scientific name	Area to Which the Weed Control Order Applies	Control measures	Class
Long-leaf willow primrose	Ludwigia longifolia		Bankstown City Council	The plant must be fully and continuously suppressed and destroyed and the plant may not be sold, propagated or knowingly distributed	3
Long-leaf willow primrose	Ludwigia longifolia		Blue Mountains City Council	The plant must be fully and continuously suppressed and destroyed and the plant may not be sold, propagated or knowingly distributed	3
Long-leaf willow primrose	Ludwigia longifolia		The Council of the City of Botany Bay	The plant must be fully and continuously suppressed and destroyed and the plant may not be sold, propagated or knowingly distributed	3
Long-leaf willow primrose	Ludwigia longifolia		Burwood Council	The plant must be fully and continuously suppressed and destroyed and the plant may not be sold, propagated or knowingly distributed	3
Long-leaf willow primrose	Ludwigia longifolia		Camden Council	The plant must be fully and continuously suppressed and destroyed and the plant may not be sold, propagated or knowingly distributed	3
Long-leaf willow primrose	Ludwigia longifolia		Campbelltown City Council	The plant must be fully and continuously suppressed and destroyed and the plant may not be sold, propagated or knowingly distributed	3
Long-leaf willow primrose	Ludwigia longifolia		City of Canada Bay Council	The plant must be fully and continuously suppressed and destroyed and the plant may not be sold, propagated or knowingly distributed	3
Long-leaf willow primrose	Ludwigia longifolia		Canterbury City Council	The plant must be fully and continuously suppressed and destroyed and the plant may not be sold, propagated or knowingly distributed	3
Long-leaf willow primrose	Ludwigia longifolia		Fairfield City Council	The plant must be fully and continuously suppressed and destroyed and the plant may not be sold, propagated or knowingly distributed	3
Long-leaf willow primrose	Ludwigia longifolia		Hawkesbury River County Council	The plant must be fully and continuously suppressed and destroyed and the plant may not be sold, propagated or knowingly distributed	3

Common name	Scientific name	Alternate scientific name	Area to Which the Weed Control Order Applies	Control measures	Class
Long-leaf willow primrose	Ludwigia longifolia		Holroyd City Council	The plant must be fully and continuously suppressed and destroyed and the plant may not be sold, propagated or knowingly distributed	3
Long-leaf willow primrose	Ludwigia longifolia		The Council of the Shire of Hornsby	The plant must be fully and continuously suppressed and destroyed and the plant may not be sold, propagated or knowingly distributed	3
Long-leaf willow primrose	Ludwigia longifolia		The Council of the Municipality of Hunters Hill	The plant must be fully and continuously suppressed and destroyed and the plant may not be sold, propagated or knowingly distributed	3
Long-leaf willow primrose	Ludwigia longifolia		Hurstville City Council	The plant must be fully and continuously suppressed and destroyed and the plant may not be sold, propagated or knowingly distributed	3
Long-leaf willow primrose	Ludwigia longifolia		Kogarah Municipal Council	The plant must be fully and continuously suppressed and destroyed and the plant may not be sold, propagated or knowingly distributed	3
Long-leaf willow primrose	Ludwigia longifolia		Ku-ring-gai Council	The plant must be fully and continuously suppressed and destroyed and the plant may not be sold, propagated or knowingly distributed	3
Long-leaf willow primrose	Ludwigia longifolia		Lane Cove Municipal Council	The plant must be fully and continuously suppressed and destroyed and the plant may not be sold, propagated or knowingly distributed	3
Long-leaf willow primrose	Ludwigia longifolia		Leichhardt Municipal Council	The plant must be fully and continuously suppressed and destroyed and the plant may not be sold, propagated or knowingly distributed	3
Long-leaf willow primrose	Ludwigia longifolia		Liverpool City Council	The plant must be fully and continuously suppressed and destroyed and the plant may not be sold, propagated or knowingly distributed	3
Long-leaf willow primrose	Ludwigia longifolia		Manly Council	The plant must be fully and continuously suppressed and destroyed and the plant may not be sold, propagated or knowingly distributed	3

Common name	Scientific name	Alternate scientific name	Area to Which the Weed Control Order Applies	Control measures	Class
Long-leaf willow primrose	Ludwigia longifolia		Marrickville Council	The plant must be fully and continuously suppressed and destroyed and the plant may not be sold, propagated or knowingly distributed	3
Long-leaf willow primrose	Ludwigia longifolia		Mosman Municipal Council	The plant must be fully and continuously suppressed and destroyed and the plant may not be sold, propagated or knowingly distributed	3
Long-leaf willow primrose	Ludwigia longifolia		North Sydney Council	The plant must be fully and continuously suppressed and destroyed and the plant may not be sold, propagated or knowingly distributed	3
Long-leaf willow primrose	Ludwigia longifolia		Parramatta City Council	The plant must be fully and continuously suppressed and destroyed and the plant may not be sold, propagated or knowingly distributed	3
Long-leaf willow primrose	Ludwigia longifolia		Pittwater Council	The plant must be fully and continuously suppressed and destroyed and the plant may not be sold, propagated or knowingly distributed	3
Long-leaf willow primrose	Ludwigia longifolia		Randwick City Council	The plant must be fully and continuously suppressed and destroyed and the plant may not be sold, propagated or knowingly distributed	3
Long-leaf willow primrose	Ludwigia longifolia		Rockdale City Council	The plant must be fully and continuously suppressed and destroyed and the plant may not be sold, propagated or knowingly distributed	3
Long-leaf willow primrose	Ludwigia longifolia		Ryde City Council	The plant must be fully and continuously suppressed and destroyed and the plant may not be sold, propagated or knowingly distributed	3
Long-leaf willow primrose	Ludwigia longifolia		Strathfield Municipal Council	The plant must be fully and continuously suppressed and destroyed and the plant may not be sold, propagated or knowingly distributed	3
Long-leaf willow primrose	Ludwigia longifolia		Sutherland Shire Council	The plant must be fully and continuously suppressed and destroyed and the plant may not be sold, propagated or knowingly distributed	3

Common name	Scientific name	Alternate scientific name	Area to Which the Weed Control Order Applies	Control measures	Class
Long-leaf willow primrose	Ludwigia longifolia		Council of the City of Sydney	The plant must be fully and continuously suppressed and destroyed and the plant may not be sold, propagated or knowingly distributed	3
Long-leaf willow primrose	Ludwigia longifolia		Warringah Council	The plant must be fully and continuously suppressed and destroyed and the plant may not be sold, propagated or knowingly distributed	3
Long-leaf willow primrose	Ludwigia longifolia		Waverley Council	The plant must be fully and continuously suppressed and destroyed and the plant may not be sold, propagated or knowingly distributed	3
Long-leaf willow primrose	Ludwigia longifolia		Willoughby City Council	The plant must be fully and continuously suppressed and destroyed and the plant may not be sold, propagated or knowingly distributed	3
Long-leaf willow primrose	Ludwigia longifolia		Wollondilly Shire Council	The plant must be fully and continuously suppressed and destroyed and the plant may not be sold, propagated or knowingly distributed	3
Long-leaf willow primrose	Ludwigia longifolia		Woollahra Municipal Council	The plant must be fully and continuously suppressed and destroyed and the plant may not be sold, propagated or knowingly distributed	3

9. Remove from Schedule 4, in alphabetical order and under the corresponding columns, the following

Common name	Scientific name	Alternate scientific name	Area to Which the Weed Control Order Applies	Control measures	Class
Bridal creeper	Asparagus asparagoides	Myrsiphyllum asparagoides, Asparagus medeoloides	Campbelltown City Council	The growth and spread of the plant must be controlled according to the measures specified in a management plan published by the local control authority	4
Bridal creeper	Asparagus asparagoides	Myrsiphyllum asparagoides, Asparagus medeoloides	Greater Hume Shire Council	The growth and spread of the plant must be controlled according to the measures specified in a management plan published by the local control authority	4
Bridal creeper	Asparagus asparagoides	Myrsiphyllum asparagoides, Asparagus medeoloides	The Council of the Shire of Hornsby	The growth and spread of the plant must be controlled according to the measures specified in a management plan published by the local control authority	4

Common name	Scientific name	Alternate scientific name	Area to Which the Weed Control Order Applies	Control measures	Class
Bridal creeper	Asparagus asparagoides	Myrsiphyllum asparagoides, Asparagus medeoloides	The Council of the Municipality of Hunters Hill	The growth and spread of the plant must be controlled according to the measures specified in a management plan published by the local control authority	4
Bridal creeper	Asparagus asparagoides	Myrsiphyllum asparagoides, Asparagus medeoloides	Ku-ring-gai Council	The growth and spread of the plant must be controlled according to the measures specified in a management plan published by the local control authority	4
Bridal creeper	Asparagus asparagoides	Myrsiphyllum asparagoides, Asparagus medeoloides	Lane Cove Municipal Council	The growth and spread of the plant must be controlled according to the measures specified in a management plan published by the local control authority	4
Bridal creeper	Asparagus asparagoides	Myrsiphyllum asparagoides, Asparagus medeoloides	Lockhart Shire Council	The growth and spread of the plant must be controlled according to the measures specified in a management plan published by the local control authority	4
Bridal creeper	Asparagus asparagoides	Myrsiphyllum asparagoides, Asparagus medeoloides	Lord Howe Island Board	The growth and spread of the plant must be controlled according to the measures specified in a management plan published by the local control authority	4
Bridal creeper	Asparagus asparagoides	Myrsiphyllum asparagoides, Asparagus medeoloides	Parramatta City Council	The growth and spread of the plant must be controlled according to the measures specified in a management plan published by the local control authority	4
Bridal creeper	Asparagus asparagoides	Myrsiphyllum asparagoides, Asparagus medeoloides	Ryde City Council	The growth and spread of the plant must be controlled according to the measures specified in a management plan published by the local control authority	4
Bridal creeper	Asparagus asparagoides	Myrsiphyllum asparagoides, Asparagus medeoloides	Willoughby City Council	The growth and spread of the plant must be controlled according to the measures specified in a management plan published by the local control authority	4
Creeping knapweed/ Hardhead Thistle	Acroptilon repens		Balranald Shire Council	The growth and spread of the plant must be controlled according to the measures specified in a management plan published by the local control authority	4
Creeping knapweed/ Hardhead Thistle	Acroptilon repens		Central Murray County Council	The growth and spread of the plant must be controlled according to the measures specified in a management plan published by the local control authority	4

Common name	Scientific name	Alternate scientific name	Area to Which the Weed Control Order Applies	Control measures	Class
Creeping knapweed/ Hardhead Thistle	Acroptilon repens		The Council of the Shire of Wakool	The growth and spread of the plant must be controlled according to the measures specified in a management plan published by the local control authority	4
Lantana	Lantana species		The Council of the Municipality of Ashfield	The growth and spread of the plant must be controlled according to the measures specified in a management plan published by the local control authority	4
Lantana	Lantana species		Auburn Council	The growth and spread of the plant must be controlled according to the measures specified in a management plan published by the local control authority	4
Lantana	Lantana species		Bankstown City Council	The growth and spread of the plant must be controlled according to the measures specified in a management plan published by the local control authority	4
Lantana	Lantana species		Bellingen Shire Council	The growth and spread of the plant must be controlled according to the measures specified in a management plan published by the local control authority	4
Lantana	Lantana species		The Council of the City of Botany Bay	The growth and spread of the plant must be controlled according to the measures specified in a management plan published by the local control authority	4
Lantana	Lantana species		Burwood Council	The growth and spread of the plant must be controlled according to the measures specified in a management plan published by the local control authority	4
Lantana	Lantana species		Campbelltown City Council	The growth and spread of the plant must be controlled according to the measures specified in a management plan published by the local control authority	4
Lantana	Lantana species		City of Canada Bay Council	The growth and spread of the plant must be controlled according to the measures specified in a management plan published by the local control authority	4
Lantana	Lantana species		Canterbury City Council	The growth and spread of the plant must be controlled according to the measures specified in a management plan published by the local control authority	4

Common name	Scientific name	Alternate scientific name	Area to Which the Weed Control Order Applies	Control measures	Class
Lantana	Lantana species		Cessnock City Council	The growth and spread of the plant must be controlled according to the measures specified in a management plan published by the local control authority	4
Lantana	Lantana species		Clarence Valley Council	The growth and spread of the plant must be controlled according to the measures specified in a management plan published by the local control authority	4
Lantana	Lantana species		Coffs Harbour City Council	The growth and spread of the plant must be controlled according to the measures specified in a management plan published by the local control authority	4
Lantana	Lantana species		Fairfield City Council	The growth and spread of the plant must be controlled according to the measures specified in a management plan published by the local control authority	4
Lantana	Lantana species		Far North Coast County Council	The growth and spread of the plant must be controlled according to the measures specified in a management plan published by the local control authority	4
Lantana	Lantana species		Gloucester Shire Council	The growth and spread of the plant must be controlled according to the measures specified in a management plan published by the local control authority	4
Lantana	Lantana species		Great Lakes Council	The growth and spread of the plant must be controlled according to the measures specified in a management plan published by the local control authority	4
Lantana	Lantana species		Greater Taree City Council	The growth and spread of the plant must be controlled according to the measures specified in a management plan published by the local control authority	4
Lantana	Lantana species		Holroyd City Council	The growth and spread of the plant must be controlled according to the measures specified in a management plan published by the local control authority	4
Lantana	Lantana species		The Council of the Shire of Hornsby	The growth and spread of the plant must be controlled according to the measures specified in a management plan published by the local control authority	4

4997

Common name	Scientific name	Alternate scientific name	Area to Which the Weed Control Order Applies	Control measures	Class
Lantana	Lantana species		The Council of the Municipality of Hunters Hill	The growth and spread of the plant must be controlled according to the measures specified in a management plan published by the local control authority	4
Lantana	Lantana species		Hurstville City Council	The growth and spread of the plant must be controlled according to the measures specified in a management plan published by the local control authority	4
Lantana	Lantana species		Kempsey Shire Council	The growth and spread of the plant must be controlled according to the measures specified in a management plan published by the local control authority	4
Lantana	Lantana species		The Council of the Municipality of Kiama	The growth and spread of the plant must be controlled according to the measures specified in a management plan published by the local control authority	4
Lantana	Lantana species		Kogarah Municipal Council	The growth and spread of the plant must be controlled according to the measures specified in a management plan published by the local control authority	4
Lantana	Lantana species		Ku-ring-gai Council	The growth and spread of the plant must be controlled according to the measures specified in a management plan published by the local control authority	4
Lantana	Lantana species		Lane Cove Municipal Council	The growth and spread of the plant must be controlled according to the measures specified in a management plan published by the local control authority	4
Lantana	Lantana species		Leichhardt Municipal Council	The growth and spread of the plant must be controlled according to the measures specified in a management plan published by the local control authority	4
Lantana	Lantana species		Liverpool City Council	The growth and spread of the plant must be controlled according to the measures specified in a management plan published by the local control authority	4
Lantana	Lantana species		Manly Council	The growth and spread of the plant must be controlled according to the measures specified in a management plan published by the local control authority	4

Common name	Scientific name	Alternate scientific name	Area to Which the Weed Control Order Applies	Control measures	Class
Lantana	Lantana species		Marrickville Council	The growth and spread of the plant must be controlled according to the measures specified in a management plan published by the local control authority	4
Lantana	Lantana species		Mosman Municipal Council	The growth and spread of the plant must be controlled according to the measures specified in a management plan published by the local control authority	4
Lantana	Lantana species		Nambucca Shire Council	The growth and spread of the plant must be controlled according to the measures specified in a management plan published by the local control authority	4
Lantana	Lantana species		North Sydney Council	The growth and spread of the plant must be controlled according to the measures specified in a management plan published by the local control authority	4
Lantana	Lantana species		Parramatta City Council	The growth and spread of the plant must be controlled according to the measures specified in a management plan published by the local control authority	4
Lantana	Lantana species		Pittwater Council	The growth and spread of the plant must be controlled according to the measures specified in a management plan published by the local control authority	4
Lantana	Lantana species		Port Macquarie- Hastings Council	The growth and spread of the plant must be controlled according to the measures specified in a management plan published by the local control authority	4
Lantana	Lantana species		Randwick City Council	The growth and spread of the plant must be controlled according to the measures specified in a management plan published by the local control authority	4
Lantana	Lantana species		Rockdale City Council	The growth and spread of the plant must be controlled according to the measures specified in a management plan published by the local control authority	4
Lantana	Lantana species		Ryde City Council	The growth and spread of the plant must be controlled according to the measures specified in a management plan published by the local control authority	4

4999

Common name	Scientific name	Alternate scientific name	Area to Which the Weed Control Order Applies	Control measures	Class
Lantana	Lantana species		Shellharbour City Council	The growth and spread of the plant must be controlled according to the measures specified in a management plan published by the local control authority	4
Lantana	Lantana species		Shoalhaven City Council	The growth and spread of the plant must be controlled according to the measures specified in a management plan published by the local control authority	4
Lantana	Lantana species		Strathfield Municipal Council	The growth and spread of the plant must be controlled according to the measures specified in a management plan published by the local control authority	4
Lantana	Lantana species		Sutherland Shire Council	The growth and spread of the plant must be controlled according to the measures specified in a management plan published by the local control authority	4
Lantana	Lantana species		Council of the City of Sydney	The growth and spread of the plant must be controlled according to the measures specified in a management plan published by the local control authority	4
Lantana	Lantana species		Warringah Council	The growth and spread of the plant must be controlled according to the measures specified in a management plan published by the local control authority	4
Lantana	Lantana species		Waverley Council	The growth and spread of the plant must be controlled according to the measures specified in a management plan published by the local control authority	4
Lantana	Lantana species		Willoughby City Council	The growth and spread of the plant must be controlled according to the measures specified in a management plan published by the local control authority	4
Lantana	Lantana species		Wollongong City Council	The growth and spread of the plant must be controlled according to the measures specified in a management plan published by the local control authority	4
Lantana	Lantana species		Woollahra Municipal Council	The growth and spread of the plant must be controlled according to the measures specified in a management plan published by the local control authority	4

Common name	Scientific name	Alternate scientific name	Area to Which the Weed Control Order Applies	Control measures	Class
Long-leaf willow primrose	Ludwigia longifolia		Cessnock City Council	The growth and spread of the plant must be controlled according to the measures specified in a management plan published by the local control authority	4
Long-leaf willow primrose	Ludwigia longifolia		Gosford City Council	The growth and spread of the plant must be controlled according to the measures specified in a management plan published by the local control authority	4
Long-leaf willow primrose	Ludwigia longifolia		Great Lakes Council	The growth and spread of the plant must be controlled according to the measures specified in a management plan published by the local control authority	4
Long-leaf willow primrose	Ludwigia longifolia		Greater Taree City Council	The growth and spread of the plant must be controlled according to the measures specified in a management plan published by the local control authority	4
Long-leaf willow primrose	Ludwigia longifolia		Lake Macquarie City Council	The growth and spread of the plant must be controlled according to the measures specified in a management plan published by the local control authority	4
Long-leaf willow primrose	Ludwigia longifolia		Maitland City Council	The growth and spread of the plant must be controlled according to the measures specified in a management plan published by the local control authority	4
Long-leaf willow primrose	Ludwigia longifolia		Newcastle City Council	The growth and spread of the plant must be controlled according to the measures specified in a management plan published by the local control authority	4
Long-leaf willow primrose	Ludwigia longifolia		Port Stephens Council	The growth and spread of the plant must be controlled according to the measures specified in a management plan published by the local control authority	4
Long-leaf willow primrose	Ludwigia longifolia		Wyong Shire Council	The growth and spread of the plant must be controlled according to the measures specified in a management plan published by the local control authority	4

Common name	Scientific name	Alternate scientific name	Area to Which the Weed Control Order Applies	Control measures	Class
Mother-of- millions	Bryophyllum daigremontianum Bryophyllum delagoense	Kalanchoe daigremontiana Kalanchoe delagoense Bryophyllum tubiflorum	Port Stephens Council	The growth and spread of the plant must be controlled according to the measures specified in a management plan published by the local control authority and the plant may not be sold, propagated or knowingly distributed	4
	Bryophyllum x houghtonii	Kalanchoe tubiflora Kalanchoe x houghtonii Bryophyllum daigremontianum x Bryophyllum		distributed	
	Bryophyllum pinnatum Bryophyllum proliferum	delagoense Bryophyllum daigremontianum x Bryophyllum tubiflorum Kalanchoe daigremontiana x Kalanchoe tubiflora Kalanchoe pinnata Bryophyllum calycinum Kalanchoe prolifera			
Privet (Broad-leaf)	Ligustrum lucidum		Newcastle City Council	The growth and spread of the plant must be controlled according to the measures specified in a management plan published by the local control authority and the plant may not be sold, propagated or knowingly distributed	4
Privet (Narrow leaf/ Chinese)	Ligustrum sinense		Glen Innes Severn Shire Council	The growth and spread of the plant must be controlled according to the measures specified in a management plan published by the local control authority and the plant may not be sold, propagated or knowingly distributed	4
Privet (Narrow- leaf/ Chinese)	Ligustrum sinense		Newcastle City Council	The growth and spread of the plant must be controlled according to the measures specified in a management plan published by the local control authority and the plant may not be sold, propagated or knowingly distributed	4

10. Insert into Schedule 4, in alphabetical order and under the corresponding columns, the for	ollowing
--	----------

Common name	Scientific name	Alternate scientific name	the Weed Control Order Applies	Control measures	Class
Arrowhead	Sagittaria montevidensis		Whole of NSW	The plant may not be sold, propagated or knowingly distributed	4
Bridal creeper	Asparagus asparagoides	Myrsiphyllum asparagoides, Asparagus medeoloides	Campbelltown City Council	The growth and spread of the plant must be controlled according to the measures specified in a management plan published by the local control authority and the plant may not be sold, propagated or knowingly distributed	4
Bridal creeper	Asparagus asparagoides	Myrsiphyllum asparagoides, Asparagus medeoloides	Greater Hume Shire Council	The growth and spread of the plant must be controlled according to the measures specified in a management plan published by the local control authority and the plant may not be sold, propagated or knowingly distributed	4
Bridal creeper	Asparagus asparagoides	Myrsiphyllum asparagoides, Asparagus medeoloides	The Council of the Shire of Hornsby	The growth and spread of the plant must be controlled according to the measures specified in a management plan published by the local control authority and the plant may not be sold, propagated or knowingly distributed	4
Bridal creeper	Asparagus asparagoides	Myrsiphyllum asparagoides, Asparagus medeoloides	The Council of the Municipality of Hunters Hill	The growth and spread of the plant must be controlled according to the measures specified in a management plan published by the local control authority and the plant may not be sold, propagated or knowingly distributed	4
Bridal creeper	Asparagus asparagoides	Myrsiphyllum asparagoides, Asparagus medeoloides	Ku-ring-gai Council	The growth and spread of the plant must be controlled according to the measures specified in a management plan published by the local control authority and the plant may not be sold, propagated or knowingly distributed	4
Bridal creeper	Asparagus asparagoides	Myrsiphyllum asparagoides, Asparagus medeoloides	Lane Cove Municipal Council	The growth and spread of the plant must be controlled according to the measures specified in a management plan published by the local control authority and the plant may not be sold, propagated or knowingly distributed	4
Bridal creeper	Asparagus asparagoides	Myrsiphyllum asparagoides, Asparagus medeoloides	Lockhart Shire Council	The growth and spread of the plant must be controlled according to the measures specified in a management plan published by the local control authority and the plant may not be sold, propagated or knowingly distributed	4
Bridal creeper	Asparagus asparagoides	Myrsiphyllum asparagoides, Asparagus medeoloides	Lord Howe Island Board	The growth and spread of the plant must be controlled according to the measures specified in a management plan published by the local control authority and the plant may not be sold, propagated or knowingly distributed	4

Common name	Scientific name	Alternate scientific name	Area to Which the Weed Control Order Applies	Control measures	Class
Bridal creeper	Asparagus asparagoides	Myrsiphyllum asparagoides, Asparagus medeoloides	Parramatta City Council	The growth and spread of the plant must be controlled according to the measures specified in a management plan published by the local control authority and the plant may not be sold, propagated or knowingly distributed	4
Bridal creeper	Asparagus asparagoides	Myrsiphyllum asparagoides, Asparagus medeoloides	Ryde City Council	The growth and spread of the plant must be controlled according to the measures specified in a management plan published by the local control authority and the plant may not be sold, propagated or knowingly distributed	4
Bridal creeper	Asparagus asparagoides	Myrsiphyllum asparagoides, Asparagus medeoloides	Willoughby City Council	The growth and spread of the plant must be controlled according to the measures specified in a management plan published by the local control authority and the plant may not be sold, propagated or knowingly distributed	4
Bridal creeper	Asparagus asparagoides	Myrsiphyllum asparagoides, Asparagus medeoloides	Whole of NSW except the local control authorities listed by name in Schedule 4 of this Order for this species	The plant may not be sold, propagated or knowingly distributed	4
Creeping knapweed/ Hardhead Thistle	Rhaponticum repens	Acroptilon repens	Balranald Shire Council	The growth and spread of the plant must be controlled according to the measures specified in a management plan published by the local control authority	4
Creeping knapweed/ Hardhead Thistle	Rhaponticum repens	Acroptilon repens	Central Murray County Council	The growth and spread of the plant must be controlled according to the measures specified in a management plan published by the local control authority	4
Creeping knapweed/ Hardhead Thistle	Rhaponticum repens	Acroptilon repens	The Council of the Shire of Wakool	The growth and spread of the plant must be controlled according to the measures specified in a management plan published by the local control authority	4
Lantana	Lantana species		The Council of the Municipality of Ashfield	The growth and spread of the plant must be controlled according to the measures specified in a management plan published by the local control authority and the plant may not be sold or knowingly distributed	4
Lantana	Lantana species		Auburn Council	The growth and spread of the plant must be controlled according to the measures specified in a management plan published by the local control authority and the plant may not be sold or knowingly distributed	4

Common name	Scientific name	Alternate scientific name	Area to Which the Weed Control Order Applies	Control measures	Class
Lantana	Lantana species		Bankstown City Council	The growth and spread of the plant must be controlled according to the measures specified in a management plan published by the local control authority and the plant may not be sold or knowingly distributed	4
Lantana	Lantana species		Bellingen Shire Council	The growth and spread of the plant must be controlled according to the measures specified in a management plan published by the local control authority and the plant may not be sold or knowingly distributed	4
Lantana	Lantana species		The Council of the City of Botany Bay	The growth and spread of the plant must be controlled according to the measures specified in a management plan published by the local control authority and the plant may not be sold or knowingly distributed	4
Lantana	Lantana species		Burwood Council	The growth and spread of the plant must be controlled according to the measures specified in a management plan published by the local control authority and the plant may not be sold or knowingly distributed	4
Lantana	Lantana species		Campbelltown City Council	The growth and spread of the plant must be controlled according to the measures specified in a management plan published by the local control authority and the plant may not be sold or knowingly distributed	4
Lantana	Lantana species		City of Canada Bay Council	The growth and spread of the plant must be controlled according to the measures specified in a management plan published by the local control authority and the plant may not be sold or knowingly distributed	4
Lantana	Lantana species		Canterbury City Council	The growth and spread of the plant must be controlled according to the measures specified in a management plan published by the local control authority and the plant may not be sold or knowingly distributed	4
Lantana	Lantana species		Cessnock City Council	The growth and spread of the plant must be controlled according to the measures specified in a management plan published by the local control authority and the plant may not be sold or knowingly distributed	4
Lantana	Lantana species		Clarence Valley Council	The growth and spread of the plant must be controlled according to the measures specified in a management plan published by the local control authority and the plant may not be sold or knowingly distributed	4

Common name	Scientific name	Alternate scientific name	Area to Which the Weed Control Order Applies	Control measures	Class
Lantana	<i>Lantana</i> species		Coffs Harbour City Council	The growth and spread of the plant must be controlled according to the measures specified in a management plan published by the local control authority and the plant may not be sold or knowingly distributed	4
Lantana	Lantana species		Fairfield City Council	The growth and spread of the plant must be controlled according to the measures specified in a management plan published by the local control authority and the plant may not be sold or knowingly distributed	4
Lantana	Lantana species		Far North Coast County Council	The growth and spread of the plant must be controlled according to the measures specified in a management plan published by the local control authority and the plant may not be sold or knowingly distributed	4
Lantana	Lantana species		Gloucester Shire Council	The growth and spread of the plant must be controlled according to the measures specified in a management plan published by the local control authority and the plant may not be sold or knowingly distributed	4
Lantana	Lantana species		Great Lakes Council	The growth and spread of the plant must be controlled according to the measures specified in a management plan published by the local control authority and the plant may not be sold or knowingly distributed	4
Lantana	Lantana species		Greater Taree City Council	The growth and spread of the plant must be controlled according to the measures specified in a management plan published by the local control authority and the plant may not be sold or knowingly distributed	4
Lantana	Lantana species		Holroyd City Council	The growth and spread of the plant must be controlled according to the measures specified in a management plan published by the local control authority and the plant may not be sold or knowingly distributed	4
Lantana	Lantana species		The Council of the Shire of Hornsby	The growth and spread of the plant must be controlled according to the measures specified in a management plan published by the local control authority and the plant may not be sold or knowingly distributed	4
Lantana	Lantana species		The Council of the Municipality of Hunters Hill	The growth and spread of the plant must be controlled according to the measures specified in a management plan published by the local control authority and the plant may not be sold or knowingly distributed	4

Common name	Scientific name	Alternate scientific name	Area to Which the Weed Control Order Applies	Control measures	Class
Lantana	Lantana species		Hurstville City Council	The growth and spread of the plant must be controlled according to the measures specified in a management plan published by the local control authority and the plant may not be sold or knowingly distributed	4
Lantana	Lantana species		Kempsey Shire Council	The growth and spread of the plant must be controlled according to the measures specified in a management plan published by the local control authority and the plant may not be sold or knowingly distributed	4
Lantana	Lantana species		The Council of the Municipality of Kiama	The growth and spread of the plant must be controlled according to the measures specified in a management plan published by the local control authority and the plant may not be sold or knowingly distributed	4
Lantana	Lantana species		Kogarah Municipal Council	The growth and spread of the plant must be controlled according to the measures specified in a management plan published by the local control authority and the plant may not be sold or knowingly distributed	4
Lantana	Lantana species		Ku-ring-gai Council	The growth and spread of the plant must be controlled according to the measures specified in a management plan published by the local control authority and the plant may not be sold or knowingly distributed	4
Lantana	Lantana species		Lane Cove Municipal Council	The growth and spread of the plant must be controlled according to the measures specified in a management plan published by the local control authority and the plant may not be sold or knowingly distributed	4
Lantana	Lantana species		Leichhardt Municipal Council	The growth and spread of the plant must be controlled according to the measures specified in a management plan published by the local control authority and the plant may not be sold or knowingly distributed	4
Lantana	Lantana species		Liverpool City Council	The growth and spread of the plant must be controlled according to the measures specified in a management plan published by the local control authority and the plant may not be sold or knowingly distributed	4
Lantana	Lantana species		Manly Council	The growth and spread of the plant must be controlled according to the measures specified in a management plan published by the local control authority and the plant may not be sold or knowingly distributed	4

Common name	Scientific name	Alternate scientific name	Area to Which the Weed Control Order Applies	Control measures	Class
Lantana	Lantana species		Marrickville Council	The growth and spread of the plant must be controlled according to the measures specified in a management plan published by the local control authority and the plant may not be sold or knowingly distributed	4
Lantana	Lantana species		Mosman Municipal Council	The growth and spread of the plant must be controlled according to the measures specified in a management plan published by the local control authority and the plant may not be sold or knowingly distributed	4
Lantana	Lantana species		Nambucca Shire Council	The growth and spread of the plant must be controlled according to the measures specified in a management plan published by the local control authority and the plant may not be sold or knowingly distributed	4
Lantana	Lantana species		North Sydney Council	The growth and spread of the plant must be controlled according to the measures specified in a management plan published by the local control authority and the plant may not be sold or knowingly distributed	4
Lantana	Lantana species		Parramatta City Council	The growth and spread of the plant must be controlled according to the measures specified in a management plan published by the local control authority and the plant may not be sold or knowingly distributed	4
Lantana	Lantana species		Pittwater Council	The growth and spread of the plant must be controlled according to the measures specified in a management plan published by the local control authority and the plant may not be sold or knowingly distributed	4
Lantana	Lantana species		Port Macquarie- Hastings Council	The growth and spread of the plant must be controlled according to the measures specified in a management plan published by the local control authority and the plant may not be sold or knowingly distributed	4
Lantana	Lantana species		Randwick City Council	The growth and spread of the plant must be controlled according to the measures specified in a management plan published by the local control authority and the plant may not be sold or knowingly distributed	4
Lantana	Lantana species		Rockdale City Council	The growth and spread of the plant must be controlled according to the measures specified in a management plan published by the local control authority and the plant may not be sold or knowingly distributed	4

Common name	Scientific name	Alternate scientific name	Area to Which the Weed Control Order Applies	Control measures	Class
Lantana	Lantana species		Ryde City Council	The growth and spread of the plant must be controlled according to the measures specified in a management plan published by the local control authority and the plant may not be sold or knowingly distributed	4
Lantana	Lantana species		Shellharbour City Council	The growth and spread of the plant must be controlled according to the measures specified in a management plan published by the local control authority and the plant may not be sold or knowingly distributed	4
Lantana	Lantana species		Shoalhaven City Council	The growth and spread of the plant must be controlled according to the measures specified in a management plan published by the local control authority and the plant may not be sold or knowingly distributed	4
Lantana	Lantana species		Strathfield Municipal Council	The growth and spread of the plant must be controlled according to the measures specified in a management plan published by the local control authority and the plant may not be sold or knowingly distributed	4
Lantana	Lantana species		Sutherland Shire Council	The growth and spread of the plant must be controlled according to the measures specified in a management plan published by the local control authority and the plant may not be sold or knowingly distributed	4
Lantana	Lantana species		Council of the City of Sydney	The growth and spread of the plant must be controlled according to the measures specified in a management plan published by the local control authority and the plant may not be sold or knowingly distributed	4
Lantana	Lantana species		Warringah Council	The growth and spread of the plant must be controlled according to the measures specified in a management plan published by the local control authority and the plant may not be sold or knowingly distributed	4
Lantana	Lantana species		Waverley Council	The growth and spread of the plant must be controlled according to the measures specified in a management plan published by the local control authority and the plant may not be sold or knowingly distributed	4
Lantana	Lantana species		Willoughby City Council	The growth and spread of the plant must be controlled according to the measures specified in a management plan published by the local control authority and the plant may not be sold or knowingly distributed	4

Common name	Scientific name	Alternate scientific name	Area to Which the Weed Control Order Applies	Control measures	Class
Lantana	Lantana species		Wollongong City Council	The growth and spread of the plant must be controlled according to the measures specified in a management plan published by the local control authority and the plant may not be sold or knowingly distributed	4
Lantana	Lantana species		Woollahra Municipal Council	The growth and spread of the plant must be controlled according to the measures specified in a management plan published by the local control authority and the plant may not be sold or knowingly distributed	4
Lantana	<i>Lantana</i> species		Whole of NSW except the local control authorities listed by name in Schedules 3 and 4 of this Order for these species	The plant may not be sold or knowingly distributed	4
Leafy elodea/ Dense waterweed/ Egeria	Egeria densa	Elodea densa	Whole of NSW	The plant may not be sold, propagated or knowingly distributed	4
Long-leaf willow primrose	Ludwigia longifolia		Cessnock City Council	The growth and spread of the plant must be controlled according to the measures specified in a management plan published by the local control authority and the plant may not be sold, propagated or knowingly distributed	4
Long-leaf willow primrose	Ludwigia longifolia		Gosford City Council	The growth and spread of the plant must be controlled according to the measures specified in a management plan published by the local control authority and the plant may not be sold, propagated or knowingly distributed	4
Long-leaf willow primrose	Ludwigia longifolia		Great Lakes Council	The growth and spread of the plant must be controlled according to the measures specified in a management plan published by the local control authority and the plant may not be sold, propagated or knowingly distributed	4
Long-leaf willow primrose	Ludwigia longifolia		Greater Taree City Council	The growth and spread of the plant must be controlled according to the measures specified in a management plan published by the local control authority and the plant may not be sold, propagated or knowingly distributed	4

Common name	Scientific name	Alternate scientific name	Area to Which the Weed Control Order Applies	Control measures	Class
Long-leaf willow primrose	Ludwigia longifolia		Lake Macquarie City Council	The growth and spread of the plant must be controlled according to the measures specified in a management plan published by the local control authority and the plant may not be sold, propagated or knowingly distributed	4
Long-leaf willow primrose	Ludwigia longifolia		Maitland City Council	The growth and spread of the plant must be controlled according to the measures specified in a management plan published by the local control authority and the plant may not be sold, propagated or knowingly distributed	4
Long-leaf willow primrose	Ludwigia longifolia		Newcastle City Council	The growth and spread of the plant must be controlled according to the measures specified in a management plan published by the local control authority and the plant may not be sold, propagated or knowingly distributed	4
Long-leaf willow primrose	Ludwigia longifolia		Port Stephens Council	The growth and spread of the plant must be controlled according to the measures specified in a management plan published by the local control authority and the plant may not be sold, propagated or knowingly distributed	4
Long-leaf willow primrose	Ludwigia longifolia		Wyong Shire Council	The growth and spread of the plant must be controlled according to the measures specified in a management plan published by the local control authority and the plant may not be sold, propagated or knowingly distributed	4
Long-leaf willow primrose	Ludwigia longifolia		Whole of NSW except the local control authorities listed by name in Schedules 3 and 4 of this Order for this species	The plant may not be sold, propagated or knowingly distributed	4
Privet (Broad-leaf)	Ligustrum lucidum		Bankstown City Council	The growth and spread of the plant must be controlled according to the measures specified in a management plan published by the local control authority and the plant may not be sold, propagated or knowingly distributed	4
Privet (Broad-leaf)	Ligustrum lucidum		The Council of the City of Botany Bay	The growth and spread of the plant must be controlled according to the measures specified in a management plan published by the local control authority and the plant may not be sold, propagated or knowingly distributed	4

Common name	Scientific name	Alternate scientific name	Area to Which the Weed Control Order Applies	Control measures	Class
Privet (Broad-leaf)	Ligustrum lucidum		Far North Coast County Council	The growth and spread of the plant must be controlled according to the measures specified in a management plan published by the local control authority and the plant may not be sold, propagated or knowingly distributed	4
Privet (Broad-leaf)	Ligustrum lucidum		Gwydir Shire Council	The growth and spread of the plant must be controlled according to the measures specified in a management plan published by the local control authority and the plant may not be sold, propagated or knowingly distributed	4
Privet (Broad-leaf)	Ligustrum lucidum		Liverpool City Council	The growth and spread of the plant must be controlled according to the measures specified in a management plan published by the local control authority and the plant may not be sold, propagated or knowingly distributed	4
Privet (Broad-leaf)	Ligustrum lucidum		Mid-Western Regional Council	The growth and spread of the plant must be controlled according to the measures specified in a management plan published by the local control authority and the plant may not be sold, propagated or knowingly distributed	4
Privet (Broad-leaf)	Ligustrum lucidum		Sutherland Shire Council	The growth and spread of the plant must be controlled according to the measures specified in a management plan published by the local control authority and the plant may not be sold, propagated or knowingly distributed	4
Privet (Broad-leaf)	Ligustrum lucidum		Waverley Council	The growth and spread of the plant must be controlled according to the measures specified in a management plan published by the local control authority and the plant may not be sold, propagated or knowingly distributed	4
Privet (Broad-leaf)	Ligustrum lucidum		Woollahra Municipal Council	The growth and spread of the plant must be controlled according to the measures specified in a management plan published by the local control authority and the plant may not be sold, propagated or knowingly distributed	4
Privet (Narrow- leaf/ Chinese)	Ligustrum sinense		Bankstown City Council	The growth and spread of the plant must be controlled according to the measures specified in a management plan published by the local control authority and the plant may not be sold, propagated or knowingly distributed	4
Privet (Narrow- leaf/ Chinese)	Ligustrum sinense		The Council of the City of Botany Bay	The growth and spread of the plant must be controlled according to the measures specified in a management plan published by the local control authority and the plant may not be sold, propagated or knowingly distributed	4

Common name	Scientific name	Alternate scientific name	Area to Which the Weed Control Order Applies	Control measures	Class
Privet (Narrow- leaf/ Chinese)	Ligustrum sinense		Far North Coast County Council	The growth and spread of the plant must be controlled according to the measures specified in a management plan published by the local control authority and the plant may not be sold, propagated or knowingly distributed	4
Privet (Narrow- leaf/ Chinese)	Ligustrum sinense		Glen Innes Severn Shire Council	The growth and spread of the plant must be controlled according to the measures specified in a management plan published by the local control authority and the plant may not be sold, propagated or knowingly distributed	4
Privet (Narrow- leaf/ Chinese)	Ligustrum sinense		Gwydir Shire Council	The growth and spread of the plant must be controlled according to the measures specified in a management plan published by the local control authority and the plant may not be sold, propagated or knowingly distributed	4
Privet (Narrow- leaf/ Chinese)	Ligustrum sinense		Liverpool City Council	The growth and spread of the plant must be controlled according to the measures specified in a management plan published by the local control authority and the plant may not be sold, propagated or knowingly distributed	4
Privet (Narrow- leaf/ Chinese)	Ligustrum sinense		Mid-Western Regional Council	The growth and spread of the plant must be controlled according to the measures specified in a management plan published by the local control authority and the plant may not be sold, propagated or knowingly distributed	4
Privet (Narrow- leaf/ Chinese)	Ligustrum sinense		Sutherland Shire Council	The growth and spread of the plant must be controlled according to the measures specified in a management plan published by the local control authority and the plant may not be sold, propagated or knowingly distributed	4
Privet (Narrow- leaf/ Chinese)	Ligustrum sinense		Waverley Council	The growth and spread of the plant must be controlled according to the measures specified in a management plan published by the local control authority and the plant may not be sold, propagated or knowingly distributed	4
Privet (Narrow- leaf/ Chinese)	Ligustrum sinense		Woollahra Municipal Council	The growth and spread of the plant must be controlled according to the measures specified in a management plan published by the local control authority and the plant may not be sold, propagated or knowingly distributed	4

11. Remove from Schedule 5, in alphabetical order and under the corresponding columns, the following

Common name	Scientific name	Alternate scientific name	Area to Which the Weed Control Order Applies	Control measures	Contro Class
Arrowhead	Sagittaria montevidensis		Whole of NSW	The requirements in the Noxious Weeds Act 1993 for a notifiable weed must be complied with	5
Bridal creeper	Asparagus asparagoides	Myrsiphyllum asparagoides, Asparagus medeoloides	Whole of NSW	The requirements in the Noxious Weeds Act 1993 for a notifiable weed must be complied with	5
Cabomba	Cabomba caroliniana		Whole of NSW	The requirements in the Noxious Weeds Act 1993 for a notifiable weed must be complied with	5
Espartillo	Achnatherum brachychaetum	Stipa brachychaetum	Whole of NSW	The requirements in the Noxious Weeds Act 1993 for a notifiable weed must be complied with	5
Lantana	Lantana species		Whole of NSW	The requirements in the Noxious Weeds Act 1993 for a notifiable weed must be complied with	5
Leafy elodea/ Dense waterweed/ Egeria	Egeria densa	Elodea densa	Whole of NSW	The requirements in the Noxious Weeds Act 1993 for a notifiable weed must be complied with	5
Long-leaf willow primrose	Ludwigia longifolia		Whole of NSW	The requirements in the Noxious Weeds Act 1993 for a notifiable weed must be complied with	5
Onion grass	All <i>Romulea</i> species and varieties except <i>R. rosea</i> var. <i>australis</i>		Whole of NSW	The requirements in the Noxious Weeds Act 1993 for a notifiable weed must be complied with	5
Oxalis	All Oxalis species and varieties except the native species O. chnoodes, O. exilis, O. perennans, O. radicosa, O. rubens, and O. thompsoniae		Whole of NSW	The requirements in the Noxious Weeds Act 1993 for a notifiable weed must be complied with	5
Sand oat	Avena strigosa		Whole of NSW	The requirements in the Noxious Weeds Act 1993 for a notifiable weed must be complied with	5

2. Insert into Schedule 5, in alphabetical order and under the corresponding columns, the following					
Common name	Scientific name	Alternate scientific name	Area to Which the Weed Control Order Applies	Control measures	Control Class
Cabomba	All <i>Cabomba</i> species except <i>C. furcata</i>		Whole of NSW	The requirements in the Noxious Weeds Act 1993 for a notifiable weed must be complied with	5
Espartillo	Amelichloa brachychaeta	Achnatherum brachychaetum Stipa brachychaetum	Whole of NSW	The requirements in the Noxious Weeds Act 1993 for a notifiable weed must be complied with	5
Espartillo	Amelichloa caudata	Achnatherum caudatum Stipa caudata	Whole of NSW	The requirements in the Noxious Weeds Act 1993 for a notifiable weed must be complied with	

Dated this 22nd day of September 2010

STEVE WHAN, M.P., Minister for Primary Industries

Land and Property Management Authority

ARMIDALE OFFICE 108 Faulkner Street (PO Box 199A), Armidale NSW 2350 Phone: (02) 6770 3100 Fax (02) 6771 5348

NOTIFICATION OF CLOSING OF ROAD

IN pursuance of the provisions of the Roads Act 1993, the road hereunder described is closed and the land comprised therein ceases to be a public road and the rights of passage and access that previously existed in relation to the road are extinguished. On road closing, title to the land comprising the former public road vests in the body specified in the Schedule hereunder.

> TONY KELLY, M.L.C., Minister for Lands

Description

Land District – Armidale; L.G.A. – Armidale Dumaresq

Road Closed: Lot 1, DP 1155288 at Black Mountain, Parish Tilbuster, County Sandon.

File No.: AE06 H 139.

Schedule

On closing, the land within Lot 1, DP 1155288 remains vested in the State of New South Wales as Crown Land.

BOARD OF SURVEYING AND SPATIAL INFORMATION Panorama Avenue (PO Box 143), Bathurst NSW 2795 Phone: (02) 6332 8238 Fax: (02) 6332 8240

SURVEYING AND SPATIAL INFORMATION ACT 2002

Restoration of Name to the Register of Surveyors

PURSUANT to the provisions of the Surveying and Spatial Information Act 2002, section 10A (3), the undermentioned Land Surveyors has been restored to the Register of Surveyors.

Name	Date of Original Registration	Removal Date	Restoration Date
David John BARRINGTON.	23 September 1994.	1 September 2010.	20 September 2010.
Evan David CARMAN.	30 March 1990.	1 September 2010.	20 September 2010.
Barry Joseph COOPER.	13 March 1981.	1 September 2010.	16 September 2010.
Jason ESTEPHAN.	29 October 2008.	1 September 2009.	13 September 2010.
Andrew Peter FORD.	30 September 2003.	1 September 2010.	20 September 2010.
Matthew Peter FORSYTH.	25 March 1994.	1 September 2010.	16 September 2010.
Brian John FRANKLIN.	22 October 1976.	1 September 2010.	20 September 2010.
Matthew David GREIG.	11 January 2008.	1 September 2010.	17 September 2010.
Daniel James HANNIGAN.	19 March 1993.	1 September 2010.	16 September 2010.
David John HEGERTY.	10 November 1999.	1 September 2010.	16 September 2010.
Peter Gregory JACOBS.	29 April 2010.	1 September 2010.	20 September 2010.
Thanh Ngoc LE.	7 April 2006.	1 September 2010.	21 September 2010.
Stephen Joseph MITCHELL.	5 April 2001.	1 September 2010.	20 September 2010.
Anthon Lawrence O'CONNOR.	30 November 1998.	1 September 2010.	17 September 2010.
James Edward OLLIS.	29 March 1974.	1 September 2010.	13 September 2010.
Ross Albert ROBINSON.	13 November 1996.	1 September 2010.	15 September 2010.
Eric Joseph E. SCERRI.	18 September 1992.	1 September 2010.	20 September 2010.
Paul Thomas TOMKINSON.	20 April 1978.	31 August 2008.	17 September 2010.
John Lubbertus VAN DER WERFF.	1 April 1974.	1 September 2010.	23 September 2010.

W. A. WATKINS, am, President

S. G. GLENCORSE, Registrar

SURVEYING AND SPATIAL INFORMATION ACT 2002

Restoration of Name to the Register of Surveyors

PURSUANT to the provisions of the Surveying and Spatial Information Act 2002, section 10A (3), the undermentioned Mining Surveyors (Unrestricted) has been restored to the Register of Surveyors.

Name John Alexander BLACKADDER. Daniel Patrick CHERRY.

4 September 2003. 21 October 2005.

Date of Original Registration

*Removal Date*1 September 2010.1 September 2010.

Restoration Date 17 September 2010. 22 September 2010.

W. A. WATKINS, am, President

S. G. GLENCORSE, Registrar

GOULBURN OFFICE 159 Auburn Street (PO Box 748), Goulburn NSW 2580 Phone: (02) 4824 3700 Fax: (02) 4822 4287

NOTIFICATION OF CLOSING OF A ROAD

IN pursuance of the provisions of the Roads Act 1993, the road hereunder described is closed and the lands comprised therein cease to be public road and the rights of passage and access that previously existed in relation to the road is extinguished. Upon closing, title to the land, comprising the former public road, vests in the body specified in the Schedule hereunder.

> TONY KELLY, M.L.C., Minister for Lands

Description

Parish – Larbert; County – Murray; Land District – Braidwood; L.G.A. – Palerang

Lot 1, DP 1155825 (not being land under the Real Property Act).

File No.: GB05 H 223:JK.

Schedule

On closing, the title for the land in Lot 1, DP 1155825 remains vested in the State of New South Wales as Crown Land.

Description

Parish – Marulan; County – Argyle; Land District – Goulburn; L.G.A. – Goulburn Mulwaree

Lots 1, 2 and 3, DP 1155889 (not being land under the Real Property Act).

File No.: 09/105250.

Schedule

On closing, the title for the land in Lots 1, 2 and 3, DP 1155889 remains vested in Goulburn Mulwaree Council as operational land.

Description

Parish – Hume; County – Murray; Land District – Yass; L.G.A. – Yass Valley

Lot 1, DP 1150666 (not being land under the Real Property Act).

File No.: 08/8334.

Schedule

On closing, the title for the land in Lot 1, DP 1150666 remains vested in Yass Valley Council as operational land.

In accordance with section 44 of the Roads Act 1993, the Crown consents to the land in Lot 1, DP 1150666 being vested in the Yass Valley Council as operational land, to be given by the Council as compensation for other land acquired by the Council for the purpose of the Roads Act 1993.

ROADS ACT 1993

ORDER

Transfer of Crown Road to a Council

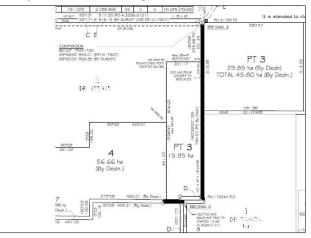
IN pursuance of the provisions of section 151 of the Act, the Crown road specified in Schedule 1 is transferred to the roads authority specified in Schedule 2 hereunder, as from the date of publication of this notice and as from that date the road specified in Schedule 1 ceases to be a Crown road.

> TONY KELLY, M.L.C., Minister for Lands

SCHEDULE 1

Parish – Oallen; County – Argyle; Land District – Goulburn; L.G.A. – Goulburn Mulwaree

Description: Crown road east of Lot 28, DP 750041 and Lot 2, DP 877947 and part north of Lot 65, DP 750041 (as shown by black colour in diagram below).



SCHEDULE 2

Roads Authority: Goulburn Mulwaree. Council's Reference: DA/0486/0708. File No.: 10/05046.

SCHEDULE 1

Parish – Yarrawa; County – Camden; Land District – Moss Vale; L.G.A. – Wingecarribee; Town – Robertson

Description: Crown road part east of Lot 11, DP 738381 (as shown by black colour in diagram below).



NEW SOUTH WALES GOVERNMENT GAZETTE No. 118

SCHEDULE 2

Roads Authority: Wingecarribee.

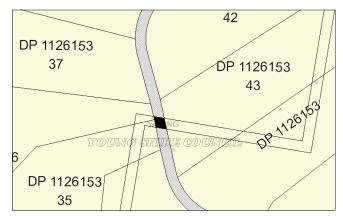
Council's Reference: SH:7452/1.

File No.: 10/06819.

SCHEDULE 1

Parish – Dananbilla; County – Monteagle; Land District – Young; L.G.A. – Young

Description: Crown road shown as Lot 54, DP 1126153 (as shown by black colour in diagram below).



SCHEDULE 2

Roads Authority: Young.

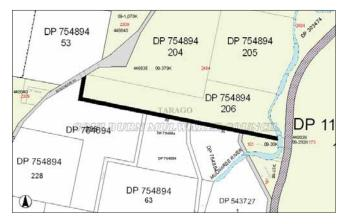
Council's Reference: 2007/DA-00054.

File No.: 10/05042.

SCHEDULE 1

Parish – Merigan; County – Murray; Land District – Queanbeyan; L.G.A. – Goulburn Mulwaree

Description: Crown road south and west of Lot 206, DP 754894 (as shown by black colour in diagram below).



SCHEDULE 2

Roads Authority: Goulburn Mulwaree. Council's Reference: 129/0607/DA. File No.: 10/05043.

SCHEDULE 1

Parish – Thurralilly; County – Murray; Land District – Queanbeyan; L.G.A. – Palerang

Description: Crown road through Lot 49, DP 754910 (as shown by black colour in diagram below).



SCHEDULE 2

Roads Authority: Palerang.

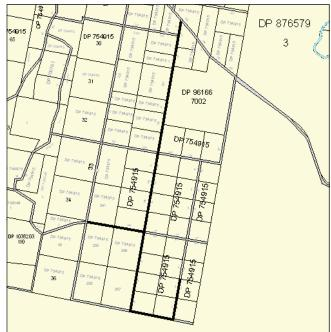
Council's Reference: DEV.2007.0490.

File No.: 10/05045.

SCHEDULE 1

Parish – Wamboin; County – Murray; Land District – Queanbeyan; L.G.A. – Palerang

Description: Crown road west of Lots 217, 218, 225, 230, 234, 239, 243 248, 251, 256, 259, 254 and 261, DP 754915; south of Lots 259 and 260, DP 754915 and west of Lot 7002, DP 96166 (as shown by black colour in diagram below).



SCHEDULE 2

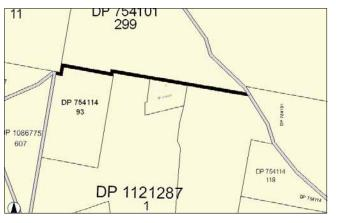
Roads Authority: Palerang.

Council's Reference: 065246 (voucher number). File No.: 10/05047.

SCHEDULE 1

Parish – Garway; County – King; Land District – Queanbeyan; L.G.A. – Upper Lachlan

Description: Crown road north of Lots 1 and 2, DP 1121287; Lot 3, DP 218494; south and part west of Lot 93, DP 754114 (as shown by black colour in diagram below).

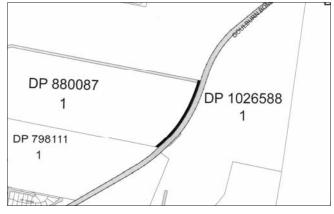


SCHEDULE 2 Roads Authority: Upper Lachlan. Council's Reference: pn:cg 6810.doc. File No.: 10/15666.

SCHEDULE 1

Parish – Currandooly; County – Murray; Land District – Queanbeyan; L.G.A. – Palerang

Description: Crown road east of Lot 1, DP 880087 along the railway line (as shown by black colour in diagram below).



SCHEDULE 2

Roads Authority: Palerang.

Council's Reference: Letter of 22 Sept 2010. GC. File No.: 10/15667.

GRAFTON OFFICE 76 Victoria Street (PO Box 272), Grafton NSW 2460 Phone: (02) 6640 3400 Fax: (02) 6642 5375

ROADS ACT 1993

ORDER

Transfer of a Crown Road to a Council

IN pursuance of the provisions of section 151, Roads Act 1993, the Crown roads specified in Schedule 1 is hereby transferred to the Roads Authority specified in Schedule 2 hereunder, as from the date of publication of this notice and as from the date, the road specified in Schedule 1, ceases to be Crown road.

> TONY KELLY, M.L.C. Minister for Lands

SCHEDULE 1

Parish – Terranora; County – Rous Land District – Murwillumbah; Shire – Tweed Shire Council

Part Crown public road fronting Duroby Creek adjoining Lot 106, DP1021504 at Terranora.

Width to be Transferred: Whole width.

SCHEDULE 2

Roads Authority: Tweed Shire Council.

Council's Reference: Crown roads - Terranora.

LPMA Reference: 08/6369.

SCHEDULE 1

Parish – Great Marlow; County – Clarence;

Land District – Grafton; Shire – Clarence Valley Council

Crown public road south, east and south east of Lot 321, DP 634082; south of Lot 2, DP 1054169 and Lot 2, DP 534434.

Width to be Transferred: 20.115 wide.

SCHEDULE 2

Roads Authority: Clarence Valley Council.

Council's Reference: Mountain View.

LPMA Reference: 10/15630.

DISSOLUTION OF RESERVE TRUST

PURSUANT to section 92(3) of the Crown Lands Act 1989. the reserve trust specified in Column 1 of the Schedules hereunder, which was established in respect of the reserve specified opposite thereto in Column 2 of the Schedules, is dissolved.

> TONY KELLY, M.L.C., Minister for Lands

SCHEDULE 1

Column 1

Horseshoe Creek Public Hall Reserve Trust.

Column 2 Reserve No.: 72303. Public Purpose: Public hall. Notified: 6 June 1947.

Column 1

Reserve No.: 57458. Public Purpose: Public recreation. Notified: 26 September 1924. Reserve No.: 82860. Public Purpose: Public recreation. Notified: 21 October 1960. File No.: 10/15360.

Column 2

SCHEDULE 2

Column 2

Column 1 Old Bonalbo (R86567) Reserve Trust.

Kyogle (R87232) Reserve

Column 1

Trust.

Reserve No.: 86567. Public Purpose: Public recreation. Notified: 22 December 1967. File No.: 10/15360.

SCHEDULE 3

Column 2 Reserve No.: 87232. Public Purpose: Public recreation. Notified: 20 June 1969. File No.: 10/15360.

SCHEDULE 4

Column 2

Column 2

Column 2

Column 1 Fairy Mount (R69277) Reserve Trust.

Reserve No.: 69277. Public Purpose: Public recreation. Notified: 7 June 1940. File No.: 10/15360.

SCHEDULE 5

Column 1 Cedar Point (R63033) Reserve Trust.

Reserve No.: 63033. Public Purpose: Public

recreation. Notified: 13 November 1931. File No.: 10/15360.

SCHEDULE 6

Column 1 Cedar Point Public Hall Reserve Trust.

Reserve No.: 58107. Public Purpose: Public hall. Notified: 26 June 1925. File No.: 10/15360.

SCHEDULE 7

Column 1 Mount Street Recreation Reserve Trust.

Column 2

Reserve No.: 97087. Public Purpose: Public recreation. Notified: 16 December 1983. File No.: 10/15360.

NEW SOUTH WALES GOVERNMENT GAZETTE No. 118

SCHEDULE 8

Column 1 Memorial Park Reserve Trust.

Column 2 Reserve No.: 70864. Public Purpose: Public recreation. Notified: 9 April 1943. File No.: 10/15360.

SCHEDULE 9

Column 1

Wiangaree (R57843) Reserve Trust.

Column 2 Reserve No.: 57843. Public Purpose: Public recreation. Notified: 13 March 1925. File No.: 10/15360.

ESTABLISHMENT OF RESERVE TRUST

PURSUANT to section 92(1) of the Crown Lands Act 1989, the reserve trust specified in Column 1 of the Schedule hereunder, is established under the name stated in that Column and is appointed as trustee of the reserve specified opposite thereto in Column 2 of the Schedule.

> TONY KELLY, M.L.C., Minister for Lands

SCHEDULE

Column 1

Gateway to the Rainforest Reserves Trust.

Column 2 Reserve No. Public Purpo recreation Notified: 26 Reserve No. Public Purpo recreation Notified: 21 Reserve No. Public Purpo Notified: 6 J Reserve No. Public Purpo recreation Notified: 13 Reserve No. Public Purpo recreation. Notified: 9 A Reserve No. Public Purpo recreation Notified: 16 Reserve No. Public Purpo Notified: 26 Reserve No. Public Purpo recreation Notified: 13 Reserve No. Public Purpo recreation Notified: 20

NEW SOUTH WALES GOVERNMENT GAZETTE No. 118

Column 1

Column 2 Reserve No.: 69277. Public Purpose: Public recreation. Notified: 7 June 1940. Reserve No.: 86567. Public Purpose: Public recreation. Notified: 22 December 1967. Reserve No.: 89945. Public Purpose: Public recreation. Notified: 8 October 1976. File No.: 10/15360.

APPOINTMENT OF CORPORATION TO MANAGE **RESERVE TRUST**

PURSUANT to section 95 of the Crown Lands Act 1989, the corporation specified in Column 1 of the Schedule hereunder, is appointed to manage the affairs of the reserve trust specified opposite thereto in Column 2, which is trustee of the reserve referred to in Column 3 of the Schedule.

> TONY KELLY, M.L.C., Minister for Lands

		SCHEDU	JLE
	Column 1	Column 2	Column 3
o.: 57458. pose: Public 1.	Kyogle Council.	Gateway to the Rainforest Reserves Trust.	Reserve No.: 57458. Public Purpose: Public recreation. Notified: 26 September 1924.
5 September 1924. .: 82860. pose: Public			Reserve No.: 82860. Public Purpose: Public recreation. Notified: 21 October 1960.
n. l October 1960. p.: 72303.			Reserve No.: 72303. Public Purpose: Public hall. Notified: 6 June 1947.
oose: Public hall. June 1947. o.: 57843. oose: Public			Reserve No.: 57843. Public Purpose: Public recreation. Notified: 13 March 1925.
n. 3 March 1925. 9.: 70864.			Reserve No.: 70864. Public Purpose: Public recreation. Notified: 9 April 1943.
oose: Public 1. April 1943. 0.: 97087.			Reserve No.: 97087. Public Purpose: Public recreation. Notified: 16 December 1983.
oose: Public 1. 5 December 1983.			Reserve No.: 58107. Public Purpose: Public hall. Notified: 26 June 1925.
b.: 58107. bose: Public hall. 5 June 1925.			Reserve No.: 63033. Public Purpose: Public recreation. Notified: 13 November 1931.
o.: 63033. pose: Public 1.			Reserve No.: 87232. Public Purpose: Public recreation.
November 1931.			Notified: 20 June 1969.
b.: 87232. pose: Public 1.			Reserve No.: 69277. Public Purpose: Public recreation. Notified: 7 June 1940.
ose: Public			Public Purpose: recreation.

5022

Bonalbo Norman Johnston

Column 3 Reserve No.: 86567. Public Purpose: Public recreation. Notified: 22 December 1967. Reserve No.: 89945. Public Purpose: Public recreation. Notified: 8 October 1976. File No.: 10/15360.

For a term commencing the date of this notice and expiring 30 September 2015.

NOTIFICATION OF CLOSING OF ROAD

IN pursuance of the provisions of the Roads Act 1993, the road hereunder described is closed and the land comprised therein ceases to be a public road and the rights of passage and access that previously existed in relation to the road are extinguished. On road closing, title to the land comprising the former public road vests in the body specified in the Schedule hereunder.

> TONY KELLY, M.L.C., Minister for Lands

Description

Land District – Lismore; L.G.A. –Lismore City Council

Roads Closed: Lots 1, 2 and 3, DP 1150151 at Wyrallah, Parish East Gundurimba, County Rous.

File No.: GF06 H 286.

Schedule

On closing, the land within Lots 1, 2 and 3, DP 1150151 will remain vested in Lismore City Council as operational land for the purposes of the Local Government Act 1993.

Councils Reference: R5238.

Description

Land District – Grafton; L.G.A. – Coffs Harbour

Road Closed: Lot 1, DP 1153151 at Coramba, Parish Moonee, County Fitzroy.

File No.: GF05 H 160.

Schedule

On closing, the land within Lot 1, DP 1153151 remains vested in the State of New South Wales as Crown Land.

Description

Land District – Grafton; L.G.A. – Clarence Valley

Road Closed: Lot 2, DP 1150850, Parish Kremnos, County Fitzroy.

File No.: 09/15263.

Schedule

On closing, the land within Lot 2, DP 1150850 remains vested in the State of New South Wales as Crown Land.

APPOINTMENT OF TRUST BOARD MEMBERS

PURSUANT to section 93 of the Crown Lands Act 1989, the persons whose names are specified in Column 1 of the Schedule hereunder, are appointed for the terms of office specified, as members of the trust board for the reserve trust specified opposite thereto in Column 2, which has been established and appointed as trustee of the reserve referred to opposite thereto in Column 3 of the Schedule.

> TONY KELLY, M.L.C., Minister for Lands

SCHEDULE

Column 2

Eatonsville

Public Hall

Trust.

Column 1 Mavis Marion GREEN (new member), Barry Gerard GREEN (new member).

Column 3 Dedication No.: 540072. Public Purpose: Public hall. Notified: 2 November 1956. File No.: 09/08215.

Term of Office

For a term commencing the date of this notice and expiring 27 August 2014.

ADDITION TO RESERVED CROWN LAND

PURSUANT to section 88 of the Crown Lands Act 1989, the Crown Land specified in Column 1 of the Schedules hereunder, is added to the reserved land specified opposite thereto in Column 2 of the Schedules.

> TONY KELLY, M.L.C., Minister for Lands

Lot 7319, DP No. 1128430#, Parish Cudgen, County

Rous.

SCHEDULE 1

Column 1	Column 2
Land District: Murwillumbah.	Reserve No.: 1001008.
Local Government Area:	Public Purpose: Public
Tweed Shire Council.	recreation and coastal
Locality: Tweed Shire Coast.	environmental protection.
Lot 13, DP No. 830655,	Notified: 31 October 1997.
Parish Terranora,	Lot 7326, DP No. 1128433#,
County Rous.	Parish Mooball, County
Lot 21, DP No. 833570,	Rous.
Parish Terranora,	Lot 7324, DP No. 1128433#,
County Rous.	Parish Mooball, County
Lot 22, DP No. 833570,	Rous.
Parish Terranora,	Lot 7325, DP No. 1128433#,
County Rous.	Parish Cudgen, County
Lot 20, DP No. 833570,	Rous.
Parish Terranora,	Lot 7323, DP No. 1128435#,
County Rous.	Parish Cudgen, County
Area: 25.48 hectares.	Rous.
File No.: 10/06851.	Lot 7322, DP No. 1128434#,
	Parish Cudgen, County
	Rous.
	Lot 7321, DP No. 1128431#,
	Parish Cudgen, County
	Rous.
	Lot 7320, DP No. 1128431#,
	Parish Cudgen, County
	Rous

Column 1

Column	1

5024

Column 2 Lot 7324, DP No. 1128432#, Parish Terranora, County Rous. Lot 7323, DP No. 1128432#, Parish Terranora, County Rous. Lot 7322, DP No. 1128432#, Parish Mooball, County Rous. Lot 7015, DP No. 1113912#, Parish Mooball, County Rous. Lot 7016, DP No. 1113907#, Parish Mooball, County Rous. Lot 2, DP No. 1101923, Parish Cudgen, County Rous. Lot 7013, DP No. 1120238#, Parish Mooball, County Rous. Lot 7073, DP No. 1113467#, Parish Cudgen, County Rous. Lot 7069, DP No. 1113590#, Parish Cudgen, County Rous. Lot PT 7074, DP No. 1113900#, Parish Cudgen, County Rous. Lot 7004, DP No. 1056643, Parish Cudgen, County Rous. Lot 7063, DP No. 1113567#, Parish Cudgen, County Rous. Lot 4, DP No. 820053, Parish Cudgen, County Rous. Lot 7011, DP No. 1055324, Parish Cudgen, County Rous. Lot 7061, DP No. 1113874#, Parish Cudgen, County Rous. Lot 489, DP No. 47021, Parish Cudgen, County Rous. Lot 7019, DP No. 1055321#, Parish Cudgen, County Rous. Lot 7022, DP No. 1113031#, Parish Terranora, County Rous. Lot 7310, DP No. 1128664, Parish Mooball, County Rous. Lot 7007, DP No. 1056645#, Parish Cudgen, County Rous. Lot 7060, DP No. 1113577#, Parish Cudgen, County Rous. Lot PT 100, DP No. 1117102, Parish Cudgen, County Rous.

Column 2 Lot 201, DP No. 1030080, Parish Cudgen, County Rous. Lot 7022, DP No. 1113440#, Parish Mooball, County Rous. Lot 7014, DP No. 1120347#, Parish Mooball, County Rous. Lot 7072, DP No. 1113466#, Parish Cudgen, County Rous. Lot 7071, DP No. 1113401#, Parish Cudgen, County Rous. Lot 7070, DP No. 1113401#, Parish Cudgen, County Rous. Lot 410, DP No. 755701, Parish Cudgen, County Rous. Lot 7064, DP No. 1113596#, Parish Cudgen, County Rous. Lot 7014, DP No. 1068896#, Parish Cudgen, County Rous. Lot 171, DP No. 755701, Parish Cudgen, County Rous. Lot 517, DP No. 729286, Parish Cudgen, County Rous. Lot 7018, DP No. 1055321, Parish Cudgen, County Rous. Lot 7015, DP No. 1068895#, Parish Cudgen, County Rous. Lot 7010, DP No. 1055324, Parish Cudgen, County Rous. Lot 7009, DP No. 1055324, Parish Cudgen, County Rous. Lot 335, DP No. 755701, Parish Cudgen, County Rous. Lot 169, DP No. 755701, Parish Cudgen, County Rous. Lot 649, DP No. 755740, Parish Terranora, County Rous. Lot 7056, DP No. 1113366#, Parish Cudgen, County Rous. Lot PT 7079, DP No. 1112977#, Parish Terranora, County Rous. Lot 7075, DP No. 1071318#, Parish Terranora, County Rous.

> Lot 713, DP No. 728231, Parish Terranora, County Rous.

Column 1

Column 2

- Lot 406, DP No. 755740, Parish Terranora, County Rous.
- Lot 403, DP No. 755740, Parish Terranora, County Rous.
- Lot 7012, DP No. 1065742, Parish Terranora, County Rous.
- Lot 7065, DP No. 1057134, Parish Terranora, County Rous.
- Lot 7011, DP No. 1065741, Parish Terranora, County Rous.
- Lot 7101, DP No. 1113339#, Parish Terranora, County Rous.
- Lot 7335, DP No. 1154509#, Parish Cudgen, County Rous.
- Lot 500, DP No. 1095235, Parish Cudgen, County Rous.
- Lot PT 2, DP No. 1122062, Parish Cudgen, County Rous. New Area: About 692.2

hectares.

Disclaimer: Please note that the above Lot numbers marked # are for Departmental use only.

SCHEDULE 2

Column 1 Column 2 Land District: Murwillumbah. Reserve No.: 74701. Local Government Area: Public Purpose: Public Byron Shire Council. recreation. Locality: Brunswick. Notified: 18 January 1952. Lot 40, DP No. 1134059, Lot 102, DP No. 851964, Parish Brunswick, Parish Brunswick, County County Rous. Rous. Area: 1277 square metres. Lot 101, DP No. 851964, File No.: 10/15243. Parish Brunswick, County Rous.

New Area: 2.468 hectares.

NOWRA OFFICE 5 O'Keefe Avenue (PO Box 309), Nowra NSW 2541 Phone: (02) 4428 9100 Fax: (02) 4421 2172

NOTIFICATION OF CLOSING OF ROAD

IN pursuance of the provisions of the Roads Act 1993, the road hereunder described is closed and the land comprised therein ceases to be public road and the rights of passage and access that previously existed in relation to the road are extinguished. On road closing, title to the land comprising the former public road vests in the body specified in the Schedule hereunder.

> TONY KELLY, M.L.C., Minister for Lands

Description

Parish – Candelo; County – Auckland; Land District – Bega; Local Government Area – Bega Valley

Road Closed: Lot 1, DP 1155821 at Candelo.

File No.: 10/06566.

Schedule

On closing, the land within Lot 1, DP 1155821 remains vested in the State of New South Wales as Crown Land.

Description

Parish – Broughton; County – Camden; Land District – Kiama; Local Government Area – Kiama

Road Closed: Lot 1, DP 1154430 at Broughton Village.

File No.: 09/6962.

Schedule

On closing, the land within Lot 1, DP 1154430 remains vested in the State of New South Wales as Crown Land.

ERRATUM

THE notice appearing in the *New South Wales Government Gazette* of 5 May 2006, Folio 2706, under the heading "Establishment of Reserve Trust" as Trustee of Reserve 97869 for Cemetery Purposes and Dedication 1003013 for Cemetery (Files NA82 R 49 and NA01 R 22) is amended by the insertion of the following paragraph at the end of the notification:

"Note: All current leases and licences entered into by the Worrigee (R97869) Reserve Trust, dissolved this day, for Reserve 97869 for Cemetery Purposes are saved and may be dealt with by The Shoalhaven City Cemetery Reserve Trust as the Lessor/Licensor under such agreements from the date of this notification".

ORANGE OFFICE 92 Kite Street (PO Box 2146), Orange NSW 2800 Phone: (02) 6391 4300 Fax: (02) 6362 3896

REVOCATION OF RESERVATION OF CROWN LAND

PURSUANT to section 90 of the Crown Lands Act 1989, the reservation of Crown Land specified in Column 1 of the Schedule hereunder, is revoked to the extent specified opposite thereto in Column 2 of the Schedule.

> TONY KELLY, M.L.C., Minister for Lands

SCHEDULE

Column 1

Column 2 Part being Lot 99, DP No. 257205, Parish Murda, County Cunningham, of an area of 2.315 hectares.

Local Government Area: Lachlan. Locality: North Condobolin. Reserve No.: 752110. Public Purpose: Future public requirements. Notified: 18 July 2008. File No.: OE81 H 455.

Land District: Condobolin.

Note: The revoked part is intended to be sold to the licensee.

NOTIFICATION OF CLOSING OF PUBLIC ROAD

IN pursuance of the provisions of the Roads Act 1993, the road hereunder described is closed and the land comprised therein ceases to be a public road and the rights of passage and access that previously existed in relation to the road are extinguished. On road closing, title to the land comprising the former public road vests in the body specified in the Schedule hereunder.

TONY KELLY, M.L.C., Minister for Lands

Description

Parish – Jeremy; County – Georgiana; Land District – Blayney; L.G.A. – Oberon

Road Closed: Lot 1, DP 1155362 (not being land under the Real Property Act).

File No.: CL/00327.

Schedule

On closing, the land within Lot 1 remains vested in the State of New South Wales as Crown Land.

Description

Parish – Coolcalwin; County – Phillip; Land District – Rylstone; L.G.A. – Mid-Western Regional

Road Closed: Lots 1 and 2, DP 1155360 (not being land under the Real Property Act).

File No.: OE05 H 185.

Schedule

On closing, the land within Lots 1 and 2 remains vested in the State of New South Wales as Crown Land.

Description

Land Districts – Rylstone and Bathurst; L.G.A. – Mid-Western Regional

Road Closed: Lots 1 and 2, DP 1155214 at Ilford and Running Stream, Parishes Warrangunia and Hearne, County Roxburgh.

File No.: OE05 H 296.

Schedule

On closing, the land within Lots 1 and 2, DP 1155214 remains vested in the State of New South Wales as Crown Land.

SYDNEY METROPOLITAN OFFICE Level 12, Macquarie Tower, 10 Valentine Avenue, Parramatta 2150 (PO Box 3935, Parramatta NSW 2124) Phone: (02) 8836 5300 Fax: (02) 8836 5365

DECLARATION OF LAND TO BE CROWN LAND

PURSUANT to section 138 of the Crown Lands Act 1989, the land specified in the Schedule is declared to be Crown Land within the meaning of that Act.

TONY KELLY, M.L.C., Minister for Lands

SCHEDULE

Land in the ownership of Landcom Land District – Metropolitan; Local Government Area – Randwick City Council; Parish – Botany; County – Cumberland

4.546 hectares being Lot 25, DP 270427; Lot 34, DP 270427; Lot 44, DP 270427; Lot 50, DP 270427; Lot 64, DP 270427; Lot 66, DP 270427; Lot 94, DP 270427 and Lot 95 DP 270427, at Little Bay.

File No.: 08/5168.

Note: The easements, restrictions, covenants and leases recorded on the second schedule of the certificates of title pertaining to the abovementioned land are not extinguished by this notification

ADDITION TO RESERVED CROWN LAND

PURSUANT to section 88 of the Crown Lands Act 1989, the Crown Land specified in Column 1 of the Schedules hereunder, are added to the reserved land as specified opposite thereto in Column 2 of the Schedules.

TONY KELLY, M.L.C., Minister for Lands

Reserve No.: 1013488. Public Purpose: Public

Notified: 24 December 2009.

Lots: 3, 20, 35, 74 and 78,

SCHEDULE 1

Column 2

recreation.

DP 270427.

Parish: Botany.

County: Cumberland. New Area: 1.506 hectares.

Column 1

Column 1

Land District: Metropolitan. Local Government Area: Randwick City Council. Locality: Little Bay. Lot 34, DP 270427. Parish: Botany. County: Cumberland. Area: 5058 square metres.

File No.: 08/5168.

SCHEDULE 2

Land District: Metropolitan. Local Government Area: Randwick City Council. Locality: Little Bay. Lot 50, DP 270427. Lot 66, DP 270427. Parish: Botany. County: Cumberland. Area: 3.546 hectares.

File No.: 08/5168.

Column 2

Reserve No.: 1013508. Public Purpose: Environmental protection. Notified: 24 December 2009. Lot 17, DP 270427. Parish: Botany. County: Cumberland. New Area: 3.595 hectares.

SCHEDULE 2

Column 1 Land District: Metropolitan. Local Government Area: Randwick City Council. Locality: Little Bay. Lot 25, DP 270427. Lot 44, DP 270427. Lot 64, DP 270427. Lot 94, DP 270427. Lot 95, DP 270427. Parish: Botany. County: Cumberland. Area: Approx 4952 square metres.

Column 2

Reserve No.: 1014868. Public Purpose: Community purposes and heritage purposes. Notified: 24 December 2009. Lots: 41 and 49, DP 270427. Parish: Botany. County: Cumberland. New Area: Approx 1.09 hectares.

File No.: 08/5168.

NOTIFICATION OF CLOSING OF ROAD

IN pursuance of the provisions of the Roads Act 1993, the road hereunder described is closed and the land comprised therein ceases to be public road and the rights of passage and access that previously existed in relation to the road are extinguished. On road closing, title to the land comprising the former public road vests in the body specified in the Schedule hereunder.

> TONY KELLY, M.L.C., Minister for Lands

Description

Parish – St Albans; County – Northumberland; Land District – Windsor; Local Government Area – Hawkesbury

Road Closed: Lot 1, DP 1153061 at St Albans.

File No.: MN05 H 115.

Schedule

On closing, title for the land in Lot 1, DP 1153061 will remain vested in the State of New South Wales as Crown Land.

Description

Parish – Molonglo; County – Murray; Land District – Queanbeyan; Local Government Area – Palerang

Road Closed: Lot 1, DP 1155768 at Hoskinstown (not being land under the Real Property Act).

File No.: GB05 H 250.

Schedule

On closing, the title for the land in Lot 1, DP 1155768 remains vested in the State of New South Wales as Crown Land.

ERRATA

IN the notification appearing in the *New South Wales Government Gazette* of 30 April 2010, Folio 2018, under the heading "APPOINTMENT OF TRUST BOARD MEMBERS" Column 3 should have included "together with that part of Dedication No. 1002206 proclaimed a public park in the *New South Wales Government Gazette* of 10 November 1895 and placed under the trusteeship of the Wentworth Park Sporting Complex Trust by notice appearing in the *New South Wales Government Gazette* of 2 October 2009."

IN the notification appearing in the *New South Wales Government Gazette* of 24 September 2010, Folio 4667, under the heading "RESERVATION OF CROWN LAND" Column 2 of the Schedule, the words "Surfing and recreation" should read "Surfing Recreation" in lieu thereof.

> TONY KELLY, M.L.C., Minister for Lands

APPOINTMENT OF RESERVE TRUST AS TRUSTEE OF RESERVE

PURSUANT to section 92(1) of the Crown Lands Act 1989, the reserve trust specified in Column 1 of the Schedule hereunder, is appointed as trustee of that part of the reserve specified opposite thereto in Column 2 of the Schedule.

> TONY KELLY, M.L.C., Minister for Lands

SCHEDULE

Column 2

Liverpool General Cemetery Trust.

Column 1

That part of Liverpool General Cemetery dedicated 16 December 1892, for the public purpose of general cemetery and being road (lane) 4.02 metres wide separating Lot 16, DP 40453 from Lot 443, DP 822281 and also shown as "Lane 4.02 wide" on DP 40453. Area: 118.03 square metres. (D500706) File No.: MN84 R 65.

TAMWORTH OFFICE 25-27 Fitzrov Street (PO Box 535), Tamworth NSW 2340 Phone: (02) 6764 5100 Fax: (02) 6766 3805

(

NOTIFICATION OF CLOSING OF A ROAD

IN pursuance to the provisions of the Roads Act 1993, the road hereunder specified is closed and the land comprised therein ceases to be a public road and the rights of passage and access that previously existed in relation to the road are extinguished.

> TONY KELLY, M.L.C., Minister for Lands

Description

Locality – Wallabadah; Land District – Tamworth; L.G.A. – Liverpool Plains

Road Closed: Lot 1 in Deposited Plan 1155230, ParishWallabadah, County Buckland.

File No.: 08/2755.

Note: On closing, title to the land comprised in Lot 1 will remain vested in the State of New South Wales as Crown Land.

Description

Localities – Lindesay and Mayvale; Land District - Tamworth; L.G.A. - Tamworth Regional

Roads Closed: Lot 1 in Deposited Plan 1152117, Parishes Borinde and Nandewar, County Darling.

File No.: TH02 H 226.

Note: On closing, title to the land comprised in Lot 1 will remain vested in the State of New South Wales as Crown Land.

ADDITION TO RESERVED CROWN LAND

PURSUANT to section 88 of the Crown Lands Act 1989, the Crown Land specified in Column 1 of the Schedule hereunder, is added to the reserved land specified opposite thereto in Column 2 of the Schedule.

> TONY KELLY, M.L.C., Minister for Lands

SCHEDULE

Column 1

Land District: Tamworth. Local Government Area: Tamworth Regional Council. Locality: Goonoo Goonoo. Lot 5, DP No. 1144512, Parish Goonoo Goonoo, County Parry. Area: 9723 square metres. File No.: TH05 H 196.

Column 2

Reserve No.: 96579. Public Purpose: Future public requirements. Notified: 4 February 1983. Lot 196, DP No. 755327, Parish Goonoo Goonoo, County Parry. New Area: 5.424 hectares.

APPOINTMENT OF TRUST BOARD MEMBERS

PURSUANT to section 93 of the Crown Lands Act 1989, the persons whose names are specified in Column 1 of the Schedules hereunder, are appointed for the terms of office specified, as members of the trust board for the reserve trust specified opposite thereto in Column 2, which has been established and appointed as trustee of the reserve referred to opposite thereto in Column 3 of the Schedules.

> TONY KELLY, M.L.C., Minister for Lands

SCHEDULE 1

Column 1	Column 2	Column 3
Trevor	Kootingal	Reserve No.: 1011408.
GILCHRIST	Community	Public Purpose: Community
(new member),	Hall Trust.	purposes.
Norman MAHER		Notified: 17 March 2006.
(new member).		File No.: TH06 R 2.

Term of Office

For a term commencing the date of this notice and expiring 14 December 2011.

SCHEDULE 2

Column 1	Column 2	Column 3
Judith Margerat	Yallambee	Reserve No.: 83031.
LENTON	Homes for the	Public Purpose: Homes for
(new member),	Aged Reserve	the Aged.
Betty	Trust.	Notified: 3 February 1961.
HAMILTON		File No.: 09/15197.
(new member).		

Term of Office

For a term commencing the date of this notice and expiring 3 December 2014.

SCHEDULE 3

Column 1	Column 2	Column 3
Kevin John	Boggabri	Reserve No.: 97766.
SHIELDS	Showground and	Public Purpose: Public
(new member),	Public Recreation	recreation and
Jodi BULLEN	Trust.	showground.
(new member),		Notified: 19 April 1985.
Christine SPENCE		File No.: TH80 R 65.
(new member).		

Term of Office

For a term commencing the date of this notice and expiring 30 April 2012.

APPOINTMENT OF TRUST BOARD MEMBERS

PURSUANT to section 93 of the Crown Lands Act 1989, the persons whose names are specified in Column 1 of the Schedule hereunder, are appointed for the terms of office specified, as members of the trust board for the reserve trust specified opposite thereto in Column 2, which has been established and appointed as trustee of the reserve referred to opposite thereto in Column 3 of the Schedule.

> TONY KELLY, M.L.C., Minister for Lands

SCHEDULE

Column 2

Trust.

Column 1 William Donald WILSON (new member), Patricia RYAN (new member).

Column 3 Tuncurry Public Reserve No.: 54151. Hall Reserve Public Purpose: Public hall. Notified: 10 September 1920. File No.: TE80 R 193.

Term of Office

For a term commencing the date of this notice and expiring 21 April 2015.

APPOINTMENT OF RESERVE TRUST AS TRUSTEE OF A RESERVE

PURSUANT to section 92(1) of the Crown Lands Act 1989. the reserve trust specified in Column 1 of the Schedule hereunder, is appointed as trustee of the reserve specified opposite thereto in Column 2 of the Schedule.

> TONY KELLY, M.L.C., Minister for Lands

SCHEDULE

Column 1 North Coast Accommodation Trust.

Column 2

Reserve No.: 76856. Public Purpose: Camping and public recreation. Notified: 25 June 1954. Reserve No.: 83995. Public Purpose: Camping

and public recreation. Notified: 21 September 1962. File No.: TE80 R 254.

DISSOLUTION OF RESERVE TRUST

PURSUANT to section 92(3) of the Crown Lands Act 1989, the reserve trust specified in Column 1 of the Schedule hereunder, which was established in respect of the reserve specified opposite thereto in Column 2 of the Schedule is dissolved.

> TONY KELLY, M.L.C., Minister for Lands

SCHEDULE

Column 1	Column 2
Haven North (R76856) Reserve Trust.	Reserve No.: 76856. Public Purpose: Camping and public recreation. Notified: 25 June 1954.
North Haven Caravan Park Reserve (83995) Trust.	Reserve No.: 83995. Public Purpose: Camping and public recreation. Notified: 21 September 1962.
Note: Any tonuras or agreem	ants granted by these Trusts

Note: Any tenures or agreements granted by these Trusts remain in place under the North Coast Accommodation Trust.

REVOCATION OF APPOINTMENT OF A RESERVE TRUST

PURSUANT to section 92(3)(c) of the Crown Lands Act 1989, the appointment of the reserve trust specified in Column 1 of the Schedule hereunder, as trustee of the reserve(s), or part(s) of the reserve(s), specified opposite thereto in Column 2 of the Schedule, is revoked.

> TONY KELLY, M.L.C., Minister for Lands

SCHEDULE

Column 2

Bonny Hills Beach Reserve (R81643) Trust.

Column 1

Part Reserve No. 81643, being Lot 7310, DP 1157515. Public Purpose: Public recreation. Notified: 9 September 1959. File No.: TE80 R 18.

Note: Any tenures or agreements granted by this Trust over Lot 7310, DP 1157515 remain in place under the North Coast Accommodation Trust.

APPOINTMENT OF RESERVE TRUST AS TRUSTEE **OF A RESERVE**

PURSUANT to section 92(1) of the Crown Lands Act 1989, the reserve trust specified in Column 1 of the Schedule hereunder, is appointed as trustee of part of the reserve specified opposite thereto in Column 2 to the extent specified in Column 3 of the Schedule.

TON	Y KELLY, M.L.C., Minister for Lands
	Minister for Lands
SCHEDULE	
olumn 2	Column 3

Co

North Coast Accommodation Trust.

Column 1

Reserve No.: 81643. The part being Lot 7310, DP 1157515, Parish Public Purpose: Public recreation. Queenslake, County Notified: 9 June 1959. Macquarie.

File No.: TE80 R 18.

WAGGA WAGGA OFFICE

Corner Johnston and Tarcutta Streets (PO Box 60), Wagga Wagga NSW 2650 Phone: (02) 6937 2700 Fax: (02) 6921 1851

NOTIFICATION OF CLOSING OF A ROAD

IN pursuance of the provisions of the Roads Act 1993, the road hereunder specified is closed, the road ceases to be a public road and the rights of passage and access that previously existed in relation to the road are extinguished.

TONY KELLY, M.L.C., Minister for Lands

Description

Parish – Dutzon; County – Wynyard; Land District – Wagga Wagga; Shire – Tumut

Lot 2 in DP 1153805 at Darlow, Yaven Creek.

File No.: WA07 H 350.

Note: On closing, the land within Lot 2 in DP 1153805 remains vested in the State of New South Wales as Crown Land.

Description

Parish – Buckargingah; County – Hume; Land District – Albury; Shire – Greater Hume

Lot 1 in DP 1155292 at Henty and Cookardinia.

File No.: 08/1273.

Note: On closing, the land within Lot 1 in DP 1155292 remains vested in the State of New South Wales as Crown Land.

Description

Parish – Baloo; County – Buccleuch; Land District – Tumut; Shire – Tumut

Lot 1 in DP 1150969 at Goobarragandra.

File No.: WA06 H 360.

Note: On closing, the land within Lot 1 in DP 1150969 remains vested in the State of New South Wales as Crown Land.

WESTERN REGION OFFICE 45 Wingewarra Street (PO Box 1840), Dubbo NSW 2830 Phone: (02) 6883 5400 Fax: (02) 6884 2067

ADDITION TO A WESTERN LANDS LEASE

IT is hereby notified that in pursuance of section 35C of the Western Lands Act 1901, the land particularised hereunder has been added to the undermentioned Western Lands Lease.

TONY KELLY, M.L.C., Minister for Lands

SCHEDULE

Western Lands Lease No.: 13776.

Name of Lessee: Perilya Broken Hill Limited.

Area Added: Lot 1, DP 1157403, Parish of Picton, County of Yancowinna of 110.5 square metres (Folio Identifier 1/1157403).

Total Area Following Addition: Lot 1, DP 1157403 and Allotment 22, section 26, DP 758018, Parish of Picton, County of Yancowinna, of 1022 square metres (Folio Identifier 1/1157403 and 22/26/758018).

Date of Addition: 1 October 2010.

Administrative District: Broken Hill.

Council: Broken Hill.

Conditions: Unchanged.

RESERVATION OF CROWN LAND

PURSUANT to section 87 of the Crown Lands Act 1989, the Crown Land specified in Column 1 of the Schedule hereunder, is reserved as specified opposite thereto in Column 2 of the Schedule.

> TONY KELLY, M.L.C., Minister for Lands

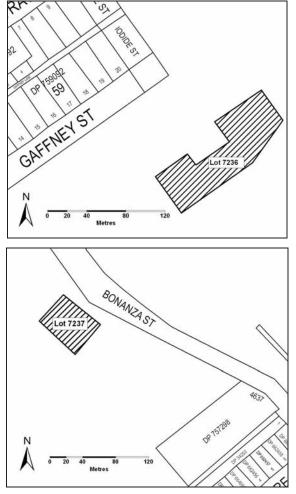
SCHEDULE

Column 1

Column 2

Land District: Broken Hill. R Local Government Area: P Broken Hill City Council. Locality: Broken Hill. Lot 7237, DP No. 757298#, Parish Picton, County Yancowinna. Lot 7236, DP No. 757298#, Parish Picton, County Yancowinna. As shown hatched in the diagrams hereunder. Area: About 8633 square metres. File No.: 10/15537.

Reserve No.: 1029788. Public Purpose: Urban services and heritage purposes.



Disclaimer: Please note that the above Lot numbers marked # are for Departmental use only.

APPOINTMENT OF RESERVE TRUST AS TRUSTEE OF A RESERVE

PURSUANT to section 92(1) of the Crown Lands Act 1989, the reserve trust specified in Column 1 of the Schedule hereunder, is appointed as trustee of the reserve specified opposite thereto in Column 2 of the Schedule.

TONY KELLY, M.L.C., Minister for Lands

SCHEDULE

Column 2

Column 1 Line of Lode Reserve Trust.

Reserve No.: 1029788. Public Purpose: Urban services and heritage purposes. Notified: This day. File No.: 10/15537.

Note: This reservation does not revoke those parts of reserve 2421.

Department of Planning

ENVIRONMENTAL PLANNING AND ASSESSMENT ACT 1979

ORDER

I, the Minister for Planning, in pursuance of section 75B (5) of the Environmental Planning and Assessment Act 1979 (the Act):

- (a) repeal the Orders made under section 75B (1) (b) of the Act and published in *New South Wales Government Gazette* No. 156 of 26 October 2007, at pages 8122 and 8123; and
- (b) revoke the declarations made by those Orders that the developments identified in Schedule 1 below are projects to which Part 3A of that Act applies.

SCHEDULE 1

Horsley Park East

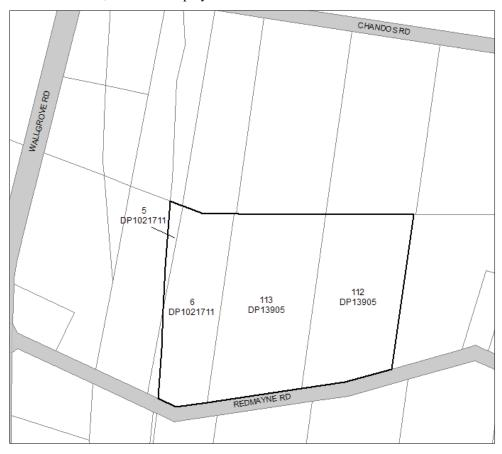
Development on land comprising Part Lot 1, DP 829916; Part Lot 2, DP 829916; Lot 3, DP 829916; Lot 11, DP 30290; Lot 10, DP 30290; Lot 9, DP 30290; Lot 8, DP 30290; Lot 7, DP 30290; Lot 5, DP 30290 and Lot 4, DP 30290 as shown edged heavy black on the map marked Horsley Park East – Cadastre (known as Horsley Park East), within the Fairfield Local Government Area, for future employment uses.



1 October 2010

Horsley Park West

Development on land comprising Lot 112, DP 13905; Lot 113, DP 13905; Lot 6, DP 1021711 and Lot 5, DP 1021711 as shown edged heavy black on the map marked Horsley Park West – Cadastre (known as Horsley Park West), within the Fairfield Local Government Area, for future employment uses.



Dated: 21 September 2010.

The Hon. TONY KELLY, M.L.C., Minister for Planning, Sydney

Explanatory note

The object of this Order is to repeal two previous Orders that made certain development at sites referred to as Horsley Park East Employment Lands and Horsley Park West Employment Lands to be projects to which Part 3A of the Environmental Planning and Assessment Act 1979 applies.

ENVIRONMENTAL PLANNING AND ASSESSMENT ACT 1979

Instrument of Delegation

I, the Minister for Planning and the Minister administering the Environmental Planning and Assessment Act 1979 ("EP&A Act"), pursuant to section 23 of the EP&A Act delegate to the Planning Assessment Commission ("the Commission"), the powers and functions listed in Schedule 1 to this Instrument in relation to the application for approval of a concept plan specified in Schedule 2 of this Instrument.

Dated this 28th day of September 2010.

The Hon. TONY KELLY, M.L.C., Minister for Planning

SCHEDULE 1

My powers and functions under sections 75O and 75P of the EP&A Act

SCHEDULE 2

Concept Plan Application (MP 08_0154) for the Gloucester Gas Project, a proposal by AGL Upstream Infrastructure Investments Pty Ltd for the extraction, processing and delivery of coal seam gas within the Gloucester Shire, Great Lakes Shire, Dungog Shire, Port Stephens, Maitland City and Newcastle City Local Government Areas.

HERITAGE ACT 1977

Direction Pursuant to Section 34 (1) (a) to List an Item on the State Heritage Register

Military Station Archaeological Site and Burial at Glenroy

SHR No. 1840

IN pursuance of section 34 (1) (a) of the Heritage Act 1977, I, the Minister for Planning, having considered a recommendation of the Heritage Council of New South Wales, direct the Council to list the item of environmental heritage specified in Schedule "A" on the State Heritage Register. This listing shall apply to the curtilage or site of the item, being the land described in Schedule "B". The listing is subject to the exemptions from approval under section 57 (2) of the Heritage Act 1977, described in Schedule "C" and in addition to the standard exemptions.

Dated at Sydney, 24th day of September 2010.

TONY KELLY, M.L.C., Minister for Planning

SCHEDULE "A"

The item known as Military Station Archaeological Site and Burial at Glenroy, situated on the land described in Schedule "B".

SCHEDULE "B"

All those pieces or parcels of land identified within Lot 10, DP 830372 in the Parish of Lett, County of Cook, shown on the plan catalogued HC 2326 in the office of the Heritage Council of New South Wales.

SCHEDULE "C"

All works (excluding any excavations) to existing residential and farm buildings which do not affect the fabric or significance of archaeological remains.

Roads and Traffic Authority

ROAD TRANSPORT (GENERAL) ACT 2005

Notice under Clause 20 of the Road Transport (Mass, Loading and Access) Regulation 2005

PARKES SHIRE COUNCIL, in pursuance of Division 4 of Part 2 of the Road Transport (Mass, Loading, Access) Regulation 2005, by this Notice, specify the routes and areas on or in which 4.6 metre High Vehicles may be used subject to any requirements or conditions set out in the Schedule.

Dated: 23 September 2010.

ALAN McCORMACK, General Manager, Parkes Shire Council (by delegation from the Minister for Roads)

SCHEDULE

1. Citation

This Notice may be cited as the Parkes Shire Council 4.6 Metre High Vehicle Route Notice No. 1/2010.

2. Commencement

This Notice takes effect on the date of gazettal.

3. Effect

This Notice remains in force until 31st December 2012 unless it is amended or repealed earlier.

4. Application

This Notice applies to those 4.6 metre high vehicles which comply with Schedule 1 of the Road Transport (Mass, Loading and Access) Regulation 2005 and Schedule 2 of the Road Transport (Vehicle Registration) Regulation 2007.

5. Routes

Parkes Shire Council

Туре	Road Name
4.6.	All classified and local roads east of the Newell Highway (H17).

ROAD TRANSPORT (GENERAL) ACT 2005

Notice under Clause 20 of the Road Transport (Mass, Loading and Access) Regulation 2005

MID-WESTERN REGIONAL COUNCIL, in pursuance of Division 4 of Part 2 of the Road Transport (Mass, Loading, Access) Regulation 2005, by this Notice, specify the routes and areas on or in which 4.6 metre High Vehicles may be used subject to any requirements or conditions set out in the Schedule.

Dated: 24 September 2010.

WARWICK BENNET, General Manager, Mid-Western Regional Council (by delegation from the Minister for Roads)

SCHEDULE

1. Citation

This Notice may be cited as the Mid-Western Regional Council 4.6 Metre High Vehicle Route Notice No. 1/2010.

2. Commencement

This Notice takes effect on the date of gazettal.

3. Effect

This Notice remains in force until 31st December 2012 unless it is amended or repealed earlier.

4. Application

This Notice applies to those 4.6 metre high vehicles which comply with Schedule 1 of the Road Transport (Mass, Loading and Access) Regulation 2005 and Schedule 2 of the Road Transport (Vehicle Registration) Regulation 2007.

5. Routes

Туре	Road Name	Conditions
4.6m.	All local and classified roads within Mid-Western Regional Council Area.	The driver is to undertake a route assessment of the road prior to travelling the route to satisfy themselves that the proposed route is suitable for use of 4.6m vehicles, in particular in regard overhanging tree branches and utility services. Extreme care must be taken on the route during wet weather and/or during school bus hours.

OFFICIAL NOTICES

ROAD TRANSPORT (GENERAL) ACT 2005

Notice under Clause 20 of the Road Transport (Mass, Loading and Access) Regulation 2005

MID-WESTERN REGIONAL COUNCIL, in pursuance of Division 4 of Part 2 of the Road Transport (Mass, Loading, Access) Regulation 2005, by this Notice, specify the routes and areas on or in which 25 metre B-Doubles may be used subject to any requirements or conditions set out in the Schedule.

WARWICK BENNET, General Manager, Mid-Western Regional Council (by delegation from the Minister for Roads)

SCHEDULE

1. Citation

This Notice may be cited as Mid-Western Regional Council 25 Metre B-Double Route Notice No. 1/2010.

2. Commencement

This Notice takes effect on date of gazettal.

3. Effect

This Notice remains in force until 1 September 2015 unless it is amended or repealed earlier.

4. Application

This Notice applies to those 25 Metre B-Double vehicles which comply with Schedule 1 of the Road Transport (Mass, Loading and Access) Regulation 2005 and Schedule 2 of the Road Transport (Vehicle Registration) Regulation 2007.

5. Routes

Туре	Road No.	Road Name	Starting Point	Finishing Point	Conditions
25.	4226.	Abattoirs Road, Mid-Western Regional Council.	Castlereagh Highway.	End.	80km/hr B-Double speed limit.
25.	4023.	Barigan Road, Mid-Western Regional Council.	Wollar Road.	Tichular Road.	60km/hr B-Double speed limit.
25.	4727.	Barigan Street, Mid-Western Regional Council.	Ulan-Wollar Road.	Wollar Road.	Outside school bus operation times.
25.	4102.	Barneys Reef Road, Mid-Western Regional Council.	Medley Street.	Merotherie Road.	80km/hr B-Double speed limit. Outside school bus operation times.
25.	4011.	Beryl Road, Mid-Western Regional Council.	Spring Ridge Road.	Castlereagh Highway.	80km/hr B-Double speed limit. Outside school bus operation times.
25.	4019.	Birkalla Road, Mid-Western Regional Council.	Merotherie Road.	Blue Springs Road.	60km/hr B-Double speed limit. Outside school bus operation times.
25.	4064.	Birriwa Road, Mid-Western Regional Council.	LGA Boundary.	3km East of LGA Boundary.	60km/hr B-Double speed limit. Outside school bus operation times.
25.	4020.	Blue Springs Road, Mid-Western Regional Council.	Cope Road.	Birkalla Road.	Access to Cope Road restricted to right in, right out and left in only. 80km/ hr B-Double speed limit on sealed section. 60km/hr B-Double speed limit on unsealed section. Outside school bus operation times.

OFFICIAL NOTICES

Туре	Road No.	Road Name	Starting Point	Finishing Point	Conditions
25.	9008.	Brogans Creek Road, Mid-Western Regional Council.	Cooper Drive.	Mount View Road.	80km/hr B-Double speed limit. Outside school bus operation times.
25.	4149.	Buckaroo Lane, Mid-Western Regional Council.	Ulan Road.	End.	Access to Ulan Road restricted to right in, left out and right out only. 80km/hr B-Double speed limit. Outside school bus operation times.
25.	4030.	Burrundulla Road, Mid-Western Regional Council.	Castlereagh Highway.	Industrial Avenue.	Outside school bus operation times.
25.	0215.	Bylong Valley Way, Mid-Western Regional Council.	Fitzgerald Street.	Lue Road.	Outside school bus operation times.
25.	0215.	Bylong Valley Way, Mid-Western Regional Council.	Lue Road.	Upper Bylong Road.	Approved under escort only. Outside school bus operation times.
25.	0215.	Bylong Valley Way, Mid-Western Regional Council.	Upper Bylong Road.	Wollar Road.	Outside school bus operation times.
25.	9102.	Carwell Street, Mid-Western Regional Council.	Cudgegong Road.	Cox Street.	Outside school bus operation times.
25.	9002.	Cooper Drive, Mid-Western Regional Council.	Bylong Valley Way (South end).	Brogans Creek Road.	80km/hr B-Double speed limit. Outside school bus operation times.
25.	9115.	Cox Street, Mid-Western Regional Council.	Carwell Street.	Louee Street.	80km/hr B-Double speed limit on sealed section. 60km/hr B-Double speed limit on unsealed section.
25.	9011.	Coxs Creek Road, Mid-Western Regional Council.	Bylong Valley Road.	Clarkes Road.	Access to Byong Valley Way restricted to right in right out only.
25.	9010.	Crudine Road, Mid-Western Regional Council.	Castlereagh Highway.	LGA Boundary.	80km/hr B-Double speed limit on sealed section. 60km/hr B-Double speed limit on unsealed section. Outside school bus operation times.
25.	9001.	Cudgegong Road, Mid-Western Regional Council.	Castlereagh Highway.	Carwell Street.	80km/hr B-Double speed limit. Outside school bus operation times.
25.	4347.	Depot Road, Mid-Western Regional Council.	Castlereagh Highway.	End.	Suitable terminal points need to be available.
25.	7512.	Gollan Road, Mid-Western Regional Council.	Goolma Road.	LGA Boundary.	80km/hr B-Double speed limit. Outside school bus operation times.
25.	4026.	Hayes Gap Road, Mid-Western Regional Council.	Botobolar Road.	5km south.	60km/hr B-Double speed limit.

Туре	Road No.	Road Name	Starting Point	Finishing Point	Conditions
25.	4026.	Hayes Gap Road, Mid-Western Regional Council.	Lue Road.	2km north.	60km/hr B-Double speed limit.
25.	4013.	Henry Lawson Drive, Mid-Western Regional Council.	Wilbetree Road. Sills Lane.		80km/hr B-Double speed limit. Outside school bus operation times.
25.	0216.	Hill End Road, Mid-Western Regional Council.	Castlereagh Highway.	Windeyer Road.	80km/hr B-Double speed limit. Outside school bus operation times.
25.	9036.	Ilford Hall Road, Mid-Western Regional Council.	Highway.		At Bylong Valley Way entry only, no exit onto Bylong Valley Way. 80km/ hr B-Double speed limit on sealed section. 60km/hr B-Double speed limit on unsealed section. Outside school bus operation times.
25.	4045.	Kaludabah Road, Mid-Western Regional Council.	Castlereagh Highway.	End.	60km/hr B-Double speed limit.
25.	4115.	Kaolin Road, Mid-Western Regional Council.	Wilbetree Road.	Henry Lawson Drive.	60km/hr B-Double speed limit. Outside school bus operation times.
25.	4052.	Laheys Creek, Road, Mid-Western Regional Council.	Spring Ridge Road.	Castlereagh Highway.	80km/hr B-Double speed limit. Outside school bus operation times.
25.	4043.	Lesters Lane, Mid-Western Regional Council.	Castlereagh Highway.	Lower Piambong Road.	Access to Castlereagh Highway restricted to right in, right out and left out only. 80km/hr B-Double speed limit. Outside school bus operation times.
25.	4042.	Lower Piambong Road, Mid-Western Regional Council.	Castlereagh Highway.	Goolma Road.	Approved under escort only. Access to Goolma Road restricted to right in and left out only. 80km/ hr B-Double speed limit on sealed section. 60km/hr B-Double speed limit on unsealed section. Outside school bus operation times.
25.	4001.	Lue Road, Mid-Western Regional Council.	Bylong Valley Way.	Ulan Road.	Access to Ulan Road restricted to right in, right out and left out only. 80km/hr B-Double speed limit. Outside school bus operation times.
25	4120	Mebul Road, Mid-Western Regional Council	Goolma Road	Spring Ridge Road	80km/hr B-Double speed limit on sealed section. 60km/hr B-Double speed limit on unsealed section. Outside school bus operation times.

5042

Type	Road No.	Road Name	Starting Point	Finishing Point	Conditions
25.	4612.	Medley Street, Mid-Western Regional Council.	Rouse Street.	Barneys Reef Road.	Outside school bus operation times.
25.	4207.	Montaza Road, Mid-Western Regional Council.	Spring Ridge Road.	End.	60km/hr B-Double speed limit.
25.	4015.	Mudhut Creek Road, Mid-Western Regional Council.	Henry Lawson Drive.	Ulan Road.	80km/hr B-Double speed limit. Outside school bus operation times.
25.	9005.	Narrango Road, Mid-Western Regional Council.	Glen Alice Road.	Nullo Mountain Road.	80km/hr B-Double speed limit. Outside school bus operation times.
25.	RD9017.	Pyangle Road, Mid-Western Regional Council.	Lue Road.	Lue Road.	Approved under escort only. 60km/hr B-Double speed limit.
25.	4044.	Pyramul Road, Mid-Western Regional Council.	Windeyer Road.	Prices Lane.	Approved under escort only. 80km/hr B-Double speed limit on sealed section. 60km/hr B-Double speed limit on unsealed section. Outside school bus operation times.
25.	9012.	Razorback Road, Mid-Western Regional Council.	Castlereagh Highway.	12.5km from Castlereagh Highway (top of plateau).	Approved under escort only. 60km/hr B-Double speed limit.
25.	0054.	Sofala Road, Mid-Western Regional Council.	Castlereagh Highway.	Tara Loop Road (south).	80km/hr B-Double speed limit. Outside school bus operation times.
25.	4016.	Spring Ridge Road, Mid-Western Regional Council.	Goolma Road.	Beryl Road.	Access to Goolma Road restricted to right in, right out and left out only. 60km/hr B-Double speed limit.
25.	9030.	Tara Loop Road, Mid-Western Regional Council.	Sofala Road.	2km in at both intersections.	Approved under escort only. 60km/hr B-Double speed limit.
25.	4016.	Spring Ridge Road, Mid-Western Regional Council.	Laheys Creek Road.	Montaza Road.	80km/hr B-Double speed limit on sealed section. Outside school bus operation times.
25.	4017.	Tucklan Road, Mid-Western Regional Council.	Castlereagh Highway.	LGA Boundary.	60km/hr B-Double speed limit on unsealed section. Outside school bus operation times.
25.	4010.	Twelve Mile Road, Mid-Western Regional Council.	Goolma Road.	River.	60km/hr B-Double speed limit.
25.	4022.	Ulan-Wollar Road, Mid-Western Regional Council.	Ulan Road.	Wollar Road.	80km/hr B-Double speed limit on sealed section. 60km/hr B-Double speed limit on unsealed section. Outside school bus operation times.

Type	Road No.	Road Name	Starting Point	Finishing Point	Conditions
25.	9013.	Upper Bylong Road, Mid-Western Regional Council.	Bylong Valley Way.	To end of seal.	80km/hr B-Double speed limit on sealed section. Outside school bus operation times.
25.	4014.	Wilbetree Road, Mid-Western Regional Council.	Castlereagh Highway.	Kaolin Road.	80km/hr B-Double speed limit on sealed section. 60km/hr B-Double speed limit on unsealed section. Outside school bus operation times.
25.	4004.	Windeyer Road, Mid-Western Regional Council.	Hill End Road.	Pyramul Road.	Approved under escort only. 80km/hr B-Double speed limit. Outside school bus operation times.
25.	0208.	Wollar Road, Mid-Western Regional Council.	Botobolar Road.	"Murrumbo", just west of LGA boundary.	80km/hr B-Double speed limit. Outside school bus operation time.

ROAD TRANSPORT (GENERAL) ACT 2005

Class 1 - Grain Auger Combination Exemption Notice 2010

I, Michael Bushby, Chief Executive of the Roads and Traffic Authority, pursuant to Clause 12 of the Road Transport (Mass, Loading and Access) Regulation 2005, do, by this Notice, exempt vehicles that are described in Part 2 of the Schedule to this Notice from the dimensions, as set out in Schedule 2 to the Road Transport (Vehicle Registration) Regulation 2007, and Schedule 1 and Schedule 2 to the Road Transport (Mass, Loading and Access) Regulation 2005, subject to the conditions and requirements set out in the Schedule of this Notice.

MICHAEL BUSHBY, Chief Executive Roads and Traffic Authority

SCHEDULE

Explanatory Note:

This notice replaces the Grain Auger Combination Exemption Notice 2007, that was published in the Government Gazette No.95 of 27 July 2007 at pages 5136 to 5139, and subsequently amended from time to time.

PART 1 – PRELIMINARY

1.1 Citation

This Notice may be cited as the Class 1 Grain Auger Combination Exemption Notice 2010.

1.2 Commencement

This Notice takes effect on 1 October 2010.

1.3 Effect

This Notice continues to have effect up to and including 30 September 2015 unless it is amended or repealed earlier.

1.4 Interpretation

- 1.4.1 Unless stated otherwise on Part 5 of this Notice, the words and expressions used in this Notice have the same meaning as those defined in the Road Transport (General) Act 2005.
- 1.4.2 Except where a contrary intention is indicated, the index and notes in the text of this Notice do not form part of this Notice.

PART 2 – APPLICATION,

2.1 Application

- 2.1.1 This Notice applies to a grain auger trailer in combination with a towing motor vehicle where a dimension for the trailer or the combination exceeds a dimension limit specified in clauses 71, 74 (1) (d), 75 (4) and 76 (2) of Schedule 2 to the Road Transport (Vehicle Registration) Regulation 2007, or the dimension limits specified in Schedule 1 and clause 24 of Schedule 2 to the Road Transport (Mass, Loading and Access) Regulation 2005, but does not exceed a dimension specified in Diagram 1 and Table 1 to this Notice.
- *Note:* Where dimensions in this Notice are exceeded, an application for a specific permit must be sent to the Roads and Traffic Authority's Special Permits Unit for assessment.

PART 3 - OPERATING AND TRAVEL CONDITIONS

3.1 Operating Conditions

- 3.1.1 A copy of this Notice and a copy of the General Class 1 Oversize (Agricultural Vehicle) Notice 2007 must be carried in the driving compartment whenever operating as a grain auger combination and must be produced in response to a request by a police officer or an authorised officer.
- 3.1.2 This Notice applies provided that a vehicle, of the kind described in 2.1.1, is operated in accordance with the relevant provisions of the General Class 1 Oversize (Agricultural Vehicle) Notice 2007.
- 3.1.3 Unless a contrary intention is stated by this Notice, a vehicle operating under this Notice must comply with the statutory requirements of the road transport legislation as defined by Section 5 of the Road Transport (General) Act 2005.

3.2 Travel Conditions

- 3.2.1 Vehicles operating under this Notice may operate in the Metropolitan, Eastern and Western Zones, as defined in Part 6 of Class 1 Oversize (Agricultural Vehicle) Notice 2007, subject to:
 - (a) The dimension limits applicable to each zone as set out in Part 4 of this Notice; and
 - (b) The pilot vehicle requirements as set out in Part 4 of this Notice; and
 - (c) The travel restrictions imposed as set out in Parts 6 and 7 of the General Class 1 Oversize (Agricultural Vehicle) Notice 2007.

PART 4 SPECIAL CONDITIONS

4.1 Dimensions Limits

4.1.1 A vehicle operating under this Notice must not exceed the dimension limits as set out in Table 1, subject to Clause 4.1.2 of this Notice.

Diagram 1

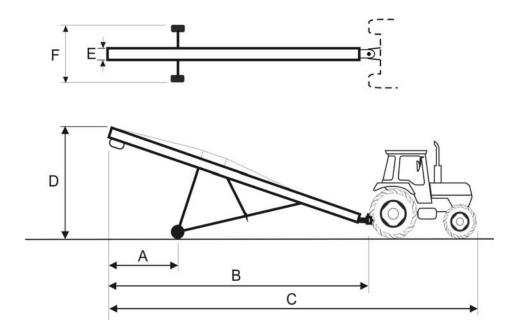


Table 1 Dimensions

Dimensions						
Zone	Α	В	С	D	Ε	F
Metropolitan	(up to)					
	7.0 m	19.0 m	23.0 m	4.3 m	0.5 m	3.0 m
Eastern	(up to)					
	9.0 m	19.0 m	25.0 m	4.3 m	0.5 m	3.5 m
Western	(up to)					
	10.0 m	19.0 m	25.0 m	4.3 m	0.5 m	3.5 m

4.1.2 The auger's rear overhang (dimension A) must be the lesser of:(a) The dimension limit set out in Table 1, and(b) 53 percent of the auger's overall length (dimension B in Diagram 1).

(b) 55 percent of the auger's overall length (dimension D in Dia

4.2 Pilot Vehicle Requirements

4.2.1 Metropolitan Zones

When a vehicle, to which this Notice applies, is operating in a Metropolitan Zone and the distance of dimension A exceeds 5.5 metres, it must be accompanied by at least one pilot vehicle.

4.2.2 Eastern Zone

- When a vehicle, to which this Notice applies, is operating in the Eastern Zone, and:
- (a) the distance of dimension A exceeds 7.0 metres; or
- (b) the distance of dimension F exceeds 3.0 metres

it must be accompanied by at least once pilot vehicle.

4.2.3 Western Zone

When a vehicle to which this Notice applies, is operating in the Western Zone, and the distance of dimension A exceeds 9.0 metres, it must be accompanied by at least one pilot vehicle.

4.2.4 Critical Locations

A vehicle to which this Notice applies, must not travel through a critical location, as set out in Part 7 of the General Class 1 Oversize (Agricultural Vehicle) Notice 2007, unless the NSW Police have been contacted and advised that the vehicle may:

- (a) travel through the critical location; or
- (b) travel through the critical location and must be accompanied by a Police escort.

PART 5 GLOSSARY OF TERMS

In this Notice dimension:

- A means the rear overhang of the grain auger as defined in the Road Transport (Vehicle Registration) Regulation 2007.
- **B** means the length of the grain auger.
- C means the overall length of the grain auger in combination with the towing motor vehicle.
- **D** means the height of the grain auger.
- **E** means the width of the grain auger's tube.
- \mathbf{F} means the maximum width of the combination.

ROADS ACT 1993

Notice of Dedication of Land as Public Road at Greystanes and Pendle Hill in the Holroyd City Council area

The Roads and Traffic Authority of New South Wales, by its delegate, dedicates the land described in the schedule below as public road under section 10 of the Roads Act 1993.

T D Craig Manager, Compulsory Acquisition & Road Dedication, Roads and Traffic Authority of New South Wales.

SCHEDULE

All those pieces or parcels of land situated in the Holroyd City Council area, Parish of Prospect and County of Cumberland, shown as :

Description	Title Particulars
Lot 43 Deposited Plan 108360	Certificate of Title Volume 2841 Folio 15
Lot 42 Deposited Plan 108360	Certificate of Title Volume 3429 Folio 194
Lot 41 Deposited Plan 108360	Certificate of Title Volume 2910 Folio 99
Lot 40 Deposited Plan 108360	Certificate of Title Volume 2811 Folio 139
Lot 39 Deposited Plan 108360	Certificate of Title Volume 5077 Folio 50
Lot 38 Deposited Plan 108360	Certificate of Title Volume 3102 Folio 186
Lot 37 Deposited Plan 108360	Certificate of Title Volume 5425 Folio 99
Lot 36 Deposited Plan 108360	Certificate of Title Volume 4151 Folio 80
Lot 35 Deposited Plan 108360	Certificate of Title Volume 4159 Folio 39
Lot 34 Deposited Plan 108360	Certificate of Title Volume 5425 Folio 98
Lot 33 Deposited Plan 108360	Certificate of Title Volume 3100 Folio 65
The residue of Lot 44A Deposited Plan 8257 after the excision of the area of 1 rood 19 ¹ / ₄ perches shown on Deposited Plan 430080	Certificate of Title Volume 5193 Folio 10
The area of 11 ¹ / ₂ perches shown on the Plan marked 'A'	Certificates of Title:
annexed to Memorandum of Transfer Dealing D725032, being	Volume 5655 Folio 106 and
part of Lots 45 and 45A in Deposited Plan 8257	Volume 5655 Folio 107
Lot 1 Deposited Plan 341638	Certificate of Title Volume 2819 Folio 165
The area of 2 ¹ / ₂ perches shown on the Plan marked 'A' annexed to Memorandum of Transfer Dealing F713910, being part of Lot 3 Deposited Plan 14157	Certificate of Title Volume 3961 Folio 30
Lot 1 Deposited Plan 376068	Certificate of Title Volume 3961 Folio 29
That part of Lot B Deposited Plan 316533 which is delineated on Deposited Plan 108360 and described thereon as land to be acquired in connection with the proposed widening of the Great Western Highway, being part of the land in Memorandum of Transfer Dealing F597148	Certificate of Title Volume 4037 Folio 96
That part of Lot A Deposited Plan 316533 which is delineated on Deposited Plan 108360 and described thereon as land to be acquired in connection with the proposed widening of the Great Western Highway, being part of the land in Memorandum of Transfer Dealing D766044	Certificate of Title Volume 3977 Folio 83

(Continued over page)

(Continued from previous page)

SCHEDULE

All those pieces or parcels of land situated in the Holroyd City Council area, Parish of Prospect and County of Cumberland, shown as :

Description	Title Particulars
Lot 27 Deposited Plan 108360	Certificate of Title Volume 2466 Folio 181
Lot 26 Deposited Plan 108360	Certificate of Title Volume 5184 Folio 12
The area of 22 perches shown on the Plan marked 'A' annexed to Memorandum of Transfer Dealing F332399, being part of the land in Lots 25, 26 and 27, Section 6, Deposited Plan 963	Certificate of Title Volume 4072 Folio 21
Lot 1 Deposited Plan 378935	Certificate of Title Volume 4852 Folio 45
The area of 21 ¹ / ₄ perches shown on Deposited Plan 370736, being the land in Memorandum of Transfer Dealing F338500, being also part of Lots 31, 32 and 33, Section 6, Deposited Plan 963	Certificate of Title Volume 4819 Folio 208
The area of 27 ³ / ₄ perches shown on the plan marked 'A'	Certificates of Title:
annexed to Memorandum of Transfer Dealing F370717, being	Volume 4786 Folio 43 and
part of Lots 34, 35, 36 and 37, Section 6, Deposited Plan 963	Volume 4826 Folio 240
The area of 13 ¹ / ₂ perches shown on Deposited Plan 375002, being the land in Memorandum of Transfer Dealing F542290, being also part of Lots 38 and 39, Section 6, Deposited Plan 963	Certificate of Title Volume 3969 Folio 125
Lot 1 Deposited Plan 375001	Certificates of Title: Volume 5184 Folio 11 and Volume 5184 Folio 116
Lot 1 Deposited Plan 376203	Certificate of Title Volume 4018 Folio 34
The area of 9 ^{8/10} perches shown on Deposited Plan 190056 being part of the land in Memorandum of Transfer Dealing C856359, being also being part of Lot B Deposited Plan 338934	Certificate of Title Volume 5010 Folio 58
The area of 9 ^{7/10} perches shown on Deposited Plan 190056, being part of the land in Memorandum of Transfer Dealing C856359, being also part of Lot A Deposited Plan 338934	Certificate of Title Volume 5010 Folio 57
Lot 47A Deposited Plan 341672	Certificate of Title Volume 4868 Folio 109
The area of 22 ¹ / ₄ perches shown on Deposited Plan 355877, being the land in Memorandum of Transfer Dealing D626681, being also part of Lots 49, 50 and 51, Section 6, Deposited Plan 963	Certificate of Title Volume 3851 Folio 80
The residue of Lot H Deposited Plan 16408 after the excision of that part of Lot K Deposited Plan 355876 within the said Lot H The residue of Lot G Deposited Plan 16408 after the excision of that part of Lot K Deposited Plan 355876 within the said Lot G	- Certificate of Title Volume 4502 Folio 145
The area of 20 ³ / ₄ perches shown on Deposited Plan 203227, being land in Memorandum of Transfer Dealing H792224, being also part of Lots E and F Deposited Plan 16408	Certificates of Title: Volume 4356 Folio 100 and Volume 4627 Folio 219

Please Note: The Memorandum of Transfer Dealings, Deposited Plans and Title Particulars referred to in the preceding schedule are available at Land and Property Management Authority of New South Wales

(RTA Papers: 9M3019 (Vol 5); RO 205.11119 (Vol 3))

5049

Other Notices

APPRENTICESHIP AND TRAINEESHIP ACT 2001

NOTICE is given that the Commissioner for Vocational Training has made a Vocational Training Order for the recognised traineeship vocation of Health Services -Aboriginal and Torres Strait Islander Health under Section 6 of the Apprenticeship and Traineeship Act 2001.

The Order specifies a number of matters relating to the required training for this vocation, including the term/s of traineeship, probationary period/s, and course/s of study to be undertaken.

The Order will take effect from the date of publication in the NSW Government Gazette.

A copy of the Order may be inspected at any State Training Services Regional Office of the Department of Education and Training or on the Internet at https://www.training.nsw.gov. au/cib_vto/cibs/cib_356.html

ASSOCIATIONS INCORPORATION ACT 2009

Cancellation of Incorporation Pursuant to Section 76

TAKE notice that the incorporation of the following associations is cancelled by this notice pursuant to section 76 of the Associations Incorporation Act 2009.

Cancellation is effective as at the date of gazettal.

Cumbo Gunerah Aboriginal Health Service Inc INC9874972

- Nick's Foundation Incorporated INC9882950
- Access Plus Spanning Identities Incorporated Y2963643
- Bega Valley Tree Planters Incorporated Y1966346
- People Against Vivisection Inc Y0608042
- Australia Russia and Affiliates Friendship Society (Sydney Branch) Incorporated Y2406046
- Skinners Creek Landcare Group Incorporated INC9879013
- South Tweed Heads Colts Cricket Club Incorporated Y2324343
- Sutherland Shire Tourism Association Incorporated Y1946942
- Apex Club of Yetman Inc Y0713734

Sanctuary Point Junior Sailing Club Incorporated Y2135640

Summer Soccer Incorporated INC9878217

The Southern Riverina Gallery Incorporated INC9874627

Apex Club of Maroubra Inc Y0262448

Southern Riverina Jets Touch Association Incorporated INC9874175

South Coast City Church Incorporated INC9874951

Scone & District Junior Rugby League Football Club Inc Y0357628

Apex Club of Mullimbimby Inc Y0268430

St Patrick's Shoosh Care Association Incorporated Y2196613

Shellharbour City Church Incorporated INC9875231

Southern Highlands Rail User Group Incorporated INC9882350

Apex Club of Springwood Inc Y0208846

Southern Sudan Orphan Children Organisation of Australia Incorporated INC9884321

Southern Suns Touch Association Incorporated INC9876179

Sydney Crescent Star FC Incorporated INC9878778

APEX Club of Holroyd Inc Y0221418

Bega Valley Rugby Union Club Incorporated INC9887159

Boxing New South Wales Incorporated Y0786501

Bridge to Bush Life Education Centre Inc Y1303115

Apex Club of Thirroul Inc Y0453733

Balmoral BMX Club Incorporated INC9874110

Blue Goose Social Sports Club Incorporated Y2620242

The Booloominbah Club Incorporated INC9874789

Bangladesh Jatiotabadi Dal Australia Incorporated INC9878589

Bangladesh Jatiotabadhi Dhoal, Australia Incorporated INC9878773

- Booligal Campdraft Incorporated INC9885155
- Apex Club of Harden-Murrumburrah Inc Y0337244
- Black Range Guardians Association Incorporated INC9885179
- Birdie Budgewoi Dunecare Incorporated Y2480326
- Apex Club of Tocumwal Inc Y0509632

Belmore Muslim Cultural Centre Incorporated INC9881530

Bulliac Landcare Group Incorporated Y2585110 Border Track & Field Club Inc INC9875277

The Borenore Historical Association Incorporated INC9875090

The Arab World Community Association Incorporated INC9878893

Apex Club of Adelong Inc Y0383138

The Australian Institute of Spirit in Business Incorporated INC9878546

Arvn Invalid Veterans Association in NSW Incorporated INC9886097

Australian Outback Darts Association Incorporated INC9878700

Apex Club of Auburn Inc Y0281933

Alexandria Park Little Athletics Centre Incorporated INC9878817

Australian Egyptian Pharmacists Association Incorporated INC9878150

Australian Flower Export Council Incorporated Y1097425

Australians for the Bush Incorporated INC3454305

Apex Club of Wellington Inc Y0068146

AHA! Productions Incorporated INC9879636

Australian Unity Association Incorporated INC9879098

Team Turtle Incorporated INC9878937 Apex Club of Jannali Inc Y0147544 Sapphire City Youth Committee Incorporated INC9884868 Camden Care Incorporated INC9881570 Carlton Methodist Church Incorporated Y1666802 Campfires Against Cancer Incorporated INC9875836 Apex Club of Eastwood Inc Y0244548 Coalition for Economic Advancement Incorporated Y2556903 Care Worldwide Incorporated INC9877792 Coastal Rainbow Group Incorporated INC9878934 CTC at Lightning Ridge Incorporated INC9878450 The Collector Community Association Incorporated INC9885861 Apex Club of Nowra Inc Y0513548 Constitutional Property Rights Committee Incorporated INC9878158 Comite De Ayuda Al Instituto Especializado De Salud Del Nino Del Peru (Caiesn-Peru) Incorporated INC9883601 Call Centre Union Incorporated INC9888768 Dunbart Elders Group Inc INC9885183 **Diamond Pregnancy Support Incorporated** INC9885160 Desh Sewak Literary & Cultural Organisation Incorporated INC9884946 Apex Club of Raymond Terrace Inc Y0289517 Eastwood District Rugby Union Referees Association Incorporated Y2568501 Eternity 4 U Incorporated INC9888899 Friends of Egypt Association Incorporated INC9888482 Forbes Lachlan Fishing Club Incorporated INC9875300 Apex Club of Jindabyne Inc Y0540839 Dated: 27 September 2010. ANTHONY DONOVAN, A/Manager, Financial Analysis, Registry of Co-operatives and Associations, Office of Fair Trading, Department of Services, Techonology and Administration ASSOCIATIONS INCORPORATION ACT 2009

Cancellation of Incorporation Pursuant to Section 76

TAKE notice that the incorporation of the following associations is cancelled by this notice pursuant to section 76 of the Associations Incorporation Act 2009.

Cancellation is effective as at the date of gazettal.

Firgrove Landcare Group Incorporated INC9877772 GMAC RFC Social Club Incorporated INC9887614 Gilgandra Unisex Hockey Incorporated Y2125938 Apex Club of Cardiff Inc Y0528235

G.A.P.S. (Give Anything, Prevent Suicide) Incorporated INC9878684 Goonoo Landcare Group Incorporated Y2834020 Glen Innes Business Development Inc Y0052413 Apex Club of Penrith Inc Y0179624 Greater Western Districts Oztag Association Incorporated Y2929004 The Goonies Motorcycle & Recreation Club Incorporated INC9883060 Gumble Landcare Group Incorporated Y2649403 Global Christian Ministries (NSW) Incorporated INC9884258 Apex Club of Randwick Inc Y0212713 Guyra Landcare Group Incorporated Y2636024 Gateshead Sippers Social & Sports Club Incorporated INC9877621 High Country 4x4 Club Incorporated INC9878156 Apex Club of Pennant Hills Inc Y0230711 Hill Sixty Bush Retoration Landcare Group Inc Y1160208 Harnham Landcare Group Inc Y1373724 Harbourside Motorcycle Club Incorporated INC9874157 Hang-More Motorcycle Club Incorporated INC9875655 Apex Club of Orana-Dubbo Inc Y0235108 Humanity's Team Australia Incorporated INC9880842 Hastings Macleay Quarter Horse & All Breeds Association Incorporated Y1262834 Holroyd Hornets Softball Club Incorporated INC9874845 Apex Club of Shellharbour Inc Y0420411 Japanese Green Tea & Matcha Society Australia Incorporated INC9878350 IQRO Foundation Incorporated INC9875099 Japan International Senior Society of Australia Inc Y1638024 The Apex Club of Lockhart Inc Y0736815 Illawarra Artificial Reef Project Incorporated INC9885165 The Islands Landcare Group Inc Y1549120 Junee Country Education Fund Incorporated INC9888724 Katandra Players Incorporated INC9889205 The Apex Club of Hornsby Inc Y0654034 Lightning Ridge Sports Management Committee Incorporated INC9874749 Kingswood Racing Australia Incorporated INC9877832 K.U.D. United Prespa Incorporated Y2852018 The Korean Youth Rights Association Inc INC9890840 Lions Club of Sydney South Incorporated INC9880375 Apex Club of Merewether Inc Y0809911 Luncheon Club Aids Support Group Incorporated Y2175428 Lower Clarence Adult and Community Education

Centre Incorporated Y1850226

Lions Club of Sydney Indonesian Compassion Incorporated INC9887271

Lions Club of Beverly Hills-Roselands Inc Y1017702

The Apex Club of The Entrance Inc Y0849846

Leeton Pro Rodeo Incorporated INC9879227

Lake Cargelligo Tourist Association Inc Y1822722

Laggan District Landcare Group Incorporated Y2925604

Lake Macquarie Swimming Club Inc Y1000041

The Apex Club of Ashford Inc Y1607333

- Lake Macquarie Combined Fishing Club Incorporated INC9874900
- Les Darcy Committee Incorporated Y2980007

Mullamuddy Landcare Group Incorporated Y2884539

Mudgee Soldiers' Women's Bowling Club Incorporated INC9875015

Macarthur Arabic Australian Welfare Centre Incorporated Y2253437

Mid North Coast Hang Gliding Association Inc Y1317736

Manning/Great Lakes Traffic Offenders Program Incorporated INC9878660

Muslim Assistance Incorporated INC9886779

Musicological Society of Australia, Hunter Chapter Incorporated INC9880708

Moody's Bridge Landcare Group Incorporated INC9878908

Muswellbrook Pony Club Inc Y1084438

Minchinbury Marlins Baseball Club Incorporated INC9876324

Mallawa Creek Landcare Group Incorporated INC3418762

Midways Ladies Club Inc INC9878090

Mid Manning Landcare Incorporated INC9874777

Nepalese Australian Democratic Forum (NADF) Incorporated INC9874396

Oasis City Church Incorporated INC9878849

Oceania Tissue and Bone Services Incorporated INC9878211

"Nguon Song" Group Homes Incorporated Y1312506

Nimbin United Sports Club Incorporated Y2823027

Neuromuscular Support Network (NSN) Incorporated INC9874995

NSW Men's Health and Wellbeing Association Incorporated Y2508133

Northern Rivers Heavy Horse Incorporated INC9887721

2001 Hawkesbury History-Heritage Incorporated Y2864008

Dated: 27 September 2010.

ANTHONY DONOVAN, A/Manager, Financial Analysis, Registry of Co-operatives and Associations, Office of Fair Trading, Department of Services, Techonology and Administration

DISTRICT COURT ACT 1973

District Court of New South Wales Direction

PURSUANT to section 173 of the District Court Act 1973, I direct that the District Court shall sit in its criminal jurisdiction at the place and time shown as follows:

Coonamble, 10:00 a.m., 5 October 2010 (1 week), in lieu of 5 October 2010 (2 weeks).

Dated this 29th day of September 2010.

R. H. SOLOMON, Acting Chief Judge

EDUCATION ACT 1990

Land Acquisition (Just Terms Compensation) Act 1991 Notice of Compulsory Acquisition of Land for Public School

THE Minister for Education and Training, with the approval of Her Excellency the Governor, declares by delegate that the land described in the schedule below is acquired by compulsory process under the provisions of the Land Acquisition (Just Terms Compensation) Act 1991 for the purposes of the Education Act, 1990.

Dated at Sydney, this 29th day of September 2010.

ROGER MILLOTT,

Delegate of the Minister for Education and Training

SCHEDULE

All that piece or parcel of land situated at Cootamundra in the Local Government Area of Cootamundra, Parish of Cootamundra, County of Harden and State of New South Wales, having a frontage of 6.035 metres to Bourke Street and an area of 971.2 square metres, being Lot 1 in Deposited Plan 1123759.

GEOGRAPHICAL NAMES ACT 1966

PURSUANT to the provisions of Section 10 of the Geographical Names Act, 1966, the Geographical Names Board has assigned the names:

Beulee for an Indigenous dual name for a river which is already named and known as Endrick River. This river rises on the SW side of Sassafras and flows to its confluence with the Shoalhaven River.

Cooyoyo for an Indigenous dual name for a prominent mesa which is already named and known as **The Castle**. This rocky eminence overlooks the valley of the Clyde and Yadboro Rivers.

The position and the extent for these features are recorded and shown within the Geographical Names Register of New South Wales. This information can be accessed through the Board's Web Site at www.gnb.nsw.gov.au

The position and the extent for this feature is recorded and shown within the Geographical Names Register of New South Wales. This information can be accessed through the Board's Web Site at www.gnb.nsw.gov.au

> WARWICK WATKINS, AM, Chairman

Geographical Names Board of NSW Panorama Avenue BATHURST NSW 2795 Ph. 1800 025 700

GEOGRAPHICAL NAMES BOARD

Erratum

IN the notice referring to the determination of the Address locality of Good Forest in the Lithgow Local Government Area, Folio 4856, 24 September 2010, it was advertised as Good Forest in the Liverpool Local Government Area. The correct Local Government Area is Lithgow. This notice corrects that error.

WARWICK WATKINS, AM, Chairperson

Geographical Names Board PO Box 143, Bathurst 2795

GEOGRAPHICAL NAMES ACT 1966

Notice of Discontinuance of a Geographical Name

PURSUANT to the provisions of section 14 of the Geographical Names Act 1966, the Geographical Names Board hereby notifies that it has this day discontinued the name shown below.

Discontinued Name:	Mount Warning National Park.
Assigned Name:	Wollumbin National Park.
Designation:	Reserve.
L.G.A.:	Shire of Tweed.
Parish:	Burrell.
County:	Rous.
L.P.I. Map:	Brays Creek, Burringbar and Murwillimbah
1:000,000 Map	Murwillumbah 9541.
Reference:	GNB5408.

The position and extent for this feature is recorded and shown within the Geographical Names Register of New South Wales. This information can be accessed through the Board's Website at www.gnb.nsw.gov.au.

> WARWICK WATKINS, AM, Chairperson

Geographical Names Board, PO Box 143, Bathurst NSW 2795.

HOMEBUSH MOTOR RACING (SYDNEY 400) ACT 2008

Order Approving Person Who May Apply for an Authorisation to Conduct a Race under the Homebush Motor Racing (Sydney 400) Act 2008

I, the Minister for State and Regional Development, in pursuance of section 13 (1) of the Homebush Motor Racing (Sydney 400) Act 2008 (the Act) and having sought and obtained the advice of the Homebush Motor Racing Authority, do, by this Order approve the person described in Schedule 1 as the person who may apply for an authorisation under section 15 of the Act.

The application must be made after 1 July 2010 for the Homebush Motor Racing Period for 2010.

The application must be made in a manner which is generally in accordance with Schedule 2.

Dated this 28th day of September 2010.

KEVIN GREENE, M.P., Minister for Major Events

SCHEDULE 1

V8 Supercars Australia Pty Limited.

SCHEDULE 2

Any application for an authorisation under section 15 of the Act must:

- 1. Be in writing
- 2. Be delivered to the Homebush Motor Racing Authority

3. Indicate the year or years for which the authorisation is sought

4. Contain details of all aspects of the proposed Homebush motor race, for which authorisation is sought, including all races, other events and ancillary activities, to the degree of detail as may reasonably be required by the Authority, including:

- (a) A detailed description of all races, other events and ancillary activities
- (b) Details of the type, number, duration and times of all races, other events and ancillary activities
- (c) A detailed schedule of all activities proposed during the whole of the race period (within the meaning of that term in section 12(2) of the Act)
- (d) Detailed plans and diagrams showing the layout of all races, other events and ancillary activities
- (e) Detailed access and traffic management plans showing how pedestrian, vehicular and other traffic will be managed, having regard to public safety and convenience, including:
 - (i) Limiting access to the track, pits and other areas to be used by racing cars, and associated personnel and equipment
 - (ii) access to public areas
 - (iii) crowd control generally
 - (iv) traffic generated by patrons
 - (v) public parking and access to nearby public roads
 - (vi) access to public transport
 - (vii) access in and about the declared racing area generally; and
 - (viii) access in and about areas nearby to the declared racing area including any leased area.

HOMEBUSH MOTOR RACING (SYDNEY 400) ACT 2008

Order Designating Homebush Motor Racing Period under the Homebush Motor Racing (Sydney 400) Act 2008

I, the Minister for State and Regional Development, in pursuance of section 12 (2) of the Homebush Motor Racing (Sydney 400) Act 2008 (the Act) and having sought and obtained the advice of the Homebush Motor Racing Authority, do, by this Order designate the following as the period during which a Homebush motor race may be conducted at Sydney Olympic Park under the Act.

12:00 a.m. Thursday 2 December 2010 to 6:00 p.m. Monday 6 December 2010.

Dated this 28th day of September 2010.

KEVIN GREENE, M.P., Minister for Major Events

NEW SOUTH WALES GOVERNMENT GAZETTE No. 118

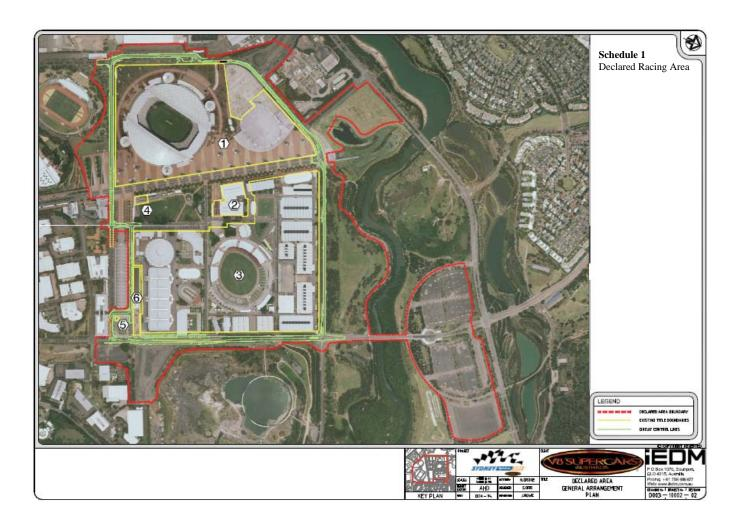
HOMEBUSH MOTOR RACING (SYDNEY 400) ACT 2008

Order Nominating the Declared Racing Area under the Homebush Motor Racing (Sydney 400) Act 2008

I, the Minister for State and Regional Development, in pursuance of section 12 (1) of the Homebush Motor Racing (Sydney 400) Act 2008 (the Act) and having sought and obtained the advice of the Homebush Motor Racing Authority, do, by this Order declare that the area within the red line outlined in Schedule 1 but excluding the areas marked one (1) through six (6) within the yellow lines as the Declared Racing Area at Sydney Olympic Park under the Act.

Dated this 28th day of September 2010.

KEVIN GREENE, M.P., Minister for Major Events



NATIONAL PARKS AND WILDLIFE ACT 1974

Notice of Reservation of a State Conservation Area

I, Professor MARIE BASHIR, AC, CVO, Governor of the State of New South Wales, with the advice of the Executive Council, reserve the lands described in the Schedule below, as part of Wolli Creek Regional Park, under the provisions of section 30A(1) of the National Parks and Wildlife Act 1974.

Signed and sealed at Sydney, this 15th day of September 2010.

MARIE BASHIR, Governor

By Her Excellency's Command,

FRANK SARTOR, M.P., Minister for Climate Change and the Environment

GOD SAVE THE QUEEN!

SCHEDULE

Land District – Metropolitan; L.G.A. – Canterbury

County Cumberland, Parish St George, 10.84 hectares, being Lots 42 to 46 inclusive and 61 to 65 inclusive DP 16629; Lots E, F, G and H, DP 355917; Lots 1, 2 and 3, DP 124866; Lot 1, DP 308080; Lot 17, section B, DP 4709 and Lot 2, DP 1121625.

NPWS/05/01505 and DECCW09/9948.

OFFICE OF THE MINISTER FOR POLICE SYDNEY

Missing Person

ONE HUNDRED THOUSAND DOLLARS (\$100,000) REWARD

ON the 9th of January, 1982, Lynette Joy DAWSON, aged 34 years, went missing from Mona Vale in Sydney NSW and has not been seen or heard from since. It is suspected that DAWSON may have met with foul play.

Notice is hereby given that a reward of up to one hundred thousand dollars (\$100,000) will be paid by the Government of New South Wales for information leading to the arrest and conviction of the person or persons responsible for the disappearance or death of Lynette DAWSON.

The allocation of this reward will be at the sole discretion of the Commissioner of Police.

The urgent assistance and co-operation of the public is especially sought in the matter. Any information, which will be treated as confidential, may be given at any time of the day or night at any Police Station or by telephone:

> Police Headquarters telephone (02) 9281 0000 or Crime Stoppers on 1800 333 000

> > The Hon. MICHAEL DALEY, M.P., Minister for Police

POISONS AND THERAPEUTIC GOODS ACT 1966 ORDER UNDER CLAUSE 175 (1)

POISONS AND THERAPEUTIC GOODS REGULATION 2008

Withdrawal of Drug Authority

Erratum

THE Poisons and Therapeutic Goods Act 1966 published in the *NSW Government Gazette* on 6 August No. 99, folio 3800 contained errors. The notice is now republised in full.

POISONS AND THERAPEUTIC GOODS ACT 1966 ORDER UNDER CLAUSE 175(1)

POISONS AND THERAPEUTIC GOODS REGULATION 2008

Withdrawal of Drug Authority

IN accordance with the provisions of clause 175 (1) of the Poisons and Therapeutic Goods Regulation 2008 an Order has been made on Karin Irmgard MORRICE, (NMW0001272400), 56 Hampstead Way, Rathmines 2283, prohibiting her until further notice, as a nurse from having possession of and supplying drugs of addiction as authorised by clauses 101 and 103 of the Regulation.

This Order is to take effect on and from 6 August 2010.

Dr RICHARD MATTHEWS, A.M., Acting Director-General

Department of Health, New South Wales, Sydney, 28 July 2010.

RURAL FIRES ACT 1997

Local Bush Fire Danger Period Variation

PURSUANT to section 82 of the Rural Fires Act 1997, as amended, the Commissioner of the NSW Rural Fire Service, following consultation with the local stakeholders, declares the following Local Bush Fire Danger Period Variation:

Area of Variation:

Bland Temora Zone Incorporating:

Bland Shire Council; Temora Shire Council;

The Local Bush Fire Danger period has been revoked for the period 1 October until 31 October 2010.

During this period permits pursuant to section 87 of the Rural Fires Act 1997, as amended, will not be required for the lighting of fire for the purposes of land clearance or firebreaks.

> SHANE FITZSIMMONS, AFSM, Commissioner

RURAL FIRES ACT 1997

Local Bush Fire Danger Period Variation

PURSUANT to section 82 of the Rural Fires Act 1997, as amended, the Commissioner of the NSW Rural Fire Service, following consultation with the local stakeholders, declares the following Local Bush Fire Danger Period Variation:

Area of Variation:

Southern Tablelands Zone Incorporating:

Goulburn Mulwaree Council; Upper Lachlan Shire Council;

Yass Valley Council.

The Local Bush Fire Danger period has been revoked for the period 1 October until 31 October March 2010.

During this period permits pursuant to section 87 of the Rural Fires Act 1997, as amended, will not be required for the lighting of fire for the purposes of land clearance or firebreaks.

> SHANE FITZSIMMONS, AFSM, Commissioner

RURAL FIRES ACT 1997

Local Bush Fire Danger Period Variation

PURSUANT to section 82 of the Rural Fires Act 1997, as amended, the Commissioner of the NSW Rural Fire Service, following consultation with the local stakeholders, declares the following Local Bush Fire Danger Period Variation:

Area of Variation:

South West Slopes Zone FCC Incorporating: Boorowa Council; Cootamundra Shire Council; Harden Shire Council:

Young Shire Council.

The Local Bush Fire Danger period has been revoked for the period 1 October until 31 October 2010.

During this period permits pursuant to section 87 of the Rural Fires Act 1997, as amended, will not be required for the lighting of fire for the purposes of land clearance or firebreaks.

> SHANE FITZSIMMONS, AFSM, Commissioner

RURAL FIRES ACT 1997

Local Bush Fire Danger Period Variation

PURSUANT to section 82 of the Rural Fires Act 1997, as amended, the Commissioner of the NSW Rural Fire Service, following consultation with the local stakeholders, declares the following Local Bush Fire Danger Period Variation:

Area of Variation:

Mid Murray Zone Incorporating: Conargo Shire Council;

Deniliquin Council: Jerilderie Shire Council; Murray Shire Council; The Council of the Shire of Wakool.

The Local Bush Fire Danger period has been revoked for the period 1 October until 31 October 2010.

During this period permits pursuant to section 87 of the Rural Fires Act 1997, as amended, will not be required for the lighting of fire for the purposes of land clearance or firebreaks.

> SHANE FITZSIMMONS, AFSM, Commissioner

VEXATIOUS PROCEEDINGS ACT 2008

Notification of orders concerning vexatious litigants

JOHN WILSON

On 23 September 2010, Davies J ordered that:

- Pursuant to section 8 (7) (b) Vexatious Proceedings Act 2008 John Wilson is prohibited from instituting proceedings in New South Wales other than with leave of an appropriate court under that Act.
- Any legal proceedings instituted by John Wilson in any court or tribunal in New South Wales before the date of this order are hereby stayed.
- Order that John Wilson is not to be allowed to file and is hereby restrained from filing and also from serving any Notice of Motion in any proceedings currently before any court or tribunal in New South Wales, and is not to be allowed to make and is hereby restrained from making any oral application in such proceedings without the leave of a judge of an appropriate court under that Act.

PRIVATE ADVERTISEMENTS

COUNCIL NOTICES

BLACKTOWN CITY COUNCIL

Section 10, Roads Act 1993

Dedication of Land as a Public Road

NOTICE is hereby given that in accordance with section 10 of the Roads Act 1993, the land described in the Schedule below is dedicated to the public as road. R. MOORE, General Manager, Blacktown City Council, PO Box 63, Blacktown NSW 2148.

SCHEDULE

Lot 2, DP 1091915, Myra Street, Plumpton.

FORBES SHIRE COUNCIL

Roads Act 1993

Naming of Public Road

NOTICE is hereby given that Forbes Shire Council, in pursuance of section 162 of the Roads Act 1993, has named the following road:

Present Name

Proposed Name Kiembah Lane.

Kembah Lane, commences at Amaroo Way to the end of lane (0.6 km in length), in the locality | of Eugowra.

Authorised by resolution of Council on 15 July 2010. C. BYWATER, General Manager, Forbes Shire Council, PO Box 333, Forbes NSW 2871.

[5493]

[5492]

LIVERPOOL CITY COUNCIL

Roads Act 1993, Section 162

Road Naming

NOTICE is hereby given the Liverpool City Council has approved and named the following roads:

Within the suburb of Len Waters Estate:

Airfield

Dougherty	Conkey
Healey	Kesteven
Dean	Falla
Wells	

Within the suburb of Warwick Farm:

No Race Lane	Sunline Lane
Hero Lane	Hua Lane
Welter Lane	

Authorised by resolution of the Council on 21 June 2010. General Manager, Liverpool City Council, Locked Bag 7064, Liverpool BC NSW 1871.

[5494]

WOOLLAHRA MUNICIPAL COUNCIL

Notification of Dedication as a Public Road

ON 28 June 2010, Woollahra Municipal Council resolved to dedicate the land as a public road in accordance with section 16 of the Roads Act 1993.

Descriptions

The residue land comprised in Certificate of Title Volume 1730, Folio 42, comprising Wharf Road, Vaucluse, Parish of Alexandria and County of Cumberland.

Note: On dedication, title for the land will remain vested in Woollahra Municipal Council as operational land.

Dated 24 September 2010. GARY JAMES, General Manager, Woollahra Municipal Council, PO Box 61, Double Bay NSW 1360. [5495]

WYONG SHIRE COUNCIL

Part 2, Section 10, Roads Act 1993

NOTICE is given pursuant to Part 2, section 10 of the Roads Act 1993, that the land in the Schedule below is hereby dedicated as public road. M. WHITTAKER, General Manager, PO Box 20, Wyong NSW 2259.

SCHEDULE

Lot 50, DP 1143452, 9 Mildon Road, Tuggerah. [5496]

ESTATE NOTICES

NOTICE of intended distribution of estate. – Any person having any claim upon the estate of JESSIE ALICE PEARSON, late of Arncliffe, in the State of New South Wales, who died on 29 May 2010, must send particulars of the claim to the legal representative for the estate care of Colin J. Duff, Solicitor, 7 Morts Road, Mortdale NSW 2223, not more than 30 days after publication of this notice. After that time the legal respresentative intends to distribute the property in the estate unless an application or notice of intended application for a family provision order is received by the legal representative. Probate was granted in New South Wales on 28 July 2010. COLIN J. DUFF, Solicitor, 7 Morts Road, Mortdale NSW 2223 (DX11307, Hurstville), ref.: CJD: 2104742, tel.: (02) 9570 2022. [5497]

NOTICE of intended distribution of estate. – Any person having any claim upon the estate of CLAIRE IRENE GARDINER, late of Booragul, in the State of New South Wales, widow, who died on 1 May 2010, must send particulars of the claim to the executors, Gregory Charles Gardiner and Wendy Anne Krzeminski at 6 Lowan Close, Maryland or care of Lockhart Quinn & Co, of 5 Library Lane, Charlestown NSW 2290, within thirty one (31) days from publication of this notice. After that time and after six (6) months from the date of the deceased the assets of the estate may be conveyed and distributed having regard only to the claims, including any application or notice of intended application for a Family Provision Order, of which at the time of conveyance or distribution the executors have notice. Probate was granted in New South Wales on the 18 June 2010. LOCKHART QUINN & CO, Solicitor, 5 Library Lane, Charlestown NSW 2290 (PO Box 373), (DX 12611, Charlestown), tel.: (02) 4942 3222. Reference: JPQ:HH:10 131. [5498]

NOTICE of intended distribution of estate. - Any person having any claim upon the estate of ILMA EMILY NORMAN, late of Kingsford, in the State of New South Wales, who died on 11 September 2009, must send particulars of the claim to the legal representative for the estate at c.o. M. Duncan & Associates, Solicitors, 39/61-89 Buckingham Street, Surry Hills NSW 2010, not more than 30 days after publication of this notice. After that time the legal representative intends to distribute the property in the estate unless an application or notice of intended application for a family provision order is received by the legal representative. New South Wales grant made 27 August 2010. M. DUNCAN & ASSOCIATES, Solicitors, 39/61-89 Buckingham Street, Surry Hills NSW 2010 (PO Box 70, Strawberry Hills NSW 2012), tel.: (02) 9699 9877. [5499]

COMPANY NOTICES

NOTICE of voluntary liquidation. - The Corporations Law and in the matter of 000 518 052 PTY LIMITED, ACN 000 518 052 (in voluntary liquidation). – Notice is hereby given that at an extraordinary general meeting of the members of the company duly convened and held on 21 September 2010 the following resolutions were passed: That the company be wound up voluntarily and that Ms Flora MacDonald be appointed liquidator for the purpose of such winding up. Creditors of the company are required to prove their debts or claims within one month from the date of publication of this notice. Failing which they will be excluded from any distribution made and from objecting to any such distribution. Formal Proof of Debt forms are available on application to the Liquidator. Dated 22 September 2010. F. MACDONALD, Liquidator, Level 2, 131 Clarence Street, Sydney NSW 2000 (GPO Box 4684, Sydney NSW 2001), tel.: (02) 9299 6521.

[5500]

NOTICE of voluntary winding up. – In the matter of the Corporations Law and in the matter of MONCKTON PTY LIMITED (ACN 000 428 115). – At a general meeting of Monckton Pty Limited convened and held at Level 2, 53 Berry Street, North Sydney, on 7 September 2010, the following was duly passed as a special resolution in accordance with a recommendation by the Directors: "that the Company be wound up voluntarily and that James R. Murchison of Level 2, 53 Berry Street, North Sydney, be appointed liquidator". Dated 7 September 2010. JAMES R. MURCHISON, Liquidator, c.o. Murchisons Services Pty Limited, PO Box 1506, North Sydney NSW 2059, tel.: (02) 9959 5599.

ISSN 0155-6320

Authorised to be printed DENIS H. HELM, Government Printer.