

OF THE STATE OF NEW SOUTH WALES

Number 34 Friday, 26 February 2010

Published under authority by Government Advertising

LEGISLATION

Online notification of the making of statutory instruments

Week beginning 15 February 2010

THE following instruments were officially notified on the NSW legislation website (<u>www.legislation.nsw.gov.au</u>) on the dates indicated:

Proclamations commencing Acts

<u>Crimes Amendment (Fraud, Identity and Forgery Offences) Act 2009 No. 99</u> (2010-41) – published LW 19 February 2010

Regulations and other statutory instruments

<u>Building Professionals Amendment (Savings and Transitional) Regulation 2010</u> (2010-42) – published LW 19 February 2010

<u>Commercial Vessels Amendment (National Standards) Regulation 2010</u> (2010-43) – published LW 19 February 2010

<u>Commission for Children and Young People Amendment (Child-related Employment) Regulation 2010</u> (2010-44) – published LW 19 February 2010

Marine Safety (General) Amendment Regulation 2010 (2010-45) – published LW 19 February 2010 Road Amendment (Isabelle Broadhead Child Restraint Measures) Rules 2010 (2010-46) – published LW 19 February 2010

Road Transport (Driver Licensing) Amendment (Child Restraint Measures) Regulation 2010 (2010-47) – published LW 19 February 2010

Road Transport (General) Amendment (Child Restraint Measures) Regulation 2010 (2010-48) – published LW 19 February 2010

Environmental Planning Instruments

<u>Lane Cove Local Environmental Plan 2009</u> (2010-49) – published LW 19 February 2010 <u>Shoalhaven Local Environmental Plan 1985 (Amendment No. 237)</u> (2010-50) – published LW 19 February 2010

OFFICIAL NOTICES

Appointments

COMMUNITY RELATIONS COMMISSION AND PRINCIPLES OF MULTICULTURALISM ACT 2000

Appointment of part-time commissioners

HER Excellency the Governor, with the advice of the Executive Council and pursuant to Section 7 of the Community Relations Commission and Principles of Multiculturalism Act 2000, has appointed the following persons as part-time commissioners of the Community Relations Commission for terms as shown:

Ms Patricia Azarias as Deputy Chairperson for a term of three years from 24 November 2009

Ms Samah Hadid for a term of three years from 12 January 2010

Mr Diing Bul for a term of three years from 12 January 2010

The Hon JOHN HATZISTERGOS, M.L.C., Minister for Citizenship

FAIR TRADING ACT 1987

NSW Products Safety Committee

Appointment

PURSUANT to section 24 of the Fair Trading Act 1987, I hereby appoint Steve Newton as Chairperson of the NSW Products Safety Committee commencing on the date hereof.

Dated this 15th day of February 2010.

VIRGINIA JUDGE, M.P., Minister for Fair Trading

FAIR TRADING ACT 1987

NSW Products Safety Committee

Appointment of Member

PURSUANT to section 24 of the Fair Trading Act 1987, I hereby appoint the following persons as members of the NSW Products Safety Committee:

- Mr Antonio Bonacruz
- Ms Christine Erskine
- · Ms Joanne Kemp
- Mr James Thomson

These appointments will expire on 1 February 2013.

Dated this 15th day of February 2010.

VIRGINIA JUDGE, M.P., Minister for Fair Trading

MUSEUM OF APPLIED ARTS AND SCIENCES ACT 1945

Communities NSW

Appointment of Trustees

The Trustees of the Museum of Applied Arts and Sciences

HER Excellency the Governor, with the advice of the Executive Council, has approved, pursuant to Section 4 of the Museum of Applied Arts and Sciences Act 1945, the following persons being appointed as trustees of the Museum of Applied Arts and Sciences from 24 February 2010 to 31 December 2012 (inclusive):

- (i) Professor Shirley ALEXANDER (re-appointment)
- (ii) Ms Margaret SEALE (re-appointment, pursuant to 4(2)(a))
- (iii) Ms Trisha DIXON (re-appointment)

The Hon. VIRGINIA JUDGE, M.P., Minister for the Arts

SYDNEY OPERA HOUSE TRUST ACT 1961

Communities NSW Appointment of Trustees Sydney Opera House Trust

HER Excellency the Governor, with the advice of the Executive Council, has approved, pursuant to Section 6 of the Sydney Opera House Trust Act 1961, the following persons being appointed as trustees of the Sydney Opera House Trust from 24 February 2010 to 31 December 2012 (inclusive):

- (i) Mr Wesley ENOCH (re-appointment, pursuant to 6(2))
- (ii) Ms Catherine BRENNER (re-appointment)
- (iii) Dr Thomas PARRY AM (new appointment)

The Hon. VIRGINIA JUDGE, M.P., Minister for the Arts

OFFICIAL NOTICES

Department of Industry and Investment

NSW MINERALS MINISTERIAL ADVISORY COUNCIL

Appointment of Further Members

I, IAN MACDONALD, M.L.C., Minister for Mineral and Forest Resources hereby appoint the following persons as further members of the Minerals Ministerial Advisory Council for a period of three years from the date of this instrument.

Mr Ian MURRAY, Mr Wayne McANDREW, and Mr Mick BUFFIER

Dated this 16th day of February 2010

IAN MACDONALD, M.L.C., Minister for Mineral and Forest Resources

RURAL ASSISTANCE ACT 1989

Appointment of Acting Chief Executive
NSW Rural Assistance

I, STEVE WHAN MP, Minister for Primary Industries, pursuant to Clause 3 of Schedule 2 to the Rural Assistance Act 1989 appoint Mr Stephen Griffith as Acting Chief Executive of the New South Wales Rural Assistance Authority from 26 February to 5 March 2010 inclusive.

Dated this 23rd day of February 2010

STEVE WHAN, M.P., Minister for Primary Industries

STOCK DISEASES ACT 1923

Proclamation No. 569

Proclamation to declare that certain diseases in stock are subject to provisions of the Act

Her Excellency Professor MARIE BASHIR, A.C., C.V.O., Governor.

- I, Professor MARIE BASHIR, A.C., C.V.O., Governor of the State of New South Wales, with the advice of the Executive Council:
 - pursuant to section 3 (2) (a) of the Stock Diseases Act 1923 ('the Act'), revoke Proclamation No. 568 published in New South Wales Government Gazette No. 29 of 6 February 2009 at pages 799-802, and any Proclamation revived as a result of its revocation; and
 - 2. pursuant to section 4 (a) of the Act declare that the diseases specified in Column 1 of the Schedule, being diseases in stock, are diseases in respect of which the provisions of the Act or only such provisions of the Act as are specified in Column 2 of the Schedule, apply.

SCHEDULE

Diseases in stock recognised as exotic

Column 1	Column 2
Acariasis Tracheal Mite (Acaraspis	
woodi)	
African horse sickness	
Africanised honeybees	
African swine fever	
Asian honeybee (Apis cerana)	
Aujeszky's disease	
Australian bat lyssavirus	
Avian influenza	
Bluetongue	
Borna disease	
Bovine tuberculosis due to	
Mycobacterium bovis	
Bovine Virus Diarrhoea Type 2	
Braula fly (Bee louse, Braula coeca)	
Brucellosis (B. Abortus, B. suis, B. canis	
and B. melitensis)	
Camelpox	
Chagas' disease (T. cruzi)	
Classical swine fever	
Contagious agalactia	
Contagious bovine pleuropneumonia	
Contagious caprine pleuropneumonia	
Contagious equine metritis	
Crimean Congo Haemorrhagic Fever	
Devil Facial Tumour Disease	
Dourine	
Duck virus enteritis (duck plague)	Only section 9
Duck virus hepatitis	Only section 9
Dwarf honeybee (Apis florae)	
East Coast fever	
Encephalitides (tick borne)	
Epizootic lymphangitis	
Equine encephalomyelitis (Eastern,	
Western and Venezuelan)	
Equine encephalosis	
Equine herpes – virus 1 (neurological	
strain)	
Equine influenza	
Equine piroplasmosis (Babesia equi,	
Babesia caballi and Theileria equi)	
Foot and mouth disease	
Fowl typhoid (Salmonella gallinarum)	
Getah virus infection	
Giant honeybee (Apis dorsata)	
Glanders	
Haemorrhagic septicaemia	
Heartwater	
Hendra virus infection	

Column 1	Column 2
Infectious bursal disease (hypervirulent	
and exotic antigenic variant forms)	
Influenza pandemic (H1N1) 2009	Only section 9
Japanese encephalitis	
Jembrana disease	
Leishmaniosis of any species	
Louping ill	Only section 9
Lumpy skin disease	J
Maedi-visna	
Malignant catarrhal fever (wildebeest	
associated)	
Menangle virus infection	
Nairobi sheep disease	
Newcastle disease	
Nipah virus infection	
Peste des petits ruminants	
Porcine cysticercosis (<i>C. cellulosae</i>)	Only section 9
Porcine enterovirus encephalomyelitis	Only section 2
(Teschen)	
Porcine reproductive and respiratory	
syndrome	
Post-weaning multi-systemic wasting	
syndrome	
Potomac fever	
Pulmonary adenomatosis (Jaagsiekte)	
Rabies	
Rift Valley fever	
Rinderpest	
Salmonellosis (S. abortus equi)	
Salmonellosis (S. abortus ovis)	
Screw-worm fly – New World –	
(Cochliomyia hominivorax)	
Screw –worm fly – Old World –	
(Chrysomya bezziana)	
Sheep pox and goat pox	
Sheep scab	
Surra (Trypanosoma evansi)	
Swine influenza (other than influenza	
pandemic (H1N1) 2009)	
Swine vesicular disease	
Transmissible gastroenteritis	
Transmissible spongiform	
encephalopathies (bovine spongiform	
encephalopathy, chronic wasting	
disease of deer, feline spongiform encephalopathy, scrapie)	
Trichinellosis	
Tropilaelaps mite (<i>Tropilaelaps clareae</i>)	
Trypanosomiasis	
Tularaemia	
Varroasis (Varroa destructor)	
Varroasis (Varroa jacobsoni)	
Vesicular exanthema	
Vesicular exantnema Vesicular stomatitis	
Virulent porcine circovirus Workle fly projecie	
Warble-fly myiasis Wesselsbron disease	
West Nile virus infection	

Diseases in stock recognised as endemic or sporadic

Diseases in stock recognised as enden	ne or sporadic
Column 1	Column 2
Anaplasmosis	
Anthrax	
Avian mycoplasmosis (M. synoviae)	Only section 9
Babesiosis	
Cattle tick (Boophilus microplus)	
Chalk brood (Ascophaera apis) in	Only section 9
honeybees	
Chlamydiosis in birds other than poultry	Only section 9
Chlamydiosis in poultry	
Egg drop syndrome (EDS 76)	Only section 9
Enzootic abortion of ewes	Only section 9
Enzootic bovine leucosis	
Equine herpes – virus 1 (abortigenic strain)	Only section 9
Equine infectious anaemia	Only section 9
Equine viral arteritis	Only section 9
European foulbrood (Melissococcus	Only section 9
pluton) in honeybees	
Footrot in sheep and goats	
Infectious laryngotracheitis	Only section 9
Johne's disease (Paratuberculosis)	All provisions other than
	sections 20B, 20C (1) (a) & (c), 20C (2), 20C (3A) (a), 20C (4), 20C (5) and 20C (5A).
Ovine brucellosis caused by Brucella ovis	All provisions other than section 9
Nosemosis in honeybees	Only section 9
Porcine Myocarditis (Bungowannah virus infection)	
Pullorum disease (Salmonella pullorum)	
Salmonella enteritidis infection in	
poultry	
Sheep ked	
Sheep lice	All provisions other than
	sections 9 and 20B
Small Hive Beetle (Aethina tumida)	
Small Hive Beetle (Aethina tumida) Strangles	20B
1	20B Only section 9

Signed and sealed at Sydney this 17th day of February 2009.

By Her Excellency's Command

STEVE WHAN, M.P.,

Minister for Primary Industries

GOD SAVE THE QUEEN!

MINERAL AND FOREST RESOURCES

NOTICE is given that the following application has been received:

EXPLORATION LICENCE APPLICATION

(T10-0052)

No. 3922, NEWMONT EXPLORATION PTY LTD (ACN 006 306 690), area of 30 units, for Group 1, dated 17 February, 2010. (Orange Mining Division).

IAN MACDONALD, M.L.C., Minister for Mineral and Forest Resources

NOTICE is given that the following applications for renewal have been received:

(T01-0201)

Exploration Licence No. 5927, AUSTRALIAN GEMSTONE RESOURCES PTY LTD (ACN 121 034 811), area of 5 units. Application for renewal received 19 February, 2010.

(T03-0863)

Exploration Licence No. 6215, AUSTRALIAN GEMSTONE RESOURCES PTY LTD (ACN 121 034 811), area of 5 units. Application for renewal received 19 February, 2010.

(T03-1007)

Exploration Licence No. 6221, NEW SOUTH RESOURCES LIMITED (ACN 119557416), area of 6 units. Application for renewal received 23 February, 2010.

(05-0305)

Exploration Licence No. 6542, MINING EXPLORATION PTY LTD (ACN 113 513 321), area of 5 units. Application for renewal received 17 February, 2010.

(07-0072)

Exploration Licence No. 7110, DIGGERS EXPLORATION PTY LTD (ACN 127 658 280), area of 100 units. Application for renewal received 17 February, 2010.

(T08-0017)

Exploration Licence No. 7112, GOLDEN CROSS OPERATIONS PTY. LTD. (ACN 050 212 827), area of 50 units. Application for renewal received 19 February, 2010.

(10-1222)

Coal Lease No. 357 (Act 1973), CAMBERWELL COAL PTY LIMITED (ACN 003 825 018), area of 1667 hectares. Application for renewal received 17 February, 2010.

(10-1223)

Mining Lease No. 1437 (Act 1992), MAITLAND MAIN COLLIERIES PTY LTD (ACN 000 012 652), JFE STEEL AUSTRALIA (GC) PTY LTD (ACN 113 447 466), JS GLENNIES CREEK PTY LTD (ACN 113 447 055), NS GLENNIES CREEK PTY LIMITED (ACN 113 447 331), POS-GC PTY LTD (ACN 113 446 414) AND VALE AUSTRALIA (GC) PTY LTD (ACN 097 238 349), area of 14.8 hectares. Application for renewal received 17 February, 2010.

(10-1224)

Mining Lease No. 1518 (Act 1992), MAITLAND MAIN COLLIERIES PTY LTD (ACN 000 012 652), JFE STEEL AUSTRALIA (GC) PTY LTD (ACN 113 447 466), JS GLENNIES CREEK PTY LTD (ACN 113 447 055), NS GLENNIES CREEK PTY LIMITED (ACN 113 447 331), POS-GC PTY LTD (ACN 113 446 414) AND VALE AUSTRALIA (GC) PTY LTD (ACN 097 238 349), area of 9.6 hectares. Application for renewal received 17 February, 2010.

(10-1225)

Mining Lease No. 1551 (Act 1992), MAITLAND MAIN COLLIERIES PTY LTD (ACN 000 012 652), JFE STEEL AUSTRALIA (GC) PTY LTD (ACN 113 447 466), JS GLENNIES CREEK PTY LTD (ACN 113 447 055), NS GLENNIES CREEK PTY LIMITED (ACN 113 447 331), POS-GC PTY LTD (ACN 113 446 414) AND VALE AUSTRALIA (GC) PTY LTD (ACN 097 238 349), area of 43.1 hectares. Application for renewal received 17 February, 2010.

(T66-3382)

Private Lands Lease No. 1267 (Act 1924), QUALITY EARTHS (AUSTRALIA) PTY LTD (ACN 100 865 307), area of 32.17 hectares. Application for renewal received 19 February, 2010.

IAN MACDONALD, M.L.C., Minister for Mineral and Forest Resources

RENEWAL OF CERTAIN AUTHORITIES

NOTICE is given that the following authorities have been renewed:

(06-1265)

Authorisation No. 307, HARTLEY VALLEY COAL COMPANY PTY LTD (ACN 000 185 697), County of Cook, Map Sheet (8930, 8931), area of 2430 hectares, for a further term until 24 August, 2014. Renewal effective on and from 5 February, 2010.

(08-5068)

Authorisation No. 395, ENDEAVOUR COAL PTY LIMITED (ACN 099 830 476), Counties of Camden and Cumberland, Map Sheet (9029), area of 571 hectares, for a further term until 10 August, 2013. Renewal effective on and from 4 February, 2010.

(08-5317)

Authorisation No. 432, ENDEAVOUR COAL PTY LIMITED (ACN 099 830 476), County of Cumberland, Map Sheet (9029), area of 9700 hectares, for a further term until 31 August, 2013. Renewal effective on and from 4 February, 2010.

(04-1403)

Authorisation No. 451, COALEX PTY LTD (ACN 000 694 315), County of Cook, Map Sheet (8931), area of 699.7 hectares, for a further term until 24 August, 2014. Renewal effective on and from 5 February, 2010.

(07-0316)

Exploration Licence No. 6918, KOKONG HOLDINGS PTY LTD (ACN 008 622 348), County of Sandon, Map Sheet (9136, 9236), area of 50 units, for a further term until 22 October, 2011. Renewal effective on and from 5 February, 2010.

(T91-0669)

Mining Purposes Lease No. 130 (Act 1973), NILS ERNEST TAPE, Parish of Wallangulla, County of Finch, Map Sheet (8439-2-S), area of 8040 square metres, for a further term until 17 January, 2013. Renewal effective on and from 15 February, 2010.

(T96-0229)

Mining Purposes Lease No. 316 (Act 1973), JOSEPH WALTER JAKITSCH AND WOLFGANG HORST MOOSMUELLER, Parish of Kigwigil, County of Finch, Map Sheet (8438-4-S), area of 2 hectares, for a further term until 29 August, 2013. Renewal effective on and from 15 February, 2010.

IAN MACDONALD, M.L.C., Minister for Mineral and Forest Resources

TRANSFER

(T03-1003)

Exploration Licence No. 6209, formerly held by AJAX JOINERY PTY LIMITED (ACN 000 195 228) has been transferred to A.C.N. 141 079 325 LIMITED (ACN 141 079 325). The transfer was registered on 17 February, 2010.

IAN MACDONALD, M.L.C., Minister for Mineral and Forest Resources

Land and Property Management Authority

ARMIDALE OFFICE

108 Faulkner Street (PO Box 199A), Armidale NSW 2350 Phone: (02) 6770 3100 Fax (02) 6771 5348

NOTIFICATION OF CLOSING OF ROAD

IN pursuance of the provisions of the Roads Act 1993, the road hereunder described is closed and the land comprised therein ceases to be a public road and the rights of passage and access that previously existed in relation to the road are extinguished. On road closing, title to the land comprising the former public road vests in the body specified in the Schedule hereunder.

TONY KELLY, M.L.C., Minister for Lands

Description

Land District – Walcha; LGA – Walcha

Road Closed: Lot 1 DP1145502 at Walcha, Parish Glen Morrison, County Vernon.

File Reference: AE06H65.

Schedule

On closing, the land within Lot 1 DP1145502 remains vested in the State of New South Wales as Crown Land.

Description

Land District –Tenterfield; LGA – Tenterfield

Road Closed: Lot 1 DP1147988 at Tenterfield, Parish

Addison, County Clive.

File Reference: AE05H147.

Schedule

On closing, the land within Lot 1 DP1147988 remains vested in the State of New South Wales as Crown Land.

Description

Land District – Armidale; LGA – Guyra

Road Closed: Lot 1 DP1145483 at Wards Mistake, Parish

Nowland, County Clarke.

File Reference: AE06H128.

Schedule

On closing, the land within Lot 1 DP1145483 remains vested in the State of New South Wales as Crown Land.

Description

Land District – Armidale; LGA – Uralla & Walcha

Road Closed: Lot 1 DP1145481 at Wollun & Walcha Road, Parish Sandon & Congi, County Sandon & Inglis.

File Reference: AE06H56.

Schedule

On closing, the land within Lot 1 DP1145481 remains vested in the State of New South Wales as Crown Land.

BOARD OF SURVEYING AND SPATIAL INFORMATION Panorama Avenue (PO Box 143), Bathurst NSW 2795

Phone: (02) 6332 8238 Fax: (02) 6332 8240

SURVEYING AND SPATIAL INFORMATION ACT 2002

Restoration of Name to the Register of Surveyors

PURSUANT to the provisions of the Surveying and Spatial Information Act 2002, section 10A (3), the undermentioned Land Surveyor has been restored to the Register of Surveyors.

NameDate of Original RegistrationRemoval DateRestoration DateKieran John McKEON.24 October 2002.1 November 2003.8 February 2010.

W. A. WATKINS, President

S. G. GLENCORSE, Registrar

DUBBO OFFICE

142 Brisbane Street (PO Box 865), Dubbo NSW 2830 Phone: (02) 6883 3300 Fax: (02) 6882 6920

ADDITION TO RESERVED CROWN LAND

PURSUANT to section 88 of the Crown Lands Act 1989, the Crown land specified in Column 1 of the Schedule hereunder is added to the reserved land specified opposite thereto in Column 2 of the Schedule.

TONY KELLY, M.L.C., Minister for Lands

SCHEDULE

Column 1 Column 2

Land District: Wellington Reserve No. 756875 Local Government Area: Public Purpose:

Wellington Shire Council
Locality: Cooper, Wellington
(Parish, County)

Future Public Requirements
Notified: 29 June 2007
New Area: num hectares

Lot 7300, Sec. D.P. No. 1127127# Parish Cooper, County Wellington Lot 7301, Sec. D.P. No. 1127127# Parish Cooper, County Wellington

Area: 5.56ha

File Reference: DB81H1008.

Disclaimer: #Please note that the above Lot numbers marked

are for Departmental use only.

APPOINTMENT OF ADMINISTRATOR TO MANAGE A RESERVE TRUST

PURSUANT to section 117, Crown Lands Act 1989, the person specified in Column 1 of the Schedules hereunder, is appointed as administrator for the term also specified, of the reserve trust specified opposite thereto in Column 2, which is trustee of the reserve referred to in Column 3 of the Schedules.

TONY KELLY, M.L.C., Minister for Lands

SCHEDULE 1

Column 1 Column 2 Column 3

Graham John Cudgegong River Reserve No.: 84236
CROSS Park Trust Public Purpose:
Public recreation

Notified: 14 June 1963 File No.: DB80 R 65

For a term of two (2) years commencing 1 March 2010.

SCHEDULE 2

Column 1 Column 2 Column 3

Graham John Lake Burrendong R CROSS State Park Trust Pr

Reserve No.: 1001355 Public Purpose:

Public recreation Notified: 1 June 1997 File No.: DB97R4

For a term of two (2) years commencing 1 March 2010.

Note: This notice hereby revokes all previous appointments of Administrators to manage the affairs of the Trusts specified in Column 2 in the Schedules above.

GOULBURN OFFICE

159 Auburn Street (PO Box 748), Goulburn NSW 2580 Phone: (02) 4824 3700 Fax: (02) 4822 4287

ROADS ACT 1993

ORDER

Transfer of Crown Road to a Council

IN pursuance of the provisions of Section 151 of the Act, the Crown Road specified in Schedule 1 is transferred to the roads authority specified in Schedule 2 hereunder as from the date of publication of this notice and as from that date the road specified in Schedule 1 ceases to be a Crown road.

TONY KELLY, M.L.C., Minister for Lands

SCHEDULE 1

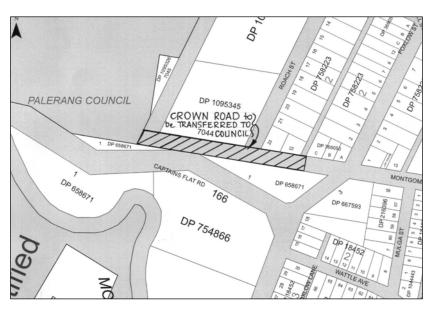
Parish – Ballallaba; County – Murray; Land District – Palerang; Shire – Braidwood

DESCRIPTION: Crown road hatched black as per diagram below.

SCHEDULE 2

Roads Authority: Palerang Council.

(Council's Ref: 658671. Reference: 09/18155.



SCHEDULE 1

Parish – Nattery; County – Argyle; Land District – Goulburn; Shire – Goulburn Mulwaree

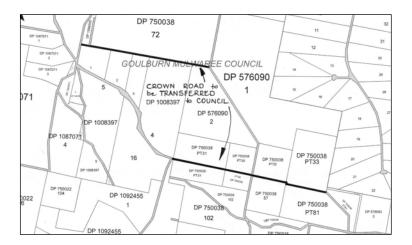
DESCRIPTION: Crown road shown in black as per diagram below.

SCHEDULE 2

Roads Authority: Goulburn Mulwaree Council.

(Council's Ref: 247 & 577 Tiyces Lane & 95,0607/DA).

Reference: 10/04049.



SCHEDULE 1

Parish – Binalong; County – Harden; Land District – Yass; Shire – Yass Valley

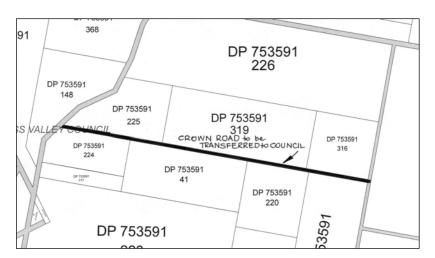
DESCRIPTION: Crown road shown in black as per diagram below.

SCHEDULE 2

Roads Authority: Yass Valley Council.

(Council's Ref: RD.00145).

Reference: 10/04050



NOTIFICATION OF CLOSING OF A ROAD

IN pursuance of the provisions of the Roads Act, 1993, the road hereunder described is closed and the land comprised therein ceases to be public road and the rights of passage and access that previously existed in relation to the road are extinguished. Upon closing, title to the land comprising the former public road, vests in the body specified hereunder.

TONY KELLY, M.L.C., Minister for Lands

Description

Parish – Currawang; County – Argyle; Land District – Goulburn; LGA – Goulburn Mulwaree Council

Lot: 2, DP: 1140955 (not being land under the Real Property Act).

File Reference: 09/10925:LB.

NOTE: On closing, the title for the land in Lot 2 DP 1140955 remains vested in Goulburn Mulwaree Council as operational land.

In accordance with Section 44 of the Roads Act 1993, the Crown consents to the land in Lot 2 being vested in the Goulburn Mulwaree Council as operational land, to be given by the Council as compensation for other land acquired by the Council for the purpose of the Roads Act.

GRAFTON OFFICE

76 Victoria Street (Locked Bag 10), Grafton NSW 2460 Phone: (02) 6640 3400 Fax: (02) 6642 5375

DISSOLUTION OF RESERVE TRUST

PURSUANT to section 92(3) of the Crown Lands Act 1989, the reserve trust specified in Column 1 of the Schedules hereunder, which was established in respect of the reserve specified opposite thereto in Column 2 of the Schedules, is dissolved.

TONY KELLY, M.L.C., Minister for Lands

SCHEDULE 1

Column 1 Column 2

Iluka (R63121) Public Reserve No.: 63121.
Recreation Reserve Trust. Public Purpose: Resting

place and public recreation. Notified: 31 December 1931.

File No.: GF87 R 313.

SCHEDULE 2

Column 1 Column 2

MacLean (R61370) Public Reserve No.: 61370.

Baths Reserve Trust. Public Purpose: Public baths.

Notified: 13 September 1929. File No.: GF87 R 12.

The No.. GI 67 K

SCHEDULE 3

Column 1 Column 2

South Gundurimba (R.96783) Reserve No.: 96783.

Reserve Trust. Public Purpose: Public

recreation.

Notified: 3 June 1983. File No.: GF03 R 59.

APPOINTMENT OF TRUST BOARD MEMBERS

PURSUANT to section 93 of the Crown Lands Act 1989, the persons whose names are specified in Column 1 of the Schedule hereunder are appointed, for the terms of office specified in that Column, as members of the trust board for the reserve trust specified opposite thereto in Column 2, which has been established and appointed as trustee of the reserve referred to opposite thereto in Column 3 of the Schedule.

TONY KELLY, M.L.C., Minister for Lands

SCHEDULE

Column 1 Column 2 Column 3

Brian Hughes Eatonsville Dedication No. 540072

(new member) Public Hall Trust Public Purpose: Public Hall Notified: 2 November 1956

File Reference: 09/08215

For a term commencing the date of this notice and expiring 27 August 2014.

NOTIFICATION OF CLOSING OF ROAD

IN pursuance of the provisions of the Roads Act 1993, the road hereunder described is closed and the land comprised therein ceases to be a public road and the rights of passage and access that previously existed in relation to the road are extinguished. On road closing, title to the land comprising the former public road vests in the body specified in the Schedule hereunder.

TONY KELLY, M.L.C., Minister for Lands

Description

Land District – Grafton; LGA – Clarence Valley

Road Closed: Lots 1 & 2 DP1144530 at Chambigne,

Parish Ermington & Toothill, County Fitzroy.

File Reference: 08/9866.

Schedule

On closing, the land within Lots 1 & 2 DP1144530 remains vested in the State of New South Wales as Crown Land.

Description

Land District – Grafton; LGA – Clarence Valley

Road Closed: Lots 1, 2 & 3 DP1144484 at Mororo, Parish

Woombah, County Clarence.

File Reference: GF05H798.

Schedule

On closing, the land within Lots 1, 2 & 3 DP1144484 remains vested in the State of New South Wales as Crown Land.

Description

Land District – Lismore; LGA – Ballina

Road Closed: Lot 1 DP1144210 at Alstonville, Parish Teven, County Rous.

File Reference: 09/04714.

Schedule

On closing, the land within Lot 1 DP1144210 remains vested in the State of New South Wales as Crown Land.

GRIFFITH OFFICE

2nd Floor, Griffith City Plaza,

120–130 Banna Avenue (PO Box 1030), Griffith NSW 2680 Phone: (02) 6962 3600 Fax: (02) 6962 5670

NOTIFICATION OF CLOSING OF PUBLIC ROAD

IN pursuance of the provisions of the Roads Act 1993, the road hereunder described is closed and the land comprised therein ceases to be a public road and the rights of passage and access that previously existed in relation to the road are extinguished. Upon closing, title to the land, comprising the former public road, vests in the body specified in the Schedule hereunder.

TONY KELLY, M.L.C., Minister for Lands

Description

Parish – Womboyn; County – Dowling; Land District – Lake Cargelligo; L.G.A. – Bland

Road Closed: Lot 1, DP 1142625.

File No.: 08/4310 (MR).

Schedule

On closing, title to the land comprised in Lot 1 remains vested in the Crown as Crown Land.

HAY OFFICE

126 Lachlan Street (PO Box 182), Hay NSW 2711 Phone: (02) 6990 1800 Fax: (02) 6993 1135

NOTIFICATION OF CLOSING OF PUBLIC ROAD

IN pursuance of the provisions of the Roads Act 1993, the road hereunder described is closed and the land comprised therein ceases to be a public road and the rights of passage and access that previously existed in relation to the road are extinguished. On road closure, title to the land comprising the former public road vests in the body specified in the Schedule hereunder.

TONY KELLY, M.L.C., Minister for Lands

Description

Land District of Deniliquin; L.G.A. – Murray

Lot 1 in DP 1139001, Parish of Moama, County of Cadell.

File No.: HY06 H 50.

Schedule

On closing, title for the land comprised in Lot 1, DP 1139001 remains vested in the State of New South Wales as Crown Land.

Description

Land District of Hay; L.G.A. - Griffith

Lot 1, in DP 1146903, Parish of Learmonth, County of Sturt.

File No.: HY90 H 368.

Schedule

On closing, title for the land comprised in Lot 1, DP 1146903 remains vested in the State of New South Wales as Crown Land.

Description

Land District of Deniliquin; L.G.A. – Murray

Lots 1 and 2 in DP 1147890, Parishes of Moira and Bama, County of Cadell.

File No.: HY86 H 384.

Schedule

On closing, title for the land comprised in Lots 1 and 2, DP 1147890 remains vested in the State of New South Wales as Crown Land.

REVOCATION OF APPOINTMENT OF RESERVE TRUST

PURSUANT to section 92(3)(c) of the Crown Lands Act 1989, the appointment of the reserve trust specified in Column 1 of the Schedule hereunder, as trustee of the reserve(s), or part(s) of the reserve(s), specified opposite thereto in Column 2 of the Schedule, is revoked.

TONY KELLY, M.L.C., Minister for Lands

SCHEDULE

Column 1

Berrigan Council Crown Reserves Reserve Trust. Column 2

Reserve No.: 89730. Public Purpose: Site for public buildings. Notified: 13 February 1976.

File No.: 10/04046.

MAITLAND OFFICE

Corner Newcastle Road and Banks Street (PO Box 6), East Maitland NSW 2323 Phone: (02) 4937 9306 Fax: (02) 4934 8417

NOTIFICATION OF CLOSING OF PUBLIC ROAD

IN pursuance of the provisions of the Roads Act 1993, the road hereunder described is closed and the land comprised therein ceases to be a public road and the rights of passage and access that previously existed in relation to the road are extinguished. On road closing, title to the land comprising the former public road vests in the body specified in the Schedule hereunder.

TONY KELLY, M.L.C., Minister for Lands

Description

Parish – Doon; County – Durham; Land District – Scone; L.G.A. – Upper Hunter

Road Closed: Lot 101, DP 1145561 (not being land under the Real Property Act).

File No.: MD05 H 472.

Schedule

On closing, the land within Lot 101, DP 1145561 remains vested in the State of New South Wales as Crown Land.

MOREE OFFICE

Frome Street (PO Box 388), Moree NSW 2400 Phone: (02) 6750 6400 Fax: (02) 6752 1707

NOTIFICATION OF CLOSING OF ROAD

IN pursuance of the provisions of the Roads Act 1993, the road hereunder described is closed and the land comprised therein ceases to be public road and the rights of passage and access that previously existed in relation to the road is extinguished. On road closing, title to the land comprising the former public road vests in the body specified in the Schedule hereunder.

TONY KELLY, M.L.C., Minister for Lands

Description

Land District – Moree; Council – Moree Plains Shire; Parish – Biroo; County – Benarba

Road Closed: Lot 1 in DP 1146978.

File No.: ME05 H 508.

Schedule

On closing, title to the land within Lot 1 in DP 1146978 remains vested in the State of New South Wales as Crown Land.

NOWRA OFFICE

5 O'Keefe Avenue (PO Box 309), Nowra NSW 2541

Phone: (02) 4428 9100 Fax: (02) 4421 2172

APPOINTMENT OF MEMBERS OF LOCAL LAND BOARDS

IN pursuance of the provisions of the Crown Lands Act 1989, the undermentioned persons have been appointed as members of the local land board for the Land Districts particularised hereunder for a term expiring 31st December 2011.

TONY KELLY, M.L.C., Minister for Lands

SCHEDULE

Column 1 Column 2 **BEGA** Bruce BLACKLEY and William COLLINS **BOMBALA** Charles GARNOCK and George COTTERILL **BRAIDWOOD** John BUNN and Peter CAMPBELL-DAVYS **CROOKWELL** Charles O'BRIEN and Oliver CAMPBELL **GOULBURN** Keith SIMPSON and Noel LAWTON **GUNNING** Kevin TULLY and Thomas HEFFERNAN **KIAMA** Graham Wishart **MORUYA Ewan THOMSON** MOSS VALE Nicholas GOODALL **NOWRA Gregory WATTS**

QUEANBEYAN Andrew DOUGLAS and

Kenneth HARDY

YASS Edward McREYNOLDS

and Michael GROGAN

YOUNG John WALKER

NOTIFICATION OF CLOSING OF ROAD

IN pursuance of the provisions of the Roads Act 1993, the roads hereunder described are closed and the land comprised therein ceases to be public road and the rights of passage and access that previously existed in relation to the roads are extinguished. On road closing, title to the land comprising the former public roads vests in the body specified in the Schedule hereunder.

TONY KELLY, M.L.C., Minister for Lands

Description

Parish – Mogila; County – Auckland; Land District – Bega; Local Government Area – Bega Valley

Road Closed: Lot 3, DP 1145489 at Bemboka.

File No.: NA06 H 174.

Schedule

On closing, the land within Lot 3, DP 1145489 remains vested in State of New South Wales as Crown Land.

Description

Parish – Meringo; County – Auckland; Land District – Bega; Local Government Area – Bega Valley

Road Closed: Lots 1 and 2, DP 1147864 at Buckajo.

File No.: 08/1822.

Schedule

On closing, the land within Lots 1 and 2, DP 1147864 remains vested in State of New South Wales as Crown Land.

Description

Parish – Numbaa; County – St Vincent; Land District – Nowra; Local Government Area – Shoalhaven

Road Closed: Lot 1, DP 1148310 at Worrigee.

File No.: 09/18581.

Schedule

On closing, the land within Lot 1, DP 1148310 remains vested in State of New South Wales as Crown Land.

Description

Parish – Cambewarra; County – Camden; Land District – Nowra; Local Government Area – Shoalhaven

Road Closed: Lots 5 and 6, DP 1144137 at Beaumont and Lot 7, DP 1144137 at Kangaroo Valley subject to easement created in DP 1144137.

File No.: 08/6279.

Schedule

On closing, the land within Lots 5, 6 and 7, DP 1144137 remains vested in State of New South Wales as Crown Land.

Description

Parish – Murrabrine; County – Dampier; Land District – Bega; Local Government Area – Bega Valley

Road Closed: Lot 1, DP 1148231 at Verona.

File No.: 09/05422.

Schedule

On closing, the land within Lot 1, DP 1148231 remains vested in State of New South Wales as Crown Land.

Description

Parish – Brogo; County – Auckland; Land District – Bega; Local Government Area – Bega Valley

Road Closed: Lot 1, DP 1148232 at Coopers Gully.

File No.: 08/9463.

Schedule

On closing, the land within Lot 1, DP 1148232 remains vested in State of New South Wales as Crown Land.

ORANGE OFFICE

92 Kite Street (PO Box 2146), Orange NSW 2800 Phone: (02) 6391 4300 Fax: (02) 6362 3896

ROADS ACT 1993

ORDER

Transfer of Crown Road to Council

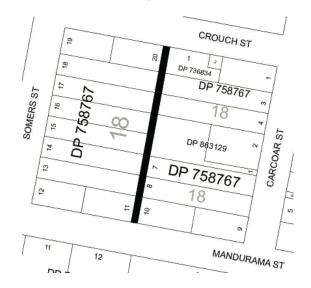
IN pursuance of the provisions of section 151, Roads Act 1993, the Crown public roads specified in Schedule 1 are transferred to the Roads Authority specified in Schedule 2 hereunder, as from the date of publication of this notice and as from that date, the roads specified in Schedule 1 cease to be Crown public roads.

TONY KELLY, M.L.C., Minister for Lands

SCHEDULE 1

Parish – Neville; County – Bathurst; Land District – Blayney

Road within section 18, DP 758767, lane from Crouch Street to Mandurama Street, Neville.



SCHEDULE 2

Roads Authority: Blayney Shire Council.

File No.: 09/17786.

Council Reference: 214747.

NOTIFICATION OF CLOSING OF ROAD

IN pursuance of the provisions of the Roads Act 1993, the road hereunder described is closed and the land comprised therein ceases to be a public road and the rights of passage and access that previously existed in relation to the road are extinguished. On road closing, title to the land comprising the former public road vests in the body specified in the Schedule hereunder.

TONY KELLY, M.L.C., Minister for Lands

Description

Land District – Parkes; LGA – Parkes

Road Closed: Lot 1 DP1141880 at Parkes, Parish Beargamil, County Ashburnham.

File Reference: OE05H291.

Schedule

On closing, the land within Lot 1 DP1141880 remains vested in the State of New South Wales as Crown Land.

Description

Land District –Lithgow; LGA – Lithgow

Road Closed: Lot 1 DP1145023 at Wallerawang, Parish Lidsdale, County Cook.

File Reference: CL/00101.

Schedule

On closing, the land within Lot 1 DP1145023 remains vested in the State of New South Wales as Crown Land.

Description

Land District – Cowra; LGA – Cowra

Road Closed: Lots 1 & 2 DP1144485 at Koorawatha, Parish Wattamondara, County Forbes.

File Reference: 08/3381.

Schedule

On closing, the land within Lots 1 & 2 DP1144485 remains vested in the State of New South Wales as Crown Land.

TAMWORTH OFFICE

25-27 Fitzroy Street (PO Box 535), Tamworth NSW 2340 Phone: (02) 6764 5100 Fax: (02) 6766 3805

NOTIFICATION OF CLOSING OF ROAD

ERRATUM

IN pursuance of the provisions of the Roads Act 1993, the road hereunder described is closed and the land comprised therein ceases to be a public road and the rights of passage and access that previously existed in relation to the road are extinguished. On road closing, title to the land comprising the former public road vests in the body specified in the Schedule hereunder.

TONY KELLY, M.L.C., Minister for Lands

Description

Land District – Tamworth; LGA – Attunga

Road Closed: Lot 1 DP1145510 at Attunga, Parish Attunga, County Inglis.

File Reference: 07/1691.

Schedule

On closing, the land within Lot 1 DP1145510 remains vested in the State of New South Wales as Crown Land.

Description

Land District –Gunnedah; LGA – Gunnedah

Road Closed: Lot 1 DP1147885 at Ghoolendaadi, Parish Benelabri & Melville, County Pottinger.

File Reference: TH06H131.

Schedule

On closing, the land within Lot 1 DP1147885 remains vested in the State of New South Wales as Crown Land.

THE notice appearing in *New South Wales Government Gazette* No. 31 on 12 February 2010, Folio 823, is amended by replacing Deposited Plan 1123453 with Deposited Plan 1145215.

File No.: TH05 H 105.

TONY KELLY, M.L.C., Minister for Lands

TAREE OFFICE

98 Victoria Street (PO Box 440), Taree NSW 2430 Phone: (02) 6591 3500 Fax: (02) 6552 2816

ADDITION TO RESERVED CROWN LAND

PURSUANT to section 88 of the Crown Lands Act 1989, the Crown Land specified in Column 1 of the Schedule hereunder, is added to the reserve specified opposite thereto in Column 2 of the Schedule.

TONY KELLY, M.L.C., Minister for Lands

Notified: 4 August 2006.

SCHEDULE

Column 1 Column 2

Land District: Taree
Local Government Area:
Port Macquarie Hastings
Council
Parish: Camden Haven

Reserve No.: 1012048.
Public Purpose: Access and public requirements, tourism purposes and environmental and heritage

County: Macquarie conservation.

Locality: Camden Head Lots 401-406, DP 1138872; Lots 310-312, DP 43069; Lot 299, DP 257250 and Lot 317, DP 45862.

Area: 1647.1 square metres. Files Nos: 09/18216, 09/18220, 09/17974, 09/18762 and 10/00485.

Note: Existing reservations under the Crown Lands Act are

not revoked.

WAGGA WAGGA OFFICE

Corner Johnston and Tarcutta Streets (PO Box 60), Wagga Wagga NSW 2650 Phone: (02) 6937 2700 Fax: (02) 6921 1851

ROADS ACT 1993

ORDER

Transfer of Crown Road to a Council

IN pursuance of the provisions of section 151, Roads Act 1993, the Crown public roads specified in Schedule 1 are transferred to the Roads Authority specified in Schedule 2 hereunder, as from the date of publication of this notice and as from that date, the roads specified in Schedule 1 cease to be Crown public road.

TONY KELLY, M.L.C., Minister for Lands

SCHEDULE 1

Parish – Murray; County – Goulburn; Land District – Albury; Shire – Greater Hume

Crown public road 20.115 wide described as the road north of Lot 1, DP 243300 and south of Lot 31, DP 753352 being west of the Council public road.

SCHEDULE 2

Roads Authority: Greater Hume Shire Council.

File No.: 09/10807.

NOTIFICATION OF CLOSING OF A ROAD

IN pursuance of the provisions of the Roads Act 1993, the road hereunder specified is closed, the road ceases to be a public road and the rights of passage and access that previously existed in relation to the road are extinguished.

TONY KELLY, M.L.C., Minister for Lands

Description

Parish – Berry Jerry; County – Mitchell; Land District – Wagga Wagga; City – Wagga Wagga

Road Closed: Lot 1 in DP 1134106 at Bulgary.

File No.: WA06 H 251.

Note: On closing, the land within Lot 1 in DP 1134106 remains vested in the State of New South Wales as Crown Land.

WESTERN REGION OFFICE

45 Wingewarra Street (PO Box 1840), Dubbo NSW 2830

Phone: (02) 6883 5400 Fax: (02) 6884 2067

ALTERATION OF PURPOSE/CONDITIONS OF A WESTERN LANDS LEASE

IT is hereby notified that in pursuance of the provisions of section 18J, Western Lands Act 1901, the purpose and conditions of the undermentioned Western Lands Lease have been altered as shown.

TONY KELLY, M.L.C., Minister for Lands

Administrative District - Cobar; Shire - Cobar; Parishes - Binda Binda and Keleela; County - Mossgiel

The purpose/conditions of Western Lands Lease 3298, being the land contained within Folio Identifiers 1248/762825 has been altered from "Grazing" to "Grazing, Cultivation (Dryland)" effective from 10 February 2010.

As a consequence of the alteration of purpose and conditions rent will be assessed annually in line with the Western Lands Act 1901 and Regulations.

The conditions previously annexed to Western Lands Lease 3298 have been revoked and the following conditions have been annexed thereto.

CONDITIONS AND RESERVATIONS ATTACHED TO WESTERN LANDS LEASE WLL No. 3298

- (1) In the conditions annexed to the lease, the expression "the Minister" means the Minister administering the Western Lands Act 1901, and any power, authority, duty or function conferred or imposed upon the Minister by or under those conditions may be exercised or performed either by the Minister or by such officers of the Land and Property Management Authority as the Minister may from time to time approve.
- (2) In these conditions and reservations the expression "the Commissioner" means the Commissioner charged with the administration of the Western Lands Act 1901 ("the Act") in accordance with section 4(2) of the Act.
- (3) (a) For the purposes of this clause the term Lessor shall include Her Majesty the Queen Her Heirs and Successors the Minister and the agents servants employees and contractors of the Lessor Her Majesty Her Majesty's Heirs and Successors and the Minister.
 - (b) The lessee covenants with the Lessor to indemnify and keep indemnified the Lessor from and against all claims for injury loss or damage suffered by any person or body using or being in or upon the Premises or any adjoining land or premises of the Lessor arising out of the Holder's use of the Premises and against all liabilities for costs charges and expenses incurred by the Lessor in respect of the claim of any such person or body except to the extent that any such claims and demands arise wholly from any negligence or wilful act or omission on the part of the Lessor.
 - (c) The indemnity contained in this clause applies notwithstanding that this Lease authorised or required the lessee to undertake or perform the activity giving rise to any claim for injury loss or damage.

- (d) The lessee expressly agrees that the obligations of the Holder under this clause shall continue after the expiration or sooner determination of this Lease in respect of any act deed matter or thing occurring before such expiration or determination.
- (4) The rent of the lease shall be assessed in accordance with Part 6 of the Western Lands Act 1901.
- (5) The rent shall be due and payable annually in advance on 1 July in each year.
- (6) (a) "GST" means any tax on goods and/or services, including any value-added tax, broad-based consumption tax or other similar tax introduced in Australia.
 - "GST law" includes any Act, order, ruling or regulation, which imposes or otherwise deals with the administration or imposition of a GST in Australia.
 - (b) Notwithstanding any other provision of this Agreement:
 - (i) If a GST applies to any supply made by either party under or in connection with this Agreement, the consideration provided or to be provided for that supply will be increased by an amount equal to the GST liability properly incurred by the party making the supply.
 - (ii) If the imposition of a GST or any subsequent change in the GST law is accompanied by or undertaken in connection with the abolition of or reduction in any existing taxes, duties or statutory charges (in this clause "taxes"), the consideration payable by the recipient of the supply made under this Agreement will be reduced by the actual costs of the party making the supply that are reduced directly or indirectly as a consequence of the abolition of or reduction in taxes.
- (7) The lessee shall pay all rates and taxes assessed on or in respect of the land leased during the currency of the lease.
- (8) The lessee shall hold and use the land leased bona fide for the lessee's own exclusive benefit and shall not transfer, convey or assign the land or any portion thereof without having first obtained the written consent of the Minister.
- (9) The lessee shall not enter into a sublease of the land leased unless the sublease specifies the purpose for which the land may be used under the sublease, and it is a purpose which is consistent with the purpose for which the land may be used under this lease.
- (10) If the lessee enters into a sublease of the land leased, the lessee must notify the Commissioner of the granting of the sublease within 28 days after it is granted.
- (11) The land leased shall be used only for the purpose of Grazing and Cultivation (Dryland).
- (12) The lessee shall maintain and keep in reasonable repair all improvements on the land leased during the currency of the lease and shall permit the Minister or

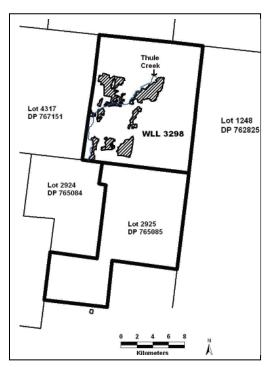
- the Commissioner or any person authorised by the Minister or the Commissioner at all times to enter upon and examine the whole or any part of the land leased and the buildings or other improvements thereon.
- (13) All minerals within the meaning of the Mining Act 1992, and all other metals, gemstones and semiprecious stones, which may be in, under or upon the land leased are reserved to the Crown and the lessee shall permit any person duly authorised in that behalf to enter upon the land leased and search, work, win and remove all or any minerals, metals, gemstones and semiprecious stones in, under or upon the land leased.
- (14) Mining operations may be carried on, upon and in the lands below the land leased and upon and in the lands adjoining the land leased and the lands below those lands and metals and minerals may be removed therefrom and the Crown and any lessee or lessees under any Mining Act or Acts shall not be subject to any proceedings by way of injunction or otherwise in respect of or be liable for any damage occasioned by the letting down, subsidence or lateral movement of the land leased or any part thereof or otherwise by reason of the following acts and matters, that is to say, by reason of the Crown or any person on behalf of the Crown or any lessee or lessees, having worked now or hereafter working any mines or having carried on or now or hereafter carrying on mining operations or having searched for, worked, won or removed or now or hereafter searching for, working, winning or removing any metals or minerals under, in or from the lands lying beneath the land leased or any part thereof, or on, in, under or from any other lands situated laterally to the land leased or any part thereof or the lands lying beneath those lands, and whether on or below the surface of those other lands and by reason of those acts and matters or in the course thereof the Crown reserves the liberty and authority for the Crown, any person on behalf of the Crown and any lessee or lessees from time to time to let down without payment of any compensation any part of the land leased or of the surface thereof.
- (15) The lessee shall comply with the provisions of the Local Government Act 1993, and of the ordinances made thereunder.
- (16) The lessee shall comply with the provisions of the Water Management Act 2000 and any regulations made in pursuance of that Act.
- (17) The lessee shall not erect or permit any person to erect any buildings or extend any existing buildings on the land leased except to the satisfaction of the Commissioner.
- (18) The lessee shall ensure that the land leased is kept in a neat and tidy condition to the satisfaction of the Commissioner and not permit refuse to accumulate on the land.
- (19) Upon termination or forfeiture of the lease the Commissioner may direct that the former lessee shall remove any structure or material from the land at his own cost and without compensation. Where such a direction has been given the former lessee shall leave the land in a clean and tidy condition free from rubbish and debris.

- (20) The lessee shall, within 1 year from the date of commencement of the lease or such further period as the Commissioner may allow, enclose the land leased, either separately or conjointly with other lands held in the same interest, with a suitable fence to the satisfaction of the Commissioner.
- (21) The lessee shall not obstruct or interfere with any reserves, roads or tracks on the land leased, or the lawful use thereof by any person.
- (22) The lessee shall erect gates on roads within the land leased when and where directed by the Commissioner for public use and shall maintain those gates together with approaches thereto in good order to the satisfaction of the Commissioner.
- (23) The right is reserved to the public of free access to, and passage along, the bank of any watercourse adjoining the land leased and the lessee shall not obstruct access or passage by any member of the public to or along the bank.
- (24) Any part of a reserve for travelling stock, camping or water supply within the land leased shall, during the whole currency of the lease, be open to the use of bona fide travellers, travelling stock, teamsters and carriers without interference or annoyance by the lessee and the lessee shall post in a conspicuous place on the reserve a notice board indicating for public information the purpose of such reserve and, in fencing the land leased, the lessee shall provide gates and other facilities for the entrance and exit of travelling stock, teamsters and others. The notice board, gates and facilities shall be erected and maintained to the satisfaction of the Commissioner. The lessee shall not overstock, wholly or in part, the areas leased within the reserve, the decision as to overstocking resting with the Commissioner.
- (25) The Crown shall not be responsible to the lessee or the lessee's successors in title for provision of access to the land leased.
- (26) The lessee shall comply with the provisions of the Native Vegetation Act 2003 and any regulations made in pursuance of that Act.
- (27) The lessee shall comply with requirements of section 18DA of the Western Lands Act 1901 which provides that except in circumstances referred to in subsection (3) of that section, cultivation of the land leased or occupied may not be carried out unless the written consent of the Authority has first been obtained and any condition to which the consent is subject under sub section (6) is complied with.
- (28) Notwithstanding any other condition annexed to the lease, the lessee shall, in removing timber for the purpose of building, fencing or firewood, comply with the routine agricultural management activities listed in the Native Vegetation Act 2003.
- (29) The lessee shall not interfere with the timber on any of the land leased which is within a State forest, timber reserve or flora reserve unless authorisation has been obtained under the provisions of the Forestry Act 1916 and shall not prevent any person or persons duly authorised in that behalf from taking timber on the land leased. The lessee shall not have any property right in the timber on the land leased and shall not ring bark,

- kill, destroy or permit the killing or destruction of any timber unless authorised under the Forestry Act 1916 or unless approval has been issued in accordance with the Native Vegetation Act 2003, but the lessee may take such timber as the lessee may reasonably require for use on the land leased, or on any contiguous land held in the same interest, for building, fencing or firewood.
- (30) The lessee shall undertake any fuel management and/ or provision of fire trail access in accordance with fire mitigation measures to the satisfaction of the NSW Rural Fire Service.
- (31) The lessee shall, as the Commissioner may from time to time direct, foster and cultivate on the land leased such edible shrubs and plants as the Commissioner may consider can be advantageously and successfully cultivated.
- (32) Whenever so directed by the Commissioner, the lessee shall, on such part or parts of the land leased as shall be specified in the direction, carry out agricultural practices, or refrain from agricultural practices, of such types and for such periods as the Commissioner may in the direction specify.
- (33) The lessee shall not overstock, or permit or allow to be overstocked, the land leased and the decision of the Commissioner as to what constitutes overstocking shall be final and the lessee shall comply with any directions of the Commissioner to prevent or discontinue overstocking.
- (34) The lessee shall, if the Commissioner so directs, prevent the use by stock of any part of the land leased for such periods as the Commissioner considers necessary to permit of the natural reseeding and regeneration of vegetation and, for that purpose, the lessee shall erect within the time appointed by the Commissioner such fencing as the Commissioner may consider necessary.
- (35) The lessee shall furnish such returns and statements as the Commissioner may from time to time require on any matter connected with the land leased or any other land (whether within or outside the Western Division) in which the lessee has an interest.
- (36) The lessee shall, within such time as may be specified by the Commissioner take such steps and measures as the Commissioner shall direct to destroy vermin and such animals and weeds as may, under any Act, from time to time be declared (by declaration covering the land leased) noxious in the Gazette and shall keep the land free of such vermin and noxious animals and weeds during the currency of the lease to the satisfaction of the Commissioner.
- (37) The lessee shall not remove or permit any person to remove gravel, stone, clay, shells or other material for the purpose of sale from the land leased unless the lessee or the person is the holder of a quarry license under regulations made under the Crown Lands Act 1989 or, in respect of land in a State forest, unless the lessee or the person is the holder of a forest materials licence under the Forestry Act 1916, and has obtained the special authority of the Minister to operate on the land, but the lessee may, with the approval of the Commissioner, take from the land such gravel, stone, clay, shells or other material for building and other purposes upon the land as may be required by the lessee.

- (38) The lessee shall comply with the provisions of the Protection of the Environment Operations Act 1997 particularly in relation to disposal of tailwaters or waters which may be contaminated with fertiliser, herbicide or pesticide or similar chemicals.
- (39) The lessee shall not clear any native vegetation within the area shown hatched on the diagram hereunder unless written approval has been granted by the local Catchment Management Authority.
- (40) The lessee shall ensure that cultivation and associated activities do not interfere with any road formation within the allowable area.
- (41) The lessee shall not cultivate within the channel of incised drainage lines (other than man-made structures) which carry water after storms in the channels, nor cultivate within a distance of 20 metres on either side of the banks of the channels, except when otherwise specified by the Western Lands Commissioner.
- (42) The lessee shall cease work immediately should any Aboriginal archaeological relics or sites be uncovered during the proposed works (Aboriginal Sites are protected under the National Parks and Wildlife Act 1974, and are extremely vulnerable to many kinds of agricultural development).
- (43) The lessee shall consider the requirements of the National Parks and Wildlife Act 1974 with regard to Aboriginal relics. Under Section 90 it is an offence to damage or destroy relics without prior consent of the Director-General of the Department of Environment, Climate Change and Water. If a site is discovered the lessee shall contact the Manager, Cultural Heritage Unit, Department of Environment, Climate Change and Water on Phone (02) 6883 5324 or at 58-62 Wingewarra St, Dubbo.
- (44) The lessee shall establish windbreaks at his/her own expense, as may be ordered by the Western Lands Commissioner to provide adequate protection of the soil.
- (45) The lessee shall ensure that stubble and other crop residue is retained on the soil surface and shall not be burnt, except with the written approval of the Western Lands Commissioner or his delegate. Where such approval is granted, stubble burning shall be carried out with the approval as per requirements of the NSW Rural Fire Services.
- (46) The lessee shall undertake any appropriate measures, at his/her own expense, ordered by the Commissioner to rehabilitate any degraded cultivated areas.
- (47) The lessee shall not permanently transfer Irrigation water from the lease without the prior written permission of the Western Lands Commissioner.
- (48) The lessee shall contact the Environmental Protection Authority before disposing of any tailwater or water which may be contaminated with fertiliser, herbicide or pesticide. Disposal of tailwater into creeks and rivers is controlled by the Environment Protection Authority under the Clean Waters Act.
- (49) The lessee shall ensure, except with the specific approval of the Commissioner, that no cultivation or ancillary works associated with any cultivation shall be undertaken within 100 metres, on the landward side,

- of Thule Creek. These areas are not to be disturbed by the use of any implements or used for the purposes of any silo, temporary grain storage, machinery shed or other installations or works of any kind.
- (50) The lessee shall ensure that no cultivation is undertaken within 50 metres of any property boundary fence-line.
- (51) The lessee must ensure that sand hills and other soils with a surface texture of loamy sand or coarser are left uncultivated unless specifically approved by the commissioner.
- (52) Texture contrast (or duplex) soils are soil types which have a sandy to loamy topsoil abruptly overlaying a clay subsoil and are prone to scolding (producing claypans and hummocks). Land within 60 metres of any texture contrast or duplex soil area shall not be cultivated except in accordance with a plan approved by the Commissioner.
- (53) Areas with a slope greater than 2% shall not be cultivated until any soil conservation measures documented in a plan approved by the Commissioner have been implemented at the lessee' expense.
- (54) Cultivation and cropping are not to alter the natural flood regime. Crops are not to be protected by levees.
- (55) The lessee shall ensure cultivation is carried out on the approximate contour.
- (56) The lessee is authorised to dryland cultivate a total of 2,175 hectares shown hatched on the diagram below and only within the areas indicated. Cultivation outside this area will only be allowable with the written consent of the Commissioner or Minister.



ERRATUM

THE notification appearing in the *New South Wales Government Gazette* of 4 December 2009, Folio 5971, under the heading Reservation of Crown Land, being Reserve 1024168 comprising Lot 79, DP 1123923 at Lightning Ridge, read Parish Eulan, County Finch.

Parish should read Wallangulla, County Finch.

Department of Planning

BUILDING PROFESSIONALS ACT 2005

NOTICE

I, the Minister Assisting the Minister for Planning, under section 4 (e) of the Building Professionals Act 2005, adopt the amended accreditation scheme referred to in the Schedule.

The amended accreditation scheme is to commence on 1 March 2010.

The Hon. BARBARA PERRY, M.P., Minister Assisting the Minister for Planning

Sydney, 24 February 2010.

SCHEDULE

Building Professionals Board Accreditation Scheme dated 1 March 2010 held at the offices of the Building Professionals Board and available on website: www.bpb.nsw.gov.au

Roads and Traffic Authority

ROAD TRANSPORT (GENERAL) ACT 2005

Notice under the Road Transport (Mass, Loading and Access) Regulation 2005

CLARENCE VALLEY COUNCIL, in pursuance of the Road Transport (Mass, Loading, Access) Regulation 2005, makes the amendment in the Schedule to the routes and areas previously specified on or in which 19 metre B-Double vehicles where gross weight exceeds 50 tonnes may be used.

STUART McPHERSON, General Manager, Clarence Valley Council (by delegation from the Minister for Roads) Date: 10 February 2010

SCHEDULE

1. Citation

This Notice may be cited as the. Clarence Valley Council 19 metre B-Double Repeal Notice No. 01/2010.

2. Commencement

This Notice takes effect on the date of gazettal.

3. Amendment

The General B Double Permit Notice 2005 is amended by omitting the following from appendix 2 of that Notice:

Туре	Road	Starting point	Finishing point
19	Clark Road, Trenayr	Trenayr Road	End of Clark Road

ROAD TRANSPORT (GENERAL) ACT 2005

Notice under Clause 20 the Road Transport (Mass, Loading and Access) Regulation 2005

CLARENCE VALLEY COUNCIL, in pursuance of Division 4 of Part 2 of the Road Transport (Mass, Loading, Access) Regulation 2005, by this Notice, specify the routes and areas on or in which 25 metre B-Doubles may be used subject to any requirements or conditions set out in the Schedule.

STUART McPHERSON, General Manager, Clarence Valley Council (by delegation from the Minister for Roads)

Date: 10 February 2010

SCHEDULE

1. Citation

This Notice may be cited as Clarence Valley Council 25 Metre B-Double route Notice No. 01/2010.

2. Commencement

This Notice takes effect on the date of gazettal.

3. Effect

This Notice remains in force until 30 September 2010 unless it is amended or repealed earlier.

4. Application

This Notice applies to those 25 metre B-Double vehicles which comply with Schedule 1 of the Road Transport (Mass, Loading and Access) Regulation 2005 and Schedule 2 of the Road Transport (Vehicle Registration) Regulation 2007.

5. Routes

Туре	Road No.	Road Name	Starting Point	Finishing Point	Conditions
25		Clark Road, Trenayr	Trenayr Road	End of Clark Road	

ROAD TRANSPORT (GENERAL) ACT 2005

Notice under Clause 20 the Road Transport (Mass, Loading and Access) Regulation 2005

PARKES SHIRE COUNCIL, in pursuance of Division 4 of Part 2 of the Road Transport (Mass, Loading, Access) Regulation 2005, by this Notice, specify the routes and areas on or in which Road Trains may be used subject to any requirements or conditions set out in the Schedule.

ALAN McCORMACK, General Manager, Parkes Shire Council (by delegation from the Minister for Roads)

Date: 5 January 2010

SCHEDULE

1. Citation

This Notice may be cited as Parkes Shire Council Road Train Notice No. 1/2010.

2. Commencement

This Notice takes effect on the date of publication in the NSW Government Gazette.

3. Effect

This Notice remains in force until 30 September 2010 unless it is amended or repealed earlier.

4. Application

This Notice applies to those Road Train vehicles which comply with Schedule 1 of the Road Transport (Mass, Loading and Access) Regulation 2005 and Schedule 2 of the Road Transport (Vehicle Registration) Regulation 2007.

5. Routes

Туре	Road No.	Road Name	Starting Point	Finishing Point	Conditions
RT	SR72	Bedgerebong Road, Parkes Shire	Parkes – Condobolin Road (MR61W)	GrainCorp, Bogan Gate Silo, 100m south, Parkes Shire	

ROAD TRANSPORT (GENERAL) ACT 2005

Notice under Clause 20 the Road Transport (Mass, Loading and Access) Regulation 2005

PARKES SHIRE COUNCIL, in pursuance of Division 4 of Part 2 of the Road Transport (Mass, Loading, Access) Regulation 2005, by this Notice, specify the routes and areas on or in which 25 metre B-Doubles may be used subject to any requirements or conditions set out in the Schedule.

ALAN McCORMACK, General Manager, Parkes Shire Council (by delegation from the Minister for Roads)

Date: 5 January 2010

SCHEDULE

1. Citation

This Notice may be cited as Parkes Shire Council 25 Metre B-Double Notice No. 1/2010.

2. Commencement

This Notice takes effect on the date of gazettal.

3. Effect

This Notice remains in force until 30 September 2010 unless it is amended or repealed earlier.

4. Application

This Notice applies to those 25 Metre B-Double vehicles which comply with Schedule 1 of the Road Transport (Mass, Loading and Access) Regulation 2005 and Schedule 2 of the Road Transport (Vehicle Registration) Regulation 2007.

5. Routes

Type	Road No	Road Name	Starting Point	Finishing Point	Conditions
25	000	Ballerdee Lane, Parkes	London Road	Property at 33 Ballerdee Lane, Parkes	Speed Restriction 40km/h. Access prohibited 7.30am to 9am and 3pm to 4.30pm on school days. During periods of wet weather, Parkes Shire Council to be consulted regarding possible road closures.
25	SR70	Monomie Road, Parkes Shire	Carlachy Road	MR350 South	Speed Restriction 80km/h. Access prohibited 7.30am to 9am and 3pm to 4.30pm on school days. During periods of wet weather, Parkes Shire Council to be consulted regarding possible road closures.
25	SR74A	Carlachy Road, Parkes Shire	Leafy Tank Road (SR197)	Forbes Shire boundary	Speed Restriction 80km/h. Access prohibited 7.30am to 9am and 3pm to 4.30pm on school days. During periods of wet weather, Parkes Shire Council to be consulted regarding possible road closures.
25	SR197	Leafy Tank Road, Parkes Shire	Entrance to AWB terminal	Taylors Lane (SR70A)	Speed Restriction 80km/h. Access prohibited 7.30am to 9am and 3pm to 4.30pm on school days. During periods of wet weather, Parkes Shire Council to be consulted regarding possible road closures.

Notice of Dedication of Land as Public Road at Edgecliff in the Woollahra Municipal Council area

THE Roads and Traffic Authority of New South Wales, by its delegate, dedicates the land described in the schedule below as public road under section 10 of the Roads Act 1993.

T D Craig Manager, Compulsory Acquisition & Road Dedication Roads and Traffic Authority of New South Wales

SCHEDULE

ALL those pieces or parcels of land situated in the Woollahra Municipal Council area, Parish of Alexandria and County of Cumberland, shown as:

<u>Description</u>	Title Particulars
The area of ^{8/10} perch shown on Deposited Plan 342789 being the whole of the land in Transfer Dealing C909367 and also being part of Lot 10 in Deposited Plan 3893	Certificate of Title Volume 3509 Folio 201
The area of ½ perch shown on RTA Plan 0173 352 SS 0108 being part of Lot 3 Deposited Plan 939797	Deed of Conveyance Book 1834 No 8
One of the areas of ^{2/10} perch shown on Deposited Plan 340980 being part of the land in Transfer Dealing C775677 and also being part of Lot 4 Deposited Plan 939797	Certificate of Title Volume 4739 Folio 11
One of the areas of ^{2/10} perch shown on Deposited Plan 340980 being part of the land in Transfer Dealing C775677 and also being part of Lot 5 Deposited Plan 939797	Certificates of Title: Volume 4804 Folio 245; and Volume 4804 Folio 246
The area of 14 square feet shown on Deposited Plan 342751 being the whole of the land in Transfer Dealing C915349 and also being part of Lot 6 Deposited Plan 939797	Certificate of Title Volume 4751 Folio 93
Lot 4 Deposited Plan 155662	Deed of Conveyance Book 1951 No 576
Lot 1 Deposited Plan 349507	Certificate of Title Volume 3293 Folio 117
The area of 1 ½ perches shown on Deposited Plan 341594 being the whole of the land in Transfer Dealing C842716 and also being part of Lot 2 Deposited Plan 4294	Certificate of Title Volume 1544 Folio 231
That part of Lot 3 Deposited Plan 4294 shown on Deposited Plan 341594 which is exclusive of both Lot 3 Deposited Plan 189588 and Lot 1 Deposited Plan 174437	Certificates of Title: Volume 4495 Folio 124; Volume 4495 Folio 125; and Volume 4495 Folio 126
Lot 1 Deposited Plan 180326	Certificate of Title Volume 3314 Folio 30
Lot 2 Deposited Plan 180326	Certificate of Title Volume 3314 Folio 24
Lot 3 Deposited Plan 180236	Certificate of Title Volume 4142 Folio 126
The area of 2 ³ / ₄ perches shown on Deposited Plan 342742 being the whole of the land in Transfer Dealing C915344	Certificate of Title Volume 2782 Folio 68
Lot 1 Deposited Plan 433653	Certificates of Title: Volume 4244 Folio 97; and Volume 4244 Folio 98
Lot 1 Deposited Plan 378916	Certificate of Title Volume 1052 Folio 32
Lot 1 Deposited Plan 336746	Certificate of Title Volume 4707 Folio 137
The area of 1 4/10 perches shown on Deposited Plan 343858 being the whole of the land in Transfer Dealing C971961	Certificate of Title Volume 4452 Folio 172
Lot 1 Deposited Plan 154883	Deed of Conveyance Book 1874 No 445

Note: All Transfer Dealings referred to in the above schedule are registered at Land and Property Management Authority.

(RTA Papers FPP 9M4266; RO 499.11052)

Notice of Dedication of Land as Public Road at Wilberforce in the Hawkesbury City Council area

THE Roads and Traffic Authority of New South Wales, by its delegate, dedicates the land described in the schedule below as public road under section 10 of the Roads Act 1993.

T D Craig
Manager, Compulsory Acquisition & Road Dedication
Roads and Traffic Authority of New South Wales

SCHEDULE

ALL those pieces or parcels of land situated in the Hawkesbury City Council area, Parish of Wilberforce and County of Cook, shown as:

<u>Description</u>	<u>Title Particulars</u>	
Lot 3 Deposited Plan 236620	Folio Identifier 3 / 236620	
Lot 4 Deposited Plan 236620	Certificates of Title: Volume 8035 Folio 180; and	
Lot 31 Deposited Plan 236620	Volume 8035 Folio 181	
Lot 5 Deposited Plan 236620	Folio Identifier 1 / 520343	
Lot 15 Deposited Plan 236620	1 0110 Identifier 1 / 320343	
Lot 6 Deposited Plan 236620	Folio Identifier 2 / 520343	
Lot 14 Deposited Plan 236620	1 0110 Identifier 2 / 320343	
Lot 8 Deposited Plan 236620	Certificate of Title Volume 1311 Folio 131	
Lot 28 Deposited Plan 236620	Certificate of Title Volume 1311 Fono 131	
Lot 9 Deposited Plan 236620	Certificates of Title: Volume 8093 Folio 23; and	
Lot 27 Deposited Plan 236620	Volume 8093 Folio 24	
Lot 10 Deposited Plan 236620	Certificate of Title Volume 1311 Folio 132	
Lot 26 Deposited Plan 236620	Certificate of Title Volume 1311 Fono 132	
Lot 11 Deposited Plan 236620	Certificate of Title Volume 1287 Folio 170	
Lot 25 Deposited Plan 236620	Certificate of Title Volume 1287 Pollo 170	
Lot 12 Deposited Plan 236620		
Lot 23 Deposited Plan 236620	Deed of Conveyance Book 3005 Number 322	
Lot 24 Deposited Plan 236620		
Lot 16 Deposited Plan 236620		
Lot 17 Deposited Plan 236620	Deed of Conveyance Book 2917 Number 24	
Lot 20 Deposited Plan 236620	Deed of Conveyance Book 2917 Number 24	
Lot 21 Deposited Plan 236620		
Lot 18 Deposited Plan 236620	Deed of Conveyance Book 2989 Number 202	
Lot 19 Deposited Plan 236620	Deed of Conveyance Book 2909 Number 202	
Lot 13 Deposited Plan 236620	Dood of Conveyance Rock 2004 Number 002	
Lot 22 Deposited Plan 236620	Deed of Conveyance Book 2904 Number 992	

(RTA Papers: 10M570; RO 091.12164)

Notice of Dedication of Land as Public Road at Greystanes and Girraween in the Holroyd City Council area

THE Roads and Traffic Authority of New South Wales, by its delegate, dedicates the land described in the schedule below as public road under section 10 of the Roads Act 1993.

T D Craig
Manager, Compulsory Acquisition & Road Dedication
Roads and Traffic Authority of New South Wales

SCHEDULE

ALL those pieces or parcels of land situated in the Holroyd City Council area, Parish of Prospect and County of Cumberland, shown as :

<u>Description</u>	Title Particulars
The parts of Lots 11 and 12 Deposited Plan10556 that are exclusive of Lot 1 Deposited Plan 504459 being the area of 1 rood 9 perches shown on RTA Plan 0005.205.SS.0606	Certificate of Title Volume 3555 Folio 221
Lot 3 Deposited Plan 379404	Certificate of Title Volume 4834 Folio 114
Lot 2 Deposited Plan 379404	Certificate of Title Volume 4030 Folio 240
Lot 1 Deposited Plan 379404	Certificate of Title Volume 4030 Folio 241
Lot 1 Deposited Plan 213395	Certificate of Title Volume 5386 Folio 46
Lot 1 Deposited Plan 372412	Certificate of Title Volume 3437 Folio 193
Lot 1 Deposited Plan 377236	Certificate of Title Volume 4033 Folio 13
The area of 16 ½ perches shown on Deposited Plan 109786 being part of Lot 3 Deposited Plan 10556	Certificate of Title Volume 5058 Folio 8
The area of 30 ¼ perches shown on Deposited Plan 109786 being part of Lots 1 and 2 Deposited Plan 10556	Certificate of Title Volume 4252 Folio 209
The area of 9½ perches shown on Deposited Plan 109786 being part of Lot 683 Deposited Plan 9157	Certificate of Title Volume 3416 Folio 199
The area of 1 ½ square feet shown on Deposited Plan 109786 being part of Lot A Deposited Plan 328638	Certificate of Title Volume 4576 Folio 57
Lot 6863 Deposited Plan 218495	Folio Identifier 6863 / 218495

RTA Papers: FPP 9M3019; RO 205.11119)

Notice of Dedication of Land as Public Road at Greystanes and Girraween in the Holroyd City Council area

THE Roads and Traffic Authority of New South Wales, by its delegate, dedicates the land described in the schedule below as public road under section 10 of the Roads Act 1993.

T D Craig Manager, Compulsory Acquisition & Road Dedication Roads and Traffic Authority of New South Wales

SCHEDULE

ALL those pieces or parcels of land situated in the Holroyd City Council area, Parish of Prospect and County of Cumberland, shown as :

<u>Description</u>	<u>Title Particulars</u>
The area of 1 rood 2 perches shown on Deposited Plan 109786 being part of Lot 120 ^A Deposited Plan 8257	Certificate of Title Volume 2994 Folio 131
The area of 1 rood 11 ³ / ₄ perches shown on Deposited Plan 109786 being part of Lot 158 ^A Deposited Plan 8257	Certificate of Title Volume 3236 Folio 185
The area of 1 rood 12 ½ perches shown on Deposited Plan 109786 being part of Lot 158 Deposited Plan 8257	Certificate of Title Volume 4162 Folio 114
The area of 1 rood 3 ³ / ₄ perches shown on Deposited Plan 109786 being part of Lot 157 ^A Deposited Plan 8257	Certificate of Title Volume 4024 Folio 112
Lot 1 in Deposited Plan 355764	Certificate of Title Volume 3209 Folio 69
The area of 2 roods 17 ¾ perches shown on Deposited Plan 348224 being part of Lots 155 and 156 Deposited Plan 8257	Certificate of Title Volume 2874 Folio 208
The area of 5 ½ perches shown on Deposited Plan 109786 being part of Lot 552 Deposited Plan 8746	Certificate of Title Volume 3593 Folio 114
The area of 12 ½ perches shown on Deposited Plan 109786 being part of Lot 551 Deposited Plan 8746	Certificate of Title Volume 3525 Folio 180
The area of 8 perches shown on Deposited Plan 109786 being part of Lot 550 Deposited Plan 8746	Certificate of Title Volume 3519 Folio 196
The area of 6 ³ / ₄ perches shown on Deposited Plan 109786 being part of Lot 549 Deposited Plan 8746	Certificate of Title Volume 3618 Folio 141
The area of 19 ¾ perches shown on Deposited Plan 109786 being part of Lots 547 and 548 Deposited Plan 8746	Certificate of Title Volume 3228 Folio 38

(RTA Papers: FPP 9M3019; RO 205.11119)

LAND ACQUISITION (JUST TERMS COMPENSATION) ACT 1991

Notice of Compulsory Acquisition and Dedication as Public Road of Land at Rouse Hill in the Hills Shire Council area

THE Roads and Traffic Authority of New South Wales by its delegate declares, with the approval of Her Excellency the Governor, that the land described in the schedule below is acquired by compulsory process under the provisions of the Land Acquisition (Just Terms Compensation) Act 1991 for the purposes of the Roads Act 1993 and further dedicates the land as public road under Section 10 of the Roads Act 1993.

T D Craig

Manager, Compulsory Acquisition & Road Dedication Roads and Traffic Authority of New South Wales

SCHEDULE

ALL that piece or parcel of land situated in the Hills Shire Council area, Parish of Castle Hill and County of Cumberland, shown as Lot 32 Deposited Plan 1071664, being part of the land in Certificate of Title 160/872324.

The land is said to be in the possession of The Hills Shire Council.

(RTA Papers: 9M4136; RO 31.12352)

ROADS ACT 1993

Notice of Dedication of Land as Public Road at Unanderra in the Wollongong City Council area

THE Roads and Traffic Authority of New South Wales, by its delegate, dedicates the land described in the schedule below as public road under section 10 of the Roads Act 1993.

T D Craig

Manager, Compulsory Acquisition & Road Dedication Roads and Traffic Authority of New South Wales

${\bf S}{\bf C}{\bf H}{\bf E}{\bf D}{\bf U}{\bf L}{\bf E}$

ALL those pieces or parcels of land situated in the Wollongong City Council area, Parish of Wollongong and County of Camden, shown as:

Lot 4 Deposited Plan 848854; and

Lots 21 and 22 Deposited Plan 705941.

(RTA Papers: 1/497.1584)

ROADS ACT 1993

Notice of Dedication of Land as Public Road at Smithfield, Greystanes and Pemulway in the Holroyd City Council area

THE Roads and Traffic Authority of New South Wales, by its delegate, dedicates the land described in the schedule below as public road under section 10 of the Roads Act 1993.

T D Craig

Manager, Compulsory Acquisition & Road Dedication Roads and Traffic Authority of New South Wales

SCHEDULE

ALL those pieces or parcels of land situated in the Holroyd City Council area, Parish of Prospect and County of Cumberland, shown as Lots 22, 23, 25 and 26 Deposited Plan 1037650.

(RTA Papers: FPP 9M3019; RO 205.11119)

ROADS ACT 1993

Notice of Dedication of Land as Public Road at Mays Hill and Merrylands in the Holroyd City Council area

THE Roads and Traffic Authority of New South Wales, by its delegate, dedicates the land described in the schedule below as public road under section 10 of the Roads Act 1993.

T D Craig

Manager, Compulsory Acquisition & Road Dedication Roads and Traffic Authority of New South Wales

SCHEDULE

ALL those pieces or parcels of land situated in the Holroyd City Council area, Parish of St John and County of Cumberland, shown as:

Lots 26 and 28 to 32 inclusive Deposited Plan 801966;

Lots 23 to 28 inclusive and 30 Deposited Plan 801967; and

Lot 13 Deposited Plan 241887.

(RTA Papers: FPP 9M3019; RO 205.11119)

Notice of Dedication of Land as Public Road at South Wentworthville in the Holroyd City Council area

THE Roads and Traffic Authority of New South Wales, by its delegate, dedicates the land described in the schedule below as public road under section 10 of the Roads Act 1993.

T D Craig Manager, Compulsory Acquisition & Road Dedication Roads and Traffic Authority of New South Wales

SCHEDULE

ALL those pieces or parcels of land situated in the Holroyd City Council area, Parish of St John and County of Cumberland, shown as:

Lots 43, 64, 65 and 66 and 68 to 71 inclusive Deposited Plan 706748;

Lots 10 to 13 inclusive Deposited Plan 801316;

Lot 21 Deposited Plan 238842;

Lot 102 Deposited Plan 802751; and

Lots 27 to 30 inclusive Deposited Plan 800104

(RTA Papers: FPP 9M3019; RO 205.11119)

Office of Water

WATER ACT 1912

Notice Under Section 22B – Cancelling Pumping Restrictions

- Boorowa River and its Tributaries
- · Burrangong Creek and its Tributaries
 - Pudman Creek and its Tributaries
- Billabong or Goobang Creek and its Tributaries
- The Lachlan River Upstream of Wyangala Dam Storage

THE Water Administration Ministerial Corporation, pursuant to section 22B of the Water Act 1912, being satisfied that the quantity of water available in the above water sources and their tributaries is sufficient to meet all requirements with respect of taking water from the creek, hereby gives notice to all holders of permits and licences under Part 2 of the Water Act that from midnight, 28 February 2010, the suspension imposed on 24 November 2006 on the right to extract water for irrigation purposes is cancelled. Licence holders may extract water in accordance with their licence conditions from midnight 28 February 2010.

Dated this 26th day of February 2010.

VIV RUSSELL, Licensing Manager

WATER ACT 1912

Notice Under Section 22B – Cancelling Pumping Restrictions Cooks Vale Creek and its Tributaries

THE Water Administration Ministerial Corporation, pursuant to section 22B of the Water Act 1912, being satisfied that the quantity of water available in Cooks Vale Creek and its tributaries is sufficient to meet all requirements with respect of taking water from the creek, hereby gives notice to all holders of permits and licences under Part 2 of the Water Act that from midnight, 28 February 2010, the suspension imposed on 12 January 2007 on the right to extract water for irrigation purposes is cancelled. Licence holders may extract water in accordance with their licence conditions from midnight 28 February 2010.

Dated this 26th day of February 2010.

VIV RUSSELL, Licensing Manager

WATER ACT 1912

APPLICATIONS for licences under Part 2 section 10 of the Water Act, 1912 being within a Proclaimed (declared) Local Area under section 5(4) has been received as follows:

Namoi River Valley

Bective Station Pty Limited for seven pumps on the Peel River on Lots 20 to 25,114 to 120, 37, 157, 158 DP 755319, Lots 1 to 3 DP 127893, Lots 1 and 2 DP 986027, Lots 1 and 3 section 12 DP 758073, Lot 7 section 11 DP 758073 Parish

Bective County Parry, Lots 7 to 10, Lots 14 to 17, 19 DP 753833, Lots 1 and 2 DP 213236, Lot 2 DP 609338, Lot 17 DP 111961, Parish Bubbogullion County Inglis for water supply for industrial (feedlot) purposes and irrigation of 264.5 ha (lucerne, fodder and cereal crops). Replacement licence, amalgamating existing licences, no increase in pumping capacity or entitlement. Ref:90SL101043

Brian Baird for a pump on a licensed storage dam (our ref 90SL100760) in catchment of Goran Lake on Lot 100, DP 755484, Parish Calala, County Pottinger for irrigation of 90 ha. Replacement licence, proposed pump for irrigation of an existing allocation on Lot 100 and 109 DP 755848. Ref:90SL101045

Macquarie River Valley

Moxcol Superannuation Fund Pty Ltd for a pump on the Bogan River on Lot 1 DP 120913, Parish of Miandetta, County of Flinders for water supply for irrigation of 40 ha (lucerne). Permanent transfer. Ref:80SL96330

Written objections to the application specifying the grounds thereof, may be made by any statutory authority or local occupier within the proclaimed local area whose interests may be affected and must be lodged with the NSW Office of Water, PO Box 796, Murwillumbah NSW 2484 within 28 days of the date of publication

Written objections to the applications specifying the grounds thereof may be made by any statutory authority or local occupier within the proclaimed local area whose interests may be affected and must be lodged with the NSW Office of Water, PO Box 796, Murwillumbah NSW 2484 within 28 days of the date of publication.

DENNIS MILLING, Manager Licensing

WATER ACT 1912

THE Local Land Board for the Land District of Orange will, at 10.00 a.m. on Monday 19th April 2010, Tuesday 20th April 2010 and Wednesday 21st April 2010 at the Orange Court House, Historic Court Room 1, Lords Place Orange NSW 2800, publicly inquire as to the desirability of granting an application for a licence for 1 x dam & 3 pumps on an unnamed watercourse, Lot 81 DP 1077737 & Lots 61/62 DP 790515, parish of Orange, county of Wellington for the conservation of water for town water supply purposes, and an application for 1 weir and 3 pumps on Blackmans Swamp Creek, Lot 2 DP 738366, parish of Clinton, county of Bathurst and Lots 1 & 2 DP 738478, parish of Bathurst, county of Wellington for conservation of water and water supply for town water supply purposes.

Any person who believes their interests may be affected by the granting of this application may present their case at this hearing.

> D MILLING, Manager Licensing NSW Office of Water

Other Notices

ASSOCIATIONS INCORPORATION ACT 1984

Cancellation of Incorporation Pursuant to Sections 55A and 55B

TAKE notice that the incorporation of the following associations is cancelled by this notice pursuant to sections 55A and 55B of the Associations Incorporation Act 1984.

Cancellation is effective as at the date of gazettal.

Spirit Filled Christian Centre Incorporated – Inc9883169

Next Level Ministries Incorporated – Inc9879244
Oasis Christian Church Wollongong Incorporated – Inc9880496

Greenwich Gem Club Inc - Y0389904

Riverina Bible Teach-In Incorporated vY3021900

Albury-Wodonga Area Consultative Committee Incorporated – Y2631235

Calare Cavaliers Junior Cricket Club Incorporated – Y2640724

The Yuan Association Incorporated – Inc9887233 Australian Christian Ministries Incorporated – Inc9885761

Northern District Swimming Association Inc – Y1038936

Northharbour Vineyard Church Incorporated – Inc9884695

Australian Rural Nurses and Midwives Incorporated – Y1513640

Ganmain & District Landcare Incorporated – Y2850220

Tipping Point Incorporated – Inc9885578

Backtracker Bushwalking Club Incorporated – Inc9883149

Cumberland Radio Control Modellers Club Inc – Y0476226

The Arabian Saddle Horse Council Incorporated – Y2376023

Swansea Masters Swimming Incorporated – Y3063927

Tablelands Disability Support Group Incorporated – Inc9883602

 $The\ Chase\ Softball\ Club\ Incorporated-Inc 9874638$

Dated: 19 February 2010.

A. DONOVAN.

A/Manager/ Financial Analysis Branch, Registry of Co-operatives & Associations, Office of Fair Trading

ASSOCIATIONS INCORPORATION ACT 1984

Cancellation of Incorporation Pursuant to Section 55A

TAKE notice that the incorporation of the following associations is cancelled by this notice pursuant to section 55A of the Associations Incorporation Act 1984.

Cancellation is effective as at the date of gazettal.

South Jerrabomberra Residents & Property Owners Association Incorporated – Inc9880465 Jerra Joeys Netball Club Incorporated – Inc9883337 Tinonee Parents and Citizens Association Incorporated – Inc9883621

Kayuga Dartbrook Landcare Incorporated – Y2615721

Stanhope Gardens Residents Association Incorporated – Y3001614

Anti Transmission Towers Action Group Incorporated – Inc9884975

Tamworth Saleyard Selling Agents Association Inc – Y1503301

Tommy Tucker Ministries Incorporated – Inc9885023

Dated: 19 February 2010.

A. DONOVAN,

A/Manager/ Financial Analysis Branch, Registry of Co-operatives & Associations, Office of Fair Trading

ASSOCIATIONS INCORPORATION ACT 1984

Reinstatement of Cancelled Association Pursuant to Section 54A

THE incorporation of COOTAMUNDRA RODEO ASSOCIATION INCORPORATED (Y1681417) cancelled on 5 February 2010 is reinstated pursuant to section 54A of the Associations Incorporation Act 1984.

Dated: 22 February 2010.

ANTHONY DONOVAN, A/Manager Financial Analysis, Registry of Co-operatives & Associations, NSW Fair Trading

CO-OPERATIVES ACT 1992

Notice Under Section 601AC of the Corporations Act 2001 as applied by Section 325 of the Co-Operatives Act 1992

NOTICE is hereby given that the Co-operative mentioned below will be deregistered when three months have passed since the publication of this notice.

The Murrumbidgee Irrigation District Farmers' Cooperative Society Limited

Dated this nineteenth day of February 2010.

A. DONOVAN, Delegate of the Registrar of Co-Operatives

HOME BUILDING REGULATION 2004

Clause 28

Qualification requirements for an endorsed contractor licence or supervisor certificate for residential building work – excavating

I, Graeme Head, Director General, Department of Services, Technology and Administration, pursuant to clause 28 (1) of the Home Building Regulation 2004 determine the possession of qualifications or passing of examinations specified in Table 1 to be necessary for an applicant for the issue of a Certificate.

This Instrument commences on the Commencement Date.

Dated this 16th day of February 2010.

GRAEME HEAD, Director General, Department of Services, Technology and Administration

Definitions

In this Instrument:

References to *Certificate* and *Licence* are respectively to a supervisor certificate or endorsed contractor licence, to do or supervise work;

Commencement Date means date of signature

Table 1

Category of residential building work	Qualification requirement
Excavating as identified in clause 46 (1) (q) of the Home Building Regulation 2004	Completion of RII30809 Certificate III in Civil Construction Plant Operations
	Previously held NSW Licence or Certificate
	If an equivalent New South Wales endorsed contractor licence or qualified supervisor certificate has previously been held, the qualification requirement is satisfied by the applicant.
	Qualifications before the Commencement Date Any qualification attained before the Commencement Date that was necessary immediately before the Commencement Date pursuant to clause 28 (1) of
	the Regulation for the issue of a Certificate.

LEGAL PROFESSION ACT 2004

Notice of Proposed New South Wales Barristers' Rules

THE Council of the New South Wales Bar Association proposes to replace the New South Wales Barristers' Rules to reflect the uniform national rules of conduct prepared by the Australian Bar Association, the peak representative body for all Australian barristers. This is another step in the process towards a uniform national system of practice for both barristers and solicitors.

A copy of the proposed Rules is set out on the Bar Association website: www.nswbar.asn.au.

The Bar Association invites comments and submissions on the proposed rules. These should be forwarded to Executive Director, the New South Wales Bar Association, 174 Phillip Street, Sydney NSW 2000 or emailed to executive director@nswbar.asn.au by 26 March 2010.

LOCAL GOVERNMENT ACT 1993

PROCLAMATION

MARIE BASHIR, Governor

I, Professor Marie Bashir AC, CVO, Governor of the State of New South Wales, with the advice of the Executive Council, and in pursuance of section 218B of the Local Government Act 1993, hereby alter the boundaries of the Area of Cabonne as described by Proclamation in Government Gazette No. 210 of 8 November 2002 and the Area of Orange City as described by Proclamation in Government Gazette No 144 of 11 December 1992, by transferring the land described in Schedule A from Orange City to Cabonne, so that the boundaries of the Area of Cabonne shall be as respectively described in Schedule B and Schedule C hereto.

Signed and sealed at Sydney, this 17 day of February 2010.

By Her Excellency's Command,

BARBARA PERRY, M.P., Minister for Local Government

GOD SAVE THE QUEEN!

SCHEDULE A

Land to be Transferred

Area about 2904 square metres. That parts of Lot 1, DP 1120798 lying within Orange City Council

SCHEDULE B

Orange City (as altered)

Area about 285.89 sq. kilometres. Commencing at the junction of Flyers Creek and the southern prolongation of the eastern boundary of Portion 6, Parish of Beneree, County of Bathurst: and bounded thence by that prolongation and part of that boundary northerly, the northern boundary of Portion 73, Parish of Waldegrove and a line easterly, the generally northern boundary of Portion 72 generally easterly, the northern boundaries of Portion 107, Parish of Beneree, Lot 16, DP 237176 and its prolongation easterly, part of the generally western and south-western boundaries of Portion 286 generally southerly and north-easterly, the generally southern boundary of Lot 1, DP 738175 generally easterly, a line, the southern boundaries of Lot 2, DP 738175, DP 386446, DP 377665, again Lot 2, DP 738175, DP 388776, Lot B, DP 361330, a line, Portion 121 Parish of Huntley, Lot 1, DP 193899 and Portion 122, a line, Lot 1, DP 578105, Portions 239 and 238, again Lot 1, DP 578105 easterly, the generally south-eastern boundary of that lot generally northeasterly, a line south-easterly, the generally north-eastern boundary of Lot 2, DP 578105 generally south-easterly, a line south-easterly, part of the northern boundary of Portion Pt 103 easterly, the north-western boundaries of Portions 172, 171, 116, 266, a line, north-easterly, the generally northwestern boundaries of Lot 1, DP 101779, DP 101781, and their prolongation generally north-easterly, the north-western boundaries of Portions 201, 184, a line, 213, 214, 215, 216, a line, 217, 218, 219, 220 and their prolongation northeasterly, the northern boundary of Portion 39, and its prolongation easterly, the northern and eastern boundaries of Portion 46 easterly and southerly, the eastern boundaries of Portions 45, 44 and 43 southerly, a line south-easterly, the northern boundaries of Lots 1 and 2, DP 804164 and their prolongation easterly, the generally south-western boundary

of the Main Western Railway land generally south-easterly, part of the generally northern boundary of the Parish of Graham generally easterly, the western boundary of Portion Pt 153, Parish of Shadforth northerly, part of the western boundary of Portion 154 northerly, part of the south-western boundary of Lot 2, DP 251991, Lot 4, DP 630717, again part of the south-western boundary of Lot 2, DP 251991 northwesterly, the generally south-western boundary of Portion Pt 62 and its prolongation generally north-westerly, the southern boundaries of Portions 69 and 159 easterly, the generally southern boundary of Portion 222 generally easterly, the south-western boundary of Portion 181 southeasterly, part of the generally western boundary of the Parish of Colville generally northerly, the southern boundaries of Portions 28 and 27, Parish of Shadforth, westerly, the southern and western boundaries of Portion 26A westerly and northerly, the western boundary of Portion Pt 20A northerly, the western boundaries of Lot 6, DP 544326 and Lot 1, DP1120798, northerly, the southern, the eastern and northern boundaries of Lot 3, DP 222354 easterly, northerly and westerly, a line, part of the eastern and part of the southernmost northern boundaries of Lot Pt 2, DP 222354 northerly and westerly, the eastern boundary of Lot 1, DP 744765, a line, the eastern boundary of Pt DP 75007 northerly, the eastern and northern boundaries of Portion 157 northerly and westerly, part of the eastern boundary and the northern boundary of Portion 227 northerly and westerly, a line, the northern boundaries of Portions 224 and 223 westerly, a line northerly, the eastern and northern boundaries of Lot 304, DP 700847 northerly and westerly, the western boundary of Lot A, DP 164513 northerly, the western and part of the generally northern boundaries of Lot 2, DP 811038, northerly and generally westerly, a line westerly, part of the generally western boundary of the Parish of Anson generally northerly, the western boundaries of Portion Pt 4, Parish of Anson, Lot 8, DP 559212, again Portion Pt 4 and Lot 4, DP 246204 northerly, the generally south-western boundary of Lot 23, DP 804866 generally north-westerly, the southern boundaries of Portions 27 and 28 westerly, the eastern and part of the northern boundaries of Lot 10, DP 165142 northerly and westerly, the western boundary of Lot 1, DP 742850 northerly, part of the southern boundary of Lot 680 DP 788708 westerly, the eastern boundary of Lot 6, DP 778583 northerly, the western boundary of Lot 22, DP 775099, a line, the western boundaries of Lot 71, DP 750372 and Lots 10 and 9, DP 243046 northerly, part of the northern boundary of Lot 9, DP 243046 easterly, the generally south-western boundaries of Lots 3 and 4, DP 603959 generally north-westerly, the generally southeastern and southern boundaries of Lot 1, DP 228673 and the southern boundary of Lot 2, DP 228673 and its prolongation generally south-westerly and westerly to Summer Hill Creek; by that creek downwards to the eastern prolongation of the northern boundary of Lot Pt 27, DP 6694; by that prolongation, boundary and the northern boundary of Lot Pt 2, DP 525715 westerly, a line north-westerly, the southern boundaries of Lots 23, 22 and 21, DP 525859 westerly, the generally southern boundary of Portion 133, Parish of March, County of Wellington generally westerly, a line, the southern boundary of Lot 1, DP 954632, a line, the southern boundary of Lot 1, DP 558855 westerly, part of the generally western and generally southern boundaries of Portion Pt 95 generally southerly and generally westerly, the southern boundary of Portion 108 westerly, a line, part of the western boundary and the generally southern boundary of Lot 21, DP 603961 southerly and generally westerly, the southern boundary of Lot 20, DP 603961 and its prolongation

westerly, the generally eastern boundaries of Portions Pt 52 and 66, a line, Lot 437, DP 629739 generally southerly, the generally eastern and southern boundaries of Portion 55 generally southerly and westerly, the southern boundaries of Portions 176, a line, and 174 westerly, a line southerly, part of the northern boundary of Portion 151 westerly, part of the eastern boundary and the southern boundary of Portion 171 southerly and westerly, the southern boundary of Portion 82 and its prolongation westerly, part of the eastern boundary of Portion 92 and the eastern and generally northern (and its prolongation) boundaries of Pt Portion 42 northerly and generally westerly to Bell River; by that river downwards to the eastern prolongation of the northern boundary of Portion Pt 122, Parish of Boreenore; by that prolongation, boundary and its prolongation westerly to the generally south-western side of Mitchell Highway, aforesaid; by that side of that highway generally south-easterly to the eastern prolongation of the southern boundary of Lot 1, DP 263958; by that prolongation and boundary westerly, the northern prolongation of the western boundary of Lot 1, DP 605784, that boundary and part of the southern boundary of that DP southerly and easterly, the western boundaries of Lots 10 and 9, DP 559033, a line, the western boundary of Portion 242 southerly, part of the northern boundary and the western boundary of Portion 120 westerly and southerly, the western boundary of Portion 117 southerly, part of the northern boundary of Portion Pt 28 westerly, the eastern boundary of Lot 11, DP 235494 southerly, part of the generally southern boundary of Lot 1, DP 190213 generally easterly, the northern prolongation of the eastern boundary of DP 367997, boundary, the eastern boundary of Lot 2, DP 253644 and its prolongation southerly, the generally northern boundary and the eastern boundary of Lot 4, DP 253644 and its prolongation generally easterly and southerly, part of the northern boundary of Portion Pt 71, the northern boundary of Portion 69, a line, the northern boundary of Lot 1, DP 368801 easterly, the eastern boundaries of that lot, DP 539077, Portion Pt 26, a line, Lots 1, 6 and 2, DP 229687, a line, Portions 8 and 32, Lot 51, DP 599333, Portion 35, a line, Portions 36, Pt 37, Pt 44 and Pt 45 and their prolongation southerly, part of the northern boundary and the western boundary of Portion 34 westerly and southerly, the western boundary of Portion 91 and part of the western boundary of DP 170259 southerly, the northern and western boundaries of Lot 2, DP 216954 westerly and southerly, part of the northern and part of the western boundaries of DP 314697 westerly and southerly, the generally eastern boundary of Lot 3, DP 634340 generally southerly, the eastern boundary of Lot 2, DP 543928 southerly, part of the northern boundary of DP 370150 easterly, a line easterly, the generally north-eastern, the eastern and part of the generally southern boundaries of Lot 21, DP 594677 generally south-easterly, southerly and generally westerly, the eastern boundaries of Portions 158 and 120, Parish of Towac southerly, the western and part of the southern boundaries of Portion 146 southerly and westerly, the northern and part of the western boundaries of Portion 171, Parish of Waldegrave, County of Bathurst westerly and generally southerly, part of the generally northwestern boundary of Portion 265 generally south-westerly, the northern prolongation of the western boundary of Portion 161 and boundary southerly, the northern and part of the eastern boundaries of Portion 140 easterly and southerly, the northern boundaries of Portions 237, 130 and Pt 235 easterly, part of the generally western, the northern and the eastern boundaries of Portion 289 generally northerly, easterly and southerly, the southern boundary of Portion 279, Parish of Beneree easterly, the generally western boundary of Portion 12 and its prolongation southerly to Flyers Creek; aforesaid, and by that creek downwards to the point of commencement.

SCHEDULE C

Cabonne (as altered)

Area about 6017.45 square kilometres. Commencing at the confluence of Belubula River and Panuara Rivulet: and bounded thence by that river, a northern branch of the Belubula River and again Belubula River downwards to the north-eastern prolongation of the south-western boundary of Lot 3, DP 4943; by that prolongation, boundary and a line south-westerly to the south-western side of George Russell Drive; by that side of that road and the southern side of Preston Street, Canowindra generally north-westerly, the south-eastern side of Lynn Street south-westerly, the southern side of Orton Street westerly, the western side of Icely Street northerly and the southern side of McNeilly Road westerly to generally eastern boundary of Lot 30 DP 10106; by part of that boundary and the northern boundary of that lot northerly and westerly to the generally eastern boundary of the Cowra-Eugowra Railway land; by part of that boundary generally northerly to Belubula River, aforesaid; by that river downwards to the generally north-eastern prolongation of the north-western boundary of Lot 1, DP 336711; by that prolongation, boundary and its generally south-western prolongation generally south-westerly to the Belubula River, aforesaid; by that river and Lachlan River downwards and Mandagery Creek upwards to the eastern prolongation of the southern boundary of Portion 42, Parish of Waugan, County of Ashburnham; by that prolongation, boundary and western boundary of that portion westerly and northerly, the eastern prolongation of the southernmost northern boundary of Portion 168 and that boundary westerly, the westernmost eastern boundary of that portion, the western boundary of Portion 152, a line, the westernmost eastern boundary of Portion 80, Parish of Eugowra northerly, the northernmost southern boundary of Portion 80 easterly, a line, the southeastern boundary of Portion 43 north-easterly, the northern boundaries of Portions 169 and 170 and a line easterly, part of the easternmost western boundary of Portion 30 and its prolongation northerly, the western prolongation of the northernmost southern boundary of that portion and that boundary easterly, the southern prolongation of the western boundary of Portion 44 and that boundary northerly, the generally western boundaries of Portions 116 and 115 generally northerly, the western boundary of Portion 113 northerly, the western and northern boundaries of Portion 112 northerly and easterly, a line and the northern boundary of Portion 110 and its prolongation easterly to Mandagery Creek, aforesaid; by that creek upwards to the eastern prolongation of the northern boundary of Portion 77, Parish of Moura; by that prolongation and part of that boundary westerly, the eastern boundaries of Portions 107 and 109 northerly, the eastern and northern boundaries of Portion 91 and its prolongation northerly and westerly to Waterhole Creek; by that creek upwards to the generally southern boundary of Portion 147, Parish of Terarra; by part of that boundary, the western and part of the generally northern boundary of that portion generally westerly, northerly and generally easterly to Waterhole Creek, aforesaid; by that creek upwards to Crokers Range; by that range, Curumbenya and Herveys Ranges generally northerly to the generally north-western boundary of Portion 12, Parish of Belmore, County of Gordon; by part of that boundary and its prolongation generally north-easterly to the road forming the

generally south-western boundary of Portion 17, Parish of Gullengambel; by that road generally south-easterly to the south-western prolongation of the north-western boundary of Portion 5; by that prolongation, boundary, the northeastern boundary of that portion, a line, the north-eastern boundary of Portion 12, Parish of Draway and its prolongation north-easterly and south-easterly to Little River; by that river downwards, Buckinbah Creek and Loombah Creek upwards to the northern prolongation of the western boundary of Part Portion 109, Parish of Burrawong, County of Gordon; by that prolongation, boundary, the generally southern, the eastern boundaries of that portion and its prolongation southerly, generally easterly and northerly to again Loombah Creek; by that creek and Googodery Creek upwards to the generally northern boundary of the Parish of Eurimbula, County of Gordon; by that boundary generally easterly to Native Dog Creek; by that creek and Bell River downwards and Weandre Creek upwards to the generally northern boundary of the Parish of Boomey, County of Wellington; by part of that boundary and the generally eastern boundary of that parish generally easterly and generally southerly to Kerrs Creek; by that creek upwards to the western prolongation of the generally southern boundary of Portion 120, Parish of Warne; by that prolongation, boundary and the north-eastern boundary of that portion generally easterly and northwesterly to Curragurra Creek; by that creek downwards to the western prolongation of the northern boundary of Portion 30, Parish of Trudgett; by that prolongation and boundary easterly, the generally north-eastern boundary of that parish generally south-easterly, the western and southern boundaries of Portion 105, Parish of Coolamin southerly and easterly, a line 815 metres easterly and a line northerly to Sawyers Creek; by that creek and Boshes Creek downwards and Macquarie River upwards to the northern prolongation of the generally eastern boundary of Portion 25, Parish of Aberfoil, County of Bathurst; by that prolongation, boundary and the generally eastern boundaries of Portions 26 and 30 generally southerly, part of the generally eastern boundary of the Parish of Lennock generally southerly to Lucky Swamp Creek; by that creek upwards to the generally south-western boundary of Portion 84, Parish of Fremantle; by part of that boundary, the generally south-western boundaries of Lot 2, DP 706744, Portion 79, Parish of Byng generally southeasterly, the western prolongation of the southern boundary of Portion 79 westerly, the generally south-eastern boundaries of Portion 64, Lots 1 and 3, DP 508253 generally southwesterly, part of the northern boundary and the eastern boundary of Portion Pt 94 easterly and southerly, the eastern boundary of Portion Pt 96 southerly, the eastern and part of the southern boundaries of Portion 105, Parish of Colville southerly and westerly, the eastern boundary of Portion 180 and its prolongation southerly to the road forming the northern boundary of Portion 136; by that road westerly to the eastern boundary of Portion 128; by that boundary southerly, a line south-easterly, the eastern boundaries of Portions 135 and 96 southerly, part of the northern boundary of Portion 91 and the northern boundaries of Portions 88 and 89, a line, the northern boundary of Portion 132 and its prolongation easterly to Mitchell Highway; by that highway generally easterly to the northern prolongation of the western boundary of Portion 41, Parish of Vittoria; by that prolongation and boundary southerly, a line, the western and part of the southern boundaries of Portion 45 southerly and easterly, the western and the southern boundaries of Portion 141 and part of the southern boundary of Portion 129 southerly and easterly, the generally southern boundary of Portion 161, a line, the generally southern boundary of Portion 164 generally

easterly, a line, the generally south-western boundary of Portion 163 generally south-easterly, the generally northern boundary of the Parish of Torrens and part of the generally northern boundary of the Parish of Graham generally westerly, the western boundary of Portion 123, Parish of Colville, northerly, a line north-westerly, the eastern boundary of Pt Lot 1, DP 508090 and its prolongation northerly, part of the generally south-western boundaries of Portions 113 and 171 generally north-westerly, part of the generally western boundary of the Parish of Colville generally northerly, the southern boundaries of Portions 28 and 27, Parish of Shadforth, westerly, the southern and western boundaries of Portion 26A westerly and northerly, the western boundary of Portion Pt 20A northerly, the western boundaries of Lot 6, DP 544326 and Lot 1, DP1120798, northerly, the southern, the eastern and northern boundaries of Lot 3, DP 222354 easterly, northerly and westerly, a line, part of the eastern and part of the southernmost northern boundaries of Lot Pt 2, DP 222354 northerly and westerly, the eastern boundary of Lot 1, DP 222354, a line, the eastern boundary of Pt DP 75007 northerly, the eastern and northern boundaries of Portion 157 northerly and westerly, part of the eastern boundary and the northern boundary of Portion 227 northerly and westerly, a line, the northern boundaries of Portions 223 and 224 westerly, a line northerly, the eastern and northern boundaries of Lot 304, DP 700847 northerly and westerly, the western boundary of Lot A, DP 164513 northerly, the western and part of the northern boundaries of Portion Pt 35, Parish of Anson northerly and westerly, the western and northern boundaries of Portion 46 northerly and westerly, the northern boundary of Portion 45 and a line westerly, part of the generally western boundary of the Parish of Anson generally northerly, the western boundaries of Portion Pt 4 and Lot 4, DP 246204 northerly, the southern boundaries of Portions 26, 27 and 28 westerly, the eastern and part of the northern boundaries of DP 165142 northerly and westerly, the western boundary of Pt DP 158029 northerly, the western prolongation of the northern boundary of the last mentioned DP westerly, the southern prolongation of the western boundary of Lot 2, DP 710555, that boundary, a line, the western boundaries of Lot 71, DP 750372 and Lots 10 and 9, DP 243046 northerly, part of the northern boundary of Lot 9, DP 243046 easterly, the generally south-western boundaries of Lots 3 and 4, DP 603959 generally northwesterly, the generally south-eastern and southern boundaries of Lot 1, DP 228673 and the southern boundary of Lot 2, DP 228673 and its prolongation generally south-westerly and westerly to Summer Hill Creek; by that creek downwards to the eastern prolongation of the northern boundary of Lot Pt 27, DP 6694; by that prolongation, boundary and the northern boundary of Lot Pt 2, DP 525715 westerly, a line north-westerly, the southern boundaries of Lots 23, 22 and 21, DP 525859 westerly, the generally southern boundary of Portion 133, Parish of March, County of Wellington generally westerly, a line, the southern boundary of Lot 1, DP 954632, a line, the southern boundary of Lot 1, DP 558855 westerly, part of the generally western and generally southern boundaries of Portion Pt 95 generally southerly and generally westerly, the southern boundary of Portion 108 westerly, a line, part of the western boundary and the generally southern boundary of Lot 21, DP 603961 southerly and generally westerly, the southern boundary of Lot 20, DP 603961 and its prolongation westerly, the generally eastern boundaries of Portions Pt 52 and 66, a line, Lot 437, DP 629739 generally southerly, the generally eastern and southern boundaries of Portion 55 generally southerly and westerly, the southern boundaries of Portions 176, a line, and 174 westerly, a line

southerly, part of the northern boundary of Portion 151 westerly, part of the eastern boundary and the southern boundary of Portion 171 southerly and westerly, the southern boundary of Portion 82 and its prolongation westerly, part of the eastern boundary of Portion 92 and the eastern and generally northern (and its prolongation) boundaries of Pt Portion 42 northerly and generally westerly to Bell River; by that river downwards to the eastern prolongation of the northern boundary of Portion Pt 122, Parish of Boreenore; by that prolongation, boundary and its prolongation westerly to the generally south-western side of Mitchell Highway, aforesaid; by that side of that highway generally southeasterly to the eastern prolongation of the southern boundary of Lot 1, DP 263958; by that prolongation and boundary westerly, the northern prolongation of the western boundary of Lot 1, DP 605784, that boundary and part of the southern boundary of that DP southerly and easterly, the western boundaries of Lots 10 and 9, DP 559033, a line, the western boundary of Portion 242 southerly, part of the northern boundary and the western boundary of Portion 120 westerly and southerly, the western boundary of Portion 117 southerly, part of the northern boundary of Portion Pt 28 westerly, the eastern boundary of Lot 11, DP 235494 southerly, part of the generally southern boundary of Lot 1, DP 190213 generally easterly, the northern prolongation of the eastern boundary of DP 367997, boundary, the eastern boundary of Lot 2, DP 253644 and its prolongation southerly, the generally northern boundary and the eastern boundary of Lot 4, DP 253644 and its prolongation generally easterly and southerly, part of the northern boundary of Portion Pt 71, the northern boundary of Portion 69, a line, the northern boundary of Lot 1, DP 368801 easterly, the eastern boundaries of that lot, DP 539077, Portion Pt 26, a line, Lots 1, 6 and 2, DP 229687, a line, Portions 8 and 32, Lot 51, DP 599333, Portion 35, a line, Portions 36, Pt 37, Pt 44 and Pt 45 and their prolongation southerly, part of the northern boundary and the western boundary of Portion 34 westerly and southerly, the western boundary of Portion 91 and part of the western boundary of DP 170259 southerly, the northern and western boundaries of Lot 2, DP 216954 westerly and southerly, part of the northern and part of the western boundaries of DP 314697 westerly and southerly, the generally eastern boundary of Lot 3, DP 634340 generally southerly, the eastern boundary of Lot 2, DP 543928 southerly, part of the northern boundary of DP 370150 easterly, a line easterly, the generally north-eastern, the eastern and part of the generally southern boundaries of Lot 21, DP 594677 generally south-easterly, southerly and generally westerly, the eastern boundaries of Portions 158 and 120, Parish of Towac southerly, the western and part of the southern boundaries of Portion 146 southerly and westerly, the northern and part of the western boundaries of Portion 171, Parish of Waldegrave, County of Bathurst westerly and generally southerly, part of the generally northwestern boundary of Portion 265 generally south-westerly, the northern prolongation of the western boundary of Portion 161 and boundary southerly, the northern and part of the eastern boundaries of Portion 140 easterly and southerly, the northern boundaries of Portions 237, 130 and Pt 235 easterly, part of the generally western, the northern and the eastern boundaries of Portion 289 generally northerly, easterly and southerly, the southern boundary of Portion 279, Parish of Beneree easterly, the generally western boundary of Portion 12 and its prolongation southerly to Flyers Creek; by that creek downwards to the southern prolongation of the eastern boundary of Portion 6; by that prolongation and part of that boundary northerly, the northern boundary of Portion 73, Parish of Waldegrave and a line easterly, the generally northern boundary of Portion 72 generally easterly, the northern boundaries of Portion 107, Parish of Beneree, Lot 16, DP 237176 and its prolongation easterly, part of the generally western and south-western boundaries of Portion 286 generally southerly and north-easterly, the generally southern boundary of Portion Pt 132 generally easterly, a line, the southern boundaries of Portion Pt 52, DP 386446, DP 377665, again Portion Pt 52, DP 388776, Lot B, DP 361330, a line, Portions 121, and 122 Parish of Huntley, a line, Lot 1, DP 578105, Portions 239 and 238, again Lot 1, DP 578105 easterly, the generally south-eastern boundary of that lot generally north-easterly, a line south-easterly, the generally north-eastern boundary of Lot 2, DP 578105 generally south-easterly, a line south-easterly, part of the northern boundary of Portion Pt 103 easterly, the northwestern boundaries of Portions 172, 171, 116, 266, a line, north-easterly, the generally north-western boundaries of Lot 1, DP 101779, DP 101781, and their prolongation generally north-easterly, the north-western boundaries of Portions 201, 184, a line, 213, 214, 215, 216, a line, Pt 217, Pt.218, Pt 219, 220 and their prolongation north-easterly, the northern boundary of Portion 39 and its prolongation easterly, the northern and eastern boundaries of Portion 46 easterly and southerly, the eastern boundaries of Portions 45, 44 and 43 southerly, a line south-easterly, the northern boundaries of Lots 1 and 2, DP 804164 and their prolongation easterly, the generally south-western boundary of the Main Western Railway land generally south-easterly, part of the generally northern boundaries of the Parishes of Graham and Beneree generally westerly, the generally southern boundary of Portion Pt 140, Parish of Huntley and its prolongation generally westerly to Black Springs Creek; by that creek downwards to the southern prolongation of the west most eastern boundary of Lot 1, DP 874336, Parish of Waldegrave, County of Bathurst; by that boundary generally northerly and south-westerly, to Black Springs Creek, aforesaid; by that creek and Flyers Creek, aforesaid, downwards to the eastern prolongation of the northern boundary of Lot 1, DP 776655; by that prolongation, boundary, the northern boundaries of Lot 2, DP 776655, Portion 41, Parish of Waldegrave, a line, the southern boundary of Lot 41, DP 705768 westerly, the generally southern boundary of Lot 19, DP 234195 generally westerly, the southern boundary of Lot 20, DP 234195 and its prolongation westerly to Cadiangullong Creek; by that creek upwards to the eastern prolongation of the northern boundary of Portion 153, Parish of Clarendon; by that prolongation, boundary, part of the western boundary of that portion westerly and southerly, the generally northern boundaries of Portions 68, 67 and 31 and its prolongation generally westerly to Panuara Rivulet, aforesaid; and by that rivulet downwards to the point of commencement.

LOCAL GOVERNMENT ACT 1993

Phasing in of New Strategic Planning Provisions

I, the Hon Barbara Perry, M.P., Minister for Local Government, in pursuance of Clause 95, Part 31 of Schedule 8 to the Local Government Act 1993, place the following general purpose and county councils in Group 1 for the purpose of phasing in the new strategic planning provisions.

Albury City Council Ballina Shire Council Blacktown City Council

Blue Mountains City Council Broken Hill City Council City of Canada Bay Council Clarence Valley Council Coffs Harbour City Council Coolamon Shire Council Cootamundra Shire Council **Dubbo City Council** Greater Taree City Council Inverell Shire Council Kogarah City Council Ku-ring-gai Council Lake Macquarie City Council Leichhardt Municipal Council Lismore City Council Mid-Coast County Council Moree Plains Shire Council Mosman Municipal Council North Sydney Council Parkes Shire Council Parramatta City Council Penrith City Council Pittwater Council Port Stephens Council Queanbeyan City Council Randwick City Council Riverina Water County Council Shoalhaven City Council Tenterfield Shire Council The Council of the Shire of Hornsby The Hills Shire Council Warringah Council Waverley Council Willoughby City Council Woollahra Municipal Council

Dated this 18th day of February 2010.

BARBARA PERRY, M.P., Minister for Local Government

PESTICIDES ACT 1999

Notice under Section 48 (4)

NOTICE is hereby given, pursuant to section 48 (4) of the Pesticides Act 1999, that I have granted a Pilot (Pesticide Rating) Licence, particulars of which are stated in the Schedule.

SEAN NUNAN, Team Leader, Licensing and Registration by delegation

SCHEDULE

Pilot (Pesticide Rating) Licence

Name and Address of Licensee Date of Granting of Licensee

Mr DAVID RIX,
PO Box 604,
Moree NSW 2400 22 February 2010

Consultation Draft of the PUBLIC HEALTH BILL 2010

THE NSW Department of Health is releasing the Consultation Draft of the Public Health Bill 2010, together with an accompanying Consultation Paper, for public comment and submissions.

To facilitate public consultation a copy of the Draft Bill and Consultation Paper may be obtained from the Department of Health's Internet site www.health.nsw.gov.au or by contacting the Department's Centre for Health Protection (02) 9391 9934 or by email at publichealth@doh.health.nsw.gov.au.

Comments and submissions will be accepted until 19 April 2010.

ROAD TRANSPORT (GENERAL) ACT 2005

Ministerial (Child Restraints and Additional Seats)
Order 2010

I, David Campbell, Minister for Transport and Roads, pursuant to section 16 of the Road Transport (General) Act 2005, make the following Order.

Dated this 24th day of February 2010.

DAVID CAMPBELL, M.P., Minister for Transport and Roads

1. Citation

This Order is the Ministerial (Child Restraints and Additional Seats) Order 2010.

2. Commencement

This Order takes effect on the date that it is published in the New South Wales Government Gazette.

3. Effect

This Order remains in effect until 30 June 2010.

4. Definitions

In this Order, the following definitions apply:

approved child restraint means a child restraint approved by the Roads and Traffic Authority of New South Wales

driver has the same meaning as in the Road Transport (General) Act 2005

exemption period means the period from 1 March 2010 to 30 June 2010 inclusive

motor vehicle has the same meaning as in the Road Rules 2008

road rule means a rule of the Road Rules 2008.

5. Application

- 5.1 This Order applies to drivers of motor vehicles to whom:
 - (a) road rule 266 (1) applies; or
 - (b) road rule 267-1 (2) applies.

6. Declaration

6.1 During the exemption period road rules 266 (1) and 267-1 (2) are declared not to apply to a person who is a driver of a motor vehicle in circumstances where in respect of each passenger in or on the vehicle who is under 16 years old:

- (a) if the passenger is under 1 year old, and not exempt from wearing a seatbelt under road rule 267, that passenger is restrained in an approved child restraint that is properly fastened and adjusted;
- (b) if the passenger is under 4 years old, and the motor vehicle has 2 or more rows of seats, that passenger is not in the front row of seats;
- (c) if the passenger is at least 4 years old but less than 7 years old, and the motor vehicle has 2 or more rows of seats, that passenger is not in the front row of seats unless all of the other seats behind the front row of seats are occupied by passengers who are also under 7 years old.
- (d) if the passenger is at least 1 year old but under 16 years old, and is not exempt from wearing a seatbelt under road rule 267:
 - that passenger is restrained in an approved child restraint that is properly adjusted and fastened, or
 - (ii) that passenger:
 - (A) occupies a seating position that is fitted with a seatbelt, and
 - (B) does not occupy the same seating position as another passenger (whether or not the other passenger is exempt from wearing a seatbelt under road rule 267), and
 - (C) is restrained in a seatbelt which is properly adjusted and fastened.
- 6.2 Road rules 266 (1) and 267-1 (2) are declared not to apply to a driver in circumstances where a passenger who is 4 years old or older, but less than 7 years old, is in a seating position that complies with road rule 268 (2), and the passenger is restrained in a seatbelt which is properly adjusted and fastened.

Explanatory notes

From 1 March 2010 road rule 266 of the Road Rules 2008 prescribes that:

- children younger than 6 months must be secured in a rearward facing approved child restraint
- children between 6 months and 4 years must be secured in either a rearward facing approved child restraint or a forward facing approved child restraint with an inbuilt harness
- children between 4 and 7 years must be secured in a forward facing approved child restraint that has an inbuilt harness or an approved booster seat which is restrained by a seatbelt.

The Order provides for a transitional period for drivers to become educated about the new requirements and to purchase and install approved restraints in their motor vehicles which comply with the new rules. The Order declares that, in circumstances specified in the Order, Rule 266 (1) and Rule 267-1 (2) of the Road Rules 2008 do not apply during the 4 month transitional period.

This Order also permits the continued use of additional seats, which are commonly referred to as "dickie seats", by children 4 years or older without the need for use in conjunction with an approved child restraint or booster seat. Some additional seats are designed specifically for use by children.

Further information regarding this Order, installation of additional seats in vehicles and new child restraint laws are available on the RTA's website: www.rta.nsw.gov.au. Copies of Vehicle Standards Bulletins VSB 5A and VSB 5B may be obtained from the Department of Infrastructure, Transport, Regional Development and Local Government (http://www.infrastructure.gov.au).

RURAL FIRES ACT 1997

Local Bush Fire Danger Period Variation

PURSUANT to section 82 of the Rural Fires Act 1997, as amended, the Commissioner of the NSW Rural Fire Service, following consultation with the local stakeholders, declares the following Local Bush Fire Danger Period Variation:

Area of Variation:

Glen Innes Severn Council; Tenterfield Shire Council.

The Local Bush Fire Danger period has been revoked for the period 28 February until 31 March 2010.

During this period permits pursuant to section 87 of the Rural Fires Act 1997, as amended, will not be required for the lighting of fire for the purposes of land clearance or firebreaks.

SHANE FITZSIMMONS, AFSM, Commissioner

RURAL FIRES ACT 1997

Local Bush Fire Danger Period Variation

PURSUANT to section 82 of the Rural Fires Act 1997, as amended, the Commissioner of the NSW Rural Fire Service, following consultation with the local stakeholders, declares the following Local Bush Fire Danger Period Variation:

Area of Variation:

Manning Team Incorporating:

Gloucester Shire Council; Greater Taree City Council; Great Lakes Council;

Port Macquarie-Hastings Council.

The Local Bush Fire Danger period has been revoked for the period 1 March until 31 March 2010.

During this period permits pursuant to section 87 of the Rural Fires Act 1997, as amended, will not be required for the lighting of fire for the purposes of land clearance or firebreaks.

SHANE FITZSIMMONS, AFSM, Commissioner

TRANSPORT ADMINISTRATION ACT 1988 No. 109

THE Minister for Transport has approved of the closure of the following railway level crossing under section 99B of the Transport Administration Act 1988 No. 109:

Private Level Crossing near Sandy Hollow on the Muswellbrook to Gulgong section of the Main North line at rail kilometres 330.301

All rights, easements and privileges in relation to this railway level crossing are now extinguished.

DAVID CAMPBELL, M.P., Minister for Transport and Roads

TRANSPORT ADMINISTRATION ACT 1988 No. 109

THE Minister for Transport has approved of the closure of the following railway level crossing under section 99B of the Transport Administration Act 1988 No. 109:

Private Accommodation Level Crossing near Ardglen on the Murrurundi to Quirindi section of the Main North line at rail kilometres 365,420

All rights, easements and privileges in relation to this railway level crossing are now extinguished.

DAVID CAMPBELL, M.P., Minister for Transport and Roads

VEXATIOUS PROCEEDINGS ACT 2008

Notification of orders concerning vexatious litigant

On 5 February 2010, Harrison J ordered that:

- 1. Lucy Patricia KLEWER shall not, without the leave of the Supreme Court, institute any legal proceedings in any court; and
- 2. any legal proceedings instituted by Lucy Patricia Klewer before the making of order (1) shall not be continued without the leave of the Supreme Court.

PASSENGER TRANSPORT ACT 1990

Section 53D

Safety Management System Guidelines

THE Safety Management System Guidelines issued pursuant to section 53D (2) (c) of the Passenger Transport Act 1990 and published in the *New South Wales Government Gazette* No. 162 of 15 October 2004 at page 8024 as amended by notice published in the *NSW Government Gazette* No. 43 of 18 April 2008 at page 2781 are revoked.

The Maritime Authority of NSW has issued the following revised Safety Management System Guidelines pursuant to section 53D (2) (c) of the Passenger Transport Act 1990.

Safety Management Systems Guideline

Class 1 and Certain Class 2 Vessels

January 2010



Contents

1	INTRO	DUCTION	4
	1.1	Application of this guideline	4
	1.2	What is an SMS	4
	1.3	Demonstrating compliance with SMS requirements	4
	1.4	How to use this guideline	5
	1.5	SMS responsibilities	5
	1.6	For more information	6
2	ELEME	NTS OF AN SMS	7
	2.1	Risk management	8
	2.2	Operating manual	9
	2.3	Safe work practices	13
	2.4	Incidents, accidents and hazards	14
	2.5	Reportable incidents	14
	2.6	Emergency management	15
	2.7	Maintenance	18
	2.8	Training	19
	2.9	Administration and records	20
AN	NEX 1—	SAMPLE RISK REGISTER – CLASS 1 AND CERTAIN CLASS 2 VESSELS	24
AN	NEX 2—	SAMPLE RISK REGISTER – COMMERCIAL ADVENTURE CRAFT	27
AN	NEX 4—	SAMPLE SAFE WORK METHOD FORM	35
AN	NEX 5—	SAMPLE INCIDENT / INJURY REPORT FORM	37
AN	NEX 6—	SAMPLE HAZARD REPORT FORM	38
AN	NEX 7—	SAMPLE EMERGENCY PROCEDURES	39
AN	NEX 8—	SAMPLE EMERGENCY STATION LIST	48
AN	NEX 9—	SAMPLE SCHEDULE OF MAINTENANCE ITEMS	49

Safety Management System Guideline



ANNEX 10— SAMPLE DEFICIENCY FORM	53
ANNEX 11— SAMPLE CREW REGISTER	54
ANNEX 12— SAMPLE INDUCTION CHECKLIST	55
ANNEX 13— SAMPLE DRILL SCENARIOS	58
ANNEX 14— SAMPLE SAFETY DRILL / TRAINING REPORT FORM	60
ANNEX 15— SAMPLE VESSEL LOG	61

1 Introduction

The Passenger Transport Act 1990 (Clause 53D) requires operators of vessels that carry passengers for a fare or other consideration and that can seat more than 8 adults, to have a Safety Management System (SMS).

The <u>NSW Maritime website</u> contains details on what is required in an SMS and also provides a sample SMS for the NSW Maritime vessel the Wingara. To further assist operators of class 1 and certain class 2 vessels to comply with SMS requirements NSW Maritime has developed this guideline.

1.1 Application of this guideline

This guideline applies to—

- all Class 1 commercial vessels that is vessels that carry more than 12 passengers, and includes vessels such as ferries, party boats, charter boats, commercial adventure craft and water taxis; and
- b) and those Class 2 vessels that
 - i) carry passengers for a fare or other consideration; and
 - ii) seat more than 8 adults

NOTE 1: Class 2 vessels include water taxis, adventure craft, fishing charters, dive boats etc, but would generally exclude workboats.

NOTE 2: NSW Maritime may require other high risk vessels to comply with this Guideline.

1.2 What is an SMS

An SMS is a formal documented system of policies, procedures and records developed by an operator for a particular vessel that focus on the management of risk (both identification and controls) in relation to operational and passenger safety. Documented operational and emergency procedures form two important elements of an SMS but there are other mandatory elements that an SMS must address.

The National Standard for Commercial Vessels Part E Operational Practices specifies the minimum requirements for an SMS for domestic vessels.

1.3 Demonstrating compliance with SMS requirements

NSW Maritime may check that an SMS has been implemented on a particular

Safety Management System Guideline



vessel by conducting an audit. This will include checking documents such as emergency procedures, records of drills conducted and staff induction procedures. In addition you may also be asked to conduct emergency drills with your crew to demonstrate the adequacy of your emergency preparedness and response.

1.4 How to use this guideline

This guideline identifies those elements of an SMS that will be checked and audited by NSW Maritime.

NSW Maritime has also produced a number of sample documents that you can customise to suit your vessel and operation. Hard copies of these documents are included in the back of this guideline to assist you in developing your own documentation and procedures, or alternatively you can download these as individual word documents from our website at www.maritime.nsw.gov.au then follow the links from the commercial vessels pages.

By following this guideline and customising the sample forms and checklists provided an operator can satisfy the requirements of an SMS.

1.5 SMS responsibilities

Both the owner, or designated person, and master of the vessel are responsible for ensuring that a vessel has an effective SMS.

The Master is responsible for:

- Ensuring the safety of the vessel and crew;
- Reporting vessel defects, accidents and hazardous occurrences to the owner or designated person;
- Assigning SMS related duties and responsibilities to onboard personnel; and
- Implementing, evaluating and reviewing the SMS onboard the vessel and reporting any deficiencies to the owner or designated person.

The owner or designated person is responsible for:

- Monitoring the safety of the vessel and pollution prevention;
- Determining communication and reporting arrangements between shore based and onboard personnel; and

Class 1 and Certain Class 2 Vessels

 Ensuring appropriate resources, crew and shore support are provided to the vessel.

1.6 For more information

For more information on SMS requirements phone (02) 9563 8777 between 8.30am and 4.30pm Monday to Friday or fax (02) 9563 8788 or write to:

Commercial Operations Branch NSW Maritime Locked Bag 5100 Camperdown NSW 1450

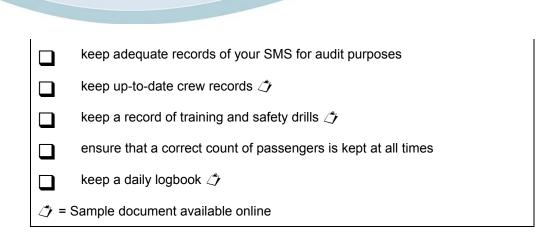


2 Elements of an SMS

The following items are the minimum elements that must be addressed by the vessel operator in their SMS for each vessel's operations.

	SAFETY MANAGEMENT SYSTEM
	Summary of the minimum elements
You n	nust—
	develop a documented risk management system and use the system to assess all operations \mathcal{Z}
	have an operating manual for each vessel 🧳
	comply with all relevant NSW Maritime Codes of Conduct
	ensure that there is adequate crew allocated for the voyage
	carry out a crew briefing prior to each voyage
	carry out a passenger briefing before or soon after departure
	have documented safe work method statements 🧳
	maintain a register of incidents, accidents and hazards 🧳
	report certain marine incidents to NSW Maritime
	have documented emergency procedures 🧳
	have a nominated emergency assembly station/s 🧳
	have a preventative vessel maintenance schedule and keep a record of all vessel maintenance $\mathring{\mathcal{J}}$
	have a system to record deficiencies and their rectification 🧳
	provide induction training to all new crew 🧳
	conduct regular safety drills 🗇
	provide regular refresher training

Class 1 and Certain Class 2 Vessels



These elements are described in more detail on the following pages.

2.1 Risk management

You must develop a documented risk management system and use the system to assess all operations.

Any operation carried out onboard the vessel or associated with the operation of the vessel must be risk assessed and a risk minimisation strategy put in place to deal with identified risks

NOTE: Examples of operations that require a risk assessment include, but are not limited to, refuelling, diving, entertainment, charter fishing, swimming, towing, anchoring, navigating at night, mooring, disembarking etc,

- Operators are required to carry out a risk assessment and minimise identified risks, Hazpak – A Practical Guide to Basic Risk Management – a WorkCover NSW publication is a useful reference.
- Operators must carry out a new risk assessment where the vessel undertakes an activity or operation that is different from that normally undertaken by the vessel, or where the risk has changed for any reason.
- ☐ The risk assessment and minimisation strategy is to be documented and must be reviewed from time to time.



See Annex 1— Sample Risk Register – Class 1 and Certain Class 2 Vessels; and/or

See Annex 2— Sample Risk Register – Commercial Adventure Craft





A copy of *Hazpak – A Practical Guide to Basic Risk Management* can be downloaded at www.workcover.nsw.gov.au

2.2 Operating manual

You must have an operating manual for each vessel

- ☐ The manual must include procedures for the safe operation of the vessel including onboard activities. Procedures may include:
 - Pre departure checks
 - · Crew briefing
 - Passenger briefing
 - Engine startup
 - · Navigation and watchkeeping
 - · Engine shutdown
 - Disposal of sewage
 - Disposal of garbage
 - Mooring
 - Anchoring
 - Refuelling
 - Towing
 - · Conducting passenger activities
 - Transferring passengers
- ☐ These procedures, identified in clauses 2.2.1 to 2.2.15, are examples only and must be modified to suit your vessel and operation.
- The operating manual must be easily accessed by staff.



See Annex 3— Sample Operating Manual

2.2.1 Pre departure checks

Procedures must detail the pre departure checks required prior to a voyage.

2.2.2 Crew briefing

- ☐ A crew briefing must be conducted prior to each voyage. The briefing should include all crew as well as special personnel, hospitality staff, trainees etc.
- ☐ Prior to the briefing, confirm that all crew are fit for work and not fatigued or under the influence of drugs or alcohol.
- The crew briefing should include the following:
 - · The nature and duration of the voyage
 - Number of passengers
 - Navigation plan
 - · Berthing procedures
 - · Activities to be undertaken on voyage
 - Crew responsibilities and tasks
 - · Voyage specific safety issues
 - Any safety updates
- ☐ The crew briefing should be recorded in the vessel log.

2.2.3 Passenger briefing

- ☐ A passenger briefing must be conducted before or soon after departure.
- ☐ The passenger briefing should include the following:
 - · Location of emergency assembly stations.
 - Instructions to passengers in an emergency, including a communication plan should key personnel become incapacitated.
 - Location of emergency equipment including instructions on fitting lifejackets.
 - Warnings about the effects of alcohol at sea. Waves, motion, vibration, wind and spray can multiply the effects of alcohol.
- ☐ The passenger briefing can be in the form of a video, recorded audio, or delivered by a crew member.
- ☐ The passenger briefing should be recorded in the vessel log.

Safety Management System Guideline



2.2.4 Engine startup

Detailed procedures for starting the vessel must be recorded.

2.2.5 Navigation and watchkeeping

- ☐ The vessel owner in consultation with vessel crew must ensure that there is adequate crew allocated for the voyage and specifically for watchkeeping tasks.
- ☐ Crew involvement in non-navigational tasks such as hospitality and entertainment, or supervising passenger activities, will limit their ability to keep an adequate look out and this needs to be taken into account when determining adequate crew.
- ☐ Factors that need to be considered in maintaining an adequate look out include traffic, time of day, visibility, weather, sea and light conditions and special onwater events.

NOTE: The minimum crew determined on the vessel's Certificate of Survey may not be adequate for the voyage, depending on the operations and conditions.

- Procedures must detail work practices and equipment required to navigate the vessel.
- Operators must comply with the NSW Maritime Code of Conduct for Vessels Operating in Sydney Cove.



A copy of NSW Maritime's Code of Conduct for Vessels Operating in Sydney Cove can be downloaded at www.maritime.nsw.gov.au

2.2.6 Engine shutdown

☐ Detailed procedures for shutdown must be recorded.

2.2.7 Disposal of waste

- ☐ Adequate waste receptacles must be provided for the storage of general waste onboard the vessel.
- ☐ Grey water and sewage must be disposed of in accordance with the *Environment Operations Act 1997* and the *Marine Pollution Regulation 2006*.

2.2.8 Mooring

Procedures must detail safe work practices for mooring the vessel including minimum line requirements, securing the vessel prior to embarkation /

- disembarkation, responsibilities of crew involved, communication for mooring operations and maintenance of machinery and equipment necessary for mooring operations.
- Mooring ropes must be stowed so that they do not create a hazard, become worn and can dry. You must regular check the ropes to ensure they are in a suitable condition.

2.2.9 Anchoring

Procedures must specify suitable conditions for anchoring in terms of wind strength and water depth and detail safe work practices for operating anchoring equipment including ensuring the safety of passengers during operation of equipment.

2.2.10 Refuelling

- ☐ Procedures must specify the location of the refuelling facility and detail safety procedures during refuelling such as turning off any mobile phones, no smoking, ensuring fire extinguishers and spill kits are on hand.
- ☐ Sound tanks to determine quantity of fuel and fill rate and carefully monitor the refuelling operation.
- Record the date and quantity of fuel in the vessel log.

2.2.11 Towing

Procedures must specify the circumstances in which the vessel is to tow another vessel or is to be towed by another vessel, tow configurations, any internal and external authorisations required, safe work practices for crew involved and matters related to passenger safety.

2.2.12 Passenger activities

- ☐ The operating manual must include procedures for the safety of crew and passengers when onboard passenger activities are being conducted.
- Onboard passenger activities could include activities such as thrill rides, sailing, sightseeing, dancing, swimming, etc.
- Procedures for the service of alcohol and providing entertainment, including amplified music and dancing, must specify that music and dancing must stop and lighting must return to normal prior to berthing.

Safety Management System Guideline



Operators must comply with NSW Maritime Codes of Conduct.



Copies of the following NSW Maritime *Codes of Conduct* can be downloaded at www.maritime.nsw.gov.au

Code of Conduct for the Operation of Commercial Adventure Vessels on Sydney Harbour;

Code of Conduct for the Operation of Commercial Adventure Vessels on Lake Illawarra:

Code of Conduct for the Mortlake Ferry and State Transit Authority Passenger Ferries;

Code of Conduct for Charter Vessels Operating with Amplified Music Systems

2.2.13 Transferring passengers

Operators must comply with the NSW Maritime Code of Conduct for Carrying out Passenger Transfers between Water Taxis and other Commercial Vessels which are Underway.



A copy of the Code of Conduct For Carrying out Passenger Transfers Between Water Taxis and Other Commercial Vessels which Are Underway can be downloaded from www.maritime.nsw.gov.au

2.2.14 Other procedures

Operators must assess whether other procedures need to be included in the operating manual by conducting a risk assessment specific to your operation in consultation with your crew.

2.2.15 Review of operating manual

☐ The operating manual should be reviewed at regular intervals to keep it up to date or at any time there is a change to operations, crew tasks, new equipment or machinery.

2.3 Safe work practices

You must document safe work practices.

- ☐ Tasks that are identified as high risk tasks or tasks requiring specialised knowledge, experience or equipment (including wearing of personal protective equipment) should be documented in the form of a safe work statement.
- These statements can be incorporated into, or referenced in the operating

manual.

NOTE: Examples of higher risk tasks that would require a safe work method statement include refuelling, pumpout, entering or working in confined spaces, passenger transfers.

☐ Safe work statements must be updated as tasks are modified, changed or new equipment is introduced onboard the vessel.

NOTE: When tasks change or are modified the vessels risk register may also need to be updated.



See Annex 4— Sample Safe Work Method Form



Safe Work Statement templates can also be downloaded from WorkCover at www.workcover.nsw.gov.au

2.4 Incidents, accidents and hazards

You must maintain a register of incidents, accidents and hazards.

- ☐ The register should be reviewed regularly and corrective action taken to reduce the likelihood and/or severity of incidents and accidents through the risk assessment process in 2.1.
- ☐ The incident, accident and hazard register should be readily available to all crew and be included in induction training.



See Annex 5— Sample Incident / Injury Report Form

See Annex 6— Sample Hazard Report Form

When customised for your needs these forms can form the basis of a register.

2.5 Reportable incidents

You must report certain marine incidents to NSW Maritime

- ☐ A marine incident or accident is reportable to NSW Maritime if it results in, or could have possibly resulted in:
 - The loss of life or injury to any person onboard a vessel
 - the loss of a person from the vessel

Safety Management System Guideline



- The loss of life or injury to a person that is caused by the vessel
- the loss, or presumed loss of the vessel (including sinking or abandonment of the vessel)
- the capsizing, grounding or flooding of the vessel
- the collision of the vessel with another vessel or with any object
- the vessel being disabled at sea (in any case in which it requires assistance)
- any fire onboard the vessel
- any damage being caused to the vessel (including structural failure)
- any damage to the environment caused by the vessel or by any substance on, or discharge from, the vessel.
- ☐ You are required to notify NSW Maritime of such incidents as soon as practicable by the quickest means available.
- □ NSW Maritime has an incident report form available to assist in making reports.

NOTE: The report should be sent to NSW Maritime within 24 hours of the incident occurring.



NSW Maritime Incident Reports can be downloaded from www.maritime.nsw.gov.au

2.6 Emergency management

You must have documented emergency procedures

2.6.1 Emergency procedures

- Operators must have in place procedures in place to ensure a coordinated and effective response to an emergency.
- ☐ The procedures must include the following emergency situations:
 - Flooding
 - Abandon ship
 - Person overboard
 - Security breach / unlawful act
 - Fire
 - Bomb threat

Class 1 and Certain Class 2 Vessels

- · Collision / grounding
- Severe weather
- Serious injury/medical emergency
- · Critical systems breakdown
- Search and rescue
- Loss of key personnel
- Reporting and communication during an emergency
- Spillage of fuel / cargo
- ☐ Procedures should be short and simple so that they can be easily followed in the event of an emergency.

NOTE: A laminated flip chart booklet in the wheel house is an effective way of displaying emergency procedures.

- You are required to consider the adequacy and competency of crew when planning an organised and effective response to an emergency onboard a vessel. This includes the possibility of secondary events occurring simultaneously with an initial event. For example a fire may result in a serious injury/medical emergency; or a collision/grounding may result in flooding and possibly abandon ship.
- ☐ Emergency procedures should be developed in consultation with crew, documented and reviewed and practised regularly.
- If hospitality/entertainment staff will be involved in responding to emergencies onboard, you must ensure that these staff receive appropriate training and take part in safety drills.



See Annex 7— Sample Emergency Procedures



NSW Maritime has developed a guideline document to assist operators in developing a security plan.

A copy of NSW Maritime's Security Guidelines for Ferry and Charter Vessel Operators. can be downloaded at www.maritime.nsw.gov.au



2.6.2 Emergency communication, coordination and reporting arrangements

- ☐ You must document reporting instructions for emergency situations.
- ☐ Instructions must specify the roles and responsibilities of both shore based staff and crew onboard the vessel, the chain of command and reporting arrangements.
- ☐ These instructions should be reviewed as key personnel join and leave the operation.
- ☐ A contact list must be retained onboard detailing internal reporting instructions in the event of an emergency, including substitute reporting arrangements should the initial contact person be unavailable.
- ☐ A list of key external emergency contacts must be maintained. This should include names and contact numbers for emergency services such as ambulance, police, water police; fire, and other emergency contacts such as NSW Maritime, harbour master, etc.

2.6.3 Emergency assembly stations

- ☐ At least one emergency assembly station must be identified for each vessel.
- ☐ Consider access, capacity to accommodate passengers, evacuation paths, proximity to emergency equipment, and ability to communicate with passengers when appointing an emergency assembly station.
- ☐ Emergency assembly station lists must be displayed in conspicuous places onboard any vessel that carries in excess of 36 people.
- □ The list must identify the location of the emergency assembly station, as well as identifying:
 - The vessels emergency alarm signal and actions to be taken by crew and passengers should it sound
 - · Crew responsibilities in the event of an emergency
 - Other staff members responsibilities in the event of an emergency (if applicable)



See Annex 8— Sample Emergency Station List

Class 1 and Certain Class 2 Vessels

2.7 Maintenance

2.7.1 Maintenance schedule

You must have a preventative vessel maintenance schedule and keep a record of all vessel maintenance

- ☐ The schedule should include vessel, machinery, and equipment maintenance.
- ☐ Evidence supporting the schedule such as receipts and service reports should be retained for a sufficient period to demonstrate to a NSW Maritime auditor that maintenance has been done.



See Annex 9— Sample Schedule of Maintenance Items

2.7.2 Deficiencies

You must have a system to record deficiencies

- ☐ A system must be in place to record deficiencies to the vessel, its machinery and equipment.
- ☐ Deficiencies, as well as corrective actions and follow-up, need to be recorded as they arise.
- ☐ Deficiencies can be recorded in the vessel log, maintenance schedule or a deficiency register.



See Annex 10-Sample Deficiency Form

When customised for your needs these form can form the basis of a register



2.8 Training

2.8.1 Crew Induction

You must provide induction training to all new crew

- Operators must provide induction training to all new crew members.
- ☐ An induction checklist should be developed to assist.

NOTE: Crew include all persons working onboard the vessel including marine crew, special personal, hospitality staff, entertainers etc.

- Induction training should include:
 - Vessel operating procedures
 - Incident, accident and hazard registers
 - Emergency procedures
 - · Passenger management
 - Maintenance procedures
 - Safe systems of work
 - · Reporting procedures
 - · Duties and responsibilities
- ☐ Induction training must be recorded in the vessel log book or crew register.
- Operators must have in place a system to ensure that any Master joining a vessel for the first time is competent in the practical handling of the vessel and use of the equipment and machinery onboard.



See Annex 11-Sample Crew Register

This has a column to record the date of induction training

See Annex 12-Sample Induction Checklist

2.8.2 Safety drills

You must regularly conduct safety drills.

- Safety drills must be conducted regularly.
- ☐ Drills should cover each of the emergency situations identified in the vessel's emergency procedures (see clause 2.6.1).

Class 1 and Certain Class 2 Vessels



See Annex 13— Sample Drill Scenarios

See Annex 14— Sample Safety Drill / Training Report Form



In addition, you should reference the National Marine Safety Committee's *Guidelines for Onboard Safety Training – Australian Domestic Vessels*. See www.nmsc.gov.au

2.8.3 Refresher Training

You must ensure that crew remain competent through regular refresher training

- ☐ Regular talks are an effective means of communicating issues in the workplace, and provide an informal method of training. They should be used to address safety and quality issues, and to provide updates and reminders of operational practices.
- ☐ Topics that might be covered in regular communication include:
 - Changes to equipment and machinery
 - · Changes to safe work systems
 - · Drug and alcohol policy
- ☐ Refresher training compliments safety drills and crew briefings.

2.9 Administration and records

2.9.1 Record keeping

You must keep adequate records of your SMS for audit purposes

Operators are required to retain sufficient records to demonstrate to a NSW Maritime auditor that they comply with SMS requirements.

2.9.2 Crew records

You must keep up-to-date crew records.

- Crew records should detail the crew members:
 - Name and address and contact details for each crew member.

Safety Management System Guideline



- Name and address and contact details for next of kin
- · Date of birth
- The date they joined the vessel
- · The position they hold
- The relevant certificates held (and expiry dates)
- Date of leaving the vessel
- ☐ Copies should be kept of all relevant documentation and certification required for the position.
- ☐ Crew records should be examined at regular intervals so as to ensure currency of documents and certification required.

2.9.3 Training records

You must keep a record of training and safety drills.

☐ Records of staff training including induction training, refresher training, drills and other training must be kept.



See Annex 14— Sample Safety Drill / Training Report Form

2.9.4 Passenger counts

You must ensure that an accurate count of passengers is kept at all times.

- ☐ Passenger counts must be maintained in a manner that accurately shows the number of passengers onboard a vessel at any time.
- ☐ This includes amendments to the count when passengers embark and disembark. Passenger counts should be maintained in the vessel's logbook.

2.9.5 Vessel logbook

You must keep a daily log.

- ☐ The logbook must be maintained on a daily basis and should include information such as:
 - · Names of Master and crew

Class 1 and Certain Class 2 Vessels

- · Activities of the vessel
- Navigation track
- Weather
- Details of illness or injury
- Crew training
- · Incidents or accidents involving the vessel or equipment
- Assistance provided to other vessels
- · Communication messaged in an emergency
- Pre-departure checks
- Unusual or extraordinary occurrences
- □ Logbook entries should be brief. For example while an injury or equipment failure will be noted as having occurred in the log, a full report of the injury or equipment failure would be recorded elsewhere (i.e. in an injury report form, and maintenance schedule respectively).



See Annex 15— Sample Vessel Log



Sample Documents

Electronic copies of all of these documents are available for downloading from www.maritime.nsw.gov.au

Please note that these samples are provided for advice only and must be customised for your particular circumstances

Annex 1— Sample Risk Register – Class 1 and Certain Class 2 Vessels

This risk register is designed to compliment Hazpak – A practical Guide to Risk Management, a WorkCover NSW Publication.

	Ris	Risk Descriptors	
Likelihood of event x happening	Symbol	Consequence if event x were to happen	Symbol
Could happen at any time	‡	Death / Permanent illness/ Major pollution event	€
Could happen some time	+	Long term illness or serious injury or significant pollution event	E ii
Could happen but very rarely	ı	Medical attention required or some localised pollution	=:
Could happen but probably never will	1	First aid needed or minor pollution	

1	-			
	<u>+</u>	+		:
		1	2	3
		2	3	4
		3	4	2
		4	2	9
	tolera	ble ris	-2 = Intolerable risk - requires	uires
	ate tre	mmediate treatment	¥	
	olerab	Tolerable risk		
	Negligible	ole ris	risk – may	may not
	imme	diate a	require immediate attention	Ē

Rating Calculator

- Version 1.0 Johnny North, Andy West and Mike East compiled the risk register following an inspection the MV Moonlight on 29/07/09.
- Version 2.0 Johnny North, Andy West and Mike East reviewed and updated the risk register on 14/08/09.

jation	S Rating	4	വ	9
Post mitigation	S	iii	= :	
Po	_	I	I	1
Mitigation / comments		Identify confined spaces and develop a safe work method for entering and working in confined spaces.	Develop buddy system for entering confined spaces and communication when working in confined spaces.	Install gas detectors. Rehearse procedure with all crew and include procedure in crew induction
S Rating		-		
S		€		
7		++		
Risk			and bow thruster compartment due to poor air quality and / or entrapment.	
Ref		-		

KEY: 1-2 = Intolerable risk – requires immediate treatment;

3-4 = Tolerable risk 5-6 = Negligible risk - may not require immediate attention

Ref	Risk	_	တ	Rating	Mitigation / comments	Po	Post mitigation	ation
						_	S	Rating
					checklist.			
7	Serious injury to passengers wearing high heels and climbing stairs on the vessel.	‡	≡ :	~	Update warning of risk document, and advise hirer that it is not advisable for passengers to wear high heels onboard.	ı	≣	ო
					Identify passengers wearing high heels on boarding and warn them were possible.	ŀ	=:	Ŋ
					Pre voyage briefing to include the risks associated with inappropriate footwear.	1	ij	2
3	Injury to crew from violent and intoxicated guests.	+	≣	2	Implement security measures for at risk charters, for example hire security personnel.	1	III	ဇ
					Implement a procedure for dealing with intoxicated passengers, including crew response, external agency (police) response and describe all available options to staff such as terminating the cruise.	I		4
					Warn clients of the possible consequences of unacceptable behaviour by updating the hire agreement.	ı		വ
4	Injury to passengers during transfer to water taxi.	+	③	-	Identify water taxi's suitable for passenger loading from a high freeboard and ensure that they are the only ones used to transfer passengers.	1	③	ဧ
					Update the procedure for transfer of passengers. Ensure it meets requirements set out in the NSW Maritime Code of Conduct for Transfer of Passengers to and from Commercial Vessels.	1	=:	4

KEY: 1-2 = Intolerable risk – requires immediate treatment; 3-4 = Tolera

3-4 = Tolerable risk 5-6 = Negligible risk – may not require immediate attention

tion	Rating	4	Ŋ	5	S	2	4	S
Post mitigation	တ	=:		=	=:	=====	=:	
Pos	_	1	1	1	ı	1	1	1
Mitigation / comments		Update contact list in the wheelhouse to ensure that only taxi's suitable for passenger transfers are used.	Communicate with crew to ensure that they are aware of the new procedure.	Purchase new trolley including a strap to secure cylinders and wheels appropriate for stairs.	Develop and communicate safe work method statement outlining loading and movement of cylinders using trolley.	Pin and eye hook mechanism installed to lock gangway to the freeboard.	GPH's briefed to stop boarding when there is excessive wash.	Operating instructions amended to include new locking mechanism for gangway.
Rating				1		1		
တ				iii		©		
_				+		+		
Risk				Injury to crewmember whilst loading gas cylinders.		Injury to passenger when gangway came loose during boarding.		
Ref				2		9		

KEY: 1-2 = Intolerable risk – requires immediate treatment; 3-4 = Tolerable risk

5-6 = Negligible risk – may not require immediate attention

Annex 2— Sample Risk Register – Commercial Adventure Craft

This risk register is designed to compliment Hazpak – A practical Guide to Risk Management, a WorkCover NSW Publication.

	Ris	Risk Descriptors	
Likelihood of event x happening	Symbol	Consequence if event x were to happen	Symbol
Could happen at any time	++	Death / Permanent illness/ Major pollution event	:
Could happen some time	+	Long term illness or serious injury or significant pollution event	≣
Could happen but very rarely	1	Medical attention required or some localised pollution	=:
Could happen but probably never will	-	First aid needed or minor pollution	÷

	Ì	j Calci	Rating Calculator	
‡		+		
® ~		-	2	က
111		2	3	4
ii 5		3	4	9
က -		4	2	9
1-2 = Into	ler	Intolerable risk – requires	sk – re	quires
immediate treatment	et	eatmei	بر ا	
3-4 = Tole	eral	Tolerable risk		
5-6 = Negligible risk – may not	<u>g</u> ig	ble ris	k – ma	y not
require immediate attention	Ĕ	ediate	attentic	u

- Version 1.0 Johnny North, Andy West and Mike East compiled the risk register following an inspection the MV Moonlight on 29/07/09.
- Version 2.0 Johnny North, Andy West and Mike East reviewed and updated the risk register on 14/08/09.

Risk L S Rating Mitigation / comments	Rating	Rating		Mitigation / co	mments	Po	Post mitigation	gation
						L	S Rating	8
Injury or death to master and/or crew by heing ejected from the vessel at speed. The wrist of the master at all times.	1	1	1 Develop procedure and in training to ensure that the the wrist of the master at a	Develop procedure and in training to ensure that the the wrist of the master at a	Develop procedure and integrate it into induction and training to ensure that the kill switch is strapped to the wrist of the master at all times.	+	≣	2
Ensure crew wear non-slip footwear at all times.	Ensure crew wear non-slip	Ensure crew wear non-slip	Ensure crew wear non-slip	Ensure crew wear non-slip	footwear at all times.	ı	≡	က
Install grab rails around console.	Install grab rails around cor	Install grab rails around cor	Install grab rails around co	Install grab rails around co	nsole.	ŀ	=:	4
Update Master training	Update Master training	Update Master training	Update Master training	Update Master training	Update Master training to include reading of swell	ı	≕	2

KEY: 1-2 = Intolerable risk - requires immediate treatment;

3-4 = Tolerable risk 5-6 = Negligible risk - may not require immediate attention

Ref	Risk	_	S	Rating	Mitigation / comments	Pos	Post mitigation	ation
						Г	S	Rating
					and waves and correct use of buckets.			
7	Injury to passengers seated in the vessel when vessel falls off waves.	‡	≣	_	Update Master induction and procedure for navigating in non-smooth waters to include identification of hazardous conditions and manoeuvring the vessel accordingly.	+	≣	2
					Provide grab rails and/or seat belts for all passengers.	ŀ	iii	2
က	Pre-existing injuries may be exacerbated.	+	≣	2	Ensure that the passenger briefing is robust and draws passenger attention to the possibility of exacerbating pre-existing injuries, past injuries and/or the possibility that the ride may exacerbate an existing but unknown injury.	1	≣	က
					Include this in the warning of risk document.	1	E	က
					Implement crew training to identify at risk individuals, that is those that are not fit to participate in the activity either because they are unable to comprehend instructions in the event of an emergency or physically unable to carry out the tasks that may be required in the event of an emergency or in the event that the vessel needs to be abandoned.			
4	Crew exposed to severe weather.	+	=:	3	Ensure crew wear appropriate wet weather gear and have appropriate gloves to prevent loss of function to hands and fingers.	ŀ	=:	5
2	Inability to hear VHF in exposed console during high-speed runs limiting crew's situational awareness.	+	=:	2	Install headsets for monitoring of VHF.	1	=:	5


KEY: 1-2 = Intolerable risk – requires immediate treatment; 3-4

3-4 = Tolerable risk 5-6 = Negligible risk - may not require immediate attention

	ЭG		
Post mitigation	S Rating	8	5
st miti	S	③	≕
P ₀	٦	ŀ	1
Mitigation / comments		Develop lock out procedure for engines while blockages are cleared. Communicate new procedure to all crew.	Hardwire kill switch to jet opening and include in
S Rating		F	
တ		®	
_		+	
Risk		Amputation of hands and limbs while attempting to clear blockages in jet intake.	
Ref		9	2

3-4 = Tolerable risk 5-6 = Negligible risk – may not require immediate attention

Annex 3— Sample Operating Manual



- Crew required
- Operating restrictions

Weather

□ Check weather forecast

General

- ☐ Check maintenance tasks have been completed
- ☐ Check cockpit hatches are dogged down
- ☐ Ensure wheelhouse and toilet doors are secure
- ☐ Ensure escape hatch is closed and inside locks disengaged
- Ensure loose items secured
- □ Centralise helm lock
- □ Engage/disengage gears

Engine room

- Fuel level
- Primary fuel filter
- ☐ Fuel cock open
- □ Engine room vents open
- ☐ Inspect bilge compartments for excessive water/oil
- ☐ Open raw water intake for bilge pumping system
- ☐ Fresh water/coolant levels
- □ Raw water intake cock open
- ☐ Flow of raw water from exhaust

	Exhaust covers open
DC vo	It system
	Batteries-secure, water levels, terminals tight and clean
	Battery isolator switch selection
	Battery key engaged
	Breakers switched on
	Radio battery key switched on
	Radio check
	Navigation lights working
Emerg	gency Equipment
	10 life jackets
	Life raft-capacity, service date
	Life rings
	EPIRB
	Flares
	V Sheet
	First aid kit
	Lights and symbols-NUC, anchoring NC flags
	Anchor stowed and secure
	Life buoys and light
	Fire buckets
	Dry chemical fire extinguishers



XYZ Cruises

Operating Manual

Subject: Disposal of garbage and sewage

Issued by: Approved by: Date of Issue: Page 1 of 2

Garbage

Collect all garbage and place in bins onboard.

Dispose of general waste on return in the dump bin at the (insert location of bin).


Recyclable items to be placed in appropriate recycling bins.

Sewage

Sewage to be pumped out at (insert location of pump out facility).

Have absorbent materials on hand ion case of a spill.

Pump out holding tank following instructions on pump out facility.



Refuel at (insert location of refuelling facility).

Shutdown machinery and isolate batteries.

Turn off mobile phones.

No smoking or naked flames in or around refuelling area.

Place environmental spill kit in vicinity of fill point.

Place fire extinguisher on standby.

Inspect all hoses and equipment before use.

Locate large red emergency shutoff button at fuel pump.

Sound tanks and determine fill rate and quantity.

Maintain a vigilant watch during the fill.

Record quantity and date in log.


Procedure in event of fuel spillage

Stop flow of fuel.

Inform crew and other vessels in vicinity that a spill has occurred.

Contact POCC.

Contain the spread of the spill in the water.



Open engine raw water cooling valve.

Turn on batteries via master metal key and select either battery bank 1 or 2.

Check engine control level is in neutral position.

Turn key to ignition position for audio/visual alarms.

Turn key to start.

If engine does not crank, turn battery switch to Battery 1-2 and turn key to START. Turn battery switch to bank 1 or 2 once engine starts.

Allow engine to build up oil pressure before proceeding further.

Check exhaust discharge at transom for presence of water cooling.

Allow engine to reach normal operating temperature before excessive load.

Turn auxiliary circuits on if required.

Proceed on voyage.

NOTE: For throttle operation refer to manual. For high idle or free revving of motor, press button on side of control and adjust throttle to required revs.

Annex 4— Sample Safe Work Method Form

WORK TASK:		DATE SAFE WOF	DATE SAFE WORK METHOD COMPLETED:	
Equipment/Plant Required			Safety Checks Required	
Other Considerations			Specify	
Approvals or permits required to carry out task?	YES / NO			
Legislation/standards or Codes of Practice applicable to work?	YES / NO			
Person/s Required to Carry out Task	Duties and	Duties and Responsibilities	Qualifications/Certificates of Competency/ Training/ Experience Required	

WORK STEP	HAZARDSI	HAZARDS IDENTIFIED	RISK LEVEL	CONTROLS TO BE IMPLEMENTED	PERSON RESPONSIBLE
Review Required:	YES / NO (circle applicable response)	cable response)	Date	Date review to be completed:	
	,	ADDITIONAL COMMENTS	Ø		
SAFE WORK METHOD DEVELOPED BY:		Name:		Signature:	

Annex 5— Sample Incident / Injury Report Form

Please print clearly and tick the correct box

Person affected:	☐ Employee ☐ Contra	actor Passenger	
Outcome:	Near miss Injury		
1. DETAILS OF	INJURED PERSON	V 00001.	
Name:		Phone: (H)(W)	
Address:		Sex: 🔲 M 🖫 F	
		Date of birth:	
		Position:	
2. DETAILS OF	INCIDENT		
Date:		Time:	
Location:			
Describe what happ	pened and how:		
3. DETAILS OF	WITNESSES		
Name:		Phone:	
Address:			
4. DETAILS OF	INJURY		
Nature of injury (e.g	g. burn, cut, sprain)		
Cause of injury (e.g.	. fall, grabbed by person)		
Location on body (e	e.g. back, left forearm)		
5. TREATMENT	ADMINISTERED		
First Aid given	☐ Yes ☐ No		
Name of person pro	oviding first aid:		
Treatment:			
Referred to:			

Annex 6— Sample Hazard Report Form

Please print clearly

PARTICULARS	
Vessel:	Location:
Submitted by:	Date Reported:
HAZARD DESCRIPTION	
POSSIBLE SOLUTION(S) TO RECTIFY HAZ	ARD
ACTION(S) COMPLETED	
CONTROL MEASURES EMPLOYED	
REVIEW (Suitable timeframe to review cont	trol measures and ensure that they are effective)

Annex 7— Sample Emergency Procedures

The following emergency procedures are designed to be produced on individual pages in a flip chart format

FLOODING
ABANDON SHIP
PERSON OVERBOARD
SECURITY BREACH / UNLAWFUL ACT
FIRE
BOMB THREAT
COLLISION / GROUNDING
SEVERE WEATHER
SERIOUS INJURY / MEDICAL
EMERGENCY
CRITICAL SYSTEMS BREAKDOWN
SEARCH AND RESCUE
LOSS OF KEY PERSONNEL
REPORTING AND COMMUNICATION
SPILLAGE OF FUEL/CARGO

FLOODING

Assess the situation

Don PPE, if appropriate

Locate ingress of water, activate bilge pump

Inform passengers, move them from danger, as precaution ask them to don lifejackets

Prevent access to flooded area

Contact POCC

Investigate the cause and monitor flooding

Visually check for pollutants/spillage

Confirm vessel stability and status

Navigate vessel to nearest suitable wharf or drop anchor and wait for assistance

Order PREPARE TO ABANDON SHIP and ABANDON SHIP as required

ABANDON SHIP

Send Mayday

Sound vessel's horn

Stop vessel

Don life jackets

Notify crew, ask them to don lifejackets

Notify passenger, ask them to don lifejackets

Direct passengers to assembly stations

Launch survival gear

Control transfer of passengers

Try to muster passenger and crew together

Check all passengers have abandon ship

PERSON OVERBOARD

Fix position

Alert crew to lookout

Inform passengers

Contact POCC

Direct other search vessels

Commence manoeuvre for rescue operation

Conduct systematic sweep of last known POB location

Develop plan for retrieval of POB

Administer first aid

Check on passengers' wellbeing

Notify if professional medical assistance is required

SECURITY BREACH / UNLAWFUL ACT

Contact POCC

Request Police and Ambulance if required

Advise offending person that an offence is being committed and that Police have been called

Inform passengers, move them from danger

If possible obtain details from offenders

Ask witnesses to remain or record their details

Wait for Police

FIRE

Assess the situation

Don PPE

Inform passengers, move them from danger, as a precaution ask them to don lifejackets

If fire is in engine room

Evacuate engine room, shut down machinery

Shut off fuel

Close engine room air vent flaps

Contact POCC

Deploy fire extinguishers, bring deck hose on line

Fight fire

If possible navigate vessel to nearest suitable safe wharf or drop anchor and wait for assistance

Order PREPARE TO ABANDON SHIP and ABANDON SHIP as required

BOMB THREAT

Assess probability of risk (low, moderate or high)

Brief crew on situation and threat

Contact POCC

Don PPE

Implement a search contingency plan

Inform passengers and ask them to don lifejackets

Communicate by runner not radio

Navigate vessel to nearest, suitable safe wharf

Disembark passengers and crew

If suspicious object is found

Don't touch or move it

Contact POCC

Remove passengers from vicinity

Open windows and doors, cordon off area

Head to nearest appropriate wharf at max safe speed

Prepare for emergency evacuation

COLLISION / GROUNDING

Assess the situation

Check on passengers' wellbeing and notify if professional medical assistance required

Confirm vessel stability and status

Don PPE

Confirm other vessel stability and safety

Contact POCC

Assist other vessel as required

Inform passengers, move them from danger, as precaution ask them to don lifejackets

Investigate damage and watertight integrity

Check for pollutants/spillage

Navigate vessel to nearest suitable wharf or drop anchor and wait for assistance

Order PREPARE TO ABANDON SHIP and ABANDON SHIP as required

SEVERE WEATHER

Assess the situation

Secure all on board

Maintain weathertight and watertight integrity

Navigate vessel to nearest shelter

Contact POCC

Monitor weather conditions

SERIOUS INJURY / MEDICAL EMERGENCY

Assess situation to determine nature, extent and location of injury/emergency

Provide first aid

If professional medical assistance is required, advice POCC of ETA to destination wharf and type of assistance required

Inform passengers of action

Continue to provide first aid until relieved by medical personnel

Upon berthing, clear access for medical personnel

Obtain details of injured person and witnesses

CRITICAL SYSTEMS BREAKDOWN

Contact POCC

Confirm vessel stability and status

Don PPE if appropriate

Inform passengers, move them from danger, as precaution ask them to don lifejackets

Assess vessel status and determine nature of breakdown

Attempt to rectify problem or request additional assistance

Prepare anchor if necessary

If possible navigate vessel to nearest suitable wharf or drop anchor and wait for assistance

SEARCH & RESCUE

Receive brief from search coordination centre

Post lookouts

Inform passengers

Commence search pattern

Monitor and record navigation track

Invoke other emergency procedures as necessary (person overboard)

LOSS OF KEY PERSONNEL

Assess situation

Substitute crew member to assume responsibilities of disabled crew member

Inform passengers

Invoke other emergency procedures as necessary (serious injury/medical emergency)

REPORTING & COMMUNICATION

Report emergency to POCC and shore based company representative

Communicate nature of emergency to crew and passengers

Maintain a log of events

SPILLAGE FUEL/CARGO

Assess situation

Isolate overflow

Use pollution kit to contain or treat spillage

Contact POCC

Inform passengers

Liaise with and provide assistance to emergency response vessel

Annex 8— Sample Emergency Station List

Eme Comm	ergency nunication	Action
Loud Beep continuously	o, Beep, Beep y sounding	 Crew to Emergency Assembly Stations Standby for communication from Master
Abandon sh	nip order	Instruction from Master
		Crew duties in the event of an emergency
Master	Establish aEstablish a response p	emergency procedure necessary to ensure the safety of the vessel,
Engineer	Receive briAttend to eSupervise	mergency GPHs
GPH 1	Receive bridge	r communication from the Master, either via two-way radio or ships PA. efing mergency or carryout actions required by the Master/Engineer
SPH	Receive bridge	r communication from the Master, either via two-way radio or ships PA. efing mergency or carryout actions required by the Master/Engineer
GРН 3:	Receive bri	r communication from the Master, either via two-way radio or ships PA efing passenger control and hospitality staff
Hospitality Staff	 Move pass Exercise pastaff in the Distribute 	r instructions from the Master and / or the Marine Crew engers away from immediate danger as necessary assenger control measures if necessary per instructions to Hospitality event on an emergency and assist passengers in donning life jackets if PREPARE TO SHIP DIRECTIVE IS ISSUED
Signature		Date

Annex 9— Sample Schedule of Maintenance Items

lar vessels and organisations.	equency of service / inspection
neric and should be altered to suite a particular	Fre
iance items is generic and should be altered to suite a particular vessels and organisations	Detail
edule of mainter	ltem
NB: I his sche	Area

<u>.</u>	ion								
900	Frequency of service / inspection								
	f service								
2000	quency o								
200	Fre								
20.00									
יום: יוווס סטוסמקוס כן ווימווינטן קורסוים מוסקום מווס סוסקום בס מונסק לס סקונס לי בסססים מיום כו מקרוים מיום כו	Detail	Must be legible and appropriate.	Ensure guard rails/wires are in good condition (no broken strands) and stanchions are secure.	Ensure ladders and stairs are secure and tread is not worn smooth.	Ensure non skid finish and surface is in good condition.	Ensure escape paths are unobstructed.	Ensure these facilities are operational, in good condition and hygienic.	Ensure safety shut off is working and system is operating properly.	Ensure pumps, pipes and tanks are operational and in good condition.
	Item	Signs limiting passenger access	Guard rails Co	Ladders, stairs E	Deck surfaces E	Escape Esrangements u	Toilets, Eshowers and o hand basins h	LP gas system E	Waste pumps/ E tanks/ o pipe work
	Area	General Arrangement							

Area	ltem	Detail	Frequenc	Frequency of service / inspection	/ inspectio	no	
Machinery	Main and auxiliary engines	Service regularly					
	Fuel tanks	Check condition of fuel tanks and supporting structure regularly					
	Bilge / fire pumps	Test in accordance with operational manual. Repair and adjust if poor performance is observed.					
	Bilge alarms	Repair and adjust as necessary.					
	Pipe work	Check for corrosion, cracks, deteriorated flexible sections, damaged or missing hose clips, strainers. Check the condition of any pipe supports.					
Electrical	Low Voltage (240 / 415 volts) system	Visually inspect the electrical installation, including plugs, socket, extension leads, and portable equipment. Check for mechanical damage, corrosion, watertight integrity of fittings in exposed locations and exposed wiring.					
	Extra Low Voltage (12 / 24 volt) battery	Batteries: check the general condition, tightness of terminals and electrolyte levels of wet cells Inspect the complete electrical					

Area	Item	Detail	Frequency of service / inspection
	system	installation. Check for cleanliness, mechanical damage, corrosion, watertight integrity of fittings in exposed locations and exposed wiring or terminals.	
Safety	Inflatable life rafts and release	Service as required by NSCV Part C Section 7 Subsection 7A.	
	Lifejackets (PFD) - list type	Inspect overall condition of jackets including straps and reflective tape. Where buoyant material has hardened jackets are to be discarded. Check that jackets are readily accessible.	
	Distress signals & EPIRB	Test battery regularly and replace battery and flares before expiry.	
	Emergency lighting	Test to ensure lighting is operational. Repair if required	
Fire Fighting	Fire detection/ smothering system	Check system visually and have serviced in accordance with manufacturer's instructions.	
	Non-portable and portable fire extinguishers	Service in accordance with manufacturer's recommendation. Check pressure gauges during predeparture checks. Shake dry powder units regularly to ensure powder has	

	Item	Detail	_	Frequ	lency of	Frequency of service / inspection	spection	_	
		not compacted.							
Fire main, water service pipes and hydrants	90	Test in accordance with operational manual. Repair and adjust if poor performance is observed. Monitor condition of drive belts and control arrangements.							
tight Weather tight doors and seals	light 1	Reseal if reported leaking at hull joint. Check gaskets to ensure dogging bolts are free, the deadlights seal and glass is not damaged. Repair or replace as necessary.							
Hatch cc securing devices	vers /	Hatch covers / Monitor and repair as necessary. securing devices							
Fire dampers	pers	Test and repair as necessary.							
Freeing press	ports /	Freeing ports / Maintain free of obstructions.							
Hull / deck bulkheads superstructure (internal)	deck / ds / ructure	Conduct a thorough internal inspection of hull framing, bulkheads, deck and deck framing, bulwarks. Inspect the superstructure, windows and closing arrangements.							

Annex 10— Sample Deficiency Form

Please print clearly

DETAILS	
Vessel:	Deficiency number:
Date of deficiency:	Date rectified:
DESCRIPTION OF DEFICIENCY	
ACTION TO RECTIFY DEFICIENCY	
Master's Signature:	

Annex 11— Sample Crew Register

		Personal	l Detail	s			
Name:							
Address:							
Phone:	H:	M:			DoB:		
Position		Date jo	ined v	essel			
		Next o	of Kin				
Name:							
Address:							
Phone:	H:			M:			
Certificates							
Title						Expiry Date	Сору
		Trair	ning				
	Title	Date		Ţ	itle		Date
Induction Trai	ning						

Annex 12— Sample Induction Checklist

Vessel	survey class and restrictions
	Number of passengers allowed on various decks

Operating restrictions within the harbour

Engine room

Engine types and gauges
Machinery guards
Bilges and bilge pumps locations
Fire pumps

- ☐ Exhaust fans
- □ Location of fresh water fillers

Bilge arrangement

Generators

☐ Shore power / Gen power switching

Anchor winch and procedure for anchoring

- Winch operation
- Procedure for anchoring
- ☐ Ensuring safe working areas
- Securing anchor
- □ Signalling and location

Power distribution boards

Electrical safety

Emergency fuel shut off valves

- Who issues the order and when
- Emergency fan shut off
- □ Emergency vents flaps

Engine & generator room vent shutoffs

☐ Who issues the order and when

Berthing procedures

□ Rope work

		Berthing procedures
		Practical demonstration
		Communication with the Master throughout berthing operations
		Handling of gangplank
		Managing people in wheel chairs
Eme	erge	ency procedures
		Read and understand onboard emergency procedures and instructions to non marine crew in the event of an emergency
		Familiarisation with fire, emergency and abandon ship drills
		Effective crowd control
		Distress calling via VHF radio
		Communication with the Master in the event of an emergency
		Emergency stop
		Boat handling
		Duties in case of an emergency
Onb	oar	d communication equipment
		Use of VHF radio
		Use of intercommunication / buzzer systems
		Onboard telephone
Fixe	d fi	re extinguishing system
		Activation locations
		Flooding locations
		Procedure for use of fixed fire extinguishing system
		Who can decide when to use fixed fire extinguishing system
Fire	fig	hting equipment
		Fire extinguisher type identification
		Classes of fire and types of extinguishers
		Use of fire hoses, reach
		Use of fire blankets, location
Whe	elh	iouse
		Familiarisation with instruments
		Familiarisation with communications equipment
56		

Familiarisation with steering
Familiarisation with all electrical devices
Familiarisation with emergency lighting
Bilge alarms
Fire alarms
Fire pump start button

Emergency Equipment

- □ Location of carley floats
- □ Location of life rings
- $\hfill\Box$ Location and number of life jackets onboard
- ☐ Location of the safety management system

Annex 13— Sample Drill Scenarios

Before any drill

All crew and other staff should:

- know the location of emergency equipment and how to operate the equipment relevant to their responsibilities;
- be familiar with the emergency procedures for the vessel;
- be aware of their responsibilities in an emergency;
- be aware of reporting arrangements;
- understand their additional responsibilities should key personnel become incapacitated.

The drill

Sample scenarios are described below:

Main cabin fire

The bain marie is on fire in the main cabin of the vessel. The fire alarm sounds in the wheel house. The fire quickly spreads and thick smoke is filling the cabin. Passengers start to move to the outer decks of the vessel and there is congestion at the entry/exits of the vessel hindering the crew's response to the fire.

Additional scenario input:

A passenger is injured during the incident.

Master incapacitated

The vessel is operating at speed. The Master is steering and a GPH is on look out due to high levels of traffic. The engineer is not present, having gone down below to attend to some routine maintenance. The Master clutching at his chest, falls from his seat pulling on the helm as he hits the ground. The vessel swerves violently toward a fleet of small dinghies that are becalmed by a lack of wind.

Additional scenario input:

The vessel collides with one of the dinghies.

Man overboard

During normal operation the crew are alerted by passengers that a woman has jumped off the vessel. On investigation the crew learn that she jumped from the stern of the vessel whilst it was at high speed. The woman wears dark clothing and there is a slight wind chop, making her difficult to spot in the water.

Additional scenario input:

Conduct this scenario once with the passenger conscious and secondly unconscious, so that the recovery procedure can be scrutinised.

Points to watch during a drill

Master must:

- · control and direct the crew and staff response
- communicate in clear, concise, assertive and unemotional language

Crew must:

- maintain situational awareness
- communicate in clear, concise, assertive and unemotional language
- keep passengers informed
- advise POCC if required
- use safe practices
- provide feedback to the Master
- use crowd control measures, if required
- work effectively as a team

After the drill

The Master must:


- arrange for any faulty or missing equipment to be repaired or replaced, make a record in maintenance schedule, deficiency register or logbook
- assess those aspects of the drill that were well executed and those areas that require additional training
- compare crew actions during the drill with the documented procedure, update the procedure if required
- provide feedback to crew
- complete a drill/training report form

Annex 14— Sample Safety Drill / Training Report Form

Date:			Vessel:				
Master	/ Convener:						
Nature of Drill / Talk /Training							
	Names of crew involved:						
		·	C	omments			
Master	's Signature:						

Annex 15— Sample Vessel Log

Date:						Master:			
Voyage	Descri	ption							
				N	Names	s of crew			
				Ch	ecks				
Crew briefing			Pre ope complet	Pre operating checks completed		Sea & weather conditions checked			
Add Items									
					L	.OG			
Time Pax Dep / Arr / Pos			rr / Pos	/ Event			(Comment	
Master's	Signa	ture							



Published by NSW Maritime
Locked Bag 5100
Camperdown NSW 1450
www.maritime.nsw.gov.au



CONTAMINATED LAND MANAGEMENT ACT 1997

Section 11

Environment Protection Authority

Declaration of significantly contaminated land Declaration Number 20091104; Area Number 3268

THE Environment Protection Authority (EPA) declares the following land to be significantly contaminated land under the Contaminated Land Management Act 1997 ("the Act"):

1. Land to which this declaration applies ("the site")

The site comprises the Caltex "Big Prawn" service station, located on a portion of Lot 135 in DP 872709, Pacific Highway, County of Rous, in the local government area of Ballina Shire Council, NSW. A map showing the site location is attached.

2. Nature of contamination affecting the site:

The EPA has found that the site is contaminated with the following substances ("the contaminants"):

- Total Petroleum Hydrocarbons (TPH);
- Benzene, Toluene, Ethyl benzene and Xylenes (BTEX).

In particular the EPA has found:

- Phase-separated hydrocarbons in on-site wells located adjacent to the southern boundary facing Pacific Highway;
- Elevated concentrations of TPH and BTEX compounds in groundwater in on-site and off-site wells located adjacent to the southern boundary; and
- Previous incidents of odour complaints from residents.

3. Nature of harm that the contaminants may cause:

The EPA has considered the matters in s.12 of the Act and for the following reasons has determined that the land is contaminated and that the contamination is significant enough to warrant regulation under the Act:

- Groundwater is contaminated with separate phase petroleum hydrocarbons containing benzene;
- Contaminated groundwater has migrated into the adjoining footpath area and may continue to migrate offsite towards residential areas and the canal; and
- A potential exists for workers and residents to become exposed to vapours.

4. Further action under the Act

The making of this declaration does not prevent the carrying out of a voluntary management of the site and any person may submit a voluntary management proposal for the site to the EPA. If the proposal satisfies the requirements of s.17 of the Act the EPA may agree not to issue a management order to the person or persons bringing the proposal.

5. Submissions invited

The public may make written submissions to the EPA on:

- Whether the EPA should issue a management order in relation to the site; or
- Any other matter concerning the site.

Submissions should be made in writing to:

Manager Contaminated Sites

Department of Environment and Climate Change

PO Box A290

Sydney South NSW 1232

or faxed to (02) 9995 5930 by not later than 12 March 2010.

Date: 18 February 2010.

NIALL JOHNSTON, Manager, Contaminated Sites, Department of Environment and Climate Change

NOTE:

Management order may follow

If management of the site or part of the site is required, the EPA may issue a management order under s.14 of the Act.

Variation/Revocation

This declaration may be amended or repealed. It remains in force until it is otherwise amended or repealed. The subsequent declaration must state the reasons for the amendment or repeal (s.44 of the Act).

Information recorded by the EPA

Section 58 of the Act requires the EPA to maintain a public record. A copy of this significantly contaminated land declaration will be included in the public record.

Information recorded by councils

Section 59 of the Act requires the EPA to give a copy of this declaration to the relevant local council. The council is then required to note on its planning certificate issued pursuant to s.149 (2) of the Environmental Planning and Assessment Act that the land is declared significantly contaminated land. The EPA is required to notify council as soon as practicable when the declaration is no longer in force and the notation on the s.149 (2) certificate is no longer required.

Relationship to other regulatory instrument

This declaration does not affect the provisions of any relevant environmental planning instruments which apply to the land or provisions of any other environmental protection legislation administered by the EPA.



Source – NSW Department of Lands SIX Viewer © <u>six.nsw.gov.au</u>

NSW Regional Centres (High resolution) – © Lands 2007

East Coast Aerial Photos (Med-High resolution) - © Lands 2006

WORKERS COMPENSATION ACT 1987 - NOTICE (Concerning indexation of WorkCover benefits)

THE WorkCover Authority of New South Wales, pursuant to section 82 of the *Workers Compensation Act 1987*, declares, by this Notice, that each of the adjustable amounts specified in Column 1 of the following Table is, on and from **1st April 2010**, to be construed as the adjusted amount specified opposite it in Column 2 of the Table.

TABLE

D G	Column 1	Column 2
Provision Specifying, or providing for, the adjustable amount	Adjustable Amount	Adjusted Amount
WORKERS COMPENSATION ACT 1987		
s.25 (1)(a)	\$425,000.00	\$449,850.00
s.25 (1)(b)	\$66.60	\$114.30
s.35	\$1,000.00	\$1,716.40
s.37 (1)(a)(i)	\$235.20	\$403.70
s.37 (1)(a)(ii) s.37 (1)(a)(iii)	\$187.10 \$170.00	\$321.10 \$291.80
	\$153.00	\$262.60
s.37 (1)(b)	\$62.00	\$106.40
s.37 (1)(c)	\$44.30	\$76.00
	\$99.10	\$170.10
	\$164.16	\$281.80
	\$230.90	\$396.30
	\$66.60	\$114.30
s.63A (3)	\$1,500.00	\$2,574.50
s.40	\$1,000.00	\$1,716.40
Sched 6 Part 4 clause 7	\$341.30	\$585.80

(Latest Index Number: 224.5)

LISA HUNT Chief Executive Officer WorkCover Authority

WORKERS COMPENSATION ACT 1987 - NOTICE

(Concerning indexation of benefits covered by Workers Compensation Act 1926)

THE WorkCover Authority of New South Wales, pursuant to Schedule 6 of the *Workers Compensation Act 1987*, declares, by this Notice, that each of the adjustable amounts specified in Column 1 of the following Table is, on and from **1st April 2010**, to be construed as the adjusted amount specified opposite it in Column 2 of the Table.

TABLE

Provision Specifying,	Column 1	Column 2
or providing for, the adjustable amount	Adjustable Amount	Adjusted Amount
WORKERS COMPENSATION ACT 1987 (re 1926 Act)		
Sched 6 Part 3 clause 2(2)	\$76,700.00	\$131,650.00
Sched 6 Part 3 clause 2(3)	\$38.30	\$65.70
Sched 6 Part 4 clause 4 (1)(b)(i)	\$44.80	\$76.90
Sched 6 Part 4 clause 4 (1)(b)(ii)	\$22.50	\$38.60
Sched 6 Part 4 clause 4A (2)(a)	\$196.00	\$336.40
Sched 6 Part 4 clause 4A (2)(b)	\$155.90	\$267.60
Sched 6 Part 4 clause 4A (2)(c)	\$141.60	\$243.00
Sched 6 Part 4 clause 4A (2)(c)	\$127.50	\$218.80

(Latest Index Number: 224.5)

LISA HUNT, Chief Executive Officer WorkCover Authority

WORKERS' COMPENSATION (DUST DISEASES) ACT 1942 - NOTICE (Concerning indexation of benefits)

THE WorkCover Authority of New South Wales, pursuant to section 82 of the *Workers Compensation Act 1987* as applied by section 8(3)(d) of the *Workers Compensation (Dust Diseases) Act 1942*, declares, by this Notice, that each of the adjustable amounts specified in Column 1 of the following Table is, on and from **1st April 2010**, to be construed as the adjusted amount specified opposite it in Column 2 of the Table.

TABLE

Provision Specifying, or providing for, the adjustable amount	Column 1 Adjustable Amount	Column 2 Adjusted Amount
WORKERS COMPENSATION (DUST DISEASES) ACT 1942		
s.8 (2B)(b)(i)	\$141,250.00	\$242,450.00
s.8 (2B)(b)(ii)	\$137.30	\$235.70
s.8 (2B)(b)(iii)	\$69.40	\$119.10

(Latest Index Number: 224.5)

LISA HUNT, Chief Executive Officer WorkCover Authority

PRIVATE ADVERTISEMENTS

COUNCIL NOTICES

CANTERBURY CITY COUNCIL

THE Council of the City of Canterbury gives notice that the lands referred to in the attached schedule are vested in the Council pursuant to the provisions of section 50 Local Government Act 1993.

SCHEDULE 1

- Lot 152, Deposited Plan 6868
 Local Government Area Canterbury
 Parish St George
 County Cumberland
- 2 Lot 1, Deposited Plan 724829 Local Government Area Canterbury Parish St George County Cumberland
- 3 Lot 1, Deposited Plan 124464 Local Government Area Canterbury Parish St George County Cumberland
- 4 Lot 87, Deposited Plan 11479 Local Government Area Canterbury Parish St George County Cumberland

[5101]

HAWKESBURY CITY COUNCIL

Roads Act 1993, Section 10

Dedication of Land as Public Road

NOTICE is hereby given that pursuant to section 10 of the Road Act 1993, Hawkesbury City Council dedicates land owned by Council, as described in the Schedule below, as public road. The subject land is situated on the Corner of Bells Road and Grose Vale Road, Grose Vale. P. JACKSON, General Manager, Hawkesbury City Council, PO Box 146, Windsor NSW 2756.

SCHEDULE

Lot 1 in Deposited Plan 1146733. [5102]

KEMPSEY SHIRE COUNCIL

Roads Act 1993, Section 10

Dedication of land as Public Road

NOTICE is hereby given that in accordance with the provisions of section 10 of the Roads Act 1993, the land held by Council as described in the Schedule below is hereby dedicated as public road. DAVID RAWLINGS, General Manager, Kempsey Shire Council, PO Box 3078, West Kempsey NSW 2440. File LA 6628, LA 14864.

SCHEDULE

All those parcels of land being Lots 1, 2 and 3, Deposited Plan 1141321, Parish of Clybucca, County of Dudley and situated on Plummers Lane at Rainbow Reach. [5103]

LISMORE CITY COUNCIL

Roads Act 1993

Land Acquisition (Just Terms Compensation) Act 1991

Notice of Compulsory Acquisition of Land

LISMORE CITY COUNCIL declares with the approval of Her Excellency the Governor that the lands described in the Schedule below, excluding any mines or deposits of minerals in the lands, are acquired by compulsory process in accordance with the provisions of the Land Acquisition (Just Terms Compensation) Act 1991 for public road. Dated at Lismore this third day of February 2010. PAUL G. O'SULLIVAN, General Manager, Lismore City Council, PO Box 23A, Lismore NSW 2480.

SCHEDULE

Lot 159, DP 755729; Lot 160, DP 755729

[5104]

PALERANG COUNCIL

Public Road Naming

NOTICE is hereby given that Palerang Council, in pursuance of section 162 of the Roads Act 1993 has approved the following new road names for gazettal:

Description

New Road Name

New road created as part of Subdivision of Lot 27, DP 243625 Casuarina Lane

PETER BASCOMB, General Manager, Palerang Council, PO Box 368, Bungendore NSW 2621. [5105]

PALERANG COUNCIL

Public Road Naming

NOTICE is hereby given that Palerang Council, in pursuance of section 162 of the Roads Act 1993 has approved the following new road names for gazettal:

Description

New Road Name

New road created as part of Subdivision of Lot 851, DP 1129595

Deniston Circuit

PETER BASCOMB, General Manager, Palerang Council, PO Box 368, Bungendore NSW 2621. [5106]

PORT STEPHENS COUNCIL

ERRATUM

Roads Act 1993, Section 162 (1)

Naming of Roads

THE notice published in the *Government Gazette* dated 19 February 2010, folio 990, under Port Stephens Council – Naming of Roads – inadvertently showed in the description AT BOAT HARBOUR it should have read AT TAYLORS BEACH and this notice is to correct that.

Council contact Cliff Johnson telephone (02) 4980 0265. P. GESLING, General Manager, PO Box 42, Raymond Terrace NSW 2324. Council file PSC2009-08544. [5107]

RICHMOND VALLEY COUNCIL

Roads Act 1993

Land Acquisition (Just Terms Compensation) Act 1991

Notice of Compulsory Acquisition of Land

RICHMOND VALLEY COUNCIL declares with the approval of Her Excellency the Governor that the lands described in the Schedule below, excluding mines and minerals in the lands, are acquired by compulsory process in accordance with the provisions of the Land Acquisition (Just Terms Compensation) Act 1991 for the purpose of a road.

Dated at Casino this 26th day of February 2010. BRIAN WILKINSON, General Manager, Richmond Valley Council, Locked Bag 10, Casino NSW 2470.

SCHEDULE

Lot 1, DP 1136189; Lot 2, DP 1136189; Lot 3, DP 1136189 [5108]

WOOLLAHRA MUNICIPAL COUNCIL

Notification of Vesting of Drainage Reserve

IN accordance with section 50 (4) of the Local Government Act 1993, Woollahra Municipal Council gives notice that the land is vested in it.

Descriptions

Part of the residue land comprised in Certificate of Title Volume 4181, Folio 182 comprising Lot 14 in Deposited Plan 15968 at Wiston Gardens, Double Bay, Parish of Alexandria and County of Cumberland.

Note: (1) On publication of this notice, the land will be held by Woollahra Municipal Council for drainage purposes.

Dated: 17 February 2010. GARY JAMES, General Manager, Woollahra Municipal Council, PO Box 61, Double Bay NSW 1360. [5109]

ESTATE NOTICES

NOTICE of intended distribution of estate. - Any person having any claim upon the estate of LATHLEEN JOSE HUMPHREY, formerly of Kirribilli but late of Mosman, in the State of New South Wales, retired, who died on 13 November 2009, must send particulars of the claim to the executrix, Anne Sinclair McLean, care of Mervyn Finlay, Thorburn & Marshall, Solicitors, Level 2, 225 Macquarie Street, Sydney NSW 2000, within 31 days from publication of this notice. After that time and after six months from the date of death of the deceased the assets of the estate may be conveyed and distributed having regard only to the claims of which at the time of conveyance or distribution the executrix has notice. Probate was granted in New South Wales on 8 February 2010. MERVYN FINLAY, THORBURN & MARSHALL, Solicitors, Level 2, 225 Macquarie Street, Sydney NSW 2000, tel.: (02) 9223 6544. Reference: DLT:24009. [5110]

COMPANY NOTICES

NOTICE of meeting of members. – BARDA CONSULTING PTY LIMITED, ACN 002 814 726 (in liquidation). – In the matter of the Corporations Act 2001 and in the matter of Barda Consulting Pty. Limited ACN 002 814 726 – Notice is hereby given that a general meeting of the above mentioned company, duly convened and held on 17 February 2010, the following special resolution was duly passed: "That the company be wound up voluntarily". Mr. John Wallis Friedland of Heman, Friedland and Associates, Chartered Accountants, was appointed Liquidator of the company. Dated this 18 February 2010. JOHN WALLIS FRIEDLAND, Heman Friedland & Associates, Chartered Accountants, Suite 4, Level 2, 11 Albany Street, St Leonards NSW, tel.: 9436 0137, fax.: 9436 0157.

Authorised to be printed DENIS H. HELM, Government Printer.

ISSN 0155-6320