

Government Gazette

NEW SOUTH WALES

Number 108 Friday, 27 August 2010

Published under authority by Government Advertising

LEGISLATION

Online notification of the making of statutory instruments

Week beginning 16 August 2010

THE following instruments were officially notified on the NSW legislation website (www.legislation.nsw.gov.au) on the dates indicated:

Proclamations commencing Acts

Food Amendment (Beef Labelling) Act 2009 No 120 (2010-462) — published LW 20 August 2010

Regulations and other statutory instruments

Children and Young Persons (Care and Protection) (Child Employment) Regulation 2010 (2010-441) — published LW 20 August 2010

Crimes (Interstate Transfer of Community Based Sentences) Regulation 2010 (2010-443) — published LW 20 August 2010

Crimes Regulation 2010 (2010-442) — published LW 20 August 2010

Exhibited Animals Protection Regulation 2010 (2010-444) — published LW 20 August 2010

Food Amendment (Beef Labelling) Regulation 2010 (2010-463) — published LW 20 August 2010

Library Regulation 2010 (2010-445) — published LW 20 August 2010

Property (Relationships) Regulation 2010 (2010-446) — published LW 20 August 2010

Public Sector Employment and Management (General Counsel of DPC) Order 2010 (2010-447) — published LW 20 August 2010

Public Sector Employment and Management (Goods and Services) Regulation 2010 (2010-448) — published LW 20 August 2010

Road Transport (Vehicle Registration) Amendment (Number-Plates) Regulation 2010 (2010-449) — published LW 20 August 2010

State Records Regulation 2010 (2010-450) — published LW 20 August 2010

Stock Foods Regulation 2010 (2010-451) — published LW 20 August 2010

Stock Medicines Regulation 2010 (2010-452) — published LW 20 August 2010

Sydney Opera House Trust By-law 2010 (2010-453) — published LW 20 August 2010

Trustee Regulation 2010 (2010-454) — published LW 20 August 2010

Wool, Hide and Skin Dealers Regulation 2010 (2010-455) — published LW 20 August 2010

Environmental Planning Instruments

Burwood Local Environmental Plan No 72 (2010-456) — published LW 20 August 2010

Byron Local Environmental Plan 1988 (Amendment No 139) (2010-457) — published LW 20 August 2010 Great Lakes Local Environmental Plan 1996 (Amendment No 59) (2010-458) — published LW 20 August 2010

Great Lakes Local Environmental Plan 1996 (Amendment No 76) (2010-459) — published LW 20 August 2010

Kiama Local Environmental Plan 1996 (Amendment No 65) (2010-460) — published LW 20 August 2010 Wollongong Local Environmental Plan 2009 (Amendment No 3) (2010-461) — published LW 20 August 2010

OFFICIAL NOTICES

Appointments

ABORIGINAL LAND RIGHTS ACT 1983

Notice

I, the Honourable Paul Lynch MP, Minister for Aboriginal Affairs, following approval by the New South Wales Aboriginal Land Council, do, by this notice pursuant to section 231(2) of the Aboriginal Land Rights Act 1983 (the Act) extend the appointment of Mr Andrew Bowcher as administrator to the Wilcannia Local Aboriginal Land Council for a period of six (6) calendar months, from 26 August 2010 to 25 February 2011. During the period of his appointment, the administrator will have all of the functions of the Wilcannia Local Aboriginal Land Council and any other duties as specified by the instrument of appointment. The administrator's remuneration and expenses are not to exceed \$90 000 excluding GST without the prior approval of NSWALC. The administrator's remuneration may include fees payable for the services of other personnel within the administrator's firm who provide services as agents of the administrator.

Signed and sealed this 24th day of August 2010.

PAUL LYNCH, M.P., Minister for Aboriginal Affairs GOD SAVE THE QUEEN

CRIMES (ADMINISTRATION OF SENTENCES) ACT 1999

State Parole Authority

Re-appointment of Community Member

HER Excellency the Governor, with the advice of the Executive Council and pursuant to the Crimes (Administration of Sentences) Act 1999, has approved the re-appointment of Mr Kenneth Edward Moroney AO, APM as a community member of the State Parole Authority for a period of three (3) years on and from 19 September 2010 until 18 September 2013.

The Hon. PHILLIP COSTA, M.P., Minister for Water Minister for Corrective Services

Department of Industry and Investment

MINE HEALTH AND SAFETY ACT 2004

Instrument of delegation by Chief Inspector

I, ROBERT WILLIAM REGAN, Chief Inspector under the Mine Health and Safety Act 2004 ("the Act") pursuant to section 183 of the Act, hereby delegate all the functions of the Chief Inspector referred to in section 130 of the Act to Mark Lewis Stephens for the period from midnight Friday, 3 September 2010 to midnight Monday, 4 October 2010.

Dated this 25th day of August 2010.

ROBERT REGAN, Chief Inspector Department of Industry and Investment

MINERAL RESOURCES

NOTICE is given that the following applications have been received:

EXPLORATION LICENCE APPLICATIONS

(T10-0175)

No. 4043, THOMSON RESOURCES LTD (ACN 138 358 728), area of 100 units, for Group 1, dated 9 August 2010. (Cobar Mining Division).

(T10-0176)

No. 4044, THOMSON RESOURCES LTD (ACN 138 358 728), area of 100 units, for Group 1, dated 9 August 2010. (Cobar Mining Division).

(T10-0177)

No. 4045, PMR1 PTY LTD (ACN 145 210 528), area of 35 units, for Group 1, dated 12 August 2010. (Armidale Mining Division).

(T10-0178)

No. 4046, PLATINA RESOURCES LIMITED (ACN 119 007 939), area of 26 units, for Group 1, dated 13 August 2010. (Orange Mining Division).

(T10-0179)

No. 4047, GEOCENTRIC EXPLORATION PTY LTD (ACN 097 559 067), area of 43 units, for Group 1, dated 15 August 2010. (Wagga Wagga Mining Division).

(T10-0180)

No. 4048, GEOCENTRIC EXPLORATION PTY LTD (ACN 097 559 067), area of 10 units, for Group 1, dated 15 August 2010. (Wagga Wagga Mining Division).

(T10-0181)

No. 4049, PANGAEA MINERALS PTY LIMITED (ACN 120 631 316), area of 71 units, for Group 6, dated 13 August 2010. (Inverell Mining Division).

(T10-0182)

No. 4050, ICON RESOURCES LTD (ACN 115 009 106), area of 32 units, for Group 1, dated 17 August 2010. (Armidale Mining Division).

(T10-0183)

No. 4051, ICON RESOURCES LTD (ACN 115 009 106), area of 47 units, for Group 1, dated 17 August 2010. (Armidale Mining Division).

(T10-0185)

No. 4053, URALLA GOLD PTY LTD (ACN 145 956 412), area of 100 units, for Group 1, dated 24 August 2010. (Inverell Mining Division).

MINING LEASE APPLICATIONS

(T10-0154)

No. 355, BIG ISLAND MINING PTY LTD (ACN 112 787 470), area of about 317 hectares, to mine for copper, gold and silver, dated 14 July 2010. (Sydney Mining Division).

(Z10-5336)

No. 357, RAVENSWORTH OPERATIONS PTY LIMITED (ACN 098 937 761), area of about 441 hectares, to mine for coal, dated 4 August 2010. (Singleton Mining Division).

(T10-0014)

No. 359, GLOUCESTER COAL LTD (ACN 008 881 712) and CIM STRATFORD PTY LTD (ACN 070 387 914), area of about 180.3 hectares, to mine for coal, dated 11 August 2010. (Singleton Mining Division).

PAUL McLEAY, M.P., Minister for Mineral Resources

NOTICE is given that the following applications have been granted:

EXPLORATION LICENCE APPLICATIONS

(T09-0163)

No. 3768, now Exploration Licence No. 7581, MMG AUSTRALIA LIMITED (ACN 004 074 962), County of Mouramba, Map Sheet (8133), area of 18 units, for Group 1, dated 21 July 2010, for a term until 21 July 2012.

(T09-0223)

No. 3837, now Exploration Licence No. 7589, CENTIUS GOLD LIMITED (ACN 140 475 921), County of Bland, Map Sheets (8429, 8430), area of 74 units, for Group 1, dated 4 August 2010, for a term until 4 August 2012.

(T09-0227)

No. 3841, now Exploration Licence No. 7590, CENTIUS GOLD LIMITED (ACN 140 475 921), Counties of Forbes and Gipps, Map Sheets (8430, 8530), area of 99 units, for Group 1, dated 4 August 2010, for a term until 4 August 2012.

(T09-0228)

No. 3842, now Exploration Licence No. 7591, CENTIUS GOLD LIMITED (ACN 140 475 921), Counties of Ashburnham and Forbes, Map Sheets (8431, 8531), area of 90 units, for Group 1, dated 4 August 2010, for a term until 4 August 2012.

(T09-0229)

No. 3843, now Exploration Licence No. 7592, CENTIUS GOLD LIMITED (ACN 140 475 921), Counties of Roxburgh and Wellington, Map Sheets (8731, 8732, 8831, 8832), area of 97 units, for Group 1, dated 4 August 2010, for a term until 4 August 2012.

(T09-0240)

No. 3854, now Exploration Licence No. 7580, MMG AUSTRALIA LIMITED (ACN 004 074 962), Counties of Cunningham and Kennedy, Map Sheets (8432, 8433), area of 127 units, for Group 1, dated 21 July 2010, for a term until 21 July 2012.

(T10-0039)

No. 3864, now Exploration Licence No. 7582, CENTRAL WEST GOLD NL (ACN 003 078 591), County of Georgiana, Map Sheets (8729, 8730, 8830), area of 93 units, for Group 1, dated 23 July 2010, for a term until 23 July 2012.

(T09-0294)

No. 3888, now Exploration Licence No. 7583, ALKANE RESOURCES LTD (ACN 000 689 216), County of Georgiana, Map Sheets (8729, 8730), area of 39 units, for Group 1, dated 23 July 2010, for a term until 23 July 2012.

(T10-0053)

No. 3923, now Exploration Licence No. 7587, C. J. HUGHES and W. S. HUGHES, Counties of Cooper, Dowling and Gipps, Map Sheet (8230), area of 50 units, for Group 1, dated 4 August 2010, for a term until 4 August 2012.

(T10-0056)

No. 3926, now Exploration Licence No. 7586, BLIGH RESOURCES LIMITED (ACN 130 964 162), County of Inglis, Map Sheets (9135, 9136), area of 82 units, for Group 1, dated 30 July 2010, for a term until 30 July 2012.

(T10-0057)

No. 3927, now Exploration Licence No. 7585, BLIGH RESOURCES LIMITED (ACN 130 964 162), Counties of Darling and Inglis, Map Sheets (9036, 9136), area of 91 units, for Group 1, dated 30 July 2010, for a term until 30 July 2012.

(T10-0058)

No. 3928, now Exploration Licence No. 7584, BLIGH RESOURCES LIMITED (ACN 130 964 162), Counties of Darling and Inglis, Map Sheets (9036, 9136), area of 94 units, for Group 1, dated 30 July 2010, for a term until 30 July 2012.

(T10-0067)

No. 3936, now Exploration Licence No. 7588, MINOTAUR OPERATIONS PTY LTD (ACN 108 925 284), Counties of Gordon and Lincoln, Map Sheets (8632, 8633), area of 101 units, for Group 1, dated 4 August 2010, for a term until 4 August 2012.

(T10-0006)

No. 3956, now Exploration Licence No. 7579, ELLEMBY RESOURCES PTY LTD (ACN 069 359 011), County of Northumberland, Map Sheet (9132), area of 333 hectares, for Group 9, dated 22 July 2010, for a term until 22 July 2013.

PAUL McLEAY, M.P., Minister for Mineral Resources

NOTICE is given that the following applications have been withdrawn:

EXPLORATION LICENCE APPLICATIONS

(T10-0136)

No. 4006, REYNARD AUSTRALIA PTY LTD (ACN 058 856 796), County of Hardinge, Map Sheet (9137). Withdrawal took effect on 17 August 2010.

(T10-0180)

No. 4048, GEOCENTRIC EXPLORATION PTY LTD (ACN 097 559 067), County of Wynyard, Map Sheet (8427). Withdrawal took effect on 24 August 2010.

PAUL McLEAY, M.P., Minister for Mineral Resources

NOTICE is given that the following applications for renewal have been received:

(T10-5535)

Authorisation No. 176, MUSWELLBROOK COAL COMPANY LTD (ACN 000 009 521), area of 1500 hectares. Application for renewal received 11 August 2010.

(Z10-5808)

Exploration Licence No. 4699, WHITEHAVEN COAL MINING LIMITED (ACN 086 426 253), area of 3126 hectares. Application for renewal received 23 August 2010.

(T00-0056)

Exploration Licence No. 5785, COBAR OPERATIONS PTY LTD (ACN 103 555 853), area of 264 units. Application for renewal received 19 August 2010.

(T02-0093)

Exploration Licence No. 5997, STRAITS (HILLGROVE) GOLD PTY LTD (ACN 102 660 506), area of 13 units. Application for renewal received 20 August 2010.

(T02-0047)

Exploration Licence No. 6003, BIG ISLAND MINING PTY LTD (ACN 112 787 470), area of 29 units. Application for renewal received 19 August 2010.

(T03-0009)

Exploration Licence No. 6292, GOLDEN CROSS OPERATIONS PTY LTD (ACN 050 212 827), area of 26 units. Application for renewal received 11 August 2010.

(Z04-0515)

Exploration Licence No. 6295, COMET RESOURCES LIMITED (ACN 060 628 202), area of 4 units. Application for renewal received 17 August 2010.

(Z04-0501)

Exploration Licence No. 6302, COBAR CONSOLIDATED RESOURCES LIMITED (ACN 118 684 576), area of 192 units. Application for renewal received 20 August 2010.

(Z04-0523)

Exploration Licence No. 6304, Donald John PERKIN and MINEXCHANGE PROPRIETARY LIMITED (ACN 086 042 524), area of 49 units. Application for renewal received 20 August 2010.

(Z04-0525)

Exploration Licence No. 6305, Donald John PERKIN and MINEXCHANGE PROPRIETARY LIMITED (ACN 086 042 524), area of 14 units. Application for renewal received 20 August 2010.

(T03-0893)

Exploration Licence No. 6309, AUGUR RESOURCES LTD (ACN 106 879 690), area of 50 units. Application for renewal received 23 August 2010.

(T03-0899)

Exploration Licence No. 6311, AUGUR RESOURCES LTD (ACN 106 879 690), area of 49 units. Application for renewal received 16 August 2010.

(T03-0902)

Exploration Licence No. 6312, AUGUR RESOURCES LTD (ACN 106 879 690), area of 46 units. Application for renewal received 23 August 2010.

(T04-0051)

Exploration Licence No. 6321, COMET RESOURCES LIMITED (ACN 060 628 202), area of 20 units. Application for renewal received 24 August 2010.

(Z06-0071)

Exploration Licence No. 6618, ICON RESOURCES LTD (ACN 115 009 106), area of 14 units. Application for renewal received 29 July 2010.

(Z06-0073)

Exploration Licence No. 6620, ICON RESOURCES LTD (ACN 115 009 106), area of 9 units. Application for renewal received 29 July 2010.

(Z06-0066)

Exploration Licence No. 6627, OROYA MINING LIMITED (ACN 009 146 794), area of 30 units. Application for renewal received 6 August 2010.

(Z06-0067)

Exploration Licence No. 6628, OROYA MINING LIMITED (ACN 009 146 794), area of 44 units. Application for renewal received 6 August 2010.

(Z06-0068)

Exploration Licence No. 6629, OROYA MINING LIMITED (ACN 009 146 794), area of 37 units. Application for renewal received 6 August 2010.

(Z06-4076)

Exploration Licence No. 6638, BEMAX RESOURCES LIMITED (ACN 009 247 858), area of 70 units. Application for renewal received 24 August 2010.

(Z06-0232)

Exploration Licence No. 6656, MINCOR COPPER PTY LTD (ACN 120 024 777), area of 42 units. Application for renewal received 23 August 2010.

(Z07-0128)

Exploration Licence No. 6873, ELEPHANT MINES PTY LIMITED (ACN 097 799 025), area of 9 units. Application for renewal received 5 August 2010.

(T07-0578)

Exploration Licence No. 7186, WARATAH COAL PTY LTD (ACN 114 165 669), area of 4616 hectares. Application for renewal received 4 August 2010.

(Z07-0345)

Exploration Licence No. 7189, TASMAN GOLDFIELDS NSW PTY LTD (ACN 124 228 473), area of 9 units. Application for renewal received 13 August 2010.

(Z07-0346)

Exploration Licence No. 7190, TASMAN GOLDFIELDS NSW PTY LTD (ACN 124 228 473), area of 20 units. Application for renewal received 13 August 2010.

(T08-0029)

Exploration Licence No. 7192, QUIDONG MINERALS PTY LTD (ACN 121 671 323), area of 33 units. Application for renewal received 20 August 2010.

(T08-0097)

Exploration Licence No. 7198, CLANCY EXPLORATION LIMITED (ACN 105 578 756), area of 16 units. Application for renewal received 5 August 2010.

(T08-0098)

Exploration Licence No. 7199, CLANCY EXPLORATION LIMITED (ACN 105 578 756), area of 12 units. Application for renewal received 11 August 2010.

(T07-0502)

Exploration Licence No. 7206, IMPERIAL GOLD 1 PTY LTD (ACN 131 379 096), area of 16 units. Application for renewal received 19 August 2010.

(T07-0502)

Exploration Licence No. 7207, IMPERIAL GOLD 2 PTY LTD (ACN 131 379 103), area of 44 units. Application for renewal received 19 August 2010.

(T08-0111)

Exploration Licence No. 7215, GOLD AND COPPER RESOURCES PTY LIMITED (ACN 124 534 863), area of 1 units. Application for renewal received 19 August 2010.

(Z10-5449)

Coal Lease No. 365 (Act 1973), WAMBO COAL PTY LIMITED (ACN 000 668 057), area of 530.6 hectares. Application for renewal received 10 August 2010.

PAUL McLEAY, M.P., Minister for Mineral Resources

RENEWAL OF CERTAIN AUTHORITIES

NOTICE is given that the following authorities have been renewed:

(C90-0891)

Authorisation No. 437, MT ARTHUR COAL PTY LIMITED (ACN 000 181 902), County of Durham, Map Sheet (9033), area of 136 hectares, for a further term until 4 March 2015. Renewal effective on and from 17 August 2010.

(Z09-8391)

Exploration Licence No. 5692, DOWMILL PTY LIMITED (ACN 002 329 615), NOSEBI MINING & MANAGEMENT PTY LTD (ACN 002 516 109) and UNIVERSAL RESOURCES LIMITED (ACN 090 468 018), County of Murray, Map Sheet (8726), area of 8 units, for a further term until 6 February 2012. Renewal effective on and from 5 August 2010.

(Z08-0845)

Exploration Licence No. 5697, CAPITAL MINING LIMITED (ACN 104 551 171), County of Beresford, Map Sheet (8725), area of 24 units, for a further term until 8 March 2012. Renewal effective on and from 3 August 2010.

(T01-0154)

Exploration Licence No. 5920, SILVER STANDARD AUSTRALIA PTY LIMITED (ACN 009 250 051), Counties of Phillip and Roxburgh, Map Sheet (8832), area of 32 units,

for a further term until 29 January 2012. Renewal effective on and from 18 August 2010.

(Z08-4598)

Exploration Licence No. 5958, RIMFIRE PACIFIC MINING NL (ACN 006 911 744), Counties of Menindee and Yancowinna, Map Sheets (7133, 7134), area of 74 units, for a further term until 23 June 2011. Renewal effective on and from 30 July 2010.

(T02-0363)

Exploration Licence No. 6040, GOLD AND COPPER RESOURCES PTY LIMITED (ACN 124 534 863), County of Bathurst, Map Sheet (8731), area of 29 units, for a further term until 31 January 2012. Renewal effective on and from 13 August 2010.

(T03-0035)

Exploration Licence No. 6132, PLATSEARCH NL (ACN 003 254 395), EAGLEHAWK GEOLOGICAL CONSULTING PTY LTD (ACN 061 324 454) and TRIAKO RESOURCES PTY LTD (ACN 008 498 119), County of Yancowinna, Map Sheets (7134, 7234), area of 43 units, for a further term until 30 September 2011. Renewal effective on and from 6 August 2010.

(T03-0087)

Exploration Licence No. 6155, TRIAKO RESOURCES PTY LTD (ACN 008 498 119), County of Mouramba, Map Sheet (8033), area of 6 units, for a further term until 16 November 2011. Renewal effective on and from 23 July 2010.

(T03-1001)

Exploration Licence No. 6224, RAPTOR MINERALS LIMITED (ACN 101 168 343), Counties of Killara and Landsborough, Map Sheet (7736), area of 40 units, for a further term until 4 April 2012. Renewal effective on and from 5 August 2010.

(T03-1008)

Exploration Licence No. 6226, DEFIANCE RESOURCES LTD (ACN 119 700 220), Counties of Cunningham and Kennedy, Map Sheet (8432), area of 61 units, for a further term until 5 April 2012. Renewal effective on and from 12 August 2010.

(T03-0878)

Exploration Licence No. 6249, GUM RIDGE MINING PTY LIMITED (ACN 108 530 650), County of Ashburnham, Map Sheet (8631), area of 4 units, for a further term until 31 January 2012. Renewal effective on and from 12 August 2010.

(T03-0877)

Exploration Licence No. 6268, SAMS REEF MINING PTY LIMITED (ACN 108 530 712), Counties of Ashburnham and Bathurst, Map Sheets (8630, 8631), area of 60 units, for a further term until 31 January 2012. Renewal effective on and from 16 August 2010.

(T03-0880)

Exploration Licence No. 6315, BLUE JACKET MINING PTY LIMITED (ACN 109 556 247), Counties of Bathurst and Georgiana, Map Sheet (8730), area of 58 units, for a further term until 31 January 2012. Renewal effective on and from 16 August 2010.

(Z04-0605)

Exploration Licence No. 6377, COLUMBINE RESOURCES PTY LTD (ACN 110 711 656), Counties of Ashburnham and Bathurst, Map Sheets (8630, 8631), area of 32 units, for a further term until 31 January 2012. Renewal effective on and from 12 August 2010.

(Z04-0606)

Exploration Licence No. 6378, COLUMBINE RESOURCES PTY LTD (ACN 110 711 656), Counties of Bathurst and Georgiana, Map Sheets (8730, 8731), area of 39 units, for a further term until 31 January 2012. Renewal effective on and from 12 August 2010.

(Z05-0167)

Exploration Licence No. 6425, LADY BURBETT MINING PTY LIMITED (ACN 109 556 158), Counties of Ashburnham and Wellington, Map Sheet (8631), area of 10 units, for a further term until 31 January 2012. Renewal effective on and from 16 August 2010.

(Z05-0212)

Exploration Licence No. 6456, TOM'S WATERHOLE PTY LIMITED (ACN 111 557 807), County of Ashburnham, Map Sheet (8631), area of 9 units, for a further term until 31 January 2012. Renewal effective on and from 16 August 2010.

(Z05-0187)

Exploration Licence No. 6463, REPUBLIC GOLD LIMITED (ACN 106 399 311) and ASTOR CONSULTANTS PTY LIMITED (ACN 001 787 524), County of Georgiana, Map Sheets (8829, 8830), area of 28 units, for a further term until 5 September 2011. Renewal effective on and from 12 August 2010.

(Z05-0191)

Exploration Licence No. 6466, GOLD AND COPPER RESOURCES PTY LIMITED (ACN 124 534 863), Counties of Ashburnham and Bathurst, Map Sheets (8630, 8631), area of 148 units, for a further term until 31 January 2012. Renewal effective on and from 13 August 2010.

(Z05-0238)

Exploration Licence No. 6481, GOSLING CREEK PTY. LIMITED (ACN 115 351 981), County of Bathurst, Map Sheet (8731), area of 13 units, for a further term until 31 January 2012. Renewal effective on and from 16 August 2010.

(Z05-0243)

Exploration Licence No. 6482, COBAR CONSOLIDATED RESOURCES LIMITED (ACN 118 684 576), Counties of Booroondarra, Mouramba and Robinson, Map Sheets (7934, 8033, 8034), area of 146 units, for a further term until 17 November 2011. Renewal effective on and from 4 August 2010.

(Z05-0246)

Exploration Licence No. 6501, ISOKIND PTY LIMITED (ACN 081 732 498), County of Mouramba, Map Sheet (8134), area of 18 units, for a further term until 4 January 2012. Renewal effective on and from 23 August 2010.

(Z05-0268)

Exploration Licence No. 6529, GUM RIDGE MINING PTY LIMITED (ACN 108 530 650), County of Ashburnham, Map Sheet (8631), area of 3 units, for a further term until 31 January 2012. Renewal effective on and from 12 August 2010.

(Z05-0291)

Exploration Licence No. 6562, GUM RIDGE MINING PTY LIMITED (ACN 108 530 650), Counties of Ashburnham and Bathurst, Map Sheets (8631, 8731), area of 5 units, for a further term until 31 January 2012. Renewal effective on and from 12 August 2010.

(Z06-0092)

Exploration Licence No. 6588, GOLD AND COPPER RESOURCES PTY LIMITED (ACN 124 534 863), Counties of Ashburnham, Bathurst and Wellington, Map Sheets (8631, 8731), area of 24 units, for a further term until 31 January 2012. Renewal effective on and from 13 August 2010.

(Z06-0056)

Exploration Licence No. 6674, GUM RIDGE MINING PTY LIMITED (ACN 108 530 650), Counties of Bathurst and Wellington, Map Sheets (8631, 8731), area of 46 units, for a further term until 31 January 2012. Renewal effective on and from 12 August 2010.

(Z06-4092)

Exploration Licence No. 6751, DRYSDALE RESOURCES PTY LTD (ACN 120 922 161), Counties of Cowper, Robinson and Yanda, Map Sheets (8035, 8135), area of 100 units, for a further term until 17 April 2011. Renewal effective on and from 4 August 2010.

(Z07-0127)

Exploration Licence No. 6887, REVEAL RESOURCES PTY LIMITED (ACN 120 095 141), County of Canbelego, Map Sheet (8235), area of 23 units, for a further term until 24 September 2011. Renewal effective on and from 23 July 2010.

(Z06-4194)

Exploration Licence No. 6907, ACTWAY PTY LIMITED (ACN 090 165 174), County of Blaxland, Map Sheet (8032), area of 46 units, for a further term until 11 October 2011. Renewal effective on and from 23 August 2010.

(Z07-0147)

Exploration Licence No. 6913, CLANCY EXPLORATION LIMITED (ACN 105 578 756), County of Narromine, Map Sheets (8433, 8533), area of 84 units, for a further term until 18 October 2011. Renewal effective on and from 23 July 2010.

(Z07-0119)

Exploration Licence No. 6937, CLANCY EXPLORATION LIMITED (ACN 105 578 756), County of Gipps, Map Sheet (8430), area of 28 units, for a further term until 8 November 2011. Renewal effective on and from 23 July 2010.

(Z07-0334)

Exploration Licence No. 6952, PLATSEARCH NL (ACN 003 254 395) and EASTERN IRON LIMITED (ACN 126 678 037), County of Cunningham, Map Sheets (8231, 8232), area of 69 units, for a further term until 30 November 2011. Renewal effective on and from 18 August 2010.

(Z07-0335)

Exploration Licence No. 6953, PLATSEARCH NL (ACN 003 254 395) and EASTERN IRON LIMITED (ACN 126 678 037), Counties of Cowper, Robinson and Yanda, Map Sheets (8035, 8135), area of 64 units, for a further term until 30 November 2011. Renewal effective on and from 18 August 2010.

(Z07-0336)

Exploration Licence No. 6954, PLATSEARCH NL (ACN 003 254 395) and EASTERN IRON LIMITED (ACN 126 678 037), Counties of Canbelego and Cowper, Map Sheets (8135, 8235), area of 100 units, for a further term until 30 November 2011. Renewal effective on and from 18 August 2010.

(Z07-0329)

Exploration Licence No. 6955, SULTAN CORPORATION LIMITED (ACN 061 219 985), County of Georgiana, Map Sheet (8729), area of 26 units, for a further term until 29 November 2011. Renewal effective on and from 5 August 2010.

(Z07-0337)

Exploration Licence No. 6956, PLATSEARCH NL (ACN 003 254 395) and EASTERN IRON LIMITED (ACN 126 678 037), County of Cowper, Map Sheets (8136, 8236), area of 76 units, for a further term until 30 November 2011. Renewal effective on and from 18 August 2010.

(Z07-0338)

Exploration Licence No. 6957, PLATSEARCH NL (ACN 003 254 395) and EASTERN IRON LIMITED (ACN 126 678 037), County of Robinson, Map Sheets (7935, 8035), area of 73 units, for a further term until 30 November 2011. Renewal effective on and from 18 August 2010.

(Z07-0339)

Exploration Licence No. 6958, PLATSEARCH NL (ACN 003 254 395) and EASTERN IRON LIMITED (ACN 126 678 037), County of Robinson, Map Sheet (8034), area of 65 units, for a further term until 30 November 2011. Renewal effective on and from 18 August 2010.

(Z07-0340)

Exploration Licence No. 6959, PLATSEARCH NL (ACN 003 254 395) and EASTERN IRON LIMITED (ACN 126 678 037), Counties of Mouramba and Robinson, Map Sheets (8034, 8134), area of 48 units, for a further term until 30 November 2011. Renewal effective on and from 18 August 2010.

(Z07-0341)

Exploration Licence No. 6960, PLATSEARCH NL (ACN 003 254 395) and EASTERN IRON LIMITED (ACN 126 678 037), County of Mouramba, Map Sheets (8033, 8034, 8133, 8134), area of 71 units, for a further term until 30 November 2011. Renewal effective on and from 18 August 2010.

(Z07-0342)

Exploration Licence No. 6961, PLATSEARCH NL (ACN 003 254 395) and EASTERN IRON LIMITED (ACN 126 678 037), County of Blaxland, Map Sheets (8031, 8032), area of 89 units, for a further term until 30 November 2011. Renewal effective on and from 18 August 2010.

(Z07-0343)

Exploration Licence No. 6962, PLATSEARCH NL (ACN 003 254 395) and EASTERN IRON LIMITED (ACN 126 678 037), Counties of Blaxland and Cunningham, Map Sheets (8131, 8132, 8231, 8232), area of 52 units, for a further term until 30 November 2011. Renewal effective on and from 18 August 2010.

(Z07-0195)

Exploration Licence No. 7036, ICARUS MINES PTY LTD (ACN 140 149 515), County of Gordon, Map Sheet (8632), area of 134 units, for a further term until 24 January 2012. Renewal effective on and from 23 July 2010.

(Z07-0200)

Exploration Licence No. 7041, ICARUS MINES PTY LTD (ACN 140 149 515), Counties of Flinders and Oxley, Map Sheets (8234, 8334), area of 89 units, for a further term until 24 January 2012. Renewal effective on and from 23 July 2010.

(Z07-0252)

Exploration Licence No. 7045, ICARUS MINES PTY LTD (ACN 140 149 515), County of Gipps, Map Sheets (8330, 8331), area of 110 units, for a further term until 24 January 2012. Renewal effective on and from 23 July 2010.

(Z07-0243)

Exploration Licence No. 7046, ICARUS MINES PTY LTD (ACN 140 149 515), Counties of Menindee and Windeyer, Map Sheet (7132), area of 204 units, for a further term until 25 January 2012. Renewal effective on and from 5 August 2010.

(Z06-0129)

Exploration Licence No. 7052, GOLD AND COPPER RESOURCES PTY LIMITED (ACN 124 534 863), Counties of Bathurst and Wellington, Map Sheet (8731), area of 11 units, for a further term until 31 January 2012. Renewal effective on and from 13 August 2010.

(T07-0496)

Exploration Licence No. 7066, KOKONG HOLDINGS PTY LTD (ACN 008 622 348), County of Clarke, Map Sheets (9336, 9337), area of 50 units, for a further term until 5 February 2012. Renewal effective on and from 5 August 2010.

(Z07-0262)

Exploration Licence No. 7082, ICARUS MINES PTY LTD (ACN 140 149 515), County of Cowper, Map Sheet (8137), area of 75 units, for a further term until 19 February 2012. Renewal effective on and from 23 July 2010.

(T07-0495)

Exploration Licence No. 7084, MACQUARIE MARBLE AND LIME PTY LTD (ACN 128 300 658), County of Macquarie, Map Sheet (9435), area of 4 units, for a further term until 19 February 2012. Renewal effective on and from 5 August 2010.

(T07-0505)

Exploration Licence No. 7098, AUSGOLD EXPLORATION PTY LTD (ACN 078 093 606), County of Evelyn, Map Sheets (7237, 7238), area of 149 units, for a further term until 11 March 2012. Renewal effective on and from 6 August 2010.

(T07-0507)

Exploration Licence No. 7100, AUSGOLD EXPLORATION PTY LTD (ACN 078 093 606), County of Evelyn, Map Sheets (7237, 7238), area of 117 units, for a further term until 11 March 2012. Renewal effective on and from 6 August 2010.

(T07-0515)

Exploration Licence No. 7102, AUSGOLD EXPLORATION PTY LTD (ACN 078 093 606), County of Yungnulgra, Map Sheet (7435), area of 38 units, for a further term until 11 March 2012. Renewal effective on and from 4 August 2010.

(Z07-0387)

Exploration Licence No. 7130, GOLD AND COPPER RESOURCES PTY LIMITED (ACN 124 534 863), Counties of Ashburnham and Bathurst, Map Sheets (8630, 8631), area of 66 units, for a further term until 31 January 2012. Renewal effective on and from 13 August 2010.

(Z04-2654)

Mining Lease No. 1493 (Act 1992), Barry James DOBBS and Karen Mary DOBBS, Parish of Wallangulla, County of Finch, Map Sheet (8439-2-S), area of 9920 square metres, for a further term until 11 September 2011. Renewal effective on and from 22 July 2010.

PAUL McLEAY, M.P., Minister for Mineral Resources

CANCELLATION OF AUTHORITY AT REQUEST OF HOLDER

NOTICE is given that the following authority has been cancelled:

(C00-0507)

Mining Lease No. 1489 (Act 1992), COAL & ALLIED OPERATIONS PTY LTD (ACN 000 023 656), Parish of Lemington, County of Hunter, Map Sheet (9032-1-N), area of 60.74 hectares. Cancellation took effect on 24 August 2010.

PAUL McLEAY, M.P., Minister for Mineral Resources

PART CANCELLATIONS

NOTICE is given that the following authorities have been cancelled in part:

(T09-0096)

Exploration Licence No. 7390, GOLDEN CROSS OPERATIONS PTY LTD (ACN 050 212 827).

Description of area cancelled:

An area of 20 units has been cancelled. For further information contact Titles Branch.

Part cancellation took effect on 20 July, 2010.

The authority now embraces an area of 69 units.

(Z08-7420)

Consolidated Coal Lease No. 746 (Act 1973), CENTENNIAL NEWSTAN PTY LIMITED (ACN 101 508 865), Parish of Awaba, County of Northumberland; and Parish of Coorumbung, County of Northumberland, Map Sheet (9131-1-N, 9231-4-N).

Description of area cancelled:

An area of 0 hectares. For further information contact Titles Branch.

Part cancellation took effect on 5 August, 2010.

The authority now embraces an area of 3400 hectares.

PAUL McLEAY, M.P., Minister for Mineral Resources

TRANSFERS

(Z08-2301)

Exploration Licence No. 6557, formerly held by Reginald Thomas O'BRIEN and Norman Edward SLAPE has been transferred to XGOLD LTD (ACN 128 116 165). The transfer was registered on 23 August 2010.

(Z10-3778)

Mining Lease No. 1028 (Act 1973), formerly held by John DUNCAN has been transferred to Bruce MARSHALL, Jeffery McLACHLAN and Nicholas Jeffrey MOSS. The transfer was registered on 22 July 2010.

(T01-0455)

Mining Purposes Lease No. 100 (Act 1973), formerly held by Norman Leslie LOWE has been transferred to EARTHMOVING & DEMOLITION SERVICES PTY LTD (ACN 079 521 494). The transfer was registered on 6 July 2010.

PAUL McLEAY, M.P., Minister for Mineral Resources

PLANT DISEASES ACT 1924

OR109: Order under Section 13A

- I, STEVE WHAN, M.P., Minister for Primary Industries, pursuant to section 13A of the Plant Diseases Act 1924 ("the Act"), believing on reasonable grounds that this Order is necessary in order to avoid an undue hazard to the environment, do by this Order:
 - (a) from 18 September 2010, authorise an inspector to enter all land or premises described in Schedule 1 below to carry out the survey work specified in Schedule 2 below, to control the pests Australian plague locust, Spur-throated locust and Migratory locust; and
 - (b) provide that the process for objecting to the carrying out of the survey work is as specified in Schedule 3 below.

SCHEDULE 1

Land and premises

 All land or premises, excluding those described in paragraph 2 of this Schedule, located within the Livestock Health and Pest Districts of:

Western North West
Central West Riverina
Lachlan Hume
Central North Darling

2. Land upon which an intensive livestock production facility is located including dairies, feedlots, piggeries, poultry sheds and any other form of intensive livestock production.

SCHEDULE 2

Survey work

In this Order:

survey work means any one or a combination of the following tasks:

- (a) visually survey any lands by vehicle or foot; or
- (b) take locust specimens; or

- (c) identify egg beds with labelled pegs; or
- (d) take samples of locust egg beds using a spade, shovel, mattock or similar instrument; or
- (e) monitor known locust egg beds and known locust populations.

SCHEDULE 3

Process for objecting to the carrying out of survey work

- Section 13B of the Act allows an occupier of land or premises on which survey work is authorised by this Order to be carried out to object to the carrying out of the survey work on the land or premises.
- 2. Any such objection must:
 - (a) be in writing addressed to the Director-General of Industry and Investment NSW, and
 - (b) identify the property concerned and state the name and contact details of the person objecting.
- 3. An objection will only be considered if it is:
 - (a) received by the Manager, General Emergency Preparedness and Response, Industry and Investment NSW by 4:00 pm on 17 September 2010 (Locked Bag 21 Orange NSW 2800 or Fax. no. (02) 6361 9976), or
 - (b) delivered to an inspector who, for the purpose of carrying out the survey work, has entered the land or premises of the person objecting to the survey work being carried out.
- 4. An objection received under paragraph 3(a) of Schedule 3 but not within the time specified in that paragraph, may be considered before the time that an inspector attends a property to carry out the locust surveys.

Note: This Order remains in force for 6 months from the date it is made.

Dated this 17th day of August 2010.

STEVE WHAN, M.P., Minister for Primary Industries

PLANT DISEASES ACT 1924

Proclamation P217

PROCLAMATION to make the disease Myrtle Rust a notifiable disease for the purposes of the Plant Diseases Act 1924.

Her Excellency Professor MARIE BASHIR, AC, CVO, Governor

I, Professor MARIE BASHIR, AC, CVO, Governor of the State of New South Wales, with the advice of the Executive Council and pursuant to section 10 of the Plant Diseases Act 1924 ("the Act"), proclaim that section 10 of the Act applies in respect of the disease Myrtle Rust, being the disease caused by the fungal pathogen Uredo rangelii.

Notes:

 Section 10(1) of the Act requires the occupier of any land or premises in which any disease or pest (in respect of which section 10 of the Act applies) appears to give written notice, within 24 hours after first discovering or becoming aware of the appearance of the disease or pest, to an inspector or the Director-General of the Department of Industry and Investment. 2. The Department of Industry and Investment reference is P217. For further information contact the Department on (02) 6391 3575.

Signed and sealed at Sydney this 28th day of July 2010.

By Her Excellency's Command,

STEVE WHAN, M.P., Minister for Primary Industries

God Save the Queen!

STOCK DISEASES ACT 1923

Appointment of Inspector

Notification No: 521

I, GEORGE DAVEY, Deputy Director-General, Primary Industries, with the delegated authority of the Director-General of the Department of Industry and Investment, pursuant to section 22C of the Stock Diseases Act 1923 ("the Act") and pursuant to section 6(1) of the Act hereby appoint Kristy Tara SAUL and Wendy Margaret GILL as inspectors for the purposes of the Act.

Dated this 20th day of August 2010

GEORGE DAVEY, eral, Primary Industries

Deputy Director-General, Primary Industries Department of Industry and Investment

Land and Property Management Authority

ARMIDALE OFFICE

108 Faulkner Street (PO Box 199A), Armidale NSW 2350 Phone: (02) 6770 3100 Fax (02) 6772 8782

AUTHORISATION OF ADDITIONAL PURPOSE

IT is hereby notified pursuant to section 121A of the Crown Lands Act 1989, that the additional purpose specified in Column 1 of the Schedule hereunder, is applied to the whole of the reserve specified opposite thereto in Column 2 of the Schedule.

> TONY KELLY, M.L.C., Minister for Lands

SCHEDULE

Column 1 Column 2

Public recreation. Reserve No.: 1005211.

Public Purpose: Rural services and government purposes. Notified: 31 October 2003.

Parish: Armidale. County: Sandon. File No.: AE00 R 6.

DISSOLUTION OF RESERVE TRUST

PURSUANT to section 92(3) of the Crown Lands Act 1989, the reserve trust specified in Column 1 of the Schedule hereunder, which was established in respect of the reserve specified opposite thereto in Column 2 of the Schedule, is dissolved.

> TONY KELLY, M.L.C., Minister for Lands

SCHEDULE

Column 1 Column 2

Tingha Caravan Park Reserve No.: 110016.

Reserve Trust. Public Purpose: Caravan and camping park and public

recreation.

Notified: 5 February 1988. File No.: AE80 R 111.

APPOINTMENT OF CORPORATION TO MANAGE RESERVE TRUST

PURSUANT to section 95 of the Crown Lands Act 1989, the corporation specified in Column 1 of the Schedule hereunder, is appointed to manage the affairs of the reserve trust specified opposite thereto in Column 2, which is trustee of the reserve referred to in Column 3 of the Schedule.

> TONY KELLY, M.L.C., Minister for Lands

SCHEDULE

Column 2 Column 3 Column 1

Tingha Tingha Caravan Regeneration Park Reserve Incorporated. Trust.

camping park and public recreation. Notified: This day.

File No.: AE80 R 111.

Reserve No.: 110016.

Public Purpose: Caravan and

ERRATUM

THE notification appearing in the New South Wales Government Gazette No. 100 on 13 August 2010, Folio 3827, under the heading, Roads Act 1993, ORDER, is hereby corrected by the deletion of Parish - Stonehenge; County - Gough; Land District - Glen Innes; L.G.A - Glen Innes Severn and the insertion of Parish – Elton; County – Sandon; Land District – Armidale; L.G.A. – Uralla, in lieu thereof.

> TONY KELLY, M.L.C., Minister for Lands

DUBBO OFFICE

142 Brisbane Street (PO Box 865), Dubbo NSW 2830 Phone: (02) 6883 3300 Fax: (02) 6882 6920

NOTIFICATION OF CLOSING OF ROADS

IN pursuance of the provisions of the Roads Act 1993, the roads hereunder specified are closed and the lands comprised therein are freed and discharged from any rights of the public or any other person to the same as highways.

TONY KELLY, M.L.C., Minister for Lands

Description

Local Government Area of Mid-Western; Land District of Mudgee

Lot 1, DP 1152247, Parish of Botobolar, County of Phillip (not being land under the Real Property Act).

File No.: 09/18767.

Note: On closing, the title for Lot 1 shall vest in the State of New South Wales as Crown Land.

Description

Local Government Area of Gilgandra; Land District of Dubbo

Lot 1, DP 1154713, Parish of Eringanerin, County of Gowen (not being land under the Real Property Act).

File No.: 09/11473.

Note: On closing, the title for Lot 1 shall vest in the State of New South Wales as Crown Land.

Description

Local Government Area and Land District of Warren

Lot 1, DP 1152186, Parish of Warren, County of Oxley (not being land under the Real Property Act).

File No.: 10/00304.

Note: On closing, the title for Lot 1 shall vest in the State of New South Wales as Crown Land.

REVOCATION OF RESERVATION OF CROWN LAND

PURSUANT to section 90 of the Crown Lands Act 1989, the reservation of Crown Land specified in Column 1 of the Schedule hereunder, is revoked to the extent specified opposite thereto in Column 2 of the Schedule.

TONY KELLY, M.L.C., Minister for Lands

SCHEDULE

Column 1 Column 2

Land District: Nyngan.

Local Government Area:
Lachlan Shire Council.
Locality: Tottenham.

The part being Lot 33,
DP No. 824095, Parish
Mingelo, County Kennedy,
of an area of 277.51 hectares.

Locality: Tottenham.
Reserve No.: 95166.
Public Purpose: Future public requirements.
Notified: 5 June 1981.
Lot 33, DP No. 824095,

Parish Mingelo, County Kennedy.

Lot 31, DP No. 820731,

Parish Mingelo, County Kennedy.

File No.: 10/14765.

Note: Purchase of Perpetual Lease 199182 by Carol

Elizabeth Kidston.

APPOINTMENT OF TRUST BOARD MEMBERS

Pursuant to section 93 of the Crown Lands Act 1989, the persons whose names are specified in Column 1 of the Schedule hereunder, are appointed for the terms of office specified, as members of the trust board for the reserve trust specified opposite thereto in Column 2, which has been established and appointed as trustee of the reserve referred to opposite thereto in Column 3 of the Schedule.

TONY KELLY, M.L.C., Minister for Lands

Reserve No.: 86381.

File No.: DB80 R 68.

Public Purpose: Racecourse

and public recreation.

Notified: 11 August 1967.

Column 3

SCHEDULE

Column 1 Column 2

Thomas John Geurie

EARL Racecourse and (new member), Recreation

Mark LOUSICK Reserve Trust.

(new member), Sandra Barbara HAWKE

(re-appointment), Martin Andrew WHITELEY

(re-appointment).

Term of Office

For a term commencing this day and expiring 30 April

GOULBURN OFFICE

159 Auburn Street (PO Box 748), Goulburn NSW 2580 Phone: (02) 4824 3700 Fax: (02) 4822 4287

APPOINTMENT OF TRUST BOARD MEMBERS

PURSUANT to section 93 of the Crown Lands Act 1989, the persons whose names are specified in Column 1 of the Schedule hereunder, are appointed for the terms of office specified, as members of the trust board for the reserve trust specified opposite thereto in Column 2, which has been established and appointed as trustee of the reserve referred to opposite thereto in Column 3 of the Schedule.

TONY KELLY, M.L.C., Minister for Lands

SCHEDULE

Column 1 Column 2

(new member).

Jason KOHONEN Lade Vale

Recreation Reserve Trust. Column 3
Reserve No.: 64120.
Public Purpose: Public

recreation. Notified: 25 August 1933.

File No.: GB82 R 37.

Term of Office

For a term commencing the date of this notice and expiring 13 May 2014.

NOTIFICATION OF CLOSING OF A ROAD

IN pursuance of the provisions of the Roads Act 1993, the road hereunder described is closed and the lands comprised therein cease to be public road and the rights of passage and access that previously existed in relation to the road is extinguished. Upon closing, title to the land, comprising the former public road, vests in the body specified in the Schedule hereunder.

TONY KELLY, M.L.C., Minister for Lands

Description

Parish – Gundary; County – Argyle; Land District – Goulburn; L.G.A. – Goulburn Mulwaree

Lot 1, DP 1153972 (not being land under the Real Property Act and subject to easement for Right of carriageway created by Deposited Plan 1153972).

File No.: GB05 H 54:JK.

Schedule

On closing, the title for the land in Lot 1, DP 1153972 remains vested in the State of New South Wales as Crown Land.

Description

Parish – Jerrawa; County – King;/ Land District – Gunning; L.G.A. – Upper Lachlan

Lot 2, DP 1149293 (not being land under the Real Property Act).

File No.: 09/04094:JK.

Schedule

On closing, the title for the land in Lot 2, DP 1149293 remains vested in the State of New South Wales as Crown Land.

Description

Parish – Young; County – Monteagle; Land District – Young; L.G.A. – Young

Lot 1, DP 1153974 (not being land under the Real Property Act).

File No.: 09/10931:JK.

Schedule

On closing, the title for the land in Lot 1, DP 1153974 remains vested in the State of New South Wales as Crown Land.

GRAFTON OFFICE

76 Victoria Street (PO Box 272), Grafton NSW 2460 Phone: (02) 6640 3400 Fax: (02) 6642 5375

PLANS OF MANAGEMENT FOR CROWN RESERVES UNDER DIVISION 6 OF PART 5 OF THE CROWN LANDS ACT 1989 AND CROWN LANDS REGULATION 2006

DRAFT plans of management have been prepared for Crown Land described hereunder, which is under corporate trust management of the Richmond Valley Council.

The draft plan may be inspected during normal business hours at:

- 1. Land & Property Management Authority, 76 Victoria Street, Grafton NSW.
- 2. Richmond Valley Council Chambers (Casino and Evans Head), Graham Place (Corner of Walker Street), Casino NSW; Woodburn Street (Corner School Lane), Evans Head.
- 3. Woodburn Visitor Information Centre, River Street, Woodburn NSW 2472.
- 4. Coraki Caravan Park Office, Richmond Terrace, Coraki NSW 2471.

The draft plans may also be viewed on the Land & Property Management Authority website: www.lpma.nsw.gov.au.

Representations in relation to the draft plan are invited from the public. These may be made in writing for a period of 28 days commencing Monday, 30th August 2010 and should be sent to the Manager, Land Management, Land & Property Management Authority, PO Box 272, Grafton NSW 2460.

TONY KELLY, M.L.C., Minister for Lands

Description of Coraki Foreshore Reserve

Land District: Casino.

Local Government Area: Richmond Valley.

Parish: West Coraki. County: Richmond. Location: Coraki NSW. File No: GF03 R 45.

Real Property Description	Land Type	Reserve No.	Reserve Purpose	Council Role
Lot 350, DP 728135.	Crown Land.	R.71099, notified 26 November 1943. Additions notified 1 September 1972.	Public Recreation.	Trust Manager.
Lot 347, DP 728109.	Crown Land.	R.71099, notified 26 November 1943. Additions notified 1 September 1972.	Public Recreation.	Trust Manager.
Lot 351, DP 728135.	Crown Land.	R.71099, notified 26 November 1943. Additions notified 1 September 1972.	Public Recreation.	Trust Manager.
Lot 339, DP 727805, recommended appointment of the Coraki Public Recreation Reserve Trust to manage Reserve.	Crown Land.	R.88703, notified 26 November 1943. Additions notified 1 September 1972.	Public Recreation.	Devolved to RVC, under S.48 LG Act.

PLANS OF MANAGEMENT FOR CROWN RESERVES UNDER DIVISION 6 OF PART 5 OF THE CROWN LANDS ACT 1989 AND CROWN LANDS REGULATION 2006

DRAFT plans of management have been prepared for Crown Land described hereunder, which is under corporate trust management of the Richmond Valley Council.

The draft plan may be inspected during normal business hours at:

1. Land & Property Management Authority, 76 Victoria Street, Grafton NSW.

- 2. Richmond Valley Council Chambers (Casino and Evans Head), Graham Place (Corner of Walker Street), Casino NSW; Woodburn Street (Corner School Lane), Evans Head.
- 3. Woodburn Visitor Information Centre, River Street, Woodburn NSW 2472.
- 4. Coraki Caravan Park Office, Richmond Terrace, Coraki NSW 2471.

The draft plans may also be viewed on the Land & Property Management Authority website: www.lpma.nsw.gov.au.

Representations in relation to the draft plan are invited from the public. These may be made in writing for a period of 28 days commencing Monday, 30th August 2010 and should be sent to the Manager, Land Management, Land & Property Management Authority, PO Box 272, Grafton NSW 2460.

TONY KELLY, M.L.C., Minister for Lands

Description of Woodburn Foreshore Reserve

Land District: Lismore.

Local Government Area: Richmond Valley.

Parish: Riley.

County: Richmond.

Location: Woodburn NSW. File No.: GF03 R 44.

Land Status	Real Property Description	Management.
Reserve 54988 for public recreation, notified 25th November 1921.	Lot 406, DP 755624, 685 square metres. Lot 7042, DP 1024028, 886 square metres. Lot 7043, DP 1024028, 420 square metres.	Council appointed as Corporate Manager of the Woodburn (R54988) River Bank Park Reserve Trust on 27 May 1983.
Reserve 88216 for public recreation, notified 30th April 1971.	Lot 7045, DP 1024027,1728 square metres.	Management devolves on Council under section 48 of the LGA 89.
Reserve 95881 for public recreation, notified 2nd April 1982.	Lot 701, DP 92611, 1890 square metres.	Council appointed as Corporate Manager of the Woodburn Rocky Mouth Creek Boat Ramp (R95881) Reserve Trust on 2 April 1982.
Dedication 540084 for War Memorial, notified 6th April 1950.	Lot 456, DP 755624, 809 square metres.	Council appointed as Corporate Manager of the Woodburn War Memorial Hall (D540084) reserve Trust on 27 May 1983.
Unformed road reserve between Lot 7045, DP 1024027; Lot 7043, DP 1024028 and Lot 208, DP 755624.		The road reserve is to be closed with the area included within the foreshores reserve.

GRIFFITH OFFICE

2nd Floor, Griffith City Plaza,

120–130 Banna Avenue (PO Box 1030), Griffith NSW 2680 Phone: (02) 6962 3600 Fax: (02) 6962 5670

NOTIFICATION OF CLOSING OF PUBLIC ROAD

IN pursuance of the provisions of the Roads Act 1993, the road hereunder described is closed and the land comprised therein ceases to be a public road and the rights of passage and access that previously existed in relation to the road are extinguished. Upon closing, title to the land, comprising the former public road, vests in the body specified in the Schedule hereunder.

TONY KELLY, M.L.C., Minister for Lands

Description

Parish – Yelkin; County – Dowling; Land District – Lake Cargelligo; L.G.A. – Lachlan

Road Closed: Lot 1, DP 1151657.

File No.: 09/09432(MR).

Schedule

On closing, title to the land comprised in Lot 1 remains vested in the Crown as Crown Land.

Description

Parish – Tabbita North; County – Cooper; Land District – Narrandera; L.G.A. – Carrathool

Road Closed: Lot 1, DP 1148720.

File No.: 09/10707(MR).

Schedule

On closing, title to the land comprised in Lot 1 remains vested in the Crown as Crown Land.

Description

Parishes – Tooronga and Cargelligo; County – Dowling; Land District – Lake Cargelligo; L.G.A. – Lachlan

Road Closed: Lot 1, DP 1155363.

File No.: 10/04540(MR).

Schedule

On closing, title to the land comprised in Lot 1 remains vested in the Crown as Crown Land.

Description

Parish – Curriba; County – Dowling; Land District – Lake Cargelligo; L.G.A. – Lachlan

Road Closed: Lot 1, DP 1155067.

File No.: 10/00563(MR).

Schedule

On closing, title to the land comprised in Lot 1 remains vested in the Crown as Crown Land.

RESERVATION OF CROWN LAND

PURSUANT to section 87 of the Crown Lands Act 1989, the Crown Land specified in Column 1 of the Schedule hereunder, is reserved as specified opposite thereto in Column 2 of the Schedule.

TONY KELLY, M.L.C., Minister for Lands

SCHEDULE

Column 1

Land District: Narrandera. Local Government Area: Murrumbidgee Shire Council.

Locality: Darlington Point. Lot 7015, DP No. 1120329, Parish Waddi, County Boyd. Area: About 61.34 hectares. File No.: 10/14674. Column 2

Reserve No.: 1029508.
Public Purpose: Environmental protection and public recreation.

ESTABLISHMENT OF RESERVE TRUST

PURSUANT to section 92(1) of the Crown Lands Act 1989, the reserve trust specified in Column 1 of the Schedule hereunder, is established under the name stated in that Column and is appointed as trustee of the reserve specified opposite thereto in Column 2 of the Schedule.

TONY KELLY, M.L.C., Minister for Lands

SCHEDULE

Column 1

Darlington Point (R1029508) Reserve Trust. Column 2
Reserve No.: 1029508.
Public Purpose: Environmental

protection and public recreation.
Notified: This day.
File No.: 10/14674.

APPOINTMENT OF CORPORATION TO MANAGE RESERVE TRUST

PURSUANT to section 95 of the Crown Lands Act 1989, the corporation specified in Column 1 of the Schedule hereunder, is appointed to manage the affairs of the reserve trust specified opposite thereto in Column 2, which is trustee of the reserve referred to in Column 3 of the Schedule.

TONY KELLY, M.L.C., Minister for Lands

SCHEDULE

Column 1 Column 2 Column 3

Lands Darlington Point Reserve No.: 1029508.

Lands Darlington Point
Administration (R1029508)
Ministerial Reserve Trust.

(R1029508) Public Purpose:
Reserve Trust. Environmental protection and public recreation.

Notified: This day. File No.: 10/14674.

Corporation.

For a term commencing the date of this notice.

MAITLAND OFFICE

Corner Newcastle Road and Banks Street (PO Box 6), East Maitland NSW 2323 Phone: (02) 4937 9300 Fax: (02) 4934 2252

APPOINTMENT OF TRUST BOARD MEMBERS

PURSUANT to section 93 of the Crown Lands Act 1989, the persons whose names are specified in Column 1 of the Schedules hereunder, are appointed for the terms of office specified, as members of the trust board for the reserve trust specified opposite thereto in Column 2, which has been established and appointed as trustee of the reserve referred to opposite thereto in Column 3 of the Schedules.

TONY KELLY, M.L.C., Minister for Lands

Reserve No.: 87894.

recreation

Public Purpose: Public

Notified: 21 August 1970. File No.: MD92 R 43.

Column 3

SCHEDULE 1

Column 2

The person for the Lake Liddell time being holding Recreation Area the office of the (R87894) Secretary, Hunter Reserve Trust. Region Landcare Network (ex-officio member). Paul COLLINS (new member), Jane THATCHER (new member), Greg SNEDDON (new member), Stephen Leslie THATCHER (re-appointment).

Column 1

Term of Office

For a term commencing the date of this notice and expiring 26 August 2015.

SCHEDULE 2

Column 1 Column 2 Column 3 Ronald Edwin Mangrove Reserve No.: 170143. Public Purpose: The BARR, AM Mountain accommodation, guidance, (new member). Homeless or Needy Young education and welfare of Persons homeless or needy young (R170143) persons. Reserve Trust. Notified: 22 May 1992. File No.: MD83 R 19-004.

Term of Office

For a term commencing the date of this notice and expiring 25 September 2013.

APPOINTMENT OF CORPORATION TO MANAGE RESERVE TRUST

PURSUANT to section 95 of the Crown Lands Act 1989, the corporation specified in Column 1 of the Schedule hereunder, is appointed to manage the affairs of the reserve trust specified opposite thereto in Column 2, which is trustee of the reserve referred to in Column 3 of the Schedule.

TONY KELLY, M.L.C., Minister for Lands

SCHEDULE

Column 1 Column 2 Column 3

The Newcastle Model Railway Reserve Railway Reserve Trust.

Trust.

Club Inc.

Column 2 Column 3

Reserve No.: 89533.

Public Purpose: Non-profit making organisations.

Notified: 8 August 1975.

File No.: MD80 R 188.

For a term commencing the date of this notice and expiring 26 August 2015.

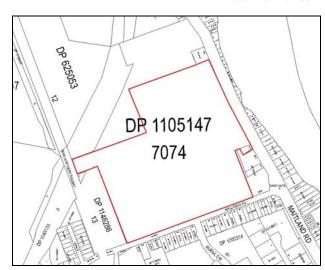
ERRATUM

THE Notice which appeared in the New South Wales Government Gazette No. 96 of 30 July 2010, Folio 3666 under the heading "REVOCATION OF DEDICATION OF CROWN LAND FOR A PUBLIC PURPOSE" said the whole of Lot 2913 DP755232 is revoked when it should have said the whole of Lot 2913 DP 755247 is revoked.

The area revoked and subsequently reserved as an addition to reserve 1005308 on the 30 July 2010 is also clarified by the diagram below.

File reference: MD79R149.

TONY KELLY, M.L.C., Minister for Lands



Lot 2913 DP755247 and Part Lot 7074 DP1105147.

NOWRA OFFICE

5 O'Keefe Avenue (PO Box 309), Nowra NSW 2541 Phone: (02) 4428 9100 Fax: (02) 4421 2172

NOTIFICATION OF CLOSING OF ROAD

IN pursuance of the provisions of the Roads Act 1993, the road hereunder described is closed and the land comprised therein ceases to be public road and the rights of passage and access that previously existed in relation to the road are extinguished. On road closing, title to the land comprising the former public road vests in the body specified in the Schedule hereunder.

TONY KELLY, M.L.C., Minister for Lands

Description

Parish – Wagonga; County – Dampier; Land District – Bega; Local Government Area – Eurobodalla

Road Closed: Lot 1, DP 1155050, Lawlers Creek Road.

File No.: 09/01510.

Schedule

On closing, the land remains vested in Eurobodalla Shire Council as "Operational land".

ORANGE OFFICE

92 Kite Street (PO Box 2146), Orange NSW 2800 Phone: (02) 6391 4300 Fax: (02) 6362 3896

REVOCATION OF RESERVATION OF CROWN LAND

PURSUANT to section 90 of the Crown Lands Act 1989, the reservation of Crown Land specified in Column 1 of the Schedule hereunder, is revoked to the extent specified opposite thereto in Column 2 of the Schedule.

TONY KELLY, M.L.C., Minister for Lands

SCHEDULE

Column 1 Column 2

Land District: Grenfell.

Local Government Area:

Weddin.

Part being Lot 1, DP 1140207,
Parish Pullabooka, County
Gipps, of an area of 1.195

Village: Caragabal. Reserve No.: 753110. Public Purpose: Future public requirements. Notified: 18 July 2008. File No.: OE80 H 1048.

Notes: (1) The revoked part is intended to be sold to the landholder.

ianunoidei.

(2) This notice is published in lieu of that of 30 July 2010, Folio 3669, under Schedule 2.

hectares.

SYDNEY METROPOLITAN OFFICE

Level 12, Macquarie Tower, 10 Valentine Avenue, Parramatta 2150 (PO Box 3935, Parramatta NSW 2124)

Phone: (02) 8836 5300 Fax: (02) 8836 5365

ESTABLISHMENT OF RESERVE TRUST

PURSUANT to Section 92(1) of the Crown Lands Act 1989, the reserve trust specified in Column 1 of the Schedule hereunder is established under the name stated in that Column and is appointed as trustee of the reserves specified opposite thereto in Column 2 of the Schedule.

TONY KELLY, M.L.C., Minister for Lands

DISSOLUTION OF RESERVE TRUSTS

PURSUANT to Section 92(3) of the Crown Lands Act 1989, the reserve trusts specified in Column 1 of the Schedules hereunder, which were established in respect of the reserves specified opposite thereto in Column 2 of the Schedules, are dissolved.

TONY KELLY, M.L.C., Minister for Lands

The Church of England portions

SCHEDULE

Column 1
Liverpool General
Cemetery Trust.

Column 2

The Church of England, Baptist, Presbyterian, Seventh Day Adventist, Uniting Church and Muslim portions of Liverpool General Cemetery dedicated 16 December 1892, as general cemetery and being respectively Dedication Nos. D500700,

D500701, D500702, D500703, D500705 and D500706.

File No.: 10/00147.

SCHEDULE 1

Column 1

Liverpool General Cemetery Church of England Portion Trust

of Liverpool General Cemetery dedicated 16 December 1892, as general cemetery.

Column 2

Dedication No.: D500700. File No.: 10/00147.

SCHEDULE 2

Column 1

Liverpool General Cemetery Baptist Portion Trust. Column 2
The Baptist portions of Liverpool

General Cemetery dedicated 16 December 1892, as general

cemetery.

Column 2

Dedication No.: D500701. File No.: 10/00147.

APPOINTMENT OF TRUST BOARD MEMBERS

PURSUANT to Section 93 of the Crown Lands Act 1989, the persons whose names are specified in Column 1 of the Schedule hereunder, are appointed for the term of office specified in that Column, as members of the trust board for the reserve trust specified opposite thereto in Column 2, which has been established and appointed as trustee of the reserves referred to opposite thereto in Column 3 of the Schedule.

TONY KELLY, M.L.C., Minister for Lands

SCHEDULE 3

Column 1

Liverpool General Cemetery Presbyterian Portion Trust. The Presbyterian portions of Liverpool General Cemetery dedicated 16 December 1892,

as general cemetery.

Dedication No.: D500702.

File No.: 10/00147.

SCHEDULE

Column 1 Francis CRANNY Hendro HARSOJO Janice Alva CRUICKSHANK Peter GOUDA David BROCK Mohammed Azaad **KHAN** Ex-officio: The person for the time being occupying the office of the Trust Services Director, Greater Sydney Conference, Seventh Day Adventist Church. Column 2 Column 3

Liverpool General The Churc

Liverpool General
Cemetery Trust.

The Church of England,
Baptist, Presbyterian,
Seventh Day Adventist,
Uniting Church and
Muslim portions of
Liverpool General
Cemetery dedicated
16 December 1892, as
general cemetery and be
respectively Dedication

general cemetery and being respectively Dedication Nos. D500700, D500701, D500702, D500703, D500705 and D500706.

SCHEDULE 4

 $Column\ 1$

Liverpool General Cemetery Seventh Day Adventist Portion

Trust.

Column 2

The Seventh Day Adventist portions of Liverpool General Cemetery dedicated

16 December 1892, as general

o December 1892, as

cemetery.

Dedication No.: D500703. File No.: 10/00147.

SCHEDULE 5

Column 1

Liverpool General Cemetery Uniting Church Portion Trust. Column 2

The Uniting Church portions of Liverpool General Cemetery dedicated 16 December 1892,

as general cemetery.

Dedication No.: D500705.

File No.: 10/00147.

TERM OF OFFICE

For a term commencing the date of this notice and expiring 26 August 2012. File No.: 10/00147.

SCHEDULE 6

Column 1 Column 2

Liverpool General Cemetery The Muslim portions of Liverpool Muslim Portion Trust. General Cemetery dedicated

General Cemetery dedicated 16 December 1892, as general

cemetery.

Dedication No.: D500706. File No.: 10/00147.

ORDER - AUTHORISATION OF ADDITIONAL PURPOSE UNDER S121A

PURSUANT to Section 121A of the Crown Lands Act 1989, I authorise by this Order, the purpose specified in Column 1 to be an additional purpose to the declared purpose of the reserve specified opposite thereto in Column 2 of the Schedule.

TONY KELLY, M.L.C., Minister for Lands.

SCHEDULE 1

Column 1 Column 2

Community Purposes Reserve No. 500479

Public Purpose: Public Recreation

Notified: 1 July 1896 File Reference: 10/05339

TAMWORTH OFFICE

25-27 Fitzroy Street (PO Box 535), Tamworth NSW 2340 Phone: (02) 6764 5100 Fax: (02) 6766 3805

ROADS ACT 1993

ORDER

Transfer of Crown Road to a Council

IN pursuance of the provisions of section 151, Roads Act 1993, the Crown public roads specified in Schedule 1 are transferred to the Roads Authority specified in Schedule 2 hereunder, as from the date of publication of this notice and as from that date, the roads specified in Schedule 1 cease to be Crown public roads.

TONY KELLY, M.L.C., Minister for Lands

SCHEDULE 1

The Crown public road north of Lot 22 in DP 603412 in Parish Gulligal, County Pottinger, Localities of Blue Vale and Boggabri, Land District of Gunnedah.

File No.: TH06 H 129.

SCHEDULE 2

Road Authority: Gunnedah Shire Council.

Council Reference: 469492.

NOTIFICATION OF CLOSING OF A ROAD

IN pursuance to the provisions of the Roads Act 1993, the road hereunder specified is closed and the land comprised therein ceases to be a public road and the rights of passage and access that previously existed in relation to the road are extinguished.

TONY KELLY, M.L.C., Minister for Lands

Description

Locality – Quirindi; Land District – Quirindi; L.G.A. – Liverpool Plains

Road Closed: Lot 1 in Deposited Plan 1154539, Parish Coeypolly, County Buckland.

File No.: 07/1683.

Note: On closing, title to the land comprised in Lot 1 will remain vested in the State of New South Wales as Crown Land.

WAGGA WAGGA OFFICE

Corner Johnston and Tarcutta Streets (PO Box 60), Wagga Wagga NSW 2650 Phone: (02) 6937 2700 Fax: (02) 6921 1851

NOTIFICATION OF CLOSING OF A ROAD

IN pursuance of the provisions of the Roads Act, 1993, the road hereunder specified is closed, the road ceases to be a public road and the rights of passage and access that previously existed in relation to the road are extinguished.

TONY KELLY, M.L.C., Minister for Lands

Description

Parish – Adelong; County – Wynyard; Land District – Tumut; Shire – Tumut

Lot 100 in DP 1154410 at Adelong.

File No 08/10328.

Note: On closing, the land within the former Council public road will remain vested in the Council of the Shire of Tumut as operational land.

Description

Parish – Batlow; County – Wynyard; Land District – Tumut; Shire – Tumut

Lot 10 in DP 1154411 at Batlow.

File No 08/8714.

Note: On closing, the land within the former Council public road will remain vested in the Council of the Shire of Tumut as operational land.

WESTERN REGION OFFICE

45 Wingewarra Street (PO Box 1840), Dubbo NSW 2830

Phone: (02) 6883 5400 Fax: (02) 6884 2067

ALTERATION OF PURPOSE/CONDITIONS OF A WESTERN LANDS LEASE

IT is hereby notified that in pursuance of the provisions of section 18J, Western Lands Act 1901, the purpose and conditions of the undermentioned Western Lands Lease have been altered as shown.

TONY KELLY, M.L.C., Minister for Lands

Administrative District – Cobar; Shire – Cobar; Parish – Tankarook; County – Rankin

The purpose/conditions of Western Lands Lease 211, being the land contained within Folio Identifiers 100/1154386 have been altered from "Pastoral Purposes" to "Residence, Conservation and Farm Tourism" effective from 19 Augustust 2010.

As a consequence of the alteration of purpose and conditions rent will be assessed annually in line with the Western Lands Act 1901 and Regulations.

The conditions previously annexed to Western Lands Lease 211 have been revoked and the following conditions have been annexed thereto.

CONDITIONS AND RESERVATIONS ATTACHED TO WESTERN LANDS LEASE 211

- (1) In the conditions annexed to the lease, the expression "the Minister" means the Minister administering the Western Lands Act 1901, and any power, authority, duty or function conferred or imposed upon the Minister by or under those conditions may be exercised or performed either by the Minister or by such officers of the Land and Property Management Authority as the Minister may from time to time approve.
- (2) In these conditions and reservations the expression "the Commissioner" means the Commissioner charged with the administration of the Western Lands Act 1901 ("the Act") in accordance with section 4(2) of the Act.
- (3) (a) For the purposes of this clause the term Lessor shall include Her Majesty the Queen Her Heirs and Successors the Minister and the agents servants employees and contractors of the Lessor Her Majesty Her Majesty's Heirs and Successors and the Minister.
 - (b) The lessee covenants with the Lessor to indemnify and keep indemnified the Lessor from and against all claims for injury loss or damage suffered by any person or body using or being in or upon the Premises or any adjoining land or premises of the Lessor arising out of the Holder's use of the Premises and against all liabilities for costs charges and expenses incurred by the Lessor in respect of the claim of any such person or body except to the extent that any such claims and demands arise wholly from any negligence or wilful act or omission on the part of the Lessor.
 - (c) The indemnity contained in this clause applies notwithstanding that this Lease authorised or required the lessee to undertake or perform the

- activity giving rise to any claim for injury loss or damage.
- (d) The lessee expressly agrees that the obligations of the Holder under this clause shall continue after the expiration or sooner determination of this Lease in respect of any act deed matter or thing occurring before such expiration or determination.
- (4) The rent of the lease shall be assessed in accordance with Part 6 of the Western Lands Act 1901.
- (5) The rent shall be due and payable annually in advance on 1 July in each year.
- (a) "GST" means any tax on goods and/or services, including any value added tax, broad based consumption tax or other similar tax introduced in Australia.
 - "GST law" includes any Act, order, ruling or regulation, which imposes or otherwise deals with the administration or imposition of a GST in Australia.
 - (b) Notwithstanding any other provision of this Agreement:
 - (i) If a GST applies to any supply made by either party under or in connection with this Agreement, the consideration provided or to be provided for that supply will be increased by an amount equal to the GST liability properly incurred by the party making the supply.
 - (ii) If the imposition of a GST or any subsequent change in the GST law is accompanied by or undertaken in connection with the abolition of or reduction in any existing taxes, duties or statutory charges (in this clause "taxes"), the consideration payable by the recipient of the supply made under this Agreement will be reduced by the actual costs of the party making the supply that are reduced directly or indirectly as a consequence of the abolition of or reduction in taxes.
- (7) The lessee shall pay all rates and taxes assessed on or in respect of the land leased during the currency of the lease.
- (8) The lessee shall hold and use the land leased bona fide for the lessee's own exclusive benefit and shall not transfer, convey or assign the land or any portion thereof without having first obtained the written consent of the Minister.
- (9) The lessee shall not enter into a sublease of the land leased unless the sublease specifies the purpose for which the land may be used under the sublease, and it is a purpose which is consistent with the purpose for which the land may be used under this lease.
- (10) If the lessee enters into a sublease of the land leased, the lessee must notify the Commissioner of the granting of the sublease within 28 days after it is granted.
- (11) The land leased shall be used only for the purpose of "Residence, Conservation and Farm Tourism".

- (12) The lessee shall not erect or permit any person to erect any buildings or extend any existing buildings on the land leased except to the satisfaction of the Commissioner.
- (13) The lessee shall maintain and keep in reasonable repair all improvements on the land leased during the currency of the lease and shall permit the Minister or the Commissioner or any person authorised by the Minister or the Commissioner at all times to enter upon and examine the whole or any part of the land leased and the buildings or other improvements thereon.
- (14) All minerals within the meaning of the Mining Act 1992, and all other metals, gemstones and semiprecious stones, which may be in, under or upon the land leased are reserved to the Crown and the lessee shall permit any person duly authorised in that behalf to enter upon the land leased and search, work, win and remove all or any minerals, metals, gemstones and semiprecious stones in, under or upon the land leased.
- (15) Mining operations may be carried on, upon and in the lands below the land leased and upon and in the lands adjoining the land leased and the lands below those lands and metals and minerals may be removed therefrom and the Crown and any lessee or lessees under any Mining Act or Acts shall not be subject to any proceedings by way of injunction or otherwise in respect of or be liable for any damage occasioned by the letting down, subsidence or lateral movement of the land leased or any part thereof or otherwise by reason of the following acts and matters, that is to say, by reason of the Crown or any person on behalf of the Crown or any lessee or lessees, having worked now or hereafter working any mines or having carried on or now or hereafter carrying on mining operations or having searched for, worked, won or removed or now or hereafter searching for, working, winning or removing any metals or minerals under, in or from the lands lying beneath the land leased or any part thereof, or on, in, under or from any other lands situated laterally to the land leased or any part thereof or the lands lying beneath those lands, and whether on or below the surface of those other lands and by reason of those acts and matters or in the course thereof the Crown reserves the liberty and authority for the Crown, any person on behalf of the Crown and any lessee or lessees from time to time to let down without payment of any compensation any part of the land leased or of the surface thereof.
- (16) The lessee shall comply with the provisions of the Local Government Act 1993, and of the ordinances made thereunder.
- (17) The lessee shall ensure that the land leased is kept in a neat and tidy condition to the satisfaction of the Commissioner and not permit refuse to accumulate on the land.
- (18) Upon termination or forfeiture of the lease the Commissioner may direct that the former lessee shall remove any structure or material from the land at his own cost and without compensation. Where such a direction has been given the former lessee shall leave the land in a clean and tidy condition free from rubbish and debris.

- (19) The lessee shall within 3 months from the date of addition of these conditions to the lease erect and maintain to the satisfaction of the Commissioner a stockproof fence around the leased land.
- (20) The lessee shall ensure that during the term of the lease all domestic stock is excluded from the lease specified in condition (19 above).
- (21) The lessee shall not obstruct or interfere with any reserves, roads or tracks on the land leased, or the lawful use thereof by any person.
- (22) The Crown shall not be responsible to the lessee or the lessee's successors in title for provision of access to the land leased.
- (23) The lessee shall take all necessary steps to protect the land leased from bush fire.
- (24) The lessee shall, within such time as may be specified by the Commissioner take such steps and measures as the Commissioner shall direct to destroy vermin and such animals and weeds as may, under any Act, from time to time be declared (by declaration covering the land leased) noxious in the Gazette and shall keep the land free of such vermin and noxious animals and weeds during the currency of the lease to the satisfaction of the Commissioner.
- (25) The lessee shall not remove or permit any person to remove gravel, stone, clay, shells or other material for the purpose of sale from the land leased unless the lessee or the person is the holder of a quarry license under regulations made under the Crown Lands Act 1989 or, in respect of land in a State forest, unless the lessee or the person is the holder of a forest materials licence under the Forestry Act 1916, and has obtained the special authority of the Minister to operate on the land, but the lessee may, with the approval of the Commissioner, take from the land such gravel, stone, clay, shells or other material for building and other purposes upon the land as may be required by the lessee.
- (26) The lessee shall not clear any vegetation or remove any timber, fallen logs or rocks within the land leased unless written approval has been granted by either the Commissioner or the Minister.
- (27) Western Lands Lease 211 partly covers Travelling Stock Reserve 358 and suitable arrangements must be made with the relevant Livestock Health and Pest Authority (LHPA) prior to the commencement of any development. If suitable arrangements cannot be made with LHPA, the matter will be determined by the Commissioner.
- (28) (a) Before using the lease area for farm tourism the lessee shall take steps in the manner provided for in paragraph (c) to identify any aboriginal sites or relics located on that part of the lease area to be used for farm tourism.
 - (b) Where the existence and location of any aboriginal site or relic is identified as a result of action taken under this condition or the existence of location of such a relic is otherwise within the knowledge of the lessee, the lessee shall ensure by taking such precautions as may be necessary that the site or relic is not interfered with, damaged, destroyed or defaced.

- (c) The lessee shall consult with the Local Aboriginal Land Council with a view to identifying and locating any aboriginal site or relics on the lease land.
- (d) The lessee shall be familiar with the provisions of the National Parks and Wildlife Act 1974 relating to the protection of, interference with or the damaging or destruction of aboriginal sites or relics.
- (e) If an aboriginal site is discovered the lessee should contact The Manager, Cultural Heritage Unit, Department of Environment, Climate Change and Water on (02) 68835324 or at 58 62 Wingewarra St, Dubbo.
- (29) The lessee shall not in using the subject land for farm tourism, observe, or allow any other person to observe, activities or cultural works of Aboriginal peoples or Torres Strait Islanders.
- (30) (a) The lessee shall not use any vehicle for the purpose of "farm tourism" (and shall take all reasonable steps to prevent any other person from using any vehicle for the purpose of "farm tourism") on any part of the lease identified under the provisions of the Soil Conservation Act 1938 as protected land or as being environmentally sensitive.
 - (b) The lessee shall ensure that any access track must be arranged in such a manner as to minimise the disturbance of any land surface.

- (31) The lessee shall not destroy populations of any endangered or threatened species, damage the critical habitat of endangered species, populations and ecological communities or damage the habitat of any threatened species, populations or ecological communities scheduled in the Threatened Species Conservation Act 1995 on any part of the lease whilst using the land for the purpose of farm tourism and shall prevent any other person from doing the same.
- (32) The lessee shall ensure that any European heritage sites, artefacts, buildings or other areas of significance will not be damaged, destroyed or defaced by either the lessee or other persons present on the leased land.
- (33) The lessee shall ensure that any fuel management and/ or fire trail access should be undertaken in accordance with fire mitigation measures to the satisfaction of the NSW Rural Fire Services.
- (34) The lessee shall undertake any appropriate measures at his/her own expense as ordered by the Commissioner to rehabilitate any degraded or disturbed areas.
- (35) The lessee shall ensure that all traffic is contained to the designated tracks in order to reduce the impact on soil and vegetation including potential wind and water erosion on those tracks, erect or permit any person to erect any buildings on the land leased except to the satisfaction of the Commissioner.

GRANTING OF A WESTERN LANDS LEASE

IT is hereby notified that under the provisions of section 28A of the Western Lands Act 1901, the Western Lands Leases of the lands specified in the following Schedule have been granted to the undermentioned persons.

The leases are subject to the provisions of the Western Lands Act 1901 and the Regulations thereunder.

The land is to be used only for the purpose of Residence.

Initial rent will be \$100.00 per annum and re assessed thereafter annually on 1st April of each year.

The Conditions and Reservations annexed to such leases are those Conditions published in the *New South Wales Government Gazette* of 20 March 2009, Folios 1416 1418.

All amounts due and payable to the Crown *must* be paid to the Land & Property Management Authority by the due date.

TONY KELLY, M.L.C., Minister for Lands

SCHEDULE

Administrative District - Walgett North; Shire - Walgett; Parish - Wallangulla/Mebea; County - Finch

WLL No.	Name of Lessee	File No.	Folio Identifier	Area (m2)	Term of Lease	
WLL NO.					From	То
WLL 15053	Ivan MIOTA	08/8496	408/1076808	1629	23 August 2010	22 August 2030
WLL 16277	David John SCHAFER	08/11522	91/1057617	2620	24 August 2010	23 August 2030
WLL 16347	Gary Keith WHITE & Sally Margaret WILLIAMS	09/08741	21/1065215	2478	24 August 2010	23 August 2030
WLL 16344	Robert HAYHOE	09/08641	1/1076808	2516	24 August 2010	23 August 2030
WLL 15116	Vanessa VINKOVIC	10/06434	4/1063025	2407	24 August 2010	23 August 2030
WLL 15023	Shannon ARMSTRONG	07/5667	211/1076808	2449	24 August 2010	23 August 2030
WLL 14906	Zivota DAVIDOVIC	WLL 14906	363/1076808	2783	25 August 2010	24 August 2030

Roads and Traffic Authority

ROADS ACT 1993

LAND ACQUISITION (JUST TERMS COMPENSATION) ACT 1991

Notice of Compulsory Acquisition of Land at Ocean Shores in the Byron Shire Council area

THE Roads and Traffic Authority of New South Wales by its delegate declares, with the approval of Her Excellency the Governor, that the interest in land described in the schedule below is acquired by compulsory process under the provisions of the Land Acquisition (Just Terms Compensation) Act 1991 for the purposes of the Roads Act 1993.

T D Craig Manager, Compulsory Acquisition & Road Dedication Roads and Traffic Authority of New South Wales

SCHEDULE

An easement in gross for rock anchors as described in Memorandum 2139814 recorded at Land and Property Management Authority over the land described below.

Land Burdened

The sites designated [D] and [E] on Deposited Plan 1145588, and described thereon as "proposed easement for rock anchors variable width" and limited in height and unlimited in depth as shown on Deposited Plan 1145588, being parts of the land in Certificates of Title 28/1016168 and 29/1016168 respectively and said to be in the possession of Byron Shire Council;

The site designated [C] on Deposited Plan 1134821, and described thereon as "proposed easement for rock anchors variable width" and limited in height and unlimited in depth as shown on Deposited Plan 1134821, being part of the land in Certificate of Title CP/SP19941 and said to be in the possession of The Owners – Strata Plan No. 19941;

The site designated [C] on Deposited Plan 1134821, and described thereon as "proposed easement for rock anchors variable width" and limited in height and unlimited in depth as shown on Deposited Plan 1134821, being part of the land in Certificate of Title 32/1016168 and said to be in the possession of Michael Joseph O'Reilly (registered proprietor) and Commonwealth Bank of Australia (mortgagee); and

The site designated [C] on Deposited Plan 1134821, and described thereon as "proposed easement for rock anchors variable width" and limited in height and unlimited in depth as shown on Deposited Plan 1134821, being part of the land in Certificate of Title CP/SP30982 and said to be in the possession of The Owners – Strata Plan No. 30982.

(RTA Papers: 10M806)

ROADS ACT 1993

LAND ACQUISITION (JUST TERMS COMPENSATION) ACT 1991

Notice of Compulsory Acquisition of an Interest in Land at Kurri Kurri in the Cessnock City Council area

THE Roads and Traffic Authority of New South Wales by its delegate declares, with the approval of Her Excellency the Governor, that the interest in land described in the schedule below is acquired by compulsory process under the provisions of the Land Acquisition (Just Terms Compensation) Act 1991 for the purposes of the Roads Act 1993.

T D Craig Manager, Compulsory Acquisition & Road Dedication Roads and Traffic Authority of New South Wales

SCHEDULE

A lease for a specified period of three years, as described in Memorandum AF710372 recorded at the Land and Property Management Authority, of all those pieces or parcels of land situated in the Cessnock City Council area, Parish of Heddon and County of Northumberland, shown hatched on RTA Sketch No. 1300, being the whole of the land in Certificate of Title 42/1082569 and parts of the land in Deed of Conveyance Book 1165 No 960.

The land is said to be in the possession of South Maitland Railways Pty Limited (registered proprietor) and Austar Coal Mine Pty Limited (occupant).

(RTA Papers: 10M1086)

ROADS ACT 1993

Notice of Dedication of Land as Public Road at Rathmines in the Lake Macquarie City Council area

THE Roads and Traffic Authority of New South Wales, by its delegate, dedicates the land described in the schedule below as public road under section 10 of the Roads Act 1993.

T D Craig

Manager, Compulsory Acquisition & Road Dedication, Roads and Traffic Authority of New South Wales.

SCHEDULE

All those pieces or parcels of land situated in the Lake Macquarie City Council area, Parish of Awaba and County of Northumberland, shown as Lots 12 and 13 Deposited Plan 1146201.

(RTA Papers: 252.1163)

ROADS ACT 1993

Notice of Dedication of Land as Public Road at Prairiewood and Greenfield Park in the Fairfield City Council area

THE Roads and Traffic Authority of New South Wales, by its delegate, dedicates the land described in the schedule below as public road under section 10 of the Roads Act 1993.

T D Craig

Manager, Compulsory Acquisition & Road Dedication, Roads and Traffic Authority of New South Wales.

SCHEDULE

All those pieces or parcels of land situated in the Fairfield City Council area, Parish of St Luke and County of Cumberland, shown as:

Lot 103 Deposited Plan 592007; and

Lots 7 to 12 inclusive Deposited Plan 1061710.

(RTA Papers: FPP 8M4104; RO 156.12343)

Notice under Clause 20 the Road Transport (Mass, Loading and Access) Regulation, 2005

TEMORA SHIRE COUNCIL, in pursuance of Division 4 of Part 2 of the Road Transport (Mass, Loading, Access) Regulation 2005, by this Notice, specify the routes and areas on or in which 4.6 metre High Vehicles may be used subject to any requirements or conditions set out in the Schedule.

Date: 25/8/10.

GARY C. LAVELLE, General Manager Temora Shire Council (by delegation from the Minister for Roads)

SCHEDULE

1. Citation

This Notice may be cited as Temora Shire Council 4.6 Metre High Vehicle Route Notice No 1/2010

2. Commencement

This Notice takes effect on the date of gazettal.

3. Effect

This Notice remains in force until 31st December 2012 unless it is amended or repealed earlier.

4. Application

This Notice applies to those 4.6 metre high vehicles which comply with Schedule 1 of the Road Transport (Mass, Loading and Access) Regulation 2005 and Schedule 2 of the Road Transport (Vehicle Registration) Regulation 2007.

Туре	Road Name	Starting Point	Finishing Point
4.6m	Porters Lane, Stockinbingal	MR84 Burley Griffin Way	Jindalee Feedlot, approx 3kms from MR84 Burley Griffin Way

Notice under Clause 20 of the Road Transport (Mass, Loading and Access) Regulation 2005

BERRIGAN SHIRE COUNCIL, in pursuance of Division 4 of Part 2 of the Road Transport (Mass, Loading and Access) Regulation 2005, by this Notice, specify the routes and areas on or in which Road Trains may be used subject to any requirements or conditions set out in the Schedule.

Date: 19 August 2010.

ROWAN PERKINS, General Manager, Berrigan Shire Council (by delegation from the Minister for Roads)

SCHEDULE

1. Citation

This Notice may be cited as the Berrigan Shire Council Road Trains Notice No. 04/2010.

2. Commencement

This Notice takes effect on 12 September 2010.

3. Effect

This Notice remains in force until 12 September 2010.

4. Application

This Notice applies to those Road Trains which comply with Schedule 1 of the Road Transport (Mass, Loading and Access) Regulation 2005 and Schedule 4 of the Road Transport (Vehicle Registration) Regulation 1998.

Туре	Road No.	Road Name	Starting Point	Finishing Point	Conditions
RT		Corcoran Street, Berrigan	MR564 Jerilderie Street, Berrigan	Drummond Street, Berrigan	Only to be used for Road Train access when Chanter Street, Berrigan is temporarily closed.
RT		Drummond Street, Berrigan	Corcoran Street, Berrigan	HW 20 Riverina Highway, Berrigan	Only to be used for Road Train access when Chanter Street, Berrigan is temporarily closed.

Notice under Clause 20 of the Road Transport (Mass, Loading and Access) Regulation 2005

CABONNE COUNCIL, in pursuance of Division 4 of Part 2 of the Road Transport (Mass, Loading, Access) Regulation 2005, by this Notice, specify the routes and areas on or in which 25 metre B-Doubles may be used subject to any requirements or conditions set out in the Schedule.

Dated: 24th August 2010.

G. L. P. FLEMING, General Manager, Cabonne Council (by delegation from the Minister for Roads)

SCHEDULE

1. Citation

This Notice may be cited as Cabonne Council 4.6 Metre High Vehicle Route Notice No. 2/2010.

2. Commencement

This Notice takes effect on date of gazettal.

3. Effect

This Notice remains in force until it is amended or repealed.

4. Application

This Notice applies to those 4.6 metre high vehicles which comply with Schedule 1 of the Road Transport (Mass, Loading and Access) Regulation 2005 and Schedule 2 of the Road Transport (Vehicle Registration) Regulation 2007.

Туре	Road No.	Road Name	Starting Point	Finishing Point	Conditions
25.	MR233.	Renshaw-McGirr Way, Cabonne Council.	Parkes Shire Council boundary.	Wellington Shire Council boundary.	
25.	LRI04.	Gundong Road, Cabonne Council.	Obley Road, Obley.	Narromine Shire Council boundary.	80 km/hr speed limit applies. Travel not permitted on school days between 8am and 9.30am and between 2.30pm and 4pm.
25.	LR040.	Yoorooga Road, Cabonne Council	Gundong Road.	Renshaw- McGirr Way.	80 km/hr speed limit applies. Travel not permitted on school days between 8am and 9.30am and between 2.30pm and 4pm.
25.	LR001.	Baldry Road, Cabonne Council.	Renshaw- McGirr Way.	Railway Parade, Cumnock.	80 km/hr speed limit applies. Travel not permitted on school days between 8am and 9.30am and between 2.30pm and 4pm.
25.	000.	MacLaughlan Street, Cumnock.	Railway Parade, Cumnock.	Obley Street, Cumnock.	50 km/hr speed limit applies. Travel not permitted on school days between 8am and 9.30am and between 2.30pm and 4pm.
25.	LR049.	Gumble Road, Cabonne Council.	Local Road 001 Baldry Road.	Windeyer Street Intersection, Manildra.	80 km/hr speed limit applies. Travel not permitted on school days between 8am and 9.30am and between 2.30pm and 4pm.

25.	000.	Orange Street, Manildra.	Windeyer Street Intersection, Manildra.	Whitton Street, Manildra.	80 km/hr speed limit applies. Travel not permitted on school days between 8am and 9.30am and between 2.30pm and 4pm.
25.	000.	Orange Street, Manildra.	Whitton Street, Manildra.	Loftus Street, Manildra.	50 km/hr speed limit applies. Travel not permitted on school days between 8am and 9.30am and between 2.30pm and 4pm.
25.	000.	Loftus Street, Manildra.	Orange Street, Manildra.	Derowie Street, Manildra.	50 km/hr speed limit applies. Travel not permitted on school days between 8am and 9.30am and between 2.30pm and 4pm.
25.	000.	Derowie Street, Manildra.	Loftus Street, Manildra.	State MR61 Kiewa Street, Manildra.	50 km/hr speed limit applies. Travel not permitted on school days between 8am and 9.30am and between 2.30pm and 4pm.

Notice under Clause 20 of the Road Transport (Mass, Loading and Access) Regulation 2005

KEMPSEY SHIRE COUNCIL, in pursuance of Division 4 of Part 2 of the Road Transport (Mass, Loading, Access) Regulation 2005, by this Notice, specify the routes and areas on or in which 25 metre B-Doubles may be used subject to any requirements or conditions set out in the Schedule.

Dated: 24 August 2010.

DAVID RAWLINGS, General Manager, Kempsey Shire Council (by delegation from the Minister for Roads)

SCHEDULE

1. Citation

This Notice may be cited as Kempsey Shire Council 25 Metre B-Double Route Notice No. 02/2010.

2. Commencement

This Notice takes effect on the date of gazettal.

3. Effect

This Notice remains in force until 1st September 2015 unless it is amended or repealed earlier.

4. Application

This Notice applies to those 25 metre B-Double vehicles which comply with Schedule 1 of the Road Transport (Mass, Loading and Access) Regulation 2005 and Schedule 2 of the Road Transport (Vehicle Registration) Regulation 2007.

Туре	Road Name	Starting Point	Finishing Point
25.	South West Rocks Road, Gladstone.	1052 South West Rocks Road.	Old Station Road – southern intersection.
25.	Old Station Road, Hampden Hall.	South West Rocks Road.	Gorman Lane.
25.	Rawson Street, Smithtown.	Smithtown Road.	Park Street.

Road Transport (General) Act 2005 Class 3 Truck and Dog Trailer Combination Notice

I, Michael Bushby, Chief Executive of the Roads and Traffic Authority, in pursuance of Part 2, Division 5 of the *Road Transport (Mass, Loading and Access) Regulation 2005*, by this Notice, exempt Class 3 truck and dog trailer combinations from the provisions of Clause 6 (1) and (2) of Schedule 1 to that Regulation, subject to the conditions and requirements set out in this Notice.

Michael Bushby Chief Executive Roads and Traffic Authority

Schedule Part 1 – Preliminary

1.1 Citation

This Notice may be cited as the *Class 3 Truck and Dog Trailer Combination Notice* 2010.

1.2 Commencement

This Notice takes effect on the 2 September 2010.

1.3 Effect

This Notice remains in force until 1 September 2015 unless it is amended or repealed earlier.

1.4 Repeal

This Notice repeals and replaces the *General Class 3 Truck and Dog Trailer Combination Notice 2005*, that was published in Government Gazette No. 164 at pages 11483 to 11492 on 23 December 2005 and subsequently amended from time to time.

1.5 Interpretations

- **1.5.1** Unless stated otherwise in this Notice, the words and expressions used in this Notice have the same meaning as those defined the *Road Transport (General) Act* 2005
- **1.5.2** Except where a contrary intention is indicated, the index, diagrams and notes in the text of this Notice do not form part of this Notice.

Part 2 - Application

2.1 This Notice applies to a Class 3 truck and dog trailer combination with total mass limit exceeding the limit specified in Schedule 1 of the *Road Transport (Mass, Loading and Access) Regulation 2005*, but does not exceed the limit specified in clause 3.2 of this Notice.

Note: This Notice only applies to truck and dog trailer combinations with a hauling unit of a gross combination mass (GCM) in excess of 42.5 tonnes.

To be eligible to load in excess of 42.5 tonnes, you **must** meet all of the requirements specified in this Notice.

Part 3 – Operating and travel requirements

3.1 Operating requirements

- **3.1.1** A copy of this Notice must be carried in the driving compartment whenever the vehicle is operating as a Class 3 truck and dog trailer combination and must be produced to an authorised officer when requested.
- **3.1.2** A vehicle operating under this Notice must comply with all the conditions of this Notice.
- **3.1.3** Unless stated otherwise, Class 3 truck and dog trailer combinations operating under this Notice must comply with the provisions of road transport legislation as defined by Section 5 of the *Road Transport (General) Act 2005*.

Note: The requirements of road transport legislation, applicable to truck and dog trailer combinations are outlined in the *Information Sheet: Truck & Dog Trailer Combinations Over 42.5 Tonnes*, which is available on the RTA's website.

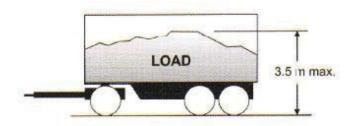
3.2 Travel requirements

A vehicle operating under this Notice may operate on all roads, except where prohibited by a signposted mass or dimension limit.

Part 4 – Special Requirements

4.1 Load height – 3 axle dog trailers only

Unless the RTA otherwise approves in writing, the height of the load on any three axle dog trailer must not exceed 3.5 metres.



4.2 Mass limits

4.2.1 Gross mass limits

The gross mass of a Class 3 truck and dog trailer combination must be the lowest of:

- (a) the sum of the axle and axle group mass limits as determined in Table 1, Clause 2, Schedule 1 to the *Road Transport (Mass, Loading and Access) Regulation* 2005.
- (b) the mass limits for axle spacings as determined by Table 2, Clause 5, Schedule 1 of the *Road Transport (Mass, Loding and Access) Regulation 2005*.
- (c) the sum of the gross vehicle mass (GVM) limits for the hauling unit and the dog trailer;
- (d) the gross combination mass (GCM) limit of the hauling unit; or
- (e) 50.0 tonnes.

4.2.2 Mass limits relating to axle spacing

The extreme axle spacing for a three-axle dog trailer with a single axle at the front and a tandem axle group at the rear of the trailer must exceed 4.3 metres.

Example: The extreme axle spacing for a **three axle** dog trailer, ie the distance between the centre of the first axle and the centre of the last axle, must be more than 4.3 metres.

If your trailer does not comply with this minimum axle spacing requirement, the combined weight of your truck and dog trailer and load (gross mass of the combination) **must not exceed** 42.5 tonnes.

4.2.3 Mass ratio

The loaded mass of a dog trailer must not exceed by more than 25 percent, the loaded mass of the towing vehicle.

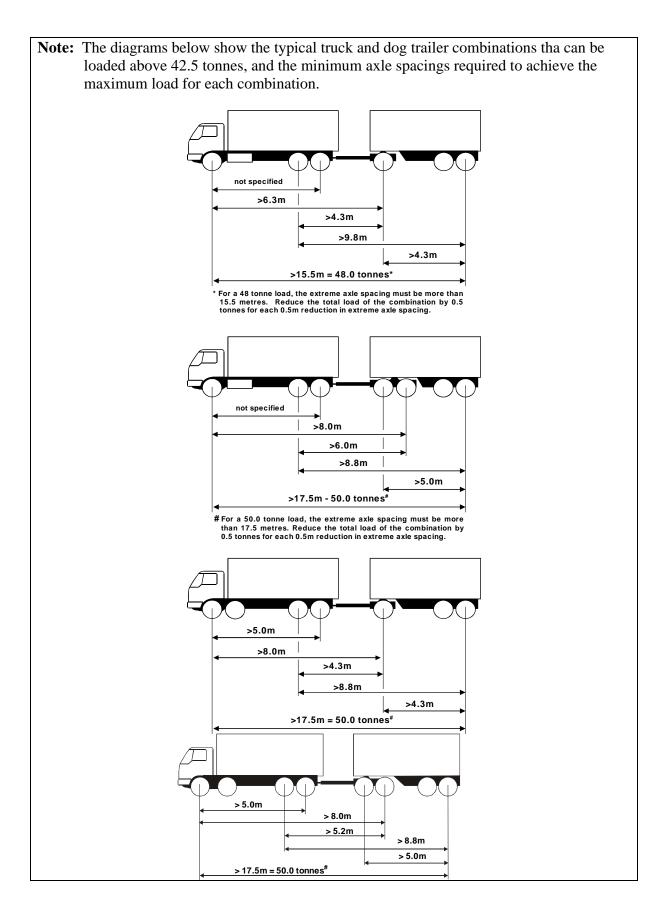
4.3 Suspension systems

Class 3 truck and dog trailer combinations operating under this Notice must be fitted with an approved air suspension system on all axles or axle groups of the combination, with the exception of the steer axle or twin steer axle group of the hauling unit.

4.4 Gradeability of combinations

A Class 3 truck and dog trailer combination must be capable of starting movement on a 12% gradient, and maintaining a constant speed of 70 km/h on a 1% gradient when operating at the nominated gross combination mass.

Note: The approximate power to weight ratio required to meet the gradeability standard is 6.4 hp/tonne (4.8 kW/tonne)



Road Transport (General) Act 2005

CLASS 2 B-DOUBLE NOTICE

I, Michael Bushby, Chief Executive of the Roads and Traffic Authority, in pursuance of Division 4 of Part 2 of the Road Transport (Mass, Loading and Access) Regulation, 2005, hereby revoke all previous B-Double route approvals, and by this Notice, specify the areas and routes on which the vehicles as described in Part 2 of the Schedule to this Notice, that comply with Schedule 2 of the Road Transport (Vehicle Registration) Regulation 2007, and the mass and dimension limits specified in the Road Transport (Mass, Loading and Access) Regulation 2005, may be used on road or road related area or within areas specified in Part 3 of the Schedule subject to any requirements or conditions set out in the Schedule.

Michael Bushby Chief Executive Roads and Traffic Authority

Schedule

Explanatory Note

This Notice replaces the *General B-Double Notice 2005*, that was published in Government Gazette No. 7 at pages 136 to 358 on 13 January 2006 and subsequently amended from time to time

Part 1 – Preliminary

1.1 Citation

This Notice may be cited as the *Class 2 B-Double Notice 2010*.

1.2 Commencement

This Notice takes effect on the 2 September 2010

1.3 Effect

This Notice remains in force up to and including 1 September 2015 unless it is amended or repealed earlier.

1.4 Interpretations

- 1.4.1 Unless stated otherwise, the words and expressions used in this Notice have the same meaning as those defined in the *Road Transport (General) Act 2005*.
- 1.4.2 Except where a contrary intention is indicated, the index and notes in the text of this Notice do not form part of this Notice.

Part 2 - Application

2.1 This Notice applies to vehicles operating as a B-Double with a length that exceeds 19 metres to a maximum of 25 metres.

Note B-Doubles with an overall length, not greater than 19 metres and with a total mass not exceeding 50 tonnes are general access vehicles and may operate on all roads, except where prohibited by a load and or dimension limit specified for a road, bridge, causeway or ferry by a sign or notice.

Part 3 – Operating and Travel Conditions

3.1 Operating requirements

- 3.1.1 A copy of this Notice, **excluding Appendix 1**, must be carried in the driving compartment whenever the vehicle is operating as a B-Double to which this Notice applies, and must be produced when requested to do so by a police officer or an authorised officer.
- 3.1.2 All conditions of this Notice are to be observed when a vehicle is operating as a B-Double to which this Notice applies.
- 3.1.3 Unless a contrary intention is stated by this Notice, a vehicle operating as a B-Double under this Notice must comply with the statutory requirements of the road transport legislation as defined by Section 5 of the *Road Transport (General) Act 2005*.

Note Further information on vehicles operating as a Class 2 B-Double is outlined in the *Class 2 B-Double Fact Sheet* and is available on the RTA website: www.rta.nsw.gov.au/heavyvehicles.

3.2 Approved Routes

- 3.2.1 A B-Double operating under this Notice may operate only on routes and in areas listed in **Appendix 1**.
- 3.2.2 The travel conditions which apply to an approved route or area must be observed.
 - 3.2.3 Deviation from approved routes is not permitted except in emergencies. Emergency route deviations may be made only if the vehicle has been exempted by the Authority.

Note For the purposes of Clause 3.3.3, an emergency is of the type described in Clause 75 *Road Transport (Mass, Loading and Access) Regulation 2005*.

APPENDIX 1 – CLASS 2 B-DOUBLE APPROVED ROUTES IN NEW SOUTH WALES CONTENTS

NSW Region	Page					
Part 1 Sydney Region						
- 25-metre B-double Routes	1					
Part 2 Western Region						
- 25-metre B-double Routes	33					
Part 3 Northern Region						
- 25-metre B-double Routes	63					
Part 4 Hunter Region						
- 25-metre B-double Routes	.95					
Part 5 South Western Region						
- 25-metre B-double Routes1	17					
Part 6 Southern						
- 25-metre B-double Routes2	205					

APPENDIX 1 - Part 1 –NSW Sydney Region 25 metre B-Double Routes

State Routes						
Туре	Road No	Approved Road	Starting Point	Finishing Point	Conditions	
-,.		Abbott Rd, Seven Hills	M2 Hills Motorway	Seven Hills Rd, Seven	00.10.10.10	
25	644	·		Hills		
25	044	Abercrombie	Cleveland St,	Wattle St, Ultimo	Only northbound	
٥٢	170	St, Chippendale	Chippendale	Wattie St, Oitimo	travel	
25	170	Alfords Point Rd, Menai	New Illawarra Rd,	Davies Rd. Padstow		
25	190	Allorus Foliti Nu, Meriai	Lucas Heights	Davies Nu. Fausiow		
20	190	Allen St, Pyrmont	Pyrmont Bridge Rd,	Harris St, Ultimo	Only southboun	
25	170	7 mon ot, i gimone	Pyrmont	Tiding St, Citimo	travel	
23	170	Anzac Pde, Moore Park	Flinders St,	Bunnerong Rd,		
25	171	, meast as, mostor and	Paddington	Daceyville		
25	178	Narellan Rd	Appin Rd,	The Northern Rd,		
	1.76	. Tar ona Tta	Campbelltown	Narellan		
			'			
25	177	Appin Rd,	Wollondilly Council	Moore-Oxley Bypass,		
		Campbelltown	boundary, near Appin	Campbelltown		
		Bay St, Rockdale	Princes Hwy,	The Grand Pde,		
25	169		Rockdale	Brighton-le-Sands		
25	683/537	Balmoral St, Blacktown	Third Ave, Blacktown	Reservoir Rd, Blacktown		
		Babbage Rd, Roseville	Boundary St,	Warringah Rd, Roseville		
25	328	Dabbage Nu, Noseville	Roseville	Waitingait Na, Noseville		
	020	Bangor Bypass,	River Rd, Sutherland	New Illawarra Rd, Menai		
25	663	Bangor	,	·		
		Bathurst St, Pitt Town	Pitt Town Rd,	Chatham St, Pitt Town		
25	181		McGraths Hill			
		Bayswater St,	Lyons Rd	Westbourne St		
25	395	Drummoyne				
05	(4)	Beauchamp Rd,	Botany Rd,	Denison St,		
25	616	Banksmeadow	Banksmeadow Camdon Valley Way	Banksmeadow ME Matanuau		
25	686	Beech Rd, Prestons	Camden Valley Way, Prestons	M5 Motorway		
		Beecroft Rd, Beecroft	Epping Rd, Lane	Pennant Hills Rd,	Travel not	
		Deecroit Ru, Deecroit	Cove	Beecroft	permitted 6-10	
				Doodron	a.m. & 3-7 p.m.	
					Epping railway	
25	139				bridge	
		Bells Line of Rd, North	Kurrajong Rd,	Redbank Rd, North		
25	184	Richmond	Richmond	Richmond		
25	670	Bernera Rd, Prestons	M7 Motorway on	Jedda Rd, Prestons		
			ramp			
		Bexley Rd	Canterbury Rd,	Forest Rd, Bexley		
25	169	DI II DI	Campsie	M I O DI II		
)E	440	Blacktown Rd,	Prospect Hwy,	Main St, Blacktown		
25	642	Blacktown Blaxland Rd	Prospect	Enning Dd Enning		
25	139	מאומווע אוומוגמוט Ku	Lane Cove Rd, Ryde	Epping Rd, Epping		

ı	T = 0	I a	
190	Boorea St, Auburn	Olympic Dr, Lidcombe	Rawson St, Auburn
636	Boronia Rd	Hume Hwy, Chullora	Juno Pde
155		Penrith	Kurrajong Rd, Richmond
170	Botany Rd, Rosebery	Regent St, Waterloo	Gardeners Rd, Mascot
170	Botany Rd	Mill Pond Rd, Mascot	Bunnerong Rd, Matraville
656	Boundary Rd, Cherrybrook	Pennant Hills Rd, Pennant Hills	New Line Rd, Dural
328	Boundary St, Roseville	Pacific Hwy, Roseville	Babbage Rd, Roseville
5	Broadway, Ultimo	Harris St, Ultimo	Parramatta Rd, Ultimo
659	Bourke St, Mascot	O'Riordan St, Mascot	Coward St, Mascot
182	Bridge St, Windsor	Macquarie St, Windsor	Wilberforce Rd, Wilberforce
647	Bringelly Rd	Camden Valley Way, Leppington	The Northern Rd, Bringelly
638	Brunker Rd	Hume Hwy, Greenacre	Rookwood Rd, Yagoona
616	Bumborah Point Rd, Matraville	Botany Rd	Military Rd
643	Bungarribee Rd, Blacktown	Blacktown Rd, Blacktown	Reservoir Rd, Blacktown
171	Bunnerong Rd, Daceyville	Anzac Pde, Randwick	Botany Rd, Chifley
166	Hill	Centennial Ave,Lane Cove	Victoria Rd, Huntleys Point
534	Cabramatta Rd	Hume Hwy, Cabramatta	Elizabeth Dr, Mt Pritchard
592	Cahill Expressway, Circular Quay	Eastern Distributor, Moore Park	Sydney Harbour Tunnel
	Carlingford Rd, Epping	Beecroft Rd, Epping	Pennant Hills Rd, Carlingford
620	Camden Bypass,	Narellan Rd, Narellan	Burragorang Rd,
620	Camden Valley Way,	Narellan Rd, Narellan	Hume Hwy, Crossroads
177	Campbelltown Rd, Leumeah	Moore-Oxley Bypass, Campbelltown	Hume Hwy, Crossroads
183	Canal Rd, St Peters	Princes Hwy, St Peters	Ricketty St, St Peters
181	Chatham St, Pitt Town	Bathurst St, Pitt Town	Eldon St, Pitt Town
662	Captain Cook Dr, Caringbah	Taren Point Rd, Caringbah	Gannons Rd Nth
629	Carlisle Ave, Mount Druitt	Roper Rd, Minchinbury	Woodstock Ave, Mount Druitt
	636 155 170 170 656 328 5 659 182 647 638 616 643 171 166 534 592 373 620 620 177 183 181 662	Bosworth St, Richmond	190

Tura	Dood No.	Annual Dood	Ctarting Daint	F: : :	0 11/1
Туре	Road No	Approved Road	Starting Point	Finishing Point	Conditions
		Castlereagh Rd, Penrith	Mulgoa Rd, Mulgoa	Cranebrook Rd,	
				Cranebrook second northbound	
0.5	455			Cranebrook Rd	
25	155	O a diama a di Dal Assa a	Condo anno d Dd		
		Castlereagh Rd, Agnes	Springwood Rd,	Bosworth St, Richmond	
25	570	Banks	Agnes Banks		
25	370	Castle Hill Rd, West	Pennant Hills Rd,	Old Northern Rd, Castle	
		Pennant Hills	West Pennant Hills	Hill	
25	156		Troot rommant rimo		
		Cattai Rd, Pitt Town	Eldon St, Pitt Town	Wisemans Ferry Rd,	
25	181			Cattai	
		Centenary Dr,	Roberts Rd,	Homebush Bay Dr,	
		Strathfield	Punchbowl	Homebush Bay	
25	200				
		Centennial Ave,Lane	Epping Rd, Lane	Burns Bay Rd, Hunters	
25	166	Cove	Cove	Hill	
		Canterbury Rd,	Milperra Rd,	Old Canterbury Rd,	
25	167	Canterbury Ru,	Bankstown	Ashbury	
23	107	Church St, Putney	Concord Rd, Rhodes	Devlin St, Putney	
25	200	Charen St, Fathey	Concord Na, Knodes	Deviiii St, i utiley	
		Church St, Parramatta	Parramatta Rd,	Great Western Hwy,	
			Ultimo	Parramatta	
25	5				
25	1	City Rd, Chippendale	City Rd, Chippendale	Broadway, Glebe	
			Dobroyd Pde,	The Crescent, Lilyfield	
25	650	City West Link, Lilyfield	Lilyfield	-	
25	190	Clancy St, Padstow	Davies Rd	Henry Lawson Dr	
		Cleveland St , Surry	Anzac Pde, Moore	City Rd, Chippendale	Travel not
		Hills	Park		permitted: 6-10
25	330				a.m. & 3-6 p.m.
		Concord Rd, Rhodes	Homebush Bay Dr,	Church St, Putney	
25	200		Homebush Bay		
25	200	Condamine St, North	Pittwater Rd, North	Old Pittwater Rd, North	
		Manly	Manly	Manly	
25	164	Iviailly	iviarily	iviailly	
		Cowpasture Rd,	Bringelly Rd,	The Horsley Dr, Wetherill	
		Leppington	Leppington	Park	
25	648				
23	648	Cowpasture Rd,	Bringelly Rd,	Camden Valley Way,	
		Leppington	Leppington	Leppington	
	100		0 11 1 5 1	N	
	630	Cranebrook Rd,	Castlereagh Rd,	Northern Rd, Llandilo	
0.5		Castlereagh	Penrith, 2nd ramp		
25			Dunahhamil Dal	Lluma a Llum	
05		Coronation Pde, Enfield	Punchbowl Rd, Enfield	Hume Hwy	
25	668	South Control Del Month		Hamaka I D. D.	
25	//0	Concord Rd, North	Leicester Av,	Homebush Bay Dr,	
25	668	Strathfield	Strathfield	Rhodes Kent St. Masset	
25	659	Coward St, Mascot	Bourke St, Mascot	Kent St, Mascot	
20	007	Croydon Rd, Hurstville	Queens Rd,	Forest Rd, Bexley	
25	168	oroyaon ita, maistville	Hurstville	. orose ita, boxicy	
	100	Cumberland Hwy –	Hume Hwy, Liverpool	Hume Hwy, Liverpool	
		James Ruse Dr			
25	13				

Туре	Road No	Approved Road	Starting Point	Finishing Point	Conditions
		Dacey Ave, Moore Park	South Dowling St,	Anzac Pde, Moore Park	
25	528		Waterloo		
25	190	Davies Rd. Padstow	Alfords Point Rd, Menai	Fairford Rd, Bankstown	
		Denison St, Banksmeadow	Beauchamp Rd, Banksmeadow	Wentworth Ave,	
25	616			Pagewood	
25	200	Devlin St, Putney	Church St, Putney	Lane Cove Rd, Ryde	
25	650	Dobroyd Pde, Lilyfield	Wattle St, Ashfield	City West Link, Lilyfield	
25	537	Duke St, Rooty Hill	Railway St, Rooty Hill	Woodstock Ave, Rooty Hill	
2.5	337	Eastern Distributor,	South Dowling St,	Cahill Expressway,	
25	6007	Moore Park	Rosebery	Circular Quay	
25	537	Eastmarket St, Richmond	Lennox St, Richmond	Windsor St, Richmond	
25	181	Eldon St, Pitt Town	Chatham St, Pitt Town	Cattai Rd, Pitt Town	
25	535	Elizabeth Dr, Liverpool	The Northern Rd, Luddenham	Copeland St (Hume Hwy), Liverpool	
25	609	Elizabeth St, Wetherill Park	The Horsley Dr, Wetherill Park	Victoria St, Wetherill Park	
25	373	Epping Rd, Lane Cove	Longueville Rd, Lane Cove	Beecroft Rd, Beecroft	Travel not permitted 6-10 a.m. & 3-7 p.m. on Epping railway bridge
25	629	Erskine Park Rd, Erskine Park	Mamre Rd, Erskine Park	Roper Rd, Minchinbury	
0.5	400	Fairford Rd, Bankstown	Davies Rd. Padstow	Stacey St, Bankstown	
25	190	Flinders St, Paddington	South Dowling St,	Anzac Pde, Moore Park	
25	171	Timuers St, Faddington	Moore Park	Alizaci de, Moore i ark	
25	617	Foreshore Rd, Botany	General Holmes Dr, Kyeemagh	Botany Rd, Banksmeadow	
25	529	Forest Way, Frenchs Forest	Mona Vale Rd, Terrey Hills	Warringah Rd, Frenchs Forest	
25	168	Forest Rd, Bexley	Croydon Rd, Hurstville	Stoney Creek Rd, Bexley	
25	168	Forest Rd, Padstow	Henry Lawson Dr, Riverwood	Queens Rd, Hurstville	
25	168	Forest Rd, Bexley	Stoney Creek Rd, Beverly Hills	Wickham St, Wolli Creek	
25	537	Francis Rd, Rooty Hill	Rooty Hill Rd Sth, Rooty Hill	Railway St, Rooty Hill	
25	650	Frederick St, Ashfield	Milton St, Ashfield	Wattle St, Ashfield	
25	161	Galston Rd, Dural	Old Northern Rd, Dural	Mid-Dural Rd, Glenorie	

Туре	Road No	Approved Road	Starting Point	Finishing Point	Conditions
		Garfield Rd East,	Garfield Rd West,	Windsor Rd, Box Hill	
25	546	Riverstone	Riverstone		
	0.10	Garfield Rd West,	Richmond Rd,	Garfield Rd East,	
25	546	Riverstone	Marsden Park	Riverstone	
25	183	Gardeners Rd, Mascot	Kent St, Mascot	Anzac Pde, Kingsford	
		General Holmes Dr,	Foreshore Rd,	Joyce Dr, Mascot	
25	194	Mascot Canaral Halman Dr	Botany The Grand Pde,	Foreshare Dd Datany	
25	194	General Holmes Dr, Kyeemagh	Monterey	Foreshore Rd, Botany	
25	154	George St, Bligh Park	Richmond Rd, Bligh Park	Macquarie St, South Windsor	
25	549	Georges River Rd, Enfield South	Coronation Pde, Enfield South	Milton St	
25	170	Gibbons St, Redfern	Wyndham St, Redfern	Regent St, Redfern	
25	646	Gipps Rd, Smithfield	Hassall St, Smithfield	Greystanes Rd, Greystanes	
25	680	Glenfield Rd, Glenfield	Campbelltown Rd, Glenfield	Canterbury Rd, Glenfield	Travel 10.00am- 3.00pm Mon-Fri only
25	651	Gore Hill Fwy, Gore Hill	Warringah Fwy, Gore Hill	Pacific Hwy, Lane Cove	S,
25	395	Great North Rd, Five Dock	Parramatta Rd, Five	Lyons Rd, Five Docks	
25	5	Great Western Hwy, Parramatta	Church St, Parramatta	Russell St, Emu Plains	
25	646	Greystanes Rd, Greystanes	Gipps Rd, Smithfield	Great Western Hwy, Pendle Hill	
25	646	Hassall St, Smithfield	Victoria St, Wetherill Park	Gipps Rd, Smithfield	
25	170	Harris St, Ultimo	Allen St, Pyrmont	Regent St, Chippendale	Southbound travel only
25	512	Heathcote Rd, Waterfall	Princes Hwy, Waterfall	Newbridge Rd, Moorebank	Offiny
25	170	Henderson Rd,Redfern	Botany Rd, Redfern	Wyndham St, Redfern	
25	508	Henry Lawson Dr, Milperra	M5 Motorway, Milperra	Woodville Rd, Villawood	
25	508/168	Henry Lawson Dr, Padstow	Alfords Point Rd, Padstow	Forest Rd, Padstow	
25	200	Homebush Bay Dr, Homebush Bay	Centenary Dr, Strathfield	Concord Rd, Rhodes	
25	184	Hawkesbury Valley Way, Clarendon	Macquarie St, Windsor	Windsor St, Richmond	
25	570	Hawkesbury Rd, Agnes Bank	Castlereagh Rd, Agnes Banks	Castlereagh Rd, Agnes Banks	
25	681	Hoxton Park Rd, Hoxton Park	Cowpasture Rd, Hoxton Park	Hume Hwy, Liverpool	
25 25	2	Hume Hwy (Liverpool Rd)	Nepean River bridge, Menangle	Parramatta Rd, Ashfield	
]				

Type	Road No	Approved Road	Starting Point	Finishing Point	Conditions
25	670	Jedda Rd, Prestons	Bernera Rd, Prestons	Joadja Rd, Prestons	
		Joseph St, Chullora	Rookwood Rd,	Olympic Dr, Lidcombe	
25	190		Chullora		
25	670	Joadja Rd, Prestons	Jedda Rd, Prestons	Hoxton Park Rd,	
		. 5.11	0 1111	Prestons	
25	658	Joyce Dr, Mascot	General Holmes Dr, Mascot	O'Riordan St, Mascot	
23	030		Boronia Rd,	Punchbowl Rd,	
25	636	Juno Pde, Greenacre	Greenacre	Greenacre	
25	659	Kent St, Mascot	Coward St, Mascot	Ricketty St, Mascot	
25	659	Kent St, Mascot	Ricketty St, St Peters	Gardeners Rd, Mascot	
23	037	King St, Newtown	Princes Hwy,	Sydney Park Rd,	
25	1	Timg et a treme time	Sydenham	Alexandria	
		King Georges Rd,	Princes Hwy,	Punchbowl Rd,	
25	200	Blakehurst	Blakehurst	Punchbowl	
25	227	Kingsway, Gymea	Princes Hwy, Gymea	Taren Point Rd,	
25	227	Kissing Point Rd,	Silverwater Rd,	Caringbah James Ruse Dr,	
25	574	Dundas	Dundas	Oatlands	
-		Ku-ring-gai Chase Rd,	Freeway off-ramp	Freeway on-ramp	
25	366	Mt Colah			
		Kurrajong Rd,	March St, Richmond	Bells Line of Rd, North	
25	184	Richmond		Richmond	
25	200	Lane Cove Rd, Ryde	Devlin St, West Ryde	Ryde Rd, West Pymble	
			Raw Square,	Concord Rd	
25	668	Leicester Av, Strathfield	Strathfield	F 1 1 101	
		Lennox St, Richmond	Richmond- Blacktown Rd,	Eastmarket St, Richmond	
25	537		Blacktown	Richinona	
		Linden St, Sutherland	The Grand Pde,	River Rd, Sutherland	
25	663		Sutherland		
		Londonderry Rd	The Northern Rd,	Lennox St, Richmond	
25	691		Luddenham		
٦F	272	Longueville Rd, Lane	Pacific Hwy, Lane	Epping Rd, Lane Cove	
25	373	Cove Lyons Rd, Five Docks	Cove Great North Rd, Five	Great North Rd, Five	
25	395	Lyons Ru, Tive Docks	Dock	Dock	
-				Hawkesbury Valley Way,	
25	154	Macquarie St, Windsor	George St, Bligh Park	Windsor	
25	512	Macquarie St, Liverpool	Hume Hwy, Liverpool	Terminus St, Liverpool	
25	312	Main St, Blacktown	Blacktown Rd,	Sunnyholt Rd, Blacktown	
25	642	Main Ot, Diacktown	Blacktown	Samphon Ra, Diacktown	
		Mamre Rd, Erskine	Elizabeth Dr, Kemps	Great Western Hwy, St	
25	536	Park	Creek	Marys	
	- 555	March St, Richmond	Eastmarket St,	Kurrajong Rd, Richmond	
25	184		Richmond	. 0	
٥٦	205	Marlborough St,	Lyons Rd	Westbourne St	
25	395	Drummoyne Marlborough Rd,	Parramatta Rd,	Entire length	
		Homebush West	Homebush West	Little length	
25	200				
		Marsh St, Arncliffe	West Botany Rd,	Sydney Airport	
25	168		Wolli Creek		

Туре	Road No	Approved Road	Starting Point	Finishing Point	Conditions
		Marsden Rd, West	From service station,	Victoria Rd	Southbound travel
		Ryde	1233 Victoria Rd		only
25	158	Memorial Av, Kellyville	Sunnyholt Rd,	Windsor Rd, Kellyville	
25	642	I Wellional Av, Kellyville	Blacktown	windsor Ru, Kellyville	
20	012	Mid-Dural Rd, Glenorie	Galston Rd, Dural	Old Northern Rd, Middle	
25	548	·	,	Dural	
25	340	Mill Pond Rd, Mascot	General Holmes Dr,	Botany Rd, Mascot	
25	344		Mascot		
25	F 40	NAUL CA	Georges River Rd,	Frederick St	
25	549	Milton St Milperra Rd, Bankstown	Ashfield Newbridge Rd	Canterbury Rd,	
25	167	Airport	Newbridge Nu	Bankstown	
	107	Mona Vale Rd, Pymble	Ryde Rd, West	Pittwater Rd, Mona Vale	
25	162		Pymble		
25	177	Moore-Oxley Bypass,	Appin Rd,	Campbelltown Rd,	
		Campbelltown	Campbelltown	Leumeah	
25	155	Mulgoa Rd, Mulgoa	Park Rd, Wallacia	Great Western Hwy,	
25	100	iviulyoa Ku, iviulyoa	Paik Ru, Wallacia	Penrith	
				1 omin	
		Mulgoa Rd, Mulgoa	Penrith Land Fill,	Castlereagh Rd, Penrith	
25	155	MO LUU MA L	Mulgoa	ALL II D. I. C. LIIII	N. II.E. I
		M2 Hills Motorway	Epping Rd, North Ryde	Abbott Rd, Seven Hills	North Epping Tunnel subject to
			Ryue		Schedule 2,
					Clause 59, Road
					Transport (Safety
					and Traffic
					Management)
					(Road Rules)
25	6002				Regulation
					1999.Dangerous Goods not
					permitted in North
					Epping tunnel
		M4 Motorway	Parramatta Rd,	Great Western Hwy,	
25	6004		Concord	Lapstone	
25	6005	M5 Motorway	General Holmes Dr,	Hume Hwy, Prestons.	
			Kyeemagh		

Туре	Road No	Approved Road	Starting Point	Finishing Point	Conditions
25	6009	M7 Westlink including on and off ramps at the following locations: M5 Motorway, Bernera Rd, Cowpasture Rd, Elizabeth Dr, The Horsley Dr, Wallgrove Rd at Old Wallgrove Rd, M4 Motorway, Great Western Hwy, WoodstockAv, Power St, Richmond Rd, Sunnyholt Rd, Norwest Boulevard,Old Windsor Rd	M2 Motorway	South Western Motorway	
25	178	Narellan Rd, Blair Athol	Appin Rd, Campbelltown	The Northern Rd, Narellan	
25	190	New Illawarra Rd, Lucas Heights	Heathcote Rd, Lucas Heights	Alfords Point Rd, Menai	
25	512/167	Newbridge Rd, Liverpool	Terminus St, Liverpool	Milperra Rd, Bankstown Airport	
25	656	New Line Rd, Dural	Boundary Rd, Cherrybrook	Old Northern Rd, Round Corner	
25	160	Old Northern Rd, Baulkham Hills	Windsor Rd, Baulkham Hills	Mid-Dural Rd, Middle Dural	
25	635	Old Windsor Rd	Cumberland Hwy, Westmead	Sunnyholt Rd, Bella Vista	
25	635	Old Windsor Rd	Sunnyholt Rd - Memorial Rd Parklea	Windsor Rd, Kellyville	
25	652	Old Canterbury Rd	Hume Hwy, Liverpool	Edward St, Summer Hill	
25	663	Old Princes Hwy, Sutherland	Princes Hwy, Kirrawee	The Grand Pde, Sutherland	
25	190	Olympic Dr, Lidcombe	Joseph St, Chullora	Boorea St, Auburn	
25	658	O'Riordan St	Bourke Rd, Mascot	Botany Rd, Alexandria	
25	659	O'Riordan St, Mascot	Joyce Dr, Mascot	Bourke St, Mascot	
25	658	Robey St, Mascot	Qantas Dr	O'Riordan St	
25	10	Pacific Hwy, including link to Sydney-Newcastle Fwy (F3), Windybanks Interchange	Beaumont Rd, Mt Ku- ring-gai	Yallambee Rd, Berowa	
25	10	Pacific Hwy, between Cowan interchange and Windybanks interchange	Sydney-Newcastle Fwy	Sydney-Newcastle Fwy	
25	10	Pacific Hwy, Lane Cove	Gore Hill Fwy, Gore Hill	Sydney -Newcastle Fwy	
25	155	Park Rd	The Northern Rd, Luddenham	Silverdale Rd, Wallacia	

Туре	Road No	Approved Road	Starting Point	Finishing Point	Conditions
25	154	Parker St, Cambridge Park	The Northern Rd	Richmond Rd, Cambrid	go Dark
20	104	Parramatta Rd, Ultimo	Broadway, Ultimo	Church St,	ye Park
25	5		,	Parramatta	
		Pennant Hills Rd	Pacific Hwy,	James Ruse Dr, North	
25	13	Ditt Tayun Del MaCratha	Wahroonga	Parramatta	
25	181	Pitt Town Rd, McGraths Hill	Windsor Rd, McGraths Hill	Bathurst St, Pitt Town	
		Pittwater Rd, Mona	Mona Vale Rd,	Condamine St, North	
25	164	Vale	Mona Vale	Manly	
25	669	Port Hacking Rd, Nth Sylvania	Princes Hwy, Sylvania	Kingsway, Caringbah	
25	007	Power St, Glendenning	M7 southbound off	Rooty Hill Rd North,	
	653		ramp	Glendenning	
	000	President Ave, Rockdale	Princes Hwy,	The Grand Pde,	
25	667		Kogarah	Monterey	
		Princes Hwy,	F6 Southern Freeway, Waterfall	King St, Newtown	
25	1	Prospect Hwy, Prospect	Western Fwy,	Blacktown Rd,	
25	642	Prospect nwy, Prospect	Prospect	Blacktown	
		Prospect Hwy,	Wall Park Av,	Seven Hills Rd,	
25	644	Blacktown	Blacktown	Seven Hills	
		Punchbowl Rd, Punchbowl	Canterbury Rd, Punchbowl	Coronation Pde, Enfield South	
25	549	Putty Rd, Wilberforce	Wilberforce Rd,	200m north of Packer	
		Fully Nu, Wilbertoice	Wilberforce	Rd, Blaxlands Ridge	
25	503	D 10:1 D1	M III CI IIII	· ·	
25	523	Pyrmont Bridge Rd, Ultimo	Wattle St, Ultimo	Victoria Rd, Pyrmont	Only northbound travel
20	020	Pyrmont Bridge Rd,	Victoria Rd, Pyrmont	Allen St, Pyrmont	Only southbound
25	170	Pyrmont		0 1 01	travel
25	168	Queens Rd, Hurstville	Forest Rd, Padstow	Croydon Rd, Hurstville	
2.5	100	Railway St, Rooty Hill	Francis Rd, Rooty	Duke St, Rooty Hill	
25	537	, ,	Hill	j	
25	190	Rawson St, Auburn	Boorea St, Auburn	St Hilliers Rd, Auburn	
			Redmyre Rd,	Leicester Av,	
25	668	Raw Square, Strathfield	Strathfield The Boulevarde,	Strathfield	
25	668	Redmyre Rd, Strathfield	Strathfield	Raw Square	
		Regent St, Waterloo	Cleveland St,	Gardeners Rd,	
25	170	Dogont Ct. Chianandala	Redfern	Mascot	Only could be a const
25	170	Regent St, Chippendale	Harris St, Ultimo	Cleveland St, Chippendale	Only southbound travel
25	683	Reservoir Rd,	Balmoral St,	M4 Motorway off	
		Blacktown	Blacktown	ramp	
25	183	Ricketty St, St Peters	Canal Rd, St Peters	Kent St, Mascot	
0.5	454	Richmond Rd,	Parker St, Cambridge	The Northern Rd,	
25	154	Cambridge Park Richmond- Blacktown	Park Balmoral St,	Cambridge Park Lennox St, Richmond	
25	F07	Rd, Blacktown	Blacktown	LOTHON St, INICHINIONA	
25	537	River Rd, Sutherland	Linden St, Sutherland	Bangor Bypass,	
25	663	or real outnoment	2doi: 34 oditionalid	Bangor	

Туре	Road No	Approved Road	Starting Point	Finishing Point	Conditions
71		Roberts Rd, Punchbowl	Wiley Av, Punchbowl	Centenary Dr,	
25	200		,	Strathfield	
25	658	Robey St, Mascot	Qantas Dr, Mascot	O'Riordan St, Mascot	
25	199	Rocky Point Rd, Sans Souci	Taren Point Rd, Taren Point	Princes Hwy, Kogarah	
25	100	Rookwood Rd,	Hume Hwy, Yagoona	Joseph St, Chullora	
25	190	Yagoona Ryde Rd, West Pymble	Lane Cove Rd, Ryde	Mona Vale Rd,	
25	162	Tryde Ru, West i yilibic		Pymble	
25	537	Rooty Hill Rd Nth, Plumpton	Woodstock Ave, Rooty Hill	Elizabeth Dr, Cecil Park	
25	537	Rooty Hill Rd Sth, Rooty Hill	Wallgrove Rd, Cecil Park	Francis Rd, Rooty Hill	
25	629	Roper Rd, Minchinbury	Erskine Park Rd, Erskine Park	Carlisle Ave, Mount Druitt	
	027	Sandringham St, Sans	Rocky Point Rd,	The Grand Pde,	
25	194	Souci	Sans Souci	Monterey	
		Seven Hills Rd, Seven	Prospect Hwy,	Old Windsor Rd,	
25	160	Hills	Blacktown	Seven Hills	
20	100	Silverwater Rd,	St Hilliers Rd, Auburn	Kissing Point Rd,	
25	190	Silverwater		Dundas	
25	157	Showground Rd, Castle Hill	Old Northern Rd	Windsor Rd, Baulkham Hills	
23	137	Southern Cross Dr,	General Holmes Dr,	South Dowling St,	
25	593	Mascot	Mascot	Rosebery	
		South Dowling St,	Southern Cross Dr,	Eastern Distributor,	
25	593	Rosebery	Mascot	Moore Park	
20	070	St Hilliers Rd, Auburn	Rawson St, Auburn	Silverwater Rd,	
25	190			Silverwater	
25	190	Stacey St, Bankstown	Fairford Rd, Bankstown	Hume Hwy, Bankstown	
23	190	Stoney Creek Rd,	Forest Rd, Peakhurst	Forest Rd, Bexley	
25	665	Beverly Hills		,	
)E	4.40	Sunnyholt Rd,	Main St, Blacktown	Memorial Av,	
25	642	Blacktown Sydney Harbour Tunnel	Cahill Expressway,	Kellyville Warringah Fwy, Gore	Harbour Tunnel: 5
25	6092		Circular Quay	Hill	a.m 11 p.m. only Dangerous Goods not permitted in Sydney Harbour Tunnel
25	528	Sydney Park Rd, Alexandria	King St, Newtown	Euston Rd, Alexandria	
20	020	Sydney -Newcastle	Pacific Hwy, Lane	Hawkesbury River	
25	6003	Freeway (F3)	Cove	bridge, Brooklyn	
25	199	Taren Point Rd, Caringbah	Kingsway, Miranda	Rocky Point Rd, Sans Souci	
			Macquarie St,	Newbridge Rd,	
25	578	Terminus St, Liverpool	Liverpool	Liverpool	
25	668	The Boulevarde, Strathfield	Coronation Pde, Enfield South	Redmyre Rd	
25	650	The Crescent, Lilyfield	City West Link, Lilyfield	Victoria Rd, Rozelle	

Туре	Road No	Approved Road	Starting Point	Finishing Point	Conditions
		The Grand Pde,	Sandringham St,	General Holmes Dr,	
25	194	Monterey	Sans Souci	Kyeemagh	
		The Grand Pde,	Old Princes Hwy,	Linden St, Sutherland	
0.5		Sutherland	Sutherland		
25	663	The Hardey Dr	Lluma Ilum I anguala	Wallaraya Dd	
25	609	The Horsley Dr	Hume Hwy, Lansvale	Wallgrove Rd, Horsley Park	
2.5	007		Narellan Rd, Narellan	Parker St, Cambridge	
25	154	The Northern Rd	Translati Iva, Ivai cilati	Park	
	1.7.	The Northern Rd,	Richmond Rd,	Richmon Rd, Bligh	
25	154	Cambridge Park	Cambridge Park	Park	
		The River Rd, Revesby	M5 Motorway,	M5 Motorway,	
			westbound on ramp	westbound on ramp	
0.5			and eastbound off	and eastbound off	
25 25	634	Third Ave Dleektown	ramp	ramp	
25	683	Third Ave, Blacktown	Sunnyholt Rd, Blacktown	Balmoral St, Blacktown	
		Victoria Rd	Church St ,	Pyrmont Bridge Rd,	
2F	1/5	violona iva	Parramatta	Pyrmont Bridge Rd,	
25	165	Victoria St, Wetherill		Elizabeth St, Wetherill	
		Park	Cumberland Hwy, Smithfield	Park	
25	609	Laik	Jimumolu	I dik	
		Wallgrove Rd, Cecil	Elizabeth Dr, Cecil	Rooty Hill Rd Sth,	
25	515	Park	Park	Rooty Hill	
25	313	Wall Park Av,	Blacktown Rd,	Prospect Hwy, Seven	
25	644	Blacktown	Blacktown	Hills	
	0	Wakehurst Parkway,	Warringah Rd,	Pittwater Rd, North	
		Frenchs Forest	Frenchs Forest	Narrabeen	
25	397				
		Warringah Rd,	Babbage Rd,	Wakehurst Parkway,	
25	397	Roseville	Roseville	Frenchs Forest	
2.5	377	Warringah Rd,	Wakehurst Parkway	Allambie Rd,	
		Frenches Forest		Frenches Forest	
25	328				
٥٢	/51	Warringah Fwy, Gore	Sydney Harbour	Gore Hill Fwy, Gore	
25	651	Hill	Tunnel Frederick St. Ashfield	Hill Debroyd Ddo	
25	650	Wattle St, Ashfield	Frederick St, Ashfield	Dobroyd Pde, Ashfield	
2.0	030	Wattle St, Ultimo	Abercrombie	Pyrmont Bridge Rd,	Only northbound
		au ou ou	St, Chippendale	Ultimo	travel
25	594) A/			
)E	244	Wentworth Av, Mascot	Wentworth Av,	Bunnerong Rd,	
25	344	West Botany St, Wolli	Mascot Wickham St, Wolli	Pagewood Marsh St, Arncliffe	
25	168	Creek	Creek	warsh St, Amellie	
23	100	Western Distributor,	Western Distributor	Anzac Bridge	
25	165	Pyrmont	Total Distributor	200 2ago	
		Westbourne St,	Bayswater St,	Victoria Rd,	
25	395	Drummoyne	Drummoyne	Drummoyne	
		Wickham St, Wolli	Forest Rd, Bexley	West Botany Rd,	
25	168	Creek		Wolli Creek	
20	100	Wilberforce Rd,	Bridge St, Windsor	King Rd, Wilberforce	
25	182	Wilberforce			
		Wiley Av, Punchbowl	King Georges Rd,	Roberts Rd,	
25	200	_	Blakehurst	Punchbowl	
25	200	<u> </u>			

Туре	Road No	Approved Road	Starting Point	Finishing Point	Conditions
		Windsor Rd, Northmead	Cumberland Hwy,	Redbank Rd, North	
25	184		Northmead	Richmond	
		Windsor St, Richmond	Hawkesbury Valley Way, Clarendon	Eastmarket St	
25	184	Wisemans Form, Dd		Old Northorn Dd	
25	181	Wisemans Ferry Rd, Cattai	Cattai Rd, Pitt Town	Old Northern Rd, Maroota	
25	640	Woodville Rd, Villawood	Henry Lawson Dr, Lansdowne	Parramatta Rd, Granville	Left turn not permitted from Woodville Rd into Rawson Rd
25	654	Woodstock Ave, Rooty Hill	M7 Motorway	Rooty Hill Rd Nth, Plumpton	
23	034	Wyndham St, Redfern	Henderson	Gibbons St, Redfern	
25	170	-	Rd,Redfern		
		0	ther Road Authorities		
		Li	infox Australia Pty Ltd		
Туре	Road	Approved Road	Starting Point		Conditions
25	No	Port Feeder Rd,	McPherson St,	Finishing Point	
23		Banksmeadow	Banksmeadow	Entire length	
Туре	Road No	Approved Road	ey Airport Corporation Starting Point		Conditions
Турс	IXOau IVO	Cooks River Ave,	Marsh St, Arncliffe	Finishing Point Airport Dr, Sydney	Conditions
25		Sydney Airport		Airport	
25		Airport Dr, Sydney Airport	Cooks River Ave, Sydney Airport	Qantas Dr, Sydney Airport	
25		Qantas Dr, Sydney Airport	Airport Dr, Sydney Airport	Joyce Dr, Mascot	
		Syde	 ney Cricket Ground Tru	et	
		- Syui	iey Cricket Ground Tru	ວ ເ	
Туре	Road No	Approved Road	Starting Point	Finishing Point	Conditions
25		Lang Rd, Moore Park	Anzac Pde	Driver Av, Moore Park	
25		Driver Av, Moore Park	Lang Rd, Moore Park	Sydney Football Stadium Carpark	
			dnov Borto Corneration		
	I		dney Ports Corporation	T	
Type	Road No	Approved Road	Starting Point	Finishing Point	Conditions
25		Friendship Rd, Port Botany	Simblist Rd, Port Botany	Bumborah Point Rd, Port Botany	
25		James Craig Rd, Rozelle	The Crescent, Glebe Island	The Crescent, Glebe Island	
25		Penrhyn Rd, Port Botany	Botany Rd, Banksmeadow	Port Botany	
25		Simblist Rd, Port Botany	Bumborah Point Rd, Port Botany	Friendship Rd, Port Botany	
25		Sommerville Rd, Rozelle	James Craig Rd, Rozelle	Entire length	

			Auburn City Counci	1	
• •	Road No	Approved Road	Starting Point	Finishing Point	Conditions
25		Bachell Ave, Lidcombe	Parramatta Rd	Shell Lidcombe Self Service	
25		Beaconsfield St, Silverwater	Skarratt St	rear, 30-32 Skarratt St	
25		Birnie Ave, Lidcombe	Parramatta Rd, Lidcombe	Carter St	
25		Birnie Ave, Lidcombe	Parramatta Rd	Bachell Av, Lidcombe	
25		Boorea, St, Lidcombe	Olympic Dr, Auburn	42 Boorea St, Auburn	
25		Carnarvon St	Silverwater Rd	NQX Terminal	
25		Carter St, Birnie	Hill Rd, Lidcombe	Parramatta Rd, Homebush	
25		Commercial Rd, Regents Park		Princes Rd East	
25		Derby St, Silverwater	Silverwater Rd	Entire length	Northbound-Left turn only from Silverwater Rd
25		Duck St – Short St – Junction St, Clyde	Parramatta Rd, Clyde	Parramatta Rd	Travel in listed direction only
25		Frances St, Auburn	Parramatta Rd	Grace Av, Auburn	
25		Gallipoli St, Lidcombe	Parramatta Rd	Shell Lidcombe Self Service	
25		Giffard St,	Silverwater Rd	Entire length	Left turn only from Silverwater Rd
25		Grace Av, Auburn	Frances St, Auburn	John St,Auburn	
23		Hall St, Auburn	St Hilliers Rd	Percy St	
25		Hampstead Rd, Auburn	Parramatta Rd	Highgate St, Auburn	
25		Highgate St, Auburn	Hampstead Rd, Auburn	Rawson St	
25		Hill Rd	Parramatta Rd, Lidcombe	Bennelong Rd, Homebush Bay	
25		Holker St, Silverwater	Silverwater Rd	Hill St, Newington	
25		John St, Auburn	Grace Av, Auburn	Parramatta Rd	
25		Junction St, Auburn	Short St	Cul-de-sac	
25		Manchester Rd, Auburn	The Crescent, Auburn	Entire length	
25		Newington Rd, Silverwater	Holker St, Newington	Entire length	
23 25		Nyrang St, Lidcombe Park Rd, Regents Park	Parramatta Rd Wellington Rd, Regents Park	27 Nyrang St Rose Cr, Regents Park	
23		Percy St, Auburn	Parramatta Rd	ACI Plastic Packaging	
25		Percy St, Auburn	Rawson St	ACI Plastic Packaging	
25		Princes Rd East, Regents Park	Park Rd	Entire length	
25		Rawson St, Auburn	St Hilliers Rd	Parramatta Rd	
25		River St, Silverwater	Silverwater Rd, Newington	Entire length	
25		Rose Cr, Regents Park	Park Rd, Regents Park	Entire length	
23		Silverwater industrial area	Area bound by Parrama	tta River, Duck River, Carna ot listed elsewhere in this do	
25		Skarratt St, Silverwater	Carnarvon St	Beaconsfield St and 30-32	
25		Slough Av, Rachael Cl, Newington	Holker St	Holker St	Right turn only on exit to Slough Ave and left turn to premises at the rear of

					Rachael Cl
					Nacriaci Ci
25		South Pde, Auburn	Rawson St, Auburn	The Crescent, Auburn	
25		Stubbs St	Carnarvon St,	Parramatta Rd, Auburn	
			Silverwater		
25		Suttor St, Silverwater	Carnarvon St,	Derby St, Silverwater	
			Silverwater		
25		The Crescent, Auburn	South Pde, Auburn	Manchester Rd, Auburn	
25		Uhrig St, Homebush Bay	Carter St, Homebush	Edwin Flack Av,	
25		Wellington Rd, Regents	Bay Council boundary	Homebush Bay Park Rd, Regents Park	
23		Park Park	Council bourlaary	ark Nu, Negenis i ark	
		Tunk			
			Bankstown City Coun	cil	
Туре	Road No	Approved Road	Starting Point	Finishing Point	Conditions
25		Amour St, Milperra	Marigold St, Revesby	Horsley Rd, Milperra	
25		Ashford Av, Milperra	Bullecourt Av, Milperra	Milperra Rd, Milperra	
25		Anzac St, Greenacre	Hume Hwy, Chullora	Brunker Rd, Chullora	
25		Beaconsfield St,	Marigold St, Revesby	M5 overbridge	
25		Revesby Biloela St Villawood	Miller Rd, Villawood	64 Biloela St, Villawood	Exit via Miller St to
25		Bildela St Villawood	Willel Ru, Villawoou	04 Biloeia St, Villawoou	Woodville Rd
25		Birmingham Ave,	Christina Rd	Southcorp No 4 depot	WOOdVIIIC IXU
20		Villawood	Offitsula ra	Southoof No Tacpot	
25		Bryant St, Padstow	Fairford Rd	Salt Pan Reserve	Left turns only at
					Fairford Rd
25		Bryant St, Padstow	Fairford Rd	35 Bryant St	
25		Bullecourt Av, Milperra	Horsley Rd, Milperra	Ashford Av, Milperra	
25		Carrington St, Revesby	Marigold St	Gordon Parker St, Milperra	
25		Christina Rd, Villawood	Woodville Rd,	Miller Rd, Villawood	
25		Dasea St, Chullora	Villawood Muir Rd, Chullora	Entire length	
25		Edgar St, Condell Park	Milperra Rd	Ilma St, Condell Park	
25		Fitzpatrick St, Milperra	Gordon Parker St,	Milperra Rd, Milperra	
20		1 nzpatriok ot, miliporta	Milperra	iviiiperra rea, iviiiperra	
25		Gibson Ave, Padstow	Canterbury Rd,	76 Gibson Av	
			Padstow		
25		Gordon Parker St,	Queen St, Milperra	Carrington St, Milperra	
25		Milperra Gow St, Padstow	Gibson Av, Padstow	Salt Pan Creek Reserve	
25		Horsley Rd, Milperra	Amour St, Milperra	Bullecourt Av, Milperra	
25		Ilma St, Condell Park	Edgar St, Condell Park	Willfox St, Condell Park	
25		Llewellyn Ave, Villawood	Woodville Rd,	Entire length	
25		Liewenyn 710e, villawood	Villawood	Littire length	
25		Marigold St, Revesby	Milperra Rd, Milperra	Beaconsfield St, Revesby	
25		Marple Ave, Villawood	Llewellyn Ave	Biloela St, Villawood	
25		Mavis St, Revesby	Canterbury Rd	Entire length	
25		Miller Rd, Villawood	Christina Rd, Villawood	Biloela St Villawood	
25		Monier Sq, Villawood	Llewellyn Ave,	Entire length	
0.5		Mana Ct. Caradall Dad	Villawood	One steel site	Full autota Milianos D.L.
25		Mons St, Condell Park	Milperra Rd	Onesteel site	Exit only to Milperra Rd
25		Muir Rd, Chullora	Hume Hwy, Chullora	Rookwood Rd, Chullora	
25		Queen St, Milperra	Milperra Rd, Milperra	Gordon Parker St, Milperra	
25		Shaddock Ave, Villawood	Marple Ave	Entire length	

25	Sherman St, Chullora	Liverpool Rd (Hume	Entire length	
23	Sherman St, Chullora	Hwy)	Littire length	
25	Stuart St, Padstow	Fairford Rd	Watson Rd	
25	Waterloo Rd, Greenacre	Hume Hwy	457 Waterloo Rd: Access only from Hume Hwy	Deliveries where possible outside the 0800-0930hrs and 1430-1600hrs Mon-Fri
25	Waterloo Rd, Chullora	Hume Hwy	496 Waterloo Rd, Access only from Hume Hwy	Deliveries where possible outside the 0800-0930hrs and 1430-1600hrs Mon-Fri
25	Watson Rd, Padstow	Stuart St	Fairford Rd	
25	Willfox St, Condell Park	Ilma St, Condell Park	entire length	
25	Woorang St, Milperra	Milperra Rd	Entire length	
25	Wordie PI, Padstow	Gow St	73 Gow St, Padstow	
25	Worth St, Chullora	Muir Rd, Chullora	Hume Hwy, Chullora	
		Blacktown City Coun	cil	
Туре	Road No Approved Road	Starting Point		
.,,,,,	The state of the s		Finishing Point	Conditions
25	Arndell Park &	Roads within the area be		
	Huntingwood industrial areas	Bungarribee Creek, Holbeche Rd, Reservoir Horsley Rd	Rd, M4 Motorway and	
25	Bandon Rd, Vineyard	Windsor Rd, Vineyard	Rviverstone Pde	
25	Blacktown Rd, Prospect	Great Western Hwy	Prospect Hwy	
25	Brabham Dr,	Great Western Hwy,	Ferrers Rd, Eastern Creek	
25	Huntingwood Bungarribee Rd,	Eastern Creek Reservoir Rd,	Lancaster St, Blacktown	
25	Blacktown	Blacktown		
25	Bungarribee Rd, Doonside	Doonside Rd	Rosenthal St	
25	Clunnies Ross St, Prospect	Great Western Hwy	Boral Besser Masonary	
25	Doonside Rd, Doonside	Great Western Hwy, Arndell Park	Eastern Rd, Doonside	
25	Eastern Rd	Rooty Hill Rd Sth, Rooty Hill	Knox Rd, Doonside	
25	Eastern Rd, Doonside	Doonside Rd, Doonside	Knox Rd, Doonside	
25	Eighth Av, Llandilo	Stoney Creek Rd	South Creek (Council boundary)	
25	Ferrers Rd,	Great Western Hwy, Eastern Creek	Austral Bricks, Horsley Park	
25	Glendenning / Rooty Hill industrial area		ounded by M7 Lamb St, Ea	stern Creek and Western
25	Hyatts Rd, Plumpton	Jersey Rd, Plumpton	Plumpton Market Place	
25	Jersey Rd, Plumpton	Rooty Hill Rd Nth, Plumpton	Hyatts Rd, Plumpton	
25	Fourth Ave Blacktown	Sunnyholt Rd	Boral Concrete Plant	
25	Griffiths St, Blacktown	Blacktown Rd	Jane St, Blacktown	
25	Jane St, Blacktown	Griffiths St, Blacktown	Entire length	
25	Karuah St, Doonside	Knox Rd	Shell Service Station	
25	Lancaster St, Blacktown	Bungarribee Rd, Blacktown	Lyton St, Blacktown	
25	Loftus St, Riverside	Riverstone Pde	Hamilton St	
25	Lyton St, Blacktown	Lancaster St, Blacktown	Richmond- Blacktown Rd, E	Blacktown
25	Knox Rd, Doonside	Eastern Rd, Doonside	Richmond Rd, Woodcroft	

25		Kurrajong Ave, Mt Druitt	Wainwright Rd, Mt Druitt	Entire length	
25		Luxford Rd, Mt Druitt	Carlisle Ave, Mt Druitt	Wainwright Rd, Mt Druitt	
25		Melbourne Rd,	Riverstone Pde,	Pioneer Concrete Plant	
		Riverstone	Riverstone		
25		Minchinbury industrial		ound by M4 Motorway, Rope	es Creek, Great Western
		area	Hwy and Archbold Rd, I	out excluding Archbold Rd	
25		North Displication Kings	Daada wiihin iha anaa h	accord has Community Del Dana	aman Ct. Obias as Assa
25		North Blacktown, Kings Park industrial areas		ound by Sunnyholt Rd, Bess nam St, Faulkland Crescent F	
		r aik iliuusillai aitas		excluding Cobham St, Cam	
			Madagascar Dr	cholduling Cobilain St, Cam	orta ciosc aria
25		Old Wallgrove Rd,	Eastern Creek	Burley Rd	
		Eastern Creek	Industrial Area		
25		Power St, Glendenning	Knox Rd, Doonside	M7 southbound off ramp	
25		Prospect Hwy, Pemulwuy	M4 Motorway off ramp	Reconciliation Rd	
25		Reservoir Rd, Blacktown	M4 Motorway off ramp	Boral quarries, Prospect	
25		Riverstone Pde,	Bandon Rd	81 Riverstone Pde	
		Riverstone			
25		Rooty Hill industrial area		ound by Phillip Pkwy and its	
05		D 1010 1		astern Creek and Western R	Railway
25		Rowood Rd, Prospect	Blacktown Rd	Entire length	
25		Palmyra Av, Shanes	Stony Creek Rd	South Creek Rd	
25		Park Seven Hills industrial	Doods within the area he	l ound by Abbott Rd,Station R	d Placktown Crook
23		area	Toongabbie Creek and (u,Diacklowii Cieek,
25		South Creek Rd, Shanes	Palmyra Av	Whites Rd	
20		Park	T amilyia / iv	William Ttu	
25		South St, Marsden Park	Richmond Rd, Marsden	400m from Richmond Rd	
			Park	(Lot 1 DP 747184)	
25		Stoddart Rd, Prospect	Prospect Hwy	Rowood St	
25		Stony Creek Rd, Shanes	South Creek	Palmyra Av	
05		Park	1/ 1 A		
25		Stout Rd, Mt Druitt	Kurrajong Ave	Entire length	
25		Sunblest Cres, Mt Druitt	Kurrajong Ave	Entire length	
25		Wainwright Rd, Mt Druitt	Luxford Rd, Mt Druitt	Kurrajong Ave, Mt Druitt	
25		Townson Rd, Schofields	Richmond Rd	Entire length	
25		Victoria St, Riverstone	Riverstone Pde	Hamilton St	
25		Whites Rd, Shanes Park	Stony Creek Rd	South Creek Rd	
		Cou	uncil of the City of Bota	ny Day	
Type	Dood No.		Starting Point	lly Day	
Type	NOAU NO	Approved Road	Glaiting Fullit	Finishing Doint	Conditions
25		Exell St, Banksmeadow	McPherson St,	Finishing Point Botany Rd, Banksmeadow	left turn only into
23		Excit of Darikstiteadow	Banksmeadow	Dotarry Na, Dariksmeadow	Botany Rd
25		Hill St, Banksmeadow	Botany Rd	McPherson St,	right turn only from
		4		Banksmeadow	Botany Rd
25		McPherson St,	Hill St, Banksmeadow	Exell St, Banksmeadow	,
		Banksmeadow			
	<u> </u>				
_			Camden Council		
Type	Road No	Approved Road	Starting Point		
				Finishing Point	Conditions
25		Aerodrome Rd, Cobbitty	Macquarie Grove Rd,	Camden Aerodrome	
25		Blackmore Rd, Smeaton	Cobbitty Smeaton Grange Rd,	Hartley Rd, Smeaton Grange	
20		Grange	Smeaton Grange Rd,	maniey ku,sineaton Grang	U
		Grange	omeaton Grange		

25 Camden Valley Way, Camden 26 Camden Valley Way, Cobbility Rd. Cobbility 27 Cobbility Rd. Cobbility 28 Edward St. Camden 29 George Rd and Riley Rd. 29 George Rd and Riley Rd. 20 George Rd and Riley Rd. 20 Gleniee Rd, Eldersile 20 Greendale Rd, Bringelly 21 Greendale Rd, Bringelly 22 Greendale Rd, Bringelly 23 Greendale Rd, Bringelly 24 Greendale Rd, Bringelly 25 Greendale Rd, Bringelly 26 Macquarie Grove Rd. 27 Greendale Rd, Bringelly 28 Greendale Rd, Bringelly 29 Gamden Valley Way 20 Greendale Rd, Bringelly 20 Gamden Valley Way 21 Ingleburn Rd, Leppington 22 Macquarie Grove Rd. 23 Macquarie Grove Rd. 24 Cobbility 25 Macquarie Grove Rd. 25 Macquarie Grove Rd. 26 Cobbility Rd. Cobbility 26 Macquarie Grove Rd. 27 Millwood Av, Narellan 28 Millwood Av, Narellan 29 Millwood Av, Narellan 20 Millwood Av, Narellan 20 Millwood Av, Narellan 21 Millwood Av, Narellan 22 Readymix site 25 Porrende St, Narellan 26 Richardson Rd, Narellan 27 Richardson Rd, Narellan 28 Richardson Rd, Narellan 29 Richardson Rd, Narellan 20 Richardson Rd, Narellan 20 Richardson Rd, Narellan 21 Readymix site 22 Richardson Rd, Narellan 23 Richardson Rd, Narellan 24 Readymix site 25 Richardson Rd, Narellan 26 Richardson Rd, Narellan 27 Richardson Rd, Narellan 28 Richardson Rd, Narellan 29 Smeaton Grange 20 Smeaton Grange 20 Smeaton Grange 21 Richardson Rd, Narellan 22 Smeaton Grange 23 Walling Dr, Mount Annan 24 Wallerworth Dr, Narellan Narellan Rd 25 Springfield Rd, Catherine Camden Valley Way 26 Springfield Rd, Catherine 27 Springfield Rd, Catherine 28 Springfield Rd, Catherine 29 Springfield Rd, Catherine 20 Rating Point 20 Conditions 20 Rating Point 21 Conditions 22 Sards Rd, Minito 23 Airds Rd, Minito 24 Plaugh Rd 25 Rating Point 25 Rating Point 26 Campbelltown 27 Starting Point 28 Rating Point 28 Rod Rd, Minito 29 Rating Point 29 Rating Point 20 Rating	25		Burragorang Rd	Camden Bypass	The Old Oaks Rd, Grasmer	
Camden Cobbitty Rd, Cobbitty Cobbitty Cobbitty Cobbitty Cobbitty Argyles St. Camden Camden Valley Way Camden Saleyards St Riley Rd, Leppington Camden Valley Way Camden Saleyards St Riley Rd, Leppington Right turn from Camden Valley Way Reverse order when exiting the site Porrende St, Narellan Camden Valley Way Camden Valley Way Reverse order when exiting the site Porrende St, Narellan Camden Valley Way Camden Valley Way Reverse order when exiting the site Canden Valley Way Camden V			0 0	· ·	·	
Cobbity Camden Camden Saleyards Camden Saleyards Camden Saleyards Camden Saleyards Camden Valley Way Singley Rd, Leppington Camden Valley Way Singley Rd, Leppington Right turn from Camden Valley Way Reverse order when exiting the site			Camden		0.3	
Ceorge Rd and Riley Rd, Camden Valley Way Siley Rd, Leppington Right run from Camden Valley Way Reverse order when colling the sile			, ,	Cobbitty	•	itty
Leppington Camden Valley Way Reverse order when exiting the site					3	
25 Graham Hill Rd, Narellan Porrende St, Narellan Camden Valley Way	25			Camden Valley Way	35 Riley Rd, Leppington	Camden Valley Way Reverse order when
25 Greendale Rd, Bringelly The Northern Rd, Bringelly Narellan Rd 80 Hartley Rd Travel between 7 am — 10 pm only 10 pm on						
Bringelly Narellan Rd S0 Hartley Rd Travel between 7 am - 10 pm only						
Grange				Bringelly		
Depot Depot Depot			Grange			
Cobbitty Mann St, Mount Annan					Depot	
Annan Graham Hill Rd, Readymix site Exit from Readymix site Exit from Readymix site Site from Readymix site Exit from Readymix site Site from Readymix site Exit from Readymix site Site from Readymix s			Cobbitty	, , , , , , , , , , , , , , , , , , ,		
Narellan Narellan The Northern Rd, Narellan The Northern Rd, Narellan The Northern Rd, Narellan The Northern Rd, Narellan Camden Valley Way, Narellan Signature Camden Valley Way Glenlee Rd, Spring Farm No left turn into or from Camden Valley Way Signature Signature Camden Valley Way Signature Sign				Annan		
Narellan Camden Valley Way, Narellan Camden Valley Way, Narellan Camden Valley Way, Narellan Camden Valley Way Glenlee Rd, Spring Farm No left turn into or from Camden Valley Way				Narellan		Exit from Readymix site
Smeaton Grange Industrial Estate, Smeaton Grange Industrial Estate, Smeaton Grange Springfield Rd, Catherine Field Camden Valley Way 93 Springfield Rd Springfield Rd, Catherine Field Waterworth Dr, Narellan Rd Welling Dr, Mount Annan Vale				Narellan		
Industrial Estate, Smeaton Grange Springfield Rd, Catherine Field Field	25		Richardson Rd, Narellan		Glenlee Rd, Spring Farm	
Springfield Rd, Catherine Field Springfield Rd Springfield Rd	25		Industrial Estate,		n Rd, Hartley Rd, Anzac Av, A	Anderson Rd and
Vale Welling Dr, Mount Annan Waterworth Dr, Narellan Vale Waterworth Dr, Narellan Vale	25			Camden Valley Way	93 Springfield Rd	
Narellan Vale	23			Narellan Rd	Welling Dr, Mount Annan	
Type Road No Approved Road Starting Point Finishing Point Conditions 23 Aero Rd, Ingleburn Lancaster St, Ingleburn Kerr Rd No left turn from Lancaster St to Aero Rd. Inbound traffic to travel via Lancaster St Memorial Av- Aero Rd to Kerr Rd 23 Airds Rd, Minto Ben Lomond Rd Shell depot 25 Airds Rd, Minto Plough Inn Rd, Minto Ben Lomond Rd, Minto 25 Austool PI, Ingleburn Henderson Rd Entire route 25 Badgally Rd, Campbelltown Badgally Rd Watsford Rd Eastern approach of bridge across Bow Bowing Ck 25 Blaxland Rd, Campbelltown Rd 26 Brooks Rd, Ingleburn Williamson Rd, Hume Hwy, Denham Court	23		Welling Dr, Mount Annan		Mann St, Mount Annan	
Type Road No Approved Road Starting Point Finishing Point Conditions 23 Aero Rd, Ingleburn Lancaster St, Ingleburn Kerr Rd No left turn from Lancaster St to Aero Rd. Inbound traffic to travel via Lancaster St Memorial Av- Aero Rd to Kerr Rd 23 Airds Rd, Minto Ben Lomond Rd Shell depot 25 Airds Rd, Minto Plough Inn Rd, Minto Ben Lomond Rd, Minto 25 Austool PI, Ingleburn Henderson Rd Entire route 25 Badgally Rd, Campbelltown Badgally Rd Watsford Rd Eastern approach of bridge across Bow Bowing Ck 25 Blaxland Rd, Campbelltown Rd 26 Brooks Rd, Ingleburn Williamson Rd, Hume Hwy, Denham Court						
Second Street Second Stree		T			ıncil	
Aero Rd, Ingleburn Lancaster St, Ingleburn Lancaster St to Aero Rd. Inbound traffic to travel via Lancaster St to Memorial Av- Aero Rd to Kerr Rd Airds Rd, Minto Ben Lomond Rd Shell depot Airds Rd, Minto Plough Inn Rd, Minto Ben Lomond Rd, Minto Entire route Austool Pl, Ingleburn Badgally Rd, Campbelltown Badgally Rd Watsford Rd Eastern approach of bridge across Bow Bowing Ck Blaxland Rd, Campbelltown Blaxland Rd Campbelltown Blaxland Rd Campbelltown Rd Campbelltown Blaxland Rd, Campbelltown Williamson Rd, Hume Hwy, Denham Court	Type	Road No	Approved Road	Starting Point		
Lancaster St to Aero Rd. Inbound traffic to travel via Lancaster St- Memorial Av- Aero Rd to Kerr Rd 23 Airds Rd, Minto Ben Lomond Rd Shell depot 25 Airds Rd, Minto Plough Inn Rd, Minto Ben Lomond Rd, Minto 25 Austool PI, Ingleburn Henderson Rd Entire route 25 Badgally Rd, Blaxland Rd Johnson Rd, Campbelltown 25 Badgally Rd Watsford Rd Eastern approach of bridge across Bow Bowing Ck 25 Blaxland Rd, Campbelltown 25 Blaxland Rd, Campbelltown Rd 25 Brooks Rd, Ingleburn Williamson Rd, Hume Hwy, Denham Court						
25 Airds Rd, Minto Plough Inn Rd, Minto Ben Lomond Rd, Minto 25 Austool PI, Ingleburn Henderson Rd Entire route 25 Badgally Rd, Campbelltown 25 Badgally Rd Watsford Rd Eastern approach of bridge across Bow Bowing Ck 25 Blaxland Rd, Narellan Rd Campbelltown 25 Brooks Rd, Ingleburn Williamson Rd, Hume Hwy, Denham Court	23		Ü	, and the second	Kerr Rd	Lancaster St to Aero Rd. Inbound traffic to travel via Lancaster St- Memorial Av- Aero Rd
25 Austool PI, Ingleburn Henderson Rd Entire route 25 Badgally Rd, Campbelltown 25 Badgally Rd Watsford Rd Eastern approach of bridge across Bow Bowing Ck 25 Blaxland Rd, Narellan Rd Campbelltown 25 Brooks Rd, Ingleburn Williamson Rd, Hume Hwy, Denham Court			·		·	
25 Badgally Rd, Campbelltown 25 Badgally Rd Watsford Rd Eastern approach of bridge across Bow Bowing Ck 25 Blaxland Rd, Narellan Rd Campbelltown 25 Brooks Rd, Ingleburn Williamson Rd, Hume Hwy, Denham Court				ŭ		
Campbelltown 25 Badgally Rd Watsford Rd Eastern approach of bridge across Bow Bowing Ck 25 Blaxland Rd, Campbelltown 25 Brooks Rd, Ingleburn Williamson Rd, Hume Hwy, Denham Court						
25 Badgally Rd Watsford Rd Eastern approach of bridge across Bow Bowing Ck 25 Blaxland Rd, Narellan Rd Campbelltown Rd 25 Brooks Rd, Ingleburn Williamson Rd, Hume Hwy, Denham Court	25			Blaxland Rd	1	
Campbelltown 25 Brooks Rd, Ingleburn Williamson Rd, Hume Hwy, Denham Court	25			Watsford Rd		across Bow Bowing Ck
25 Brooks Rd, Ingleburn Williamson Rd, Hume Hwy, Denham Court	25			Narellan Rd	Campbelltown Rd	
	25				Hume Hwy, Denham Court	

0.5					10.00
25		Cambridge av, Glenfield	Canterbury Rd,	900m east of Canterbury	10-00am-3.00pm Mon-
25		Culverston Rd, Minto	Glenfield Airds Rd	Rd Entire length	Fri only
25		Henderson Rd, Ingleburn		Lancaster St	Cul-de-sac
25		Hepher Rd,	Johnson Rd	Hepher Rd	Cul-ue-sac
25		Campbelltown	John Ku	Tiepher Ru	
25		Holmes Rd, Minto	Ben Lomond Rd	Entire length	
25		Huntsmore Rd, Minto	Airds Rd, Minto	Entire length	
25		Inglis Rd, Ingleburn	Stennett Rd, Ingleburn	Entire length	
25		Johnson Rd,	Badgally Rd,	Entire length	
		Campbelltown	Campbelltown		
25		Kerr Rd, Ingleburn	Aero Rd, Ingleburn	Entire length	No left turn from Aero Rd
25		Lancaster St, Ingleburn	Stennett Rd, Ingleburn	Henderson Rd, Ingleburn	
25		MacDonald Rd, Ingleburn		Hume Hwy, Ingleburn	
25		Memorial Ave, Ingleburn	York St, Ingleburn	Stanley Rd, Ingleburn	
23		Mill Rd, Campbelltown	Blaxland Rd	Paul Wakeling Ford	
25		Minto Industrial Area		n Ben Lomond Rd, Pembroke	
			between	nd:Airds Rd, Sussex St to Li	ncoin St, Lincoin
				omerset St from property at	rear 47 Lincoln St to
			Essex St, Essex St to Ai		real 17 Ellicoll of to
25		Pembury Rd, Minto	Airds Rd	Entire route	
25		Phiney PI, Ingleburn	Austool Pl	Entire route	
25		Plough Inn Rd, Minto	Campbelltown Rd,	Airds Rd, Minto	
			Leumeah		
25		Rose St	Blaxland Rd	Watsford Rd	
25		Shaw Rd, Ingleburn	Stennett Rd, Ingleburn	Broadhurst Rd, Ingleburn	
25		Stennett Rd, Ingleburn	Williamson Rd, Ingleburn	Lancaster Rd, Ingleburn	
25		Watsford Rd	Rose St	Badgally Rd	
25		Williamson Rd, Ingleburn	Campbelltown Rd, Ingleburn	Henderson Rd, Ingleburn	
25		York Rd, Ingleburn	Aero Rd, Ingleburn	Entire length	
			City of Canada Bay Cou		
Туре	Dood No.		Starting Point	Incli	
Type	Noau No	Approved Road	Starting Fourt	Einiching Doint	Conditions
25		Blackwall Point	Great North Rd,	Finishing Point Lysaght, Chiswick	COHUILIONS
20		Rd, Abbotsford	Abbotsford	Lyought, Oniowick	
25		Great North Rd,	Lyons Rd, Five Dock	Blackwall Point	
		Abbotsford	3	Rd,Abbotsford	
25		J , ,	Parramatta Rd	Spencer St	No deliveries between 0730-0930
25		Spencer St, Canada Bay	Regatta Rd, Canada Bay	Elite Logistics	No B-Ds to park on Regatta or Spencer Sts
			Canterbury City Coun	cil	
Туре	Road No	Approved Road	Starting Point		
				Finishing Point	Conditions
25		Belmore Rd, Riverwood	M5 Motorway, eastbound ramp	62 Belmore Rd, Riverwood	Exit via M5 Motorway, westbound ramp; Deliveries only between 7.30am-5.30pm Mon- Fri, 7.30am-1.00pm Sat

25		Gow St, Padstow	Bankstown Council boundary	Canterbury Rd	Exit only from Gow St
25		Wiggs Rd	Belmore Rd	12 Wiggs Rd	
_			Fairfield City Counci		
Type	Road No	Approved Road	Starting Point	F	
25		Bentley St, Wetherill Park		Finishing Point Newton Rd	Conditions
25		Bond Cres. Wetherill Park	Toohey Rd	Toohey Rd	
25		Bushells PI, Wetherill Park	Newton Rd	Christakos Bros Depot	
25		Canley Vale Rd, Wetherill Park	Victoria St	The Horsley Dr, Wetherill Park	
25		Cecil Rd, Cecil Park	Elizabeth Dr	Entire route	No right turn from Elizabeth Dr to Cecil Rd
25		Chadderton St,Cabramatta	Hume Hwy,Cabramatta	Rear of premises on 17 Longfield St	Right turn only from Hume Hwy
25		Cowpasture Rd, Wetherill Park	Newton Rd, Wetherill Park	The Horsley Dr, Wetherill Park	
25		Daniel St, Wetherill Park	Elizabeth St, Wetherill Park	Hamelex Industries	
25		Davis Rd, Wetherill Park	Widemere Rd, Wetherill Park	, and the second	
25		Day St, Lansvale	Hollywood Dr, Lansvale		
25		Elizabeth St, Wetherill Park	Victoria St, Wetherill Park	Davis Rd, Wetherill Park	
25		Enterprise PI, Wetherill Park	Rennie St	Entire route	
25		Ferrers Rd, Horsley Park		The Horsley Dr, Horsley Park	SOUTHBOUND TRAVEL ONLY
25		Fairfield St	Woodville Rd, Villawood	Ellis Pde, Yennora	
25		Frank St, Wetherill Park	Elizabeth St, Wetherill Park	Redfern St, Wetherill Park	
25		Hassall St, Wetherill Park	Gipps St, Wetherill Park	Redfern St, Wetherill Park	
25		Hassall St, Wetherill Park	The Horsley Dr, Wetherill Park	Victoria St, Wetherill Park	
25		Hexham PI, Wetherill Park	Newton Rd	Entire route	
25		Hollywood Dr, Lansvale	Hume Hwy	Day St, Lansvale	
25		Lisbon St, Fairfield East	Woodville Rd, Villawood	93 Lisbon St, Fairfield East	
25		Mandarin St, Fairfield East	Fairfield St	Seville St	
25		Newton Rd, Wetherill Park	Victoria St, Wetherill Park	Cowpasture Rd, Wetherill Park	
25		O'Connell St, Smithfield	Victoria St	60 O'Connell St	
25		Redfern Rd	Hassall St, Wetherill Park	Walter St, Wetherill Park	
25		Rennie St, Wetherill Park	,	The Horsley Dr	
25		River Av, Villawood	Woodville Rd	The Horsley Dr	
25		Seville St	Woodville Rd,	102 Seville St, Fairfield	Left turn only at

			Villawood	East	Woodville Rd
25		Smithfield Rd, Edensor	Elizabeth Dr, Edensor	Edensor Rd, Edensor Park	
		Park	Park		
25		The Horsley Dr, Smithfield	Cumberland Hwy, Smithfield	Elizabeth St, Wetherill Park	
25		Toohey Rd, Weherill Park	Newton Rd	Southern end of Bond Cres	
25		Victoria St, Wetherill Park	Elizabeth St, Wetherill Park	Cowpasture Rd, Wetherill Park	
25		Villawood Rd, Villlawood Pl, Villawood	Woodville Rd, Villawood	Concrete batch plant	
25		Walter St, Wetherill Park	Victoria St, Wetherill Park	Redfern St, Wetherill Park	
25		Wenban PI, Wetherill Park	Davis Rd, Wetherill Park	Fuel depot	
25		Widemere Rd, Wetherill Park	Hassall St, Wetherill Park	Entire length	
		Turk	Hawkesbury City Cour	acil	
Туре	Road No	Approved Road	Starting Point		
. , po	Troug Tro	Approvou Roda	otal ting i onit	Finishing Point	Conditions
25		Bandon Rd, Yineyard	Windsor Rd, Yineyard	Riverstone Pd	
23		Blackman Cres, South Windsor	Ham St, South Windsor	Fairey Rd, South Windsor	
25		Blaxlands Ridge Rd, East Kurrajong	Putty Rd	Jacaranda Rd, Blaxlands Ridge	
25		Boundary Rd, Box Hill	Windsor Rd, Box Hill	Maguires Rd, Box Hill	
25		Campbell St, South Windsor	Macquarie St	Mileham St, South Windsor	Right turn only into Macquarie St
23		Cunneen St, Mulgrave	Curtis Rd, Mulgrave	Entire length	
23		Curtis Rd, Mulgrave	Windsor Rd, Mulgrave	Mulgrave Rd, Mulgrave	
23		Drummond St, South Windsor	Macquarie St, South Windsor	Stewart St, South Windsor	
25		Groves Ave, Mulgrave	Windsor Rd, Mulgrave	Railway Rd Nth, Mulgrave	
23		Ham St, South Windsor	Stewart St, South Windsor	Blackman Cres, South Windsor	
25		King Rd, Wilberforce	Wilberforce Rd	Sackville Rd, Ebenezer	
25		Londonderry Rd, Londonderry	The Driftway, Londonderry	Paget St, Richmond	
25		Mulgrave Rd, Mulgrave	Windsor Rd, McGraths Hill	Railway Rd North, Mulgrave	No left turn from Windsor Rd to Mulgrave Rd, no left turn from Mulgrave Rd to Curtis Rd.
25		Paget St, Richmond	Londonderry Rd, Londonderry	Lennox St, Richmond	
25		Percival St, Richmond	Richmond Rd	RAAF Base	
25		Post Office Rd, Ebenezer	Sackville Rd	Hendrens Rd, Ebenezer	
25		Railway Rd Nth, Mulgrave	Groves Ave, Mulgrave	Rescrete Industries	
25		Sargents Rd, Ebenezer	Stannix Park Rd, Ebenezer	200m north of Stannix Park Rd	
25		Sackville Rd, Ebenezer	King Rd, Wilberforce	Post Office Rd, Ebenezer	
23		Stewart St, South Windsor	Drummond St, South Windsor	Ham St, South Windsor	
25		Stannix Park Rd,	Sackville Rd	Sargents Rd, Ebenezer	Use unnamed road

		1		T	T
		Ebenezer			when travelling
					eastbound
					Left turn only from Sackville Rd
25		Woodlands Rd,	Sackville Rd, Ebenezer	Doct Office Dd	Sackville Ru
20		Ebenezer	Sackville Ru, Eberlezei	Post Office Ru	
		Lucilezei			
_			Holroyd City Counci		
Type	Road No	Approved Road	Starting Point		
00		A A O'	T 11: D1	Finishing Point	Conditions
23		Amax Ave, Girraween	Toongabbie Rd	Blue Circle Depot	
25		Byron Rd, Yennora	Military Rd, Yennora	Stocklands Warehouse	
25		Cullen PI, Smithfield	Percival Rd, Smithfield	entrance	
23		Cullen PI, Similinielu	Percival Ru, Sitillitillelu	Entire length	
25		Dursley Rd, Yennora	Fairfield Rd, Yennora	Pine Rd, Yennora	
25		Fairfield Rd, Yennora	McCredie Rd, Yennora	Dursley Rd, Yennora	
23		Foray St, Yennora	Fairfield Rd	Entire length	
25		Kiora Cres,	Norrie St	0	
25		Loftus Rd	Pine Rd	Entire length	
25		Long St, Smithfield	Cumberland Hwy,	Military Rd, Yennora Sammut St, Smithfield	
23		Long St, Simumeta	Smithfield	Sammul St, Similinielu	
25		McCredie Rd, Yennora	Sturt St, Yennora	Fairfield Rd, Yennora	
23		Magowar Rd, Girraween	Toongabbie Rd	Defiance Mills	
25		Nelson Rd, Yennora	Norrie St, Yennora	Entire length	
25		Military Rd, Yennora	Loftus Rd, Yennora	Byron Rd, Yennora	
25		Norrie St, Yennora	Loftus Rd, Yennora	Nelson Rd, Yennora	
25		Pavesi St	Sturt St	42 Pavesi St	
25		Pemulwuy Industrial Area		12 1 4/03/ 01	
20		i omaway maasinar waa	Ross St to the south		
			and the east, the LGA		
			boundary to the west		
			and Reservoir Rd to the		
			north		
25		Percival Rd, Smithfield	Woodpark Rd	Cumberland Hwy	
25		Pine Rd, Yennora	Dursley Rd, Yennora	Bell Cr, Yennora	
25		Sammut St, Smithfield	Long St, Smithfield	Gipps Rd, Smithfield	
25		Sturt St, Yennora	Cumberland Hwy	McCredie Rd, Yennora	
25		Tarlington Pl	Gipps Rd	Entire length	
25		Toongabbie Rd	Great Western Hwy,	Magowar Rd, Girraween	
22		Moodpork industrial area	Greystanes		
23		Woodpark industrial area	Area bound by Jumal PI, Tait St, Britton St,		
			Cooper St, Dupas St,		
			Hume Rd		
25		Woodpark Rd, Smithfield	Cumberland Hwy	Hume Rd, Smithfield	
25		Yennora Av, Yennora	Loftus Rd, Yennora	Nelson Rd, Yennora	
			. ,22 1.2, 10	. , , , , , , , , , , , , , , , , , , ,	
		The	Council of the Shire of I	Hornsby	
Туре	Road No	Approved Road	Starting Point		
,,,,,			G .	Finishing Point	Conditions
25		Beaumont Rd, Mt Kuring-	Pennant Hills Rd	Entire length	
		gai		J.	
25		Dartford Rd, Sefton Rd,	Pennant Hills Rd,	Pennant Hills Rd,	Travel in described
		Chilvers Rd, Duffy Ave,	Thornleigh	Thornleigh	direction only
		Thornleigh			

	1		T		T
25		Duffy Ave, Chilvers Rd, Sefton Rd, Thornleigh	Pacific Hwy	Boral Plant	Exit via Chilvers Rd, Duffy Av
25		Gundah Rd, Berowra	Beaumont Rd, Berowra	Entire length	
25		Unnamed road to Camilleri Stockfeeds, Maroota	Old Northern rd, Maroota	Entire length	
23		Yallambee Rd, Berowra	Pacific Hwy	Berowra Shell Service Station	
				"	
_	- · · ·		Hurstville City Counc		
Type	Road No	Approved Road	Starting Point		-
25		Commercial Rd, Beverly Hills	Kingsgrove Rd, Kingsgrove	Finishing Point Vanessa St, Beverly Hills	Conditions
25		Kingsgrove Rd, Kingsgrove	M5East off ramp	Commercial Rd, Beverly Hills	
25		The Crescent, Beverly Hills	Vanessa St, Beverly Hills	Vanessa St, Beverly Hills	Exit back to M5 eastbound ramp
25		Vanessa St, Beverly Hills	Commercial Rd, Beverly Hills	The Crescent, Beverly Hills	
			Kogarah City Counc	i	
Туре	Road No.	Approved Road	Starting Point	II	
1,000	Touc No	Approved Road	otaring rome	Finishing Point	Conditions
23		Park Rd, Beverley Park	Princes Hwy, Carlton	Ramsgate Rd, Beverley Park	
23		Ramsgate Rd, Ramsgate	Park Rd, Beverley Park	Rocky Point Rd, Ramsgate	
_	Davida		ane Cove Municipal Co	uncil	
Type	Road No	Approved Road	Starting Point	F	
23		Sam Johnson Way, Lane Cove West	Epping Rd	Finishing Point Orion Rd	Conditions
			Liverpool City Counc	eil eil	
Туре	Road No	Approved Road	Starting Point		
25		Alfred Rd, Chipping Norton	Governor Macquarie Dr	Finishing Point Riverside Rd	Conditions
25		Ash Rd, Prestons	Hoxton Park Rd	Entire length	
25		Atkinson St, Liverpool	Shepherd St, Liverpool	McGrath Holden holding yard	
25		Badgerys Creek Rd, Badgerys Creek	Elizabeth Dr	Pitt St, Badgerys Creek	
25		Badgerys Creek Rd,Badgerys Creek	The Northern Rd	Pitt St, Badgerys Creek	
25		Barry Rd, Chipping Norton	· ·		
25		Beech Rd, Prestons	M5 Motorway overbridge	Kurrajong Rd, Prestons	
25		Bridges Rd, Moorebank	Newbridge Rd	Joyce Industries	
25		Burando Rd, Prestons	Yato Rd, Prestons	Entire length	1.0
25		Centenary Av, Moorebank	Heathcote Rd	Entire length	Left or right turn from Heathcote Rd,

				left turn only from
				Centenary Av
25	Childs Rd, Chipping	Governor Macquarie Dr	Riverside Rd	
0.5	Norton			
25	Chipping Norton	Area bound by		
	Industrial Area	Newbridge Rd,		
		Riverside Rd, Barry Rd,		
25	Church Dd Maarahank	Governor Macquarie Dr	Lloothooto Dd	
25	Church Rd, Moorebank	Moorebank Ave	Heathcote Rd	
25	Clementson Dr,	Fifteenth Ave	Fifteenth Ave	
25	Rossmore	Seton Rd	Entire length	
25	Cunningham St, Moorebank	Selon Ru	Entire length	
25	Devonshire Rd, Kemps	Elizabeth Dr, Kemps	King St, Rossmore	
23	Creek	Creek	King St, Russinore	
23	Eaton Rd, Luddenham	The Northern Rd	19 Eaton Rd	
23	Laton Nu, Luddennam	(southern intersection)	17 Latorria	
25	Ferndale Rd, Badgerys	Longleys Rd, Badgerys	Entire length	
25	Creek	Creek	Little length	
25	Fifteenth Ave, Kemps	Fourth Ave, Austral	Ramsey Rd, Kemps Creek	
20	Creek	T danti i i i i i i i i i i i i i i i i i i	ramsoy ray romps crook	
25	Fourth Ave, Austral	Fifteenth Ave	Seventh Ave, Austral	
25	Governor Macquarie Dr	Hume Hwy, Warwick	Newbridge Rd, Chipping	
25	Governor Macquarie Di	Farm	Norton	
25	Greenhills Ave,	Church Rd	Entire length	
25	Moorebank	Ondien ita	Little length	
25	Heathcote Rd,	Newbridge Rd via	MM Cables, 1 Heathcote	No left turn from
20	Moorebank	subway	Rd	Newbridge Rd
				eastbound
25	Helles Ave, Moorebank	Moorebank Ave	Entire length	
23	Homepride Ave, Warwick		Entire length	
	Farm			
0.5				
25	Iraking Ave, Moorebank	Heathcote Rd	Kelso Cres, Moorebank	
25	Jagelman Rd, Badgerys	Badgerys Creek Rd	Entire length	
0.5	Creek			
25	Jedda Rd, Prestons	Joadja Rd, Prestons	Lyn Pde, Prestons	-
25	Kelly St, Rossmore	Bringelly Rd	Tenth Ave, Rossmore	Travel between
0.5	W. L. O. M. L. L.		N L'I DI	6.00am- 6.00pm
25	Kelso Cres, Moorebank	Iraking Ave, Moorebank		
25	King St, Rossmore		Bringelly Rd, Rossmore	
22	Kamalan Bd Baston	Creek	Lands and Objections	
23	Kurrajong Rd, Prestons	Bernera Rd	Ingham Chickens	
25	Kurrajong Rd	Hume Hwy, Casula	Bernera Rd, Prestons	
25	Lawson Rd, Badgerys	Elizabeth Dr	95 Lawson Rd	
0.5	Creek	Dadama O. 151	Frankli D. D. J.	
25	Longleys Rd, Badgerys	Badgerys Creek Rd	Ferndale Rd, Badgerys	
)E	Creek	Iodda Dd. Drastana	Creek Hoxton Park Rd	
25	Lyn Pde, Prestons	Jedda Rd, Prestons		
25	Manning St, Warwick	Munday St, Warwick	Priddle St, Warwick Farm	
25	Farm Mortin Dd. Rodgenys	Farm	Dadgania Craak	
25	Martin Rd, Badgerys	Elizabeth Dr	Badgerys Creek Brickworks	
25	Creek Mitchell Rd, Moorebank	Seton Rd	Cunningham St	
25	Moorebank Ave,	South Western Mwy	Defence National Storage	
23	Moorebank	South Western MWy	& Distribution Centre	
25	Munday St, Warwick	Governor Macquario Dr	Manning St, Warwick Farm	
23	Farm	Sovernor Macquaire Di	INGINING St, WarWick Falli	
25	Nuwarra Rd	Heathcote Rd,	Newbridge Rd, Moorebank	
20	rvavvarra rva	riodinoto Ru,	Trovoltage Ita, Mooreballk	

			Hammondville		
25		Pine Rd, Casula	Hume Hwy	BP Crossroads	Left turn only
25		Pitt St, Badgerys Creek	Badgerys Creek Rd, Badgerys Creek	Lot 8 Pitt St	,
25		Prestons industrial area	Jedda Rd- east of 93 Jedda Rd, Lyn Pde, Powdrill Rd		
25		Priddle St, Warwick Farm	Manning St	Scrivener St , Warwick Farm	
25		Ramsay Rd, Kemps Creek	Fifteenth Ave, Kemps Creek	Wynyard Av, Kemps Creek	
25		Regent Cres, Moorebank	Seton Rd	Seton Rd	
25		Riverside Rd, Chipping Norton	Newbridge Rd	Entire length	
25		Scrivener St , Warwick Farm	Priddle St, Warwick Farm	Entire length	
25		Seventh Ave, Austral	Fourth Ave, Austral	255 Seventh Ave	
25		Seton Rd, Moorebank	Heathcote Rd	Iraking Ave, Moorebank	
25		Shepherd St, Liverpool	Speed St, Liverpool	Atkinson St, Liverpool	
25		Speed St, Liverpool	Newbridge Rd, Liverpool	Shepherd St	
23		Taylor Rd, Winston Close, Badgerys Creek	Elizabeth Dr	Longleys Rd	
25		Tenth Ave, Rossmore	Kelly St-, Rossmore	260 Tenth Ave	Travel between 6.00am- 6.00pm
25		Thirteenth Ave, Austral	Fourth Ave	310 Thirteenth Ave	
25		Wynyard Av, Kemps Creek	Ramsay Rd, Kemps Creek	47 Wynyard Ave, Rossmore	
25		Wynyard St, Rossmore	King St	21 & 28 Wynyard St	
25		Yarrawa Rd, Prestons	Bernera Rd	Entire length	
25		Yarrunga St, Prestons	Bernera Rd	Lot 1 Yarrunga St	
25		Yato Rd, Prestons	Bernera Rd, Prestons	Burando Rd	
			Marrickville Counci		
Type	Road No	Approved Road	Starting Point		
25		Bellevue Rd, Tempe	Princes Hwy	Finishing Point Swamp Rd	Conditions
25		Burrows Rd South, St Peters	Canal Rd, St Peters	Entire length	Right turn only from Canal Rd and left turn only on exit from Burrows Rd South into Canal Rd
			D " O'' O	"	
			Parramatta City Coun	CII	
Туре	Road No	Approved Road	Starting Point	Finishing Date	0
25		Baxter Dr, Old Toongabbie	Oakes Rd	Finishing Point Entire length	Conditions
25		Berry St, Clyde	Parramatta Rd, Clyde	Entire length	No turns from Parramatta Rd to Berry St
25		Briens Rd, Northmead	Cumberland Hwy	Mons Rd, Northmead	
25		Brodie St, Rydalmere	Victoria Rd, Rydalmere via service road	Brodie Industrial Park	Left turn only to & from Victoria Rd. Travel not permitted 7am – 10am

				and 3pm – 7pm on weekdays
25	Boundary Rd, Chester Hill	86 Boundary Rd, Chester Hill	Hector St, South Granville	
25	Bungaree St, Pendle Hill	Wentworth Av, Pendle Hill	154a Bungaree Rd	Travel not permitted 06.00am-07.00pm
25	Clyde St, Guilford	Rawson Rd, Guilford	Wellington Rd, Regents Park	
25	Clyde St, Rydalmere	Victoria Rd	South St, Rydalmere	
25	Colquhoun St, Rosehill	Grand Ave, Camellia	Unwin St, Rosehill	
23	Deniehy St, Clyde	Martha St, Clyde	Tennyson St, Clyde	
	Devon St, Rosehill	Colquhoun St	Durham St	
25	Factory St, Granville	William St, Granville	23 Factory St	
25	Ferndell St, South Granville	Rawson Rd, South Granville	Boundary Rd, Chester Hill	
25	Gibbon Rd, Baulkham Hills	Old Windsor Rd, Winston Hills	7 Gibbon Rd	
25	Grand Av, Rosehill	James Ruse Dr, Camellia	Entire length	
25	Harbord St, Clyde	Parramatta Rd	Martha St	
25	Hector St, Chester Hill	Boundary Rd, Chester Hill	Bankstown Council boundary	
25	Hope St, Ermington	Wharf Rd, Ermington	Hughes Av, Ermington	
25	Kay St, Kendall St, Clyde	Unwin St, Rosehill Parramatta Rd	Wentworth St, Clyde Martha St	
25	Macarthur St, Parramatta	Victoria Rd	Thomas St, Parramatta	
25	Marsh St, Clyde	Parramatta Rd, Clyde	Sutherland St	Left turn only into Marsh St, right turn only from Marsh St to Parramatta Rd
23	Martha St, Clyde	Harbord St	Deniehy St, Clyde	
25	Martha St, Clyde	James Ruse Dr	Harbord St	
25	Morton St, Parramatta	Thomas St	southwards	
25	Oakes Rd, Old Toongabbie	Old Windsor Rd	Baxter Dr	
23	Park Rd, Rydalmere	Victoria Rd	Entire length	
25	Rawson Rd, Guilford	Woodville Rd, Guildford		
25	Shirley St, Rosehill	Unwin St	Entire length	
25	South St, Rydalmere	8 South St, Rydalmere	westward	
23	South St, Rydalmere	Victoria Rd, Rydalmere	8 South St, Rydalmere	
25	Sutherland St, Clyde	Berry St, Clyde	Marsh St, Clyde	
23	Tennyson St, Clyde	Deniehy St, Clyde	Entire length	
25	Thacheray St, Rosehill	Grand Avenue	Entire length	
25	Thomas St, Parramatta	Macarthur St, Parramatta	James Ruse Dr	
25	Unwin St, Rosehill	Colquhoun St, Rosehill	Kay St,	
25	Wellington Rd, Regents Park	Clyde St, Guilford	Council boundary	
25	Wentworth Av, Pendle Hill	Cumberland Hwy	Pioneer Concrete Plant, Pendle Hill	
25	Wentworth St, Clyde	Kay St,	Parramatta Rd, Rosehill	
25	Wharf Rd, Ermington	Victoria Rd	Hope St, Ermington	

25		William St, Granville	Woodville Rd	Factory St, Granville	No travel permitted between 08.00-10.00am & 02.30-04.00pm Right turn only from Woodville Rd
			Penrith City Council		
Туре	Dood No.	Approved Road	Starting Point		
Type	Noau No	Approved Road	Starting Fourt	Finishing Point	Conditions
25		Altair PI, Penrith	Jamison Rd	Entire length	Conditions
25		Andrews Rd, Penrith	The Northern Rd	Castlereagh Rd	
25		Aspen St, Penrith	The Northern Rd	Maxwell St, Penrith	
25		Batt St, Penrith	Mulgoa Rd	Regentville Rd & Smorgen	
25		Datt St, 1 Cilitii	ividigod ita	ARC	
25		Borec Rd, Penrith	Lugard St, Penrith	Jack Williams Dr, Penrith	
25		Carrington Rd,	The Northern Rd	Londonderry Rd	
		Londonderry		-	
25		Castlereagh Rd, Cranebrook	Cranebrook Rd, Cranebrook second northbound	Springwood Rd, Agnes Banks	
25		Coomboo Dr. Donrith	Cranebrook Rd Coreen Av	262 Coombes Dr	
25		Coombes Dr, Penrith Coreen Ave, Penrith	Castlereagh Rd	Coombes Dr –eastern	
		·	Ç	intersection	
25		Christie St, St Marys	Dunheved Rd, Cambridge Park	Dunheved industrial area	
25		David Rd, Emu Plains	Old Bathurst Rd	Entire route	
25		Dunheved industrial area	Christie St, Wordoo St, Power St, Lee Holm Rd, Maxim Pl, Warrior Pl, Anne St, Bent St, Tresco St, Production Ave, Dunheved Circuit, Links Rd, Severn St, Vallance St, Charles St, Appin Pl, Triggs St, Kiewa Rd, Niemur Rd		
25		Dunheved Rd,	The Northern Rd,	Christie St, St Marys	
)E		Cambridge Park	Cambridge Park	Couth Crook boundary	
25 25		Eighth Av, Llandilo	Third Av	South Creek boundary Dunheved Circuit,	
		Forrester Rd, St Marys	Glossop St, St Marys	Dunheved	
25		Forrester Rd, St Marys	Harris St, St Marys	Glossop St	
25		Glossop St, St Marys	Great Western Hwy, St Marys	Forrester Rd, St Marys	
25		Harris St, St Marys	Glossop St	Forrester Rd, St Marys	
25		Hewitt St, Colyton	Great Western Hwy, Colyton	Roper Rd, Colyton	
25		Jack Williams Dr, Penrith	Castlereagh Rd, Penrith	Entire length	
25		Jamison Rd, Penrith	Mulgoa Rd	Parker St	
25		James Erskine Dr, Erskine Park	Mamre Rd	Quarry Rd	
25		John Morphett PI, Erskine Park	Lenore Dr	Entire road	
25		Kellet Close, Erskine Park	Lockwood Rd	Entire road	

	100 00 5 50	- " o	I=	
25	Kite St, Emu Plains	Russell St	Entire length	Access from GWH, Old
				Bathurst Rd, Russell St,Kite St. Exit via
				same route
25	Kurrajong Rd	Glossop Rd	Case New Holland	Right turn only from
	intainajeng ita	J. J	driveway	Glossop Rd
				to to Kurrajong Rd. Exit
				right to
				Glossop Rd, Forrester
				Rd, u-turn at Christie & Boronia
				roundabout
25	Lamrock St, Emu Plains	Great Western Hwy	Food Plus Emu Plains	Touridabout
20	Earmosk St, Ema Flams	Grout Wostom Ting	r ood r ido Ema r idino	
25	Lee St, Emu Plains	Smith St, Emu Plains	Railway St, Emu Plains	
25	Lee St, Ema i idins	Simility St, Emain lains	Railway St, Ema Flains	
25	Lenore Dr, Erskine Park	Erskine Park Rd	Templar Rd	
25	Littlefields Rd, Mulgoa	The Northern Rd	Shell depot	
25	Llandilo Rd, Llandilo	Richmond Rd,	Second Ave, Llandilo	
		Berkshire Park		
25	Lockwood Rd, Erskine	Templar Rd	Entire road	
25	Park Londonderry Rd,	The Northern Rd	The Driftman	
23	Londonderry Ku,	THE NOTHETT RU	The Driftway	
25	Lugard St, Penrith	Castlereagh Rd	Borec Rd, Penrith	
25	Mackellar St, Emu Plains	Railway St, Emu Plains	Boral quarry	
25	Maxwell St, Penrith	Aspen St, Penrith	The Northern Rd	
25	Museum Dr, Penrith	Castlereagh Rd	Entire length	
25	Mt Vernon Rd, Mt Vernon	Mamre Rd	300m Mt Vernon Rd	
25	Old Bathurst Rd, Emu	Great Western Hwy	114 Old Bathurst Rd	
	Plains			
25	Quarry Rd, Erskine Park	James Erskine Dr	Entire route	
25	Railway St, Emu Plains	Lee St, Emu Plains	Mackellar St, Emu Plains	
25	Ransley St, Penrith	Mulgoa Rd	Penrith Park	
25	Regentville Rd, Penrith	Batt St	Western Suburbs Concrete	
25	Roper Rd, Colyton	Carlisle Av, Minchinbury	Hewitt St, Colyton	
25	Russell St	Western Fwy, Leonay	Old Bathurst Rd, Emu	
	1.0000.00		Plains	
25	Sarah Andrews Close,	James Erskine Drive	Entire road	
	Erskine Park			
25	Second Ave, Llandilo	Llandilo Rd, Llandilo	Eighth Ave, Llandilo	Two Second Av's in the
25	Seventh Av, Llandilo	The Northern Rd	Third Av	area
25	Silverdale Rd, Wallacia	Park Rd	Nepean River bridge	
25	Smith St, Emu Plains	Old Bathurst Rd	Lee St, Emu Plains	
25	St Marys Rd, Berkshire	Richmond Rd	Stoney Creek Rd, Shanes	
20	Park		Park	
25	Sixth Av, Llandilo	Third Av	Terrybrook Rd	
25	Third Av, Llandilo	Sixth Av	Eighth Av	
25	Templar Rd, Erskine	Lenore Dr	Entire road	
	Park			
25	Tyrone PI, Erskine Park	Lenore Dt	Entire road	
25	Werrington Rd,	Great Western Hwy	Dunheved Rd	

		Morrington			
25		Werrington Wolseley St, Penrith	Mulgoa Rd	Circle K Service Station	
25		York Rd, Penrith	Jamison Rd	Altair PI, Penrith	
23		TOIK IXU, F CHIIIII	Janiison Ku	Altali FI, Fellilli	
			Pittwater Council		
Туре	Road No	Approved Road	Starting Point		
•				Finishing Point	Conditions
23		Lane Cove Rd, Ingleside	Mona Vale Rd	1 Lane Cove Rd	
			Rockdale Council		
Type	Road No	Approved Road	Starting Point		
				Finishing Point	Conditions
23		West Botany St,	President Ave, Kogarah	Marsh St, Arncliffe	
25		Rockdale West Botany St, Arncliffe	Princes Hwy	Marsh St, Arncliffe	
23		West botarry St, Arrichite	T TITICES TIWY	Warsh St, Ameline	
		Ryde City			
Туре	Road No	Approved Road	Starting Point		
.,,,,			J	Finishing Point	Conditions
25		Arras Pde, Ryde	Victoria Rd	Turner Av, Ryde	
25		Princess St, Ryde	Turner Av, Ryde	Blaxland Rd	
25		Turner Av, Ryde	Arras Pde, Ryde	Princess St, Ryde	
25		Wicks Rd, North Ryde	Epping Rd	Wicks Rd Waste Transfer	
				Station	
			0'' '0 ' 0		
			City of Sydney Coun	CII	
Туре	Road No	Approved Road	Starting Point		
•				Finishing Point	Conditions
23		Bourke Rd, Alexandria	Doody St, Alexandria	Public weighbridge, Perry	
				Park	
25		Bourke Rd, Alexandria	Gardeners Rd	Doody St	
25		Burrows Rd, St Peters	Huntley St, St Peters	Canal Rd, St Peters	
25		Euston Rd, Alexandria	Sydney Park Rd, Alexandria	205 Euston Rd	
25		Huntley St, St Peters	Euston Rd, Alexandria	Burrows Rd, St Peters	
25		Lang Rd, Moore Park	Anzac Pde	Driver Ave	
25		Link Rd, Zetland	South Dowling St	Suttons City Holden, 1 Link	
			, and the second	Rd	
23		O'Dea Ave, Waterloo	South Dowling St	Kraft Foods, 56-60 O'Dea	
				Ave	
			Strathfield Municipal Co	uncil	
Туре	Road No	Approved Road	Starting Point	MINI	
. , , , ,		- Phiotonitona		Finishing Point	Conditions
25		Austin Ave, Flemington	Centenary Dr	Flemington Markets	
25		Cleveland St, Strathfield	Cosgrove Rd	Madeline St	
		South	, and the second		
25		Hope St, Strathfield South	Cosgrove Rd	Madeline St	
25		Madeline St, Strathfield South	Cleveland St	Hope St	
25		Cosgrove Rd, South Strathfield	Liverpool Rd	Liverpool Rd	Between 7.00pm and 6.00am enter Cosgrove Rd from Liverpool Rd to Cox's Creek with right turn in and left turn out

					of Cosgrove Rd only permitted at Liverpool
					Rd.
25		Cosgrove Rd, South Strathfield	Liverpool Rd	Punchbowl Rd	Between 6.00am and 7.00pm, access by right turn only from Liverpool Rd to Cosgrove Rd and exit via right turn only to Punchbowl Rd
25		Gould St, Strathfield South	Liverpool Rd	Entire length	Right turn only from Liverpool Rd to Gould St , left turn only exit to Liverpool Rd
25		Norfolk Rd, Greenacre	Roberts Rd	Wentworth St, Greenacre	
25		Potts St, Flemington	Parramatta Rd	Flemington Markets	
25		Unnamed road, Central Business Park, Greenacre	Wentworth St, via Norfolk Rd	Central Business Park	
25		Wentworth St, Greenacre	Norfolk Rd, Greenacre	Entire length	
			Sutherland Shire Cou	ncil	
Type	Road No	Approved Road	Starting Point		
25		Alexander Ave , Taren Point	Bay Rd	Finishing Point Toorak Ave, Taren Point	Conditions
25		Allison Cres, Menai	Menai Rd, Menai	Old Menai Rd	
25		Bath Rd, Kirrawee	Princes Hwy	Old "Lysaughts" site	Left turn only from Princes Hwy to Bath Rd
25 25		Bay Rd, Taren Point Brushwood Dr, Illawong	Taren Point Rd Alfords Point Rd off- ramp	31 Bay Rd, Taren Point Alfords Point Rd on-ramp	
25		Captain Cook Dr, Woolooware	Gannons Rd Nth, Caringbah	Solander St, Kurnell	
25		Cawarra Rd, Caringbah	Captain Cook Dr, Caringbah	12 Cawarra Rd	No left turn at Cawarra St, proceed easrward to Captain Cook Dr and Gannons Rd roundabout, conduct a U turn and travel along Captain Cook Dr in the westbound

					carriageway, turn right
					at Cawarra Rd traffic lights. Exit Cawarra by right turn into Captain
25		Endeavour Rd,	Captain Cook Dr	Resolution Dr, Caringbah	Cook Dr.
23		Caringbah	Capiain Cook Di	Resolution Dr. Caringbari	
25		Monroe Ave, Kirrawee	Princes Hwy	Bath Rd	
25		Oak Rd, Kirrawee	Princes Hwy	Bath Rd	
25		Resolution Dr, Caringbah	Caringbah	Entire length	
25		Sir Joseph Banks Dr, Kurnell	Captain Cook Dr		
25		Solander St, Kurnell	Captain Cook Dr, Woolooware	Entire length	
25		The Boulevarde, Gymea	Princes Hwy	Port Hacking Rd, Miranda	
25		The Boulevarde,	Taren Point Rd,	Port Hacking Rd Nth,	
		Caringbah	Caringbah	Miranda	
25		Toorak Ave, Taren Point	Alexander Ave , Taren Point	Taren Point Rd	
25		Waratah St, Kirrawee	Princes Hwy, Gymea	Size Cut Industries,	
				Kirrawee	
			The Hills Shire Coun	cil	
Туре	Road No	Approved Road	Starting Point	Finishing Point	Conditions
25		Seven Hills Rd, Seven Hills	Old Windsor Rd, Baulkham Hills	Windsor Rd, Baulkham Hills	
25		Castle Hill Industrial Area	Roads within the area bound by Windsor Rd, Showground Rd, and creek east of Victoria Ave		
25		Boundary Rd, Box Hill	Windsor Rd	Maguires Rd	
25		Maguires Rd, Box Hill	Boundary Rd	Janpieter Rd	
25		Gibbon Rd, Baulkham Hills	Old Windsor Rd, Winston Hills	7 Gibbon Rd	
			Warringah Council		
Туре	Road No	Approved Road	Starting Point	Finishing Point	Conditions
25		Ada Ave, Brookvale	Miles St, Brookvale	Blue Circle Concrete plant	
23		Cook St, Forestville	Warringah Rd	Shell Forestville Self Service	
23		Crozier Rd, Belrose	Forest Way	Belrose Waste Transfer Station	
25		Garigal Rd, Belrose	Forest Way	From Forest Way to No.1 Garigul Rd, Left exit with U-turn at Garigal Rd, Narabang Way and	

23		Reserve Rd, Frederick St, Artarmon	Gore Hill Fwy	Car yard		
				_		
Type	Road No	Approved Road	Starting Point	Finishing Point	Conditions	
	Willoughby City Council					
		Brookvale				
25		Old Pittwater Rd,	Condamine Rd	75 Old Pittwater Rd		
25		Miles St, Brookvale	Harbord Rd, Brookvale	Ada Ave, Brookvale		
23		Kimbriki Rd, Ingleside	Mona Vale Rd	Kimbriki Tip		
25		Harbord Rd, Brookvale	Pittwater Rd	Miles St, Brookvale		

APPENDIX 1 Part 2 – NSW Western Region 25 M B-Double Routes

Western State/Regional Routes							
Туре	Road No	Road Name	Starting Point	Finishing Point	Conditions		
25	H5	Great Western Highway	Castlereagh Hwy (H18), Marrangaroo	Mitchell Hwy (H7), Bathurst			
25	H6	Mid Western Highway	Mitchell Hwy (H7), Bathurst	Newell Hwy (H17), Marsden			
25	H7	Mitchell Highway	Great Western Hwy (H5), Bathurst	NSW/Qld border at Barringun			
25	H8	Barrier Highway	Mitchell Hwy (H7), Nyngan	NSW/SA border at Cockburn	Use Broken Hill Hwy bypass via William, Iodide, Argent Sts. Use Broken Hill Silver City Hwy bypass via Crystal, Iodide Williams Sts.		
25	H11	Oxley Highway	Coonabarabran/Gu nnedah Councils boundary	Newell Hwy (H17) near Coonabarabran			
25	H11	Oxley Highway	Newell Hwy (H17), Gilgandra	Mitchell Hwy (H7), Nevertire			
25	H12	Gwydir Highway	Moree Plains/Yallaroi Councils boundary	Castlereagh Hwy (H18) north of Walgett			
25	H17	Newell Highway	Weddin/Bland Councils boundary	NSW/Qld border at Goondiwindi			
25	H18	Castlereagh Highway	Great Western Hwy (H5), Marrangaroo	NSW/Qld border at Hebel			
25	H21	Cobb Highway	Central Darling/Carrathool Councils boundary	Barrier Hwy (H8) east of Wilcannia			
25	H22	Silver City Highway	Unincorporated Area/Wentworth Council area	NSW/Qld border at Warri Gate			
25	H27	Golden Highway	Newell Hwy (H17), Dubbo	Merriwa/Muswellbr ook Councils boundary			
25	H28	Carnarvon Highway	Newell Hwy (H17), Moree	NSW/Qld border at Mungindi			
25	H29	Kamilaroi Highway	Narrabri/Gunnedah Councils boundary	Mitchell Hwy (H7), Bourke			
25	MR54	Bentinck St, Bathurst	Great Western Highway (H5)	Rocket St			
25	MR54	Rocket St-Vale Rd, Bathurst	Bentinck St, Bathurst	Omni Minerals	Access as far as Omni Minerals on		
25	MR54	Gilmore St, Bathurst	Great Western Highway (H5)	Sofala Rd (MR54)			
25	MR54	Sofala Rd, Bathurst	Ardsley Lane	Gilmore St (MR54)			

		T	.	T	1
25	MR55	Mullaley-Golden Hwy Road	Oxley Hwy (H11), Mullaley	Golden Hwy (H27) east of Dunedoo	All travel through Coolah via internal heavy vehicle route ie Cunningham & Booyamurra Sts
25	MR56	Lachlan Valley Way (Forbes-Cowra- Boorowa Rd)	Newell Hwy (H17), Forbes	Cowra-Boorowa Councils boundary	
25	MR57	Nyngan-West Wyalong Road	Mitchell Hwy (H7), Nyngan	Lachlan/Bland Councils boundary	
25	MR61	Orange-Cobar Road	Mitchell Hwy (H7), Orange	Barrier Hwy (H8), Cobar	
25	MR67	Ivanhoe-Swan Hill Road	Cobb Hwy (H21), Ivanhoe	Central Darling/Balranald Councils boundary	
25	MR70	Coolabah- Brewarrina Road	Mitchell Hwy (H7), Coolabah	Kamilaroi Hwy (H29), Brewarrina	
25	MR78	Olympic Highway	Cowra	Cowra/Young Councils boundary	
25	MR89	Narromine- Tomingley Road	Mitchell Hwy (H7), Narromine	Newell Hwy (H17), Tomingley	
25	MR12 9	Quirindi- Coonamble Road	Coonabarabran/Qui rindi Councils boundary	Coonamble	
25	MR20 2	Warren-Quambone Road	Oxley Hwy (H11) near Warren	Warren/Coonamble Councils boundary	
25	MR20 8	Wollar Rd, Mudgee	Ulan Rd [MR214]	Botalbar Rd	
25	MR20 8	Mudgee-Budgee Budgee Road	Mudgee Rd (H18)	Cassillis Rd [MR214] approx 9 km north of Mudgee	
25	MR22 8	Nymagee- Hermidale Road	Melrose-Nymagee Rd [MR61], Nymagee	Barrier Hwy (H8), Hermidale	
25	MR23 1	Girral-Lake Cargelligo Road	West Wyalong- Condobolin Rd [MR57], Girral	Lake Cargelligo	
25	MR23 3	Wellington-Gulgong Road	Mitchell Hwy (H7), Wellington	Gulgong-Mudgee Rd (H18) at Gulgong	
25	MR23 6	Henry Lawson Way	MR56 near Forbes	Mid Western Hwy (H6), Grenfell	
25	MR23 8	Parkes-Eugowra Road	Parkes-Orange Rd [MR61], Parkes	Forbes-Eugowra Rd [MR377] near Eugowra	
25	MR23 9	Young-Grenfell Road	Weddin/Young Councils boundary	Grenfell	
25	MR24 5	Millthorpe-Orange Road	Mid Western Hwy (H6), Blayney	Spring Hill- Shadforth Rd [MR559], Spring Hill	
25	MR25 3	Oberon-Bathurst Road	Oberon	Great Western Hwy [SH5] near Bathurst	
25	MR31 0	Cowra-Cudal Road	Mid Western Hwy [SH6], Cowra	Lachlan Valley Way [MR377], Cudal	
25	MR33 3	Warren-Carinda Road	Oxley Hwy (H11), Warren	Warren/Walgett Councils boundary	

				near Carinda	
25	MR33 4	Mendooran Road	Newell Hwy (H17)	Mendooran	
25	MR34 7	Melrose-Collie Road	Condobolin- Nymagee Rd [MR61], Melrose	Oxley Hwy (H11), Collie	
25	MR35 0	Bogan Gate-Albert Road	Bogan Gate-Parkes Rd [MR61], Bogan Gate	Melrose-Trangie Rd [MR347], Albert	
25	MR35 0	Forbes-Bogan Gate Rd, Forbes Shire Council	Barton St	Forbes/Parkes Councils boundary	80 kph speed limit applies/School bus route/50 kph within town limits
25	MR35 9	Molong-Boree Road	Mitchell Hwy (H7), Molong	Orange-Parkes Rd [MR61] approx 3 km east of Boree	
25	MR37 1	Lake Cargelligo- rankin Springs Road	Lake Cargelligo	Lachlan/Bland Councils boundary	
25	MR37 7	Boree-Forbes- Condobolin Road	Parkes-Orange Rd [MR61] approx 3 km east of Boree	Condobolin-West Wyalong Rd [MR57] south of Condobolin	
25	MR41 0	Willanthry Bridge- The Priory Road	Lachlan Valley Way [MR501], Willanthry Bridge	Condobolin-Cobar Rd [MR61] near The Priory	
25	MR41 1	Mount Hope- Euabalong Road	Willanthry Bridge- The Priory Rd [MR410] near Mt Hope	Lachlan Valley Way [MR230] 5.6km east of Euabalong	
25	MR41 9	Gilgannia- Nymagee Road	Willanthry Bridge- The Priory Rd [MR410], Gilgunnia	Condobolin-Cobar Rd [MR61], Nymagee	
25	MR42 4	Stoney Hills- Mundadoo Rd	Coolabah- Brewarrina Rd (MR70)	Bridge over Marra Creek at Mundadoo	
25	MR50 1	Lachlan Vallet Way	Lake Cargelligo	Lachlan/Carrathool Councils boundary	
25	MR55 8	Duckmaloi Rd, Oberon	Albion St	Titania Rd	
25	MR55 8	Duckmaloi Rd, Oberon	Titania Road	Boggy Creek Road	
25	MR55 8	Oberon-Hampton Rd, Lithgow	Jenolan caves Rd (MR253)	Ross St	
25	MR55 9	Spring Hill- Shadforth Road	Millthorpe-Orange Rd [MR245], Spring Hill	Mitchell Hwy [SH7], Shadforth	
25	MR61 8	Coolah-Cassilis Road	Coolah-Gulgong Rd [MR55], Coolah	Coolah/Merriwa Councils boundary	All travel through Coolah via internal heavy vehicle route
25	MR77 16	Pilliga-Walgett Rd, via Goangra	Burren Junction- Baradine Rd [MR329], Pilliga	Castlereagh Hwy (H18) approx 1 km south of Walgett	

	Local Government Area			Rav Map Reference		
Туре	Road No.	Approved Road	Starting Point	Finishing Point	Conditions	
25	0	Within the road train area & on all approved road train routes outside the road train area.	n/a	n/a	The area west of a line taken from the NSW/Qld border at Mungindi through Collarenebri, Walgett, Byrock, Nyngan, Cobar & Ivanhoe to the NSW/Vic border at Wentworth. The road train area & approved road train routes outside the road train area are listed in the Road Train Permit Notice & are marked on the Road Train & B-Double Route Map.	
			Bathurst Regional Cou			
Туре	Road No.	Approved Road	Starting Point	Finishing Point	Conditions	
25	0	Adrienne St, Raglan	Frome St	Western end of Adrienne St		
25	0	Ardsley Lane, Bathurst	Sofala Rd (MR54)	entry to 62 Ardsley Lane		
25	0	Bentinck St, Bathurst	Rocket St [MR54]	Durham St [SH5]		
25	0	Bradford St, Kelso	Toronto St	southern end of cul de sac		
25	0	Bradwardine Rd, Bathurst	Mitchell Hwy (H7)	Corporation Ave		
25	0	Cardiff Place, Kelso	Toronto St	northern end of cul de sac		
25	0	Ceramic Avenue, Bathurst	Great Western Highway (H5)	Access to 146 Ceramic Ave (1.46km from GWH)		
25	0	Corporation Avenue, Bathurst	Lombard Drive	Corporation Ave		
25	0	Coventry St, Kelso	Toronto St	Kobe Place		
25	0	Durham St, Bathurst	Stewart St	Esrom St		
25	0	Eglington Rd, Bathurst	Esrom St	Entry into Simplot Australia Pty Ltd		
25	0	Eleven Mile Drive, Bathurst	Gilmore St (MR54)	Hamilton St		
25	0	Freemantle Rd, Eglinton	Duramana Rd	Willow Tree Lane		
25	0	Hampden Park Rd, Kelso	Lee St	Eastern end of Hampden Park Rd		
25	0	Havannah St, Bathurst	Great Western Hwy (H5)	Caltex Fuel Depot, cnr Havannah & Howick Sts		

25	0	Havannah St, Bathurst	Rocket St [MR54]	Panorama Ave	
25	0	Kembla Place, Kelso	Hampden Park Rd	southern end of cul de sac	
25	0	Kobe Place, Kelso	Tronto St	northern end of cul de sac	
25	0	Lee St, Kelso	Littlebourne St	Railway property	
25	0	Lee St, Kelso	Stockland Drive	Railway property	
25	0	Lombard Drive, Bathurst	Corporation Ave	Corporation Ave	
25	0	Michigan Rd, Kelso	Hampden Park Rd	eastern end of Michigan Rd	
25	0	Mountain Straight, Bathurst	Pit Straight	entry to Pit complex	
25	0	Napoleon St, Raglan	Great Western Hwy [SH7]	Frome St	
25	0	Newcastle Place, Kelso	Toronto St	southern end of cul de sac	
25	0	Olympic Place, Kelso	Hampden Park Rd	Southern end of cul de sac	
25	0	Panorama Ave, Bathurst	Havannah St	Pit Straight	
25	0	Pit Straight, Bathurst	Panorama Ave	Mountain Straight	
25	0	Sheffield Place, Kelso	Toronto St	northern end of cul de sac	
25	0	Sibleys Rd, Bathurst	Great Western Hwy (H5)	Entry to Sunny Corner State Forest	
25	0	Stockland Drive, Kelso	Great Western Hwy (H5)	Lee St	
25	0	Sunny Corner Rd, Bathurst	Great Western Hwy (H5)	West Mitchell Rd	
25	0	Toronto St, Kelso	Lee St	western end of street	
25	0	Wellington St, Eglinton	Hamilton St	Duramana Rd	
25	0	Wembley Place, Kelso	Hampden Park Rd+D22	Entire length (culde-sac)	
25	0	West Mitchell Rd, Bathurst Regional Council	Sunny Corner Rd	241 West Mitchell Rd (2.41km north) at access to Sunny Corner State Forest	
25	0	Whyalla Circuit, Kelso	Toronto St	Zagreb Place	
25	0	Willow Tree Lane, Eglinton	Freemantle Rd	entry to 105 Willow Tree Lane	
25	0	Zagreb Place, Kelso	Whyalla Circuit	eastern end of cul de sac	
			Blayney Shire Coun	cil	
Туре	Road No.	Approved Road	Starting Point	Finishing Point	Conditions
25	173	Burns St, Blayney	Mid Western Hwy (H6)	Henry St	

		T =	T	T	I
25	0	Burnt Yards Rd, Blayney	Mid Western Hwy (H6)	Errowanbang Rd	
25	0	Errowanbang Rd, Blayney	Burnt Yards Rd	Panuara Rd	
25	0	Four Mile Creek Rd, Blayney	Panuara Rd	"Narambon" Four Mile Creek Rd	
25	MR390	Hobbys Yards Rd, Blayney	Adelaide St (H6)	5km along Hobbys Yards Rd from starting point	
25	MR390	Hobbys Yards Rd, Blayney	Three Brothers Rd	Adelaide St (H6)	
25	0	Kurangia Rd, Blayney	Three Brothers Rd	Moorilda Rd	Speed limit of 80km/h applies. Access to individual properties is restricted and shall be formally assessed by Blayney Shire Council prior to approval being granted.
25	0	Lawson St, Blayney	Marshalls Lane	Waddys depot	3
25	0	Panuara Rd, Blayney	Errowanbang Rd	Four Mile Creek Rd	
25	0	Marshalls Lane, Blayney	Mid Western Hwy (H6)	Lawson St	
25	0	Moorilda Rd, Blayney	Kurangia Rd	Newbridge Rd	Speed limit of 80km/h applies. Access to individual properties is restricted and shall be formally assessed by Blayney Shire Council prior to approval being granted.
25	0	Newbridge Rd, Blayney	Henry St	Blayney Sealink 1.35km	
25	0	Newbridge Rd, Blayney	Moorilda Rd	"Trellawarren", 744 Newbridge Rd	Speed limit of 80km/h applies. Access to individual properties is restricted and shall be formally assessed by Blayney Shire Council prior to approval being granted.
25	0	Three Brothers Rd, Blayney	Hobbys Yards Rd (MR390)	Three Brothers Rd	
	l .		Broken Hill City Cour	ncil	
Туре	Road No.	Approved Road	Starting Point	Finishing Point	Conditions
25	MR66	Bagot St, Broken Hill	Wolfram St	Chettle St	
25	0	Beryl St, Broken Hill	Bromide St	lodide St (H8)	
	•	1		i.	

25	0	Bromide St, Broken Hill	Williams St (H8)	Beryl St	
25	81	Brookfield Ave, Broken Hill	Brown St	Rakow St (H8)	
25	0	Brown St, Broken Hill	Oxide St	Kaolin St	
25	0	Comstock St, Broken Hill	Patton St	Etre St	
25	MR750 70	Creedon St, Broken Hill	Gaffney St	Rakow St (H8)	
25	0	Crystal St, Broken Hill	Iodide St (H8)	Menindee Rd	
25	0	Cummins St, Broken Hill	Iodide St (H8)	McCulloch St	
25	0	Eyre St, Broken Hill	Comstock St	Holten Dr	
25	0	Fisher St, Broken Hill	McCulloch St	Murton St	
25	0	Gaffney St, Broken Hill	Creedon St	South Rd (H22)	
25	0	Galena St, Broken Hill	Mercury St	William St (H8)	
25	0	Graphite St, Broken Hill	Rowe St	Mercury St	
25	0	Gypsum St, Broken Hill	Bonanza St (H22)	Rakow St (H8)	
25	0	Harris St, Broken Hill	Newton Lane	Rakow St (H8)	
25	MR81	Horsington St, Broken Hill	Brown St	City boundary	
25	0	Iodide St, Broken Hill	Schlapp St	Cummins St	
25	0	Kanandah Place, Broken Hill	Kanandah Rd	Industrial site (no through road)	Height limit of 5.3m applies at Kanandah Rd underpass.
25	MR750 7	Kanandah Rd, Broken Hill	Wentworth Rd (MR22)	Ryan St (MR7507)	
25	0	Kaolin St, Broken Hill	Mica Lane	Schlapp St	
25	0	McCulloch St, Broken Hill	Cummins St	Fisher St	
25	MR66	Menindee Rd, Broken Hill	Crystal St	Argent St	
25	MR66	Menindee Rd, Broken Hill	Chettle St	City boundary	
25	0	Mercury St, Broken Hill	Gypsum St	Galena St	
25	0	Morgan St, Broken Hill	Kaolin St	Brookfield Ave (MR81)	
25	0	Murton St, Broken Hill	Fisher St	Williams St (H8)	
25	0	Newton Lane, Broken Hill	Harris St	Nicholls St	

25	0	Nicholls St, Broken Hill	Newton Lane	Rakow ST (H8)	
25	0	Nine Mile Rd, Broken Hill	Schlapp St	City boundary	
25	0	O'Farrell St, Broken Hill	Morgan St	William St (H8)	
25	0	Oxide St, Broken Hill	Brown St	Schlapp St	
25	0	Patton St, Broken Hill	Bonanza St (H22)	Comstock St	
25	0	Pell St, Broken Hill	Gypsum St	Galena St	
25	0	Pinnacles Rd, Broken Hill	Kanandah Rd	City boundary	
25	0	Pinnacles Place, Broken Hill	Pinnacles Rd	entire length	
25	0	Piper St, Broken Hill	Bonanza St (H22)	Comstock St	
25	0	Rowe St, Broken Hill	Graphite St	Gypsum St (MR81)	
25	MR750 7	Ryan St, Broken Hill	Wentworth Rd (MR22)	Kanandah Rd (MR7507)	
25	0	Schlapp St, Broken Hill	Oxide St	Brazil St	
			Bogan Shire Counc	il	
Туре	Road No.	Approved Road	Starting Point	Finishing Point	Conditions
25	0	Nyngan-Mundaloo Rd, Bogan Shire	Mitchell Hwy (H7), Nyngan	Coolabah- Quambone Rd [MR424] near bridge over Marra Ck at Mundadoo	
25	0	Pangee St, Nyngan	Mitchell Hwy (H7)	Ampol Depot, Pangee St	
		Cabonne Council			
25	0	Baldry Rd, Cabonne Council	Renshaw-McGirr Way	Railway Pde, Cumnock	Speed limit of 80km/h applies
25	MR234	Banjo Patterson Way (Molong- Cumnock Rd), Cabonne Shire	Mitchell Hwy (H7)	Northern entrance to Hogans Transport Depot in Obley St [MR234]	Maximum travel speed of 80kph
25	SR230	Battery Lane, Cabonne Council	Mandurama Rd [MR7511]	Square Rd [SR231]	Maximum travel speed of 60 kph applies to this route. Travel is not permitted between the hours of 8am- 9am & 3.30pm- 4.30pm
25	SR95	Bloomfield Rd, Cabonne Council	Banjo Patterson Way [MR234]	Entry to Molong Agricultural Lime Quarry site	Maximum travel speed of 80 kph applies to this route. Travel is not permitted between the hours of 8am- 9am & 3.30pm-

25	0	Boree St, Manildra	Kiewa St (MR61)	Carlisle St	
25	0	Bournewood Rd, Yeoval	Renshaw-McGirr Way	182 Bournewood Rd	
25	SR155	Cudal-Cargo Rd, Cabonne Council	Intersection with SR152 [Gavins Lane]	Heavy vehicle entry to Reynolds Vineyard Pty Ltd winery at "Quondong"	
25	0	Carlisle St, Manildra	Boree St	Derowie St	
25	0	Dederang St, Manildra	Derowie St	Boree St	
25	0	Derowie St, Manildra	Loftus St	Kiewa St (MR61)	
25	0	Derowie St, Manildra	Carlisle St	Dederang St	
25	SR152	Gavins Lane, Cabonne Council	Intersection with Escort Way [MR377]	Intersection with Cudal-Cargo Rd [SR155]	Maximum travel speed of 80 kph applies to this route. Travel is not permitted between the hours of 8am- 9am & 3.30pm- 4.30pm
25	0	Gumble Rd, Cabonne Council	Baldry Rd	Manildra	Speed limit of 80km/h applies
25	0	Gundong Rd, Cabonne Council	Obley Rd	Narromine Shire boundary	Speed limit of 80km/h applies
25	0	Loftus St, Manildra	Orange St	Derowie+E5 St	
25	0	Long Point Rd, Cabonne Council	Mullion Creek	Bosches Creek Rd 7.37km from Mullion Creek	Speed limit of 80km/h applies
25	0	Maclaughlan St, Cumnock	Railway Pde	Obley St	
25	SR751 1	Mandurama Rd, Cabonne Council	Rodd St [MR237], Canowindra	Battery Lane [SR230]	A maximum travel speed of 60 kph applies to this route. Travel is not permitted between the hours of 8am-9am & 3.30pm-4.30pm
25	SR232	Moorbel Drive, Cabonne Council	Square Rd [SR231]	Mandurama Rd [SR7511]	A maximum travel speed of 60 kph applies to this route. Travel is not permitted between the hours of 8am-9am & 3.30pm-4.30pm
25	MR238	Nangar Rd, Cabonne Council	Nanima St, Eugowra	Entrance to Oakleigh Feedlot, 1315 Nangar Road	80 kph speed limit applies for B- Doubles
25	0	Orange St, Manildra	Windeyer St	Loftus St	

25	0	Pye, Nanima Sts, Gooloogong- Eugowra Rd, Paytens Bridge Rd, Cabonne Council	Intersection of Pye St & MR377 in Eugowra	Entry to Gundamain Feedlot on the Paytens Bridge Rd	80 kph speed limit applies for B- Doubles			
25	0	Renshaw-McGirr Way, Cabonne Council	Parkes Shire boundary	Bournewood Rd, Yeoval				
25	SR231	Square Rd, Cabonne Council	Battery Lane [SR230]	Moorbel Dr [SR232]	A maximum travel speed of 60 kph applies to this route. Travel is not permitted between the hours of 8am-9am & 3.30pm-4.30pm			
	0	Wellington St, Molong	Watson St	Edward St				
25	0	Yoorooga Rd, Cabonne Council	Gundong Rd	Renshaw-McGirr Way	Speed limit of 80km/h applies			
			Coonamble Shire Cou	ncil				
Туре	Road	Approved Road	Starting Point	Finishing Point	Conditions			
	No.		_					
25	0	Coonamble Shire Council	n/a	n/a	All local & classified roads within Coonamble Shire.			
Cowra Shire Council								
			Comita Chine Count	<u></u>				
Туре	Road	Approved Road	Starting Point	Finishing Point	Conditions			
25	No. 0	Cowra Shire Council	n/a	n/a	All local roads within the Cowra Shire except: Binni Creek Rd (south of Doncaster Drive), Clements Rd, Tea Tree Rd, Oakley Creek Rd, Darby Fall-Mt McDonald Rd, Sugarloaf Rd, Mallongulli Rd, Barryennie Rd, Kangarooby Rd, Pipe Clay Rd, Battery Rd (unsealed section), Reg HailstoneWay. Urban & village streets excepted: Pridham St, Fitzroy St (Kendal to Broughton Sts), Brougham St (east of Fitzroy St).			
25	No. 0	Cowra Shire Council Barryrennie Rd, Cowra	Starting Point n/a Canimbla Rd	rinishing Point n/a West of Sheep Station Rd	All local roads within the Cowra Shire except: Binni Creek Rd (south of Doncaster Drive), Clements Rd, Tea Tree Rd, Oakley Creek Rd, Darby Fall-Mt McDonald Rd, Sugarloaf Rd, Mallongulli Rd, Barryennie Rd, Kangarooby Rd, Pipe Clay Rd, Battery Rd (unsealed section), Reg HailstoneWay. Urban & village streets excepted: Pridham St, Fitzroy St (Kendal to Broughton Sts), Brougham St (east			
25	No. 0	Cowra Shire Council	n/a	n/a West of Sheep	All local roads within the Cowra Shire except: Binni Creek Rd (south of Doncaster Drive), Clements Rd, Tea Tree Rd, Oakley Creek Rd, Darby Fall-Mt McDonald Rd, Sugarloaf Rd, Mallongulli Rd, Barryennie Rd, Kangarooby Rd, Pipe Clay Rd, Battery Rd (unsealed section), Reg HailstoneWay. Urban & village streets excepted: Pridham St, Fitzroy St (Kendal to Broughton Sts), Brougham St (east			

25	0	Bulkhead Rd, Cowra	Boorowa Rd	700 metres west	
25	0	Campbell St, Cowra	Darby Falls Rd	Day St	
25	0	Campbell St, Cowra	Darby Falls Rd	South of Darby Falls Rd	
25	0	Cowra Rd, Cowra	Showground Lane	Hartley St only	
25	0	Doncaster Dr, Cowra	Canowindra Rd	Binni Creek Rd	
25	0	Hartley St, Cowra	Cowra Rd	Boundary Rd	
25	0	Kangarooby Rd, Cowra	Lachlan Valley Way	South of Binda Rd	
25	0	Macquarie St, Cowra	Mid Western Hwy (H6)	Vaux St	Travel permitted between 7am and 7pm Monday to Saturday
25	0	Mulyan St, Cowra	Redfern St	North Logan Rd	•
25	0	Nangar St, Cowra	Pridham St	Mulyan St	
25	0	Redfern St, Cowra	Dowell St	Mulyan St	
25	0	Service Rd, Cowra	Boundary Rd	300 m south of Boundary Rd	
25	0	Showground Lane, Cowra	Grenfell Rd	Cowra Rd only	
25	0	Taralga St, Cowra	Vaux St		Travel permitted between 7am and 7pm Monday to Saturday
25	0	Vaux St, Cowra	Fitzroy St	To cul-de-sac east end of Fitzroy St	Hours of operation 7.00am to 7.00pm Monday to Saturday inclusive
25	0	Waratah St, Cowra	Young Rd	260 metres west only	
25	0	William St, Cowra		Young Rd	
			Dubbo City Counci	il	
Туре	Road No.	Approved Road	Starting Point	Finishing Point	Conditions
25	0	Brisbane St, Dubbo	Mitchell Hwy [Cobra St]	Access to Caltex Service Station	Access only from the east then right into Brisbane St. No access between 0800-1000hrs & 1500-1800hrs. Maximum 25m B-Double length only. No reversing movements permissible on site.
25	0	Blue Ridge Rd, Dubbo	Homemaker Center	100m to Mitchell Hwy (H7)	Northbound travel only.
25	0	Boothenba Rd, Dubbo	Yarrandale Rd, North Dubbo	Dubbo Abattoirs & Saleyards	
25	0	Burraway Rd, Dubbo	Newell Hwy (H17)	Coolbaggie Rd	

25	0	Coboco St, Eumungerie	Newell Hwy (H17)	Access to Eumungerie Grain silos at the intersection of Wheaton & Railway Sts	
25	0	Collie Rd north of Dubbo	Newell Hwy (H17)	Narromine- Eumungerie Rd [MR572]	
25	0	Crick St, Dubbo	Depot Road	McKenzie Street	
25	0	Darling St, Dubbo	Mitchell Hwy (H7) (Cobra St)	Macquarie St	
25	0	Depot Rd, Dubbo	Mitchell Hwy (H7)	To its conclusion and return	
25	0	Douglas Mawson Dr, Dubbo	Wheelers Lane	Lawson St	
25	0	Fitzroy St, Dubbo	River St	Purvis Lane, Dubbo	
25	0	Fitzroy St, Dubbo	Phillip St	Purvis Lane	Travel is not permitted between Golden Hwy & River St from 8.00- 9.30am & from 2.30-4.00pm on school days
25	0	Hawthorn St, Dubbo	Lot 6 Hawthorn St, Dubbo	Mitchell Hwy (H7), Dubbo	
25	0	Jannali Rd, Dubbo	Victoria St [SH7]	WFD Depot	
25	0	King St, Dubbo	Cobbora Rd (H27)	Phillip St	
25	0	Macquarie St, Dubbo	Darling St	Old Dubbo Rd at intersection with Margaret St	
25	0	Mallee Rd, Dubbo	Purvis Lane	Entire length	
25	0	McKenzie St, Dubbo	Crick Street	Moorbel Dr [SR232]	
25	0	Mogriguy Rd, Dubbo	Newell Highway (H17)	"Gentle Rise" property	Access only between the hours of 9:00am to 3:00pm.
25	0	Myall St, Dubbo	Golden Hwy (H27) (Cobbora Rd)	Intersection Welchman St	
25	0	Old Dubbo Rd, Dubbo	Macquarie St	"Mirambee" feedlot, a distance of 12 km south of the intersection of Macquarie & Margaret Sts	
25	0	Phillip St, Dubbo	Erskine St via Fitzroy St	King St	
25	0	Purvis Lane, Dubbo	Newell Hwy (H17)	Yarrandale Rd	
25	0	River St, Dubbo	Bourke St [SH17]	Fitzroy St	
25	0	Sheraton Rd, Dubbo	Mitchell Hwy (H7)	230 metres south of Mitchell Hwy	Access only to the Homemaker Centreservice delivery.
25	0	Thompson St, Dubbo	Mitchell Hwy (H7)	Whylandra St	

25	0	Welchman St, Dubbo	Myall St	Intersection White St	
25	0	Wheelers Lane, Dubbo	Cobbora Rd (H27)	Cobra St [SH7]	
25	0	White St, Dubbo	Welchman St	Western side of Dawsons	NO access is permitted to or from the Golden Hwy at its intersection with White St
25	0	Windsor Parade, Dubbo	Mitchell Hwy (H7)	Approx. 650m N to Northern service delivery access Orana Mall Shopping CentreService delivery access Orana Mall	One way northbound direction only (exit only from Orana Mall via the existing B-Double route in Wheelers Lane.)
25	0	Yarrandale Rd, Dubbo	Cobbora Rd (H27)	Boothenba Rd	
		Dabbo	Forbes Shire Counc	 cil	
Туре	Road No.	Approved Road	Starting Point	Finishing Point	Conditions
25	0	Ada St, Forbes	Newell Hwy (H17)	Show St	
25	0	Barton St, Forbes	Blackett St	Forbes-Bogan Gate Rd [MR350]	50 kph speed limit applies
25	SR60	Bedgerebong- Driftway Rd, Forbes	Forbes-Condobolin Rd [MR377]	Carrawandool- Waroo Rd	80 kph speed limit applies. Travel not permitted on School bus route between 8am-9am & 3pm-4pm on school days
25	SR59	Bedgerebong Rd, Forbes	Farnell St	"The Mount" feedlot, Bedgerebong Rd	Travel only permitted in the direction of listing between Farnell & Farrand Sts
25	SR84	Blackett St, Forbes	Calarie Rd	Barton St	50 kph speed limit applies
25	SR116	Brahman St, Forbes	Hereford St	Wyndham Ave	50 kph speed limit applies
25	0	Burraway Rd, Forbes	Bogan Gate Rd (MR350)	Parkes-Condobolin Rd (MR61)	A maximum speed limit of 80km/h applies on school bus route.
25	146	Calarie- Daroobalgie Rd, Forbes	Newell Hwy (H17)	Daroobalgie Waste Landfill Depot-total length 1.42km	
25	SR144	Calarie Rd, Forbes	Grain Silo	Blackett St	50 kph speed limit applies
25	SR160	Carrawandool- Waroo Rd, Forbes	Bedgerebong- Driftway Rd	Corrinella-Manna Rd	80 kph speed limit applies. Travel not permitted on School bus route between 8am-9am & 3pm-4pm on school days
25	SR170	Charolais St, Forbes	Landrace St	Hereford St	50 kph speed limit applies

	00010	I a .	T =	1	
25	SR210	Corradgery- Bogan Gate Rd, Forbes	Forbes-Yarrabandai Rd	Forbes/Parkes Councils boundary [Coombes Lane]	80 kph speed limit applies on School bus route
25	SR212	Corriedale St, Forbes	Newell Hwy [SH17]	Sam St	50 kph speed limit applies
25	SR220	Corrinella-Manna Rd, Forbes	Carrawandool- Waroo Rd	Manna Station	80 kph speed limit applies. Travel not permitted on School bus route between 8am-9am & 3pm-4pm on school days
25	SR254	Dorset St, Forbes	Newell Hwy (H17)	Corriedale St	50 kph speed limit applies
25	SR267	Durham St, Forbes	Wyndham Ave	Landrace St	50 kph speed limit applies
25	0	Edwards St, Forbes	Bogan Gate Rd (MR350)	Bedgerebong Rd	
25	SR300	Eugowra-Grenfell Rd, Forbes	Forbes-Cowra Rd [MR56]	New Grenfell Rd	80 kph speed limit applies on School bus route
25	SR306	Farnell St, Forbes	Farrand St	Show St	
25	SR308	Farrand St, Forbes	Bedgerebong Rd	Farnell St	Travel permitted only in the direction of listing
25	SR325	Forbes- Yarrabandai Rd, Forbes	Bogan Gate Rd [MR350]	Parkes-Condobolin Rd [MR61]	80 kph speed limit applies on School bus route
25	SR352	Garema-Pinnicle Rd, Forbes	Wirrinya Rd	Forbes Shire boundary [Wirrinya- Pinnacle Rd]	80 kph speed limit applies on School bus route
25	0	Glenelg Rd, Forbes	Wirrinya Rd	Forbes Shire boundary	
25	MR237	Gooloogong- Grenfell Rd, Forbes	Weddin Shire boundary	Cowra Shire boundary	
25	0	Grenfell-Eugowra Rd, Forbes	New Grenfell Rd	Lachlan Valley Way (MR56)	A maximum speed limit of 80km/h applies on school bus route.
25	SR404	Hereford St, Forbes	Newell Hwy (H17)	Landrace St	50 kph speed limit applies
25	SR444	Jones St, Forbes	Newell Hwy (H17)	Entire length	50 kph speed limit applies
25	SR478	Landrace St, Forbes	Newell Hwy (H17)	Newell Hwy (H17)	50 kph speed limit applies
25	SR489	Leather St, Forbes	Charolais St	Entire length	50 kph speed limit applies
25	SR488	Ledgers-Malloy Rd, Forbes	Forbes-Grenfell Rd [MR236]	New Grenfell Rd	80 kph speed limit applies on School bus route
25	SR502	Little Underwood St, Forbes	Union St	33 Union St, "Duncan Steel Constructions"	Right turn only to the Newell Highway
25	0	New Grenfell Rd, Forbes	Cowra Rd (MR56)	Pineleigh Rd	
25	0	Noakes Rd, Forbes	Forbes-Yarrabandai Rd	Bedgerebong Rd	

25	0	Norwest St, Forbes	Wyndham Ave	Lachley meats	
25	SR638	Pavey's Red Bend Rd, Forbes	Wirrinya Rd	Wongajong Rd	80 kph speed limit applies
25	0	Pineleigh Rd, Forbes	New Grenfell Rd	Property entrance to Pandora	
25	SR694	Sam St, Forbes	Newell Hwy (H17)	Wyndham Ave	50 kph speed limit applies
25	SR698	Sandy Creek Rd, Forbes	Wirrinya Rd	Forbes Shire boundary-Wirrinya- Pinnacle Rd	80 kph speed limit applies
25	SR720	Show St, Forbes	Junction St	Ada St	
25	SR752	Tallabung-Back Creek Rd, Forbes	Weelong-Wirrinya Rd	Wirrinya Rd	80 kph speed limit applies
25	SR760	Templar St, Forbes	Newell Hwy [SH17]	Turning circle at the end of Templar St	For access to vehicle repair station at lower Templar St & turn around at turning circle
25	SR771	Tobias St, Forbes	Landrace St	Hereford St	50 kph speed limit applies
25	SR788	Union St, Forbes	Newell Hwy (H17)	Little Underwood St	Left turn only into Union St
25	SR788	Union St, Forbes	Little Underwood St	Newell Hwy (H17)	Right turn only to H17
25	SR812	Weelong-Wirrinya Rd, Forbes	Newell Hwy (H17)	Wirrinya Rd	80 kph speed limit applies on School bus route
25	SR863	Wirrinya Rd, Forbes	Newell Hwy (H17)	Forbes Shire boundary-Battery Hill Rd	80 kph speed limit applies on School bus route
25	SR868	Wongajong Rd, Forbes	Pavey's Red Bend Rd	Red Bend grain silos	50 kph speed limit applies
25	SR875	Wyndam Ave, Forbes	Lachley St	Durham St	50 kph speed limit applies
		G	ilgandra Shire Council	l Area	
Туре	Road No.	Approved Road	Starting Point	Finishing Point	Conditions
25	0	Gilgandra Shire Council Area	n/a	n/a	All local roads within Gilgandra Shire Council. Travel not permitted during the following hours on school days: 7.45am to 9.00am and 3.30pm to 4.45pm. Speed on gravel roads must not exceed 60kmph. The following locations are off limits to B- Doubles: Bridge over Terrabile Creek on National Park Road 450m 10km from the intersection with Curban Road.

					Gummin Bridge on Box Ridge Road 1070m from the junction with John Renshaw Parkway. Causeway over Wallambarawang Creek, Ulungra Springs Road 7.4km from the intersection with Bearbung Road (RR572), Eumungerie Road.
25	0	Bearbong Rd, Gilgandra	Castlereagh Hwy (H18)	Mendooran Rd	
25	0	Federation St, Gilgandra	Oxley Hwy (H11)	Castlereagh Hwy (H18)	
25	0	Hargraves Lane, Gilgandra	Newell Hwy (H17)	Oxley Hwy (H11)	
25	0	Railway St, Gilgandra	Oxley Hwy (H11)	Saleyards	
25	0	Roaches Access Rd, Gilgandra	Bearbong Rd	1.5km north of Bearbong Rd	
		N	Moree Plains Shire Co	uncil	
Туре	Road No.	Approved Road	Starting Point	Finishing Point	Conditions
25	0	Adelaide St, Moree	Gosport St	Warialda St	Access to Adelaide St must be from Gosport St
25	0	Gosport St, Moree	Alice St (H12)	Thompsons Ave	
25	0	Thompsons Ave, Moree	Frome St (H17)	Gosport St	
25 25	0	Moree Warialda St, Moree	Shell Distributor, Adelaide St	Thompsons Ave	
		Moree Warialda St, Moree	Shell Distributor,	Thompsons Ave	
		Moree Warialda St, Moree	Shell Distributor, Adelaide St	Thompsons Ave	Conditions
25 Type 25	0 Road No. 182	Moree Warialda St, Moree Mi Approved Road Angus Ave, Rylstone	Shell Distributor, Adelaide St d Western Regional C Starting Point Angus Ave	Thompsons Ave Council Finishing Point Davies Rd	Conditions Maximum speed limit is 80 kph. Travel not permitted during school bus hours from 8.00am- 9.00am & 3.00pm- 4.30pm
25 Type	O Road No.	Moree Warialda St, Moree Mi Approved Road Angus Ave,	Shell Distributor, Adelaide St d Western Regional C Starting Point	Thompsons Ave Council Finishing Point	Maximum speed limit is 80 kph. Travel not permitted during school bus hours from 8.00am-9.00am & 3.00pm-

					9.00am & 3.00pm- 4.30pm
25	0	Caledonian St, Gulgong	Tallawang St	Rouse St	
25	MR214	Cassilis-Mudgee Road	Mudgee/Merriwa Councils boundary	Junction with MR208 at Budgee Budgee	
25	SR002	Coopers Drive, Rylstone	Bylong Valley Way [MR215]	Angus Ave	Maximum speed limit is 80 kph. Travel not permitted during school bus hours from 8.00am- 9.00am & 3.00pm- 4.30pm
25	SR160	Davies Rd, Rylstone	Angus Ave	Jamison Rd	Maximum speed limit is 80 kph. Travel not permitted during school bus hours from 8.00am-9.00am & 3.00pm-4.30pm
25	SR295	Fitzgerald St, Rylstone	Bylong Valley Way [MR215]	Glen Alice Rd	Maximum speed limit is 80 kph. Travel not permitted during school bus hours from 8.00am-9.00am & 3.00pm-4.30pm
25	0	Genowlan Rd, Rylstone	Glen Alice Rd	"Watervale" property	Maximum speed limit is 80 kph. Travel not permitted during school bus hours from 8.00am-9.00am & 3.00pm-4.30pm
25	SR004	Glen Alice Rd, Rylstone	Fitzgerald St	Genowlan Rd	Maximum speed limit is 80 kph. Travel not permitted during school bus hours from 8.00am-9.00am & 3.00pm-4.30pm
25	MR598	Gulgong-Ulan Rd	Weston Milling Flour Mill, 2 Station St, Gulgong	Ulan	
25	MR565	Guntawang Rd, Gulgong	Castlereagh Hwy (H18)	MR233	
25	0	Henry Lawson Drive, Mudgee	Ulan Rd [MR208]	Sills Lane	
25	0	Henry Lawson Drive, Gulgong	MR208	Snakes Creek Rd	
25	0	Henry Lawson Drive, Gulgong	Homer St	Kaolin St	
25	0	Homer St, Gulgong	Railway St	Henry Lawson Drive	

25	0	Lachlan Shire Council	n/a	n/a	All local & classified roads within Lachlan Shire.
25	0	Industrial Rd, Mudgee	Sydney Rd (H18)	Burrundulla Rd	
25	0	Jamison Rd, Rylstone	Davies Rd	Cement Australia property	Speed limit of 80km/h applies.
25	0	Prince St, Gulgong	Tallawong St	Entire length	
25	0	Railway St, Gulgong	Station St	Homer St	
25	0	Rouse St, Gulgong	Caledonian St	Station St	
25	0	Saleyards Rd, Gulgong	Station St	Unnamed St	
25	MR208	Sandy Hollow- Mudgee Rd, Mid Western Regional Council	Cassillis-Mudgee Rd (MR214)	Mudgee Rd (H18)	
25	0	Station St, Gulgong	Rouse St	Railway St	
25	0	Tallawong Rd, Gulgong	Caledonian St	Prince St	
25	0	Unnamed St, Gulgong	Saleyards Lane	End gate, R & J Engineering	
25	0	Wilbertree Rd, Mudgee	Castlereagh Hwy (H18)	Castlereagh Hwy (H18)	
			Narrabri Shire Counc	cil	
Туре	Road No.	Approved Road	Starting Point	Finishing Point	Conditions
25	0	Barwan St, Narrabri	Killarney St	Fitzroy St	
25	SR2		NI II /		
	SKZ	Berrigal Rd, Narrabri	Newell Hwy (H17)	Shire boundary, 13.3km from Newell Hwy	
25	0	Narrabri Binalong Rd, Boggabri	Kamilaroi Hwy (H29)	13.3km from	A maximum speed limit of 60km/h applies.
25 25		Narrabri Binalong Rd, Boggabri Blairmore Rd, Boggabri	Kamilaroi Hwy (H29) Grain Valley Rd	13.3km from Newell Hwy Shire boundary Boggabri Cotton Gin	limit of 60km/h
	0	Narrabri Binalong Rd, Boggabri Blairmore Rd, Boggabri Boston St, Boggabri	Kamilaroi Hwy (H29) Grain Valley Rd Wee Waa St	13.3km from Newell Hwy Shire boundary Boggabri Cotton Gin Walton St	limit of 60km/h
25	0 SR20	Narrabri Binalong Rd, Boggabri Blairmore Rd, Boggabri Boston St, Boggabri Bowen St, Narrabri	Kamilaroi Hwy (H29) Grain Valley Rd Wee Waa St Reid St	13.3km from Newell Hwy Shire boundary Boggabri Cotton Gin Walton St Barwan St	limit of 60km/h
25 25 25 25	0 SR20 0 0 SR7	Narrabri Binalong Rd, Boggabri Blairmore Rd, Boggabri Boston St, Boggabri Bowen St, Narrabri Couradda Road, Narrabri	Kamilaroi Hwy (H29) Grain Valley Rd Wee Waa St Reid St Newell Hwy (H17)	13.3km from Newell Hwy Shire boundary Boggabri Cotton Gin Walton St Barwan St Mellburra Road [SR3]	limit of 60km/h
25 25 25 25 25 25	0 SR20 0 0 SR7 SR56	Narrabri Binalong Rd, Boggabri Blairmore Rd, Boggabri Boston St, Boggabri Bowen St, Narrabri Couradda Road, Narrabri Clump Rd, Narrabri	Kamilaroi Hwy (H29) Grain Valley Rd Wee Waa St Reid St Newell Hwy (H17) Newell Hwy (H17)	13.3km from Newell Hwy Shire boundary Boggabri Cotton Gin Walton St Barwan St Mellburra Road [SR3] Incitec facility	limit of 60km/h
25 25 25 25	0 SR20 0 0 SR7	Narrabri Binalong Rd, Boggabri Blairmore Rd, Boggabri Boston St, Boggabri Bowen St, Narrabri Couradda Road, Narrabri Clump Rd,	Kamilaroi Hwy (H29) Grain Valley Rd Wee Waa St Reid St Newell Hwy (H17) Newell Hwy (H17) Barwan St	13.3km from Newell Hwy Shire boundary Boggabri Cotton Gin Walton St Barwan St Mellburra Road [SR3] Incitec facility Reid St	limit of 60km/h
25 25 25 25 25 25	0 SR20 0 0 SR7 SR56	Narrabri Binalong Rd, Boggabri Blairmore Rd, Boggabri Boston St, Boggabri Bowen St, Narrabri Couradda Road, Narrabri Clump Rd, Narrabri	Kamilaroi Hwy (H29) Grain Valley Rd Wee Waa St Reid St Newell Hwy (H17) Newell Hwy (H17)	13.3km from Newell Hwy Shire boundary Boggabri Cotton Gin Walton St Barwan St Mellburra Road [SR3] Incitec facility	limit of 60km/h

	1	T	_	T	T
				Forest Rd)	
25	MR770	Crain Valley Pd	Blairmore Rd		
25	9	Grain Valley Rd, Boggabri	Biaimore Ru		
25	MR770 9	Grantham St West, Boggabri	Walton St	Blairmore Rd	
25	0	Harparary Rd, Narrabri	Kamilaroi Hwy (H29)	Old Narrabri Rd	
25	0	Harparary Rd, Narrabri	Maules Creek Rd	Leards Forest Rd	
25	SR157	Hoad Lane, Narrabri	Intersection SR157 & Whitehaven Coal Mine access road	Shire boundary, 1.3 km from Whitehaven coal mine access road	
25	0	James St, Narrabri	Fitzroy St	Ampol Depot	
25	MR133	Killarney Gap Road	Newell Hwy (H17)	5km east of Mellburra Road [SR3] intersection	
25	0	Leards Forest Rd, Narrabri Shire	Intersection of Lovton Haul Rd (approx 3.7km north of Goonbri Rd)	Intersection of Goonbri Rd (SR26)	
25	0	Maitland St, Narrabri	Fitzroy St	Old Gunnedah Rd	
25	0	Maules Creek Rd, Narrabri	Old Gunnedah Rd	Harparary Rd	
25	0	Old Gunnedah Rd, Narrabri	Maitland St	McInnes Packing (approx 1.5 km)	
25	0	Old Narrabri Rd, Narrabri	Harparary Rd (SR11)	No. 923 Old Narrabri Rd, "Oakey Point".	
25	0	Reid St, Narrabri	Doyle St	Bowen St	
25	0	Shire Roads 31 & 32	Cotton Seed Distributors, Wee Waa	Wee Waa-Pilliga Rd [MR127]	
25	0	Tibereena St, Narrabri	Dangar St	Fitzroy St	
25	0	Walton St, Boggabri	Boston St West	Grantham St West	
25	0	Warrior St, Wee Waa	Boolcarrol Rd	Pilliga Rd	
			Narromine Shire Cour	ncil	
Туре	Road No.	Approved Road	Starting Point	Finishing Point	Conditions
25	0	Obley-Dilladerry Rd	Newell Highway (H17)	"Robanleigh" property	
25	0	Culling St, Narromine	Manildra St	Mitchell Hwy (H7)	
25	0	Macquarie Dr, Narromine	Mitchell Hwy [SH7]	Sungift Ave	
25	0	Manildra St, Narromine	Derribong St	Culling St	
25	0	Minore St, Narromine	Alagalah St	Full length of Minore St east of Alagalah St only	

					1
25	0	Sungift Ave, Narromine	Macquarie Dr	Rees Transport terminal	
25	0	Sungift Ave, Narromine	Mitchell Hwy (H7)	Industrial terminal	
			Oberon Shire Counc	cil	
Туре	Road	Approved Road	Starting Point	Finishing Point	Conditions
1,100	No.		J	J	
25	SR751 0	Albion St, Oberon	Oberon-Jenolan Caves Rd [MR253]	2.0 km east on MR253	
25	0	Albion St, Oberon	Endeavour St	Lowes Mount Rd	
25	SR751 0	Albion St, Oberon	O'Connell Rd [MR253]	Duckmaloi Rd [MR558]	
25	0	Arkstone Rd, Oberon	Northern boundary of Vulcan State Forest	Southern boundary of Vulcan State Forest	
25	MR256	Arkstone Rd, Oberon	Campbells River Rd	"Ballyroe" property main entance (15km S)	
25	0	Bathurst Rd, Oberon	Lowes Mt Rd	CSR Wood Panels, Lowes Mt Rd	
25	0	Campbells River Rd, Oberon	Abercrombie Rd	Arkstone Rd	
25	MR253	Edith Rd, Oberon	Titania Rd	"Lochgarry" (No 1233)	
25	0	Endeavour St, Oberon	Albion St	Kanangra Freight Services	
25	MR256	Goulburn-Oberon Rd, Oberon	O'Connell Rd	Isabella Rd	
25	0	Horace St, Oberon	Albion Rd [RR7510]	0.3km north of Albion Rd	
25	0	Isabella Rd, Oberon	Abercrombie Rd	600m west of Abercrombie Rd	
25	0	Lowes Mt Rd, Oberon	Albion St	Bathurst Rd	
25	0	Titania Rd, Oberon	Duckmaloi Rd	Edith Rd	
25	SR129	Sirius St, Oberon	Albion St [SR7510]	0.5km north of SR7510	
_		· - · - ·	Orange City Counc		
Туре	Road No.	Approved Road	Starting Point	Finishing Point	Conditions
25	0	Ash St, Orange	Elsham Ave	Huntley Rd	
25	SR6	Astill Drive, Orange	Phillip St	Colliers Ave	Both directions
25	0	Blowes Rd, Orange	Dairy Creek Rd	Elsham Ave	
MR573	0	Burrendong Way, Orange	Northern Distributor Rd	Dawson Gate Rd	
25	0	Byng St, Orange	McLachlan St	Peisley St	
25	0	Cadia Rd, Orange	Forest Rd	Cadia Mine entrance	

25	SR287	Canobolas Road, Orange	Racecourse Rd	400 m west of Ploughmans Lane [Whites Westrans depot]	Both directions
25	0	Clergate Rd, Orange	Northern Distributor Rd	Industry Drive	
25	SR116	Colliers Avenue, Orange	Astill Drive	Colliers Ave	Both directions
25	MR237	Coronation Dr, Orange	Woodward St [SH7]	Ploughmans Lane	
25	0	Dairy Creek Rd, Orange	Blowes Rd	Mitchell Hwy (H7)	
25	SR771	Dalton Street, Orange	Lords Place	William St	Both directions. No left or right turn at Peisley St
25	0	Elsham Ave, Orange	McNeilly St	Leewood Estate	
25	0	Forest Rd, Orange	Huntley Rd	Cadia Rd	
25	0	Huntley Rd, Orange	Ash St	Forest Rd	
25	0	Industry Drive, Orange	Clergate Rd	Clergate Rd	
25	SR157	Leeds Parade, Orange	Phillip St	Bindaree Beef	
25	SR157	Leeds Parade, Orange	Dalton St	Phillip St	Both directions
25	0	Leewood Dr, Orange	Elsham Ave	Elsham Ave	
25	SR170	Lords Place, Orange	Prince St	Dalton St	Both directions
25	0	March Rd, Orange	Matthews Ave	Molong Rd (H7)	
25	0	Matthews Ave, Orange	Peisley St	March Rd	
25	0	McLachlan St, Orange	Summer St (H7)	Byng St	
25	0	McNeilly Ave, Orange	Elsham Ave	Email Manufacturing Plant, Edward St, Orange	
25	0	Northern Distributor Rd, Orange	Leeds Parade	Escort Way (MR61)+E89	
25	0	Peisley St, Orange	41 Peisley St	Summer St (H7)	Northbound travel only permitted. No access from Summer St
25	0	Peisley St, Orange	Margaret St	Matthews Ave	
25	0	Peisley St, Orange	76 Peisley St (BP Depot)	Summer St (H7)	
25	0	Peisley St, Orange	Summer St (H7)	Margaret St, thence via Margaret St to BP Depot	
25	SR230	Phillip Street, Orange	Leeds Parade	Astill Drive	Both directions

25	SR237	Prince St, Orange	Woodward St (H7)	Lords Place	Both directions
25	MR526	Racecourse Road, Orange	Woodward St	Canobolas Rd	Both directions
25	0	Strathgrove Way, Orange	Clergate Rd	Clergate Rd	
25	0	Stephen Place, Orange	Forest Rd	end of Stephen Place	
25	SR286	William Street, Orange	Byng St	Dalton St	Both directions
25	SR286	William Street, Orange	Mitchell Hwy (H7)	Byng St	North bound only from highway
25	MR526	Woodward Street, Orange	Mitchell Hwy (H7)	Racecourse Rd	Both directions
			Parkes Shire Counc	cil	
Туре	Road No.	Approved Road	Starting Point	Finishing Point	Conditions
25	0	Ackroyd Street, Parkes	Clarke St	Saleyards Rd	
25	SR102	Alectown Road, Parkes Shire	Newell Highway at Alectown	Avondale Road	Travel not permitted on school days between 8am and 9am and between 3.30pm and 4.30pm. 80km/h speed limit applies
25	SR102	Avondale Road, Parkes Shire	Bogan Road	Alectown West Road	Travel not permitted on school days between 8am and 9am and between 3.30pm and 4.30pm. 80km/h speed limit applies
25	SR84	Back Trundle Road, Parkes Shire	Freebairn Road	Hopetoun Lane	Travel not permitted on school days between 8am and 9am and between 3.30pm and 4.30pm. 80km/h speed limit applies
25	0	Back Trundle Road, Parkes	Moulden St	Lot 2, Back Trundle Rd	
25	0	Ballerdee Lane, Parkes Shire	London Rd	Property at 33 Ballerdee Lane	Speed restriction 40km/h. Access prohibited 7.30am to 9am and 3pm to 4.30pm on school days. During Periods of wet weather, Parkes Shire Council to be consulted regarding possible road closures.
25	0	Boyd Circuit, Parkes	Saleyards Rd	to end	

25	SR404	Brolgan Road, Parkes Shire	SCT Terminal Facility	Nelungaloo Road	Travel not permitted on school days between 8am and 9am and between 3.30pm and 4.30pm. 80km/h speed limit applies
25	0	Brolgan Rd, Goobang Junction [Parkes]	Coronation Ave	Freight Centre	
25	SR760	Bogan Rd, access to Northparkes mine	Newell Hwy (H17)	Northparkes Mine	Travel not permitted on school days between 7.30am & 9am & between 3pm & 5pm. Rural speed limit of 90 kph
25	0	Bushman St, Parkes	Bogan St (H17)	Condobolin Rd [MR61]	
25	SR42A	Calarie Road, Parkes Shire	Warregal Road	Forbes Shire Boundary	Travel not permitted on school days between 8am and 9am and between 3.30pm and 4.30pm. 80km/h speed limit applies
25	MR61	Clarinda St, Parkes	Short St	East St	
25	0	Clarke St, Parkes	Newell Hwy (H17)	Ackroyd St	Travel permitted only between the hours of 7.30am & 5.30pm
25	SR58	Cooks Myalls Lane, Parkes Shire	Condobolin Road	Freebairn Road	Travel not permitted on school days between 8am and 9am and between 3.30pm and 4.30pm. 80km/h speed limit applies
25	0	Coronation Ave, Goobang Junction [Parkes]	Hooley St, Parkes	Brolgan Rd, Parkes	
25	0	East St, Parkes	Clarinda St [MR61]	Westoil Petroleum premises	
25	0	East St, Parkes	Westoil Petroleum premises	Woodward St	Travel permitted during daylight hours only
25	0	Fahy Rd, Parkes	Harwood St	Access to depot of A & R Magill Pty Ltd	,
25	0	Federal St, Parkes	Saleyards Rd	Matthews St	
25	0	Forbes-Tullamore Rd, Parkes Shire	Parkes-Condobolin Rd (MR61)	Peak Hill-Tullamore Rd (MR348)	
25	SR82	Freebairn Road, Parkes Shire	Middle Trundle Road	Back Trundle Road	Travel not permitted on school days between 8am and 9am and between 3.30pm

					and 4.30pm. 80km/h speed limit applies
25	0	Frogley St, Parkes	Langlands St	Hanlon St	
25	SR87	Glenara Lane, Parkes Shire	Bogan Road	Clipsham Road	Travel not permitted on school days between 8am and 9am and between 3.30pm and 4.30pm. 80km/h speed limit applies
25	0	Grenfell St, Parkes	Welcome St	Bogan St (H17)	
25	0	Hanlon St, Parkes	Saleyards Rd	to end	
25	0	Hartigan Ave, Parkes	Forbes Rd, Newell Hwy (H17)	FCL terminal at western end of Hartigan Ave	
25	0	Harwood St, Parkes	Newell Hwy (H17)	Fahy Rd	
25	SR37	Kentucky Lane, Parkes Shire	Newell Highway	Kadina Road	Travel not permitted on school days between 8am and 9am and between 3.30pm and 4.30pm. 80km/h speed limit applies
25	0	Lachlan St, Parkes	Grenfell St	May St	
25	0	Langlands St, Parkes	Saleyards Rd	to end	
25	0	Leafy Tank Rd, Parkes Shire	Entrance to AWB terminal	Taylors Lane (SR70A)	Speed restriction 80km/h. Access prohibited 7.30am to 9am and 3pm to 4.30pm on school days. During Periods of wet weather, Parkes Shire Council to be consulted regarding possible road closures.
25	0	London Rd, Parkes	Hartigan Ave	Access to Westlime Pty Ltd 3km south of intersection with Hartigan Ave	
25	0	Matthews St, Parkes	Royal St	Renshaw Rd	
25	0	May St, Parkes	East St	Lachlan St	
25	SR70	Monumea Gap Rd, Parkes Shire	Carlachy Rd (SR74A)	MR350 south	Speed restriction 80km/h. Access prohibited 7.30am to 9am and 3pm to 4.30pm on school days. During Periods of wet weather, Parkes

					Shire Council to be consulted regarding possible road closures.
25	0	Moulden St, Parkes	Parkes-Condobolin Rd (MR61)	Back Trundle Rd	
25	0	Orion PI, Parkes	Clarke St	End of Orion PI south of Clarke St	Travel permitted only between the hours of 7.30am & 5.30pm
25	SR77	Plowmans Lane, Parkes Shire	Alectown Road	Bogan Road	Travel not permitted on school days between 8am and 9am and between 3.30pm and 4.30pm. 80km/h speed limit applies
25	0	Nash St, Parkes	Eugowra Rd (MR238)	250 Nash St	Speed restriction 50km/h. Access prohibited 7.30 to 9am and 3 to 4.30pm on school days and during times of high sport activity at Harrison Park.
25	0	Renshaw Rd, Parkes	Saleyards Rd	End of Renshaw Rd north of saleyards	
25	MR233	Renshaw-McGirr Way, Parkes Shire	Parkes-Orange Rd (MR61E)	Cabonne Shire Council boundary	Speed limit of 80km/h applies.
25	0	Royal St, Parkes	Clarke St	Renshaw Rd	
25	0	Saleyards Rd, Parkes	Newell Hwy (H17)	Ackroyd St	
25	0	Short St, Parkes	Clarinda St [MR61]	Welcome St	
25	0	Slimbridge- Monomie Rd, Parkes Shire	Leafy Tank Rd (SR197)	Forbes Shire boundary	Speed restriction 80km/h. Access prohibited 7.30am to 9am and 3pm to 4.30pm on school days. During Periods of wet weather, Parkes Shire Council to be consulted regarding possible road closures.
25	0	Thornbury St, Parkes	Clarinda St [MR61]	End of Thornbury St south of Clarinda St	Travel permitted only between the hours of 7.30am & 5.30pm
25	SR80	Wards Lane, Parkes Shire	Plowmans Lane	Newell Highway	Travel not permitted on school days between 8am and 9am and between 3.30pm and 4.30pm. 80km/h speed limit applies

25	SR42	Warregal Road, Parkes Shire Watsons Road, Parkes Shire	MR 350 Warregal Road	1.7km south of Warregal Road along Watsons Road	Travel not permitted on school days between 8am and 9am and between 3.30pm and 4.30pm. 80km/h speed limit applies Travel not permitted on school days between 8am and 9am and between 3.30pm and 4.30pm. 80km/h speed limit applies
25	0	Welcome St, Parkes	Short St	Grenfell St	эрриос
25 25	0 SR79A	Woodward St, Parkes Wyatts Lane, Parkes Shire	East St Bogan Road	Access to Parkes Brick Paver & Tile Supply Depot Oreil Property entrance 6.7kn from Bogan Road along Wyatts Lane	Travel permitted during daylight hours only Travel not permitted on school days between 8am and 9am and
					between 3.30pm and 4.30pm. 80km/h speed limit applies
			Walgett Shire Counc	il	
Туре	Road No.	Approved Road	Starting Point	Finishing Point	Conditions
25	0	Duff St, Walgett	Montkeila St	Wee Waa St	
25	0	Euroka St, Walgett	Peel St	Fox St (H18)	
25	0	Gilwarney- Coonamble Rd, Walgett	Carinda-Walgett Rd (MR333)	Castlereagh Hwy (H18)	
25	0	Merrywinebone- Moomin Rd,	Moomin Boundary Rd (SR59)	Burren Junction- Pakataroo Rd	
		Walgett	,	T ditataloo ita	
25	0	Walgett Montkeila St, Walgett	Castlereagh Hwy (H18)	Duff St	
25 25	0	Montkeila St,	Castlereagh Hwy		
		Montkeila St, Walgett Moomin Boundary Rd, Rowena	Castlereagh Hwy (H18) Woodvale Rd	Duff St Meerywinebone-	
25 25 25	0	Montkeila St, Walgett Moomin Boundary Rd, Rowena (Walgett Shire) Namoi St, Walgett Peel St, Walgett	Castlereagh Hwy (H18) Woodvale Rd (SR13) Euroka St (MR7716) Euroka St (MR7716)	Duff St Meerywinebone- Moomin Rd (SR14) Warrena St Arthur St	No travel permitted 8:00-9:30am and 2:30-4:00pm on school days
25	0	Montkeila St, Walgett Moomin Boundary Rd, Rowena (Walgett Shire) Namoi St, Walgett	Castlereagh Hwy (H18) Woodvale Rd (SR13) Euroka St (MR7716)	Duff St Meerywinebone- Moomin Rd (SR14) Warrena St	8:00-9:30am and 2:30-4:00pm on
25 25 25	0 0	Montkeila St, Walgett Moomin Boundary Rd, Rowena (Walgett Shire) Namoi St, Walgett Peel St, Walgett	Castlereagh Hwy (H18) Woodvale Rd (SR13) Euroka St (MR7716) Euroka St (MR7716)	Duff St Meerywinebone- Moomin Rd (SR14) Warrena St Arthur St	8:00-9:30am and 2:30-4:00pm on

25	0	Pitt St, Walgett	Euroka St (MR7716)	Warrena St	
25	0	Warrena St, Walgett	Fox St (H18)	end of road, east of Namoi St	
25	0	Woodvale Rd, Rowena (Walgett Shire)	Bulyeroi-Millie Rd (SR12)	Moomin Boundary Rd (SR59)	
			Warren Shire Counc	il	
Туре	Road No.	Approved Road	Starting Point	Finishing Point	Conditions
25	MR202	Warren-Carinda Rd, Warren	Oxley Hwy (H11)	Warren-Coonamble Shire Boundary	
		W	arrumbungle Shire Co	ouncil	
Туре	Road No.	Approved Road	Starting Point	Finishing Point	Conditions
25	0	Warrumbungle Shire Council	n/a	n/a	All local & classified roads within that section of Warrumbungles Shire Council formerly known as Coolah Shire. All travel through Coolah township must be via the internal heavy vehicle route, ie. Cunningham & Booyamurra Sts.
25	MR396	Binnaway Road	Coolah-Mullaley Rd [MR55]	Renshaw St, Binnaway	Booyamuna Sis.
25	SR117	Binnaway-New Molyan Rd	Mendooran Rd [MR334]	Binnaway Rd [MR396]	
25	0	Charles St, Coonabarabran	Edward St [MR129]	Essex St	
25	0	Cowper St, Coonabarabran	Rail Level Crossing	Dawson St	
25	0	Cowper St, Coonabarabran	Edwards St	Entrance to Broadfields Wool [50 metres north of railway crossing]	
25	0	Crane St, Coonabarabran	Newell Hwy (H17)	Gardener St	
25		Dalgarno, Street Coonabarabran	Charles St	Cowper St	
25	0	Dawson St, Coonabarabran	Cowper St	Horsley St	
25	0	Drummond St, Coonabarabran	Horsley St	End of Drummond St	
25	0	Edwards St, Coonabarabran	John St (H17)	Namoi St	
25	0	Essex St, Coonabarabran	Charles St	West of Charles St	
25	0	Gardener St, Coonabarabran	Newell Hwy (H17)	Saleyards Rd	Connects with Coonabarabran- Baradine Rd [MR129]
25	0	Horsley St, Coonabarabran	Dawson St	Drummond St	

25	0	Jackson St, Coonabarabran	Crane St	Ulan St	
25	0	Namoi St, Coonabarabran	Edwards St	Baradine Rd (MR129)	
25	0	Rundle St, Coonabarabran	Purlewaugh Rd (MR129)	Ulimambri St	
25	0	Saleyards Rd, Coonabrabran	Coonabarabran- Baradine Rd [MR129]	Garde+E188ner Rd	Connects with Newell Hwy (H17)
25	0	Ulamambri St, Ulamambri	Rundle St	Merryula Rd	
25	0	Ulan St, Coonabarabran	Jackson St	Gardener St	
			Weddin Shire Counc	cil	
Туре	Road No.	Approved Road	Starting Point	Finishing Point	Conditions
25	0	Berrys Lane, Grenfell	Holy Camp Rd	Lot 1	
25	0	Bimbi-Quandialla Rd, Weddin Shie	Bimbi	Quandialla	
25	0	Brundah St, Grenfell	Melyra St	Grafton St (H6)	
25	0	Camp St, Grenfell	Grafton St (H6)	Brundah St (MR398)	
25	0	Davies Place, Grenfell	South St	Davies Place end	
25	MR237	Gooloogong Rd/Cross St, Grenfell	Forbes-Weddin Shire Council boundary	Camp St (H6)	
25	0	Holy Camp Rd, Grenfell	Grenfell-Young Rd (MR239)	Berrys Lane	
25	MR398	Mary Gilmore Rd, Weddin Shire	Grenfell	Bimbi-Quandialla Rd	
25	MR237	Melyra St, Grenfell	Cross St	Brundah St	
25	0	Quandiala to West Wyalong	Weddin/Bland Shire boundary	Quandialla	
25	0	Quandialla- Caragabal Rd, Weddin Shire	Caragabal	Quandialla	
25	0	South St, Grenfell	West St	Davies Place	
25	0	Tyagong Creek Rd, Weddin Shire	Young Rd (MR239)	Railway line at Greenthorpe	
25	0	Unnamed Lane, Grenfell	Berrys Lane	200m east of Berrys Lane	
25	0	West St, Grenfell	South St	Camp St (H6)	
			Wellington Shire Cou	ncil	
Туре	Road No.	Approved Road	Starting Point	Finishing Point	Conditions
25	0	Arthur St, Wellington	Mitchell Hwy (H7)	Warne St	

25	0	Barton St,	Charles St	Samuel St		
		Wellington	Charles St	Januel St		
25	0	Blatherys Creek Road, Wellington	Mitchell Hwy (H7)	"Ingleburn"	80 kph speed limit	
25	0	Campbells Lane, Wellington	Cobborah Road [MR353]	Goolma Road [MR233]	80 kph speed limit	
25	0	Charles St, Wellington	Curtis St (H7)	Rail crossing		
25	MR353	Cobborah Road, Wellington	Maryvale Road	"Muronbung Park"		
25	0	Combo Road, Wellington	Mitchell Hwy (H7)	Cobborah Road [MR353]	80 kph speed limit	
25	0	Comobella Road, Geurie	Ballimore Road	Paxton St	Daylight hours only. A maximum speed limit of 80km/h applies.	
25	0	Dunedoo Rd, Wellington	Mitchell Hwy (H7)	Golden Hwy (H27)	No travel permitted 7:30-9:00am and 3:30-5:00pm on school days	
25	0	Falls Rd, Wellington	Warne St	Boral Gas depot		
25	0	Forestvale Road, Wellington Council	Cobborah Road [MR353]	"Lynwood"		
25	0	Gillinghall Road, Wellington Council	Spicers Creek Road	"Gold Hill"	80 kph speed limit	
25	0	Gisbourne St, Wellington	Quirk St	Lee St	On to Mitchell Hwy (H7)	
25	0	Maryvale Road, Wellington Council	Mitchell Hwy (H7)	Cobborah Road [MR353]	80 kph speed limit	
25	0	Mitchell St, Geurie	Narragal St	Mitchell Hwy (H7)	Daylight hours only. A maximum speed limit of 80km/h applies.	
25	0	Nanima Rd, Wellington	Pierce St	Wellington Council Waste Depot		
25	0	Narragal St, Geurie	Paxton St	Mitchell St	Daylight hours only.F293	
25	0	Oakey Creek Road, Wellington Council	Goolma Road [MR233]	"Westwood"	80 kph speed limit	
25	0	Paxton St, Geurie	Narragl St	Comobella Rd		
25	0	Pierce St, Wellington	Samuel St	Nanima Rd		
25	0	Quirk St, Wellington	Warne St	Gisbourne St	Existing route from Mitchell Hwy (H7) via Arthur & Warne Sts	
25	0	Runcimans Lane, Wellington Council	Forestvale Road	Gillinghall Road	80 kph speed limit	
25	0	Samuel St, Wellington	Curtis St (H7)	Pierce St		

25	0	Spicers Creek Road, Wellington Council	Goolma Road [MR233]	"Gillinghall"	80 kph speed limit
25	0	Twelve Mile Rd, Wellington	Goolma Rd [MR233]	Brookfield Rd	Maximum speed limit of 80kph. Travel permitted in daytime only
25	0	Twelve Mile Rd, Wellington	Brookfield Rd	Gunnegaldine Rd	No access permitted during school bus times. Maximum speed limit of 80km/h applies.
25	0	Twelve Mile Rd, Wellington	Gunnegalderie Rd	"Brooklyn" property	not to be used during wet weather.
25	0	Warne St, Wellington	Arthur St	Falls Rd	
25	0	Whiteleys Lane, Wellington	Mitchell Hwy (H7)	"Bando" property entrance	

APPENDIX 1 Part 3 – NSW Northern Region 25 M B-Double Routes

	RTA N	Northern Region Freight	Route Coordinator contact	: P 02 6640 1350 F 02 6	6640 1304
			State Routes		
уре	Road No.	Approved Road	Starting Point	Finishing Point	Conditions
25	0000010	ARCHVILLE STATION ROAD SOUTHBOUND OFF-RAMP	PACIFIC HIGHWAY	ARCHVILLE STATION RD	
25	0000010	ARCHVILLE STATION RD NORTHBOUND OFF-RAMP	PACIFIC HIGHWAY	ARCHVILLE STATION RD	
25	0000010	ARCHVILLE STATION RD NORTHBOUND ON-RAMP	ARCHVILLE STATION RD	PACIFIC HIGHWAY	
25	0000010		ARCHVILLE STATION RD	PACIFIC HIGHWAY	
25	0000016	BRUXNER HWY	NEW ENGLAND HWY (HW9)	NEWELL HWY (MR17) [VIA REGIONAL RD]	
25	0000016	BRUXNER HWY	HOTHAM ST	SUMMERLAND WAY (MR16)	
25	0000016	BRUXNER HWY	NEW ENGLAND HWY (HW9) [VIA STATE RD]	NEWELL HWY (HW17)	
25	0000016	BRUXNER HWY	HOTHAM ST	BENNS RD	
25	0000016	BRUXNER HWY	PACIFIC HWY (HW10)	HARE ST / SUMMERLAND WAY (MR83)	
25	0000009	COACH ST	NEW ENGLAND HIGHWAY (HW9)	NEW ENGLAND HIGHWAY (HW9) 1.2 km	
25	0000029	CONADILLY ST	TEMPEST ST	WARRABUNGLE ST	
25	0000076	DANGAR ST	BARNEY ST (MR76)	KENTUCKY ST	
25	0000083	FITZROY ST	PRINCE ST	DUKE ST	
25	0000012	GWYDIR HWY	PACIFIC HWY (HW10)	BINIGUY	
25	0000029	LENNOX ST	FITZROY STREET	LODER STREET 820M	
25	0000029	LODER ST	LENNOX STREET	SOUTH STREET (840M)	
25	0000010	LYONS RD NORTHBOUND ON- RAMP	LYONS RD	PACIFIC HIGHWAY	
25	0000010	LYONS RD, NORTHBOUND OFF- RAMP	PACIFIC HIGHWAY	LYONS RD	
25	0000010	LYONS RD, ON-RAMP	LYONS RD	PACIFIC HIGHWAY	
25	0000010	LYONS RD, SOUTHBOUND OFF- RAMP	PACIFIC HIGHWAY (HW10)	LYONS RD	
	0000010	MAILMANS TRACK RD NORTHBOUND OFF-RAMP	PACIFIC HIGHWAY	MAILMANS TRACK RD	
25	0000010	MAILMANS TRACK RD NORTHBOUND ON-RAMP	MAILMANS TRACK RD	PACIFIC HIGHWAY	

		T	T		
25	0000010	MAILMANS TRACK RD SOUTHBOUND OFF-RAMP	PACIFIC HIGHWAY	MAILMANS TRACK RD	
25	0000010	MAILMANS TRACK RD SOUTHBOUND ON-RAMP	MAILMANS TRACK RD	PACIFIC HIGHWAY	
25	0000063	MARIUS ST	BRISBANE ST	MACQUARIE ST [VIA LOCAL] (770M)	
25	0000010	MINJUNGBAL DR	MACHINERY DR [VIA REGIONAL]	DARLINGTON DR	
25	0000009	NEW ENGLAND HWY	QLD / NSW BORDER	PACIFIC HWY (HW10)	
25	0000011	OXLEY HWY	NEWELL HWY (HW17)	NEW ENGLAND HWY (HW9)	
25	0000011	OXLEY HWY	PACIFIC HWY (HW10)	LAKE RD	
25	0000011	OXLEY HWY	NEW ENGLAND HWY (MR09)	ENFIELD RANGE APPROX 55KM E OF WALCHA	
25	0000011	OXLEY HWY	PACIFIC HWY (HW10)	SALEYARDS 4KM WEST OF WAUCHOPE	
25	0000010	PACIFIC HIGHWAY, NORTHBOUND OFF- RAMP TO LINDSAYS RD	PACIFIC HIGHWAY	LINDSAYS ROAD	
	0000010	PACIFIC HIGHWAY, NORTHBOUND ON- RAMP FROM LINDSAYS RD	LINDSAYS ROAD	PACIFIC HIGHWAY	
25	0000010	PACIFIC HWY	NSW / QLD BORDER NORTHERN	DOYALSON INTERCHANGE AT DOYALSON HUNTER	
25	0000083	SUMMERLAND WAY	OLIVER ST , GRAFTON	Approx 350M SOUTH OF RUNNYMEDE RD	
25	0000083	SUMMERLAND WAY	GWYDIR HWY (HW12)	DUKE ST	No travel permitted on the Grafton Bridge between 7:30-9:30am and 3:00-6:00pm, Monday to Friday.
25	0000083	SUMMERLAND WAY	350M SOUTH OF RUNNYMEDE ROAD	KYOGLE RD (MR 141)	
25	0000063	TAMWORTH WARIALDA RD	NEW ENGLAND HWY (HW9) [VIA OXLEY HWY (HW11)]	GWYDIR HWY (HW12)	Conditional on no more than one heavy vehicle at a time on the bridges at: 1. Namoi River at Manilla, 2. Manilla River at Barraba, 3.Gwydir River at Bingara.
25	0000063	TAMWORTH YETMAN RD	GWYDIR HIGHWAY (HW12)	430M NORTH OF MCGREGOR DRIVE	
	0000076	URALLA RD	NEW ENGLAND HWY (HW9)	MILLER ST (MR124)	
25	0000063	WARIALDA RD	INVERELL LGA BND	BRUXNER HWY (HW16)	
25	0000076	WATERFALL WAY	SHORT CUT RD	PACIFIC HWY (HW10)	
	0000076	WATERFALL WAY	DOME RD DORRIGO	NEW ENGLAND HWY (HW9)	
25	0000076	WATERFALL WAY	SWEEDMANS LA	SHORT CUT RD	Daylight hours only.

	0000076	WATERFALL WAY	SWEEDMANS LA	DARKWOOD RD	Travel in westerly direction and during daylight hours only, travel prohibited between 7.00am - 9.30am and 2.30pm - 5.00pm school days.
25	0000076	WATERFALL WAY	OLD PACIFIC HWY	PACIFIC HWY (HW10)	
25	0000029	WILLOW TREE NARRABRI RD KAMILAROI HIGHWAY	NEWELL HWY (HW17)	NEW ENGLAND HWY (HW9)	Use heavy vehicle route through Gunnedah: Bloomfield and Warrabungle Streets.
25	0000029	WILLOW TREE NARRABRI RD KAMILAROI HIGHWAY (HW29)	NEWELL HWY (HW17) Regional Routes	NEW ENGLAND HWY (HW9)	
Tuma	Deed	Annuariad Dand	-	Finishing Daint	Canditions
Туре	Road No.	Approved Road	Starting Point	Finishing Point	Conditions
25	0000074	ARMIDALE RD	LILYPOOL RD	HYDE STREET 880M	
25	0000124	ARMIDALE YARROWYCK RD	KAREELA RD	LGA boundary (7.8km	
25	0000138	ATHOLWOOD RD	BRUXNER HWY (MR16)	NSW / QLD BORDER	
	0000074	BENT ST	RYAN ST (MR74)	CHARLES ST (HW12)	
25	0000133	BINGARA NARRABRI RD	MAITLAND STREET	BINGARA NARRABRI ROAD (3.1km)	
25	0000124	BUNDARRA RD	GOLF LINKS RD	MILLER ST (MR124)	
	0000152	CAMERON ST	JUBILEE ST	PACIFIC HWY (HW10)	
	0007711	CARROLL GAP RD	TAMWORTH YETMAN RD (MR63)	OXLEY HWY (HW11)	
25	0000145	CASINO CORAKI RD	CORAKI WOODBURN RD	BRUXNER HWY (HW16)	
25	0000544	CASINO ST	LISMORE KYOGLE RD (MR544)	CANIABA RD	
25	0000544	CASINO ST	CANIABA RD	LISMORE KYOGLE RD (MR544)	
25	0007707	CHURCH ST	GOONOO GOONOO RD (MR7707)	EBSWORTH ST (MR7707)	
	0007706	CORONATION AVE	MEADE ST	GRAFTON ST	
	0007737	CRESCENT HEAD RD	PACIFIC HWY (HW10)	TIP ACCESS ROAD	
	0000450	CUDGERA CREEK RD	PACIFIC HWY (HW10)	POTTSVILLE RD (2.2km)	
	0000129	DARBY RD	WILMOTTS ROAD	3.53KM	
25	0000073	DERBY ST	NORTHERN TOWN LIMIT	SOUTHERN TOWN LIMIT	
	0000306	DUNOON RD	ALEXANDRA PDE	SEXTON ROAD 940M	
25	0000074	EBOR GRAFTON RD	RYAN ST (MR74)	PRISTINE WATERS [REPEALED LGA] / GRAFTON CITY COUNCIL BND (5.5 km)	
25	0000074	EBOR GRAFTON RD	WATERFALL WAY (MR76)	MARENGO RD	
25	0007707	EBSWORTH ST	CHURCH ST (MR7707)	OXLEY HWY (HW11)	
	0007708	ERSKINE ST	MARSH ST (MR7708)	OLD GLEN INNES RD (1.58KM)	

	0000117	EEDDV CT	DAOIEIO 19487 / 1947	DODEO DO # "*******	
	0000118	FERRY ST	PACIFIC HWY (HW10)	RODEO DR (HW118)	
25	0000579	GAP RD	QUIRINDI WEST TAMWORTH ROAD - MR130	SILO ROAD (130m)	
25	579	GAP ROAD	MR130 WERRIS CREEK ROAD	KAMILAROI HIGHWAY (HW29)	
	0007707	GOONOO GOONOO RD	CHURCH ST (RR7707)	NEW ENGLAND HWY (HW9)	
	0000135	GUYRA EBOR RD	OLLERA ST (MR135)	EASTERN TOWN LIMIT	
25	0000135	GUYRA INVERELL RD	NEW ENGLAND HWY (MR09)	INVERELL BUNDARRA RD (MR73)	
25	0000600	HASTINGS RIVER DR	PACIFIC HIGHWAY	OCEAN DR	For use in emergency situations only when directed by the RTA, Police or Port Macquarie Hastings Council. Left turn into Blackbutt Road not permitted. Travel not permitted 7:00-9:00am and 4:00-6:00pm.
25	0000540	HOGBIN DR	CHRISTMAS BELLS RD	HI TECH DR	No travel permitted 8:00-9:30am and 2:30- 4:00pm on school days.
25	0000137	INVERELL BONSHAW RD	GWYDIR HWY (HW12) [MANSFIELD ST]	BRUXNER HWY (HW16)	,
25	0000187	INVERELL ROCKY DAM RD	ASHFORD WALLANGRA RD	INVERELL SALEYARDS	S ENTRANCE
	0000187	INVERELL ROCKY DAM RD	ASHFORD WALLANGRA RD	TAMWORTH YETMAN	RD (MR63)
	0000187	INVERELL ROCKY DAM RD	GWYDIR HWY (HW12)	WALLANGRA ROAD	
25	0000073	INVERELL WALCHA RD	GWYDIR HWY (MR12)	WALCHA 10.1KM NORTH OF BERGEN ROAD	
25	0000075	KEMPSEY ARMIDALE RD	NORTH ST	AUSTRALIAN SOLAR T	IMBERS (3.65 km)
	0000141	KYOGLE RD	SUMMERLAND WAY (MR 83)	DP 622829, APPROX 2.9KM FROM SUMMERLAND WAY	A maximum speed limit of 40km/h to apply to B-Doubles operating within the Kyogle Town limits.
	0000544		RIFLE RANGE RD	CASINO ST (MR544)	
25	0000126	MARIA ST	NEW ENGLAND HIGHWAY (HW9)	130M WEST OF GASPARD ROAD (1.86KM)	
25	0007708	MARSH ST	BARNEY ST (MR76)	ERSKINE ST	
	0000358	MERRIWA WILLOW TREE RD	NEW ENGLAND HWY (HW9)	COULSONS CREEK RD	
	0000124	MILLER ST	MCLENNON ST [VIA LOCAL]	URALLA RD [WATERFALL WAY (MR76)]	
	0007733	MINJUNGBAL DR	MACHINERY DR	DARLINGTON DR [VIA STATE]	
25	0000622	MOUNT LINDESAY HWY	BOUNDARY RD	NEW ENGLAND HWY (HW9)	

٥٦	00000	MILL ALEV	OVLEV LBAN/ /LBA/11)		All too cal the seconds
	0000055	MULLALEY MARRANGAROO RD	OXLEY HWY (HW11)	GOLDEN HWY (MR27)	Coolah town area must be via the internal heavy vehicle route, i.e. Cunningham and Booyamurra Sts.
25	0000600	OCEAN DR	HASTINGS RIVER DR	LAKE RD	For use in emergency situations only when directed by the RTA, Police or Port Macquarie Hastings Council. Left turn into Blackbutt Road not permitted. Travel not permitted 7:00-9:00am and 4:00-6:00pm.
25	0007740	OCEAN ST	STUARTS POINT RD (MR7740)	MARINE PDE	Travel permitted between 9:00am-3:00pm, excluding school holidays.
25	0000134	OLD BINGARA RD	GWYDIR HWY (HW12)	TAMWORTH YETMAN RD (MR63)	,
25	0000151	ORARA WAY	BUCCA RD	COFFS HARBOUR CITY COUNCIL BND	Access between 6am and 6pm only. Max speed 80km/h. Max speed on unsealed sections 40km/h. Max speed in school zones-40km/h. Configurations permitted only between source of load and delivery point. During school bus hours radio contact be available between operator and bus
25	0000129	QUIRINDI COONABARABRAN BARADINE	QUIRINDI BREEZA (MR72) [MR29]	COONAMBLE	
25	0000130	QUIRINDI WEST TAMWORTH RD	FAIRBAIRN STREET	HENRY STREET	
	0000130	QUIRINDI WEST TAMWORTH RD	OXLEY HWY (HW11)	, ,	No more than one heavy vehicle on Donaldsons Bridge over Currabubula Creek at Currabubula at any one time.
25	0000118	RODEO DR	FERRY ST (HW118)	ENTRANCE TO MIDCOAST FREIGHT 1.93KM	
25	0000074	RYAN ST	BENT ST (MR74)	ARMIDALE ST (MR74)	
	0000130	SINGLE ST	GAP ROAD	KURRARA STREET 2.06KM	
25	0000556	SMITHTOWN RD	SOUTH WEST ROCKS RD (MR198)	PACIFIC HWY (HW10)	
25	0000198	SOUTH WEST ROCKS RD	SMITHTOWN RD (MR556)	MINTOKA PTY LTD 105 ROCKS RD	52 SOUTH WEST

25	0007740	STUARTS POINT RD	PACIFIC HWY (HW10)		OCEAN ST (MR7740)	Travel permitted between 9:00am- 3:00pm, excluding school holidays.
25	0000142	TERANIA RD	WILSON ST		TWEED ST (MR306)	
23	0007718	TOPDALE RD	NUNE	DLE RD	GLOUCESTER RD	
25	0007718	TOPDALE RD	THUNDERBOLTS WAY (MR7719)		PARRY SHIRE BND [TAMWORTH COUNCIL] 14.8KM	
25	0000073	THUNDERBOLTS WAY	GWYI	OIR HWY (HW12)	WALCHA URALLA SHIRE BND	
25	0007719	THUNDERBOLTS WAY	OXLE	Y HIGHWAY (HW11)	WALCHA GLOUCESTER BDY	
25	0000306	TWEED ST	TERA	NIA RD (MR142)	ALEXANDRA PDE	
25	0000679	TWEED VALLEY WAY	PACIF	FIC WHY (HW10)	BUCHANAN ST	
25	0000119	TYRINGHAM RD	WATE (MR76	ERFALL WAY 6)	BARTLETTS LANE (750m)	
23	0000073	URALLA RD	JAMIE	SON ST	DARJEELING RD	
25	0000126	WALLABADAH	NEW	ENGLAND HWY	KAMILAROI HWY	
		QUIRINDI RD	(HW9)), WALLABADAH	(HW29) QUIRINDI	
25	0007705	WARIALDA	BOGO	GABILLA RD (MR63)	MOREE PLAINS	
		GOONDIWINDI RD			SHIRE BND	
	0000450	WOMMIN BAY RD		DERAH BAY DR	MURPHYS RD	
25	0000145	WOODBURN CORAKI	PACIF	FIC HWY (HW10)	CASINO CORAKI RD	
		RD			(MR148)	
			ernme	nt Area ARMIDALE		
	Road No.	Approved Road		Starting Point	Finishing Point	Conditions
25		ALLINGHAM ST		BARNEY ST	BEARDY ST	
				0001/5055		
25		APPLE TREE HILL DR		COOKES RD	ROCKVALE RD	
25		BARNEY ST		DANGAR ST (MR76)	ROCKVALE RD NIAGARA ST	
25 25		BARNEY ST BEARDY ST		DANGAR ST (MR76) ALLINGHAM ST	ROCKVALE RD NIAGARA ST GAS DEPOT 70M	
25		BARNEY ST		DANGAR ST (MR76)	ROCKVALE RD NIAGARA ST	Unsure of exact end point, location of bdouble Area used
25 25		BARNEY ST BEARDY ST		DANGAR ST (MR76) ALLINGHAM ST	ROCKVALE RD NIAGARA ST GAS DEPOT 70M	point, location of
25 25 25 25 25		BARNEY ST BEARDY ST BOOROLONG RD CANAMBE ST CASTLEDOYLE RD		DANGAR ST (MR76) ALLINGHAM ST HANDEL ST GRAFTON RD (WATERFALL WAY (MR76)) WATERFALL WAY (MR76)	ROCKVALE RD NIAGARA ST GAS DEPOT 70M TOWN LIMIT LONG SWAMP RD EAST CASTLEDOYLE RD	point, location of
25 25 25 25 25 25		BARNEY ST BEARDY ST BOOROLONG RD CANAMBE ST CASTLEDOYLE RD CLARKS RD		DANGAR ST (MR76) ALLINGHAM ST HANDEL ST GRAFTON RD (WATERFALL WAY (MR76)) WATERFALL WAY (MR76) MADGWICK RD	ROCKVALE RD NIAGARA ST GAS DEPOT 70M TOWN LIMIT LONG SWAMP RD EAST CASTLEDOYLE RD END	point, location of
25 25 25 25 25 25 25 25		BARNEY ST BEARDY ST BOOROLONG RD CANAMBE ST CASTLEDOYLE RD CLARKS RD CLUNY RD		DANGAR ST (MR76) ALLINGHAM ST HANDEL ST GRAFTON RD (WATERFALL WAY (MR76)) WATERFALL WAY (MR76) MADGWICK RD MADGWICK DR	ROCKVALE RD NIAGARA ST GAS DEPOT 70M TOWN LIMIT LONG SWAMP RD EAST CASTLEDOYLE RD END LINK RD	point, location of bdouble Area used
25 25 25 25 25 25 25 25 25		BARNEY ST BEARDY ST BOOROLONG RD CANAMBE ST CASTLEDOYLE RD CLARKS RD CLUNY RD COOKES RD		DANGAR ST (MR76) ALLINGHAM ST HANDEL ST GRAFTON RD (WATERFALL WAY (MR76)) WATERFALL WAY (MR76) MADGWICK RD MADGWICK DR ERSKINE ST	ROCKVALE RD NIAGARA ST GAS DEPOT 70M TOWN LIMIT LONG SWAMP RD EAST CASTLEDOYLE RD END LINK RD APPLE TREE HILL DR	point, location of bdouble Area used
25 25 25 25 25 25 25 25 25		BARNEY ST BEARDY ST BOOROLONG RD CANAMBE ST CASTLEDOYLE RD CLARKS RD CLUNY RD COOKES RD DANGARSLEIGH RD		DANGAR ST (MR76) ALLINGHAM ST HANDEL ST GRAFTON RD (WATERFALL WAY (MR76)) WATERFALL WAY (MR76) MADGWICK RD MADGWICK DR ERSKINE ST KENTUCKY ST	ROCKVALE RD NIAGARA ST GAS DEPOT 70M TOWN LIMIT LONG SWAMP RD EAST CASTLEDOYLE RD END LINK RD APPLE TREE HILL DR BARNEY RD [END OF TOWN BND]	point, location of bdouble Area used
25 25 25 25 25 25 25 25 25 25		BARNEY ST BEARDY ST BOOROLONG RD CANAMBE ST CASTLEDOYLE RD CLARKS RD CLUNY RD COOKES RD DANGARSLEIGH RD DEPOT RD		DANGAR ST (MR76) ALLINGHAM ST HANDEL ST GRAFTON RD (WATERFALL WAY (MR76)) WATERFALL WAY (MR76) MADGWICK RD MADGWICK DR ERSKINE ST KENTUCKY ST	ROCKVALE RD NIAGARA ST GAS DEPOT 70M TOWN LIMIT LONG SWAMP RD EAST CASTLEDOYLE RD END LINK RD APPLE TREE HILL DR BARNEY RD [END OF TOWN BND] TO END OF ROAD	point, location of bdouble Area used
25 25 25 25 25 25 25 25 25 25 25 25		BARNEY ST BEARDY ST BOOROLONG RD CANAMBE ST CASTLEDOYLE RD CLARKS RD CLUNY RD COOKES RD DANGARSLEIGH RD DEPOT RD DOUGLAS ST		DANGAR ST (MR76) ALLINGHAM ST HANDEL ST GRAFTON RD (WATERFALL WAY (MR76)) WATERFALL WAY (MR76) MADGWICK RD MADGWICK DR ERSKINE ST KENTUCKY ST LONG SWAMP RD SPEARE AVE	ROCKVALE RD NIAGARA ST GAS DEPOT 70M TOWN LIMIT LONG SWAMP RD EAST CASTLEDOYLE RD END LINK RD APPLE TREE HILL DR BARNEY RD [END OF TOWN BND] TO END OF ROAD BARNEY ST (MR76)	point, location of bdouble Area used
25 25 25 25 25 25 25 25 25 25 25 25 25		BARNEY ST BEARDY ST BOOROLONG RD CANAMBE ST CASTLEDOYLE RD CLARKS RD CLUNY RD COOKES RD DANGARSLEIGH RD DEPOT RD DOUGLAS ST DREW ST		DANGAR ST (MR76) ALLINGHAM ST HANDEL ST GRAFTON RD (WATERFALL WAY (MR76)) WATERFALL WAY (MR76) MADGWICK RD MADGWICK DR ERSKINE ST KENTUCKY ST LONG SWAMP RD SPEARE AVE MCLENNON ST	ROCKVALE RD NIAGARA ST GAS DEPOT 70M TOWN LIMIT LONG SWAMP RD EAST CASTLEDOYLE RD END LINK RD APPLE TREE HILL DR BARNEY RD [END OF TOWN BND] TO END OF ROAD BARNEY ST (MR76) WEST DREW ST	point, location of bdouble Area used
25 25 25 25 25 25 25 25 25 25 25 25 25 2		BARNEY ST BEARDY ST BOOROLONG RD CANAMBE ST CASTLEDOYLE RD CLARKS RD CLUNY RD COOKES RD DANGARSLEIGH RD DEPOT RD DOUGLAS ST DREW ST ERSKINE ST		DANGAR ST (MR76) ALLINGHAM ST HANDEL ST GRAFTON RD (WATERFALL WAY (MR76)) WATERFALL WAY (MR76) MADGWICK RD MADGWICK DR ERSKINE ST KENTUCKY ST LONG SWAMP RD SPEARE AVE MCLENNON ST NIGARA RD	ROCKVALE RD NIAGARA ST GAS DEPOT 70M TOWN LIMIT LONG SWAMP RD EAST CASTLEDOYLE RD END LINK RD APPLE TREE HILL DR BARNEY RD [END OF TOWN BND] TO END OF ROAD BARNEY ST (MR76) WEST DREW ST COOKES RD	point, location of bdouble Area used
25 25 25 25 25 25 25 25 25 25 25 25 25 2		BARNEY ST BEARDY ST BOOROLONG RD CANAMBE ST CASTLEDOYLE RD CLARKS RD CLUNY RD COOKES RD DANGARSLEIGH RD DEPOT RD DOUGLAS ST DREW ST ERSKINE ST GALLOWAY ST		DANGAR ST (MR76) ALLINGHAM ST HANDEL ST GRAFTON RD (WATERFALL WAY (MR76)) WATERFALL WAY (MR76) MADGWICK RD MADGWICK DR ERSKINE ST KENTUCKY ST LONG SWAMP RD SPEARE AVE MCLENNON ST NIGARA RD PERROTT ST	ROCKVALE RD NIAGARA ST GAS DEPOT 70M TOWN LIMIT LONG SWAMP RD EAST CASTLEDOYLE RD END LINK RD APPLE TREE HILL DR BARNEY RD [END OF TOWN BND] TO END OF ROAD BARNEY ST (MR76) WEST DREW ST COOKES RD KENTUCKY ST (MR76)	point, location of bdouble Area used
25 25 25 25 25 25 25 25 25 25 25 25 25 2		BARNEY ST BEARDY ST BOOROLONG RD CANAMBE ST CASTLEDOYLE RD CLARKS RD CLUNY RD COOKES RD DANGARSLEIGH RD DEPOT RD DOUGLAS ST DREW ST ERSKINE ST GALLOWAY ST		DANGAR ST (MR76) ALLINGHAM ST HANDEL ST GRAFTON RD (WATERFALL WAY (MR76)) WATERFALL WAY (MR76) MADGWICK RD MADGWICK DR ERSKINE ST KENTUCKY ST LONG SWAMP RD SPEARE AVE MCLENNON ST NIGARA RD PERROTT ST BUNDARRA RD (MR124)	ROCKVALE RD NIAGARA ST GAS DEPOT 70M TOWN LIMIT LONG SWAMP RD EAST CASTLEDOYLE RD END LINK RD APPLE TREE HILL DR BARNEY RD [END OF TOWN BND] TO END OF ROAD BARNEY ST (MR76) WEST DREW ST COOKES RD KENTUCKY ST (MR76) ARMIDALE SALEYARDS	point, location of bdouble Area used
25 25 25 25 25 25 25 25 25 25 25 25 25 2		BARNEY ST BEARDY ST BOOROLONG RD CANAMBE ST CASTLEDOYLE RD CLARKS RD CLUNY RD COOKES RD DANGARSLEIGH RD DEPOT RD DOUGLAS ST DREW ST ERSKINE ST GALLOWAY ST		DANGAR ST (MR76) ALLINGHAM ST HANDEL ST GRAFTON RD (WATERFALL WAY (MR76)) WATERFALL WAY (MR76) MADGWICK RD MADGWICK DR ERSKINE ST KENTUCKY ST LONG SWAMP RD SPEARE AVE MCLENNON ST NIGARA RD PERROTT ST	ROCKVALE RD NIAGARA ST GAS DEPOT 70M TOWN LIMIT LONG SWAMP RD EAST CASTLEDOYLE RD END LINK RD APPLE TREE HILL DR BARNEY RD [END OF TOWN BND] TO END OF ROAD BARNEY ST (MR76) WEST DREW ST COOKES RD KENTUCKY ST (MR76) ARMIDALE	point, location of bdouble Area used
25 25 25 25 25 25 25 25 25 25 25 25 25 2		BARNEY ST BEARDY ST BOOROLONG RD CANAMBE ST CASTLEDOYLE RD CLARKS RD CLUNY RD COOKES RD DANGARSLEIGH RD DEPOT RD DOUGLAS ST DREW ST ERSKINE ST GALLOWAY ST		DANGAR ST (MR76) ALLINGHAM ST HANDEL ST GRAFTON RD (WATERFALL WAY (MR76)) WATERFALL WAY (MR76) MADGWICK RD MADGWICK DR ERSKINE ST KENTUCKY ST LONG SWAMP RD SPEARE AVE MCLENNON ST NIGARA RD PERROTT ST BUNDARRA RD (MR124)	ROCKVALE RD NIAGARA ST GAS DEPOT 70M TOWN LIMIT LONG SWAMP RD EAST CASTLEDOYLE RD END LINK RD APPLE TREE HILL DR BARNEY RD [END OF TOWN BND] TO END OF ROAD BARNEY ST (MR76) WEST DREW ST COOKES RD KENTUCKY ST (MR76) ARMIDALE SALEYARDS	point, location of bdouble Area used

25		KENTUCKY ST	LONG SWAMP RD	DANGAR ST (MR76)	
25		LINK RD	CLUNY RD	NEW ENGLAND HWY (HW9)	
25		LONG SWAMP RD	KENTUCKY ST	SEATON ST	
25		LONG SWAMP RD	CANAMBE ST	DEPOT RD	
25		LONG SWAMP RD	DEPOT RD	TOWN LIMIT	Unsure of exact end point, location of bdouble Area used
25		MADGWICK DR	CLUNY RD	ARMIDALE KLEENHEAT UNIVERSITY SNG DEPOT; MARTIN STREET (630m)	
25		MADGWICK RD	MARTIN ST	CLARKS RD	
25		MANN ST	MILLER ST	MOTT ST	
25		MANN ST	CASTLEDOYLE RD		
25		MANN ST	MILLER ST	TRANSPORT DEPOTS AT 261 AND 262 MANN ST 180M	
25		MARTIN ST	QUEEN ELIZABETH DR	NEW ENGLAND HWY (HW9)	
25		MCLENNON ST	NIAGARA RD	MILLER ST	
25		MILLER ST	MCLENNON ST	URALLA RD [WATERFALL WAY (MR76)] [VIA REGIONAL] 1KM	
25		MOTT ST	MANN ST	200M NORTH	
25		MOTT ST	NORTH MOTT ST	BUNDARRA RD (MR124)	
25		MYRTLE DR	SEATON ST	WEST MYRTLE DR [END OF ROAD]	
25		NIAGARA RD	MADGWICK DR	BARNEY ST / CLUNY RD	
25		NIAGARA RD	MCLENNON ST	BARNEY ST	
25		OLD INVERELL RD	HANDEL ST	SHAMBROOK AVE	
25		PERROTT ST	GALLOWAY ST	KELLYS PLAIN RD	
25		QUEEN ELIZABETH DR	NIAGARA RD	HANDLE ST	
25		ROCKVALE RD	MARSH ST (MR7708)	COUNCIL BND	
25		SEATON RD	MYRTLE DR	TO END OF ROAD	
25		SEATON ST	LONG SWAMP RD	MYRTLE DR	
25		SHAMBROOK AVE	OLD INVERELL RD	DREW ST	
25		SPEARE AVE	TAYLOR ST	DOUGLAS ST	
25		TAYLOR ST	KENTUCKY ST	SPEARE AVE	
2.5			vernment Area - BAL		
Туре	Road No.	Approved Road	Starting Point	Finishing Point	Conditions
25	11000 110.	Road Name/Locality (Road	•		
		No./ also or previously known as Road Name)	Road Name/Locality (Road No./ also or previously known as Road Name)/Locality	Road Name/Locality (Ro previously known as Ro	ad Name)/Locality
25		BANGALOW RD	CLARK ST	KERR ST (HW10)	Vehicle must enter and leave in a forward direction from the destination property.
25		BOEING AVE	PIPER ST	STINSON ST	Vehicle must enter and leave in a forward direction from the

				destination property.
25	BOEING AVE	SOUTHERN CROSS DR	PIPER DR	Vehicle must enter and leave in a forward direction from the destination property.
25	CLARK ST	BANGALOW RD	END OF BITUMEN SEAL ON CLARK ST 340M	Vehicle must enter and leave in a forward direction from the destination property.
25	CONNELL ST	NORTHCOTT CRES	RUSSELLTON DR	
25	CONVAIR AVE	SOUTHERN CROSS DR	PIPER DR	
25	HOGAN ST	CLARK ST	SHEATHER ST	
25	KAYES LA	BRUXNER HWY (MR16)	TERMINATION OF BIT ADJACENT TO LINDSA DEPOT (750m)	UMEN SEAL AY BROS TRANSPORT
25	NORTH CREEK RD	SIMMONS ST	PACIFIC HWY (HW10)	Vehicle must enter and leave in a forward direction from the destination property.
25	NORTH CREEK RD	PIPER DR	SIMMONS ST	
25	NORTHCOTT CRES	RUSSELLTON DR	CONNELL ST	
25	PIPER DR	BOEING AVE	NORTH CREEK RD	Vehicle must enter and leave in a forward direction from the destination property.
25	PIPER DR	CONVAIR AVE	BOEING AVE	Vehicle must enter and leave in a forward direction from the destination property.
25	PIPER DR	THE NORTHERN BND OF NO 41 PIPER DR (LOT 1, DP 808648) 50M	CONVAIR AVE	Vehicle must enter and leave in a forward direction from the destination property.
25	RUSSELLTON DR	KAYES LA	NORTHCOTT CRES	Vehicle must enter and leave in a forward direction from the destination property.
25	SHEATHER ST	HOGAN ST	CLARK ST	Vehicle must enter and leave in a forward direction from the destination property.
25	SIMMONS ST	NORTH CREEK RD	RACECOURSE RD	Vehicle must enter and leave in a forward direction from the destination property.
25	SOUTHERN CROSS DR	PACIFIC HWY (HW10)	CONVAIR AVE	
25	STINSON ST	BOEING AVE	NE corner of No. 12 Ce: 1118585) (80M)	ssna Cres (Lot 86, DP

	Local Government Area - BELLINGEN							
Туре	Road No.	Approved Road	Starting Point	Finishing Point	Conditions			
25		ALEX PIKE DR	BAYLDON DR	END	Daylight hours only. A maximum speed limit of 40km/h applies. No operation during school bus times 8.15 - 8.25am and 3.35 - 3.45pm.			
25		ASH ST	RAILWAY ST	Approx 200M	Daylight hours only. A maximum speed limit of 40km/h applies.			
25		BAYLDON DR	SHORT CUT RD	ALEX PIKE DR	Daylight hours only. A maximum speed limit of 40km/h applies.			
25		BRUTONS RD	THE PINE CREEK STATE FOREST BOUNDARY AT THE WESTERN BOUNDARY OF LOT 172 DP755553 600M	VALERY RD	Daylight hours only. A maximum speed limit of 40km/h applies.			
25		TIMBOON ROAD	ALPHORDS TRAIL	LITTLE HYDES CREEK RD	Operation during daylight hours only. Speed restricted to 40km/hr. No operation during school bus times.			
25		DARKWOOD RD	WATERFALL WAY (MR76)	THORA SAWMILL APPROX 1.1KM FROM WATERFALL WAY				
25		BUFFER CREEK ROAD	WESTERN BOUNDARY OF LOT 67	GLENIFFER ROAD				
25		GLENIFFER RD	COFFS HARBOUR CITY COUNCIL BND	MCMULLENS RD	Daylight hours only. A maximum speed limit of 30km/h applies.			
25		GLENIFFER ROAD	LINDSAYS ROAD	TIMBOON ROAD	Operation during daylight hours only. Speed restricted to 40km/hr. No operation during school bus times.			
25		PROMISED LAND ROAD	GODINGS ROAD	TIMBOON ROAD	Operation during daylight hours only. Speed restricted to 40km/hr. No operation during school bus times.			
25		TIMBOON ROAD	GLENIFFER ROAD	LITTLE HYDES CREEK RD	Operation during daylight hours only. Speed restricted to 40km/hr. No operation during school bus times.			
25		GORDONVILLE ROAD	WESTERN BOUNDARY OF LOT 67	GLENIFFER ROAD				
25		HYDES CREEK RD	PASSLOWS RD	TIMBOON / VALERY				

		 	1	†
		201/72550	RD	
25	HYDES CREEK ROAD	BOX TREES RD	LITTLE HYDES	
25	LITTLE LIVINGS CHEEK DD	(CHIMNEY RD)	CREEK RD AYRES ROCK RD	
25 25	LITTLE HYDES CREEK RD LITTLE HYDES CREEK	TIMBOON RD HYDES CREEK	AYRES ROCK ROAD	Daylight hours only. A
	ROAD	ROAD		maximum speed limit of 40km/h applies.
25	MARTELLS RD	PACIFIC HWY (HW10)	INTERSECTION OF STATE FOREST NO 273 ACCESS RD ADJACENT TO THE PROPERTY KILLARNEY (7.9 km)	Daylight hours only. A maximum speed limit of 40km/h applies.
25	OLD PACIFIC HWY	QUEEN ST	WATERFALL WAY (MR76)	Daylight hours only. A maximum speed limit of 40km/h applies.
25	HYDES CREEK ROAD	HALLS ROAD	LITTLE HYDES CREEK RD	Operation during daylight hours only. Speed restricted to 40km/hr. No operation during school bus times.
25	QUEEN ST	NORTH ST	CORNER OF GURNEY STREET TO OLD PACIFIC HWY 800M	Daylight hours only. A maximum speed limit of 40km/h applies.
25	RAILWAY ST	TYRINGHAM RD (HW119)	ASH ST	Route terminates at Norco premises.
25	SHORT CUT RD	WATERFALL WAY (MR76)	BAYLDON DR	Daylight hours only. A maximum speed limit of 20km/h applies.
25	HYDES CREEK ROAD	BOX TREE ROAD	BULLEYS ROAD	Operation during daylight hours only. Speed restricted to 40km/hr. No operation during school bus times.
25	ROSES ROAD	JOHN LOCKE PLACE	GLENIFFER ROAD	Operation during daylight hours only. Speed restricted to 40km/hr. No operation during school bus times.
25	TIMBOON RD	LOCKES RD	LITTLE HYDES CREEK RD	Daylight hours only. A maximum speed limit of 40km/h applies. No operation during school bus times 8.15 - 8.25am and 3.35 - 3.45pm.
23	TIMBOON RD	MCMULLENS RD	OLGAS RD / AYRES ROCK RD	Daylight hours only. A maximum speed limit of 40km/h applies.
25	VALERY RD	HYDES CREEK RD	MCMULLENS RD	Daylight hours only. A maximum speed limit of 40km/h applies.
25	VALERY RD	MAILMANS TRACK RD	RD	
25	VALERY RD	BRUTONS RD	MAILMANS TRACK FOREST RD	

	Local Government Area - CLARENCE VALLEY							
Туре	Road No.	Approved Road	Starting Point	Finishing Point	Conditions			
25	Noau No.	BUTTERFACTORY LA	SUMMERLAND	110M EAST OF	Conditions			
25		DOTTERNACIONTEA	WAY (MR83)	SUMMERLAND WAY				
25		CENTENARY DR	DUNCANS RD	1KM NORTH OF				
20		OEMIEN II O	BONO, WO NB	DUNCANS RD				
25		CLARK RD	TRENAYR RD	END OF CLARK RD				
25		DIAMOND ST	JUBILEE ST	PINE AVE				
25		DOBIE ST	VILLIERS ST	PRINCE ST (MR83)				
25		DUKE ST	VICTORIA ST	OLIVER ST				
25		DUNCANS RD	CENTENARY DR	PACIFIC HWY (HW10)				
23		HYDE ST	INDUNA ST	SWALLOW RD				
25		INDUNA ST	TYSON ST	HYDE ST				
25		IOLANTHE ST	SPRING ST	500M NORTH OF				
				SPRING ST				
25		IRONBARK DR	PINE AVE	JUBILEE ST				
25		JUBILEE ST	DIAMOND ST	CAMERON ST				
				(MR152)				
25		JUBILEE ST	PAPERBARK DR	RE RD				
25		LEMON TREE RD	PACIFIC HWY	50M ALONG LEMON				
			(HW10)	TREE RD FROM				
				PACIFIC HWY (HW10)				
25		LILYPOOL RD	SWALLOW RD	ARMIDALE RD (MR74)				
25		LINK RD	DUNCANS RD	PACIFIC HWY (HW10)				
25		MAJORS POINT RD	ARMIDALE EBOR	EBOR SALEYARDS				
			RD (MR76)	100M				
25		MILL RD	WATTS LA	END OF MILL ROAD				
				(800m)				
25		MILL RD	SUMMERLAND	END (480m)				
			WAY (MR83)					
25		MULGI DR	ARMIDALE RD	TERMINAL END 410M				
		NODTHARMAR	(MR74)	050 NODTH ADM DD				
25		NORTH ARM DR	WATTS LA	258 NORTH ARM DR				
				(RYNEYS DEPOT) -				
٦٢		NODTLLCT	TUDE CT (MD02)	290m				
25		NORTH ST	TURF ST (MR83)	ALICE ST				
25		OLIVER ST	DUKE ST	PRINCE ST (MR83)				
25		PINE AVE	DIAMOND ST	IRONBARK DR				
25 25		POUND ST PRINCE ST	VILLIERS ST	DUKE ST				
			VICTORIA ST	FITZROY ST (MR83)				
25 25		RE RD	JUBILEE ST	ENTIRE LENGTH				
25		RED LA	SUMMERLAND WAY (MR83)	TRENAYR RD				
25		SPRING ST	CHARLES ST	SUGAR TERMINAL	B-Double hauling units			
23		SPRING ST	(HW10)	SUGAR TERIVIINAL	must be fitted with dual			
			(110010)		wheels.			
25		SWALLOW RD	TYSON ST	LILYPOOL RD	WITCOIS.			
25		TRENAYR RD	SUMMERLAND	RED LA				
20		TALIMATA NO	WAY (MR83)	NED LA				
25		TYSON ST	PACIFIC HWY	SWALLOW RD				
2.5			(HW10)	OVVILLOVV IND				
25		TYSON ST	PACIFIC HWY	INDUNA ST				
			(HW10)					
25		VICTORIA ST	DUKE ST	PRINCE ST				
25		VILLIERS ST	DOBIE ST	FITZROY ST (MR83)				
25		WATTS LA	NORTH ARM DR	PACIFIC HWY (HW10)				
25		WATTS LA	PACIFIC HWY	MILL RD	B-Double hauling units			
23			(HW10)	WILL IND	must be fitted with dual			
		L	1,	1	ast so intoa with addi			

					wheels.
		Local Gover	 nment Area - COFFS I	HARROUR	
Туре	Road No.	Approved Road	Starting Point	Finishing Point	Conditions
23		ARCHVILLE STATION RD	•	NORTHBOUND ON AND OFF-RAMP (ROUNDABOUT)	Conditions
25		ARCHVILLE STATION RD	PACIFIC HIGHWAY		Access between 6am and 6pm only. Max speed 80km/h. Max speed in school zones-40km/h. B-Double configuration permitted only between source of load and delivery point. During school bus hours radio contact be available between the bdouble unit and the bus
25		BOSWORTH RD	PACIFIC HWY (HW10)	END	
25		BUCCA RD	PACIFIC HWY (HW10)	ORARA WAY (MR151)	Access between 6am and 6pm only. Max speed 80km/h. Max speed on unsealed sections 40km/h. Max speed in school zones-40km/h. Configurations permitted only between source of load and delivery point. During school bus hours radio contact be available between operator and bus
25		CHRISTMAS BELLS RD	HOGBIN DR (MR540)	END	No travel permitted 8:00-9:30am and 2:30- 4:00pm on school days.
25		COLLISON PL	ISLES DR	END	
25		COOK DR	PACIFIC HWY (HW10)	WINGARA DR	
25		CRAFT CL	HI TECH DR	END	No travel permitted 8:00-9:30am and 2:30- 4:00pm on school days.
25		ELSWICK PL	ISLES DR	END	
25		ENGLANDS RD	ISLES DR	PACIFIC HWY (HW10)	
25	1	FEATHERSTONE DR	BOSWORTH RD	HAWKE DR	
25		FRASER DR	WINGARA DR	WINGARA DR	
25		GDT SECCOMBE CL	ORLANDO ST	END OF GDT SECCOMBE CL (150m)	

25	GLENIFFER RD	PACIFIC HWY (HW10)	COFFS HARBOUR CITY COUNCIL BND	Access between 6am and 6pm only. Max speed 80km/h. Max speed on unsealed sections 40km/h. Max speed in school zones-40km/h. Configurations permitted only between source of load and delivery point. During school bus hours radio contact be available between operator and bus
25	HAWKE DR	FEATHERSTONE DR	SCARBOROUGH ST	
25	HI TECH DR	HOGBIN DR (MR540)	END	No travel permitted 8:00-9:30am and 2:30- 4:00pm on school days.
25	HURLEY DR	PACIFIC HWY (HW10)	END	
25	ISLES DR	PACIFIC HWY (HW10)	ENGLANDS RD	Excluding left hand turn from Pacific Highway.
25	LAWSON CRES	ORLANDO ST	END	
25	LINDSAYS RD (SOUTH)	PACIFIC HIGHWAY	ENTRANCE TO TRUCK DEPOT 50M OFF PACIFIC HIGHWAY	
25	LINDSAYS ROAD	SAWTELL ROAD	NORTHBOUND ON AND OFF RAMPS	
25	LYONS RD	SOUTHBOUND ON AND OFF-RAMP (ROUNDABOUT).	NORTHBOUND ON AND OFF-RAMP (ROUNDABOUT)	
25	MAILMANS TRACK RD	SOUTHBOUND ON AND OFF-RAMP (ROUNDABOUT)	NORTHBOUND ON AND OFF-RAMP (ROUNDABOUT)	
25	O'KEEFE DR	COOK DR	WINGARA DR	
25	ORLANDO ST	PACIFIC HWY (HW10)	LAWSON CRES	
25	PACIFIC HWY, SOUTHBOUND ON-RAMP FROM SAWTELL RD	SAWTELL ROAD	PACIFIC HIGHWAY	
25	PINE CREEK WAY	ARCHVILLE STATION RD	GLENIFFER RD	Access between 6am and 6pm only. Max speed 80km/h. Max speed in school zones-40km/h. B-Double configuration permitted only between source of load and delivery point. During school bus hours radio contact be available between the bdouble unit and the bus
25	RAY MCCARTHY DR	HURLEY DR	HURLEY DR	
25	SAWTELL ROAD	SOUTHBOUND ON AND OFF RAMP	LINDSAYS ROAD	

STADIUM DR			1	1		I	
Section Sect	25		STADIUM DR	PACIFIC HWY	HOGBIN DR (MR540)	No travel permitted	
25				(HW10)		8:00-9:30am and 2:30-	
Type Road No. Approved Road Starting Point Finishing Point Conditions						4:00pm on school days.	
Type Road No. Approved Road Sarting Point Finishing Point Conditions							
Type	25		1				
25		Local Government Area - GLEN INNES-SEVERN					
HWY (HW9)	Type	Road No.	Approved Road	Starting Point	Finishing Point	Conditions	
DERBY ST	25		BALD NOB RD	NEW ENGLAND	GWYDIR HWY (HW12)		
DONEGAL DR GLENINDA RD GRAFTON ST				HWY (HW9)			
DUMARESQ ST FERGUSON ST LANG ST (MR12)			DERBY ST		WULLAMULLA ST		
MR12 SEVERN ST NEW ENGLAND HWY (HW9)			DONEGAL DR	GLENINDA RD	GRAFTON ST		
DUNDEE ST	25		DUMARESQ ST		LANG ST		
Champoon	25		DUNDEE ST		NEW ENGLAND HWY		
HWY (HW9) FERGUSON ST (HW12) MEADE STREET Operation during daylight hours only. Speed restricted to 40km/hr. No operation during school bus times.					(HW9)		
(HW12) daylight hours only. Speed restricted to 40km/hr. No operation during school bus times. 25 GLENINDA RD DONEGAL DR PENZANCE ST GLEN INNES COUNCIL BOUNDARY 25 GRAFTON ST NEW ENGLAND HWY (MR09) 25 GRAFTON ST NEW ENGLAND DERBY ST HWY (MR09) 25 GRAHAMS VALLEY RD NEW ENGLAND MAYBOLE RD HWY (HW9) 25 GREY ST WENTWORTH ST LANG ST FERGUSON ST (HW12) 25 INVERELL ST STRATHBOGIE ST MOORE ST (HW12) 25 INVERELL ST STRATHBOGIE ST MOORE ST (MR12) 25 LAMBETH ST LANG ST FERGUSON ST (MR12) 25 LANG ST DUMARESO ST GLEN INNES SALEYARDS 25 LANG ST CHURCH ST (HW9) GREY ST (MR12) 25 LANG ST CHURCH ST (HW9) GREY ST (T706) 26 MEADE ST RAILWAY ST CORONATION AVE (7706) 27 MEADE ST GREY ST GLEN INNES ST (T706) 28 MEADE ST GREY ST GLEN INNES SOUNCIL BND COUNCIL	25		FAISCETT RD		AYR STREET 860M		
Speed restricted to 40km/hr. No operation during school bus times. 25 GLENINDA RD DONEGAL DR PENZANCE ST 25 GORDON RD STRATHBOGIE RD GLEN INNES COUNCIL BOUNDARY 25 GRAFTON ST NEW ENGLAND HWY (MR09) 25 GRAFTON ST NEW ENGLAND DERBY ST HWY (MR09) 25 GRAHAMS VALLEY RD NEW ENGLAND MAYBOLE RD HWY (HW9) 25 GREY ST WENTWORTH ST LANG ST STATHBOGIE ST MOORE ST (HW12) 25 INVERELL ST STRATHBOGIE ST MOORE ST (HW12) 25 KILKENNY PL NEW ENGLAND ENTIRE LENGTH HWY (HW9) 25 LAMBETH ST LANG ST FERGUSON ST (MR12) 25 LANG ST DUMARESQ ST GLEN INNES SALEYARDS 25 LANG ST CHURCH ST (HW9) GREY ST STATHBOGIE ST MOORE ST SALEYARDS 25 LANG ST CHURCH ST (HW9) GREY ST STATHBOGIE ST MOORE ST SALEYARDS 25 LANG ST CHURCH ST (HW9) GREY ST STATHBOGIE ST MOORE ST SALEYARDS 25 LANG ST CHURCH ST (HW9) GREY ST STATHBOGIE ST MOORE ST SALEYARDS 26 LANG ST CHURCH ST (HW9) GREY ST STATHBOGIE ST MOORE ST SALEYARDS 26 LANG ST CHURCH ST (HW9) GREY ST STATHBOGIE ST SALEYARDS 27 LANG ST CHURCH ST (HW9) GREY ST STATHBOGIE ST MOORE ST STATHBOGIE ST SALEYARDS 27 LANG ST CHURCH ST (HW9) GREY ST STATHBOGIE ST SALEYARDS 28 MACQUARIE ST LANG ST CHURCH ST (HW9) 29 MACQUARIE ST LANG ST CHURCH ST (HW9) 20 MEADE ST GREY ST CHURCH ST (HW9) 21 MACQUARIE ST LANG ST CHURCH ST (HW9) 22 MOONE ST INVERELL ST GLEN INNES ST CHURCH ST (HW9) 23 MOONE ST INVERELL ST GLEN INNES ST CHURCH ST (HW9) 24 MOONT MITCHELL RD NEW ENGLAND GLEN INNES ST CHURCH ST (HW9) 25 MOONE ST INVERELL ST GLEN INNES ST CHURCH ST (HW9) 26 MOONT ST INVERELL ST GLEN INNES ST CHURCH ST (HW9) 27 MEADE ST GLEN INNES ST CHURCH ST (HW9) 28 MOONT ST INVERELL ST GLEN INNES ST CHURCH ST (HW9) 29 MOONT ST INVERELL ST GLEN INNES ST CHURCH ST (HW9) 20 LANG ST CHURCH ST GLEN INNES ST CHURCH ST (HW9) 21 MEADE ST GREY S	25		DERBY STREET		MEADE STREET		
AÔkm/hr. No operation during school bus times.				(HW12)			
during school bus times.							
Section Strathbore Strath							
25 GLENINDA RD DONEGAL DR PENZANCE ST GORDON RD STRATHBOGIE RD GLEN INNES COUNCIL BOUNDARY							
STRATHBOGIE RD GLEN INNES	0.5		OLEMINIDA DD	DONEON DD	DENIZANIOE OT	times.	
COUNCIL BOUNDARY 25 GRAFTON ST NEW ENGLAND GWYDIR HWY (MR12) 25 GRAFTON ST NEW ENGLAND HWY (MR09) 25 GRAFTON ST NEW ENGLAND DERBY ST HWY (MR09) 25 GRAHAMS VALLEY RD NEW ENGLAND MAYBOLE RD HWY (HW9) 25 GREY ST WENTWORTH ST LANG ST HANG ST (HW12) 25 GREY ST FERGUSON ST MEADE ST (HW12) 25 INVERELL ST STRATHBOGIE ST MOORE ST STRATHBOGIE ST MOORE ST (HW12) 25 KILKENNY PL NEW ENGLAND HWY (HW9) 25 LAMBETH ST LANG ST FERGUSON ST (MR12) 25 LANG ST DUMARESO ST GLEN INNES SALEYARDS 25 LANG ST CHURCH ST (HW9) LAMBETH ST CHURCH ST (HW9) GREY ST STRATHS ST CHURCH ST (HW9) GREY ST ST CHURCH ST (HW9) GREY ST COUNCIL BND COUNCIL							
STATE STAT	25		GORDON RD	STRATHBOGIE RD			
HWY (MR09) 25 GRAFTON ST NEW ENGLAND HWY (MR09) 25 GRAHAMS VALLEY RD NEW ENGLAND HWY (MR09) 25 GREY ST WENTWORTH ST LANG ST 25 GREY ST FERGUSON ST (HW12) 25 INVERELL ST STRATHBOGIE ST MOORE ST 25 KILKENNY PL NEW ENGLAND HWY (HW9) 25 LAMBETH ST LANG ST FERGUSON ST (MR12) 25 LANG ST DUMARESQ ST GLEN INNES SALEYARDS 25 LANG ST CHURCH ST (HW9) LAMBETH ST 25 LANG ST CHURCH ST (HW9) GREY ST 25 MACQUARIE ST LANG ST GLEN INNES 25 MACQUARIE ST CHURCH ST (HW9) GREY ST 25 MARTIN ST DERBY ST GLEN INNES 25 MEADE ST RAILWAY ST CORONATION AVE (7706) 25 MEADE ST GREY ST CHURCH ST (HW9) 25 MEADE ST GREY ST CHURCH ST (HW9) 25 MEADE ST GREY ST GLEN INNES 25 MEADE ST GREY ST GLEN INNES 25 MEADE ST GREY ST CHURCH ST (HW9) 25 MEADE ST GREY ST CHURCH ST (HW9) 25 MEADE ST GREY ST CHURCH ST (HW9) 25 MOORE ST INVERELL ST GLEN INNES ST GLEN INNES COUNCIL BOUNDARY WHY (HW9) 26 OLIVER ST NEW ENGLAND BUDDEE ST HWY (HW9) 27 PENZANCE ST GLEN INNES 28 PENZANCE ST GLEN INNES 29 PENZANCE ST GLEN INNES 20 GLEN INNES 21 OLIVER ST GLEN INNES 22 OLIVER ST GLEN INNES 23 OLIVER ST GLEN INNES 24 OLIVER ST GLEN INNES 25 PENZANCE ST GLEN INNES 26 OLIVER ST GLEN INNES	25		CDAFTONICT	NEW ENGLAND			
25 GRAFTON ST NEW ENGLAND HWY (MR09) 25 GRAHAMS VALLEY RD NEW ENGLAND HWY (MR09) 25 GREY ST WENTWORTH ST LANG ST 25 GREY ST WENTWORTH ST LANG ST 25 GREY ST FERGUSON ST MEADE ST (HW12) 25 KILKENNY PL NEW ENGLAND ENTIRE LENGTH HWY (HW9) 25 LAMBETH ST LANG ST FERGUSON ST (MR12) 25 LANG ST DUMARESQ ST GLEN INNES SALEYARDS 25 LANG ST CHURCH ST (HW9) LAMBETH ST 25 LANG ST CHURCH ST (HW9) GREY ST 25 MACQUARIE ST LANG ST GLEN INNES 25 MACTURE ST GLEN INNES 25 MARTIN ST DERBY ST GLEN INNES 25 MEADE ST RAILWAY ST CORONATION AVE (7706) 25 MEADE ST GREY ST GLEN INNES ST (MR12) 25 MOORE ST INVERELL ST GLEN INNES ST (MR20) 25 MOORE ST INVERELL ST GLEN INNES ST (MR20) 25 MOORE ST INVERELL ST GLEN INNES ST (MR20) 26 MENDE ST GREY ST GLEN INNES ST (MR20) 27 MOUNT MITCHELL RD NEW ENGLAND GLEN INNES ST (MR20) 28 PENZANCE ST GLENINDA RD GRAFTON ST (MR20) 29 PENZANCE ST GLENINDA RD GRAFTON ST (MR20) 20 DIVER ST GLENINDA RD GRAFTON ST (MR20) 25 PENZANCE ST GLENINDA RD GRAFTON ST (MR20) 26 PENZANCE ST GLENINDA RD GRAFTON ST (MR20) 27 PINKETT RD RED RANGE RD GLEN INNES	25		GRAFIUN ST		GWYDIR HWY (MR12)		
Section	25		GRAFTON ST		DERBY ST		
HWY (HW9) 25 GREY ST WENTWORTH ST LANG ST 25 GREY ST FERGUSON ST MEADE ST (HW12) 25 INVERELL ST STRATHBOGIE ST MOORE ST 25 KILKENNY PL NEW ENGLAND ENTIRE LENGTH HWY (HW9) 25 LANG ST FERGUSON ST (MR12) 25 LANG ST DUMARESQ ST GLEN INNES SALEYARDS 25 LANG ST CHURCH ST (HW9) LAMBETH ST 25 LANG ST CHURCH ST (HW9) GREY ST 25 MACQUARIE ST LANG ST SHORT ST 25 MARTIN ST DERBY ST GLEN INNES COUNCIL BND 25 MEADE ST GREY ST CHURCH ST (HW9) 25 MOORE ST INVERELL ST GLEN INNES ST 26 MOUNT MITCHELL RD NEW ENGLAND GLEN INNES HWY (HW9) 27 OLIVER ST RED RANGE RD GLEN INNES 28 PENZANCE ST GLENINDA RD GRAFTON ST RED RANGE RD GLEN INNES				HWY (MR09)			
25 GREY ST WENTWORTH ST LANG ST 25 GREY ST FERGUSON ST MEADE ST 25 INVERELL ST STRATHBOGIE ST MOORE ST 25 KILKENNY PL NEW ENGLAND ENTIRE LENGTH HWY (HW9) 26 LAMBETH ST LANG ST FERGUSON ST (MR12) 27 LANG ST DUMARESQ ST GLEN INNES SALEYARDS 28 LANG ST CHURCH ST (HW9) LAMBETH ST 29 LANG ST CHURCH ST (HW9) GREY ST 20 MACQUARIE ST LANG ST GLEN INNES 20 MARTIN ST DERBY ST GLEN INNES 20 MEADE ST RAILWAY ST CORONATION AVE (7706) 21 MEADE ST GREY ST CHURCH ST (HW9) 22 MOORE ST INVERELL ST GLEN INNES ST 23 MOORE ST INVERELL ST GLEN INNES ST 24 MOORE ST INVERELL ST GLEN INNES ST 25 MOUNT MITCHELL RD NEW ENGLAND GLEN INNES 26 OLIVER ST NEW ENGLAND BUDDEE ST 27 PENZANCE ST GLENINDA RD GRAFTON ST 28 PENZANCE ST GLENINDA RD GRAFTON ST 29 PENZANCE ST GLENINDA RD GRAFTON ST 20 PENZANCE ST GLENINDA RD GRAFTON ST 20 PENZANCE ST GLENINDA RD GRAFTON ST 21 PENZANCE ST GLENINDA RD GRAFTON ST 22 PENZANCE ST GLENINDA RD GRAFTON ST	25		GRAHAMS VALLEY RD	NEW ENGLAND	MAYBOLE RD		
25 GREY ST FERGUSON ST (HW12) 25 INVERELL ST STRATHBOGIE ST MOORE ST 25 KILKENNY PL NEW ENGLAND ENTIRE LENGTH HWY (HW9) 25 LAMBETH ST LANG ST FERGUSON ST (MR12) 25 LANG ST DUMARESQ ST GLEN INNES SALEYARDS 25 LANG ST CHURCH ST (HW9) LAMBETH ST 25 LANG ST CHURCH ST (HW9) GREY ST 25 MACQUARIE ST LANG ST SHORT ST 25 MARTIN ST DERBY ST GLEN INNES COUNCIL BND 26 MEADE ST RAILWAY ST CORONATION AVE (7706) 25 MEADE ST GREY ST CHURCH ST (HW9) 25 MOORE ST INVERELL ST GLEN INNES ST MOUNT MITCHELL RD NEW ENGLAND GLEN INNES HWY (HW9) 25 PENZANCE ST GLENINDA RD GRAFTON ST NEW ENGLAND BUDDEE ST HWY (HW9) 25 PENZANCE ST GLENINDA RD GRAFTON ST RED RANGE RD GLEN INNES				HWY (HW9)			
(HW12) 25 INVERELL ST STRATHBOGIE ST MOORE ST 25 KILKENNY PL NEW ENGLAND HWY (HW9) 25 LAMBETH ST LANG ST FERGUSON ST (MR12) 25 LANG ST DUMARESQ ST GLEN INNES SALEYARDS 25 LANG ST CHURCH ST (HW9) LAMBETH ST 25 LANG ST CHURCH ST (HW9) GREY ST 25 MACQUARIE ST LANG ST SHORT ST 25 MARTIN ST DERBY ST GLEN INNES COUNCIL BND 25 MEADE ST RAILWAY ST CORONATION AVE (7706) 25 MEADE ST INVERELL ST GLEN INNES ST 26 MOORE ST INVERELL ST GLEN INNES ST 27 MOUNT MITCHELL RD NEW ENGLAND GLEN INNES COUNDARY 28 DEN INVERSE ST 29 OLIVER ST NEW ENGLAND BUDDEE ST 20 PENZANCE ST GLENINDA RD GRAFTON ST 20 PENZANCE ST GLENINDA RD GRAFTON ST 21 PINKETT RD RED RANGE RD GLEN INNES			GREY ST	WENTWORTH ST	LANG ST		
STRATHBOGIE ST MOORE ST	25		GREY ST	FERGUSON ST	MEADE ST		
NEW ENGLAND HWY (HW9) ENTIRE LENGTH				,			
HWY (HW9) 25 LAMBETH ST LANG ST FERGUSON ST (MR12) 25 LANG ST DUMARESQ ST GLEN INNES SALEYARDS 25 LANG ST CHURCH ST (HW9) LAMBETH ST 25 LANG ST CHURCH ST (HW9) GREY ST 25 MACQUARIE ST LANG ST SHORT ST 25 MARTIN ST DERBY ST GLEN INNES COUNCIL BND 25 MEADE ST RAILWAY ST CORONATION AVE (7706) 25 MEADE ST GREY ST CHURCH ST (HW9) 25 MOORE ST INVERELL ST GLEN INNES ST 25 MOUNT MITCHELL RD NEW ENGLAND GLEN INNES ST 25 OLIVER ST NEW ENGLAND BUDDEE ST HWY (HW9) 25 PENZANCE ST GLEN INNES 26 PENZANCE ST GLEN INNES 27 PENZANCE ST GLEN INDES 28 GRAFTON ST GRAFTON ST 29 PENZANCE ST GLEN INNES 20 GRAFTON ST GLEN INNES			INVERELL ST		MOORE ST		
LAMBETH ST LANG ST LANG ST LANG ST LANG ST DUMARESQ ST GLEN INNES SALEYARDS LANG ST CHURCH ST (HW9) LAMBETH ST CHURCH ST (HW9) GREY ST LANG ST CHURCH ST (HW9) GREY ST LANG ST DERBY ST GLEN INNES COUNCIL BND LAMBETH ST DERBY ST CHURCH ST CORONATION AVE (7706) LAMBETH ST DERBY ST CHURCH ST DERBY ST CORONATION AVE (7706) LAMBETH ST DERBY ST CHURCH ST COUNCIL BND DERBY ST DERBY ST CHURCH ST (HW9) LAMBETH ST DERBY ST DERBY ST COUNCIL BND DERBY ST DERBY ST DERBY ST CHURCH ST DERBY ST CHURCH ST DERBY ST CHURCH ST DERBY ST CHURCH ST DERBY ST DERBY ST CHURCH ST DERBY ST	25		KILKENNY PL	NEW ENGLAND	ENTIRE LENGTH		
CMR12 25				HWY (HW9)			
LANG ST	25		LAMBETH ST	LANG ST			
SALEYARDS					, , , , , , , , , , , , , , , , , , , ,		
25 LANG ST CHURCH ST (HW9) LAMBETH ST 25 LANG ST CHURCH ST (HW9) GREY ST 25 MACQUARIE ST LANG ST SHORT ST 25 MARTIN ST DERBY ST GLEN INNES COUNCIL BND 25 MEADE ST RAILWAY ST CORONATION AVE (7706) 25 MEADE ST GREY ST CHURCH ST (HW9) 25 MOORE ST INVERELL ST GLEN INNES ST 25 MOUNT MITCHELL RD NEW ENGLAND GLEN INNES ST 425 OLIVER ST NEW ENGLAND BUDDEE ST 426 PENZANCE ST GLENINDA RD GRAFTON ST 25 PINKETT RD RED RANGE RD GLEN INNES	25		LANG ST	DUMARESQ ST			
25 LANG ST CHURCH ST (HW9) GREY ST 25 MACQUARIE ST LANG ST SHORT ST 25 MARTIN ST DERBY ST GLEN INNES COUNCIL BND 25 MEADE ST RAILWAY ST CORONATION AVE (7706) 25 MEADE ST GREY ST CHURCH ST (HW9) 25 MOORE ST INVERELL ST GLEN INNES ST 25 MOUNT MITCHELL RD NEW ENGLAND GLEN INNES HWY (HW9) COUNCIL BOUNDARY 25 OLIVER ST NEW ENGLAND BUDDEE ST HWY (HW9) 26 PENZANCE ST GLEN INNES 27 DERBY ST CHURCH ST (HW9) 28 MEADE ST ST CHURCH ST (HW9) 29 MEADE ST ST CHURCH ST (HW9) 20 MEADE ST ST CHURCH ST (HW9) 21 MEADE ST ST ST CHURCH ST (HW9) 22 MEADE ST	25		LANG ST	CHURCH ST (H/M/O)			
25 MACQUARIE ST LANG ST SHORT ST 25 MARTIN ST DERBY ST GLEN INNES COUNCIL BND 25 MEADE ST RAILWAY ST CORONATION AVE (7706) 25 MEADE ST GREY ST CHURCH ST (HW9) 25 MOORE ST INVERELL ST GLEN INNES ST 25 MOUNT MITCHELL RD NEW ENGLAND GLEN INNES HWY (HW9) COUNCIL BOUNDARY 25 OLIVER ST NEW ENGLAND BUDDEE ST HWY (HW9) 25 PENZANCE ST GLENINDA RD GRAFTON ST 26 PINKETT RD RED RANGE RD GLEN INNES							
DERBY ST GLEN INNES COUNCIL BND DERBY ST GOUNCIL BND EVALUATION AVE COUNCIL BND COUNCIL BND COUNCIL BND COUNCIL BND COUNCIL BND COUNCIL BND COUNCIL ST (1706) EVALUATION AVE COUNCIL BND EVALUATION AVE COUNCIL BND EVALUATION AND EVALUATION AND EVALUATION BUDDEE ST EVALUATION AND EVALUAT							
COUNCIL BND 25 MEADE ST RAILWAY ST CORONATION AVE (7706) 25 MEADE ST GREY ST CHURCH ST (HW9) 25 MOORE ST INVERELL ST GLEN INNES ST 25 MOUNT MITCHELL RD NEW ENGLAND GLEN INNES HWY (HW9) COUNCIL BOUNDARY 25 OLIVER ST NEW ENGLAND BUDDEE ST HWY (HW9) 25 PENZANCE ST GLENINDA RD GRAFTON ST 25 PINKETT RD RED RANGE RD GLEN INNES							
25 MEADE ST RAILWAY ST CORONATION AVE (7706) 25 MEADE ST GREY ST CHURCH ST (HW9) 25 MOORE ST INVERELL ST GLEN INNES ST 25 MOUNT MITCHELL RD NEW ENGLAND GLEN INNES COUNCIL BOUNDARY 25 OLIVER ST NEW ENGLAND BUDDEE ST HWY (HW9) 25 PENZANCE ST GLENINDA RD GRAFTON ST 25 PINKETT RD RED RANGE RD GLEN INNES	23		IVII VIXTIIV OT	DERUI JI			
CT706 25	25		MEADE ST	RAII WAY ST			
25 MEADE ST GREY ST CHURCH ST (HW9) 25 MOORE ST INVERELL ST GLEN INNES ST 25 MOUNT MITCHELL RD NEW ENGLAND GLEN INNES HWY (HW9) COUNCIL BOUNDARY 25 OLIVER ST NEW ENGLAND BUDDEE ST HWY (HW9) 25 PENZANCE ST GLENINDA RD GRAFTON ST 25 PINKETT RD RED RANGE RD GLEN INNES	20						
25 MOORE ST INVERELL ST GLEN INNES ST 25 MOUNT MITCHELL RD NEW ENGLAND GLEN INNES HWY (HW9) COUNCIL BOUNDARY 25 OLIVER ST NEW ENGLAND BUDDEE ST HWY (HW9) 25 PENZANCE ST GLENINDA RD GRAFTON ST 25 PINKETT RD RED RANGE RD GLEN INNES	25		MEADE ST	GREY ST	· · · · · · · · · · · · · · · · · · ·		
25 MOUNT MITCHELL RD NEW ENGLAND GLEN INNES HWY (HW9) COUNCIL BOUNDARY 25 OLIVER ST NEW ENGLAND HWY (HW9) 25 PENZANCE ST GLENINDA RD GRAFTON ST 25 PINKETT RD RED RANGE RD GLEN INNES				INVERELL ST	· · · · · · · · · · · · · · · · · · ·		
25 OLIVER ST NEW ENGLAND BUDDEE ST HWY (HW9) 25 PENZANCE ST GLENINDA RD GRAFTON ST 25 PINKETT RD RED RANGE RD GLEN INNES	25		MOUNT MITCHELL RD	NEW ENGLAND	GLEN INNES		
HWY (HW9) 25 PENZANCE ST GLENINDA RD GRAFTON ST 25 PINKETT RD RED RANGE RD GLEN INNES	L_	<u> </u>		HWY (HW9)	COUNCIL BOUNDARY		
25 PENZANCE ST GLENINDA RD GRAFTON ST 25 PINKETT RD RED RANGE RD GLEN INNES	25		OLIVER ST	NEW ENGLAND	BUDDEE ST		
25 PINKETT RD RED RANGE RD GLEN INNES				HWY (HW9)			
			PENZANCE ST	GLENINDA RD	GRAFTON ST		
COUNCIL BOUNDARY	25		PINKETT RD	RED RANGE RD			
					COUNCIL BOUNDARY		

25		RAILWAY ST	FERGUSON ST (HW12)	BOURKE ST	No travel permitted 6.30-9:00pm daily on Glen Innes Terminal Railway Lands via Railway St.
25		RANGERS VALLEY RD	RANGERS VALLEY FEEDLOT, APPROX 14KMS WEST OF HW9		
25		RANGERS VALLEY WAY	NEW ENGLAND HWY (MR09)	RANGERS VALLEY FEEDLOT EMMAVILLE ROAD 21KM	
25		RED RANGE RD	BUDDEE ST	VICTORIA ST, RED RANGE	
25		GREENAWAY STREET	DUMARESQ STREET	DERBY STREET	Operation during daylight hours only. Speed restricted to 40km/hr. No operation during school bus times.
25		SEVERN ST	YOUNG ST	DUNDEE ST	
25		STRATHBOGIE RD	INNES	INVERELL ST, EMMAVILLE	
25		TAYLOR ST 260M	NEW ENGLAND HWY (HW9)	AMPOL RED RANGE SERVICE STATION 260M	
25		WENTWORTH ST	NEW ENGLAND	GREY ST	
			HWY (HW9)		
25		WULLAMULLA ST	DERBY ST	CORONATION AVE (M	R7706)
25 25		YOUNG ST	DERBY ST NEW ENGLAND HWY (HW9)	SEVERN ST	R7706)
25		YOUNG ST	NEW ENGLAND HWY (HW9) vernment Area - GUNI	SEVERN ST	
25 Type	Road No.	YOUNG ST Local Go Approved Road	NEW ENGLAND HWY (HW9) vernment Area - GUNI Starting Point	SEVERN ST NEDAH Finishing Point	Conditions
25	Road No.	YOUNG ST	NEW ENGLAND HWY (HW9) vernment Area - GUNI	SEVERN ST	Conditions Within Gunnedah Township, only those roads appearing on the March 2001 B-double
25 Type	Road No.	YOUNG ST Local Go Approved Road	NEW ENGLAND HWY (HW9) vernment Area - GUNI Starting Point	SEVERN ST NEDAH Finishing Point	Conditions Within Gunnedah Township, only those roads appearing on the
75 Type 25 25	Road No.	YOUNG ST Local Go Approved Road ABBOTT ST	DERBY ST NEW ENGLAND HWY (HW9) vernment Area - GUNI Starting Point BLOOMFIELD ST WARRABUNGLE	SEVERN ST NEDAH Finishing Point OXLEY HWY (HW11)	Conditions Within Gunnedah Township, only those roads appearing on the March 2001 B-double
25 Type 25 25 25 25	Road No.	YOUNG ST Local Go Approved Road ABBOTT ST BARBER ST BLACKJACK RD 3.04KM BLOOMFIELD ST	DERBY ST NEW ENGLAND HWY (HW9) vernment Area - GUNI Starting Point BLOOMFIELD ST WARRABUNGLE ST OXLEY HWY (HW11) WARRABUNGLE ST	SEVERN ST VEDAH Finishing Point OXLEY HWY (HW11) ABBOTT ST (HW11) GUNNEDAH ABATTOIRS FARRAR RD 600M BOUNDARY RD	Conditions Within Gunnedah Township, only those roads appearing on the March 2001 B-double
25 Type 25 25 25 25 25	Road No.	YOUNG ST Local Go Approved Road ABBOTT ST BARBER ST BLACKJACK RD 3.04KM BLOOMFIELD ST BOUNDARY RD	DERBY ST NEW ENGLAND HWY (HW9) vernment Area - GUNI Starting Point BLOOMFIELD ST WARRABUNGLE ST OXLEY HWY (HW11) WARRABUNGLE ST BLOOMFIELD ST	SEVERN ST VEDAH Finishing Point OXLEY HWY (HW11) ABBOTT ST (HW11) GUNNEDAH ABATTOIRS FARRAR RD 600M BOUNDARY RD OXLEY HWY (HW11)	Conditions Within Gunnedah Township, only those roads appearing on the March 2001 B-double map.
25 Type 25 25 25 25 25 25 25	Road No.	Local Go Approved Road ABBOTT ST BARBER ST BLACKJACK RD 3.04KM BLOOMFIELD ST BOUNDARY RD FARRAR RD	NEW ENGLAND HWY (HW9) vernment Area - GUNI Starting Point BLOOMFIELD ST WARRABUNGLE ST OXLEY HWY (HW11) WARRABUNGLE ST BLOOMFIELD ST OXLEY HWY (HW11)	SEVERN ST Finishing Point OXLEY HWY (HW11) ABBOTT ST (HW11) GUNNEDAH ABATTOIRS FARRAR RD 600M BOUNDARY RD OXLEY HWY (HW11) TOWN LIMITS	Conditions Within Gunnedah Township, only those roads appearing on the March 2001 B-double
25 Type 25 25 25 25 25 25 25 25	Road No.	YOUNG ST Local Go Approved Road ABBOTT ST BARBER ST BLACKJACK RD 3.04KM BLOOMFIELD ST BOUNDARY RD FARRAR RD LITTLE CONADILLY ST	NEW ENGLAND HWY (HW9) vernment Area - GUNI Starting Point BLOOMFIELD ST WARRABUNGLE ST OXLEY HWY (HW11) WARRABUNGLE ST BLOOMFIELD ST OXLEY HWY (HW11) ROSEMARY ST	SEVERN ST VEDAH Finishing Point OXLEY HWY (HW11) ABBOTT ST (HW11) GUNNEDAH ABATTOIRS FARRAR RD 600M BOUNDARY RD OXLEY HWY (HW11) TOWN LIMITS 65M EAST FROM ROSEMARY ST	Conditions Within Gunnedah Township, only those roads appearing on the March 2001 B-double map. Within Gunnedah Township, only those roads appearing on the March 2001 B-double
25 Type 25 25 25 25 25 25	Road No.	Local Go Approved Road ABBOTT ST BARBER ST BLACKJACK RD 3.04KM BLOOMFIELD ST BOUNDARY RD FARRAR RD	NEW ENGLAND HWY (HW9) vernment Area - GUNI Starting Point BLOOMFIELD ST WARRABUNGLE ST OXLEY HWY (HW11) WARRABUNGLE ST BLOOMFIELD ST OXLEY HWY (HW11)	SEVERN ST Finishing Point OXLEY HWY (HW11) ABBOTT ST (HW11) GUNNEDAH ABATTOIRS FARRAR RD 600M BOUNDARY RD OXLEY HWY (HW11) TOWN LIMITS	Conditions Within Gunnedah Township, only those roads appearing on the March 2001 B-double map. Within Gunnedah Township, only those roads appearing on the March 2001 B-double

25	QUIA R	D	BLACKJACK RD	GUNNEDAH	
			[FARRAR RD]	ABATTOIRS	
25	RAILWA		TEMPEST ST	NEW ST	
25	ROSEN	IARY ST	BLOOMFIELD ST	CONADILLY ST (HW29)	
25	25 TEMPEST ST		BLOOMFIELD ST	35m SOUTH FROM CONADILLY ST	
25	TEMPE	ST ST	BARBER ST	RAILWAY AVE	Within Gunnedah Township, only those roads appearing on the March 2001 B-double map.
25	VIEW S	Т	OXLEY HWY (HW11)	WANDOBAH RD	
25	WANDO)BAH RD	VIEW STREET	2.7KM	
25	WARRA	ABUNGLE ST	BLOOMFIELD ST	BARBER ST	
		Local G	overnment Area - Gl	UYRA	
Type	Road No.	Approved Road	Starting Point	Finishing Point	Conditions
25	BALDEI	RSLEIGH RD	OLLERA STREET WEST	BALDERSLEIGH RD 1.59KM	
25	COVEN	TRY ST	NEW ENGLAND HWY (HW9)	RYANDA ST	
25	ELM ST	•	STARR ROAD	ELM ST (680 m)	
25	ELM ST	-	STARR RD	TOWN LIMIT	
25	EVERE	TT ST	NEW ENGLAND HWY (HW9)	WASTE TRANSFER DEPOT 840M	
25	LAGOO	N RD	STARR ST	LAGOON ROAD 3.23KM	
25	LAGOO	N ST	OLLERA ST	BALBLAIR ST	
25	LLANG	OTHLIN ST	OLLERA STREET	SANDERS ROAD 2.6KM	
25	MANSE	ST	PRISK ST	STEVENSON ST	
25	OLLERA	Α	OLLERA ST East	STEVENSON ST	Part between Prisk St and Stevenson St repealed 30/10/09
25	OLLERA	Α	PRISK ST	STEVENSON ST	Original route from SH9 east to Stevenson St
25	PRISK S	ST	OLLERA ST (MR135)	MANSE ST	
25	PRISK S	ST	OLLERA ST (MR135)	MANSE ST	
25	RYAND	A ST	STARR ST	COVENTRY ST	
25	SANDO		RYANDA ST	STARR RD	
25	SANDO	N ST	NEW ENGLAND HWY (HW9)	RYANDA ST	
25	STARR		SANDON ST	ELM ST	
25	STARR	ST	NEW ENGLAND HWY (HW9)	LAGOON ROAD 1.3KM	
25	STEVE	NSON ST			
		Local G	overnment Area - GV	VYDIR	
Туре		Approved Road	Starting Point	Finishing Point	Conditions
25	BOWEN	IST	WEST ST	BOWEN ST (500m)	Route was derived from Council 30th Nov 2007 those roads servicing commercial areas.

-				
25	BUNDARRA RD COPETON DAM RD	LINK STREET	BUNDARRA RD COPETON DAM ROAD (1.5km)	Route was derived from Council 30th Nov 2007 those roads servicing
0.5	00004 00554 00	NODTH OTAB TO	DADOMA COUNTY	commercial areas.
25	COPPA CREEK RD	NORTH STAR TO NEWELL HWY RD	BAROMA-COUNTY BND RD	
25	CUNNINGHAM ST	MAITLAND STREET	LINK STREET (470m)	Route was derived from Council 30th Nov 2007 those roads servicing commercial areas.
25	ELCOMBE RD	BANDALONG STREET	PARK LANE (1.5km)	Route was derived from Council 30th Nov 2007 those roads servicing commercial areas.
25	GRETTA GRETTA RD	INVERELL SHIRE BND	MOREE SHIRE BND	
25	GWYDIR TCE	HERBERT STREET	WEST STREET	Route was derived from Council 30th Nov 2007 those roads servicing commercial areas.
25	HERBERT ST	BANDALONG STREET	GWYDIR TCE (450M)	Route was derived from Council 30th Nov 2007 those roads servicing commercial areas.
23	HOLDEN ST	GEDDES STREET	HOPE STREET 220M	Route was derived from Council 30th Nov 2007 those roads servicing commercial areas.
25	HOPE ST	STEPHEN ST	HOLDEN ST (440M)	Route was derived from Council 30th Nov 2007 those roads servicing commercial areas.
25	LINK ST	CUNNINGHAM STREET	FINCH STREET (250M)	Route was derived from Council 30th Nov 2007 those roads servicing commercial areas.
25	MOSQUITO CREEK RD	STEPHEN STREET	COUNTY BOUNDARY RD	
25	QUEEN ST	(HW12)	STEPHEN STREET	Route was derived from Council 30th Nov 2007 those roads servicing commercial areas.
25	RIDDELL ST	FOSSICKER'S STREET	RIDDELL STREET (300M)	Route was derived from Council 30th Nov 2007 those roads servicing commercial areas.
25	STEPHEN ST	QUEEN STREET	GWYDIR HIGHWAY (HW12) 220M	Route was derived from Council 30th Nov 2007 those roads servicing commercial areas.
25	TERRY HIE HIE RD	GWYDIR HWY (HW12)	BINGARA SHIRE BND [MOREE PLAINS / GWYDIR] APPROX 16KM	
25	TUCKA TUCKA RD	MOREE PLAINS SHIRE BND	INVERELL SHIRE BND	
25	UNNAMED RD			Route was derived from Council 30th Nov 2007 those roads servicing

		I	Τ	T	1
					commercial areas.
25		UNNAMED RD	JA MCGREGOR	ROGER MOORE	Route was derived from
2.5		OWW.WED RD	DRIVE 660M	CRESCENT 640M	Council 30th Nov 2007
					those roads servicing
					commercial areas.
25		WEST ST	CUNNINGHAM	BOWEN STREET	Route was derived from
			STREET	(700m)	Council 30th Nov 2007
					those roads servicing
25		WHITE RD	EAST STREET	BLIGH STREET	commercial areas. Route was derived from
20		WHITE RD	LASI SIKELI	(460M)	Council 30th Nov 2007
				(400101)	those roads servicing
					commercial areas.
25		YALLAROI ROCKEY DAM RD	WARIALDA RD	BOGGABILLA RD	
			(MR63)		
25		YALLAROI TO COUNTY	COUNTY	WARIALDA	
		BOUNDARY RD	BOUNDARY RD vernment Area - INVE	GOONDIWINDI RD	
Type	Road No.	Approved Road	Starting Point	Finishing Point	Conditions
Type 25	Noau No.	Road Name/Locality (Road	Road Name/Locality	Road Name/Locality	Conditions
23		No./ also or previously known	(Road No./ also or	(Road No./ also or	
		as Road Name)	previously known as	previously known as	
			Road	Road Name)/Locality	
			Name)/Locality		
25		ARRAWATTA RD	BYRON STATION	ARRAWATTA	No travel permitted
			LA	PROPERTY	7:30-9:00am and 3:30-
25		ARTHUR ST	OLIVER ST	ENTRANCE (6km) BYRON ST	5:00pm on school days.
20		ARTHUR ST	OLIVER 31	DIKUNSI	No travel permitted during school bus
					hours. A maximum
					speed limit of 40km/h
					applies.
25		ASHFORD WALLANGRA RD	INVERELL	FRAZER ST	
			YETMAN RD		
25		DI HE MODDY DD	(MR187)	INIVEDELLI (CMVDID	
25		BLUE NOBBY RD	WARIALDA RD	INVERELL/GWYDIR SHIRE BOUNDARY AT	
				OTTLEY CREEK	
25		BRISSETT ST	EVANS ST	ASHFORD RD	
				(MR137)	
25		BRISSETT ST	SWANBROOK RD	KILLEAN ST	
25		BYRON STATION LA	ARRAWATTA RD	ASHFORD RD	No travel permitted
				(MR137)	7:30-9:00am and 3:30-
0.5		OALIDDELL OT	LIENDE BOOM OF	04074111 00011 00	5:00pm on school days.
25 25		CAMPBELL ST CAPTAIN COOK DR	HENDERSON ST CAMPBELL ST	CAPTAIN COOK DR VIVIAN ST	
25		CAPTAIN COOK DRIVE	VIVIAN STREET	LAWRENCE STREET	
25		CHESTER ST	GWYDIR HWY	MANSFIELD ST	No travel permitted
2.5		O'ILSTER ST	(HW12)	INTRICED ST	during school bus
					hours. A maximum
					speed limit of 40km/h
					applies.
25		COALMINE RD	INVERELL	GOBERTS RD (SR74)	
			BONSHAW RD		
25		COLLEVELANE	(MR137)	0.47/14.54.57	
25		COLLEYS LANE	WOODSTOCK RD	0.47KM EAST	

25	COOLATAI RD	INVERELL ROCKY DAM RD (MR187)	TAMWORTH YETMAN RD (MR63)	
25	DELLINGRA ASHFORD RD	INVERELL/ROCKY DAM RD	WILLOWIE RD	
25	DELUNGRA ASHFORD RD	GWYDIR HWY (HW12)	MR187 (INVERELL ROCKY DAM RD) INTERSECTION AT GRAMMAN [
25	DODDS LA	GWYDIR HWY (MR12)	ELSMORE PARADISE RD	
25	EDWARD ST	RING ST	AMPOL PETROLEUM AND SHELL DISTRIBUTOR AT INVERELL 800M	
25	ELSMORE PARADISE RD	DODDS LA	NEWSTEAD SOUTH RD	
25	EVANS ST	MANSFIELD ST	SWAN BROOK RD	No travel permitted during school bus hours. A maximum speed limit of 40km/h applies.
25	FRAZER ST	ASHFORD WALLANGRA RD	INVERELL ST	
25	GLENSK RD	DELUNGRA RD	GWYDIR SHIRE COUNCIL BDY 13.06KM	No travel permitted 7:30-9:00am and 3:30-5:00pm on school days.
25	GOBERTS RD	COALMINE RD	ASHFORD POWER STATION 7.44KM	
25	HENDERSON ST	OTHO ST (HW12)	CAMPBELL ST	
25	INVERELL ST	FRAZER ST	DUFF ST (MR137)	
25	JARDINES RD	GWYDIR HWY (HW12)	BANNOCKBURN RD (MR187)	
25	LAWRENCE STREET	CAPTAIN COOK DRIVE	SWEANEY STREET	
25	MACINTYRE STATION RD	ASHFORD RD	END OF ROAD, 860M WEST	
25	MANSFIELD ST	BYRON ST (MR137)	GLEN INNES RD (MR12)	
25	MANSFIELD ST	SWEANEY ST	BYRON ST (MR137)	
25	MILKOMI RD	BLUE NOBBY RD	NORTH STAR RD	
25	NORTH STAR RD	WARIALDA RD	INVERELL/GWYDIR SHIRE BOUNDARY AT OTTLEY CREEK	
25	NULLAMANNA RD	ASHFORD RD (MR137)	NULLAMANNA STATION PROPERTY ENTRANCE (16.5 km)	No travel permitted 7:30-9:00am and 3:30-5:00pm on school days.
25	NULLAMANNA RD	NULLAMANNA STATION, 16.32KM NORTH OF ASHFORD RD	MARYLAND, 33.86KM NORTH OF ASHFORD RD	No travel permitted 7:30-8:30am and 3:30-5:00pm on school days.
25	OLIVER ST	WOOD ST	ARTHUR ST	No travel permitted during school bus hours. A maximum speed limit of 40km/h applies.
25	RING ST	ASHFORD RD (MR137)	BANNOCKBURN RD (MR187)	
25	RUNNYMEDE DR	SWANBROOK RD	GWYDIR HWY (MR12)	No travel permitted during school bus

					hours.
25		SWANBROOK RD	ROSS ST	ASHFORD RD (MR137)	
25		SWANBROOK RD	ROSS ST	RUNNYMEDE DR	No travel permitted during school bus hours. A maximum speed limit of 40km/h applies.
25		SWEANEY ST	MANSFIELD ST	VIVIAN ST	
25		VIVIAN ST	CAPTAIN COOK DR	BYRON ST (MR137) [S	WEANEY ST]
25		WATERLOO RD	WOODSTOCK RD	2.59KM EAST	
25		WILLOWIE RD	GRAMAN RD	END OF ROAD, 3.28KN	1 NORTH
25		WOOD ST	BYRON ST	OLIVER ST	No travel permitted during school bus hours. A maximum speed limit of 40km/h applies.
25		WOODSTOCK RD	GWYDIR HIGHWAY	BILLABONG RD	
25		WOODSTOCK RD	BILLABONG RD	WATERLOO RD	Vehicle escort required
25		YETMAN WEST RD	BRUXNER HIGHWAY	NORTH STAR RD	
		Local Go	overnment Area - KEN	IPSEY	
Type I	Road No.	Approved Road	Starting Point	Finishing Point	Conditions
25		AKUBRA PL	SOUTH ST	END	
25		BORAL LA	CRESCENT HEAD RD (MR7737)	EAST ST	
25		COLLOMBATTI RD	TANBAN RD	PACIFIC HWY (HW10)	
25		EAST ST	BORAL LA	BORAL TIMBERS (80m)	
25		FISHERMANS REACH RD	MARINE PDE	SERRATTA LA	Travel permitted between 9:00am- 3:00pm, excluding school holidays.
25		GOWINGS HILL RD	LIKA DR	WEST ST	
25		KEMP ST	SALEYARDS RD	SALEYARDS RD	Kemp St is approved only to access the B-Double turning loop at the Saleyards Rd intersection.
25		KEMPS ACCESS RD	COLLOMBATTI RD	QUARRY RD	
25		KUNDABUNG RD	PACIFIC HWY (HW10)	MURPHYS LANE (750m)	
25		LIKA DR	GOWINGS HILL RD		
25		MARINE PDE	OCEAN ST (MR7740)	FISHERMANS REACH RD	Travel permitted between 9:00am-3:00pm, excluding school holidays.
25		NANCE ST	QUEEN ST	SOUTH ST	
25		NORTH ST	SECOND LA	RIVER ST (MR75)	
25		QUARRY RD	KEMPS ACCESS RD	FULLERS MILL	
25		QUEEN ST	SOUTH ST	AUSTRALIA POST DEPOT ADJACENT TO NANCE ST	

25		SALEYARDS RD	NORTH ST	KEMPSEY	
		0.11/2070.01/20	20151105	SALEYARDS (590M)	
25		SANDSTOCK RD	SOUTH ST	END	
25		SECOND LA	PACIFIC HWY (HW10)	INTERSECTION OF KEMP AND SALEYARDS RD	For travel to saleyards, right turn into Saleyards Rd is not permitted. B-Doubles must cross the intersection and use the B-Double turning loop. For travel from the saleyards, left turn is permitted from Saleyards Rd to Second Lane.
25		SERRATTA LA	FISHERMANS	END	Travel permitted
			REACH RD		between 9:00am- 3:00pm, excluding school holidays.
25		SOUTH ST	WEST ST	PACIFIC HWY (HW10)	
25		TANBAN RD 570M	COLLOMBATTI RD	SEVEN HILLS RD	
25		UPPER SMITHS CREEK RD	PACIFIC HWY (HW10)	KEHANS RD	
25		WEST ST	MIDDLETON ST	SOUTH ST	
25		WOOLFORD CRES	NANCE ST	ENTIRE LENGTH	
25		YARRABEE RD	PACIFIC HWY (HW10)	ENTIRE LENGTH (APPROX DISTANCE 490M)	
_	D 111		vernment Area - LISI		2 1141
Туре	Road No.	Approved Road	Starting Point	Finishing Point	Conditions
25		BROADWATER RD	LISMORE LG BOUNDARY AT BROADWATER BRIDGE	GOLLAN'S PROPERTY AT 395 BROADWATER RD APPROX 5.7KM	
25		CANIABA RD	THREE CHAIN RD	100M N OF CASINO ST	
25		ELLIOTT RD	UNION ST (MT16)	WILSON ST	
25		HABIB DR	KRAUSS AVE	THREE CHAIN RD	
25		KRAUSS AVE		HABIB DR	
25		RIFLE RANGE RD	LISMORE KYOGLE RD (MR544)	HURFORDS ENTRY / EXIT 600M	
25		SNOW ST	UNION ST (HW16)	ENTIRE LENGTH	
25		THREE CHAIN RD	CANIABA RD	UNION ST BRUXNER HIGHWAY(HW16)	
25		UNION ST	CASINO ST (MR544)	ELLIOT ST (HW16)	
25		EAST STREET	THREE CHAIN RD	SNOW ST	
25		WILSON ST	ELLIOTT RD	RAILWAY RD [KYOGLE ST]	
25		WILSON ST	RAILWAY LEVEL CROSSING	TERANAIA RD (MR142)	1.16KM
			nent Area - LIVERPO		
	Road No.	Approved Road	Starting Point	Finishing Point	Conditions
25		ALFORD ST	WERRIS CREEK RD	GLENBROOK ROAD (300m)	
25				BORAH CREEK ROAD	,

	T= :====:::	I	T	I
25	BARTONS LA	BUNDELLA ROAD	YARRAMAN STREET (6.15KM)	
25	BLACKVILLE RD	LITTLE JACKS CREEK RD	BLACK CREEK RD	
25	BLACKVILLE RD	WILLOW TREE MERRIWA RD (MR358)	BND WITH QUIRINDI SHIRE	
25	BORAH CREEK RD	ALLNUTT ST	TOWN LIMITS (700M)	
25	BUNDELLA RD	PINE RIDGE	KAMILAROI HIGHWAY (HW29)	
25	CATTLE CREEK RD	BLACKVILLE RD	PHILLIPS CREEK RD	
25	CENTRE ST	CROSS ST	FAIRBURN ST	
25	COLLARENE ST	NOWLAND ST	CROMARTY ST	
25	COLLARENE ST	CROMARTY ST	MUNRO ST	Northbound travel only. B-Double Area - That B-Double transport operators be advised that: (1) It is their responsibility as the driver of the B-Double transport to satisfy themselves that the proposed route is suitable for use under the existing conditions
25	CORBOULD ST	MUNRO ST	CROMARTY ST	Southbound travel only. B-Double Area - That B-Double transport operators be advised that: (1) It is their responsibility as the driver of the B-Double transport to satisfy themselves that the proposed route is suitable for use under the exisitng conditions
25	CROMARTY ST	CORBOULD ST	COLLARENE ST	Eastbound travel only. B-Double Area - That B-Double transport operators be advised that: (1) It is their responsibility as the driver of the B-Double transport to satisfy themselves that the proposed route is suitable for use under the exisitng conditions
25	CROSS ST	CENTRE ST	HAWKER ST (MR130)	J
25	DAVIES ST	HENRY ST	SALEYARDS 630M	
25	DAVIS ST	GLENBROOK ROAD	DAVIS ST - WERRIS CREEK ROAD (270m)	
25	DIMBY LA	ONELLE STREET	BUNDELLA RD 10.14KM	
25	DUKE ST	NELSON ST [KAMILAROI HWY (HW29)]	RUSSEL ST	
25	ELIZABETH ST	MARIA ST (MR126)	MARTYN ST	

	T	1		1
25	FAIRBURN ST	CENTRE ST	HAWKER ST (MR130) 180M	
25	FITZROY ST	KAMILAROI HWY (HW29)	Near ROBEY ST (920M)	
25	HENRY ST	DEWHURST ST	ALONG DAVIES ST TO QUIRINDI SALEYARDS 450M	
25	INDUSTRIAL DR	SOUTH STREET	INDUSTRIAL DRIVE (360m)	
25	LITTLE JACKS CREEK RD	MERRIWA WILLOW TREE RD (MR358)	END OF CARRIAGEWAY	
25	MARTYN ST	NEW ENGLAND HWY (HW9)	ELIZABETH ST	
25	MCDONALDS CREEK RD	BLACKVILLE RD	PHILLIPS CREEK RD [(GLASSTON RD]
25	MUNRO ST	COLLARENE ST	CORBOULD ST	Westbound travel only. B-Double Area - That B-Double transport operators be advised that: (1) It is their responsibility as the driver of the B-Double transport to satisfy themselves that the proposed route is suitable for use under the conditions existing
25	NOWLAND RD	HAWKER ST (MR130)	ALLNUT ST	and consumering
25	NOWLAND ST	STATION ST	COLLARENE ST	
25	PARKS ST	SINGLE STREET	WERRISTON RD 180M	
25	PREMER ST	ELLERSLIE STREET	PREMER AVENUE (1KM)	
25	PRYOR ST	STATION STREET	DAVIES STREET	
25	RUSSELL ST	WERRIS CREEK RD (SINGLE STREET)	RUSSELL STREET (BACK WERRIS CREEK RD) 400m	
25	RUSSELL ST	WALLABADAH- QUIRINDI RD	DUKE ST 850M	
25	SILO RD	GAP ROAD	WERRIS CREEK SILO ROAD (950M)	
25	SOUTH ST	KAMILAROI HWY (HW29)	END OF SOUTH STREET (240M)	
25	STEELE ST	DARBY ROAD	STEELE STREET END (1.1km)	
25	STOCK ROUTE RD	RUSSELL STREET	BACK WERRIS CREEK ROAD 5.39KM	
25	TAYLORS LA	KAMILAROI HWY (MR29)	HAWKER ST (MR130)	
25	WARRAH CREEK RD	WILLOW TREE MERRIWA RD (MR358)	PATTAWEENA HIGHLANDS PROPERTY ACCESS (13.8 km)	
25	WERRISTON RD	DEEKS ROAD	WERRIS CREEK TIP ROAD (800M)	
25	WILLIEWARINA RD	BUNDELLA ROAD	NEAR CAROONA (11.5km)	

		T	T	1	T
25		YOUNG ST	ALLNUTT ST	SEVEN CREEKS	
				ROAD (1.26KM)	
_	1=		ernment Area - NAMI		T
Туре	Road No.	Approved Road	Starting Point	Finishing Point	Conditions
25		BINGALONG WAY	YARRAWONGA ST	YARRAWONGA ST	
25		GUMMA CL		END GUMMA CL	
25		KYLIE ST	YARRAWONGA ST	BINGALONG WAY	
25		UPPER WARRELL CREEK RD	YARRAWONGA ST	PACIFIC HWY (HW10)	
25		YARRAWONGA ST	UPPER WARRELL CREEK RD	KYLIE ST	
		Local Government	Area - PORT MACQU	ARIE-HASTINGS	
Type	Road No.	Approved Road	Starting Point	Finishing Point	Conditions
25		BAGO RD	PACIFIC HWY (HW10)	MILLIGANS RD	
25		BAGO ST	KINGS CREEK RD	CAMERON ST	
25		BELAH RD	BLACKBUTT RD	JINDALEE RD	No travel permitted 7:00-9:00am and 4:00-6:00pm.
25		BLACKBUTT DR	CAMERON ST	OXLEY HWY (HW11)	
25		BLACKBUTT RD	LAKE RD	BELAH RD	No travel permitted 7:00-9:00am and 4:00-6:00pm.
25		BOLWARRA RD	BLACKBUTT RD	JAMBALI RD	No travel permitted 7:00-9:00am and 4:00-6:00pm.
25		CAMERON ST	BAGO ST	BLACKBUTT DR	'
25		CENTRAL RD	LAKE RD	MILTON CCT (SECOND ENTRY)	No travel permitted 7:00-9:00am and 4:00-6:00pm.
25		COMMERCE ST	KINGS CREEK RD	NO 42 COMMERCE ST 30M	Vehicles must enter and exit site (42 Commerce St) in a forward Direction.
25		JAMBALI RD	BELAH RD	BOLWARRA RD	No travel permitted 7:00-9:00am and 4:00-6:00pm.
25		JINDALEE RD	BELAH RD	PEARSONS DEPOT SMALL ROAD 280M	No travel permitted 7:00-9:00am and 4:00-6:00pm.
25		KEW SOUTHBOUND OFF- RAMP	PACIFIC HIGHWAY (HW10)	OCEAN DRIVE	Must enter from Western Street and leave by Riley Street
25		KEW SOUTHBOUND ON- RAMP	OCEAN DR	PACIFIC HIGHWAY (HW10)	Must enter from Western Street and leave by Riley Street
25		KEW NORTHBOUND ON- RAMP	NANCY BIRD WALTON DRIVE	PACIFIC HIGHWAY (HW10)	Must enter from Western Street and leave by Riley Street
25		KEW NORTHBOUND OFF- RAMP	PACIFIC HIGHWAY (HW10)	NANCY BIRD WALTON DRIVE	
25		KINGFISHER ROAD	OXLEY HIGHWAY	END OF ROAD - 700M - ENTRANCE TO WASTE MANAGEMENT FACILITY	Travel permitted Monday to Friday, 9am - 3pm, 40 km/h speed limit.
23		KINGS CREEK RD	COMMERCE ST	BAGO ST	

25		LAKE RD	OXLEY HWY	CENTRAL RD	No travel permitted
			(HW11)		7:00-9:00am and 4:00-
					6:00pm.
25		LAKE RD	OCEAN DR	CENTRAL RD	For use in emergency
					situations only when
					directed by the RTA, Police or Port
					Macquarie Hastings
					Council. Left turn into
					Blackbutt Road not
					permitted. Travel not
					permitted 7:00-9:00am
					and 4:00-6:00pm.
25		MILLIGANS RD	BAGO RD	BULLS GROUND	
				STATE FOREST (11.6	
25		MILTON CCT	LAKE RD	KM) LAKE RD [CENTRAL	No travel permitted
25		WILLION CCT	[CENTRAL RD]	RD]	7:00-9:00am and 4:00-
			[OLIVITORE RD]	[KD]	6:00pm.
25		NANCY BIRD WALTON	SOUTHERN	NORTHERN	,
		DRIVE	INTERSECTION	INTERSECTION WITH	
			WITH PACIFIC	PACIFIC HIGHWAY	
			HIGHWAY OFF	ON RAMP	
25		OCEAN DRIVE	RAMP PACIFIC HIGHWAY	NANCY BIRD	
23		OCEAN DRIVE	SOUTHBOUND	WALTON DRIVE	
			ON/OFF RAMP	WALTON BRIVE	
25		RANDELL ST	OXLEY HWY	ROCKS FERRY RD	
			(HW11)		
23		ROCKS FERRY RD	RANDELL ST	100M EAST OF	
25		SANCROX RD	PACIFIC HWY	RANDELL ST	
25		SANCRUX RD	(HW10)	SANCROX QUARRY RD (APPROX 300M)	
		Local Governm	nent Area - RICHMON		
Type	Road No.	Approved Road	Starting Point	Finishing Point	Conditions
25		BAILEY ST	RAPPVILLE RD	MURRAY ST	
25		BENNS RD	BRUXNER HWY	EASTERN RURAL (TRU	JCK ENTRY RRN 535)
				5.6KM	
25		BROADWATER BRIDGE RD	PACIFIC HWY	BROADWATER RD	
25		DLICDVC FLAT DD	(HW10)		CANAMIT (DDM 330)
25		BUSBYS FLAT RD	MONGOGARIE RD	BULMER AND SMITH S 3.1KM	SAVVIVIILL (RRIV 230)
23		CASSINO DR	JOHNSTON ST	IRVING DR	
			(BRUXNER		
		2.20.000	HIGHWAY HW16)		17.0 (07.0)
25		DARGAVILLE DR	REYNOLDS RD	NAMMOONA SALEYAR	RDS (970m)
25		DYRAABA ST	SUMMERLAND	EAST ST	All entry and exit into
20			WAY (MR83)		Dyraaba St must be
			, ,		from West St.
25		EAST ST	JOHNSTON ST	DYRAABA ST	
			(BRUXNER HWY		
25		LIICKEN CT	HW16)	DDATT CT	
25 25		HICKEY ST IRVING DR	JOHNSTON ST	PRATT ST TOMKI DR	
25		MONGOGARIE RD	CASSINO DR SUMMERLAND	BUSBYS FLAT RD (EAS	L STFRN
23		MONOGONINE IND	WAY	INTERSECTION)	♥ 1 = 1 (1)
25		MURRAY ST	BAILEY ST	RAILWAY CROSSING	
		Ī		RD	ĺ
				עא	

25		MYRTLE CREEK RD	WYAN RD	RICHMOND / COPMAN	HURST SHIRE 600M
0.5		NAME ADALL OF	DAII.141417	140/441 DD	T
25		NANDABAH ST	RAILWAY	WYAN RD	
٥٢			CROSSING RD	DICHARDS TIMBED MI	11 (2 (1)
25		OLD TENTERFIELD RD	WYAN RD	RICHARDS TIMBER MI	LL (3.6KM)
25		PRATT ST	HICKEY ST	WALKER ST	
25		RAILWAY CROSSING RD	MURRAY ST	NANDABAH ST	
25		RAPPVILLE RD	SUMMERLAND	BAILEY ST	
2.5		IVAL I VILLE NO	WAY	DAILLI 31	
25		REYNOLDS RD	SUMMERLAND	RIVERINA STOCKFEEI	DS (2.1km)
			WAY (MR83)		,
25		TOMKI DR	IRVING DR	CASSINO DR	
25		WALKER ST	DYRAABA ST	DEAN ST	Left hand turns are not
					permitted from Walker
					St into Dyraaba St.
25		WALKER ST	PRATT ST	JOHNSTON ST	
25		WYAN RD		MYRTLE CREEK RD	
			RD	TI DECICALA	
_	.		ent Area - TAMWORT		
, ,	Road No.	Approved Road	Starting Point	Finishing Point	Conditions
25		ANSON ST	PLAIN STREET	LOCKHEED STREET (360m)	All of the Taminda Industrial Estate
25		APPLEBY LA	OXLEY HWY	SILVERWATER	
			(HW11)	PROPERTY AT	
				TANGARATTA 4.52KM	
25		ARMSTRONG ST	GODDARD LA	END OF SEAL 300M	
25		ARMSTRONG ST	PHOENIX ST	END OF SEAL 120M	
25		ARMSTRONG ST	120M FROM PHOENIX ST	300M FROM GODDARD LA	
25		AVRO ST	JEWRY ST	BARNES ST 680M	All of the Taminda
25		BANOON ROAD	Borah Vale Road	3.6km north (former	Industrial Estate
20		BANOON ROAD	Duran vale Ruau	Barraba Council	
				Boundary)	
				Dodridary)	
25		BARNES ST	SHOWGROUND	BELMORE ST	All of the Taminda
2.5		DAINES ST	RD	DELINORE 31	Industrial Estate
25		BARNES ST	BELMORE ST	CROWN ST	madellar Estate
25		BASIL BROWN DR	NEW WINTON RD	RENTELL ST	
25		BASS ST	OXLEY HWY	HUME ST	
			(HW11)		
25		BASS ST	GOONAN STREET	OXLEY HIGHWAY	All of the Taminda
				(HW11) 710KM	Industrial Estate
25		BEAUFORT ST	TAMINDA	LOCKHEAD STREET	All of the Taminda
			INDUSTRIAL	(430M)	Industrial Estate
0.5		DELMODE CT	ESTATE	COUTLITO END	
25		BELMORE ST	BARNES ST	SOUTH TO END	All of the Tarretical
25		BELMORE ST	JEWRY ST	BARNES ST	All of the Taminda Industrial Estate
25		BELMORE ST	OXLEY HWY (HW11)	WILLIAM ST	
25		BORAH CROSSING ROAD	CORELLA ROAD	RANGARI ROAD	
		2310111 31(000)110 (10)(0)	JONELLINIOND	(MR357)	
25		BORAH ROAD	RANGARI ROAD	HOBDEN ROAD	
			(MR357)		
25		BURGMANNS LANE	NEW ENGLAND	WERRIS CREEK RD	
		•	•	•	

			HIGHWAY (HW9)	(MR130)	
25			GOONAN ST	OXLEY HIGHWAY	All of the Taminda
				(HW11) 630M	Industrial Estate
25	C		OXLEY HWY (HW11)	HUME ST	
25	C		RANGARI ROAD (MR357)	MILLIWINDI LANE	
25	C	RAWFORD ST	NEW ENGLAND HWY (HW9)	END 470M	
25	С		JEWRY ST	OXLEY HWY (HW 11)	Gazettal notice in 13/04/2007 and 11/05/2007
25		ENISON ST	BRIDGE ST (HW11)	PLAIN ST	
25	E	AST WEST PL	HINKLER RD	DAMPIER ST	
25	E		BRIDGE ST / OXLEY HWY (HW11)	PLAIN ST	
23			NEW ENGLAND HWY (HW9)	(20 m) TO THE 24HR SHELL SERVICE STATION ENTRANCE	
25	G		TAMWORTH YETMAN RD (MR63)	ATTUNGA LIME MINE (1.5 km)	
25	C	SIDLEY LA	WALLAMORE RD	RED LEA CHICKEN FARM, 1.07 KM TO THE WEST	
25	C		OXLEY HIGHWAY (HW11)	WALLAMORE RD 1.42KM	
25	C		WALLAMORE STREET	OXLEY HWY (HW11) 1.44KM	
25	C	GOONAN ST	DAMPIER ST	BASS ST	All of the Taminda Industrial Estate
25	C	GUNNEDAH RD	HINKLER ST	OXLEY HWY (HW11)	
25	0	GUNNEDAH RD	HINKLER ST	SHOWGROUND RD	All of the Taminda Industrial Estate
25	F	IARGRAVE ST	MACINTOSH ST	ENTIRE LENGTH (250m)	
25	F		BRIDGE ST (OXLEY HWY)	NORTH TO END OF HERCULES ST	
25	F		MCDONALD STREET	RUSHES CREEK ROAD (RR7711)	
25	F	IINKLER RD	DAMPIER ST	ENTIRE LENGTH (approx 1 km)	
25			GUNNEDAH RD	END OF ROAD	
25	F	IOBDEN ROAD	BORAH ROAD	LONGARM ROAD	
25	F		TAMINDA INDUSTRIAL ESTATE (AVRO ST)	BELMORE ST (240M)	All of the Taminda Industrial Estate
25	F	IUME ST	BASS STREET	DAMPIER STREET 720M	All of the Taminda Industrial Estate
25	F		COOK ST	DAMPIER ST	
25	- 11		OXLEY HWY (HW11)	OUT ST	
25	J	EWRY ST	PEEL ST (MR 63)	DAMPIER ST	Gazettal notice in 13/04/2007 and 11/05/2007

		T	T	T
25	KEEPIT DAM RD	RUSHES CREEK	TAMWORTH	
		RD (RR 7711)	REGIONAL AND	
			GUNNEDAH SHIRE	
			COUNCIL BOUNDARY	
25	KINGSFORD SMITH ST	WALLAMORE	DAMPIER STREET	All of the Taminda
		ROAD	(380M)	Industrial Estate
25	KLORI ROAD	TAMWORTH ROAD	SOMERTON ROAD	
	TEOTH NOVE	(MR63)	COMERT ON TONE	
25	LOCKHEED ST	JEWRY ST	BARNES ST (660m)	All of the Taminda
	EGGINITEES OF	JEWINI OI	Driving or (occin)	Industrial Estate
25	LONGARM ROAD	3.6KM NORTH OF	GUNNEDAH SHIRE	maddia Estato
20	EGIVO/IIIIVI ITO/IB	BORAH VALE	BOUNDARY.	
		ROAD (FORMER	DOOND/IICT.	
		BARRABA		
		BOUNDARY)		
25	MACINTOSH ST	ENTIRE LENGTH	GUNNEDAH RD	
	W. Convi Gori Gi	[HARGRAVE ST]	OOTHILED/HTTE	
		330M		
25	MACQUARIE ST	MARIUS ST	PELL ST (MR63)	
25	MCDONALD STREET	RANGARI ROAD	HIGGINS STREET	
20	WIODOWNED STREET	(MR357)	THOUNG OTHER	
25	MARIUS ST	BRISBANE ST [VIA	MACQUARIE ST 280M	
		STATE]		
25	MARIUS ST	MANILLA RD /	OCONNELL ST	
20		PEEL ST (MR63)	000111122201	
23	MIDDLEBROOK RD	NEW ENGLAND	GOONOO GOONOO	Not to be used during
2.5	WIDDLEBROOK RD	HWY (HW9)	STATION CATTLE	periods of wet weather.
		(11007)	YARDS (APPROX	Tamworth Regional
			14KM)	Council to be notified
			14KWI)	prior to proposed use
				regarding accessibility.
25	MILLIWINDI LANE	CORELLA ROAD	"WAHROONGA"	regarding decessionity.
20	WILLIAM DE LA MAL	OOKELLKKOND	(APPROX 450M	
			SOUTH)	
25	NAMOI RIVER ROAD	TAMWORTH ROAD	STRATHFIELD ROAD	
25	INAMIOI RIVER ROAD	(MR63)	STRATHFIELD ROAD	
25	NEW WINTON RD	OXLEY HWY	BASIL BROWN DR	
2.5	INE W WINT ON RD	(HW11)	DASIL DROWN DR	
25	OUT ST	IN ST	OXLEY HWY (HW11)	
25	PHOENIX ST	GODDARD LA	END OF SEAL - 700M	
25	PLAIN ST	ARVO ST	EBSWORTH ST	
25	PLAIN ST	LOCKHEED ST	AVRO ST	All of the Taminda
23	FLAIN ST	LOCKILLD 31	LANCO 31	Industrial Estate
25	RANGARI ROAD (MR357)	MANILLA Road	GUNNEDAH SHIRE	muusinai Estate
23	RANGARI ROAD (MR337)	(MR63)	BOUNDARY - 6KM	
		(IVIIXO3)	WEST OF MARATHON	
			ROAD	
25	RENTELL ST	BASIL BROWN DR	END	
25 25	SHOWGROUND RD	DAMPIER ST	GUNNEDAH ROAD	All of the Taminda
25		DAIVIFIER ST		Industrial Estate
25	(Westdale Road)	TAMMODILLOOAS	(1.2km)	IIIUUSIIIAI ESIAIE
25	SOMERTON ROAD	TAMWORTH ROAD		
	001711070577	(MR63)	SEAL)	
25	SOUTH STREET	TAMWORTH ROAD		
		(MR63)	ROAD (RIVER	
			STREET)	
25	STRAFFORD STREET/HALLS		BUNGENDORE SPUR	ROAD
	CREEK ROAD	(MR63)		

	_				
25		STRATHFIELD ROAD	NAMOI RIVER ROAD	CROW MOUNTAIN ROAD	
25		WALLAMORE RD	JEWRY ST [DAMPIER ST]	TANGARATTA STOCKFEEDS	
25		WALLAMORE RD	TANGARATTA STOCK FEEDS 700M NORTH OF BOWLERS LANE	GIDLEY SIDING RD (GIDLEY LA) 3.52KM TO THE NORTH	
25		WIRRAWAY ST	BEAUFORT ST	BARNES ST 420M	All of the Taminda Industrial Estate
		Local Gove	rnment Area - TENTI	ERFIELD	
Type	Road No.	Approved Road	Starting Point	Finishing Point	Conditions
25		BANKSIA DRIVE	WESTERN STREET	MELALEUCA CIRCUIT	Must enter from Western Street and leave by Riley Street
25		BOUNDARY RD	MOUNT LINDSAY HWY (MR622)	SALEYARDS ACCESS (670M)	
25		CLIVE ST	ROUSE ST (MR09)	SCOTT ST	
25		CROWN ST	MILES ST	MANNERS ST	
25		DERBY ST	ROUSE ST (MR09)	WESTERN BOUNDARY OF AMPOL SERVICE STATION (7 KNIGHTS)	
25		HYNES BRIDGE RD	PACIFIC HWY (HW10)	NSW / QLD BORDER	
25		MELALEUCA CIRCUIT	BANKSIA DRIVE	RILEY STREET	Must enter from Western Street and leave by Riley Street
25		MANNERS ST	CROWN ST	ROUSE ST (HW9)	
25		MILES ST	ROUSE ST (HW9)	CROWN ST	
25		OLD BALLENDEAN RD	NEW ENGLAND HWY (HW9)	MOUNT LINDESAY HWY (MR622)	
25		PETRE ST	WESTERN BOUNDARY RD	100M EAST OF WESTERN BOUNDARY RD	
25		RILEY ST	WESTERN STREET	MELALEUCA CIRCUIT (228 M)	Must enter from Western Street and leave by Riley Street
25		RILEY ST	WESTERN BOUNDARY RD	250 METRES EAST OF WESTERN BOUNDARY RD	
25		SCOTT ST	CLIVE ST	SOUTHERN BOUNDARY OF SCHIFFMANNS FUEL DEPOT 80M	
25		SIMPSON ST	NEW ENGLAND HWY (MR09)	90m - REAR ENTRANCE TO BP SERVICE STATION	
25		WESTERN BOUNDARY RD	PETRE ST	NEW ENGLAND HWY (HW9)	
			rnment Area - TWEE		
,,	Road No.	Approved Road	Starting Point	Finishing Point	Conditions
25		BUCHANAN ST	PACIFIC HWY [TWEED VALLEY WAY (MR679)]	CSR PTY LTD SITE (520M)	
25		CANE RD	MCLEOD ST	PACIFIC HWY [TWEED (MR679)]	VALLEY WAY

25		CHINDERAH BAY DR	WAUGH ST	PACIFIC HWY (HW10)	No travel permitted 8:00-9:30am and 2:30- 4:00pm.
25		CHINDERAH BAY DRIVE	WAUGH ST	WOMMIN BAY RD	1
25		LUNDBERG DR	QUARRY RD	WARDROP VALLEY RD 650M	
25		MACHINERY DR	TIERNEYS PL	MINJUNGBAL DR (MR7733)	
25		MAYFIELD ST	BUCHANAN ST	KAY ST	
25		MCLEOD ST	CANE RD	SUGAR MILL - MCLEOD ST 460m	
25		POTTSVILLE RD	CUDGERA CREEK RD (MR450)	SHACKELLS TRANSPORT DEPOT (3.9km)	
25		QUARRY RD	PALM VALE RD [RESERVE CREEK RD]	2 QUARRY RD	
25		QUARRY RD	TWEED VALLEY WAY (MR679)	RESERVE CREEK RD	
25		RESERVE CREEK RD	PACIFIC HWY [TWEED VALLEY WAY (MR679)]	QUARRY RD (460m)	
25		TIERNEYS PL	MACHINERY DR	CSR PLANT SITE	
25		TWEED COAST RD	PACIFIC HWY OFF RAMP SOUTHBOUND	PACIFIC HWY ON RAMP SOUTHBOUND	
25		WAUGH ST	PACIFIC HWY (HW10)	CHINDERAH BAY DR	No travel permitted 8:00-9:30am and 2:30-
					4:00pm.
			vernment Area - UR		
Туре	Road No.	Approved Road	Starting Point	Finishing Point	Conditions
25		Approved Road BERGEN RD	Starting Point WOLLUN WOOLBROOK RD	Finishing Point WALCHA URALLA SHIRE BND	
25 25		Approved Road BERGEN RD KINGSTOWN BENDEMEER RD	Starting Point WOLLUN WOOLBROOK RD TORRYBURN ROAD	Finishing Point WALCHA URALLA SHIRE BND 8.45KM	
25 25 25		Approved Road BERGEN RD KINGSTOWN BENDEMEER RD KINGSTOWN RD	Starting Point WOLLUN WOOLBROOK RD TORRYBURN ROAD TORRYBURN ROAD	Finishing Point WALCHA URALLA SHIRE BND 8.45KM OLD KINGSTOWN ROAD (680M)	
25 25 25 25		Approved Road BERGEN RD KINGSTOWN BENDEMEER RD KINGSTOWN RD KINGSTOWN RD	Starting Point WOLLUN WOOLBROOK RD TORRYBURN ROAD TORRYBURN ROAD BALALA RD / BALALA- BENDEMEER RD	Finishing Point WALCHA URALLA SHIRE BND 8.45KM OLD KINGSTOWN ROAD (680M) 16.5KM	
25 25 25 25 25 25		Approved Road BERGEN RD KINGSTOWN BENDEMEER RD KINGSTOWN RD KINGSTOWN RD SAUMAREZ WAR SERVICE RD	Starting Point WOLLUN WOOLBROOK RD TORRYBURN ROAD TORRYBURN ROAD BALALA RD / BALALA- BENDEMEER RD NEW ENGLAND HWY (MR09)	Finishing Point WALCHA URALLA SHIRE BND 8.45KM OLD KINGSTOWN ROAD (680M) 16.5KM	
25 25 25 25 25 25		Approved Road BERGEN RD KINGSTOWN BENDEMEER RD KINGSTOWN RD KINGSTOWN RD SAUMAREZ WAR SERVICE RD TORRYBURN RD	Starting Point WOLLUN WOOLBROOK RD TORRYBURN ROAD TORRYBURN ROAD BALALA RD / BALALA- BENDEMEER RD NEW ENGLAND HWY (MR09) THUNDERBOLTS WAY	Finishing Point WALCHA URALLA SHIRE BND 8.45KM OLD KINGSTOWN ROAD (680M) 16.5KM 4.6KM E OF HWY TORRYBURN ROAD 35.75KM	
25 25 25 25 25 25		Approved Road BERGEN RD KINGSTOWN BENDEMEER RD KINGSTOWN RD KINGSTOWN RD SAUMAREZ WAR SERVICE RD TORRYBURN RD WOLLUN WOOLBROOK RD	Starting Point WOLLUN WOOLBROOK RD TORRYBURN ROAD TORRYBURN ROAD BALALA RD / BALALA- BENDEMEER RD NEW ENGLAND HWY (MR09) THUNDERBOLTS WAY WOLLUN WALCHA RD [BERGEN RD]	Finishing Point WALCHA URALLA SHIRE BND 8.45KM OLD KINGSTOWN ROAD (680M) 16.5KM 4.6KM E OF HWY TORRYBURN ROAD 35.75KM WALCHA URALLA SHIRE BND	
25 25 25 25 25 25 25		Approved Road BERGEN RD KINGSTOWN BENDEMEER RD KINGSTOWN RD KINGSTOWN RD SAUMAREZ WAR SERVICE RD TORRYBURN RD WOLLUN WOOLBROOK RD	Starting Point WOLLUN WOOLBROOK RD TORRYBURN ROAD TORRYBURN ROAD BALALA RD / BALALA- BENDEMEER RD NEW ENGLAND HWY (MR09) THUNDERBOLTS WAY WOLLUN WALCHA RD [BERGEN RD] vernment Area - WA	Finishing Point WALCHA URALLA SHIRE BND 8.45KM OLD KINGSTOWN ROAD (680M) 16.5KM 4.6KM E OF HWY TORRYBURN ROAD 35.75KM WALCHA URALLA SHIRE BND LCHA	Conditions
25 25 25 25 25 25 25 7ype	Road No.	Approved Road BERGEN RD KINGSTOWN BENDEMEER RD KINGSTOWN RD KINGSTOWN RD SAUMAREZ WAR SERVICE RD TORRYBURN RD WOLLUN WOOLBROOK RD Local Go Approved Road	Starting Point WOLLUN WOOLBROOK RD TORRYBURN ROAD TORRYBURN ROAD BALALA RD / BALALA- BENDEMEER RD NEW ENGLAND HWY (MR09) THUNDERBOLTS WAY WOLLUN WALCHA RD [BERGEN RD] vernment Area - WA Starting Point	Finishing Point WALCHA URALLA SHIRE BND 8.45KM OLD KINGSTOWN ROAD (680M) 16.5KM 4.6KM E OF HWY TORRYBURN ROAD 35.75KM WALCHA URALLA SHIRE BND LCHA Finishing Point	
25 25 25 25 25 25 25 25 25 25 25 25 25	Road No.	Approved Road BERGEN RD KINGSTOWN BENDEMEER RD KINGSTOWN RD KINGSTOWN RD SAUMAREZ WAR SERVICE RD TORRYBURN RD WOLLUN WOOLBROOK RD Local Go Approved Road BERGEN RD	Starting Point WOLLUN WOOLBROOK RD TORRYBURN ROAD TORRYBURN ROAD BALALA RD / BALALA- BENDEMEER RD NEW ENGLAND HWY (MR09) THUNDERBOLTS WAY WOLLUN WALCHA RD [BERGEN RD] vernment Area - WA Starting Point THUNDERBOLTS WAY (MR73)	Finishing Point WALCHA URALLA SHIRE BND 8.45KM OLD KINGSTOWN ROAD (680M) 16.5KM 4.6KM E OF HWY TORRYBURN ROAD 35.75KM WALCHA URALLA SHIRE BND CCHA Finishing Point WALCHA URALLA SHIRE BND	Conditions
25 25 25 25 25 25 25 25 25 25 25 25 25 2	Road No.	Approved Road BERGEN RD KINGSTOWN BENDEMEER RD KINGSTOWN RD KINGSTOWN RD SAUMAREZ WAR SERVICE RD TORRYBURN RD WOLLUN WOOLBROOK RD Local Go Approved Road BERGEN RD DAREJEEING RD	Starting Point WOLLUN WOOLBROOK RD TORRYBURN ROAD TORRYBURN ROAD BALALA RD / BALALA- BENDEMEER RD NEW ENGLAND HWY (MR09) THUNDERBOLTS WAY WOLLUN WALCHA RD [BERGEN RD] vernment Area - WA Starting Point THUNDERBOLTS WAY (MR73) SALEYARDS RD	Finishing Point WALCHA URALLA SHIRE BND 8.45KM OLD KINGSTOWN ROAD (680M) 16.5KM 4.6KM E OF HWY TORRYBURN ROAD 35.75KM WALCHA URALLA SHIRE BND LCHA Finishing Point WALCHA URALLA SHIRE BND THUNDERBOLTS WAY (MR73)	Conditions
25 25 25 25 25 25 25 25 25 25 25 25 25 2	Road No.	Approved Road BERGEN RD KINGSTOWN BENDEMEER RD KINGSTOWN RD KINGSTOWN RD SAUMAREZ WAR SERVICE RD TORRYBURN RD WOLLUN WOOLBROOK RD Local Go Approved Road BERGEN RD DAREJEEING RD EMU CREEK RD	Starting Point WOLLUN WOOLBROOK RD TORRYBURN ROAD TORRYBURN ROAD BALALA RD / BALALA- BENDEMEER RD NEW ENGLAND HWY (MR09) THUNDERBOLTS WAY WOLLUN WALCHA RD [BERGEN RD] vernment Area - WA Starting Point THUNDERBOLTS WAY (MR73) SALEYARDS RD	Finishing Point WALCHA URALLA SHIRE BND 8.45KM OLD KINGSTOWN ROAD (680M) 16.5KM 4.6KM E OF HWY TORRYBURN ROAD 35.75KM WALCHA URALLA SHIRE BND LCHA Finishing Point WALCHA URALLA SHIRE BND THUNDERBOLTS WAY (MR73) FENNING TIMBERS 380M	Conditions
25 25 25 25 25 25 25 25 25 25 25 25 25 2	Road No.	Approved Road BERGEN RD KINGSTOWN BENDEMEER RD KINGSTOWN RD KINGSTOWN RD SAUMAREZ WAR SERVICE RD TORRYBURN RD WOLLUN WOOLBROOK RD Local Go Approved Road BERGEN RD DAREJEEING RD	Starting Point WOLLUN WOOLBROOK RD TORRYBURN ROAD TORRYBURN ROAD BALALA RD / BALALA- BENDEMEER RD NEW ENGLAND HWY (MR09) THUNDERBOLTS WAY WOLLUN WALCHA RD [BERGEN RD] vernment Area - WA Starting Point THUNDERBOLTS WAY (MR73) SALEYARDS RD	Finishing Point WALCHA URALLA SHIRE BND 8.45KM OLD KINGSTOWN ROAD (680M) 16.5KM 4.6KM E OF HWY TORRYBURN ROAD 35.75KM WALCHA URALLA SHIRE BND LCHA Finishing Point WALCHA URALLA SHIRE BND THUNDERBOLTS WAY (MR73) FENNING TIMBERS	Conditions

25	KANGAROO FLAT RD	OXLEY HWY (HW11)	MOUNTAIN VIEW APPROX 26KM	
25	MANDALOO RD	ST LEONARDS CREEK RD	"SALLYWOOD" (800m)	
25	MIDDLE ST	FITZROY ST / OXLEY HWY (HW11)	JAMISON ST	
25	NINE MILE CHURCH RD	BACKENDALE RD	END	
25	NORTH ST	THUNDERBOLTS WAY	End (1.62km)	
25	NUNDLE RD	RUBYS NOB RD	TOPDALE RD (MR7718)	
25	NUNDLE RD	RUBYS NOB RD	WALCHA NUNDLE SHIRE BND	
25	OHIO ST	JAMIESON ST	TOWN LIMIT (500m)	
25	PAKINGTON ST	JAMESON ST	PLUMTREE ST	
25	RUBYS NOB RD	NUNDLE RD	TUGGALO STATE FOREST 7.25KM	
25	SALEYARDS RD	DAREJEEING RD	OXLEY HWY (HW11)	
25	TIA FALLS RD	OXLEY HWY (HW11)	OLD WOOMBI APPROX 4KM	
25	TOWERS ST	OXLEY HWY (HW11)	TOWERS ST / END OF ROAD 100M N OF NORTH ST	
25	WOLLUN RD	OXLEY HWY (HW11)	WALCHA URALLA SHIF	RE BND

THIS PAGE HAS BEEN INTENTIONALLY LEFT BLANK

APPENDIX 1 Part 4 –NSW Hunter Region 25 M B-Double Routes

	K I A Hui		te Co-ordinator Contac	t: P (02) 49240341 F (02) 4924	
		State Routes	Rav Map References - 11,12,13,18,19,26		
Туре	Road No.	Approved Road	Starting Point	Finishing Point	Conditions
25	104	Adelaide Street, Raymond Terrace (part of MR104 B- Double route from Metford Road, East Maitland to Nelson Bay Road, Salt Ash	William Bailey Street (MR104)	Richardson Road (MR104)	
25	504	Avoca Drive, Erina to Kincumber	The Entrance Road (HW30 - Central Coast Highway), Erina	Bungoona Street, Kincumber	
25	220	Awaba Road, Toronto to Freemans Waterhole	Cary Street (MR217), Toronto	Freemans Waterhole	
25	220	Branxton to Cessnock Road - via Clift Street, Dinan Street, Bridge Street, Cessnock Road, Branxton Road, Main Road, Orient Street and Allandale Road	New England Highway (HW9), Branxton	Wollombi Road (MR181), Cessnock	
25	302	Cabbage Tree Road, Tomago to Williamtown (connects to Pacific Highway at Tomago via Tomago Road)	Tomago Road (MR302), Tomago	Nelson Bay Road (MR108), Williamtown	
25	30	Central Coast Highway, Kariong to Erina - via old Pacific Highway, Dane Drive, Masons Parade, York Street, Victoria Street, George Street and The Entrance Road	Sydney to Newcastle Freeway (F3), Kariong	Carlton Road, Erina	
25	108	Cormorant Road, Kooragang Island	Tourle Street (MR108)	Teal Street (MR108)	
25	209	Denman to Muswellbrook Road	Golden Highway (HW27), near Denman	New England Highway (HW9), Muswellbrook	
25	82	Donald Street, Broadmeadow to Hamilton (part of MR82 B-Double route from the Sydney to Newcastle Freeway F3, Seahampton to the Pacific Highway	Chatham Road, Broadmeadow	Selma Street, Hamilton	

		HW10, Newcastle West			
25	692	Failford Road then via The Lakes Way, Failford to Tuncurry	Pacific Highway (HW10), Failford	Grey Gum Road, Tuncurry	
25	527	Frederick Street, Glendale	Lake Road (MR217)	Main Road (MR527)	
25	220	Freemans Drive then via Toronto to Branxton Road from south of Freemans Waterhole to Mulbring	Sydney to Newcastle Freeway (F3), Freemans interchange	Lake Road (MR220)	
25	527	George Booth Drive, Buchanan to west of Seahampton	John Renshaw Drive (MR588)	Tasman Mine entrance	
25	527	George Booth Drive, West Wallsend to Edgeworth	Sydney to Newcastle Freeway (F3), West Wallsend	Main Road (MR527), Edgeworth	
25	217	Glendale Drive, Glendale	Lake Road (MR217)	Main Road (MR527),	
25	27	Golden Highway, Dubbo to south of Singleton	Dubbo	New England Highway (HW9), south of Singleton	
25	82	Griffiths Road, Lambton to Broadmeadow (part of MR82 B-Double route from the Sydney to Newcastle Freeway F3, Seahampton to the Pacific Highway HW10, Newcastle West	Lloyd Street, Lambton	Chatham Road, Broadmeadow	
25	316	Hannell Street, Newcastle West to Carrington	Stewart Avenue (Pacific Highway HW10), Newcastle West	Elizabeth Street, Carrington	
25	674	Hillsborough Road, Warners Bay	Macquarie Road (MR527)	Mobil Service Station	
25	316	Industrial Drive, Mayfield West to Carrington	Pacific Highway (HW10), Mayfield West	Elizabeth Street, Carrington	
25	588	John Renshaw Drive, Stanford Merthyr to Beresfield	Mulbring Street (MR588), Kurri Kurri	New England Highway (HW9), Beresfield	
25	195	Kurri Kurri to Maitland Road via Lang Street, Main Road and Cessnock Road	Mitchell Avenue (MR588), Kurri Kurri	New England Highway (HW9), Maitland	

		T-	<u></u>		T
25	195	Leggetts Lane, Mulbring to Pelaw Main	Lake Road (MR220)	Hunter Employment Zone (HEZ) entrance road	
25	527	Macquarie Road, Cardiff to Warners Bay	Main Road (MR223), Cardiff	Hillsborough Road (MR674), Warners Bay	
25	527	Main Road, Cardiff to Edgeworth	Macquarie Road (MR527), Cardiff	George Booth Drive (MR527), Edgeworth	
25	217	Mandalong Road, Morisset (part of MR217 B-Double route from Sydney to Newcastle Freeway F3, Morisset to MR82, Wallsend)	Sydney to Newcastle Freeway (F3)	Wyee Road (MR454)	
25	349	Manns Road, West Gosford	Central Coast Highway (HW30)	Merinee Road	
25	588	Mitchell Avenue, Kurri Kurri	Lang Street (MR195)	Northcote Street (RR7766)	
25	217	Morisset to Toronto Road via Dora Street, Macquarie Street, Wangi Road, Mount Waring Road, Excelsior Parade and Cary Street (part of MR217 B-Double route from Sydney to Newcastle Freeway F3, Morisset to MR82, Wallsend)	Wyee Road, Morisset	Awaba Road (MR220), Toronto	
25	675	Motorway Connection, Doyalson	Sydney to Newcastle Freeway (F3)	Doyalson Interchange	
25	588	Mulbring Street, Stanford Merthyr	Tarro Street (MR588)	John Renshaw Drive (MR588)	
25	108	Nelson Bay Road, Stockton to Anna Bay	Fullerton Street, Stockton	Gan Gan Road, Anna Bay	
25	108	Nelson Bay Road, Nelson Bay to Anna Bay	Salamander Way, Nelson Bay	Gan Gan Road, Anna Bay	Travel is in the direction of listing only (see Port Stephens Drive and Salamander Way listings)
25	9	New England Highway	Pacific Highway (HW10), Hexham	NSW / QLD border, Wallangarra	
25	23	Newcastle Inner City Bypass (Main Road), Jesmond to Sandgate	Newcastle Road (MR82), Jesmond	Sandgate Road (HW23), Sandgate	
25	82	Newcastle Link Road, Seahampton to Wallsend (part of MR82 B-Double route from the Sydney to Newcastle Freeway F3, Seahampton to the Pacific Highway	Sydney to Newcastle Freeway (F3), Seahampton	Thomas Street (MR82), Wallsend	

		HW10, Newcastle West			
25	82	Newcastle Road, Wallsend to Lambton (part of MR82 B- Double route from the Sydney to Newcastle Freeway F3, Seahampton to the Pacific Highway HW10, Newcastle West	Thomas Street (MR82), Wallsend	Lloyd Street, Lambton	
25	10	Pacific Highway, NSW / QLD border to Mayfield West	NSW / QLD border, Tweed Heads	Industrial Drive (MR316), Mayfield West	
25	10	Pacific Highway, Newcastle West to Doyalson	Hunter Street, Newcastle West	Doyalson Interchange, Doyalson	
25	10	Pacific Highway, Doyalson to Tuggerah	Doyalson Interchange, Doyalson	Wyong Road (MR335), Tuggerah	Travel through Wyong is restricted to before 7.00am and after 5.30pm
25	10	Pacific Highway, Ourimbah to North Gosford	Sydney to Newcastle Freeway (F3), Ourimbah	Henry Parry Drive (MR673), North Gosford	
25	10	Pacific Highway, Somersby	Wisemans Ferry Road	Lot 2 DP786343 974 Pacific Highway (Borg Group depot)	
25	10	Pacific Highway, Mount White	Sydney to Newcastle Freeway (F3), Mount White Interchange	RTA Heavy Vehicle Inspection Station	(1) - B-Doubles are required to be escorted by RTA inspectors for the entire journey (2) - Travel is restricted to weekdays and between 10pm and 6am on Friday to Sunday nights (3) - Travel is not permitted on public holidays
25	82	Parry Street, Hamilton to Newcastle West (part of MR82 B-Double route from the Sydney to Newcastle Freeway F3, Seahampton to the Pacific Highway HW10, Newcastle West	Selma Street, Hamilton	Stewart Avenue (HW10), Newcastle West	No travel on weekdays between 8.00am and 9.00am and 3.30pm and 5.30pm

25	503	Putty Road, Mount Thorley	Mount Thorley Road	Warkworth Mine entrance road	
25	104	Raymond Terrace Road, East Maitland to Nelsons Plains (part of MR104 B- Double route from Metford Road, East Maitland to Nelson Bay Road, Salt Ash)	Metford Road, East Maitland	Seaham Road (MR301), Nelsons plains	
25	104	Richardson Road, Raymond Terrace (part of MR104 B- Double route from Metford Road, East Maitland to Nelson Bay Road, Salt Ash)	Adelaide Street (MR104)	Pacific Highway (HW10)	
25	104	Richardson Road, Raymond Terrace to Salt Ash (part of MR104 B-Double route from Metford Road, East Maitland to Nelson Bay Road, Salt Ash)	Pacific Highway (HW10), Raymond Terrace	Nelson Bay Road (MR108), Salt Ash	
25	23	Sandgate Road, Shortland	Newcastle Inner City Bypass (HW23)	Wallsend Road (HW23)	
25	30	Scenic Drive (Central Coast Highway), Doyalson	Pacific Highway (HW10)	Munmorah Power Station entrance road	
25	104	Seaham Road, Nelsons Plains to Raymond Terrace (part of MR104 B- Double route from Metford Road, East Maitland to Nelson Bay Road, Salt Ash)	Raymond Terrace Road (MR104), Nelsons Plains	Port Stephens Street, Raymond Terrace	
25	509	Sparkes Road, Warnervale to Kanwal	Sydney to Newcastle Freeway (F3), Warnervale	Wallarah Road (MR509), Kanwal	
25	6003	Sydney to Newcastle Freeway (F3), Brooklyn to Beresfield	Hawkesbury River Bridge, Brooklyn	John Renshaw Drive (MR588), Beresfield	Refer to Sydney listings for F3 south of Hawkesbury Bridge
25	588	Tarro Street, Pelaw Main	Mulbring Street (MR588), Kurri Kurri	Victoria Street (MR588)	
25	108	Teal Street then via Stockton Bridge, Kooragang Island to Stockton	Cormorant Road (MR108), Kooragang Island	Fullerton Street, Stockton	
25	30	The Entrance Road (Central Coast Highway), Bateau Bay	Wyong Road (MR335)	Coleridge Road	
25	30	The Entrance Road (Central Coast Highway), Long Jetty to The Entrance	Wyong Road (MR335), Long Jetty	Oakland Avenue, The Entrance	

	Road				
Туре	No.	Approved Road	Starting Point	Finishing Point	Conditions
25	82	Thomas Street, Wallsend	Newcastle Link Road (MR82)	Newcastle Road (MR82)	
25	302	Tomago Road, Tomago (connects with Nelson Bay Road via Cabbage Tree Road)	Pacific Highway (HW10)	Cabbage Tree Road (MR302)	
25	217	Toronto to Wallsend Road via Cary Street, Anzac Parade, Main Road, Toronto Road, Five Islands Road, TC Frith Avenue and Lake Road (part of MR217 B-Double route from Sydney to Newcastle Freeway F3, Morisset to MR82, Wallsend)	Awaba Road (MR220)	Thomas Street (MR82), Wallsend	
25	108	Tourle Street, Mayfield to Kooragang Island	Industrial Drive (MR316), Mayfield	Cormorant Road (MR108), Kooragang Island	
25	588	Victoria Street, Kurri Kurri	Tarro Street (MR588)	Lang Street (MR195)	
25	509	Wallarah Road, Kanwal to Gorokan	Sparkes Road (MR509), Kanwal	67 Wallarah Road, Gorokan (Shell Service Station)	
25	23	Wallsend Road, Sandgate	Sandgate Road (HW23)	Pacific Highway (HW10)	
25	9	Weakleys Drive, Beresfield	John Renshaw Drive (MR588)	New England Highway (HW9)	
25	104	William Bailey Street, Raymond Terrace (part of MR104 B- Double route from Metford Road, East Maitland to Nelson Bay Road, Salt Ash)	Adelaide Street (MR104)	Port Stephens Street,	
25	30	Wisemans Ferry Road, Kariong to Somersby	Central Coast Highway (HW30), Kariong	Pacific Highway (HW10), Somersby	
25	335	Wyong Road, Tuggerah to Long Jetty	Sydney to Newcastle Freeway (F3), Tuggerah	Central Coast Highway (The Entrance Road) HW30, Long Jetty	
Oth		uthority eg Newcastle Por	t Corporation	Rav Map Reference - Newo	astle insert
Туре	Road No.	Approved Road	Starting Point	Finishing Point	Conditions
25		Cormorant Road, Kooragang Island	Teal Street (MR108)	Entire length	
25		Curlew Street, Kooragang Island	Raven Street	Cormorant Road	
25		Egret Street, Kooragang Island	Cormorant Road (MR108)	Raven Street	
25		Greenleaf Road, Kooragang Island	Heron Road	Entire length	

Туре	Road No.	Approved Road	Starting Point	Finishing Point	Conditions
25		Heron Road, Kooragang Island	Cormorant Road	Greenleaf Road	
25		Raven Street, Kooragang Island	Egret Street	Teal Street (MR108)	
25		Sandpiper Close, Kooragang Island	Teal Street (MR108)	Entire length	
	CES	SNOCK Local Government A	rea	Rav Map Reference - 18	
Туре	Road No.	Approved Road	Starting Point	Finishing Point	Conditions
25	7767	Broke Road, Pokolbin	Main Road (MR220)	Hermitage Road	
25		Dalwood Road, East Branxton	Wyndham Street	Cessnock / Singleton LGA boundary	
25		De Beyers Road, Pokolbin	McDonalds Road	638 De Beyers Road (Tulloch Winery)	
25	453	Elderslie Road, East Branxton	New England Highway (HW9)	Cessnock / Singleton LGA boundary	
25	1	Ellis Street, Kurri Kurri	Swanson Street	Fifth Street	
25	7766	Government Road, Kurri Kurri	Mitchell Avenue (RR7766)	Hart Road	
25		Hart Road, Kurri Kurri	Government Road (RR7766)	Hydro Aluminium Smelter	
25		Hermitage Road, Pokolbin	Broke Road (RR7766)	Cessnock / Singleton LGA boundary	
25		Johnson Avenue, Kurri Kurri	Mitchell Avenue (RR7766)	Swanson Street	
25		Marrowbone Road, Pokolbin	Oakey Creek Road	401 Marrowbone Road (McWilliams Mount Pleasant Winery)	
25		McDonalds Road, Pokolbin	Broke Road (RR7766)	Oakey Creek Road	
25	7766	Mitchell Avenue, Kurri Kurri	Northcote Street (MR588)	Government Road (RR7766)	
25		Oakey Creek Road, Pokolbin	McDonalds Road	237 Oakey Creek Road(Hunter Valley Wines - Oakey Creek Road entry)	
25		Swanson Street, Kurri Kurri	Johnson Avenue	Ellis Street	
25		West Street, Greta	New England Highway (HW9)	Shell Roadhouse entry	
25	181	Wollombi Road, Cessnock to Millfield	Allandale Road (MR220), Cessnock	Boundary Street, Millfield	
25		Wyndham Street, East Branxton	New England Highway (HW9)	Dalwood Road	
	DUN	IGOG - Local Government Ar	ea	Rav Map Reference - 18,19	
Туре	Road No.	Approved Road	Starting Point	Finishing Point	Conditions
	01.011	DECTED 1 10	A	Day Man Deference 40.40	
	Road	CESTER - Local Government	Area	Rav Map Reference - 13,19	
Туре	No.	Approved Road	Starting Point	Finishing Point	Conditions

	GOSFORD - Local Government Area			Rav Map Reference - 26		
Туре	Road No.	Approved Road	Starting Point	Finishing Point	Conditions	
25	1111	Bushells Road, Peats	Peats Ridge Road	131 Bushells Road (Boral		
		Ridge	(MR455)	Quarry)		
		Daintree Place, West				
25		Gosford	Dell Road	1 Daintree Place		
25		Dell Road, West Gosford	Merinee Road	Daintree Place		
25		Elwins Road, Somersby	Wisemans Ferry Road	Entire length (Stephens Haulage Pty Ltd)		
25		Euloo Road, Peats Ridge	Peats Ridge Road (MR455)	229 Euloo Road (Peats Ridge Springs)		
25	590	George Downes Drive, Central Mangrove to Kulnura	Peats Ridge Road (MR455), Central Mangrove	Greta Road, Kulnura		
25		Gibbens Road, West Gosford	Merinee Road	Nells Road		
25		Kangoo Road, Somersby	Central Coast Highway (HW30)	33 Kangoo Road (Coles Myer Logistics)		
25		Merinee Road, West Gosford	Manns Road (MR349)	Dell Road		
25		Nells Road, West Gosford	Gibbens Road	17 Nells Road		
25	455	Peats Ridge Road, Calga to Somersby	Sydney Newcastle Freeway (F3), Calga	Sydney Newcastle Freeway (F3), Somersby		
25		Pile Road, Somersby	Old Pacific Highway	Somersby Falls Road		
25		Racecourse Road, West Gosford	Central Coast Highway (HW30)	1 Racecourse Road (Central Coast Cold Store)		
25		Somersby Falls Road, Somersby	Wisemans Ferry Road	110 Somersby Falls Road		
25		Waratah Road, Mangrove Mountain	Wisemans Ferry Road (MR225)	Kelynack Road		
25		Wella Way, Somersby	Kangoo Road	1 Wella Way (Wella Australia)		
25	225	Wisemans Ferry Road, Mangrove Mountain	George Downes Drive (MR590)	Lombardy Road		
25		Wisemans Ferry Road, Somersby	Peats Ridge Road (MR455)	Elwins Road		
25		Wisemans Ferry Road, Somersby	Pacific Highway (HW10)	Somersby Falls Road		
25	225	Wisemans Ferry Road, Central Mangrove	Peats Ridge Road (MR455)	George Downes Drive (MR590)	Access only availab as an alternate route when normal B- Double access on Peats Ridge Road is restricted by either :(a) A temporary roa closure across all travelling lanes or (b A partial temporary lane closure that restricts B-Double access	

	_	LAKES - Local Government	Area	Rav Map Reference - 13,19	
Туре	Road No.	Approved Road	Starting Point	Finishing Point	Conditions
25		Blanch Street, Bulahdelah	Stroud Street	Pacific Highway (HW10)	
25		Dee Crescent, Tuncurry	Grey Gum Road	Entire length	
25		Douglas Avenue, Tuncurry	Leo Street	Grey Gum Road	
25		Grey Gum Road, Tuncurry	The Lakes Way (MR692)	Dee Crescent	
25		Leo Street, Tuncurry	Rodmay Street	Douglas Avenue	
25		Markwell Road, Newells Creek to Bulahdelah	1490 Markwell Road, Newells Creek	Stroud Street, Bulahdelah	
25		Pindimar Road, north of Karuah	Tea Gardens Road (MR506)	12 Pindimar Road (Boral depot)	
25		Rodmay Street, Tuncurry	Grey Gum Road	Leo Street	
25		Stroud Street, Bulahdelah	Markwell Road	Blanch Street	
25	506	Tea Gardens Road, north of Karuah	Pacific Highway (HW10)	Pindimar Road	
25		The Branch Lane, Karuah	Pacific Highway (HW10)	Crown Road (Lot 50 DP1036893) - approx. 600 metres from the Pacific Highway	
(TAREE CITY - Local Governm	ment Area	Rav Map Reference - 13	
Туре	Road No.	Approved Road	Starting Point	Finishing Point	Conditions
25		Bushland Drive, Taree	Wingham Road (MR192)	Grey Gum Road	
25		The Bucketts Way, Purfleet	Manning River Drive (RR7776) - (old Pacific Highway) roundabout near Purfleet	7118 The Bucketts Way, South Taree (Taree Townhead Saleyards)	
25		Combined Street then via Dennes Street and Moon Street, Wingham	Taree to Wingham Road (MR192)	Gloucester Road (MR192)	B-Double access route through Wingham
25	192	Commerce Street then via the Taree to Wingham Road, Taree to Wingham	Victoria Street, Taree	Combined Street, Wingham	
25		Coolabah Drive, Taree	Muldoon Street	2 Coolabah Drive (Transport Depot)	Traffic control to be provided between 7am and 6pm at Muldoon Street and Coolabah Drive intersection
25		Cowper Street, Taree	Kanangra Drive	Manning River Drive (RR7776)	Access only available as part of an alternate route when normal B-Double access from the Pacific Highway to Wingham is restricted by either a temporary road closure across all travelling lanes or a partial lane road closure that restricts

					a B-Double turning path
25		Elizabeth Avenue, Taree	Whitbread Street	14 Elizabeth Avenue (Pearsons Transport)	
25		Farquahar Street, Wingham	Wynter Street	Dennes Street	Access only available as part of an alternate route through Wingham (as directed) when normal route is restricted.
25		Glenyarra Road, Wingham	Gloucester Road (MR192)	Viscount Road	
25	192	Gloucester Road, Wingham	Moon Street	Glenyarra Road	
25	192	Gloucester Road, Wingham to Burrell Creek	Glenyarra Road, Wingham	The Bucketts Way, Burrell Creek	Access only available as an alternate route when normal B-Double access from Purfleet to Wingham is restricted by either a temporary road closure across all travelling lanes or a partial lane road closure that restricts a B-Double turning path
25		Grey Gum Road, Taree	Bushland Drive	Muldoon Street	
25		Hargreaves Drive, Taree	Taree to Wingham Road (MR192)	Hallstrom Avenue (Amcor Aerosols depot, corner Hallstrom Avenue / Hargreaves Street)	
25		Landsdowne Road, Cundleton	Manning River Drive (RR7776)	586 Lansdowne Road (United Group Rail Services)	
25		Muldoon Street, Taree	Taree to Wingham Road (MR192)	Whitbread Street	
25		Muldoon Street, Taree	Whitbread Street	Kanangra Drive	Access only available as part of an alternate route when normal B-Double access from the Pacific Highway to Wingham is restricted by either a temporary road closure across all travelling lanes or a partial lane road closure that restricts a B-Double turning path

Туре	Road No.	Approved Road	Starting Point	Finishing Point	Conditions
25	7776	Manning River Drive, south of Taree	Pacific Highway (HW10) - Taree Bypass southern interchange	Victoria Street	Conditions
25		Pioneer Street, Taree	Chatham Avenue (RR7776)	Pitt Street	
25		Pitt Street, Taree	Pioneer Street	Lot 15 Pitt Street (Dairy Farmers depot)	
25	7776	Princess Street then via Main Street, Manning River Drive, Chatham Avenue, Oxley Street and Crescent Avenue, Cundleton to Taree	Pacific Highway (HW10) - Taree Bypass northern interchange	Railway Parade	
25		Railway Parade, Taree	Crescent Avenue	Lot 98 Railway Parade (National Foods depot)	
25		The Bucketts Way, west of Purfleet	Taree Townhead Saleyards	Gloucester Road (MR192), Burrell Creek	Access only available as an alternate route when normal B-Double access from Purfleet to Wingham is restricted by either a temporary road closure across all travelling lanes or a partial lane road closure that restricts a B-Double turning path
25		Viscount Road, Wingham	Glenyarra Road, Wingham	Lot 1 Viscount Road (Bakewell Haulage depot)	
25		Wallanbah Road, Nabiac	Pacific Highway (HW10)	Candoormakh Creek Road	This approval is for one B-Double vehicle to operate out of the compound on the corner of Wallanbah Road and Candoormakh Creek Road
25		Whitbread Street, Taree	Muldoon Street	Elizabeth Avenue (north)	
25		Woosters Lane, Nabiac	Pacific Highway (HW10)	4 Woosters Lane	
25 25		Wynter Street, Wingham	Combined Street	Farquahar Street	Access only available as part of an alternate route through Wingham (as directed) when normal route is restricted.
	_	ACQUARIE - Local Governme	nt Area	Rav Map Reference - 18,20	6
Туре	Road No.	Approved Road	Starting Point	Finishing Point	Conditions
25	-	Aluminium Close, Edgeworth	Superior Avenue	11 Aluminium Close (Star Track depot)	
25		Arnott Street, Edgeworth	Callan Street	Superior Avenue	
25		Callan Street, Edgeworth	Main Road	Arnott Street	

25		Bungaree Street, Maitland	New England Highway (HW9)	2A Johnson Street (Bunnings warehouse -	
Туре	No.	Approved Road	Starting Point	Finishing Point	Conditions
	MAITLA Road	ND CITY - Local Government	t Area	Rav Map Reference - 18	I
		. ork outou, roraiba	. or or no nout	. addition found	
25		Wyee York Street, Teralba	(MR217), Morisset Toronto Road	LGA boundary Racecourse Road	
25	454	Wyee Road, Morisset to	Mandalong Road	Lake Macquarie / Wyong	
25		Wilton Road, Toronto	Wangi Road (MR217)	Awaba Road (MR220)	
25		Wakefield Road, Teralba to Barnsley	Rhondda Road, Teralba	Northville Drive, Barnsley	
25		Toronto Road, Teralba	Five Islands Road (MR217)	York Street	
25		Superior Avenue, Edgeworth	Arnott Street	Aluminium Close	
25		Stockland Drive, Glendale	Lake Road (MR217)	Woolworths loading docks - Stocklands Shopping Centre	
25		Statham Street, Bennetts Green	entrance to Dywidag Systyems International (DSI)	Groves Road	
25		Rocky Point Road, Toronto	Wangi Road (MR217)	Eraring Power Station	
25		Rhondda Road, Teralba	Macquarie Coal Preparation Plant - private access road	Wakefield Road	
25	325	Redhead Road then via Collier Street, Elsdon Street and Kallaroo Road, Dudley to Belmont	Oakdale Road, Dudley	Rainbow Sands entry at Railway Crescent, Belmont	
25		Racecourse Road, Teralba	York Street	21 Racecourse Road (Lucky Scrap Metal)	
25		Pedlebury Road, Cardiff	Macquarie Road (MR527)	Nelson Road	
25		Oakdale Road, Gateshead	Pacific Highway (HW10)	Redhead Road (MR325)	
25		Northville Drive, Barnsley to Edgeworth	Wakefield Road, Barnsley	George Booth Drive (MR527), Edgeworth	
25		Mitchell Road, Cardiff	Munibung Road	Entire length	on duty during turning manoeuvre
25		Kurla Street, Cardiff	Pendlebury Road	corner of Kurla Street and Pendlebury Road (Sykes Fabrication)	Limit of 6 trips per week - a trained traffic controller to
25		Groves Road, Bennetts Green	Pacific Highway (HW10)	Statham Street	
25		Freemans Drive, Morisset	Mandalong Road (MR217)	Sanitarium Factory	
25	7768	Cameron Park Drive, West Wallsend	George Booth Drive (MR527)	Newcastle Link Road (MR82)	

Туре	Road No.	Approved Road	Starting Point	Finishing Point	Conditions
25		Chelmsford Drive, Metford	New England Highway (HW9)	Metford Road	
25		Denton Park Road, Rutherford	New England Highway (HW9)	360 New England Highway (Burma Service Station)	
25		Gardiner Street, Rutherford	Kyle Street	Entire length	
25		Glenwood Drive, Thornton	Newcastle / Maitland LGA boundary	54 Glenwood Drive (Hunter Ready Mix Concrete)	
25		Hartley Drive, Thornton	Glenwood Drive	Entire length	
25		Johnson Street, Maitland	New England Highway (HW9) - southern occurrence at roundabout only	2A Johnson Street (Bunnings Warehouse - Johnson Street entry)	
25		Kyle Street, Rutherford	New England Highway (HW9)	Racecourse Road	
25		Louth Park Road then via Cross Street and Rose Street, South Maitland	New England Highway (HW9)	Corner of Louth Park Road and New England Highway (Mobil Service Station - Rose Street entry)	
25		McFarlanes Lane, Berry Park	Raymond Terrace Road (MR104)	352 McFarlanes Lane	
25		Metford Road, Metford	Chelmsford Drive	Raymond Terrace Road (MR104)	
25		Nilands Lane, Woodberry	Woodberry Road	2 Nilands Lane (R and G Wadwell Pty Ltd depot)	
25		Old North Road, Farley	Wollombi Road	462 Old North Road	
25		Racecourse Road, Rutherford	New England Highway (HW9)	Kyle Street	
25		River Road, Lochinvar	New England Highway (HW9)	10 River Road	
25		Thornton Road, Thornton	New England Highway (HW9)	Glenwood Drive	
25		Weakleys Drive, Beresfield	Newcastle / Maitland LGA boundary	Glenwood Drive	
25		Wollombi Road, Rutherford to Farley	New England Highway (HW9), Rutherford	Old North Road, Farley	
25		Woodberry Road, Woodberry	Raymond Terrace Road (MR104)	Nilands Lane	
	MUSWE	□ LLBROOK - Local Governmer	nt Area	Rav Map Reference - 12,18	
	Road			12,10	
Туре	No.	Approved Road	Starting Point	Finishing Point	Conditions
25		Blakefield Road, Muswellbrook	Thomas Mitchell Drive	Entire length	
25		Brook Street, Muswellbrook	New England Highway (HW9) Bridge Street	Hunter Terrace	
		Carramere Road,	Thomas Mitchell	Entire length	

Туре	Road No.	Approved Road	Starting Point	Finishing Point	Conditions
25		Glen Munro Road, Muswellbrook	Thomas Mitchell Drive	Entire length	
25		Hunter Terrace, Muswellbrook	Brook Street	1 Lower William Street (Caltex depot)	
25		Lower William Street, Muswellbrook	Hunter Terrace	Ampol Petroleum	
25		Muscle Creek Road, south of Muswellbrook	New England Highway (HW9)	150 Muscle Creek Road (Muswellbrook Colliery)	
25		Rosemont Road, Myambat	Golden Highway (HW27), west of Denman	659 Rosemount Road (Rosemount Winery)	
25		Strathmore Road, Muswellbrook	Blakefield Road	Carramerre Road	
25		Thomas Mitchell Drive, Muswellbrook	New England Highway (HW9)	Denman Road (MR209)	
25		Wallarah Road, Muswellbrook	Blakefield Road	Carramere Road	
	NEWCA	STLE CITY - Local Government	nt Area	Rav Map Reference - 18,19	
_	Road		0, 4, 5, 4	F: : : :	
Type 25	No.	Approved Road Albert Street, Wickham	Starting Point Railway Street	Finishing Point Hannell Street (MR316)	Conditions Only to be used if
			j	. ,	destination is on Hannell Street or Industrial Drive
25		Ayrshire Crescent, Sandgate	From west of Hereford Close	Entire length	
25		Anderson Drive, Beresfield	New England Highway (HW9), east of Beresfield	New England Highway (HW9), west of Beresfield	To be used as a bypass route only during closures of the New England Highway
25		Anderson Drive, Beresfield	New England Highway (HW9), west of Beresfield	Steggles access road	
25		Arthur Street, Wickham	Annie Street	Caltex Terminal - corner of Mary Street and Hannell Street	
25		Arunga Drive, Beresfield	Enterprise Drive	Entire length	
25		Babilla Close, Beresfield	Kinta Drive	Entire length	
25		Balbu Close, Beresfield	Yangan Drive	Entire length	
25		Balook Drive, Beresfield	Kinta Drive	Entire length	
25		Birraba Avenue, Beresfield	Yangan Drive	Kullara Avenue	
25		Bourke Street, Carrington	Cowper Street north	Port Terminal Access Road (first occurrence)	
25		Bourke Street, Carrington	Port Terminal Access Road (first occurrence)	Robertson Street	Alternate route only to be used when access via Elizabeth Street is closed
25		Branch Street, Islington	Albert Street	Hannell Street (MR316)	Only to be used if destination is on Hannell Street or Industrial Drive
25		Broadmeadow Road, Broadmeadow	Griffiths Road (MR82)	16 Broadmeadow Road (Goninans depot)	-

Туре	Road No.	Approved Road	Starting Point	Finishing Point	Conditions
25		Callistermon Close, Warabrook	Casuarina Circuit	Entire length	00114111
25		Carbine Close, Maryland	Creek Road	Entire length	
25		Casuarina Circuit, Warabrook	Warabrook boulevard	Callistermon Close	
25		Chatham Road, Hamilton North	Griffiths Road (MR82)	Shell Terminal, 5 Chatham Road	
25		Cowper Street North, Carrington	Hannell Street (MR316)	Bourke Street	
25		Creek Road, Maryland	Minmi Road	31 Creek Road (Smorgon ARC)	
25	7772	Darling Street, Carrington	Parker Street	Robertson Street	
25		Denison Street, Carrington	Exit from Grain Corp Operations limited	Cowper Street North	Travel permitted in a northerly direction only between 7.30am and 6.00pm - Monday to Friday
25	7772	Elizabeth Street, Carrington	Industrial Drive (MR316)	Entire length (east of Industrial Drive)	
25		Elizabeth Street, Carrington	Industrial Drive (MR316)	BOC Terminal (west of Industrial Drive)	
25		Enterprise Drive, Bersfield	Weakleys Drive (leg of HW9)	Entire length	
25		Everett Street, Carrington	Parker Street	Entire length	
25		Friesian Close, Sandgate	Jersey Avenue	Entire length	
25		Galleghan Close, Hexham	Old Maitland Road	Entire length	
25		Gamma Close, Beresfield	Kinta Drive	Entire length	
25		George Street, Mayfield East	Industrial Drive (MR316)	Selwyn Street	
25		Glenwood Drive, Beresfield	Maitland / Newcastle LGA boundary	East to Anderson Drive	
25		Gross Street, Carrington	Industrial Drive (MR316)	24 Gross Street (Boral Asphalt)	Right turn is not permitted from Industrial Drive into Gross Street. Left turn only is permitted from Gross Street into Industrial Drive. U-turn at Elizabeth Street roundabout can be used for northerly travel on Industrial Drive after exiting Gross Street
25		Guernsey Street, Sandgate	Jersey Avenue	Ayrshire Crescent	· ·
25		Ingall Street North, Mayfield	Industrial Drive (MR316)	151 Ingall Street (OneSteel)	
25		Jersey Avenue, Sandgate	Rural Drive	Entire length	
25		Kinta Drive, Beresfield	John Renshaw Drive (MR588)	Enterprise Drive	
25		Kullara Avenue, Beresfield	Birraba Avenue	Entire length	
25		Longworth Avenue, Wallsend	Newcastle Road (MR82)	Cowper Street	

Туре	Road No.	Approved Road	Starting Point	Finishing Point	Conditions
25	464	Maitland Road then via Hunter Street, Mayfield West to Newcastle West	Industrial Drive (MR316), Mayfield West	Pacific Highway (HW10 - Stewart Avenue), Newcastle West	
25		Mary Street, Wickham	Hannell Street (MR316)	Caltex depot (corner of Mary Street and Hannell Street)	
25		Milford Street, Islington	The Avenue	Annie Street	
25		Minmi Road, Wallsend	Cowper Street	Creek Road	
25		Mirret Close, Beresfield	Enterprise Drive	Entire length	
25		Old Maitland Road, Hexham	Pacfic Highway (HW10) northern occurrence	Galleghan Close	
25		Old Maitland Road, Sandgate	Pacfic Highway (HW10)	10 Old Maitland Road (Entrance to weigh station)	
25	7772	Parker Street, Carrington	Elizabeth Street (RR7772)	Entire length	
25		Pippita Close, Beresfield	Birraba Avenue	Entire length	
25		Port Access Road, Carrington	Robertson Street	Bourke Street	
25		Railway Street, Wickham	Annie Street	Tudor Street (MR604)	
25		Robertson Street, Carrington	Darling Street	38 Robertson Street (Toll Holdings)	
25		Robertson Street, Carrington	Bourke Street	Darling Street	Alternate route only to be used when access via Elizabeth Street is closed
25		Rural Drive, Sandgate	Wallsend Road (HW23)	Ayrshire Crescent	
25		Selma Street, Newcastle West	Parry Street (MR82)	Maitland Road (MR464)	Weekday travel is prohibited in a northerly direction and from 3.30pm to 6.30pm in a southerly direction
25		Selwyn Street, Mayfield North	George Street	Mayfield No 4 berth	
25		Sparke Street, Hexham	Pacific Highway (HW10)	Entire length	Left turn only available from Sparke Street onto the Pacific Highway
25		Steggles Pty Ltd access road, Beresfield	Anderson Drive	277 Anderson Drive (Steggles Pty Ltd)	
25		The Avenue, Maryville	Hannell Street (MR316)	Milford Street	
25	604	Tudor Street, Newcastle West	Parry Street (MR82)	Hunter Street	
25		Weakleys Drive, Beresfield	New England Highway (HW9)	Newcastle / Maitland LGA boundary	
25		Warabrook Boulevard, Warabrook	Maitland Road (MR464)	Casuarina Circuit	
25		Woodstock Street, Mayfield	Industrial Drive (MR316)	133 Woodstock Street (Koppers Coal Tar Products Pty Ltd)	Left turn only permitted when exiting Koppers Terminal

25		Yangan Drive, Beresfield	Weakleys Drive (leg of HW9)	Entire length	
	PORT ST	│ ГЕРНENS - Local Governmer	l nt Area	Rav Map Reference - 18,19	<u> </u>
_	Road				
Туре	No.	Approved Road	Starting Point	Finishing Point	Conditions
25		Boundary Road, Medowie	Medowie Road (MR518)	65 Boundary Road (Flinn Bulk Haulage)	
25		Brandy Hill Drive, Brandy Hill	Seaham Road (MR301) Tomago Road	Clarencetown Road	
25 25		Campbell Street, Tomago	(MR302)	Enterprise Drive	
25		Clarencetown Road, Brandy Hill to Woodville	Brandy Hill Drive, Brandy Hill	24 Clarencetown Road (Hicks Hay and Grain Terminal), Woodville	
25		Clarencetown Road, Brandy Hill to Seaham	Brandy Hill Drive, Brandy Hill	Mooghin Road, Seaham	
25		Enterprise Drive, Tomago	Campbell Street	30 Enterprise Drive	
25		Gan Gan Road, Anna Bay	Nelson Bay Road (MR108)	80 Gan Gan Road (Robinsons Sand Pty Ltd)	
25		Giggins Road, Heatherbrae	Jura Street	Motto Lane	
25		Heather Street, Heatherbrae	Motto Lane	Giggins Road	
25		Italia Road, Seaham	Pacific Highway (HW10)	139 Italia Road (Boral Quarry)	
25		Jura Street, Heatherbrae	Giggins Road	Heather Street	
25		Lavis Lane, Williamtown	Nelson Bay Road (MR108)	30 Lavis Lane (Toll Sands)	
25	7765	Lemon Tree Passage Road, Salt Ash	Nelson Bay Road (MR108)	69 Lemon Tree Passage Road (Ryan Poultry Farm)	
25		Masonite Road, Heatherbrae to Tomago	Pacific Highway (HW10)	Cabbage Tree Road (MR302)	
25	518	Medowie Road, Williamtown to Twelve Mile Creek	Nelson Bay Road (MR108)	Pacific Highway (HW10)	
25		Motto Lane, Heatherbrae	Pacific Highway (HW10)	Heather Street	
25		Oakdale Drive, Salt Ash	Nelson Bay Road (MR108)	2684 Nelson Bay Road (Access road to ACI Plant)	
25		Old Punt Road, Tomago	Pacific Highway (HW10)	Tomago Road (MR302)	
25		Port Stephens Drive, Anna Bay to Salamander Bay	Nelson Bay Road (MR108), Anna Bay	Salamander Way, Salamander Bay	Part of a one way route along Port Stephens Drive, Salamander Way and Nelson Bay Road back to the Anna Bay roundabout - travel permitted in the direction of listing only
25		Port Stephens Street, Raymond Terrace	William Bailey Street (MR104)	Bourke Street	

25		Salamander Way, Salamander Bay to Nelson	Port Stephens Drive	Nelson Bay Road (MR108)	Part of a one way route along Port
		Bay			Stephens Drive, Salamander Way and Nelson Bay Road back to the Anna Bay roundabout - travel permitted in the direction of listing only
25	301	Seaham Road, Nelsons Plains to Seaham	Raymond Terrace Road (MR104), Nelsons Plains	Wighton Road, Seaham	
25		Wighton Street, Seaham	Seaham Road (MR301)	15 Wighton Street (Harveys Chicken Farm)	
25		Williamtown Drive, Williamtown	Nelson Bay Road (MR108)	Newcastle Airport	
		ETON - Local Government A	Area	Rav Map Reference - 18	
Туре	Road No.	Approved Road	Starting Point	Finishing Point	Conditions
25	1101	Blaxland Street, Broke	Broke Road (MR181)	Lot 2 DP703353 Blaxland Street	Somations
25		Boundary Street, Singleton	New England Highway (HW9)	Queen Street	No B-Double travel on this route between 8.30am and 9.00am plus 3.00pm and 4.00pm on school days
25		Bridgman Road, Singleton	New England Highway (HW9)	653 Bridgman Road (Camberwell Coal)	
25	181	Broke Road, Mount Thorley to Broke	Putty Road (HW27), Mount Thorley	Blaxland Street	
25	128	Campbell Street, Singleton (part of northbound access from NEH to Singleton Livestock Markets)	George Street (HW9)	John Street (MR128)	No B-Double travel on this route between 8.30am and 9.00am plus 3.00pm and 4.00pm on school days
25		Charlton Road, north of Broke	Broke Road (MR181)	Cobcroft Road	
25		Cobcroft Road, north of Broke	Charlton Road	Hill of Hope Winery	
25		Cockatoo Street, Singleton	Rosella Street	Galah Crescent	
25		Dalwood Road, Leconfield	Singleton / Cessnock LGGA boundary	472 Dalwood Road	
25	453	Elderslie Road, Branxton to Mitchells Flat	Cessnock / Singleton LGA boundary	Gresford Road	Unladen B-Double vehicles only are allowed across Elderslie Bridge
25		Enterprise Crescent, Singleton	Magpie Street	Maison Dieu Road	
25		Galah Crescent, Singleton	Cockatoo Street	Magpie Street	
25		Gouldsville Road, Warkworth	Golden Highway (HW27)	Long Point Road (west arm)	

Туре	Road No.	Approved Road	Starting Point	Finishing Point	Conditions
25	128	Gresford Road, Redbournberry to Mitchells Flat	Redbournberry Bridge	Elderslie Road (MR453)	00111111111
25		Hambledon Hill Road, Singleton	Maison Dieu Road	24 Hambleton Hill Road (Bowers)	
25		Hebden Road, Ravensworth	New England Highway (HW9)	Mount Owen Coal Mine	No left turn permitted from New England Highway into Hebden Road
25		Hermitage Road, Belford	New England Highway (HW9)	Singleton / Cessnock LGA boundary	
25	128	John Street, Singleton (part of northbound access from NEH to Singleton Livestock Markets)	Campbell Street	Queen Street	No B-Double travel on this route between 8.30am and 9.00am plus 3.00pm and 4.00pm on school days
25	128	John Street, Singleton	Hunter Street	Campbell Street	Travel is restricted to northbound only between 3am and 5am Monday to Friday
25		Kime Road, Mount Thorley	Mount Thorley Road	Entire length	
25		Knodlers Lane, Singleton	Maison Dieu Road	152 Knodlers Lane	Unladen travel only is permitted
25		Lambs Valley Road, Lambs Valley	Stanhope Road	776 Lambs Valley Road (Lot 1 - DP1069928)	
25		Lemington Road, Ravensworth	New England Highway (HW9)	Costains Mining, Hunter Valley No1 and Lemington Mine	
25		Long Point Road (west arm), Warkworth	Gouldsville Road	Dyno Nobel	
25		Long Point Road, Warkworth	Golden Highway (HW27)	112 Long Point Road (Redbank)	
25		Magpie Street, Singleton	Maison Dieu Road	Galah Crescent	
25		Maison Dieu Road, Singleton	New England Highway (HW9)	149 Maison dieu Road	
25		Maison Dieu Road, Singleton	149 Maison Dieu Road	Knodlers Lane	Unladen travel only is permitted
25		Maskey Road, Mount Thorley	Melva Place	Maskey Road (western end)	
25		Melva Place, Mount Thorley	Maskey Road	Entire length	
25		Mount Thorley Road, Mount Thorley	Putty Road (HW27), Mount Thorley	Mount Thorley Coal Loader	
25		Old New England Highway, Liddell	New England Highway (HW9)	Liddell Colliery	
25		Piercefield Road, Mount Thorley	Mount Thorley Road	Whybrow Road	
25	128	Putty Road, Mount Thorley to Glenridding	Mitchell Line Road (HW27)	Unnamed Road (rural address No 283)	

_	Road		2, 1, 2, 1		
Type 25	No. 128	Approved Road Putty Road, Glenridding to Singleton	Starting Point Unnamed Road (rural address No 283), Glenridding	Finishing Point Ryan Avenue, Singleton (first occurrence)	Conditions Travel is restricted to northbound only between 3am and
					5am Monday to Friday
25	128	Queen Street, Singleton (part of northbound access from NEH to Singleton Livestock Markets)	John Street	Redbournberry Bridge	No B-Double travel on this route between 8.30am and 9.00am plus 3.00pm and 4.00pm on school days
25	128	Redbournberry Bridge, Redbournberry (part of northbound access from NEH to Singleton Livestock Markets)	Queen Street	Gresford Road	No B-Double travel on this route between 8.30am and 9.00am plus 3.00pm and 4.00pm on school days
25		Rosella Street, Singleton	Magpie Street	Cockatoo Street	
25	128	Ryan Avenue	Putty Road (MR128)	John Street (MR128)	Travel is restricted to northbound only between 3am and 5am Monday to Friday
25		Singleton Crossing Bridge - southbound offloading ramp, Singleton - (part of northbound access from NEH to Singleton Livestock Markets)	New England Highway (HW9)	Queen Street	No B-Double travel on this route between 8.30am and 9.00am plus 3.00pm and 4.00pm on school days
25		Springvale Road, Elderslie	Stanhope Road	178 Springvale Road (Lot 7 - DP1102521)	
25		Stanhope Road, Elderslie to Lambs Valley	Elderslie Road	Lambs Valley Road	
25		Unnamed Road (rural address No 283), Glenridding	Putty Road (MR128)	Lot 5 (DP773595) unnamed road	
25		Whybrow Road, Mount Thorley	Piercefield Street	Maskey Road	
	_	HUNTER - Local Governmen	t Area	Rav Map Reference - 11,12	2,17,18
Туре	Road No.	Approved Road	Starting Point	Finishing Point	Conditions
25	140.	Brushy Hill Road, Aberdeen	Rouchel Road	Lake Glenbawn entrance	No B-Double travel on this route between 8.00am and 9.30am plus 3.00pm and 4.30pm on school days
25		Cressfield Road, Scone	New England Highway (HW9)	Cressfield Mine entrance	
25		Gurnsey Street, Scone	New England Highway (HW9)	BP depot	
25		Hacketts Road, Merriwa	Roach Street	Saleyards	
25		McQueen Street, Aberdeen	New England Highway (HW9)	Aberdeen Beef Company	
25		Muffet Street, Scone	New England	Scone saleyards	

	1		Highway (HW9)	Ī	
25		Rouchel Road, Aberdeen	New England Highway (HW9)	Brushy Hill Road	No B-Double travel on this route between 8.00am and 9.30am plus 3.00pm and 4.30pm on school days
25		Sherwood Street, Scone	Muffet Street	Martins Stock Company Pty Ltd	
		ONG - Local Government Are	ea	Rav Map Reference - 26	T
Type 25	Road No.	Approved Road Anzac Road, Tuggerah	Starting Point Gavenlock Road	Finishing Point Pacific Highway (HW10)	Conditions
25		Apprentice Drive, Berkeley Vale	Hereford Street	Corella Close	
25		Burnet Road, Warnervale	Sparks Road	Entire length	
25		Catarmaran Drive, Fountaindale	Enterprise Drive	9 Catarmaran Drive (KBT depot)	
25		Coleridge Road, Bateau Bay	The Entrance Road (HW30 - Central Coast Highway)	Lot 3 DP716082 Poplars Avenue (The Entrance Bus Company) - access via Coleridge Road	Access for entry only between 7pm and 10pm on Friday, 7am and 10am on Saturday. Access for exit only between 1pm and 3pm on Sunday
25		Corella Close, Berkeley Vale	Enterprise Drive (RR7758)	Entire length	•
25		Craftsman Avenue, Berkeley Vale	Apprentice Drive	Hereford Street	
25		David Street, Doyalson	Scenic Drive (HW30 - Central Coast Highway)	40 Pacific Highway (Pioneer depot) - access from David Street	
25		Dulmison Avenue, Wyong	Lucca Road	Entire length	
25		Edith Street, Gorokan	Shell Service Station (Edith Street exit)	Wallarah Road	Travel permitted in one direction only from service station exit to Wallarah Road
25	7758	Enterprise Drive, Berkeley Vale	Wyong Road (MR335)	Catarmaran Drive	
25		Gavenlock Road, Tuggerah	Cobbs Road (MR335)	last entry to Westfields Shopping Centre at Tuggerah	No B-Double access permitted between 8.00am and 6.00pm
25		Goobarabah Drive, Lake Haven	Lake Haven Drive	Bannister Drive (private road)	
25		Hereford Street, Berkeley Vale	Enterprise Drive (RR7758)	Craftsman Avenue	
25		Johnson Road, Tuggerah	Pacific Highway (HW10)	Gavenlock road	B-Double access to Johnson Road is restricted to left in / left out only
25		Lake Haven Drive, Lake haven	Pacific Highway (HW10)	Goobarabah Avenue	
25		Lucca Road, wyong	Pacific Highway (HW10)	Entire length	

	Road				
Type	No.	Approved Road	Starting Point	Finishing Point	Conditions
25		Marklea Close, Tuggerah	Gavenlock road	3 Marklea Close (Pioneer Concrete)	
25		Mingara Drive, Tumbi Umbi	Wyong Road (MR335)	Hansens Road	Access only allowed for the duration of the Annual Central Coast Truck Show at the Mingara Recreation Club
25		Ourimbah Creek Road, Ourimbah	Pacific Highway (HW10)	300 metres south of the Pacific Highway on Ourimbah Creek Road, Ourimbah	
25		Pavitt Crescent, Wyong	Lucca Road	Entire length	
25		Pioneer Avenue, Tuggerah	Reliance Drive	Entire length	
25		Reliance Drive, Tuggerah	Wyong Road (MR335)	Entire length	
25		Rutleys Road (formerly Vales Road), North Doyalson	Pacific Highway (HW10)	Lot 100 DP1065718 Rutleys Road (Vales Point Power Station)	
25		Tooheys Road, Bushells Ridge	Motorway Link (MR675) - Tooheys Road Interchange	288 Tooheys Road (Boral Montoro Pty Ltd)	
25		Warren Road, Warnervale	Burnet Road	11 Warren Road (Woolworths depot)	
25		Woolworths Way, Warnervale	Burnet Road	Entire length	
25	454	Wyee Road, Doyalson	Pacific Highway (HW10)	Wyong / Lake Macquarie LGA boundary	

APPENDIX 1 Part 5 – NSW South Western Region 25 M B-Double Routes

RTA	A South Wes	stern Region Freight Route	<u>'</u>	•	401 F (02)6938 1183
_			tern Region State And		I
Туре	Road No	Road Name	Starting Point	Finishing Point	Conditions
25	2	Hume Highway	Crossroads Liverpool	NSW / Vic Border	
25	4	Snowy Mountains	HW2 Hume Highway,	Murray Jackson	
		Highway	Mount Adrah	Drive, Talbingo	
25	6	Mid Western Highway, Hay	HW21 Cobb Highway, Hay	Showground Road, West Wyalong	
25	6	Mid Western	Showground Road,	HW17 Newell	At West Wyalong
20		Highway, West Wyalong	West Wyalong	Highway, West Wyalong	MR639 Compton Road and Showground Road (Heavy Vehicle By- Pass) must be used
25	14	Sturt Highway,	NSW /Vic Border,	HW22 Silver City	,,
)E	15	Tarcutta	Buronga Highway	Highway, Buronga	
25	15	Barton Highway, Yass	HW2 Hume Highway, Yass	NSW / ACT Border, approx 250m north of Victoria Road, Hall	
25	17	Newell Highway, Tocumwal	MR550 Corowa Tocumwal Road, Tocumwal	HW14 Sturt Highway, Narrandera (Western Junction)	
25	17	Newell Highway	HW14 Sturt Highway, Narrandera (Eastern Junction)	Talimba Road, West Wyalong	
25	17	Newell Highway, West Wyalong	Talimba Road, West Wyalong	Mid Western Highway, West Wyalong	At West Wyalong MR639 Compton Road and Showground Road (Heavy Vehicle By- Pass) must be used
25	17	Newell Highway, (Neeld Street) West Wyalong	MR639 Compton Road, West Wyalong	MR57 Goldfields Highway, Wyalong	At West Wyalong MR639 Compton Road and Showground Road (Heavy Vehicle By- Pass) must be used
25	17	Newell Highway	MR57 Goldfields Highway, Wyalong	HW7 Mitchell Highway	
25	20	Riverina Highway, Albury	MR688 Young Street	Elizabeth Mitchell Drive	
25	20	Riverina Highway, Albury (Young Street)	HW20 Riverina Highway (Borella Road)	HW20 Riverina Highway (Hume Street)	
25	20	Riverina Highway, Albury (Hume Street)	MR688 Young Street	Wodonga Place	
25	20	Riverina Highway	Albury Greater Hume Shire Boundary	HW21 Cobb Highway, Deniliquin	
25	21	Cobb Highway, Moama	Nicholas Drive, Moama NSW / Victorian Border	HW8 Barrier Highway, Wilcannia	
25	22	Silver City Highway	HW14 Sturt Highway	HW8 Barrier Highway, Broken Hill (Argent Street)	

Туре	Road No	Road Name	Starting Point	Finishing Point	Conditions
25	56	Lachlan Valley Way	HW2 Hume Highway,	HW17 Newell	
		0.115.11.11	Yass	Highway	
25	57	Goldfields Way, Old	MR78 Olympic	HW17 Newell	
٥٢		Junee Caldialda Way (Wash	Highway, Old Junee	Highway, Wyalong	
25	57	Goldfields Way (West	HW6 Mid Western	MR61 Henry Parkes	
		Wyalong Condobolin Road), West Wyalong	Highway, West Wyalong	Way, Condobolin	
25	59	Boomerang Way,	HW14 Sturt Highway,	HW17 Newell	
		(Collingullie Jerilderie	Collingullie	Highway, Jerilderie	
25	67	Road) Jerilderie Balranald Ivanhoe	HW14 Sturt Highway,	HW21 Cobb	
23	07	Road, Balranald	Balranald	Highway, Ivanhoe	
25	68	Old Renmark Road	SA / NSW Border,	HW22 Silver City	
23	00	Old Refilliark Road	approx 8km north of	Highway, Wentworth	
			Murray River	Tilgilway, Wentworth	
25	68	Pooncarie Road,	HW22 Silver City	HW8 Barrier	
		Wentworth	Highway, Wentworth	Highway, Wilcannia	
25	78	Olympic Highway,	HW2 Hume Highway	HW14 Sturt Highway,	
		Albury	0 3	Wagga Wagga	
25	78	Olympic Highway,	HW14 Sturt Highway,	HW6 Mid Western	
		Wagga Wagga	Wagga Wagga	Highway, Cowra	
25	80	Irrigation Way	HW17 Newell	McQuillan Road,	
			Highway, Narrandera	Leeton	
25	80	Irrigation Way	McQuillan Road, Leeton	Canal Street, Leeton	Emergency use only when Bypass route closed, or access required to Corbie Hill Road, Leeton
25	80	Irrigation Way	Canal Street, Leeton	MR321 Jondaryan Road	
25	80	Irrigation Way	Kookora Street (Griffin Avenue), Griffith	MR501 Lachlan Valley Way, Hillston	
25	80	Hillston to Mossgiel	MR501 Lachlan	HW21 Cobb	
٦٢	0.4	Road, Hillston	Valley Way, Hillston	Highway, Mossgiel	
25	84	Burley Griffin Way, Yass	HW2 Hume Highway, Yass	HW17 Newell Highway, Mirrool	
25	84	Burley Griffin Way,	HW17 Newell	MR80 Irrigation Way,	
25	04	Ardlethan	Highway, Ardlethan	Griffith	
25	85	Jingellic Batlow	NSW Victorian	Cottams Road,	
		Road, Tumbarumba	Border	Batlow	
25	85	Batlow Road, Batlow	Kurrajong Road,	HW4 Snowy	
			Batlow	Mountains Highway,	
				Tumut	
25	86	Federation Way,	NSW / Vic Border	HW20 Riverina	
		Corowa (Corowa –	(Federation Bridge),	Highway, Corowa	
25	87	Albury Road) Coolac Cootamundra	Corowa	MD70 Olympia	
20	0/	Road, Coolac	HW2 Hume Highway, Coolac	MR78 Olympic Highway,	
		(Muttama Road)	Coolac	Cootamundra	
25	94	Deniliquin Swan Hill	HW21 Cobb Highway	MR319 Barham	
		Road, Deniliquin		Maude Road	
25	125	Albury Urana Road,	MR688 Wagga Road,	MR59 Collingullie	
		Urana	Albury	Jerilderie Road,	
			,	Urana	
25	131	Corowa Urana Road,	HW20 Riverina	MR125 Albury Urana	

		Corowa	Highway	Road	
Туре	Road No	Road Name	Starting Point	Finishing Point	Conditions
25	197	Chiltern Howlong Road	Howlong Bridge, NSW / Vic Border, Howlong	HW20 Riverina Highway	
25	211	Holbrook Road, Holbrook	HW2 Hume Highway, Holbrook	Red Hill Road, Wagga Wagga	Travel is only permitted where the destination of the driver lies within the length of road that is between the Greater Hume Local Government Area boundary and the intersection with Red Hill Road, or, in the event of a declared emergency travel is permitted in conjunction with a detour route that is organized by the road authority.
25	211	Bourke Street, Wagga Wagga	Red Hill Road	Urana Street	
25	211	Docker Street, Wagga Wagga	Urana Street	Edward Street, HW14 Sturt Highway	
25	226	Barooga Road, Barooga	NSW / Vic Border, Cobram	MR550 Mulwala Barooga Road	
25	231	Girral Lake Cargelligo Road	MR57 Goldfields Way (West Wyalong)	MR371 Lachlan Valley Way, Lake Cargelligo	
25	235	Cootamundra Stockinbingal Road, Cootamundra	MR78 Olympic Highway, (Hovell Street), Cootamundra	MR84 Burley Griffin Way, Stockinbingal	
25	239	Henry Lawson Way Young Grenfell Road	MR78 Olympic Highway, Young	HW6 Mid Western Highway, Grenfell	
25	240	Wagga Ardlethan Road	MR78 Olympic Highway, Wagga Wagga	HW17 Newell Highway, Ardlethan	
25	241	Brial Street, Boorowa	MR248 Rugby Road	MR241 Court Street	
25	241	Court Street, Boorowa	MR241 Brial Street	MR241 Pudman Street	
25	241	Pudman Street, Boorowa	MR241 Court Street	MR56 Lachlan Valley Way, (Marsden Street)	
25	241	Young Road, Boorowa	MR56 Lachlan Valley Way	MR78 Olympic Highway, Young	
25	241	Milvale Road	MR78 Olympic Highway, Young	MR241 Waratah Street, Temora	
25	241	Waratah Street, Temora	MR241 Milvale Road	MR84 Burley Griffin Way	
25	243	Sheahan Drive, Gundagai	HW2 Hume Highway	William Street	
25	243	West Street, Gundagai	William Street	Sheridan Street	
25	243	Canola Way (Gundagai Road)	Junee Gundagai Shire Boundary	MR78 Olympic Highway, Junee	

Туре	Road	Road Name	Starting Point	Finishing Point	Conditions
25	No 243	Canola Way (Old	MR78 Olympic	MR57 Goldfields	
23	243	Junee Road), Junee	Highway, Junee	Way, Old Junee	
25	243	Canola Way, Old	MR57 Goldfields	HW17 Newell	
		Junee	Way, Old Junee	Highway, Grong	
				Grong	
25	244	Carrathool Road, Hillston	HW6 Mid Western	7606 Tabbita Lane	
25	248	Rugby Road,	Highway MR241 Brial Street	Boorowa / Upper	
20	210	Boorowa	Witz II Bildi Street	Lachlan Boundary,	
				Oldmangunyah	
				Creek	
25	254	Whitton Road, Yenda	MR84 Burley Griffin Way	Yenda Leeton Road	
25	254	Yenda Leeton Road,	MR80 Irrigation Way	Whitton Stock Route	
		Yenda		Road	
25	278	Wee Jasper Road,	HW4 Snowy	Bombowlee Creek	
25	278	Tumut Wee Jasper Road,	Mountains Highway Redhill Road.	Road Overhead power	
23	270	Buccleuch State	Buccleuch State	lines, approx 850m	
		Forest	Forest Boundary	north of Fairview	
			·	Road	
25	278	Wee Jasper Road,	Unnamed Private	Unnamed Private	All drivers are
		Buccleuch State Forest	Plantation Access Road, approx 1.9km	Plantation Access Road, approx 3.9km	required to hold a current Forest
		1 01031	east of Jeremiah	east of Jeremiah	Operators License
			Road	Road	and follow Contractor
					Haulage Operations
25	279	Gocup Road, Tumut	HW4 Snowy	MR279 Mount Street,	Plans
23	217	Gocup Road, Fulliat	Mountains Highway	South Gundagai	
25	279	Middle Street, South Gundagai	HW2 Hume Highway	Mount Street	
25	279	Mount Street, South	Middle Street	South Street	
		Gundagai			
25	279	South Street, South	MR279 Mount Street	HW2 Hume Highway	
25	280	Gundagai Tumut Road,	HW4 Snowy	Selwyn Street,	
20	200	Adelong	Mountains Highway,	Adelong	
			Adelong	, and the second	
25	280	Wondalga Road, Gilmore	MR85 Batlow Road	Green Hills Access Road	
25	284	Tumbarumba Little	HW2 Hume Highway,	MR85 Gilmore	
		Billabong Road, Little	Little Billabong	Jingellic Road,	
25	201	Billabong	LDA/24 C	Tumbarumba	Nia ana di di
25	296	Barratta Road, Pretty Pine	HW21 Cobb Highway	Balpool Road	No operation during school bus hours
		FILE			8:00 - 9:00 am and
					3:30 - 4:30 pm
25	296	Barratta Road	MR319 Barham	Property entrance	Seasonal, open only
		(Moulamein Road),	Maude Road	(Sheepwash lagoon)	in Nov, Dec, March
		Moulamein		14.6km east of Wakool Conargo	April and May
				Shire Boundary	
25	296	Moulamein Kyalite	MR319 Barham	MR694 Yanga Way	
		Road, Kyalite	Maude Road,	(Tooleybuc Balranald	
05	24.4	Maharit	Moulamein	Road)	
25	314	Mulwala Corowa	Bridge over Murray	MR86 Federation	

		Road, Mulwala	River at NSW / Vic	Way, Corowa	
			Border, Mulwala		
Type	Road No	Road Name	Starting Point	Finishing Point	Conditions
25	319	Barham Nr Maude Road, Barham	NSW / Vic Border	MR296 Tallow Street, Moulamein	
25	319	Barham Nr Maude	MR296 Tallow Street,	Wakool Conargo	
		Road, Moulamein	Moulamein	Shire Boundary,	
				approx 2.1km east of Billabong Creek	
25	319	Maude Road, Moulamein	Wakool / Conargo Shire Boundary	Wanganella Moulamein Road	Seasonal, open only in Nov, Dec, March April and May
25	319	Barham Maude	Hay Conargo Shire	MR514 Hay Penarie	April and May
		Road, Hay	Boundary	Road	
25	321	Kidman Way,	HW17 Newell	HW14 Sturt Highway,	
		Jerilderie	Highway, Jerilderie	Darlington Point	
25	321	Kidman Way,	HW14 Sturt Highway,	Willandra Road,	
		Darlington Point	Darlington Point	Griffith	
25	321	Jondaryan Road,	Willandra Road,	MR80 Banna	
		Griffith	Griffith	Avenue, Griffith	
25	321	Crossing Street,	MR80, Banna	MR321, Wakaden	
		Griffith	Avenue	Street	
25	321	Wakaden Street	Crossing Street	MR321 Rankins	
				Springs Road	
25	321	Rankins Springs	Wakaden Street	HW6 Mid Western	
		Road, Griffith	1.5101.0	Highway	
25	323	Daysdale Jerilderie Road	MR131 Corowa Urana Road	HW17 Newell Highway	
25	331	Jingellic Road,	MR85 Gilmore	Hulmes Road,	
20	001	Jingellic	Jingellic Road	approx 17.35km west	
		3 ingoine	Jingomo rtoda	of MR85 Gilmore	
				Jingellic Road	
25	331	Jingellic Road,	HW2 Hume Highway	Dunoon, approx	
		Holbrook	3 7	2.5km east of	
				Hendersons Road	
25	331	Holbrook Walbundrie	HW2 Hume Highway	MR78 Olympic	
		Road, Holbrook	Ů,	Highway, Culcairn	
25	331	Holbrook Walbundrie	MR78 Olympic	MR125 Albury Urana	
		Road	Highway, Culcairn	Road, Walbundrie	
25	331	Holbrook Walbundrie	MR125 Albury Urana	MR131 Corowa	
		Road, Holbrook	Road, Walbundrie	Urana Road,	
				Walbundrie	
25	341	Barham Road,	MR319 Barham	Perricoota Road	
		Barham	Maude Road	(Intersection MR7605	
	<u> </u>		1	Barham Road)	
25	356	Berrigan Oaklands	HW20 Riverina	Old Corowa Road,	
0-	0.45	Road	Highway, Berrigan	Oaklands	
25	363	Barooga Berrigan	HW20 Riverina	MR550 Mulwala	
		Road	Highway, Berrigan	Barooga Road, Barooga	
25	368	Monia Gap Road	HW6 Mid Western	MR80 Kidman Way,	
20		(Rankins Springs	Highway, Rankins	Hillston	
		Hillston Road),	Springs		
		Hillston	- Skiiilda		
25	370	Howlong Brocklesby	HW20 Riverina	MR125 Albury Urana	
		Road (Albury Road),	Highway	Road, Walbundrie	
		Howlong	J - J		
25	370	Howlong Kywong	MR125 Albury Urana	MR59 Boomerang	

		Road, Walbundrie	Road, Walbundrie	Way, (Collingullie Jerilderie Road), Lockhart	
Туре	Road No	Road Name	Starting Point	Finishing Point	Conditions
25	370	Green Street, Lockhart	MR59 Boomerang Way, Collingullie Jerilderie Road, Lockhart	Urana Street	To be used as an alternative route when detours are in place on MR59 Boomerang Way, Collingullie Jerilderie Road
25	370	Howlong Kywong Road (Narrandera Road), Lockhart	Urana Street, Lockhart	HW14 Sturt Highway	
25	371	Rankins Springs Lake Cargelligo Road	HW6 Mid Western Highway, Rankins Springs	MR501 Lachlan Valley Way, Lake Cargelligo	
25	379	Wombat Road, Harden	MR84 Burley Griffin Way	MR78 Olympic Highway	
25	380	Cunningar Road, Harden	MR84 Burley Griffin Way	Harden Boorowa Shire Boundary, approx 2.5km east of Cusak Road	Deliveries only to properties with road frontage. Drive in and drive out in forward direction only.
25	381	McMahons Reef Road, Jugiong	MR381 Riverside Drive	Northbound Ramp On to HW2 Hume Highway	
25	381	Riverside Drive, Jugiong	HW2 Hume Highway, approx 400m north of McMahons Reef Road	HW2 Hume Highway, approx 400m south of Kitticarrara Road	
25	381	Jugiong Road, Jugiong	MR381 Riverside Drive	Northbound Off Ramp from HW2 Hume Highway	
25	384	Tumbarumba Road, Wagga Wagga	HW14 Sturt Highway, Alfredtown	MR284 Tumbarumba Little Billabong Road	
25	385	Urana Morundah Road	HW17 Newell Highway, Morundah	MR59 Boomerang Way (Collingullie Jerilderie Road), Jerilderie	
25	386	Moulamein Swan Hill Road, Moulamein	MR467 Swan Hill Kyalite Road	MR319 Barham Maude Road	
25	391	Barmah Road, Moama	HW21 Cobb Highway	Bridge over Murray River, Barmah	
25	398	Mary Gilmore Way, Coolamon	MR240 Wagga Wagga Ardlethan Road	MR84 Burley Griffin Way, Ardlethan	
25	398	Mary Gilmore Way, Ariah Park	MR84 Burley Griffin Way	MR57 Goldfields Way, Barmedman	
25	398	Mary Gilmore Way, Barmedman	MR57 Goldfields Way, Barmedman	Bland Weddin Shire Boundary, Approx 4kms east of Euroka Road	
25	410	Kidman Way, Hillston	Oxley Avenue, Hillston	Carrathool Cobar Shire Boundary, near Willanthry Bridge	
25	431	Arumpo Road,	HW22 Silver City	Wentworth /	

		Dareton	Highway	Balranald Shire Boundary	
Туре	Road No	Road Name	Starting Point	Finishing Point	Conditions
25	467	Swan Hill Kyalite Road, Kyalite	Murray River Bridge at Swan Hill	MR694 Tooleybuc Balranald Road	
25	501	Lachlan Valley Way, Gunbar	HW21 Cobb Highway	MR80 Mossgiel Griffith Road	
25	501	Lachlan Valley Way, Hillston	MR410 Willanthry Bridge The Priory Road	Carrathool Lachlan Shire Boundary, approx 8.5kms west of Mount Daylight Road	
25	514	Oxley Road (Hay Penarie Road)	HW21 Cobb Highway	MR67 Balranald / Ivanhoe Road	
25	539	Whitton Darlington Point Road, Darlington Point	MR321 Kidman Way	MR80 Irrigation Way	
25	543	The Rock Collingullie Road	MR78 Olympic Highway	Wagga Wagga Lockhart Shire Boundary, Mitchell Boundary Road	
25	543	The Rock Collingullie Road, Collingullie	Wagga Wagga Lockhart Shire Boundary, Mitchell Boundary Road	MR59 Boomerang Way, Collingullie Jerilderie Road	Only to be used in the event of a declared emergency
25	543	Old Narrandera Road, Wagga Wagga	MR543 Mundowy Lane	MR543 Millwood Road	
25	543	Millwood Road, Euberta	Old Narrandera Road	Cowabbie Street, (MR240 Coolamon Road)	
25	547	Jindera Walla Park Road, Jindera	MR125 Albury Urana Road	MR331 Holbrook Walbundrie Road	
25	550	Mulwala Tocumwal Road	MR314 Yarrawonga Corowa Road	HW17 Newell Highway, Tocumwal	
25	552	Conargo Road, Deniliquin	HW17 Newell Highway	HW20 Riverina Highway	
25	564	Jerilderie Berrigan Road	HW17 Newell Highway	HW20 Riverina Highway	
25	583	Murray Valley Highway (Euston Robinvale Road)	NSW / Vic Border, Robinvale	HW14 Sturt Highway, Euston	
25	596	Morundah Road, Morundah	HW17 Newell Highway	MR321 Kidman Way, Coleambally	
25	628	Tooma Road, Tumbarumba	MR85 Batlow Road	Maragle Road	
25	639	West Wyalong Bypass, Showground Road, West Wyalong	HW17 Newell Highway, West Wyalong	Railway Road, West Wyalong	
25	639	West Wyalong Bypass, Compton Road, West Wyalong	Railway Road, West Wyalong	HW17 Newell Highway, Wyalong	
25	688	Wodonga Place, Albury	HW20 Riverina Highway, (Hume Street)	NSW / Victorian Border	
25	688	Young Street, Albury	HW20 Riverina Highway	MR688 North Street	
25	688	North Street, Albury	MR688 Young Street	MR688 Mate Street	
25	688	Mate Street, Albury	MR688 North Street	Union Street	

Road No	Road Name	Starting Point	Finishing Point	Conditions
688	Wagga Road, Albury	Union Street	MR688 Thurgoona Drive	
688	Albury	MR688 Wagga Road	HW2 Hume Highway, eastern side of interchange	
694	Yanga Way, Tooleybuc	Bridge over Murray River at Tooleybuc	HW14 Sturt Highway, Balranald	
7602	Broadleaf Park Road, Rosewood		Green Hills Access Road	
7603	Elliott Way, Tumbarumba	MR628 Tooma Road	East Bago Powerline Road, approx 21km east of MR628 Tooma Road	Travel not permitted during the following hours on school days: 8am-9am and 3:30pm-4:30pm. Route must be used in dry weather only Forests NSW to use in accordance with the Memorandum of Understanding between Forests NSW and Council
7605	Deniliquin Barham Road, Deniliquin	HW21 Cobb Highway	(Intersection MR341	
7606	Tabbita Lane, Hillston	MR80 Kidman Way	MR244 Carrathool Road	
7608	Road, Narrandera	HW17 Newell Highway	MR84 Burley Griffin Way	
7610		HW2 Hume Highway	Orion Street	
7610	Yass Valley Way, Yass	Orion Street, Yass	Yass Salesyards on Yass Valley Way, Yass	Permanent gazettal for incident management under Traffic Control when a section of the Hume Highway is closed between HW15 Barton Highway and Yass Valley Way (Western Exit), Yass Service Centre, Yass
7610	Yass Valley Way, Yass	Yass Saleyards on Yass Valley Way	HW15 Barton Highway	
		Private Road		
Road No	Road Name	Starting Point	Finishing Point	Conditions
	Bachelor Valley Way, Adelong	HW4 Snowy Mountains Highway	Visy Pulp & Paper facility	
	No 688 688 694 7602 7603 7605 7606 7610 7610 Road	No688Wagga Road, Albury688Thurgoona Drive, Albury694Yanga Way, Tooleybuc7602Broadleaf Park Road, Rosewood7603Elliott Way, Tumbarumba7606Tabbita Lane, Hillston7608Narrandera Barellan Road, Narrandera7610Yass Valley Way, Yass7610Yass Valley Way, Yass7610Yass Valley Way, YassRoad NoRoad NameBachelor Valley Way,	No	No 688 Wagga Road, Albury Union Street MR688 Thurgoona Drive Drive

		South \	Western Region State F		
Туре	Road	Road Name	Bago State Forest Starting Point	Finishing Point	Conditions
25	No	Ash Creek Road, Bago State Forest	MR7603 Elliott Way	Bullongra Road	All drivers are required to hold a current Forest Operators License and follow Contractor Haulage Operations Plans
25		Bago Creek Road, Bago State Forest	MR85 Batlow Road	Bullongra Road	All drivers are required to hold a current Forest Operators License and follow Contractor Haulage Operations Plans
25		Bago Forest Way, Bago State Forest	Bullongra Road	Yellowin Access Road	All drivers are required to hold a current Forest Operators License and follow Contractor Haulage Operations Plans
25		Blowering Camp Road, Bago State Forest	Yellowin Access Road	Foreshaw Road	All drivers are required to hold a current Forest Operators License and follow Contractor Haulage Operations Plans
25		Bobtail Gully Road, Bago State Forest	The Boulevarde	Charcoal Gap Road	All drivers are required to hold a current Forest Operators License and follow Contractor Haulage Operations Plans.
25		Browns Forest Road, Bago State Forest	Central Logging Road	Bago Forest Way	All drivers are required to hold a current Forest Operators License and follow Contractor Haulage Operations Plans
25		Bullongra Road, Bago State Forest	Ash Creek Road	Bago Creek Road	All drivers are required to hold a current Forest Operators License and follow Contractor Haulage Operations Plans
25		Bullongra Road, Bago State Forest	Bago Creek Road	Yellowin Access Road	All drivers are required to hold a current Forest Operators License and follow Contractor Haulage Operations Plans

Туре	Road No	Road Name	Starting Point	Finishing Point	Conditions
25		Central Logging Road, Bago State Forest	Kopsens Road	Posthumers Lane	All drivers are required to hold a current Forest Operators License and follow Contractor Haulage Operations Plans
25		Charcoal Gap Road, Bago State Forest	A point approx 1.2 km west of Bobtail Gully Road	A point approx 0.5 km east of Bobtail Gully Road	All drivers are required to hold a current Forest Operators License and follow Contractor Haulage Operations Plans.
25		Dog Tree Road, Bago State Forest	State Forest Boundary, approx 700m south of The Boulevarde	The Boulevarde	
25		Kopsens Road, Bago State Forest	MR85 Batlow Road	Bago Forest Way	All drivers are required to hold a current Forest Operators License and follow Contractor Haulage Operations Plans
25		Long Point Road, Bago State Forest	Bago Creek Road	Gravel Turnaround, approx 3.5km south of Bago Creek Road	All drivers are required to hold a current Forest Operators License and follow Contractor Haulage Operations Plans
25		Posthumers Lane, Bago State Forest	Central Logging Road	A point approx 830m North of Settlement Track	All drivers are required to hold a current Forest Operators License and follow Contractor Haulage Operations Plans
25		Snubba Road, Bago State Forest	Bago Forest Way	Yellowin Access Road	All drivers are required to hold a current Forest Operators License and follow Contractor Haulage Operations Plans
25		The Boulevarde, Bago State Forest	Dog Tree Road	Bobtail Gully Road	All drivers are required to hold a current Forest Operators License and follow Contractor Haulage Operations Plans.
25		Wombeys Feeder Road, Bago State Forest	MR85 Batlow Road	Lockinvar Feeder Road	All drivers are required to hold a current Forest Operators License and follow Contractor

			1		Haulage Operations
					Plans
25		Yellowin Access Road, Bago State Forest	Bullongra Road	Blowering Camp Road	All drivers are required to hold a current Forest Operators License and follow Contractor Haulage Operations Plans
			Buccleuch State Fore		
Type	Road No	Road Name	Starting Point	Finishing Point	Conditions
25		86 Feeder Road, Buccleuch State Forest	Causeway Road	Buccleuch State Forest boundary, approx 1.3km from Causeway Road	All drivers are required to hold a current Forest Operators License and follow Contractor Haulage Operations Plans.
25		Argalong Road, Buccleuch State Forest	Stock grid on Western Boundary of State Forest, approx 2.4km west of Culburra Road	Private Timberlands Plantation, Approx 280m east of Jumpers Still Road	All drivers are required to hold a current Forest Operators License and follow Contractor Haulage Operations Plans
25		Argalong Road, Buccleuch State Forest	Chinamans Creek Road	Hume and Hovell Walking Track	All drivers are required to hold a current Forest Operators License and follow Contractor Haulage Operations Plans
25		Argalong Stock Route, Buccleuch State Forest	Brindabella Road	Argalong Road	All drivers are required to hold a current Forest Operators License and follow Contractor Haulage Operations Plans
25		Barnetts Creek Road, Buccleuch State Forest	Brindabella Road	Little Oaks Creek Road	All drivers are required to hold a current Forest Operators License and follow Contractor Haulage Operations Plans
25		Bilapaloola Road, Buccleuch State Forest	Brindabella Road	Red Hill Road	
25		Billo Short Cut Road, Buccleuch State Forest	Bilapaloola Road	Cotterills Road	All drivers are required to hold a current Forest Operators License and follow Contractor Haulage Operations Plans
25		Billo Trig Road, Buccleuch State Forest	Bilapaloola Road	State Forest Boundary, Black Ridge Road	All drivers are required to hold a current Forest

	T	T	T	
				Operators License and follow Contractor Haulage Operations Plans
25	Bobby Glens Road, Buccleuch State Forest	Argalong Stock Route	Masons Road	All drivers are required to hold a current Forest Operators License and follow Contractor Haulage Operations Plans
25	Bombowlee Creek Road, Buccleuch State Forest	Buccleuch State Forest Boundary, approx 950m east of Black Ridge Road	Bilapaloola Road	
25	Boyds Road, Buccleuch State Forest	Hallorans Road	Argalong Stock Route	All drivers are required to hold a current Forest Operators License and follow Contractor Haulage Operations Plans
25	Brindabella Road, Buccleuch State Forest	Bilapaloola Road	Wyora Road	All drivers are required to hold a current Forest Operators License and follow Contractor Haulage Operations Plans
25	Bungongo Road, Bungongo State Forest	Adjungbilly Road	Bungongo Forest Boundary, approx 17km from Adjungbilly Road	All drivers are required to hold a current Forest Operators License and follow Contractor Haulage Operations Plans.
25	Causeway Road, Buccleuch State Forest	Whitegate Road	86 Feeder Road	All drivers are required to hold a current Forest Operators License and follow Contractor Haulage Operations Plans.
25	Chinamans Creek Road, Buccleuch State Forest	Brindabella Road	Argalong Road	All drivers are required to hold a current Forest Operators License and follow Contractor Haulage Operations Plans
25	Cockatoo Road, Buccleuch State Forest	Brindabella Road	Fairview Road	All drivers are required to hold a current Forest Operators License and follow Contractor Haulage Operations Plans
25	Cotterills Road, Buccleuch State Forest	Brindabella Road	Rosettes Road	Northbound direction only from Brindabella Rd to

	T	T	T		Rosettes Rd All
					drivers are required to hold a current Forest Operators License and follow Contractor Haulage Operations Plans
Type	Road No	Road Name	Starting Point	Finishing Point	Conditions
25		Cotterills Road, Buccleuch State Forest	Rosettes Road	Mitchells Road	All drivers are required to hold a current Forest Operators License and follow Contractor Haulage Operations Plans
25		Couragago Road, Buccleuch State Forest	MR278 Tumut Wee Jasper Road	Wee Jasper Forest Road	All drivers are required to hold a current Forest Operators License and follow Contractor Haulage Operations Plans
25		Crupper Creek Road, Buccleuch State Forest	Brindabella Road	Crupper Creek Quarry, approx 3.3km from Brindabella Road	All drivers are required to hold a current Forest Operators License and follow Contractor Haulage Operations Plans
25		Fairview Road, Buccleuch State Forest	MR278 Tumut Wee Jasper Road	Wee Jasper Forest Road	All drivers are required to hold a current Forest Operators License and follow Contractor Haulage Operations Plans
25		Hainsworth Road,	Jumpers Still Road	Compartment 857	All drivers are
		Buccleuch State Forest		Boundary, approx 3km from Jumpers Still Road	required to hold a current Forest Operators License and follow Contractor Haulage Operations Plans
25		Hallorans Road, Buccleuch State Forest	Brindabella Road	Chinamans Creek Road	All drivers are required to hold a current Forest Operators License and follow Contractor Haulage Operations Plans
25		Hartwig Road, Buccleuch State Forest	Cockatoo Road	Wee Jasper Forest Road	All drivers are required to hold a current Forest Operators License and follow Contractor Haulage Operations Plans
25		Herlihys Road, Buccleuch State	Argalong Stock Route	McDonnells Road	All drivers are required to hold a

		Forest	1		current Forest
		Forest			Operators License
					and follow Contractor
					Haulage Operations Plans
Туре	Road No	Road Name	Starting Point	Finishing Point	Conditions
25		Honeysuckle Road, Buccleuch State Forest	Redhill Road	Intersection at plantation Boundary approx 7kms west of Redhill Road	All drivers are required to hold a current Forest Operators License and follow Contractor Haulage Operations Plans.
25		Jumpers Still Road, Buccleuch State Forest	Hainsworths Road	Hallorans Road	All drivers are required to hold a current Forest Operators License and follow Contractor Haulage Operations Plans
25		Lee Archers Road, Buccleuch State Forest	Cotterills Road	Fairview Road	All drivers are required to hold a current Forest Operators License and follow Contractor Haulage Operations Plans
25		Limestone Creek Road, Buccleuch State Forest	Ridge Road	Nottingham Road	All drivers are required to hold a current Forest Operators License and follow Contractor Haulage Operations Plans
25		Masons Road, Buccleuch State Forest	Argalong Stock Route	Argalong Road	All drivers are required to hold a current Forest Operators License and follow Contractor Haulage Operations Plans
25		McDonnells Road, Buccleuch State Forest	Brindabella Road	Argalong Road	All drivers are required to hold a current Forest Operators License and follow Contractor Haulage Operations Plans
25		Micalong Road, Buccleuch State Forest	Brindabella Road	Plantation boundary, Approx 8km from Brindabella Road	All drivers are required to hold a current Forest Operators License and follow Contractor Haulage Operations Plans
25		Mitchells Road, Buccleuch State Forest	Fairview Road	Wee Jasper Forest Road	All drivers are required to hold a current Forest Operators License

Туре	Road	Road Name	Starting Point	Finishing Point	and follow Contractor Haulage Operations Plans Conditions
25	No	Nottingham Road,	Brindabella Road	Forest Boundary,	All drivers are
		Buccleuch State Forest		Approx 1.5km north of Snow Gum Fire Trail	required to hold a current Forest Operators License and follow Contractor Haulage Operations Plans
25		Pattersons Road, Buccleuch State Forest	Wee Jasper Forest Road	Mitchells Road	All drivers are required to hold a current Forest Operators License and follow Contractor Haulage Operations Plans
25		Pheasant Creek Road, Buccleuch State Forest	Wee Jasper Forest Road	Wee Jasper Forest Road	All drivers are required to hold a current Forest Operators License and follow Contractor Haulage Operations Plans
25		Redhill Access Road, Buccleuch State Forest	Bilapaloola Road	Honeysuckle Road	All drivers are required to hold a current Forest Operators License and follow Contractor Haulage Operations Plans
25		Redhill Road, Buccleuch State Forest	Billapaloola Road	Redhill Road, Buccleuch State Forest Boundary	
25		Redhill Road, Buccleuch State Forest	Honeysuckle Road	Billapaloola Road	All drivers are required to hold a current Forest Operators License and follow Contractor Haulage Operations Plans.
25		Redhill Road, Buccleuch State Forest	MR278 Tumut Wee Jasper Road	Honeysuckle Road	All drivers are required to hold a current Forest Operators License and follow Contractor Haulage Operations Plans
25		Reedy Creek Road, Buccleuch State Forest	Billo Trig Road	State Forest Boundary, Black Ridge Road	All drivers are required to hold a current Forest Operators License and follow Contractor Haulage Operations Plans
25		Ridge Road, Buccleuch State Forest	Brindabella Road	Nottingham Road	All drivers are required to hold a current Forest

Туре	Road	Road Name	Starting Point	Finishing Point	Operators License and follow Contractor Haulage Operations Plans Conditions
25	No	Roberts Road, Buccleuch State Forest	Fairview Road	MR278 Tumut Wee Jasper Road	All drivers are required to hold a current Forest Operators License and follow Contractor Haulage Operations Plans
25		Rosettes Road, Buccleuch State Forest	Bilapaloola Road	Wyangle Road	All drivers are required to hold a current Forest Operators License and follow Contractor Haulage Operations Plans
25		Stringy Bark Road, Buccleuch State Forest	McDonnells Road	Webbs Road	All drivers are required to hold a current Forest Operators License and follow Contractor Haulage Operations Plans
25		Swamp Road. Buccleuch State Forest	Micalong Road	Plantation boundary, Approx 2.8km from Micalong Road	All drivers are required to hold a current Forest Operators License and follow Contractor Haulage Operations Plans
25		Tates Road, Buccleuch State Forest	Couragago Road	Roberts Road	All drivers are required to hold a current Forest Operators License and follow Contractor Haulage Operations Plans
25		Tumorrama Trig Road, Buccleuch State Forest	Cockatoo Road	Wee Jasper Forest Road	All drivers are required to hold a current Forest Operators License and follow Contractor Haulage Operations Plans
25		Webbs Road, Buccleuch State Forest	Brindabella Road	Argalong Stock Route	All drivers are required to hold a current Forest Operators License and follow Contractor Haulage Operations Plans
25		Wee Jasper Forest Road, Buccleuch State Forest	Brindabella Road	MR278 Tumut Wee Jasper Road	All drivers are required to hold a current Forest Operators License and follow Contractor

					Haulage Operations Plans
Туре	Road No	Road Name	Starting Point	Finishing Point	Conditions
25		Whitegate Road, Buccleuch State Forest	Billapaloola Road	Buccleuch State Forest boundary, approx 4.8km from Billapaloola Road	All drivers are required to hold a current Forest Operators License and follow Contractor Haulage Operations Plans.
25		Wyangle Road, Buccleuch State Forest	Rosettes Road	Brindabella Road	All drivers are required to hold a current Forest Operators License and follow Contractor Haulage Operations Plans
25		Yankee Ned Road, Buccleuch Forest	Wee Jasper Forest Road	T intersection approx 2.7km from Wee Jasper Forest Road	All drivers are required to hold a current Forest Operators License and follow Contractor Haulage Operations Plans
			Carabost State Fores	st	
Туре	Road No	Road Name	Starting Point	Finishing Point	Conditions
25m		Akuna Road, Carabost State Forest	Arkuna Road	Railway Crossing, approx 4km from Arkuna Road	All drivers are required to hold a current Forest Operators License and follow Contractor Haulage Operations Plans.
25m		Arkuna Road, Carabost State Forest	Downfall Road, approx 4.5km north west of Canaarvan Road	Downfall Road, approx 1km north west of Canaarvan Road	All drivers are required to hold a current Forest Operators License and follow Contractor Haulage Operations Plans.
25m		Canaarvan Road, Carabost State Forest	Downfall Road, approx 8km from MR284 Tumbarumba Little Billabong Road	Downfall Road, approx 1km from MR284 Tumbarumba Little Billabong Road	All drivers are required to hold a current Forest Operators License and follow Contractor Haulage Operations Plans.
25m		Coppabella Road, Carabost State Forest	Carabost Forest Boundary, approx 600m south of Logans Road	Maginitys Gap Road	
25m		Cararoo Road, Carabost State Forest	MR284 Tumbarumba Little Billabong Road	Maginnitys Gap Road	All drivers are required to hold a current Forest Operators License and follow Contractor Haulage Operations

					Plans.
25		Coromandel Road, Carabost State Forest	Canaarvan Road	Unnamed Road, approx 900m south of Canaarvan Road	All drivers are required to hold a current Forest Operators License and follow Contractor Haulage Operations Plans.
Туре	Road No	Road Name	Starting Point	Finishing Point	Conditions
25m		Frontage Road, Carabost State Forest	Carabost Coppabella Road	Short Cut Road	All drivers are required to hold a current Forest Operators License and follow Contractor Haulage Operations Plans.
25m		Middle Road, Carabost State Forest	Cararoo Road	Rosewood Road	All drivers are required to hold a current Forest Operators License and follow Contractor Haulage Operations Plans.
25m		Red Gum Flat Road, Carabost State Forest	Tumbarumba MR284 Tumbarumba Little Billabong Road	Short Cut Road	All drivers are required to hold a current Forest Operators License and follow Contractor Haulage Operations Plans.
25m		Short Cut Road, Carabost State Forest	MR284 Tumbarumba Little Billabong Road	Western Access Road	All drivers are required to hold a current Forest Operators License and follow Contractor Haulage Operations Plans.
25m		Stoney Creek Road, Carabost State Forest	MR284 Tumbarumba Little Billabong Road	Strip Road	All drivers are required to hold a current Forest Operators License and follow Contractor Haulage Operations Plans.
25m		Strip Road, Carabost State Forest	Short Cut Road	Stony Creek Road	All drivers are required to hold a current Forest Operators License and follow Contractor Haulage Operations Plans.
25		Umbango Creek Road, Carabost State Forest	Canaarvan Road	Umbango Road, approx 5km from Canaarvan Road	All drivers are required to hold a current Forest Operators License and follow Contractor Haulage Operations Plans.
25		Unnamed Road,	Coromandel Road,	MR284 Tumbarumba	All drivers are

		1		1	T-
		Willmotts Grassdale Plantation Block, Carabost State Forest	approx 900m south of Canaarvan Road	Little Billabong Road	required to hold a current Forest Operators License and follow Contractor Haulage Operations Plans.
25m		Western Access Road, Carabost State Forest	Short Cut Road	Western Fire Road	All drivers are required to hold a current Forest Operators License and follow Contractor Haulage Operations Plans.
			Green Hills State For	net .	
Туре	Road	Road Name	Starting Point	Finishing Point	Conditions
Турс	No	Rodu Name			Conditions
25		Adelong Creek Road, Green Hills State Forest	Old Tumbarumba Road	Green Hills Access Road	All drivers are required to hold a current Forest Operators License and follow Contractor Haulage Operations Plans.
25		Airtruk Road, Green Hills State Forest	MR7602 Broadleaf Park Road	Willigobung Road	All drivers are required to hold a current Forest Operators License and follow Contractor Haulage Operations Plans.
25		Back Kunama Road, Green Hills State Forest	MR85 Batlow Road	Approx 50m east of MR85 Batlow Road	All drivers are required to hold a current Forest Operators License and follow Contractor Haulage Operations Plans.
25		Bago Creek Road, Green Hills State Forest	Nursery Access Road	MR7602 Broadleaf Park Road	All drivers are required to hold a current Forest Operators License and follow Contractor Haulage Operations Plans.
25		BB Feeder Road, Green Hills State Forest	Green Hills Access Road	Wilsons Road, Green Hills State Forest Boundary	All drivers are required to hold a current Forest Operators License and follow Contractor Haulage Operations Plans.
25		Booths Access Road, Green Hills State Forest	MR7602 Broadleaf Park Road	Pierces Boundary Road	All drivers are required to hold a current Forest Operators License and follow Contractor Haulage Operations Plans.
25		Carrs Road, Green	Lochinvar Feeder	MR7602 Broadleaf	All drivers are

	T	Lilla Chata Farrat	Dood	Davis David	manufacility to the c
		Hills State Forest	Road	Park Road	required to hold a current Forest Operators License and follow Contractor Haulage Operations Plans.
Type	Road No	Road Name	Starting Point	Finishing Point	Conditions
25		Courabyra North Road, Green Hills State Forest	Airtruk Road	MR7602 Broadleaf Park Road	All drivers are required to hold a current Forest Operators License and follow Contractor Haulage Operations Plans.
25		Green Hills Access Road, Green Hills State Forest	Lower Bago Road	MR280 Wondalga Road	
25		Green Hills Forest Way, Green Hills State Forest	Green Hills Access Road	Green Hills Access Road, (Adelong Creek Road)	All drivers are required to hold a current Forest Operators License and follow Contractor Haulage Operations Plans.
25		Horse Creek Road, Green Hills Forest Road	MR7602 Broadleaf Park Road	MR7602 Broadleaf Park Road	All drivers are required to hold a current Forest Operators License and follow Contractor Haulage Operations Plans.
25		Kendalls Feeder Road, Green Hills State Forest	Green Hills Access Road	Pierces Boundary Road	All drivers are required to hold a current Forest Operators License and follow Contractor Haulage Operations Plans.
25		Lochinvar Feeder Road, Green Hills State Forest	MR85 Batlow Road	MR7602 Broadleaf Park Road	All drivers are required to hold a current Forest Operators License and follow Contractor Haulage Operations Plans.
25		Lower Bago Road, Green Hills State Forest	MR85 Batlow Road	Yaven Creek Road	
25		Monterey Road, Green Hills State Forest	Kendall Feeder Road	Wilty's Road	All drivers are required to hold a current Forest Operators License and follow Contractor Haulage Operations Plans.
25		Nursery Access Road, Green Hills State Forest	MR85 Batlow Road	Lochinvar Feeder Road	All drivers are required to hold a current Forest Operators License

					and follow Contractor Haulage Operations Plans.
Type	Road No	Road Name	Starting Point	Finishing Point	Conditions
25		Old Tumbarumba Road, Green Hills State Forest	Green Hills Access Road	Adelong Creek Road	All drivers are required to hold a current Forest Operators License and follow Contractor Haulage Operations Plans.
25		Sailors Road, Green Hills State Forest	MR85 Batlow Road	Carrs Road	All drivers are required to hold a current Forest Operators License and follow Contractor Haulage Operations Plans.
25		Scotties Hut Road, Green Hills State Forest	Green Hills Access Road	Adelong Creek Road	All drivers are required to hold a current Forest Operators License and follow Contractor Haulage Operations Plans.
25		Sharps Creek Road, Green Hills State Forest	Green Hills Forest Way	Northern Boundary Road	All drivers are required to hold a current Forest Operators License and follow Contractor Haulage Operations Plans.
25		65 Feeder Road, Green Hills State Forest	Green Hills Forest Way	Sharps Creek Road	All drivers are required to hold a current Forest Operators License and follow Contractor Haulage Operations Plans.
25		Toners Road, Green Hills State Forest	Kendalls Feeder Road	Green Hills Forest Way	All drivers are required to hold a current Forest Operators License and follow Contractor Haulage Operations Plans.
25		West Branch Feeder Road, Green Hills State Forest	Adelong Creek Road	Old Tumbarumba Road, Green Hills State Forest Boundary	All drivers are required to hold a current Forest Operators License and follow Contractor Haulage Operations Plans.
25		Willigobung Road, Green Hills State Forest	MR7602 Broadleaf Park Road	Baked Apples Road	All drivers are required to hold a current Forest Operators License and follow Contractor Haulage Operations

					Plans.
			Alleren Old O		
Туре	Road	Road Name	Albury Shire Counci Starting Point	Finishing Point	Conditions
Type	No	Noau Name	Starting Fount	i illisillig Foliit	Conditions
25		Annette Crescent, Albury	Catherine Crescent	Entire length, approx 350m from Catherine Crescent	
25		Ariel Drive, Albury	Bennu Circuit	Entire length, approx 350m from Bennu Circuit	
25		Atkins Street, Albury	HW20 Riverina Highway, (Young Street)	Entire length, approx 150m west of Townsend Street	
25		Batten Street, Albury	Boronia Street	Entire length, approx 150m from Boronia Street	
25		Bennu Circuit, Albury	HW20 Riverina Highway	Entire length, approx 300m east of Ariel Drive	
25		Boronia Street, Albury	Union Street	Nowra Street	
25		Buchorn Street, Albury	MR125 Albury Urana Road	Wahroonga Road	
25		Catherine Crescent, Albury	MR688 Thurgoona Drive	MR688 Wagga Road	
25		Ceres Drive, Albury	Racecourse Road	Terry Circuit	
25		Conrad Place, Albury	Dallinger Road	Entire length, approx 250m from Dallinger Road	
25		Dallinger Road, Albury	Racecourse Road	Entire length, approx 80m north of Hudson Crescent	
25		Darke Street, Albury	Union Street	Sanders Street	
25		David Street, Albury	HW20 Riverina Highway, (Hume Street)	Hovell Street	
25		Drome Street, Albury	HW20 Riverina Highway	North Street	
25		Eames Street, Albury	North Street	For a length of Approx 250m East from North Street	Left turn only Eames Street into North Street, Right turn only North Street into Eames Street.
25		East Street, Albury	Atkins Street	Schubach Street	
25		Ebden Street, Albury	MR688 Wodonga Place	Townsend Street	
25		Elizabeth Mitchell Drive, Albury	HW20 Riverina Highway	Thurgoona Drive	
25		Fallon Street, Albury	MR688 Mate Street	Elizabeth Mitchell Drive	
25		Garland Avenue, Albury	Fallon Street	Entire length, approx 440m north of Fallon Street	
25		Hoffman Road, Albury	Elizabeth Mitchell Drive	Entire length, approx 500m north of Terry Circuit	
25		Hope Circuit, Albury	Jelbart Road	Entire length, approx 230m from Jelbart	

				Road	
25		Hovell Street, Albury	David Street	To property approx 150m west of David Street	
Туре	Road No	Road Name	Starting Point	Finishing Point	Conditions
25	110	Hudson Crescent, Albury	Dallinger Road	Reiff Street	
25		Jelbart Road, Albury	Fallon Street	North Street	
25		Kaitlers Road, Albury	Wagga Road	For a length of approx 300m from Wagga Road to Shell Service Station	
25		Kalimna Crescent, Albury	Sanders Street	Hanels depot, approx 150m from Sanders Street	
25		Kaylock Road, Albury	MR688 Wagga Road	Griffith Road	
25		Knight Road, Albury	Fallon Street	Cul de Sac approx 300m north of Wytarra Drive	
25		Leslie Drive, Albury	Fallon Street	Wytarra Drive	
25		MacAuley Street, Albury	Panmure Street	Nurigong Street	
25		Merkel Street, Albury	Fallon Street	Ceres Drive	
25		Metry Street, Albury	Fallon Street	Entire length, approx 500m north of Fallon Street	
25		North Street, Albury	MR688 Mate Street	Drome Street	
25		Nowra Street, Albury	Union Street	Plover Street	
25		Nurigong Street, Albury	Townsend Street	555 Nurigong street, approx 150 east of Townsend Street	
25		Panmure Street, Albury	MacAuley Street	Olive Street	
25		Phoenix Place, Albury	HW20 Riverina Highway	Ariel Drive	
25		RW Hendry Drive, Albury	Wagga Road	Australian Newsprint Mills, approx 1km from Wagga Road	
25		Racecourse Road, Albury	Fallon Street	Dallinger Road	
25		Railway Place, Albury	Smollett Street	Power Petroleum Pty Ltd (Mobil Distributors)	
25		Ramsden Drive, Albury	Fallon Street	Wytarra Drive	
25		Reiff Street, Albury	Catherine Crescent	Entire length, approx 150m west of Hudson Crescent	
25		Sanders Street, Albury	MR125 Albury Urana Road	Darke Street	
25		Schubach Street, Albury	East Street	271 Schubach Street, approx 200m from East Street	
25		Smollett Street, Albury	HW20 Riverina Highway, (Young Street)	Railway Place	
25		Terry Circuit, Albury	Hoffman Road	Entire length, approx 420m from Hoffman	

				Road	
25		Thurgoona Drive,	HW2 Hume Highway,	Elizabeth Mitchell	
		Albury	eastern side of interchange	Drive	
Туре	Road No	Road Name	Starting Point	Finishing Point	Conditions
25		Titanium Court,	Jelbart Road	Entire length, approx	
		Albury		350m north from	
٥٢		Tauman and Chanat	Chalan Charat	Jelbart Road	
25		Townsend Street, Albury	Ebden Street	256 Townsend Street, approx 50m	
		Albury		south of Atkins Street	
25		Travelstop Way,	MR688 Thurgoona	Entire length, approx	
		Albury	Drive	300m north of	
				MR688 Thurgoona	
25	1	Union Dood, Album	Racecourse Road	Drive Old Brickworks, 777	
25		Union Road, Albury	Racecourse Road	Union Street, approx	
				100m west of Wright	
				Street	
25		Wagga Road, Albury	HW2 Hume Highway	MR688 Thurgoona	
0.5			D 1 0: 1	Drive	
25		Wahroonga Road, Albury	Buchorn Street	Seymour Street, CSR Wood Panels	
25		Wilson Street, Albury	HW20 Riverina	Bunge Flour Mills,	
20		Wilson Street, Alibary	Highway, (Young	approx 80m from	
			Street)	HW20 Riverina	
				Highway	
25		Wytarra Drive, Albury	Ramsden Drive	Knight Road	
			Balranald Shire Coun	CII	
Type	Road	Road Name			Conditions
Туре	Road No	Road Name	Starting Point	Finishing Point	Conditions
Type 25		Abbotts Tank Road, Euston	Starting Point HW14 Sturt Highway	Finishing Point Euston Prungle Road	Conditions
25 25		Abbotts Tank Road, Euston Ballandella Street, Balranald	HW14 Sturt Highway Mayall Street	Finishing Point Euston Prungle Road Murrumbidgee River	Conditions
25		Abbotts Tank Road, Euston Ballandella Street,	Starting Point HW14 Sturt Highway	Finishing Point Euston Prungle Road	Conditions
25 25		Abbotts Tank Road, Euston Ballandella Street, Balranald Ballandella Street,	HW14 Sturt Highway Mayall Street	Finishing Point Euston Prungle Road Murrumbidgee River	Conditions
25 25 25		Abbotts Tank Road, Euston Ballandella Street, Balranald Ballandella Street, Balranald Benanee Road,	HW14 Sturt Highway Mayall Street Moa Street	Finishing Point Euston Prungle Road Murrumbidgee River Mayall Street	Conditions
25 25 25 25 25		Abbotts Tank Road, Euston Ballandella Street, Balranald Ballandella Street, Balranald Benanee Road, Euston Clare Oxley Road,	HW14 Sturt Highway Mayall Street Moa Street HW14 Sturt Highway	Finishing Point Euston Prungle Road Murrumbidgee River Mayall Street Euston Prungle Road Nandum Corrong Road HW14 Sturt Highway	Conditions
25 25 25 25 25 25		Abbotts Tank Road, Euston Ballandella Street, Balranald Ballandella Street, Balranald Benanee Road, Euston Clare Oxley Road, Balranald Court Street, Balranald Duryea Street,	Starting Point HW14 Sturt Highway Mayall Street Moa Street HW14 Sturt Highway MR514 Oxley Road	Finishing Point Euston Prungle Road Murrumbidgee River Mayall Street Euston Prungle Road Nandum Corrong Road HW14 Sturt Highway Salesyards at end of	Conditions
25 25 25 25 25 25 25		Abbotts Tank Road, Euston Ballandella Street, Balranald Ballandella Street, Balranald Benanee Road, Euston Clare Oxley Road, Balranald Court Street, Balranald	Starting Point HW14 Sturt Highway Mayall Street Moa Street HW14 Sturt Highway MR514 Oxley Road Mayall Street	Finishing Point Euston Prungle Road Murrumbidgee River Mayall Street Euston Prungle Road Nandum Corrong Road HW14 Sturt Highway Salesyards at end of Duryea Street,	Conditions
25 25 25 25 25 25 25		Abbotts Tank Road, Euston Ballandella Street, Balranald Ballandella Street, Balranald Benanee Road, Euston Clare Oxley Road, Balranald Court Street, Balranald Duryea Street,	Starting Point HW14 Sturt Highway Mayall Street Moa Street HW14 Sturt Highway MR514 Oxley Road Mayall Street	Finishing Point Euston Prungle Road Murrumbidgee River Mayall Street Euston Prungle Road Nandum Corrong Road HW14 Sturt Highway Salesyards at end of Duryea Street, approx 1.1km from	Conditions
25 25 25 25 25 25 25 25		Abbotts Tank Road, Euston Ballandella Street, Balranald Ballandella Street, Balranald Benanee Road, Euston Clare Oxley Road, Balranald Court Street, Balranald Duryea Street, Balranald	Starting Point HW14 Sturt Highway Mayall Street Moa Street HW14 Sturt Highway MR514 Oxley Road Mayall Street HW14 Sturt Highway	Finishing Point Euston Prungle Road Murrumbidgee River Mayall Street Euston Prungle Road Nandum Corrong Road HW14 Sturt Highway Salesyards at end of Duryea Street, approx 1.1km from HW14 Sturt Highway	Conditions
25 25 25 25 25 25 25		Abbotts Tank Road, Euston Ballandella Street, Balranald Ballandella Street, Balranald Benanee Road, Euston Clare Oxley Road, Balranald Court Street, Balranald Duryea Street,	Starting Point HW14 Sturt Highway Mayall Street Moa Street HW14 Sturt Highway MR514 Oxley Road Mayall Street	Finishing Point Euston Prungle Road Murrumbidgee River Mayall Street Euston Prungle Road Nandum Corrong Road HW14 Sturt Highway Salesyards at end of Duryea Street, approx 1.1km from	Conditions
25 25 25 25 25 25 25 25		Abbotts Tank Road, Euston Ballandella Street, Balranald Ballandella Street, Balranald Benanee Road, Euston Clare Oxley Road, Balranald Court Street, Balranald Duryea Street, Balranald Euston Prungle	Starting Point HW14 Sturt Highway Mayall Street Moa Street HW14 Sturt Highway MR514 Oxley Road Mayall Street HW14 Sturt Highway	Finishing Point Euston Prungle Road Murrumbidgee River Mayall Street Euston Prungle Road Nandum Corrong Road HW14 Sturt Highway Salesyards at end of Duryea Street, approx 1.1km from HW14 Sturt Highway Prungle Mail Road Wakool Balranald	Conditions
25 25 25 25 25 25 25 25		Abbotts Tank Road, Euston Ballandella Street, Balranald Ballandella Street, Balranald Benanee Road, Euston Clare Oxley Road, Balranald Court Street, Balranald Duryea Street, Balranald Euston Prungle Road, Euston	Starting Point HW14 Sturt Highway Mayall Street Moa Street HW14 Sturt Highway MR514 Oxley Road Mayall Street HW14 Sturt Highway HW14 Sturt Highway	Finishing Point Euston Prungle Road Murrumbidgee River Mayall Street Euston Prungle Road Nandum Corrong Road HW14 Sturt Highway Salesyards at end of Duryea Street, approx 1.1km from HW14 Sturt Highway Prungle Mail Road Wakool Balranald Shire Boundary,	Conditions
25 25 25 25 25 25 25 25		Abbotts Tank Road, Euston Ballandella Street, Balranald Ballandella Street, Balranald Benanee Road, Euston Clare Oxley Road, Balranald Court Street, Balranald Duryea Street, Balranald Euston Prungle Road, Euston	Starting Point HW14 Sturt Highway Mayall Street Moa Street HW14 Sturt Highway MR514 Oxley Road Mayall Street HW14 Sturt Highway HW14 Sturt Highway	Finishing Point Euston Prungle Road Murrumbidgee River Mayall Street Euston Prungle Road Nandum Corrong Road HW14 Sturt Highway Salesyards at end of Duryea Street, approx 1.1km from HW14 Sturt Highway Prungle Mail Road Wakool Balranald Shire Boundary, approx 2.5km east of	Conditions
25 25 25 25 25 25 25 25 25		Abbotts Tank Road, Euston Ballandella Street, Balranald Ballandella Street, Balranald Benanee Road, Euston Clare Oxley Road, Balranald Court Street, Balranald Duryea Street, Balranald Euston Prungle Road, Euston Kyalite Road, Kyalite	Starting Point HW14 Sturt Highway Mayall Street Moa Street HW14 Sturt Highway MR514 Oxley Road Mayall Street HW14 Sturt Highway HW14 Sturt Highway MR694 Yanga Way	Finishing Point Euston Prungle Road Murrumbidgee River Mayall Street Euston Prungle Road Nandum Corrong Road HW14 Sturt Highway Salesyards at end of Duryea Street, approx 1.1km from HW14 Sturt Highway Prungle Mail Road Wakool Balranald Shire Boundary, approx 2.5km east of MR694 Yanga Way	
25 25 25 25 25 25 25 25		Abbotts Tank Road, Euston Ballandella Street, Balranald Ballandella Street, Balranald Benanee Road, Euston Clare Oxley Road, Balranald Court Street, Balranald Duryea Street, Balranald Euston Prungle Road, Euston	Starting Point HW14 Sturt Highway Mayall Street Moa Street HW14 Sturt Highway MR514 Oxley Road Mayall Street HW14 Sturt Highway HW14 Sturt Highway	Finishing Point Euston Prungle Road Murrumbidgee River Mayall Street Euston Prungle Road Nandum Corrong Road HW14 Sturt Highway Salesyards at end of Duryea Street, approx 1.1km from HW14 Sturt Highway Prungle Mail Road Wakool Balranald Shire Boundary, approx 2.5km east of MR694 Yanga Way 70m from Moa Street towards Yuranigh	Moa Street entrance only.
25 25 25 25 25 25 25 25 25		Abbotts Tank Road, Euston Ballandella Street, Balranald Ballandella Street, Balranald Benanee Road, Euston Clare Oxley Road, Balranald Court Street, Balranald Duryea Street, Balranald Euston Prungle Road, Euston Kyalite Road, Kyalite	Starting Point HW14 Sturt Highway Mayall Street Moa Street HW14 Sturt Highway MR514 Oxley Road Mayall Street HW14 Sturt Highway HW14 Sturt Highway MR694 Yanga Way	Finishing Point Euston Prungle Road Murrumbidgee River Mayall Street Euston Prungle Road Nandum Corrong Road HW14 Sturt Highway Salesyards at end of Duryea Street, approx 1.1km from HW14 Sturt Highway Prungle Mail Road Wakool Balranald Shire Boundary, approx 2.5km east of MR694 Yanga Way 70m from Moa Street	Moa Street entrance

25		McCabe Street,	HW14 Sturt Highway	MR67 Balranald /	
		Balranald	·····	Ivanhoe Road	
Type	Road No	Road Name	Starting Point	Finishing Point	Conditions
25		Meilman Road, Euston	HW14 Sturt Highway	Meilman Station Entrance	
25		Moa Street, Balranald	HW14 Sturt Highway	MR67 Balranald Ivanhoe Road	
25		Moa Street, Balranald	HW14 Sturt Highway	Ballandella Street	
25		Murray Valley Way, Robinvale	HW14 Sturt Highway	Victorian Border	
25		O'Connor Street, Balranald	Piper Street	Moa Street	
25		Pearsons Road, Kyalite	Kyalite Road	Pearsons entrance, 600m from Kyalite Rd	
25		Piper Street, Balranald	HW14 Sturt Highway	O'Connor Street	
25		Prungle Mail Road, Euston	HW14 Sturt Highway	Euston Prungle Road	
25		River Street, Balranald	HW14 Sturt Highway	Court Street	
25		Tapalin Main Road, Euston	HW14 Sturt Highway	Balranald / Wentworth Shire Boundary	
25		The Vale Road, Hatfield	MR67 Balranald / Ivanhoe Road	33.5kms from MR67 towards Glen Tilt property	No operation during wet weather
25		Tillara Road, Euston	HW14 Sturt Highway	Tillara Station Entrance	
25		We Street, Balranald	HW14 Sturt Highway	Ballandella Street	
25		Weimby - Benongal Road, Balranald	Windomal Road	Weimby - Kyalite Road	Travel directly to and directly from forest reserve only.
25		Windomal Road, Balranald	HW14 Sturt Highway	Weimby Kyalite Road	
25		Yuranigh Street, Balranald	HW14 Sturt Highway	O'Connor Street	
			Berrigan Shire Counc		
Туре	Road No	Road Name	Starting Point	Finishing Point	Conditions
25		Back Barooga Road, Barooga	MR550 Mulwala Tocumwal Road	Coldwells Road	
25		Barnes Road, Finley	South Coree Road	Conargo Berrigan Shire Boundary, Logie Brae Road	
25		Barooga Street, Tocumwal	Morris Street	Murray Street	To be used as an alternative route when detours are in place on MR550 Mulwala Barooga Road
25		Broockmanns Road, Finley	Hamilton Street	Approx 1km to Property Entrance of John Congram Transport	
25		Broughams Road, Finley	HW17 Newell Highway	Berrigan Conargo Shire Boundary, approx 1.5km west of	

				Kellys Road	
25		Browns Road, Finley	HW17 Newell Highway	Old Adcocks Road	
Туре	Road No	Road Name	Starting Point	Finishing Point	Conditions
25		Bruton Street, Tocumwal	Charlotte Street	Murray Street	
25		Bunns Road, Finley	Mickles Road	Hatfield Road	
25		Burma Road, Tocumwal	McCullochs Road	Approx 1.5km from McCullochs Road to Sportavias Gate	
25		Bushfields Road, Berrigan	Sullivans Road	Edgecombe Road	
25		Charlotte Street, Tocumwal	Kelly Street	Bruton Street	
25		The Coach Road, Mulwala	MR550 Mulwala Tocumwal Road	Carramar Road	
25		Cobram Street, Berrigan	HW20 Riverina Highway	Approx 25om north of Racecourse Road to Property Entrance of M and WK Dempster	
25		Coldwells Road, Barooga	MR363 Barooga Berrigan Road	Ennals Road	
25		Corcoran Street, Berrigan	MR564 Jerilderie Street	Drummond Street	To be used as an alternative route when detours are in place on HW20 Riverina Highway
25		Crosbies Road, Berrigan	Edgecombe Road	Mickles Road	
25		Cruickshanks Road, Berrigan	Edgecombe Road	Oakenfall Road	Travel permitted October to May only.
25		Dales Road, Finley	Brockmanns Road	Wells Street, Finlay Truck wash	
25		Donaldsons Road, Finley	HW17 Newell Highway	South Coree Road	
25		Drummond Street, Berrigan	Corcoran Street	HW20 Riverina Highway	To be used as an alternative route when detours are in place on HW20 Riverina Highway
25		Edgecombe Road, Berrigan	Bushfields Road	Crosbies Road	
25		Edgecombe Road, Berrigan	Mills Road	Cruikshanks Road	
25		Fullers Road, Finley	HW17 Newell Highway	Woolshed Road	
25		Greggerys Road, Berrigan	MR564 Jerilderie Street	Unnamed Lane	
25		Hamilton Street, Finley	HW20 Riverina Highway	Broockmanns Road	
25		Hannah Street, Tocumwal	Hennessy Street	David Baldwins Depot, Approx 200m south of Bruton Street	
25		Harley Circuit, Finley	Rice Mill Road	Entire length of Harley Circuit	
25		Hennessy Street, Tocumwal	MR550 Mulwala Tocumwal Road,	Morris Street	To be used as an alternative route

		1	Leader Charles		Ludena datama ana la
			Jerilderie Street		when detours are in place on MR550 Mulwala Barooga Road
Туре	Road No	Road Name	Starting Point	Finishing Point	Conditions
25	110	Hennessy Street, Tocumwal	MR550 Mulwala Tocumwal Road, Jerilderie Street	Hannah Street	To be used as an alternative route when detours are in place on MR550 Mulwala Barooga Road
25		Hill Street, Tocumwal	HW17 Newell Highway	Murray Street	
25		Hogans Road, Finley	Pine Lodge Road	Pine Lodge Road	
25		Hughes Street, Barooga	MR550 Corowa Tocumwal Road	Stillards Property Entrance, approx 1km from MR550 Mulwala Tocumwal Road	
25		James Circuit, Finley	Rice Mill Road	Entire length of James Circuit	
25		Kelly Street, Tocumwal	MR550 Mulwala Tocumwal Road, Jerilderie Street	Charlotte Street	
25		Langunya Road, Finley	Old Adcocks Road	Property entrance of A and J McPherson and Co A, approx 3km east of HW17 Newell Highway	
25		Logie Brae Road, Finley	Barnes Road	Duncan Road	
25		Lower River Road, Tocumwal	Tuppal Road	Berrigan Conargo Shire Boundary, approx 17km from Tuppal Road	
25		Marshes Road, Finley	Mr564 Berrigan Jerilderie Road	Approx 2km to Namarang Pty Ltd property	
25		Maxwells Road, Finley	HW20 Riverina Highway	Barnes Road	
25		McCullochs Road, Tocumwal	Racecourse Road	Burma Road	
25		Melrose Lane, Tocumwal	MR363 Barooga Berrigan Road	Woolshed Road	
25		Mickles Road, Finley	HW20 Riverina Highway	Crosbies Road	
25		Mills Road, Berrigan	HW17 Newell Highway	Edgecombe Road	Travel permitted October to May only.
25		Morris Street, Tocumwal	Hennessy Street	Barooga Street	To be used as an alternative route when detours are in place on MR550 Mulwala Barooga Road
25		Murray Street, Tocumwal	MR550 Mulwala Tocumwal Road, Jerilderie Street	Racecourse Road	
25		Oakenfall Road,	MR564 Berrigan	Hayfield Road	Travel permitted

		Berrigan	Jerilderie Road		October to May only.
25		Old Adcocks Road,	Langunya Road	Browns Road	
		Tocumwal			
Туре	Road No	Road Name	Starting Point	Finishing Point	Conditions
25		Pine Lodge Road, Finley	HW17 Newell Highway	Hogans Road	
25		Pine Lodge Road, Finley	Hogans Road	Berrigan Conargo Shire Boundary, approx 4.5km from Hogans Road	
25		Piney Road, Finley	MR363 Barooga Berrigan Road	Woolshed Road	
25		Pyles Road, Berrigan	MR564 Berrigan Jerilderie Road	Sullivans Road	
25		Racecourse Road, Tocumwal	HW17 Newell Highway	McCullochs Road	
25		Racecourse Road, Berrigan	HW20 Riverina Highway	Cobram Street	
25		Rice Mill Road, Finley	HW17 Newell Highway	500m west of HW17 to 2 nd entrance of Rice Mill property	
25		Rockcliffs Road, Berrigan	MR356 Oaklands Road	Shands Road	Travel permitted October to May only.
25		Ruwolts Road, Mulwala	MR550 Mulwala Tocumwal Road	Entire length to Murray River	
25		Shands Road, Berrigan	Rockliffs Road	Victoria Park Road	
25		Sherwins Road, Berrigan	Melrose Road	Property entrance, approx 750m north of Melrose Road	
25		Silo Road, Tocumwal	Tuppal Road	HW17 Newell Highway	
25		South Corree Road, Finley	HW20 Riverina Highway	Jerilderie Berrigan Shire Boundary, Duncans Road	
25		Strathvale Road, Berrigan	MR564 Jerilderie Road	Approx 200m to Graincorps Silos	
25		Sullivans Road, Berrigan	Bushfield Road	Pyles Road	
25		The Rocks Road, Tocumwal	Woolshed Road	Old Adcocks Road	
25		Tongs Street, Finley	HW17 Newell Highway	Hamilton Street	Permanent gazettal for incident management under Traffic Control when a section of the Newell Highway is closed between HW20 Riverina Highway and Tongs Street
25		Townsend Street, Finley	HW17 Newell Highway	Hamilton Street	
25		Tuppal Road, Tocumwal	HW17 Newell Highway	Conargo Berrigan Shire Boundary, approx 17km west of HW17 Newell Highway	

25		Unnamed Lane, Berrigan	Greggerys Road	Approx 200m to Barretts Tyre Service	
Type	Road No	Road Name	Starting Point	Finishing Point	Conditions
25		Victoria Park Road, Berrigan	MR564 Berrigan Jerilderie Road	Mortons Road	Travel permitted October to May only
25		Woodstock Road, Berrigan	HW20 Riverina Highway	Auburn Momalong Road	
25		Woolshed Road, Tocumwal	MR550 Tocumwal Mulwala Road	HW20 Riverina Highway	
25		Yarrawonga Road, Berrigan	MR550 Mulwala Tocumwal Road	HW20 Riverina Highway	
			Bland Shire Counci	I	
25	residen unless Tempor	tial streets in Wyalong streets in those towns ary road closures must b site http://whome.rta.ru	, West Wyalong, Barme appear in the General F be checked with Bland Sh nsw.gov.au/trafficreport	or the use of 25m B-Dou dman, Weethalle, Ungar Route listing below as ap nire Council or the RTA or s/regionalnewsouthwale becomes impassable for	rie and Tallimba, oproved for use. ophone number 1327 es/index.html
25		Ariah Park Road,	Tallimba Road	HW17 Newell	
25		Tallimba Begargo Road, Naradhan	Bland Lachlan Shire Boundary, approx 2.3km west of Mercers Lane	Highway Bland Lachlan Shire Boundary, approx 1km north of Mercers Lane	
25		Blow Clear Road, Lake Cowal	Wamboyne Road	Bonehams Lane	
25		Bonehams Lane, Lake Cowal	Blow Clear Road	Cowal Gold Access	
25		Bootoowa Road, Naradhan	MR371 Rankins Springs – Lake Cargelligo Road	Bland Lachlan Shire Boundary approx 0.9km north of Morris Lane	
25		Boreamble Road, Kikoira	Kikoira Road	Bland Lachlan Shire Boundary at Tuggerabach Road	
25		Brolga Road, North Yalgogrin	HW6 Mid Western Highway	Thulloo Road	
25		Browns Lane, West Wyalong	HW6 Mid Western Highway	Merrengreen Road	
25		Bulga Street, Weethalle	Warrego Street	Hill Street, (Access to silos)	
25		Bygoo Road, Tallimba	Kikoira Street, Tallimba	Bland Coolamon Shire Boundary, Stewarts Lane	
25		Calleen Street, West Wyalong	Central Road	Central Road	Access only via We Wyalong Bypass Route and Central Road, Access to Industrial subdivision
25		Central Road, West Wyalong	HW17 Newell Highway (Neeld Street) Wyalong	MR639 Compton Road (Heavy Vehicle By-Pass) Access to Industrial subdivision	
25		Central Street, West	HW17 Newell	Jamiesons Transport	Access only via We

		Wyalong	Highway (Neeld	Depot	Wyalong Bypass
			Street) Wyalong		Route, Central Road, Neeld Street.
Type	Road No	Road Name	Starting Point	Finishing Point	Conditions
25		Clear Ridge Road, West Wyalong	HW17 Newell Highway (Neeld Street)	Blow Clear Road	Access only via West Wyalong Bypass Route, Central Road, Neeld Street. This is the total length of the road both urban and rural lengths
25		Clowery Tank Road, Weethalle	Dundas Road	Mud Hut Road West	
25		Collins Lane, West Wyalong	MR57 Goldfields Way (West Wyalong Condobolin Road)	Pace Farm Access, approx 0.9km from MR57 Goldfields Way	
25		Crown Camp Road Ungarie	MR231 Girral-Lake Cargelligo Road at Ungarie	Bland-Lachlan Shire Boundary, approx 2km south of Swansons Road (This is the total length of the road both urban and rural lengths)	
25		Danahers Lane Barellan	Johns Road	South Yalgogrin Road	
25		Dundas Road, Weethalle	HW6 Mid Western Highway	Kikoira Road	
25		Emu Street, West Wyalong	HW17 Newell Highway (Neeld Street)	Gilbert Street	
25		Euratha Road, Weethalle	HW6 Mid Western Highway	Carrathool-Bland Shire Boundary approx 2km south of Trethowans Lane	
25		Fullers Lane, Ungarie	MR231 Girral – Lake Cargelligo Road	Merrengreen Road	
25		Girral Road, Girral	MR57 Goldfields Way (West Wyalong Condobolin Road)	Wamboyne Road	
25		Griffiths Lane, Naradhan	Naradhan Road	Tuggerabach Road	
25		Gubatta Road, Kikoira	Naradhan Road	Tuggerbach Road	
25		Gunn Road Tallimba	South Yalgogrin Road	Sandy Creek Road	
25		Hatelys Lane, West Wyalong	MR57 Goldfields Way (West Wyalong Condobolin Road)	AWB Access Road, approx 900m from MR57 Goldfields Way	
25		Heatons Lane, Weethalle	HW6 Mid Western Highway	Kneales Lane	
25		Hiawatha Street, Tallimba	Tallimba Road	Bena Street, (Access to silos)	
25		Hope Street, Barmedman	MR57 Goldfields Way (Queen Street) Barmedman	Renwick Street, (Access to silos)	

Туре	Road No	Road Name	Starting Point	Finishing Point	Conditions
25	110	Kildary Road, Barmedman	MR231 Girral – Lake Cargelligo Road	MR 398 Mary Gilmore Way,	
25		Kikoira Road, Kikoira	MR231 Girral – Lake Cargelligo Road	Dundas Road	
25		Kolkilbertoo Road, Weethalle	Wilga Street, Weethalle	Bland Narrandera- Shire Boundary, approx 1km west of Genista Road	
25		Lewes Road, Weethalle	HW6 Mid Western Highway	Paynes Road	
25		Livingston Road, Lake Cowal	Wamboyne Road	Bland-Lachlan Shire Boundary approx. 200m north of Wamboyne Road	
25		Mallee Street, Wyalong	HW17 Newell Highway (Neeld Street) Wyalong	Blyth Street	
25		Mandamah Forrest Road Ariah Park	HW 17 Newell Highway	Bland-Temora Shire Boundary at Gardners lane	
25		Mercers Lane, Naradhan	Begargo Road	Tuggerabach Road	
25		Merrengreen Road, Ungarie	MR231 Girral – Lake Cargelligo Road	MR57 Goldfields Way (West Wyalong Condobolin Road)	
25		Monia Gap Road, Naradhan	MR371 Rankins Springs – Lake Cargelligo Road	Warburtons Lane	
25		Morangarell Road Barmedman	Quandialla Road	MR 398 Mary Gilmore Way,	
25		Morris Lane, Naradhan	Monia Gap Road	Bootoowa Road	
25		Mud Hut Road West, Weethalle	Dundas Road	Hannan Road	
25		Mud Hut Road East, Weethalle	Dundas Road	Thulloo Road	
25		Naradhan Road, Naradhan	Budda Street, Naradhan	Dundas Road	
25		Narriah Road, North Yalgogrin	HW6 Mid Western Highway	Lewes Road	
25		Neeld Street, West Wyalong	Central Road	Central Street	Access only via West Wyalong Bypass Route and Central Road.
25		Paynes Road, Talimba	HW6 Mid Western Highway	Bygoo Road	
25		Quandialla Rd Wyalong	HW 17 Newell Highway	Bland-Weddin Shire Boundary approx 800m west of Troths Lane	
25		Railway Road, West Wyalong	MR639 Compton Road (Heavy Vehicle By-Pass)	Property entrance 118 Railway Road	
25		Ridleys Lane, West Wyalong	MR57 Goldfields Way (West Wyalong Condobolin Road)	Pace Farm Access, approx 2.2km from MR57 Goldfields Way	

Туре	Road No	Road Name	Starting Point	Finishing Point	Conditions
25		Renwick Street Barmedman	Hope Street	Star Street (Access to silos)	
25		Robertson Street Barmedman	MR57 Goldfields Way	Star Street, (Access to truck stop)	
25		Sandy Creek Road, Barellan	Genista Road	Lewes Road	
25		Shamrock Street, West Wyalong	Central Road	Entire length	Access only via West Wyalong Bypass Route and Central Road
25		Showground Road, West Wyalong	HW6 Mid Western Highway	HW17 Newell Highway, West Wyalong	At West Wyalong MR639 Compton Road and Showground Road (Heavy Vehicle By- Pass) must be used, except access to MR57 Goldfields Way
25		Slee Street, West Wyalong	HW17 Newell Highway (Neeld Street) Wyalong	North Street	
25		South Yalgogrin Road Barellan	Danahers Lane	Gunn Road	
25		Star Street Barmedman	Watson Street	De Boos Street (Access to silos)	
25		Talleeban Road, Weethalle	Kneales Lane	Naradhan Road	
25		Tallimba Road, Tallimba	HW17 Newell Highway	Kikoira Street Tallimba	
25		Thulloo Road, North Yalgogrin	HW6 Mid Western Highway	Kikoira Road	
25		Tuggerabach Road Kikoira	Bland-Lachlan Shire Boundary approx 1.4km west of Bradburys Lane	Blackers Lane	
25		Waarbilla Road Barmedman	Williams Crossing Road	Quandialla Road	
25		Wamboyne Road, West Wyalong	MR57 Goldfields Way (West Wyalong Condobolin Road)	Livingstone Road (Sealed Access to Lake Cowal Mine)	
25		Wamboyne Dip Road, Girral	Livingstone Road	Bland Lachlan Shire Boundary, at Buttenshaws Lane	
25		Warrego Street, Weethalle	HW6 Mid Western Highway	Wilga Street	
25		Warburtons Lane, Rankins Springs	MR368 Rankins Springs – Hillston Road	Monia Gap Road	
25		Watson Street, Barmedman	Star Street	Loftus Street (Access to silos)	
25		Weja Road Ungarie	Kikoira Road	MR231 Girral – Lake Cargelligo Road	
25		Williams Crossing Road Barmedman	De Boos Street Barmedman	Quandialla Road	
25		Winnunga Road, Ungarie	MR231 Girral – Lake Cargelligo Road	Kikoira Road	

Туре	Road No	Road Name	Starting Point	Finishing Point	Conditions
25	NO	Wootten Street, West Wyalong	MR57 Goldfields Way (West Wyalong Condobolin Road)	Park Street	
25		Yarran Street, Naradhan	MR371 Rankins Springs – Lake Cargelligo Road	Budda Street	
25		Younga Plains Road, Girral	MR57 Goldfields Way (West Wyalong Condobolin Road)	Wamboyne Road	
25		Youngagreen Road, North Yalgogrin	HW6 Mid Western Highway	Kikoira Road	
			Boorowa Shire Counc		
Туре	Road No	Road Name	Starting Point	Finishing Point	Conditions
25		Jugiong Street, Boorowa	Market Street	Scott Street	Travel permitted only when Marsden St is closed to traffic.
25		Pudman Street, Boorowa	MR56 Marsden Street, (Lachlan Valley Way)	Scott Street	Travel permitted only when Marsden St is closed to traffic.
25		Queen Street, Boorowa	MR56 Marsden Street, (Lachlan Valley Way)	Market Street	
25		Scott Street, Boorowa	Pudman Street	Jugiong Street	Travel permitted only when Marsden St is closed to traffic.
			Carrathool Shire Cour	ncil	
Туре	Road No	Road Name	Starting Point	Finishing Point	Conditions
25		Back Hillston Road, Hillston	Melbergen Road	Cahills Road	
25		Bringagee Road, Griffith	Murrumbidgee River Road	Carrathool Griffith shire Boundary, Twaddel Road	
25		Cahills Road, Hillston	HW6 Mid Western Highway	Back Hillston Road	
25		Carego Lane, Goolgowi	HW6 Mid Western Highway	Entrance to property "Bri Bri", a distance of approx 6kms	Dry weather only.
25		Cobram Street, Goolgowi	HW6 Mid Western Highway	MR80 Kidman Way	
25		Collins Street, Hillston	MR368 Rankins Springs Road	Pattersons Road	Dry weather only
25		Cowper Street, Hillston	MR368 Rankins Springs Road	Milton Street	
25		Erigolia Road, Barellen	Carrathool Shire Boundary, approx 1.7kms south of Foys Road	Intersection of Erigolia Road and the Bluff Rd a distance of 12 kilometres	
25		Erigolia Road, Barellen	MR84 Burley Griffin Way	Binya Road, Narrandera Shire Boundary a distance of 5 kilometres	
25		Gunbar Booligal Road, Gunbar	HW6 Mid Western Highway	Carrathool Hay Shire Boundary	
			HW6 Mid Western	MR7606 Tabbita	

Туре	Road No	Road Name	Starting Point	Finishing Point	Conditions
25		Jennings Road, Rankins Springs	Munros Street	HW6 Mid Western Highway	
25		Lachlan River Road, Hillston	MR80 Mossgiel Griffith Road	MR410 Willanthry Bridge The Priory Road	
25		Melbergen Road, Rankins Springs	MR368 Rankins Springs Hillston Road	Back Hillston Road	
25		Merungle Road, Hillston	MR80 Hillston Mossgeil Road	11.6km west to Brooklyn Entrance	
25		Milton Road, Hillston	Lachlan River Road	Cowper Street	
25		Mitchells Road, Hillston	MR501 Lachlan Valley Way	Property entrance approx 4.5km east of MR501	
25		Munros Street, Rankins Springs	HW6 Mid Western Highway	Jennings Road 2 nd Occurance	
25		Murrumbidgee River Road, Griffith	Carrathool / Carrathool Griffith Shire Boundary	3.5km west of boundary to Dunualeigh Property	
25		Patterson Road, Hillston	Collins Street	Cowper Street	
25		Roto Road, Hillston	MR80 Mossgiel Griffith Road	Matakana Road Intersection	
25		Smith Road, Hillston	Mr501 Lachlan Valley Way	MR80 Mossgiel Griffith Road	
25		Wallanthry Road, Hillston	MR410 Willanthry Bridge The Priory Road	Carrathool Lachlan Cobar Shire Boundary, approx 33kms from MR410	
			Conargo Shire Counc	il	
Туре	Road No	Road Name	Starting Point	Finishing Point	Conditions
25		Aratula South Road, Deniliquin	HW20 Riverina Highway	Conargo Murray Shire Boundary, at	
		,	J J	Tuppal Creek Bridge	
25		Balpool Road, Balpool	MR296 Barratta Road	Tuppal Creek Bridge Conargo Wakool Shire Boundary at Edward River Bridge	
25		Balpool Road,	MR296 Barratta Road Logie Brae Road, Conargo Berrigan	Conargo Wakool Shire Boundary at	
		Balpool Road, Balpool Barnes Road, Conargo Blighty Hall Road,	MR296 Barratta Road Logie Brae Road,	Conargo Wakool Shire Boundary at Edward River Bridge	
25		Balpool Road, Balpool Barnes Road, Conargo Blighty Hall Road, Deniliquin Boonoke Road,	MR296 Barratta Road Logie Brae Road, Conargo Berrigan Shire Boundary Bourchiers Road MR552 Conargo	Conargo Wakool Shire Boundary at Edward River Bridge Martins Road Malones Road Wanganella Conargo	
25 25		Balpool Road, Balpool Barnes Road, Conargo Blighty Hall Road, Deniliquin	MR296 Barratta Road Logie Brae Road, Conargo Berrigan Shire Boundary Bourchiers Road	Conargo Wakool Shire Boundary at Edward River Bridge Martins Road Malones Road	
25 25 25		Balpool Road, Balpool Barnes Road, Conargo Blighty Hall Road, Deniliquin Boonoke Road, Deniliquin Bourchiers Road, Deniliquin Bullewah Road,	MR296 Barratta Road Logie Brae Road, Conargo Berrigan Shire Boundary Bourchiers Road MR552 Conargo Road	Conargo Wakool Shire Boundary at Edward River Bridge Martins Road Malones Road Wanganella Conargo Road 780m east to property entrance	
25 25 25 25 25		Balpool Road, Balpool Barnes Road, Conargo Blighty Hall Road, Deniliquin Boonoke Road, Deniliquin Bourchiers Road, Deniliquin Bullewah Road, Conargo Carrathool Road, Conargo	MR296 Barratta Road Logie Brae Road, Conargo Berrigan Shire Boundary Bourchiers Road MR552 Conargo Road Blighty Hall Road Northern Boundary Road MR552 Conargo Road	Conargo Wakool Shire Boundary at Edward River Bridge Martins Road Malones Road Wanganella Conargo Road 780m east to property entrance 345 Bourchiers Road 10.3km south to road end North Boundary Road, Conargo Murrumbidgee Shire Boundary	
25 25 25 25 25		Balpool Road, Balpool Barnes Road, Conargo Blighty Hall Road, Deniliquin Boonoke Road, Deniliquin Bourchiers Road, Deniliquin Bullewah Road, Conargo Carrathool Road,	MR296 Barratta Road Logie Brae Road, Conargo Berrigan Shire Boundary Bourchiers Road MR552 Conargo Road Blighty Hall Road Northern Boundary Road MR552 Conargo	Conargo Wakool Shire Boundary at Edward River Bridge Martins Road Malones Road Wanganella Conargo Road 780m east to property entrance 345 Bourchiers Road 10.3km south to road end North Boundary Road, Conargo Murrumbidgee Shire	

Туре	Road No	Road Name	Starting Point	Finishing Point	Conditions
25		Gollops Road, Tuppal	Savages Road	Tuppal Road	
25		Hartwood Road, Conargo	MR552 Conargo Road	Malones Road	
25		Lakers Road, Deniliquin	HW20 Riverina Highway	Moonee Swamp Road	
25		Lindifferon Lane, Deniliquin	MR552 Conargo Road	Forest Creek Road	
25		Logie Brae Road, Conargo	Larkins Road (Duncans Road)	Rolf Road (Palazzis Road)	
25		Mabin Wells Road, Conargo	Carrathool Road	Conargo Jerilderie Shire Boundary, approx 1km west of Goolgumbla Road	
25		Malones Road, Deniliquin	Blighty Hall Road	Hartwood Road	
25		Mayrung Road, Birganbigil	Moonee Swamp Road, Conargo	Property '819 Mayrung Road, Lindifferon', approx 1.1km east of Forest Creek Road	
25		Moonbria Road, Conargo	Carrathool Road	Conargo Jerilderie Shire Boundary, app 3.3km east of Wilson Road	
25		Moonee Swamp Road, Conargo	Coree Road	1.5km west of Coree Road, G. Hay's property entrance	
25		Moonee Swamp Road, Deniliquin	Deniliquin Conargo Shire Boundary, app 600m west of Aratula North Road	Uphill Road	
25		North Coree Road, Conargo	Conargo Jerilderie Shire Boundary, approx 13.4kms west of Wilsons Road	End of road, approx 7kms west of Conargo Jerilderie Shire Boundary	
25		Northern Boundary Road, Conargo	Carrathool Road	Bullewah Road	
25		Parfreys Road, Deniliquin	HW20 Riverina Highway	Burwan property entrance, approx 200m from HW20 Riverina Highway	
25		Pine Lodge Road, Tuppal	Conargo Berrigan Shire Boundary, approx 5.8km east of Tuppal Road	Tuppal Road	
25		Pyles Road, Tuppal	HW20 Riverina Highway	Tocumwal Road	
25		Tocumwal Road, Deniliquin	HW20 Riverina Highway	Tuppal Road	
25		Tuppal Road, Tuppal	HW20 Riverina Highway	Conargo Berrigan Shire Boundary, at Tuppal Creek Bridge	
25		Uphill Road, Conargo	Moonee Swamp Road	1.5km to M Farley's property	
25		Wandook Road, Deniliquin	HW21 Cobb Highway	MR552 Conargo Road	

Туре	Road No	Road Name	Starting Point	Finishing Point	Conditions
25	NO	Wanganella – Moulamein Road, Moulamein	MR319 Maude Road	Property 'Mooroolbark', approx 14.5kms east of MR319 Barham – Maude Road	Seasonal, open only in Nov, Dec, March April and May
25		Willurah Road (Conargo Hay Road), Conargo	Carrathool Road	End of seal on the Willurah Road, 10.6 Kms north of the Carrathool Road.	
25		Yanko Road, Conargo	Carrathool Road	Aintree property entrance, 12.3km east of Carrathool Road	
			0	- "	
Type	Road	Road Name	Coolamon Shire Coun Starting Point	Finishing Point	Conditions
Туре	No	Noau Name	Starting Point	Fillishing Foliit	Conditions
25		Ariah Street, Ardlethan	Hawthorne Parade	Mirrool Street	
25		Ariah Street, Beckom	Beckom South Road	Deakin Street	
25		Ashbridge Road, Ganmain	Dullah Road	Mattinglys Lane	
25		Beckom South Road, Beckom	HW17 Newell Highway	Ariah Street	
25		Beckom South Road, Beckom	HW17 Newell Highway	London Hill Road	
25		Bredins Lane, Coolamon	Lewis Street, Coolamon	To end of bitumen seal at Grain Storage Area, approx 1.2km from Lewis Street	
25		Brushwood South Road, Ganmain	Coolamon Wagga Wagga Shire Boundary, Dyces Lane	MR243 Canola Way	
25		Bygoo Road, Ardlethan	Cassiterite Crescent	Coolamon Bland Shire Boundary, Stewarts Road	
25		Camp Street, Ganmain	MR243 Canola Way, (Waterview Street)	Bulk depot, near Grave Street	
25		Chards Road, Ardlethan	HW17 Newell Highway	Hawthorne Parade	
25		Deakin Street, Beckom	Ariah Street	Mirool Street	
25		Deepwater Road, Matong	MR243 Canola Way	Coolamon Wagga Wagga Shire Boundary	
25		Devlin Street, Ganmain	Hill Street	Lake Street	
25		Dullah Road, Ganmain	MR240 Ardlethan Road	Ashbridge Road	
25		Hodges Lane, Marrar	Marrar North Road	To end of bitumen seal, approx 850m from Marrar North Road	
25		Kamarah Tank Road, Ardlethan	Boundary Road	To end of bitumen seal (approx 3km from Boundary Road)	

Туре	Road No	Road Name	Starting Point	Finishing Point	Conditions
25	-	Kockibitoo Road, Ganmain	Coolamon Wagga Wagga Shire Boundary	MR243 Canola Way	
25		Lake Street, Ganmain	Ford Street, MR243 Canola Way	Devlin Street	
25		Lewis Street, Coolamon	Mann Street	Rannock Road	
25		London Hill Road, Beckom	Beckom South Road	Mirrool South Road	
25		Loughnan Street, Coolamon	Lewis Street	Garland Street	
25		Lyne Street, Marrar	MR243 Canola Way, (York Street)	Easticks Lane	
25		Mann Street, Coolamon	MR240 , Ardlethan Road (Cowabbie Street)	Lewis Street	
25		Marrar North Road, Marrar	MR243 Canola Way, (York Street)	Menzies Lane	
25		Marrar South Road, Marrar	Easticks Lane	Coolamon Junee Shire Boundary	
25		Matong North Road, Matong	MR243 Canola Way, Matong Street	MR240 Ardlethan Road	
25		Methul Road, Coolamon	MR240 Ardlethan Road	Walleroobie Road	
25		Methul Street, Coolamon	Mann Street	Douglas Street	
25		Mirrool South Road, Beckom	HW17 Newell Highway	London Hill Road	
25		Mirrool Street, Coolamon	Mann Street	Douglas Street	
25		Mirrool Street, Ardlethan	MR84 Burley Griffin Way	Ariah Street	
25		Mullins Street, Ardlethan	Mirrool Street	Boundary road	
25		Rannock Road, Coolamon	Cowabbie Street, MR240 Ardlethan Road	Coolamon Temora Shire Boundary, Bectric Road	
25		Roping Pole Road, Ganmain	Coolamon Wagga Wagga Shire Boundary, Boundary Road	MR243 Canola Way	
25		See Street, Marrar	MR243 Canola Way, York Street	Easticks Lane	
25		Springwood Road, Coolamon	Rannock Road	Coolamon / Temora Shire Boundary, Marrar North Road	
25		Stewart Street, Ardlethan	Cassiterite Crescent	Ariah Street	
25		Wallaroobie Road, Coolamon	MR240 Ardlethan Road	Methul Road	
25		Yarrenjerry Road, Beckom	Mirrool South Road	Walleroobie Road	

Cootamundra Shire Council

Blanket Gazettal of all rural roads within the Cootamundra Shire for the use of 25m B-Doubles, with the exception of roads affected by 15 tonne load limit (see below)

15 tonne load limit – vehicles servicing properties within the road segment excepted.

Rosehill Road from Old Gundagai Road to Cootamundra / Harden Shire Boundary.

Jugiong Road from MR87 Gundagai Road to Old Gundagai Road.

Back Brawlin Road from Nash Lane to MR78 Olympic Highway.

Florence Street from Pinkerton Road to MR87 Gundagai Road.

Pinkerton Road from Rinkin Street to Florence Street.

Rinkin Street from MR78 Olympic Highway to Pinkerton Road.

Old Gundagai Road from MR78 Olympic Highway to MR87 Gundagai Road.

Cullinga Mines Road from Cullinga Road to Cootamundra Harden Shire Boundary.

Cullinga Road (North) from Cullinga Mines Road to MR78 Olympic Highway.

Berthong Road from Cootamundra Stockinbingal Road to MR84 Burley Griffin Way.

North Berthong Road from MR84 Burley Griffin Way to West Berthong Road.

Old Cootamundra Road from Suttons Lane to Dudauman Road.

Travel Conditions:

Operator to contact Cootamundra Shire Council for conditions of travel and any route restrictions.

Extreme care must be taken on narrow bitumen and gravel roads, particularly in wet weather.

Temporary road closures must be checked with Cootamundra Shire Council or the RTA on phone number 132701 - or website http://whome.rta.nsw.gov.au/trafficreports/regionalnewsouthwales/index.html

Temporary road restrictions may be imposed when route becomes impassable for heavy vehicles.

Туре	Road No	Road Name	Starting Point	Finishing Point	Conditions
25		Adams Street, Cootamundra	Parker Street	Murray Street	
25		Barrett Street, Cootamundra	Fuller Drive	Entire length, approx 150m from Fuller Drive	
25		Berthong Street, Cootamundra	Pinkerton Road, Cootamundra	MR87 Gundagai Road	
25		Boundary Road, Cootamundra	MR235 Cootamundra Stockinbingal Road	Hurley Street	
25		Bourke Street, Cootamundra	Murray Street	Parker Lane	
25		Brawlin Springs Road, Cootamundra	MR87 Muttama Road	Cootamundra / Gundagai Shire Boundary	
25		Brittania Street, Stockinbingal	Dudauman Street	O'Brien Street	
25		Campbell Street, Cootamundra	MR78 Olympic Highway, (Sutton Street)	Hovell Street	
25		Cowcumbla Street, Cootamundra	MR78 Olympic Highway, (Sutton Street)	MR87 Gundagai Road	
25		Cullinga Mines Road, Cootamundra	Cullinga Road	Cootamundra Harden Shire Boundary, approx 900m east of Boxsells Road	No travel permitted 6:30-9:00am and 3:30-5:00pm on school days.
25		Cullinga Road, Cootamundra	MR78 Olympic Highway	Cullinga Mines Road	No travel permitted 6:30-9:00am and 3:30-5:00pm on school days.
25		Dirnaseer Road, Cootamundra	MR78 Olympic Highway	Junee Cootamundra Shire Boundary	No travel permitted 6:30-9:00am and 3:30-5:00pm on school days.

Туре	Road No	Road Name	Starting Point	Finishing Point	Conditions
25		Dudauman Street, Stockinbingal	MR84 Burley Griffin Way, (Hibernia Street)	Britannia Street	
25		Dudauman Road, Stockinbingal	MR84 Burley Griffin Way, (Hibernia Street)	Old Cootamundra Road	
25		Francis Street, Cootamundra	MR78 Olympic Highway, (Sutton Street t)	Hovell Street	
25		Fuller Drive, Cootamundra	Cowcumbla Street	Barrett Street	
25		Grogan Road, Stockinbingal	MR84 Burley Griffin Way, (Hibernia Street)	O'Brien Street	
25		Hovell Street, Cootamundra	MR78 Olympic Highway, (Parker Street)	Campbell Street	
25		Hurley Street, Cootamundra	Hovell Street	Boundary Road	
25		Kilrush Road, Cootamundra	Pinkerton Road	Old Gundagai Road	
25		King Drive, Cootamundra	Fuller Drive	Entire length, approx 200m from Fuller Drive	
25		Lawrence Street, Cootamundra	MR78 Olympic Highway, (Sutton Street)	Hovell Street	
25		Murray Street, Cootamundra	Wallendoon Street	Adams Street	
25		OBrien Street, Stockinbingal	Brittania Street	Hoskins Street	
25		Old Cootamundra Road, Stockinbingal	MR235 Cootamundra Stockinbingal Road	Suttons Lane	
25		Parker Lane, Cootamundra	Bourke Street	Adams Street	
25		Parker Street, Cootamundra	MR78 Olympic Highway (Hovell Street)	Adams Street	
25		Pinkerton Road, Cootamundra	Hovell Street	Kilrush Street	
25		Sutton Lane, Cootamundra	Old Cootamundra Road	Dirnaseer Road	
25		Sutton Street, Cootamundra	MR78 Olympic Highway (MacKay Street)	Wallendoon Street	
25		Temora Street, Cootamundra	MR78 Hovell Street	McGowan Street	
25		Troy Street, Stockinbingal	MR84 Burley Griffin Way, (West Street)	Dudauman Road	
25		Victoria Parade, Cootamundra	MR87 Gundagai Road (Mackay Street)	Wills Street	
25		Wallendoon Street, Cootamundra	MR78 Olympic Highway (Hovell Street)	Murray Street	
25		Wills Street, Cootamundra	Victoria Parade	Berthong Street	

			Corowa Shire Counc		
25m		et Gazettal of all rural roa		Shire for the use of 25m	B-Doubles. Refer to
	gener	al route listing for urban	street approvals.		
		orary road closures must b			
	13270	1 - or website http://whor	<u>me.rta.nsw.gov.au/traff</u>	<u>ficreports/regionalnews</u>	outhwales/index.html
		orary road restrictions may			
Гуре	Road	Road Name	Starting Point	Finishing Point	Conditions
	No				
25		ADI Avenue, Mulwala	McCarthy Street	Defence Road	
25		Balldale Walbundrie	Richardsons Road	Corowa Greater	
		Road, Balldale		Hume Shire	
				Boundary, approx	
				4km north west of	
				Brocklesby Balldale	
				Road	
25		Barooga Road,	MR550 Corowa	Romney Street	
		Mulwala	Tocumwal Road		
25		Bayly Street, Mulwala	MR314 Melbourne	End approx 1km from	
			Street	MR314 Melbourne	
				Street	
25		Beams Street,	Lucan Street	Romney Street	
		Mulwala			
25		Bow Street, Corowa	MR314 Mulwala	Whitehead Street	
			Corowa Road		
25		Bullecourt Road,	MR314 Mulwala	Whitehead Street	
		Corowa	Corowa Road		
25		Burrumbuttock	MR370 Howlong	Corowa Greater	
		Howlong Road,	Brocklesby Road	Hume Shire	
		Howlong		Boundary, Wilson	
				Road	
25		Burrumbuttock	Howlong Brocklesby	Wellers Gap Road	
		Howlong Road,	Road		
		Howlong			
25		Cemetery Road,	Redlands Road	Norseman Road	
		Corowa			
25		Defence Road,	Barooga Road	End approx 400m	
		Mulwala		north of Barooga	
				Road	
25		Dominion Road,	Santos Road	Norseman Road	
		Corowa			
25		Drews Lane,	MR370 Howlong	Howlong	
		Howlong	Brocklesby Road	Goombargana Road	
25		Dunmore Street,	MR314 Melbourne	Loughnan Street	
		Mulwala	Street	-	
25		Edward Street,	Federation Avenue,	Riesling Street	
		Corowa	(MR314 Mulwala	_	
			Corowa Road)		
25		Hammersley Road,	Redlands Road	Norseman Road	
		Corowa			
25		Hopefield Road,	HW20 Riverina	Corowa Greater	
		Corowa	Highway	Hume Shire	
				Boundary, Mossdale	
				Road	
25		Howlong Balldale	Greater Hume	Richardsons Road	
-		Road, Howlong	Corowa Shire		
		. 3	Boundary, approx		
			650m west of		
			Morebinger Lane		

Туре	Road No	Road Name	Starting Point	Finishing Point	Conditions
25		Howlong Balldale Road, Howlong	HW20 Riverina Highway	Corowa Greater Hume Shire Boundary, Marramook Lane	
25		Howlong Goombargana Road, Howlong	HW20 Riverina Highway	Corowa Greater Hume Shire Boundary, approx 9km from HW20 Riverina Highway	
25		Hume Street, Mulwala	Bayly Street	Dunmore Street	To be used as an alternative route when detours are in place on MR314 Melbourne Street
25		Hume Street, Howlong	HW20 Riverina Highway	Victoria Street	To be used as an alternative route when detours are in place on HW20 Riverina Highway
25		John Street, Corowa	Steel Street	Mary Street	To be used as an alternative route when detours are in place on MR314 Federation Avenue
25		Johnson Street, Corowa	Steele Street	Entire length, approx 200m north from Steele Street	
25		Jude Road, Howlong	MR370 Howlong Brocklesby Road	Gibson Place	
25		Lavis Road, Walbundrie	Carroll Lane	Entire length, approx 2.2km from Carroll Lane	
25		Leahy Road, Howlong	MR370 Howlong Brocklesby Road	Burrumbuttock Howlong Road	
25		Lester Road, Howlong	HW20 Riverina Highway	Wellers Gap Road	
25		Lucan Street, Mulwala	Beams Street	Bayly Street	
25		Marramook Lane, Howlong	Howlong Balldale Road	Entire length, approx 4km north from Howlong Balldale Road	
25		Marsh Lane, Howlong	MR370 Howlong Brocklesby Road	Lester Road	
25		Mary Street, Corowa	John Street	MR314 Federation Avenue	To be used as an alternative route when detours are in place on MR314 Federation Avenue
25		McCarthy Street, Mulwala	Barooga Road	End approx 600m north of Barooga Road	
25		Mulwala Savernake Road, Mulwala	MR550 Corowa Tocumwal Road	North Street	
25		Norseman Road, Corowa	Cemetery Road	Dominion Road	
25		North Street, Mulwala	Savernake Road	Romney Street	

Туре	Road No	Road Name	Starting Point	Finishing Point	Conditions
25	1.10	Parliament Street, Corowa	Albert Street	Queen Street	
25		Pilbara Road, Corowa	Redlands Road	Santos Road	
25		Poseidon Road, Corowa	Redlands Road	Norseman Road	
25		Queen Street, Corowa	Federation Avenue, (MR314 Mulwala Corowa Road)	Albert Street	
25		Redlands Road, Corowa	Whitehead Street	Riverina Highway	
25		Romney Street, Mulwala	Barooga Road	Beames Street	
25		Santo Road, Corowa	Poseidon Road	Dominion Road	
25		Savernake Road, Mulwala	MR314 Melbourne Street	North Street	
25		Savernake Road, Mulwala	MR314 Mulwala Corowa Road	MR550 Corowa Tocumwal Road	
25		Steele Street, Corowa	MR314 Mulwala Corowa Road, (Honour Avenue)	Whitehead Street	
25		Thiess Road, Corowa	Cemetery Road	Hammersley Road	
25		Victoria Street, Howlong	MR197 Murray River Howlong Road (Sturt Street)	Hume Street	To be used as an alternative route when detours are in place on HW20 Riverina Highway
25		Wellers Gap Road, Howlong	Lester Road	Burrumbuttock Howlong Road	
25		Whitehead Street, Corowa	Redlands Road	Bullecourt Road	
			Deniliquin Shire Coun	cil	
Туре	Road No	Road Name	Starting Point	Finishing Point	Conditions
25		Abattoir Road, Deniliquin	MR7605 Deniliquin Barham Road	Deniliquin Abattoir (approx 260m)	
25		Augustus Street, Deniliquin	MR552 Jerilderie Deniliquin Rd	Access to property Lot 120 DP43621 (approx 350m)	
25		Fowler Street, Deniliquin	MR94 Deniliquin Swan Hill Road, (Ochtertyre Street)	Lot 18, Kelly Street	
25		Jane Street, Deniliquin	Stewart Street	Kelly Street	
25		Kelly Street, Deniliquin	MR94 Deniliquin Swan Hill Road, (Ochtertyre Street)	Lot 18, Kelly Street	
25		Moonee Swamp Road, Deniliquin	MR552 Deniliquin Jerilderie Road	Deniliquin Conargo Shire Boundary, app 500m west of Aratula North Road	
25		Napier Street, Deniliquin	HW21 Cobb Highway, (Ochtertyre Street)	Sloane Street	
25		Ricemill Road, Deniliquin	MR7605 Deniliquin Barham Road	Wirraway Drive / Cemetery Road	

Туре	Road No	Road Name	Starting Point	Finishing Point	Conditions
25	140	Racecourse Road, Deniliquin	Mr94 Deniliquin Swan Hill Road	Access to property Lot12 Dp 871823 (Approx 600M)	Left turn only into Racecourse Rd and turn right out of Racecourse Rd.
25		Salesyards Road, Deniliquin	Ricemill Road	Abattoir Road	
25		Saleyards Road, Deniliquin	HW21 Cobb Highway	Wirraway Drive / Cemetery Road	
25		Sloane Street, Deniliquin	HW21 Cobb Highway, (Hardinge Street)	MacAuley Street	
25		Stewart Street, Deniliquin	MR94 Deniliquin Swan Hill Road, (Ochtertyre Street)	Sloane Street	
25		Wirraway Drive, Deniliquin	Mulwala Canal, approx 600m east of Saleyards Road	Denken property, 1500m south of Ricemill Road	
25		Wood Street, Deniliquin	HW21 Cobb Highway, (Hardinge Street)	Southern Boundary of Lot2 Section 102 Dp758913	
			 Greater Hume Shire Cou	ıncil	
Туре	Road No	Road Name	Starting Point	Finishing Point	Conditions
25		Adams Street, Jindera	MR125 Albury Urana Road	Goulburn Street	
25		Allan Street, Henty	Rosler Street	Sladen Street	
25		Alma Park Road, Alma Park	MR331 Walbundrie Road	Munyaplah Boundary Road Greater Hume Lockhart Shire Boundary	
25		Alma Park Cemetery Road, Alma Park	Alma Park Road	Ryan Stock Route	
25		Anderson Road, Burrumbuttock	Stony Park Road	MR125 Urana Road	
25		Annandayle Road, Holbrook	MR331 Jingellic Road	Property Annadale, approx 2.7km south of MR331 Jingellic Road	
25		Annandayle Road, Holbrook	HW2 Hume Highway	Property access, approx 5.6km east from HW 2 Hume Highway	
25		Ashcrofts Road, Henty	Henty Walla Road	Approx 3.9km from Henty Walla Road Property "Coolabah"	
25		Back Brocklesby Road, Brocklesby	Howlong Burrumbuttock Road	Glenburnie Road	
25		Back Ferndale Road, Walbundrie	Western Road	Lennons Road	
25		Back Henty Road, Culcairn	Baird Street	Henty Walla Road	
25		Back Walbundrie Rand Road, Walbundrie	Rand Four Corners Road	MR331 Daysdale Road	
25		Bahrs Road, Cookardinia	Henty Cookardinia Road	MR211 Wagga Holbrook Road	

I		T .		
25	Balldale Walbundrie Road, Balldale	Corowa/Greater Hume Shire Boundary, approx 4km north west of Brocklesby Balldale Road	MR331 Daysdale Road	
25	Barbers Road, Walla Walla	Walla West Road	Wenke Road	
25	Barkers Road, Walbundrie	MR331 Daysdale Road	Hudsons Road	
25	Bartsch Avenue, Henty	Sladen Street	Henty Pleasant Hills Road	
25	Bartsch Road, Jindera	MR547 Walla Walla Jindera Road	Glenellen Road	
25	Bath Street, Holbrook	Millswood Road	Bond Street	
25	Beckitts Road, Alma Park	Munyaplah Boundary Road	Munyaplah Settlement Road	
25	Bedggood Road, Walbundrie	Stewarts Road	MR370 Kywong Howlong Road	
25	Beelawong Road, Jindera	MR547 Walla Walla Jindera Road	First 2km only from Glenellen Road	
25	Begg Drive Jindera	Stockwell Road	Davis Drive	
25	Benambra Road, Walla Walla	Cummings Road	Coach Road	
25	Bethel Road, Burrumbuttock	MR125 Urana Road	Glenellen Road	
25	Bloomfield Road, Burrumbuttock	MR125 Urana Road	Burrumbuttock Walla Walla Road	
25	Bona Vista Road, Walla Walla	MR547 Walla Walla Jindera Road	Entire length, approx 3km from MR547 Road	
25	Bond Street, Holbrook	Bath Street	Wallace Street	
25	Bowna Road, Bowna	Sweetwater Road	HW2 Hume Highway, approx 6km east of MR78 Olympic Highway	
25	Brackley Road, Henty	Yankee Crossing Road	Entire length, approx 2km from Yankee Crossing Road	
25	Bringa Road, Brocklesby	Burdack Road	Back Brocklesby Road	
25	Brittas Reserve Road, Walbundrie	MR331 Walbundrie Road	Walbundrie Alma Park Road	
25	Brocklesby Balldale Road Brocklesby	MR370 Kywong Howlong Road	Brocklesby Goombargana Road	
25	Brocklesby Goombargana Road Brocklesby	Balldale Walbundrie Road	Brocklesby Balldale Road	
25	Brooklyn Road, Walbundrie	Walla Walbundrie Road	MR331 Walbundrie Road	
25	Bungowannah Road, Bungowannah	HW20 Riverina Highway	Hueske Road	
25	Bunn Road, Bungowannah	Moorwatha Road	Entire length, approx 500m from Moorwatha Road	
25	Burdack Road, Brocklesby	MR370 Kywong Howlong Road	Clifton Road	
25	Burrumbuttock	MR370 Kywong	Howlong	

		Brocklesby Road, Burrumbuttock	Howlong Road	Burrumbuttock Road	
Туре	Road No	Road Name	Starting Point	Finishing Point	Conditions
25		Howlong Burrumbuttock Road, Burrumbuttock	Corowa/Greater Hume Shire Boundary, Leahy Road	MR125 Urana Road	
25		Burrumbuttock Walla Walla Road, Burrumbuttock	MR125 Urana Road	Walla West Road	
25		Bushy Lane, Brocklesby	MR370 Kywong Howlong Road	Selby Road	
25		Calool Lane, Culcairn	MR78 Olympic Highway	Entire length, approx 2.5km from MR78 Olympic Highway	
25		Cannings Road, Brocklesby	MR370 Kywong Howlong Road	MR125 Urana Road	
25		Caringa Road, Brocklesby	Brocklesby Balldale Road	"Caringa" Approx 1.5km North of Cunningham Road	
25		Carabost Road, Carabost Forest	MR284 Tumbarumba Road	Greater Hume Wagga Wagga Shire Boundary	
25		Carroll Lane, Balldale	Howlong Balldale Road	Lavis Road	
25		Cedardale Road, Burrumbuttock	Nation Road	Entire length, approx 1.2km from Nation Road	
25		Chambers Road, Bungowannah	HW20 Riverina Highway	Ferguson Road	
25		Chinatown Lane, Walla Walla	Morgans Road	Entire length, approx 1km from Morgans Road	
25		Chudleigh Road, Howlong	Howlong Burrumbuttock Road	Reid Road	
25		Clifton Road, Brocklesby	MR370 Kywong Howlong Road	Burdack Road	
25		Coach Road, Culcairn	Benambra Road	MR331 Culcairn Holbrook Road	
25		Cook Road, Brocklesby	Back Brocklesby Road	Burrumbuttock Brocklesby Road	
25		Coppabella Road, Carabost	MR284 Tumbarumba/ Little Billabong Road	Carabost Forest Boundary, approx 600m south of Logans Road	
25		Coppabella Road, Carabost State Forest	Carabost Coppabella Road	Carabost Forest headquarters, approx 500m west of Carabost Coppabella Road	All drivers are required to hold a current Forest Operators License and follow Contractor Haulage Operations Plans.
25		Corowa Rand Road, Walbundrie	MR331 Daysdale Road	Greater Hume/Corowa Shire Boundary, Mossdale Road	
25		Corrigan Drive,	Hawthorn Road	Entire length, approx	

		Jindera		1.2km from Hawthorn Road	
Туре	Road No	Road Name	Starting Point	Finishing Point	Conditions
25	110	Courtney Lane, Brocklesby	MR370 Kywong Howlong Road	Howlong Burrumbuttock Road	
25		Crawleys Road, Walbundrie	Sherwyn Road	Kellys Road	
25		Cummings Road, Walla Walla	MR547 Lookout Road	MR78 Olympic Highway	
25		Cunningham Road, Brocklesby	Caringa Road	Brocklesby Goombargana Road	
25		Davis Drive, Jindera	Scholtz Street	Entire length, approx 300m each direction from Scholtz Street	
25		Diffeys Road, Henty	Edgehill Stock Route	Henty Walla Road	
25		Dights Forest Road, Jindera	Goulburn Street	Nioka Road	
25		Downfall Road, Carabost	Arkuna Road	Canaarvan Road	
25		Doyle's Road, Walbundrie	Trigg Road	Back Walbundrie Rand Road	
25		Drums Road, Walbundrie	Willis Road	Back Walbundrie Road	
25		Drumwood Road, Jindera	MR125 Urana Road	Blight Road East	
25		Echerina Road, Bowna	Bowna Road	Entire length, approx 2km from Bowna Road	
25		Edgehill Stock Route, Henty	Kellys Road	Greater Hume Lockhart Shire Boundary, Klemkes Road	
25		Elmsley Lane, Walla Walla	Walla Walbundrie Road	Entire length, approx 2km from Walla Walbundrie Road	
25		Ellis Street Back Brocklesby Road, Brocklesby	MR370 Kywong Howlong Road	Glenburnie Road	
25		Elmo Road, Brocklesby	Selby Road	Scheetz Road	
25		Elsinore Road, Walbundrie	Corowa Rand Road	Entire length, approx 1.2km from Corowa Hume Road	
25		Fairbairns Road, Woomargama	HW2 Hume Highway	Mountain Creek Road	
25		Fanning Lane, Walbundrie	Howlong Burrumbuttock Road	Vile Lane	
25		Federal Street, Culcairn	MR331 Culcairn- Holbrook Road (Balfour Street)	King Street	
25		Ferguson Road, Bungowannah	Chambers Road	Bungowannah Road	
25		Ferndale Boundary Road, Walbundrie	Western Road	Greater Hume Lockhart Shire Boundary, approx 6.2km east of Western Road	
25		Fielder Moll Road,	Glenellen Road	Gerogery Road	

		Jindera			
Туре	Road No	Road Name	Starting Point	Finishing Point	Conditions
25		Finlay Road, Walbundrie	Western Road	Ferndale Boundary Road	
25		Flaxvale Road, Brocklesby	McGorman Lane	Entire length, approx 2km from McGorman Road	
25		Fowlers Road, Walbundrie	MR125 Urana Road	MR370 Lockhart Road	
25		Fullers Road, Walbundrie	MR125 Urana Road	Lennons Road	
25 25		Funk Road, Jindera Gerogery West Road, Gerogery	Dights Forest Road Glenellen Road	Mokentin Road Walla Walla Road	
25		Glenellen Road, Jindera	MR547 Walla Walla Jindera Road	Gerogery Road	
25		Glenlea Road, Jindera	MR547 Walla Walla Jindera Road	Bethel Road	
25		Glenview Road, Burrumbuttock	Howlong Burrumbuttock Road	Hovell Road	
25		Glossop School Road, Walbundrie	Walla Walbundrie Road	Entire length, approx 1km from Walla Walbundrie Road	
25		Gluepot Road, Walbundrie	Sherwyn Road	Riders Road	
25		Graetz Road, Walbundrie	Alma Park Road	Camelot Lane	
25		Granite Hill Road, Burrumbuttock	MR125 Urana Road	Entire length, approx .85km from MR125 Urana Road	
25		Greenacres Road, Alma Park	Kotzurs Road	Kellys Road	
25		Greene Street, Morven	MR331 Culcairn Holbrook Road	Entire length, approx 800m from MR331 Culcairn-Holbrook Road	
25		Greenvale Road, Walla Walla	MR78 Olympic Highway	Walla Walla Road	
25		Gerogery Road, Gerogery	MR78 Olympic Highway	Glenellen Road	
25		Groch Road, Walla Walla	Walla Walla Road	Rockville Road	
25		Grubben Road, Henty	Henty Pleasant Hills Road	Greater Hume/Lockhart Shire Boundary	
25		Gum Swamp Road, Balldale	Howlong Balldale Road	Ryan Road	
25		Hall Road, Walbundrie	Rand Four Corners Road	Drums Road	
25		Hamdorf Road, Burrumbuttock	Burrumbuttock Walla Walla Road	Entire length, approx 2.6km from Burrumbuttock Walla Walla Road	
25		Harrison Road, Howlong	MR370 Kywong Howlong Road	Howlong Burrumbuttock Road	
25		Hawthorn Road, Jindera	MR125 Urana Road	Molkentin Road	
25		Hendersons Road,	MR331 Jingellic	Upper Wantigong,	

		Wantagong	Road	Approx 4.8 km south of MR331 Jingellic Road	
Туре	Road No	Road Name	Starting Point	Finishing Point	Conditions
25		Henty Cookardinia Road, Henty	MR78 Olympic Highway	MR211 Holbrook Wagga Road	
25		Henty Pleasant Hills Road, Henty	Bartsch Avenue	Stolzs Lane Greater Hume Lockhart Shire Boundary	
25		Henty Ryan Road, Henty	Henty Pleasant Hills Road	Stolzs Lane Greater Hume Lockhart Shire Boundary	
25		Henty Swamp Road, Henty	Diffeys Road	Entire length, approx 1.3km from Diffeys Road	
25		Henty Walla Road, Culcairn	MR331 Walbundrie Road	Rosler Street Henty	
25		Heriots Road, Cookardinia	MR211 Holbrook Wagga Road	Entire length, approx 2.5km from MR211 Holbrook Wagga Road	
25		Hickory Hill Road, Culcairn	Stolls Road	Henty Walla Road	
25		Hillside Road, Bungowannah	Hovell Road	Entire length, approx 1.3km east of Hovell Road	
25		Hoffmans Road, Culcairn	Coach Road	Entire length, approx 1.8km from Coach Road	
25		Hoggs Road, Walla Walla	Cummings Road	Entire length, approx 1km from Cummings Road	
25		Hore Road, Bowna	Wymah Road	Entire length, approx 4.3km from Wymah Road	
25		Hovell Road, Bungowannah	Bungowannah Road	Stony Park Road	
25		Howard Road, Balldale	McGorman Lane	Entire length, approx 2.8km from McGorman Lane	
25		Howlong Balldale Road, Howlong	Corowa/Greater Hume Shire Boundary, Marramook Lane	Greater Hume Corowa Shire Boundary, approx 650m west of Morebinger Lane	
25		Howlong Goombargana Road, Howlong	Corowa/Greater Hume Shire Boundary, approx 9km from HW20 Riverina Highway	Brocklesby Balldale Road	
25		Hudsons Road, Walbundrie	Barkers Road	MR370 Kywong Howlong Road	
25		Hueske Road, Jindera	Bungowannah Road	MR125 Urana Road	
25		Iron Post Lane, Burrumbuttock	MR125 Urana Road	Orelda Siding Road	
25		Jennings Road, Culcairn	MR78 Olympic Highway	Entire length, approx 600m east of	

				Mitchells Road	
Туре	Road No	Road Name	Starting Point	Finishing Point	Conditions
25		Jerra Jerra Road, Cookardinia	Bahrs Road	Henty Cookardinia Road	
25		Jerraluen Road, Cookardinia	Bahrs Road	Greater Hume Wagga Wagga Shire Boundary	
25		Jobsons Road, Culcairn	Coach Road	Entire length, approx 1.8km from Coach Road	
25		Kellys Road, Walbundrie	Green Acres Road	Henty Walla Road	
25		Kendalls Road, Henty	MR78 Olympic Highway	Entire length, approx 6km from MR78 Olympic Highway	
25		Kensall Green Road, Bungowannah	HW20 Riverina Highway	Entire length, approx 2.5km from HW20 Riverina Highway	
25		Kenya Road, Brocklesby	MR370 Kywong Howlong Road	Howlong Goomabargana Road	
25		Kings Bridge Road, Walla Walla	MR331 Walbundrie Road	Cummings Road	
25		Kleemans Road, Henty	Yankee Crossing Road	Merri Meric Road	
25		Klemkes Road, Henty	Heffernans Road	Edgehill Stock Route	
25		Kotzurs Road, Wallbundrie	Alma Park Road	Ryan Stock Route	
25		Kreutzbergers Road, Henty	Henty Cookardinia Road	Greater Hume Wagga Wagga Shire Boundary	
25		Lennons Road, Walbundrie	Western Road	MR370 Lockhart Road	
25		Lieschkes Road, Alma Park	Mullemblah Road	Munyaplah Settlement Road	
25		Lindner Road, Jindera	MR547 Walla Walla Jindera Road	Drumwood Road	
25		Listers Lane, Henty	Diffeys Road	Entire length, approx 1.3km from Diffeys Road	
25		Llewellyn Road, Balldale	Corowa Rand Road	Koringal Road	
25		Logans Road, Carabost State Forest	Coppabella Road	Approx 2km south of Coppabella Road	All drivers are required to hold a current Forest Operators License and follow Contractor Haulage Operations Plans.
25		Lowes Road, Culcairn	MR78 Olympic Highway	Entire length, approx 2.5km from MR78 Olympic Highway	
25		Lubkes Road, Henty	Henty Cookardinia Road	Entire length, approx 3km from Henty Cookardinia Road	
25		Maginnitys Gap Road, Carabost	Copabella Road	Cararoo Road	All drivers are required to hold a current Forest

					Operators License and follow Contractor Haulage Operations Plans.
Type	Road No	Road Name	Starting Point	Finishing Point	Conditions
25		Mahers Road, Cookardinia	MR211 Holbrook Wagga Road	Pulletop Road	
25		Majors Creek Road, Burrumbuttock	Howlong Burrumbuttock Road	Vile Lane	
25		Maloney Road, Walbundrie	MR125 Urana Road	Walla Walbundrie Road	
25		Marramook Lane, Howlong	Howlong Balldale Road	Entire length, approx 2.8km from Howlong Balldale Road	
25		McGee Road, Walbundrie	MR331 Daysdale Road	Back Walbundrie Rand Road	
25		McGorman Lane, Balldale	Corowa Rand Road	Balldale Walbundrie Road	
25		Merri Meric Road, Henty	MR78 Olympic Highway	Entire length, approx 3km east of Kleemans Road	
25		Methodist Road, Bungowannah	Bungowannah Road	Chambers Road	
25		Millswood Road, Holbrook	MR211 Holbrook Wagga Road	Bath St	
25		Mirrimar Road, Burrumbuttock	Howlong Burrumbuttock Road	Back Brocklesby Road	
25		Mitchells Road, Culcairn	MR331 Walbundrie Road	Jennings Road	
25		Molkentin Road, Jindera	MR125 Urana Road	Hawthorn Road	
25		Moorwatha Road, Bungowannah	Vile Lane	Hovell Road	
25		Morebinger Lane, Balldale	Howlong Balldale Road	Gum Swamp Road	
25		Morebinger Lane, Balldale	Gum Swamp Road	Entire length, approx 1.2km east of Gum Swamp Road	
25		Morgans Road, Walla Walla	MR547 Lookout Road	Rockville Road	
25		Mountain Creek Road, Mullengandra	HW2 Hume Highway	Approx 7.8km from HW2 Hume Highway Property "Highview"	
25		Mountain Creek Road, Holbrook	MR331 Culcairn Holbrook Road	Fairbairns Road	
25		Morven Cookardinia Road, Morven	MR331 Culcairn Holbrook Road	MR211 Holbrook- Wagga Road	
25		Mullemblah Road, Alma Park	Lieschkes Road	Alma Park Road	
25		Mullers Road, Henty	Henty Cookardinia Road	Kendalls Road	
25		Munyaplah Boundary Road, Alma Park	MR370 Lockhart Road	Alma Park Road	
25		Munyaplah Settlement Road, Alma Park	MR370 Lockhart Road	Alma Park Road	
25		Murray Street, Holbrook	HW2 Hume Highway	VP Elders Saleyards, approx 1km west of	

				HW2 Hume Highway	
Туре	Road No	Road Name	Starting Point	Finishing Point	Conditions
25		Nation Road, Burrumbuttock	MR125 Urana Road	Cedardale Road	
25		Newton Road, Bowna	Bowna Road	Entire length, approx 3km from Bowna Road	
25		Nioka Road, Jindera	Dights Forest Road	For a distance of approximately 1.2km from Dights Forest Road	
25		Nolans Road, Cookardinia	Henty Cookardinia Road	MR211 Holbrook Wagga Road	
25		Odewahns Road, Culcairn	MR78 Olympic Highway	Coach Road	
25		O'Keeffe Road, Culcairn	Cummings Road	Entire length, approx 1km from Cummings Road	
25		Olive Street, Brocklesby	MR370 Howlong Brocklesby Road	Entire length, approx 350m west of MR370 Kywong Howlong Road	
25		Orange Flat Lane, Henty	Grubben Road	First 500m from Grubben Road	
25		Orange Promise Road, Walla Walla	Cummings Road	Entire length, approx 4km from Cummings Road	
25		Orelda Siding Road, Brocklesby	Burrumbuttock Brocklesby Road	Entire length, approx 3.5km north of Burrumbuttock Brocklesby Road	
25		Ortlipp Road, Jindera	Glenellen Road	Lindner Road	
25		Parnells Road, Cookardinia	Mahers Road	1.5km from Mahers Road, Property "Hills Brae"	
25		Pine Lane, Walla Walla	Morgans Road	Entire length, approx 260m from Morgans Road	
25		Plunkett Road, Bowna	Bowna Road	Entire length, approx 2.8km from Bowna Road	
25		Poole Road, Balldale	Gum Swamp Road	Entire Length approx 0.9kms from Gum Swamp Road	
25		Prospect Street, Holbrook	HW2 Hume Highway (Albury Street)	Spring Street	
25		Pulletop Road, Cookardinia	MR211 Holbrook Wagga Road	Greater Hume Wagga Wagga Shire Boundary	
25		Quartz Hill Road, Jindera	MR125 Urana Road	Entire length, approx 5.5km from MR125 Urana Road	
25		Railway Parade, Holbrook	MR331 (Young Street)	Wallace Street	
25		Railway Parade Culcairn	Baird Street	MR331 (Balfour Street)	
25		Ralston Road, Walbundrie	Western Road	Entire length, approx 1.8km East of	

				Western Road	
Туре	Road No	Road Name	Starting Point	Finishing Point	Conditions
25		Ralvona Lane, Holbrook	MR331 Culcairn Holbrook Road	Burney Lane, approx 6.7km north of MR331 Holbrook Walbundrie Road	
25		Rand Four Corners Road, Walbundrie	MR331 Daysdale Road	Back Walbundrie Rand Road	
25		Ravenswood Road, Holbrook	Mountain Creek Road	Approx 3.8km from Mountain Creek Road	
25		Reaper Road, Culcairn	Henty Walla Road	Schnaars Road	
25		Red Hill Road, Jindera	Funk Road	Entire length, approx 600m from Funk Road	
25		Reid Road, Bungowannah	Chudleigh Road	For a distance of approx 1.5km from Chudleigh Road	
25		Reynella Road, Walbundrie	MR370 Lockhart Road	Walbundrie Alma Park Road	
25		Riders Road, Alma Park	Brittas Reserve Road	Gluepot Road	
25		Roachdale Road, Cookardinia	MR211 Holbrook Wagga Road	Entire length, approx 5.5km from MR211 Holbrook Wagga Road	
25		Roblin Road, Walbundrie	MR125 Urana Road	MR370 Lockhart Road	
25		Rockville Road	Morgans Road	Schneiders Road	
25		Rose Valley Road, Cookardinia	MR211 Holbrook Wagga Road	Parnells Road Approx 1.5km from MR211 Holbrook Wagga Road	
25m		Rosewood Road, Carabost	Cararoo Road	Coppabella Road	All drivers are required to hold a current Forest Operators License and follow Contractor Haulage Operations Plans.
25		Rosler Street, Henty	MR78 Olympic Highway	Allan Street	7 101.07
25		Ross Road, Cookardinia	Henty Cookardinia Road	Entire length, approx 3.5km from Henty Cookardinia Road	
25		Ryan Road, Balldale	Howlong Goombargana Road	Gum Swamp Road	
25		Ryan Stock Route, Wallbundrie	Sherwyn Road	Kellys Road	
25		Sawyer Road, Jindera	Hawthorn Road	Entire length, approx 2.2km from Hawthorn Road	
25		Scheetz Road, Brocklesby	Elmo Road	Brocklesby Goombargana Road	
25		Schneiders Road, Walla Walla	Benambra Road	Rockville Road	
25		Schoffs Road, Walla	MR547 Walla Walla	Walla Walla Road	

		Walla	Jindera Road		
Type	Road No	Road Name	Starting Point	Finishing Point	Conditions
25		Scholz Street, Jindera	MR125 Urana Road	Davis Drive	
25		Scholz Road, Walbundrie	MR331 Walbundrie Road	Shoemarks Road	
25		Seidel Road, Walbundrie	Walbundrie Alma Park Road	Brittas Reserve Road	
25		Selby Road, Brocklesby	Balldale Walbundrie Road	MR370 Kywong Howlong Road	
25		Shady Grove Road, Culcairn	Walla Sub Hall Road	Stolls Road	
25		Sherwyn Road, Walbundrie	Alma Park Road	Shoemarks Road	
25		Shipards Road, Henty	Kendalls Road	Greater Hume Lockhart Shire Boundary	
25		Shoemarks Road, Walbundrie	Graetz Road	Sherwyn Road	
25		Sladen Street, Henty	MR78 Olympic Highway	Comer Street	
25		Sparkes Road, Jindera	MR547 Walla Walla Jindera Road	Entire Length approx 1.1kms from MR 547	
25		Spring Street, Holbrook	Bath Street	Raymond Street	
25		Station Street, Gerogery	MR78 Olympic Highway	Walla Walla Road	
25		Stein Road, Culcairn	Hickory Hill Road	Kellys Road	
25		Stewarts Road, Walbundrie	MR331 Daysdale Road	Thornbury Road	
25		Stockwell Drive, Jindera	Scholz Street	Entire length, approx 600m from Scholz Street	
25		Stolls Road, Culcairn	Crawleys Road	Henty Walla Road	
25		Stonehaven Road, Holbrook	MR211 Holbrook Wagga Road	Property Stonehaven, approx 3km north of MR211 Holbrook Wagga Road	
25		Stony Park Road, Burrumbuttock	Howlong Burrumbuttock Road	MR125 Urana Road	
25		Sutherland Road, Burrumbuttock	MR125 Urana Road	Bethel Road	
25		Sweetwater Road, Bowna	HW2 Hume Highway	Entire length, approx 4.4km from HW2 Hume Highway	
25		Taylors Road, Culcairn	MR78 Olympic Highway	Coach Road	
25		Third Avenue, Henty	Yankee Crossing Road	Fourth Street	
25		Thornbury Road, Brocklesby	Selby Road	Entire Length Selby Road	
25		Thugga Road, Morven	MR331 Culcairn Holbrook Road	Entire length, approx 3.5km from MR331 Culcairn Holbrook Road	
25		Tip Road, Holbrook	Wallace Street	Bath Street	
25		Tower Hill Lane,	Balldale Walbundrie	Selby Road	

		Balldale	Road		
Туре	Road No	Road Name	Starting Point	Finishing Point	Conditions
25		Trebleys Road, Cookardinia	MR211 Wagga Holbrook Road	Pulletop Road	
25		Triangle Road, Walbundrie	Corowa Rand Road	Balldale Walbundrie Road	
25		Trigg Road, Walbundrie	MR125 Urana Road	MR331 Daysdale Road	
25		Verdon Road, Walbundrie	MR331 Daysdale Road	Willis Road	
25		Vile Lane, Bungowannah	Howlong Burrumbuttock Road	Moorwatha Road	
25		Vine Drive, Jindera	Molkentin Road	Entire length, approx 450m from Mokentin Road	
25		Walbundrie Alma Park Road, Walbundrie	MR370 Lockhart Road	Alma Park Road	
25		Walkyrie Road, Walbundrie	Alma Park Road	Entire length, approx 5.5km west of Alma Park Road	
25		Walla Cemetery Lane, Walla Walla	MR547 Commercial Street	Entire length, to Walla Stock Route	
25		Walla Stock Route, Walbundrie	Walla West Road	Walla Cemetery Road	
25		Walla Sub Hall Road, Culcairn	Crawleys Road	Henty Walla Road	
25		Walla Swamp Road, Walla Walla	MR547 Lookout Road	Cummings Road	
25		Walla Walbundrie Road, Walbundrie	MR125 Urana Road	MR547 Lookout Road	
25		Walla Walla Road, Walla Walla	MR547 Walla Walla Jindera Road	Station Street	
25		Walla West Road Walla Walla	MR543 Walla Walla Jindera Road	Maloney Road	
25		Wallace Street, Holbrook	HW2 Hume Highway	Tip Road	
25		Watson Road, Culcairn	Back Henty Road	Entire length, approx 0.2km from Back Henty Road	
25		Wattlevale Road, Walla Walla	Cummings Road	Entire length, approx 1.5km from Cummings Road	
25		Weeamera Road, Walla Walla	Benambra Road	Cummings Road	
25		Wegeners Lane, Walbundrie	Walla Walbundrie Road	Entire length, approx 1km from Walla Walbundrie Road	
25		Wenke Road, Walbundrie	Barbers Road	Walla Walbundrie Road	
25		Western Road, Walbundrie	Urana Shire/Greater Hume Shire Boundary approx 2km East of Rand	Ferndale Boundary Road	
25		Whyte Road, Burrumbuttock	Burrumbuttock Walla Walla Road	Entire length, approx 1.4km from Burrumbuttock Walla Walla Road	

Туре	Road No	Road Name	Starting Point	Finishing Point	Conditions
25	No	Willis Road, Walbundrie	MR331 Daysdale Road Rand Four Corners	Verdon Road	
25		Wilson Road, Walbundrie	MR331 Daysdale Road	Entire length, approx 3km from MR331 Holbrook Walbundrie Road	
25		Woods Road, Henty	Henty Cookardinia Road	1.2km from Henty Cookardinia Road Property "Westwood"	
25		Wymah Road, Bowna	Bowna Road	Wymah Ferry Road	
25		Wymah Ferry Road, Wymah	Wymah Road	NSW / Victorian Border	
25		Yankee Crossing Road, Henty	MR78 Olympic Highway	Kleemans Road	
25		Yarra Yarra Road, Holbrook	HW2 Hume Highway	Property Yarra Yarra, approx 5.7km east of HW2 Hume Highway	
25		Yenches Road, Jingellic	MR331 Jingellic Road	300m from Jingellic Rd intersection	
25		Youngs Lane, Culcairn	Odewahns Road	2.3km from Odewahns Road Property "Murringbing"	
25		Ziebarth Road, Walbundrie	Vile lane	Entire length, approx 800m from Vile Lane	
			Griffith Shire Counci		
Туре	Road No	Road Name	Starting Point	Finishing Point	Conditions
25		Altin Street, Griffith	Blumer Avenue	Ebert Street	
25		Barber Road, Griffith	Brogden Road	Twaddell Road	
		Darber Road, Grilliur	(northern occurrence)		
25		Barber Road, Griffith	(northern occurrence) McNamara Road	Brogden Road	
25 25				Brogden Road Oakes Road	
		Barber Road, Griffith Battista Street,	McNamara Road MR80 Mackay Avenue MR 321, Kidman		
25		Barber Road, Griffith Battista Street, Griffith Beaumont Road,	McNamara Road MR80 Mackay Avenue MR 321, Kidman Way MR321 Rankins	Oakes Road	
25 25		Barber Road, Griffith Battista Street, Griffith Beaumont Road, Griffith Beelbangera Road,	McNamara Road MR80 Mackay Avenue MR 321, Kidman Way	Oakes Road Joncondon Road	Travel permitted in northbound direction only
25 25 25		Barber Road, Griffith Battista Street, Griffith Beaumont Road, Griffith Beelbangera Road, Yenda Blumer Avenue, Griffith Bonegilla Road, Griffith	McNamara Road MR80 Mackay Avenue MR 321, Kidman Way MR321 Rankins Springs Road MR80 Mackay	Oakes Road Joncondon Road Twigg Road MR321 Wakaden	northbound direction
25 25 25 25		Barber Road, Griffith Battista Street, Griffith Beaumont Road, Griffith Beelbangera Road, Yenda Blumer Avenue, Griffith Bonegilla Road,	McNamara Road MR80 Mackay Avenue MR 321, Kidman Way MR321 Rankins Springs Road MR80 Mackay Avenue	Oakes Road Joncondon Road Twigg Road MR321 Wakaden Street Railway Street Dickie Road, Griffith / Carrathool Shire	northbound direction only Travel permitted Southbound only. Left turn only into Banna Ave is
25 25 25 25 25		Barber Road, Griffith Battista Street, Griffith Beaumont Road, Griffith Beelbangera Road, Yenda Blumer Avenue, Griffith Bonegilla Road, Griffith	McNamara Road MR80 Mackay Avenue MR 321, Kidman Way MR321 Rankins Springs Road MR80 Mackay Avenue MR80 Banna Avenue	Oakes Road Joncondon Road Twigg Road MR321 Wakaden Street Railway Street Dickie Road, Griffith /	northbound direction only Travel permitted Southbound only. Left turn only into Banna Ave is
25 25 25 25 25 25		Barber Road, Griffith Battista Street, Griffith Beaumont Road, Griffith Beelbangera Road, Yenda Blumer Avenue, Griffith Bonegilla Road, Griffith Boorga Road, Griffith	McNamara Road MR80 Mackay Avenue MR 321, Kidman Way MR321 Rankins Springs Road MR80 Mackay Avenue MR80 Banna Avenue McCarthy Road	Oakes Road Joncondon Road Twigg Road MR321 Wakaden Street Railway Street Dickie Road, Griffith / Carrathool Shire Boundary	northbound direction only Travel permitted Southbound only. Left turn only into Banna Ave is

Туре	Road No	Road Name	Starting Point	Finishing Point	Conditions
25	No	Bringagee Road, Griffith	Carrathool Griffith Shire Boundary (approx 3.5kms south of Twaddell Road)	Tabbita Lane, Griffith / Carrathool Shire Boundary	
25		Brogden Road, Griffith	Bringagee Road	Brown Road	
25		Brown Road, Griffith	McNamara Road	MR80 Kidman Way	
25		Brown Road, Griffith	MR80, Kidman Way	Whites Road	
25		Casserley Road, Griffith	Brogden Road	Approx 3.1km North of Brogden Road (Northern boundary of Lot 2 DP 1084144)	
25		Cemetery Road, Yenda	Twigg Road	Whitton Stock Route Road	
25		Collier Street, Griffith	Whybrow Street	Hams Street	
25		Coppard Road, Griffith	MR321 Kidman Way	Gum Creek Road	
25		Crawford Road, Griffith	MR321 Kidman Way	Property entrance 1.3km west of MR321 Kidman Way	
25		Crossing Street, Griffith	MR80 Banna Avenue	Bridge Road	
25		Cush Crescent, Willbriggie	MR321 Kidman Way	600m east of Kidman Way at railway siding	
25		Dalton Road, Griffith	Whitton Stock Route Road	Apostle Yard Road	
25		De Bortoli Road, Griffith	MR84 Burley Griffin Way	Southern entrance to De Bortoli Winery	
25		Dickie Road, Griffith	Boorga Road	Property entrance approx 1km west of Boorga Road	
25		Donaldson Street, Griffith	Collier Street	Whybrow Street	
25		Doug McWilliam Road, Yenda	MR84 Burley Griffin Way	Cremasco Road	
25		Dredge Street, Yenda	MR84 Burley Griffin Way	Beelbangera Road	Alternate Route: Travel permitted only when the MR84 Burley Griffin Way or Beelbangera Road is closed.
25		Drew Road, Griffith	Barber Road	Gum Creek Road	
25		Ebert Street, Griffith	MR80 MacKay Avenue	Collier Street	Travel permitted in northbound direction only
25		Gum Creek Road, Griffith	Drew Road	Coppard Road	
25		Hams Street, Griffith	Collier Street	Whybrow Street	
25		Harris Road, Griffith	Oakes Road	Bridge Road	
25		Hillside Drive, Tharbogang	Slopes Road	Entire length, approx 2km from Slopes Road	
25		Hillside Drive, Tharbogang	MR80 Kidman Way	Slopes Road	
25		Jack McWilliam Road, Griffith	MR321 Kidman Way	McWilliams Winery 2 nd entrance approx	

				600m from Kidman	
	<u> </u>		24 1 2 1	Way	2 1141
Type	Road No	Road Name	Starting Point	Finishing Point	Conditions
25	110	Jensen Road, Griffith	Shaw Road	Bridge Road	
25		Joncondon Road, Griffith	Beaumont Road	Walla Avenue	
25		Jones Road, Griffith	Boorga Road	Lakes Road	
25		Jones Road, Griffith	Boorga Road	Lakeview Branch Canal Road	
25		Kookora Street, Griffith	MR80 Griffin Avenue	Willandra Avenue	
25		Kookora Street, Griffith	Kooringal Avenue	Willandra Avenue	
25		Kooringal Avenue, Griffith	Palla Street	Kookora Street	
25		Kurrajong Avenue, Griffith	MR80 MacKay Street	Old Willbriggie Road	
25		Lakes Road, Griffith	MR80 Kidman Way	Jones Road	D.D. 11
25		Lasscock Road, Griffith	Jensen Road	Approx 230m east of Jensen Road	B-Doubles are required to enter and leave Lasscock Road via Jensen Road. Right turn only permitted when exiting Lasscock Road.
25		Lenehan Road, Griffith	MR80 Banna Avenue	Oakes Road	
25		Mancini Place, Griffith	Boorga Road	Entire length, approx 2km from Boorga Road	
25		McNamara Road, Griffith	Barber Road	Brown Road	
25		Mathews Road, Griffith	Wilga Road	Murdoch Road	
25		McGann Road, Griffith	MR321 Kidman Way	Gulloni Road Approx 700m west of Kidman Way	
25		McWilliams Road, Griffith	MR321 Kidman Way	McWilliams Winery 2 nd entrance approx 600m from Kidman Way	
25		Mirool Branch Canal Road, Griffith	MR321 Kidman Way	Stokes Road	
25		Murdoch Road, Griffith	North Kooba Settlers Road	Mathews Road	
25		Murphy Road, Griffith	MR321 Kidman Way	Approx 600m east of MR321 Kidman Way	
25		Murrumbidgee River Road, Griffith	MR321 Kidman Way	Approx 5kms to Griffith / Carrathool Shire Boundary	
25		Myall Park Road, Yenda	MR321 Rankins Springs Road	Beelbangera Road	
25		Nelson Road, Griffith	MR80 Kidman Way	Approx 4km north of MR80 Kidman Way	
25		North Kooba Settlers Road, Griffith	MR321 Kidman Way	Murdoch Road	
25		Oakes Road, Griffith	MR321 Jondaryan	Kurrajong Avenue	

			Road		
Туре	Road No	Road Name	Starting Point	Finishing Point	Conditions
25		Old Well Road, Griffith	MR80, Kidman Way	Brown Road	
25		Old Willbriggie Road, Griffith	Oakes Road	Research Station Road	
25		Palla Street, Griffith	Wyangan Avenue	Kooringal Avenue	
25		Railway Street, Griffith	Tranter Place	Bonegilla Road	Eastbound travel only is permitted
25		Rifle Range Road, Yenda	MR321 Rankins Springs Road	Lakeview Branch Canal Road	
25		Rosetto Road, Yenda	MR84 Burley Griffin Way	Rosetto Winery, 200m south of Bilbul Road	
25		Shaw Road, Griffith	Lenehan Road	Jensen Road	
25		Slopes Road, Griffith	Hillside Drive	Railway crossing approx 200m east of Hillside Drive	
25		Slopes Road, Griffith	Hillside Drive	Lakes Road	Alternate Route: travel permitted only when the MR321 Kidman Way is closed between Hillside Drive and Lakes Road, or Lakes Road is closed between Slopes Road and the MR321 Kidman Way
25		Stokes Road, Griffith	Mirool Branch Canal Road	Property Entrance approx 600m north of Mirool Branch Canal Road	
25		Thorne Road, Griffith	MR321 Kidman Way	Walla Avenue	
25		Tranter Place, Griffith	MR80 Banna Avenue	Railway Street	Northbound travel only is permitted
25		Twadell Road, Griffith	Barber Road	Bringagee Road	
25		Twigg Street, Griffith	Lenehan Road	Crossing Street	
25		Walla Avenue, Griffith	Kookora Street	Gum Creek Road	
25		Watkins Avenue, Griffith	MR321 Kidman Way	Old Willbriggie Road	
25		White Road, Griffith	Brown Road	Tyson Road	
25		Whitton Stock Route Road, Yenda	MR84 Burley Griffin Way	MR254 Yenda Leeton Road	
25		Whybrow Street, Griffith	Collier Street	MR321 Rankins Springs Road	
25		Wilga Road, Griffith	Murdoch Road	Griffith Leeton Shire	

				Boundary	
Type	Road No	Road Name	Starting Point	Finishing Point	Conditions
25		Willandra Avenue, Griffith	MR321 Jondaryan Road	Kookora Street	
25		Woods Road, Yenda	MR84 Burley Griffin Way	Whitton Stock Route Road	
25		Woodside Road, Griffith	Brogden Road	Drew Road	
25		Wyangan Road, Griffith	Boorga Road	Palla Street	
-	<u> </u>	<u> </u>	Gundagai Shire Coun		la mi
Туре	Road No	Road Name	Starting Point	Finishing Point	Conditions
25		Adjungbilly Road, Adjungbilly	Threeways Road	Property entrance, approx 6.3km west of Nanangroe Road	
25		Annie Pyers Drive, Gundagai	HW2 Hume Highway	Rear exit from Service Centre, approx 200m west of HW2 Hume Highway	Entry and exit from southern access of Annie Pyers Drive only
25		Black Andrew Road, Bungongo Forest	Nanangroe Road	Bungongo State Forest Boundary	
25		Charlotte Street, Gundagai	William Street	To driveway of D J Lynch Engineering approx 190 metres from William Street	
25		Coolac Road, Coolac	HW2 Hume Highway	Cootamundra Road, Coolac	
25		Cootamundra Road, Coolac	Coolac Road, Coolac	MR87 Muttama Road (Coolac Cootamundra Road), Coolac	
25		Darbalara Road, Coolac	Gobarralong Road	Property Eulonga Cattleyards, approx 4.4km from Gobarralong Road	
25		Deltroit Road, Mundarlo	HW2 Hume Highway	Old Hume Highway	
25		Gobarralong Road, Coolac	HW2 Hume Highway	Adjungbilly Road	
25		Hopewood Road, Coolac	Adjungbilly Road	Property Gate approx 300m North of Adjungbilly Road	
25		Mount Street, South Gundagai	MR279 Middle Street	Ridge Street	
25		Nanangroe Road, Adjungbilly	Threeways Road	Black Andrew Road	
25		Old Hume Highway, Mundarlo	HW2 Hume Highway	Deltroit Road	No access over Hillas Creek Bridge
25		Redhill Road, Adjungbilly	Adjungbilly Road	Billapaloola Road, Buccleuch State Forest Boundary	
25		Sheridan Street, Gundagai	HW2 Hume Highway	West Street	
25		Tumblong Road, Tumblong	HW2 Hume Highway, at Lewins Lane	HW2 Hume Highway, at Sylvias Gap Road	
25		William Street,	MR243 Sheahan	Charlotte Street	B-Doubles not

				Т	
		Gundagai	Drive		permitted to use loading ramp near the scales at the Gundagai Livestock Selling Complex.
25		Yammatree Road, Gundagai	Gundagai Junee Shire Boundary, approx 3km from Bethungra Road	Yammatree Station Gate, approx 5.3km east of Gundagai Junee Shire Boundary	Restricted 7:30am- 8:30am and 4:00pm- 5:00pm school days
			Harden Shire Counc	<u> </u>	
Туре	Road	Road Name	Starting Point	Finishing Point	Conditions
Type	No	rodd riame	otarting rome	i iiiiSiiiiig i Oilit	Conditions
25		Allsop Street, Harden	North Street	Clarke Street	
25		Aurville Lane. Harden	Cattleyards Road	Graincorp Silos	
25		Aurville Road, Harden	North Street	Salesyards Road	
25		Bathurst Street, Harden	Albury Street, MR84 Burley Griffin Way	Neill Street	
25		Bobbara Road, Galong	Crescent Street	McMahon Street	
25		Bobbara Street, Harden	East Street	Kelly Street	
25		Bundarbo Road, Jugiong	MR381 Riverside Drive	Entrance to Tegra Quarry	
25		Cattleyards Road, Harden	Aurville Road	Aurville Lane	
25		Clarence Street, Harden	MR84 Burley Griffin Way	MR379 Harden Wombat Road	
25		Crescent Street, Galong	Galong Road	Bouyeo Road	
25		Doolan Road, Harden	Rutland Street	Entire length, approx 450m from Rutland Street	Travel by unladen vehicles only
25		East Street, Harden	Albury Street, MR84 Burley Griffin Way	Bobbara Street	
25		East Street, Harden	Bobbara Street	Rutland Street	Travel by unladen vehicles only
25		Eubindal Road, Galong	Galong Road	Barnu Mine Entrance	
25		Galong Road, Galong	MR84 Burley Griffin Way	Bouyeo Road, Galong	
25		Bouyeo Road, Galong	Galong Road	Crescent Street	
25		Galong Road, Galong	Kalangan Street	Eubindal Road	
25		Humes Street, Harden	MR84 Burley, Griffin Way Albury Street	Approx 250m from MR84 Burley Griffin Way	
25		Kalangan Road, Harden	Boorowa Street	Galong Road	
25		Kelly Street, Harden	Bobbara Street	Smith Street	
25		Kingsvale Road, Harden	MR379 Wombat Road	Entrance to Kingsvale Silo, approx 50m east of the rail crossing at Kingsvale.	Travel not permitted on school days between the hours of 8.00am and 9.30am and between 2.30pm and 4.00pm

25		Linden Road, Harden	MR84 Burley Griffin Way	Approx 2.1km from MR84 Burley Griffin Way	Road over rail bridge NOT to be crossed
25		Neill Street, Harden	Vernon Street	Lyons Street	
25		Rutland Street, Harden	East Street	Doolan Road	Travel by unladen vehicles only
25		Ryan Street, Galong	Kalangan Street	McMahon Street	
25		Salesyards Road, Harden	Aurville Road	Entrance to Harden Abattoirs	
25		Stair Street, Harden	Albury Street, MR84 Burley Griffin Way	Clarke Street	
25		West Street, Harden	Albury Street, MR84 Burley Griffin Way	Neill Street	
			Hay Shire Council		
Туре	Road No	Road Name	Starting Point	Finishing Point	Conditions
25		Bourke Street, Hay	HW6 Mid Western Highway	Murray Street	
25		Brunker Street, Hay	HW21 Cobb Highway (Lachlan Street)	Pine Street	Access only permitted when route designated and signposted as a heavy vehicle detour.
25		Carrathool Road, Hay	HW6 Mid Western Highway	Hay / Carrathool Shire Boundary	
25		Dunera Way, Hay	HW21 Cobb Highway	Old Thellangerin Road	
25		Gunbar Booligal Road, Booligal	HW21 Cobb Highway	Carrathool Hay Shire Boundary	
25		Hursley Street, Hay	Cadell Street (MR514 Oxley Road (Hay Penarie Road))	Old Thellangerin Road	
25		Jackson Street, Hay	Soapworks Road	Eastern boundary of 6 Jackson Street	
25		Lindsay Street, Hay	Cadell Street (MR514 Oxley Road (Hay Penarie Road))	Northern boundary of Hay Shire Council Works Depot, approx 150m	
25		MacAuley Street, Hay	Lindsay Street	Old Thellengerin Road	
25		Murray Street, Hay	HW21 Cobb Highway (Lachlan Street)	Pine Street	Access only permitted when route designated and signposted as a heavy vehicle detour.
25		Nailor Street, Hay	HW14 Sturt highway, (Moama Street)	Russell Street	
25		Old Thellangerin Road, Hay	MacAuley Street	Sheepyards 1.5km north of Dunera Way	_
25		Pine Street, Hay	Brunker Street	Murray Street	Access only permitted when route designated and signposted as a heavy vehicle detour.
25		Russell Street, Hay	HW21 Cobb Highway, (Lachlan Street)	Nailor Street	
25		Soapworks Road, Hay	MR514 Oxley Road (Hay Penarie Road)	Jackson Street	

25		University Road, Hay	HW14 Sturt Highway	1.5km from HW14 Sturt Highway	
				V	
_		<u> </u>	Jerilderie Shire Coun		la 1141
Туре	Road No	Road Name	Starting Point	Finishing Point	Conditions
25m		ssified and rural roads w	vithin the Jerilderie Shi	re approved for 25m B-I	Double.
	132701	rary road closures must b 1 - or website http://whor rary road restrictions may	ne.rta.nsw.gov.au/traffi	icreports/regionalnewso	outhwales/index.html
25		Anthony Lane, Jerilderie	MR323 Oaklands Road	Property entrance "Jenalou"	Seasonal from 1st November to 30 th May
25		Arnold Lane, Jerilderie	MR564 Berrigan Jerilderie Road	Property entrance approx 2km west of MR564 Berrigan Jerilderie Road	
25		Bolton Street, Jerilderie	HW17 Newell Highway	Old Showground Road	Permanent gazettal for incident management under Traffic Control when a section of the Newell Highway is closed between Old Showground Road and Bolton Street
25		Booroobanilly Road, Jerilderie	Mayrung Road	2km south of Mayrung Road	Seasonal from 1st November to 30th May
25		Booroobanilly Road, Jerilderie	McPhersons Lane	Lignum Lane	Seasonal from 1st November to 30th May
25		Broughshane Lane, Jerilderie	MR564 Berrigan Jerilderie Road	9.6km east of MR564 Berrigan Jerilderie Road	Seasonal from 1st November to 30 th May
25		Brown Street, Jerilderie	HW17 Newell Highway	Mahonga Street	
25		Cadell Road, Jerilderie	McLennons Bore Road	MR321 Kidman Way	Seasonal from 1st November to 30th May
25		Cape Road, Jerilderie	MR323 Oaklands Road	Property entrance approx 0.85km from Oaklands Road	
25		Colliers Lane, Jerilderie	MR323 Oaklands Road	1.9km south of MR323 Oaklands Road	Seasonal from 1st November to 30 th May
25		Colombo Road, Jerilderie	HW17 Newell Highway	Property entrance approx 5km south of Newell Highway	Seasonal from 1st November to 30 th May
25		Coreen Street, Jerilderie	O'Neill Street	Entrance to Anthonys Transport and Fertiliser	Seasonal from 1st November to 30 th May
25		Crockett Road, Jerilderie	Millthorpe Lane	3km west of Millthorpe Lane	Seasonal from 1st November to 30th May
25		Elliott Lane, Jerilderie	MR323 Oaklands Road	Approx 9.5km to entrance "Bingoonah"	Seasonal from 1 st November to 30 th

				Property	May
Type	Road No	Road Name	Starting Point	Finishing Point	Conditions
25		Green Lane, Jerilderie	HW17 Newell Highway	1km east of HW17 Newell Highway	
25		James Lane, Jerilderie	HW17 Newell Highway	2.1km east from HW17 Newell Highway	Seasonal from 1 st November to 30 th May
25		Kennedy Street, Jerilderie	HW17 Newell Highway	Mahonga Street	
25		Kennedy Street, Jerilderie	Nowranie Street	Salesyards Road	
25		Leahys Lane, Jerilderie	HW17 Newell Highway	1km west of HW17 Newell Highway	Seasonal from 1 st November to 30 th May
25		Lignum Lane, Jerilderie	Booroobanilly Road	South Coree Road	Seasonal from 1st November to 30th May
25		Logie Brae Road, Mayrung	Duncans Road	Palazzis Road	
25		Mabin Wells Road, Barabool	Conargo Jerilderie Shire Boundary, app 3km west of McLennons Bore Road	Wilson Road	Seasonal from 1st November to 30th May
25		Mahonga Street, Jerilderie	Sargood Street	Oneill Street	
25		Mahonga Street, Jerilderie	Brown Street	Kennedy Street	
25		Mayrung Road, Jerilderie	HW17 Newell Highway	South Coree Road	Seasonal from 1st November to 30th May
25		Mayrung Road, Jerilderie	HW17 Newell Highway	MR564 Berrigan Jerilderie Road	Seasonal from 1st November to 30th May
25		McLennons Bore Road, Barabool	Wilson Road	Cadell Road	Seasonal from 1st November to 30th May
25		McPhersons Lane, Jerilderie	HW17 Newell Highway	Booroobanilly Road	Seasonal from 1st November to 30 th May
25		Millthorpe Lane, Jerilderie	Wilson Road	Crockett Road	Seasonal from 1st November to 30 th May
25		North Coree Road, Jerilderie	Wilson Road	Approx 13.5km to Conargo / Jerilderie Shire Boundary	Seasonal from 1st November to 30th May
25		Nowranie Street, Jerilderie	HW17 Newell Highway	Property entrance approx 50m east of O'Neill Street	
25		Old Corowa Road, Oakdale	Oakland Rd (MR356)	To the approach of Wongamong Creek Bridge	Seasonal from 1st November to 30th May
25		Old Showground Road, Jerilderie	HW17 Newell Highway	Bolton Street	Permanent gazettal for incident management under Traffic Control when a section of the Newell Highway is

					closed between Old Showground Road and Bolton street			
Type	Road No	Road Name	Starting Point	Finishing Point	Conditions			
25		O'Neill Street, Jerilderie	HW17 Newell Highway	Mahonga Street	Seasonal from 1st November to 30th May			
25		Oneill Street, Jerilderie	Nowranie Street	Coreen Street	Seasonal from 1st November to 30th May			
25		Salesyards Road, Jerilderie	HW17 Newell Highway	Kennedy Street				
25		Sargood Street, Jerilderie	HW17 Newell Highway	Property entrance approx 50m south of Mahonga Street				
25		South Coree Road, Jerilderie	Willows Road	Duncan Road	Seasonal from 1st November to 30th May			
25		South Coree Road, Jerilderie	MR552 Conargo Road	Willawa Lane	Seasonal from 1st November to 30 th May			
25		Watson Lane, Jerilderie	South Coree Road	1km south of South Coree Road				
25		Willawa Lane, Jerilderie	South Coree Road	Approx 5.5km west to property "Kelmah"	Seasonal from 1st November to 30th May			
25		Willows Road, Jerilderie	HW17 Newell Highway	Woodhams Lane	Seasonal from 1st November to 30 th May			
25		Wilson Road, Jerilderie	Old Showground Road	Millthorpe Lane	Seasonal from 1st November to 30th May			
25		Wilson Road, Barabool	Mabins Well Road	McLennons Bore Road	Seasonal from 1st November to 30 th May			
25		Wood Street, Jerilderie	Mahonga Street	Unnamed Lane approx 50m north of Mahonga Street	,			
25		Wunnamurra Road, Jerilderie	MR564 Berrigan Jerilderie Road	MR323 Oaklands Road	Seasonal from 1 st November to 30 th May			
			Junee Shire Counc	il				
Туре	Road No	Road Name	Starting Point	Finishing Point	Conditions			
25m	All clas -Tenan -Reside the gen	All classified and rural roads within the Junee Shire approved for 25m B-Double use except for : -Tenandra Road and -Residential streets in the towns of Junee, Bethungra and Illabo unless those streets are listed in the general route listing below.						
	132701	- or website http://who	me.rta.nsw.gov.au/traf	thire Council or the RTA or ficreports/regionalnewson becomes impassable for	outhwales/index.html			
25		Baylis Street, Bethungra	MR78 Olympic Highway	Robinson Street				
25		Bethungra Road, Bethungra	MR78 Olympic Highway	Yammatree Road				

25		Byrnes Road, Junee	Junee Wagga Wagga Shire Boundary	Edgar Street	
Туре	Road No	Road Name	Starting Point	Finishing Point	Conditions
25		Crowther Street, Illabo	MR78 Olympic Highway	Barnes Street	
25		Dagmar Lane, Junee	Belmore Street, MR243 Canola Way (Gundagai Road)	Lisgar Street, 100m north of MR243 Canola Way (Gundagai Road)	
25		Ducker Street, Junee	Hill Street	William Street	
25		Edgar Street, Junee	William Street	Byrnes Road	
25		Harold Street, Junee	MR78 Olympic Highway, (Kemp Street)	Roedigers Lane	
25		Junee Street, Illabo	MR78 Olympic Highway	Morris Street	
25		Lawford Street, Illabo	Morris Street	Park Street	
25		Lorne Street, Junee	MR243 Canola Way (Gundagai Road, Belmore Street)	Hill Street	
25		Main Street, Junee	Railway Underpass, MR78 Olympic Highway	Ridge Street	
25		Marrar Road, Marrar	Wagga Wagga Junee Shire Boundary, Boundary Road	Coolamon Junee Shire Boundary	
25		Morris Street, Illabo	Junee Street	Morgan Street	
25		Queen Street, Junee	MR78 Olympic Highway	MR57 Lord Street, Junee	
25		William Street, Junee	Ducker Street	Edgar Street	
25		Yammatree Road, Bethungra	Bethungra Road Leeton Shire Counci	Junee Gundagai Shire Boundary, approx 3km from Bethungra Road	
Туре	Road	Road Name	Starting Point	Finishing Point	Conditions
	No				Conditions
25		Acacia Avenue, Leeton	Dunn Avenue	Wamoon Avenue	
25		Boundary Road, Murrami	Glenn Road	Douglas Road	Travel permitted from January to April.
25		Brady Way, Leeton	Railway Lane	Canal Street	
25		Breed Road, Leeton	MR80 Irrigation Way	Approx 150m west of MR80 Irrigation Way to Supermarket rear entrance	
25		Brobenah Hall Road, Leeton	Colinroobie Road	Leeton Narrandera Shire Boundary, approx 1.6km north of Massey Road	
25		Brunell Street, Whitton	MR539 Binyah Street	Entrance to Whitton Grain Storage Silos	
25		Caloro Street, Leeton	Short Street	Brady Way	
25		Calrose Street, Leeton	Railway Avenue	Canal Street	
25		Canal Street, Leeton	Poplar Avenue	MR80 Irrigation Way	
25		Chaffrey Street, Leeton	Massey Avenue	Vance Road	

25		Chapman Avenue, Leeton	Ridley Avenue	Massey Avenue	
Туре	Road No	Road Name	Starting Point	Finishing Point	Conditions
25		Colinroobie Road, Leeton	Brobenah Hall Road	Brobenh Road	
25		Colinroobie Road, Leeton	Brobenah Hall Road	Leeton Narrandera Shire Boundary, approx 5km from Brobenh Hall Road	
25		Contour Road, Murrami	Yarmwal Road	Lyne Road, (Murrami Gravel Quarry)	
25		Corbie Hill Road, Leeton	MR80 Irrigation Way (Yanco Avenue)	Property access opposite Block Road	Travel not permitted during the following hours on school days: 7.30am to 9.00am and 3.30pm to 5.00pm.
25		Cudgel Street, Yanco	MR80 Irrigation Way	AJ Bush Abattoir west of Back Yanco Road	B-Doubles not permitted between the hours of 8:00am and 9:30am, and 2:30pm and 4:00pm
25		Dethridge Road, Leeton	Chaffey Street	Entire length, approx (300m) from Chaffrey Street	
25		Dunn Avenue, Leeton	MR80 Irrigation Way	Acacia Avenue	
25		Glenn Road, Murrami	Murrami Road	Boundary Road	Travel permitted from January to April.
25		Koonadan Road, Leeton	Brobenh Road	Vance Road	
25		Mahogany Road, Leeton	MR80 Irrigation Way (Wamoon Avenue)	Transport Depot, 200m north of MR80 Irrigation Way	
25		Market Road, Leeton	Canal Street	Railway Avenue	
25		Massey Avenue, Leeton	Chapman Avenue	Entire length, approx 750m from Chapman Avenue	
25		McKay Avenue, Leeton	MR80 Irrigation Way	Wolseley Avenue	
25		McKellar Road, Yanco	MR80 Irrigation Way	Regulator Road, Rockdale Feedlot	
25		McQuillan Road, Leeton	MR80 Irrigation Way	Racecourse Road	
25		Murrami Road North, Murrami	MR80 Irrigation Way	Yarmwal Road, Grain Sheds at Murrami	
25		Murrami Road South, Wamoon	MR80 Irrigation Way	Whitton Road	
25		Poplar Avenue, Leeton	Racecourse Road	Canal Street	
25		Puntoriero Road, Whitton	MR80 Irrigation Way	Property Access 120m north of MR80 Irrigation Way	
25		Racecourse Road, Leeton	McQuillan Road	Poplar Avenue	
25		Railway Avenue, Leeton	Market Road	Brady Way	
25		Ridley Avenue,	Chapman Avenue	Entire length, approx	

		Leeton		800m from Chapman Avenue	
Туре	Road No	Road Name	Starting Point	Finishing Point	Conditions
25		Short Street, Leeton	Caloro Street	Brady Way	
25		Teatree Avenue, Leeton	MR80 Irrigation Way	Access to Prestons Transport Depot, approx 200m from MR80 Irrigation Way	
25		Vance Road, Leeton	MR80 Irrigation Way	Koonadan Road	
25		Whitton Road, Wamoon	Murrami Road South	Gogeldrie Grain Storage Silos, approx 1100m from Murrami Road South	
25		Wilga Road, Whitton	MR80 Irrigation Way	Leeton Griffith Shire Boundary near Matthews Road	
25		Wolseley Avenue, Leeton	MacKay Avenue	Entire length, approx 350,m from MacKay Avenue	
25		Yarmwal Road, Murrami	Murrami Road North	Contour Road	
25		Young Road, Whitton	MR539 Whitton Darlington Point Road	Access entrance to farm 1756km east of MR539 Whitton Darlington Point Road	

	Lockhart Shire Council								
Туре	Road No	Road Name	Starting Point	Finishing Point	Conditions				
25m	All clas : -Neuha -Kubar	All classified and local roads within the Lockhart Shire approved for 25m B-Double use except for : -Neuhauses Lane from MR78 Olympic Highway to Main Southern railway LineKubarra Crossing Road from MR78 Olympic Highway to Main Southern Railway Line.							
25	Tempo 132701	rary road closures must be on website http://whor.rary.road.restrictions.may Mangoplah.The Rock	e checked with Lockhart ne.rta.nsw.gov.au/traffi be imposed when route	Shire Council or the RTA creports/regionalnewso	on phone number				
25		Road, The Rock	Wagga Wagga Lockhart Shire Boundary, Klimpschs Lane	Highway					
25		Urana Street, Lockhart	MR59 Boomerang Way, Collingullie Jerilderie Road, Lockhart	Green Street					
			Murray Shire Counci	I					
Туре	Road No	Road Name	Starting Point	Finishing Point	Conditions				
25		Aratula Road South, Deniliquin	Conargo Murray Shire Boundary, app 300m north of Cornalla Road	4.4km south east of Tuppal Creek					
25		Barber Court, Moama	Nicholas Drive	Entire length, approx 250m from Nicholas Drive					
25		Bowlan Street, Moama	McCulloch Drive	Entire length, approx 250m from McCulloch Drive					
25		Bremner Court, Moama	Hickey Street	Entire length, approx 200m from Hickey Street					
25 25		Centre Road, Moama Conargo Street,	HW21 Cobb Highway Jones Street	Hillside Road Stevens Street					
25		Mathoura Dawson Street, Moama	Eddy Avenue	Entire length, approx 250m from Eddy Avenue					
25		Echuca Street, Moama	HW21 Cobb Highway	Nicholas Drive					
25		Edward Street, Mathoura	Conargo Street	Burnes Street					
25		Eddy Avenue, Moama	Echuca Street	Entire length, approx 250m from Echuca Street					
25		Forest Street, Mathoura	Mitchell Street	Lawrence Street					
25		Graham Street, Moama	Nicholas Drive	Entire length, approx 250m from Hickey Street					
25		Hickey Street, Moama	Nicholas Drive	Graham Street					
25		Hillside Road, Moama	Centre Road	Twenty Four Lane					

Туре	Road No	Road Name	Starting Point	Finishing Point	Conditions
25		Holmes Street, Moama	Shaw Street	Old Deniliquin Road	
25		Jones Street, Mathoura	HW21 Cobb Highway	Mathoura Line Road	
25		Lawrence Street, Mathoura	HW21 Cobb Highway	Forest Street	
25		Lawry Street, Moama	Neil Street	McCulloch Drive	
25		Leetham Road, Mathoura	Clifton Street West	350m north of Clifton Street West	
25		Livingstone Street, Mathoura	Mitchell Street	Clifton Street	
25		Marlin Street, Moama	Bowlan Street	Entire length, approx 100m from Bowlan Street	
25		Martin Road, Moama	HW21 Cobb Highway	650m west of HW21 Cobb Highway, Extent of Business Park	
25		Mathoura Line Road	Jones Street	"Rubank" property entrance approx 100m from Jones Street	
25		McCulloch Drive, Moama	HW21 Cobb Highway	Martin Road	
25		Mitchell Street, Mathoura	Conargo Street	Forest Street	
25		Murphy Court, Moama	Graham Street	Entire length, approx 50m from Graham Street	
25		Neil Street, Moama	Martin Road	Entire length, approx 900m north of McCulloch Drive	
25		Nicholas Drive, Moama	HW21 Cobb Highway	Echuca Street	
25		Old Deniliquin Road, Moama	Holmes Street	HW21 Cobb Highway	
25		Picnic Point Road, Mathoura	HW21 Cobb Highway	Gulpha Creek	
25		Shaw Street, Moama	HW21 Cobb Highway	Holmes Street	
25		Yaloke Road, Brassi	MR94 Wakool Road	Yaloke property entrance	
			<u>Nurrumbidgee Shire Co</u>		
Туре	Road No	Road Name	Starting Point	Finishing Point	Conditions
25		Bencubbin Avenue, Coleambally	Jimmy Cull Road	Pine Drive	
25		Boondilla Road, Coleambally	MR321 Kidman Way	Ugobit State Forest boundary, approx 4.5km	
25		Boyd Street, Darlington Point	MR321 Kidman Way	Ross Street	Travel permitted except for times: 8:00am-9:30am and 2:30pm-4:00pm school days
25		Britts Road, Darlington Point	Hay Road	Approx 1km west of Hay Road	Travel permitted except for times: 8:00am-9:30am and

			1		T-
					2:30pm-4:00pm
25		Bull Road,	MD221 Kidman Way	Irrigation Dridge at	school days
		Coleambally	MR321 Kidman Way	Irrigation Bridge at Steel Road	
25		Calrose Avenue, Coleambally	Jimmy Cull Drive	Bencubbin Avenue	
25		Campbell Street, Darlington Point	Hay Road	Property entrance approx 0.25km west of Hay Road	Travel permitted except for times: 8:00am-9:30am and 2:30pm-4:00pm school days
25		Carrathool Street, Uardry	HW14 Stuart Highway	Property entrance 1.72km north of HW14 Sturt Hwy	
25		Conargo Road, Coleambally	Gum Creek Road	Oolambeyan Road	
25		Ercildoune Road, Coleambally	MR321 Kidman Way	Martin Bell Road	
25		Gum Creek Road, Coleambally	HW14 Stuart Highway	Conargo Road	
25		Harveys Well Road, Coleambally	Martin Bell Road	Ryan Road	
25		Hay Road, Darlington Point	Ross Street	Britts Road	Travel permitted except for times: 8:00am-9:30am and 2:30pm-4:00pm school days
25		Jim Cattanach Road, Coleambally	MR321 Kidman Way	Entire length, approx 9.5km from Kidman Way	
25		Jimmy Cull Road, Coleambally	MR321 Kidman Way	Property entrance Approx 200m south of Bencubbin Avenue	
25		Kestrel Road, Coleambally	Kookaburra Avenue	Approx 200m north of Kookaburra Avenue	
25		Kookaburra Avenue, Coleambally	Pine Road	Kestrel Road	
25		MacLeay Road, Coleambally	Ercildoune Road	Ugobit State Forest boundary, approx 6.5km	
25		Oolambeyan Road, Coleambally	Conargo Road	Gum Creek and Eriwah properties, approx 16.5km	
25		Pine Road, Coleambally	MR321 Kidman Way	Kookaburra Avenue	
25		Ross Street, Darlington Point	Boyd Street	Hay Road	Travel permitted except for times: 8:00am-9:30am and 2:30pm-4:00pm school days
25		Ryan Road, Coleambally	Harveys Well Road	Property entrance, approx 7km	
25		Steel Road, Coleambally	Bull Road	Property entrance approx 6km	
_	<u> </u>	<u> </u>	Narrandera Shire Cour		Ta
Туре	Road No	Road Name	Starting Point	Finishing Point	Conditions
25		Adams Street, Narrandera	Whitton Street	Elwyn Street	

25	Adams Street, Narrandera	MR80 Irrigation Way (Audley Street)	Twynam Street	
25	Angle Road, Grong Grong	HW17 Newell Highway	Pimandi Road	
25	Angle Road, Kywong	Kywong Boree Creek Road	Kywong Faithfull Road	
25	Axehandle Road, Narrandera	Strontian Road	Sandigo Boree Creek Road	
25	Back Morundah Road, Narrandera	Raes Lane	Narrandera Urana Shire Boundary, approx 5.5km north of MR596 Morundah Road	
25	Bandys Road, Barellan	MR84 Burley Griffin Way	Narrandera Bland Shire Boundary, Euratha Road	
25	Barellan Golf Course Road, Barellan	Barellan Kolkilbertoo Road	Sandy Creek Road	
25	Barellan Merribee Road, Barellan	MR84 Burley Griffin Way	Binya Merribee Road	
25	Bicentennial Road, Grong Grong	Federal Park Road	Pamandi Road	
25	Binya Erigolia Road, Barellan	Narrandera Carrathool Shire Boundary, Binya Road	Narrandera Carrathool Shire Boundary, approx 1.6km south of Foys Road	
25	Binya Merribee Road, Binya	MR84 Burley Griffin Way	Barellan Merribee Road	
25	Bogolong Road, Grong Grong	HW17 Newell Highway	Bulloak Road	
25	Boundary Street, Narrandera	MR7608 Narrandera Barellan Road	Unnamed Road (Boundary Lane), 350m from MR7608 Narrandera Barellen Road	
25	Broad Street, Narrandera	Pine Hill Road	Chantilly Street	
25	Buckingbong Road, Narrandera	HW14 Sturt Highway	Narrandera Wagga Shire Boundary, Weir Road	
25	Bulloak Road, Grong Grong	Mr7608 Narrandera Barellan Road	Gawnes Road	
25	Caringa Road, Grong Grong	MR243 Canola Way (Gundagai Grong Grong Road)	Entire length, approx 4.5km fromMR243 Canola Way	
25	Carrolls Road, Barellan	Sandy Creek Road	Entire length, approx 1km from Sandy Creek Road	
25	Clarkes Road, Barellan	Binya Erigolia Road	Bandys Road	
25	Colinroobie Leeton Road, Narrandera	MR7608 Narrandera Barellan Road	Narrandera Leeton Shire Boundary, approx 1.8km south of Middle Road	
25	Colinroobie Willows Road, Barellan	MR7608 Narrandera Barellan Road	Kamarah Road	
25	Connells Road, Grong Grong	HW17 Newell Highway	Bogolong Road	

25	Corbie Hill Road,	MR7608 Narrandera	Narrandera Leeton	
	Narrandera	Barellan Road	Shire Boundary,	
			Triggervale Road	
25	Cove Road, Grong	Gawnes Road	Bulloak Road	
	Grong			
25	Cowabbie Road,	HW17 Newell	Pamandi Road	
	Grong Grong	Highway		
25	Currawondool Road,	Boree Street	Grong Grong River	
	Grong Grong		Road	
25	Curtis Road, Barellan	Euratha Road	Bandys Road	
25	Dellapool Road,	Buckingbong Road	Entire length, approx	
	Grong Grong		2.3km from	
			Buckingbong Road	
25	Devlins Bridge Road,	Back Morundah	Cuddell Road	
	Narrandera	Road		
25	Douglas Street,	Jellinbah Street	River Street	
	Narrandera			
25	Dows Road, Barellan	MR7608 Narrandera	Middle Road	
		Barellan Road		
25	Driscoll Road,	MR7608 Narrandera	End of bitumen	
	Narrandera	Barellan Road	approx 1km from	
			MR7608 Narrandera	
			Barellan Road	
25	Ellis Road, Barellan	Binya Erigolia Road	Euratha Road	
25	Elwyn Street,	HW17 Newell	Adams Street	
	Narrandera	Highway (Cadell		
		Street)		
25	Euratha Road	MR84 Burley Griffin	Narrandera Bland	
	Barellan	Way	Shire Boundary, Near	
			Sandersons Road	
25	Faithfull Road,	HW14 Sturt Highway	Narrandera Urana	
	Narrandera		Shire Boundary,	
			Boundary Road	
25	Federal Park Road,	Windemere Road	Angle Road	
	Grong Grong			
25	Garoolgan Merribee	MR84 Burley Griffin	Barellan Merribee	
0.5	Road, Binya	Way	Road	
25	Gawnes Road,	HW17 Newell	Entire length, approx	
	Grong Grong	Highway	1.8km north of	
ar.	Crane Crane Diver	MD242 Canala Mai	Lismoyle Road	
25	Grong Grong River	MR243 Canola Way	Old Wagga Road	
	Road, Grong Grong	(Gundagai Grong		
25	Crong Crong Station	Grong Road)	Doros Ctroot	
25	Grong Grong Station	Old Wagga Road	Boree Street	
25	Road, Grong Grong Hamel Road,	Kolkilbertoo Road	Candy Crack Dood	
25	-	KOIKIIDEI 100 KOAU	Sandy Creek Road	
	Barellan			
25	Hughenden Road,	MR84 Burley Griffin	Narrandera Leeton	
20	Barellan	Way	Shire Boundary,	
	Darchan	vvay	Brobenah Hall Road	
25	Irvins Road, Barellan	MR7608 Narrandera	Entire length, approx	
23	ii vii is Noau, Dai ciiali	Barellan Road	2.3km fro MR7608	
		Darchari Maa	Narrandera Barellan	
			Road	
25	Jellinbah Street,	MR80 Irrigation Way	Douglas Street	
	Narrandera	(Audley Street)	200gias offoot	
25	Junee Street, Grong	HW17 Newell	Windemere Road	
==	Grong	Highway		
		iaa.i	1	1

T T	T	T	T	1
25	Kamarah Road,	MR84 Burley Griffin	MR7608 Narrandera	
0.5	Grong Grong	Way	Barellan Road	
25	Kangaroo Plains	HW17 Newell	The Gap Road	
25	Road, Narrandera	Highway	Narrandera Bland	
25	Kolkilbertoo Road,	MR84 Burley Griffin		
	Barellan	Way	Shire Boundary,	
25	Van Dana a Craali	LIM/1 4 Ct. at Library	Beatties Road	
25	Kywong Boree Creek Road, Narrandera	HW14 Sturt Highway	Narrandera Urana	
	Ruau, Narianuera		Shire Boundary,	
25	Kuwana Faithfull	MD270 Howleng	Boundary Road	
20	Kywong Faithfull Road, Kywong	MR370 Howlong Kywong Road	Sandigo Boree Creek Road	
25	Landervale Road,	HW17 Newell	Kamarah Road	
23	Grong Grong	Highway	Kamaran Kuau	
25	Lismoyle Road,	HW17 Newell	Bulloak Road	
23	Grong Grong	Highway	Dulloak Road	
25	Loobys Road,	Hughenden Road	Middle Road	
20	Barellan	Tragneria eri rtoda	Wildale Road	
25	McKenzies Road,	MR7608 Narrandera	Colinroobie Leeton	
	Narrandera	Barellan Road	Road	
25	Males Road,	MR7608 Narrandera	Entire length, Approx	
	Narrandera	Barellan Road	3.8km east from	
			MR7608 Narrandera	
			Barellan Road	
25	Manderlay Road,	Paynters Siding	Mejum Collins Road	
	Narrandera	Road	-	
25	McVickers Road,	MR84 Burley Griffin	Sandy Creek Road	
	Barellan	Way	-	
25	Mejum Collins Road,	Corbie Hill Road	Manderlay Road	
	Narrandera			
25	Mejum Swamp Road,	Kamarah Road	Lismoyle Road	
	Grong Grong			
25	Middle Road,	Colinroobie Leeton	Barellan Meribee	
	Barellan	Road	Road	
25	Miles Road,	Sandigo Boree Road	Faithfull Road	
0.5	Narrandera	110010 1 0 100	0 11 14 14 11	5 "
25	Moombooldool	MR84 Burley Griffin	Colinroobie Willows	Dry weather access
	Collinroobie Road,	Way	Road	only
25	Barellan Maambaaldaal Daad	MD04 Durloy Criffin	Narrandera Bland	
20	Moombooldool Road, Barellan	MR84 Burley Griffin Way	Shire Boundary,	
	Darellari	vvay	Johns Road	
25	Moombooldool	MR84 Burley Griffin	Narrandera Bland	
23	Sandy Creek Road,	Road	Shire Boundary,	
	Barellan	Rodd	Johns Road	
25	Moombooldool	MR84 Burley Griffin	Kamarah Road	
-	Willows Road,	Way	. tamaran noud	
	Barellan	· <i>y</i>		
25	Oaklands Road,	Kamarah Road	Landervale Road	
	Grong Grong			
25	Old Wagga Road,	Grong Grong River	Narrandera Wagga	
	Narrandera	Road	Shire Boundary,	
			approx 2km west of	
			Slatteries Road	
25	O'Sullivans Road,	Sandy Creek Road	Moonbooldool Sandy	
	Barellan		Creek Road	
25	Paintings Bridge	HW14 Sturt Highway,	HW14 Sturt Highway,	
	Road, Narrandera	Narrandera	Kywong	
25	Pamandi Road,	MR243 Canola Way	Cowabbie Road	

	Crong Crong	(Cundagai Crang		
	Grong Grong	(Gundagai Grong Grong Road)		
25	Paynters Siding Road, Narrandera	MR80 Irrigation Way	Manderlay Road	
25	Pine Hill Road, Narrandera	HW17 Newell Highway	1.25km to the east of HW17 Newell Highway	
25	Pinehope Road, Grong Grong	MR243 Canola Way (Gundagai Grong Grong Road)	Entire length, approx 5.6km from MR243 Canola Way	
25	Quilters Road, Narrandera	HW14 Sturt Highway	Strontian Road	
25	Raes Lane, Narrandera	HW14 Sturt Highway	HW17 Newell Highway	
25	River Street, Narrandera	MR80 Irrigation Way	Grants Sawmill 420m north of Watermain St	
25	Sandigo Boree Creek Road, Narrandera	HW14 Sturt Highway	Narrandera Urana Shire Boundary, Boundary Road	
25	Sandigo River Road, Narrandera	Buckingbong Road	Paintings Bridge Road	
25	Sandy Creek Road, Barellan	MR84 Burley Griffin Way	Narrandera Bland Shire Boundary, Genista Road	
25	Smiths Road, Grong Grong (Midgeon Crawford Road)	Mejum Swamp Road	Entire length, approx 3km from Mejum Swamp Road	
25	Square Knob Road, Narrandera	MR7608 Narrandera Barellan Road	Entire length, Approx 4km east from MR7608 Narrandera Barellan Road	
25	Stephensons Road, Barellan	MR84 Burley Griffin Way	Geddes Road	
25	Strontian Road, Narrandera	HW14 Sturt Highway	Narrandera Urana Shire Boundary, Boundary Road	
25	Tallimba Road, Barellan	MR84 Burley Griffin Way	Narrandera Bland Shire Boundary, approx 1.8km from MR84 Burley Griffin Way	
25	Telephone Road, Narrandera	Axehandle Road	Narrandera Urana Shire Boundary, Boundary Road	
25	The Gap Road, Narrandera	HW14 Sturt Highway	Strontian Road	
25	Twynam Street, Narrandera	MR80 Irrigation Way	Railway Bridge, approx 300m from MR80 Irrigation Way	
25	Twynam Street, Narrandera	HW17 Newell Highway (Cadell Street)	Adams Street	
25	Udale Road, Barellan	Hamel Road	Narrandera Bland Shire Boundary, Genista Road	
25	Unnamed Road (Boundary Lane), Narrandera	Boundary Street	Pirani Place	

25		Hanone ad Da - d	Dina Lill Daari	Dove Cataon			
		Unnamed Road,	Pine Hill Road	Days Entrance,			
		Narrandera		approx 100m south of Pine Hill Road			
25		Wadaa Daad	MD04 Doubles Criffing				
25		Wades Road,	MR84 Burley Griffin	Euratha Road			
٦٢		Barellan Street	Way	Adama Ctraat			
25		Whitton Street,	HW17 Newell	Adams Street			
		Narrandera	Highway (Cadell				
25		Mhitton Ctroot	Street) HW17 Newell	May Ctract			
23		Whitton Street, Narrandera	Highway (Ferrier	May Street			
		Ivairanucia	Street)				
25		Willows Ardlethan	Olicoty	Narrandera			
		Road, Grong Grong	Kamarah Road	Coolamon Shire			
				Boundary, Allen			
				Road			
25		Yalgogoring Road,	Moombooldool	Narrandera Bland			
		Barellan	Sandy Creek Road	Shire Boundary,			
				Johns Road			
				<u> </u>			
T	David	Deed Name	Temora Shire Counc		0		
Type	Road No	Road Name	Starting Point	Finishing Point	Conditions		
25m		cified and rural reade v	□ within the Temora Shire	over tor:			
23111		lortons Road	within the remora Sint	e except for .			
			DOA Durlay Criffin Way	to Carinadam Dood			
			R84 Burley Griffin Way ale Road to MR84 Burk				
			c Road to Coolamon Si				
		meirs Road	c Road to Coolamon of	inc boundary			
			ale Road to Morangare	II Road			
		ary Bectric Road	and reduce to moraligare				
			IR57 Goldfields Way to	Keiths Road			
			h Road to Morangarell				
	Brewer		· ·				
	Bullers	Road					
	Bullers Road Butto Road from News Road to Comboning Road						
	Butts R	Butts Road from News Road to Combaning Road Cedar Road from Campbells Road to MR57 Goldfields Way					
	Cedar I	Road from Campbells F	Road to MR57 Goldfield				
	Cedar I	Road from Campbells F ery Ariah Park Road fro					
	Cedar I Cemete Chamb	Road from Campbells F ery Ariah Park Road fro ers Road	Road to MR57 Goldfield m Rees Street to Stock	Route Road			
	Cedar I Cemete Chamb Chown	Road from Campbells F ery Ariah Park Road fro ers Road s Road from Combanir	Road to MR57 Goldfield m Rees Street to Stock ng Road to Dirnaseer Ro	Route Road			
	Cedar I Cemete Chamb Chown Comba	Road from Campbells F ery Ariah Park Road fro ers Road s Road from Combanir ning School Road from	Road to MR57 Goldfield m Rees Street to Stock ng Road to Dirnaseer Ro n Back Springdale Road	Route Road oad I to Old Cootamundra F	Road		
	Cedar I Cemete Chamb Chown Comba Cronins	Road from Campbells F ery Ariah Park Road fro ers Road s Road from Combanir ning School Road from s Road from Grogan Mo	Road to MR57 Goldfield m Rees Street to Stock ng Road to Dirnaseer Ro n Back Springdale Road prangarell Road to Frat	Route Road oad I to Old Cootamundra F ers Speedway	Road		
	Cedar I Cemete Chamb Chown Comba Cronins Dennis	Road from Campbells F ery Ariah Park Road fro ers Road s Road from Combanir ning School Road from s Road from Grogan Mo s Road from Altus Roa	Road to MR57 Goldfield m Rees Street to Stock ng Road to Dirnaseer Ro n Back Springdale Road	Route Road oad I to Old Cootamundra F ers Speedway	Road		
	Cedar I Cemete Chamb Chown Comba Cronins Dennis Dunns	Road from Campbells F ery Ariah Park Road fro ers Road s Road from Combanin ning School Road from s Road from Grogan Mo s Road from Altus Roa Road	Road to MR57 Goldfield im Rees Street to Stock ing Road to Dirnaseer Ro in Back Springdale Road orangarell Road to Frat ind to Boundary Bectric I	Route Road Dad I to Old Cootamundra F ers Speedway Road	Road		
	Cedar I Cemete Chamb Chown Comba Cronins Dennis Dunns Durhan	Road from Campbells F ery Ariah Park Road fro ers Road s Road from Combanin ning School Road from s Road from Grogan Mo s Road from Altus Roa Road ns Road from Fraters S	Road to MR57 Goldfield m Rees Street to Stock ng Road to Dirnaseer Ro n Back Springdale Road prangarell Road to Frat	Route Road Dad I to Old Cootamundra F ers Speedway Road	Road		
	Cedar I Cemete Chamb Chown Comba Cronins Dennis Dunns Durhan Fields I	Road from Campbells F ery Ariah Park Road fro ers Road s Road from Combanin ning School Road from s Road from Grogan Mo s Road from Altus Roa Road ns Road from Fraters S	Road to MR57 Goldfield im Rees Street to Stock ing Road to Dirnaseer Ro in Back Springdale Road orangarell Road to Frat ind to Boundary Bectric I	Route Road Dad I to Old Cootamundra F ers Speedway Road	Road		
	Cedar I Cemete Chamb Chown Comba Cronins Dennis Dunns Durhan Fields I Forbutt	Road from Campbells Fery Ariah Park Road fro ers Road s Road from Combanin ning School Road from s Road from Grogan Mo s Road from Altus Roa Road ns Road from Fraters S Road	Road to MR57 Goldfield im Rees Street to Stock ing Road to Dirnaseer Ro in Back Springdale Road orangarell Road to Frat ind to Boundary Bectric I	Route Road Dad I to Old Cootamundra F ers Speedway Road	Road		
	Cedar I Cemete Chamb Chown Comba Cronins Dennis Dunns Durhan Fields I Forbutt Grants	Road from Campbells Fery Ariah Park Road from Combanir s Road from Combanir ning School Road from S Road from Altus Road Road from Fraters S Road from Fraters S Road Road Road Road Road Road Road Road	Road to MR57 Goldfield im Rees Street to Stock ing Road to Dirnaseer Ro in Back Springdale Road orangarell Road to Frat ind to Boundary Bectric I	Route Road Dad I to Old Cootamundra F ers Speedway Road	Road		
	Cedar I Cemete Chamb Chown Comba Cronins Dennis Dunns Durhan Fields I Forbutt Grants Greenb	Road from Campbells Fery Ariah Park Road fro ers Road s Road from Combanin ning School Road from s Road from Grogan Mo s Road from Altus Roa Road ns Road from Fraters S Road	Road to MR57 Goldfield im Rees Street to Stock ing Road to Dirnaseer Ro in Back Springdale Road orangarell Road to Frat ind to Boundary Bectric I	Route Road Dad I to Old Cootamundra F ers Speedway Road	Road		
	Cedar I Cemete Chamb Chown Comba Cronins Dennis Dunns Durhan Fields I Forbutt Grants Greenb Guthrie	Road from Campbells Fery Ariah Park Road from Combanir s Road from Combanir ning School Road from S Road from Altus Road Road from Fraters S Road from Fraters S Road Road Road Road Road Road Road Road	Road to MR57 Goldfield im Rees Street to Stock ing Road to Dirnaseer Ro in Back Springdale Road orangarell Road to Frat ind to Boundary Bectric I	Route Road Dad I to Old Cootamundra F ers Speedway Road	Road		
	Cedar I Cemete Chamba Chown Comba Cronins Dennis Dunns Durhan Fields I Forbutt Grants Greenb Guthrie Haeusl	Road from Campbells Fery Ariah Park Road from Combanir s Road from Combanir ning School Road from S Road from Altus Road from Fraters S Road from Fraters S Road Road Road Road Road S Road S Road Road S Road Road S Road Road S Road S Road S Road S Road	Road to MR57 Goldfield m Rees Street to Stock in Road to Dirnaseer Ro in Back Springdale Road orangarell Road to Frat d to Boundary Bectric I reedway to Davidsons	Route Road Dad I to Old Cootamundra F ers Speedway Road	Road		
	Cedar I Cemete Chamb Chown Comba Cronin: Dennis Dunns Durhan Fields I Forbutt Grants Greenb Guthrie Haeusl Harpers Heinric	Road from Campbells Fery Ariah Park Road from ers Road s Road from Combanin ing School Road from S Road from Altus Road Road from Fraters S Road from Fraters S Road s Road ers Road ers Road ers Road ers Road from Daveys Road s Road from Trungley s Road from Trungley	Road to MR57 Goldfield om Rees Street to Stock of Road to Dirnaseer Road Back Springdale Road or Frated to Boundary Bectric In Peedway to Davidsons of Hall Post Office to Bog	Route Road Dad I to Old Cootamundra Fers Speedway Road Road	Road		
	Cedar I Cemete Chamb Chown Comba Cronins Dennis Dunns Durhan Fields I Forbutt Grants Greenb Guthrie Haeusl Harpers Heinric Jobling	Road from Campbells Fery Ariah Park Road from Ers Road s Road from Combaning School Road from S Road from Altus Road from Fraters S Road from Fraters S Road s Road from Fraters S Road s Road from Brades Road from Brades Road from Daveys Road from Daveys Road from Trungley Is Road from MR84 Buis	Road to MR57 Goldfield om Rees Street to Stock of Road to Dirnaseer Road Back Springdale Road orangarell Road to Frate d to Boundary Bectric In peedway to Davidsons and to Gaynors Road	Route Road Dad I to Old Cootamundra Fers Speedway Road Road	Road		
	Cedar I Cemete Chamb Chown Comba Cronins Dennis Dunns Durhan Fields I Forbutt Grants Greenb Guthrie Haeusl Harpers Heinric Jobling Kellows	Road from Campbells Fery Ariah Park Road from ers Road s Road from Combanin ing School Road from S Road from Altus Road from Fraters S Road from Fraters S Road s Road from Fraters S Road s Road from Daveys Road from Daveys Road from Trungley Is Road from MR84 Buis Road	Road to MR57 Goldfield om Rees Street to Stock of Road to Dirnaseer Road Back Springdale Road or Frated to Boundary Bectric In Peedway to Davidsons of Hall Post Office to Bog	Route Road Dad I to Old Cootamundra Fers Speedway Road Road	Road		
	Cedar I Cemete Chamb Chown Comba Cronins Dennis Dunns Durhan Fields I Forbutt Grants Greenb Guthrie Haeusl Harpers Heinric Jobling Kellows Koltzur	Road from Campbells Fery Ariah Park Road from Ers Road s Road from Combanir ning School Road from S Road from Altus Road from Fraters S Road from Fraters S Road s Road from Daveys Road s Road from Daveys Road from Daveys Road from MR84 Bulls Road	Road to MR57 Goldfield m Rees Street to Stock m Rees Street to Stock mg Road to Dirnaseer Road Back Springdale Road orangarell Road to Frate d to Boundary Bectric In peedway to Davidsons and to Gaynors Road or Hall Post Office to Bourdey Griffin Way to MR35	Route Road Dad I to Old Cootamundra Fers Speedway Road Road ginderra Road 88 Mary Gilmore Way	Road		
	Cedar I Cemete Chamb Chown Comba Cronins Dennis Dunns Durhan Fields I Forbutt Grants Greenb Guthrie Haeusl Harpers Heinric Jobling Kellows Koltzur	Road from Campbells Fery Ariah Park Road from Ers Road s Road from Combanir ning School Road from S Road from Altus Road from Fraters S Road from Fraters S Road s Road from Daveys Road from Daveys Road from Trungley Is Road from MR84 Buis Road from MR84 Buis Road from MR84 Buis Road from MR84 Buis Road from Road from Reeftor Road	Road to MR57 Goldfield om Rees Street to Stock of Road to Dirnaseer Road Back Springdale Road or Frated to Boundary Bectric In Peedway to Davidsons of Hall Post Office to Bog	Route Road Dad I to Old Cootamundra Fers Speedway Road Road ginderra Road 88 Mary Gilmore Way	Road		
	Cedar I Cemete Chamb Chown Comba Cronins Dennis Dunns Durhan Fields I Forbutt Grants Greenb Guthrie Haeusl Harpers Heinric Jobling Kellows Koltzur Mandar Mills Ro	Road from Campbells Fery Ariah Park Road from Ers Road s Road from Combanir ning School Road from S Road from Altus Road Road from Fraters S Road from Fraters S Road from Daveys Road from Daveys Road from Daveys Road from MR84 Buis Road from MR84 Buis Road from MR84 Buis Road from Reeftor Road	Road to MR57 Goldfield m Rees Street to Stock m Rees Street to Stock mg Road to Dirnaseer Road Back Springdale Road orangarell Road to Frate d to Boundary Bectric In peedway to Davidsons and to Gaynors Road or Hall Post Office to Bourley Griffin Way to MR35 and Ariah Park Road to Bl	Route Road To Ald Cootamundra Fers Speedway Road Road Ginderra Road Samuel Shire Boundary	Road		
	Cedar I Cemete Chambe Chown Comba Cronins Dennis Dunns Durhan Fields I Forbutt Grants Greenb Guthrie Haeusl Harpers Heinric Jobling Kellows Koltzur Mandar Mills Re	Road from Campbells Fery Ariah Park Road from Ers Road s Road from Combanir ning School Road from S Road from Altus Road Road s Road from Fraters S Road From Fraters S Road s Road from Daveys Road from Daveys Road from MR84 Buils Road from MR84 Buils Road from MR84 Buils Road from Reeftor Dad ers Road	Road to MR57 Goldfield m Rees Street to Stock m Rees Street to Stock mg Road to Dirnaseer Road Back Springdale Road orangarell Road to Frate d to Boundary Bectric In peedway to Davidsons and to Gaynors Road or Hall Post Office to Bourley Griffin Way to MR39 or Ariah Park Road to Blottamundra Road to Rein tamundra Road to Rein	Route Road To Old Cootamundra Fers Speedway Road Road ginderra Road 98 Mary Gilmore Way and Shire Boundary	Road		
	Cedar I Cemete Chamb Chown Comba Cronins Dennis Dunns Durhan Fields I Forbutt Grants Greenb Guthrie Haeusl Harpers Heinric Jobling Kellows Koltzur Mandar Mills Re Morone Mulcah	Road from Campbells Fery Ariah Park Road from Ers Road s Road from Grogan Mes Road from Altus Road Road from Fraters S Road from Fraters S Road from Fraters S Road from Daveys Road from Daveys Road from MR84 Bulls Road from MR84 Bulls Road from MR84 Bulls Road from Reefton Daveys Road from Road from Reefton Daveys Road from Comban Road from Comban	Road to MR57 Goldfield m Rees Street to Stock m Rees Street to Stock mg Road to Dirnaseer Road Back Springdale Road orangarell Road to Frate d to Boundary Bectric In peedway to Davidsons and to Gaynors Road or Hall Post Office to Bourley Griffin Way to MR35 and Ariah Park Road to Bl	Route Road To Old Cootamundra Fers Speedway Road Road ginderra Road 98 Mary Gilmore Way and Shire Boundary holds Road 9 School Road	Road		

		orary road closures must b			
		1 - or website http://whorpgray.read restrictions may			
Гуре	Road No	Road Name	Starting Point	Finishing Point	Conditions
25		Airport Street, Temora	Kitchener Road	MR57 Goldfields Way	
25		Ashelford Street, Temora	Austral Street	Old Cootamundra Road	
25		Austral Street, Temora	Vesper Street	Ashelford Street	
25		Back Mimosa Road, Temora	MR57 Goldfields Way	Ashelford Street	Travel permitted northbound only
25		Camp Street, Temora	MR84 Burley Griffin Way	Polaris Street	
25		Coolabah Street, Temora	Hakea Street	Ironbark Street	
25		Coolamon Bectric Road, Ariah Park	Coolamon Temora Shire Boundary, Rannock Road	Tara Bectric Road	
25		Davidson Street, Ariah Park	MR84 Burley Griffin Way	End of road at Railway Line	
25		Gallipoli Street, Temora	MR84 Burley Griffin Way	Loftus Street	
25		Gallipoli Street, Temora	MR84 Burley Griffin Way	Old Cootamundra Road	
25		Hakea Street, Temora	MR241 Waratah Street	Mallee Street	
25		Industrial Avenue, Temora	Tewkesbury Street	Entire length, approx 220m from Tewksbury Street	
25		Ironbark Street, Temora	Melaleuca Street	MR241 Waratah Street	
25		Kitchener Road, Temora	MR57 Goldfields Way	Airport Street	
25		Lucas Street, Temora	Twynam Street	Kitchener Road	
25		Mallee Street, Temora	Hakea Street	Ironbark Street	
25		Melaleuca Street, Temora	MR84 Burley Griffin Way	Entire length, approx 200m from MR84 Burley Griffin Way	
25		Old Cootamundra Road, Temora	MR57 Goldfields Way	Ashelford Street	
25		Polaris Street, Temora	MR84 Burley Griffin Way	MR57 Goldfields Way	
25		Polaris Street, Temora	MR57 Goldfields Way	Kitchener Road	
25		Porters Lane, Temora	MR84 Burley Griffin Way	Jindalee Feedlot, End of road approx 1.3km north of MR84 Burley Griffin Way	
25		Quandary Bectric South Road, Ariah Park	Tara Bectric Road	MR84 Burley Griffin Way	
25		Rees Street, Ariah Park	MR398 Coolamon Ariah Road	Cemetery Road	
25		Sharpe Street, Temora	Austral Street	Shell Depot, approx 200m from Austral	

			1		
				Street	
25		Tara Bectric Road, Ariah Park	Coolamon Bectric Road	Quandary Bectric South Road	
25		Tewkesbury Street, Temora	MR84 Burley Griffin Way	Industrial Avenue	
25		Twynam Street, Temora	Polaris Street	Lucas Street	
25		Vesper Street, Temora	MR84 Burley Griffin Way	Ashelford Street	
25		Vesper Street, Temora	MR84 Burley Griffin Way	Polaris Street	
			,		
			<u>Γumbarumba Shire Cou</u>		
Туре	Road No	Road Name	Starting Point	Finishing Point	Conditions
25		Blue Hills Road, Munderoo State Forest	Munderoo Road	Hardys Road	
25		Dog Tree Road, Tumbarumba	Pound Creek Road	State Forest Boundary, approx 700m south of The Boulevarde	
25		Mannus Glenroy Road, Tumbarumba	MR284 Tumbarumba Little Billabong Road	MR85 Jingellic Road	
25		Maragle Road, Maragle State Forest	MR628 Tooma Road	Hopetoun Park Access Road at Maragle Forest Boundary	Route to be used in dry weather only Forests NSW use to be in accordance with the Memorandum of Understanding between State Forests and Tumbarumba Shire Council, signed by the TSC General Manager 12 July 2002 Gazettal to remain in force until 30 September
25		Munderoo Access Road, Munderoo State Forest	Mannus Glenroy Road	Munderoo Road	
25		Munderoo Road, Munderoo State Forest	Blue Hills Road	Munderoo Access Road	
25		Pound Creek Road, Tumbarumba	MR85 Batlow Road	Dog Tree Road (Pound Creek Upper Road)	
			Tumut Shire Counci		
Туре	Road No	Road Name	Starting Point	Finishing Point	Conditions
25		Banksia Avenue, Batlow	Forest Road	Batlow Fruit Company Entrance, approx 300m south of Forest Road	Travel permitted southbound only
25		Bogong Place, Tumut	Sydney Street	Herbert Street	Permanent gazettal

				for special events which close the section of the Snowy Mountains Highway
25	Bombowlee Creek Road, Tumut	MR278 Wee Jasper Road	Buccleuch State Forest Boundary, approx 950m east of Black Ridge Road	
25	Boundary Road, Tumut	HW4 Snowy Mountains Highway	Clarke Street	
25	Campbell Street, Adelong	HW4 Snowy Mountains Highway	Lockhart Street	Permanent gazettal for incident management or special events which close the section of the Snowy Mountains Hwy from Grahamstown Rd to Campbell St
25	Clarke Street, Tumut	Jarrah Road	Boundary Road	
25	Cottams Road, Batlow	MR85 Jingellic Gilmore Road	Fruits of Batlow entrance, approx 300m from MR85 Jingellic Gilmore Road	
25	Fairway Drive, Tumut	Herbert Street	Jarrah Road	Permanent gazettal for special events which close the section of the Snowy Mountains Highway
25	Fairway Drive West, Tumut	HW4 Snowy Mountains Highway	Jarrah Road	
25	Forest Road, Batlow	Mill Road	Batlow Fruit Coop Southern Entrance, approx 850m south of Mill Road	
25	Grahamston Road, Adelong	HW4 Snowy Mountains Highway	Adelong Salesyards, Approx 600m west of SH4 Snowy Mountains Highway	
25	Herbert Street, Tumut	Bogong Place	Fairway Drive	Permanent gazettal for special events which close the section of the Snowy Mountains Highway
25	Jarrah Road, Tumut	Fairway Drive	Clarke Street	
25	Jespen Avenue, Tumut	HW4 Snowy Mountains Highway	CSR Woodpanels	Drivers not to use equipment which might generate noise within proximity of Tumut Village
25	Kurrajong Avenue, Batlow	MR85 Jingellic Gilmore Road	Memorial Avenue	
25	Leaburn Avenue, Batlow	Kurrajong Avenue	Mountain Maid Cannery Entrance, approx 200m east of Kurrajong Avenue	
25	Lockhart Street, Adelong	HW4 Snowy Mountains Highway	Campbell Street	Permanent gazettal for incident management or

					special events which close the section of the Snowy Mountains Hwy from Grahamstown Rd to Campbell St
25		Memorial Avenue, Batlow	Kurrajong Avenue	Mill Road	
25		Mill Road, Batlow	Memorial Avenue	Forest Road	
25		Selwyn Road, Adelong	MR280 Tumut Street	Deans depot, approx 250m from MR280 Tumut Street	
25		Simpson Street, Tumut	HW4 Snowy Mountains Highway	Approx 55m south east of HW4 Snowy Mountains Highway, prior to Vyner Lane	
25		Sydney Street, Tumut	HW4 Snowy Mountains Highway	Bogong Place	Permanent gazettal for special events which close the section of the Snowy Mountains Highway
25		Waratah Street, Tumut	Clarke Street	Boundary Road	
Type	Road	Road Name	Urana Shire Counci Starting Point	Finishing Point	Conditions
Type	No	Road Name	Starting Point	Fillishing Point	Conditions
	132701	- or website http://who rary road restrictions may	be checked with Urana Sh me.rta.nsw.gov.au/traffi y be imposed when route	creports/regionalnewso becomes impassable for	outhwales/index.html
25		Back Morundah Road, Morundah	MR596 Morundah Road	Urana Narrandera Shire Boundary approx 5.5km north of MR596 Morundah Road	
25		Boree Creek Road, Boree Creek	Orara Street	Urana Narrandera Shire Boundary, Tara Boundary Road	
25		Boree Creek Road, Urana	MR385 Urana Morundah Road	Drummond Street	
		Buckingbong Road, Urana	MR385 Urana Morundah Road	Strontian Road	
25		Drummond Street,	Boree Creek Road	Eades Street	
25		Boree Creek			
		Eades Street, Boree Creek	Drummond Street	Strontian Road	
25		Eades Street, Boree Creek Faithfull Road, Boree Creek	Boree Creek Road	Urana Narrandera Shire Council Boundary, Boundary Road	
25		Eades Street, Boree Creek Faithfull Road, Boree Creek Lockhart Boree Creek Road	Boree Creek Road MR370 Narrandera Road	Urana Narrandera Shire Council Boundary, Boundary Road Drummond Street	
25		Eades Street, Boree Creek Faithfull Road, Boree Creek Lockhart Boree	Boree Creek Road MR370 Narrandera	Urana Narrandera Shire Council Boundary, Boundary Road	

	Wagga Wagga Shire Council					
Туре	Road No	Road Name	Starting Point	Finishing Point	Conditions	
25		Ashmont Avenue, Wagga Wagga	Dobney Avenue	Western property Boundary of 16 Ashmont Ave which is 120 metres west of Urana Street (west)		
25		Bachali Street, Bomen	Lewington Street	Entire length, approx 350m from Lewington Street. (Dorset Street)		
25		Bakers Lane, East Wagga	HW14 Sturt Highway	Edison Road		
25		Benedict Avenue, San Isidore	Michael Avenue	Kapooka Road	Travel Only by unladen vehicles	
25		Blaxland Street, East Wagga	HW14 Sturt Highway (Hammond Avenue)	Copland Street		
25		Bomen Road, Bomen	MR78 Olympic Highway	Dampier Street		
25		Brushwood Road, Euberta	Wagga Wagga Coolamon Shire Boundary, Dyces Lane	Old Narrandera Road		
25		Bye Street, Wagga Wagga	Pearson Street	Saxon Street		
25		Byrnes Road, Wagga Wagga	Wagga Wagga Junee Shire Boundary	Oura Road		
25		Carabost Road, Humula	Wagga Wagga Greater Hume Shire Boundary, approx 5km north of MR284 Tumbarumba Little Billabong Road	Humula Eight Mile Road	Travel is only permitted where the destination lies between Greater Hume Shire Boundary and Humula Eight Mile Road. Access only permitted from MR284 Tumbarumba Little Billabong Road	
25		Centenary Avenue, Tarcutta	HW2 Hume Highway	Sydney Street		
25		Chaston Street, Wagga Wagga	Dobney Avenue	Eastern property boundary of 18 Chaston Street, approx 650m east of Dobney Avenue		
25		Cheshire Street, Wagga Wagga	Pearson Street	Entire length, approx 400m east of Pearson Street		
25		Churches Plain Road, Wagga Wagga	HW14 Sturt Highway	Uranquintry Street, Uranquinty	Travel Only by unladen vehicles	
25		Compton Road, Big Springs	Livingston Gully Road	For a distance of approx 4km from Livingston Gully Road		
25		Copland Street, Wagga Wagga	Tasman Road	Lake Albert Road		
25		Dampier Street,	Bomen Road	Byrnes Road		

	Bomen	<u> </u>	1	1
25	Dangar Place, East	Edison Road	Entire length, approx	
25	Wagga	Euisuii Rudu	50m from Edison Road	
25	Deepwater Matong Road, Currawarna	Old Narrandera Road	Wagga Wagga Coolamon Shire Boundary, approx 5km north of McKenzies Road	
25	Dobney Avenue, Wagga Wagga	HW14 Sturt Highway	Urana Street West	
25	Downside to Sheppards Siding Road, Downside	MR78 Olympic Highway	Wagga Wagga to MR240 Wagga Wagga Coolamon Road	
25	Edison Road, East Wagga	Tasman Road	Bakers Lane	
25	Elizabeth Avenue, Forest Hill	HW14 Sturt Highway	Inglewood Road	
25	Eunony Bridge Road, East Wagga	HW14 Sturt Highway	Oura Road	Weight limit on Eunony Bridge
25	Fernleigh Road, Wagga Wagga	Glenfield Road	Alan Turner Depot, approx 500m from Glenfield Road	
25	Fitzmaurice Street, Wagga Wagga	Travers Street	170 Fitzmaurice St approx 360m south of Travers Street	
25	Fox Street, Wagga Wagga	HW14 Sturt Highway	Donnelly Avenue	
25	Gillard Road, Wagga Wagga	HW14 Sturt Highway	Tarcoola Road	
25	Glenfield Road, Wagga Wagga	Urana Street	Red Hill Road	
25	Gregadoo East Road, Ladysmith	MR384 Tumbarumba Road	Livingston Gully Road	
25	Hampden Avenue, North Wagga	Travers Street	Horseshoe Road	
25	Henschke Avenue, San Isidore	Norman Duck Avenue	Entire length, approx 350m west from Norman Duck Avenue	Travel by unladen vehicles only
25	Hereford Street, Bomen	Lewington Street	Entire length, approx 350m from Lewington Street	
25	Horseshoe Road, Cartwrights Hill	MR78 Olympic Highway	Hampden Avenue	
25	Inglewood Road, Wagga Wagga	Mitchell Road	Elizabeth Avenue	
25	Jones Street, Wagga Wagga	Nagle Street	Entire length, approx 350m east from Nagle Street	
25	Kapooka Road, San Isidore	HW14 Sturt Highway	Benedict Avenue	Travel by unladen vehicles only
25	Kneebone Road, Euberta	Old Narrandera Road	Approx 1.3km south of Old Narrandera Road	
25	Kooringal Road, Wagga Wagga	HW14 Sturt Highway	Copland Street	
25	Kooringal Road,	Copland Street	Red Hill Road	Travel only permitted

	Wagga Wagga			in the event of a
	11-99-11-99-			declared emergency
25	Kyeamba Avenue, Wagga Wagga	Mitchell Avenue	Vincent Road	
25	Lake Albert Road, Wagga Wagga	HW14 Sturt Highway	Copland Street	Travel only permitted in a southerly direction between Railway St and Copland St except in the event of a declared emergency
25	Lawson Street, Wagga Wagga	HW14 Sturt Highway	Copland Street	
25	Lewington Street, Bomen	Bowmen Road	Webb Street	
25	Livingston Gully Road, Big Springs	Compton Road	Gregadoo East Road	
25	Marrar Road, Downside	MR240 Wagga Wagga Coolamon Road	Wagga Wagga Junee Shire Boundary, Boundary Road	
25	Mangoplah – The Rock Road, Mangoplah	MR211 Holbrook Road	Wagga Wagga Lockhart Shire Boundary	
25	Michael Avenue, San Isidore	Benedict Avenue	Norman Duck Avenue	Travel by unladen vehicles only
25	Mill Street, North Wagga	Hampden Avenue	East Street	
25	Mitchell Road, Wagga Wagga	Gregadoo Road	Kyeamba Avenue	
25	Mortimer Place, Wagga Wagga	Chaston Street	Entire length, approx 250m south of Chaston Street	
25	Nagle Street, Wagga Wagga	HW14 Sturt Highway, (Hammond Avenue)	Entire length, approx 550m from HW14 Sturt Highway	
25	Nesbitt Street, Wagga Wagga	HW14 Sturt Highway, (Hammond Avenue)	Jones Street	
25	Norman Duck Avenue, San Isidore	Michael Avenue	Henschke Avenue	Travel by unladen vehicles only
25	Old Narrandera Road, Wagga Wagga	MR78 Olympic Highway (Colin Knott Drive)	MR543 Millwood Road	,
25	Old Narrandera Road, Euberta	Mundowy Lane	Wagga Wagga Narrandera Shire Boundary	
25	Oura Road, North Wagga	Eunony Bridge Road	East Street	
25	Pearson Street, Wagga Wagga	HW14 Sturt Highway	Urana Street	
25	Rabaul Place, Wagga Wagga	Urana Street West	Entire length, approx 300m from Urana Street West	
25	Railway Street, Wagga Wagga	Lake Albert Road	A length of approx 180m west of Lake Albert Road	Travel permitted in easterly direction only
25	Red Hill Road, Wagga Wagga	MR78 Olympic Highway	Kooringal Road	travel only permitted in the event of a declared emergency
25	Riedell Street, East	Stuart Street	Entire length, approx	

		Balpool		property entrance, approx 3km from Balpool Road	
25	No	Balpool Lane,	Balpool Road	Entire length to	Conditions
Туре	Road	Road Name	Starting Point	Finishing Point	Conditions
			Wakool Shire Counc	 il	
25		Young Street, Tarcutta	HW2 Hume Highway	Sydney Street	
25		Wentworth Street, East Wagga	Blaxland Street	Lawson Street	
25		Webb Street, Bomen	Lewington Street	Entire length East and West of Lewington Street,	
25		Vincent Road, Wagga Wagga	Kyeamba Avenue	To driveway access Sewerage Treatment Plant, approx 600m south from Kyeamba Avenue	
25		Urana Street West, Wagga Wagga	Dobney Avenue	Entire length, approx 250m east of Dobney Avenue	
25		Tywong Street, Ladysmith	MR384 Tumbarumba Road	To property entrance, approx 700m from MR384 Tumbarumba Road	
25		Travers Street, Wagga Wagga	MR78 Olympic Highway, (Moorong Street)	Hampden Avenue	
25		The Gap Road, Downside	Old Narrandera Road	Agriculture Avenue, 2.1km north of Old Narrandera Road	
25		The Gap Hall to Downside Road, Downside	MR240 Wagga Wagga Coolamon Road	The Gap Road	
25		Tasman Road, East Wagga	HW14 Sturt Highway	Edison Road	
25		Tarcoola Road, East Wagga	Gillard Road	Entire length, approx 300m from Gillard Road	
25		Sydney Street, Tarcutta	Centenary Avenue	Young Street	
25		Stuart Road, East Wagga	HW14 Sturt Highway, (Hammond Avenue)	Hovell Place	
25		Schiller Street, East Wagga	Tasman Road	Lawson Street	
25		Say Street, East Wagga	Copland Street	Schiller Street	
25		Saxon Street, Wagga Wagga	Bye Street	Entire length, approx 300m, runs north and south from Bye Street	
25		Roping Pole Road, Currawarna	Wagga Wagga Coolamon Shire Boundary, Boundary Road	Old Narrandera Road	
		Wagga		400m from Stuart Street	

25	Balpool Road, Balpool	Wakool Conargo Shire Boundary, Balpool Bridge over Edward River	Balpool Lane	
25	Banjo Street, Burraboi	Lawson Street	Entire length to grain handling area, approx 50m from Lawson Street	
25	Burraboi road, Barham	MR319 Barham Maude Road	Wakool Road	No operation during school bus hours 8:00 - 9:00 am and 3:30 - 4:30 pm
25	East Barham Road, East Barham	Punt Road	River Road	No operation during school bus hours 8:00 - 9:00 am and 3:30 - 4:30 pm
25	Gonn Street, Barham	Punt Road	MR319 Barham Maude Road	No operation during school bus hours 8:00 - 9:00 am and 3:30 - 4:30 pm
25	Impimi Road, Yanga	HW14 Sturt Highway	Moulamein Balranald Road	
25	Jimaringle Road, Moulamein	Burraboi Road	Rangemore Road	No operation during school bus hours 8:00 - 9:00 am and 3:30 - 4:30 pm
25	Kyalite Road, Kyalite	MR296 Moulamein Kyalite Road	Wakool Balranald Shire Boundary, approx 2.5km east of MR694 Yanga Way	No operation during school bus hours 8:00 - 9:00 am and 3:30 - 4:30 pm
25	Lawson Road, Barham	MR319 Barham Maude Road	Western Boundary of No. 45 Lawson Road	
25	Lawson Street, Burraboi	Burraboi Road	Banjo Street	
25	Noorong Road, Swan Hill	MR467 Swan Hill Kyalite Road	MR319 Barham Maude Road	
25	Patterson Street, Moulamein	MR296 Tallow Street	Tchelery Road	
25	Perekerton Road, Wakool	Moulamein Balranald Road	Merwin Property	No operation during school bus hours 8:00 - 9:00 am and 3:30 - 4:30 pm
25	Punt Road, Barham	East Barham Road	MR319 Barham Maude Road	No operation during school bus hours 8:00 - 9:00 am and 3:30 - 4:30 pm
25	Rangemore Road, Burraboi	MR319 Barham Maude Road	100m east to property entrance	
25	Speewa Road, Tooleybuc	Koraleigh Road	MR467 Swan Hill Kyalite Road	No operation during school bus hours 8:00 - 9:00 am and 3:30 - 4:30 pm
25	Tchelery Road, Moulamein	MR319 Barham Maude Road	Patterson Street	
25	Tchelery Road, Moulamein	Patterson Street	Approx 1km north of Patterson Street, grain storage facility	
25	Tooleybuc Street, Tooleybuc	MR694 Tooleybuc Balranald Road	Grant Street	

25		Tulla Road, Burraboi	MR319 Barham	MR94 Deniliquin	
25		Wakool Road,	Maude Road MR94 Deniliquin	Swan Hill Road Burraboi Road	No operation during
		Moulamein	Swan Hill Road		school bus hours 8:00 - 9:00 am and 3:30 - 4:30 pm
25		Waugorah Road, Yanga	HW14 Sturt Highway	Tala Road, near Kia Ora property	
25		Young Street, Moulamein	Patterson Street	Carne Street	
			Wentworth Shire Cour	ncil	
Туре	Road No	Road Name	Starting Point	Finishing Point	Conditions
25		Acacia Road, Curlwaa	Syndicate Road	Delta Road	
25		Alcheringa Drive, Buronga	Melaleuca Avenue	Gol Gol North Road	
25		Allomba Road, Coomealla	Channel Road	Property entrance, approx 700m south of Channel Road	
25		Bernarra Road, Dareton	Boronia Crescent	River Road	One Way from Boronia Crescent to River Road
25		Boggabilla Road, Coomealla	Reserve Road West	Nentoura Road	
25		Boggabilla Road, Coomealla	HW22 Silver City Highway	For a distance of approx 300m from HW22 Silver City Highway	
25		Boronia Crescent, Dareton	River Road, approx 1.1km south from HW22 Silver City Highway	River Road, approx 3.2km south from HW22 Silver City Highway	One Way south easterly direction
25		Buronga Hill Road, Buronga	HW22 Silver City Highway	Entire length	
25		Channel Road, Coomealla	Fletchers Lake Road	Reserve Road East	
25		Channel Road, Dareton	Memorial Road	Poplar Road	
25		Channel Road, Dareton	Delta Road	Billabong Road	
25		Chapman Street, Buronga	HW14 Sturt Highway	Caltex / Primary School 80m north of Sturt Highway	
25		Citrus Drive, Coomealla	Hollands Lake Road	End of road at SS Citrus Packing Shed	
25		Comebunyee Road, Dareton	Syphon Road	Cudgee Road	
25		Corbett Road, Buronga	HW22 Silver City Highway	Melaleuca Avenue	
25		Delta Road, Curlwaa	Acacia Road	HW22 Silver City Highway	
25		Delta Road, Wentworth	HW22 Silver City Highway	Syndicate Road	
25		Delta Road, Curlwaa	Memorial Road	Church Road	
25 25		Delta Road, Curlwaa Fletchers Lake Road, Dareton	Memorial Road HW22 Silver City Highway	Poplar Road S/E boundary of Unrestricted Road	
		Darcion	ingriway	Train Area, approx	

			2kms north of	
			Channel Road	
25	Gol Gol North Road, Buronga	1km north of Alcheringa Drive	Kingfisher Drive	
25	Grace Circuit, Buronga	HW22 silver City Highway	Boundary, Lots 970 / 969, DP756961	Westbound lane access only
25	Gunyah Road, Dareton	HW22 Silver City Highway	Reserve Road, 2 nd occurrence	ussess only
25	Hollands Lake Road,	HW22 Silver City	Citrus Drive	
٦٢	Dareton	Highway River Road	Futing laugath anguran	
25	Jindalee Road, Coomealla	River Road	Entire length, approx 650m from River Road	
25	Keenans drive, Coomealla	Reserve Road West	Old Wentworth Road	
25	Link Road, Buronga	HW22 Silver City Highway	Entire length, approx 900m from HW22 Silver City Highway	
25	Melaleuca Street, Buronga	HW14 Sturt Highway	Pitman Avenue	
25	Memorial Road, Dareton	Delta Road	Channel Road	
25	Nentoura Road, Coomealla	Billabong Road	Jacaranda Road	
25	Old Euston Road, Monak	HW14 Sturt Highway	Wickets Turnoff	
25	Old Wentworth Road, Wentworth	HW22 Silver City Highway	Keenans Drive	
25	Oleander Drive, Coomealla	Reserve Road West	Burtundy Street	
25	Petro Mail Road, Mungo	MR431 Arumpo Road	Wamberra Road	
25	Pooley Street, Buronga	HW14 Sturt Highway	Southern boundary of laneway, 80m north of Sturt Highway	
25	Poplar Road, Dareton	Channel Road	Delta Road	
25	Reserve Road West, Coomealla	Keenans Drive	Gunyah Road	
25	Reserve Road West, Coomealla	Gunyah Road	Channel Road	
25	Reserve Road East, Coomealla	Channel Road	Hollands Lake Road	
25	River Road, Buronga	HW22 Silver City Highway	Jindalee Road intersection	
25	Rose Street, Buronga	HW22 Silver City Highway	60m north of Sturt Highway	
25	Seymour Road, Coomealla	Syphon Road	Hollands Lake Road	
25	Short Street, Buronga	HW22 Silver City Highway	Entire length to Lot 7003, DP1126438 (DP1126938)	
25	Syndicate Road, Curlwaa	Delta Road	Acacia Road	
25	Syphon Road, Dareton	HW22 Silver City Highway	Reserve Road East	
25	Trawalla Road, Dareton	Syphon Road	100m from Hollands Lake Road????	
25	Wakefield Lane,	HW22 Silver City	End of road reserve	

		Curlwaa	Highway	approx 700m from	
		Curlwaa	Highway	approx 700m from	
				HW22 Silver City	
			Vaca Valloy Shira Cou	Highway	
Tura	Dood	Road Name	Yass Valley Shire Cou		Canditiana
Туре	Road No		Starting Point	Finishing Point	Conditions
25		Kaveneys Road,	HW15 Barton	800m east of HW15	
		Murrumbateman	Highway	Barton Highway	
				(Boral Quarries	
				Entrance)	
25		Orion Street, Yass	MR7610 Yass Valley Way	Glebe Street	
25		Glebe Street, Yass	Orion Street	Bush's Transport	
				Depot, approx 120m along Glebe Street.	
25		Black Range Road,	MR7610 Yass Valley	'Bellvale' Stock yard	
		Yass	Way	entrance, approx	
				1.3km SW along	
				Black Range Road.	
			Young Shire Counci		
Type	Road No	Road Name	Starting Point	Finishing Point	Conditions
25		Bethong Street, Young	MR78 Olympic Highway	Willawong Street	
25		Boorowa Street,	Zouch Street	Calabash Street	
		Young			
25		Bribbaree Road,	Dutton Park, 8.96km	Quandialla Road,	
		Young	west of Henry	Weedallion	
			Lawson Way, Young		
25		Briggs Street, Young	Western Avenue	MR241 Murringo Road	
25		Calabash Street, Young	Boorowa Street	Junction Road	
25		Clarke Street, Young	Lovell Street	Lighting Lane	
25		Cloete Street, Young	Zouch Street	Main Street	
25		Dundas Street,	Thornhill Street	MR78 Olympic	
		Young		Highway	
25		Glensloy Street, Young	MacKenzie Street	Young Shire Council Depot	
25		Junction Street,	Calabash Street	Boorowa Street	
		Young			
25		Lachlan Street, Young	Zouch Street	Western Avenue	
25		Lighting Lane, Young	Lynch Street	Main Street	
25		Lighting Lane, Young	Clarke Street	55m west of Clarke Street	Operational only between the hours of 3.30am to 6.30am.
25		Lovell Street, Young	MR78 Olympic Highway	Unnamed Road under Railway Underpass	
25		Lynch Street, Young	Lovell Street	Lighting Lane	Operational only between the hours of 3.30am to 6.30am.
25		MacKenzie Street,	Boorowa Street,	Glensloy Street	
		Young	MR241 Gunning		
			Temora Road		
25		Main Street, Young	Cloete Street	MR78 Olympic	
				Highway	
25	1	Main Street, Young	MR78 Olympic	Lovell Street	

		Highway		
25	Moppity Road, Young	Western Avenue	Young Harden Shire Boundary, approx 4.8km from Western Avenue	
25	Murringo Flats Road, Young	Murringo Gap Road	9.85km to terminus at Trebane Road	Not to operate between the hours of 7.00am to 9.00am and 3.00pm to 5.00pm on school days.
25	Murringo Gap Road, Young	MR241 Gunning Temora Road	Murringo Flats Road	
25	Nasmyth Street, Young	Unnamed Road under Railway Underpass	Stoneridge Street	
25	Quandialla Road, Weedallion	Bribbaree Road	150m from Bribbaree Road at Grain Silo Access Road	
25	Schillers Road, Milvale	MR241 Gunning Temora Road	700m from MR241 Gunning Temora Road	
25	Thornhill Street, Young	Lovell Street	Dundas Street	
25	Trafalgar Street, Young	Lachlan Street	Willawong Street	
25	Unnamed Road under Railway Underpass, Young	Lovell Street	Nasmyth Street	
25	Western Avenue, Young	Moppity Road	Lachlan Street	
25	Willawong Street, Young	Trafalgar Street	Bethong Street	
25	Zouch Street, Young	Lachlan Street	Boorowa Street, (MR78 Olympic Highway)	

APPENDIX 1 Part 6 –NSW Southern Region 25 M B-Double Routes

	RTA Southern Region Freight Route Co-ordinator Contact: P (02) 4221 2468 M 0411 018 148 F (02) 4221 2590						
	State And Regional Roads						
Type	Road No	Road Name	Starting Point	Finishing Point	Conditions		
25	1	Princes Highway, Bulli Tops	6006 Southern Freeway	MR513 Mount Ousley Road			
25	1	Princes Highway, Bulli	Service Station 279-287 Princes Highway, Bulli	MR581 Burke Street, North Wollongong			
25	1	Princes Highway, Unanderra	Nolan Street, Unanderra	MR613 Northcliffe Drive	Southbound travel permitted only		
25	1	Princes Highway, Kembla Grange	MR613 Northcliffe Drive	West Dapto Road, Kembla Grange			
25	1	Princes Highway, Yallah	6006 Southern Freeway	BTU Road, South Nowra			
25	1	Princes Highway, Bega	HW4 Snowy Mountains Highway	Kerrisons Lane, Bega	Southbound travel only between coupling bay, at northern abutment of Bega River Bridge to Kerrisons Lane, Bega		
25	1	Princes Highway, Bega	Kerrisons Lane, Bega	NSW / Victorian Border			
25	2	Hume Highway	Crossroads south of Liverpool	NSW / Victorian Border, Albury			
25	2	Hume Highway Interchange, Marulan	Brayton Road, Marulan	HW2 Hume Highway			
25	2	Southern Goulburn Access Roads (Mazmet)	HW2 Hume Highway, South Goulburn	HW2 Hume Highway, South Goulburn			
25	3	Federal Highway, Canberra	ACT / NSW Border, Eagle Hawk	HW2 Hume Highway, Yarra			
25	4	Snowy Mountains Highway, Bega	HW1 Princes Highway, Bega	Uncoupling Bay at bottom of Brown Mountain, Nunnock River			
25	4	Snowy Mountains Highway, Brown Mountain	Uncoupling Bay at top of Brown Mountain	HW19 Monaro Highway Intersection, Nimmitabel			
25	4	Snowy Mountains Highway, Cooma	HW19 Monaro Highway, Cooma (Bombala Street)	Old Adaminaby Road, Adaminaby			
25	19	Monaro Highway, Rockton	Victorian / NSW Border, Rockton	ACT / NSW Border, Williamsdale			
25	25	Illawarra Highway, Sutton Forest	HW2 Hume Highway, Sutton Forest	MR264 Jamberoo Mountain Road, Robertson			
25	51	Kings Highway, Braidwood	Monkittee Road, Braidwood	NSW / ACT Border, near Carlton Drive, Bungendore			
25	51	Kings Highway, Burbong	NSW /ACT Border at Burbong	MR52 Yass Road, Queanbeyan			
25	51	Kings Highway, Queanbeyan	MR52 Yass Road, Queanbeyan	MR52 Lanyon Drive, Queanbeyan	Queanbeyan Heavy Vehicle Bypass route must be used outside the hours below. Travel permitted only during the following hours.		

					Monday-Wednesday: 6:00pm to 8:00am. Thursday: 10:00pm to 8:00am. Friday- Saturday: 7:00pm to 8:00am, and Sunday: 6:00pm to 8:00am
Туре	Road No	Road Name	Starting Point	Finishing Point	Conditions
25	51	Kings Highway,	MR52 Lanyon Drive,	ACT / NSW Border,	
0.5	F0	Queanbeyan	Queanbeyan	Queanbeyan	
25	52	Lanyon Drive, Jerrabomberra	ACT / NSW Border	MR51 Kings Highway (Canberra Avenue)	
25	52	Yass Road,	MR51 Kings Highway	ACT / NSW Border at	
		Queanbeyan	(Bungendore Road)	Railway overbridge	
25	52	Sutton Road	ACT / NSW Border, near Norton Road	Northbound offload ramp from HW3 Federal Highway, Sutton	
25	52	Hume Street, Gunning	Southbound onload ramp to HW2 Hume Highway, south of Gundagai	RTA depot approx 500m north of Gundaroo Road, Gunning	
25	52	Grabben Gullen Road, Crookwell	MR54 Crookwell Road, Crookwell	Property 'Rosedale', 4071 Grabben Gullen Road, Crookwell	
25	54	Crookwell Road, Goulburn	MR676 Old Hume Highway (Auburn Street)	Lot 26, DP754108, 7.9kms west of MR248 Laggan Road, Crookwell	
25	79	Goulburn Doughboy Road	MR51 Kings Highway, Doughboy	MR676 Old Hume Highway, Goulburn (Auburn Street)	
25	91	Mount Darragh Road, Pambula	HW1 Princes Highway, Pambula	Redfern Close, Pambula	
25	91	Mount Darragh Road, Bombala	MR563 Black Lake Road, Bombala	Rayners Road, Cathcart	
25	91	Mount Darragh Road, Bombala	HW19 Monaro Highway, Bombala (Maybe Street)	Property entrance, approx 2.8km east of Burton Street	
25	92	Nowra Braidwood Road, South Nowra	Yalwal Road, South Nowra	Nace Depot, on Unnamed Road, approximately 2.5kms east of Greta Lane, Nerriga.	
25	92	Nerriga Road, Braidwood	MR51 Kings Highway, Braidwood	Cookanulla Road approx 12km north of Braidwood	Travel not permitted on school days between the hours of 7.30am and 9.00am and between 3.00pm and 4.30pm
25	93	Delegate Road, Bombala	HW19 Monaro Highway, Bombala	Vic / NSW Border at Delegate River	Vehicles exceeding 30 tonne must use low level crossing at Delegate River.
25	95	Picton Road, North Wollongong	Southbound offload ramp from HW1 Princes Highway, North Wollongong Interchange	Abut 1 (eastern abutment) bridge over HW2 Hume Highway, Wilton	

Type	Road No	Road Name	Starting Point	Finishing Point	Conditions
25	177	Appin Road, Bulli Tops	HW1 Princes Highway, Bulli Tops	Wollondilly / Campbelltown Shire Boundary	
25	179	Menangle Road, Picton	MR612 Picton Road, Picton	Property 'Linton Park', 3km from MR612 Picton Road	The only place of access permitted for B-Doubles on this route is 'Linton Park', 1040 Menangle Rd. Left turn movements not permitted out of 'Linton Park'.
25	179	Menangle Road, Picton	MR612 Picton Road, Picton	Finns Road	Travel permitted only in an emergency when HW2 Hume Highway is closed between MR95 Picton Road and MR178 Narellan Road.
25	185	Old Princes Highway, Helensburgh	Roundabout, junction with On and Offload ramps from 6006 Southern Freeway, Helensburgh	Offload ramp from 6006 Southern Freeway, south of Helensburgh	
25	256	Taralga Road, Goulburn	MR676 Lagoon Street, Goulburn	Rex Street, Goulburn	
25	258	Old Hume Highway, Wombeyan Caves Road, Mittagong	MR260 Moss Vale Road, Mittagong	Property 'Woodbine Park', High Range	
25	259	Burragorang Road, Camden	MR620 Remembrance Driveway, Camden	Wollondilly Washery, Nattai	
25	260	Moss Vale Road, Mittagong	HW2 Hume Highway, Aylmerton	Kirkham Road, Bowral	
25	261	Cambewarra Road, Bomaderry	HW1 Princes Highway, Bomaderry	Nowra Saleyards, approx 500m west of HW1 Princes Highway	
25	264	Jamberoo Mountains Road, Robertson	HW25 Illawarra Highway, Robertson	Old sawmill at Kangaroo River, approx 5.4km from HW25 Illawarra Highway	
25	268	Tarago Road, Tarago	MR79 Goulburn Doughboy Road, Tarago	Pylara Road (Collector Road)	
25	268	Tarago Road, Bungendore	Palerang Goulburn Mulwaree Shire Boundary	Bungendore rubbish depot	No travel permitted 7:30-9:00am and 3:00-4:30pm on school days.
25	270	Captains Flat Road, Braidwood	MR51 Kings Highway, Braidwood	Araluen Road	No travel permitted 7:30-9:00am and 3:00-4:30pm on school days.
25	270	Captains Flat Road, Hoskinstown	Briars Sharrow Road	Property 'Carwoola' approx 4km from Briars Sharrow Road	Travel not permitted on school days between the hours of 8.00am and 9.30am and between 2.30pm and 4.00pm
25	275	Tantawangalo Mountain Road, Cathcart	MR91 Mount Darragh Road, Cathcart	Track on western side of road, 100m prior to Horsey Swamp Creek Bridge	

Type	Road No	Road Name	Starting Point	Finishing Point	Conditions
25	286	Kosciuszko Road,	HW4 Snowy Mountains	MR7626 The Barry	
		Cooma	Highway, Cooma	Way, Jindabyne	
25	293	Bolong Road, Bomaderry	HW1 Princes Highway, Bomaderry	Jennings Lane, Bomaderry,	
		Domauerry	Domaderry	Shoalhaven Paper	
				Mill	
25	295	Five Islands Road, Port	MR295 Five Islands	Military Road, Port Kembla	
		Kembla (Flinders	Road, Flinders Street Intersection, Port	Kellibia	
		Street)	Kembla		
25	295	Five Islands Road, Port	Military Road, Port	Northbound onload	
l		Kembla	Kembla	ramp to 6006	
				Southern Freeway, Unanderra	
25	372	Waite Street, Moss Vale	HW25 Illawarra	Innes Street, Moss	Left turn not permitted
			Highway	Vale	into or out of Waite
					Street at HW25
25	372	Dorrimo Dood Moss	MR372 Waite Street,	HW2 Hume Highway	Illawarra Highway.
25	3/2	Berrima Road, Moss Vale	Moss Vale Moss Vale	Hwz Hume Highway	
25	394	Ando Road, Ando	Springfield Road, Ando	MR7626 Campbell	No travel permitted
				Street, Dalgety	7:00-9:00am and 3:00-
	440		MD(00 D		5:00pm on school days.
25	468	Barkers Lodge Road, Picton	MR620 Remembrance Driveway, Picton	Montpellier Drive, Mowbray Park	
25	513	Mount Ousley Road,	MR95 Picton Road,	HW1 Princes	
25	313	Mount Ousley	Mount Ousley	Highway, Bulli Tops	
25	522	Shellharbour Road,	Northbound offload	MR295 Five Islands	
20	022	Dunmore	ramp from HW1 Princes	Road, Warrawong	
			Highway, Dunmore	, ,	
25	563	Black Lake Road,	HW19 Monaro	MR91 Mount Darragh	
		Bibbenluke	Highway, Bibbenluke	Road, Cathcart	
25	581	Springhill Road, Cringila	MR295 Five Islands	HW1 Princes	
			Road, Cringila	Highway, North	
25	585	Middlinghank Dood	MR286 Kosciuszko	Wollongong Kiah Lake Road,	
25	303	Middlingbank Road, Berridale	Road, Berridale	Berridale	
25	602	Masters Road, Coniston	MR581 Springhill Road,	6006 Southern	
20	002	Wasters Road, Comston	Coniston	Freeway	
25	610	Wilton Road, Appin	MR177 Appin Road,	McArthur Water	
			Appin	Treatment Plant	
25	611	Lake Entrance Road, Oak Flats	HW1 Princes Highway Roundabout, Oak Flats	MR522 Shellharbour Road, Warilla	
25	612	Picton Road, Wilton	HW2 Hume Highway,	MR620	
23	012	Tictori Rodu, Wiltori	Wilton	Remembrance	
				Driveway, Picton	
25	613	Northcliffe Drive,	MR522 Shellharbour	HW1 Princes	
		Warrawong	Road, Warrawong	Highway, Kembla	
0.5	100	 	104/011	Grange	7
25	620	Remembrance Drive,	HW2 Hume Highway	Wollondilly / Camden	The only place of
		Bargo		Shire Boundary, Cawdor	access permitted for B- Doubles from
				Cawuul	Remembrance Drive is
					Rockford Road
					Tahmoor. Travel north
					of Rockford Road
					through Picton is
					permitted only as an

					emergency route if the Hume Highway is closed between Yanderra Interchange and MR95 Picton Road
Type	Road No	Road Name	Starting Point	Finishing Point	Conditions
25	626	Northern Distributor, North Wollongong	6006 Southern Freeway, Gwynneville	HW1 Princes Highway, North Wollongong	
25	645	Old Hume Highway, Berrima	HW2 Hume Highway, Medway	MR372 Berrima Road, Berrima	
25	671	Port Kembla Road, Coniston	MR581 Springhill Road, Coniston	Coal Terminal Road	
25	676	Old Hume Highway, Goulburn	HW2 Hume Highway, North Goulburn	HW2 Hume Highway, South Goulburn	
25	678	Old Princes Highway, Waterfall	6006 Southern Freeway, Waterfall	MR185 Lawrence Hargrave Drive, Helensburgh	
25	678	Old Princes Highway, Helensburgh	Offload ramp northbound from 6006 Southern Freeway, Helensburgh	6006 Southern Freeway, Bulli Tops	
25	6006	Southern Freeway, Waterfall	HW1 Princes Highway, Waterfall	HW1 Princes Highway, Bulli Tops	
25	6006	Southern Freeway, Mount Ousley	MR95 Picton Road, Mount Ousley	HW1 Princes Highway, Yallah	
25	7623	Wolumla Bemboka Road, Wolumla	HW1 Princes Highway, Wolumla	Property 'Toothdale' approx 1.4km east of Wyndham Lane, Wyndham	
25	7624	Carlaminda Road, Cooma	HW19 Monaro Highway, Cooma	MR7624 Polo Flat Road	
25	7624	Polo Flat Road, Polo Flat	MR7624 Carlaminda Road	HW19 Monaro Highway, North Cooma	
25	7626	Campbell Street, Dalgety	MR394 Ando Road, Dalgety	Public Reserve opposite Rutherford Street, Dalgety	No travel permitted 7:00-9:00am and 3:00-5:00pm on school days. Trailers must not be left more than 6 hours at the uncoupling area in the Public Reserve.
25	7626	The Barry Way, Jindabyne	MR286 Kosciuszko Road, Jindabyne	Snowy Valley Way, Jindabyne	
Type	Road No	Road Name	Private Roads Starting Point	Einiching Doint	Conditions
Type 25	NOAU NO	Coal Loader Road, Port Kembla North	MR671 Port Kembla Road	Finishing Point Tom Thumb Road	CONTUNIONS
25		Coal Terminal Road, Port Kembla North	MR671 Port Kembla Road	Loop Road around Coal Loader Terminal	
25		Farrer Road, Port Kembla North	Tom Thumb Road	Grain Handling Terminal	
25		Teal Road, Port Kembla North	Tom Thumb Road	Grain Handling Terminal	
25		Tom Thumb Road, Port Kembla North	MR581 Springhill Road	Coal Loader Road	

			Southern Region State	e Forests	
			Bombala State Fores	st Areas	
_	D 111	In 181	Bondi State For		A 1141
Type	Road No	Road Name	Starting Point	Finishing Point	Conditions
25		Bondi Forest Way, Bondi State Forest	HW19 Monaro Highway	Bondi State Forest boundary, approx 5.6km south of Mila Craigie Road	All drivers are required to hold a current Forest Operators License and follow Contractor Haulage Operations Plans
25		Bondi Forest Way, Bondi State Forest	Bondi State Forest boundary, approx 5.6km south of Mila Craigie Road	Mila Craigie Road	
25		Bondi Link Road, Bondi State Forest	Bondi Forest Way	Buldah Road	All drivers are required to hold a current Forest Operators License and follow Contractor Haulage Operations Plans
25		B-Ridge Road, Bondi State Forest	Bondi Forest Way	Cairnlea Road	All drivers are required to hold a current Forest Operators License and follow Contractor Haulage Operations Plans
25		Buldah Road, Bondi State Forest	Mila Craigie Road	Cairnlea Road	All drivers are required to hold a current Forest Operators License and follow Contractor Haulage Operations Plans
25		Buldah Road (South) , Bondi State Forest	Cairnlea Road	Vic / NSW Border	All drivers are required to hold a current Forest Operators License and follow Contractor Haulage Operations Plans
25		Bullflat Road, Bondi State Forest	Wattle Scrub Road	Bondi Forest Way	All drivers are required to hold a current Forest Operators License and follow Contractor Haulage Operations Plans
25		Cairnlea Road, Bondi State Forest	Mila Craigie Road	Old Mill Road	All drivers are required to hold a current Forest Operators License and follow Contractor Haulage Operations Plans
25		Caldwell Road, Bondi State Forest	Cairnlea Road	Compartment 98 – 99 Road	All drivers are required to hold a current Forest Operators License and follow Contractor Haulage Operations Plans
25		Chinamans Creek Road, Bondi State Forest	Old Mill Road	Unnamed Road (Old Mill Extension Road)	All drivers are required to hold a current Forest Operators License and follow Contractor

					Haulage Operations Plans
Туре	Road No	Road Name	Starting Point	Finishing Point	Conditions
25		Compartment 69 – 72 Road, Bondi State Forest	Compartment 357 Road	McLeods Road	All drivers are required to hold a current Forest Operators License and follow Contractor Haulage Operations Plans
25		Compartment 74 Road, Bondi State Forest	Compartment 74 – 75 Road	Compartment 74 - 104 Road	All drivers are required to hold a current Forest Operators License and follow Contractor Haulage Operations Plans
25		Compartment 74 – 75 Road, Bondi State Forest	Tower Road	Compartment 357 Road	All drivers are required to hold a current Forest Operators License and follow Contractor Haulage Operations Plans
25		Compartment 74 – 104 Road, Bondi State Forest	Tower Road	Compartment 74 Road	All drivers are required to hold a current Forest Operators License and follow Contractor Haulage Operations Plans
25		Compartment 77 – 80 Road, Bondi State Forest	Tower Road	Cairnlea Road	All drivers are required to hold a current Forest Operators License and follow Contractor Haulage Operations Plans
25		Compartment 86 Road, Bondi State Forest	Bondi Forest Way	Compartment 88 – 91 Road	All drivers are required to hold a current Forest Operators License and follow Contractor Haulage Operations Plans
25		Compartment 88 – 91 Road, Bondi State Forest	Bondi Forest Way	Approx 900m from Bondi Forest Way	All drivers are required to hold a current Forest Operators License and follow Contractor Haulage Operations Plans
25		Compartment 89 Road, Bondi State Forest	Compartment 93 - 89 Road	Approx 1500m from Compartment 93 - 89 Road	All drivers are required to hold a current Forest Operators License and follow Contractor Haulage Operations Plans
25		Compartment 90 – 91 Road, Bondi State Forest	Compartment 88 – 91 Road	Compartment 93 – 89 Road	All drivers are required to hold a current Forest Operators License and follow Contractor Haulage Operations Plans
25		Compartment 93 - 89 Road, Bondi State Forest	Bondi Forest Way	McLeods Road	All drivers are required to hold a current Forest Operators License and

		1	<u> </u>		
					follow Contractor
					Haulage Operations Plans
Туре	Road No	Road Name	Starting Point	Finishing Point	Conditions
25		Compartment 94 – 95 Road, Bondi State Forest	B Ridge Road	Bondi Forest Way	All drivers are required to hold a current Forest Operators License and follow Contractor Haulage Operations Plans
25		Compartment 95 - 96 Road, Bondi State Forest	B Ridge Road	Compartment 93 - 89 Road	All drivers are required to hold a current Forest Operators License and follow Contractor Haulage Operations Plans
25		Compartment 98 – 99 Road, Bondi State Forest	Caldwell Road	Cairnlea Road	All drivers are required to hold a current Forest Operators License and follow Contractor Haulage Operations Plans
25		Compartment 101 – 104 Road, Bondi State Forest	Compartment 103 – 104 Road	Tower Road	All drivers are required to hold a current Forest Operators License and follow Contractor Haulage Operations Plans
25		Compartment 103 – 104 Road, Bondi State Forest	Cairnlea Road	Compartment 74 - 104 Road	All drivers are required to hold a current Forest Operators License and follow Contractor Haulage Operations Plans
25		Compartment 112 Road, Bondi State Forest	Cairnlea Road	Compartment 81 Road	All drivers are required to hold a current Forest Operators License and follow Contractor Haulage Operations Plans
25		Compartment 163 – 164 Road, Bondi State Forest	Bondi Link Road	Eastern Boundary Road	All drivers are required to hold a current Forest Operators License and follow Contractor Haulage Operations Plans
25		Compartment 164 - 162 Road, Bondi State Forest	Buldah Road	Eastern Boundary Road	All drivers are required to hold a current Forest Operators License and follow Contractor Haulage Operations Plans
25		Compartment 169 Road, Bondi State Forest	Bondi Forest Way	Wattle Scrub Road	All drivers are required to hold a current Forest Operators License and follow Contractor Haulage Operations Plans
25		Compartment 170 – 171 Road, Bondi State	Compartment 234 – 170 Road	Wattle scrub Road	All drivers are required to hold a current Forest

		T = .	T	1	T
		Forest			Operators License and follow Contractor Haulage Operations Plans
Type	Road No	Road Name	Starting Point	Finishing Point	Conditions
25		Compartment 171 – 172 Road, Bondi State Forest	Compartment 170 – 171 Road	Compartment 173 Road	All drivers are required to hold a current Forest Operators License and follow Contractor Haulage Operations Plans
25		Compartment 173 Road, Bondi State Forest	Goldfields Road	Wattle Scrub Road	All drivers are required to hold a current Forest Operators License and follow Contractor Haulage Operations Plans
25		Compartment 175 - 176 Road, Bondi State Forest	Wattle Scrub Road	Approx 1100m from Wattle Scrub Road	All drivers are required to hold a current Forest Operators License and follow Contractor Haulage Operations Plans
25		Compartment 177 - 200 Road, Bondi State Forest	Eastern Boundary Road	Approx 750m from Eastern Boundary Road	All drivers are required to hold a current Forest Operators License and follow Contractor Haulage Operations Plans
25		Compartment 180 – 183 Road, Bondi State Forest	Daisy Road	Compartment 178 Road	All drivers are required to hold a current Forest Operators License and follow Contractor Haulage Operations Plans
25		Compartment 184 – 188 Road, Bondi State Forest	Bondi Forest Way	Daisy Road	All drivers are required to hold a current Forest Operators License and follow Contractor Haulage Operations Plans
25		Compartment 185 Road, Bondi State Forest	Bondi Forest Way	Approx 250m east of Daisy Road	All drivers are required to hold a current Forest Operators License and follow Contractor Haulage Operations Plans
25		Compartment 188 – 192 Road, Bondi State Forest	Bondi Forest Way	Daisy Road	All drivers are required to hold a current Forest Operators License and follow Contractor Haulage Operations Plans
25		Compartment 225 – 226 Road, Bondi State Forest	Buldah Road	Approx 500m from Buldah Road	All drivers are required to hold a current Forest Operators License and follow Contractor Haulage Operations Plans
25		Compartment 227 North	Buldah Road	Approx 800m from	All drivers are required

Type 25	Road No	Road, Bondi State Forest Road Name Compartment 227 South Road, Bondi State Forest Compartment 229	Starting Point Compartment 227 North Road Buldah Road	Finishing Point Approx 700m from Compartment 227 North Road Approx 600m from	to hold a current Forest Operators License and follow Contractor Haulage Operations Plans Conditions All drivers are required to hold a current Forest Operators License and follow Contractor Haulage Operations Plans All drivers are required
		Road, Bondi State Forest		Buldah Road	to hold a current Forest Operators License and follow Contractor Haulage Operations Plans
25		Compartment 231 Road, Bondi State Forest	Gulf Road	Gulf Road	All drivers are required to hold a current Forest Operators License and follow Contractor Haulage Operations Plans
25		Compartment 232 – 234 Road, Bondi State Forest	Bondi Forest Way	Goldfields Road	All drivers are required to hold a current Forest Operators License and follow Contractor Haulage Operations Plans
25		Compartment 233 Road, Bondi State Forest	Gulf Road	Goldfields Road	All drivers are required to hold a current Forest Operators License and follow Contractor Haulage Operations Plans
25		Compartment 234 - 170 Road, Bondi State Forest	Compartment 169 Road	Goldfields Road	All drivers are required to hold a current Forest Operators License and follow Contractor Haulage Operations Plans
25		Compartment 237 Road, Bondi State Forest	Sassafras West Road	Compartment 238 Road	All drivers are required to hold a current Forest Operators License and follow Contractor Haulage Operations Plans
25		Compartment 238 Road, Bondi State Forest	Extension Eight Road	Extension Eight Road	All drivers are required to hold a current Forest Operators License and follow Contractor Haulage Operations Plans
25		Compartment 239 – 245 Road, Bondi State Forest	Extension Eight Road	Compartment 245 – 246 Road	All drivers are required to hold a current Forest Operators License and follow Contractor Haulage Operations Plans

25		Compartment 245 –	Query Road	Pit Road	All drivers are required
20		246 Road, Bondi State Forest	edery Rodu	T it roud	to hold a current Forest Operators License and follow Contractor Haulage Operations Plans
Type	Road No	Road Name	Starting Point	Finishing Point	Conditions
25		Compartment 243 – 250 Road, Bondi State Forest	Eastern Boundary Road	Compartment 249 – 250 -242 Road	All drivers are required to hold a current Forest Operators License and follow Contractor Haulage Operations Plans
25		Compartment 249 – 250 – 242 Road, Bondi State Forest	Query Road	Eastern Boundary Road	All drivers are required to hold a current Forest Operators License and follow Contractor Haulage Operations Plans
25		Compartment 251 - 252 Road, Bondi State Forest	Eastern Boundary Road	Bondi Forest Way	All drivers are required to hold a current Forest Operators License and follow Contractor Haulage Operations Plans
25		Compartment 254 - 255 Road, Bondi State Forest	Dogwood Road	Bondi Forest Way	All drivers are required to hold a current Forest Operators License and follow Contractor Haulage Operations Plans
25		Compartment 256 Road, Bondi State Forest	Query Road	Dogwood Road	All drivers are required to hold a current Forest Operators License and follow Contractor Haulage Operations Plans
25		Compartment 259 – 261 Road, Bondi State Forest	Geebung Dogwood Link Road	Compartment 260 Road	All drivers are required to hold a current Forest Operators License and follow Contractor Haulage Operations Plans
25		Compartment 260 Road, Bondi State Forest	Geebung Dogwood Link Road	Compartment 256 Road	All drivers are required to hold a current Forest Operators License and follow Contractor Haulage Operations Plans
25		Compartment 262 – 263 Road, Bondi State Forest	Dogwood Road	Approx 500m from Dogwood Road	All drivers are required to hold a current Forest Operators License and follow Contractor Haulage Operations Plans
25		Compartment 267 Road, Bondi State Forest	Compartment 269 West Road	Extension Eight Road	All drivers are required to hold a current Forest Operators License and follow Contractor Haulage Operations

					Plans
25		Compartment 268 - 269 Road, Bondi State Forest	Compartment 269 West Road	Compartment 269 - 270 Road	All drivers are required to hold a current Forest Operators License and follow Contractor Haulage Operations Plans
Туре	Road No	Road Name	Starting Point	Finishing Point	Conditions
25		Compartment 269 West Road, Bondi State Forest	Bondi Forest Way	Query Road	All drivers are required to hold a current Forest Operators License and follow Contractor Haulage Operations Plans
25		Compartment 269 – 270 Road, Bondi State Forest	Compartment 270 - 276 Road	Compartment 268 - 269 Road	All drivers are required to hold a current Forest Operators License and follow Contractor Haulage Operations Plans
25		Compartment 270 – 271 Road, Bondi State Forest	Compartment 269 - 270 Road	Compartment 270 - 273 Road	All drivers are required to hold a current Forest Operators License and follow Contractor Haulage Operations Plans
25		Compartment 270 - 273 Road, Bondi State Forest	Extension Eight Road	Compartment 270 – 276 Road	All drivers are required to hold a current Forest Operators License and follow Contractor Haulage Operations Plans
25		Compartment 270 - 276 Road, Bondi State Forest	Compartment 270 - 273 Road	Compartment 269 West Road	All drivers are required to hold a current Forest Operators License and follow Contractor Haulage Operations Plans
25		Compartment 271 – 268 Road, Bondi State Forest	Extension Eight Road	Compartment 270 - 271 Road	All drivers are required to hold a current Forest Operators License and follow Contractor Haulage Operations Plans
25		Compartment 272 - 273 Road, Bondi State Forest	Extension Eight Road	Compartment 270 – 273 Road	All drivers are required to hold a current Forest Operators License and follow Contractor Haulage Operations Plans
25		Compartment 274 Road, Bondi State Forest	Extension Eight Road	Approx 600m from Extension Eight Road	All drivers are required to hold a current Forest Operators License and follow Contractor Haulage Operations Plans
25		Compartment 276 Road, Bondi State Forest	Bondi Forest Way	Compartment 270 - 276 Road	All drivers are required to hold a current Forest Operators License and follow Contractor

					Haulage Operations Plans
Type	Road No	Road Name	Starting Point	Finishing Point	Conditions
25		Compartment 291 – 292 Road, Bondi State Forest	Bondi Forest Way	Wattle Scrub Road	All drivers are required to hold a current Forest Operators License and follow Contractor Haulage Operations Plans
25		Compartment 357 Road, Bondi State Forest	McLeods Road	Compartment 74 - 75 Road	All drivers are required to hold a current Forest Operators License and follow Contractor Haulage Operations Plans
25		Compartment 444 East Road, Bondi State Forest	Compartment 446 Road	Approx 500m from Compartment 446 Road	All drivers are required to hold a current Forest Operators License and follow Contractor Haulage Operations Plans
25		Compartment 444 West Road, Bondi State Forest	Compartment 446 Road	Approx 700m from Compartment 446 Road	All drivers are required to hold a current Forest Operators License and follow Contractor Haulage Operations Plans
25		Compartment 446 Road, Bondi State Forest	Bondi Forest Way	Approx 1200m from Bondi Forest Way	All drivers are required to hold a current Forest Operators License and follow Contractor Haulage Operations Plans
25		Daisy Road, Bondi State Forest	Wattle Scrub Road	Bondi Forest Way	All drivers are required to hold a current Forest Operators License and follow Contractor Haulage Operations Plans
25		Dealbata Road, Bondi State Forest	Goldfields Road	Goldfields Road	All drivers are required to hold a current Forest Operators License and follow Contractor Haulage Operations Plans
25		Decca Road, Bondi State Forest	Miralai Road	Buldah Road	All drivers are required to hold a current Forest Operators License and follow Contractor Haulage Operations Plans
25		Diggings Road, Bondi State Forest	No5 Road	Unnamed Road (Little Bog Extension Road)	All drivers are required to hold a current Forest Operators License and follow Contractor Haulage Operations Plans
25		Dogwood Road, Bondi State Forest	Wattle Scrub Road	Bondi Forest Way	All drivers are required to hold a current Forest Operators License and

	1	1	T		T
					follow Contractor
					Haulage Operations Plans
Туре	Road No	Road Name	Starting Point	Finishing Point	Conditions
25	Noau No	Dogwood Road, Bondi	Bondi Forest Way	Query Road	All drivers are required
20		State Forest	Bonari orost way	gus, j riodd	to hold a current Forest Operators License and follow Contractor
)E		Factorn Doundary	Pandi Faract Way	Wattle Scrub Road	Haulage Operations Plans
25		Eastern Boundary Road, Bondi State Forest	Bondi Forest Way	Wallie Scrub Road	All drivers are required to hold a current Forest Operators License and follow Contractor Haulage Operations Plans
25		Eastern Boundary Road, Bondi State Forest	Bondi Forest Way	Dogwood Road	All drivers are required to hold a current Forest Operators License and follow Contractor Haulage Operations Plans
25		Eastern Boundary Road (Buldah Gap Road) , Bondi State Forest	Dogwood Road	Buldah Road (South)	All drivers are required to hold a current Forest Operators License and follow Contractor Haulage Operations Plans
25		Epacris Road, Bondi State Forest	Cairnlea Road	Penzance Road	All drivers are required to hold a current Forest Operators License and follow Contractor Haulage Operations Plans
25		Extension Eight Road, Bondi State Forest	Query Road	Bondi Forest Way	All drivers are required to hold a current Forest Operators License and follow Contractor Haulage Operations Plans
25		Extension Eight Road, Bondi State Forest	Query Road	Buldah Road (South)	All drivers are required to hold a current Forest Operators License and follow Contractor Haulage Operations Plans
25		Frogs Hollow Road, Bondi State Forest	Cairnlea Road	Bondi Forest Way	All drivers are required to hold a current Forest Operators License and follow Contractor Haulage Operations Plans
25		Geebung Dogwood Link Road, Bondi State Forest	Query Road	Dogwood Road	All drivers are required to hold a current Forest Operators License and follow Contractor Haulage Operations Plans
25		Goldfields Road, Bondi State Forest	Gulf Road	Compartment 173 Road	All drivers are required to hold a current Forest

Tuno	Pood No.	Road Name	Starting Point	Einighing Daint	Operators License and follow Contractor Haulage Operations Plans Conditions
Type	Road No		Starting Point	Finishing Point	
25		Goldfields Road, Bondi State Forest	Extension Eight Road	Indigo Road	All drivers are required to hold a current Forest Operators License and follow Contractor Haulage Operations Plans
25		Gulf Road, Bondi State Forest	Bondi Forest Way	HW19 Monaro Highway	All drivers are required to hold a current Forest Operators License and follow Contractor Haulage Operations Plans
25		Indigo Road, Bondi State Forest	Wattle Scrub Road	Goldfields Road	All drivers are required to hold a current Forest Operators License and follow Contractor Haulage Operations Plans
25		Little Bog Road, Bondi State Forest	Miralai Road	Old Mill Road	All drivers are required to hold a current Forest Operators License and follow Contractor Haulage Operations Plans
25		Little Bog Road (North) , Bondi State Forest	Miralai Road	Old Mill Road	All drivers are required to hold a current Forest Operators License and follow Contractor Haulage Operations Plans
25		McLeods Road, Bondi State Forest	B-Ridge Road	Cairnlea Road	All drivers are required to hold a current Forest Operators License and follow Contractor Haulage Operations Plans
25		Mila Craigie Road, Bondi State Forest	HW19 Monaro Highway	Miralai Road	
25		Miralai Road, Bondi State Forest	Mila Craigie Road	Little Bog Road	All drivers are required to hold a current Forest Operators License and follow Contractor Haulage Operations Plans
25		No5 Road, Bondi State Forest	Buldah Road	Cairnlea Road	All drivers are required to hold a current Forest Operators License and follow Contractor Haulage Operations Plans
25		No5 Road, Bondi State Forest	Cairnlea Road	Diggings Road	All drivers are required to hold a current Forest Operators License and follow Contractor Haulage Operations

					Plans
25		Old Mill Road, Bondi State Forest	Little Bog Road	Cairnlea Road	All drivers are required to hold a current Forest Operators License and follow Contractor Haulage Operations Plans
Type	Road No	Road Name	Starting Point	Finishing Point	Conditions
25		Old Mill Road, Bondi State Forest	Little Bog Road	Chinamans Creek Road	All drivers are required to hold a current Forest Operators License and follow Contractor Haulage Operations Plans
25		Old Mill Road, Bondi State Forest	Cairnlea Road	Buldah Road	All drivers are required to hold a current Forest Operators License and follow Contractor Haulage Operations Plans
25		Penzance Road, Bondi State Forest	Epacris Road	Penzance Boundary Road	All drivers are required to hold a current Forest Operators License and follow Contractor Haulage Operations Plans
25		Pit Road, Bondi State Forest	Query Road	Compartment 238 Road	All drivers are required to hold a current Forest Operators License and follow Contractor Haulage Operations Plans
25		Prisons Road, Bondi State Forest	Buldah Road	Approx 700m from Buldah Road	All drivers are required to hold a current Forest Operators License and follow Contractor Haulage Operations Plans
25		Query Road, Bondi State Forest	Extension Eight Road	Dogwood Road	All drivers are required to hold a current Forest Operators License and follow Contractor Haulage Operations Plans
25		Rangeworthy Road, Bondi State Forest	Unnamed Road	Boggy Creek / Penzance Boundary Road	All drivers are required to hold a current Forest Operators License and follow Contractor Haulage Operations Plans
25		Sassafras Road, Bondi State Forest	Query Road	Compartment 269 West Road	All drivers are required to hold a current Forest Operators License and follow Contractor Haulage Operations Plans
25		Sassafras West Road, Bondi State Forest	Query Road	Extension Eight Road	All drivers are required to hold a current Forest Operators License and follow Contractor

					Haulage Operations Plans
Type	Road No	Road Name	Starting Point	Finishing Point	Conditions
25		Tennyson Road, Bondi State Forest	Diggings Road	Vic / NSW Border	All drivers are required to hold a current Forest Operators License and follow Contractor Haulage Operations Plans
25		Tower Road, Bondi State Forest	Cairnlea Road	B-Ridge Road	All drivers are required to hold a current Forest Operators License and follow Contractor Haulage Operations Plans
25		Unnamed Road, Bondi State Forest	Rangeworthy Road	Penzance Road	All drivers are required to hold a current Forest Operators License and follow Contractor Haulage Operations Plans
25		Unnamed Road (Little Bog Extension Road) , Bondi State Forest	Diggings Road	Old Mill Road	All drivers are required to hold a current Forest Operators License and follow Contractor Haulage Operations Plans
25		Unnamed Road (Old Mill Extension Road) , Bondi State Forest	Chinamans Creek Road	Unnamed Road	All drivers are required to hold a current Forest Operators License and follow Contractor Haulage Operations Plans
25		Wattle Scrub Road, Bondi State Forest	Bondi Forest Way	Goldfields Road	All drivers are required to hold a current Forest Operators License and follow Contractor Haulage Operations Plans
			Coolangubra State For	oct	
Туре	Road No	Road Name	Starting Point	Finishing Point	Conditions
25		Ashdell East Road, Coolangubra State Forest	Coolangubra Forest Way	Compartment 163 - 166 Road	All drivers are required to hold a current Forest Operators License and follow Contractor Haulage Operations Plans
25		Ashdell West Road, Coolangubra State Forest	Warburton Road	Approx 4.3km from Warburton Road	All drivers are required to hold a current Forest Operators License and follow Contractor Haulage Operations Plans
25		Bindaree West Road, Coolangubra State Forest	Burrimbucco Road	Approx 2200m from Burrimbucco Road	All drivers are required to hold a current Forest Operators License and follow Contractor Haulage Operations Plans

25		Bucky Springs Road,	Burrimbucco Road	Burton Street	
		Coolangubra State Forest			
Туре	Road No	Road Name	Starting Point	Finishing Point	Conditions
25		Bucky Springs East Road, Coolangubra State Forest	Coolangubra Forest Way	Compartment 134 Road, approx 1.9kms west of Coolangubra Forest Way	All drivers are required to hold a current Forest Operators License and follow Contractor Haulage Operations Plans
25		Bucky Springs West Road, Coolangubra State Forest	Warburton Road	Compartment 132 - 133 Road, Airstrip Intersection	All drivers are required to hold a current Forest Operators License and follow Contractor Haulage Operations Plans
25		Burrimbucco Road, Coolangubra State Forest	Coolangubra Forest Way	Warburton Road	All drivers are required to hold a current Forest Operators License and follow Contractor Haulage Operations Plans
25		Coolangubra Forest Way, Coolangubra State Forest	Imlay Road	MR91 Mount Darragh Road	
25		Homestead Circuit Road, Coolangubra State Forest	Killarney Road	Killarney Road	All drivers are required to hold a current Forest Operators License and follow Contractor Haulage Operations Plans
25		Compartment 1 Road, Coolangubra State Forest	Coolangubra Forest Way	Sirex Road	All drivers are required to hold a current Forest Operators License and follow Contractor Haulage Operations Plans
25		Compartment 3 Road, Coolangubra State Forest	Sirex Road	Sirex Road	All drivers are required to hold a current Forest Operators License and follow Contractor Haulage Operations Plans
25		Compartment 4 Road, Coolangubra State Forest	Compartment 3 Road	Sirex Road	All drivers are required to hold a current Forest Operators License and follow Contractor Haulage Operations Plans
25		Compartment 5 Road, Coolangubra State Forest	Coolangubra Forest Way	Compartment 3 Road	All drivers are required to hold a current Forest Operators License and follow Contractor Haulage Operations Plans
25		Compartment 8 - 4 Road, Coolangubra State Forest	Compartment 10 Road	Sirex Road	All drivers are required to hold a current Forest Operators License and follow Contractor Haulage Operations

					Plans
Type	Road No	Road Name	Starting Point	Finishing Point	Conditions
25		Compartment 10 Road, Coolangubra State Forest	Coolangubra Forest Way	Approx 1300m from Coolangubra Forest Way	All drivers are required to hold a current Forest Operators License and follow Contractor Haulage Operations Plans
25		Compartment 13 – 15 Road, Coolangubra State Forest	Compartment 163 – 166 Road	Owl Road	All drivers are required to hold a current Forest Operators License and follow Contractor Haulage Operations Plans
25		Compartment 15 - 17 Road, Coolangubra State Forest	Compartment 163 - 166 Road	Owl Road	All drivers are required to hold a current Forest Operators License and follow Contractor Haulage Operations Plans
25		Compartment 17 Road, Coolangubra State Forest	Owl Road	Compartment 163 - 166 Road	All drivers are required to hold a current Forest Operators License and follow Contractor Haulage Operations Plans
25		Compartment 18 - 20 Road, Coolangubra State Forest	Owl Road	Compartment 22 Road	All drivers are required to hold a current Forest Operators License and follow Contractor Haulage Operations Plans
25		Compartment 21 Road, Coolangubra State Forest	Owl Road	Compartment 22 Road	All drivers are required to hold a current Forest Operators License and follow Contractor Haulage Operations Plans
25		Compartment 22 Road, Coolangubra State Forest	Compartment 21 Road	Coolangubra Forest Way	All drivers are required to hold a current Forest Operators License and follow Contractor Haulage Operations Plans
25		Compartment 83 Road, Coolangubra State Forest	Kangavale Road	Kangavale Road	All drivers are required to hold a current Forest Operators License and follow Contractor Haulage Operations Plans
25		Compartment 86 Road, Coolangubra State Forest	Tayfield Road	Approx 200m from Tayfield Road	All drivers are required to hold a current Forest Operators License and follow Contractor Haulage Operations Plans

Type	Road No	Road Name	Starting Point	Finishing Point	Conditions
25		Compartment 87 Road, Coolangubra State Forest	Tayfield Road	Approx 200m from Tayfield Road	All drivers are required to hold a current Forest Operators License and follow Contractor Haulage Operations Plans
25		Compartment 95 Road, Coolangubra State Forest	Goldenmere Road	Pierce Road	All drivers are required to hold a current Forest Operators License and follow Contractor Haulage Operations Plans
25		Compartment 97 Road, Coolangubra State Forest	Kangavale Road	Kangavale Road	All drivers are required to hold a current Forest Operators License and follow Contractor Haulage Operations Plans
25		Compartment 97 Tayfield Link Road, Coolangubra State Forest	Tayfield Road	Compartment 97 Road	All drivers are required to hold a current Forest Operators License and follow Contractor Haulage Operations Plans
25		Compartment 100 Road, Coolangubra State Forest	Compartment 103 - 104 Road	Tayfield Road	All drivers are required to hold a current Forest Operators License and follow Contractor Haulage Operations Plans
25		Compartment 101 - 92 Road, Coolangubra State Forest	Pierce Road	Approx 2km from Pierce Road	All drivers are required to hold a current Forest Operators License and follow Contractor Haulage Operations Plans
25		Compartment 103 - 104 Road, Coolangubra State Forest	Pierce Road	Approx 2km from Pierce Road	All drivers are required to hold a current Forest Operators License and follow Contractor Haulage Operations Plans
25		Compartment 120 - 19 Road, Coolangubra State Forest	Ashdell West Road	Ashdell West Road	All drivers are required to hold a current Forest Operators License and follow Contractor Haulage Operations Plans
25		Compartment 131 - 132 Road, Coolangubra State Forest	Warburton Road	Compartment 132 - 133 Road	All drivers are required to hold a current Forest Operators License and follow Contractor Haulage Operations Plans
25		Compartment 132 - 133 Road, Coolangubra State Forest	Warburton Road	Bucky Springs West Road, Airstrip Intersection	All drivers are required to hold a current Forest Operators License and follow Contractor Haulage Operations

					Plans
Туре	Road No	Road Name	Starting Point	Finishing Point	Conditions
25		Compartment 133 Road, Coolangubra State Forest	Warburton Road	Compartment 132 - 133 Road	All drivers are required to hold a current Forest Operators License and follow Contractor Haulage Operations Plans
25		Compartment 134 Road, Coolangubra State Forest	Bucky Springs East Road	Approx 700m from Bucky Springs East Road	All drivers are required to hold a current Forest Operators License and follow Contractor Haulage Operations Plans
25		Compartment 143 Road, Coolangubra State Forest	Compartment 133 Road	Approx 700m from Compartment 133 Road	All drivers are required to hold a current Forest Operators License and follow Contractor Haulage Operations Plans
25		Compartment 163 - 166 Road, Coolangubra State Forest	Ashdell West Road	Ashdell East Road	All drivers are required to hold a current Forest Operators License and follow Contractor Haulage Operations Plans
25		Compartment 164 Road, Coolangubra State Forest	Ashdell West Road	Approx 900m from Ashdell West Road	All drivers are required to hold a current Forest Operators License and follow Contractor Haulage Operations Plans
25		Goldenmere Road, Coolangubra State Forest	Tayfield Road	Pierce Road	All drivers are required to hold a current Forest Operators License and follow Contractor Haulage Operations Plans
25		Jones Boundary Road, Coolangubra State Forest	Coolangubra Forest Way	Willmotts entry, Approx 700m from Coolangubra Forest Way	All drivers are required to hold a current Forest Operators License and follow Contractor Haulage Operations Plans
25		Kangavale Road, Coolangubra State Forest	Burrimbucco Road	Tayfield Road	All drivers are required to hold a current Forest Operators License and follow Contractor Haulage Operations Plans
25		Killarney Circuit Road, Coolangubra State Forest	Burrimbucco Road	Coolangubra Forest Way	All drivers are required to hold a current Forest Operators License and follow Contractor Haulage Operations Plans
25		Killarney Road, Coolangubra State Forest	Northern Access Road	Homestead Access Road	All drivers are required to hold a current Forest Operators License and follow Contractor

					Haulage Operations Plans
Туре	Road No	Road Name	Starting Point	Finishing Point	Conditions
25		Owl Road, Coolangubra State Forest	Compartment 17 Road	Coolangubra Forest Way	All drivers are required to hold a current Forest Operators License and follow Contractor Haulage Operations Plans
25		Owl Road, Coolangubra State Forest	Warburton Road	Coolangubra Forest Way	All drivers are required to hold a current Forest Operators License and follow Contractor Haulage Operations Plans
25		Pierce Road, Coolangubra State Forest	Tayfield Road	Approx 2km from Tayfield Road	All drivers are required to hold a current Forest Operators License and follow Contractor Haulage Operations Plans
25		Rayners Road, Coolangubra State Forest	MR91 Mount Darragh Road	Entire length, approx 3km from MR91 Mount Darragh Road	All drivers are required to hold a current Forest Operators License and follow Contractor Haulage Operations Plans
25		Sirex Road, Coolangubra State Forest	Coolangubra Forest Way	Coolangubra Forest Way	All drivers are required to hold a current Forest Operators License and follow Contractor Haulage Operations Plans
25		Smiths Road, Coolangubra State Forest	Coolangubra Forest Way	Killarney Road	All drivers are required to hold a current Forest Operators License and follow Contractor Haulage Operations Plans
25		Spikes Road, Coolangubra State Forest	Smiths Road	Homestead Circuit Road	All drivers are required to hold a current Forest Operators License and follow Contractor Haulage Operations Plans
25		Tayfield Road, Coolangubra State Forest	Burrimbucco Road	Saucy Creek Road	All drivers are required to hold a current Forest Operators License and follow Contractor Haulage Operations Plans
25		Warburton Road, Coolangubra State Forest	Coolangubra Forest Way	Burrimbucco Road	All drivers are required to hold a current Forest Operators License and follow Contractor Haulage Operations Plans

	Craigie State Forest							
Туре	Road No	Road Name	Starting Point	Finishing Point	Conditions			
25		Big Flat Road, Craigie State Forest	Craigie Road	McDonald Road	All drivers are required to hold a current Forest Operators License and follow Contractor Haulage Operations Plans			
25		Carlton Road, Craigie State Forest	MR93 Delegate Road	Craigie Range Road	All drivers are required to hold a current Forest Operators License and follow Contractor Haulage Operations Plans			
25		Craigie Range Road, Craigie State Forest	Craigie Road	Carlton Road	All drivers are required to hold a current Forest Operators License and follow Contractor Haulage Operations Plans			
25		Craigie Road, Craigie State Forest	MR93 Delegate Road	Big Flat Road				
25		Ila Road, Craigie State Forest	Carlton Road	Craigie Road	All drivers are required to hold a current Forest Operators License and follow Contractor Haulage Operations Plans			
25		Poplar Road, Craigie State Forest	Carlton Road	Craigie Road	All drivers are required to hold a current Forest Operators License and follow Contractor Haulage Operations Plans			
Tuna	Dood No.	Road Name	Gulgin State Fores		Conditions			
Type 25	Road No	Compartment 413 Road, Gulgin State Forest	Starting Point Gulgin Road	Finishing Point Gulgin Road	All drivers are required to hold a current Forest Operators License and follow Contractor Haulage Operations Plans			
25		Compartment 417 Road, Gulgin State Forest	Gulgin Road	Approx 900m from Gulgin Road	All drivers are required to hold a current Forest Operators License and follow Contractor Haulage Operations Plans			
25		Compartment 420 – 421 Road, Gulgin State Forest	Gulgin Road	Approx 1300m from Gulgin Road	All drivers are required to hold a current Forest Operators License and follow Contractor Haulage Operations Plans			
25		Compartment 421 Road, Gulgin State Forest	Gulgin Road	Approx 500m from Gulgin Road	All drivers are required to hold a current Forest Operators License and follow Contractor Haulage Operations			

					Plans
25		Compartment 422 Road, Gulgin State Forest	Corrilyn Road	Approx 1300m from Corrilyn Road	All drivers are required to hold a current Forest Operators License and follow Contractor Haulage Operations Plans
25		Compartment 424 Road, Gulgin State Forest	Corrilyn Road	Approx 500m from Corrilyn Road	All drivers are required to hold a current Forest Operators License and follow Contractor Haulage Operations Plans
25		Compartment 426 Road, Gulgin State Forest	Corrilyn Road	Approx 850m from Corrilyn Road	All drivers are required to hold a current Forest Operators License and follow Contractor Haulage Operations Plans
25		Corrilyn Road, Gulgin State Forest	Gulgin Road	Approx 2500m from Gulgin Road	All drivers are required to hold a current Forest Operators License and follow Contractor Haulage Operations Plans
25		Gulgin Road, Gulgin State Forest	Hites Road	Gulgin Forest Boundary	All drivers are required to hold a current Forest Operators License and follow Contractor Haulage Operations Plans
			N. II. 1. 0/ / 5	1	
Туре	Road No	Road Name	Nalbaugh State Fore Starting Point	Finishing Point	Conditions
25	Nodu No	Messmate Creek Road, Nalbaugh State Forest	HW19 Monaro Highway	Southern Access Road	Conditions
25		Northern Access Road, Nalbaugh State Forest	Coolangubra Forest Way	Nalbaugh Forest Boundary	
25		Southern Access Forest Road, Nalbaugh State Forest	Messmate Creek Road	Coolangubra Forest Way	
Turna	Dood No.	Dood Name	Eden State Forest Are		Conditions
Type 25	Road No	Road Name Edrom Road, Kiah	Starting Point HW1 Princes Highway	Finishing Point South East Forests Exports Chipmill, Eden	Conditions
25		Imlay Road, Yambulla State Forest	HW1 Princes Highway	HW19 Monaro Highway	
	<u> </u>		East Boyd State Fore	L et	
Туре	Road No	Road Name	Starting Point	Finishing Point	Conditions
25		Shelleys Road, East Boyd State Forest	Edrom Road	Ash Road	All drivers are required to hold a current Forest Operators License and follow Contractor Haulage Operations Plans

			Nadgee State Fores	t	
Туре	Road No	Road Name	Starting Point	Finishing Point	Conditions
25		Cockatoo Road, Nadgee State Forest	Mountain Road	Ireland Timms Road	All drivers are required to hold a current Forest Operators License and follow Contractor Haulage Operations Plans
25		Ireland Timms Road, Nadgee State Forest	HW1 Princes Highway	Naghi Road	All drivers are required to hold a current Forest Operators License and follow Contractor Haulage Operations Plans
25		Maxwells Road, Nadgee State Forest	HW1 Princes Highway	Naghi Road	All drivers are required to hold a current Forest Operators License and follow Contractor Haulage Operations Plans
25		Mountain Road, Nadgee State Forest	Wonboyn Road	Cockatoo Road	All drivers are required to hold a current Forest Operators License and follow Contractor Haulage Operations Plans
25		Naghi Road, Nadgee State Forest	HW1 Princes Highway	Maxwells Road	All drivers are required to hold a current Forest Operators License and follow Contractor Haulage Operations Plans
	1		Yambulla State Fore	-	
Type	Road No	Road Name	Starting Point	Finishing Point	Conditions
25		Allan Brook Road, Yambulla State Forest	Broadaxe Road	Imlay Road	All drivers are required to hold a current Forest Operators License and follow Contractor Haulage Operations Plans
25		Anteater Road, Yambulla State Forest	Imlay Road	Burrawang Road	All drivers are required to hold a current Forest Operators License and follow Contractor Haulage Operations Plans
25		Banksia Road, Yambulla State Forest	Imlay Road	Narrabarba Road	All drivers are required to hold a current Forest Operators License and follow Contractor Haulage Operations Plans
25		Bingera Road, Yambulla State Forest	Broadaxe Road	Allan Brook Road	All drivers are required to hold a current Forest Operators License and follow Contractor Haulage Operations Plans

Туре	Road No	Road Name	Starting Point	Finishing Point	Conditions
25		Black Range Fire Road, Yambulla State Forest	Falkner Road	Yambulla State Forest Boundary	All drivers are required to hold a current Forest Operators License and follow Contractor Haulage Operations Plans
25		Broadaxe Road, Yambulla State Forest	HW1 Princes Highway	Yambulla Road	All drivers are required to hold a current Forest Operators License and follow Contractor Haulage Operations Plans
25		Bungan Road, Yambulla State Forest	Falkner Road	Black Range Fire Road	All drivers are required to hold a current Forest Operators License and follow Contractor Haulage Operations Plans
25		Burrawang Road, Yambulla State Forest	HW1 Princes Highway	Mustering Fire Trail	All drivers are required to hold a current Forest Operators License and follow Contractor Haulage Operations Plans
25		Compartment 508 Road, Yambulla State Forest	Compartment 510 Road	Approx 900m from Compartment 510 Road	All drivers are required to hold a current Forest Operators License and follow Contractor Haulage Operations Plans
25		Compartment 510 Road, Yambulla State Forest	Wog River Road	Approx 900m from Wog River Road	All drivers are required to hold a current Forest Operators License and follow Contractor Haulage Operations Plans
25		Compartment 512 - 514 Road, Yambulla State Forest	Station Road	Approx 600m from Station Road	All drivers are required to hold a current Forest Operators License and follow Contractor Haulage Operations Plans
25		Compartment 515 Road, Yambulla State Forest	Station Road	Approx 1000m from Station Road	All drivers are required to hold a current Forest Operators License and follow Contractor Haulage Operations Plans
25		Compartment 516 Road, Yambulla State Forest	Station Road	Approx 1000m from Station Road	All drivers are required to hold a current Forest Operators License and follow Contractor Haulage Operations Plans

Туре	Road No	Road Name	Starting Point	Finishing Point	Conditions
25		Compartment 517 Road, Yambulla State Forest	Station Road	Approx 650m from Station Road	All drivers are required to hold a current Forest Operators License and follow Contractor Haulage Operations Plans
25		Compartment 518 Road, Yambulla State Forest	Station Road	Approx 500m from Station Road	All drivers are required to hold a current Forest Operators License and follow Contractor Haulage Operations Plans
25		Compartment 519 South Road, Yambulla State Forest	Station Road	Approx 450m from Station Road	All drivers are required to hold a current Forest Operators License and follow Contractor Haulage Operations Plans
25		Compartment 519 North Road, Yambulla State Forest	Station Road	Approx 600m from Station Road	All drivers are required to hold a current Forest Operators License and follow Contractor Haulage Operations Plans
25		Compartment 520 South Road, Yambulla State Forest	Station Road	Approx 500m from Station Road	All drivers are required to hold a current Forest Operators License and follow Contractor Haulage Operations Plans
25		Compartment 520 North Road, Yambulla State Forest	Station Road	Approx 700m from Station Road	All drivers are required to hold a current Forest Operators License and follow Contractor Haulage Operations Plans
25		Falkner Road, Yambulla State Forest	Imlay Road	Pericoe Road	All drivers are required to hold a current Forest Operators License and follow Contractor Haulage Operations Plans
25		Falkner Road, Yambulla State Forest	Pericoe Road	Hayfield Road	All drivers are required to hold a current Forest Operators License and follow Contractor Haulage Operations Plans
25		Gecko Road, Yambulla State Forest	Imlay Road	Falkner Road	All drivers are required to hold a current Forest Operators License and follow Contractor Haulage Operations Plans

Туре	Road No	Road Name	Starting Point	Finishing Point	Conditions
25		Goanna Road, Yambulla State Forest	Imlay Road	Anteater Road	All drivers are required to hold a current Forest Operators License and follow Contractor Haulage Operations
25		Hayfield Road, Yambulla State Forest	Falkner Road	Bonnie Doon Road	Plans All drivers are required to hold a current Forest Operators License and follow Contractor Haulage Operations Plans
25		Kallack Road, Yambulla State Forest	Imlay Road	Falkner Road	All drivers are required to hold a current Forest Operators License and follow Contractor Haulage Operations Plans
25		Narrabarba Road, Yambulla State Forest	Imlay Road	Banksia Road	All drivers are required to hold a current Forest Operators License and follow Contractor Haulage Operations Plans
25		Paddymelon Road, Yambulla State Forest	Black Range Fire Road	Pericoe Road	All drivers are required to hold a current Forest Operators License and follow Contractor Haulage Operations Plans
25		Pericoe Road, Yambulla State Forest	Falkner Road	Falkner Road	All drivers are required to hold a current Forest Operators License and follow Contractor Haulage Operations Plans
25		Rodwell Road, Yambulla State Forest	Paddymelon Road	Yambulla State Forest Boundary	All drivers are required to hold a current Forest Operators License and follow Contractor Haulage Operations Plans
25		Watergums Road, Yambulla State Forest	Cockatoo Road	Centre Fire Trail	All drivers are required to hold a current Forest Operators License and follow Contractor Haulage Operations Plans
25		Wog River Road, Yambulla State Forest	Station Road	Approx 2700m from Station Road	All drivers are required to hold a current Forest Operators License and follow Contractor Haulage Operations Plans
25		Wog Way, Yambulla State Forest	Imlay Road	Yambulla State Forest Boundary	All drivers are required to hold a current Forest Operators License and follow Contractor Haulage Operations

					Plans
25		Yambulla Road, Yambulla State Forest	Broadaxe Road	Imlay Road	All drivers are required to hold a current Forest Operators License and follow Contractor Haulage Operations Plans
		Wing	 ecarribee Council Area S	State Forests	
		· · · · · · · · · · · · · · · · · · ·	Belanglo State Fore		
Туре	Road No	Road Name	Starting Point	Finishing Point	Conditions
25		Ashurst Road, Belanglo State Forest	Bunnigalore Road	Compartment 125 Road	All drivers are required to hold a current Forest Operators License and follow Contractor Haulage Operations Plans
25		Belanglo Creek Road, Belanglo State Forest	Comp 158-159 Road	Knapsack Gully Road	All drivers are required to hold a current Forest Operators License and follow Contractor Haulage Operations Plans
25		Bunnigalore Road, Belanglo State Forest	HW2 Hume Highway	Belanglo Firebreak Road	Hume Highway access left in and left out only. All drivers are required to hold a current Forest Operators License and follow Contractor Haulage Operations Plans
25		Cherry Tree Road, Belanglo State Forest	Bunnigalore Road	High Swamp Road	All drivers are required to hold a current Forest Operators License and follow Contractor Haulage Operations Plans
25		Compartment 116-145 Road, Belanglo State Forest	Belanglo Firebreak Road	Compartment 145- 148 Road	All drivers are required to hold a current Forest Operators License and follow Contractor Haulage Operations Plans
25		Compartment 125 Road, Belanglo State Forest	Ashurst Road	Experiment Road	All drivers are required to hold a current Forest Operators License and follow Contractor Haulage Operations Plans
25		Compartment 125-119 Road, Belanglo State Forest	Bunnigalore Road	Cherry Tree Road	All drivers are required to hold a current Forest Operators License and follow Contractor Haulage Operations Plans
25		Compartment 126-118 Road, Belanglo State Forest	Bunnigalore Road	Cherry Tree Road	All drivers are required to hold a current Forest Operators License and follow Contractor

					Haulage Operations Plans
Type	Road No	Road Name	Starting Point	Finishing Point	Conditions
25		Compartment 128-129 Road, Belanglo State Forest	Bunnigalore Road	Regeneration Road	All drivers are required to hold a current Forest Operators License and follow Contractor Haulage Operations Plans
25		Compartment 130-131 Road, Belanglo State Forest	Regeneration Road	High Swamp Road	All drivers are required to hold a current Forest Operators License and follow Contractor Haulage Operations Plans
25		Compartment 135-133 Road, Belanglo State Forest	Belanglo Firebreak Road	Western Plantation Road	All drivers are required to hold a current Forest Operators License and follow Contractor Haulage Operations Plans
25		Compartment 137-138 Road, Belanglo State Forest	Belanglo Firebreak Road	Western Plantation Road	All drivers are required to hold a current Forest Operators License and follow Contractor Haulage Operations Plans
25		Compartment 158-159 Road, Belanglo State Forest	Bunnigalore Road	Belanglo Creek Road	All drivers are required to hold a current Forest Operators License and follow Contractor Haulage Operations Plans
25		Compartment 161-162 Road, Belanglo State Forest	Bunnigalore Road	Western Plantation Road	All drivers are required to hold a current Forest Operators License and follow Contractor Haulage Operations Plans
25		Compartment 163-153 Road, Belanglo State Forest	Old Pine Road	Knapsack Gully Road	All drivers are required to hold a current Forest Operators License and follow Contractor Haulage Operations Plans
25		Dalys Road, Belanglo State Forest	Bunnigalore Road	Old Pine Road	All drivers are required to hold a current Forest Operators License and follow Contractor Haulage Operations Plans
25		Experiment Road, Belanglo State Forest	Compartment 125 Road	Compartment 117- 126 Road	All drivers are required to hold a current Forest Operators License and follow Contractor Haulage Operations Plans

Туре	Road No	Road Name	Starting Point	Finishing Point	Conditions
25		Farm House Road, Belanglo State Forest	Bunnigalore Road	High Swamp Road	All drivers are required to hold a current Forest Operators License and follow Contractor Haulage Operations Plans
25		High Swamp Road, Belanglo State Forest	Cherry Tree Road	Farm House Road	All drivers are required to hold a current Forest Operators License and follow Contractor Haulage Operations Plans
25		Knapsack Gully Road, Belanglo State Forest	Belanglo Creek Road	Compartment 163- 153 Road	All drivers are required to hold a current Forest Operators License and follow Contractor Haulage Operations Plans
25		Old Pine Road, Belanglo State Forest	Dalys Road	Compartment 163- 153 Road	All drivers are required to hold a current Forest Operators License and follow Contractor Haulage Operations Plans
25		Regeneration Road, Belanglo State Forest	Farm House Road	Compartment 128 – 129 Road	All drivers are required to hold a current Forest Operators License and follow Contractor Haulage Operations Plans
25		Western Plantation Road, Belanglo State Forest	Bunnigalore Road	Compartment 116- 145 Road	All drivers are required to hold a current Forest Operators License and follow Contractor Haulage Operations Plans
	T		Penrose State Fore		T
	Road No	Road Name	Starting Point	Finishing Point	Conditions
25		Penrose Forest Way, Penrose State Forest	HW2 Hume Highway	Old Argyle Road	
25		Burnt Cottage Road, Penrose State Forest	Old Hut Road	Compartment 11-19 Road	All drivers are required to hold a current Forest Operators License and follow Contractor Haulage Operations Plans
25		Burnt Cottage Road (North), Penrose State Forest	Penrose Forest Way	Penrose Forest Way	All drivers are required to hold a current Forest Operators License and follow Contractor Haulage Operations Plans
25		Burnt Cottage Road (South), Penrose State Forest	Old Hut Road	Paddys River Road	All drivers are required to hold a current Forest Operators License and follow Contractor Haulage Operations Plans

Туре	Road No	Road Name	Starting Point	Finishing Point	Conditions
25		Compartment 10-24 Road, Penrose State Forest	Penrose Forest Way	Webbers Road	All drivers are required to hold a current Forest Operators License and follow Contractor Haulage Operations Plans
25		Compartment 11-19 Road, Penrose State Forest	Penrose Forest Way	Compartment 14-15 Road	All drivers are required to hold a current Forest Operators License and follow Contractor Haulage Operations Plans
25		Compartment 12-13 Road, Penrose State Forest	Hanging Rock Swamp Road	Compartment 11-19 Road	All drivers are required to hold a current Forest Operators License and follow Contractor Haulage Operations Plans
25		Compartment 14-15 Road, Penrose State Forest	Compartment 11-19 Road	Hanging Rock Swamp Road	All drivers are required to hold a current Forest Operators License and follow Contractor Haulage Operations Plans
25		Compartment 23-28 Road, Penrose State Forest	Penrose Forest Way	Compartment 25-27 Road	All drivers are required to hold a current Forest Operators License and follow Contractor Haulage Operations Plans
25		Compartment 24 Road, Penrose State Forest	Penrose Forest Way	Webbers Road	All drivers are required to hold a current Forest Operators License and follow Contractor Haulage Operations Plans
25		Compartment 25-27 Road, Penrose State Forest	Compartment 23-28 Road, Penrose State Forest	Webbers Road	All drivers are required to hold a current Forest Operators License and follow Contractor Haulage Operations Plans
25		Compartment 25-27 Road, Penrose State Forest	Compartment 24 Road	Old Hut Road	All drivers are required to hold a current Forest Operators License and follow Contractor Haulage Operations Plans
25		Compartment 29-30 Road, Penrose State Forest	Old Hut Road	Webbers Road	All drivers are required to hold a current Forest Operators License and follow Contractor Haulage Operations Plans
25		Compartment 38 Road, Penrose State Forest	Penrose Forest Way	Old Hut Road	All drivers are required to hold a current Forest Operators License and follow Contractor Haulage Operations

					Plans
Туре	Road No	Road Name	Starting Point	Finishing Point	Conditions
25		Compartment 41-42 Road, Penrose State Forest	Old Hut Road	Paddys River Road	All drivers are required to hold a current Forest Operators License and follow Contractor Haulage Operations Plans
25		Compartment 44-45 Road, Penrose State Forest	Freestone Road	Paddys River Road	All drivers are required to hold a current Forest Operators License and follow Contractor Haulage Operations Plans
25		Freestone Road, Penrose State Forest	Compartment 38 Road	Compartment 49 Turnaround	All drivers are required to hold a current Forest Operators License and follow Contractor Haulage Operations Plans
25		Hanging Rock Swamp Road, Penrose State Forest	Compartment 14-15 Road	Compartment 12-13 Road	All drivers are required to hold a current Forest Operators License and follow Contractor Haulage Operations Plans
25		Old Hut Road, Penrose State Forest	Webbers Road	Freestone Road	All drivers are required to hold a current Forest Operators License and follow Contractor Haulage Operations Plans
25		Paddys River Road, Penrose State Forest	Burnt Cottage Road (South)	Compartment 44-45 Road	All drivers are required to hold a current Forest Operators License and follow Contractor Haulage Operations Plans
25		Webbers Road, Penrose State Forest	Compartment 25-26 Road	Compartment 10-24 Road	All drivers are required to hold a current Forest Operators License and follow Contractor Haulage Operations Plans
25		Webbers Road, Penrose State Forest	Penrose Forest Way	Old Hut Road	All drivers are required to hold a current Forest Operators License and follow Contractor Haulage Operations Plans
	<u> </u>	I=	Bega Valley Shire Cou		I
Type	Road No	Road Name	Starting Point	Finishing Point	Conditions
25 25		Anderson Street, Bega Ben Boyd Road, Eden	Bridge Street Storey Avenue	Bega Cooperative Entire length, approx 400m from Storey Avenue	
25		Boundary Road, Bega	HW1 Princes Highway	Twyfords Transport depot	Access from the Princes Highway is permitted from southbound direction

					only. Exit from Boundary Road to Princes Highway is not permitted in either direction.
Туре	Road No	Road Name	Starting Point	Finishing Point	Conditions
25	110000	Bridge Street, Bega	HW1 Princes Highway	Anderson Street	00.14.1.0.10
25		Buckajo Road, Bega	HW1 Princes Highway	Ridge Street	
25		Kerrisons Lane, Bega	HW1 Princes Highway, Bega	Bega Salesyards	Trailers must not be left more than 6 hours at the uncoupling area in the saleyards.
25		Redfern Close, Pambula	MR91 Mount Darragh Road	Entire length, approx 500m from MR91 Mount Darragh Road	
25		Ridge Street, Bega	Buckajo Road	Bega Cheese Packaging Plant	
25		Storey Avenue, Eden	HW1 Princes Highway	Ben Boyd Drive	
25		West Street, Bega	Buckajo Road	Entire length, approx 150m from Buckajo Road	
			Bombala Shire Counc	il	
Type	Road No	Road Name	Starting Point	Finishing Point	Conditions
25		Bendoc Lane, Delegate	Hayden Street	Haydens Bog Road	
25		Browns Camp Road, Delegate	MR93 Delegate Road	Corrowong Road	
25		Burton Street, Bombala	MR91 Mount Darragh Road (Maybe Street)	Bucky Springs Road	
25		Hayden Street, Delegate	MR93 Delegate Road	Bendoc Lane	
25		Haydens Bog Road, Delegate	Bendoc Lane	Vic / NSW Border	
25		High Street, Bombala	HW19 Monaro Highway (Stephen Street)	Maharatta Street	Travel permitted northbound only
25		Hites Road, Mila	Link Road	Gulgin Road	Travel not permitted during the following hours during school terms: 8.00 - 9.00am and 3.30 - 4.30pm.
25		Jefferys Street, Delegate	Victoria Street	Showground Lane	Exit from Delegate Saleyards via Showground Lane and Jeffreys Street to MR93 Delegate Road
25		Link Road, Mila	HW19 Monaro Highway	Hites Road	Travel not permitted during the following hours during school terms: 8.00 - 9.00am and 3.30 - 4.30pm.
25		Maharatta Street, Bombala	HW19 Monaro Highway (Forbes Street)	High Street	Travel permitted westbound only
25		Rosemeath Road, Bombala	HW19 Monaro Highway	Monaro Logging Property	
25		Sandy Lane, Bombala	MR93 Delegate Road	Sawmill approx 500m from MR93 Delegate Road	
25		Showground Lane, Delegate	MR93 Delegate Road	Jefferys Street	Exit from Delegate Saleyards via Showground Lane and

					Jeffreys Street to MR93
- -	D. IN.	D IN	Otradia - Dalat	First Director	Delegate Road
Type	Road No	Road Name	Starting Point	Finishing Point	Conditions
25		Spring Flat Road, Delegate	Browns Camp Road	Approx 2km from Browns Camp Road	
25		Victoria Street,	MR93 Delegate Road	Jefferys Street	
23		Delegate	Wilt 73 Delegate Road	Jenerys Street	
		Dologuio	Cooma Monaro Shire Co	uncil	
Туре	Road No	Road Name	Starting Point	Finishing Point	Conditions
25		Airport Road, Polo Flat	MR7624 Polo Flat Road	C&C Self Storage	
25		Baron Street, Cooma	Commissioner Street	Sharp Street	Travel permitted northbound only
25		Bradley Street, Cooma	Short Street	HW19 Monaro Highway	
25		Carlaminda Road, Polo Flat	MR7624 Polo Flat Road	Monbeef Abattoir	
25		Church Road, Cooma	HW19 Monaro Highway	Cooma Snowy River Shire Boundary	No travel permitted 7:00-9:00am and 3:00-5:00pm on school days.
25		Commissioner Street, Cooma	Bradley Street	Baron Street	Travel permitted westbound only
25		Dangelong Road, Rock Flat	Tom Groggin Road	Property 'Dangelong' approx 7.5km from Tom Groggin Road	
25		Geebung Street, Polo Flat	MR7624 Polo Flat Road	MR7624 Polo Flat Road	
25		Hilton Street, Cooma	Railway Street	HW19 Monaro Highway	
25		Holland Road, Polo Flat	MR7624 Polo Flat Road	Kaiser Street	
25		Jerangle Road, Bredbo	HW19 Monaro Highway	Cappawidgee Road	
25		Maffra Road, Cooma	Church Road	MR394 Ando Road	
25		Murray Street, Cooma	HW19 Monaro Highway	Cul-de-sac at Rotary Oval	
25		Railway Street, Cooma	Short Street	Hilton Street	
25		Ryrie Road, Michelago	HW19 Monaro Highway	Access to service station, approx 100m from HW19 Monaro Highway	
25		Saleyards Road, Cooma	HW19 Monaro Highway	MR7624 Carlaminda Road	
25		Short Street, Cooma	Bradley Street	Railway Street	
25		Springfield Road, Nimmitabel	HW19 Monaro Highway	MR394 Ando Road	No travel permitted 7:00-9:00am and 3:00-5:00pm on school days.
25		Springs Road, Rock Flat	HW19 Monaro Highway	Entire length, approx 2.5km from HW19 Monaro Highway	
25		Tom Groggin Road, Rock Flat	HW19 Monaro Highway	Dangelong Road	
			oulburn Mulwaree Shire (
Туре	Road No	Road Name	Starting Point	Finishing Point	Conditions
25		Addison Street, Goulburn	MR676 Cowper Street	Faithfull Street	
25		Brayton Road, Marulan	George Street	Holcim Quarry, approx 5km from George Street, Marulan	
25		Clinton Street, Goulburn	Deccan Street	MR676 Cowper Street	

Туре	Road No	Road Name	Starting Point	Finishing Point	Conditions
25		Collector Road, Tarago	MR268 Tarago Road	Woodlawn Bioreactor	
				entrance	
25		Common Street, Goulburn	MR676 Sydney Street	Sinclair Street	
25		Confoy Place, Goulburn	Copford Road	Tefco Trailers	
25		Copford Road, Goulburn	Ross Street	Confoy Street	
25		Cowrang Place, Goulburn	Lillkar Road	Entire length, approx 300m from Lillkar Road	
25		Deccan Street, Goulburn	Clinton Street	MR54 Crookwell Road	
25		Dossie Street, Goulburn	Sloane Street	Goulburn Livestock Selling Complex	
25		Ducks Lane, Goulburn	MR676 Hume Street	Lillkar Road	
25		Faithfull Street, Goulburn	Clinton Street	Addison Street	
25		Finlay Road, Goulburn	Robertson Street	Sloane Street	
25		Garroorigang Road, Goulburn	Sloane Street	Mazmet Road	
25		George Street, Marulan	Marulan Southern Access Road	Brayton Road	
25		Grafton Street, Goulburn	Reynolds Street	Sloane Street	
25		Knox Street, Goulburn	Landsdowne Street	Mary Street	
25		Landsdowne Street, Goulburn	MR676 Hume Street	Knox Street	
25		Lillkar Road, Goulburn	Ducks Lane	Coles Distribution Centre, approx 1km from Ducks Lane	
25		Lockyer Street, Goulburn	Sowerby Street	Entire length to Culde-sac	
25		Marulan South Road, Marulan South	HW2 Hume Highway	Marulan South Quarry, approx 7km from HW2 Hume Highway	No travel permitted 7:30-9:00am and 3:30-5:00pm on school days.
25		Marulan Southern Access Road, Marulan	Northbound offload ramp from HW2 Hume Highway, South Marulan service Centre	Roundabout, junction of George Street and northbound on load ramp to HW2 Hume Highway	
25		Mary Street, Goulburn	Knox Street	MR676 Hume Street	Right turn not permitted from Mary Street to Hume Street.
25		Marys Mount Road, Goulburn	Middle Arm Road	MR54 Crookwell Road	
25		Maud Street, Goulburn	Murac Street	Wilmot Street	Travel permitted southbound only
25		Mazmet Road, Goulburn	HW2 Hume Highway (Roundabout)	Southern Meat Abattoirs	,
25		Middle Arm Road, Goulburn	Marys Mount Road	MR256 Taralga Road	
25		Murac Street, Goulburn	Chantry Street	Maud Street	Travel permitted eastbound only
25		Oxley Street, Goulburn	Robinson Street	Landsdowne Street	
25		Portland Avenue, Marulan	George Street	Truckstop 31	

_					
Туре	Road No	Road Name	Starting Point	Finishing Point	Conditions
25		Reynolds Street, Goulburn	Union Street	Grafton Street	
25		Robinson Street, Goulburn	Oxley Street	Finlay Street	
25		Ross Street, Goulburn	MR256 Taralga Road	Copford Road (South)	
25		Sinclair Street, Goulburn	Common Street	Heggies Bulkhaul Depot	
25		Sloane Street, Goulburn	Grafton Street	MR79 Clinton Street	
25		Sloane Street, Goulburn	MR79 Braidwood Road	Garroorigang Road	
25		Sowerby Street, Goulburn	HW2 Hume Street	Lockyer Street	
25		Union Street, Goulburn	MR676 Lagoon Street	Reynolds Street	
25		Wilmot Street, Goulburn	Maud Street	Chantry Street	Travel permitted westbound only
			Views Shire Counci	<u> </u>	
Type	Road No	Road Name	Kiama Shire Counci Starting Point	Finishing Point	Conditions
Type 25	NOAU NO	Panama Street, Bombo	HW1 Princes Highway	Boral Quarry	Conditions
25		Tanama Street, Bornbo	Palerang Shire Council	3	
Туре	Road No	Road Name	Starting Point	Finishing Point	Conditions
25		Araluen Road,	MR270 Captains Flat	Property	
		Braidwood	Road	'Glendarauel', approx 12km south of Braidwood	
25		Back Creek Road, Braidwood	Little River Road	Unnamed Road, Forest boundary, approx 9.5km from Little River Road	No travel permitted 8:00-9:30am and 2:30-4:00pm on school days.
25		Bombay Road, Braidwood	MR270 Captains Flat Road	Farringdon Road	No travel permitted 7:30-9:00am and 3:00-4:30pm on school days.
25		Briars Sharrow Road, Hoskinstown	Hoskinstown Road	MR270 Captains Flat Road	Travel not permitted on school days between the hours of 8.00am and 9.30am and between 2.30pm and 4.00pm
25		Columbo Road, Braidwood	MR51 Kings Highway	Property entrance on left, approx 500m from MR51 Kings Highway	·
25		Cookanulla Road, Durran Durra	MR92 Nerriga Road	Unnamed Road at Property 'Buckenwood Lodge'	Travel not permitted on school days between the hours of 7.30am and 9.00am and between 3.00pm and 4.30pm
25		Farringdon Road, Braidwood	Bombay Road	Property 'Jinglemoney'	No travel permitted 7:30-9:00am and 3:00-4:30pm on school days.
25		Federal Highway Service Road, Sutton	Southbound access 3km south of MR52 Sutton Road	Eaglehawk Interchange	Travel permitted southbound only
25		Gillamatong Road, Braidwood	Salesyards Lane	MR270 Captains Flat Road	
25		Hoskinstown Road,	Trucking Yard Lane	Briars Sharrow Road	Travel not permitted on

			•		
		Bungendore			school days between the hours of 8.00am and 9.30am and between 2.30pm and 4.00pm
25		Little River Road, Braidwood	MR51 Kings Highway (Wallace Street)	Property 'Meroo', approx 100m west of MacKellar Creek	No travel permitted 8:00-9:30am and 2:30- 4:00pm on school days.
25		Little River Road, Braidwood	Property 'Meroo', approx 100m west of MacKellar Creek	Back Creek Road	No travel permitted 8:00-9:30am and 2:30- 4:00pm on school days.
25		Monkittee Street, Braidwood	MR51 Kings Highway (Lascelles Street)	Cowper Street entrance to property 'Bedervale'	
25		Plains Road, Hoskinstown	Briars Sharrow Road	Property 'Windermere', approx 2km from Briars Sharrow Road	Travel not permitted on school days between the hours of 8.00am and 9.30am and between 2.30pm and 4.00pm
25		Salesyards Lane, Braidwood	Gillamatong Road	Saleyards Entrance	
25		Trucking Yard Lane, Bungendore	MR51 Kings Highway	Hoskinstown Road	Travel not permitted on school days between the hours of 8.00am and 9.30am and between 2.30pm and 4.00pm
			0		
Туре	Road No	Road Name	Queanbeyan City Cou Starting Point	Finishing Point	Conditions
25	Troduction 1	Aurora Avenue, Queanbeyan	MR52 Yass Road	Faunce Street	
_		Queanneyan			
25		Aurora Place, Queanbeyan	Aurora Avenue	Entire Road, approx 100m from Aurora Avenue	Access for RTA Motor Registry only.
25 25		Aurora Place, Queanbeyan Bayldon Road,	Aurora Avenue Gordon Avenue (turn right)	100m from Aurora Avenue Kirks Tanker	
25 25		Aurora Place, Queanbeyan Bayldon Road, Queanbeyan Bayldon Road, Queanbeyan	Gordon Avenue (turn right) Gordon Avenue (turn left)	100m from Aurora Avenue Kirks Tanker Services Depot 77 Bayldon Road	Access to 77 Bayldon Road only available from 6:00pm to 6:00am. Access to property is left in only and egress to be right out only.
25		Aurora Place, Queanbeyan Bayldon Road, Queanbeyan Bayldon Road,	Gordon Avenue (turn right) Gordon Avenue (turn	100m from Aurora Avenue Kirks Tanker Services Depot	Access to 77 Bayldon Road only available from 6:00pm to 6:00am. Access to property is left in only and egress
25 25		Aurora Place, Queanbeyan Bayldon Road, Queanbeyan Bayldon Road, Queanbeyan Bedford Street,	Gordon Avenue (turn right) Gordon Avenue (turn left)	100m from Aurora Avenue Kirks Tanker Services Depot 77 Bayldon Road	Registry only. Access to 77 Bayldon Road only available from 6:00pm to 6:00am. Access to property is left in only and egress to be right out only. The only place of access on this route is
25 25 25		Aurora Place, Queanbeyan Bayldon Road, Queanbeyan Bayldon Road, Queanbeyan Bedford Street, Queanbeyan Bowen Place,	Gordon Avenue (turn right) Gordon Avenue (turn left) Patterson Parade	100m from Aurora Avenue Kirks Tanker Services Depot 77 Bayldon Road 42 Bedford Street Entire length, approx 100m from Kealman	Registry only. Access to 77 Bayldon Road only available from 6:00pm to 6:00am. Access to property is left in only and egress to be right out only. The only place of access on this route is
25 25 25 25		Aurora Place, Queanbeyan Bayldon Road, Queanbeyan Bayldon Road, Queanbeyan Bedford Street, Queanbeyan Bowen Place, Queanbeyan Crawford Street, Queanbeyan Daly Street, Queanbeyan	Gordon Avenue (turn right) Gordon Avenue (turn left) Patterson Parade Kealman Road	100m from Aurora Avenue Kirks Tanker Services Depot 77 Bayldon Road 42 Bedford Street Entire length, approx 100m from Kealman Road	Registry only. Access to 77 Bayldon Road only available from 6:00pm to 6:00am. Access to property is left in only and egress to be right out only. The only place of access on this route is
25 25 25 25 25		Aurora Place, Queanbeyan Bayldon Road, Queanbeyan Bayldon Road, Queanbeyan Bedford Street, Queanbeyan Bowen Place, Queanbeyan Crawford Street, Queanbeyan Daly Street,	Gordon Avenue (turn right) Gordon Avenue (turn left) Patterson Parade Kealman Road Uriarra Road	100m from Aurora Avenue Kirks Tanker Services Depot 77 Bayldon Road 42 Bedford Street Entire length, approx 100m from Kealman Road Henderson Street Gordon Avenue Faunce Street	Registry only. Access to 77 Bayldon Road only available from 6:00pm to 6:00am. Access to property is left in only and egress to be right out only. The only place of access on this route is
25 25 25 25 25 25		Aurora Place, Queanbeyan Bayldon Road, Queanbeyan Bayldon Road, Queanbeyan Bedford Street, Queanbeyan Bowen Place, Queanbeyan Crawford Street, Queanbeyan Daly Street, Queanbeyan Endurance Avenue,	Gordon Avenue (turn right) Gordon Avenue (turn left) Patterson Parade Kealman Road Uriarra Road Gilmore Road	100m from Aurora Avenue Kirks Tanker Services Depot 77 Bayldon Road 42 Bedford Street Entire length, approx 100m from Kealman Road Henderson Street Gordon Avenue	Registry only. Access to 77 Bayldon Road only available from 6:00pm to 6:00am. Access to property is left in only and egress to be right out only. The only place of access on this route is

		Queanbeyan	(Canberra Avenue)		
Туре	Road No	Road Name	Starting Point	Finishing Point	Conditions
25	Troug tro	Gordon Avenue, Queanbeyan	Daly Street	Bayldon Road	Contantions
25		Henderson Street, Queanbeyan	Crawford Street	McEwan Drive	
25		High Street, Queanbeyan	Shropshire Street	Thurralilly Street	The only places of access on this route are 77 & 109-111 High St (Emoleum Depot).
25		Kealman Road, Queanbeyan	MR51 kings Highway (Canberra Avenue)	Gilmore Road	
25		Kendall Avenue, Queanbeyan	Gilmore Road	63 Kendall Avenue	
25		Kendall Avenue North, Queanbeyan	MR51 Kings Highway (Canberra Avenue)	Uriarra Road	
25		Lorn Road, Queanbeyan	Kendall Avenue North	Entire length, approx 600m from Kendall Avenue North	
25		McEwen Avenue, Queanbeyan	Henderson Street	ACT / NSW Border	
25		Patterson Parade, Queanbeyan	Kendall Avenue	Entire length, approx 600m from Kendall Avenue	
25		Shropshire Street, Queanbeyan	MR52 Yass Road	High Street	
25		Silva Avenue, Queanbeyan	MR52 Yass Road	KBT Overnight Express Depot	The only two places of access permitted for B-Doubles on this route are the Overnight KBT Express Depot and Movements International.
25		Stephens Road, Queanbeyan	Kendall Avenue North	MR51 Kings Highway (Canberra Avenue)	
25		Thurralilly Street, Queanbeyan	Faunce Street	MR51 Kings Highway	
			Shellharbour City Cou		
Туре	Road No	Road Name	Starting Point	Finishing Point	Conditions
25		Creole Road, Albion Park Rail	HW1 Princes Highway	Entire length, approx 150m from HW1 Princes Highway	Access from Creole Rd onto HW1 Princes Highway must be via a left turn. All B-Double traffic intending to travel north on HW1Princes Highway must use the Oak Flats Interchange to make a u-turn.
25		East West Route, Oak Flats	HW1 Princes Highway	Woollybutt Drive	
25		Industrial Lane, Oak Flats	Industrial Road	No108A Industrial Lane	Entry via southern driveway and exit via northern driveway.
25		Industrial Road, Oak Flats	Pioneer Drive	Industrial Lane	
25		Miall Way, Albion Park Rail	HW1 Princes Highway	Rivulet Crescent	Right turn movements are not permitted into or out of Miall Way at

					Princes Hwy.
25		Pioneer Drive, Oak Flats	MR611 New Lake Entrance Road	Industrial Road	
25		Rivulet Crescent, Albion Park Rail	Miall Way (Western junction)	Miall Way (Eastern junction)	Travel permitted only from western junction with Miall Way to the eastern junction.
			Shaalbayan City Caur		
Typo	Road No	Road Name	Shoalhaven City Cour Starting Point	Finishing Point	Conditions
Type 25	Noau No	Alexandra Street, Berry	HW1 Princes Highway	BP Service Station, approx 50m south of HW1 Princes Highway	Conditions
25		Angus Avenue, South Nowra	Flinders Road	Prosperity Road	
25		BTU Road, South Nowra	HW1 Princes Highway	Boral Timbers, approx 500m from HW1 Princes Highway	
25		Cabbage Tree Lane, South Nowra	MR92 Albatross Road	Yalwal Road	Temporary bypass for bridge works on Albatross Road.
25		Cambewarra Road, Bomaderry	Railway Street	Kel Campbell Fuel Depot	
25		Concorde Way, Bomaderry	Meroo Road	Hitchcock Haulage, 15 Concorde Way	
25		Cumberland Avenue, South Nowra	Flinders Road	Approx 200m south of Trim Street	
25		Flinders Road, South Nowra	HW1 Princes Highway	MR92 Albatross Road	
25		George Evans Drive, South Nowra	Yalwal Road	Nowra University	
25		Investigator Street, South Nowra	Cumberland Avenue	Norfolk Avenue	
25		Longreach Road, South Nowra	Yalwal Road	Wogamia Road	
25		Norfolk Avenue, South Nowra	Flinders Road	Trim Street	
25		Prosperity Road, South Nowra	Angus Avenue	C&M Bricks Pty Ltd	
25		Quinns Lane, South Nowra	HW1 Princes Highway	Eastern Driveway of 34 Quinns Lane	
25		Railway Street, Bomaderry	MR293 Bolong Road	Cambewarra Road	
25		Sextant Street, South Nowra	Cumberland Avenue	Kleenheat Gas Pty Ltd, 6 Sextant Street	
25		Tom Thumb Avenue, South Nowra	Norfolk Avenue	Cumberland Avenue	
25		Trim Street, South Nowra	Norfolk Avenue	Cumberland Avenue	
25		Turpentine Road, Tomerong	MR92 Braidwood Road	Stockpile site 100m east of junction with MR92 Braidwood Road	
25		Yalwal Road, South Nowra	MR92 Albatross Road	Cabbage Tree Lane	

			Snowy River Shire Cou	ncil	
Туре	Road No	Road Name	Starting Point	Finishing Point	Conditions
25		Arable Road, Berridale	MR286 Kosciuszko Road	Property 'Arable', 869 Arable Road	
25		Bags Street, Jindabyne	Sturgeon Street	Lee Avenue	
25		Bobeyan Road, Adaminaby	HW4 Snowy Mountains Highway	Property 'Bolaro', 411 Bobeyan Road	Right turn from Bobeyan Road onto Snowy Mountains Hwy prohibited.
25		Coolamatong Road, Berridale	MR286 Kosciuszko Road	Property 'Coolamatong', approx 4km from MR286 Kosciuszko Road	
25		Crawford Street, Jindabyne	Sturgeon Street	Lee Avenue	
25		Dry Plains Road, Adaminaby	HW4 Snowy Mountains Highway	Property ;Kalimna' on Dry Plains Road	
25		Golden Age Road, Jindabyne	The Barry Way	Property 'The Diggings', approx 20km south of Jindabyne	
25		Kiah Lake Road, Berridale	MR585 Middlingbank Road	Property 'Kiah Lake', approx 7km from MR585 Middlingbank Road	
25		Lee Avenue, Jindabyne	MR7626 Snowy River Way	Crawford Street	
25		Maffra Road, Cooma	Church Road	MR394 Ando Road	
25		Myalla Road, Cooma	Maffra Road	Property 'Myalla', 1930 Myalla Road	No travel permitted 7:00-9:00am and 3:00-5:00pm.
25		Old Adaminaby Cemetery Road, Old Adaminaby	HW4 Snowy Mountains Highway	Property 'Gooradee', 210 Old Adaminaby Cemetery Road	Approval only after gate moved back to accommodate a 25m long vehicle.
25		Sturgeon Street, Jindabyne	Crawford Street	Baggs Street	, and the second
25		The Barry Way, Jindabyne	MR7626 Snowy River Way	Golden Age Road	
25		Yaouk Road, Adaminaby	HW4 Snowy Mountains Highway	Property 'Fontenoy', 3206 Yaouk Road	Gate must be open prior to arrival (or the gate to be moved back to fit a 25m long vehicle off the road).
			Upper Lachlan Shire Co	unoil	
Type	Road No	Road Name	Starting Point	Finishing Point	Conditions
Type 25	NOAU NO	Collector Road, Gunning	HW2 Hume Highway	Gundaroo Street	Continuons
25		Gundaroo Street, Gunning	MR52 Yass Road	Collector Road	
			Wingecarribee Shire Co	Luncil	
Typo	Road No	Road Name	Starting Point	Finishing Point	Conditions
Type 25	NUAU NO	Abattoir Road, Moss Vale	MR372 Berrima Road	Berrima Abattoirs	CONTRICTIONS
25		Arthur Street, Moss Vale	HW25 Illawarra Highway	Throsby Street	Travel permitted Southbound only

25		Braemar Avenue,	MR260 Old Hume	Drapers Road	
		Mittagong	Highway		
25		Cavendish Street,	MR258 Old Hume	Old Bowral Road	
		Mittagong	Highway		
25		Collins Road, Moss	Douglas Road	Omya southern	
		Vale		Limestone Plant	
25		Douglas Road, Moss	MR372 Berrima Road	Collins Road	
25		Vale Drapers Road,	Braemar Avenue	Contra Dood	
25		Mittagong	Braemar Avenue	Gantry Road	
25		Hanging Rock Road,	HW2 Hume Highway	Property 'Tennyson	
23		Penrose	Triviz riume riignway	Park'	
25		Kiama Street, Bowral	Oxley Hill Road	Bowral Brickworks	
25		Kirkham Road, Bowral	MR260 Mittagong Road	Oxley Hill Road	
25		Lackey Road, Moss	Innes Road	Blue Circle Southern	
		Vale		Cement, Moss Vale	
				Service Depot	
25		Lyell Street, Mittagong	MR258 Old Hume Highway	Old Bowral Road	
25		Nowra Road, Moss	HW25 Illawarra	Yarrawa Road	Travel permitted
		Vale	Highway		northbound only
25		Old Bowral Road, Mittagong	MR260 Bowral Road	Lyell Street	
25		Oxley Hill Road, Bowral	Kirkham Road	Kiama Road	
25		Priestley Street,	Lyell Street	Cavendish Street	
		Mittagong			
25		Throsby Road, Moss Vale	Arthur Street	Yarrawa Road	Travel permitted southbound only
25		Tyree Place, Aylmerton	MR260 Old Hume	Entire length, approx	
			Highway	600m from MR260	
				Old Hume Highway	
25		Yarrawa Road, Moss	Throsby Street	Nowra Road	Travel permitted
		Vale	Wallandilla China Cann	-:1	eastbound only
Type	Road No	Road Name	Wollondilly Shire Cour Starting Point	Finishing Point	Conditions
Type 25	NOAU NO	Avon Dam Road, Bargo	MR620 Remembrance	Southbound offload	Conditions
23		Avoit Daili Road, Baigo	Driveway	ramp from HW2 Hume Highway	
25		Bourke Street, Appin	MR177 Appin Road	King Street	Unladen vehicles only
					permitted.
25		Cataract Road, Appin	MR610 Wilton Road	Baines Masonry Blocks Brickworks	
25		Finns Road, Menangle	MR179 Menangle Road	MR620 Remembrance Driveway	Travel permitted only in emergencies when the Hume Hwy is closed between Picton-Mt Ousley Rd and Narellan Rd.
25		Henry Street, Picton	MR620 Remembrance Driveway	Stilton Lane	
25		King Street, Appin	Bourke Street	Juts Transport Depot	Unladen vehicles only permitted.
25		Maldon Road, Maldon	MR612 Picton Road	Maldon Cement Depot, Maldon	
25		Steveys Forest Road, Oakdale	Burragorang Road	Oakdale Colliery	
25		Technology Drive, Appin	MR610 Wilton Road	Entire length, approx 400m from MR610 Wilton Road	

25		Unnamed Road, Appin	MR177 Appin Road,	MR177 Appin Road,	Travel permitted
			near Kings Falls Bridge	Illawarra Road	westbound only
25		Wedderburn Road, Wedderburn	MR177 Appin Road	Westcliff Colliery	
	T		Wollongong City Cour		
Type	Road No	Road Name	Starting Point	Finishing Point	Conditions
25		Anama Street, Fairy Meadow	Old Princes Highway	Doherty Transport Depot, 2 Anama Street	
25		Bellambi Lane, Bellambi	Old Princes Highway, Russell Vale	HW1 Northern Distributor, Bellambi	
25		Bellambi Lane, Bellambi	HW1 Northern Distributor, Bellambi	Bellambi Trade Centre, lot 6 Bellambi Lane	The only place of access permitted for B-Doubles on this route is Bellambi Trade Centre (BTC), Lot 6 Bellambi Lane.
25		Berkeley Road, Unanderra	Glastonbury Avenue	Industrial Road	Travel permitted between 6:00pm-6:00am only.
25		Berkeley Road, Unanderra	Glastonbury Avenue	Unanderra Coil Processing Plant	Other access available to No. 225, and entrance No. 247, incorporating Smorgan ARC, Wideform and Hills Transport. No direction restriction.
25		Canterbury Road, Kembla Grange	HW1 Princes Highway	Lot22 Canterbury Road, Unanderra	Entry will be via Glastonbury Avenue, Berkeley Road, Investigator Drive, Nolan Street then HW1 Princes Highway and left turn into Canterbury Road. Exit will be left out of Canterbury Road, via Princes Highway and Northcliffe Drive.
25		Charcoal Close, Unanderra	Berkeley Road	Entire length, approx 600m from Berkeley Road	
25		Darcy Road, Port Kembla	MR295 Old Port Road	Gloucester Boulevarde	
25		Doyle Avenue, Unanderra	Nolan Street	Luso Drive	
25		Foreshore Road, Port Kembla	MR295 Old Port Road	Morgan Cement Plant	
25		Glastonbury Avenue, Unanderra	MR295 Five Islands Road	Berkeley Road	
25		Gloucester Boulevarde, Port Kembla	Darcy Road	Duren Transport depot, Lot 100 Gloucester Boulevarde	
25		Graham Avenue, Gwynneville	University Avenue	MR626 Northern Distributor	Travel permitted northbound only

Туре	Road No	Road Name	Starting Point	Finishing Point	Conditions
25		Harris Street, Port	MR295 Five Islands	Entire length, approx	Eastbound entry via
		Kembla	Road	200m from MR295 Five Islands Road	Harris Street. Exit from property driveway left
				Tive Islanus Roau	out only
25		Industrial Road,	Berkeley Road	Startrack Transport	Travel permitted
		Unanderra	-	Depot, approx 100m	between 6:00pm-
05				from Berkeley Road	6:00am only.
25		Investigator Drive, Unanderra	Berkeley Road	Nolan Street	20 Investigator Drive where trailer uncoupling
		Onlandena			facilities are available
					for single trailer
					deliveries in the
					industrial area. No direction restriction.
25		Lady Penhryn Drive,	Berkeley Road	Prince Of Wales	The route is to be right
		Unanderra		Drive	into Lady Penhryn Drive
					and right out of Lady
					Penhryn Drive. The route is to be timed
					6pm-6am. Council and
					RTA reserve the right to
					cancel the approval
					should operations be proven to contravene
					these conditions.
					Access only avail
25		Luso Drive, Unanderra	Doyle Avenue	Entire length, approx	
				300m to cul-de-sac at end.	
25		Marley Place,	MR295 Five Islands	Entire length, approx	
		Unanderra	Road	600m from MR295	
25		Nolan Street,	Investigator Drive	Five Islands Road	
25		Unanderra	investigator Drive	Doyle Avenue	
25		Nolan Street,	Waverley Drive	Investigator Drive	
25		Unanderra	Wassaday Dalar	LIMA Dula	Tarrella constitue d
25		Nolan Street, Unanderra	Waverley Drive	HW1 Princes Highway	Travel permitted eastbound only
25		Old Princes Highway,	Towradgi Road	Railway Street,	Travel permitted
		Towradgi	· ·	Corrimal	northbound only
25		Old Princes Highway,	MR95 Old Mount	Anama Street	
25		Fairy Meadow Old Springhill Road,	Ousley Road MR581 Springhill Road	Heggies Bulkhaul	
20		Coniston	Wilt301 Springrilli Road	depot, approx 100m	
				from MR581	
0.5		D. COW. L. D.		Springhill Road	T
25		Prince Of Wales Drive, Unanderra	Lady Penrhyn Drive	Delivery Depot opposite end of Lady	The route is to be right into Lady Penhryn Drive
		Ullaliuella		Penhryn Drive at	and right out of Lady
				southern end of road.	Penhryn Drive. The
					route is to be timed
					6pm-6am. Council and
					RTA reserve the right to cancel the approval
					should operations be
					proven to contravene
					these conditions.
					Access only avail

Туре	Road No	Road Name	Starting Point	Finishing Point	Conditions
25		Railway Street,	Old Princes Highway	HW1 Northern	Travel permitted
		Corrimal		Distributor	eastbound only
25		Reddalls Road, Kembla Grange	West Dapto Road	Whytes Gully Waste Disposal Centre	
25		Resolution Drive, Unanderra	Charcoal Close	Bisalloy Steel	The only place of access on this route is Bisalloy Steel with short term parking allowed en-route whilst waiting for access to Bisalloy.
25		Shellharbour Road, Kemblawarra	MR522 King Street	Hoskins Avenue	No travel past Lot 201, Industrial Galvanisers on Shellharbour Road, Warrawong.
25		Sirus Road, Unanderra	Investigator Drive	Waverley Drive	Travel permitted westbound only
25		Stewart Street, Wollongong	MR581 Corrimal Street	Harbour Street	CHECK
25		Towradgi Road, Towradgi	HW1 Northern Distributor	Old Princes Highway	Travel permitted westbound only
25		University Avenue, Gwynneville	6006 Southern Freeway offload ramp	Graham Avenue	Travel permitted eastbound only
25		Wattle Street, Warrawong	MR295 Five Islands Road	Bulkhaul depot, approx 200m from MR295 Five Islands Road	
25		Waverley Drive, Unanderra	Sirus Road	Nolan Street	Travel permitted southbound only. The only place of access permitted for B-Doubles on this route is McCabe Transport, 28 Waverly Dr.
25		Waynote Place, Unanderra	MR295 Five Islands Road	Entire length to roundabout, approx 200m	Left turn out only on to MR295 Five Islands Road
25		West Dapto Road, Kembla Grange	HW1 Princes Highway	Reddalls Road	Includes access to 35 West Dapto Road
25		York Place, Russell Vale	HW1 Northern Distributor	Baines Transport depot, Lot3 York Place.	

THIS PAGE HAS BEEN INTENTIONALLY LEFT BLANK

Other Notices

APPRENTICESHIP AND TRAINEESHIP ACT 2001

NOTICE is given that the Commissioner for Vocational Training has made Vocational Training Orders for the recognised trade vocations of:

- Printing and Graphic Arts (Graphic Pre-press)
- Printing and Graphic Arts (Print Finishing)
- Printing and Graphic Arts (Print Machining)
- Printing and Graphic Arts (Screen Printing),

under Section 6 of the Apprenticeship and Traineeship Act 2001.

The Orders specify a number of matters relating to the required training for these vocations, including the term/s of apprenticeship, probationary period/s, and course/s of study to be undertaken.

The Orders will take effect from the date of publication in the NSW Government Gazette.

A copy of the Orders may be inspected at any State Training Services Regional Office of the Department of Education and Training or on the Internet at https://www.training.nsw.gov.au/cib_vto/cibs/cib_474.html

Notice is also given that the following recognised trade vocations are now repealed:

- · Graphic Pre-press
- Printing Machining
- Screen Printing Stencil Preparation
- Binding and Finishing.

APPRENTICESHIP AND TRAINEESHIP ACT 2001

NOTICE is given that the Commissioner for Vocational Training has made Vocational Training Orders for the recognised traineeship vocations of:

- Printing and Graphic Arts (Cartons and Corrugating)
- Printing and Graphic Arts (Converting/Binding/ Finishing)
- Printing and Graphic Arts (Desktop Publishing)
- Printing and Graphic Arts (Digital Printing)
- Printing and Graphic Arts (Digital Production)
- Printing and Graphic Arts (General)
- Printing and Graphic Arts (Graphic Design Production)
- Printing and Graphic Arts (Graphic Pre-press)
- Printing and Graphic Arts (Ink Manufacture)
- Printing and Graphic Arts (Mail House)
- Printing and Graphic Arts (Management and Sales)
- Printing and Graphic Arts (Multimedia)
- Printing and Graphic Arts (Print Finishing)
- Printing and Graphic Arts (Print Production Support)
- Printing and Graphic Arts (Printing)
- Printing and Graphic Arts (Process)
- Printing and Graphic Arts (Sacks and Bags)
- Printing and Graphic Arts (Screen Printing),

under Section 6 of the Apprenticeship and Traineeship Act 2001.

The Orders specify a number of matters relating to the required training for these vocations, including the term/s of traineeship, probationary period/s, and course/s of study to be undertaken.

The Orders will take effect from the date of publication in the NSW Government Gazette.

A copy of the Orders may be inspected at any State Training Services Regional Office of the Department of Education and Training or on the Internet at https://www.training.nsw.gov.au/cib_vto/cibs/cib_473.html

Notice is also given that the recognised traineeship vocation of Printing and Graphic Arts is now repealed.

ASSOCIATIONS INCORPORATION ACT 2009

Cancellation of incorporation pursuant to section 76

TAKE NOTICE that the incorporation of the following associations is cancelled by this notice pursuant to section 76 of the Associations Incorporation Act, 2009.

Cancellation is effective as at the date of gazettal.

Nymagee Landcare Group Incorporated Y2506041

Pittwater Curling Association Incorporated Inc9885154

Macleay Valley Utes Incorporated Inc9887227

Merriwa and District Development Association Incorporated Y1922423

Newcastle Skyline Enthusiasts Incorporated Inc9878109

Nsw Minilab Association Incorporated Inc9879025

North Coast Artists & Photographers Connection Incorporated Inc9884865

Nsw Minimoto Club Incorporated Inc9884914

Newcastle and District Veterans Soccer Association Incorporated Y2734809

New South Wales Council of Tourist Associations Inc Y0539914

Lavington North Albury Business Development Initiative Incorporated Inc9878946

Lakes Churches Development Australia Incorporated Inc9885159

Lions Club of Rockley Inc Y0710106

Landcare Grabben Gullen Incorporated Y2895826

Muslim Outreach Incorporated Inc9883341

Marco Pantalone Community Fund Incorporated Inc9879036

Myelogram Sufferers Support Group Incorporated Inc9878985

Munga Jinchilla Incorporated Inc9879020

Musaid Incorporated Inc9881676

Metro Community Solutions Incorporated Inc9878912

Middle Eastern Christian Broadcasting Association Incorporated Inc9877667

Callaghan College Friends & Supporters Incorporated Inc9887622

Sudanese Australian Harmony Association Incorporated Inc9880955

Grassroots Media Incorporated Inc9884295

Hornsby Shire Residents & Ratepayers Association Incorporated Y2236044

Friends of Lindfield Incorporated Inc9877796

The Fast Fours Forums Car Club Incorporated Inc9877531

 $Eden\ Touch\ Football\ Club\ Incorporated\ Inc 9877126$

Goulburn Clay Target Club Incorporated Inc9875164

The General Assembly of Korean Australian Presbyterian Church Incorporated Inc9878951

Gerogery Tennis Club Incorporated Inc9878929

Glebe Floorball Club Incorporated Inc9878927

Gangat Landcare Group Incorporated Y3050205

Greenhouse Tavern Social Fishing Club Incorporated Inc9879012

Gunnedah Environment Group Incorporated Y2568746

Haateiho Silapeluua Kalapu Indigenous Corporation Incorporated Inc9885169

Hebrew Civilisation Television Incorporated Inc9878878

Happy Paws Incorporated Inc9880747

The Hawkesbury Club Incorporated Inc9885320

Hartley Valley Holiday Farm Riding Club Incorporated Inc9879092

Homeless Education Institute for Vietnam Incorporated Inc9878880

International Punjabi Chamber for Service Industry Australia Incorporated Inc9885177

Joint Committee for The Commemoration of the Anniversary of the Battle of Crete and the Greek Campaign Incorporated Inc9878656

Jafa Just and Fair Asylum Incorporated Inc9878122

The Jetty Jets Rugby League Football Club Incorporated Inc9877493

Kots Incorporated Inc9878877

Korean Tilers' Association in Australia Incorporated Inc9878528

Kincumber & District Chamber of Commerce Incorporated Inc9874151

Dated 25 August 2010.

ANTHONY DONOVAN,
A/Manager Financial Analysis
Registry of Co-operatives & Associations
Office of Fair Trading
Department of Services, Technology & Administration

ASSOCIATIONS INCORPORATION ACT 2009

Notice under Section 601AC(2) of the Corporations Act 2001 as applied by Section 64 of the Associations Incorporation Act 2009

NOTICE is hereby given that the Incorporated Association mentioned below will be deregistered when three months have passed since the publication of this notice.

Bundaleer Activity Centre Incorporated (In Liquidation) Y1149728.

Dated this 24th day of August 2010.

A. DONOVAN, Delegate of the Registrar of Co-operatives

ASSOCIATIONS INCORPORATION ACT 2009

Cancellation of Registration pursuant to Section 80

TAKE notice that AUSTRALIAN CHINESE BUDDHIST SOCIETY INC became registered under the Corporations Act 2001, as a company limited by guarantee on 13 July 2010 and accordingly its registration under the Associations Incorporation Act 2009, is cancelled as of that date.

Dated: 23 August 2010.

EMMA-JANE DAY, NSW Fair Trading

ASSOCIATIONS INCORPORATION ACT 2009

Cancellation of Registration pursuant to Section 80

TAKE notice that THE HOUSING CONNECTION (NSW) INC became registered under the Corporations Act 2001, as a company limited by guarantee on 28 July 2010 and accordingly its registration under the Associations Incorporation Act 2009, is cancelled as of that date.

Dated: 23 August 2010.

EMMA-JANE DAY, NSW Fair Trading

ASSOCIATIONS INCORPORATION ACT 2009

Cancellation of Registration pursuant to Section 80

TAKE notice that LORETO KIRRIBILLI ASSOCIATION INCORPORATED became registered under the Corporations Act 2001, as a company limited by guarantee on 16 April 2010 and accordingly its registration under the Associations Incorporation Act 2009, is cancelled as of that date.

Dated: 23 August 2010.

EMMA-JANE DAY, NSW Fair Trading

ASSOCIATIONS INCORPORATION ACT 2009

Cancellation of Registration pursuant to Section 80

TAKE notice that LORETO NORMANHURST ASSOCIATION INCORPORATED became registered under the Corporations Act 2001, as a company limited by guarantee on 16 April 2010 and accordingly its registration under the Associations Incorporation Act 2009, is cancelled as of that date.

Dated: 23 August 2010.

EMMA-JANE DAY, NSW Fair Trading

ASSOCIATIONS INCORPORATION ACT 2009

Reinstatement of Cancelled Association pursuant to Section 84

THE incorporation of JAPAN CLUB OF SYDNEY INC (Y0597308), cancelled on 28 November 2008, is reinstated pursuant to section 84 of the Associations Incorporation Act 2009.

Dated 24th day of August 2010.

ANTHONY DONOVAN, A/Manager, Financial Analysis, Registry of Co-operatives and Associations, NSW Fair Trading

ASSOCIATIONS INCORPORATION ACT 2009

Reinstatement of Cancelled Association pursuant to Section 84

THE incorporation of MULLUMBIMBY AND DISTRICT GARDEN CLUB INCORPORATED (Y0555918), cancelled on 25 June 2010, is reinstated pursuant to section 84 of the Associations Incorporation Act 2009.

Dated 24th day of August 2010.

ANTHONY DONOVAN, A/Manager, Financial Analysis, Registry of Co-operatives and Associations, NSW Fair Trading

ASSOCIATIONS INCORPORATION ACT 2009

Reinstatement of Cancelled Association pursuant to Section 84

THE incorporation of INVERELL TOUCH ASSOCIATION INCORPORATED (Y2185620), cancelled on 16 October 2009, is reinstated pursuant to section 84 of the Associations Incorporation Act 2009.

Dated 24th day of August 2010.

ANTHONY DONOVAN, A/Manager, Financial Analysis, Registry of Co-operatives and Associations, NSW Fair Trading

ASSOCIATIONS INCORPORATION ACT 2009

Cancellation of incorporation pursuant to section 76

TAKE NOTICE that the incorporation of the following associations is cancelled by this notice pursuant to section 76 of the Associations Incorporation Act, 2009.

Cancellation is effective as at the date of gazettal.

Mfantse Mboa Kuw Incorporated Inc9885178 'Plan B' 4wd Club Incorporated Inc9877872

The Reconnect Foundation Incorporated Inc9878869

Thai Boxing Association Of Australia Inc Y1169328

Spring Institute of Cancer Aid Incorporated Inc9886689the Voluntary Association In Support Of The Forgotten Invalid Veterans In Vietnam Incorporated Y2333342

Upper Belubula Landcare Group Incorporated Y2532041

Western Racing Pigeon Federation Incorporated Inc9884726

Workn' Girl Productions Incorporated Inc9878942

Wollongong Revolve Incorporated Inc3415451

Whalan Arms Social Club Mt Druitt Incorporated Inc9878530

Women's Darts Advocacy League Incorporated Inc9884234

Palestine Human Rights Campaign Incorporated Inc9878642

Patv Incorporated Inc9884833

Penrith Slimmers Incorporated Inc9885164

P.P.A.S.T.A. Incorporated Inc9887313

Richmond Rabbits Incorporated Inc9878888

Rainbow Cross Ministry Incorporated Inc9886129

Rotary Club of Newtown Incorporated Y1284036

Soul's Salvation Arabic Association Incorporated Inc9878699

Scone Multi-Functional Resource Library Inc Y1532537

Trans Relief Work Incorporated Inc9884894

National Rodeo Council of Australia New South Wales Branch Incorporated Inc9878923

Nowra Netball Club Incorporated Inc9879329

Dated 25 August 2010.

ANTHONY DONOVAN,

A/Manager Financial Analysis Registry of Co-operatives & Associations Office of Fair Trading

Department of Services, Techonology & Administration

CHARITABLE TRUSTS ACT 1993

Order Under Section 12

Cy-Pres Scheme relating to The John Sinclair Cormack Scholarship Fund

Section 9(1) of the Charitable Trusts Act 1993 permits the application of property cy-pres where the spirit of the original trust can no longer be implemented.

In his Will dated 25 July 1977, John Sinclair Cormack made a bequest establishing a "scholarship for the teaching of piano and violin" to be awarded to "residents of the municipalities of the cities of Newcastle, Maitland and Cessnock and the Shires of Lake Macquarie and Port Stephens". The scholarship was to be awarded by the trustee following consultation with "the Principal of the Newcastle Branch of the said Conservatorium of Music" who was empowered to "arrange the rules of the competition of the said scholarship".

The trustee asked the Attorney General to establish a cy près scheme under section 12 of the Charitable Trusts Act 1993 whereby the scholarship would be tenable at the University of Newcastle, awarded annually and have the value of the net income of the Trust Fund. The trustee also seeks that the scheme provide that the "sum in the accumulations account be added to the capital of the trust fund".

I have formed a view that a gift establishing a "scholarship for the teaching of piano and violin" is a gift for a charitable purpose. I consider that the spirit of the original gift can no longer be implemented and that this is an appropriate matter in which the Attorney General should approve a cy-pres scheme under section 12(1)(a) of the Charitable Trusts Act 1993.

I have approved a recommendation that the Attorney General establish a cy-pres scheme pursuant to section 12 of the Charitable Trusts Act 1993 so as to vary the original trust. Pursuant to that section, I hereby order that:

- (1) The John Sinclair Cormack Scholarship will be:
 - a. Open to students within the geographic and subject limitations prescribed by the Testator and who are enrolled or otherwise studying at the University of Newcastle; and
 - b. Tenable at the University of Newcastle.

- (2) The Head of the School of Drama, Fine Art and Music, or howsoever that position may be described at the University of Newcastle, shall from time to time arrange the rules of the competition of the said scholarship subject to the approval of the Trustee.
- (3) The sum in the accumulations account be added to the capital of the Trust Fund.

This Order will take effect 21 days after its publication in the Government Gazette, in accordance with section 16(2) of the Charitable Trusts Act 1993.

Date of Order:24 August 2010.

M. G. SEXTON, SC, Solicitor General (Under delegation from the Attorney General)

CHARITABLE TRUSTS ACT 1993

Order Under Section 12

Cy-Pres Scheme relating to The Doris Smith Scholarship Fund

Section 9(1) of the Charitable Trusts Act 1993 permits the application of property cy-pres where the spirit of the original trust can no longer be implemented.

In her Will dated 25 July 1977, Doris Smith made a bequest establishing a "scholarship for the teaching and training of singers" to be awarded to "residents of the municipalities of the cities of Newcastle, Maitland and Cessnock and the Shires of Lake Macquarie and Port Stephens". The scholarship was to be awarded by the trustee following consultation with "the Principal of the Newcastle Branch of the said Conservatorium of Music" who was empowered to "arrange the rules of the competition of the said scholarship".

The trustee asked the Attorney General to establish a cy près scheme under section 12 of the Charitable Trusts Act 1993 whereby the scholarship would be tenable at the University of Newcastle, awarded annually and have the value of the net income of the Trust Fund. The trustee also seeks that the scheme provide that the "sum in the accumulations account be added to the capital of the trust fund".

I have formed a view that a gift establishing a "scholarship for the teaching and training of singers" is a gift for a charitable purpose. I consider that the spirit of the original gift can no longer be implemented and that this is an appropriate matter in which the Attorney General should approve a cypres scheme under section 12(1)(a) of the Charitable Trusts Act 1993.

I have approved a recommendation that the Attorney General establish a cy-pres scheme pursuant to section 12 of the Charitable Trusts Act 1993 so as to vary the original trust. Pursuant to that section, I hereby order that:

- (1) The Doris Smith Scholarship will be:
 - a. Open to students within the geographic and subject limitations prescribed by the Testator and who are enrolled or otherwise studying at the University of Newcastle; and
 - b. Tenable at the University of Newcastle.
- (2) The Head of the School of Drama, Fine Art and Music, or howsoever that position may be described at the University of Newcastle, shall from time to time arrange the rules of the competition of the said scholarship subject to the approval of the Trustee.

(3) The sum in the accumulations account be added to the capital of the Trust Fund.

This Order will take effect 21 days after its publication in the Government Gazette, in accordance with section 16(2) of the Charitable Trusts Act 1993.

Date of Order: 24 August 2010.

M. G. SEXTON, SC, Solicitor General (Under delegation from the Attorney General)

CO-OPERATIVES ACT 1992

Notice under Section 601AC of the Corporations Act 2001 as applied by Section 325 of the Co-operatives Act 1992

NOTICE is hereby given that the Co-operative mentioned below will be deregistered when three months have passed since the publication of this notice.

New South Wales Egg Producers Co-operative Limited.

Dated this 23rd day of August 2010.

A. DONOVAN, Delegate of the Registrar of Co-operatives

EDUCATION ACT 1990

LAND ACQUISITION (JUST TERMS COMPENSATION) ACT 1991

Notice of Compulsory Acquisition of Land for Public School

THE Minister for Education and Training, with the approval of Her Excellency the Governor, declares by delegate that the land described in the Schedule below is acquired by compulsory process under the provisions of the Land Acquisition (Just Terms Compensation) Act 1991, for the purposes of the Education Act 1991, for the purposes of the Education Act 1990.

Dated at Sydney, this 9th day of August 2010.

ROGER MILLOTT, Delegate for the Minister for Education and Training

SCHEDULE

All that piece or parcel of land situated in the Local Government Area of Willoughby and County of Cumberland being Lot 1 Deposited Plan 257474.

INCORPORATION OF PARENTS AND CITIZENS ASSOCIATIONS

THE following association is hereby incorporated under the Parents and Citizens Associations Incorporation Act 1976

1. Umina Public School

VERITY FIRTH, M.P., Minister for Education and Training

LOCAL GOVERNMENT ACT 1993

Delay of By-Election, Strathfield Municipal Council

I, the Hon. BARBARA PERRY, M.P., Minister for Local Government, in pursuance of section 293 of the Local Government Act 1993, have formed the opinion that it would be impractical or inconvenient to hold a by-election for Strathfield Municipal Council by Saturday, 9 October 2010, as a consequence of a casual vacancy in civic office that was held by Councillor Danny Lim and order that Saturday, 23 October 2010, be appointed as the day for that by-election to be held.

Dated this 18th day of August 2010.

BARBARA PERRY, M.P., Minister for Local Government

NATIONAL PARKS AND WILDLIFE ACT 1974

Nowendoc National Park, Ngulin Nature Reserve and Tuggolo Creek Nature Reserve

Draft Plan of Management

A draft plan of management for the above park and reserves has been prepared and is available free of charge from the NPWS offices at 85 Faulkner Street, Armidale (ph 6776 0000) and 188W North Street, Walcha (ph 6777 4700). The plan is also on the website: www.environment.nsw.gov.au.

Submissions on the plan must be received by the Ranger, Nowendoc National Park, NPWS, 188W North Street, Walcha NSW 2354, by 29th November 2010.

All submissions received by NPWS are a matter of public record and are available for public inspection upon request. Your comments on this plan may contain information that is defined as "personal information" under the NSW Privacy and Personal Information Protection Act 1998. The submission of personal information with your comments is voluntary.

NATIONAL PARKS AND WILDLIFE ACT 1974

Errata

IN the proclamation notice of reservation of Gillindich Nature Reserve published in the *New South Wales Government Gazette* No. 100, Folio 3854, dated 13 August 2010, the description in the Schedule should be amended to replace in lines 12 & 13, 'then southerly by the western boundary of Portion 83' with 'then southerly by the eastern boundary of Portion 83.

IN the proclamation notice of reservation of Nuggety State Conservation Area published in the *New South Wales Government Gazette* No. 100, Folio 3855, dated 13 August 2010, the description in the Schedule should be amended to replace in lines 16, 17 & 18, 'to the western boundary of Junction Point Rd then generally south by the western boundary of Junction Point Rd' with 'to the eastern boundary of Junction Point Rd' and to replace in lines 20 & 21, 'and the easterly by the northern boundary of Portion 52' with 'and then easterly by the northern boundary of Portion 52'.

LISA CORBIN, Director-General, Department of Environment, Climate Change and Water

RURAL FIRES ACT 1997

Local Bush Fire Danger Period Variation

PURSUANT to section 82 of the Rural Fires Act 1997, as amended, the Commissioner of the NSW Rural Fire Service, following consultation with the local stakeholders, declares the following Local Bush Fire Danger Period Variation:

Area of Variation:

Nambucca Shire Council.

The Local Bush Fire Danger period has been extended for the period 1 September until 30 September each year.

During this period permits pursuant to section 87 of the Rural Fires Act 1997, as amended, will be required for the lighting of fire for the purposes of land clearance or fire breaks.

ROB ROGERS, AFSM, Assistant Commissioner, Director Operational Services Delegate

STATE EMERGENCY AND RESCUE MANAGEMENT ACT 1989

Revocation of Appointment of Deputy State Emergency Operations Controller

HER Excellency the Governor with the advice of the Executive Council, in pursuance of Schedule 1, paragraph 5 (2) of the State Emergency and Rescue Management Act 1989, has approved the revocation of the appointment of Assistant Commissioner Carmine Mennilli, NSW Police Force, as the Deputy State Emergency Operations Controller effective 30 August 2010.

STEVE WHAN, MP, Minister for Emergency Services

STATE EMERGENCY AND RESCUE MANAGEMENT ACT 1989

Appointment of Deputy State Emergency Operations
Controller

HER Excellency the Governor with the advice of the Executive Council, in pursuance of section 18 (1) of the State Emergency and Rescue Management Act 1989, has appointed, Assistant Commissioner Mark Murdoch, NSW Police Force, as Deputy State Emergency Operations Controller for the purposes of administering the requirements of the State Emergency and Rescue Management Act 1989, effective 30 August 2010.

STEVE WHAN, M.P., Minister for Emergency Services

PROFESSIONAL STANDARDS ACT 1994 (NSW)

The Australian Property Institute Valuers Limited Scheme

PREAMBLE

- A. The Australian Property Institute Valuers Limited (APIV) is an occupational association.
- B. The APIV has made an application to the Professional Standards Council, constituted under the Professional Standards Act 1994 (NSW) (the Act), for a scheme under the Act.
- C. The scheme is prepared by the APIV for the purposes of limiting occupational liability to the extent to which such liability may be limited under the Act.
- D. The APIV has furnished the Council with a detailed list of the risk management strategies intended to be implemented in respect of its members and the means by which those strategies are intended to be implemented.
- E. The APIV has furnished the Council with APIV insurance standards with which members must comply for purposes of this scheme.
- F. The scheme is intended to commence on 1 July 2010 and remain in force for five (5) years from its commencement unless, prior to that time, it is revoked, its operation ceases, or it is extended pursuant to Section 32 of the Act.

THE AUSTRALIAN PROPERTY INSTITUTE VALUERS LIMITED SCHEME

1. Occupational association

- 1.1 The Australian Property Institute Valuers Limited Scheme (the scheme) is a scheme under the Professional Standards Act 1994 (NSW) (the Act) prepared by the Australian Property Institute Valuers Limited (APIV) whose business address is 6 Campion Street, DEAKIN, ACT 2600
- 1.2 The scheme is intended to operate in New South Wales, the Australian Capital Territory, the Northern Territory, Queensland, Victoria and Western Australia.

2. Persons to Whom the Scheme Applies

- 2.1 The scheme applies to all members of the Australian Property Institute Valuers Limited, unless exempted by the APIV.
- 2.2 This scheme also applies to all persons to whom the scheme applied under clause 2.1 at the time of any act or omission giving rise to occupational liability.
- 2.3 The APIV may, on application by a member to whom this Scheme applies, exempt the member from the Scheme provided that the Scheme does not apply to the person by operation of ss.18, 19 or 20 of the Act.

3. Limitation of Liability

- 3.1 This scheme only affects the liability for damages arising from a single cause of action to the extent to which the liability results in damages exceeding \$2,000,000.
- 3.2 If a person, who was at the time of the act or omission giving rise to occupational liability, a person to whom this scheme applied and against whom a proceeding relating to occupational liability is brought, is able to satisfy the court that such person has the benefit of an insurance policy:
 - (a) of a kind which complies with the APIV Insurance Standards,
 - (b) insuring such person against the occupational liability to which the cause of action relates, and
 - (c) under which the amount payable in respect of that occupational liability is not less than the monetary ceiling specified in the 4th column (titled "Monetary Ceiling") of the table in Clause 3.3 of this scheme relating to the class of person and the kind of work to which the cause of action relates,

that person is not liable in damages in relation to that cause of action above the monetary ceiling specified in this scheme.

3.3 The monetary ceiling (maximum amount of liability) required for the purposes of limitation of liability under this scheme at the time at which the act or omission giving rise to the cause of action occurred is to be determined according to the following table:

Class	Description	Upper End Value	Monetary Ceiling	Maximum Excess
1	Category A Member	\$0.0 million to < \$5.0million	\$ 2.0 million	\$ 30.0K
2	Category B Member	\$5.0 million to < \$10.0 million	\$ 3.0 million	\$ 50.0K
3	Category C Member	\$10.0 million to < \$15.0 million	\$ 4.0 million	\$ 50.0K
4	Category D Member	\$15.0 million to < \$40.0 million	\$ 5.0 million	\$ 50.0K
5	Category E Member	\$40.0 million >	\$10.0 million	\$100.0K

3.4 Clause 3.2 only affects liability for damages arising from a single cause of action to the extent to which the liability results in damages exceeding such amount as is specified in clause 3.1.

3.5 This scheme limits the occupational liability in respect of a cause of action founded on an act or omission occurring during the period when the scheme was in force of any person to whom the scheme applied at the time the act or omission occurred.

4. Conferral of discretionary authority

4.1 Pursuant to section 24 of the Act, this scheme confers on the APIV a discretionary authority to specify, on application by a person to whom the scheme applies, in relation to that person a higher monetary ceiling (maximum amount of liability) not exceeding \$20 million, in relation to the person either in all cases or in any specified case or class or case.

5. Definitions

- 5.1 Relevant definitions for the purposes of the scheme are as follows:
 - "APIV" means the Australian Property Institute Valuers Limited.
 - "APIV Insurance Standards" mean the insurance standards approved by the APIV from time to time.
 - "Category A Member" means a person to whom the scheme applies and whose Upper End of Value is less than \$5 million.
 - "Category B Member" means a person to whom the scheme applies and whose Upper End Value is \$5 million or more but less than \$10 million.
 - "Category C Member" means a person to whom the scheme applies and whose Upper End Value is \$10 million or more but less than \$15 million.
 - "Category D Member" means a person to whom the scheme applies and whose Upper End Value is \$15 million or more but less than \$40 million.
 - "Category E Member" means a person to whom the scheme applies and whose Upper End Value is \$40 million or greater.
 - "most recent 12 month period" means the 12 months prior to the date and time of inception of the member's Professional Indemnity Insurance Policy.
 - "maximum excess" means the maximum excess outlined in the table at clause 3.3 applicable to the relevant member.
 - "Professional Indemnity Insurance Policy" means a policy of insurance that provides cover for the member in compliance with the insurance standards determined by the APIV from time to time.
 - "the Act" means the Professional Standards Act 1994 (NSW).
 - "Upper End Value" means the highest valuation performed by the relevant member in the most recent 12 month period.

6. Duration

6.1 This scheme will commence on 1 September 2010 and will be in force for a period of five (5) years from the date of commencement.

Occupational liability is defined in s4(1) of the Act to mean 'civil liability arising (in tort, contract or otherwise) directly or vicariously from anything done or omitted by a member of an occupational association acting in the performance of his or her occupation'. However, s5(1) of the Act provides that the Act does not apply to liability for damages arising from the death of or personal injury to a person, a breach of trust or fraud or dishonesty. [Note: All jurisdictions other than NSW and WA exclude a lawyer acting in a personal injury matter.] Section 5(2) of the Act also provides that the Act does not apply to liability which may be the subject of proceedings under Part 13 or 14 of the Real Property Act 1900 (NSW).

Damages as defined in section 4(1) of the Act means (a) damages awarded in respect of a claim or counter-claim or claim by way of set-off and (b) costs in or in relation to the proceedings ordered to be paid in connection with such an award (other than costs incurred in enforcing a judgment or incurred on an appeal made by a defendant), and (c) any interest payable on the amount of those damages or costs.

¹ Sections 18 and 19 of the Act provide that if the scheme applies to a body corporate, the scheme also applies to each officer of the body corporate and if the scheme applies to a person, the scheme also applies to each partner of the person, and if the scheme applies to a person the scheme also applies to each employee of the person, provided that if such officer of the corporation or partner of the person or employee of the person is entitled to be a member of the same occupational association, such officer, partner or employee is a member of the occupational association. Section 20 provides that the scheme may also apply to other persons as specified in that section. Section 20A extends the limitation of liability of persons to whom the scheme applies by virtue of sections 18 to 20.

² For the purposes of the operation of the scheme in New South Wales, "occupational liability" has the same meaning as it has in the Act and excludes any liability which may not from time to time be limited pursuant to the Act. Similarly, for the purposes of the operation of the scheme in other jurisdictions in which it applies, "occupational liability' has the same meaning as it has in the corresponding legislation of those jurisdictions and excludes any liability which may not from time to time be limited pursuant to that legislation.

WORKERS COMPENSATION ACT 1987 - NOTICE (Concerning indexation of WorkCover benefits)

THE WorkCover Authority of New South Wales, pursuant to section 82 of the *Workers Compensation Act 1987*, declares, by this Notice, that each of the adjustable amounts specified in Column 1 of the following Table is, on and from **1**st **October 2010**, to be construed as the adjusted amount specified opposite it in Column 2 of the Table.

TABLE

Describing Countries	Column 1	Column 2	
Provision Specifying, or providing for, the adjustable amount	Adjustable Amount	Adjusted Amount	
WORKERS COMPENSATION ACT 1987			
s.25 (1)(a)	\$425,000.00	\$455,900.00	
s.25 (1)(b)	\$66.60	\$115.80	
s.35	\$1,000.00	\$1,739.30	
s.37 (1)(a)(i)	\$235.20	\$409.10	
s.37 (1)(a)(ii) s.37 (1)(a)(iii)	\$187.10 \$170.00	\$325.40 \$295.70	
	\$153.00	\$266.10	
s.37 (1)(b)	\$62.00	\$107.80	
s.37 (1)(c)	\$44.30	\$77.10	
	\$99.10	\$172.40	
	\$164.16	\$285.50	
	\$230.90	\$401.60	
	\$66.60	\$115.80	
s.63A (3)	\$1,500.00	\$2,608.90	
s.40	\$1,000.00	\$1,739.30	
Sched 6 Part 4 clause 7	\$341.30	\$593.60	

(Latest Index Number: 227.5)

LISA HUNT, Chief Executive Officer Workcover Authority

WORKERS COMPENSATION ACT 1987 - NOTICE

(Concerning indexation of benefits covered by Workers Compensation Act 1926)

THE WorkCover Authority of New South Wales, pursuant to Schedule 6 of the *Workers Compensation Act 1987*, declares, by this Notice, that each of the adjustable amounts specified in Column 1 of the following Table is, on and from **1**st **October 2010**, to be construed as the adjusted amount specified opposite it in Column 2 of the Table.

TABLE

Provision Specifying,	Column 1	Column 2
or providing for, the adjustable amount	Adjustable Amount	Adjusted Amount
WORKERS COMPENSATION ACT 1987 (re 1926 Act)		
Sched 6 Part 3 clause 2(2)	\$76,700.00	\$133,450.00
Sched 6 Part 3 clause 2(3)	\$38.30	\$66.60
Sched 6 Part 4 clause 4 (1)(b)(i)	\$44.80	\$77.90
Sched 6 Part 4 clause 4 (1)(b)(ii)	\$22.50	\$39.10
Sched 6 Part 4 clause 4A (2)(a)	\$196.00	\$340.90
Sched 6 Part 4 clause 4A (2)(b)	\$155.90	\$271.20
Sched 6 Part 4 clause 4A (2)(c)	\$141.60	\$246.30
Sched 6 Part 4 clause 4A (2)(c)	\$127.50	\$221.80

(Latest Index Number: 227.5)

LISA HUNT, Chief Executive Officer Workcover Authority

WORKERS' COMPENSATION (DUST DISEASES) ACT 1942 - NOTICE (Concerning indexation of benefits)

THE WorkCover Authority of New South Wales, pursuant to section 82 of the *Workers Compensation Act 1987* as applied by section 8(3)(d) of the *Workers Compensation (Dust Diseases) Act 1942*, declares, by this Notice, that each of the adjustable amounts specified in Column 1 of the following Table is, on and from 1st October 2010, to be construed as the adjusted amount specified opposite it in Column 2 of the Table.

TABLE

Provision Specifying, or providing for, the adjustable amount	Column 1 Adjustable Amount	Column 2 Adjusted Amount	
WORKERS COMPENSATION (DUST DISEASES) ACT 1942			
s.8 (2B)(b)(i)	\$141,250.00	\$245,700.00	
s.8 (2B)(b)(ii)	\$137.30	\$238.80	
s.8 (2B)(b)(iii)	\$69.40	\$120.70	

(Latest Index Number: 227.5)

LISA HUNT, Chief Executive Officer Workcover Authority

PRIVATE ADVERTISEMENTS

COUNCIL NOTICES

CARRATHOOL SHIRE COUNCIL

Roads Act 1993, Roads (General) Regulation 2008 Part 2 - Roads, Division 2 Roads Renaming

NOTICE is hereby given that Carrathool Shire Council, persuant to the aforementioned Act and Regulation, has re-named the roads described hereunder for gazettal in the Shire of Carrathool:

....

Previous Old Road Name and Location	New Road Name
MR371R Lake Cargelligo-Rankins Springs Road	Rankins Springs Road
MR321R Griffith-Rankins Springs Road	Rankins Springs Road
Adams Road	Mount Bingar Road
Railway Street	Bales Avenue
Balranald Road	Clare Road
Newmans Road	Bandys Road
Unnamed, from Murrumbidgee River Road to Murrumbidgee Shire boundary	Carrathool Road
Unnamed, from Kidman Way to Bunda Road	Federation Road
Gilgunnia Road	Merri Road
Unnamed, from Midwestern Highway for 11.5km back to Midwestern Highway	Jennings Road
O'Keeffes Road is to have the correct spelling to be gazetted	O'Keeffes Road
Unnamed, new lane off MR321	Rothdene Lane
Mitchell Lane	Mitchell Track
Naradhan Road	Monia Gap Road
Whealbah-Trida Road	Whealbah Road
Euabalong Road	Mount Grace Road

Authorised by resolution of Council on 24 August 2010. No objections to the above proposed new road names were received within the prescribed period of time. The above road names have been advertised and notified. KEN CROSKELL, General Manager, Carrathool Shire Council, Cobram Street (PO Box 12), Goolgowi, NSW, 2652. [5426]

KEMPSEY SHIRE COUNCIL

Roads Act 1993, Section 10 Dedication of Land as Public Road

NOTICE is hereby given that in accordance with the provisions of Section 10 of the Roads Act 1993, the land held by Council as described in the Schedule below is hereby dedicated as public road. DAVID RAWLINGS, General Manager, Kempsey Shire Council, PO Box 3078, West Kempsey NSW 2440. File LA 10351.

SCHEDULE

Lot 2, Deposited Plan 1147901, Parish of Wittitrin, County of Dudley, being land adjacent to 208 Dondingalong Road, Dondingalong. [5427]

MOREE PLAINS SHIRE COUNCIL

NOTICE is hereby given that Moree Plains Shaire Council, has placed a list of road names within the Moree Plains Shire requiring gazettal.

These names have been approved by the Geographical Names Board. Those that have not been approved have been removed hence the several blank spaces amongst the list. These are road names which have been in existence for a considerable amount of time which council does not want to change.

In order for Emergency Services to locate properties quickly, we have also included Private Access Roads. These names have been approved by Council.

List of Roads within Moree Plains Shire

	List of Roads within	ii wioicc i	Tams Sinc
Road		Road	
Number	Road Name	Number	Road Name
1	Watercourse	128	Kirewa
3	Goonal	129	Gil Gil Creek
4	Mallawa	130	County Boundary
5	Combadello	132	Wongabindie
6	Telleraga	133	Rimbanda
7	Poison Gate	134	Mount Jerrybang
8	Moomin	135	Alice Downs
9	Bronte	136	Tyrone
10	Baroona	137	Keams
11	Gingham	138	Chinaman's Lane
14	Curragundi	139	Boo Boo
15	Morialta	140	Terrergee
17	Cleveland	141	Dixie
18	Barwon River	142	Spooners Gap
19	Presbury	144	Tulgai
20	Galtymore	145	Rosehill
21	Kelvington	146	Kanimbla
22	Dindierna	147	Glenbranter
23	Daydawn	148	Sunbury
24	Sandholes	149	Talga Lane
25	Caloona	150	Prairie
26	Plantation	151	Burlings
27	Hawthorne	152	Golonga
28	Murki	153	Calimpa
29	Welbondonga	154	Roydon
30	Boree	155	Edendale
31	Tyrell	156	Hillstead
32	Glendello Lane	157	Euraba
33	Retreat	158	Holcombes
34	Clarendon	159	Bywanna
35	Coombah	160	Karingal
36	Pimpampa	161	Marlow
38	Meroe	162	Toenda Bus
39	Lynden	164	Dorans
40	Lowlands	166	Stuartville
41	Eastwood	167	Corliss
42	Glencoe	168	Kyona
43	Te Mona	169	Lowreys
44	Millewa	170	Eathers
45	Bregeen Crossing	171	Wilgaroi
46	Refuge	172	Penneys
47	Gundare	173	Stonnington
48	Minnaminane	174	O Neills
49	Tillaloo	175	The Rocks
50	Yarrawa	176	Newport

51 52	Marakai Koramba	177 178	Milo Murrays	126 127	Buckie	250 300	Bendygleet West Beela
53	Boomi River Road	179	Yarramin	127			
54	Heminford	180	Sadowa	Private Access Roads			ls
56	Wandoona	181	Morrabool	Road		Road	
57	Taroo	182	Gum Flat	Number	Road Name	Number	Road Name
58	Mollandree	183	Romaka	13101	Wallambadah Lane	17004	Bundaleer Lane
59	Ulinga	184	Borlands	10001	Troy Lane	17005	Sunlong Crescent
60	Keytah	185	Lairdoo	16001	Kentucky Lane		Johnos Lane
61	Boyanga	186	Wilga Downs		Lilydale Lane		Swappa Lane
62	Hadleigh Park	187	Palarang	17003	Alamay Lane	50703	Yeos Lane
63	San Juan	189	Hohns		Regiona	1 Roads	
64	Kluang	190	Manamoi	Road	8		
65	Curraweena	191	Irragappa Forrest	Number	Road Name		
66 67	Byra Florida	192 193	Tononga Menadool				
68	Kooroogamma	193	Gilbunna	KK 232	Boonangar		
69	Koree	195	Strangford		ID ABER, General M		
70	Deeni	196	Wallanol		100,21 Auburn Street,	Moree N	NSW 2400, tel.: (02)
72	Barrakee	197	(and o	6757 32	22.		[5428]
74	Cowmerton	198	Popinguy				
75	Brynaman	199	Kalua		PARRAMATTA (CITY CO	DUNCIL
76	Coocalla	200	Gwydirfield		Local Government		
77	Homedale	201	Berrica	Land			
78	Wayhome	202	Lowes		Acquisition (Just Term	•	
80	Dunbar Plains	203	Wongah		Notice of Compulsory	Acquisi	tion of Land
81	Weetabella	204	Wilsons	PARRA]	MATTA CITY COUN	CIL decla	res with the approval
82	Narba	205	Backspear		Excellency the Gover		
83	Chantress	206	Glenwood		dule 1 below, excludi		
84 85	Kildonan Glen Prairie	207 208	Camurra Lane Avondale		e 2 below and exclud		
86	Kelso	208	Kioma		s in the lands are acq		
87	KCISO	211	Oaklands		dance with the provis		
88		212	White		ms Compensation) Ac		
89		213	Oakhurst	Civic Pl	ace Project under the	Local Go	overnment Act 1993.
90		214	Karuah	Dated	d this 25th day of Aug	ust 2010	
91		215	Success Park			1	ROBERT LANG,
92	Mallee	216	Barton Plains				General Manager
93	Keith Smith Place	217	Strathmore				General Manager
94	Boobialla	218	Trenayr		Cahad	ulo 1	
95	Maddens Road	219	Cheecum		Sched		
96	Windmill	220	Woodpark		Lot 3 DP		
97	Top Box	221	Drive Inn		Lot 3 DP		
98 99	Cowell Lagoon Tarrawingee	222 223	Narweena Lockhart		Lot 4 DP	211992	
100	Tranquility	223	Oaklea				
101	Terry Hie Hie	225	Glen Park		Sched	ule 2	
102	Dolgelly	226	Kelvin		DP 221128 - Registrat		
103	Nine Mile	227	Kerri Berri		2, Ground Floor, 20		
105	Mosquito Creek	228	Tareelaroi Weir		in Saif and Jue Kim (Tenants i	n Common in Equal
107	Grattai	231	Myola	Shares)	– 3 years		
108	Burrington	232	Bundy	Lot 3	3 DP 221128 - Regist	tration N	umber AC691309 -
110	Berrigal Creek	235	Tucka Tucka		f First Floor, 20-22		
111	Mellburra	236	Talloom		an Taxation Account		
113	Gravesend	237	Bogamildi		oans Pty Ltd, Meritan	Pty Ltd (Tenants in Common
114	Willaroo	238	Stanester	in Equal	Shares) – 3 years		
115	Adavale	239	Gillbrook	Lot 3	3 DP 221128 – Not R	egistered	- Lease of Ground
116	Terewah	240	Waverley		0-22 Darcy Street, Par		
117	Weir	242	Trefusis Tapacett		u, Sun Lian Tjin and		
118 119	Tullaboobera Bendygleet	243 244	Tapscott Stockmans	Commo	n in Equal Shares) – 3	years an	d 3 months
120	Rosedale	244	Dunmovin	Lot 4	DP211992 – Not Re	gistered	 Lease of Level 1,
121	Letter Box	245	Bundaloey		y Street Parramatta, to		
123	Limebon	247	Ahwahnee Lane		1 DP211992 – Regist		-
124	Coolanga	248	Victory Lane		nd Floor, 26 Darcy St		
125	Milroy	249	Evergreen		y - 10 years, 3 months		
	•			•	•		•

Lot 3 DP211992 – Not Registered – Lease of Ground Floor, 24 Darcy Street, Parramatta, to Mike Bek – 5 years

Right of Drainage created by Book 540 No. 501 affecting Lot 3 DP221128

Right of Drainage created by Book 540 No. 501 affecting Lot 3 DP211992

Right of Drainage created by Book 540 No. 501 affecting Lot 4 DP211992 [5429]

TAMWORTH REGIONAL COUNCIL

NOTICE is hereby given that Tamworth Regional Council, has named the road in principle, the Street name "JACK SMYTH DRIVE", between the New England Highway and western boundary of Lot 3, DP 1092556. GLEN INGLIS, General Manager, Tamworth Regional Council, 437 Peel Street, Tamworth NSW 2340.

TWEED SHIRE COUNCIL

Roads Act 1993

Naming of Public Bridge

NOTICE is hereby given that the Tweed Shire Council, in pursuance of section 162 of the Roads Act 1993, has named the bridge which crosses over Cudgera Creek on the new link road between Seabreeze Boulevard and Macadamia Drive as:

Russ King Bridge.

Authorised by resolution of the Council on 17 August 2010. GENERAL MANAGER, Tweed Shire Council, Civic Centre, Tumbulgum Road, Murwillumbah NSW 2484.

[5431]

TWEED SHIRE COUNCIL

Roads Act 1993

Naming of Public Road

NOTICE is hereby given that the Tweed Shire Council, in pursuance of section 162 of the Roads Act 1993, has named the road that runs from Seabreeze Boulevarde to Macadamia Drive, Pottsville as:

Tom Merchant Drive.

Authorised by resolution of the Council on 17 August 2010. GENERAL MANAGER, Tweed Shire Council, Civic Centre, Tumbulgum Road, Murwillumbah NSW 2484.

[5432]

TWEED SHIRE COUNCIL

Roads Act 1993

Naming of Public Road

NOTICE is hereby given that the Tweed Shire Council, in pursuance of section 162 of the Roads Act 1993, has named the road that runs off Lone Pine Road, approximately 1km north from the intersection of Commissioners Creek Road at Doon Doon as:

Jacana Lane.

Authorised by resolution of the Council on 17 August 2010. GENERAL MANAGER, Tweed Shire Council, Civic Centre, Tumbulgum Road, Murwillumbah NSW 2484.

[5433]

WAKOOL SHIRE COUNCIL

Local Government Act 1993

Land Acquistion (Just Terms Compensation) Act 1991 Notice of Compulsory Acquistion of Land

WAKOOL SHIRE COUNCIL declares with the approval of Her Excellency the Governor, that the lands described in the schedule below, excluding any mines or deposits of minerals in the land, are acquired by compulsory process in accordance with the provisions of the Land Acquisition (Just Terms Compensation) Act 1991, for the purposes of an industrial estate and resale. Dated at Moulamein, this 18th day of August 2010. CHRIS CHAPMAN, General Manager, Private Bag 40, Moulamein NSW 2733.

SCHEDULE

Lot 139 in DP 1103606 and Lot 140 in DP 1103606.

[5434]

ESTATE NOTICES

NOTICE of intended distribution of estate. – Any person having any claim upon the estate of STANLEY GEORGE PATTINGALE, late of Bexley North, in the State of New South Wales, who died on 3 July 2010, must send particulars of the claim to the legal respresentative for the estate at care of Fordham Lawyers, Solicitors, Highbury, 12 Station Street, West Ryde NSW 2114, within 31 days from publication of this notice. After that time the legal representative intends to distribute the property in the estate unless an application or notice of intended application for a family provision order is received by the legal representative. Probate was granted in New South Wales on 17 August 2010. FORDHAM LAWYERS, Solicitors, 12 Station Street, West Ryde NSW 2114 (PO Box 107, West Ryde NSW 1685) (DX 27551, West Ryde), tel.: (02) 9858 1533. [5435]

NOTICE of intended distribution of estate.—Any person having any claim upon the estate of WILLIAM PATRICK BEASHEL, late of Bondi, in the State of New South Wales, pensioner, who died on 7 May 2010, must send particulars of their claim to the executor, Michael John Beashel, c.o. CKB Partners, Lawyers and Consultants, Level 8, 50 Park Street, Sydney NSW 2000, within one (1) calendar month from publication of this notice. After that time the executor may distribute the assets of the estate having regard only to the claims of which at the time of distribution he has notice. Probate was granted in New South Wales on 12 August 2010. CKB PARTNERS, Lawyers and Consultants, Level 8, 50 Park Street, Sydney NSW 2000 (DX 604, Sydney), tel.: (02) 9262 7811.

COMPANY NOTICES

NOTICE of voluntary liquidation – Corporations Act 2001, Section 491 (2) – LITTLE VALE PTY LIMITED (in liquidation), ACN 000 558 707. – Notice is hereby given that at a general meeting of the members of the company held on 23 May 2010, it was resolved that the company be wound up voluntarily and that, Simon Lanham of SWL Chartered Accountants Unit 1, 212 Auburn Street, Goulburn NSW 2580, be appointed as liquidator for the purpose of the winding up. Dated 19 August 2010. SIMON WILLIAM LANHAM, Liquidator, c.o. SWL Chartered Accountants, PO Box 994, Goulburn NSW 2580, tel.: 4822 8880.

NOTICE of voluntary liquidation – Corporations Act 2001, Section 491 (2) – PATRULIAN PTY LIMITED (in liquidation), ACN 001 051 814. – Notice is hereby given that at a general meeting of the members of the company held on 23 May 2010, it was resolved that the company be wound up voluntarily and that Simon Lanham of SWL Chartered Accountants, Unit 1, 212 Auburn Street, Goulburn NSW 2580, be appointed as liquidator for the purpose of the winding up. Dated 19 August 2010. SIMON WILLIAM LANHAM, Liquidator, c.o. SWL Chartered Accountants, PO Box 994, Goulburn NSW 2580, tel.: 4822 8880.

NOTICE of appointment as Liquidator – HOPE FAITH & LOVE HOUSING CO-OPERATIVE LIMITED. – Take Notice that following upon the giving by the Registrar of a certificate under sec 324 of the Co-operatives Act 1992 in relation to the abovementioned co-operative, the undersigned was on 25 May 2010 appointed as the liquidator of the co-operative under sec 324 of the Co-operatives Act. Date: 3 June 2010. PAUL JAMES CAMPION, 10 Bank Street, Wellington NSW 2820. [5439]

NOTICE of final general meeting. — KYBUNGA PTY LIMITED, ACN 001 413 958 (in voluntary liquidation). — In accordance with section 509 of the Corporations Act notice is hereby given, that a final general meeting of the abovenamed company will be held at 2/131 Clarence Street, Sydney, NSW, on 29 September 2010 at 10:00 a.m., for the purpose of having laid before it by the liquidator an account showing how the winding up has been conducted and the manner in which the assets of the company have been distributed and a hearing of an explanation of the account by the liquidator and to authorize the Liquidator to destroy all books and records of the Company on completion of all duties. Dated 25 August 2010. F. MACDONALD, Liquidator, c.o. K. B. Raymond & Co., Level 2, 131 Clarence Street, Sydney NSW 2000 (GPO Box 4684, Sydney NSW 2001), tel.: (02) 9299 6521.

[5440]

GWYDIR SHIRE COUNCIL

Local Government Act 1993

Sale of Land for Overdue Rates

NOTICE is hereby given to the persons named hereunder that the Council of Gwydir has resolved in pursuance of section 713 of the Local Government Act 1993 to sell the land described hereunder (of which the persons named appear to be the owners or in which they appear to have an interest) and on which the rates stated still remain outstanding as at 13 August 2010.

Owner or persons having an interest in the land	Description of the Land (Lot, Section, Deposit Plan and Street address)	Amount of rates and charges overdue for more than 5 years	Interest accrued on amount in column (c)	Amount of all other rates and charges due and in arrears	Interest accrued on amount in column (e)	Total
<i>(a)</i>	<i>(b)</i>	(c)	(d)	(e)	(f)	(g)
McKEE, Thomas Albert	Lot 3, Section 1, DP 758306, 10-12 Wood Street, Crooble NSW 2400	\$878.18	\$340.54	\$3,151.27	\$803.57	\$5,173.56
TUFAIL, Zac	Lot 5, Section 8, DP 758255, Horton Road, Cobbadah NSW 2347	\$710.40	\$59.59	\$2,857.57	\$728.56	\$4,356.12
EDWARD ST INVESTMENTS PTY	Lot 30, DP 751105, 'Miguy Tennis Club', 30 County Boundary Road, Milguy NSW 2400	\$753.90	\$130.75	\$1,490.96	\$780.54	\$3,156.15
WILSON, Lillian May	Lots 91 and 92, DP 754842, 'PH Hall', Bingara NSW 2404	\$540.92	\$0.00	\$3,410.77	\$866.89	\$4,818.58
DORAN, J. E. and R. P.	Lot 13, Section D, DP 5664, 9 Hill Street, Warialda Rail NSW 2402	\$135.00	\$4.07	\$2,800.58	\$541.54	\$3,481.19
PERRY, R. S. and THOMPSON, S. A.	Lot 25, DP 731038, Hollingsworth PSH, Yallaroi NSW 2408	\$210.14	\$8.74	\$3,542.54	\$735.43	\$4,496.85
HAGAR HOLDINGS	Lot 88, DP 44042, 'Towarra', 1163 Towarra Road, Bingara NSW 2404	\$0.00	\$0.00	\$2,393.46	\$605.02	\$2,998.48
AHO, Latu Caveat by Finance Information Centre Pty Ltd	Lot 17, DP 731038, Hollingsworth PSH, Yallaroi NSW 2408	\$779.63	\$60.99	\$3,739.21	\$1,180.96	\$5,760.79
CURTIS, Bruce Graeme	Lots 12 and 13, Section 47, DP 759052, 72 Geddes Street, Warialda NSW 2404	\$1,060.10	\$87.82	\$4,951.19	\$1,611.62	\$7,710.73
HAGAR HOLDINGS	Lot 1, DP 754831, 'Towarra', 1163 Towarra Road, Bingara NSW 2404	\$0.00	\$0.00	\$5,017.94	\$1,260.06	\$6,278.00
ANDREWS, Cecil Alex	Lot 32, DP 17921, 10 David Street, North Star NSW 2408	\$440.09	\$31.18	\$5,405.01	\$1,486.09	\$7,362.37
EVANS, D. F.	Lot 32, DP 754849, 'Coleen', 631 Glenelg Road, Bundarra NSW 2359	\$4,999.98	\$2,382.48	\$8,410.52	\$4,597.40	\$20,390.38

In default of payment to the Council of the amount stated in column (g) above and any other rates (including extra charges) becoming due and payable after publication of this notice or any arrangement satisfactory to the Council for payment of all such rates being entered into by the rateable person before the time fixed for the sale, the said land will be offered for sale by public auction by H Roy Miller of Bingara at Gwydir Shire Council Chambers, Maitland Street, Bingara on Saturday, 11 December 2010, commencing at 10.00 a.m. MAX EASTCOTT, General Manager, Gwydir Shire Council, Locked Bag 5, Bingara NSW 2404.

WENTWORTH SHIRE COUNCIL

Road Naming

NOTICE is hereby given that Wentworth Shire Council in pursuance of section 162 of the Roads Act 1993 and the Roads Regulation 2008 has named the roads hereunder following notification and advertising.

Suburb	Current Name	From	То	Proposed Name
Gol Gol	Gol Gol North Road	Northern 'T' Intersection	East to West	Drovers Drive
Coomealla	Citrus Drive	Citrus Drive	Western End	Grazies Grove

Authorised by resolution of Council on July 21st 2010. Peter Kozlowski, General Manager, Wentworth Shire Council, Adelaide Street, WENTWORTH NSW 2680.

[5442]