

Government Gazette

OF THE STATE OF NEW SOUTH WALES

Number 117 Friday, 24 September 2010

Published under authority by Government Advertising

LEGISLATION

Online notification of the making of statutory instruments

Week beginning 13 September 2010

THE following instruments were officially notified on the NSW legislation website (www.legislation.nsw.gov.au) on the dates indicated:

Proclamations commencing Acts

<u>Crimes (Sentencing Legislation) Amendment (Intensive Correction Orders) Act 2010 No. 48</u> (2010-532) – published LW 17 September 2010

National Parks and Wildlife Amendment (Visitors and Tourists) Act 2010 No. 41 (2010-533) – published LW 17 September 2010

Regulations and other statutory instruments

<u>Crimes (Sentencing Procedure) Amendment (Transitional) Regulation 2010</u> (2010-534) – published LW 17 September 2010

Occupational Health and Safety Amendment (Penalty Notice Offences) Regulation 2010 (2010-535) – published LW 17 September 2010

Environmental Planning Instruments

Greater Taree Local Environmental Plan 2010 (Amendment No. 2) (2010-536) –

published LW 17 September 2010

Gunnedah Local Environmental Plan 1998 (Amendment No. 19) (2010-537) -

published LW 17 September 2010

<u>Hawkesbury Local Environmental Plan 1989 (Amendment No. 157)</u> (2010-538) –

published LW 17 September 2010

Maitland Local Environmental Plan 1993 (Amendment No. 106) (2010-539) -

published LW 17 September 2010

Assents to Acts

ACTS OF PARLIAMENT ASSENTED TO

Legislative Assembly Office, Sydney, 15 September 2010

IT is hereby notified, for general information, that Her Excellency the Governor has, in the name and on behalf of Her Majesty, this day assented to the undermentioned Acts passed by the Legislative Assembly and Legislative Council of New South Wales in Parliament assembled, viz.:

Act No. 66 2010 – An Act to amend the Adoption Act 2000 to enable couples of the same sex to adopt children and to make related amendments to the Anti-Discrimination Act 1977 and certain other legislation. [Adoption Amendment (Same Sex Couples) Bill]

Act No. 67 2010 – An Act to amend the Children and Young Persons (Care and Protection) Act 1998 to make further provision with respect to the regulation of children's services, and to make consequential amendments to other legislation. [Children and Young Persons (Care and Protection) Amendment (Children's Services) Bill]

RUSSELL D. GROVE, PSM, Clerk of the Legislative Assembly

Orders



New South Wales

Environmental Planning and Assessment (Burwood Town Centre Planning Panel) Amendment Order 2010

under the

Environmental Planning and Assessment Act 1979

I, the Minister for Planning, in pursuance of sections 118 and 118AA of the *Environmental Planning and Assessment Act 1979*, make the following Order. Dated, this 17th day of September 2010.

TONY KELLY, M.L.C., Minister for Planning

Explanatory note

The object of this Order is to abolish the Burwood Town Centre Planning Panel and to repeal the Order that established that Panel.

This Order is made under sections 118 and 118AA of the *Environmental Planning and Assessment Act 1979* and section 43 (2) of the *Interpretation Act 1987*.

s2010-268-30.d04 Page 1

Clause 1

Environmental Planning and Assessment (Burwood Town Centre Planning Panel) Amendment Order 2010

Environmental Planning and Assessment (Burwood Town Centre Planning Panel) Amendment Order 2010

under the

Environmental Planning and Assessment Act 1979

1 Name of Order

This Order is the Environmental Planning and Assessment (Burwood Town Centre Planning Panel) Amendment Order 2010.

2 Commencement

This Order commences on 30 September 2010 and is required to be published on the NSW legislation website.

3 Definition

In this Order:

the Act means the Environmental Planning and Assessment Act 1979.

4 Amendment of Schedule 5B to the Act to abolish Burwood Town Centre Planning Panel

Part 1 of Schedule 5B to the Act is amended by omitting "Burwood Town Centre Planning Panel".

5 Repeal of Order establishing Burwood Town Centre Planning Panel

The Environmental Planning and Assessment (Burwood Town Centre Planning Panel) Order 2007 is repealed.

Other Legislation



Notice of Final Determination

under the

Threatened Species Conservation Act 1995

The Scientific Committee established under the *Threatened Species Conservation Act 1995* has made a final determination to insert the following species as a vulnerable species under that Act and, accordingly, Schedule 2 to that Act is amended by inserting in Part 1 in alphabetical order under the heading "Poaceae" (under the heading "Plants"):

Paspalidium grandispiculatum B.K Simon

This Notice commences on the day on which it is published in the Gazette. Dated, this 8th day of September 2010.

Dr Richard Major Chairperson of the Scientific Committee

Copies of final determination and reasons

Copies of the final determinations and the reasons for them are available to members of the public (free of charge) as follows:

- (a) on the Internet at www.environment.nsw.gov.au,
- (b) by contacting the Scientific Committee Unit, by post C/- Department of Environment, Climate Change and Water, PO Box 1967, Hurstville BC 1481, by telephone (02) 9585 6940 or by facsimile (02) 9585 6989,
- (c) in person at the Department of Environment, Climate Change and Water Information Centre, Level 14, 59–61 Goulburn Street, Sydney.

s2010-315-25.d04 Page 1



under the

Threatened Species Conservation Act 1995

The Scientific Committee established under the *Threatened Species Conservation Act 1995* has made a final determination to insert the following ecological communities as critically endangered ecological communities under that Act and, accordingly, Schedule 1A to that Act is amending by inserting in Part 2 in alphabetical order:

Mallee and Mallee-Broombush dominated woodland and shrubland, lacking *Triodia*, in the NSW South Western Slopes Bioregion (as described in the final determination of the Scientific Committee to list the ecological community)

Marsh Club-rush Sedgeland in the Darling Riverine Plains Bioregion (as described in the final determination of the Scientific Committee to list the ecological community)

Porcupine Grass – Red Mallee – Gum Coolabah hummock grassland/low sparse woodland in the Broken Hill Complex Bioregion (as described in the final determination of the Scientific Committee to list the ecological community)

This Notice commences on the day on which it is published in the Gazette. Dated, this 8th day of September 2010.

Dr Richard Major Chairperson of the Scientific Committee

Copies of final determination and reasons

Copies of the final determinations and the reasons for them are available to members of the public (free of charge) as follows:

(a) on the Internet at www.environment.nsw.gov.au,

s2010-339-25.d05 Page 1

	c			
Notice	of Fina	al Dete	rmina	ıti∩n

- (b) by contacting the Scientific Committee Unit, by post C/- Department of Environment, Climate Change and Water, PO Box 1967, Hurstville BC 1481, by telephone (02) 9585 6940 or by facsimile (02) 9585 6989,
- (c) in person at the Department of Environment, Climate Change and Water Information Centre, Level 14, 59–61 Goulburn Street, Sydney.

FINAL DETERMINATION

THE Scientific Committee, established by the Threatened Species Conservation Act has made a Final Determination to list the Mallee and Mallee-Broombush dominated woodland and shrubland, lacking *Triodia*, in the NSW South Western Slopes Bioregion, as a CRITICALLY ENDANGERED ECOLOGICAL COMMUNITY in Part 2 of Schedule 1A of the Act. Listing of Critically Endangered Ecological Communities is provided for by Part 2 of the Act.

The Scientific Committee has found that:

- 1. Mallee and Mallee-Broombush dominated woodland and shrubland, lacking *Triodia*, in the NSW South Western Slopes Bioregion is the name given to the ecological community characterised by the species assemblage listed in paragraphs 2 and 5. In NSW all sites are within the NSW South Western Slopes Bioregion (*sensu* Thackway and Creswell 1995).
- 2. Mallee and Mallee-Broombush dominated woodland and shrubland, lacking *Triodia*, in the NSW South Western Slopes Bioregion is characterised by the following assemblage of species:

Acacia hakeoidesAcacia difformisAcacia doratoxylonAcacia havilandiorumAcacia homalophyllaAcacia implexaAcacia lineataAcacia oswaldiiAcacia paradoxaAcacia rhigiophyllaAcacia rigensAcacia tetragonophylla

Acacia trineura Alectryon oleifolius subsp. canescens Atriplex semibaccata Atriplex spinibractea

Atriplex semibaccata Atriplex spinibractea
Austrodanthonia setacea Austrostipa densiflora

Austrostipa elegantissima Austrostipa scabra subsp. falcata

Austrostipa scabra subsp. scabra Austrostipa verticillata
Baeckea crassifolia Bertya cunninghamii

Brachychiton populneus subsp. trilobus
Bulbine semibarbata
Callitris glaucophylla
Calotis cuneifolia
Cassinia laevis
Casuarina cristata
Cheilanthes austrotenuifolia

Bracteantha viscosa
Calocephalus sonderi
Callitris endlicheri
Calotis lappulacea
Cassytha melantha
Chamaesyce drummondii
Cheilanthes sieberi subsp. sieberi

Chenopodium pumilio Joycea pallida Chloris truncata Daucus glochidiatus

Daviesia genistifolia Dianella revoluta var. revoluta

Dodonaea viscosa subsp. cuneata Elymus scaber

Einadia hastata Einadia nutans subsp. nutans Einadia polygonoides Enchylaena tomentosa

Enteropogon acicularis

Enterophila deserti

Eramophila struttii

Eramophila struttii

Eramophila struttii

Eramophila struttii

Eremophila sturtiiEucalyptus albensEucalyptus behrianaEucalyptus dumosaEucalyptus microcarpaEucalyptus polybracteaEucalyptus sideroxylon subsp. sideroxylonEucalyptus socialis

Eucalyptus viridisEutaxia diffusaExocarpos cupressiformisLachnagrostis filiformisLeptospermum sp.Maireana aphyllaMaireana enchylaenoidesMaireana microphyllaMelaleuca lanceolata subsp. lanceolataMelaleuca uncinata

Myoporum montanum
Oxalis perennans
Ozothamnus tuckeri
Phebalium glandulosum subsp. glandulosum
Phebalium glandulosum subsp. glandulosum
Phebalium glandulosum subsp. glandulosum

Phebalium glandulosum subsp. glandulosum
Portulaca oleracea
Pycnosorus thompsonianus

Pittosporum angustifolium
Prostanthera aspalathoides
Rhagodia spinescens

Rumex brownii Salsola kali

Santalum acuminatum Sclerolaena muricata var. muricata

Senna form taxon 'zygophylla' Sida corrugata
Thyridolepis mitchelliana Vittadinia cuneata
Vittadinia pterochaeta Wahlenbergia communis
Xerochrysum viscosum Zygophyllum glaucum

3. The total species list of the community is larger than that given above, with many species present in only one or two sites or in low abundance. The species composition of a site will be influenced by the size of the site, recent rainfall or drought condition and by its disturbance (including fire) history. The number of species, and the above-ground relative abundance of species, will change with time since fire, and may also change in response to changes in fire regime

(including changes in fire frequency). At any one time, above ground individuals of some species may be absent, but the species may be represented below ground in the soil seed banks or as dormant structures such as bulbs, corms, rhizomes, rootstocks or lignotubers. The list of species given above is of vascular plant species, the community also includes micro-organisms, fungi, cryptogamic plants and a diverse fauna, both vertebrate and invertebrate. These components of the community are poorly documented.

- 4. Mallee and Mallee-Broombush dominated woodland and shrubland, lacking Triodia, in the NSW South Western Slopes Bioregion varies in structure from tall mallee woodland with an open to mid-dense shrub layer and ground cover (sparseness perhaps an artifact of grazing history), to open or very dense mallee shrubland, with or without Broombush. Mallee and Mallee-Broombush dominated woodland and shrubland, lacking *Triodia*, in the NSW South Western Slopes Bioregion varies between sites in the assemblage of species dominating the canopy layer. Three variants have been described (Benson 2008) as distinct communities, based largely on canopy composition and their tendency to occur on somewhat different landforms. These are 'ID 355: Bull Mallee - White Mallee tall mallee woodland on red sandy loam soils in the central western slopes of NSW'; 'ID 177: Blue Mallee - Bull Mallee -Green Mallee very tall mallee shrubland of the West Wyalong region, NSW South Western Slopes Bioregion', and 'ID 178: Broombush – Green Mallee – Blue Mallee very tall shrubland on stony rises in the NSW South Western Slopes Bioregion'. Benson noted however that these units do intergrade. Other data (D. Johnson 2004; S. Lewer 1998 data in litt.) suggests that the floristic composition of shrub layer and ground cover varies widely within, and overlaps between, the variants. Variability in the density and floristic composition of the shrub and ground layers may be partly a consequence of grazing history. The three Benson (2008) communities are all here regarded as variants included within, and as together comprising, Mallee and Mallee-Broombush dominated woodland and shrubland, lacking Triodia, in the NSW South Western Slopes Bioregion.
- 5. Mallee and Mallee-Broombush dominated woodland and shrubland, lacking *Triodia*, in the NSW South Western Slopes Bioregion typically has a canopy layer co-dominated by the mallee eucalypts *Eucalyptus behriana* (Bull Mallee) and *E. dumosa* (White Mallee), with either (on flat land) *E. socialis* (Red Mallee) or (on low rises) *E. polybractea* (Blue Mallee) and *E. viridis* (Green Mallee). More rarely, on higher rocky rises, the dominant species may be *E. polybractea* and either *E. viridis* or *E. dwyeri* with a tall shrub layer of *Melaleuca uncinata* (Broombush). Additional conspicuous tree species may include *E. dwyeri* (Dwyer's Red Gum), *Casuarina cristata* (Belah), *Callistris glaucophylla* (White Cypress Pine), and *Callitris endlicheri* (Black Cypress Pine). The shrub layer may vary strongly from site to site but typically includes *Acacia* species such as *A. hakeoides* (Hakea Wattle), *A. havilandiorum* (Havilands Wattle), *A. rhigiophylla* (Dagger-leaf Wattle), *A. rigens* (Nealie), *A. tetragonophylla* (Dead Finish) and *A. homalophylla* (Yarran); *Eremophila* species such as *E. deserti* (Turkeybush), *E. longifolia* (Berrigan, Emu Bush) and *E. sturtii* (Narrow-leaf Emu-bush, Turpentine Bush); *Melaleuca uncinata* (Broombush); *Alectryon oleifolius* subsp. *canescens* (Western Rosewood); *Dodonaea viscosa* subsp. *cuneata* (Wedge-leaf Hopbush); and *Myoporum montanum* (Western Boobialla). Ground cover is variable but includes daisies, small chenopods, *Sida corrugata*, *Cheilanthes* spp. (Rock Ferns) and a variety of other forb and grass species.
- 6. Mallee and Mallee-Broombush dominated woodland and shrubland, lacking *Triodia*, in the NSW South Western Slopes Bioregion may intergrade to a limited extent with the adjacent communities Inland Grey Box White Cypress Pine woodland (ID 80 of Benson 2008), Belah Woodlands (ID 55), Yarran Tall Shrubland (ID 77), Dwyers Red Gum –Black Cypress Pine mallee (ID 186), Mugga Ironbark Inland Grey Box (ID 127), and may occur near Green Mallee Black Cypress Pine mallee woodland (ID 256).
- 7. Parts of Mallee and Mallee-Broombush dominated woodland and shrubland, lacking *Triodia*, in the NSW South Western Slopes Bioregion (the Bull Mallee White Mallee variant) have been included in the Red Mallee Complex in Mid-Lachlan Regional Vegetation Committee (1999), and some remnants of it around West Wyalong were included as a component of map unit P1 by Sivertsen and Metcalfe (1995). Some other occurrences, of the Blue Mallee Bull Mallee Green Mallee variant, were partly mapped as a component of map unit H2 by Sivertsen and Metcalfe (1995). Benson (2008, *sub* ID 177) lists numerous other references.
- 8. Some other vegetation types occurring in the South Western Slopes Bioregion (sensu Thackway and Creswell 1995) contain mallee eucalypts, but are not considered to be part of Mallee and Mallee-Broombush dominated woodland and shrubland, lacking Triodia, in the NSW South Western Slopes Bioregion. These excluded vegetation types are those described by Benson (2008) as: 'ID 243: Mugga Ironbark - White Cypress Pine woodland on low rises mainly in the Cobar Peneplain Bioregion', in which White Mallee (Eucalyptus dumosa) and the mallee form of Dwyers Red Gum (E. dwyeri) are only a minor element; 'ID 217: Mugga Ironbark – Inland Grey Box – cypress pine tall woodland on footslopes of low hills in the NSW South Western Slopes Bioregion', in which Green Mallee (Eucalyptus viridis) and the mallee form of Dwyers Red Gum (E. dwyeri) are only a minor element; 'ID 173: Sandplain mallee of central NSW', which occurs on sandy soils and has Porcupine Grass (Triodia scariosa) in the ground layer; 'ID 193: Red Mallee - White Mallee extremely tall "tree mallee" on silty-loam-clay soils of central South Western NSW' in which Red Mallee (Eucalyptus socialis) is a major element and in which Bimbil Box (Eucalyptus populnea subsp. bimbil) and E. intertexta (Gum Coolibah) often occur; 'ID 186: Dwyers Red Gum – Black Cypress Pine – Currawang shrubby low woodland on rocky hills mainly in the NSW South Western Slopes Bioregion', in which Dwyers Red Gum (Eucalyptus dwyeri) and Black Cypress Pine (Callitris endlicheri) are co-dominant; and 'ID 176: Green Mallee – White Cypress Pine very tall mallee woodland on gravel rises mainly in the Cobar Peneplain Bioregion'. Benson (2008) also refers to 'ID 256: Green Mallee woodland on rises in sandstone forests of the southern Brigalow Belt South Bioregion' as occurring in the northern part of the NSW South Western Slopes Bioregion, but has subsequently advised (J. Benson pers. comm. Nov. 2009) that this reference is erroneous; the community in any case can be differentiated from Mallee

- and Mallee-Broombush dominated woodland and shrubland, lacking *Triodia*, in the NSW South Western Slopes Bioregion by the lack of mallee eucalypts other than Green Mallee (*Eucalyptus viridis*), the sandstone substrates, and a different suite of shrubs.
- 9. Mallee and Mallee-Broombush dominated woodland and shrubland, lacking *Triodia*, in the NSW South Western Slopes Bioregion mainly occurs on red loamy soils. The variant of the community dominated by Bull Mallee and White Mallee tends to occur on plains to the east and north of West Wyalong, on red earths including the aeolian soil known as parna. The variant dominated by Blue Mallee Bull Mallee Green Mallee tends to occur on low hills and rises in sandy loam soils over substrates including gravel ferricrete (ironstone) and mixed sedimentary, metamorphic and granitic substrates (Benson 2008). The third variant, Broombush Green Mallee Blue Mallee, occurs in loamy sands on rocky rises of sandstone and other sedimentary rock types, mainly to the south-west of West Wyalong (e.g. Buddigower Nature Reserve, The Charcoal Tank Nature Reserve).
- 10. Mallee and Mallee-Broombush dominated woodland and shrubland, lacking *Triodia*, in the NSW South Western Slopes Bioregion has been recorded from the local government areas of Bland and Temora, within the NSW South Western Slopes Bioregion (*sensu* Thackway and Creswell 1995), but may occur elsewhere in the Bioregion.
- 11. Mallee and Mallee-Broombush dominated woodland and shrubland, lacking *Triodia*, in the NSW South Western Slopes Bioregion occurs mainly on private lands and roadside easements, and is poorly represented in conservation reserves. The Bull Mallee White Mallee variant (ID 355 of Benson 2008) is not represented in any reserves. The Blue Mallee Bull Mallee Green Mallee variant (ID 177) occurs (Benson 2008) in Buddigower Nature Reserve and in Blue Mallee Forest Reserve. A stand of Blue Mallee in Big Bush Nature Reserve (Fleetwood 1987) has been tentatively assigned to this variant (Benson 2008), although J. Brickhill (*in litt.* 2008) does not consider that it has the characteristics of either ID 177 or 178. The Broombush Green Mallee Blue Mallee variant (ID 178) is recorded (Benson 2008) for Buddigower Nature Reserve, Blue Mallee Forest Reserve, and The Charcoal Tank Nature Reserve.
- Mallee and Mallee-Broombush dominated woodland and shrubland, lacking Triodia, in the NSW South Western Slopes Bioregion has a very highly restricted distribution, with known occurrences falling with a region of less than 4000 km² bounded by Lake Cowal Temora Ardlethan Ungarie. Estimation of the extent of occurrence within this region is difficult due to the lack of detailed mapping, but is probably of the order of 1 200 km². An area of occupancy estimate of between 1 630 ha and 2970 ha, with a best estimate of 2 300 ha, can be derived from Benson's (2008) figures for current extent (comprising 100 ha +/- 10% of ID 355, 2 000 ha +/- 30% of ID 177, and 200 ha +/- 30% of ID 178). Using IUCN (2008) guidelines for calculating area of occupancy for species via a 2 x 2 km grid, this would imply a highly restricted AOO of less than 500 km². Benson (2008) estimates the decline since settlement of ID 355 as more than 70% from a pre-European extent of 2 000 ha +/- 10%, the decline of ID 177 as more than 70% from a pre-European extent of 15 000 ha +/- 30%, and the decline of ID 178 as 75% from a pre-European extent of 800 ha +/- 30%.
- 13. Mallee and Mallee-Broombush dominated woodland and shrubland, lacking *Triodia*, in the NSW South Western Slopes Bioregion provides habitat for the following species listed under the Threatened Species Conservation Act 1995: Bush Stone-curlew (*Burhinus grallarius*) Endangered; Malleefowl (*Leipoa ocellata*) Endangered; Gilbert's Whistler (*Pachycephala inornata*) Vulnerable; Shy Heathwren (*Hylacola cauta*) Vulnerable; Southern Scrubrobin (*Drymodes brunneopygia*) Vulnerable; and the herb Spiny Peppercress (*Lepidium aschersonii*) Vulnerable. The Malleefowl is also listed as Vulnerable under the Commonwealth Environment Protection and Biodiversity Conservation Act 1999. Brickhill (*in litt.* 2008) reports that malleefowl have seriously declined in the variant of the community dominated by Broombush Green Mallee Blue Mallee, and relates reports from birdwatchers and bird-banders that the Shy Heathwren and Southern Scrub-robin are also in serious decline in the occurrence of this community in The Charcoal Tank Nature Reserve.
- 14. Current or potential threats to the Mallee and Mallee-Broombush dominated woodland and shrubland, lacking *Triodia*, in the NSW South Western Slopes Bioregion community include (Benson 2008; D. Johnston *in litt*. 2008; J. Brickhill *in litt*. 2008): clearing of remnants for agriculture and road and easement works, inappropriate fire regimes, deterioration of genetic health and loss of ecosystem function due to small patch size, weed invasion, grazing and browsing by domestic and feral herbivores, and (in the Broombush Green Mallee Blue Mallee variant) potential over-harvesting for eucalyptus oil production and cut broombush. D. Johnston (*in litt*. 2008) identifies additional threats at one roadside site, and potentially applying at others, as including rubbish dumping, firewood collection, changes in grazing management, continuous grazing, and herbicide spraying.

Past clearing activities have severely fragmented the community, creating patches with large edge-to-area ratios and reducing movement of animals and plant pollen and propagules. Fire regime (frequency, intensity and seasonality) may have profound effects on mallee vegetation types, and particular sequences of fire and subsequent wet or dry seasons may drive structure and floristics of mallee assemblages in very different and long-lasting directions (Bradstock 1989; Noble 1989; Wellington 1989; Cohn and Bradstock 2000). High fire frequency is likely to eliminate resprouting canopy species, exhausting their lignotubers; conversely, absence of fire may exhaust the long-lived soil seed bank of shrub and ground-cover species. 'High frequency fire resulting in the disruption of life cycle processes in plants and animals and loss of vegetation structure and composition' is listed as a Key Threatening Process under the Threatened Species Conservation Act 1995

Weed invasion may constitute a threat to the persistence of constituent species of the Mallee and Mallee-Broombush dominated woodland and shrubland, lacking *Triodia*, in the NSW South Western Slopes Bioregion community, and/or to elements of its ecological function. Benson (2008) reports low weed presence in the variant dominated

by Blue Mallee – Bull Mallee – Green Mallee, which occurs on higher ground, although D. Johnston (in litt. 2008) reports occurrence, at one site of this variant, of a low incidence of the introduced annual grasses Aira caryophylla (Silvery Hairgrass), Vulpia muralis (Rats-tail Fescue), Lamarckia aurea (Golden-Top), and the introduced perennial grass Anthoxanthum odoratum (Sweet Vernal Grass). Lewer (in litt. 1998) reports Avena fatua (Wild Oats), Aira cupianna (Silvery Hairgrass), and Vulpia myuros (Rat's Tail Fescue) for another site probably including transition zones to other communities. Data in Benson (2008, sub ID 355) and C. Bower (in litt. undated.) suggest markedly greater presence and cover of weeds in the variant dominated by Bull Mallee – White Mallee, which tends to occur on flatter ground near roads and agricultural land – weed species in this latter variant include Lycium ferocissimum (African Boxthorn), Trifolium angustifolium (Narrow-leaved Clover), Trifolium campestre (Hop Clover), Lolium rigidum (Wimmera Ryegrass), Medicago polymorpha (Burr Medic), Kickxia elatine subsp. elatine (Woolly Toadflax), Spergularia rubra (Red Sand-spurrey), and Sonchus oleraceus (Common Sowthistle). Much of the remnant Mallee and Mallee-Broombush dominated woodland and shrubland, lacking Triodia, in the NSW South Western Slopes Bioregion occurs as small patches, including along road verges, and in such situations may be expected to be more exposed and vulnerable to weed invasion.

15. Mallee and Mallee-Broombush dominated woodland and shrubland, lacking *Triodia*, in the NSW South Western Slopes Bioregion is eligible to be listed as a Critically Endangered Ecological Community as, in the opinion of the Scientific Committee, it is facing an extremely high risk of extinction in New South Wales in the immediate future, as determined in accordance with the following criteria as prescribed by the Threatened Species Conservation Regulation 2002:

Clause 27

The ecological community has undergone, is observed, estimated, inferred or reasonably suspected to have undergone or is likely to undergo within a time span appropriate to the life cycle and habitat characteristics of its component species:

- (a) A very large reduction in ecological function,
- as indicated by any of the following:
 - (d) change in community structure,
 - (e) change in species composition,
 - (f) disruption of ecological processes,
 - (g) invasion and establishment of exotic species,
 - (h) degradation of habitat.
 - (i) fragmentation of habitat.

Dr RICHARD MAJOR, Chairperson Scientific Committee

References:

- Benson JS (2008) New South Wales vegetation Classification and Assessment: Part 2 Plant communities of the NSW South Western Slopes Bioregion and update of NSW Western Plains plant communities, version 2 of the NSWVCA database. *Cunninghamia* **10**, 599-673.
- Bradstock RA (1989) Dynamics of a perennial understorey. In JC Noble and RA Bradstock (eds), Mediterranean landscapes in Australia. CSIRO Publications, East Melbourne.
- Cohn J. S. and Bradstock R. A. (2000) Factors affecting post-fire seedling establishment of selected mallee understorey species. Aust. J. Bot. 48, 59–70.
- Fleetwood R (1987) The Charcoal Tank Nature Reserve Vegetation Abundance and Distribution Ratings. NSW National Parks and Wildlife Service, Griffith.
- Johnston D (2004) *Eucalyptus behriana* (Bull Mallee) *Eucalyptus dumosa* (White Mallee): Results of a Botanical Assessment. Unpublished survey report.
- IUCN (2008) 'Guidelines for using the IUCN Red List Categories and Criteria. Version 7.0.' (Standards and Petitions Working Group of the IUCN Species Survival Commission Biodiversity Assessments Sub-committee: Switzerland). (http://intranet.iucn.org/webfiles/doc/SSC/RedList/RedListGuidelines.pdf).
- Mid-Lachlan RVC (1999) Draft Mid-Lachlan Regional Vegetation Management Plan. Mid-Lachlan Regional Vegetation Committee: Forbes
- Noble JC (1989) Fire regimes and their influence on herbage and mallee coppice dynamics. In JC Noble and RA Bradstock (eds), Mediterranean landscapes in Australia. CSIRO Publications, East Melbourne.
- Sivertsen D and Metcalfe L (1995) Natural vegetation of the southern wheat-belt (Forbes and Cargelligo 1:250 000 map sheets). *Cunninghamia* **4**, 103-128.
- Thackway R, Creswell ID (1995) An interim biogeographic regionalisation for Australia: a framework for setting priorities in the National Reserve System Cooperative Program. (Version 4.0. ANCA: Canberra.)
- Wellington AB (1989) Seedling regeneration and the population dynamics of eucalypts. In JC Noble and RA Bradstock (eds), Mediterranean landscapes in Australia. CSIRO Publications, East Melbourne.

FINAL DETERMINATION

THE Scientific Committee, established by the Threatened Species Conservation Act has made a Final Determination to list the Marsh Club-rush sedgeland in the Darling Riverine Plains Bioregion, as a CRITICALLY ENDANGERED ECOLOGICAL COMMUNITY in Part 2 of Schedule 1A of the Act. Listing of Critically Endangered Ecological Communities is provided for by Part 2 of the Act.

The Scientific Committee has found that:

- 1. Marsh Club-rush sedgeland in the Darling Riverine Plains Bioregion is the name given to the ecological community characterised by the species assemblage listed in paragraph 2. The community typically forms dense stands to 2 m high in which trees are absent but structural characteristics of the community may vary, depending on the intensity and characteristics of past disturbances including grazing, fire and alteration of flow regimes.
- 2. Marsh Club-rush sedgeland in the Darling Riverine Plains Bioregion is characterised by the following assemblage of species:

Bolboschoenus fluviatilis Eleocharis plana Paspalum distichum Carex appressa Lachnagrostis filiformis Ranunculus undosus

- 3. The total species list of the community is larger than that given above, with some species present in only one or two sites or in low abundance. The species composition of a site will be influenced by the size of the site, recent rainfall or drought condition and by its disturbance history. The number of species, and the above ground relative abundance of species will change with time since flooding, and may also change in response to changes in flow regime (including changes in flooding frequency, depth and duration). At any one time, above ground individuals of some species may be absent, but the species may be represented below ground in the soil seed banks or as dormant structures such as bulbs, corms, rhizomes, rootstocks or lignotubers. The list of species given above is of vascular plant species; the community also includes micro-organisms, fungi, cryptogamic plants and a diverse fauna, both vertebrate and invertebrate. These components of the community are poorly documented.
- 4. Marsh Club-rush sedgeland is dominated by the Marsh Club-rush *Bolboschoenus fluviatilis* which forms dense stands up to 2 m tall with an understorey including *Carex appressa* (Tussock Sedge), *Eleocharis plana* (Ribbed Spike Rush), *Lachnagrostis filiformis* (Blown Grass), *Paspalum distichum* (Water Couch) and *Ranunculus undosus* (Swamp Buttercup) (Bowen *et al.* 2008). The ecological community is distinguished from other surrounding ecological communities by a combination of lack of trees and dominance of *Bolboschoenus fluviatilis* (Marsh Clubrush), generally over 40% of the vegetation cover is dominated by this species. Surrounding communities may include *Eucalyptus coolibah* (Coolibah) and *E. largiflorens* (Blackbox) woodlands, shrublands of *Acacia stenophylla* (River Coobah) and *Muehlenbeckia florulenta* (Lignum) or treeless communities dominated by *Paspalum distichum* (Water Couch), *Eleocharis plana* (Spike Rush), *Juncus aridicola* (Tussock Rush) or *Phragmites australis* (Common reed). *Bolboschoenus fluviatilis* is widespread in NSW and may occur as a component species in these surrounding communities and in a range of other wetland locations.
- 5. Marsh Club-rush sedgeland is associated with grey clay soils usually with a surface layer of organic matter several centimetres thick. The community has been described by Benson (2008) as ID 205 Marsh Club-rush very tall sedgeland of inland watercourses.
- 6. Marsh Club-rush sedgeland has been recorded in the Gwydir wetlands but may occur elsewhere in the Darling Riverine Plains Bioregion.
- 7. Marsh Club-rush sedgeland has a very highly restricted geographic distribution and an estimated area of occupancy of 8 km² based on 2 x 2 km grid cells, the scale of assessment recommended for species by IUCN (2008).
- 8. Floodplain wetland communities have undergone significant changes to their hydrological regimes as a result of river regulation (Kingsford 2000). The construction of large dams to utilise unpredictable river flows and facilitate the expansion of irrigated agriculture has altered the frequency, size and duration of floods, often reducing the connectivity between rivers and their floodplains (Boulton and Brock 1999). Within the Gwydir wetlands the cycles of floodplain wetting and drying have a major influence on the productivity of Marsh Club-rush sedgeland and the maintenance of flow regimes into these wetlands is essential for sustaining vegetation condition (Wilson *et al.* 2008). However, since regulation of flows to the Gwydir Wetlands began in 1972 and the development of Copeton Dam in 1976, there has been a decrease in available flows to the wetlands (Bowen and Simpson 2009; B Southern *in litt* 2010). A large proportion of the water that historically reached the wetlands of the Lower Gwydir Watercourse is now diverted for various purposes, such as irrigation and stock and domestic use. Bowen and Simpson (2009) note that the Lower Gwydir Wetlands have only received managed environmental releases and waters from a few larger floods in 1984, 1996, 1998, 2000, 2001 and 2004. 'Alteration to the natural flow regimes of rivers and streams and their floodplains and wetlands' is listed as a Key Threatening Process under the Threatened Species Conservation Act 1995.
- 9. Analysis of the distribution of the Marsh Club-rush sedgeland community in the Gwydir wetlands by Bowen *et al.* (2008) showed a decrease in geographic distribution from 317 ha in 1996 to 132 ha in 2005. Bowen and Simpson (2009) estimated an area of occupancy of 181 ha in 2008 which represents only 9% of the 1974 extent of the Marsh Club-rush sedgeland community. This indicates a very large reduction in the community's geographic distribution over the past 35 years, a time span appropriate to the life cycle and habitat characteristics of this community's component species. This magnitude of decline is consistent with local observations since the 1950's (B Southern *in litt.* 2010).

- 10. Grazing by livestock and changes to patterns of wetland inundation may accelerate the invasion of weeds into Marsh Club-rush sedgeland. Comparisons of grazed and ungrazed exclosure plots in the Gwydir wetlands showed lower cover of *Bolboschoenus fluviatilis* and increased abundance of *Cirsium vulgare* (Thistle) at grazed sites, indicating a significant change in both community structure and composition (Wilson *et al.* 2008). Similarly, Taylor and Ganf (2005) have highlighted the likely correlation between reduced grass canopy cover via grazing and proliferation of the floodplain weed, *Phyla canescens* (Lippia), in the northern Murray-Darling Basin. Particularly within the Gwydir wetlands, Bowen *et al.* (2008) have noted that Lippia invasion is one of the most important factors contributing to the overall loss of wetland vegetation.
- 11. Marsh Club-rush sedgeland in the Darling Riverine Plains Bioregion is eligible to be listed as a Critically Endangered Ecological Community as, in the opinion of the Scientific Committee, it is facing an extremely high risk of extinction in New South Wales in the immediate future, as determined in accordance with the following criteria as prescribed by the Threatened Species Conservation Regulation 2002:

Clause 25

The ecological community has undergone, is observed, estimated, inferred or reasonably suspected to have undergone or is likely to undergo within a time span appropriate to the life cycle and habitat characteristics of its component species:

(a) a very large reduction in geographic distribution.

Clause 26

The ecological community's geographic distribution is estimated or inferred to be:

(a) very highly restricted,

and the nature of its distribution makes it likely that the action of a threatening process could cause it to decline or degrade in extent or ecological function over a time span appropriate to the life cycle and habitat characteristics of the ecological community's component species.

Clause 27

The ecological community has undergone, is observed, estimated, inferred or reasonably suspected to have undergone or is likely to undergo within a time span appropriate to the life cycle and habitat characteristics of its component species:

- (a) a very large reduction in ecological function,
- as indicated by any of the following:
 - (d) change in community structure,
 - (e) change in species composition,
 - (f) disruption of ecological processes,
 - (g) invasion and establishment of exotic species,
 - (h) degradation of habitat,
 - (i) fragmentation of habitat.

Dr RICHARD MAJOR, Chairperson Scientific Committee

References:

Benson JS (2008) New South Wales Vegetation Classification and Assessment: Part 2 Plant communities in the NSW South-western Slopes Bioregion and update of NSW Western Plains plant communities. Version 2 of the NSWVCA database. *Cunninghamia* 10, 599-673.

Boulton AJ, Brock MA (1999) 'Australian freshwater ecology: processes and management.' (Gleneagles Publishing: Adelaide) Bowen S, Simpson SL (2009) 'Changes in extent and condition of the vegetation communities of the Gwydir Wetlands and Floodplain 1996-2008 Final Report for the NSW Wetland Recovery Program'. NSW Department of Environment Climate Change and Water, Sydney.

Bowen S, Simpson S, McCosker R (2008) 'Changes in extent and condition of floodplain wetland vegetation communities in the Gwydir wetlands and floodplain 1996-2005'. New South Wales Department of Environment and Climate Change, Sydney.

IUCN (2008) 'Guidelines for using the IUCN Red List Categories and Criteria. Version 7.0.' (Standards and Petitions Working Group of the IUCN Species Survival Commission Biodiversity Assessments Sub-committee: Switzerland). (http://intranet.iucn.org/webfiles/doc/SSC/RedList/RedListGuidelines.pdf).

Kingsford RT (2000) Ecological impacts of dams, water diversions and river management on floodplain wetlands in Australia. *Austral Ecology* **25**, 109-127.

Taylor B, Ganf GG (2005) Comparative ecology of two co-occurring plants: the native *Sporobolus mitchellii* and the exotic *Phyla canescens. Marine and Freshwater Research* **56**, 431-440.

Wilson GG, Berney PB, Ryder DS, Price JN (2008) 'Stage 2: Grazing/Landuse in the Macquarie Marshes and Gwydir Wetlands.' Final report to the New South Wales Department of Environment and Climate Change, University of New England, Armidale.

FINAL DETERMINATION

THE Scientific Committee, established by the Threatened Species Conservation Act has made a Final Determination to list 'Porcupine Grass - Red Mallee - Gum Coolabah hummock grassland / low sparse woodland in the Broken Hill Complex Bioregion', as a CRITICALLY ENDANGERED ECOLOGICAL COMMUNITY in Part 2 of Schedule 1A of the Act. Listing of Critically Endangered Ecological Communities is provided for by Part 2 of the Act.

The Scientific Committee has found that:

- Porcupine Grass Red Mallee Gum Coolabah hummock grassland / low sparse woodland in the Broken Hill 1. Complex Bioregion is the name given to the ecological community characterised by the species assemblage listed in paragraph 2. In NSW all sites are within the Broken Hill Complex Bioregion sensu Thackway and Cresswell (1995). This community is fully congruent with Benson's (2008) 'ID 359: Porcupine Grass – Red Mallee – Gum Coolabah hummock grassland / low sparse woodland on metamorphic ranges on the Barrier Range, Broken Hill Complex Bioregion'.
- Porcupine Grass Red Mallee Gum Coolabah hummock grassland / low sparse woodland in the Broken Hill 2 Complex Bioregion is characterised by the following assemblage of species:

Acacia tetragonophylla Acacia salicina

Atriplex angulata

Cheilanthes sieberi subsp. sieberi

Cymbopogon ambiguous

Dodonaea viscosa subsp. angustissima

Enneapogon cylindricus Eucalyptus socialis

Ptilotus obovatus var. obovatus

Senna artemisioides

Solanum sturtianum

Acacia aneura sens lat. Acacia victoriae subsp. arida Atriplex vesicaria sens. lat. Chenopodium desertorum Daucus glochidiatus Enchylaena tomentosa Eucalyptus intertexta Maireana pyramidata

Sclerolaena obliquicuspis

Sida petrophila

Triodia scariosa subsp. scariosa

- The total species list of the community is considerably larger than that given above, with many species present in 3. only one or two sites or in low abundance. The species composition of a site will be influenced by the size of the site, recent rainfall or drought condition and by its disturbance (including fire) history. The number of species, and the above ground relative abundance of species will change with time since fire, and may also change in response to changes in fire regime (including changes in fire frequency). At any one time, above ground individuals of some species may be absent, but the species may be represented below ground in the soil seed banks or as dormant structures such as bulbs, corms, rhizomes, rootstocks or lignotubers. The list of species given above is of vascular plant species; the community also includes micro-organisms, fungi, cryptogamic plants and a diverse fauna, both vertebrate and invertebrate. These components of the community are poorly documented.
- 4. Porcupine Grass – Red Mallee – Gum Coolabah hummock grassland / low sparse woodland in the Broken Hill Complex Bioregion typically forms an open hummock grassland with or without a low sparse woodland canopy. This community is characterised by an unusual co-occurrence of Red Mallee (Eucalyptus socialis) and Gum Coolabah (Eucalyptus intertexta), growing as scattered trees in a landscape dominated by Porcupine Grass (Triodia scariosa subsp. scariosa) on rocky ranges. All three species, especially the eucalypts, are normally plants of plains or sanddune country and rarely occur on rocky range substrates in NSW. Their presence on such ranges is likely to be a result of the aeolian soil layer. Shrubs are very sparse and include Mulga (Acacia aneura sens lat.), Prickly Wattle (Acacia victoriae subsp. arida), Dead Finish (Acacia tetragonophylla), Black Bluebush (Maireana pyramidata), Ruby Saltbush (Enchylaena tomentosa), Silver Cassia (Senna artemisioides) and Bladder Saltbush (Atriplex vesicaria). Ground cover additional to the Triodia includes Silver Tails (Ptilotus obovatus var. obovatus), Frosted Goosefoot (Chenopodium desertorum), Sida petrophila, Lemon Grass (Cymbopogon ambiguous), Thargomindah Nightshade (Solanum sturtianum), Rock Fern (Cheilanthes sieberi subsp. sieberi), Native Carrot (Daucus glochidiatus), Angular Saltbush (Atriplex angulata), Jointed Nineawn (Enneapogon cylindricus) and Limestone Copperburr (Sclerolaena obliquicuspis).
- 5. Porcupine Grass - Red Mallee - Gum Coolabah hummock grassland / low sparse woodland in the Broken Hill Complex Bioregion occurs (Benson 2008) on rocky hills in the Umberumberka Range section of the Barrier Range, north of Silverton, in the Unincorporated area. It occurs on thin red sandy loam soils of primarily aeolian origin, deposited (possibly during the last glacial maximum) over rocky outcrops of the Willyama complex, composed of Proterozoic gneiss, phyllite, schist, sandstone and slate. Fire is likely to be infrequent.
- 6. Porcupine Grass - Red Mallee - Gum Coolabah hummock grassland / low sparse woodland in the Broken Hill Complex Bioregion is not known to occur in any conservation reserves and is known only from leasehold lands. It occupies a total area estimated at 400 ha +/- 30% (Benson 2008; Sass et al. in press), in two main areas of about 300 ha and 200 ha, each with some natural fragmentation. Benson (2008) assesses this as a naturally very highly restricted community and estimates decline since European settlement as of the order of 20%.
- 7. Porcupine Grass – Red Mallee – Gum Coolabah hummock grassland / low sparse woodland in the Broken Hill Complex Bioregion is "possibly similar to [the South Australian] Floristic Group 9, Eucalyptus socialis open tree mallee, in Playfair and Robinson (1997) but the South Australian community lacks Triodia" (Benson 2008). It may grade into Bluebush and Saltbush communities on adjacent lower slopes and plains, and on higher ground into more

widespread hill Mulga communities such as Dead Finish – Mulga Shrubland (ID 123 of Benson 2008), and Curly Mallee open woodland (ID 169); the latter has a ground layer not dominated by *Triodia*.

- 8. Porcupine Grass Red Mallee Gum Coolabah hummock grassland / low sparse woodland in the Broken Hill Complex Bioregion is habitat for a reptile fauna that includes the Slender Mallee Blue Tongue Lizard (*Cyclodomorphus melanops elongatus*), the Marble-faced Delma (*Delma australis*), and the Tawny Crevice-dragon (*Ctenophorus decresii*), all listed as Endangered under the Threatened Species Conservation Act 1995. This ecological community represents an extension of habitat and range for the first two of these species, which were previously known only from *Triodia* vegetation on sandplain or sand-dune substrates (Sass *et al.* in press). It provides a similar extension of habitat for the widespread and *Triodia*-dependent Unbanded Delma (*Delma butleri*) which usually occurs on sandy substrates, and the local population of this species is thought to be disjunct from the nearest occurrence, at Coombah Station, by about 140 km (Sass *et al.* in press). The region in which this ecological community occurs is also known habitat for a number of listed threatened mammal and bird species (NGH Environmental 2008), but their utilisation of this specific community is not yet documented.
- 9. Porcupine Grass - Red Mallee - Gum Coolabah hummock grassland / low sparse woodland in the Broken Hill Complex Bioregion may have undergone past disturbance including cutting of trees for use in fencing and local towns and mines. Porcupine Grass (Triodia) is likely to be a crucial component of ecological function for this community, and also an important element in retaining the thin aeolian soil layer; any processes leading to widespread loss of Porcupine Grass hummocks or loss of soil or changes in soil nutrient fluxes, are likely to be a significant threat to the community as a whole. Significant areas of die-off of Triodia and of tree species were noted in 2009 during severe drought (J. Benson, Sass et al. in press; NGH Environmental 2008), with no evidence of recent regeneration of tree species (Sass et al. in press). The community is threatened by continuing grazing and browsing by feral goats, with this identified as a likely major contributing reason for the lack of apparent recruitment of the tree and shrub species (Benson 2008; Sass et al. in press). Goats also threaten particular crevice-sheltering reptiles, such as the Tawny Crevice-dragon, through the filling of rock crevices with goat scats (Sass et al. in press). 'Competition and habitat degradation by Feral Goats, Capra hircus Linnaeus 1758' is listed as a Key Threatening Process under the Threatened Species Conservation Act 1995. Browsing by domestic stock, including newly adopted breeds of sheep with a propensity for browsing such as dorpas and damaras (J. Pickard in litt. April 2008), is a potential threatening factor for the community. A potential threat, now much reduced (J. Benson pers. comm. Nov. 2009), was proposed works associated with a wind farm (Silverton Windfarm Developments 2008; NGH Environmental 2008). Construction and maintenance of remaining works will however have some direct impact, and there is a risk that roads and construction sites will act as colonisation routes for weeds (J. Pickard in litt. 2008) and possibly feral animals. Reduced rainfall and higher temperatures and evaporative rates associated with climate change may affect the community; 'Anthropogenic Climate Change' is listed as a Key Threatening Process under the Threatened Species Conservation Act 1995. The community has a low incidence of weeds as yet, with only the aggressive perennial weed Rosy Dock (Acetosa vesicaria) recorded by Benson (2008), but NGH Environmental (2008) notes the presence in the community of the introduced Winged Sea Lavender (Limonium lobatum), Common Sow-thistle (Sonchus oleraceus), and Wards Weed (Carrichtera annua), and the occurrence in nearby communities of a range of potentially significant weeds including the Sea Lavender, African Boxthorn (Lycium ferocissimum), and the introduced annual grasses Roughtail (Rostraria pumila), and Arabian Grass (Schismus barbatus).
- 10. Porcupine Grass Red Mallee Gum Coolabah hummock grassland / low sparse woodland in the Broken Hill Complex Bioregion is eligible to be listed as a Critically Endangered Ecological Community as, in the opinion of the Scientific Committee, it is facing an extremely high risk of extinction in New South Wales in the immediate future, as determined in accordance with the following criteria as prescribed by the Threatened Species Conservation Regulation 2002:

Clause 26

The ecological community's geographic distribution is estimated or inferred to be:

(a) very highly restricted,

and the nature of its distribution makes it likely that the action of a threatening process could cause it to decline or degrade in extent or ecological function over a time span appropriate to the life cycle and habitat characteristics of the ecological community's component species.

Dr RICHARD MAJOR, Chairperson Scientific Committee

References:

Benson JS (2008) New South Wales vegetation Classification and Assessment: Part 2 Plant communities of the NSW South-western Slopes Bioregion and update of NSW Western Plains plant communities, version 2 of the NSWVCA database. *Cunninghamia* 10, 599-673.

NGH Environmental (2008) Proposed development of Stage 1, Silverton Wind Farm, far western New South Wales. Biodiversity Addendum – Final, November 2008. Bega, NSW.

http://www.silvertonwindfarm.com.au/silverton/attachments/Preferred_project_and_submission_report_January_Final_Section2.pdf, accessed 12 Nov. 2009.

- Playfair R M, Robinson A C (1997) (eds.) A biological survey of the North Olary Plains, South Australia 1995-1997. (Natural Resources Group, Department of Environment and Natural Resources: South Australia)
- Sass S, Swan G, Marshall B, Browne T, Graham-Higgs N (in press) Disjunct populations of Spinifex-obligate reptiles revealed in a newly described vegetation community near Broken Hill, far-western New South Wales. *Australian Zoologist*)
- Silverton Windfarm Developments (2008) Environmental Assessment.
 - http://www.silvertonwindfarm.com.au/silverton/ea/ea.htm, accessed 12 Nov. 2009.
- Thackway R, Creswell ID (1995) An interim biogeographic regionalisation for Australia: a framework for setting priorities in the National Reserve System Cooperative Program. (Version 4.0. ANCA: Canberra.)



under the

Threatened Species Conservation Act 1995

The Scientific Committee established under the *Threatened Species Conservation Act 1995* has made a final determination to insert the species referred to in paragraph (a) as a critically endangered species under that Act and, as a consequence, to omit a reference to that species as an endangered species and, accordingly:

- (a) Schedule 1A to that Act is amended by inserting in Part 1 in alphabetical order under the heading "Muridae" (under the heading "Mammals"):
 - * Pseudomys fumeus Brazenor, 1934 Smoky Mouse
- (b) Schedule 1 to that Act is amended by omitting from Part 1 under the heading "Muridae" (under the heading "Mammals"):
 - * Pseudomys fumeus Brazenor, 1934 Smoky Mouse

This Notice commences on the day on which it is published in the Gazette. Dated, this 8th day of September 2010.

Dr Richard Major Chairperson of the Scientific Committee

Copies of final determination and reasons

Copies of the final determinations and the reasons for them are available to members of the public (free of charge) as follows:

- (a) on the Internet at www.environment.nsw.gov.au,
- (b) by contacting the Scientific Committee Unit, by post C/- Department of Environment, Climate Change and Water, PO Box 1967, Hurstville BC 1481, by telephone (02) 9585 6940 or by facsimile (02) 9585 6989,

s2010-340-25.d04 Page 1

(c) in person at the Department of Environment, Climate Change and Water Information Centre, Level 14, 59–61 Goulburn Street, Sydney.



under the

Threatened Species Conservation Act 1995

The Scientific Committee established under the *Threatened Species Conservation Act 1995* has made a final determination to insert the following species as a critically endangered species under that Act and, accordingly, Schedule 1A to that Act is amended by inserting in Part 1 in alphabetical order under the heading "Plants":

Poaceae

Elymus multiflorus subsp. *kingianus* (Endl.) de Lange & R. O. Gardner

This Notice commences on the day on which it is published in the Gazette. Dated, this 8th day of September 2010.

Dr Richard Major Chairperson of the Scientific Committee

Copies of final determination and reasons

Copies of the final determinations and the reasons for them are available to members of the public (free of charge) as follows:

- (a) on the Internet at www.environment.nsw.gov.au,
- (b) by contacting the Scientific Committee Unit, by post C/- Department of Environment, Climate Change and Water, PO Box 1967, Hurstville BC 1481, by telephone (02) 9585 6940 or by facsimile (02) 9585 6989,
- (c) in person at the Department of Environment, Climate Change and Water Information Centre, Level 14, 59–61 Goulburn Street, Sydney.

s2010-341-25.d03 Page 1

OFFICIAL NOTICES

Appointments

CENTRAL COAST REGIONAL DEVELOPMENT CORPORATION

Appointment of members to the Board of the Central Coast Regional Development Corporation in accordance with Section 64 Growth Centres (Development Corporations) Act 1974

HER Excellency the Governor, with the advice of the Executive Council, in pursuance of section 6A of the Growth Centres (Development Corporations) Act 1974 that the persons named in schedule 1 hereto, be appointed as members of the Board of the Central Coast Regional Development Corporation commencing from the endorsement of Parliamentary Order Growth Centres Amendment (Central Coast Regional Development Corporation) Order 2010 for a period of 3 years, from the date of the commencement of the Order.

Dated 3rd September 2010.

TONY KELLY, M.L.C., Minister for Planning Minister for Infrastructure Minister for Lands

SCHEDULE 1

Mr Peter Wilson; Mr Michael Whittaker

STATE RECORDS ACT 1998

Appointment of Member

Board of the State Records Authority of New South Wales

HER Excellency the Governor, with the advice of the Executive Council, has approved, pursuant to section 69 of the State Records Act 1998, the appointment of Ms Anthea KERR as a member of the Board of the State Records Authority of New South Wales. The appointment is for a first term beginning 15 September 2010 until 14 September 2013.

Her Excellency the Governor, with the advice of the Executive Council gave approval of the nomination on 15 September 2010.

PAUL LYNCH, M.P., Minister for Commerce

Department of Industry and Investment

ANIMAL DISEASES (EMERGENCY OUTBREAKS) ACT 1991

Delegation by the Minister

- I, STEVE WHAN, M.P., Minister for Primary Industries, pursuant to section 67 of the Animal Diseases (Emergency Outbreaks) Act 1991 ("the Act"), hereby:
- 1. revoke the instrument of delegation titled "Delegation of Ministerial powers" published in NSW Government Gazette No. 142 on 25 November 2005 at pages 9791 to 9792, and any instrument of delegation revived as a result of this revocation, and
- 2. delegate the functions conferred or imposed on the Minister by the section of the Act specified in Column 1 of the Schedule to the person who from time to time holds, occupies or performs the duties of the position within the Department of Industry and Investment described opposite in Column 2 of the Schedule.

SCHEDULE

Column 1	Column 2
Section	Position
Section 3 and paragraph (h) of the definition of "animal product" in the Dictionary	Director-General Chief Veterinary Officer Deputy Chief Veterinary Officer
Section 6A	Director-General
Section 10	Director-General Chief Veterinary Officer Deputy Chief Veterinary Officer
Section 11	Director-General Chief Veterinary Officer Deputy Chief Veterinary Officer
Section 15	Director-General Chief Veterinary Officer Deputy Chief Veterinary Officer
Section 20	Director-General Chief Veterinary Officer Deputy Chief Veterinary Officer
Section 21	Director-General Chief Veterinary Officer Deputy Chief Veterinary Officer
Section 22	Director-General Chief Veterinary Officer Deputy Chief Veterinary Officer
Section 28	Director-General Chief Veterinary Officer Deputy Chief Veterinary Officer
Section 29	Director-General Chief Veterinary Officer Deputy Chief Veterinary Officer
Section 32	Director-General Chief Veterinary Officer Deputy Chief Veterinary Officer

	v
Section 33	Director-General Chief Veterinary Officer Deputy Chief Veterinary Officer
Section 59(2)	Director-General Chief Veterinary Officer
Section 61(b)	Director-General Chief Veterinary Officer Deputy Chief Veterinary Officer
Section 63	Director-General
Section 64	Director-General
Section 76	Director-General
Section 77(1)	Director-General Chief Veterinary Officer Deputy Chief Veterinary Officer

Dated this 21st day of September 2010.

STEVE WHAN, M.P., Minister for Primary Industries

ANIMAL RESEARCH ACT 1985

Delegation by the Director-General

- I, RICHARD FREDERICK SHELDRAKE, Director-General of the Department of Industry and Investment, pursuant to section 59A of the Animal Research Act 1985 ("the Act"), hereby:
 - revoke the instrument of delegation titled "Instrument of delegation by the Director-General" published in NSW Government Gazette No. 123 of 26 September 2008 at page 9584 and any instrument of delegation revived as a result of this revocation; and
 - 2. delegate the functions conferred or imposed on the Director-General under the section of the Act specified in Column 1 of Schedule 1 to the member of staff of the Department of Industry and Investment who from time to time holds, occupies or performs the duties of the position described opposite in Column 2 of Schedule 1, and
 - 3. delegate the functions conferred or imposed on the Director-General under the clause of the Animal Research Regulation 2010 specified in Column 1 of Schedule 2 to the member of staff of the Department of Industry and Investment who from time to time holds, occupies or performs the duties of the position described opposite in Column 2 of Schedule 2.

SCHEDULE 1 Animal Research Act 1985

Column 1 Section	Column 2 Position
Section 13 (3)	Deputy Director-General, Primary Industries Director, Emergencies and Animal Welfare Director, Animal Welfare

Section 17 (1)	Deputy Director-General, Primary Industries Director, Emergencies and Animal Welfare Director, Animal Welfare
Section 19	Deputy Director-General, Primary Industries Director, Emergencies and Animal Welfare Director, Animal Welfare Leader, Animal Research
Section 20	Deputy Director-General, Primary Industries Director, Emergencies and Animal Welfare Director, Animal Welfare Leader, Animal Research
Section 21 (1) (b)	Deputy Director-General, Primary Industries Director, Emergencies and Animal Welfare Director, Animal Welfare Leader, Animal Research
Section 23	Deputy Director-General, Primary Industries Director, Emergencies and Animal Welfare Director, Animal Welfare
Section 24	Deputy Director-General, Primary Industries Director, Emergencies and Animal Welfare Director, Animal Welfare
Section 25 (1) and (2)	Deputy Director-General, Primary Industries Director, Emergencies and Animal Welfare Director, Animal Welfare
Section 25A (3) and (4)	Deputy Director-General, Primary Industries Director, Emergencies and Animal Welfare Director, Animal Welfare
Section 26 (5)	Deputy Director-General, Primary Industries Director, Emergencies and Animal Welfare Director, Animal Welfare
Section 28A	Deputy Director-General, Primary Industries Director, Emergencies and Animal Welfare Director, Animal Welfare
Section 28B	Deputy Director-General, Primary Industries Director, Emergencies and Animal Welfare Director, Animal Welfare

Section 38	Deputy Director-General, Primary Industries Director, Emergencies and Animal Welfare Director, Animal Welfare Leader, Animal Research
Section 39	Deputy Director-General, Primary Industries Director, Emergencies and Animal Welfare Director, Animal Welfare Leader, Animal Research
Section 43	Deputy Director-General, Primary Industries Director, Emergencies and Animal Welfare Director, Animal Welfare
Section 44	Deputy Director-General, Primary Industries Director, Emergencies and Animal Welfare Director, Animal Welfare
Section 49 (4)	Deputy Director-General, Primary Industries Director, Emergencies and Animal Welfare Director, Animal Welfare Director, Agricultural Compliance
Section 59	Deputy Director-General, Primary Industries Director, Emergencies and Animal Welfare Director, Animal Welfare Director, Agricultural Compliance

SCHEDULE 2 Animal Research Regulation 2010

Column 1 Clause	Column 2 Position
Clause 3 (1)	Deputy Director-General, Primary Industries Director, Emergencies and Animal Welfare Director, Animal Welfare
Clause 13 (2) (b)	Deputy Director-General, Primary Industries Director, Emergencies and Animal Welfare Director, Animal Welfare
Clause 22	Deputy Director-General, Primary Industries Director, Emergencies and Animal Welfare Director, Animal Welfare Director, Agricultural Compliance

Clause 25	Deputy Director-General, Primary Industries Director, Emergencies and Animal Welfare Director, Animal Welfare
Schedule 3, Clause 9 (1) (b)	Deputy Director-General, Primary Industries Director, Emergencies and Animal Welfare Director, Animal Welfare

Dated this 19th day of September 2010.

R. F. SHELDRAKE,
Director-General,
Department of Industry and Investment

APIARIES ACT 1985

Delegation by the Director-General

I, RICHARD FREDERICK SHELDRAKE, Director-General of the Department of Industry and Investment, pursuant to section 47A of the Apiaries Act 1985 ("the Act"), hereby:

- revoke the instrument of delegation titled "Delegation of functions of the Director-General" published in NSW Government Gazette No. 143 of 7 November 2008 at pages 10916 to 10917 and any instrument of delegation revived as a result of this revocation; and
- 2. delegate the functions conferred or imposed on the Director-General by the section of the Act specified in Column 1 of the Schedule to the member of staff of the Department of Industry and Investment who from time to time holds, occupies or performs the duties of the position described opposite in Column 2 of the Schedule.

SCHEDULE

Column 1 Section	Column 2 Position
Section 5 (1)	Deputy Director-General, Primary Industries Principal Director, Fisheries and Compliance Director, Agricultural Compliance
Section 5 (2)	Deputy Director-General, Primary Industries Principal Director, Fisheries and Compliance Director, Agricultural Compliance
Section 5 (4)	Deputy Director-General, Primary Industries Principal Director, Fisheries and Compliance Director, Agricultural Compliance
Section 7	Deputy Director-General, Primary Industries Director, Biosecurity Enhancement and Information Systems Manager, Biosecurity and Traceability Systems

Section 8	Deputy Director-General, Primary Industries Director, Biosecurity Enhancement and Information Systems Manager, Biosecurity and Traceability Systems
Section 10	Deputy Director-General, Primary Industries Director, Biosecurity Enhancement and Information Systems Manager, Biosecurity and Traceability Systems
Section 11	Deputy Director-General, Primary Industries Director, Biosecurity Enhancement and Information Systems Manager, Biosecurity and Traceability Systems
Section 12	Deputy Director-General, Primary Industries Director, Biosecurity Enhancement and Information Systems Manager, Biosecurity and Traceability Systems
Section 13	Deputy Director-General, Primary Industries Director, Biosecurity Enhancement and Information Systems Manager, Biosecurity and Traceability Systems
Section 15A	Deputy Director-General, Primary Industries Principal Director, Fisheries and Compliance Director, Agricultural Compliance
Section 18	Deputy Director-General, Primary Industries Principal Director, Fisheries and Compliance Principal Director, Biosecurity
Section 18A	Deputy Director-General, Primary Industries Principal Director, Fisheries and Compliance Principal Director, Biosecurity
Section 24A (1)	Deputy Director-General, Primary Industries Principal Director, Biosecurity Manager, Biosecurity and Traceability Systems
Section 38 (9)	Deputy Director-General, Primary Industries Principal Director, Biosecurity Manager, Biosecurity and Traceability Systems
Section 42A (9) (c)	Deputy Director-General, Primary Industries Principal Director, Fisheries and Compliance Director, Agricultural Compliance

Section 44	Deputy Director-General, Primary
	Industries
	Principal Director, Fisheries and
	Compliance
	Director, Agricultural Compliance

Dated this 19th day of September 2010.

R. F. SHELDRAKE, Director-General, Department of Industry and Investment

DEER ACT 2006

Delegation by the Minister

I, STEVE WHAN, M.P., Minister for Primary Industries, pursuant to section 34 of the Deer Act 2006 ("the Act"), delegate the functions conferred or imposed on the Minister by the sections of the Act specified in Column 1 of the Schedule to the member of staff of the Department of Industry and Investment who from time to time holds, occupies or performs the duties of the position described opposite in Column 2 of the Schedule.

SCHEDULE

Column 1 Section	Column 2 Position
Section 12	Deputy Director-General, Primary Industries Principal Director, Biosecurity Director, Invasive Species & LHPA Liaison
Section 17	Deputy Director-General, Primary Industries Principal Director, Fisheries & Compliance Director, Agricultural Compliance
Section 21(2)	Deputy Director-General, Primary Industries Principal Director, Biosecurity Principal Director, Fisheries & Compliance
Section 23	Deputy Director-General, Primary Industries Principal Director, Biosecurity Principal Director, Fisheries & Compliance
Section 24	Deputy Director-General, Primary Industries Principal Director, Biosecurity Principal Director, Fisheries & Compliance
Section 25	Deputy Director-General, Primary Industries Principal Director, Biosecurity Principal Director, Fisheries & Compliance

Dated this 21st day of September 2010..

STEVE WHAN, M.P., Minister for Primary Industries

EXHIBITED ANIMALS PROTECTION ACT 1986

Delegation by the Director-General

- I, RICHARD FREDERICK SHELDRAKE, Director-General of the Department of Industry and Investment, pursuant to section 49A of the Exhibited Animals Protection Act 1986 ("the Act"), hereby:
 - revoke the instrument of delegation titled "Delegation of functions of the Director-General" published in NSW Government Gazette No. 138 of 23 October

- 2008 at page 10590, and any instrument of delegation revived as a result of this revocation; and
- delegate the functions conferred or imposed on the Director-General under the section of the Act specified in Column 1 of Schedule 1 to:
 - (a) the member of staff of the Department of Industry and Investment who from time to time holds, occupies or performs the duties of the position described opposite in Column 2 of Schedule 1, and
 - (b) the member of staff of the Department of Industry and Investment named opposite in Column 3 of Schedule 1, and
- delegate the functions conferred or imposed on the Director-General under the clause of the Exhibited Animals Protection Regulation 2010 specified in Column 1 of Schedule 2 to:
 - (a) the member of staff of the Department of Industry and Investment who from time to time holds, occupies or performs the duties of the position described opposite in Column 2 of Schedule 2, and
 - (b) the member of staff of the Department of Industry and Investment named opposite in Column 3 of Schedule 2.

SCHEDULE 1 Exhibited Animals Protection Act 1986

Column 1 Section	Column 2 Position	Column 3 Name
Section 10 (2)	Deputy Director-General, Primary Industries Director, Emergencies and Animal Welfare	
Section 15 (1)	Deputy Director-General, Primary Industries Director, Emergencies and Animal Welfare Director, Animal Welfare Leader, Exhibited Animals	Stephen Jackson
Section 18	Deputy Director-General, Primary Industries Director, Emergencies and Animal Welfare Director, Animal Welfare Leader, Exhibited Animals	Stephen Jackson
Section 19	Deputy Director-General, Primary Industries Director, Emergencies and Animal Welfare Director, Animal Welfare Leader, Exhibited Animals Project Officer Animal Welfare	Stephen Jackson

Section 20	Deputy Director-General, Primary Industries Director, Emergencies and Animal Welfare Director, Animal Welfare Leader, Exhibited Animals	Stephen Jackson
Section 21	Deputy Director-General, Primary Industries Director, Emergencies and Animal Welfare Director, Animal Welfare Leader, Exhibited Animals	Stephen Jackson
Section 23	Deputy Director-General, Primary Industries Director, Emergencies and Animal Welfare Director, Animal Welfare Leader, Exhibited Animals	Stephen Jackson
Section 25	Deputy Director-General, Primary Industries Director, Emergencies and Animal Welfare Director, Animal Welfare Leader, Exhibited Animals Project Officer Animal Welfare	Stephen Jackson
Section 27	Deputy Director-General, Primary Industries Director, Emergencies and Animal Welfare Director, Animal Welfare Leader Exhibited Animals	Stephen Jackson
Section 31	Deputy Director-General, Primary Industries Director, Emergencies and Animal Welfare Director, Animal Welfare Leader, Exhibited Animals Project Officer Animal Welfare	Stephen Jackson
Section 30 (3)	Deputy Director-General, Primary Industries Director, Emergencies and Animal Welfare Director, Animal Welfare	
Section 39	Deputy Director-General, Primary Industries Principal Director, Fisheries and Compliance Director Agricultural Compliance	

Section 40 (1) (n)	Deputy Director-General, Primary Industries Director, Emergencies and Animal Welfare Director, Animal Welfare	
Section 49	Deputy Director-General, Primary Industries Director, Emergencies and Animal Welfare Director, Animal Welfare	
Section 51	Deputy Director-General, Primary Industries Director, Emergencies and Animal Welfare Director, Animal Welfare Leader, Exhibited Animals Project Officer Animal Welfare	Stephen Jackson

SCHEDULE 2 Exhibited Animals Protection Regulation 2010

Column 1 Clause	Column 2 Position	Column 3 Name
Clause 4 (3)	Deputy Director-General, Primary Industries Director, Emergencies and Animal Welfare Director, Animal Welfare Leader, Exhibited Animals	Stephen Jackson
Clause 8 (3)	Deputy Director-General, Primary Industries Director, Emergencies and Animal Welfare Director, Animal Welfare Leader, Exhibited Animals	Stephen Jackson
Clause 10 (1) (a)	Deputy Director-General, Primary Industries Director, Emergencies and Animal Welfare Director, Animal Welfare	
Clause 10 (2) and (4)	Deputy Director-General, Primary Industries Director, Emergencies and Animal Welfare Director, Animal Welfare Leader, Exhibited Animals	Stephen Jackson
Clause 13	Deputy Director-General, Primary Industries Director, Emergencies and Animal Welfare Director, Animal Welfare Leader, Exhibited Animals Project Officer Animal Welfare	Stephen Jackson

Clause 16	Deputy Director-General, Primary Industries Director, Emergencies and Animal Welfare Director, Animal Welfare	
Clause 17	Deputy Director-General, Primary Industries Director, Emergencies and Animal Welfare Director, Animal Welfare	
Clause 18	Deputy Director-General, Primary Industries Director, Emergencies and Animal Welfare Director, Animal Welfare Leader, Exhibited Animals	Stephen Jackson
Clause 24	Deputy Director-General, Primary Industries Director, Emergencies and Animal Welfare Director, Animal Welfare	
Clause 31	Deputy Director-General, Primary Industries Director, Emergencies and Animal Welfare Director, Animal Welfare Leader, Exhibited Animals Project Officer Animal Welfare	Stephen Jackson
Clause 32	Deputy Director-General, Primary Industries Director, Emergencies and Animal Welfare Director, Animal Welfare Leader, Exhibited Animals Project Officer Animal Welfare	Stephen Jackson
Clause 33	Deputy Director-General, Primary Industries Director, Emergencies and Animal Welfare Director, Animal Welfare	
Clause 35 (2)	Deputy Director-General, Primary Industries Director, Emergencies and Animal Welfare Director, Animal Welfare	
Clause 35 (5) (b) and (c)	Deputy Director-General, Primary Industries Director, Emergencies and Animal Welfare Director, Animal Welfare Leader, Exhibited Animals	Stephen Jackson

Clause 36	Deputy Director-General, Primary Industries Director, Emergencies and Animal Welfare Director, Animal Welfare Leader, Exhibited Animals Project Officer Animal Welfare	Stephen Jackson
Clause 37	Deputy Director-General, Primary Industries Director, Emergencies and Animal Welfare Director, Animal Welfare Leader, Exhibited Animals	Stephen Jackson
Clause 38	Deputy Director-General, Primary Industries Director, Emergencies and Animal Welfare Director, Animal Welfare Leader, Exhibited Animals	Stephen Jackson
Clause 41	Deputy Director-General, Primary Industries	

Dated this 19th day of September 2010.

R. F. SHELDRAKE, Director-General, Department of Industry and Investment

NON-INDIGENOUS ANIMALS ACT 1987

Delegation by the Director-General

I, RICHARD FREDERICK SHELDRAKE, Director-General of the Department of Industry and Investment, pursuant to section 29A of the Non-Indigenous Animals Act 1987 ("the Act"), hereby:

- revoke the instrument of delegation titled "Delegation of Functions" signed by the Director-General on 4 June 2007 and the instrument of delegation titled "Delegation of functions of the Director-General" published in NSW Government Gazette No. 95 of 8 August 2008 at page 7558, and any instrument of delegation revived as a result of these revocations; and
- delegate the functions conferred or imposed on the Director-General under the section of the Act specified in Column 1 of the Schedule to the officer of the Department of Industry and Investment who from time to time holds, occupies or performs the duties of the position described opposite in Column 2 of the Schedule.

SCHEDULE

Column 1	Column 2
Section	Position
Section 3 (1) definition of "authorised officer"	Deputy Director-General, Primary Industries Principal Director, Fisheries and Compliance Director, Agricultural Compliance

Section 15	Deputy Director-General, Primary Industries Principal Director, Biosecurity Principal Director, Fisheries and Compliance Director, Invasive Species and LHPA Liaison
Section 18	Deputy Director-General, Primary Industries Principal Director, Biosecurity Principal Director, Fisheries and Compliance Director, Invasive Species and LHPA Liaison
Section 19	Deputy Director-General, Primary Industries Principal Director, Biosecurity Principal Director, Fisheries and Compliance Director, Invasive Species and LHPA Liaison
Section 25 (2)	Deputy Director-General, Primary Industries Principal Director, Biosecurity Principal Director, Fisheries and Compliance Director, Invasive Species and LHPA Liaison Director, Agricultural Compliance
Section 25 (5)	Deputy Director-General, Primary Industries Principal Director, Fisheries and Compliance

Dated this 19th day of September 2010.

R. F. SHELDRAKE, Director-General, Department of Industry and Investment

NOXIOUS WEEDS ACT 1993

Delegation by the Minister

- I, STEVE WHAN, M.P., Minister for Primary Industry, pursuant to section 66 of the Noxious Weeds Act 1993 ("the Act"), hereby:
- 1. revoke the instrument of delegation titled "Delegation s.34(1)" published in NSW Government Gazette No. 170 on 16 December 1994 at page 7425 and the instrument of delegation titled "Delegation by Minister of functions under section 34 of the Noxious Weeds Act 1993" made by the Minister on 14 September 2004, and any instrument of delegation revived as a result of these revocations;
- 2. delegate the functions conferred or imposed on the Minister by the section of the Act specified in Column 1 of the Schedule to the member of staff of the Department of Industry and Investment who from time to time holds, occupies or performs the duties of the position described opposite in Column 2 of the Schedule.

SCHEDULE

Column 1 Section	Column 2 Position
Section 34	Principal Director, Biosecurity Director, Invasive Species & LHPA Liaison Manager, Weeds Manager, Invasive Species Strategy & Planning Manager, Invasive Species Programs
Section 34A	Deputy Director-General, Primary Industries Principal Director, Biosecurity Director, Invasive Species & LHPA Liaison

Dated this 21st day of September 2010.

STEVE WHAN, M.P., Minister for Primary Industries

NOXIOUS WEEDS ACT 1993

Delegation by the Director-General

I, RICHARD FREDERICK SHELDRAKE, Director-General of the Department of Industry and Investment, pursuant to section 67 of the Noxious Weeds Act 1993 ("the Act"), hereby:

- revoke the instrument of delegation titled "Instrument of Delegation" published in NSW Government Gazette No. 141 of 7 November 2008 at page 10745 and any instrument of delegation revived as a result of this revocation;
- delegate the functions conferred or imposed on the Director-General under the section of the Act specified in Column 1 of the Schedule to the member of staff of the Department of Industry and Investment who from time to time holds, occupies or performs the duties of the position described opposite in Column 2 of the Schedule.

SCHEDULE

Column 1 Section	Column 2 Position
Section 17A (5)	Deputy Director-General, Primary Industries Principal Director, Biosecurity
Section 37 (2)	Deputy Director-General, Primary Industries Principal Director, Biosecurity
Section 42 (1)	Deputy Director-General, Primary Industries Principal Director, Biosecurity Principal Director, Fisheries and Compliance Director, Invasive Species and LHPA Liaison Director, Agricultural Compliance Manager, Invasive Species Strategy and Planning
Section 50 (2)	Deputy Director-General, Primary Industries Principal Director, Biosecurity

	Deputy Director-General, Primary Industries
	Principal Director, Biosecurity

Dated this 19th day of September 2010..

R. F. SHELDRAKE, Director-General,

Department of Industry and Investment

PLANT DISEASES ACT 1924

Delegation by the Director-General

I, RICHARD FREDERICK SHELDRAKE, Director-General of the Department of Industry and Investment, pursuant to section 28C of the Plant Diseases Act 1924 ("the Act"), hereby:

- revoke the instrument of delegation titled "Delegation of Functions of the Director-General" published in NSW Government Gazette No. 134 of 24 October 2008 at page 10371 and any instrument of delegation revived as a result of this revocation; and
- delegate the functions conferred or imposed on the Director-General under the section of the Act specified in Column 1 of the Schedule to the member of staff of the Department of Industry and Investment who from time to time holds, occupies or performs the duties of the position described opposite in Column 2 of the Schedule.

SCHEDULE

Column 1 Section	Column 2 Position
Section 7 (1)	Deputy Director-General, Primary Industries Principal Director, Fisheries and Compliance Director Agricultural Compliance
Section 9 (1) (b)	Deputy Director-General, Primary Industries Principal Director, Fisheries and Compliance
Section 11 (1), (3) and (4)	Deputy Director-General, Primary Industries Director, Agricultural Compliance
Section 13 (1)	Deputy Director-General, Primary Industries Principal Director, Fisheries and Compliance Director Agricultural Compliance
Section 13 (3) (a)	Deputy Director-General, Primary Industries Director, Agricultural Compliance
Section 13B (2)	Deputy Director-General, Primary Industries Principal Director, Fisheries and Compliance

Section 18A (3)	Deputy Director-General, Primary Industries Principal Director, Fisheries and Compliance Director, Agricultural Compliance
Section 18A (4)	Deputy Director-General, Primary Industries Principal Director, Fisheries and Compliance Director, Agricultural Compliance
Section 18A (9) (b)	Deputy Director-General, Primary Industries Principal Director, Fisheries and Compliance Director, Agricultural Compliance
Section 18A (10)	Deputy Director-General, Primary Industries Principal Director, Fisheries and Compliance Director, Agricultural Compliance
Section 19 (3)	Deputy Director-General, Primary Industries Director, Agricultural Compliance
Section 24 (2)	Deputy Director-General, Primary Industries Principal Director, Fisheries and Compliance Director, Agricultural Compliance

Dated this 19th day of September 2010.

R. F. SHELDRAKE, Director-General, Department of Industry and Investment

PLANT DISEASES ACT 1924

Delegation of functions of the Director-General under Proclamations

I, RICHARD FREDERICK SHELDRAKE, Director-General of the Department of Industry and Investment, pursuant to section 28C of the Plant Diseases Act 1924 ("the Act"), hereby:

- revoke the instrument of delegation titled "Delegation of Functions of the Director-General under Proclamation" and published in NSW Government Gazette No. 134 of 24 October 2008 at pages 10370 to 10371 and any instrument of delegation revived as a result of this revocation; and
- 2. delegate the functions conferred or imposed on the Director-General of the Department of Industry and Investment by the Proclamation made pursuant to the Act and specified in Column 1 of the Schedule below, and published in the NSW Government Gazette specified in Column 2 of the Schedule, to the member of staff of the Department of Industry and Investment who from time to time holds, occupies or performs the duties of the positions described below:

Deputy Director-General, Primary Industries, Principal Director, Biosecurity, Principal Director, Fisheries and Compliance.

SCHEDULE

Column 1	Column 2
Proclamation P125	No. 54 on 1/3/2002, pages 1268 – 1269
Proclamation P128	No. 12 on 16/1/2004, pages 203 – 204
Proclamation P129	No. 201 on 1/11/2002, pages 9366 – 9367
Proclamation P132	No. 25 on 24/1/2003, page 458
Proclamation P144	No. 12 on 16/1/2004, pages 202 – 203

Dated this 19th day of September 2010.

R. F. SHELDRAKE, Director-General, Department of Industry and Investment

RURAL LANDS PROTECTION ACT 1998

Delegation by the Director-General

I, RICHARD FREDERICK SHELDRAKE, Director-General of the Department of Industry and Investment, pursuant to section 241 (2) of the Rural Lands Protection Act 1998 ("the Act"), hereby:

- 1. revoke the instrument of delegation published in *NSW Government Gazette* No. 149 of 24 September 2004 at page 7699 and any instrument of delegation revived as a result of this revocation; and
- delegate the functions conferred or imposed on the Director-General under the section of the Act specified in Column 1 of the Schedule to the officer of the Department of Industry and Investment who from time to time holds, occupies or performs the duties of the position described opposite in Column 2 of the Schedule.

SCHEDULE

Column 1 Section	Column 2 Position
Section 56A	Deputy Director-General, Primary Industries Chief Veterinary Officer Deputy Chief Veterinary Officer
Section 140H	Deputy Director-General, Primary Industries Principal Director, Biosecurity
Section 140J	Deputy Director-General, Primary Industries Principal Director, Biosecurity
Section 145 (2)	Deputy Director-General, Primary Industries Principal Director, Biosecurity Director, Invasive Species and LHPA Liaison

_		
((((((((((((((((((((Section 185 and paragraph (d) of definition of "authorising authority" in the Dictionary	Deputy Director-General, Primary Industries Principal Director, Biosecurity Director, Emergencies and Animal Welfare Manager, General Emergency Preparedness and Response Director, Invasive Species and LHPA Liaison Director, Agricultural Compliance Leader, Animal, Plant and Fish Health Emergency Preparedness and Response
,	Section 235	Deputy Director-General, Primary Industries

Dated this 19th day of September 2010.

R. F. SHELDRAKE, Director-General, Department of Industry and Investment

RURAL LANDS PROTECTION ACT 1998

Delegation by the Minister

- I, STEVE WHAN, M.P., Minister for Primary Industries, pursuant to section 241(1) of the Rural Lands Protection Act 1998 ("the Act"), hereby:
- 1. revoke the instrument of delegation titled "Delegation of Authority" made by the Minister on 11 January 2002 in respect of the Minister's functions under section 172(1) of the Act, and any instrument of delegation revived as a result of this revocation; and
- 2. delegate the functions conferred or imposed on the Minister by the section of the Act specified in Column 1 of the Schedule to the member of staff of the Department of Industry and Investment who from time to time holds, occupies or performs the duties of the position described opposite in Column 2 of the Schedule.

SCHEDULE

Column 1	Column 2
Section	Position
Section 172	Director-General Deputy Director-General, Primary Industries Principal Director, Biosecurity Director, Emergencies and Animal Welfare

Dated this 21st day of September 2010.

STEVE WHAN, M.P., Minister for Primary Industries

STOCK DISEASES ACT 1923

Delegation by the Director-General

I, RICHARD FREDERICK SHELDRAKE, Director-General of the Department of Industry and Investment, pursuant to section 22C of the Stock Diseases Act 1923 ("the Act"), hereby:

- 1. revoke the instruments of delegation made by the Director-General under section 22C of the Act on 16 November 2006 and any instrument of delegation revived as a result of this revocation, and
- 2. revoke the authorisations made by the Director-General under clauses 57 (1) and 60 (2) of the Stock Diseases (General) Regulation 2004 on 16 November 2006 and any authorisations revived as a result of this revocation, and
- 3. delegate the functions conferred or imposed on the Director-General under the section of the Act specified in Column 1 of Schedule 1 to the member of staff of the Department of Industry and Investment who from time to time holds, occupies or performs the duties of the position described opposite in Column 2 of Schedule 1, and
- 4. delegate the functions conferred or imposed on the Director-General under the clause of the Stock Diseases Regulation 2009 specified in Column 1 of Schedule 2 to the member of staff of the Department of Industry and Investment who from time to time holds, occupies or performs the duties of the position described opposite in Column 2 of Schedule 2.

SCHEDULE 1 Stock Diseases Act 1923

Column 1 Section	Column 2 Position
Part 3	
Section 6	Deputy Director-General, Primary Industries Principal Director, Fisheries and Compliance Director, Agricultural Compliance
Section 7 (1) (bii)	Deputy Director-General, Primary Industries Principal Director, Biosecurity Director, Animal Biosecurity Manager, Animal Health Programs and Field Veterinary Services
Section 7 (5)	Deputy Director-General, Primary Industries Principal Director, Biosecurity Principal Director, Fisheries and Compliance Director, Animal Biosecurity Director, Biosecurity Enhancement and Information Systems Director, Agricultural Compliance Manager, Biosecurity and Traceability Systems Manager, Animal Health Programs and Field Veterinary Services

Section 8 (1) (c1)	Deputy Director-General, Primary Industries Principal Director, Biosecurity Principal Director, Fisheries and Compliance Director, Agricultural Compliance Director, Animal Biosecurity
	Manager, Animal Biosecurity Strategy and Planning
Section 8 (3)	Deputy Director-General, Primary Industries Principal Director, Biosecurity Principal Director, Fisheries and Compliance Director, Animal Biosecurity Director, Agricultural Compliance Manager, Animal Health Programs and Field Veterinary Services
Section 8 (3A)	Deputy Director-General, Primary Industries Principal Director, Biosecurity Principal Director, Fisheries and Compliance Director, Animal Biosecurity Director, Agricultural Compliance Manager, Animal Health Programs and Field Veterinary Services
Part 4	
Section 12A (1)	Deputy Director-General, Primary Industries Principal Director, Biosecurity Principal Director, Fisheries and Compliance Director, Animal Biosecurity Director, Agricultural Compliance Manager, Animal Health Programs and Field Veterinary Services
Section 15B (6)	Deputy Director-General, Primary Industries Principal Director, Biosecurity Principal Director, Fisheries and Compliance Director, Animal Biosecurity Director, Agricultural Compliance Manager, Animal Health Programs and Field Veterinary Services
Section 16 (5)	Deputy Director-General, Primary Industries Principal Director, Biosecurity Principal Director, Fisheries and Compliance Director, Animal Biosecurity Director, Biosecurity Enhancement and Information Systems Director, Agricultural Compliance Manager, Biosecurity and Traceability Systems Manager, Animal Health Programs and Field Veterinary Services,

Section 18 (3)	Deputy Director-General, Primary Industries Principal Director, Biosecurity Principal Director, Fisheries and Compliance
Part 5	
Section 20B	Deputy Director-General, Primary Industries Principal Director, Biosecurity Principal Director, Fisheries and Compliance Director, Animal Biosecurity Director, Agricultural Compliance Manager, Animal Health Programs and Field Veterinary Services Regional Veterinary Officer
Section 20C (3)	Deputy Director-General, Primary Industries Principal Director, Biosecurity Principal Director, Fisheries and Compliance Director, Animal Biosecurity Director, Agricultural Compliance Manager, Animal Health Programs and Field Veterinary Services Regional Veterinary Officer
Section 20C (3A)	Deputy Director-General, Primary Industries Principal Director, Biosecurity Principal Director, Fisheries and Compliance Director, Animal Biosecurity Director, Agricultural Compliance Manager, Animal Health Programs and Field Veterinary Services Regional Veterinary Officer
Section 20O (3)	Deputy Director-General, Primary Industries Principal Director, Biosecurity Principal Director, Fisheries and Compliance Director, Agricultural Compliance
Part 6	
Section 21	Deputy Director-General, Primary Industries Principal Director, Biosecurity Principal Director, Fisheries and Compliance Director, Agricultural Compliance Director, Animal Biosecurity

SCHEDULE 2 Stock Diseases Regulation 2009

Column 1 Clause	Column 2 Position
Clause 14	Deputy Director-General, Primary Industries Principal Director, Biosecurity Principal Director, Fisheries and Compliance
Clause 16 (2) and (3)	Deputy Director-General, Primary Industries Principal Director, Biosecurity Principal Director, Fisheries and Compliance
Clause 18 (1) and (2)	Deputy Director-General, Primary Industries Principal Director, Biosecurity Principal Director, Fisheries and Compliance Director, Agricultural Compliance Director, Animal Biosecurity Director, Biosecurity Enhancement and Information Systems,
Clause 19	Deputy Director-General, Primary Industries Principal Director, Biosecurity Principal Director, Fisheries and Compliance Director, Animal Biosecurity Director, Biosecurity Enhancement and Information Systems Director, Agricultural Compliance
Clause 20	Deputy Director-General, Primary Industries Principal Director, Biosecurity Principal Director, Fisheries and Compliance Director, Animal Biosecurity Director, Biosecurity Enhancement and Information Systems Director, Agricultural Compliance
Clause 36 (1) and (2)	Deputy Director-General, Primary Industries Principal Director, Biosecurity Principal Director, Fisheries and Compliance Director, Animal Biosecurity Director, Biosecurity Enhancement and Information Systems Director, Agricultural Compliance
Clause 38 (5)	Deputy Director-General, Primary Industries Principal Director, Biosecurity Principal Director, Fisheries and Compliance,

Clause 40	Deputy Director-General, Primary Industries Principal Director, Biosecurity Principal Director, Fisheries and Compliance Director, Animal Biosecurity Director, Biosecurity Enhancement and Information Systems Director, Agricultural Compliance
Clause 42 (2) and (3)	Deputy Director-General, Primary Industries Principal Director, Biosecurity Principal Director, Fisheries and Compliance Director, Biosecurity Enhancement and Information Systems
Clause 43	Deputy Director-General, Primary Industries Principal Director, Biosecurity Principal Director, Fisheries and Compliance Director, Animal Biosecurity Director, Biosecurity Enhancement and Information Systems
Clause 44	Deputy Director-General, Primary Industries Principal Director, Biosecurity Principal Director, Fisheries and Compliance Director, Biosecurity Enhancement and Information Systems Director, Agricultural Compliance
Clause 45	Deputy Director-General, Primary Industries Principal Director, Biosecurity Principal Director, Fisheries and Compliance
Clause 46 (1)	Deputy Director-General, Primary Industries Principal Director, Biosecurity Principal Director, Fisheries and Compliance Director, Biosecurity Enhancement and Information Systems
Clause 46 (3) (b)	Deputy Director-General, Primary Industries Principal Director, Biosecurity Principal Director, Fisheries and Compliance Director, Animal Biosecurity Director, Biosecurity Enhancement and Information Systems Director, Agricultural Compliance Manager, Biosecurity and Traceability Systems
Clause 46 (6)	Deputy Director-General, Primary Industries Principal Director, Biosecurity Principal Director, Fisheries and Compliance

	Director, Animal Biosecurity Director, Biosecurity Enhancement and Information Systems Director, Agricultural Compliance Manager, Biosecurity and Traceability Systems
Clause 48 (3)	Deputy Director-General, Primary Industries Principal Director, Biosecurity Principal Director, Fisheries and Compliance
Clause 50	Deputy Director-General, Primary Industries Principal Director, Biosecurity Principal Director, Fisheries and Compliance
Clause 51	Deputy Director-General, Primary Industries Principal Director, Biosecurity Principal Director, Fisheries and Compliance
Clause 52	Deputy Director-General, Primary Industries Principal Director, Biosecurity Principal Director, Fisheries and Compliance
Clause 56	Deputy Director-General, Primary Industries Principal Director, Biosecurity Principal Director, Fisheries and Compliance Director, Animal Biosecurity Director, Biosecurity Enhancement and Information Systems Director, Agricultural Compliance Manager, Biosecurity and Traceability Systems Manager, Animal Health Programs and Field Veterinary Services
Clause 66	Deputy Director-General, Primary Industries Principal Director, Fisheries and Compliance Director, Agricultural Compliance
Clause 69 (4)	Deputy Director-General, Primary Industries Principal Director, Biosecurity Principal Director, Fisheries and Compliance Director, Animal Biosecurity Director, Biosecurity Enhancement and Information Systems Director, Agricultural Compliance Manager, Biosecurity and Traceability Systems Manager, Animal Health Programs and Field Veterinary Services Regional Veterinary Officer

Clause 70 (2)	Deputy Director-General, Primary Industries Principal Director, Biosecurity Principal Director Fisheries and Compliance
Clause 71 (1) (c) (iv)	Deputy Director-General, Primary Industries Principal Director, Biosecurity Principal Director, Fisheries and Compliance

Dated this 19th day of September 2010.

R. F. SHELDRAKE,
Director-General,
Department of Industry and Investment

STOCK (CHEMICAL RESIDUES) ACT 1975

Delegation by the Minister

- I, STEVE WHAN, M.P., Minister for Primary Industries, pursuant to section 13A of the Stock (Chemical Residues) Act 1975 ("the Act"), hereby:
- revoke the instruments of delegation published in the NSW Government Gazette specified in Column 1 of Schedule 1 with the title specified opposite in Column 2 of Schedule 1, and any instrument of delegation revived as a result of these revocations; and
- 2. pursuant to section 13A(2)(a) of the Act, delegate the powers, authorities, duties and functions conferred or imposed on the Minister by the section of the Act specified in Column 1 of Schedule 2 to the officer of the Department of Industry and Investment who from time to time holds, occupies or performs the duties of the position described opposite in Column 2 of Schedule 2; and
- 3. pursuant to section 13A(2)(b) of the Act and clause 8 of the Stock (Chemical Residues) Regulation 2010, delegate the powers, authorities, duties and functions conferred or imposed on the Minister by the section of the Act specified in Column 1 of Schedule 3 to an inspector who is a member of staff of a Livestock Health and Pest Authority and who from time to time holds, occupies or performs the duties of the position described opposite in Column 2 of Schedule 3.

In this instrument of delegation:

"inspector" means an inspector appointed under the Stock Diseases Act 1923,

"Livestock Health and Pest Authority" means a livestock health and pest authority constituted under the Rural Lands Protection Act 1998 for a livestock health and pest district constituted under that Act.

SCHEDULE 1
Revoked instruments of delegation

Column 1	Column 2
NSW Government Gazette	Title of instrument
GG No. 27 of 5 March 1999 at page 1775	"Delegation of the Minister's powers and functions in respect of giving detention notices"

GG No. 161 of 26 October 2001 at page 8772	"DELEGATION" (in respect of powers under section 8(3) of the Act)
GG No. 161 of 26 October 2001 at page 8772	"DELEGATION" (in respect of powers under section 9(2) of the Act)
GG No. 139 on 11 November 2005 at page 9386	"Delegation"

SCHEDULE 2

Column 1 Section	Column 2 Position
Section 8(1), (2), (3A) & (4)	Principal Director, Biosecurity Director, Animal Biosecurity Manager, Animal Health Programs and Field Veterinary Services Strategy Leader, Residue Management Regional Veterinary Officer
Section 8(3)	Principal Director Biosecurity Director Animal Biosecurity Manager Animal Health Programs and Field Veterinary Services Strategy Leader Residue Management Regional Veterinary Officer
Section 9(2)	Principal Director, Biosecurity Director, Animal Biosecurity Manager, Animal Health Programs and Field Veterinary Services Strategy Leader, Residue Management Regional Veterinary Officer
Section 12C(b)	Principal Director, Biosecurity Director, Animal Biosecurity

SCHEDULE 3

Column 1	Column 2
Section	Position
Section 8(3)	Senior District Veterinarian
Section 9(2)	Senior District Veterinarian

Dated this 21st day of September 2010.

STEVE WHAN, M.P., Minister for Primary Industries

MINERAL RESOURCES

NOTICE is given that the following applications have been received:

REQUEST FOR CANCELLATION OF AUTHORITY

(06-7073)

Exploration Licence No. 6730, GOLD FIELDS AUSTRALASIA PTY LTD, (ACN 087 624 600), Counties of Tandora and Livingstone, area of 324 units. Application for Cancellation was received on 17 September 2010.

EXPLORATION LICENCE APPLICATIONS

(T10-0204)

No. 4071, ELEPHANT MINES PTY LIMITED (ACN 097 799 025), area of 5 units, for Group 1, dated 7 September 2010. (Sydney Mining Division).

(T10-0215)

No. 4079, WINDORA EXPLORATION PTY LTD (ACN 143 563 133), area of 100 units, for Group 1, dated 15 September 2010. (Orange Mining Division).

(T10-0216)

No. 4080, WINDORA EXPLORATION PTY LTD (ACN 143 563 133), area of 100 units, for Group 1, dated 15 September 2010. (Orange Mining Division).

(T10-0217)

No. 4081, NEWMONT EXPLORATION PTY LTD (ACN 006 306 690), area of 65 units, for Group 1, dated 21 September 2010. (Orange Mining Division).

STEVE WHAN, M.P., Minister for Primary Industries

NOTICE is given that the following application has been granted:

EXPLORATION LICENCE APPLICATION

(09-1251)

No. 3772, now Exploration Licence No. 7603, BORAL LIMITED (ACN 008 421 761), County of Camden, Map Sheet (8928, 8929), area of 6135 hectares, for Group 9, dated 19 August 2010, for a term until 19 August 2015.

STEVE WHAN, M.P., Minister for Primary Industries

NOTICE is given that the following applications for renewal have been received:

(T98-1062)

Exploration Licence No. 5534, RIMFIRE PACIFIC MINING NL (ACN 006 911 744), area of 40 units. Application for renewal received 21 September 2010.

(T00-0076)

Exploration Licence No. 5792, TEMPLAR RESOURCES PTY LTD (ACN 085 644 944), area of 105 units. Application for renewal received 16 September 2010.

(10-6573)

Exploration Licence No. 6009, JERVOIS MINING LIMITED (ACN 007 626 575), area of 23 units. Application for renewal received 17 September 2010.

(10-6574)

Exploration Licence No. 6016, CENTRAL WEST GOLD NL (ACN 003 078 591), area of 1 units. Application for renewal received 17 September 2010.

(T04-0063)

Exploration Licence No. 6323, BOUNTY RESOURCES PTY LIMITED (ACN 108 458 420), area of 10 units. Application for renewal received 17 September 2010.

(06-4081)

Exploration Licence No. 6648, ICON RESOURCES LTD (ACN 115 009 106), area of 19 units. Application for renewal received 16 September 2010.

(06-0124)

Exploration Licence No. 6652, D'AGUILAR GOLD LIMITED (ACN 052 354 837), area of 12 units. Application for renewal received 20 September 2010.

(T09-0026)

Exploration Licence No. 7219, PANGAEA MINERALS PTY LIMITED (ACN 120 631 316), area of 141 units. Application for renewal received 17 September 2010.

(T08-0057)

Exploration Licence No. 7220, PANGAEA MINERALS PTY LIMITED (ACN 120 631 316), area of 22 units. Application for renewal received 17 September 2010.

(T08-0058)

Exploration Licence No. 7221, PANGAEA MINERALS PTY LIMITED (ACN 120 631 316), area of 21 units. Application for renewal received 17 September 2010.

(T08-0101)

Exploration Licence No. 7224, AUSTRALIAN GOLD INVESTMENTS LIMITED (ACN 124 873 507), area of 22 units. Application for renewal received 15 September 2010.

(T08-0084)

Exploration Licence No. 7246, GOLDMINCO CORPORATION (ACN 669 382 832), area of 70 units. Application for renewal received 16 September 2010.

STEVE WHAN, M.P., Minister for Primary Industries

REFUSAL OF APPLICATIONS FOR RENEWAL

NOTICE is given that the applications for renewal in respect of the following authorities have been refused:

(07-0178)

Exploration Licence No. 6914, TOU MINING PTY LTD (ACN 124 844 284), County of Cooper, Map Sheet (8230), area of 38 units. The authority ceased to have effect on 20 September 2010.

(07-0319)

Exploration Licence No. 6968, COMMISSIONERS GOLD LIMITED (ACN 115 845 942), Counties of Bathurst and Wellington, Map Sheet (8731), area of 50 units. The authority ceased to have effect on 20 September 2010.

(T07-0514)

Exploration Licence No. 7109, COMMISSIONERS GOLD LIMITED (ACN 115 845 942), County of Westmoreland, Map Sheet (8830), area of 41 units. The authority ceased to have effect on 20 September 2010.

STEVE WHAN, M.P., Minister for Primary Industries

CANCELLATION OF AUTHORITY AT REQUEST OF HOLDER

NOTICE is given that the following authority has been cancelled:

(07-0132)

Exploration Licence No. 6804, MINOTAUR OPERATIONS PTY LTD (ACN 108 925 284), County of Menindee and County of Yancowinna, Map Sheet (7133, 7134), area of 55 units. Cancellation took effect on 21 September 2010.

STEVE WHAN, M.P., Minister for Primary Industries

TRANSFER

(T01-0328)

Mining Lease No. 1329 (Act 1992), formerly held by GOSFORD QUARRIES (PROPERTIES) PTY LIMITED (ACN 001 226 875) has been transferred to AUSTRALIAN DOLOMITE COMPANY PTY LIMITED (ACN 000 810 551). The transfer was registered on 21 September 2010.

STEVE WHAN, M.P., Minister for Primary Industries

EXPIRY

Mining Lease No. 1217 (Act 1973), ADE ENVIRONMENTAL PTY LTD (ACN 111 779 232), Parish of North Barraba, County of Darling; and Parish of Piedmont, County of Murchison. This title expired on 20 September 2010.

STEVE WHAN, M.P., Minister for Primary Industries

Land and Property Management Authority

ARMIDALE OFFICE

108 Faulkner Street (PO Box 199A), Armidale NSW 2350 Phone: (02) 6770 3100 Fax (02) 6771 5348

NOTIFICATION OF CLOSING OF ROAD

IN pursuance of the provisions of the Roads Act 1993, the road hereunder described is closed and the land comprised therein ceases to be a public road and the rights of passage and access that previously existed in relation to the road are extinguished. On road closing, title to the land comprising the former public road vests in the body specified in the Schedule hereunder.

TONY KELLY, M.L.C., Minister for Lands

Description

Land District - Walcha; L.G.A. - Walcha

Road Closed: Lot 1, DP 1150917 at Walcha, Parish Aspley, County Vernon.

File No.: AE06 H 228.

Schedule

On closing, the land within Lot 1, DP 1150917 remains vested in the State of New South Wales as Crown Land.

Description

Land District - Armidale; L.G.A. - Armidale Dumaresq

Road Closed: Lot 1, DP 1152391 at Armidale, Parish Armidale, County Sandon.

File No.: AE07 H 69.

Schedule

On closing, the land within Lot 1, DP 1152391 remains vested in the State of New South Wales as Crown Land.

Description

Land District - Tenterfield; L.G.A. - Tenterfield

Road Closed: Lots 1 and 2, DP 1147980 at Rivertree and Upper Tooloom, Parishes Reid and Clarence, County Buller.

File No.: AE06 H 23.

Schedule

On closing, the land within Lots 1 and 2, DP 1147980 remains vested in the State of New South Wales as Crown Land.

Description

Land District - Armidale; L.G.A. - Armidale Dumaresq

Road Closed: Lot 1, DP 1155665 at Armidale, Parish Dumaresq, County Sandon.

File No.: 10/04350.

Schedule

On closing, the land within Lot 1, DP 1155665 remains vested in the State of New South Wales as Crown Land.

DUBBO OFFICE

142 Brisbane Street (PO Box 865), Dubbo NSW 2830 Phone: (02) 6883 3300 Fax: (02) 6882 6920

REVOCATION OF RESERVATION OF CROWN LAND

PURSUANT to section 90 of the Crown Lands Act 1989, the reservation of Crown Land specified in Column 1 of the Schedules hereunder, is revoked to the extent specified opposite thereto in Column 2 of the Schedules.

TONY KELLY, M.L.C., Minister for Lands

SCHEDULE 1

Column 1 Column 2

Land District: Coonamble.
Local Government Area:
Coonamble Shire Council.
Locality: Gelambula.

The whole being Lot 36, DP 754210, Parish Gelambula, County Leichhardt, of an area of 129.5 hectares.

Reserve No.: 77973. Public Purpose: Generally. Notified: 23 September 1955.

File No.: No file.

Note: Land is now freehold.

SCHEDULE 2

Column 1 Column 2

Land District: Wellington.

Local Government Area:

Mid-Western Regional

Council.

The part being Lot 120, DP
704131, Parish Muckerwa,
County Wellington, of an
area of 94.39 hectares.

Locality: Peppermills Point. Reserve No.: 80130. Public Purpose: Generally. Notified: 15 November 1957.

Lot 120, DP 704131, Parish Muckerwa, County Wellington. File No.: 08/9745.

Note: Purchase of Perpetual Lease 162913 by D. T., S. P. and J. A. Bailey.

SCHEDULE 3

Column 1 Column 2

Land District: Nyngan.

Local Government Area:
Bogan Shire Council.
Locality: Bogan.

The whole being Lot 5, DP 751304, Parish Antares,
County Canbelego, of an area of 2429 hectares.

Reserve No.: 94194.

Public Purpose: Future public

requirements.

Notified: 16 January 1981.

File No.: 07/3633.

Note: Purchase of Perpetual Lease 109363 by J. C. and D.

C. Hudson.

ROADS ACT 1993

ORDER

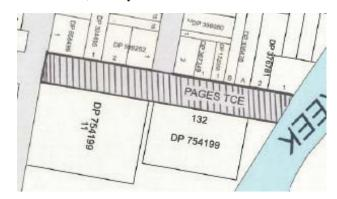
Transfer of a Crown Road to a Council

IN pursuance of the provisions of section 151, Roads Act 1993, the Crown road specified in Schedule 1 is transferred to the Roads Authority specified in Schedule 2 hereunder, as from the date of publication of this notice and as from that date, the road specified in Schedule 1 ceases to be a Crown road.

TONY KELLY, M.L.C., Minister for Lands

SCHEDULE 1

The Crown public road west of Lots 11 and 132 in DP 754199 and 1 in DP 1151756, known as Pages Terrace as highlighted in black hatching on associated diagram, Parish of Coonamble, County of Leichhardt.



SCHEDULE 2

Road Authority: Coonamble Shire Council.

File No.: W472553.

Council's Reference: L11+ST14 - 33015 - JJG JM.

GOULBURN OFFICE

159 Auburn Street (PO Box 748), Goulburn NSW 2580 Phone: (02) 4824 3700 Fax: (02) 4822 4287

ORDER

Correction of Defective Instrument

IN pursuance of the provisions of the Roads Act 1993, section 257, the Instrument contained within *New South Wales Government Gazette* No. 114, dated 10 September 2010, Folio 4424, under the heading "GOULBURN OFFICE, Notification of Closing of a Road, DESCRIPTION, Parish – Murringo, County – Monteagle. The words under Schedule -"Lot 1, DP 1149284" is hereby deleted and replaced with the words "Lot 2, DP 1149284".

File No.: 09/07765:JK.

APPOINTMENT OF TRUST BOARD MEMBERS

PURSUANT to section 93 of the Crown Lands Act 1989, the persons whose names are specified in Column 1 of the Schedule hereunder, are appointed for the terms of office specified, as members of the trust board for the reserve trust specified opposite thereto in Column 2, which has been established and appointed as trustee of the reserve referred to opposite thereto in Column 3 of the Schedule.

TONY KELLY, M.L.C., Minister for Lands

SCHEDULE

Column 1
Ray CHAMBERS (new member).

Column 2
Robertson
Showground

Trust.

Column 3

Reserve No.: 180002. Public Purpose: Showground. Notified: 27 June 1986. File No.: GB91 R 4.

Term of Office

For a term commencing the date of this notice and expiring 6 December 2012.

NOTIFICATION OF CLOSING OF A ROAD

IN pursuance of the provisions of the Roads Act 1993, the road hereunder described is closed and the lands comprised therein cease to be public road and the rights of passage and access that previously existed in relation to the road is extinguished. Upon closing, title to the land, comprising the former public road, vests in the body specified in the Schedule hereunder.

TONY KELLY, M.L.C., Minister for Lands

Description

Parish – Binda; County – Georgiana; Land District – Crookwell; L.G.A. – Upper Lachlan

Lot 1, DP 1151302 (not being land under the Real Property Act).

File No.: GB05 H 167:JK.

Schedule

On closing, the title for the land in Lot 1, DP 1151302 remains vested in the State of New South Wales as Crown Land.

Description

Parish – Yarralaw; County – Argyle; Land District – Goulburn; L.G.A. – Goulburn Mulwaree

Lot 1, DP 1155839 (not being land under the Real Property Act).

File No.: GB05 H 456:JK.

Schedule

On closing, the title for the land in Lot 1, DP 1155839 remains vested in the State of New South Wales as Crown Land.

GRAFTON OFFICE

76 Victoria Street (PO Box 272), Grafton NSW 2460 Phone: (02) 6640 3400 Fax: (02) 6642 5375

ADDITION TO RESERVED CROWN LAND

PURSUANT to section 88 of the Crown Lands Act 1989, the Crown Land specified in Column 1 of the Schedule hereunder, is added to the reserved land specified opposite thereto in Column 2 of the Schedule.

> TONY KELLY, M.L.C.. Minister for Lands

SCHEDULE

Column 1

Land District: Casino. Local Government Area: Kyogle Council. Locality: Tabulam. Lot 7308, DP 1152127, Parish Tabulam, County Drake.

Lot 7310, DP 1152128, Parish Tabulam, County Drake

Area: 16.86 hectares. File No.: GF02 R 46. Column 2

Reserve No.: 84819. Public Purpose: Public recreation and access. Notified: 26 March 1964. Lot 7016, DP 1026322, Parish Tabulam, County

Drake.

Lot 7015, DP 1026322, Parish Tabulam, County Drake

New Area: 22.48 hectares.

ROADS ACT 1993

ORDER

Transfer of a Crown Road to a Council

IN pursuance of the provisions of section 151, Roads Act 1993, the Crown roads specified in Schedule 1 is hereby transferred to the Roads Authority specified in Schedule 2 hereunder, as from the date of publication of this notice and as from the date, the road specified in Schedule 1, ceases to be Crown road.

> TONY KELLY, M.L.C., Minister for Lands

SCHEDULE 1

Parish – Terranora; County – Rous; Land District – Murwillumbah: Shire - Tweed Shire Council

Crown public roads comprised in Cunningham Street from Sullivan Street to Faulkner Street, Robert Street from Cunningham Street to Hourigan Street and Hourigan Street from Robert Street to Sullivan Street including the respective intersections and Turner Street from Cunningham Street to western boundary of Lot 1, DP 588267.

Width to be Transferred: Whole width.

SCHEDULE 2

Roads Authority: Tweed Shire Council.

Council's Reference: Crown Road Transfer.

LPMA Reference: 10/14591.

SCHEDULE 1

Parish – *Dunbible*; *County* – *Rous*; Land District – Murwillumbah; Shire - Tweed Shire Council

Crown public road commencing from the north western corner of Lot 20, DP 809316 and connecting Amarillo Drive to the southern boundary of Bakers Road Byangum.

Width to be transferred: Whole width.

SCHEDULE 2

Roads Authority: Tweed Shire Council.

Council's Reference: GR3/12/11. LPMA Reference: 09/04184.

DECLARATION OF LAND TO BE CROWN LAND

PURSUANT to section 138 of the Crown Lands Act 1989, the land described in the Schedule hereunder, is declared to be Crown Land within the meaning of that Act.

> TONY KELLY, M.L.C., Minister for Lands

SCHEDULE

Land District – Murwillumbah; Parish – Brunswick; County - Rous;

Local Government Area - Byron Shire Council

Lot 40 in Deposited Plan 1134059, of 1277 square metres at Brunswick Heads, being land said to be in the possession of Roads and Traffic Authority of New South Wales.

Note: It is intended to add this land to Reserve 74701 for public recreation, notified 18 January 1952.

File No.: 08/9718.

NOTIFICATION OF CLOSING OF ROAD

IN pursuance of the provisions of the Roads Act 1993, the road hereunder described is closed and the land comprised therein ceases to be a public road and the rights of passage and access that previously existed in relation to the road are extinguished. On road closing, title to the land comprising the former public road vests in the body specified in the Schedule hereunder.

> TONY KELLY, M.L.C., Minister for Lands

Description

Land District – Grafton; L.G.A. – Coffs Harbour

Road Closed: Lot 2, DP 1151322 at Bucca, Parish Orara, County Fitzroy.

File No.: 09/06823.

Schedule

On closing, the land within Lot 2, DP 1151322 remains vested in the State of New South Wales as Crown Land.

Description

Land District - Murwillumbah; L.G.A. - Tweed

Road Closed: Lots 1 and 2, DP 1155227 at Kunghur, Parish Kunghur, County Rous.

File No.: 08/10873.

Schedule

On closing, the land within Lots 1 and 2, DP 1155227 remains vested in the State of New South Wales as Crown Land.

Description

Land District - Grafton; L.G.A. - Clarence Valley

Road Closed: Lot 1, DP 1154428 at Lower Southgate, Parish Southgate, County Clarence.

File No.: GF06 H 219.

Schedule

On closing, the land within Lot 1, DP 1154428 remains vested in the State of New South Wales as Crown Land.

Description

Land District - Casino; L.G.A. - Kyogle

Road Closed: Lot 2, DP 1153929 at Upper Horseshoe Creek, Parish Fairy Mount, County Rous.

File No.: GF05 H 771.

Schedule

On closing, the land within Lot 2, DP 1153929 remains vested in the State of New South Wales as Crown Land.

GRIFFITH OFFICE

2nd Floor, Griffith City Plaza,

120-130 Banna Avenue (PO Box 1030), Griffith NSW 2680

Phone: (02) 6960 3600 Fax: (02) 6962 5670

NOTIFICATION OF CLOSING OF PUBLIC ROAD

IN pursuance of the provisions of the Roads Act 1993, the road hereunder described is closed and the land comprised therein ceases to be a public road and the rights of passage and access that previously existed in relation to the road are extinguished. Upon closing, title to the land, comprising the former public road, vests in the body specified in the Schedule hereunder.

TONY KELLY, M.L.C., Minister for Lands

Description

Parish – Jondaryan; County – Cooper; Land District – Mirrool; L.G.A. – Griffith

Road Closed: Lots 1 and 2, DP 1154293.

File No.: 09/02931 (MR).

Schedule

On closing, title to the land comprised in Lots 1 and 2 remains vested in the Crown as Crown Land.

HAY OFFICE

126 Lachlan Street (PO Box 182), Hay NSW 2711 Phone: (02) 6993 1800 Fax: (02) 6993 1135

ERRATUM

IN the notice appearing in the *New South Wales Government Gazette* of the 10th September 2010, Folio 4428, under the heading of "NOTIFICATION OF CLOSING OF PUBLIC ROAD" under the headings "Description" Parishes read Tabbita and Boorga should be deleted and replaced by Parishes of Munro and Kooba.

File No.: HY 95 H20.

TONY KELLY, M.L.C., Minister for Lands

MAITLAND OFFICE

Corner Newcastle Road and Banks Street (PO Box 6), East Maitland NSW 2323 Phone: (02) 4937 9300 Fax: (02) 4934 2252

APPOINTMENT OF TRUST BOARD MEMBERS

PURSUANT to section 93 of the Crown Lands Act 1989, the persons whose names are specified in Column 1 of the Schedule hereunder, are appointed for the terms of office specified, as members of the trust board for the reserve trust specified opposite thereto in Column 2, which has been established and appointed as trustee of the reserve referred to opposite thereto in Column 3 of the Schedule.

TONY KELLY, M.L.C., Minister for Lands

SCHEDULE

Column 1 Column 3 Column 2 Leonie Elizabeth Joy Cummings Reserve No.: 170023. **JOHNSON** Centre (R170023) Public Purpose: Community (new member) Reserve Trust. centre Valma Adele Notified: 31 October 1986. RUTHERFORD File No.: MD83 R 17. (new member), Helen Joy CUMMINGS (new member), Chad WATSON (new member), Marilyn EADE (new member). Belinda SMITH (new member).

Term of Office

For a term commencing the date of this notice and expiring 23 September 2015.

NOTIFICATION OF CLOSING OF ROAD

IN pursuance of the provisions of the Roads Act 1993, the road hereunder described is closed and the land comprised therein ceases to be a public road and the rights of passage and access that previously existed in relation to the road are extinguished. On road closing, title to the land comprising the former public road vests in the body specified in the Schedule hereunder.

TONY KELLY, M.L.C., Minister for Lands

Description

Parishes – Tillegra and Dungog; County – Durham; Land District – Dungog; Local Government Area – Dungog

Road Closed: Lots 106, 107, 108 and 109, DP 1142437 and Lots 3, 4, 5, 6, 7 and 8, DP 878704 at Sugarloaf.

File No.: 10/01501.

Schedule

On closing, the land within Lots 106, 107 108 and 109, DP 1142437 and Lots 3, 4, 5, 6, 7, and 8, DP 878704 remains vested in Dungog Shire Council as operational land for the purposes of the Local Government Act 1993.

Council's Reference: EF10/01501 tagw.

MOREE OFFICE

Frome Street (PO Box 388), Moree NSW 2400 Phone: (02) 6752 5055 Fax: (02) 6752 1707

NOTIFICATION OF CLOSING OF ROADS

IN pursuance of the provisions of the Roads Act 1993, the roads hereunder described are closed and the land comprised therein ceases to be public road and the rights of passage and access that previously existed in relation to the roads is extinguished. On road closing, title to the land comprising the former public roads vests in the body specified in the Schedule hereunder.

TONY KELLY, M.L.C., Minister for Lands

Description

Land District – Bingara; Council – Gwydir Shire; Parishes – Bingara and Dinoga; County – Murchison

Road Closed: Lot 1 in DP 1154583.

File No.: ME05 H 138.

Schedule

On closing, title to the land within Lot 1 in DP 1154583 remains vested in the State of New South Wales as Crown Land.

NEWCASTLE OFFICE 437 Hunter Street, Newcastle NSW 2300 (PO Box 2185, Dangar NSW 2309 Phone: (02) 4920 5000 Fax: (02) 4925 3489

NOTICE OF PUBLIC PURPOSE PURSUANT TO SECTION 34A (2) (B) OF THE CROWN LANDS ACT 1989

PURSUANT to section 34A(2)(b) of the Crown Lands Act 1989, the Crown reserve specified in Column 1 of the Schedule is to be occupied for the additional purpose specified in Column 2 of the Schedule.

TONY KELLY, M.L.C., Minister for Lands

SCHEDULE

Column 1 Column 2

Reserve No.: 86091. Communication facilities.

Public Purpose: Public

recreation.

Notified: 2 December 1966. Locality: Merrylands.

NEW SOUTH WALES GOVERNMENT GAZETTE No. 117

NOWRA OFFICE

5 O'Keefe Avenue (PO Box 309), Nowra NSW 2541 Phone: (02) 4428 9100 Fax: (02) 4421 2172

NOTIFICATION OF CLOSING OF ROAD

IN pursuance of the provisions of the Roads Act 1993, the road hereunder described is closed and the land comprised therein ceases to be public road and the rights of passage and access that previously existed in relation to the road are extinguished. On road closing, title to the land comprising the former public road vests in the body specified in the Schedule hereunder.

TONY KELLY, M.L.C., Minister for Lands

Description

Parish – Cookbundoon; County – Argyle; Land District – Goulburn; Local Government Area – Upper Lachlan

Road Closed: Lot 1, DP 1155569 at Greenwich Park.

File No.: GB05 H 560.

Schedule

On closing, the land within Lot 1, DP 1155569 remains vested in the State of New South Wales as Crown Land.

Description

Parish – Southend; County – Cumberland; Land District – Metropolitan; Local Government Area – Wollongong

Road Closed: Lot 92, DP 1150456 at Austinmer.

File No.: 07/5680.

Schedule

On closing, the land within Lot 92, DP 1150456 becomes vested in the State of New South Wales as Crown Land.

Council Reference: 28.15.01.039.

Description

Parish – Wallaya; County – Camden; Land District – Kiama; Local Government Area – Kiama

Road Closed: Lot 1, DP 1148665 at Upper Kangaroo Valley.

File No.: NA05 H 230.

Schedule

On closing, the land within Lot 1, DP 1148665 remains vested in the State of New South Wales as Crown Land.

Description

Parish – Gnupa; County – Auckland; Land District – Bega; Local Government Area – Bega Valley

Road Closed: Lot 4, DP 1154712 at Lochiel.

File No.: 09/18590.

Schedule

On closing, the land within Lot 4, DP 1154712 remains vested in the State of New South Wales as Crown Land.

Description

Parish – Quialigo; County – Argyle; Land District – Goulburn; Local Government Area – Goulburn Mulwaree

Road Closed: Lots 1-2, DP 1155661 at Quialigo.

File No.: 09/18590.

Schedule

On closing, the land within Lots 1-2, DP 1155661 remains vested in the State of New South Wales as Crown Land.

Description

Parish – Moruya; County – Dampier; Land District – Moruya; Local Government Area – Eurobodalla

Road Closed: Lot 2, DP 1153557 at Moruya.

File No.: 09/09599.

Schedule

On closing, the land within Lot 2, DP 1153557 remains vested in the State of New South Wales as Crown Land.

Description

Parish – Binalong; County – Harden; Land District – Boorowa; Local Government Area – Yass Valley

Road Closed: Lot 1, DP 1154715 at Binalong.

File No.: 09/18758.

Schedule

On closing, the land within Lot 1, DP 1154715 remains vested in the State of New South Wales as Crown Land.

Description

Parish – Wollongong; County – Camden; Land District – Kiama; Local Government Area – Wollongong

Road Closed: Lot 10, DP 1152574 at Port Kembla.

File No.: NA02 H 305.

Schedule

On closing, the land within Lot 10, DP 1152574 remains vested in Wollongong City Council as "Operational land".

Council Reference: SU19717.

REVOCATION OF RESERVATION OF CROWN LAND

PURSUANT to section 90 of the Crown Lands Act 1989, the reservation of Crown Land specified in Column 1 of the Schedule hereunder, is revoked to the extent specified opposite thereto in Column 2 of the Schedule.

TONY KELLY, M.L.C., Minister for Lands

SCHEDULE

Column 1 Column 2

Land District: Boorowa.
Local Government Area:
Yass Valley.
Parishes: Binalong and
Illalong.
Reserve Nos: 753591 and
That part being Lots 3 and
4, DP 1154715 (closed road
and severed land vide
Gazette 29/12/1916, Folio
7840), Parishes Binalong
and Illalong, County Harden.

753619. Area of about 9827 square metres.

Public Purpose: Future public requirements. Notified: 29 June 2007. File No.: 09/18758.

Note: It is intended to sell the revoked part being closed road and severed land by way of Private Treaty Sale

to the adjoining owner.

ORANGE OFFICE

92 Kite Street (PO Box 2146), Orange NSW 2800 Phone: (02) 6391 4300 Fax: (02) 6362 3896

APPOINTMENT OF TRUST BOARD MEMBERS

PURSUANT to section 93 of the Crown Lands Act 1989, the persons whose names are specified in Column 1 of the Schedule hereunder, are appointed for the terms of office specified, as members of the trust board for the reserve trust specified opposite thereto in Column 2, which has been established and appointed as trustee of the reserve referred to opposite thereto in Column 3 of the Schedule.

TONY KELLY, M.L.C., Minister for Lands

SCHEDULE

Column 1Column 2Column 3Anthony UelTrundleReserve No.: 17583.SIMMONSRacecoursePublic Purpose: Racecourse.(re-appointment),Trust.Notified: 27 May 1893.Thomas WilliamFile No.: OE80 R 320.

QUADE (new member), Gary Noel EYRE (re-appointment), Sarah WRIGHT (re-appointment).

Term of Office

For a term commencing the date of this notice and expiring 23 September 2015.

SYDNEY METROPOLITAN OFFICE

Level 12, Macquarie Tower, 10 Valentine Avenue, Parramatta 2150 (PO Box 3935, Parramatta NSW 2124)

Phone: (02) 8836 5300 Fax: (02) 8836 5365

RESERVATION OF CROWN LAND

PURSUANT to section 87 of the Crown Lands Act 1989, the Crown Land specified in Column 1 of the Schedule hereunder, is reserved as specified opposite thereto in Column 2 of the Schedule.

TONY KELLY, M.L.C., Minister for Lands

SCHEDULE

Column 1 Column 2

Land District: Metropolitan.

Local Government Areas:

Manly and Warringah.

Reserve No.: 1028748.

Public Purpose: Surfing and recreation.

Locality: Manly.
Parish: Manly Cove.
County: Cumberland.
Lot 7336, DP 1153371.
Area: 276.4 hectares.
File No.: 09/09601.

Note: Existing reservations are not affected by this

notification.

APPOINTMENT OF RESERVE TRUST AS TRUSTEE OF RESERVE

PURSUANT to section 92(1) of the Crown Lands Act 1989, the reserve trust specified in Column 1 of the Schedule hereunder, is appointed as trustee of that part of the reserve as specified opposite thereto in Column 2 of the Schedule.

TONY KELLY, M.L.C., Minister for Lands

SCHEDULE

Column 1 Column 2

Pennant Hills Park (R45012)

Reserve Trust.

Part Reserve No. 45012, for the public purpose of public recreation, notified in the *New South Wales Government Gazette* of 15 June 1910, Folio 3389, being Lot 1 in Deposited Plan 883213. File No.: MN85 R 157/2.

ROADS ACT 1993

ORDER

Transfer of a Crown Road to Council

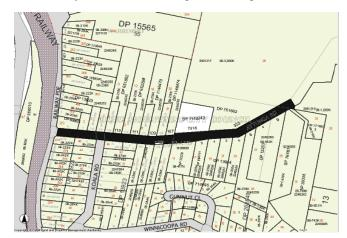
IN pursuance of the provisions of section 151, Roads Act 1993, the Crown road specified in Schedule 1 is transferred to the Roads Authority specified in Schedule 2 hereunder, as from the date of publication of this notice and as from that date the road specified in Schedule 1 ceases to be a Crown road.

TONY KELLY, M.L.C., Minister for Lands

SCHEDULE 1

Land District – Penrith; Local Government Area – Blue Mountains; Parish – Coomassie; County – Cook

The Crown public road known as Attunga Road, Blaxland as shown by solid black shading on the diagram hereunder.



SCHEDULE 2

Roads Authority: Blue Mountains City Council.

File No.: 10/08044.

Council's Reference: Phillip Devon.

NOTIFICATION OF CLOSING OF ROAD

IN pursuance of the provisions of the Roads Act 1993, the road hereunder described is closed and the land comprised therein ceases to be public road and the rights of passage and access that previously existed in relation to the road are extinguished. Upon closing, title to the land comprising the former public road vests in the body specified in the Schedule hereunder.

TONY KELLY, M.L.C., Minister for Lands

Description

Parish – Murringo; County – Monteagle; Land District – Young; Local Government Area – Young

Road Closed: Lot 1, DP 1155633 at Murringo (not being land under the Real Property Act).

File No.: GB07 H 224.

Schedule

On closing, the title for the land in Lot 1, DP 1155633 remains vested in the State of New South Wales as Crown Land.

RESERVATION OF CROWN LAND

PURSUANT to section 87 of the Crown Lands Act 1989, the Crown Land specified in Column 1 of the Schedule hereunder, is reserved as specified opposite thereto in Column 2 of the Schedule.

TONY KELLY, M.L.C., Minister for Lands

Reserve No.: 1029768.

Public Purpose: Urban development, tourist

facilities and services.

SCHEDULE

Column 1 Column 2

Land District: Maitland. Local Government Area: Gosford City Council.

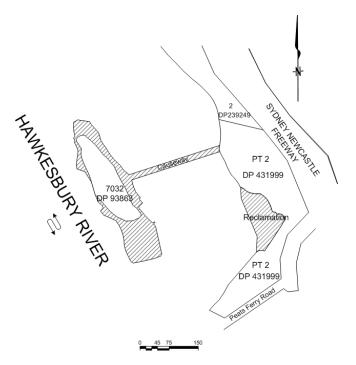
Locality: Mooney Mooney. Parish: Cowan.

County: Northumberland. Area: About 2.724 hectares.

File No.: 10/15364.

Note: As shown by hatching in diagram here under. Affected parts of reserves 56146 and 1011268 are revoked by

this notification.



APPOINTMENT OF RESERVE TRUST AS TRUSTEE OF A RESERVE

PURSUANT to section 92(1) of the Crown Lands Act 1989, the reserve trust specified in Column 1 of the Schedule hereunder, is appointed as trustee of the reserve and dedication specified opposite thereto in Column 2 of the Schedule.

TONY KELLY, M.L.C., Minister for Lands

SCHEDULE

Column 1 Column 2

Crown Lands Reserve Trust.

Reserve No. 1029768 for public purposes of urban development, tourist facilities and services, notified this day and Dedication No. 570104, for Hospital, notified 14 December 1979. File No.: 10/15364.

TAMWORTH OFFICE

25-27 Fitzroy Street (PO Box 535), Tamworth NSW 2340

Phone: (02) 6764 5100 Fax: (02) 6766 3805

NOTIFICATION OF CLOSING OF ROAD

IN pursuance of the provisions of the Roads Act 1993, the road hereunder described is closed and the land comprised therein ceases to be a public road and the rights of passage and access that previously existed in relation to the road are extinguished. On road closing, title to the land comprising the former public road vests in the body specified in the Schedule hereunder.

TONY KELLY, M.L.C., Minister for Lands

Description

Land District – Gunnedah; L.G.A. – Narrabri and Gunnedah

Road Closed: Lots 1 and 2, DP 1148645 at Boggabri and Willala, Parish Walla Walla, County Pottinger.

File No.: TH05 H 208.

Schedule

On closing, the land within Lots 1 and 2, DP 1148645 remains vested in the State of New South Wales as Crown Land.

TAREE OFFICE

98 Victoria Street (PO Box 440), Taree NSW 2430 Phone: (02) 6591 3500 Fax: (02) 6552 2816

NOTIFICATION OF CLOSING OF ROAD

IN pursuance of the provisions of the Roads Act 1993, the road hereunder described is closed and the land comprised therein ceases to be a public road and the rights of passage and access that previously existed in relation to the road are extinguished. On road closing, title to the land comprising the former public road vests in the body specified in the Schedule hereunder.

TONY KELLY, M.L.C., Minister for Lands

Description

Land District - Taree; L.G.A. - Great Lakes

Road Closed: Lots 1, 2 and 3, DP1154294 at Coolongolook, Parish Bachelor, County Gloucester.

File No.: TE06 H 153.

Schedule

On closing, the land within Lots 1, 2 and 3, DP 1154294 remains vested in the State of New South Wales as Crown Land.

Description

Land District - Taree; L.G.A. - Greater Taree

Road Closed: Lot 1, DP 1151303 at Marlee, Parish Marlee, County Macquarie.

File No.: 09/07713.

Schedule

On closing, the land within Lot 1, DP 1151303 remains vested in the State of New South Wales as Crown Land.

Roads and Traffic Authority

ROAD TRANSPORT (GENERAL) ACT 2005

Notice under the Roads Transport (Mass, Loading and Access) Regulation 2005

I, Michael Bushby, Chief Executive of the Roads and Traffic Authority, in pursuance of the Road Transport (Mass, Loading, Access) Regulation 2005, by this Notice, specify the routes and areas on or in which Road Trains may be used subject to any requirements or conditions set out in the Schedule.

MICHAEL BUSHBY, Chief Executive, Roads and Traffic Authority

SCHEDULE

1. Citation

This Notice may be cited as the Roads and Traffic Authority Road Train Notice No. 1/2010.

2. Commencement

This Notice commences at 5:00 am on 24 October 2010.

3. Effect

This Notice remains in force until 10:00 am 24 October 2010.

4. Application

This Notice applies to those Road Train/B Triple vehicles which comply with Schedule 1 of the Road Transport (Mass, Loading and Access) Regulation 2005 and Schedule 2 of the Road Transport (Vehicle Registration) Regulation 2007.

5. Routes

Туре	Route	Starting Point	Finishing Point	Conditions
RT	Jack Brabham Drive, Great Western Highway, Wallgrove Road, M4 Motorway, Centenary Drive, Australia Avenue to Olympic Boulevarde.	Huntingwood Drive Huntingwood	Sydney Olympic Park	 This notice applies only to those Road Train and B-Triple combinations participating in the charity event Convoy for Kids 2010. Vehicles must assemble as Road Train and B-Triple Combinations at Huntingwood Drive Huntingwood. Road Train and B-Triple combinations participating in the convoy must be unladen. Road Train and B-Triple combinations participating in the convoy must not begin travel on the approved route prior to 8:00am Road Train and B-Triple Combinations participating in the convoy must have Police escort. 1 x Pilot vehicle must travel at the front of the Road Train and B-Triple convoy. 1 x Pilot vehicle must travel at the rear of the Road Train and B-Triple convoy. Road Train and B-Triple Combinations must disassemble to prescriptive combinations at Sydney Olympic Park at the conclusion of the Convoy for Kids charity event and/or prior to leaving Sydney Olympic Park. Maximum speed of Road Train and B-Triple combinations travelling under this Notice is restricted to 70kph

ROAD TRANSPORT (GENERAL) ACT 2005

Class 2 Road Train Notice 2010

I, MICHAEL BUSHBY, Chief Executive of the Roads and Traffic Authority, in pursuance of Part 2, Division 4 of the Road Transport (Mass, Loading and Access) Regulation 2005, hereby revoke all previous road train route approvals, and by this Notice, specify the areas and routes on which Road Trains as described in Part 2 of the Schedule to this Notice, may be used subject to any requirements or conditions set out in the Schedule of this Notice.

MICHAEL BUSHBY, Chief Executive, Roads and Traffic Authority

SCHEDULE

Explanatory Note

This Notice replaces the General Notice for the Operation of Road Trains 2005 that was published on 23 December 2005 in *New South Wales Government Gazette* No. 164 at pages 11419 to 11482 and all amendments made to that Notice.

Part 1 – Preliminary

1.1 Citation

This Notice may be cited as the Class 2 Road Train Notice 2010.

1.2 Commencement

This Notice takes effect on 1 October 2010.

1.3 Effect

This Notice remains in force up to and including 30 September 2015, unless it is amended or repealed earlier.

1.4 Interpretation

- 1.4.1 Unless stated otherwise, the words and expressions used in this Notice have the same meaning as those defined in the Road Transport (General) Act 2005.
- 1.4.2 Except where a contrary intention is indicated, the index and notes in the text of this Notice do not form part of this Notice.

Part 2 – Application

- **2.1** This Notice applies to a vehicle operating as a road train that:
 - (a) complies with the standards of Schedule 2 of the Road Transport (Vehicle Registration) Regulations 2007, and
 - (b) complies with the mass and dimension limits prescribed in the Road Transport (Mass, Loading and Access) Regulation) 2005.
- **2.2** This Notice does not apply to a:
 - (a) AB-Triple; or
 - (b) BA-Triple; or
 - (c) B-Triple; or
 - (d) BB-Quad; or
 - (e) AB-Quad; or
 - (f) ABB-Quad; or
 - (g) AAB Quad; or

Note: The vehicles described in Clause 2.2 may only be operated in accordance with a specific permit issued by the RTA Special Permits Unit.

Part 3 – Operating and travel requirements

3.1 Operating requirements

- 3.1.1 A copy of this Notice, **excluding Appendix 1** must be carried in the driving compartment whenever the vehicle is operating as a road train under this Notice, and must be produced when requested to do so by a police officer or an authorised person.
- 3.1.2 All requirements and conditions of this Notice are to be observed when a vehicle is operating as a road train under this Notice.

3.2 Approved road train routes

- 3.2.1 Road trains operating under this Notice, with an overall length not exceeding 36.5 metres, may operate on the approved routes listed in Part 1 of Appendix 1, and must observe any travel conditions which applies to an approved route.
- 3.2.2 Road trains operating under this Notice, with an overall length which exceeds 36.5 metres to a maximum of 53.5 metres may only operate on the approved routes listed in Part 2 of Appendix 1, and must observe any travel conditions which applies to an approved route.

APPENDIX 1

PART 1 - APPROVED 36.5 METRE ROAD TRAIN ROUTES NSW WESTERN REGION

a line taken from the NSW/Qld border at Mungindi through Collarenebri, Walgett, Byron Nyngan, Cobar, & Ivanhoe to the NSW/Vlc border at Wentworth. The road train area is marked on the Road Train & B-Double Route Map. The urban areas of Broken Hill, Cobar, Euabalong & Euabalong West are excluded from road train use except on the following routes: RT Broken Hill Barrier Hwy, Rakow St, William St, Silver City Hwy Silver City Hwy, Pinnacles Rd, Kanandah Rd, Creedon St Kanandah Rd, Kanandah Pl [entire length, no through road] Pinnacles Rd to saleyards From junction of Bonanza & Patton Sts thence Patton St, Comstock St, Eyre St, Holten I to the junction with Menindee Rd Argent St, between Indide St & Barrier Hwy Bagot St, between Chettle St & Wolfram St Brookfield Ave, between Brown St & Rakow St (H8) Brown St, between Oxide St & Kaolin St Comstock St, between patton St & Eyre St Creedon St, between Indide St (H22) & Menindee Rd (MR66) Cummins St, between Iodide St & McCulloch St Eyre St, between Comstock St & Holten Dr Fisher St, between McCulloch St & Murton St Gaffney St, between McCulloch St & Murton St Gaffney St, between Patton St & South Rd (H22) Harris St, between Press tà & Murton St Gaffney St, between Press tà & Menindee Rd (MR66) Horsington Dr, between Brown St & City boundary Iodide St, between Schlapp St & Cristal St Iodide St, between William St & Crystal St Iodide St, between Schlapp St & Cummins St Kaolin St, between Mica Lane & Schlapp St (section Mica Lane to Williams St must use low gear & daylight hours only) McCulloch St, between Cummins St & Fisher St Menindee Rd (MR66), between Chettle St & City boundary Morgan St, between Fres St & Williams St (H22) Newton Lane, between Harris St & Nicholls St Nicholls St, between Brown St & Schlapp St Patton St, between Brown St & City boundary O'Farrell St, between Bonanza St (H22) & Comstock St Pinnac	LGA	Туре	Road No.	Road Train Area
RT Broken Hill Barrier Hwy, Rakow St, William St, Silver City Hwy Silver City Hwy, Pinnacles Rd, Kanandah Rd, Creedon St Kanandah Rd, Kanandah Pl [entire length, no through road] Pinnacles Rd to saleyards From junction of Bonanza & Patton Sts thence Patton St, Comstock St, Eyre St, Holten It ot the junction with Menindee Rd Argent St, between Indide St & Barrier Hwy Bagot St, between Chettle St & Wolfram St Brookfield Ave, between Brown St & Rakow St (H8) Brown St, between Drown St & Rakow St (H8) Brown St, between patton St & Eyre St Creedon St, between patton St & Eyre St Crystal St, between Iodide St (H22) & Menindee Rd (MR66) Cummins St, between lodide St (H22) & Menindee Rd (MR66) Cummins St, between Iodide St & McCulloch St Eyre St, between Comstock St & Holten Dr Fisher St, between McCulloch St & Murton St Gaffney St, between McCulloch St & Murton St Gaffney St, between Newton Lane & Rakow St (H8) Holten Dr, between Eyre St & Menindee Rd (MR66) Horsington Dr, between Brown St & City boundary Iodide St, between William St & Crystal St Iodide St, between Mica Lane & Schlapp St (section Mica Lane to Williams St must use low gear & daylight hours only) McCulloch St, between Cummins St & Fisher St Menindee Rd (MR66), between Chettle St & City boundary Morgan St, between Kaolin St & Brookfield Ave (MR81) Murton St, between Harris St & Nicholls St Nicholls St, between Harris St & Nicholls St Nicholls St, between Harris St & Nicholls St Nicholls St, between Fisher St & Williams St (H22) Newton Lane, between Harris St & Nicholls St Nicholls St, between Brown St & Schlapp St Patton St, between Brown St & Schlap		RT		
Barrier Hwy, Rakow St, William St, Silver City Hwy Silver City Hwy, Pinnacles Rd, Kanandah Rd, Creedon St Kanandah Rd, Kanandah Pl [entire length, no through road] Pinnacles Rd to saleyards From junction of Bonanza & Patton Sts thence Patton St, Comstock St, Eyre St, Holten I to the junction with Menindee Rd Argent St, between Indide St & Barrier Hwy Bagot St, between Chettle St & Wolfram St Brookfield Ave, between Brown St & Rakow St (H8) Brown St, between Drown St & Rakow St (H8) Brown St, between Patton St & Eyre St Comstock St, between Patton St & Eyre St Creedon St, between Indide St (H22) & Menindee Rd (MR66) Cummins St, between Indide St & McCulloch St Eyre St, between Comstock St & Holten Dr Fisher St, between McCulloch St & Murton St Gaffney St, between McCulloch St & Murton St Gaffney St, between Creedon St & South Rd (H22) Harris St, between Newton Lane & Rakow St (H8) Holten Dr, between Eyre St & Menindee Rd (MR66) Horsington Dr, between Brown St & City boundary Iodide St, between William St & Crystal St Iodide St, between Mica Lane & Schlapp St (section Mica Lane to Williams St must use low gear & daylight hours only) McCulloch St, between Cremmins St & Fisher St Menindee Rd (MR66), between Chettle St & City boundary Morgan St, between Raolin St & Brookfield Ave (MR81) Murton St, between Fisher St & Williams St (H22) Newton Lane, between Harris St & Nicholls St Nicholls St, between Newton Lane & Rakow St (H8) Nine Mile Rd, between Paris St & William St (H8) Oxide St, between Bonanza St (H22) & Comstock St Pinnacles Place, entire length Piper St, between Bonanza St (H22) & Comstock St Pinnacles Place, entire length Piper St, between Bonanza St (H22) & Comstock St Ryan St, between Bonanza St (H22) & Comstock St Ryan St, between Wentworth Rd & Kanandah Rd (Height limit of 5.3m at Kananadah Rd				The urban areas of Broken Hill, Cobar, Euabalong & Euabalong West are excluded from road train use except on the following routes:
Silver City Hwy, Pinnacles Rd, Kanandah Rd, Creedon St Kanandah Rd, Kanandah Pl [entire length, no through road] Pinnacles Rd to saleyards From junction of Bonanza & Patton Sts thence Patton St, Comstock St, Eyre St, Holten It to the junction with Menindee Rd Argent St, between Iodide St & Barrier Hwy Bagot St, between Iodide St & Wolfram St Brookfield Ave, between Brown St & Rakow St (H8) Brown St, between Oxide St & Kaolin St Comstock St, between patton St & Eyre St Creedon St, between Rakow St & Gaffney St Crystal St, between Iodide St (H22) & Menindee Rd (MR66) Cummins St, between Iodide St & McCulloch St Eyre St, between Comstock St & Holten Dr Fisher St, between McCulloch St & Murton St Gaffney St, between Newton Lane & Rakow St (H8) Holten Dr, between Eyre St & Menindee Rd (MR66) Horsington Dr, between Brown St & City boundary Iodide St, between William St & Crystal St Iodide St, between William St & Crystal St Iodide St, between William St & Crystal St Iodide St, between Mica Lane & Schlapp St (section Mica Lane to Williams St must use low gear & daylight hours only) McCulloch St, between Cummins St & Fisher St Menindee Rd (MR66), between Chettle St & City boundary Morgan St, between Harris St & Nicholls St Nicholls St, between Harris St & Nicholls St Nicholls St, between Harris St & Nicholls St Nicholls St, between Newton Lane & Rakow St (H8) Nine Mile Rd, between Schlapp St & City boundary O'Farrell St, between Harris St & Williams St (H8) Nine Mile Rd, between Schlapp St & City boundary O'Farrell St, between Brown St & Schlapp St Patton St, between Bonanza St (H22) & Comstock St Pinnacles Place, entire length Piper St, between Bonanza St (H22) & Comstock St Pinnacles Place, entire length Piper St, between Mentworth Rd & Kanandah Rd (Height limit of 5.3m at Kananadah Rd R		RT		Broken Hill
Kanandah Rd, Kanandah PI [entire length, no through road] Pinnacles Rd to saleyards From junction of Bonanza & Patton Sts thence Patton St, Comstock St, Eyre St, Holten I to the junction with Menindee Rd Argent St, between Iodide St & Barrier Hwy Bagot St, between Chettle St & Wolfram St Brookfield Ave, between Brown St & Rakow St (H8) Brown St, between Oxide St & Kaolin St Comstock St, between patton St & Eyre St Creedon St, between Rakow St & Gaffney St Crystal St, between Iodide St (H22) & Menindee Rd (MR66) Cummins St, between Iodide St & McCulloch St Eyre St, between Comstock St & Holten Dr Fisher St, between McCulloch St & Murton St Gaffney St, between Newton Lane & Rakow St (H8) Holten Dr, between Eyre St & Menindee Rd (MR66) Horsington Dr, between Brown St & City boundary Iodide St, between William St & Crystal St Iodide St, between William St & Crystal St Iodide St, between Mica Lane & Schlapp St (section Mica Lane to Williams St must use low gear & daylight hours only) McCulloch St, between Cummins St & Fisher St Menindee Rd (MR66), between Chettle St & City boundary Morgan St, between Kaolin St & Brookfield Ave (MR81) Murton St, between Harris St & Nicholls St Nicholls St, between Newton Lane & Rakow St (H8) Nine Mile Rd, between Newton Lane & Rakow St (H8) Nine Mile Rd, between Newton Lane & Rakow St (H8) Nine Mile Rd, between Morgan St & City boundary O'Farrell St, between Morgan St & William St (H8) Oxide St, between Bonanza St (H22) & Comstock St Pinnacles Place, entire length Piper St, between Bonanza St (H22) & Comstock St Pinnacles Place, entire length Piper St, between Bonanza St (H22) & Comstock St Ryan St, between Bonanza St (H22) & Comstock St Ryan St, between Wentworth Rd & Kanandah Rd (Height limit of 5.3m at Kananadah Rd				Barrier Hwy, Rakow St, William St, Silver City Hwy
Pinnacles Rd to saleyards From junction of Bonanza & Patton Sts thence Patton St, Comstock St, Eyre St, Holten It to the junction with Menindee Rd Argent St, between Iodide St & Barrier Hwy Bagot St, between Chettle St & Wolfram St Brookfield Ave, between Brown St & Rakow St (H8) Brown St, between Oxide St & Kaolin St Comstock St, between patton St & Eyre St Creedon St, between Rown St & Gaffney St Crystal St, between Iodide St (H22) & Menindee Rd (MR66) Cummins St, between Iodide St & McCulloch St Eyre St, between McCulloch St & Murton St Gaffney St, between McCulloch St & Murton St Gaffney St, between Newton Lane & Rakow St (H8) Holten Dr, between Eyre St & Menindee Rd (MR66) Horsington Dr, between Brown St & City boundary Iodide St, between William St & Crystal St Iodide St, between Milliam St & Crystal St Iodide St, between Milliam St & Crystal St Iodide St, between Milliam St & City boundary Iodide St, between Milliam St & Crystal St Iodide St, between Rical Lane & Schlapp St (section Mica Lane to Williams St must use low gear & daylight hours only) McCulloch St, between Cummins St & Fisher St Menindee Rd (MR66), between Chettle St & City boundary Morgan St, between Kaolin St & Brookfield Ave (MR81) Murton St, between Harris St & Nicholls St Nicholls St, between Harris St & Nicholls St Nicholls St, between Powton Lane & Rakow St (H8) Nine Mille Rd, between Morgan St & City boundary O'Farrell St, between Bonanza St (H22) & Comstock St Pinnacles Place, entire length Piper St, between Bonanza St (H22) & Comstock St Pinnacles Place, entire length Piper St, between Wentworth Rd & Kanandah Rd (Height limit of 5.3m at Kananadah Rd				Silver City Hwy, Pinnacles Rd, Kanandah Rd, Creedon St
From junction of Bonanza & Patton Sts thence Patton St, Comstock St, Eyre St, Holten I to the junction with Menindee Rd Argent St, between Iodide St & Barrier Hwy Bagot St, between Chettle St & Wolfram St Brookfield Ave, between Brown St & Rakow St (H8) Brown St, between Oxide St & Kaolin St Comstock St, between patton St & Eyre St Creedon St, between Rakow St & Gaffney St Crystal St, between Iodide St (H22) & Menindee Rd (MR66) Cummins St, between Iodide St & McCulloch St Eyre St, between Comstock St & Holten Dr Fisher St, between McCulloch St & Murton St Gaffney St, between Necuolloch St & Murton St Gaffney St, between Newton Lane & Rakow St (H8) Holten Dr, between Brown St & City boundary Iodide St, between William St & Crystal St Iodide St, between William St & Crystal St Iodide St, between William St & Cummins St Kaolin St, between Mica Lane & Schlapp St (section Mica Lane to Williams St must use low gear & daylight hours only) McCulloch St, between Cummins St & Fisher St Menindee Rd (MR66), between Chettle St & City boundary Morgan St, between Fisher St & Willaims St (H22) Newton Lane, between Fisher St & Willaims St (H22) Newton Lane, between Harris St & Nicholls St Nicholls St, between Newton Lane & Rakow St (H8) Nine Mile Rd, between Schlapp St & City boundary O'Farrell St, between Bonanza St (H22) & Comstock St Pinnacles Place, entire length Piper St, between Bonanza St (H22) & Comstock St Pinnacles Place, entire length Piper St, between Bonanza St (H22) & Comstock St Pinnacles Place, entire length				Kanandah Rd, Kanandah Pl [entire length, no through road]
to the junction with Menindee Rd Argent St, between Chettle St & Barrier Hwy Bagot St, between Chettle St & Wolfram St Brookfield Ave, between Brown St & Rakow St (H8) Brown St, between Patton St & Eyre St Comstock St, between Patton St & Eyre St Creedon St, between Rakow St & Gaffney St Crystal St, between Iodide St (H22) & Menindee Rd (MR66) Cummins St, between Iodide St & McCulloch St Eyre St, between Comstock St & Holten Dr Fisher St, between McCulloch St & Murton St Gaffney St, between Newton Lane & Rakow St (H8) Holten Dr, between Eyre St & Menindee Rd (MR66) Horsington Dr, between Brown St & City boundary Iodide St, between Schlapp St & Cummins St Kaolin St, between Mica Lane & Schlapp St (section Mica Lane to Williams St must use low gear & daylight hours only) McCulloch St, between Cummins St & Fisher St Menindee Rd (MR66), between Chettle St & City boundary Morgan St, between Kaolin St & Brookfield Ave (MR81) Murton St, between Harris St & Nicholls St Nicholls St, between Harris St & Nicholls St Nicholls St, between Newton Lane & Rakow St (H8) Nine Mile Rd, between Schlapp St & City boundary O'Farrell St, between Newton Lane & Rakow St (H8) Nine Mile Rd, between Schlapp St & City boundary O'Farrell St, between Brown St & Schlapp St Patton St, between Brown St & Schlapp St Patton St, between Brown St & City boundary O'Farrell St, between Brown St & Schlapp St Patton St, between Bonanza St (H22) & Comstock St Pinnacles Place, entire length Piper St, between Bonanza St (H22) & Comstock St Pinnacles Place, entire length Piper St, between Bonanza St (H22) & Comstock St Pinnacles Place, entire length Piper St, between Bonanza St (H22) & Comstock St Ryan St, between Bonanza St (H22) & Comstock St				Pinnacles Rd to saleyards
Bagot St, between Chettle St & Wolfram St Brookfield Ave, between Brown St & Rakow St (H8) Brown St, between Dxide St & Kaolin St Comstock St, between patton St & Eyre St Creedon St, between Pakow St & Gaffney St Crystal St, between Iodide St (H22) & Menindee Rd (MR66) Cummins St, between Iodide St (H22) & Menindee Rd (MR66) Cummins St, between Iodide St & McCulloch St Eyre St, between Comstock St & Holten Dr Fisher St, between McCulloch St & Murton St Gaffney St, between McCulloch St & South Rd (H22) Harris St, between Newton Lane & Rakow St (H8) Holten Dr, between Eyre St & Menindee Rd (MR66) Horsington Dr, between Brown St & City boundary Iodide St, between William St & Crystal St Iodide St, between William St & Crystal St Iodide St, between Mica Lane & Schlapp St (section Mica Lane to Williams St must use low gear & daylight hours only) McCulloch St, between Cummins St & Fisher St Menindee Rd (MR66), between Chettle St & City boundary Morgan St, between Kaolin St & Brookfield Ave (MR81) Murton St, between Fisher St & Willaims St (H22) Newton Lane, between Harris St & Nicholls St Nicholls St, between Newton Lane & Rakow St (H8) Nine Mile Rd, between Newton Lane & Rakow St (H8) Nine Mile Rd, between Schlapp St & City boundary O'Farrell St, between Brown St & Schlapp St Patton St, between Bonanza St (H22) & Comstock St Pinnacles Place, entire length Piper St, between Bonanza St (H22) & Comstock St Pinnacles Place, entire length Piper St, between Bonanza St (H22) & Comstock St Pinnacles Place, entire length Piper St, between Bonanza St (H22) & Comstock St Ryan St, between Bonanza St (H22) & Comstock St Ryan St, between Wentworth Rd & Kanandah Rd (Height limit of 5.3m at Kananadah Rd				From junction of Bonanza & Patton Sts thence Patton St, Comstock St, Eyre St, Holten Dr to the junction with Menindee Rd
Brookfield Ave, between Brown St & Rakow St (H8) Brown St, between Oxide St & Kaolin St Comstock St, between patton St & Eyre St Creedon St, between Rakow St & Gaffney St Crystal St, between Iodide St (H22) & Menindee Rd (MR66) Cummins St, between Iodide St & McCulloch St Eyre St, between Comstock St & Holten Dr Fisher St, between Creedon St & South Rd (H22) Harris St, between Creedon St & South Rd (H22) Harris St, between Newton Lane & Rakow St (H8) Holten Dr, between Eyre St & Menindee Rd (MR66) Horsington Dr, between Brown St & City boundary Iodide St, between William St & Crystal St Iodide St, between Schlapp St & Cummins St Kaolin St, between Mica Lane & Schlapp St (section Mica Lane to Williams St must use low gear & daylight hours only) McCulloch St, between Cummins St & Fisher St Menindee Rd (MR66), between Chettle St & City boundary Morgan St, between Kaolin St & Brookfield Ave (MR81) Murton St, between Harris St & Nicholls St Nicholls St, between Harris St & Nicholls St Nicholls St, between Newton Lane & Rakow St (H8) Nine Mile Rd, between Schlapp St & City boundary O'Farrell St, between Morgan St & Williams St (H8) Oxide St, between Brown St & Schlapp St Patton St, between Brown St & Schlapp St Patton St, between Bonanza St (H22) & Comstock St Pinnacles Place, entire length Piper St, between Wentworth Rd & Kanandah Rd (Height limit of 5.3m at Kananadah Rd				Argent St, between Iodide St & Barrier Hwy
Brown St, between Oxide St & Kaolin St Comstock St, between patton St & Eyre St Creedon St, between Rakow St & Gaffney St Crystal St, between Iodide St (H22) & Menindee Rd (MR66) Cummins St, between Iodide St & McCulloch St Eyre St, between Comstock St & Holten Dr Fisher St, between McCulloch St & Murton St Gaffney St, between Creedon St & South Rd (H22) Harris St, between Newton Lane & Rakow St (H8) Holten Dr, between Eyre St & Menindee Rd (MR66) Horsington Dr, between Brown St & City boundary Iodide St, between William St & Crystal St Iodide St, between Schlapp St & Cummins St Kaolin St, between Mica Lane & Schlapp St (section Mica Lane to Williams St must use low gear & daylight hours only) McCulloch St, between Cummins St & Eisher St Menindee Rd (MR66), between Chettle St & City boundary Morgan St, between Kaolin St & Brookfield Ave (MR81) Murton St, between Fisher St & Willaims St (H22) Newton Lane, between Harris St & Nicholls St Nicholls St, between Newton Lane & Rakow St (H8) Nine Mile Rd, between Schlapp St & City boundary O'Farrell St, between Morgan St & City boundary O'Farrell St, between Bonanza St (H22) & Comstock St Pinnacles Place, entire length Piper St, between Bonanza St (H22) & Comstock St Ryan St, between Wentworth Rd & Kanandah Rd (Height limit of 5.3m at Kananadah Rd				Bagot St, between Chettle St & Wolfram St
Comstock St, between patton St & Eyre St Creedon St, between Rakow St & Gaffney St Crystal St, between Iodide St (H22) & Menindee Rd (MR66) Cummins St, between Iodide St & McCulloch St Eyre St, between Comstock St & Holten Dr Fisher St, between McCulloch St & Murton St Gaffney St, between Creedon St & South Rd (H22) Harris St, between Newton Lane & Rakow St (H8) Holten Dr, between Eyre St & Menindee Rd (MR66) Horsington Dr, between Brown St & City boundary Iodide St, between William St & Crystal St Iodide St, between William St & Crystal St Kaolin St, between Mica Lane & Schlapp St (section Mica Lane to Williams St must use low gear & daylight hours only) McCulloch St, between Cummins St & Fisher St Menindee Rd (MR66), between Chettle St & City boundary Morgan St, between Kaolin St & Brookfield Ave (MR81) Murton St, between Harris St & Willaims St (H22) Newton Lane, between Harris St & Nicholls St Nicholls St, between Newton Lane & Rakow St (H8) Nine Mile Rd, between Schlapp St & City boundary O'Farrell St, between Brown St & Schlapp St Patton St, between Bronanza St (H22) & Comstock St Pinnacles Place, entire length Piper St, between Bonanza St (H22) & Comstock St Ryan St, between Bonanza St (H22) & Comstock St Ryan St, between Wentworth Rd & Kanandah Rd (Height limit of 5.3m at Kananadah Rd				Brookfield Ave, between Brown St & Rakow St (H8)
Creedon St, between Rakow St & Gaffney St Crystal St, between Iodide St (H22) & Menindee Rd (MR66) Cummins St, between Iodide St & McCulloch St Eyre St, between Comstock St & Holten Dr Fisher St, between McCulloch St & Murton St Gaffney St, between Creedon St & South Rd (H22) Harris St, between Newton Lane & Rakow St (H8) Holten Dr, between Eyre St & Menindee Rd (MR66) Horsington Dr, between Brown St & City boundary Iodide St, between William St & Crystal St Iodide St, between William St & Crystal St Iodide St, between Mica Lane & Schlapp St (section Mica Lane to Williams St must use low gear & daylight hours only) McCulloch St, between Cummins St & Fisher St Menindee Rd (MR66), between Chettle St & City boundary Morgan St, between Kaolin St & Brookfield Ave (MR81) Murton St, between Harris St & Willaims St (H22) Newton Lane, between Harris St & Nicholls St Nicholls St, between Newton Lane & Rakow St (H8) Nine Mile Rd, between Schlapp St & City boundary O'Farrell St, between Morgan St & William St (H8) Oxide St, between Brown St & Schlapp St Patton St, between Brown St & Schlapp St Patton St, between Bonanza St (H22) & Comstock St Pinnacles Place, entire length Piper St, between Bonanza St (H22) & Comstock St Ryan St, between Wentworth Rd & Kanandah Rd (Height limit of 5.3m at Kananadah Rd				Brown St, between Oxide St & Kaolin St
Crystal St, between Iodide St (H22) & Menindee Rd (MR66) Cummins St, between Iodide St & McCulloch St Eyre St, between Comstock St & Holten Dr Fisher St, between McCulloch St & Murton St Gaffney St, between Creedon St & South Rd (H22) Harris St, between Newton Lane & Rakow St (H8) Holten Dr, between Eyre St & Menindee Rd (MR66) Horsington Dr, between Brown St & City boundary Iodide St, between William St & Crystal St Iodide St, between William St & Cummins St Kaolin St, between Mica Lane & Schlapp St (section Mica Lane to Williams St must use low gear & daylight hours only) McCulloch St, between Cummins St & Fisher St Menindee Rd (MR66), between Chettle St & City boundary Morgan St, between Kaolin St & Brookfield Ave (MR81) Murton St, between Fisher St & Willaims St (H22) Newton Lane, between Harris St & Nicholls St Nicholls St, between Newton Lane & Rakow St (H8) Nine Mile Rd, between Schlapp St & City boundary O'Farrell St, between Morgan St & City boundary O'Farrell St, between Brown St & Schlapp St Patton St, between Bonanza St (H22) & Comstock St Pinnacles Place, entire length Piper St, between Bonanza St (H22) & Comstock St Ryan St, between Wentworth Rd & Kanandah Rd (Height limit of 5.3m at Kananadah Rd				Comstock St, between patton St & Eyre St
Cummins St, between Iodide St & McCulloch St Eyre St, between Comstock St & Holten Dr Fisher St, between McCulloch St & Murton St Gaffney St, between Creedon St & South Rd (H22) Harris St, between Newton Lane & Rakow St (H8) Holten Dr, between Eyre St & Menindee Rd (MR66) Horsington Dr, between Brown St & City boundary Iodide St, between William St & Crystal St Iodide St, between Mica Lane & Schlapp St (section Mica Lane to Williams St must use low gear & daylight hours only) McCulloch St, between Cummins St & Fisher St Menindee Rd (MR66), between Chettle St & City boundary Morgan St, between Kaolin St & Brookfield Ave (MR81) Murton St, between Fisher St & Willaims St (H22) Newton Lane, between Harris St & Nicholls St Nicholls St, between Newton Lane & Rakow St (H8) Nine Mile Rd, between Schlapp St & City boundary O'Farrell St, between Morgan St & William St (H8) Oxide St, between Brown St & Schlapp St Patton St, between Brown St & Schlapp St Patton St, between Brown St & Schlapp St Patton St, between Bonanza St (H22) & Comstock St Pinnacles Place, entire length Piper St, between Bonanza St (H22) & Comstock St Ryan St, between Wentworth Rd & Kanandah Rd (Height limit of 5.3m at Kananadah Rd				Creedon St, between Rakow St & Gaffney St
Eyre St, between Comstock St & Holten Dr Fisher St, between McCulloch St & Murton St Gaffney St, between Creedon St & South Rd (H22) Harris St, between Newton Lane & Rakow St (H8) Holten Dr, between Eyre St & Menindee Rd (MR66) Horsington Dr, between Brown St & City boundary Iodide St, between William St & Crystal St Iodide St, between Schlapp St & Cummins St Kaolin St, between Mica Lane & Schlapp St (section Mica Lane to Williams St must use low gear & daylight hours only) McCulloch St, between Cummins St & Fisher St Menindee Rd (MR66), between Chettle St & City boundary Morgan St, between Kaolin St & Brookfield Ave (MR81) Murton St, between Fisher St & Willaims St (H22) Newton Lane, between Harris St & Nicholls St Nicholls St, between Newton Lane & Rakow St (H8) Nine Mile Rd, between Schlapp St & City boundary O'Farrell St, between Morgan St & William St (H8) Oxide St, between Brown St & Schlapp St Patton St, between Brown St & Schlapp St Patton St, between Bonanza St (H22) & Comstock St Pinnacles Place, entire length Piper St, between Bonanza St (H22) & Comstock St Ryan St, between Wentworth Rd & Kananadah Rd (Height limit of 5.3m at Kananadah Rd				Crystal St, between Iodide St (H22) & Menindee Rd (MR66)
Fisher St, between McCulloch St & Murton St Gaffney St, between Creedon St & South Rd (H22) Harris St, between Newton Lane & Rakow St (H8) Holten Dr, between Eyre St & Menindee Rd (MR66) Horsington Dr, between Brown St & City boundary Iodide St, between William St & Crystal St Iodide St, between Mica Lane & Schlapp St (section Mica Lane to Williams St must use low gear & daylight hours only) McCulloch St, between Cummins St & Fisher St Menindee Rd (MR66), between Chettle St & City boundary Morgan St, between Kaolin St & Brookfield Ave (MR81) Murton St, between Harris St & Nicholls St Nicholls St, between Harris St & Nicholls St Nicholls St, between Schlapp St & City boundary O'Farrell St, between Morgan St & City boundary O'Farrell St, between Brown St & Schlapp St Patton St, between Brown St & Schlapp St Patton St, between Bonanza St (H22) & Comstock St Pinnacles Place, entire length Piper St, between Bonanza St (H22) & Comstock St Ryan St, between Wentworth Rd & Kanandah Rd (Height limit of 5.3m at Kananadah Rd				Cummins St, between Iodide St & McCulloch St
Gaffney St, between Creedon St & South Rd (H22) Harris St, between Newton Lane & Rakow St (H8) Holten Dr, between Eyre St & Menindee Rd (MR66) Horsington Dr, between Brown St & City boundary Iodide St, between William St & Crystal St Iodide St, between Schlapp St & Cummins St Kaolin St, between Mica Lane & Schlapp St (section Mica Lane to Williams St must use low gear & daylight hours only) McCulloch St, between Cummins St & Fisher St Menindee Rd (MR66), between Chettle St & City boundary Morgan St, between Kaolin St & Brookfield Ave (MR81) Murton St, between Fisher St & Willaims St (H22) Newton Lane, between Harris St & Nicholls St Nicholls St, between Newton Lane & Rakow St (H8) Nine Mile Rd, between Schlapp St & City boundary O'Farrell St, between Morgan St & William St (H8) Oxide St, between Brown St & Schlapp St Patton St, between Bonanza St (H22) & Comstock St Pinnacles Place, entire length Piper St, between Bonanza St (H22) & Comstock St Ryan St, between Wentworth Rd & Kanandah Rd (Height limit of 5.3m at Kananadah Rd				Eyre St, between Comstock St & Holten Dr
Harris St, between Newton Lane & Rakow St (H8) Holten Dr, between Eyre St & Menindee Rd (MR66) Horsington Dr, between Brown St & City boundary Iodide St, between William St & Crystal St Iodide St, between Schlapp St & Cummins St Kaolin St, between Mica Lane & Schlapp St (section Mica Lane to Williams St must use low gear & daylight hours only) McCulloch St, between Cummins St & Fisher St Menindee Rd (MR66), between Chettle St & City boundary Morgan St, between Kaolin St & Brookfield Ave (MR81) Murton St, between Fisher St & Willaims St (H22) Newton Lane, between Harris St & Nicholls St Nicholls St, between Newton Lane & Rakow St (H8) Nine Mile Rd, between Schlapp St & City boundary O'Farrell St, between Morgan St & William St (H8) Oxide St, between Brown St & Schlapp St Patton St, between Bonanza St (H22) & Comstock St Pinnacles Place, entire length Piper St, between Bonanza St (H22) & Comstock St Ryan St, between Wentworth Rd & Kanandah Rd (Height limit of 5.3m at Kananadah Rd				Fisher St, between McCulloch St & Murton St
Holten Dr, between Eyre St & Menindee Rd (MR66) Horsington Dr, between Brown St & City boundary Iodide St, between William St & Crystal St Iodide St, between Schlapp St & Cummins St Kaolin St, between Mica Lane & Schlapp St (section Mica Lane to Williams St must use low gear & daylight hours only) McCulloch St, between Cummins St & Fisher St Menindee Rd (MR66), between Chettle St & City boundary Morgan St, between Kaolin St & Brookfield Ave (MR81) Murton St, between Fisher St & Willaims St (H22) Newton Lane, between Harris St & Nicholls St Nicholls St, between Newton Lane & Rakow St (H8) Nine Mile Rd, between Schlapp St & City boundary O'Farrell St, between Morgan St & William St (H8) Oxide St, between Brown St & Schlapp St Patton St, between Bonanza St (H22) & Comstock St Pinnacles Place, entire length Piper St, between Bonanza St (H22) & Comstock St Ryan St, between Wentworth Rd & Kanandah Rd (Height limit of 5.3m at Kananadah Rd				Gaffney St, between Creedon St & South Rd (H22)
Horsington Dr, between Brown St & City boundary Iodide St, between William St & Crystal St Iodide St, between Schlapp St & Cummins St Kaolin St, between Mica Lane & Schlapp St (section Mica Lane to Williams St must use low gear & daylight hours only) McCulloch St, between Cummins St & Fisher St Menindee Rd (MR66), between Chettle St & City boundary Morgan St, between Kaolin St & Brookfield Ave (MR81) Murton St, between Fisher St & Willaims St (H22) Newton Lane, between Harris St & Nicholls St Nicholls St, between Newton Lane & Rakow St (H8) Nine Mile Rd, between Schlapp St & City boundary O'Farrell St, between Morgan St & William St (H8) Oxide St, between Brown St & Schlapp St Patton St, between Bonanza St (H22) & Comstock St Pinnacles Place, entire length Piper St, between Bonanza St (H22) & Comstock St Ryan St, between Wentworth Rd & Kanandah Rd (Height limit of 5.3m at Kananadah Rd				Harris St, between Newton Lane & Rakow St (H8)
Iodide St, between William St & Crystal St Iodide St, between Schlapp St & Cummins St Kaolin St, between Mica Lane & Schlapp St (section Mica Lane to Williams St must use low gear & daylight hours only) McCulloch St, between Cummins St & Fisher St Menindee Rd (MR66), between Chettle St & City boundary Morgan St, between Kaolin St & Brookfield Ave (MR81) Murton St, between Fisher St & Willaims St (H22) Newton Lane, between Harris St & Nicholls St Nicholls St, between Newton Lane & Rakow St (H8) Nine Mile Rd, between Schlapp St & City boundary O'Farrell St, between Morgan St & William St (H8) Oxide St, between Brown St & Schlapp St Patton St, between Bonanza St (H22) & Comstock St Pinnacles Place, entire length Piper St, between Bonanza St (H22) & Comstock St Ryan St, between Wentworth Rd & Kanandah Rd (Height limit of 5.3m at Kananadah Rd				Holten Dr, between Eyre St & Menindee Rd (MR66)
Iodide St, between Schlapp St & Cummins St Kaolin St, between Mica Lane & Schlapp St (section Mica Lane to Williams St must use low gear & daylight hours only) McCulloch St, between Cummins St & Fisher St Menindee Rd (MR66), between Chettle St & City boundary Morgan St, between Kaolin St & Brookfield Ave (MR81) Murton St, between Fisher St & Willaims St (H22) Newton Lane, between Harris St & Nicholls St Nicholls St, between Newton Lane & Rakow St (H8) Nine Mile Rd, between Schlapp St & City boundary O'Farrell St, between Morgan St & William St (H8) Oxide St, between Brown St & Schlapp St Patton St, between Bonanza St (H22) & Comstock St Pinnacles Place, entire length Piper St, between Bonanza St (H22) & Comstock St Ryan St, between Wentworth Rd & Kanandah Rd (Height limit of 5.3m at Kananadah Rd				Horsington Dr, between Brown St & City boundary
Kaolin St, between Mica Lane & Schlapp St (section Mica Lane to Williams St must use low gear & daylight hours only) McCulloch St, between Cummins St & Fisher St Menindee Rd (MR66), between Chettle St & City boundary Morgan St, between Kaolin St & Brookfield Ave (MR81) Murton St, between Fisher St & Willaims St (H22) Newton Lane, between Harris St & Nicholls St Nicholls St, between Newton Lane & Rakow St (H8) Nine Mile Rd, between Schlapp St & City boundary O'Farrell St, between Morgan St & William St (H8) Oxide St, between Brown St & Schlapp St Patton St, between Bonanza St (H22) & Comstock St Pinnacles Place, entire length Piper St, between Bonanza St (H22) & Comstock St Ryan St, between Wentworth Rd & Kanandah Rd (Height limit of 5.3m at Kananadah Rd				Iodide St, between William St & Crystal St
low gear & daylight hours only) McCulloch St, between Cummins St & Fisher St Menindee Rd (MR66), between Chettle St & City boundary Morgan St, between Kaolin St & Brookfield Ave (MR81) Murton St, between Fisher St & Willaims St (H22) Newton Lane, between Harris St & Nicholls St Nicholls St, between Newton Lane & Rakow St (H8) Nine Mile Rd, between Schlapp St & City boundary O'Farrell St, between Morgan St & William St (H8) Oxide St, between Brown St & Schlapp St Patton St, between Bonanza St (H22) & Comstock St Pinnacles Place, entire length Piper St, between Bonanza St (H22) & Comstock St Ryan St, between Wentworth Rd & Kanandah Rd (Height limit of 5.3m at Kananadah Rd				Iodide St, between Schlapp St & Cummins St
Menindee Rd (MR66), between Chettle St & City boundary Morgan St, between Kaolin St & Brookfield Ave (MR81) Murton St, between Fisher St & Willaims St (H22) Newton Lane, between Harris St & Nicholls St Nicholls St, between Newton Lane & Rakow St (H8) Nine Mile Rd, between Schlapp St & City boundary O'Farrell St, between Morgan St & William St (H8) Oxide St, between Brown St & Schlapp St Patton St, between Bonanza St (H22) & Comstock St Pinnacles Place, entire length Piper St, between Bonanza St (H22) & Comstock St Ryan St, between Wentworth Rd & Kanandah Rd (Height limit of 5.3m at Kananadah Rd				Kaolin St, between Mica Lane & Schlapp St (section Mica Lane to Williams St must use low gear & daylight hours only)
Morgan St, between Kaolin St & Brookfield Ave (MR81) Murton St, between Fisher St & Willaims St (H22) Newton Lane, between Harris St & Nicholls St Nicholls St, between Newton Lane & Rakow St (H8) Nine Mile Rd, between Schlapp St & City boundary O'Farrell St, between Morgan St & William St (H8) Oxide St, between Brown St & Schlapp St Patton St, between Bonanza St (H22) & Comstock St Pinnacles Place, entire length Piper St, between Bonanza St (H22) & Comstock St Ryan St, between Wentworth Rd & Kanandah Rd (Height limit of 5.3m at Kananadah Rd				McCulloch St, between Cummins St & Fisher St
Murton St, between Fisher St & Willaims St (H22) Newton Lane, between Harris St & Nicholls St Nicholls St, between Newton Lane & Rakow St (H8) Nine Mile Rd, between Schlapp St & City boundary O'Farrell St, between Morgan St & William St (H8) Oxide St, between Brown St & Schlapp St Patton St, between Bonanza St (H22) & Comstock St Pinnacles Place, entire length Piper St, between Bonanza St (H22) & Comstock St Ryan St, between Wentworth Rd & Kanandah Rd (Height limit of 5.3m at Kananadah Rd				Menindee Rd (MR66), between Chettle St & City boundary
Newton Lane, between Harris St & Nicholls St Nicholls St, between Newton Lane & Rakow St (H8) Nine Mile Rd, between Schlapp St & City boundary O'Farrell St, between Morgan St & William St (H8) Oxide St, between Brown St & Schlapp St Patton St, between Bonanza St (H22) & Comstock St Pinnacles Place, entire length Piper St, between Bonanza St (H22) & Comstock St Ryan St, between Wentworth Rd & Kanandah Rd (Height limit of 5.3m at Kananadah Rd				Morgan St, between Kaolin St & Brookfield Ave (MR81)
Nicholls St, between Newton Lane & Rakow St (H8) Nine Mile Rd, between Schlapp St & City boundary O'Farrell St, between Morgan St & William St (H8) Oxide St, between Brown St & Schlapp St Patton St, between Bonanza St (H22) & Comstock St Pinnacles Place, entire length Piper St, between Bonanza St (H22) & Comstock St Ryan St, between Wentworth Rd & Kanandah Rd (Height limit of 5.3m at Kananadah Rd				Murton St, between Fisher St & Willaims St (H22)
Nine Mile Rd, between Schlapp St & City boundary O'Farrell St, between Morgan St & William St (H8) Oxide St, between Brown St & Schlapp St Patton St, between Bonanza St (H22) & Comstock St Pinnacles Place, entire length Piper St, between Bonanza St (H22) & Comstock St Ryan St, between Wentworth Rd & Kanandah Rd (Height limit of 5.3m at Kananadah Rd				Newton Lane, between Harris St & Nicholls St
O'Farrell St, between Morgan St & William St (H8) Oxide St, between Brown St & Schlapp St Patton St, between Bonanza St (H22) & Comstock St Pinnacles Place, entire length Piper St, between Bonanza St (H22) & Comstock St Ryan St, between Wentworth Rd & Kanandah Rd (Height limit of 5.3m at Kananadah Rd				Nicholls St, between Newton Lane & Rakow St (H8)
Oxide St, between Brown St & Schlapp St Patton St, between Bonanza St (H22) & Comstock St Pinnacles Place, entire length Piper St, between Bonanza St (H22) & Comstock St Ryan St, between Wentworth Rd & Kanandah Rd (Height limit of 5.3m at Kananadah Rd				Nine Mile Rd, between Schlapp St & City boundary
Patton St, between Bonanza St (H22) & Comstock St Pinnacles Place, entire length Piper St, between Bonanza St (H22) & Comstock St Ryan St, between Wentworth Rd & Kanandah Rd (Height limit of 5.3m at Kananadah Rd				O'Farrell St, between Morgan St & William St (H8)
Pinnacles Place, entire length Piper St, between Bonanza St (H22) & Comstock St Ryan St, between Wentworth Rd & Kanandah Rd (Height limit of 5.3m at Kananadah Rd				Oxide St, between Brown St & Schlapp St
Piper St, between Bonanza St (H22) & Comstock St Ryan St, between Wentworth Rd & Kanandah Rd (Height limit of 5.3m at Kananadah Rd				Patton St, between Bonanza St (H22) & Comstock St
Ryan St, between Wentworth Rd & Kanandah Rd (Height limit of 5.3m at Kananadah Rd				Pinnacles Place, entire length
				Piper St, between Bonanza St (H22) & Comstock St
				Ryan St, between Wentworth Rd & Kanandah Rd (Height limit of 5.3m at Kananadah Rd underpass)
Schlapp St, between Oxide St & Brazil St				

LGA	Type Road No	Road Train Area
	RT	Cobar
		Barrier Hwy (Marshall St) [SH8]
		Kidman Way from Nymagee Rd [MR61] & Bourke Rd [MR421]
		Lewis St (north of the Barrier Hwy) thence Louth Rd
		Barton St (north of the Barrier Hwy) thence Frederick St, Kidman Way
		Lewis St (south of Barrier Hwy) thence Blakey St, Woodiwiss St, Lerida St to the Cobar airport turn-off
		Bathurst St (from Barrier Hwy), Becker St, Monaghan St to access the Caltex Service Station
		Murray St (from Barrier Hwy), Prince St, Bourke St to access the Mobil Service Station
		Murray St (from Barrier Hwy), Becker St, Bourke St to access the Shell Service Station
		Murray St (from Barrier Hwy) to Woodiwiss St
		South Railway Pde (entire length)
		Old Bourke Rd (entire length)
		All streets in the East Cobar Industrial Estate east of Old Bourke St
	RT	Euabalong
		Hercules St from Euabalong-Lake Cargelligo Rd [MR423] to Euabalong-Gunebang Rd [MR411]
		Robinson, Lachlan, Murrin, Mudda Sts
		Euabalong West
		Euabba, Murrin Sts
	RT	Access on State Forest roads within the Pilliga West State Forest
	KI	Myall Rd, from the Coonamble Shire boundary (note that ALL of Coonamble Shire is approved for road train operations), to the junction with Ceelnoy Rd. Thence via Wooleybah Rd to the junction with Taylors Rd. Thence via Taylors Rd to the junction with Stumpy Lane & continuing via Stumpy Lane to the junction with Langholm Lane.
COB	RT	Cobar Shire Council
		All roads within Cobar Shire Council with the following conditions applying:
		Urban access routes in Cobar, Euabalong & Euabalong West as per notes of "Road Train Area".
		Travel permitted in dry weather only on all unsealed roads.
CML	RT	Coonamble Shire Council
		All rural local roads within Coonamble Council area including the following State Forest roads:
		Wangan Rd & Margos Rd from Pilliga Rd eastward towards Western Way.
LAC	RT	Lachlan Shire Council
		All local, regional and state roads within the Lachlan Shire
MOR	RT	Moree Plains Shire Council
1,1011		All council roads within the Moree Plains Shire Council area, with the exception of the following:
		Menadool Rd, Gwydirville from the intersection with Newell Hwy [SH17] to 200m west of intersection of Tycannah St & Menadool Rd.
		Travel in Moree town is permitted only on approved routes as listed on the Moree town map on the Road Train map

NAR	RT	Narrabri Shire Council
		All rural roads west of the Newell Hwy [SH17] within Narrabri Shire, with the exception of the following roads:
		Wee Waa-Yarrie Lake Rd [SR31] from MR127 to the junction with Narrabri-Yarrie Lake Rd [SR29]
		Narrabri-Yarrie Lake Rd [SR29] from the junction with Wee Waa-Yarrie Lake Rd [SR31] to the entrance to the "Corglan" facility (approx 6km west of Narrabri)
		Trucking Yards Lane [SR207] from Wee Waa silos to the intersection with Wee Waa-Burren Junction Rd [SH29]
		Wee Waa-Pilliga Rd [MR127] from Short St, Wee Waa to the junction with SR247
		Narrabri-Wee Waa Rd [SH29] from the junction with Tulladunna Lane [SR232] to Maitland St, Wee Waa
		Refer to general route listings for urban streets in Narrabri
WAL	RT	Walgett Shire Council
		All dedicated & classified roads within the Walgett Shire, excluding all urban streets not previously approved for road train access, & all load limited bridges
		Urban streets in Burren Junction approved for use except the following streets
		Alma St, west of Waterloo St
		Trafalgar St, south of Inkerman St
WAR	RT	Warren Shire Council
		Refer to listing below.

LGA	Туре	Road No.	Road Name	Starting Point	Finishing Point	Conditions
	RT	Н7	Mitchell Hwy	NSW/Qld border at Barringun	Thompson St, West Dubbo	The alternative route for heavy vehicles through Narromine must be used. Depot access only to Council approved sites.
	RT	Н8	Barrier Hwy	Mitchell Hwy [SH7], Nyngan	NSW/SA border at Cockburn	Via Cobar, Wilcannia, Broken Hill as per urban access routes listed in notes of Road Train area
	RT	H11	Oxley Hwy	Newell Hwy [SH17], Gilgandra	Mitchell Hwy [SH7], Nevertire	
	RT	H12	Gwydir Hwy	Biniguy, east of Moree, at SR183	Castlereagh Hwy [SH18] north of Walgett	
	RT	H16	Bruxner Hwy	Boggabilla	Wearne	
	RT	H17	Newell Hwy	NSW/Qld border at Goondiwindi	1km north of junction with Oxley Hwy [H11] near Coonabarabran	Terminal is at the rest area provided
	RT	H17	Newell Hwy, Tomingley	Narromine- Tomingley Rd [MR89], Tomingley	Rest area 1km south, opposite Shell roadhouse, Tomingley	
	RT	H17	Newell Hwy	Lachlan Valley Way [MR377] south of Forbes	Forbes saleyards & abattoirs (Abattoirs Rd)	Heavy vehicle bypass through Forbes must be used (Sheriff St, Dowling St & Parkes Rd)

LGA	Туре	Road No.	Road Name	Starting Point	Finishing Point	Conditions
	RT	H17	Newell Hwy	Abattoirs Rd, Forbes	Back Yamma Rd (approx. 8km north of Forbes)	No access in the period ½ hour before sunset to ½ hour after sunrise. No access between 7.30am to 9.00am and 3.30pm to 5.00pm on school days.
	RT	H17	Newell Hwy	Golden Hwy [H27], Dubbo	Hargraves Lane, Gilgandra	No access permitted between 7.30am to 9.00am & 3.30pm to 5.00pm on school days.
	RT	H17	Newell Hwy, Gilgandra	Hargraves Lane	Ampol Truckstop	Accesses Ampol, Finemores & GrainCorp silos
	RT	H18	Castlereagh Hwy	Newell Hwy [H17], Gilgandra	NSW/Qld border near Hebel	
	RT	H21	Cobb Hwy	Barrier Hwy [H8] 19km east of Wilcannia	Central Darling/ Carrathool Councils boundary	
	RT	H22	Silver City Hwy	NSW/Qld border at Warri Gate	Unincorporated Area/Wentworth Councils boundary	Routes through Broken Hill as per notes in Road Train area must be used.
	RT	H27	Erskine St (Golden Hwy), Dubbo	Fitzroy St	Whylandra St	
	RT	H28	Carnarvon Hwy	Newell Hwy [H17], Moree	NSW/Qld border at Mungindi	
	RT	H29	Kamilaroi Hwy	Newell Hwy [H17], Narrabri	Mitchell Hwy [H7], Bourke	
	RT	MR57	Nyngan-Albert Rd	Mitchell Hwy [H7], Nyngan	Trangie-Melrose Rd [MR347], Albert	
	RT	MR61	Parkes-Cobar Rd	Westlime Road, Parkes	Barrier Hwy [H8], Cobar	
	RT	MR70	Coolabah-Brewarrina Rd	Mitchell Hwy [H7], Coolabah	Kamilaroi Hwy [H29], Brewarrina	
	RT	MR204	Nyngan-Mundadoo Rd	Mitchell Hwy [H7], Nyngan	Coolabah-Quambone Rd [MR424] near bridge over Marra Creek at Mundadoo	
LGA	Туре	Road No	Road Name	Starting Point	Finishing Point	Conditions
	RT	MR228	Nymagee-Hermidale Rd	Melrose-Nymagee Rd [MR61], Nymagee	Barrier Hwy [H8], Hermidale	
	RT	MR347	Melrose-Collie Rd	Condobolin- Nymagee Rd [MR61], Melrose	Oxley Hwy [H11], Collie	
NMN	RT	MR354	Tullamore- Narromine Rd, Narromine Shire	Pioneer Hi Bred P/L at 323 Tullamore Rd	130 metres north of Bogan River	

LGA	Туре	Road No.	Road Name	Starting Point	Finishing Point	Conditions
	RT	MR377	Lachlan Valley Way	Newell Hwy [H17] south of Forbes	Condobolin- Melrose Rd [MR61], Condobolin	
	RT	MR424	Stoney Hills- Mundadoo Rd	Coolabah-Brewarrina Rd [MR70], Stoney Hills	Nyngan-Mundadoo Rd at bridge over Marra Creek at Mundadoo	
			Centr	al Darling Shire Coun	cil	
LGA	Туре	Road No.	Road Name	Starting Point	Finishing Point	Conditions
CDL	RT	MR67	Balranald-Ivanhoe Rd	Cobb Hwy (H21	Central Darling- Balranald Ccls boundary	
]	Dubbo City Council		
LGA	Туре	Road No.	Road Name	Starting Point	Finishing Point	Conditions
DUB	RT		Boothenba Rd, Dubbo	Yarrandale Rd	Dubbo abattoirs & saleyards	
DUB	RT	H17	Bourke St, Dubbo	Erskine St	River St	
DUB	RT		Bunglegumbie Rd, Dubbo	Troy Bridge RD	Mitchell Hwy (H7)	
DUB	RT	H17	Erskine St, Dubbo	Whylandra St, Dubbo	Fitzroy St, Cobbora Rd (H17) roundabout, Dubbo	
DUB	RT		Fitzroy St, Dubbo	River St	Purvis Lane	
DUB	RT		Gipps St, Dubbo	Southern-most exit driveway from the Shell fuel terminal in Gipps St	Erskine St (H27)	
DUB	RT		Jannali Rd, Dubbo	Mitchell Hwy (H7)	End of road	
DUB	RT		Johnson St, Dubbo	Fitzroy St	Entire length	Access permitted only to Council approved developments
DUB	RT		Myall St, Dubbo	Bourke St [H17]	Western driveway of Frank Cross Tyres (0.11km west of H17)	
DUB	RT		North Minore Rd, west of Dubbo	Mitchell Hwy [H7]	Minore silos	
DUB	RT		Purvis Lane, Dubbo	Newell Hwy [H17]	Yarrandale Rd	No access permitted between 7.30am to 9.00am & 3.30pm to 5.00pm on school days.
DUB	RT		Richard Ryan Place, Dubbo	Purvis Lane	To its conclusion & return	
DUB	RT		River St, Dubbo	Bourke St [H17]	Fitzroy St	
DUB	RT		Thompson St, Dubbo	Mitchell Hwy [H7]	Whylandra St (H17)	
DUB	RT		Whylandra St, Dubbo	Thompson St	Erskine St	
DUB	RT		Yarrandale Rd, Dubbo	Boothenba Rd, North Dubbo	Moffatt Drive, North Dubbo	

			F	Forbes Shire Council		
LGA	Туре	Road No.	Road Name	Starting Point	Finishing Point	Conditions
FBS	RT	SR2	Abattoirs Rd, Forbes Shire	Newell Hwy [H17]	Entire length (total length is 240 metres)	
FBS	RT		Back Yamma Rd, Forbes Shire	Newell Hwy (H17)	Central West Livestock Exchange	No travel permitted 7.30-9.00am and 3.30-5.00pm on school days. No access permitted in period half an hour before sunset to half an hour after sunrise.
			Gi	lgandra Shire Council		
LGA	Туре	Road No.	Road Name	Starting Point	Finishing Point	Conditions
GIL	RT	15	Armatree Rd, Gilgandra Shire	Castlereagh Hwy [H18]	End of the sealed pavement, 11.0km from the intersection with the Castlereagh Hwy	Travel is not permitted during the following hours on school days: 7:45 am to 9:00 am 3:30 pm to 4:45 pm
GIL	RT	203	Avondale Rd, Gilgandra Shire	Newell Hwy (H17)	East Coonamble Rd	Travel is not permitted during the following hours on school days: 7:45 am to 9:00 am 3:30 pm to 4:45 pm There is no road train access from local roads to the Newell Highway north of Gilgandra
GIL	RT	402	Bedford Park Rd, Gilgandra Shire	National Park Rd	5.5 kms east of National Park Rd	Travel is not permitted during the following hours on school days: 7:45 am to 9:00 am 3:30 pm to 4:45 pm There is no road train access from local roads to the Newell Highway north of Gilgandra
GIL	RT	213	Brooks Rd, Gilgandra Shire	National Park Rd	"Kirwee" gate	Travel is not permitted during the following hours on school days: 7:45 am to 9:00 am 3:30 pm to 4:45 pm There is no road train access from local roads to the Newell Highway north of Gilgandra

LGA	Туре	Road No.	Road Name	Starting Point	Finishing Point	Conditions
GIL	RT	207	Bulga Hillside Rd, Gilgandra Shire	Hillside Rd	Curban Biddon Rd	Travel is not permitted during the following hours on school days:
						7:45 am to 9:00 am
						3:30 pm to 4:45 pm There is no road train access from local roads to the Newell Highway north of Gilgandra
GIL	RT	204	Bulga Rd, Gilgandra Shire	Curban Biddon Rd	Avondale Rd	Travel is not permitted during the following hours on school days:
						7:45 am to 9:00 am
						3:30 pm to 4:45 pm There is no road train access from local roads to the Newell Highway north of Gilgandra
GIL	RT	273	Creenaunes Lane, Gilgandra Shire	Bulga Rd	4.2 km west of Bulga Rd	Travel is not permitted during the following hours on school days:
						7:45 am to 9:00 am
						3:30 pm to 4:45 pm
						There is no road train access from local roads to the Newell Highway north of Gilgandra
GIL	RT	206	Curban Biddon Rd, Gilgandra Shire	Newell Hwy (H17)	East Coonamble Rd	Travel is not permitted during the following hours on school days:
						7:45 am to 9:00 am
						3:30 pm to 4:45 pm There is no road train access from local roads to the Newell Highway north of
						Gilgandra
GIL	RT	201	East Coonamble Rd, Gilgandra Shire	Newell Hwy (H17)	Nalders Rd	Travel is not permitted during the following hours on school days:
						7:45 am to 9:00 am
						3:30 pm to 4:45 pm There is no road train access from local roads to the Newell Highway north of Gilgandra
GIL	RT		Federation St, Gilgandra	Castlereagh Hwy [H18]	Oxley Hwy [H11]	

LGA	Туре	Road No.	Road Name	Starting Point	Finishing Point	Conditions
GIL	RT		Hargraves Lane, Gilgandra	Oxley Hwy [H11]	Newell Hwy [H17]	
GIL	RT	211	Hillside Hall Rd, Gilgandra Shire	National Park Rd	Hillside Rd	Travel is not permitted during the following hours on school days: 7:45 am to 9:00 am 3:30 pm to 4:45 pm There is no road train access from local roads to the Newell Highway north of Gilgandra
GIL	RT	209	Hillside Rd, Gilgandra Shire	National Park Rd	Bulga Hillside Rd	Travel is not permitted during the following hours on school days: 7:45 am to 9:00 am 3:30 pm to 4:45 pm There is no road train access from local roads to the Newell Highway north of Gilgandra
GIL	RT	RR205	John Renshaw Parkway, Gilgandra Shire	Newell Hwy [H17]	Intersection with RR4053, Gummin Gummin	Travel is not permitted during the following hours on school days: 7:45 am to 9:00 am 3:30 pm to 4:45 pm There is no road train access to the Newell Highway from the John Renshaw Parkway
GIL	RT	RR4053	John Renshaw Parkway, Gilgandra Shire	Gummin Gummin (RR205)	Entrance to the Warrumbungles National Park, 9.1km from the intersection with RR205	
GIL	RT	357	Mahers Hill Rd, Gilgandra Shire	Newell Hwy [H17]	End of the sealed pavement 2400m from the intersection with the Newell Hwy	Travel is not permitted during the following hours on school days: 7:45 am to 9:00 am 3:30 pm to 4:45 pm
GIL	RT	258	Nalders Rd, Gilgandra Shire	East Coonamble Rd	"Studholme" gate	Travel is not permitted during the following hours on school days: 7:45 am to 9:00 am 3:30 pm to 4:45 pm There is no road train access from local roads to the Newell Highway north of Gilgandra

LGA	Туре	Road No.	Road Name	Starting Point	Finishing Point	Conditions
GIL	RT	259	Nalder Access Rd, Gilgandra Shire	National Park Rd	"Judes Park" gate	Travel is not permitted during the following hours on school days: 7:45 am to 9:00 am 3:30 pm to 4:45 pm There is no road train access from local roads to the Newell Highway north of Gilgandra
GIL	RT	212	National Park Rd, Gilgandra Shire	East Coonamble Rd	Box Ridge Rd	Travel is not permitted during the following hours on school days: 7:45 am to 9:00 am 3:30 pm to 4:45 pm There is no road train access from local roads to the Newell Highway north of Gilgandra
GIL	RT	212	National Park Rd, Gilgandra Shire	Yarrandale Rd	Intersection with Tooraweenah- Tonderbine Rd, 8.3km from the intersection with Yarrandale Rd	Travel is not permitted during the following hours on school days: 7:45 am to 9:00 am 3:30 pm to 4:45 pm
GIL	RT		Railway St, Gilgandra	Oxley Hwy [H11]	Womboin St	
GIL	RT	220	Tooraweenah Aerodrome Rd, Gilgandra Shire	John Renshaw Parkway	Intersection with Dooroombah Rd, 6.4km from the intersection with John Renshaw Parkway	Travel is not permitted during the following hours on school days: 7:45 am to 9:00 am 3:30 pm to 4:45 pm
GIL	RT	480	Yarrandale Rd, Gilgandra Shire	Castlereagh Hwy [H18]	Intersection with National Park Rd, 31.0km from the intersection with the Castlereagh Hwy	Travel is not permitted during the following hours on school days: 7:45 am to 9:00 am 3:30 pm to 4:45 pm
			Mor	ee Plains Shire Counc	il	
LGA	Туре	Road No.	Road Name	Starting Point	Finishing Point	Conditions
MOR	RT		Bulluss Dr, Moree	Newell Hwy (H17)	Old Narrabri Rd	
MOR	RT		Coolibah St, Moree	Greenbah Rd	Gwydir St	
MOR	RT		Drive In Rd, Moree	Gwydir Hwy (H12)	End of Drive In Rd	
MOR	RT		Edward St, Moree	Heber St	Gwydir St	
MOR	RT	MR507	Goondiwindi- Mungindi Rd	Newell Hwy [H17] near Goondiwindi Bridge over Macintyre River	Carnarvon Hwy [H28], Mungindi	

LGA	Tuna	Road No.	Road Name	Starting Point	Finishing Point	Conditions
	Type RT	Rodd Ivo.		Coolibah St	_	Conditions
MOR			Gwydir St, Moree		Balo St	
MOR	RT		Industrial Drive, Moree	Old Narrabri Rd	Old Narrabri Rd	
MOR	RT		Industrial Drive, Moree	Old Narrabri Rd	Cul de sac to west	
MOR	RT		Ironbark St, Moree	Industrial Dr	Industrial Dr	
MOR	RT		Jones Ave, Moree	Frome Ave (H17)	Edward St	
MOR	RT		Kurrajong St, Moree	Industrial Dr	Industrial Dr	
MOR	RT		Old Narrabri Rd, Moree	Bulluss Dr	Border of Moree urban area & general Road Train access area	
MOR	RT		Tycannah St (South), Moree	Bullus Dr	Cul de sac	
MOR	RT		Tycannah St, Moree	Bullus Dr	Gwydir Hwy [H12]	
			Na	arrabri Shire Council		
LGA	Туре	Road No.	Road Name	Starting Point	Finishing Point	Conditions
NAR	RT		Baranbar St, Narrabri	Mooloobar St	Goobar St	
NAR	RT		Barwan St, Narrabri	Killarney St	Fitzroy St	Maximum combination length of 27 metres, travel only permitted between 0800am & 0600pm, travel not permitted between the hours of 0800am to 0930am & 0230pm to 0400pm school days
NAR	RT		Belar St, Bellata, Narrabri Shire	Temi St	Pine St	
NAR	RT	SR46	Doreen Lane	Kamilaroi Hwy [H29]	Spring Plains Rd [SR4]	
NAR	RT		Fitzroy St, Narrabri	Barwan St	Maitland St	Maximum combination length of 27 metres, travel only permitted between 0800am & 0600pm, travel not permitted between the hours of 0800am to 0930am & 0230pm to 0400pm school days
NAR	RT		Goobar St, Narrabri	SR29	Baranbar St	
NAR	RT		Gurley St, Bellata, Narrabri Shire	Temi St	Wilga St	

LGA	Туре	Road No.	Road Name	Starting Point	Finishing Point	Conditions
NAR	RT		Maitland St, Narrabri	Fitzroy St	Old Gunnedah Rd	Maximum combination length of 27 metres, travel only permitted between 0800am & 0600pm, travel not permitted between the hours of 0800am to 0930am & 0230pm to 0400pm school days
NAR	RT	SR375	Mooloobar St, Narrabri	Newell Hwy [H17]	Baranbar St	Access to Oil Seed Mill
NAR	RT		North St, Bellata, Narrabri Shire	Gurley St	Newell Hwy (H17)	
NAR	RT		Oak St, Bellata, Narrabri Shire	Newell Hwy (H17)	Yarren St	
NAR	RT	SR10	Old Gunnedah Rd, Narrabri	Maitland St	Johnstone Ready Mix concrete	Maximum combination length of 27 metres, travel only permitted between 0800am & 0600pm, travel not permitted between the hours of 0800am to 0930am & 0230pm to 0400pm school days
NAR	RT		Old Newell Hwy, Narrabri	Newell Hwy (H17)	Railway corridor (approx 0.26km east of Newell Hwy)	
NAR	RT	SR9036	Old Turrawan Rd [SR36], Narrabri	Newell Hwy [H17]	Gordon Roadways Depot (approx 1.9km)	Travel not permitted between the hours of 0800am to 0930am & 0230pm to 0400pm school days
NAR	RT	SR36	Old Turrawan Rd, Narrabri	2.0km South of Newell Hwy	2.2km South of Newell Hwy	
NAR	RT		Saleyards Lane, Narrabri	Newell Hwy [H17]	Intersection of Namoi St & Saleyards Lane	Maximum speed limit 50kph
NAR	RT		Temi St, Bellata, Narrabri Shire	Newell Hwy (H17)	Gurley St	
NAR	RT		Tulladunna Lane [SR232 & 64]	Kamilaroi Hwy [H29] east of Wee Waa	Kamilaroi Hwy [H29] west of Wee Waa	
NAR	RT		Wilga St, Bellata, Narrabri Shire	Newell Hwy (H17)	Gurley St	
NAR	RT	SR29	Yarrie Lake Rd, Narrabri	Intersection of Shire Roads 20 & 30	No 56 Yarrie Lake Rd (approx 6.7km west of Narrabri)	
NAR	RT		Yarren St, Bellata, Narrabri Shire	Oak St	Temi St	

Narromine Shire Council									
LGA	Туре	Road No.	Road Name	Starting Point	Finishing Point	Conditions			
NMN	RT		A'Beckett Street, Narromine	Minore St	Terangion St				
NMN	RT		Booth Street, Narromine	Minore St	Terangion St				
NMN	RT		Bulgandramine Rd, Narromine Shire	Tomingley West Rd	Parkes Shire boundary				
NMN	RT		Burroway Rd, Narromine	Melrose-Collie Rd (MR347)	Dubbo City Council boundary				
NMN	RT	H7	Burraway St (Mitchell Hwy), Narromine	Manildra St	Dandaloo St				
NMN	RT		Backwater Rd, Narromine Shire	Dandaloo Rd	Papworth Lane				
NMN	RT		Cathundril St, Narromine	Algalah St (MR89)	Tantitha Rd				
NMN	RT		Corry Rd, Narromine Shire	Dandaloo Rd	Melrose-Collie Rd (MR347)				
NMN	RT	SR7508	Culling St, Narromine	Manildra St	Dandaloo St [H7]	The alternative route for heavy vehicles through Narromine must be used. Depot access only to Council approved sites.			
NMN	RT		Dandaloo Rd, Narromine	Fifth Ave	McNamaras Lane				
NMN	RT		Derribong St, Narromine	Dandaloo St	Fifth Ave				
NMN	RT		Derribong St, Narromine	Alagalah St	Manildra St	Vehicles accessing Narromine Saleyards only.			
NMN	RT		Dubbo-Collie Rd, Narromine Shire	Narromine- Eumungerie Rail Rd (MR572)	Gilgandra Shire boundary				
NMN	RT		Enmore Rd, Narromine Shire	Mitchell Hwy (H7)	Cathundril-Bogan Rd				
NMN	RT		Industry Ave, Narromine	Macquarie Dr	Sungift Ave	Depot access only to Council approved sites			
NMN	RT		Farrendale Rd, Narromine Shire	Tullamore- Narromine Rd (MR354)	Strathallyn Lane				
NMN	RT		Gainsborough Rd, Narromine Shire	Tullamore- Narromine Rd (MR354)	Tomingley – Narromine Rd (MR89)				
NMN	RT		Jefferies Rd, Narromine	Melrose-Collie Rd [MR347]	Warren Rd	Depot access only to Council approved sites			
NMN	RT		Macquarie Dr, Narromine	Mitchell Hwy [H7]	Sungift Ave	Depot access only to Council approved sites			

LGA	Туре	Road No.	Road Name	Starting Point	Finishing Point	Conditions
NMN	RT	SR7508	Manildra St, Narromine	Burraway St (Mitchell Hwy [H7])	Culling St	The alternative route for heavy vehicles through Narromine must be used. Depot access only to Council approved sites.
NMN	RT		Manildra St, Narromine	Terangion St	Narromine saleyards	Vehicles accessing Narromine saleyards only. No access across railway level crossing to Burraway St (Mitchell Hwy [SH7])
NMN	RT		McNamaras Lane, Narromine	Dandaloo Rd	Mitchell Hwy [H7]	
NMN	RT		Minore St, Narromine	Murgah St	Algalah St (MR89)	Vehicles accessing Narromine saleyards only
NMN	RT		Murgah St, Narromine	Minore St	Terangion St	Vehicles accessing Narromine saleyards only
NMN	RT	MR572	Narromine- Eumungrie Rail Rd, Narromine Shire	Mitchell Hwy (H7)	Dubbo-Collie Rd	
NMN	RT		Nellie Vale Rd, Narromine Shire	Tullamore- Narromine Rd (MR354)	Tomingley- Narromine Rd (MR89)	
NMN	RT		Peak Hill Railway Rd, Narromine Shire	Tullamore- Narromine Rd (MR354)	Tomingley West Rd	
NMN	RT		Saleyards Rd, Trangie	Mitchell Hwy (H7)	Mitchell Hwy (H7)	
NMN	RT		Sungift Ave, Narromine	Macquarie Dr	Industry Ave	Depot access only to Council approved sites
NMN	RT		Tantitha Rd, Narromine Shire	Mitchell Hwy (H7)	Cathundril St-Webbs Siding Rd	
NMN	RT		Terangion St, Narromine	Algalah St (MR89)	Murgah St	No access for vehicles travelling in the direction from Algalah St to Manildra St
NMN	RT	MR89	Tomingley- Narromine Rd, Narromine Shire	Newell Hwy (H17)	Mitchell Hwy (H7)	
NMN	RT		Trangie Saleyards, Trangie	Mitchell Hwy [H7]	GrainCorp silo	
NMN	RT	MR354	McGrane Way, (MR354)	Derribong St, Narromine [MR89]	Parkes Shire boundary	
NMN	RT		Wambianna Rd, Narromine	Melrose-Collie Rd [MR347]	Warren Shire boundary	Depot access only to Council approved sites

LGA	Туре	Road No.	Road Name	Starting Point	Finishing Point	Conditions			
NMN	RT		Warren Rd, Narromine	Narromine- Eumungerie Rail Rd (MR572)	Melrose-Collie Rd [MR347]	Depot access only to Council approved sites			
Parkes Shire Council									
LGA	Туре	Road No.	Road Name	Starting Point	Finishing Point	Conditions			
PKS	RT	SR104	Adavale Lane, Parkes Shire	SR105 [Ascot Lane]	SR76 [Bogan Rd]	Speed restriction 80kph, access prohibited 7.30am to 9.00am & 3.00pm to 4.30pm on school days, daylight hours only (B-Doubles exempt), during periods of wet weather Parkes Shire Council to be consulted regarding possible road closures			
PKS	RT	SR128	Alagala Rd, Parkes Shire	MR57 [Tottenham Rd]	SR162A [Terowie Rd-part]	Speed restriction 80kph, access prohibited 7.30am to 9.00am & 3.00pm to 4.30pm on school days, daylight hours only (B-Doubles exempt), during periods of wet weather Parkes Shire Council to be consulted regarding possible road closures			
PKS	RT	SR105	Ascot Lane, Parkes Shire	SR1158 [Bruie Plains Rd]	SR104 [Adavale Lane]	Speed restriction 80kph, access prohibited 7.30am to 9.00am & 3.00pm to 4.30pm on school days, daylight hours only (B-Doubles exempt), during periods of wet weather Parkes Shire Council to be consulted regarding possible road closures			
PKS	RT	SR126	Back Peak Hill Rd, Parkes Shire	MR348 [Tullamore Rd]	SR142 [Curra Lane]	Speed restriction 80kph, access prohibited 7.30am to 9.00am & 3.00pm to 4.30pm on school days, daylight hours only (B-Doubles exempt), during periods of wet weather Parkes Shire Council to be consulted regarding possible road closures			

LGA	Туре	Road No.	Road Name	Starting Point	Finishing Point	Conditions
PKS	RT	SR126	Back Peak Hill Rd, Parkes Shire	SR144 [Belah Park Lane]	SR166 [Porters Lane]	Speed restriction 80kph, access prohibited 7.30am to 9.00am & 3.00pm to 4.30pm on school days, daylight hours only (B-Doubles exempt), during periods of wet weather Parkes Shire Council to be consulted regarding possible road closures
PKS	RT		Back Trundle Rd, Parkes	Moulden St	JR McDonald Transport depot (176-180 Back Trundle Rd)	
PKS	RT		Bedgerebong Rd, Bogan Gate (Parkes Shire)	Parkes-Condobolin (MR61)	GrainCorp, Bogan Gate silo, 100m south	
PKS	RT		Blaxland St, Parkes	Hartigan Ave, Parkes	SR47 [London Rd]	Speed restriction 80kph, access prohibited 8.20am to 8.50am & 3.40pm to 4.10pm on school days, during periods of wet weather Parkes Shire Council to be consulted regarding possible road closures
PKS	RT	SR76	Bogan Road, Parkes Shire Council	SH17 [Newell Hwy]	MR348 Peak Hill- Tullamore Rd	Speed restriction 80kph, access prohibited 7.30am to 9.00am & 3.00pm to 4.30pm on school days, daylight hours only (B-Doubles exempt), during periods of wet weather Parkes Shire Council to be consulted regarding possible road closures
PKS	RT		Bogan St, Peak Hill, Parkes Shire	Warrah St, Peak Hill	Peak Hill Silos	Speed restriction 80kph, access prohibited 7.30am to 9.00am & 3.00pm to 4.30pm on school days, daylight hours only (B-Doubles exempt), during periods of wet weather Parkes Shire Council to be consulted regarding possible road closures

LGA	Туре	Road No.	Road Name	Starting Point	Finishing Point	Conditions
PKS	RT	SR122	Boor Hill Rd, Parkes Shire	MR350 [Bogan Gate to Tullamore Rd]	SR217 [Timalldrie Lane]	Speed restriction 80kph, access prohibited 7.30am to 9.00am & 3.00pm to 4.30pm on school days, daylight hours only (B-Doubles exempt), during periods of wet weather Parkes Shire Council to be consulted regarding possible road closures
PKS	RT		Brolgan Rd, Parkes	Westlime Rd	SCT depot	
PKS	RT	SR1158	Bruie Plains Rd, Parkes Shire	SR125 [Numulla Rd]	MR348 [Tullamore Rd]	Speed restriction 80kph, access prohibited 7.30am to 9.00am & 3.00pm to 4.30pm on school days, daylight hours only (B-Doubles exempt), during periods of wet weather Parkes Shire Council to be consulted regarding possible road closures
PKS	RT	SR221	Bulgandramine Rd, Parkes Shire	MR348 [Peak Hill to Tullamore Rd]	Mingelo St, Peak Hill	Speed restriction 80kph, access prohibited 7.30am to 9.00am & 3.00pm to 4.30pm on school days, daylight hours only (B-Doubles exempt), during periods of wet weather Parkes Shire Council to be consulted regarding possible road closures
PKS	RT	MR57	Condobolin- Tottenham Rd, Parkes Shire Council	Parkes/Lachlan Councils boundary, west of Tullamore	Parkes/Lachlan Councils boundary, north of Tullamore	80kph speed limit applies
PKS	RT	SR136	Coradgery Rd, Parkes Shire	SR130 [Robertsons Rd]	Mingelo St, Peak Hill	Speed restriction 80kph, access prohibited 7.30am to 9.00am & 3.00pm to 4.30pm on school days, daylight hours only (B-Doubles exempt), during periods of wet weather Parkes Shire Council to be consulted regarding possible road closures

LGA	Туре	Road No.	Road Name	Starting Point	Finishing Point	Conditions
PKS	RT	SR142	Curra Lane, Parkes Shire	SR126 [Back Peak Hill Rd]	MR354 [Narromine Rd]	Speed restriction 80kph, access prohibited 7.30am to 9.00am & 3.00pm to 4.30pm on school days, daylight hours only (B-Doubles exempt), during periods of wet weather Parkes Shire Council to be consulted regarding possible road closures
PKS	RT	SR84A	Day Lane, Parkes Shire	SR88 [Hopetoun Lane]	SR84 [Back Trundle Rd]	Speed restriction 80kph, access prohibited 7.30am to 9.00am & 3.00pm to 4.30pm on school days, daylight hours only (B-Doubles exempt), during periods of wet weather Parkes Shire Council to be consulted regarding possible road closures
PKS	RT		FCL access road, Parkes	Hartigan Ave, Parkes	FCL Depot	
PKS	RT	SR1249	Five Chain Lane, Parkes Shire	SR83 [Middle Trundle Rd]	SR104 [Adavale Lane]	Speed restriction 80kph, access prohibited 7.30am to 9.00am & 3.00pm to 4.30pm on school days, daylight hours only (B-Doubles exempt), during periods of wet weather Parkes Shire Council to be consulted regarding possible road closures
PKS	RT	MR350	Forbes-Tullamore Rd, Parkes Shire Council	Parkes/Forbes Councils boundary	Bogan Gate-Parkes Rd [MR61]	80kph speed limit applies
PKS	RT	MR350	Forbes-Tullamore Rd, Parkes Shire Council	Bogan Gate- Condobolin Rd [MR61], Bogan Gate	Peak Hill-Tullamore Rd [MR348]	80kph speed limit applies

LGA	Туре	Road No.	Road Name	Starting Point	Finishing Point	Conditions
PKS	RT	SR168	Gobondery Rd, Parkes Shire	MR350 [Bogan Gate to Tullamore Rd]	Gobondery Silo	Speed restriction 80kph, access prohibited 7.30am to 9.00am & 3.00pm to 4.30pm on school days, daylight hours only (B-Doubles exempt), during periods of wet weather Parkes Shire Council to be consulted regarding possible road closures
PKS	RT		Hartigan Avenue, Parkes	Brolgan Rd	Blaxland St	
PKS	RT	SR88	Hopetoun Lane, Parkes Shire	SR79A [Wyatts Lane]	SR90 [McClintocks Lane]	Speed restriction 80kph, access prohibited 7.30am to 9.00am & 3.00pm to 4.30pm on school days, daylight hours only (B-Doubles exempt), during periods of wet weather Parkes Shire Council to be consulted regarding possible road closures
PKS	RT	SR197	Leafy Tank Rd, Parkes Shire Council	Parkes-Condobolin Rd [MR61]	Nardoo Lane [SR75]	80kph speed limit applies
PKS	RT	SR47	London Rd, Parkes	Blaxland St, Parkes	Westlime depot	Speed restriction 80kph, access prohibited 8.20am to 8.50am & 3.40pm to 4.10pm on school days, during periods of wet weather Parkes Shire Council to be consulted regarding possible road closures
PKS	RT	SR90	McClintocks Lane, Parkes Shire	SR88 [Hopetoun Lane]	SR76 [Bogan Rd]	Speed restriction 80kph, access prohibited 7.30am to 9.00am & 3.00pm to 4.30pm on school days, daylight hours only (B-Doubles exempt), during periods of wet weather Parkes Shire Council to be consulted regarding possible road closures

LGA	Туре	Road No.	Road Name	Starting Point	Finishing Point	Conditions
PKS	RT	SR83	Middle Trundle Rd, Parkes Shire	MR61 [Condobolin Rd]	SR1249 [Five Chain Lane]	Speed restriction 80kph, access prohibited 7.30am to 9.00am & 3.00pm to 4.30pm on school days, daylight hours only (B-Doubles exempt), during periods of wet weather Parkes Shire Council to be consulted regarding possible road closures
PKS	RT		Mingelo St, Peak Hill, Parkes Shire	SR136 [Coradgery Rd]	Warrah St, Peak Hill	Speed restriction 80kph, access prohibited 7.30am to 9.00am & 3.00pm to 4.30pm on school days, daylight hours only (B-Doubles exempt), during periods of wet weather Parkes Shire Council to be consulted regarding possible road closures
PKS	RT		Moulden St, Parkes	MR61 Parkes- Condobolin Rd	Back Trundle Rd	
PKS	RT		Northparkes Lane, Parkes Shire	Bogan Rd [SR76]	Northparkes Mine site	Speed restriction 80kph
PKS	RT	SR125	Numulla Rd, Parkes Shire	MR350 [Bogan Gate to Tullamore Rd]	SR1158 [Bruie Plains Rd]	Speed restriction 80kph, access prohibited 7.30am to 9.00am & 3.00pm to 4.30pm on school days, daylight hours only (B-Doubles exempt), during periods of wet weather Parkes Shire Council to be consulted regarding possible road closures
PKS	RT	SR125	Numulla Rd, Parkes Shire	SR122 [Boor Hill Rd]	MR354 [Narromine Rd]	Speed restriction 80kph, access prohibited 7.30am to 9.00am & 3.00pm to 4.30pm on school days, daylight hours only (B-Doubles exempt), during periods of wet weather Parkes Shire Council to be consulted regarding possible road closures

LGA	Туре	Road No.	Road Name	Starting Point	Finishing Point	Conditions
PKS	RT	MR348	Peak Hill-Tullamore Rd, Parkes Shire	Newell Hwy (H17)	Condobolin- Tullamore Rd (MR57)	Access to MR348 not permitted to the Newell Hwy
PKS	RT	SR166	Porters Lane, Parkes Shire	SR126 [Back Peak Hill Rd]	SR126 [Back Peak Hill Rd]	Speed restriction 80kph, access prohibited 7.30am to 9.00am & 3.00pm to 4.30pm on school days, daylight hours only (B-Doubles exempt), during periods of wet weather Parkes Shire Council to be consulted regarding possible road closures
PKS	RT	SR130	Robertsons Rd, Parkes Shire	SR82A [Taweni Rd]	SR136 [Coradgery Rd]	Speed restriction 80kph, access prohibited 7.30am to 9.00am & 3.00pm to 4.30pm on school days, daylight hours only (B-Doubles exempt), during periods of wet weather Parkes Shire Council to be consulted regarding possible road closures
PKS	RT	SR82A	Taweni Rd, Parkes Shire	SR76 [Bogan Rd]	SR130 [Robertsons Rd]	Speed restriction 80kph, access prohibited 7.30am to 9.00am & 3.00pm to 4.30pm on school days, daylight hours only (B-Doubles exempt), during periods of wet weather Parkes Shire Council to be consulted regarding possible road closures
PKS	RT	SR113	Treweekes Gap Lane, Parkes Shire	Condobolin Rd [MR61]	Middle Trundle Rd [SR83]	Speed restriction 80kph, access prohibited 7.30am to 9.00am & 3.00pm to 4.30pm on school days, daylight hours only (B-Doubles exempt), during periods of wet weather Parkes Shire Council to be consulted regarding possible road closures

LGA	Туре	Road No.	Road Name	Starting Point	Finishing Point	Conditions
PKS	RT	MR354	Tullamore- Narromine Rd, Parkes Shire Council	Tullamore- Tottenham Rd [MR57]	Parkes/Narromine Councils boundary	80kph speed limit applies
PKS	RT	MR348	Peak Hill-Trundle Rd, Parkes Shire Council	Newell Hwy [H17], Peak Hill	Condobolin- Tullamore Rd [MR57]	Access to MR348 not permitted to SH17
PKS	RT		Warrah St, Peak Hill, Parkes Shire	Mingelo St, Peak Hill	Bogan St, Peak Hill	Speed restriction 80kph, access prohibited 7.30am to 9.00am & 3.00pm to 4.30pm on school days, daylight hours only (B-Doubles exempt), during periods of wet weather Parkes Shire Council to be consulted regarding possible road closures
PKS	RT		Westlime Rd, Parkes Shire	MR61 [Condobolin Rd]	Brolgan Rd	
			V	Valgett Shire Council		
LGA	Туре	Road No.	Road Name	Starting Point	Finishing Point	Conditions
WAL	RT	MR329	Baradine-Grawan Bridge Rd	Kamilaroi Hwy [H29], Burren Junction	Gwydir Hwy [H12] near Grawan Bridge	
WAL	RT	MR7716	Pilliga-Walgett Rd via Goangra	Burren Junction- Baradine Rd [MR329], Pilliga	Castlereagh Hwy [H18] approx 1km south of Walgett	
WAL	RT		Euroka St, Walgett	Peel St	Fox St (H18)	
WAL	RT		Montkeila St, Walgett	Peel St	Fox St (H!*)	
WAL	RT		Namoi St, Walgett	Euroka St (MR7716)	Warrena St	
WAL	RT		Peel St, Walgett	Wee Waa St (H29)	Montkeila St	No travel permitted 8.00-9.30am and 2.30-4.00pm on school days
WAL	RT		Peel St, Walgett	Arthur St	Wee Waa St (H29)	No travel permitted 8.00-9.30am and 2.30-4.00pm on school days
WAL	RT		Pitt St, Walgett	Euroka St (MR7716)	Warrena St	
WAL	RT		Warrena St, Walgett	Fox St (H18)	End of street east of Namoi St	

			Warr	rumbungle Shire Coun	cil	
LGA	Туре	Road No.	Road Name	Starting Point	Finishing Point	Conditions
WMB	RT		Baradine- Goorianawa Rd, Warrumbungle Shire	Intersection of Narren St & Walker St (Baradine- Goorianawa Rd)	Intersection of Baradine- Goorianawa Rd & Bugaldie- Goorianawa Rd	Access prohibited on school days between the hours of 7.00am & 9.00am & 3.00pm & 5.00pm on school bus routes
WMB	RT	MR129	Baradine- Warrumbungle Rd, Warrumbungle Shire	Bugaldie- Goorianawa Rd	Access into "Bypass" mill	No travel permitted 7.00-9.00am and 3.00-5.00pm on school days
WMB	RT		Caledonia Rd, Warrumbungle Shire	Baradine- Goorianawa Rd	Kinross Rd	Access prohibited on school days between the hours of 7.00am & 9.00am & 3.00pm & 5.00pm on school bus routes
WMB	RT	MR129	Coonabarabran- Baradine Rd, Warrumbungle Shire	Access into "Bypass" Mill	Intersection of Narren St & Walker St (Baradine- Goorianawaw Rd)	Access prohibited on school days between the hours of 7.00am & 9.00am & 3.00pm & 5.00pm on school bus routes
WMB	RT		Findlays Rd, Warrumbungle Shire	Munns Rd	Caledonia Rd	No travel permitted 7.00-9.00am and 3.00-5.00pm on school days
WMB	RT		Gwabegar Rd, Warrumbungle Shire	Warrigal St, Baradine	Warrumbunglee Shire boundary	
WMB	RT		Kinross Rd, Warrumbungle Shire	Caledonia Rd	Munns Rd	Access prohibited on school days between the hours of 7.00am & 9.00am & 3.00pm & 5.00pm on school bus routes
WMB	RT		Munns Rd, Warrumbungle Shire	Baradine- Goorianawa Rd	Vatua Lane	Access prohibited on school days between the hours of 7.00am & 9.00am & 3.00pm & 5.00pm on school bus routes
WMB	RT		Narren St, Baradine, Warrumbungle Shire	Walker St	Warrigal St	
WMB	RT		Warrigal St, Baradine, Warrumbungle Shire	Narren St	Warrumbungle Shire boundary	
	RT	SR43	Armatree Rd	Intersection SR75 Pine Clump Soldiers Rd	Warren/Gilgandra Shire boundary	
	RT	SR49	Arthur Butler Drive	H11 Oxley Hwy	Namoi Cotton Storage entrance	
	RT		Bank St Warren	Cook St Warren	Bruce St Warren	
	RT	SR29	Belah View	SR27 Bullagreen Rd	End of road	

LGA	Туре	Road No.	Road Name	Starting Point	Finishing Point	Conditions
	RT		Bloomfied Ave Warren	Thomas Sullivan Crescent Warren	Entire length	
	RT	RR7516	Billybingbone Rd	Intersection with Brewon turnoff	Billybingbone Bridge	
	RT	SR9	Booka Rd	RR424 Marra Rd	RR7516 Billybingbone Rd	
	RT	SR35	Bourbah Rd	Village of Collie	Warren/Gilgandra Shire boundary	
	RT	SR35	Bourbah Rd	Intersection SR43 Armatree Rd	Intersection SR50 Christies Lane	
	RT		Bruce St Warren	Zora St Warren	Bank St Warren	
	RT	SR5	Buckiinguy Rd	SR12 Lemongrove Rd	Warren/Bogan Shire boundary	
	RT	SR62	Buddabadah Rd	H7 Mitchell Hwy	Warren/Bogan Shire boundary	
	RT	SR27	Bullagreen Rd	RR202 Marthaguy Rd	RR7515 Warren Rd	
	RT	SR68	Bundemar Rd	H11 Oxley Highway	Warren – Narromine Shire boundary	
	RT	SR3	Canonba Rd	RR333 Carinda Rd	Warren/Bogan Shire boundary	
	RT	MR333	Carinda Rd	15 Dubbo St, Warren	Warren/Walgett Shire boundary	
	RT	SR33	Castlebar Lane	H11 Oxley Hwy	SR68 Bundemar Rd	
	RT	SR54	Cathundral - Bogan Rd	H7 Mitchell Hwy	Warren/Narromine Shire boundary	
	RT	SR54	Cathundral - Bogan Rd	"Box Cowal" property	SR60 Dandaloo Rd	
	RT	SR50	Christies Lane	SR43 Armatree Rd	Warren/Coonamble Shire boundary	
	RT	SR44	Charlieville Rd	RR202 Marthaguy Rd	End of road Charlieville Gate	
	RT	SR98	Colane Rd	RR424 Marra Rd	Warren/Bogan Shire boundary	
	RT		Colley Place, Warren	Thomas Sullivan Crescent	Entire length	
	RT	SR37	Collie Rd	RR347 Collie – Trangie Rd	Warren/Gilgandra Shire boundary	
	RT	MR347	Collie-Trangie Rd	H11 Oxley Hwy	Warren/Narromine Shire boundary	
	RT		Cook St, Warren	Zora St, Warren	Mabel St, Warren	
	RT	SR87	Cremorne Rd	SR58 Nevertire – Bogan Rd	End of road at Channel	
	RT	SR25	Cullemburrawang Rd	RR7515 Warren Rd	RR202 Marthaguy Rd	
	RT	SR60	Dandaloo Rd	Warren/Bogan Shire boundary	Warren/Narromine Shire boundary	

LGA	Туре	Road No.	Road Name	Starting Point	Finishing Point	Conditions
	RT	SR41	Dicks Camp Rd	H11 Oxley Hwy	End of road Dicks Camp House	
	RT	SR26	Drungalear Rd	RR202 Marthaguy Rd	End of road Drungalear Gate	
	RT	SR21	Duffity Rd	SR23 Gradgery Lane	End of road Bibberjibbery Gate	
	RT	SR64	Ellengerah Rd	Warren town limits	Warren/Narromine Shire boundary	
	RT	SR86	Ellerslie Rd	SR27 Bullagreen Rd	End of road Ellerslie Gate	
	RT	SR61	Elsinore Rd	H7 Mitchell Hwy	End of road Zanzibar Gate	
	RT	SR45	Emby West Rd	Warren/Coonamble Shire boundary	End of road Emby West Gate	
	RT	SR36	Gibson Way	RR333 Carinda Rd	Warren/Coonamble Shire boundary	
	RT	SR22	Gillendoon Rd	H11 Oxley Hwy	End of road Gillendoon House	
	RT	SR23	Gradgery Lane	SR81Kiameron Rd	RR202 Marthaguy Rd	
	RT	SR79	Greentree Rd	SR35 Bourbah Rd	End of road Freeths Ramp	
	RT	SR32	Gunnegaldra Rd	SR91 Industrial Access Rd	End of road Gunnegaldra ramp	
	RT	SR95	Gunningbar Rd	SR65 Old Warren Road	End of road Gunningbar West	
	RT	SR24	Hatton Lane	RR202 Marthaguy Rd	End of road Clontarf Gate	
	RT	SR63	Heatherbrae Rd	SR58 Nevertire – Bogan Rd	End of road Rosedale Ramp	
	RT	SR91	Industrial Access Rd	H11 Oxley Hwy South of Warren	H11 Oxley Hwy North of Warren (via Old Showground & Canonba Rds)	
	RT	SR91	Industrial Access Rd	H11 Oxley Hwy South of Warren	H11 Oxley Hwy North of Warren	
	RT	SR90	Inglewood Rd	SR35 Bourbah Rd	Warren/Gilgandra Shire boundary	
	RT	SR81	Kiameron Rd	RR333 Carinda Rd	End of road Kiameron Ramp	
	RT	SR10	Killaloo Lane	RR424 Marra Rd	End of road Killaloo Ramp	
	RT	SR17	Lamphs Rd	RR333 Carinda Rd	End of road Lamphs ramp	
	RT	SR94	Lauriston Rd	RR202 Marthaguy Rd	End of road Lauriston	
	RT	SR89	Leeches Creek Rd	SR38 Yungundi Rd	Warren/Gilgandra Shire boundary	
	RT	SR12	Lemongrove Rd	RR333 Carinda Rd	RR424 Marra Rd	

LGA	Туре	Road No.	Road Name	Starting Point	Finishing Point	Conditions
	RT	RR 424	Marra Rd	Warren/Bogan Shire boundary	RR333 Carinda Rd	
	RT	RR 202	Marthaguy Rd	H1 Oxley Hwy	Warren/Coonamble Shire boundary	
	RT	SR40	Merrigal Rd	Intersection with SR75 Pine Clump Soldiers Rd & SR43 Armatree Rd	Warren/Gilgandra Shire boundary	
	RT		Milson St, Warren	Intersection with Coonamble Rd	SR66 Wambianna Rd	
	RT	SR69	Mullengudgery Rd	H7 Mitchell Hwy	End of road Hortons Ramp	
	RT	SR20	Nellievale Rd	RR333 Carinda Rd	End of road Nellievale Gate	
	RT	SR58	Nevertire - Bogan Rd	H7 Mitchell Hwy	SR 60 Dandaloo Rd	
	RT	SR51	Oakley Rd	H11 Oxley Hwy	SR34 Pleasant View Lane	
	RT	SR65	Old Warren Rd	SR91 Industrial Access Rd	Warren/Bogan Shire boundary	
	RT	SR1	Oxley Rd	MR333 Warren- Carinda Rd approx 80km north of Warren	End of road at Oxley Bridge (entire length)	
	RT	SR31	Pigeonbah Rd	RR7515 Warren Rd	End of road Old Bundilla mailbox	
	RT	SR75	Pine Clump Soldiers Rd	RR7515 Warren Rd	SR40 Merrigal Rd	
	RT	SR34	Pleasant View Lane	SR35 Bourbah Rd	End of road Clyde Cottage gate	
	RT	SR88	Quigley/Carroll Rd	SR54 Cathundral – Bogan Rd	End of road Muntham Gate	
	RT	SR99	Radnedge Rd	H11 Oxley Hwy	End of road	
	RT		Railway Pde, Warren	RR333 Carinda Rd	Silo Rd, Warren	
	RT	SR83	Rifle Range Rd	H11 Oxley Hwy	SR64 Ellengerah Rd	
	RT	SR28	Rothsay Rd	RR 202 Marthaguy Rd	"Nangheri" property	
	RT		Silo Row, Warren	Railway Parade, Warren	SR91 Industrial Access Rd	
	RT	SR72	Snakes Lane	SR66 Wambianna Rd	End of road Ewenmar Gate	
	RT		Stafford St, Warren	Zora St	Mabel St	
	RT	SR4	Sullivans Rd	SR98 Colane Rd	End of road Yamba Gate	
	RT	SR7	Sunshine Rd	Coonamble St,	Warren/Gilgandra Shire boundary	
	RT	SR56	Tabratong Lane	SR58 Nevertire - Bogan Rd	SR60 Dandaloo Rd	

LGA	Туре	Road No.	Road Name	Starting Point	Finishing Point	Conditions
	RT		Thomas Sullivan Crescent, Warren	Silo Row, Warren	Silo Row, Warren	
	RT	SR53	Thornton Rd	SR59 Tottenham Rd	SR54 Cathundral – Bogan Rd	
	RT	SR59	Tottenham Rd	SR58 Nevertire – Bogan Rd	Warren/ Lachlan Shire boundary at Bogan River	
	RT	SR73	Udora Rd	Coonamble Rd, Warren	End of road at Ted 'n Thel's	
	RT	SR66	Wambianna Rd	Milson St, Warren	Warren/Narromine Shire boundary	
	RT	MR202	Warren-Carinda Rd, Warren Shire	Oxley Hwy (H11)	Warren-Coonamble Shire boundary	
	RT	MR333	Warren-Carinda Rd	Oxley Hwy (H11)	Warren-Walgett Ccls boundary near Carinda	
	RT	RR7515	Warren Rd	RR202 Marthaguy Rd	Warren/Coonamble Shire boundary	
	RT	SR46	Widgeree Rd	SR54 Cathundral – Bogan Rd	Warren/Narromine Shire boundary	
	RT	SR30	Wonbobbie Rd	H11 Oxley Hwy	RR7515 Warren- Combara Rd	
	RT	SR93	Yarrandale Rd	RR202 Marthaguy Rd	Entire length	
	RT	SR38	Yungundi Rd	SR37 Collie Rd	Gilgandra / Warren Shire boundary	
	RT		Zora St, Warren	H11 Oxley Hwy	Stafford St, Warren	

ROAD TRAIN ROUTES WITHIN NSW SOUTH WESTERN REGION

			State Roads		
Туре	Road No.	Road Name	Starting Point	Finishing Point	Conditions
RT	14	Sturt Highway, Narrandera	HW17 Newell Highway, Narrandera (Eastern Junction)	HW22 Silver City Highway, Buronga	
RT	17	Newell Highway, Tocumwal	MR550 Corowa Tocumwal Road, Tocumwal	HW14 Sturt Highway (Western Junction)	
RT	17	Newell Highway, Narrandera	HW14 Sturt Highway, Narrandera (Eastern Junction)	RR7608 Narrandera Barellan Road, Narrandera	
RT	20	Riverina Highway, Deniliquin	HW21 Cobb Highway, Deniliquin	Osborne Street, Berrigan	
RT	21	Cobb Highway, Moama	Nicholas Drive, Moama NSW / Victorian Border	HW8 Barrier Highway, Wilcannia	
RT	22	Silver City Highway	HW14 Sturt Highway	Wentworth / Unincorporated Area Boundary	

Туре	Road No.	Road Name	Starting Point	Finishing Point	Conditions
RT	57	West Wyalong Condobolin Road, West Wyalong	HW6 Mid Western Highway	Bland Lachlan Shire Boundary at Barrons West Road	
RT	67	Balranald / Ivanhoe Road, Balranald	HW14 Sturt Highway	HW21 Cobb Highway	
RT	80	Irrigation Way	Murrami Road, Murrami	MR254 Whitton Stock Route Road, Yenda	
RT	80	Kidman Way	Kookora Avenue, Griffith	MR501 Lachlan Valley Way, Hillston	
RT	80	Hillston to Mossgiel Road, Hillston	Keats Road, Hillston	HW21 Cobb Highway, Mossgiel	
RT	84	Burley Griffin Way	Moonbooldool Sandy Creek Road	Whitton Stock Route, Yenda	
RT	94	Wakool Road, Deniliquin	Deniliquin / Murray Shire Boundary	Yaloke Road	
RT	231	MR231 Girral Lake Cargelligo Road, Ungarie	MR57 West Wyalong Condobolin Road	Bland Lachlan Shire Boundary at Weja Ugalong Road	
RT	244	Carrathool Road, Gunbar	HW6 Mid Western Highway	MR7606 Tabbita Lane	
RT	254	Yenda Leeton Road, Yenda	MR84 Burley Griffin Way	MR254 Whitton Road	
RT	254	Whitton Stock Route Road, Yenda	MR254 Whitton Road	MR80 Irrigation Way	
RT	296	Barratta Road, Pretty Pine	HW21 Cobb Highway	Barratta Creek Bridge – 26.4km west of Pretty Pine	
RT	319	Barham Maude Road, Hay	Hay Conargo Shire Boundary	MR514 Hay Penarie Road	
RT	319	Barham Maude Road, Barham	MR341 Barham Road	Truck stop situated 5km north of Barham	
RT	323	Oaklands Road, Jerilderie	HW17 Newell Highway	Cape Road, Jerilderie	
RT	341	Barham Road, Barham	MR319 Barham Maude Road	Perricoota Road (Intersection MR7605 Barham Road)	
RT	368	Rankins Springs – Hillston Road	Carrathool Bland Shire Boundary, Rankins Springs	Bland Carrathool Shire Boundary at Warburton Road	
RT	368	Rankins Springs Hillston Road	HW6 Mid Western Highway	MR80 Mossgiel Griffith Road	
RT	371	Rankins Springs to Lake Cargelligo Road, Rankins Springs	HW6 Mid Western Highway	Bland Lachlan Shire Boundary, approx 1km north of Holts Road	
RT	410	Kidman Way, Hillston	Oxley Avenue	HW8 Barrier Highway	
RT	431	Arumpo Road, Dareton	HW22 Silver City Highway	Wentworth / Balranald Shire Boundary	
RT	467	Swan Hill Kyalite Road, Kyalite	Murray River Bridge at Swan Hill	MR694 Tooleybuc Balranald Road	No operation during school bus hours: 8:00 - 9:00 am 3:30 - 4:30 pm

Туре	Road No.	Road Name	Starting Point	Finishing Point	Conditions
RT	501	Lachlan Valley Way, Hillston	MR410 Willanthry Bridge The Priory Road	Carrathool Lachlan Shire Boundary, approx 8.5kms west of Mount Daylight Road	
RT	501	Lachlan Valley Way, Booligal	HW21 Cobb Highway	MR80 Kidman Way	
RT	514	Oxley Road (Hay Penarie Road)	HW21 Cobb Highway	MR67 Balranald / Ivanhoe Road	
RT	539	Whitton Darlington Point Road, Darlington Point	MR321 Kidman Way	Approx 12kms from Leeton Shire Boundary, approx 3.7kms south of Young Street, Whitton	
RT	539	Binyah Street, Whitton	MR80 Irrigation Way	Brunell Street	
RT	552	Jerilderie Deniliquin Road, Deniliquin	HW20 Riverina Highway	Deniliquin Conargo Shire Boundary, app 1.5kms south of Wandook Road	
RT	552	Conargo Road, Deniliquin	Conargo Deniliquin Shire Boundary, app 1.5kms south of Wandook Road	Conargo Jerilderie Shire Boundary app 9.6kms east of Coree Road	Seasonal, open only in Nov, Dec, March April and May
RT	552	Jerilderie Deniliquin Road, Deniliquin	Conargo Jerilderie Shire Boundary app 9.6kms east of Coree Road	HW17 Newell Highway	
RT	564	Berrigan Jerilderie Road, Jerilderie	HW17 Newell Highway, Jerilderie	HW20 Riverina Highway, Berrigan	
RT	694	Yanga Way, Tooleybuc	MR467 Stoney Crossing Road (Swan Hill Kyalite Road)	HW14 Sturt Highway	
RT	7605	Deniliquin Barham Road, Deniliquin	HW21 Cobb Highway	Perricoota Road (Intersection MR341 Barham Road)	
RT	7606	Tabbita Lane, Hillston	MR80 Kidman Way	MR244 Carrathool Road	
RT	7608	Narrandera Barellan Road, Narrandera	HW17 Newell Highway	Colinroobie Willows Road	
			Balranald Shire Cou	ncil	
Туре	Road No.	Road Name	Starting Point	Finishing Point	Conditions
RT		Abbotts Tank Road, Euston	HW14 Sturt Highway	Euston Prungle Road	Travel is permitted in dry weather only.
RT		Ballandella Street, Balranald	Moa Street	Mayall Street	
RT		Benanee Road, Euston	HW14 Sturt Highway	Euston Prungle Road	Travel is permitted in dry weather only.
RT		Clare Oxley Road	MR514 Oxley Road	Nandum Corrong Road	
RT		Court Street, Balranald	HW14 Sturt Highway	Mayall Street	
RT		Duryea Street, Balranald	HW14 Sturt Highway	Salesyards at end of Duryea Street, approx 1.1km from HW14 Sturt Highway	

Туре	Road No.	Road Name	Starting Point	Finishing Point	Conditions
RT		Euston Prungle Road, Euston	HW14 Sturt Highway	Prungle Mail Road	Travel is permitted in dry weather only.
RT		Kyalite Road, Kyalite	MR694 Yanga Way	Pearsons Road, Keogh Road	
RT		Mayall Street, Balranald	Court Street	Ballandella Street	
RT		McCabe Street, Balranald	HW14 Sturt Highway	MR67 Balranald / Ivanhoe Road	
RT		Meilman Road, Euston	HW14 Sturt Highway	Meilman Station Entrance	Travel is permitted in dry weather only.
RT		Moa Street, Balranald	HW14 Sturt Highway	MR67 Balranald Ivanhoe Road	
RT		Moa Street, Balranald	HW14 Sturt Highway	Ballandella Street	
RT		Murray Valley Way, Robinvale	HW14 Sturt Highway	Victorian Border	
RT		Pearsons Road, Kyalite	Kyalite Road	Pearsons entrance, 600m from Kyalite Road	
RT		Prungle Mail Road, Euston	HW14 Sturt Highway	Euston Prungle Road	Travel is permitted in dry weather only.
RT		Tapalin Main Road, Euston	HW14 Sturt Highway	Balranald / Wentworth Shire Boundary	Travel is permitted in dry weather only.
RT		Tillara Road, Euston	HW14 Sturt Highway	Tillara Station Entrance	Travel is permitted in dry weather only.
RT		We Street, Balranald	HW14 Sturt Highway	Ballandella Street	
RT		Weimby - Benongal Road, Balranald	Windomal Road	Weimby - Kyalite Road	Travel is permitted in dry weather only.
RT		Windomal Road, Balranald	HW14 Sturt Highway	Weimby Kyalite Road	Travel is permitted in dry weather only.
			Berrigan Shire Cou	ncil	
Туре	Road No.	Road Name	Starting Point	Finishing Point	Conditions
RT		Barnes Road, Finley	South Coree Road	Conargo Shire Boundary, Logie Brae Road	
RT		Burma Road, Tocumwal	McCullochs Road	Approx 1.5km from McCullochs Road to Sportavias Gate	
RT		Bushfield Road, Berrigan	Edgecombe Road	Sullivans Road	Travel permitted from October to April only
RT		Corcoran Street, Berrigan	MR564 Jerilderie Street	Drummond Street	To be used as an alternative route when detours are in place on HW20 Riverina Highway
RT		Cruickshanks Road, Berrigan	Edgecombe Road	Oakenfall Road	Travel permitted from October to April only
RT		Dales Road, Finley	Brockmanns Road	Wells Street, Finlay Truck wash	

Туре	Road No.	Road Name	Starting Point	Finishing Point	Conditions
RT		Drummond Street, Berrigan	Corcoran Street	HW20 Riverina Highway	To be used as an alternative route when detours are in place on HW20 Riverina Highway
RT		Edgecombe Road, Berrigan	Mills Road	Cruikshanks Road	Travel permitted from October to April only
RT		Greggerys Road, Berrigan	MR564 Jerilderie Road	Unnamed Road, access to Barretts Tyre Service	
RT		Hamilton Street, Finley	HW20 Riverina Highway	Broockmanns Road	
RT		Harley Court, Finley	Rice Mill Road	Entire Length, approx 400m from Rice Mill Road	
RT		Hogans Road, Finley	Pine Lodge Road	Pine Lodge Road	
RT		James Court, Finley	Rice Mill Road	Entire Length, approx 250m from Rice Mill Road	
RT		Logie Brae Road, Finley	Barnes Road	Duncan Road	
Type	Road No	Road Name	Starting Point	Finishing Point	Conditions
RT		Lower River Road, Tocumwal	Tuppal Road	Berrigan Conargo Shire Boundary, approx 17km from Tuppal Road	B-Doubles and Road Trains not to exceed 70km/h Travel permitted from 1 November to 30 April
RT		McCullochs Road, Tocumwal	Racecourse Road	Burma Road	
RT		Marshes Road, Finley	Mr564 Berrigan Jerilderie Road	Approx 2km to Namarang Pty Ltd property	
RT		Mills Road, Finley	HW17 Newell Highway	Edgecombe Road	Travel permitted from October to April only
RT		Oakenfall Road, Berrigan	MR564 Berrigan Jerilderie Road	Hayfield Road	Travel permitted from October to April only
RT		Osborne Street, Berrigan	HW20 Riverina Highway	Barooga Street, McNaughts entrance	
RT		Pine Lodge Road, Finley	HW17 Newell Highway	Hogans Road	
RT		Pine Lodge Road, Finley	Hogans Road	Berrigan Conargo Shire Boundary, approx 4.5km from Hogans Road	
RT		Pyles Road, Berrigan	MR564 Berrigan Jerilderie Road	Sullivans Road	Travel permitted from October to April only
RT		Racecourse Road, Tocumwal	HW17 Newell Highway	McCullochs Road	

Туре	Road No.	Road Name	Starting Point	Finishing Point	Conditions
RT		Rice Mill Road, Finley	HW17 Newell Highway	500m west of HW17 to 2nd entrance of Rice Mill property	
RT		Rockcliffs Road, Berrigan	MR356 Oaklands Road	Shands Road	Travel permitted from October to April only
RT		Shands Road, Berrigan	Rockliffs Road	Victoria Park Road	
RT		Silo Road, Tocumwal	Tuppal Road	HW17 Newell Highway	
RT		South Coree Road, Finley	HW20 Riverina Highway	Berrigan Jerilderie Shire Boundary at Duncans Road	
RT		Sullivans Road, Berrigan	Bushfield Road	Pyles Road	Travel permitted from October to April only
RT		Townsend Street, Finley	HW17 Newell Highway	Hamilton Street	
RT		Tuppal Road, Tocumwal	HW17 Newell Highway	Conargo Berrigan Shire Boundary, approx 17km west of HW17 Newell Highway	
RT		Unnamed Lane, Berrigan	Greggerys Road	Approx 200m to Barretts Tyre Service	
RT		Victoria Park Road, Berrigan	MR564 Berrigan Jerilderie Road	Mortons Road	Travel permitted from October to April only
RT		Wells Street, Finley	HW17 Newell Highway	Approx 200m to Graincorp Operations Ltd Silos	
			Bland Shire Counc	il	
Туре	Road No.	Road Name	Starting Point	Finishing Point	Conditions
RT		Ariah Park Road, Tallimba	Tallimba Road	Meaghers Lane	Travel permitted 1 November to 31 January
RT		Bashams Lane Road, Tallimba	Gunn Road	Timothys Lane	Travel permitted 1 November to 31 January
RT		Beatties Lane, Barellan	Kolkilbertoo Road	Overs Lane	Travel permitted 1 November to 31 January
RT		Begargo Road, Naradhan	Bland Lachlan Shire Boundary, approx 2.3km west of Mercers Lane	Bland Lachlan Shire Boundary, approx 1km north of Mercers Lane	Travel permitted 1 November to 31 January
RT		Bimbeen Road, Girral	MR57 Goldfields Way, (West Wyalong Condobolin Road)	Koops Lane	Travel permitted 1 November to 31 January
RT		Blow Clear Road, Lake Cowal	Wamboyne Road	Bonehams Lane	Travel permitted 1 November to 31 January
RT		Bonehams Lane, Lake Cowal	Blow Clear Road	Cowal Gold Access	Travel permitted 1 November to 31 January

Туре	Road No.	Road Name	Starting Point	Finishing Point	Conditions
RT		Bootoowa Road, Naradhan	MR371 Rankins Springs – Lake Cargelligo Road	Bland Lachlan Shire Boundary approx 0.9km north of Morris Lane	Travel permitted 1 November to 31 January
RT		Boreamble Road, Kikoira	Kikoira Road	Bland Lachlan Shire Boundary at Tuggerabach Road	Travel permitted 1 November to 31 January
RT		Brennans Tank Road Tallimba	Halls Lane	Bygoo Road	Travel permitted 1 November to 31 January
RT		Brolga Road, North Yalgogrin	HW6 Mid Western Highway	Thulloo Road	Travel permitted 1 November to 31 January
RT		Browns Lane, West Wyalong	HW6 Mid Western Highway	Merrengreen Road	Travel permitted 1 November to 31 January
RT		Bulga Street, Weethalle	Warrego Street	Hill Street	Travel permitted 1 November to 31 January
RT		Buralyang Road, Tallimba	Bygoo Road	Sandy Creek Road	Travel permitted 1 November to 31 January
RT		Bygoo Road, Tallimba	Kikoira St Tallimba	Bland Coolamon Shire Boundary, Stewarts Lane	Travel permitted 1 November to 31 January
RT		Calleen Lane, West Wyalong	MR57 Goldfields Way, (West Wyalong Condobolin Road)	MR57 Goldfields Way, (West Wyalong Condobolin Road)	Travel permitted 1 November to 31 January
RT		Chanters Lane, Weethalle	HW6 Mid Western Highway	Mud Hut Road East	Travel permitted 1 November to 31 January
RT		Clements Lane, West Wyalong	HW6 Mid Western Highway	Tallimba Road	Travel permitted 1 November to 31 January
RT		Clowery Tank Road, Weethalle	Dundas Road	Mud Hut Road West	Travel permitted 1 November to 31 January
RT		Collins Lane, West Wyalong	MR57 Goldfields Way, (West Wyalong Condobolin Road)	Pace Farm Access, approx 1 0.9km from MR57 Goldfields Way	Travel permitted 1 November to 31 January
RT		Crown Camp Rd Ungarie	MR231 Girral-Lake Cargelligo Road at Ungarie	Bland-Lachlan Shire Boundary, approx 2km south of Swansons Road	Travel permitted 1 November to 31 January
RT		Dalgleish Lane, Tallimba	Bygoo Road	Gunn Road	Travel permitted 1 November to 31 January
RT		Danahers Lane Barellan	Johns Road	South Yalgogrin Road	Travel permitted 1 November to 31 January
RT		Dundas Road, Weethalle	HW6 Mid Western Highway	Kikoira Road	Travel permitted 1 November to 31 January

Туре	Road No.	Road Name	Starting Point	Finishing Point	Conditions
RT		Dunlops Lane, Tallimba	Brennans Tank Road	Russells Lane	Travel permitted 1 November to 31 January
RT		Euratha Road, Weethalle	HW6 Mid Western Highway	Carrathool-Bland Shire Boundary approx 2km south of Trethowans Lane	Travel permitted 1 November to 31 January
RT		Fishers Lane, Barellan	Kolkilbertoo Road	Sandy Creek Road	Travel permitted 1 November to 31 January
RT		Flaggs Lane, Barellan	Gunn Road	Danahers Lane	Travel permitted 1 November to 31 January
RT		Fullers Lane, Ungarie	MR231 Girral – Lake Cargelligo Road	Merrengreen Road	Travel permitted 1 November to 31 January
RT		Genista Road Barellan	Kolkilbrtoo Road	Sandy Creek Road	Travel permitted 1 November to 31 January
RT		Girral Road, Girral	Wamboyne Road	MR57 Goldfields Way, (West Wyalong Condobolin Road)	Travel permitted 1 November to 31 January
RT		Griffiths Lane, Naradhan	Naradhan Road	Tuggerabach Road	Travel permitted 1 November to 31 January
RT		Gubatta Road, Naradhan	Naradhan Road	Tuggerabach Road	Travel permitted 1 November to 31 January
RT		Gunn Road Tallimba	Manglesdorfs Lane	Sandy Creek Road	Travel permitted 1 November to 31 January
RT		Halls Lane, Tallimba	Ariah Park Road	Brennans Tank Road	Travel permitted 1 November to 31 January
RT		Hannan Road, Weethalle	HW6 Mid Western Highway	Mud Hut Road West	Travel permitted 1 November to 31 January
RT		Hatelys Lane, West Wyalong	MR57 Goldfields Way, (West Wyalong Condobolin Road)	AWB Access Road, approx 900m from MR57 Goldfields Way	
RT		Hatelys Lane, West Wyalong	AWB Access Road, approx 900m from MR57 Goldfields Way	Calleen Lane	Travel permitted 1 November to 31 January
RT		Heatons Lane, Weethalle	HW6 Mid Western Highway	Kneales Lane	Travel permitted 1 November to 31 January
RT		Jansens Lane, Weethalle	Kolkilbertoo Road	Euratha Road	Travel permitted 1 November to 31 January
RT		Johns Road, Barellan	Gunn Road	Danahers Lane	Travel permitted 1 November to 31 January

Туре	Road No.	Road Name	Starting Point	Finishing Point	Conditions
RT		Kikoira Road, Kikoira	MR231 Girral – Lake Cargelligo Road	Dundas Rd	Travel permitted 1 November to 31 January
RT		Kolkilbertoo Road, Weethalle	Wilga Street, Weethalle	Bland Narrandera- Shire Boundary, approx 1km west of Genista Road	Travel permitted 1 November to 31 January
RT		Lewes Road, Weethalle	HW6 Mid Western Highway	Paynes Road	Travel permitted 1 November to 31 January
RT		Langes Lane, West Wyalong	Clements Lane	Pfeiffers Lane	Travel permitted 1 November to 31 January
RT		Lewes Road, Weethalle	HW6 Mid Western Highway	Paynes Road	Travel permitted 1 November to 31 January
RT		Livingston Road, Lake Cowal	Wamboyne Road	Bland-Lachlan Shire Boundary approx. 200m north of Wamboyne Road	Travel permitted 1 November to 31 January
RT		Malones Lane, Weethalle	Kolkilbertoo Road	Euratha Road	Travel permitted 1 November to 31 January
RT		Mallons Lane, Weethalle	Mud Hut Road West	Rutledges Lane	Travel permitted 1 November to 31 January
RT		Manglesdorfs Lane, Barellan	Bygoo Road	Gunn Road	Travel permitted 1 November to 31 January
RT		Martens Lane, Barellan	Kolkilbertoo Road	Euratha Road	Travel permitted 1 November to 31 January
RT		Meaghers Lane, West Wyalong	HW6 Mid Western Highway	Tallimba Road	Travel permitted 1 November to 31 January
RT		Mercers Lane, Naradhan	Begargo Road	Tuggerabach Road	Travel permitted 1 November to 31 January
RT		Merrengreen Road, Ungarie	MR231 Girral – Lake Cargelligo Road	MR57 Goldfields Way, (West Wyalong Condobolin Road)	Travel permitted 1 November to 31 January
RT		Minogues Lane, West Wyalong	HW6 Mid Western Highway	Mulga Lane	Travel permitted 1 November to 31 January
RT		Monia Gap Road, Naradhan	MR371 Rankins Springs – Lake Cargelligo Road	Warburtons Lane	Travel permitted 1 November to 31 January
RT		Morris Lane, Naradhan	Monia Gap Road	Bootoowa Road	Travel permitted 1 November to 31 January
RT		Mud Hut Road West, Weethalle	Dundas Road	Hannan Road	Travel permitted 1 November to 31 January

Туре	Road No.	Road Name	Starting Point	Finishing Point	Conditions
RT		Mud Hut Road East, Weethalle	Dundas Road	Thulloo Road	Travel permitted 1 November to 31 January
RT		Mulga Lane, West Wyalong	Hatelys Lane	Cattles Lane	Travel permitted 1 November to 31 January
RT		Naradhan Road, Naradhan	Budda Street, Naradhan	Dundas Road	Travel permitted 1 November to 31 January
RT		Narriah Road, North Yalgogrin	HW6 Mid Western Highway	Lewes Road	Travel permitted 1 November to 31 January
RT		Overs Lane, Barellan	Kolkilbertoo Road	Beatties Lane	Travel permitted 1 November to 31 January
RT		Oxley Road Weethalle	HW6 Mid Western Highway	Stuarts Lane	Travel permitted 1 November to 31 January
RT		Paynes Road, Talimba	HW6 Mid Western Highway	Bygoo Road	Travel permitted 1 November to 31 January
RT		Pfeiffers Lane, West Wyalong	HW6 Mid Western Highway	Clements Lane	Travel permitted 1 November to 31 January
RT		Popes Lane, Tallimba	Bygoo Road	Dunlops Lane	Travel permitted 1 November to 31 January
RT		Ridleys Lane, West Wyalong	MR57 Goldfields Way, (West Wyalong Condobolin Road)	Hatelys Lane	Travel permitted 1 November to 31 January
RT		Russells Lane, Ungarie	MR231 Girral – Lake Cargelligo Road	Deacons Lane	Travel permitted 1 November to 31 January
RT		Russells Lane, Ardlethan	Bygoo Road	Dunlops Lane	Travel permitted 1 November to 31 January
RT		Rutledges Lane, Weethalle	Talleeban Road	Dundas Lane	Travel permitted 1 November to 31 January
RT		Sandy Creek Road, Barellan	Genista Road	Lewes Road	Travel permitted 1 November to 31 January
RT		Showground Road, West Wyalong	HW6 Mid Western Highway	Saleyards Access (approx 340m from HW6)	
RT		Spencers Lane, Kamarah	Yalgogorin Road	Manglesdorfs Lane	Travel permitted 1 November to 31 January
RT		South Yalgogrin Road Barellan	Sandy Creek Road	Gunn Road	Travel permitted 1 November to 31 January
RT		Sullivans Lane, West Wyalong	Girral Road	Wamboyne Road	Travel permitted 1 November to 31 January

Туре	Road No.	Road Name	Starting Point	Finishing Point	Conditions
RT		Talleeban Road, Weethalle	Kneales Lane	Naradhan Road	Travel permitted 1 November to 31 January
RT		Tallimba Road, Tallimba	HW17 Newell Highway	Kikoira St Tallimba	Travel permitted 1 November to 31 January
RT		Thulloo Road, North Yalgogrin	HW6 Mid Western Highway	Kikoira Road	Travel permitted 1 November to 31 January
RT		Timothys Lane, Tallimba	Bygoo Road	Buralyang Road	Travel permitted 1 November to 31 January
RT		Tuggerabach Road Kikoira	Bland-Lachlan Shire Boundary approx 1.4km west of Bradburys Lane	Blackers Lane	Travel permitted 1 November to 31 January
RT		Ungarie-Condobolin Road, Ungarie	Crown Camp Road	Bland-Lachlan Shire Boundary approx 600m north of Webbs Lane	Travel permitted 1 November to 31 January
RT		Wamboyne Road, West Wyalong	MR57 Goldfields Way, (West Wyalong Condobolin Road)	Livingstone Road	Travel permitted 1 November to 31 January
RT		Wamboyne Dip Road, Girral	Livingstone Road	Bland Lachlan Shire Boundary, at Buttenshaws Lane	Travel permitted 1 November to 31 January
RT		Warburtons Lane, Rankins Springs	MR368 Rankins Springs – Hillston Road	Monia Gap Road	Travel permitted 1 November to 31 January
RT		Warrego Street, Weethalle	HW6 Mid Western Highway	Wilga Street	Travel permitted 1 November to 31 January
RT		Weja Road Ungarie	Kikoira Road	MR231 Girral – Lake Cargelligo Road	Travel permitted 1 November to 31 January
RT		Wilga Plains Road, Ungarie	Crown Camp Road	Deacons Lane	Travel permitted 1 November to 31 January
RT		Winnunga Road, Ungarie	MR231 Girral – Lake Cargelligo Road	Kikoira Road	Travel permitted 1 November to 31 January
RT		Yarran Street, Naradhan	MR371 Rankins Springs – Lake Cargelligo Rd	Budda Road Street	Travel permitted 1 November to 31 January
RT		Younga Plains Road, Girral	MR57 Goldfields Way, (West Wyalong Condobolin Road)	Wamboyne Road	Travel permitted 1 November to 31 January
RT		Youngagreen Road, North Yalgogrin	HW6 Mid Western Highway	Kikoira Road	Travel permitted 1 November to 31 January

	Carrathool Shire Council							
Туре	Road No.	Road Name	Starting Point	Finishing Point	Conditions			
RT		Back Hillston Road, Hillston	Melbergen Road	Cahills Road				
RT		Cahills Road, Hillston	HW6 Mid Western Highway	Back Hillston Road				
RT		Carego Lane, Goolgowi	HW6 Mid Western Highway	Entrance to property "Bri Bri", a distance of approx 6kms	Dry weather only			
RT		Cobram Street, Goolgowi	HW6 Mid Western Highway	MR80 Kidman Way				
RT		Collins Street, Hillston	MR368 Rankins Springs Road	Pattersons Road	Dry weather only			
RT		Cowper Street, Hillston	MR368 Rankins Springs Road	Milton Street				
RT		Erigolia Road	Carrathool Shire Boundary, approx 1.7kms south of Foys Road	Intersection of Erigolia Road and the Bluff Rd a distance of 12 kilometres				
RT		Erigolia Road	MR84 Burley Griffin Way	Binya Road, Narrandera Shire Boundary a distance of 5 kilometres				
RT		Ilkadoon Road, Goolgowi	HW6 Mid Western Highway	MR7606 Tabbita Lane				
RT		Jennings Road, Rankins Springs	Munros Street	HW6 Mid Western Highway				
RT		Lachlan River Road, Hillston	MR80 Mossgiel Griffith Road	MR410 Willanthry Bridge The Priory Road				
RT		Melbergen Road, Rankins Springs	MR368 Rankins Springs Hillston Road	Back Hillston Road				
RT		Merungle Road, Hillston	MR80 Hillston Mossgeil Road	11.6km west to Brooklyn Entrance				
RT		Milton Road, Hillston	Lachlan River Road	Cowper Street				
RT		Mitchells Road, Hillston	MR501 Lachlan Valley Way	Property entrance approx 4.5km east of MR501				
RT		Munros Street, Rankins Springs	HW6 Mid Western Highway	Jennings Road 2nd Occurrence				
RT		Patterson Road, Hillston	Collins Street	Cowper Street				
RT		Roto Road, Hillston	MR80 Mossgiel Griffith Road	Matakana Road Intersection				
RT		Smith Road, Hillston	Mr501 Lachlan Valley Way	MR80 Mossgiel Griffith Road				
RT		Wallanthry Road, Hillston	MR410 Willanthry Bridge The Priory Road	Carrathool Lachlan Cobar Shire Boundary, approx 33kms from MR410				

			Conargo Shire Cour	ncil	
Туре	Road No.	Road Name	Starting Point	Finishing Point	Conditions
RT		Aratula South Road, Deniliquin	HW20 Riverina Highway	Conargo Murray Shire Boundary, at Tuppal Creek Bridge	Seasonal, open only in Nov, Dec, March April and May
RT		Carrathool Road, Conargo	MR552 Conargo Road, Deniliquin	Property Entrance, approx 2km north from Mabins Well Road	Seasonal, open only in Nov, Dec, March April and May
RT		Devon Road, Deniliquin	MR296 Barratta Road	Approx 4km north of MR296 Barratta Road	Seasonal, open only in Nov, Dec, March April and May
RT		Hartwood Road, Deniliquin	MR552 Conargo Road	Normanswood property entrance, approx 1.6km north of Mayrung Road	Seasonal, open only in Nov, Dec, March April and May
RT		Lakers Road, Deniliquin	HW20 Riverina Highway	Moonee Swamp Road	
RT		Mayrung Road, Birganbigil	Moonee Swamp Road, Conargo	Property '819 Mayrung Road, Lindifferon', approx 1.1km east of Forest Creek Road	
RT		Moonbria Road, Conargo	Carrathool Road	Euroka property entrance, approx 9km east of Carrathool Road	Seasonal, open only in Nov, Dec, March April and May
RT		Moonee Swamp Road, Deniliquin	Deniliquin Conargo Shire Boundary, app 600m west of Aratula North Road	Lakers Road	
RT		Parfreys Road, Deniliquin	HW20 Riverina Highway	Burwan property entrance, approx 200m from HW20 Riverina Highway	Seasonal, open only in Nov, Dec, March April and May
RT		Tuppal Road, Tuppal	Gollops Road	Conargo Berrigan Shire Boundary, at Tuppal Creek Bridge	
RT		Wandook Road, Deniliquin	MR552 Conargo Road	Nesbitts Road	Seasonal, open only in Nov, Dec, March April and May
RT		Yanko Road, Deniliquin	Carrathool Road	Aintree property entrance, approx 12.3km from Carrathool Road	Seasonal, open only in Nov, Dec, March April and May
			Deniliquin Shire Cou	ncil	
Туре	Road No.	Road Name	Starting Point	Finishing Point	Conditions
RT		Abattoir Road, Deniliquin	Salesyards Road	MR7605 Deniliquin Barham Road	
RT		Fowler Street, Deniliquin	MR94 Deniliquin Swan Hill Road, (Ochtertyre Street)	Lot 18, Kelly Street	
RT		Kelly Street, Deniliquin	MR94 Deniliquin Swan Hill Road, (Ochtertyre Street)	Lot 18, Kelly Street	

Туре	Road No.	Road Name	Starting Point	Finishing Point	Conditions
RT		Moonee Swamp Road, Deniliquin	MR552 Deniliquin Jerilderie Road	Deniliquin Conargo Shire Boundary, app 500m west of Aratula North Road	
RT		Napier Street, Deniliquin	HW21 Cobb Highway, (Ochtertyre Street)	Sloane Street	
RT		Ricemill Road, Deniliquin	Salesyards Road	Wirraway Drive / Cemetery Road	
RT		Saleyards Road, Deniliquin	HW21 Cobb Highway	Wirraway Drive / Cemetery Road	
RT		Salesyards Road, Deniliquin	Ricemill Road	Abattoir Road	
RT		Sloane Street, Deniliquin	HW21 Cobb Highway, (Hardinge Street)	MacAuley Street	
RT		Stewart Street, Deniliquin	MR94 Deniliquin Swan Hill Road, (Ochtertyre Street)	Sloane Street	
RT		Wirraway Drive, Deniliquin	Saleyards Road	Denken property, 1500m south of Ricemill Road	
			Griffith Shire Coun	cil	
Туре	Road No.	Road Name	Starting Point	Finishing Point	Conditions
RT		Barber Road, Griffith	Brogden Road (northern occurrence)	Twaddell Road	
RT		Bringagee Road, Griffith	Carrathool Griffith Shire Boundary (approx 3.5kms south of Twaddell Road)	Tabbita Lane	
RT		Brogden Road, Griffith	Bringagee Road	Berecry Road	
RT		Casserley Road, Griffith	Brogden Road	Approx 3.1km north of Brogden Road (Northern boundary of Lot 2 DP 1084144)	
RT		Coppard Road, Griffith	MR321 Kidman Way	500m west of MR321 Kidman Way at railway siding	
RT		Crawford Road, Griffith	MR321 Kidman Way	Property Entrance 1.3km west of MR321 Kidman Way	
RT		Cush Crescent, Willbriggie	MR321 Kidman Way	600m east of Kidman Way at railway siding	
RT		Dalton Road, Griffith	Whitton Stock Route Road	Apostle Yard Road	
RT		Jack McWilliam Road	MR321 Kidman Way	Approx 600m from Kidman Way	
RT		Kookora Street, Griffith	MR80 Griffin Avenue	Willandra Avenue	
RT		Murphy Road, Griffith	MR321 Kidman Way	200m east of MR321 Kidman Way	
RT		North Kooba Settlers Road, Griffith	MR321 Kidman Way	Murdoch Road	

Туре	Road No.	Road Name	Starting Point	Finishing Point	Conditions
RT		Thorne Road, Griffith	MR321 Kidman Way	Walla Avenue, Griffith	Alternate Route: Travel permitted only when the MR321 Kidman Way is closed between Thorne Road and Jondaryan Avenue, Willandra Avenue is closed between Jondaryan Avenue and Kookora Street or Kookora Street is closed between Willandra Avenue and Walla Avenue
RT		Twaddell Road, Griffith	Barber Road	Bringagee Road	
RT		Walla Avenue, Griffith	Thorne Street	Kookora Street	Alternate Route: Travel permitted only when the MR321 Kidman Way is closed between Thorne Road and Jondaryan Avenue, Willandra Avenue is closed between Jondaryan Avenue and Kookora Street or Kookora Street is closed between Willandra Avenue and Walla Avenue
RT		Whitton Stock Route Road, Yenda	MR84 Burley Griffin Way	MR254 Yenda Leeton Road	
RT		Wilga Road, Griffith	Murdoch Road	Mathews Road, Griffith Lecton Shire Council Boundary	
RT		Willandra Avenue, Griffith	MR321 Kidman Way	Kookora Street	
RT		Woods Road, Yenda	Whitton Stock Route Road	Casella Wines Approx 2.6km west of Whitton Stock Route Road	
RT		Woodside Road, Griffith	Brogden Road	Approx 2.1km south of Brogden Road (Southern boundary Lot 4 DP 1053174)	
			Hay Shire Counci	1	
Туре	Road No.	Road Name	Starting Point	Finishing Point	Conditions
RT		Bourke Street, Hay	HW6 Mid Western Highway	Murray Street	
RT		Brunker Street, Hay	HW21 Cobb Highway (Lachlan Street)	Pine Street	Access only permitted when route designated and signposted asa heavy vehicle detour.
RT		Carrathool Road, Hay	HW6 Mid Western Highway	Hay / Carrathool Shire Boundary	

Туре	Road No.	Road Name	Starting Point	Finishing Point	Conditions
RT		Dunera Way, Hay	HW21 Cobb Highway	Old Thellangerian Road	
RT		Hursley Street, Hay	Cadell Street (MR514 Oxley Road (Hay Penarie Road))	Old Thellangerian Road	
RT		Jackson Street, Hay	Soapworks Road	Eastern boundary of 6 Jackson Street	
RT		Lindsay Street, Hay	Cadell Street, (MR514 Oxley Road Hay Penarie Road))	Northern boundary of Hay Shire Council Works Depot, approx 150m	
RT		MacAuley Street, Hay	Lindsay Street	Old Thellengerian Road	
RT		Murray Street, Hay	Pine Street	HW21 Lachlan Street (Cobb Highway)	Access only permitted when route designated and signposted asa heavy vehicle detour.
RT		Nailor Street, Hay	HW14 Sturt highway, (Moama Street)	Russell Street	
RT		Old Thellangerian Road, Hay	MacAuley Street	Sheepyards 1.5km north of Dunera Way	
RT		Pine Street, Hay	Brunker Street	Murray Street	Access only permitted when route designated and signposted asa heavy vehicle detour.
RT		Russell Street, Hay	HW21 Cobb Highway, (Lachlan Street)	Nailor Street	
RT		Soapworks Road, Hay	MR514 Oxley Road (Hay Penarie Road)	Jackson Street	
			Jerilderie Shire Cou	ncil	
Туре	Road No.	Road Name	Starting Point	Finishing Point	Conditions
RT		Arnold Lane, Jerilderie	MR564 Berrigan Jerilderie Road	Property entrance approx 2km west of MR564 Berrigan Jerilderie Road	
RT		Bolton Street, Jerilderie	HW17 Newell Highway	Old Showground Road	Seasonal from 1st November to 30th May
RT		Brown Street, Jerilderie	HW17 Newell Highway	Nowranie Street	
RT		Brunell Street, Whitton	MR539 Binyah Street	Entrance to Whitton Grain Storage Silos	
RT		Cadell Road, Jerilderie	McLennons Bore Road	MR321 Kidman Way	Seasonal from 1st November to 30th May
RT		Cape Road, Jerilderie	MR323 Oaklands Road	Property entrance approx 0.85km from Oaklands Road	
		Colombo Road,	HW17 Newell	Property entrance	Seasonal from 1st
RT		Jerilderie	Highway	approx 5km south of Newell Highway	November to 30th May

Туре	Road No.	Road Name	Starting Point	Finishing Point	Conditions
RT		Green Lane, Jerilderie	HW17 Newell Highway	1km east of HW17 Newell Highway	
RT		Kennedy Street, Jerilderie	HW17 Newell Highway	Mahonga Street	
RT		Kennedy Street, Jerilderie	Nowranie Street	Salesyards Road	
RT		Leahys Lane, Jerilderie	HW17 Newell Highway	1km west of HW17 Newell Highway	Seasonal from 1st November to 30th May
RT		Mabin Wells Road, Barabool	Conargo Jerilderie Shire Boundary, app 3km west of McLennons Bore Road	Wilson Road	Seasonal from 1st November to 30th May
RT		Mahonga Street, Jerilderie	Sargood Street	Oneill Street	
RT		Mahonga Street, Jerilderie	Brown Street	Kennedy Street	
RT		McLennons Bore Road, Barabool	Wilson Road	Cadell Road	Seasonal from 1st November to 30th May
RT		Millthorpe Lane, Jerilderie	Wilson Road	Crockett Road	Seasonal from 1st November to 30th May
RT		North Coree Road, Jerilderie	Wilson Road	Jerilderie Conargo Shire Boundary, approx 13.5km	Seasonal from 1st November to 30th May
RT		Nowranie Street, Jerilderie	HW17 Newell Highway	Property entrance approx 50m east of O'Neill Street	
RT		O'Neill Street, Jerilderie	HW17 Newell Highway	Mahonga Street	Seasonal from 1st November to 30th May
RT		Salesyards Road, Jerilderie	HW17 Newell Highway	Kennedy Street	
RT		Sargood Street, Jerilderie	HW17 Newell Highway	Property entrance approx 50m south of Mahonga Street	
RT		South Coree Road, Jerilderie	MR552 Conargo Road	1km south of Conargo Road	
RT		Watson Lane, Jerilderie	South Coree Road	1km south of South Coree Road	
RT		Willows Road, Jerilderie	HW17 Newell Highway	Woodhams Lane	Seasonal from 1st November to 30th May
RT		Wilson Road, Jerilderie	Old Showground Road	Millthorpe Lane	Seasonal from 1st November to 30th May
RT		Wilson Road, Barabool	Mabins Well Road	McLennons Bore Road	Seasonal from 1st November to 30th May
RT		Wood Street, Jerilderie	Mahonga Street	Unnamed Lane approx 50m north of Mahonga Street	
			Leeton Shire Counc	cil	
Туре	Road No.	Road Name	Starting Point	Finishing Point	Conditions
RT		Brunell Street, Whitton	MR539 Binyah Street	Entrance to Whitton Grain Storage Silos	

T	D / M	D IN	G, J, D, J	E I. D	C I'v'
Туре	Road No.	Road Name	Starting Point	Finishing Point	Conditions
RT		Murrami Road North, Murrami	MR80 Irrigation Way	Yarmwal Road, Murrami Grain Storage Silos	
RT		Murrami Road South, Wamoon	MR80 Irrigation Way	Whitton Road	
RT		Whitton Road, Wamoon	Murrami Road South	300m east of Murrami Road South to entrance of Gogeldrie Grain Storage Silos	
			Murrumbidgee Shire C	ouncil	
Туре	Road No.	Road Name	Starting Point	Finishing Point	Conditions
RT		Bencubbin Avenue, Coleambally	Jimmy Cull Road	Pine Drive	
RT		Boondilla Road, Coleambally	MR321 Kidman Way	Ugobit State Forest boundary, approx 4.5km	Travel permitted between 1 Dec and 30 Apr only Travel permitted daylight hours only
RT		Bull Road, Coleambally	MR321 Kidman Way	Irrigation Bridge at Steel Road	Travel permitted between 1 Dec and 30 Apr only Travel permitted daylight hours only
RT		Calrose Avenue, Coleambally	Jimmy Cull Drive	Bencubbin Avenue	
RT		Carrathool Street, Uardry	HW14 Stuart Highway	Property entrance 1.72km north of HW14 Sturt Hwy	
RT		Conargo Road, Coleambally	Gum Creek Road	Oolambeyan Road	
RT		Ercildoune Road, Coleambally	MR321 Kidman Way	Martin Bell Road	Travel permitted between 1 Dec and 30 Apr only Travel permitted daylight hours only except on school days at: 8am-9pm 3pm-4pm
RT		Gum Creek Road, Coleambally	HW14 Stuart Highway	Conargo Road	
RT		Harveys Well Road, Coleambally	Martin Bell Road	Ryan Road	Travel permitted between 1 Dec and 30 Apr only Travel permitted daylight hours only except on school days at: 8am-9pm 3pm-4pm

Туре	Road No.	Road Name	Starting Point	Finishing Point	Conditions
RT		Jim Cattanach Road, Coleambally	MR321 Kidman Way	Entire length, approx 9.5km from Kidman Way	Travel permitted between 1 Dec and 30 Apr only Travel permitted daylight hours only
RT		Jimmy Cull Road, Coleambally	MR321 Kidman Way	Property entrance Approx 200m south of Bencubbin Avenue	
RT		MacLeay Road, Coleambally	Ercildoune Road	Ugobit State Forest boundary, approx 6.5km	Travel permitted between 1 Dec and 30 Apr only Travel permitted daylight hours only except on school days at: 8am-9pm 3pm-4pm
RT		Oolambeyan Road, Coleambally	Conargo Road	Gum Creek and Eriwah properties, approx 16.5km	
RT		Pine Drive, Coleambally	MR321 Kidman Way	Bencubbin Avenue	
RT		Ryan Road, Coleambally	Harveys Well Road	Property entrance, approx 7km	Travel permitted between 1 Dec and 30 Apr only Travel permitted daylight hours only except on school days at: 8am-9pm 3pm-4pm
RT		Steel Road, Coleambally	Bull Road	Property entrance approx 6km	Travel permitted between 1 Dec and 30 Apr only Travel permitted daylight hours only
			Narrandera Shire Co	uncil	
Туре	Road No.	Road Name	Starting Point	Finishing Point	Conditions
RT		Barellan Golf Course Road, Barellan	Kolkilbertoo Road	Sandy Creek Road	
RT		Binya Erigolia Road	Binya Road Narrandera Carrathool Shire Boundary (Southern End)	Narrandera Carrathool Shire Boundary, approx 1.7kms south of Foys Road	
RT		Bulloak Road, Narrandera	MR7608 Narrandera Barellan Road	Lismoyle Road	
RT		Colinroobie Willows Road, Barellan	MR7608 Narrandera Barellan Road	Kamarah Road	
RT		Driscoll Road, Narrandera	MR7608 Narrandera Barellan Road	End of bitumen approx 1km from MR7608 Narrandera Barellan Road	
RT		Hamel Road, Barellan	Kolkilbertoo Road	Sandy Creek Road	

Туре	Road No.	Road Name	Starting Point	Finishing Point	Conditions
RT		Hughenden Road, Barellan	MR84 Burley Griffin Way	Brobenah Hall Road	
RT		Kamarah Road, Narrandera	MR7608 Narrandera Barellan Road	Colinroobie Willows Road	
RT		Kolkilbertoo Road, Barellan	Barellan Golf Course Road	Narrandera Bland Shire Boundary, Beatties Road	
RT		Lismoyle Road, Narrandera	Bulloak Road	Mejum Swamp Road	
RT		Mejum Swamp Road, Narrandera	Lismoyle Road	Kamarah Road	
RT		Moombooldool Sandy Creek Road, Barellan	MR84 Burley Griffin Road	Narrandera Bland Shire Boundary, Johns Road	
RT		Moombooldool Willows Road, Barellan	MR84 Burley Griffin Way	Kamarah Road	
RT		O'Sullivans Road, Barellan	Sandy Creek Road	Moombooldool Sandy Creek Road	
RT		Sandy Creek Road, Barellan	MR84 Burley Griffin Way	Narrandera Bland Shire Boundary, Genista Road	
			Wentworth Shire Co	uncil	
Туре	Road No.	Road Name	Starting Point	Finishing Point	Conditions
RT		Acacia Road, Curlwaa	Syndicate Road	Delta Road	
RT		Alcheringa Drive, Buronga	Melaleuca Avenue	Gol Gol North Road	
RT		Allomba Road, Coomealla	Channel Road	Property entrance, approx 700m south of Channel Road	
RT		Boggabilla Road, Coomealla	Reserve Road West	Nentoura Road	
RT		Boggabilla Road, Coomealla	HW22 Silver City Highway	For a distance of approx 300m from HW22 Silver City Highway	
RT		Buronga Hill Road, Buronga	HW22 Silver City Highway	Entire length	
RT		Channel Road, Coomealla	Fletchers Lake Road	Reserve Road East	
RT		Chapman Street, Buronga	HW14 Sturt Highway	Caltex / Primary School 80m north of Sturt Highway	
RT		Citrus Drive, Coomealla	Hollands Lake Road	End of road at SS Citrus Packing Shed	
RT		Comebungee Road, Coomealla	Syphon Road	Cudgee Road	
RT		Corbett Road, Buronga	HW22 Silver City Highway	Melaleuca Avenue	

Туре	Road No.	Road Name	Starting Point	Finishing Point	Conditions
RT		Delta Road, Curlwaa	Acacia Road	HW22 Silver City Highway	
RT		Delta Road, Wentworth	HW22 Silver City Highway	Syndicate Road	
RT		Fletchers Lake Road, Dareton	HW22 Silver City Highway	S/E boundary of Unrestricted Road Train Area, approx 2kms north of Channel Road	
RT		Gol Gol North Road, Buronga	1km north of Alcheringa Drive	Kingfisher Drive	
RT		Gunyah Road, Dareton	HW22 Silver City Highway	Reserve Road, 2nd occurrence	
RT		Hollands Lake Road, Coomealla	Reserve Road East	Citrus Drive	
RT		Hollands Lake Road, Dareton	HW22 Silver City Highway	Citrus Drive	
RT		Jindalee Road, Coomealla	River Road	Entire length, approx 650m from River Road	
RT		Keenans Drive, Coomealla	Reserve Road West	Old Wentworth Road	
RT		Link Road, Buronga	HW22 Silver City Highway	Entire length, approx 900m from HW22 Silver City Highway	
RT		Melaleuca Street, Buronga	HW14 Sturt Highway	Pitman Avenue	
RT		Nentoura Road, Coomealla	Billabong Road	Jacaranda Road	
RT		Old Euston Road	HW14 Sturt Highway	Wickets Turnoff	
RT		Old Wentworth Road, Wentworth	HW22 Silver City Highway	Keenans Drive	
RT		Oleander Drive, Coomealla	Reserve Road West	Burtundy Street	
RT		Petro Mail Road, Mungo	MR431 Arumpo Road	Wamberra Road	
RT		Pooley Street, Buronga	HW14 Sturt Highway	Southern boundary of laneway, 80m north of Sturt Highway	
RT		Reserve Road West, Coomealla	Keenans Drive	Gunyah Road	
RT		Reserve Road West, Dareton	Gunyah Road	Channel Road	
RT		Reserve Road East, Coomealla	Channel Road	Hollands Lake Road	
RT		River Road, Buronga	HW22 Silver City Highway	Jindalee Road intersection	
RT		Rose Street, Buronga	HW22 Silver City Highway	60m north of Sturt Highway	
RT		Seymour Road, Coomealla	Syphon Road	Hollands Lake Road	

Туре	Road No.	Road Name	Starting Point	Finishing Point	Conditions
RT		Short Street, Buronga	HW22 Silver City Highway	Entire length to Lot 7003, DP1126438 (DP1126938)	
RT		Syndicate Road, Curlwaa	Delta Road	Acacia Road	
RT		Syphon Road, Dareton	HW22 Silver City Highway	Reserve Road East	
RT		Trawalla Road, Dareton	Syphon Road	100m from Hollands Lake Road	
RT		Wakefield Lane, Curlwaa	HW22 Silver City Highway	End of road reserve approx 700m from HW22 Silver City Highway	

PART 2 APPROVED 53.5 METRE ROAD TRAIN ROUTES

LGA	Туре	Road No.	Road Name	Starting Point	Finishing Point	Conditions
BRK	RT	Н7	Mitchell Hwy	Northern end of North Bourke bridge	NSW/Qld border at Barringun	Vehicle components must not be left on roadside

ROAD TRANSPORT (GENERAL) ACT 2005

Class 1 – Combine Harvester Combination Exemption Notice 2010

I, Michael Bushby, Chief Executive of the Roads and Traffic Authority, pursuant to Clause 12 of the Road Transport (Mass, Loading and Access) Regulation 2005, do, by this Notice, exempt vehicles that are described in Part 2 of the Schedule to this Notice from the dimension limits, as set out in Schedule 2 to the Road Transport (Vehicle Registration) Regulation 2007, and Schedule 1 to the Road Transport (Mass, Loading and Access) Regulation 2005, subject to the conditions and requirements set out in the Schedule of this Notice .

MICHAEL BUSHBY, Chief Executive, Roads and Traffic Authority

SCHEDULE

Explanatory Note:

This notice replaces the Combine Harvester Combination Exemption Notice 2007, that was published in the *NSW Government Gazette* No. 85 of 27 July 2007 at pages 4995 to 4997 and subsequently amended from time to time.

PART 1 – PRELIMINARY

1.1 Citation

This Notice may be cited as the Class 1 Combine Harvester Combination Exemption Notice 2010.

1.2 Commencement

This Notice takes effect on 1 October 2010.

1.3 Limitation

This Notice continues to have effect up to and including 30 September 2015 unless it is amended or repealed earlier.

1.4 Interpretation

- 1.4.1 Unless stated otherwise, the words and expressions used in this Notice have the same meaning as those defined in the road transport legislation within section 5 Road Transport (General) Act 2005.
- 1.4.2 Except where a contrary intention is indicated, a note in the text of this Notice do not form part of this Notice.

PART 2 – APPLICATION AND DIMENSIONS

- 2.1 This Notice applies to a combine harvester towing a comb trailer and an air compressor trailer (coupled in that order only) where a dimension limit for the combine harvester, comb trailer, air compressor trailer or combination exceeds a dimension limit specified in clauses 71 and 74 (1) (d) of Schedule 2 to the Road Transport (Vehicle Registration) Regulation 2007 or the dimension limits specified in Schedule 1 and clause 24 of Schedule 2 to the Road Transport (Mass, Loading and Access) Regulation 2005, but does not exceed a dimension specified in Table 1 to this Notice.
- **2.2** This Notice applies provided that a vehicle, of the kind described in 2.1, is operated in accordance with the relevant provisions of the General Class 1 Oversize (Agricultural Vehicle) Notice 2007.

Table 1

	Dimensions				
Zone	Length of combination	Length of agricultural machine	Width	Height	
Metropolitan or Eastern	(up to) 25.0 m	(up to) 12.5 m	(up to) 5.0 m	(up to) 4.3 m	
Western	(up to) 25.0 m	(up to) 12.5 m	(up to) 6.0 m	(up to) 4.3 m	

PART 3 – OPERATING AND TRAVEL REQUIREMENTS

3.1 Operating requirements

3.1.1 A copy of this Notice, must be carried in the driving compartment whenever operating a vehicle under this Notice, and must be produced in response to a request by a policy officer or an authorised officer

3.2 Travel zones

3.2.1 A vehicle operating under this Notice may travel in the Travel Zones as set out in Part 6 of the General Class 1 Oversize (Agricultural Vehicle) Notice 2007, subject to travel restrictions imposed on a zone contained within that Notice.

PART 4 – SPECIAL CONDITIONS

4.1 Speed

A combine harvester combination to which this Notice applies must not be driven on a road or road related area, at a speed exceeding 30 km/h.

PART 5 – DEFINITIONS

- "air compressor" means a trailer fitted with an apparatus that is designed to compress air, which is then used to clean surplus grain and chaff from the machinery and other parts of the combine harvester combination.
- "comb trailer" means a trailer which is specially designed and constructed for transporting the comb (the reaping implement) of a combine harvester.
- "combine harvester" means an agricultural machine which simultaneously combines the operations of reaping, threshing, and winnowing grain crops.

ROAD TRANSPORT (GENERAL) ACT 2005

CLASS 3 FALL ARRESTER SAFETY and MECHANICAL TARPING SYSTEMS NOTICE 2010

I, Michael Bushby, Chief Executive of the Roads and Traffic Authority, in pursuance of Division 5 of Part 2 of the Road Transport (Mass, Loading and Access) Regulation 2005, do, by this Notice, exempt vehicles that are described in Part 2 of the Schedule to this Notice from the dimension limits set out in Schedule 2 to the Road Transport (Vehicle Registration) Regulation 2007, and clauses 8(1) and 9 of Schedule 1 to the Road Transport (Mass, Loading and Access) Regulation 2005, subject to any conditions set out in the Schedule to this Notice.

MICHAEL BUSHBY, Chief Executive, Roads and Traffic Authority

SCHEDULE

Explanatory Note:

This notice replaces the General Class 3 Fall Arrester Safety and Mechanical Tarping Systems Notice 2006, that was published in the *NSW Government Gazette* No.61 of 5 May 2006 at page 2995, and subsequently amended from time to time

PART 1 – PRELIMINARY

1.1 Citation

This Notice may be cited as the Class 3 Fall Arrester Safety and Mechanical Tarping System Notice 2010.

1.2 Commencement

This Notice takes effect on 1 October 2010.

1.3 Effect

This Notice remains in force up to and including 30 September 2015 unless it is amended or repealed earlier.

1.4 Interpretations

Unless otherwise defined in Part 5 of this Notice, the words and expressions used in this Notice have the same meanings as those defined within the Road Transport (General) Act 2005

PART 2 - APPLICATION

2.1 This Notice applies to a vehicle that:

- 2.1.1 Was first registered prior to 1 July 2006; and
- 2.1.2 has subsequently been fitted with a:
 - (i) Fall Arrester Safety System; or
 - (ii) Mechanical Tarping System.

PART 3 – OPERATING AND TRAVEL CONDITIONS

3.1 Operating conditions

- 3.1.1 Unless stated otherwise by this Notice, a vehicle fitted with driver safety harness or mechanical tarping system operating under this notice must comply with the provisions of the road transport legislation as defined by section 5 of the Road Transport (General) Act 2005.
- 3.1.2 A copy of this Notice, must be carried in the driving compartment and must be produced in response to a request by a police officer or an Authorised Officer.

PART 4 – DIMENSION LIMITS

- **4.1** The maximum width of the vehicle including any part of the Fall Arrester Safety System or Mechanical Tarping System referred to in Part 2 must not exceed 2.60 metres.
- **4.2** The maximum width of the vehicle excluding any part of the Fall Arrester Safety System or Mechanical Tarping System referred to in Part 2 must not exceed 2.50 metres.
- **4.3** The Fall Arrester Safety System or Mechanical Tarping System must not protrude by more than 50mm on either side of the vehicle.
- **4.4** Any part of the vehicle that is wider than 2.50 metres must be more than 2.0 metres from the ground.
- **4.5** A mechanical arm used to wind a tarp in or out must be folded to either the front or rear of the vehicle body only.

PART 5 – DEFINITIONS

- "Fall Arrester Safety System" means a device fitted to the side of a vehicle designed to transport livestock, which is designed to prevent the risk of falling from the top or side of the vehicle.
- "Mechanical Tarping System" means a device fitted to the rear of the vehicle that is designed to cover the vehicle load with a tarp without requiring a person to climb to the top of the vehicle.

ROAD TRANSPORT (GENERAL) ACT 2005

Class 2 Controlled Access Bus Notice 2010

I, Michael Bushby, Chief Executive of the Roads and Traffic Authority, pursuant to Division 4 of Part 2 of the Road Transport (Mass, Loading and Access) Regulations 2005, by this Notice specify the areas on which the vehicles as described in Part 2 of the Schedule of this Notice, that comply with the requirements of the Road Transport (Mass, Loading and Access) Regulations 2005 and the Road Transport (Vehicle Registration) Regulations 2007, may be used on a road or road related area or within areas specified in Part 3 of the Schedule subject to any requirements or conditions set out in the Schedule.

MICHAEL BUSHBY, Chief Executive, Roads and Traffic Authority

SCHEDULE

Explanatory Note:

This notice replaces the Controlled Access Bus Notice 2008, that was published in the *NSW Government Gazette* No.185 of 21 December 2007 at pages 10516 to 10517, and subsequently amended from time to time

PART 1 – PRELIMINARY

1.1 Citation

This notice may be cited as the Class 2 Controlled Access Bus Notice 2010.

1.2 Commencement

This Notice takes effect on 1 October 2010.

1.3 Effect

This notice remains in force up to and including 30 September 2015 unless it is amended or repealed earlier.

1.4 Interpretation

- 1.4.1 Unless stated otherwise by this Notice, the words and expressions of this Notice have the same meaning as those defined in the Road Transport (General) Act 2005.
- 1.4.2 Unless a contrary intention is indicated, the notes in the text of this Notice do not form part of this Notice.

PART 2 - APPLICATION

2.1 This Notice applies to a Controlled Access Bus that exceeds 12.5 metres, but does not exceed 14.5 metres, in length.

Note: A passenger 'coach' is regarded as a bus. The rear overhang of a Controlled Access Bus must not exceed 70% of the distance between the centre of the foremost axle and the foremost extremity of the rear overhang or 4.9 metres, whichever is the shorter length.

PART 3 – OPERATING AND TRAVEL CONDITIONS

3.1 Operating Conditions

- 3.1.1 A copy of this Notice, must be carried in the vehicle whenever operating as controlled access bus and must be produced in response to a request by a police officer or an authorised officer.
- 3.1.2 All requirements and conditions of this Notice must be observed when a vehicle is operating as a controlled access bus to which this Notice applies.
- 3.1.3 Except where contrary intention is stated by this Notice, a vehicle operating as a controlled access bus under this notice, must comply with the statutory requirements of road transport legislation as defined in section 5 of the Road Transport (General) Act 2005.

3.2 Travel Conditions

3.2.1 Approved Routes

- (a) A Controlled Access Bus may travel on any road if it can operate in accordance with the "Route Assessment for 14.5 metre buses manual".
- (b) A Controlled Access Bus may travel on any of the roads listed as "Routes suitable for Controlled Access Buses" in the Appendix A of this Notice.

3.2.2 Where a Controlled Access Bus may not travel

- (a) A Controlled Access Bus may not travel on a road, bridge, causeway or ferry where there is a load limit specified by a sign or notice.
- (b) A Controlled Acces Bus may not travel on any road specified as "not suitable for Controlled Access Buses" in Appendix B of this Notice.

	Appendix	x A – Routes Suitable for (Controlled Access Buses	
		NORTHERN RE	GION	
Road No.	Road Name	Starting point	Finishing point	Comments/Conditions
09	NEW ENGLAND HIGHWAY	ENTIRE LENGTH		
10	PACIFIC HIGHWAY	ENTIRE LENGTH		
		Armidale Cit	у	
7708	Old New England Highway	SH9 northern roundabout	Grafton Road (MR76)	
	Dumaresq Street	Marsh St (RR7708)	Faulkner Street	Access bus terminal
076	Armidale-Grafton Road	Barney/Marsh Intersection	SH9 southern roundabout	
		Ballina		
	Angels Beach Road	Coast Road	Banglow Road	
	Bangalow Road	Angels Beach Road	Pacific Highway (SH10)	
		Bellingen		
76	Waterfall Way	Pacific Highway	Bellingen	
76	Waterfall Way	New England Highway	Dorrigo	
		Byron Bay		
	Ewingsdale Road (Shirley St)	SH10	Butler Street	
	Lawson Street	Shirley Street	Fletcher Street	
	Fletcher Street	Lawson Street	Marvell Street	
	Marvell Street	Tennyson Street	Jonson Street	
	Jonson Street	Marvell Street	Lawson Street	Access bus terminal
	Tennyson Street	Marvell Street	Browning Street	
	Bangalow Road	Tennyson Street	SH10	
545	Coast Road	Bryon Bay	Ballina	via Lennox Head bypass - restricted access within township
		Coffs Harbou	ır	
	Combine Street	SH 10 (Pacific Hwy)	Elizabeth St	Access bus terminal
	Elizabeth Street	Combine Street	McLean Street	
	McLean Street	Elizabeth St	SH 10 (Pacific Hwy)	
	Spring Street	Crisp Ave (railway station)	Pacific Hwy (SH10)	
	Belgrave Street	Smith Street (SH10)	Stuart Street	
	Stuart Street	Belgrave Street	Forth Street	Access bus terminal
	Forth Street	Stuart Street	Smith Street (SH10)	
	Yamba Road/River Street	SH10	Cameron Street	
	Cameron Street	River Street	SH10	

Road No.	Road Name	Starting point	Finishing point	Comments/Conditions
110000 1101	Troud Troub	Port Macquar		Comments, Contamons
011	Oxley Highway	Hastings River Drive	Pacific Highway (SH10)	
	Hastings River Drive	SH10	Gordon Street	
	Gordon Street	Hastings River Drive	Lake Road	
	Horton Street	Gordon Street	Hayward Street	
	Hayward Street	Horton Street	Short Street	Access bus terminal
	Short Street	Hayward Street	William Street	
	William Street	Short Street	Hollingworth Street	
	Buller Street	Hollingworth Street	Park Street	
	Park Street	Buller Street	Hastings River Drive	
	Ocean Drive	SH10 at Kew	Lake Road, Port Macquarie	
	Lake Road	Ocean Drive	Gordon Street	
	Kew Road, Laurieton	Ocean Drive	Bold Street,	
	Tunis Street, Laurieton	Bold Street	Lord Street	
	Lord Street, Laurieton	Seymour Street	Kew Road	
	Seymour Street, Laurieton	Lord Street	Bold Street	
	Bold Street, Laurieton	Seymour Street	Kew Road	
	Roderick Street	Marius Street	Peel Street	
	Peel Street	Roderick Street	Transit Centre	Access bus terminal
		Tweed Heads City	Council	
RR7733	Wharf Street/Tweed Street/ Terranora Terrace/Old SH10	NSW/Qld Border	SH10 interchange	
		Walcha Counc	cil	
	Thunderbolts Way, Walcha	Derby Street, Fitzroy Street, Meridian Street	Meridian Street. Bus Depot 10s Meridian Street, Walcha	
	1	HUNTER REG	ION	I
	Pacific Highway	Racecourse Rd/Mann St intersection at Gosford	Northern Hunter Regional Boundary	
	F3 and John Renshaw Drive	Hawkesbury River	New England Highway at Beresfield	
	New England Highway	Pacific Highway at Hexham	Hunter Regional Boundary	
		NEWCASTL	E	
	Hunter St, Merewether St, Wharf Rd, and Watt St	SH 10, Stewart Ave, and Hunter St intersection	Watt St Transit Centre	
MR604	Brunker Road	Pacific Highway at Highfields	MR223 - Lambton Road	

Road No.	Road Name	Starting point	Finishing point	Comments/Conditions
MR604	Belford Street and Tudor Street	MR223 - Lambton Road	Gordon Avenue	
	Gordon Avenue	MR604 - Tudor Street	MR82 - Parry Street	
	Selma Street	MR82 - Parry Street	Pacific Highway - Hunter Street	
MR326	Hanbury St and Vine St	Pacific Highway - Maitland Road	MR316 - Industrial Drive	
MR316	Industrial Drive	MR326 Vine Street	MR108 - Tourle Street	
MR82	Link Road, Thomas St, Newcastle Road, Griffiths Rd, Donald St and Parry St	Sydney Newcastle freeway	Pacific Highway - Stewart Avenue	
MR108	Tourle St, Cormorant Rd and Nelson Bay Road	MR316 - Industrial Drive	Nelson Bay	
		CENTRAL COA	AST	
MR335	Cobbs Road, Wyong Road	Sydney Newcastle freeway	MR336 - The Entrance Road	
MR336	The Entrance Road, George St, Victoria St, York St, Masons Parade and Memorial Drive	The Entrance	Pacific Highway at West Gosford	
	Pacific Highway	Sydney Newcastle freeway at Kariong	MR336 at Dane Drive roundabout	
	Dane Drive, Dennison Street, Baker Street, Mann Street, Burns Crescent and Manns Street	Pacific Highway - Dane Drive roundabout	Pacific Highway at Etna Street	
		PORT STEPHE	ENS	
	Stockton Street, Church Street, Government Road, Victoria Parade and Shoal Bay Road	MR108 - Nelson Bay Road	Nelson Bay RSL	
	Port Stephens Drive	MR108 - Nelson Bay Road	Salamander Way	
	Salamander Way	Port Stephens Drive	MR108 - Nelson Bay	
	The Buckets Way	Pacific Hwy	Port Stephens/Great Lakes Boundary	
		GREAT LAKI	ES	
	Failford Road and The Lakes Way (Manning St, Tuncurry and Head St, Forster) Beach St and Little St.	Pacific Highway	Forster - Visitor Information Centre	
	The Buckets Way	Port Stephens/Great Lakes Boundary	Great Lakes / Gloucester boundary	
		GLOUCESTE	ER	
	The Buckets Way	Great Lakes / Gloucester boundary	Gloucester	

Road No.	Road Name	Starting point	Finishing point	Comments/Conditions
	Phillip St, Boundary St & Park st	The Buckets Way	Thunderbolts Way	
	Thunderbolts Way	Gloucester	Gloucester/ Walcha boundary	
		TAREE		
	Manning River Drive – (Purfleet – Taree – Cundleton)	Pacific Highway – (Southern exit to Taree)	Pacific Highway – (Northern exit to Taree)	
	Commerce Street, Albert Street and Pulteney Street	Manning River Drive	Manning River Drive	
	Commerce Street, High Street, Macquarie Street, Whitbread Street, Olympia Street and Marathon Street	Manning River Drive	Taree Railway Station	

SYDNEY REGION

	State Roads		
Hume Hwy – Liverpool Rd	Nepean River bridge, Menangle	The Boulevarde, Enfield	
M5 East Motorway	King Georges Rd, including full interchange	General Holmes Dr	
Narellan Rd – Camden Valley Way – The Northern Rd – Parker St – The Northern Rd – George St – Macquarie St	Appin Rd, Campbelltown	Richmond Rd, Windsor	
Appin Rd – Moore Oxley Bypass – Campbelltown Rd	Wollondilly boundarydy	Hume Hwy, Crossroads	
Camden Valley Way	Narellan Rd, Narellan	Hume Hwy, Crossroads	
Camden Bypass – Remembrance Dr – Druitt Lane	Narellan Rd, Narellan	Burragorang Rd, The Oaks	
Bringelly Rd	Camden Valley Way, Leppington	The Northern Rd, Bringelly	
Park Rd – Mulgoa Rd – Castlereagh Rd – Bosworth St	The Northern Rd, Luddenham	Kurrajong Rd, Richmond	
South Western Fwy	Hume Hwy, Prestons	King Georges Rd, Beverly Hills	
Moorebank Ave, Moorebank	South Western Fwy	Heathcote Rd	
Heathcote Rd	Princes Hwy, Waterfall	Newbridge Rd, Moorebank	
Memorial Ave – Scott St, Liverpool	Hume Hwy	Newbridge Rd	

Road No.	Road Name	Starting point	Finishing point	Comments/Conditions
	Terminus St – Newbridge Rd – Milperra Rd – Canterbury Rd – New Canterbury Rd – Stanmore Rd – Enmore Rd – King St – City Rd	Hume Hwy, Liverpool	Broadway, Glebe	
	Old Canterbury Rd	Canterbury Rd, Hurlstone Park	Edward St, Summer Hill	
	Elizabeth Dr	Hume Hwy, Liverpool	The Northern Rd, Luddenham	
	Cowpasture Rd	The Horsley Dr, Wetherill Park	Bringelly Rd, Leppington	
	Cabramatta Rd	Hume Hwy, Cabramatta	Elizabeth Dr, Mt Pritchard	
	Boronia Rd – Juno Pde	Hume Hwy, Chullora	Punchbowl Rd, Greenacre	
	Ramsay St	Wattle St, Haberfield	Great North Rd, Five Dock	
	Punchbowl Rd – Georges River Rd – Milton St – Frederick St – Wattle St – Dobroyd Pde – Lilyfield Rd – Balmain Rd – Brenan St – Railway St – The Crescent	Canterbury Rd, Punchbowl	Victoria Rd, Rozelle	
	Coronation Pde – The Boulevarde – Redmyre Rd – Raw Sq – Everton Rd – Leicester Av – Concord Rd	Punchbowl Rd, Enfield	Homebush Bay Dr, Rhodes	
	Henry Lawson Dr – Woodville Rd	M5 Motorway, Milperra	Parramatta Rd, Granville	
	Brunker Rd	Hume Hwy, Greenacre	Rookwood Rd, Yagoona	
	New Illawarra Rd – Old Illawarra Rd – Alfords Point Rd – Davies Rd – Fairford Rd – Stacey St	Heathcote Rd, Lucas Heights	Hume Hwy, Bankstown	
	Clancy St, Padstow	Henry Lawson Dr	Alfords Point Rd	
	Rookwood Rd – Joseph St – Olympic Dr – Boorea St – Rawson St – St Hilliers Rd – Silverwater Rd	Hume Hwy, Yagoona	Victoria Rd, Ermington	
	Broadway – Parramatta Rd – Church St – Great Western Hwy	Harris St, Ultimo	M4 Motorway, Emu Plains	
	Western Freeway – Great Western Hwy	Parramatta Rd, Concord	Mt York Rd, Mt Victoria	

Road No.	Road Name	Starting point	Finishing point	Comments/Conditions
	King Georges Rd – Wiley Ave – Roberts Rd – Centenary Dr – Homebush Bay Dr – Concord Rd – Church St – Devlin St – Lane Cove Rd – Ryde Rd – Mona Vale Rd	Princes Hwy, Blakehurst	Pittwater Rd, Mona Vale	
	Forest Way	Mona Vale Rd, Terrey Hills	Warringah Rd, Frenchs Forest	
	Boundary St – Babbage Rd – Warringah Rd – Wakehurst Parkway	Pacific Hwy, Roseville	Pittwater Rd, North Narrabeen	
	Kingsway	Princes Hwy, Gymea	Denman Ave, Caringbah	
	Taren Point Rd – Rocky Point Rd	Kingsway, Caringbah	Princes Hwy, Kogarah	
	Port Hacking Rd Nth	Princes Hwy, Sylvania	Kingsway, Caringbah	
	Captain Cook Dr, Caringbah	Taren Point Rd	Gannons Rd Nth	
	Henry Lawson Dr – Forest Rd – Stoney Creek Rd – Forest Rd – Wickham St – West Botany St – Marsh St	Alfords Point Rd, Padstow	Sydney Airport	
	Forest Rd – Queens Rd	Stoney Creek Rd, Peakhurst	Croydon Rd, Hurstville	
	Princes Hwy– Sydney Park Rd	Waterfall Toll Gates	Euston Rd, Alexandria	
	Lady Wakehurst Dr – McKell Ave – Kooraban St – Warabin St – Yaragang St	Lawrence Hargrave Dr, Stanwell Tops	Princes Hwy, Waterfall	
	Canal Rd – Ricketty St – Kent Rd – Gardeners Rd	Princes Hwy, St Peters	Anzac Pde, Kingsford	
	Flinders St – Anzac Pde – Bunnerong Rd	South Dowling St, Moore Park	Botany Rd, Chifley	
	Frenchmans Rd, Randwick	Avoca St	Carrington Rd	
	Avoca St	High St, Randwick	Anzac Pde, Kingsford	
	Anzac Pde	Beauchamp Rd, Matraville	Bunnerong Rd, Kingsford	
	Dacey Ave – Alison Rd	South Dowling St, Waterloo	Cowper St, Randwick	
	Botany Rd – Regent St	Bunnerong Rd, Matraville	Cleveland St, Redfern	
	Henderson Rd – Wyndham St – Gibbons St, Redfern	Botany Rd	Regent St	
	Lee St, Chippendale	Regent St	Railway Sq	

Road No.	Road Name	Starting point	Finishing point	Comments/Conditions
	General Holmes Dr – Joyce Dr – O'Riordan St	Foreshore Rd, Botany	Botany Rd, Alexandria	
	General Holmes Dr, Mascot	Joyce Dr	Botany Rd	
	Robey St, Mascot	Qantas Dr	O'Riordan St	
	Mill Pond Rd, Mascot	General Holmes Dr	Botany Rd	
	Wentworth Ave	Botany Rd, Mascot	Bunnerong Rd, Pagewood	
	Southern Cross Dr - South Dowling St - Flinders St	General Holmes Dr, Mascot	Taylor Sq, Darlinghurst	
	Oxford St – Syd Einfield Dr – Bondi Rd	Crown St, Darlinghurst	Sandridge St, Bondi Beach	
	Campbell St – Crown St – Sir John Young Cres northbound	Flinders St, Darlinghurst	Cahill Exwy, Woolloomooloo	
	Palmer St – Bourke St southbound	Cahill Exwy, Woolloomooloo	Flinders St, Darlinghurst	
	Cahill Exwy – Sydney Harbour Tunnel – Warringah Fwy – Gore Hill Fwy – Pacific Hwy – Sydney-Newcastle Fwy	Sir John Young Cres, Woolloomooloo	Hawkesbury River bridge, Brooklyn	
	Cleveland St	Anzac Pde, Moore Park	City Rd, Chippendale	
	High St – Pacific Hwy, (Arthur St – Berry St)	Warringah Fwy, North Sydney	Gore Hill Fwy, Artarmon	
	Falcon St – Military Rd – Spit Rd – Manly Rd – Burnt Bridge Creek Devn – Condamine St – Pittwater Rd	Warringah Fwy, North Sydney	Mona Vale Rd, Mona Vale	
	Sydney Rd – Belgrave St – Pittwater Rd	Manly Rd, Seaforth	Condamine St, Brookvale	
	Willoughby Rd – Mowbray Rd – Penshurst St	Warringah Fwy, Cammeray	Victoria Ave, Chatswood	
	Bradfield Hwy – Western Distributor – Victoria Rd – Church St – Windsor Rd – Bridge St – Macquarie St – Richmond-Windsor Rd – Eastmarket St – March St – Kurrajong Rd – Bells Line of Rd – Darling Causeway – Station St	Warringah Fwy, North Sydney	Great Western Hwy, Mt Victoria	Bradfield Hwy - Subject to Clause 87, Road Transport (Safety and Traffic Management) Regulation 1999
	Pyrmont Bridge Rd – Harris St – Regent St southbound	Victoria Rd, Pyrmont	Cleveland St, Chippendale	

Road No.	Road Name	Starting point	Finishing point	Comments/Conditions
	Abercrombie St – Wattle St – Pyrmont Bridge Rd Northbound	Cleveland St, Chippendale	Victoria Rd, Pyrmont	
	Bay St – The Seven Ways – Alexandra Pde – Frederick St – Watkin St – Harrow Rd – Bexley Rd	The Grand Pde, Brighton-le-Sands	Canterbury Rd, Campsie	
	President Ave	Princes Hwy, Kogarah	The Grand Pde, Monterey	
	Sandringham St – The Grand Pde – General Holmes Dr – Foreshore Rd	Rocky Point Rd, Sans Souci	Botany Rd, Banksmeadow	
	Beauchamp Rd – Denison St	Botany Rd, Banksmeadow	Wentworth Ave, Pagewood	
	Centennial Ave – Burns Bay Rd	Epping Rd, Lane Cove	Victoria Rd, Huntleys Point	
	Longueville Rd – Epping Rd – Beecroft Rd	Pacific Hwy, Lane Cove	Pennant Hills Rd, Beecroft	
	Fullers Rd – Millwood Ave – Delhi Rd	Pacific Hwy, Chatswood	Epping Rd, North Ryde	
	Carlingford Rd	Beecroft Rd, Epping	Pennant Hills Rd, Carlingford	
	Marsden Rd – Stewart St – Kissing Point Rd	Pennant Hills Rd, Carlingford	James Ruse Dr, Rydalmere	
	Blaxland Rd – Devlin St – Blaxland Rd	Victoria Rd, Ryde	Epping Rd, Epping	
	Cumberland Hwy – Pennant Hills Rd – Pacific Hwy	Hume Hwy, Liverpool	Sydney-Newcastle Fwy, Berowra	
	James Ruse Dr	Pennant Hills Rd, North Parramatta	Parramatta Rd, Granville	
	Mary St – Perry St – Balmain Rd – Darling St	Lilyfield Rd, Lilyfield	Victoria Rd, Rozelle	
	Wallgrove Rd – Rooty Hill Rd Sth – Francis Rd – Railway St – Duke St – Woodstock Ave – Rooty Hill Rd Nth	Elizabeth Dr, Cecil Park	Richmond Rd, Plumpton	
	Phillip Parkway, Rooty Hill	Eastern Rd	Woodstock Ave	
	The Horsley Dr	Hume Hwy, Lansvale	Wallgrove Rd, Horsley Park	
	Bungarribee Rd – Lancaster St –Lyton St – Rich¬mond- Blacktown Rd – Lennox St – East¬market St	Blacktown Rd, Blacktown	March St, Richmond	

Road No.	Road Name	Starting point	Finishing point	Comments/Conditions
	Hassall St – George St – Gipps Rd – Greystanes Rd	The Horsley Dr, Smithfield	Great Western Hwy, Greystanes	
	Prospect Hwy – Blacktown Rd – Main St – Sunnyholt Rd – Burns Rd – Memorial Ave	Western Fwy, Prospect	Windsor Rd, Kellyville	
	Garfield Rd	Richmond Rd, Marsden Park	Windsor Rd, Riverstone	
	Old Windsor Rd	Cumberland Hwy, Westmead	Norbrick, Seven Hills	
	Wallpark Ave – Seven Hills Rd – Old Northern Rd	Blacktown Rd, Blacktown	Mid-Dural Rd, Middle Dural	
	M2 Motorway – Abbott Rd	Epping Rd, North Ryde	Seven Hills Rd, Seven Hills	
	Erskine Park Rd – Roper Rd – Carlisle Ave – Woodstock Ave	Mamre Rd, Erskine Park	Duke St, Plumpton	
	Mamre Rd	Elizabeth Dr, Kemps Creek	Great Western Hwy, St Marys	
	Hawkesbury Rd	Castlereagh Rd, Agnes Banks	Boral Quarries, Yarramundi	
	Castle Hill Rd	Pennant Hills Rd, West Pennant Hills	Old Northern Rd, Castle Hill	
	Showground Rd, Castle Hill	Old Northern Rd	Windsor Rd	
	Boundary Rd – New Line Rd	Pennant Hills Rd, Pennant Hills	Old Northern Rd, Round Corner	
	Galston Rd – Mid-Dural Rd	Old Northern Rd, Dural	Old Northern Rd, Middle Dural	
	Bridge St – Wilberforce Rd	Macquarie St, Windsor	King Rd, Wilberforce	
	Belmont Pd, Ku-ring- gai Chase Rd	Pacific Hwy	Newcastle Fwy	
	Pacific Hwy	Berowra	Brooklyn Rd	
	Delhi Rd, Millwood Av, Fullers Rd	Epping Rd	Pacific Hwy	
	Wakehurst Parkway, Frenchs Forest Rd, Sydney Rd	Warringah Rd	Manly Rd	
	Warringah Rd	Allambie Rd	Pittwater Rd	
	Pittwater Rd	Barrenjoey Rd	Darley St	
	Barrenjoey Rd, Mona Vale, Ocean Rd, Beach Rd, Florida Rd, Ocean Rd	Pittwater Rd		

O D1W			+
Queens Pd West, Pittwater, Kalinya St, Gladstone Rd	Barrenjoey Rd	Barrenjoey Rd	
King St, Bardo Rd	Gladstone St	Barrenjoey Rd	
Liverpool Rd	The Boulevarde	Parramatta Rd	
Perry St, James St, Darley Rd, Foster St, Tebbutt St	Balmain Rd	Great Western Hwy	
The Crescent, Minogue Cr, Ross St	City West Link Rd	Parramatta Rd	
William St, Kings Cross Rd, New South Head Rd, Old South Head Rd, Sid Enfield Dr, Ocean St.	Crown St	New South Head Rd	
The Seven Ways	Railway St	Princes Hwy	
Forest Rd, Croydon Rd, Queens Rd, Forrest Rd	Princes Hwy	King Georges Rd	
Wakehurst Parkway, Clontarf St, Frenchs Forest Rd	Warringah Rd	Sydney Rd	
Alison Rd	Cowper St	Avoca St	
Avoca St	Darley Rd	Coogee Bay Rd	
Lachlan St, Bourke St, McEvoy St, Euston Rd	South Dowling St	Sydney Park Rd	
Erskineville Rd, Swanson St, Copeland St, Mitchell Rd	King St	Henderson Rd	
King St	Enmore Rd	Sydney Park Rd	
Railway Tce, Gordon St	Old Canterbury Rd	Livingstone Rd	
Sydenham Rd, Railway Pd, Marrickville Rd, Buckley St, looping to Sydenham Rd, Gleeson Av	Frazer St	Princes Hwy	
Linden St, River Rd, Menai Rd	The Grand Pd	Old Illawarra Rd	
Henry Lawson Rd	The River Rd	Liverpool Rd	
Pyrmont Bridge Rd, Bridge Rd	Parramatta Rd	Wattle St	
Great North Rd – Lyons Rd	Parramatta Rd, Five Dock	Victoria Rd, Drummoyne	
	Transitways		
Liverpool Parramatta Transitway	Liverpool Bus Terminus	Parramatta Bus Interchange	
Northwest Transitway	Sanctuary Station Rouse Hill	Parramatta Bus Interchange	
Northwest Transitway Spur	Blacktown Bus Interchange	Burns Rd Kellyville	

Road No.	Road Name	Starting point	Finishing point	Comments/Conditions
		Sydney Airport Corp	poration Ltd	
	Cooks River Ave – Departure Dr – Airport Dr – Qantas Dr, Mascot	Marsh St	Joyce Dr	
	Ninth St – Shiers Ave – Keith Smith Ave – Sir Reginald Ansett Dr, Mascot	Robey St	Joyce Dr	
	Departure Dr	Airport Dr	Cooks River Av	
		Sydney Cricket Gr	ound Trust	
	SCG entrance	Moore Park Rd		
		Ashfield Cou	ıncil	
	Ramsay St – Marion St, Haberfield	Wattle St	Hawthorne Canal	
	Milton St, King St, Jeffrey St	Georges River Rd	Canterbury Rd	
	Brighton Av	Georges River Rd	Beamish St	
		Auburn and Parramatta	City Councils	
	Park and State Sports Centre d by Hill Rd, Bennelong Ro		sh Bay Dr and M4 Motorwa	ny
	Rawson Rd – Clyde St – Wellington Rd – Chisholm Rd	Woodville Rd, South Granville	Japanese Garden, Auburn	
	Bennelong Rd, Burroway Rd	Bayswater Rd		
	Holker St, Australia Av	Shaft St	Parkview Dr	
	Stubbs St, ,Carnarvon St	Parramatta Rd	Silverwater Rd	
	Vore St, Giffard St, Shaft St, Holker St, River St	Carnavon St	Silverwater Rd	
	Nyrang St	Parramatta Rd	Boorea St	
	John St	Parramatta Rd	Church St, Lidcombe	
	Boorea St	Olympic Dr	John St	
	Frances St	Parramatta Rd	Maud St	
	Delhi St	Parramatta Rd	Maud St	
	Martin St, Princess St,	Rawson St	Bachell Av	
	Dalley St, Nicholas St	Rawson St	Bachell Av	
	Maud St, Swete St, Rawson Rd	John St	Bachell Av	
	Birnie Av	Bachell Av	Parramatta Rd	
	Mary St	John St	Swete St	
	Church St, Arthur St, Lidcombe	Olympic Dr	Centenary Dr	

Road No.	Road Name	Starting point	Finishing point	Comments/Conditions
	Railway St, East St, Weeroona Rd, Amy St, Park Rd	Arthur St	East St	
	Lidbury St, Woodburn Rd, Keers Rd	Joseph St	James St	
	Muir Rd	Rookwood Rd	Liverpool Rd	
		Baulkam Hills	Council	
	Norwest Blvd, Solent Cct	Windsor Rd	Norwest Blvd	
	Brookhollow Av, looping to Norwest Blvd	Norwest Blvd		
	Salisbury Rd, Anella Av, Hubson Av, Gladestone Rd, Hoyle Av, Packard Av	Windsor Rd	Victoria Rd	
	Victoria Rd	Showground Rd	Windsor Rd	
	Gilbert Rd	Showground Rd	Old Northern Rd	
		Bankstown Co	ouncil	
	The River Rd	Henry Lawson Dr	Canterbury Rd	
	Marigold St, Marigold Pl, looping to Marigold St	Beaconsfield St	Milperra Rd	
	South Tce, Restwell St, Stanley St	Punchbowl Rd	Stacey St	
	Cross St, East Ter	South Tce	Stanley St	
	Restwell St, McCauley Av	Stanley St	Stacey St	
	Stacey St South	Canterbury Rd	Stacey St	
	Hector St	Hume Hwy	Parramatta Cnl boundary	
		Bankstown and Parramat	ta City Councils	
	Ferndell St – Boundary Rd – Hector St – Munro St – Helen St – Clapham Rd – Mary St	Rawson Rd, South Granville	1 Mary St, Regents Park	
		Baulkham Hills Sh	ire Council	
	Annangrove Rd	Windsor Rd	Kenthurst Rd	
	Kenthurst Rd	Annangrove Rd	Old Northern Rd	
	Mile End Rd	Windsor Rd	Milford Dr	
	Adelphi St	Mile End Rd	Aberdour Av	
	Aberdour Av	Windsor Rd	Clower Av	
	Clower Av	Aberdour Av	Mile End Rd	
	Milford Dr	Mile End Rd	Withers Rd	
	Withers Rd	Annangrove Rd	Mungerie Rd	

Road No.	Road Name	Starting point	Finishing point	Comments/Conditions
	Mungerie Rd	Withers Rd	The Parkway	
	The Parkway	Mungerie Rd	Brampton Dr	
	Brampton Dr	The Parkway	Samantha Riley Dr	
	Samantha Riley Dr	Old Windsor Rd	Green Rd	
	James Mileham Dr	Samantha Riley Dr	Marella Av	
	Marella Av	James Mileham Dr	Green Rd	
	Green Rd	Samantha Riley Dr	Showground Rd	
	Acres Rd	Windsor Rd	Greenwood Rd	
	Greenwood Rd	Acres Rd	President Rd	
	President Rd	Windsor Rd	Glenrowan Av	
	Glenrowan Av	President Rd	Wrights Rd	
	Wrights Rd	Windsor Rd	Green Rd	
	Ridgecrop Dr	Gilbert Rd	Gilbert Rd	
	Tuckwell Rd	Gilbert Rd	Old Castle Hill Rd	
	Old Castle Hill Rd	Tuckwell Rd	Castle St	
	McMullen Ave	Old Castle Hill Rd	Old Northern Rd	
	Pennant St	Showground Rd	Old Castle Hill Rd	
	Norwest Bvd	Old Windsor Rd	Windsor Rd	
	Reston Grange	Norwest Bvd	Bella Vista Dr	
	Bella Vista Dr (Western loop)	Reston Grange	Saxonvale Dr	
	Saxonvale Dr	Bella Vista Dr	Crestwood Dr	
	Crestwood Dr	Saxonvale Dr	Chapel Ln	
	Chapel Ln	Seven Hills Rd	Lukes Ln	
	Kanangra Av	Chapel Ln	Merindah Rd	
	Merindah Rd	Seven Hills Rd	Windsor Rd	
	Lukes Ln	Chapel Ln	Merindah Rd	
	Barina Downs Rd	Reston Grange	Windsor Rd	
	Mackillop Dr	Barina Downs Rd	Chapel Ln	
	Lexington Dr	Norwest Bvd	Celebration Dr	
	Gooden Dr	Baulkham Hills Rd	Langdon Rd	
	Baulkham Hills Rd	Seven Hills Rd	Gooden Dr	
	Langdon Rd	Gooden Dr	Council Boundary	
	Highs Rd	Castle Hill Rd	Coonara Av	
	Daveney Wy	Highs Rd	Highs Rd	
	Highs Rd	Coonara Av	Blacks Rd	
	Blacks Rd	Highs Rd	End / Return	
	Taylor St	Coonara Av	Aiken Rd	
	Aiken Rd	Taylor St	Pennant Hills Rd	

Road No.	Road Name	Starting point	Finishing point	Comments/Conditions
		Blacktown City C	Council	
	Foundry Rd, Seven Hills	Abbott Rd	_	
	Kildare Rd – Rosenthal St – Bungarribee Rd – Doonside Rd, Blacktown	Lancaster St	Great Western Hwy	
	Reservoir Rd, Blacktown	Bungarribee Rd	Great Western Hwy	
	Sherbrooke St – North Pde, Rooty Hill	Railway St	Rooty Hill RSL Club	
	Balmoral St, Third Av	Bungarribee Rd	Sunnyholt Rd	
	Stoddart Rd, Rowood Rd	Prospect Hwy	Blacktown Rd	
	Blacktown Rd	Prospect Hwy	Great Western Hwy	
	Brabham Dr, Ferrers Rd	Great Western Hwy	Eastern Creek Raceway entrance	
	Doonside Rd, Kildare Rd	Bungarribee Rd	Rosenthal St	
	Eastern Rd, Knox Rd, Quakers Hill Pkwy	Doonside Rd	Quakers Rd	
	Richmond Rd, Patrick St, Alpha St	Lynton St	Flushcombe Rd	
	Kildare Rd	Lancaster Rd	Patrick St	
	Balmoral St, Third Av	Bungarribee Rd	Sunnyholt Rd	
	Stoddart Rd, Rowood Rd	Prospect Hwy	Blacktown Rd	
	Blacktown Rd	Prospect Hwy	Great Western Hwy	
	Fitzwilliam Rd, Station Rd, Johnson Av, Vardys Rd	Old Windsor Rd	Sunnyholt Rd	
	Powers Rd	Station Rd	Old Windsor Rd	
	Foundary Rd	Abbott Rd		
	Quakers Hill Pkwy	Sunnyholt Rd	Pye Rd	
	Merriville Rd	Windsor Rd	Conrad Rd	
	Conrad Rd	Merriville Rd	Stanhope Pky	
	Stanhope Pky	Conrad Rd	Sentry Dr	
	Sentry Dr	Stanhope Pky	Quakers Hill Pky	
	Quakers Hill Pky	Sentry Dr	Sunnyholt Rd	
	Sorrento Dr	Sunnyholt Rd	Glenwood Park Dr	
	Glenwood Park Dr	Sorrento Dr	Forman Av	
	Forman Av	Glenwood Park Dr	Glenwood Park Dr	
	Glenwood Park Dr	Forman Av	Meurants Ln	
	Meurants Ln	Glenwood Park Dr	Greenhill Dr	
	Greenhill Dr	Meurants Ln	Norwest Bvd	

Road No.	Road Name	Starting point	Finishing point	Comments/Conditions
		Blue Mountains City	y Council	
	Gang Gang St – Lovel St – Clarence St – Megalong St – The Mall	Katoomba St, Katoomba	Great Western Hwy, Leura	
	Governors Dr – Explorers Rd, Lapstone	Great Western Hwy	Lapstone railway station	
	Govetts Leap Rd, Blackheath	Great Western Hwy	Govetts Leap	
	Harley Ave, Mt Victoria	Station St	Great Western Hwy	
	Mann St – Burfitt St – Ross St, Glenbrook	Great Western Hwy	Great Western Hwy	
	Parke St – Bathurst Rd – Katoomba St – Katoomba Falls Rd, Katoomba	Great Western Hwy	Cliff Dr	
	Plantation Ave – Station St, Wentworth Falls	Great Western Hwy	Great Western Hwy	
	Railway Pde – Scott Ave	The Mall, Leura	Great Western Hwy, Wentworth Falls	
	Valley Rd – Narrow Neck Rd – Cliff Dr – Lilianfells Ave – Panorama Ave – Echo Point Rd – Lurline St – Waratah St, Katoomba	Great Western Hwy	Katoomba St	
		Botany Bay City (Council	
	Banks Ave, Pagewood	Heffron Rd	Wentworth Ave	
	Heffron Rd – Page St – Stephen Rd – Swinbourne St – William St – Banksia St	Bunnerong Rd	Botany Rd, Botany	
	Sutherland St – King St, Mascot	Wentworth Ave	Botany Rd	
	Westfield Dr, Eastgardens	Bunnerong Rd	Banks Ave	
	King St, Maloney St	O'Riordan St	Gardeners Rd	
	Burwood Council			
	Burwood Rd	Victoria Rd	Crane St	
	Wilga St	Burwood Rd	Shaftsbury Rd	
	Archer St	Milton St	Meryla St	
	Milton St	Burwood Rd	Shaftsbury Rd	
	Shaftsbury Rd	Meryla St	Parrramatta Rd	
		CAMDEN COU	NCIL	
	Old Hume Hwy	Wollondilly Boundary	F5 Intersection	
	Burragorang Rd	Wollondilly Boundary	Old Hume Hwy	
	Burragorang Rd Cawdor Rd	Wollondilly Boundary Camden CBD	Old Hume Hwy Old Hume Hwy	

Road No.	Road Name	Starting point	Finishing point	Comments/Conditions
	Werpmbi Rd	Sheather Lane	Silverdale Rd	
	The Old Oaks Rd	Burragorang Rd	Werombi Rd	
	Ferguson Lane	Werombi Rd	End Of Road	
	Broughton St	Old Hume H/Way	Murray St	
	Murray St	Broughton St	Argyle St	
	Argyle St	Cawdor Rd	Camden Valley Way	
	Camden Valley Way	Argyle St	Leppington	
	Macarthur Rd	Argyle St	End Of Road	
	Springs Rd	Macarthur Rd	Glenlee Rd	
	Richardson Rd	Springs Rd	Camden Valley Way	
	Welling Dr	Richardson Rd	Water Worth Dr	
	Waterworth Dr	Welling Dr	Narellan Rd	
	Elizabeth Macarthur Avenue	Old Hume H/Way	Belgenny Farm	
	Cowper Drive	Old Hume H/Way	Ron Dine Res.	
	Mc Crae Drive	Cowper drive	Lawson Ave	
	Lawson Ave	Bass Pl	Crookston Dr	
	Crookton Dr	Lawson Ave	Wire Lane	
	Wire Lane	Croolator Dr	Old Hume Hwy	
	Rosalie Ave	Broughton St	Murrandah Ave	
	Murrandah Ave	Rosalie Ave	Macquarie Ave	
	Macquarie Ave	Murrandah Ave	Broughton St	
	Cobbity Rd	Werombi Rd	Northern Rd	
	Oxley St	Argyle St	Mitchell St	
	Mitchell St	Showground	Edward St	
	John St	Argyle St	Exeter St	
	Elizabeth St	Argyle St	Exeter St	
	Edward St	Argyle St	Exeter St	
	Macquarie Grove Rd	Exeter St	Cobbity Rd	
	Barsden St	Cawdor Rd	Broughton St	
	Kirkham Lane	Camden Valley Way	Macquarie Grove Rd	
	Lodger Rd	Richardson Rd	Hilder St	
	Hilder St	Camden Valley Way	Lodger Rd	
	Harrington St	Hilder St	Macarthur Rd	
	Somerset Dr	Camden Valley Way	Elyard St	
	Elyard St	Somerset St	Richardson Rd	
	Queens St	Camden Valley Way	Elyard St	
	Graham Hill Rd	Camden Valley Way	Parrende St	
	Parrende St	North Rd	Graham Hill Rd	

Road No.	Road Name	Starting point	Finishing point	Comments/Conditions
	Kirkham St	Old North Rd	Graham Hill Rd	
	Fairwater Dr	Northern Rd	Camden Valley Way	
	Harrington Parkway	Fairwater Dr	Sir Warwick Fairfax Dr	
	Sir Warwick Fairfax Dr	Harrington Parkway	Camden Valley Way	
	Holdworth Dr	Waterworth Dr	Waterworth Dr	
	Main St	Holdsworth Dr	Welling Dr	
	Smeaton Grange Rd	Camden Valley Way	Sedoewick St	
	Swedwich St	Smeaton Grange Rd	Hartley Rd	
	Hawthey Rd	Narellan Rd	Orielton Rd	
	Anzac Ave	Smeaton Grange Rd	Anderson Rd	
	Anderson Rd	Camden Valley Way	Anzac Ave	
	Currans Hill Rd	Hartley Rd	Tramway Dr	
	Tramway Dr	Currans Hill Rd	Narellan Rd	
	Mt Annan Dr	Stewhouse Dr	Narellan Rd	
	Stewhouse Dr	Welling Dr	Mt Annan Dr	
	Cobbity Rd	Northern Rd	Camden Valley Way	
	Bingelly Rd	Northern Rd	Camden Valley Way	
	Rickand Rd	Bringelly Rd	Ingleburn Rd	
	Ingleburn Rd	Camden Valley Way	Richard Rd	
	Denham Court Rd	Camden Valley Way	Campbelltown Rd	
	Badgery's Creek Road	Northern Rd	Elizabeth Dr	
	Greendale Rd	Northern Rd	Walacia	
		Campbelltown City	Council	
	Blaxland Rd, Campbelltown	Narellan Rd	Campbelltown Rd	
	Glenfield Rd – Cambridge Ave – Railway Pde – Atchison Rd – Fields Rd – Macquarie Rd – Ingleburn Rd – Chester Rd – Cumberland Rd – Minto Rd – Redfern Rd – Pembroke Rd – Leumeah Rd – O'Sullivan Rd – Rudd Rd – Queen St – Broughton St – Hurley St	Campbelltown Rd, Crossroads	Camden Rd, Campbelltown	
	Leumeah Rd – Hollylea Rd, Leumeah	Campbelltown Rd	Bus Terminal	
	Cumberland Rd	Macquarie Rd	Chester Rd	
	MacDonald Rd, Williamson Rd	Hume Hwy	Campbelltown Rd	

Road No.	Road Name	Starting point	Finishing point	Comments/Conditions
	St Andrews Rd, Spitfire Dr, Thunderbolt Dr, McDonnell St, Northrop St, looping to Thunderbolt Dr, Raby Rd	Campbelltown Rd	Campbelltown Rd	
	Ben Lomond Rd	Campbelltown Rd	Wiltshire St	
	Airds Rd, Essex St, Somerset St, Sussex St	Ben Lomond Rd	Airds St	
	Pembroke Rd	Ben Lomond Rd	Minto Rd	
		Canada Bay Cou	ıncil	
	Broughton St, Crane St, Lyon Rd West, Ingham Av, Fairlight St, Fairlight La, First Av, Henley Marine Dr	Gipps St	North Rd	
	Barnstaple Rd	Ingham Av	Henley Marine Dr	
	Henley Marine Dr, Brent St	Barnstaple Rd	Lyons Rd	
	Day St, Renwick St, Park St, looping to Victoria Rd	Victoria Rd		
	Wentworth Park Rd	Bridge Rd	Wattle St	
	Great North Rd – Bickleigh St – Wymston Pde – Irene St, Fivedock	Lyons Rd	Great North Rd	
	Bayswater St / Marlborough St – Westbourne Rd, Drummoyne	Lyons Rd	Victoria Rd	
	Canterbury and Burwood Councils			
	Beamish St – Seventh Ave – Fifth Ave – Burwood Rd – Meryla St– Shaftsbury Rd – Victoria St East	Canterbury Rd, Campsie	Burwood Rd, Burwood	
	Wilga St, Burwood	Burwood Rd	Shaftsbury Rd	
	Homer St, Bayview Av	Bexley Rd	Marrickville Cnl boundary	
	William St	Kingsgrove Rd	Homer St	
	West Botany St	Marsh St	Princes Hwy	
	Flora St	West Botany St	Marsh St	
	South Pd, Duke St	Canterbury Rd	Beamish St	
	Elizabeth St, Campsie, Harp St	Canterbury Rd	Kingsgrove Rd	
	Burwood Rd	Punchbowl Rd	Canterbury Rd	

Road No.	Road Name	Starting point	Finishing point	Comments/Conditions
	Moorefields Rd, looping Wirega Av, Garema Cct	King Georges Rd	Kingsgrove Rd	
	Shaw St	Kingsgrove Rd	Bexley Rd	
	Canterbury, Hurstville and Rockdale Councils			
	Kingsgrove Ave – Commercial Rd – Vanessa St	Bexley Rd, Bexley North	The Crescent, Kingsgrove	
	Kingsgrove Rd	Canterbury Rd, Belmore	Stoney Creek Rd, Kingsgrove	
	Homer St, Kingsgrove	Kingsgrove Rd	Bexley Rd	
	Omnibus Rd, Kingsgrove	Kingsgrove Rd	Bus depot	
	Drummoyne Council			
	Great North Rd – Bickleigh St – Wymston Pde – Irene St, Fivedock	Lyons Rd	Great North Rd	
	Great North Rd – Lyons Rd	Parramatta Rd, Five Dock	Victoria Rd, Drummoyne	
	Bayswater St / Marlborough St – Westbourne Rd, Drummoyne	Lyons Rd	Victoria Rd	
		Hawkesbury City	Council	
	Bourke St – March St, Richmond	Windsor St	East Market St	
		Holroyd City Co	ouncil	
	Hawkesbury Rd, Pye St, Good St	Parramatta Cnl boundary	Great Western Hwy	
	Marsden Rd	Stewart St	Victoria Rd	
	Kissing Point Rd	Stewart St	Victoria Rd	
	Park St	Victoria Rd	South St	
	Clyde St, South St	Victoria Rd	Silverwater St	
		Hornsby ShireCo	ouncil	
	George St – Bridge Rd, Hornsby	Pacific Hwy	Pacific Hwy	
	Jersey St – Station St, Hornsby	Bridge Rd	Pacific Hwy	
	Langston Pl – Oxford St – Chester St – Norfolk Rd, Epping	Epping Rd	Pembroke St	
	Pembroke St, Epping	Epping Rd	Langston Pl	
	Purchase Rd	New Line Rd	Shepherd Dr	
	·			·

Road No.	Road Name	Starting point	Finishing point	Comments/Conditions
	Eldridge St, Featherwood Av, Forester Cres, Josephine Cr, Purchase Cr, looping to Shepherds Dr	Shepherds Dr		
	Hancock Dr, Beechwood Pd	Purchase Rd	Shepherds Dr	
	Macquarie Dr, Cherrybrook	Shepherds Dr	Francis Greenway Dr	
	Francis Greenway Dr	Macquarie Dr	New Line Rd	
	Yarrara Rd, The Esplanade	Pennant Hills Rd	Duffy Av	
	Goodlands Av, Nicholson Av, Quarter Sessions Rd	The Esplanade		
	Duffy Av, Elouera Rd	Pennant Hills Rd	Eucalyptus Dr	
	Eucalyptus Dr	Duffy Av	Quarter Sessions Rd	
	Chilvers Rd, Sefton Rd, Malsbury Rd, Clarke Rd, College Cres	Duffy Av	Pacific Hwy	
	Dartford Rd	Malsbury Rd	Pennant Hills Rd	
	Jersey St Nth	Bridge Rd	Pacific Hwy	
	Beaumont Rd	Pacific Hwy		
	Berowra Waters Rd, Alan Rd, Woodcourt Rd, Hillcrest Rd, looping to Berowra Waters Rd	Pacific Hwy		
	Brooklyn Rd, Dangar Rd, Karoola St, Bridge St Condition: excluding Saturday to Sunday 1000-1800hrs	Pacific Hwy		
	Hastings Rd	Old Northern Rd	New Line Rd	
	Norfolk Rd, Oxford St	Pembroke St	Epping Rd	
	Cardinal Av	Pennant Hills Rd	Victoria Rd	
	Victoria Rd	Cardinal Av	New Line Rd	
	New Line Rd	Castle Hill Rd	Boundary Rd	
	Shepherds Dr	New Line Rd	Purchase Rd	
	James Henty Dr	New Line Rd	Wilkinson Av	
	David Rd	New line Rd	Oakhill Dr	
	David Rd	Oakhill Dr	Woodgrove Av	
	David Rd	Woodgrove Av	Gough Dr	
	Gough Dr	David Rd	Hillard Dr	
	Gowrie Dr	Gough Dr	Gough Dr	
	Hillard Dr	Broughton Av	Western Rd	

Road No.	Road Name	Starting point	Finishing point	Comments/Conditions
	Western Rd	Hillard Dr	James Cook Dr	
	James Cook Dr	Western Rd	Old Northern Rd	
	Woodgrove Av	David Rd	County Dr	
	County Dr	Woodgrove Av	Castle Hill Rd	
	John Rd	County Dr	Franklin Rd	
	Franklin Rd	John Rd	Neale Av	
	Neale Av	Franklin Rd	Edward Bennett Dr	
	Edward Bennett Dr	Neale Av	Castle Hill Rd	
	Quarry Rd	Old Northern Rd	Quarry Ln	
	Quarry Lane	Quarry Rd	School turnaround	
		Hurstville City Co	ouncil	
	Tooronga Tce, Vanessa St, looping The Crescent, Commercial Rd	King Georges Rd	Kingsgrove Rd	
	Croydon St	Stoney Creek Rd	Queens Rd	
	Kimderley Rd, Wellington Rd, Bristol Rd	Croydon Rd	Croydon Rd	
	Forest Rd (via Railway St)	Forest Rd	Croydon Rd	
	Louis Tce, Taunton Rd, Moore St	Croydon St	Croydon St	
	Edgbastion Rd	King Georges Rd	Penshurst St	
	Penshurst St, Bryant St, Arrow St, Bonds Rd, Hannans Rd, Belmore Rd	Stoney Creek Rd	Henry Lawson Dr	
	Jacques Av	Belmore Rd	Forest Rd	
		Kogarah Coun	cil	
	Connells Point Rd – Woniora Rd	King Georges Rd, South Hurstville	King Georges Rd, Hurstville	
	Hillcrest Ave – Hurstville Rd	Woniora Rd, Hurstville	Oatley Pde, Oatley	
	Jubilee Ave, Kogarah	Princes Hwy	Railway Pde	
	Ormond Pde, Hurstville	Woniora Rd	Railway Pde	
	Park St – English St, Kogarah travel in described direction only	Jubilee Ave	Princes Hwy	
	Ramsgate Rd – Park Rd – Augusta St – Norman St – Balfour St – Elizabeth St	Rocky Point Rd, Ramsgate	Railway Pde, Allawah	
	Regent St – Railway Pde	Princes Hwy, Kogarah	Woniora Rd, Hurstville	
	Grey St	Railway Pd	Princes Hwy	

Road No.	Road Name	Starting point	Finishing point	Comments/Conditions
	Park St, Vaudan St	Ramsgate Rd	Ramsgate Rd	
	Terry St	Princes Hwy	King Georges Rd	
	Ku-ring-gai Council			
	Addison Ave, Rosville	Babbage Rd	Archibold Rd	
	Archbold Rd – Owen St – Sydney Rd – Tyron Rd – Melbourne Rd – Wellington Rd – Ulmarra Pl	Boundary St, Roseville	Lindfield Garden Village, East Lindfield	
	Brisbane Ave – Melbourne Rd, East Lindfield	Sydney Rd	Adelaide Ave	
	Crana Ave – Allambie Ave – Adelaide Ave, East Lindfield	Wellington Rd	Sydney Rd	
	Earl St – Moore St, Roseville	Archbold Rd	Addison Ave	
	Yanko Rd – Doncaster Ave – The Comenarra Pkwy – Fox Valley Rd	Ryde Rd, West Pymble	Pacific Hwy, Warrawee	
	Wallalong Cr	Yanko Rd	Jugiong St	
	Archbold Rd	Addison Av	Boundary St	
	Clanville Rd	Archbold Rd	Pacific Hwy	
	Chelmsford Av, Lindfield Av, Werona Av, Park Av	Archbold Rd	Pacific Hwy	
	Tryon Rd	Arterial Rd	Sydney Rd	
	Wellington Rd, Carlyle Rd, Crana Av, Allambie Av	Melbourne Rd	Wellington Rd	
	Pleasant Av	Crana Av	Carlyle Rd	
	Sylvan Av	Wellington Rd	Carlyle Rd	
	Melbourne Rd, East Lindfield, Woodlands Rd, Sydney Rd	Wellington Rd	Tryon Rd	
	Eastern Arterial Rd, Horace St, Link Rd	Archbold Rd	Mona Vale Rd	
	Lorne Av, Culworth Av, Stanhope Rd, looping to Pacific Hwy	Pacific Hwy		
	Marian St	Pacific Hwy	Culworth Av	
	Springdale Rd, Rosebery Rd, Koola Av, Albany Cr, Redfield Rd	Stanhope Rd	Barrie St	
	Saiala Rd, Barrie St, Cunliffe Rd, looping to Koola St	Koola St		
	Parnell St	Saiala Rd	Barrie St	

Road No.	Road Name	Starting point	Finishing point	Comments/Conditions
		Lane Cove Cou	ncil	
	Longueville Rd – Little St – Central Ave – Longueville Rd, Lane Cove	Epping Rd	Epping Rd	
	Centennial Av	Mowbray Rd West	Epping Rd	
	Rosenthal Av, Burns Bay Rd, Tambourine Bay Rd, Riverview St, Warruga Pl	Longueville Rd		
	Penrose St, Bridge St, River Rd West, River Rd, Shirley Rd	Centennial Av	Pacific Hwy	
	Longueville Rd	Epping Rd	River Rd West	
		Leichhardt Cou	ncil	
	Terry St, Wellington Av, looping to Victoria Rd	Victoria Rd		
	Marion St, Balmain Rd	Ashfield Cnl boundary	Parramatta Rd	
	Johnston St	Parramatta Rd	The Crescent	
	Darling St, Montague St, Mullens St, Roberts St, looping to Victoria Rd	Victoria Rd		
		Liverpool City Co	ouncil	
	Governor Macquarie Dr	Hume Hwy, Warwick Farm	Newbridge Rd, Chipping Norton	
	Moore St – College St – Elizabeth St – Elizabeth Dr, Liverpool	Hume Hwy	Hume Hwy	
	Riverside Rd – Homestead Ave, Chipping Norton	Newbridge Rd	Homestead Park	
	Scott St – Bigge St, Liverpool	Memorial Ave	Hume Hwy	
	Berry Rd	Governor Macquarie Dr	Riverside Rd	
	Childs Rd	Governor Macquarie Dr	Riverside Rd	
	Alfred Rd	Governor Macquarie Dr	Riverside Rd	
	Nuwarra Rd	Newbridge Rd	Heathcote Rd	
	Anzac Pl, Moorebank Av, Cambridge Av	Heathcote Rd	Railway Pd	
	Norfolk St, Bathurst St	Hume Hwy	Elizabeth Dr	
	Macquarie St	Terminus St	Moore St	
	Speed St, Pirie St, looping to Terminus St	Terminus St		

Road No.	Road Name	Starting point	Finishing point	Comments/Conditions
		Manly Coun	cil	
	Collingwood St, North Steyne, Ashburner St, East Espl	Pittwater Rd	Belgrave St	
	Pacific St	Collingwood St	North Steyne	
	Pine St	Pittwater Rd	North Steyne	
	Carlton St	Pittwater Rd	North Steyne	
		Marrickville co	uncil	
	Barker St, Brown St, Hathern St	Canterbury Rd	Tebbutt St	
	Salisbury Rd, Percival Rd, Douglas St	Sydney City Cnl boundary	Crystal St	
	Crystal St	Parramatta Rd	Stanmore Rd	
	West St	Parramatta Rd	Railway Tce	
	Livingstone Rd, Beauchamp St, Ewart St	Gordon St	Wardell Rd	
	Addison Rd	Livingstone Rd	Enmore Rd	
	Edgeware Rd, Bedwin Rd, Campbell St	Enmore Rd	Princes Hwy	
	Victoria Rd, Marrickville , Enmore Rd	Marrickville Rd	Stanmore Rd	
	Edinburgh Rd, Edgeware Rd, Smidmore St, looping to Edinburgh Rd	Enmore Rd		
	Frazer St	New Canterbury Rd	Sydenham Rd	
	Herbert St	New Canterbury Rd	Wardell St	
	Marrickville St	New Canterbury Rd	Buckley St	
	Wardell Rd, Permanent Av, Burlington St, Fore St	New Canterbury Rd	Canterbury Rd	
	Wardell Rd	Permanent Av	Homer St	
	Bayview Av, Richardson Cr, Unwins Bridge Rd, May St	Canterbury Cnl boundary	Princes Hwy	
	Illawarra Rd, Homer St	Marrickville Rd	Bayview Av	
	Undercliffe Pd	Homer St		
	North Sydney and Willoughby Councils			
	Arthur St, North Sydney	Pacific Hwy	Warringah Fwy	
	Berry St, North Sydney	Pacific Hwy	Miller St	

Blue St – Miller St – Strathallen Ave – Sailors Bay Rd – Eastern Valley Way – Clive St / Boundary St Brook St – Flat Rock Dr – Alpha Rd – Edinburgh Rd Burlington St – Alexander St, Crows Nest	Pacific Hwy, North Sydney Warringah Fwy, Cammeray	Babbage Rd, Roseville Chase Eastern Valley Way, Willoughby	
- Alpha Rd - Edinburgh Rd Burlington St - Alexander St, Crows	Cammeray		
Alexander St, Crows		-	
Nest	Willoughby Rd	Pacific Hwy	
Endeavour St, Chatswood	Anderson St	Orchard St	
Falcon St Crows Nest	Willoughby Rd	Alexander St	
Forsyth St – High St – Stan St, - First St – McClelland St, Willoughby	Penshurst St	Eastern Valley Way	
High St – Victoria Ave – Anderson St – Help St	Mowbray Rd, Willoughby	Pacific Hwy, Chatswood	
McMahon St, Willoughby	Penshurst St,	High St	
Mowbray Rd – Mowbray Rd West	Alpha Rd, Willoughby	Epping Rd, Lane Cove West	
Orchard Rd, Chatswood	Help St	Chatswood Station	
Sailors Bay Rd	Alpha Rd, Willoughby	Minimbah Rd circle, Clive Park, Northbridge	
Tenilba Rd – Harden Ave, Northbridge	Eastern Valley Way	Sailors Bay Rd	
Walker St, North Sydney	Pacific Hwy	Blue St	
Willoughby Rd – Mowbray Rd – Penshurst St	Pacific Hwy, Crows Nest	Victoria Ave, Chatswood	
Abbott St, Palmer St, Bellevue St, Amherst St	Stathallen Av	Warringah Fwy	
Alexander St, Ernest St, Ben Boyd Rd, Military Rd, Falcon St	Falcon St	Pacific Hwy	
	Parramatta City C	ouncil	
Hassall St – Parkes St – Church St – Argyle St – Wentworth St	James Ruse Dr, Rosehill	Parkes St, Parramatta	
Hope St – Arthur St – Alice St – Harris St – Macarthur St	James Ruse Dr, Rosehill	Victoria Rd, Parramatta	
Wilde Ave – Phillip St – Church St, Parramatta	Victoria Rd	Victoria Rd	
Ryde Rd	Victoria Rd	Burns Bay Rd	

Road No.	Road Name	Starting point	Finishing point	Comments/Conditions
	Spurway St, Boronia St, Atkins Rd, Hope St	Victoria Rd	Wharf Rd	
	Mary St, Waratah St	Hope St, Ermington	Wharf Rd	
	Briens Rd, Darcy Rd, Hawkesbury Rd	Old Windsor Rd	Holroyd Cnl Boundary	
	O'Connell St, Board St	Great Western Hwy	Church St	
	Victoria Rd, Parramatta	O'Connell St	Church St	
	Pitt St, Parramatta, Macquarie St	Great Western Hwy	O'Connell St	
	Argyle St, Parramatta, Darcy St, Station St, Smith St, George St	Pitt St	Parkes St	
	Macarthur St	Darcy St	Macquarie St	
	George St	O'Connell St	Purchase St	
	Marsden St	George St	Macquarie St	
	Alfred St, River Rd West	Parramatta Rd	James Ruse Dr	
	Grand Av, Durham St, Colquhoun St, Unwin St, Kay St, Wentworth St	James Russ Dr	Parramatta Rd	
	Kendall St, Martha St	Parramatta RD	Kay St	
	Colquhoun St	Grand Av	Durham St	
	Pennant Hills Rd	Church St , North Parramatta	Cumberland Hwy	
	Pennant St	Victoria Rd	Kissing Point Rd	
	Hector St	Boundary Rd	Bankstown Cnl boundary	
	Langdon Rd	Council Boundary	Caroline Chisholm Dr	
	Caroline Chisholm Dr	Old Windsor Rd	Willmott Av	
	Churchill Dr	Willmott Av	Windsor Rd	
	Hillcrest Av	Caroline Chisholm Dr	Lanhams Rd	
	Lanhams Rd	Hillscrest Av	Buckleys Rd	
	Oakes Rd	Buckleys Rd	Barnetts Rd	
	Barnetts Rd	Oakes Rd	Reilleys Rd	
	Reilleys Rd	Barnetts Rd	Lanhams Rd	
	Lanhams Rd	Reilleys Rd	Voltare Rd	
	Voltare Rd	Lanhams Rd	Caroline Chisholm Dr	
	Smith St	Phillip St	Darcy St	
	Station St	Darcy St	Hassall St	
	Kleins Rd	Boundary Rd	Briens Rd	

Road No.	Road Name	Starting point	Finishing point	Comments/Conditions
		Penrith City Cou	ıncil	
	Andrews Road	The Northern Road, Mt Pleasant	Castlereagh Rd, Cranebrook	
	Coreen Avenue, Penrith	Parker St	Castlereagh Rd	
	Fairlight Rd, Mulgoa	Mulgoa Rd	Schoenstatt Monestry	
	Old Bathurst Rd, Emu Plains	Great Western Hwy	Pearces Bus depot	
	Russell St, Emu Plains	Great Western Hwy	Old Bathurst Rd	
	Silverdale Rd, Wallacia	Mulgoa Rd	Nepean River	
	Jamison Rd, Trench Av, Bellevue Rd	Parker St		
	York Rd	Jamison Rd	Maxwell St	
	Pittwater Council			
	Narrabeen Park Pde, Sydney Rd, Melbourne Av, Coronation St, looping to Melbourne Av	Warringah Cnl Boundary	Melbourne Av	
	Cook Tce	Melbourne Av	Narrabeen Park Pd	
	Narrabeen Park Pd	Sydney Rd	Sydney Rd	
	Walsh St, Warriewood	Sydney Rd	Pittwater Rd	
	Lake Park Rd, Collins St	Pittwater Rd	Walsh St	
	Jacksons Rd	Pittwater Rd	Garden St	
	Garden St	Pittwater Rd	MacPherson St	
	MacPherson St	Warriewood Rd	Mona Vale Rd	
	Warriewood Rd, Foley St	Pittwater Rd	Mona Vale Rd	
	Bungan St	Mona Vale Rd	Pittwater Rd	
	Darley St	Pittwater Rd	Barrenjoey Rd	
	Park St	Pittwater Rd	Barrenjoey Rd	
		Randwick City and Waver	rley Councils 1	
	Anzac Pde	Beauchamp Rd, Maroubra	La Parouse Loop	
	Arthur St – Clara St – High St	Belmore Rd, Randwick	Anzac Pde, Kensington	
	Bondi Rd – Campbell Pde – Military Rd – Lancaster Rd – Peel St – Military Rd	Sandridge St, Bondi Beach	Old South Head Rd, Vaucluse	
	Newland St – Ebley St - Bronte Rd – Albion St	Oxford St at Bondi Junction	Frenchmans Rd, Randwick	
	Bumborah Point Rd – Military Rd, Matraville	Botany Rd	Bunnerong Rd	

¹ Access to STA Waverley depot not listed

Road No.	Road Name	Starting point	Finishing point	Comments/Conditions
	Bunnerong Rd	Botany Rd, Matraville	Anzac Pde, Little Bay	
	Canara Ave – Yarra Rd – Woomera Rd – Bega Ave – Mirrabooka Cr, Little Bay	Anzac Pde	Little Bay Rd	
	Chicago Ave – Minneapolis Cr – Yorktown Pde, Maroubra	Beauchamp Rd	Malabar Rd	
	Cook St – Belmore Rd – Perouse Rd – Oberon St – Arden St – Malabar Rd – Torrington Rd – Marine Pde – McKeon St – Duncan St – Malabar Rd – Beauchamp Rd	Cowper St, Randwick	Denison St, Hillsdale	
	Cowper St, Randwick	Frenchmans Rd	Alison Rd	
	Darley Rd – York Rd – Queens Park Rd – Victoria St	Alison Rd, Randwick	Bronte Rd, Waverley	
	Fitzgerald Ave, Maroubra	Malabar Rd	Marine Pde	
	Franklin St	Bunnerong Rd, Matraville	Anzac Pde, Malabar	
	High St	Anzac Pde, Kensington	Avoca St, Randwick	
	Ireton St – Austral St – Bilga Cres, Malabar	Prince Edward St	Anzac Pde	
	Little Bay Rd, Chifley	Bunnerong Rd	Anzac Pde	
	Maroubra Rd	Bunnerong Rd, Pagewood	Marine Pde, Maroubra Beach	
	Mons Ave, Maroubra	Maroubra Rd	Malabar Rd	
	Oceanview Ave, Vaucluse	Military Rd	Old South Head Rd	
	Raglan St, Malabar	Austral St	Bay Pde	
	Franklin St – Prince Edward St – Zions Ave – Nix Ave, Malabar	Anzac Pde	Bilga Cres	
	Tyrwhitt St – Broome St – Beauchamp Rd, Maroubra	Malabar Rd	Malabar Rd	
	Wassell St – Dampier St – Macquarie St – Hastings Ave	Franklin St, Matraville	Little Bay Rd, Chifley	
	Carrington Rd	Waverley Cnl boundary	Clovelly Rd	
	Clovelly Rd	Darley Rd		
	Darley Rd	Waverley Cnl boundary	Alison Rd	
	William St, King St	Alison Rd	Bus Depot	
	Coogee Bay Rd	Avoca St	Arden St	

Road No.	Road Name	Starting point	Finishing point	Comments/Conditions
	Arden St	Dolphin St	Oberon St	
	St Pauls St, Carr St, Havelock Av	La Perouse Rd	Arden St	
	Baker Sr, Botany St	Anzac Pd	Alison Rd	
	Kennedy St	Baker St	Rainbow St	
	Snape St, Moverly Rd	Bunnerong Rd	Malabar Rd	
	Nymboida St, Tucabia St	Malabar Rd	Moverly Rd	
	Coldstream St	Moverly Rd	Nymboida St	
	Malabar Rd	Torrington Rd	Duncan St	
	Mons Av, Marine Pd	Duncan St	McKeon St	
	Fenton Av	McKeon St	Mons Av	
	Broome St	Fitzgerald Av	Tyrwhitt St	
	Fitzgerald Av	Bunnerong Rd	Malabar Rd	
	Walsh Av	Fitzgerald Av	Maroubra Rd	
	Minneapolis Cres	Anzac Pd	Chicago Av	
	Daunt Av	Anzac Pd	Knowles Av	
	Franklin St	Knowles Av	Anzac Pd	
	Bourke St	Wassell St	Franklin St	
	Mitchell St	Franklin St	Anzac Pd	
	Franklin St, Dacre St, Bay Pd, Howe St	Victoria Rd	Prince Edward St	
	Victoria St	Franklin St	Howe St	
	Anzac Pde circuit, La Perouse	Botany Bay National Park		
	Woomera Rd	Little Bay Rd	Woomera Rd	
	Prince of Wales Rd	Bumborah Point Rd		
	Perry St	Beauchamp Rd	Bunnerong Rd	
	Gen Bridges Cres, Houston Rd, Day Av	Bunnerong Rd	Anzac Pd	
	Abound Av, Shaw Av	Gardeners Pd	Goodrich Av	
	Todman Av, Lenthall St, Epson Rd	Anzac Pd	Link Rd	
	O'Dea Av, Todman Av	Bourke St	Lenthall St	
	Baker St, Virginia St	Todman An	Lenthall St	
	Botany St, Kingsford	Anzac Pde	Bunnerong Rd	
	Rockdale City Council			
	Gertrude St – Levy St – Innesdale Rd, Arncliffe	Princes Hwy	Marsh St, Airport Hilton Hotel	
	Taylor Ave – Godfrey St – Railway St	Princes Hwy, Banksia	Frederick St, Rockdale	

Road No.	Road Name	Starting point	Finishing point	Comments/Conditions
	Walz St – Watkin St, Rockdale	Railway St	Frederick St	
	Todd, Caroline St, Banner Rd, looping to Kingsgrove Rd	Kingsgrove Rd		
	Mabel St	Wolli St	Caroline St	
	Alston St	Wolli St	Coveney St	
	Park St	Wolli St	Coveney St	
	Bestic St	Princes Hwy	General Holmes Dr	
	Moate St	Bestic St	Henson St	
	Ramsgate Rd	Rocky Point Rd	The Grand Pd	
	Russell Rd, Malua St	Rocky Point Rd	The Grand Pd	
	Napoleon St, Riverside Dr, Clareville Av	Sandringham St	Russell Rd	
	Ida St	Napoleon St	Clareville Av	
	Fontainebleau St	Rocky Point Rd	Napoleon St	
	West Botany St	Marsh St	President Av	
	Edward St, Barnsbury Gv	Kingsgrove Rd	Bexley Rd	
	Wolli Rd	Park St	Alston St	
	Staples St	Shaw St	Stoney Creek Rd	
	Laycock St	Edward St	Stoney Creek Rd	
	Oliver St	Edward St	Alston St	
	Coveney St	Edward St	Alston St	
	New Illawarra Rd, Preddys Rd	Bexley Rd	Forrest Rd	
	Frederick St	Forrest Rd	Watkin St	
	Harrow Rd, Washington St, Hegarty St, looping to Harrow Rd	Watkin St	Princes Hwy	
	Queen Victoria St, Warialda St	Forrest Rd	Harrow Rd	
	Ryde City and Hunters Hill Councils ²			
	Balaclava Rd – Macquarie University – Waterloo Rd – Khartoum Rd – Talavera Rd	Epping Rd, Marsfield	Lane Cove, Macquarie Park	
	Cressy Rd, Ryde	Victoria Rd	Buffalo Rd	
	Culloden Rd – Talavera Rd – Busaco Rd, Marsfield	Epping Rd	-	
	Kent Rd – Herring Rd	Lane Cove Rd, North Ryde	Macquarie Centre	

-

¹ Access to STA Waverley depot not listed

Road No.	Road Name	Starting point	Finishing point	Comments/Conditions
	Pittwater Rd – Blenheim Rd – Coxs Rd, North Ryde	Epping Rd	Lane Cove Rd	
	Vimiera Rd – Waterloo Rd, Marsfield	Epping Rd	Culloden Rd	
	Fontenoy Rd, Khartoum Rd	Ryde Rd	Talavera Rd	
	Vimiera Rd, Balaclava Rd, University Av	Epping Rd	Herring Rd	
	Pembroke Rd, Agincourt Rd	Vimiera Rd	Balaclava Rd	
	Bridge Rd, Twin Rd, Elliott Av, Sager Pl, Moncrieff Dr, Herring Rd	Bridge Rd	Kent Rd	
	Waterloo Rd, Wicks Rd, Goulding Rd	Khartoum Rd	Lane Cove Rd	
	Coolinga St, Giffnock St, Lyonpark Rd, Byfield St, looping to Waterloo Rd	Waterloo Rd	Waterloo Rd	
	Blenheim Rd, Badajoz Rd, Quarry Rd, Pudding Rd, Creesy Rd	Pittwater Rd	Victoria Rd	
	Church St	Victoria Rd	Blaxland Rd	
	Princes St, Clayton St, Ratcliffe St, Aitchandar Rd, Forrest Rd, Malvina St	Blaxland Rd	Buffalo Rd	
	Buffalo Rd	Lane Cove Rd	Monash Rd	
	Monash Rd, Thompson St	Victoria Rd	Pittwater Rd	
	Westminster Rd, High St	Thompson St	Pittwater Rd	
	The Strand	Thompson St	High St	
	Short St	Thompson St	High St	
	Wharf Rd, Andrew St, Adelaide St	Victoria Rd	Victoria Rd	
		Strathfield Co	uncil	
	Cosgrove Rd	Liverpool Rd	Punchbowl Rd	
	Albert Rd, Churchill Av, looping to Raw Sq	Raw Sq		
	Morwick St, Railway Pd, Shaftsbury Rd, Clarence St	The Boulevarde	Burwood Rd	
	Everton Rd	Leicester Av	Wentworth Rd	
		Sutherland Shire	Council	
	Captain Cook Dr	Taren Point Rd, Caringbah	Endeavour Field, Woolooware	

Road No.	Road Name	Starting point	Finishing point	Comments/Conditions
	Denman Ave- Cawarra Rd- Parraweena Rd	Kingsway, Caringbah	Taren Point Hotel	
	Old Princes Hwy-The Grand Pde	Princes Hwy,Kirrawee	Sutherland Oval	
	Rawson Rd(Old PrincesHwy)-Flora St	Princes Hwt,Loftus	Princes Hwy,Sutherland	
	Parraweena Rd	Port Hacking Rd	Kareena Rd North	
	The Boulevarde, Gymea	Port Hacking Rd	Captain Cook Dr	
	Glencoe St, President Av	Flora St	Kingsway	
	South Rd North Forest Rd, Sylvania Rd, Box Rd	Port Hacking Rd	Port Hacking Rd	
	Hotham Rd	President Av	Kingsway	
	Wandella Rd, North and South	The Boulevarde	President Av	
	Willarong Rd South, Telopea Av, Rawson Pde, Gannons Rd South	President Av	Capt Cook Dr	
	Elouera Rd	Kingsway	Capt Cook Dr	
	Bate Bay Rd, Sanderson St, Mitchell Rd, Marine Esp, Links Av, looping to Mitchell Rd	Elouera Rd		
	Burraneer Bay Rd, Gannons Rd	Willarong Rd	Capt Cook Dr	
	Willarong Rd, Telopea Av, Port Hacking Rd	President Av	Kingsway	
	Actinotus Av, Saunders Bay Rd	Port Hacking Rd	Burraneer Bay Rd	
	Capt Cook Dr, Cape Solander	Sir Joseph Banks Dr		
	Bates Dr, Box Rd, Freya St, Siandra Dr, looping to Bates Dr, Carvers Rd, Oyster Bay Rd, Tivoli Esp, Genoa St, Novara Cres, Railway Cres, Old Princes Hwy	Princes Hwy	Flora St	
	White St, Roberts St, Box Rd, Georges River Rd	Toronto Pd	Carvers Rd	
	Waratah St	Toronto Pd	Princes Hwy	
	Old Princes Hwy, Engadine, Station St, Preston Av	Princes Hwy	Princes Hwy	
	Mianga Av, Woronora Rd	Old Princes Hwy	Achilles Rd	

Road No.	Road Name	Starting point	Finishing point	Comments/Conditions
		Sydney City C	ouncils	
	Albion St, Surrey Hills	Elizabeth St	Flinders St	
	Barrack St, Wynyard	York St	Clarence St	
	Bathurst St	Western Distributor	George St	Bathurst St - Subject to Clause 87, Road Transport (Safety and Traffic Management) Regulation 1999
	Bent St, Loftus St/ Young St	Phillip St	Alfred St	Bent St - Subject to Clause 87, Road Transport (Safety and Traffic Management) Regulation 1999
	Bridge St – Loftus St	George St	Alfred St	
	Bridge St – Young St	Phillip St	Alfred St	
	Carrington St – Margaret St, Wynyard	Wynyard St	York St	
	Chalmers St	Elizabeth St, Surrey Hills	Redfern St, Redfern	
	Circular Quay East – Alfred St – George St	?Phillip St	Railway Sq	
	Driver Ave – Lang Rd, Moore Park	Moore Park Rd	Anzac Pde	
	Eddy Ave – Rawson Place	Elizabeth St, Surrey Hills	George St, Haymarket	Rawson Place - Subject to Clause 87, Road Transport (Safety and Traffic Management) Regulation 1999
	Erskine St	York St	Clarence St	Subject to Clause 87, Road Transport (Safety and Traffic Management) Regulation 1999
	Essex St – Harrington St – Grosvenor St	George St	George St	
	Fitzroy St – Foveaux St, Surrey Hills	Anzac Pde	Elizabeth St	
	Hay St	Elizabeth St, Surrey Hills	George St, Haymarket	Subject to Clause 87, Road Transport (Safety and Traffic Management) Regulation 1999
	Lawson Sq, Redfern	Regent St	Gibbons St	
	Link Rd – Epsom Rd	South Dowling St, Zetland	Botany Rd, Rosebery	
	Market St – York St – Druitt St – Kent St – Market St	George St	Western Distributor	Market St - Subject to Clause 87, Road Transport (Safety and Traffic Management) Regulation 1999

Road No.	Road Name	Starting point	Finishing point	Comments/Conditions
	Mentmore Ave, Rosebery	Epsom Rd	Cressy St	
	Moore Park Rd	Anzac Pde, Moore Park	Oxford St, Paddington	
	Oxford St – Liverpool St	Crown St, Darlinghurst	Elizabeth St	Liverpool St - Subject to Clause 87, Road Transport (Safety and Traffic Management) Regulation 1999
	Phillip St – Elizabeth St – Bourke St	Alfred St, Circular Quay	Botany Rd, Alexandria	Elizabeth St- Subject to Clause 87, Road Transport (Safety and Traffic Management) Regulation 1999
	Pitt St	Hay St, Haymarket	Railway Sq	Subject to Clause 87, Road Transport (Safety and Traffic Management) Regulation 1999
	Pitt St – Hunter St – Castlereagh St – Goulburn St	Alfred St, Circular Quay	Elizabeth St	
	Redfern St, Redfern	Elizabeth St	Regent St	
	Rothschild Ave – Cressy St – Dunning Ave, Rosebery	Epsom Rd	Sita Coaches	
	Spring St	Pitt St	Gresham St	
	Wynyard St, Wynyard	York St	Wynyard lane	
	York St – Druitt St – Clarence St	Bradfield Hwy	Bradfield Hwy	Clarence St - Subject to Clause 87, Road Transport (Safety and Traffic Management) Regulation 1999
	Redfern St, Regent St, Lawson St	Elizabeth St	Abercrombie St	
	Elizabeth St	Phillip St	Redfern St	
	Crescent St, Bourke St	South Dowling St	Eastern Distributor	
	Liverpool St	Crown St	Darley St	
	Crown St, Baptist St, Phillip St	Campbell St	Bourke St	
	Gregory Av	Anzac Pd	Driver Av	
	Lang Rd, Moore Park Rd, Cook Rd	Driver Av	Lang Rd	
	Moore Park Rd	Lang Rd	Anzac Pd	
	Oatley Rd	Oxford St	Moore Park Rd	
	Greens Rd	Bartlett La	Oxford St	
	South Dowling St, Victoria St	Flinders St	William St	

Road No.	Road Name	Starting point	Finishing point	Comments/Conditions
	Darlinghurst Rd, Macleay St, Cowper Wharf Rdwy	Oxford St	Sir John Young Cres	
	Burton St	Darlinghurst Rd	Victoria St	
	Riley St, Sir John Young Cres	William St	Crown St	
	Harcourt Pd, Rothschild Av	Botany Pd	Queen St	
	Morley Av	Botany Pd	Rothschild Av	
	Campbell Rd	Sydney Park Rd	Princes Hwy	
	Burrows Rd	Huntley St	Ricketty St	
	Bourke St	Gardeners Rd	Botany Rd	
	Huntley St	Bourke St	Euston Rd	
	Bowden St	Bourke St	McEvoy St	
	Wyndham St	O'Riordan St	Henderson Rd	
	Henderson Rd, Railway Pd	Wyndham St	Swanson St	
	Missenden Rd	King St	Parramatta Rd	
	Carillon Av	City Rd	Marrickville Cnl boundary	
		Warringah Shire	Council	
	Booralie Rd – Thuddungra Rd – Namba Rd, Terrey Hills	Mona Vale Rd	Waratah Park	
	Evans St – Lumsdaine Dr, Harbord travel in described direction only	Carrington Pde	Carrington Pde	
	Fisher Rd, Dee Why	Pittwater Rd	Lynwood Ave	
	Kentwell Rd, North Manly	Condamine St	Pittwater Rd	
	Lynwood Ave – Fisher Rd North – South Creek Rd – Campbell Ave – Lynwood Ave, Dee Why travel in described direction only	Fisher Rd	Fisher Rd	
	Oliver St – Bennett St – Adams St – Carrington Pde	Pittwater Rd, North Manly	Evans St, Harbord	
		Waverley Con	ıncil	
	Old South Head Rd	Young St	Robertson Pl	
	Warners Av, Mitchell St, Ramsgate Av	Blair St		
	Gould St, Hall St, O'Brien St	Blair St	Old South Head Rd	
	Blair St	Old South Head Rd	Wairoa Av	

Road No.	Road Name	Starting point	Finishing point	Comments/Conditions
	Council St, Carrington Rd	Bondi Rd	Randwick Cnl boundary	
	Darley Rd	Carrington Rd	Randwick Cnl boundary	
	York Rd	Oxford St	Darley Rd	
	,	Willoughby City	Council	
	Hotham Pd, Clarendon St	Pacific Hwy	Dickson Av	
	Whiting St, Reserve Rd, Cleg St, Lambs Rd	Pacific Hwy	Hampden St	
	Dickson Av, Campbell St	Pacific Hwy	Reserve Rd	
	Herbert St, Hampden Rd	Gore Hill Fwy	Pacific Hwy	
	Archer St	Boundary St	Mowbray Rd	
	Anderson St, Ashley St	Victoria Av	Penshurst St	
	Penshurst St	Boundary St	Victoria St	
	High St, Smith St	Victoria Rd	Eastern Valley Way	
	Forsyth St	McClelland St	Penshurst St	
	Fourth Av, Robert St	McClelland St	Eastern Valley Way	
	Edinburgh Rd, Willoughby East	Alpha Rd	High St	
	Laurel St	Penshurst St	High St	
	Sailors Bay Rd	Alpha Rd		
	Cliff Av, Lower Cliff Av, Brothers Av Rowlison Pd, The Boulevarde, looping to Strathallen Av	Strathallen Av		

SOUTHERN REGION

	STATE ROADS				
1	Princes Highway	Kooraban Street, Waterfall	Victorian Border	Proceed with caution at the southbound approach to the bridge over Wagonga Inlet at Narooma	
1	Bellambi Lane	HW1 Princes Highway, Russell Vale	HW1 Northern Distributor, Bellambi		
1	Northern Distributor	Bellambi Lane, Bellambi	HW1 Flinders Street, North Wollongong		
1	Flinders Street	HW1 Northern Distributor,North Wollongong	Smith Street, Wollongong		
1	Crown Street	Keira Street, Wollongong	Mount Keira Road, Wollongong		
1	Keira Street	Smith Street, Wollongong	Crown Street, Wollongong		

Road No.	Road Name	Starting point	Finishing point	Comments/Conditions
2	Hume Highway	Campbelltown City Bdry, Nepean River Bridge, Menangle	Yass Shire Boundary, Yass	
3	Federal Highway	ACT Border, Eagle Hawk	HW2 Hume Highway, Yarra	
4	Snowy Mountains Highway	HW1 Princes Highway, Bega	HW19 Monaro Highway, Nimmitabel	
4	Snowy Mountains Highway	HW19 Monaro Highway, Cooma	MR324 Yarrengobilly Caves Road, western entrance, Kiandra	
19	Monaro Highway	ACT Border, Michelago	Victorian Border	Pick up & setting down point at BP Snowstop, Cooma.
25	Illawarra Highway	HW1 Princes Highway, Albion Park Rail	Bottom of Macquarie Pass, Tongarra	No travel permitted MacQuarie Pass
25	Illawarra Highway	MR264 Jamberoo Mountain Road, Robertson	MR260 Moss Vale Road, Moss Vale	No travel permitted MacQuarie Pass
25	Illawarra Highway	MR260 Moss Vale Road, Moss Vale	HW2 Hume Highway, Hoddles Crossroads	
51	Kings Highway	HW1 Princes Highway, Batemans Bay	MR52 Yass Road, Queanbeyan	
51	Bungendore Road	MR52 Yass Road, Queanbeyan	MR51 Monaro Street, Queanbeyan	
51	Monaro Street	MR51 Bungendore Road, Queanbeyan	MR51 Canberra Avenue, Queanbeyan	
51	Canberra Avenue	MR51 Monaro Street, Queanbeyan	ACT Border, Queanbeyan	
52	Lanyon Drive	ACT Border, Queanbeyan	MR51 Canberra Avenue, Queanbeyan	
52	Yass Road	MR51 Bungendore Road, Queanbeyan	ACT Border, Queanbeyan	
52	Sutton Road	ACT Border near Norton Road, Canberra	HW3 Federal Highway, Sutton	
54	Goldsmith Street	MR676 Auburn Street, Goulburn	Fitzroy Street, Goulburn	
54	Fitzroy Street	Goldsmith Street, Goulburn	Marsden Bridge, Goulburn	
54	Crookwell Road	Marsden Bridge, Goulburn	MR248 Laggan Road, Crookwell	
79	Goulburn - Doughboy Road	MR51 Kings Highway, Doughboy	MR79 Sloane Street, Goulburn	
79	Sloane Street	MR79 Clinton Street, Goulburn	MR79 Goulburn - Doughboy Road, Goulburn	
79	Clinton Street	MR79 Sloane Street, Goulburn	MR676 Auburn Street, Goulburn	
95	Old Princes Highway	HW1 Princes Highway, North Wollongong	MR95 Old Mount Ousley Road, Fairy Meadow	

Road No.	Road Name	Starting point	Finishing point	Comments/Conditions
95	Picton Road	HW1 Princes Highway, North Wollongong	HW2 Hume Highway, Wilton	
177	Appin Road	HW1 Princes Highway, Bulli Tops	MR610 Wilton Road, Appin	
177	Church Street	MR610 Wilton Road, Appin	MR177 Appin Road, Appin	
177	Appin Road	MR177 Church Street, Appin	Campbelltown City Boundary, Appin	
185	Lawrence Hargrave Drive	HW1 Bulli Pass, Thirroul	F6 Southern Freeway N/B Ramps, Helensburgh	
186	Mount Keira Road	MR95 Picton Road, Mount Keira	O'Briens Drift Coal Handling Unit, Mount Keira	
259	Burragorang Road	Camden Shire Boundary, Camden	Burragorang Lookout, Nattai	
260	Moss Vale Road	HW25 Illawarra Highway, Moss Vale	MR261 Kangaloon Road, Bowral	
260	Bong Bong Street	MR261 Kangaloon Road, Bowral	Station Road, Bowral	
260	Bowral Road	Station Road, Bowral	Kirkham Road, Bowral	
260	Mittagong Road	Kirkham Road, Bowral	MR258 Old Hume Highway, Mittagong	
260	Old Hume Highway	MR258 Old Hume Highway, Mittagong	HW2 Hume Highway, Aylmerton	
261	Cambewarra Road	HW1 Princes Highway, Bomaderry	Main Road, Cambewarra	No Travel permitted west past Main Road, Cambewarra
261	Nowra Road	MR261 Sheepwash Road, Fitzroy Falls	Fitzroy Falls Visitor Centre, Fitzroy Falls	No Travel permitted east past Myra Vale Road, Fitzroy Falls
261	Sheepwash Road	Kangaloon Road, Kangaloon	MR261 Nowra Road, Fitzroy Falls	
261	Kangaloon Road	MR260 Moss Vale Road, Bowral	Kangaloon Road, Kangaloon	
262	Tongarra Road	HW1 Princes Highway, Albion Park Rail	HW25 Illawarra Highway, Albion Park	
286	Kosciusko Road	HW4 Snowy Mountains Highway, Cooma	Charlottes Pass lookout, Mount Kosciuzsko	Pick up & setting down points at Snowy River Visitors Centre Jindabyne; Sawpit Ck Education Centre; Ski Rider Hotel Wilsons Valley; Sponars Chalet Diggers Ck; and Smiggin Holes Carpark. Travel past Perisher only permitted outside the ski season when road is open.
295	Flinders Street	MR295 Five Islands Road, Port Kembla	MR295 Old Port Road, Port Kembla	

Road No.	Road Name	Starting point	Finishing point	Comments/Conditions
295	Old Port Road	Flinders Street, Port Kembla	Darcy Road, Port Kembla	
295	Darcy Road	MR295 Old Port Road, Port Kembla	Military Road, Port Kembla	
295	Five Islands Road	Military Road, Port Kembla	MR295 Five Islands Road, Port Kembla	
295	Five Islands Road	MR295 Flinders Street, Port Kembla	HW1 Princes Highway, Unanderra	
393	Lady Wakehurst Drive	MR185 Lawrence Hargrave Drive, Stanwell Tops	McKells Avenue, Waterfall	
513	Mount Ousley Road	MR95 Picton Road, Mount Ousley	HW1 Princes Highway, Bulli Tops	
522	Shellharbour Road	HW1 Princes Highway, Dunmore	Southern abut Windang Bridge, Windang	
522	Shellharbour Road	Southern abut Windang Bridge, Windang	MR295 Five Islands Road, Warrawong	
581	Springhill Road	MR295 Five Islands Road, Cringila	Swan Street, Coniston	
581	Corrimal Street	Swan Street, Coniston	MR581 Bourke Street, North Wollongong	
581	Bourke Street	MR581 Corrimal Street, North Wollongong	HW1 Princes Highway, North Wollongong	
602	Masters Road	MR581 Springhill Road, Coniston	F6 Southern Freeway, Figtree	
611	Lake Entrance Road	HW1 Princes Highway, Oak Flats	MR522 Shellharbour Road, Warilla	
612	Menangle Road	HW2 Hume Highway, Wilton	Argyle Steet, Picton	
612	Barkers Lodge Road	MR620 Remembrance Driveway, Picton	MR259 Burragorang Road, Oakdale	
626	Northern Distributor	HW1 Princes Highway, North Wollongong	F6 Southern Freeway, Gwynneville	
671	Port Kembla Road	MR581 Springhill Road, Coniston	Coal Loader, Coniston	
676	Sydney Road	HW2 Hume Highway, Goulburn	MR256 Union Street, Goulburn	
676	Lagoon Street	MR256 Union Street, Goulburn	Auburn Street, Goulburn	
676	Auburn Street	Lagoon Street, Goulburn	MR79 Clinton Street, Goulburn	
676	Clinton Street	Auburn Street, Goulburn	Cowper Street, Goulburn	
676	Cowper Street	Clinton Street, Goulburn	Mary Street, Goulburn	
676	Hume Street	Mary Street, Goulburn	HW2 Hume Highway, Goulburn	

Road No.	Road Name	Starting point	Finishing point	Comments/Conditions
677	Alpine Way	MR286 Kosciusko Road, Jindabyne	Car Park at Little Thredbo River, Dead Horse Gap	Pick up & setting dowr point at Bullocks Flat Ski Tube.
4016	Smiigins Holes to Guthega Road	MR286 Kosciuzsko Road, Smiggins Holes	500m to end of car park, Smiggins Holes	
6006	Southern Freeway	HW1 Princes Highway, Waterfall	HW1 Princes Highway, Bulli Tops	
6006	Southern Freeway	MR95 Picton Road, Mount Ousley	HW1 Princes Highway, Yallah	
		REGIONAL RO	ADS	
1	Princes Highway	MR295 Five Islands Road, Unanderra	Shellharbour City Boundary, Yallah	
52	Queanbeyan to Crookwell Road	HW3 Federal Highway, Sutton	Gundaroo Street, Gunning	
91	Mt Darragh Road	Myrtle Mountain Road, Wyndham	West Street, Wyndham	
92	Kalandar Street	Kinghorne Street, Nowra	HW1 Princes Highway, Nowra	
92	Albatross Road	Kinghorne Street, Nowra	HMAS Albatross, Nowra Hill	
93	Delegate Road	HW19 Monaro Highway, Delegate	Corrowong Road, Delegate	
179	Menangle Road	MR612 Menangle Road, Picton	Campbelltown City Boundary, Menangle	
248	Laggan Road	MR54 Crookwell Road, Crookwell	Salesyards Road, Crookwell	
256	Chantry Street	Wilmot Street, Goulburn	Tarlo Street, Goulburn	
256	Taralga Road	Tarlo Street, Goulburn	Church Street, Taralga	
256	Tarlo Street	Chantry Street, Goulburn	Taralga Road, Goulburn	
256	Union Street	MR676 Sydney Road, Goulburn	Wilmot Street, Goulburn	
256	Wilmot Street	MR256 Union Street, Goulburn	Chantry Street, Goulburn	
256	Taralga Road	Bunnaby Street, Taralga	MR258 Wombeyan Caves Road, Richlands	
258	Old Hume Highway	MR260 Old Hume Highway, Mittagong	MR258 Wombeyan Caves Road, Welby	
258	Wombeyan Caves Road	MR256 Taralga Road, Richlands	MR258 Wombeyan Caves Road, Wombeyan Caves	
264	Spring Creek Road	HW1 Princes Highway, Kiama	Terralong Street, Kiama	
264	Jamberoo Road	Terralong Street, Kiama	MR264 Allowrie Street, Jamberoo	
264	Allowrie Street	MR264 Jamberoo Road, Jamberoo	MR264 Churchill Street, Jamberoo	

Road No.	Road Name	Starting point	Finishing point	Comments/Conditions
264	Churchill Street	MR264 Allowrie Street, Jamberoo	MR266 Jamberoo Road, Jamberoo	
264	Jamberoo Mountain Road	MR266 Jamberoo Road, Jamberoo	Jamberoo Mountain Lodge, Jamberoo	No travel permitted west of the Lodge towards Robertson
264	Jamberoo Mountain Road	HW25 Illawarra Highway, Robertson	Wingecarribee Shire Boundary	No travel permitted east of Knights Hill Road towards Jamberoo
264	Jamberoo Road	Wingecarribee Shire Boundary, Knights Hill	Knights Hill Road, Robertson	No travel permitted east of Knights Hill Road towards Jamberoo
266	Jamberoo Road	MR264 Woodstock Road, Jamberoo	Mr266 Terry Street, Jamberoo	
266	Terry Street	Jamberoo Road, Jamberoo	HW25 Illawarra Highway, Albion Park	
268	Tarago Road	MR51 Kings Highway, Bungendore	MR79 Goulburn to Doughboy Road	
270	Captains Flat Road	Jerangle Road, Captains Flat	MR51 Kings Highway, Weetalibah	
272	Bega to Tathra Road	Gipps Street, Bega	Andy Poole Drive, Tathra	
272	Tathra to Bermagui Road	Bega Street, Tathra	Lamont Street, Bermagui	
272	Bunga Street	Lamont Street, Bermagui	Young Street, Bermagui	
272	Wallaga Lake Road	HW1 Princes Highway, south of Tilba Tilba	Lamont Street, Bermagui	
272	Bermagui Road	HW1 Princes Highway, Tilba	Northern Abut Wallaga Lake Bridge, Akolee	
275	Bega to Cathcart Road	HW1 Princes Highway, South Bega	Myrtle Mountain Road, Candelo	
293	Bolong Road	HW1 Princes Highway, Nowra	Edward Wollston Road, Coolangatta	
312	Jervis Bay Road	HW1 Princes Highway, Klimpton	Huskisson Road, Huskisson	
320	Cobargo-Bermagui Road	HW1 Princes Highway, Cobargo	MR272 Wallaga Lake Road, Bermagui	
372	Berrima Road	HW25 Argyle Street, Moss Vale	MR372 Taylor Avenue, New Berrima	
372	Taylor Avenue	Berrima Road, Berrima	MR645 Mereworth Road, Berrima	
372	Medway Road	MR645 Mereworth Road, Berrima	HW2 Hume Highway, Berrima	
394	Ando to Berridale Road	MR286 Kosciuszko Road, Berridale	Cooma Monaro Shire Boundary, Maffra	
394	Snowy River Way	Springfield Road, Maffra	Snowy River Shire Boundary, Maffra	

Road No.	Road Name	Starting point	Finishing point	Comments/Conditions
560	Beach Road	HW1 Princes Highway, Batemans Bay	Abut 2 Bridge over Short Creek, Batehaven	Kooringa Coastal Retreat: left in & right turn out only
561	Imlay Road	Mitchell Street, Eden	Whale Museum, Eden	
561	Albert Terrace	Imlay Road, Eden	Weecoon Road, Eden	
569	Anzac Parade	Penrose Street, Bundanoon	Railway Avenue, Bundanoon	
569	Bundanoon Road	Railway Avenue, Bundanoon	HW25 Illawarra Highway, Sutton Forest	
569	Railway Avenue	Anzac Parade, Bundanoon	Bundanoon Road, Bundanoon	
571	Belinda Street	HW1 Princes Highway, Gerringong	Fern Street, Gerringong	
571	Fern Street	MR571 Belinda Street, Gerringong	Seven Mile Beach Caravan Park, Gerroa	
585	Middlingbank Road	MR286 Kosciuzsko Road, Berridale	HW4 Snowy Mountains Highway, Dry Plain	
610	MacArthur Drive	MR95 Picton Road, Wilton	MR610 Wilton Road, Wilton	
610	Wilton Road	MR610 MacArthur Drive, Wilton	Douglas Park Road, Wilton	
613	Northcliffe Drive	MR522 King Street, Warrawong	HW1 Princes Highway, Kembla Grange	
620	Remembrance Driveway	Hume Highway ramps, Yanderra	Camden Shire Boundary, Cawdor	
645	Mereworth Road	MR372 Medway Road, Berrima	HW2 Hume Highway near Sutton Forest	
678	Princes Highway	F6 Southern Freeway, Waterfall	MR185 Lawrence Hargrave Drive, Helensburgh	
678	Princes Highway	MR185 Lawrence Hargrave Drive, Helensburgh	F6 Southern Freeway, Bulli Tops	
7607	Macs Reef Road	HW3 Federal Highway, Bywong	MR7607 Bungendore Road, Bywong	
7607	Bungendore Road	MR7607 Macs Reef Road, Bywong	MR268 Tarago Road, Bungendore	
7621	Sapphire Coast Drive	Merimbula Drive, Merimbula	MR272 Bega to Tathra Road, Kallaru	
7622	Market Street	Merimbula Drive, Merimbula	Arthur Kaine Drive, Merimbula	
7622	Arthur Kaine Drive	Market Street, Merimbula	Toallo Street, Pambula	
7622	Toallo Street	Arthur Kaine Drive, Pambula	HW1 Princes Highway, Pambula	
7624	Dangelong Street	HW19 Monaro Highway, Cooma	MR7624 Carlaminda Road, Cooma	
7624	Polo Flat Road	MR7624 Carlaminda Road, Cooma	HW19 Monaro Highway, Cooma	

Road No.	Road Name	Starting point	Finishing point	Comments/Conditions
7624	Carlaminda Road	MR7624 Dangelong Road, Cooma	MR7624 Polo Flat Road, Cooma	
7625	Yareen Road	HW19 Monaro Highway, Cooma	MR7624 Polo Flat Road, Cooma	
7625	Numeralla Road	MR7624 Polo Flat Road, Cooma	Countegany Road, Numeralla	
7626	The Barry Way	MR286 Kosciuzsko Road, Jindabyne	MR7626 Snowy River Way, Jindabyne	
7626	Snowy River Way	MR7626 The Barry Way, Jindabyne	Station Resort, Jindabyne	
7626	Snowy River Way	Station Resort, Jindabyne	MR394 Ando to Berridale Road, Dalgetty	
7627	Mort Avenue	HW1 Princes Highway, Dalmeny	Noble Parade, Dalmeny	
7627	Noble Parade	Mort Avenue, Dalmeny	Amhurst Street, Dalmeny	
7627	Amhurst Street	Noble Parade, Dalmeny	Dalmeny Drive, Dalmeny	
7627	Dalmeny Drive	Amhurst Street, Dalmeny	HW1 Princes Highway, North Narooma	
7628	Hector McWilliam Drive	HW1 Princes Highway, Coila	Allenby Road, Tuross	
7629	Long Beach Road	HW1 Princes Highway, Cullendulla	YMCA Complex, Long Beach	Entry and exit at the YMCA Complex to be in a forward direction
7630	George Bass Drive	Abut 2 Bridge over Short Creek, Batehaven	North Head Drive, Moruya Heads	U-turn bay at Sunshine Bay Primary School
7630	North Head Drive	George Bass Drive, Moruya Heads	HW1 Princes Highway, Moruya	Left turn from North Head Dr to Princes Hwy not permitted - alternate route via Broulee Rd / Princes Hwy intersection
7631	The Wool Road	HW1 Princes Highway, Tomerong	Tasman Road, St Georges Basin	
7631	Tasman Road	MR7631 The Wool Road, St Georges Basin	Island Point Road, St Georges Basin	
7631	Island Point Road	HW1 Princes Highway, Tomerong	Loralyn Avenue, St Georges Basin	
7631	Loralyn Avenue	Island Point Road, Sanctuary Point	Walmer Avenue, Sanctuary Point	
7631	Walmer Avenue	Loralyn Avenue Sanctuary Point	Milson Street, Sanctuary Point	
7631	Paradise Beach Road	Walmer Avenue, Sanctuary Point	Larmer Avenue, Sanctuary Point	
7631	Larmer Avenue	Paradise Beach Road, Sanctuary Point	MR7631 The Wool Road, Sanctuary Point	

Road No.	Road Name	Starting point	Finishing point	Comments/Conditions
7631	The Wool Road	Mr7631 Larmer Avenue, Sanctuary Point	Elizabeth Drive, Vincentia	
7632	Kalandar Street	HW1 Princes Highway, Nowra	Greenwell Point Road, Nowra	
7632	Greenwell Point Road	MR7632 Kalandar Street, Nowra	Mr7632 Pyree Lane, Pyree	
7632	Pyree Lane	MR7632 Greenwell Point Road, Pyree	MR7632 Culburra Road, Culburra	
7632	Culburra Road	MR7632 Pyree Lane, Culburra	Prince Edward Avenue, Culburra	
7633	Sussex Inlet Road	HW1 Princes Highway, Wandandian	Iverison Road, Sussex Inlet	
7633	Jacobs Drive	MR7633 Sussex Inlet Road, Sussex Inlet	River Road, Sussex Inlet	
7634	Jervis Bay Road	Huskisson Road, Huskisson	Commonealth Territory Border, Booderee National Park, Jervis Bay	
7635	Church Avenue	HW2 Hume Highway, Aylmerton	Wilson Drive, Colo Vale	
7635	Wilson Drive	Church Avenue, Colo Vale	Boundary Road, Buxton	
7635	West Parade	Boundary Road, Buxton	Lakes Street, Thirlmere	
7635	Barbour Road	Lakes Street, Thirlmere	MR7635 Oaks Street, Thirlmere	
7635	Oaks Street	MR7635 Barbour Road, Thirlmere	MR7635 Thirlmere Way, Thirlmere	
7635	Thirlmere Way	Oaks Street Thirlmere	MR620 Remembrance Driveway, Picton	
7636	Highland Parade	HW2 Hume Highway, Marulan	Wingecarribee Shire Boundary, Penrose	
7636	Penrose Road	Goulburn Mulwaree Boundary, Penrose	Anzac Parade, Bundanoon	
		BEGA VALLEY CO	DUNCIL	
	Anderson Street	Bridge Street, North Bega	Bega Cheese Factory, North Bega	
	Arvernus Street	MR320 Cobargo to Bermagui Road, Cobargo	Hoyer Street, Cobargo	
	Auckland Street	Bega Street, Bega	High Street, Bega	
	Auckland Street	HW1 Princes Highway, Bega	Rawlinson Street, Bega	
	Auckland Street	Lynjohn Street, Bega	HW1 Princes Highway, Bega	
	Barclay Street	HW1 Princes Highway, Eden	Showground Road, Eden	
	Bass Street	Imlay Street, Eden	Calle Street, Eden	Travel permitted in direction listed only

Road No.	Road Name	Starting point	Finishing point	Comments/Conditions
	Beach Street	Main Road, Merimbula	MR7622 Market Street, Merimbula	
	Bega Street	Andy Poole Drive, Tathra	Tathra Point Reserve, Tathra	
	Bega Street	Basketball Stadium, Bega	Cannings Street, Bega	
	Berrinbool Drive	Sapphire Street, Merimbula	Sports Complex, Merimbula	
	Bournda Road	MR7621 Sapphire Coast Drive, Wallagoot	Hobart Beach Camp Ground, Wallagoot	
	Bridge Street	Hw1 Princes Highway, North Bega	Anderson Street, North Bega	
	Buckajo Road	Ridge Street, North Bega	Grevilla Winery, North Bega	Entry & exit at southern access only
	Bullara Road	HW1 Princes Highway, Pambula	Idlewilde Road (2nd occ), Pambula	
	Bungo Street	Maling Street, Eden	HW1 Princes Highway, Eden	
	Calle Street	Bass Street, Eden	Mitchell Street, Eden	Travel permitted in direction listed only
	Calle Calle Street	Chandos Street, Eden	Bass Street, Eden	
	Cameron Street	Main Road, Merimbula	Munn Street, Merimbula	
	Cannings Street	Bega Street, Bega	East Street, Bega	
	Cattle Bay Road	Cocora Street, Eden	HW1 Mitchell Street, Eden	
	Chandos Street	Imlay Road, Eden	Calle Calle Street, Eden	
	Cliff Street	Main Road, Merimbula	Short Point Road, Merimbula	
	Cobargo Road	Hoyer Street, Cobargo	MR320 Cobargo to Bermagui Road, Cobargo	
	Cobargo Street	HW1 Princes Highway, Quaama	Gordon Street, Quaama	
	Cocora Street	Imlay Road, Eden	Cattle Bay Road, Eden	
	Corunna Road	Wallaga Street, Bermagui	Murrah Road, Bermagui	
	Esther Street	Hollis Street, Tathra	Wambiri Youth Camp, Tathra	
	Gordon Street	Cobargo Street, Quaama	HW1 Princes Highway, Quaama	
	Gulgoa Crescent	Pambula Beach Road, Pambula Beach	Pambula Beach Road, Pambula Beach	
	High Street	Auckland Street, Bega	Meringo Street, Bega	
	Hollis Street	MR272 Andy Poole Drive, Tathra	Esther Street, Tathra	

Hoyer Street	Road No.	Road Name	Starting point	Finishing point	Comments/Conditions
Imlay Street Albert Terrace, Eden Kerrisons Lane HW1 Princes Hwy Bega Kirkland Street HW1 Princes Highway, Bega Lamont Street MR272 Wallaga Lake Road, Bermagui Laws Street Lynjohn Street Lynjohn Street, Bega Main Road MR273 Wallaga Lake Road, Bermagui Laws Street Lynjohn Street Laws Street, Bega Main Road MR273 Wallaga Lake Road, Bermagui Laws Street Lynjohn Street, Bega Main Road MR273 Sapphire Coast Drive, Merimbula Maling Street Bungo Street, Eden HW1 Princes Highway, South Bega Merimbula Drive HW1 Princes Highway, South Bega Merimbula Drive HW1 Princes Highway, Millangandi Meringo Street High Street, Bega Mitchell Street Showground Road, Eden Mitchell Street Calle Street, Eden MR275 Sharp Street, Bermagui Murrah Road Corunna Road, Bermagui Myrtle Mtn Road MR275 Sharp Street, Candelo Myrtle Mtn Road MR275 Sharp Street, Bermagui Myrtle Mtn Road Mr276 Sharp Street, Bermagui Mundal Beach Myrtle Mtn Road Mr276 Sharp Street, Bermagui Mundal Beach Mr276 Sharp Street, Bermagui Mundal Beach Mr276 Sharp Street, Bermagui Mundal Mr276 Sharp Stree		Hoyer Street			
Kerrisons Lane HW1 Princes Hwy Bega		Imlay Road	Albert Terrace, Eden	Bramble Street, Eden	
Kirkland Street HW1 Princes Highway, Bega Lamont Street MR272 Wallaga Lake Road, Bermagui Laws Street Lynjohn Street, Bega Lynjohn Street Lynjohn Street, Bega Main Road MR7621 Sapphire Coast Drive, Merimbula Maling Street Buga Sureet, Eden HW1 Mitchell Street, Eden HW1 Mitchell Street, Eden South Bega Merimbula Drive HW1 Princes Highway, South Bega Mitchell Street High Street, Bega Upper Street, Bega Mitchell Street Showground Road, Eden Upper Street, Eden Imlay Street, Eden Mitchell Street Eden Mitchell Street Showground Road, Eden Travel permitted in direction listed only Montague Street Young Street, Bermagui Murrah Road Corunna Road, Bermagui Myrtle Min Road MR275 Sharp Street, Bega NM272 Sunga Street, Bermagui Myrtle Min Road MR275 Sharp Street, Bega NM272 Bunga Street, Bermagui Myrtle Min Road Corunna Road, Bermagui Bermagui Myrtle Min Road MR275 Sharp Street, Road (Wyndham Road, Wyndham) Pambula Beach Road (Idlewilde Road (2nd oc), Pambula Parrabell Street West Street, Bega Anderson Street, Bega Prospect Street HW1 Princes Highway, Bega Ravenswood Street West Street, Bega High Street, Bega Ravenswood Street Prospect Street West Street, Bega Buckajo Road, Merimbula Rawlinson Street Auckland Street, Bega Buckajo Road, Morth Bega Sapphire Street West Street, Bega Buckajo Road, North Bega Sapphire Street MR7621 Sapphire Berrinbool Drive,		Imlay Street	Albert Terrace, Eden	Cocora Street, Eden	
Lamont Street MR272 Wallaga Lake Road, Bermagui Laws Street Lynjohn Street Laws Street, Bega Auckland Street, Bega Auckland Street, Bega Main Road MR7621 Sapphire Coast Drive, Merimbula Cliff Street, Merimbula Cliff Street, Merimbula Maling Street Bungo Street, Eden HW1 Princes Highway, South Bega Market Street, Eden HW1 Princes Highway, Market Street, Millangandi Merimbula Drive High Street, Bega Upper Street, Eden Mitchell Street Showground Road, Eden Mitchell Street Showground Road, Eden Mitchell Street Calle Street, Eden Imlay Street, Eden Mindigue Street Young Street, Bermagui Lamont Street, Bermagui Munn Street Cameron Street, Merimbula Merimbula Murrah Road Corunna Road, Bermagui Market Street, Merimbula MR275 Sharp Street, Candelo MR275 Sharp Street, Candelo Gulgoa Crescent, Parabula Beach Road occ), Pambula Parabula Beach Road occ), Pambula Parabula Beach Prospect Street HW1 Princes Highway, Bega Randolph Street, Bega Randolph Street Bega Ravenswood Street Merimbula Rawlinson Street Auckland Street, Bega High Street, Bega Ravenswood Street Prospect Street Hw1 Princes Highway, Bega Ravenswood Street Prospect Street Hw1 Princes Highway, Bega Ravenswood Street Prospect Street Bega High Street, Bega Ravenswood Street Prospect Street Bega High Street, Bega Buckajo Road, North Bega Sapphire Street Mers Street, Marn Road Drive, Berrinbool Drive,		Kerrisons Lane			
Laws Street Lynjohn Street, Bega Rawlinson Street, Bega		Kirkland Street		Meringo Street, Bega	
Lynjohn Street Laws Street, Bega Main Road MR7621 Sapphire Coast Drive, Merimbula Maling Street Bungo Street, Eden HW1 Princes Highway, South Bega Merimbula Drive HW1 Princes Highway, Millangandi Merimpo Street High Street, Bega Mitchell Street, Bega Mitchell Street Hw1 Princes Highway, Millangandi Merimpo Street High Street, Bega Upper Street, Bega Mitchell Street Showground Road, Eden Mitchell Street Calle Street, Eden Imlay Street, Eden Travel permitted in direction listed only Montague Street Young Street, Bermagui Munn Street Cameron Street, Merimbula Murrah Road Corunna Road, Bermagui Myrtle Mtn Road MR275 Sharp Street, Candelo Pambula Beach Road Idlewilde Road (2nd occ), Pambula Parrabell Street West Street, Bega Randolph Street, Bega Randolph Street Munn Street Munn Street Munn Street Mest Street, Bega Randolph Street Munn Street Munn Street Munn Street Mest Street, Bega Ravenswood Street Munn Street, Merimbula Rawlinson Street Munn Street, Merimbula Rawlinson Street Munn Street, Merimbula Rawlinson Street Munn Street, Merimbula Ravenswood Street Prospect Street Menda Street, Bega Ravenswood Street Prospect Street, Bega Bega Sapphire Street MR7621 Sapphire Berrinbool Drive,		Lamont Street			
Main Road MR7621 Sapphire Coast Drive, Merimbula Maling Street Bungo Street, Eden Eden HW1 Princes Highway, South Bega Merimbula Drive HW1 Princes Highway, Market Street, Merimbula Meringo Street High Street, Bega Mitchell Street Showground Road, Eden Mitchell Street Calle Street, Eden Mitchell Street Showground Road, Eden Mitchell Street Calle Street, Eden Mitchell Street Voung Street, Bermagui Munn Street Cameron Street, Merimbula Murrah Road Corunna Road, Bermagui Myrtle Mtn Road MR275 Sharp Street, Candelo Pambula Beach Road Idlewilde Road (2nd occ), Pambula Parrabell Street West Street, Bega Randolph Street, Bega Randolph Street Munn Street West Street, Bega Randolph Street, Bega Randolph Street, Bega Ravenswood Street Munn Street Munn Street Munn Street Munn Street Munn Road Anderson Street, Bega Ravenswood Street Prospect Street Munn Street, Merimbula Main Road, Merimbula Rawlinson Street Auckland Street, Bega High Street, Bega Ravenswood Street Prospect Street Merimbula Ravenswood Street Prospect Street Merimbula Ravenswood Street Prospect Street, Bega Ravenswood Street Ravenswood Street Prospect Street, Bega Ravenswood Street Prospect Street, Rega Buckajo Road, North Bega		Laws Street	Lynjohn Street, Bega	Rawlinson Street, Bega	
Max Slater Drive Bungo Street, Eden HW1 Mitchell Street, Eden Max Slater Drive HW1 Princes Highway, South Bega Merimbula Drive HW1 Princes Highway, Market Street, Millangandi Merimbula Drive High Street, Bega Upper Street, Bega Mitchell Street Showground Road, Eden Mitchell Street Calle Street, Eden Imlay Street, Eden Travel permitted in direction listed only Montague Street Voung Street, Bermagui Munn Street Cameron Street, Merimbula Murrah Road Corunna Road, Bermagui Myrtle Mtn Road MR275 Sharp Street, Candelo Pambula Beach Road Idlewilde Road (2nd occ), Pambula Parrabell Street West Street, Bega Ravenswood Street Munn Street Munn Street Munn Street Munn Street Munn Street Merimbula Rawlinson Street Munn Street Mu		Lynjohn Street	Laws Street, Bega	Auckland Street, Bega	
Max Slater Drive		Main Road		Cliff Street, Merimbula	
South Bega Merimbula Drive HW1 Princes Highway, Millangandi Meringo Street High Street, Bega Upper Street, Bega Mitchell Street Showground Road, Eden Mitchell Street Calle Street, Eden Imlay Street, Eden Mitchell Street Montague Street Young Street, Bermagui Munn Street Cameron Street, Merimbula Murrah Road Corunna Road, Bermagui Myrtle Mtn Road MR275 Sharp Street, Candelo MR275 Sharp Street, Candelo Grandelo Pambula Beach Road Idlewilde Road (2nd occ), Pambula Parrabell Street West Street, Bega Randolph Street, Bega Randolph Street, Bega Randolph Street HW1 Princes Highway, Bega Randolph Street, Bega Ravenswood Street Auckland Street, Bega High Street, Bega Ravenswood Street Prospect Street Ravenswood Street Prospect Street, Bega Ravenswood Street Revent Bega Re		Maling Street	Bungo Street, Eden		
Millangandi Merimbula Meringo Street High Street, Bega Upper Street, Bega Mitchell Street Showground Road, Eden Mitchell Street Calle Street, Eden Imlay Street, E		Max Slater Drive		Anglican College,	
Mitchell Street Showground Road, Eden Mitchell Street Calle Street, Eden Mitchell Street Calle Street, Eden Imlay Street, Eden Travel permitted in direction listed only Montague Street Young Street, Bermagui Lamont Street, Bermagui Aunn Street Cameron Street, Randolph Street, Merimbula Murrah Road Corunna Road, Bermagui Myrtle Mtn Road MR272 Bunga Street, Bermagui MR275 Sharp Street, Candelo Road, Wyndham Pambula Beach Road Idlewilde Road (2nd occ), Pambula Parrabell Street West Street, Bega Prospect Street HW1 Princes Highway, Bega Randolph Street Munn Street, Merimbula Rawlinson Street Auckland Street, Bega Ravenswood Street Prospect Street Prospect Street, Bega Ravenswood Street Randolph Street Munn Street, Merimbula Rawlinson Street Auckland Street, Bega Ridge Street West Street, North Bega Buckajo Road, North Bega Sapphire Street MR7621 Sapphire Berrinbool Drive,		Merimbula Drive		7	
Eden Mitchell Street Calle Street, Eden Imlay Street, Eden Travel permitted in direction listed only		Meringo Street	High Street, Bega	Upper Street, Bega	
Montague Street Young Street, Bermagui Lamont Street, Bermagui Munn Street Cameron Street, Merimbula Murrah Road Corunna Road, Bermagui Bermagui Bermagui Myrtle Mtn Road MR275 Sharp Street, Candelo Gulgoa Crescent, Pambula Beach Road Idlewilde Road (2nd occ), Pambula Beach Parrabell Street West Street, Bega Randolph Street HW1 Princes Highway, Bega Randolph Street Munn Street, Merimbula Main Road, Merimbula Rawlinson Street Auckland Street, Bega High Street, Bega Ridge Street West Street, Rega Buckajo Road, North Bega Sapphire Street MR7621 Sapphire Berrinbool Drive,		Mitchell Street		Calle Calle Street, Eden	
Munn Street Cameron Street, Merimbula Murrah Road Corunna Road, Bermagui Myrtle Mtn Road MR275 Sharp Street, Candelo Pambula Beach Road Idlewilde Road (2nd occ), Pambula Parrabell Street West Street, Bega Prospect Street HW1 Princes Highway, Bega Randolph Street Munn Street, Merimbula Rawlinson Street Auckland Street, Bega Ravenswood Street Ravenswood Street Prospect Street Munn Street, Merimbula Rawlinson Street Auckland Street, Bega Ridge Street West Street, North Bega Bermagui Randolph Street Randolph Street Munn Street, Merimbula Rawlinson Street Auckland Street, Bega Ridge Street West Street, North Bega Buckajo Road, North Bega Sapphire Street MR7621 Sapphire Berrinbool Drive,		Mitchell Street	Calle Street, Eden	Imlay Street, Eden	
Murrah Road Murrah Road Murrah Road MR272 Bunga Street, Bermagui MR275 Sharp Street, Candelo MR275 Sharp Street, Candelo Pambula Beach Road Idlewilde Road (2nd occ), Pambula Parrabell Street West Street, Bega Prospect Street HW1 Princes Highway, Bega Randolph Street Munn Street, Main Road, Merimbula Rawlinson Street Auckland Street, Bega Ravenswood Street, Bega Ravenswood Street, Bega Ravenswood Street Auckland Street, Bega Ravenswood Street, Bega Ravenswood Street Ravenswood Street Auckland Street, Bega Ravenswood Street, Bega Ravenswood Street West Street, Bega Ravenswood Street Bulkajo Road, North Bega Sapphire Street MR7621 Sapphire Berrinbool Drive,		Montague Street	Young Street, Bermagui		
Bermagui Bermagui Myrtle Mtn Road MR275 Sharp Street, Candelo Road, Wyndham Pambula Beach Road Idlewilde Road (2nd occ), Pambula Beach Parrabell Street West Street, Bega Anderson Street, Bega Prospect Street HW1 Princes Highway, Bega Ravenswood Street, Bega Main Road, Merimbula Rawlinson Street Auckland Street, Bega Laws Street, Bega Ravenswood Street Prospect Street, Bega High Street, Bega Ravenswood Street Prospect Street, Bega High Street, Bega Ridge Street West Street, North Bega Buckajo Road, North Bega Sapphire Street MR7621 Sapphire Berrinbool Drive,		Munn Street			
Candelo Road, Wyndham Pambula Beach Road Idlewilde Road (2nd occ), Pambula Beach Parrabell Street West Street, Bega Anderson Street, Bega Prospect Street HW1 Princes Highway, Bega Randolph Street Munn Street, Merimbula Rawlinson Street Auckland Street, Bega Laws Street, Bega Ravenswood Street Prospect Street, Bega High Street, Bega Ridge Street West Street, North Bega Buckajo Road, North Bega Sapphire Street MR7621 Sapphire Berrinbool Drive,		Murrah Road			
Occ), Pambula Pambula Beach Parrabell Street West Street, Bega Anderson Street, Bega Prospect Street HW1 Princes Highway, Bega Ravenswood Street, Bega Randolph Street Munn Street, Main Road, Merimbula Merimbula Rawlinson Street Auckland Street, Bega Laws Street, Bega Ravenswood Street Prospect Street, Bega High Street, Bega Ridge Street West Street, North Bega Buckajo Road, North Bega Sapphire Street MR7621 Sapphire Berrinbool Drive,		Myrtle Mtn Road			
Prospect Street HW1 Princes Highway, Bega Randolph Street Munn Street, Merimbula Rawlinson Street Auckland Street, Bega Ravenswood Street Prospect Street, Bega High Street, Bega Ridge Street West Street, North Bega Buckajo Road, North Bega Sapphire Street MR7621 Sapphire Berrinbool Drive,		Pambula Beach Road			
Randolph Street Munn Street, Merimbula Rawlinson Street Auckland Street, Bega Ravenswood Street Prospect Street, Bega High Street, Bega Ridge Street West Street, North Bega Buckajo Road, North Bega Sapphire Street MR7621 Sapphire Begra Bega Bega Main Road, Merimbula Bega Buks Street, Bega Buckajo Road, North Bega Bega		Parrabell Street	West Street, Bega	Anderson Street, Bega	
Merimbula Rawlinson Street Auckland Street, Bega Laws Street, Bega Ravenswood Street Prospect Street, Bega High Street, Bega Ridge Street West Street, North Bega Buckajo Road, North Bega Sapphire Street MR7621 Sapphire Berrinbool Drive,		Prospect Street		-	
Ravenswood Street Prospect Street, Bega High Street, Bega Ridge Street West Street, North Bega Buckajo Road, North Bega Sapphire Street MR7621 Sapphire Berrinbool Drive,		Randolph Street		Main Road, Merimbula	
Ridge Street West Street, North Bega Buckajo Road, North Bega Sapphire Street MR7621 Sapphire Berrinbool Drive,		Rawlinson Street	Auckland Street, Bega	Laws Street, Bega	
Bega Sapphire Street MR7621 Sapphire Berrinbool Drive,		Ravenswood Street	Prospect Street, Bega	High Street, Bega	
		Ridge Street	West Street, North Bega		
		Sapphire Street	MR7621 Sapphire Coast Drive, Merimbula	Berrinbool Drive, Merimbula	

Road No.	Road Name	Starting point	Finishing point	Comments/Conditions
	Short Point Road	Cliff Street, Merimbula	Short Point Beach and Caravan Park, Merimbula	
	Showground Road	Barclay Street, Eden	Mitchell Street, Eden	
	Sir William McKell Drive	Pambula Beach Road, Pambula	McPherson Street, Pambula	
	Tarlinton Road	HW1 Princes Highway, Cobargo	Cobargo Road, Cobargo	
	The Fairway	Tura Beach Drive, Tura Beach	Tura Beach Golf Club, Tura Beach	
	Tura Beach Road	MR7621 Sapphire Coast Drive, Tura Beach	The Fairway, Tura Beach	
	Unnamed Road	MR272 Andy Poole Drive, Tathra	Sports Area, Tathra	
	Unnamed Road	MR272 Andy Poole Drive, Tathra	Tathra Beach Car Park, Tathra	
	Unnamed Road	MR7621 Sapphire Coast Drive, Merimbula	Magic Mountain Complex, Merimbula	
	Unnamed Road	Pambula Beach Road, Pambula Beach	Lumen Christi Catholic College, Pambula Beach	
	Unnamed Road	Pambula Beach Road, Pambula Beach	Public Pool and Sporting Grounds, Pambula Beach	
	Unnamed Road	Pambula Beach Road, Pambula Beach	Sapphire Coast Anglican College, Pambula Beach	
	Upper Street	Meringo Street, Bega	HW1 Gipps Street, Bega	
	Wallaga Street	Corunna Road, Bermagui	Young Street, Bermagui	
	Wallaga Street	Young Street, Bermagui	Lamont Street, Bermagui	
	Weecoon Road	Yule Street, Eden	Ice Factory on Wharf, Eden	
	West Street	Bridge Street, Bega	Parrabell Street, Bega	
	West Street	HW1 Princes Highway, North Bega	Ridge Street, North Bega	
	Young Street	Bunga Street, Bermagui	Montague Street, Bermagui	
	Yule Street	Weecoon Road, Eden	Bramble Street, Eden	
		BOMBALA SHIRE O	COUNCIL	
	Bright Street	Mawson Street, Bombala	HW19 Monaro Highway, Bombala	
	Burton Street	Maybe Street, Bombala	Mercy Street, Bombala	
	Campbell Street	MR93 Delegate Road, Delegate	Orr Street, Delegate	

Road No.	Road Name	Starting point	Finishing point	Comments/Conditions
	Caveat Street	Therry Street, Bombala	Mercy Street, Bombala	
	Corrowong Road	MR93 Delegate Road, Delegate	Tingaringi Road, Corrowong	
	Church Street	Stewart Street, Delegate	MR93 Delegate Road, Delegate	
	Chusan Street	Plunkett St, Bombala	Manning Street, Bombala	
93	Delegate Road	HW19 Monaro Highway, Delegate	Corrowong Road, Delegate	
	Dickinson Street	High Street, Bombala	Chusan Street, Bombala	
	Forbes Street	Maybe Street, Bombala	Wellington Street, Bombala	
	High Street	Mort Street, Bombala	HW19 Monaro Highway, Bombala	
	Iris Street	Plunkett St, Bombala	HW19 Monaro Highway, Bombala	
	Jonas Street	Maybe Street, Bombala	State Forest Office's, Bombala	
	Keys Street	Maybe Street, Bombala	Wellington Street, Bombala	
	Mahratta Street	Mort Street, Bombala	Forbes Street, Bombala	
	Manning Street	High Street, Bombala	Iris Street, Bombala	
	Maybe Street	HW19 Monaro Highway, Bombala	Jonas Street, Bombala	
	Mercy Street	Caveat Street, Bombala	Burton Street, Bombala	
	Mort Street	Mahratta Street, Bombala	High Street, Bombala	
	Plunkett Street	High Street, Bombala	Iris Street, Bombala	
	Queen Street	Dickinson Street, Bombala	HW19 Monaro Highway, Bombala	
	Stewart Street	Campbell Street, Delegate	Church Street, Delegate	
	Therry Street	Caveat Street, Bombala	Forbes Street, Bombala	
	Wellington Street	Bright Street, Bombala	Keys Street, Bombala	
		COOMA MONARO	COUNCIL	
	Airport Road	MR7624 Polo Flat Road, Polo Flat	C&C Self Stroage, Polo Flat	
	Amos Street	Massie Street, Cooma	Barrack Street, Cooma	
	Baron Street	Mittagang Road, Cooma	MR7624 Dangelong Road, Cooma	
	Barrack Street	Amos Street, Cooma	Vulcan Street, Cooma	
	Bombala Street	HW19 Sharp Street, Cooma	Massie Street, Cooma	
	Boundary Street	Commisioner Street, Cooma	Cromwell Street, Cooma	

Road No.	Road Name	Starting point	Finishing point	Comments/Conditions
	Bradley Street	HW19 Monaro Highway, Cooma	Short Street, Cooma	
	Carlaminda Road	MR7624 Polo Flat Road, Polo Flat	Middle Flat Road, Cooma	
	Chapman Street	HW19 Monaro Highway, Cooma	Entire Road, Cooma	
	Church Street	HW19 Monaro Highway, Cooma	Maffra Road, Cooma	
	Commissioner Street	Bradley Street, Cooma	Creek Street, Cooma	
	Creek Street	HW4 Snowy Mountains Highway, Cooma	Commissioner Street, Cooma	
	Creek Street	HW4 Snowy Mountains Highway, Cooma	Barrack Street, Cooma	
	Cromwell Street	Soho Street, Cooma	Mawson Street, Cooma	
	Geebung Street	MR7624 Polo Flat Road, Cooma	MR7624 Polo Flat Road, Cooma	
	Hilton Street	HW19 Monaro Highway, Cooma	Railway Street, Cooma	
	Holland Road	MR7624 Polo Flat Road, Polo Flat	Entire Road, Polo Flat	
	Kaiser Street	MR7624 Polo Flat Road, Polo Flat	Holland Road, Polo Flat	
	Lambie Street	Vulcan Street, Cooma	HW4 Snowy Mountains Highway, Cooma	
	Maffra Road	Church Street, Cooma	Snowy River Shire Boundary, Cooma	
	Maffra Road	Snowy River Shire Boundary, Maffra	MR394 Snowy River Way, Maffra	
	Massie Street	Creek Street, Cooma	Baron Street, Cooma	
	Mawson Street	Cromwell Street, Cooma	Cooma Bowling Club, Cooma	
	Mittagang Road	Bradley Street, Cooma	Yallakool Road, Cooma	
	Murray Street	HW19 Monaro Highway, Cooma	Cul-de-sac at Rotary Oval, Cooma	
	Orana Avenue	Mittagang Road, Cooma	Mittagang Road, Cooma	
	Railway Street	Hilton Street, Cooma	Short Street, Cooma	
	Salesyard Road	HW19 Monaro Highway, Cooma	MR7624 Carlaminda Road, Cooma	
	Short Street	Railway Street, Cooma	Baron Street, Cooma	
	Smith Street	Massie Street, Cooma	Bradley Street, Cooma	
	Soho Street	Massie Street, Cooma	Cromwell Street, Cooma	
	Springfield Road	HW19 Monaro Highway, Nimmitabel	MR394 Snowy River Way, Maffra	
	Vale Street	Barrack Street, Cooma	Victoria Street, Cooma	

Road No.	Road Name	Starting point	Finishing point	Comments/Conditions
	Victoria Street	HW19 Monaro Highway, Cooma	Vale Street, Cooma	
	Vulcan Street	Barrack Street, Cooma	Lambie Street, Cooma	
	Yallakool Road	Mittagang Street, Cooma	HW19 Monaro Highway, Cooma	
	Yarrang Street	Mittagang Street, Cooma	Yulin Street, Cooma	
	Yulin Street	Yarrang Street, Cooma	HW19 Monaro Highway, Cooma	
		EUROBODALLA SHIR	E COUNCIL	
	Ainslie Parade	MR7360 George Bass Drive, Tomakin	Red Hill Parade, Tomakin	
	Albert Street	HW1 Princes Highway, Moruya	Evans Street, Moruya	
	Allambee Street	Dilkera Street, Durras	Banyandah Street, Durras	
	Allenby Road	Hector McWilliam Drive, Tuross	Beach Street, Tuross	
	Anderson Avenue	Monash Avenue, Tuross	MR7628 Hector McWilliam Drive, Tuross	
	Annetts Parade	MR7630 George Bass Drive, Mossy Point	Coronation Drive, Mossy Point	Direct route only
	Ballingalla Street	Willcocks Avenue, Narooma	Montague Street, Narooma	
	Banyandah Street	Allambee Street, Durras	Murramarang Resort, Durras	
	Bay Road	Long Beach Road, Long Beach	Fauna Avenue, Long Beach	
	Beach Street	Allenby Road, Tuross	Marlin Street, Tuross	
	Blairs Road	Cullendulla Drive, Long Beach	Sandy Place, Long Beach	
	Braidwood Street	MR51 Kings Highway, Nelligen	Wharf Road, Nelligen	
	Broulee Road	Grant Street, Broulee	MR 7360 George Bass Drive, Broulee	
	Broulee Road	MR 7360 George Bass Drive, Broulee	HW1 Princes Highway, Broulee	
	Calton Road	David Avenue, Batehaven	MR560 Beach Road, Batehaven	
	Campbell Street	Vulcan Street, Moruya	Luck Street, Moruya	
	Cambridge Crescent	Train Street, Broulee	Train Street, Broulee	
	Church Street	Vulcan Street (HW1 Princes Highway), Moruya	Shore Street, Moruya	
	Clyde Street	HW1 Princes Hwy, Batemans Bay	Orient Street, Batemans Bay	

Road No.	Road Name	Starting point	Finishing point	Comments/Conditions
	Cole Crescent	Old Highway, Narooma	Dorothy Drive, Narooma	
	Corkhill Drive	HW1 Princes Highway, Tilba	HW1 Princes Highway, Tilba	
	Coronation Drive	Annetts Parade, Broulee	Grant Street, Broulee	
	Costin Street	HW1 Princes Highway, Narooma	Loader Place, Narooma	
	Craddock Road	Hawkins Road, Tuross	Hector McWilliam Drive, Tuross	
	Craddock Road	Nelson Parade, Tuross	Hector McWilliam Drive, Tuross	
	David Avenue	Peter Crescent, Batehaven	Calton Road, Batehaven	
	Dilkera Street	Durras Drive, Durras	Allambee Street, Durras	
	Dorothy Drive	Cole Crescent, Narooma	Gareth Avenue, Narooma	
	Durras Drive	HW1 Princes Highway, Benandarah	Dilkera Street, Durras	
	Evans Road	Marlin Street, Tuross	Hawkins Road, Tuross	
	Evans Street	Albert Street, Moruya	Murray Street, Moruya	
	Fauna Avenue	Bay Road, Long Beach	Entire Length, Long Beach	
	Foam Street	MR7628 Hector McWilliam Drive, Tuross	Monash Avenue, Tuross	
	Gareth Avenue	Dorothy Drive, Narooma	Gem Crescent, narooma	
	Gem Crescent	Dorothy Drive, Narooma	HW1 Princes Highway, Narooma	
	Glenella Road	MR560 Beach Road, Batehaven	approx 200m to High School Entrance, Batehaven	
	Grenville Avenue	Craddock Road, Tuross	Evans Road, Tuross	
	Grant Street	Coronation Drive, Broulee	Broulee Road, Broulee	
	Hawdon Street	Shore Street, Moruya	Campbell Street, Moruya	
	Hawkins Road	Evans Road, Tuross	Craddock Road, Tuross	
	Hector McWilliam Drive	Allenby Road, Tuross	Craddock Road, Tuross	
	Hood Crescent	Trafalgar Road, Tuross	Jutland Avenue, Tuross	
	Hughes Street	HW1 Princes Highway, Batemans Bay	approx 100m to Prior's Bus Depot, Batemans Bay	
	John Street	MR560 Beach Road, Batehaven	Peter Crescent, Batehaven	
	Jutland Avenue	Hood Crescent, Tuross	Nelson Parade, Tuross	

Road No.	Road Name	Starting point	Finishing point	Comments/Conditions
	Loader Place	Costin Street, Narooma	Morris Street, Narooma	
	Long Beach Road	Northcove Drive, Long Beach	Bay Road, Long Beach	
	Luck Street	Campbell Street, Moruya	Yaragee Road, Moruya	
	Maloneys Drive	Northcove Drive, Maloneys Beach	Entire Length, Maloneys Beach	
	Marine Drive	Riley Street, Narooma	HW1 Princes Highway, Narooma	
	Marlin Street	Beach Street, Tuross	Evans Road, Tuross	
	Monash Avenue	Foam Street, Tuross	Anderson Avenue, Tuross	
	Montague Street	Ballingalla Street, Narooma	HW1 Princes Hwy, Narooma	
	Morris Street	Loader Place, Narooma	Wilcocks Avenue, Narooma	
	Mundarra Way	Peninsular Drive, North Batemans Bay	Entire Length, North Batemans Bay	
	Murray Street	Evans Street, Moruya	Vulcan Street, Moruya	
	Nelson Parade	Jutland Avenue, Tuross	Craddock Road, Tuross	
	Northcove Drive	MR7629 Long Beach Road, Long Beach	Entire Length, Maloneys Beach	
	Old Highway	HW1 Princes Highway, Narooma	Symons Bus Depot, Narooma	
	Orient Street	Clyde Street, Batemans Bay	Beach Road	
	Pacific Street	Annetts Parade, Mossy Point	Annetts Poad, Mossy Point	
	Peninsular Drive	HW1 Princes Highway, North Batemans Bay	Mundarra Way, North Batemans Bay	
	Peter Crescent	John Street, Batehaven	David Avenue, Batehaven	
	Red Hill Parade	Ainslie Parade, Tomakin	Yarralumla Crescent, Tomakin	
	Riley Street	Wilcocks Avenue, Narooma	Marine Drive, Narooma	
	Sandy Place	Blairs Road, Long Beach	Long Beach Road, Long Beach	
	Sheafe Street	Tilba Street, Narooma	Montague Street, Narooma	
	Shore Street	Church Street, Moruya	Hawdon Street, Moruya	
	Surfside Avenue	Annetts Parade, Mossy Point	Annetts Parade, Mossy Point	
	Tilba Street	HW1 Princes Highway, Narooma	Ballingalla Street, Narooma	
	1		1	

Road No.	Road Name	Starting point	Finishing point	Comments/Conditions
	Tomakin Road	MR7630 George Bass Drive, Tomakin	HW1 Princes Highway, Mogo	Left turn from Tomakin Rd to Princes Hwy not permitted - alternate route via Broulee Rd / Princes Hwy intersection
	Trafalgar Road	Hector McWilliam Drive, Tuross	Hood Crescent, Tuross	
	Train Street	MR7630 George Bass Drive, Broulee	Cambridge Crescent, Broulee	
	Vulcan Street	Murray Street, Moruya	Campbell Street, Moruya	
	Wharf Road	Braidwood Street, Nelligen	Entire Length, Nelligen	
	Willcocks Avenue	HW1 Princes Highway, Narooma	Ballingalla Street, Narooma	Right turn from Willcocks Ave to Princes Hwy not permitted - alternate route via Ballingalla St and Montague St
	Yaragee Road	Luck Street, Moruya	300m to Bus Depot, Moruya	
	Yarralumla Crescent	Red Hill Pd, Tomakin	Ainslie Parade, Tomakin	
	G	OULBURN MULWAREE	CITY COUNCIL	
	Addison Street	Auburn Street, Goulburn	MR676 Cowper Street, Goulburn	
	Albert Street	Clifford Street, Goulburn	Kinghorne Street, Goulburn	
	Auburn Street	MR676 Clinton Street, Goulburn	Addison Street, Goulburn	
	Badgerys Lookout Road	Caoura Road, Tallong	Badgerys Lookout Picnic Area, Tallong	
	Bourke Street	Citizen Street, Goulburn	Mundy Street, Goulburn	
	Bradley Street	MR676 Auburn Street, Goulburn	Bourke Street, Goulburn	
	Brayton Street	George Street, Marulan	Station Road, Marulan	
	Bumbulla Road	Highland Parade,Tallong	Memorial Drive, Tallong	
	Bungonia Lookdown Road	Jerrara Road, Bungonia	Bungonia State Recreational Area, Bungonia	
	Campbells Road	Middle Arm Road, Goulbun	Entire Length, Goulburn	
	Caoura Road	MR7636 Wingello Road, Tallong	Badgerys Lookout Road, Tallong	
	Cartwright Street	Verner Street, Goulburn	Montague Street, Goulburn	
	Chatsbury Street	Joshua Street, Goulburn	MR256 Union Street, Goulburn	

Road No.	Road Name	Starting point	Finishing point	Comments/Conditions
	Clifford Street	View Street, Goulburn	Faithfull Street, Goulburn	
	Clinton Street	MR676 Cowper Street, Goulburn	Gilmnore Street, Goulburn	
	Combemere Street	Bourke Street, Goulburn	Coromandel Street, Goulburn	
	Coromandel Street	Combemere Street, Goulburn	Verner Street, Goulburn	
	Dalley Street	MR256 Tarlaga Road, Goulburn	Hampden Street, Goulburn	
	Deccan Street	Clinton Street, Goulburn	MR54 Fitzroy Street, Goulburn	
	Dixon Street	Gilmore Street, Goulburn	View Street, Goulburn	
	Faithfull Street	Cliifford Street, Goulburn	MR54 Goldsmith Street, Goulburn	
	Faithfull Street	Mary Street, Goulburn	Verner Street, Goulburn	
	Forest Siding	MR256 Taralga Road, West Goulburn	Entire Length, West Goulburn	
	Garroorigang Road	Sloane Street, Goulburn	Mazimet Road, Goulburn	
	George Street	HW2 Hume Highway Ramp R/B, Marulan	Brayton Street, Marulan	
	Gilmore Street	Clinton Street, Goulburn	Dixon Street, Goulburn	
	Glencot Road	MR256 Taralga Road, West Goulburn	Entire Length, West Goulburn	
	Goulburn Street	George Street, Marulan	Portland Street, Marulan	
	Grafton Street	Bradley Street, Goulburn	Reynolds Street, Goulburn	
	Hampden Street	Dalley Street, Goulburn	Ross Street, Goulburn	
	Jerrara Road	HW2 Hume Highway, South Marulan	Bungonia Lookdown Road, Bungonia	
	Joshua Street	Kinghorne Street, Goulburn	Chatsbury Street, Goulburn	
	Kinghorne Street	MR54 Fitzroy Street, Goulburn	Joshua Street, Goulburn	
	Kings Way	Mary Street, Goulburn	Princes Avenue, Goulburn	
	Knox Street	Mary Street, Goulburn	Combemere Street, Goulburn	
	Lockyear Street	Sowerby Street, South Goulburn	Entire Length, South Goulburn	
	Long Point Road	MR7636 Wingello Road, Tallong	Long Point picnic Area, Tallong	
	Major Drive	Gilmore Street, Goulburn	Mullen Street, Goulburn	

Road No.	Road Name	Starting point	Finishing point	Comments/Conditions
	Mary Street	MR676 Cowper Street, Goulburn	Coromandel Street, Goulburn	
	Marys Mount Road	MR54 Crookwell Road, Goulburn	Middle Arm Road, Goulburn	
	Mazimet Road	Garroorigang Road, Goulburn	HW2 Hume Highway Roundabout, Goulburn	
	McDermott Drive	Middle Arm Road, Goulburn	Victoria Street, Goulburn	
	Memorial Drive	Highland Parade, Tallong	Bumbulla Road, Tallong	
	Middle Arm Road	MR256 Tarlo Road, Goulburn	Entire Length, Goulburn	
	Montague Street	Aurburn Street, Goulburn	Sloane Street, Goulburn	
	Montague Street	Bopurke Street, Goulburn	Sloane Street, Goulburn	
	Mount Street	Mullen Street, Goulburn	Deccan Street, Goulburn	
	Mullen Street	Major Drive, Goulburn	Mount Street, Goulburn	
	Mullwaree Road	Highland Parade, Tallong	Entire Length, Tallong	
	Mundy Street	Bourke Street, Goulburn	MR676 Cowper Street, Goulburn	
	Newton Street	View Street, Goulburn	MR54 Fitzroy Street, Goulburn	
	Portland Street	George Street, Marulan	Goulburn Street, Marulan	
	Princes Avenue	Kings Way, Goulburn	Knox Street, Goulburn	
	Queen Street	Middle Arm Road, Goulburn	Dalley Street, Goulburn	
	Red Hills Road	HW2 Hume Highway, Marulan	HW2 Hume Highway, Marulan	
	Reynolds Street	Grafton Street, Goulburn	Union Street, Goulburn	
	Ross Street	Hampden Street, Goulburn	MR256 Taralga Road, Goulburn	
	Sloane Street	Bradley Street, Goulburn	Clinton Street, Goulburn	
	Sloane Street	Mundy Street, Goulburn	Garroorigang Road, Goulburn	
	Sowerby Sreet	MR676 Hume Street, South Goulburn	Entire Length, South Goulburn	
	Sterne Street	Reynolds Street, Goulburn	MR676 Lagoon Street, Goulburn	
	Union Street	Reynolds Street, Goulburn	MR676 Sydney Road, Goulburn	
	Verner Street	Clinton Street, Goulburn	Bourke Street, Goulburn	

Road No.	Road Name	Starting point	Finishing point	Comments/Conditions
	Verner Street	MR676 Auburn Street, Goulburn	Cartwright Street, Goulburn	
	Victoria Street	McDermott Drive, Goulburn	Citizen Street, Goulburn	
	View Street	Verner Street, Goulburn	Mount Street, Goulburn	
		KIAMA MUNICIPAL	COUNCIL	
	Austin Avenue	Federal Street, Minnamurra	Rangoon Road, Minnamurra	
	Attunga Avenue	South Kiama Drive, South Kiama	Kalang Road, South Kiama	
	Barney Street	Shoalhaven Street, Kiama	Manning Street, Kiama	
	Barton Drive	Meehan Drive, Kiama Downs	McBrien Drive, Kiama Downs	
	Blowhole Point Loop	Terralong Street, Kiama	Terralong Street, Kiama	
	Boanyo Avenue	Marsden Street, Kiama	Gwynnganna Avenue, Kiama	
	Bonaira Street	Gwynnganna Avenue, Kiama	Taylor Street, Kiama	
	Bonaira Street	Taylor Street, Kiama	Manning Street, Kiama	
	Bong Bong Street	Shoalhaven Street, Kiama	Manning Street, Kiama	
	Bridges Road	Fern Street, Werri Beach	Pacific Avenue, Werri beach	
	Cameron Crescent	Meehan Drive, Kiama Downs	Meehan Drive, Kiama Downs	
	Charles Avenue	Railway Avenue, Minnamurra	Oxley Avenue, Minnamurra	
	Collins Street	Gipps Street, Kiama	Terralong Street, Kiama	
	Eddy Street	Bong Bong Street, Kiama	Noorinan Street, Kiama	
	Eureka Avenue	Charles Avenue, Kiama Downs	North Kiama Drive, Kiama Downs	
	Farmer Street	Shoalhaven Street, Kiama	Taylor Street, Kiama	
	Federal Street	HW1 Princes Highway, Minnamurra	Charles Avenue, Minnamurra	Height restriction under railway bridge 3.4m. Detour via Oxley Avenue.
	Fern Street	MR571 Belinda Street, Gerringong	HW1Princes Highway, Werri Beach	
	Gibraltar Avenue	HW1 Princes Highway, Kiama Downs	Charles Avenue, Kiama Downs	
	Gipps Street	HW1 Princes Highway, Kiama	Collins Street, Kiama	
	Gwynnganna Avenue	Boanyo Avenue, Kiama	Bonaira Street, Kiama	

Road No.	Road Name	Starting point	Finishing point	Comments/Conditions
	Havilah Place	Terralong Street, Kiama	Kiama Sports Complex, Kiama	
	Headlands Drive	MR571 Crooked River Road, Gerroa	Riverleigh Avenue, Gerroa	
	Iluka Crescent	HW1 Princes Highway, Kiama Downs	North Kiama Drive, Kiama Downs	
	Kalang Road	Attunga Avenue, South Kiama	Attunga Avenue, South Kiama	
	Knights Hill Road	MR264 Jamberoo Road, Robertson	Entire Length, Robertson	
	Links Street	Charles Avenue, Minnamurra	Railway Avenue, Minnamurra	
	Manning Street	Terralong Street, Kiama	South Kiama Drive, Kiama	
	Marks Street	South Kiama Drive, Kiama	Wilson Street, Kiama	
	Marsden Street	Wilson Street, Kiama	Boanyo Avenue, Kiama	
	McBrien Drive	Meehan Drive, Kiama Downs	Barton Drive, Kiama Downs	
	Meehan Drive	HW1 Princes Highway, Kiama Downs	Meehan Drive, Kiama Downs	
	Minnamurra Falls Road	MR264 Woodstock Road, Jamberoo	Minnamurra Falls, Jamberoo	
	Moona Avenue	North Kiama Drive, Kiama Downs	Talinga Avenue, Kiama Downs	
	Noorinan Street	Eddy Street, Kiama	Shoalhaven Street, Kiama	
	North Kiama Drive	Charles Avenue, Kiama Downs	Riverside Drive, Kiama Downs	
	North Street	Charles Avenue, Minnamurra	Railway Avenue, Minnamurra	
	Oxley Avenue	HW1 Princes Highway, Kiama Downs	North Kiama Drive, Kiama Downs	
	Pacific Avenue	Bridges Avenue, Werri Beach	Sandy Wha Road, Werri Beach	
	Panama Street	HW1 Princes Highway, Bombo	Riverside Drive, Bombo	
	Railway Avenue	Charles Avenue, Minnamurra	Links Street, Minnamurra	
	Railway Avenue	North Street, Minnamurra	Rangoon Road, Minnamurra	
	Railway Parade	Terralong Street, Kiama	Bong Bong Street, Kiama	
	Rangoon Road	Railway Avenue, Minnamurra	Charles Avenue, Minnamurra	
	Riverleigh Avenue	Headlands Drive, Gerroa	Stafford Street, Gerroa	

Road No.	Road Name	Starting point	Finishing point	Comments/Conditions
	Riverside Drive	Minnamurra River Bridge, Minnamurra	Panama Street, Bombo	
	Saddleback Mountain Road	Manning Street, Kiama	South Kiama Drive, Kiama	
	Sandy Wha Road	Pacific Avenue, Werri Beach	Fern Street, Werri Beach	
	Shoalhaven Street	Terralong Street, Kiama	Kiama High School, Kiama	
	South Kiama Drive	Saddleback Mountain Road, Kiama	HW1 Princes Highway, South Kiama	
	Swamp Road	Minnamurra River, Dunmore	MR264 Jamberro Road, Jerrara	
	Talinga Avenue	North Kiama Drive, Kiama Downs	Moona Avenue, Kiama Downs	
	Taylor Street	Farmer Street, Kiama	Bonaira Street, Kiama	
	Terralong Street	Collins Street, Kiama		
	Kiama Blowhole, Kiama	Height restriction under railway bridge 3.4 metres. Detour via Railway Parade, Kiama		
	Unnamed Road	MR571 Belinda Street, Gerringong	Gerringong Railway Station, Gerringong	
	Unnamed Road	Riverside Drive, Kiama Downs	HW1 Princes Highway Ramps, Kiama Downs	
	Wilson Street	Marks Street, Kiama	Marsden Street, Kiama	
		PALERANG SHIRE	COUNCIL	
	Bungendore Road	HW3 Federal Highway, Bywong	MR7607 Macs Reef Road, Bywong	
	Denley Drive	Weeroona Drive, Wamboin	MR7607 Macs Reef Road, Wamboin	
	Elrington Street	MR51 Lascelles Street, Braidwood	Wilson Street, Braidwood	
	Foxlow Road	MR270 Foxlow Road, Captains Flat	Miners Road, Captains Flat	
	Jerangle Road	Foxlow Road, Captains Flat	Jerangle Road, Captains Flat	
	Gibralter Street	MR268 Tarago Rd Bungendore	Majara Street	
	Majara Street	MR51 kings Hwy Bungendore	Turallo Terrace	
	Norton Road	MR52 Sutton Road, Wamboin	MR7607 Bungendore Road, Wamboin	
	Turallo Terrace	Majara Street	MR268 Tarago Rd Bungendore	
	Weeroona Drive	Norton Road, Wamboin	Denley Drive, Wamboin	
	Wilson Street	Elrington Street, Braidwood	MR51 Wallace Street, Braidwood	

Road No.	Road Name	Starting point	Finishing point	Comments/Conditions
		QUEANBEYAN CITY	COUNCIL	
	Crawford Street	Morrisett Street, Queanbeyan	MR51 Monaro Street, Queanbeyan	
	Lowe Street	MR51 Monaro Street, Queanbeyan	Morrisett Street, Queanbeyan	
	Morrisett Street	Lowe Street, Queanbeyan	Crawford Street, Queanbeyan	
		SHELLHARBOUR CIT	Y COUNCIL	
	Abelia Street	Keross Avenue, Barrack Heights	Cassia Street, Barrack Heights	
	Adam Murray Way	Willinga Road, Flinders	Munmorah Circuit, Flinders	
	Addison Street	King Street, Lake Illawarra	MR522 Shellharbour Road, Lake Illawarra	
	Addison Street	MR522 Shellharbour Road, Shellharbour	Wollongong Street, Shellharbour	
	Adelaide Place	Mary Street, Shellharbour	Wentworth Street, Shellharbour	
	Airport Avenue	HW1 Princes Highway, Albion Park Rail	Boomerang Avenue, Albion Park Rail	
	Alcorn Avenue	Cosgrove Avenue, Flinders	Lakewood Boulevarde, Flinders	
	Ash Avenue	MR262 Tongarra Road, Albion Park Rail	Oak Street, Albion Park Rail	
	Ashburton Drive	Daintree Crescent, Albion Park	Croome Road, Albion Park Rail	
	Badgery Street	MR266 Terry Street, Albion Park	Hughes Drive, Albion Park	
	Bandicoot Drive	Glider Avenue, Shellharbour City Centre	Parma Way, Shellharbour City Centre	
	Banks Drive	Monkhouse Parade, Shell Cove	Southern Cross Boulevarde, Shell Cove	
	Baragoot Road	Brunderee Road, Flinders	Wattle Road, Flinders	
	Barrack Avenue	MR522 Shellharbour Road, Barrack Point	Cliff Avenue, Barrack Point	
	Bass Point Quarry Haul Road	MR522 Shellharbour Road, Shell Cove	Southern Cross Boulevarde, Shell Cove	
	Bass Point Tourist Road	Boollwarroo Parade, Shellharbour	Bass Point, Shellharbour	
	Beaurepaire Avenue	Hendricks Parade, Mount Warrigal	Cuthbert Drive, Mount Warrigal	
	Benaud Crescent	MR522 Shellharbour Road, Warilla	MR611 Lake Entrance Road, Warilla	
	Benson Avenue	College Avenue, Shellharbour City Centre	Wattle Road, Shellharbour City Centre	

Road No.	Road Name	Starting point	Finishing point	Comments/Conditions
	Berringer Way	Baragoot Road, Flinders	Willinga Road, Flinders	
	Beverley Avenue	George Street, Warilla	Veronica Street, Warilla	
	Blackbutt Way	Captain Cook Drive, Barrack Heights	Woodlands Drive, Barrack Heights	
	Boollwarroo Parade	Darley Street, Shellharbour	Bass Point Tourist Road, Shellharbour	
	Booth Street	Queen Street, Warilla	Benaud Crescent, Warilla	
	Bradman Avenue	King Street, Warilla	King Street, Warilla	
	Bridge Avenue	Deakin Street, Oak Flats	Wentworth Street, Oak Flats	
	Brindabella Drive	Shell Cove Boulevarde, Shell Cove	Shell Cove Boulevarde, Shell Cove	
	Brookfield Avenue	William Avenue, Barrack Heights	Ulster Avenue, Barrack Heights	
	Brunderee Road	Wattle Road, Blackbutt	Flinders Primary School, Flinders	
	Burdekin Drive	MR266 Terry Street, Albion Park	Ashburton Drive, Albion Park	
	Burroo Street	Windang Street, Albion Park Rail	Wooroo Street, Albion Park Rail	
	Calderwood Road	HW25 Illawarra Highway, Albion Park	Calderwood Golf Course, Calderwood	
	Captain Cook Drive	MR611 Lake Entrance Road, Barrack Heights	Blackbutt Way, Barrack Heights	
	Carrington Street	Loftus Street, Barrack Heights	Wattle Road, Barrack Heights	
	Cassia Street	Leawarra Avenue, Barrack Heights	Abelia Street, Barrack Heights	
	Central Avenue	Pioneer Drive, Oak Flats	The Boulevarde, Oak Flats	
	Central Road	Lamerton Cescent, Shellharbour City Centre	Yerrowa Road, Shellharbour City Centre	
	Chapman Avenue	Madigan Boulevarde, Mount Warrigal	Landy Drive, Mount Warrigal	
	Church Street	HW25 Illawarra Highway, Albion Park	MR266 Terry Street, Albion Park	
	Cliff Avenue	Cliff Avenue, Barrack Point	Barrack Avenue, Barrack Point	
	Coachwood Drive	Jarrah Way, Albion Park Rail	Jarrah Way, Albion Park Rail	
	College Avenue	MR611 Lake Entrance Road, Shellharbour City Centre	Pioneer Drive, Shellharbour City Centre	
	Commerce Drive	Woolworths Avenue, Warilla	Stephanie Avenue, Warilla	
	Cosgrove Avenue	Alcorn Avenue, Flinders	Garnett Grove, Flinders	

Road No.	Road Name	Starting point	Finishing point	Comments/Conditions
	Creamery Road	HW1 Princes Highway, Albion Park Rail	Burroo Street, Albion Park Rail	
	Crest Road	Sophia Street, Albion Park	Scenic Crescent, Albion Park	
	Croome Road	MR262 Tongarra Road, Albion Park Rail	Ashburton Drive, Albion Park	
	Cuthbert Drive	Landy Drive, Mount Warrigal	Morgan Avenue, Mount Warrigal	
	Cygnet Avenue	College Avenue, Shellharbour City Centre	College Avenue, Shellharbour City Centre	
	Daintree Drive	MR266 Terry Street, Albion Park	Ashburton Drive, Albion Park	
	Danjera Drive	Esperance Drive, Albion Park	Mortlock Drive, Albion Park	
	Daphne Street	Leawarra Avenue, Barrack Heights	Cassia Street, Barrack Heights	
	Darley Street	Sophia Street, Shellharbour	Boollwarroo Parade, Shellharbour	
	David Avenue	Kingston Street, Oak Flats	Leamington Road, Oak Flats	
	Davidson Street	Johnston Street, Warilla	Bradman Avenue, Warilla	
	Deakin Street	The Boulevarde, Oak Flats	Bridge Avenue, Oak Flats	
	Devonshire Crescent	Lake Entrance Road, Oak Flats	Kingston Street, Oak Flats	
	Drysdale Road	Windemere Avenue, Albion Park	Esperance Drive, Albion Park	
	Dyson Road	Peterborough Avenue, Lake Illawarra	Grove Circuit, Lake Illawarra	
	East West Road	HW1 Princes Highway, Oak Flats	Croome Road, Albion Park Rail	
	Elm Street	Ash Avenue, Albion Park Rail	Koda Road, Albion Park Rail	
	Entrance Street	Reddall Parade, Lake Illawarra	Purr Purr Avenue, Lake Illawarra	
	Esperance Drive	Danjera Drive, Albion Park	Ashburton Drive, Albion Park	
	Fields Drive	Ashburton Drive, Albion Park	Burdekin Drive, Albion Park	
	Fisher Street	Hope Street, Oak Flats	David Street, Oak Flats	
	Fuller Drive	Swamp Road, Dunmore	Tennis Courts, Dunmore	
	Garnett Grove	Cosgrove Avenue, Flinders	Lakewood Boulevarde, Flinders	
	Garrard Avenue	Madigan Boulevarde, Mount Warrigal	Landy Drive, Mount Warrigal	

Road No.	Road Name	Starting point	Finishing point	Comments/Conditions
	George Street	MR522 Shellharbour Road, Warilla	Little Lake Circuit, Warilla	
	Gipps Crescent	Phillip Crescent, Barrack Heights	The Kingsway, Barrack Heights	
	Glider Avenue	College Avenue, Shellharbour City Centre	College Avenue, Shellharbour City Centre	
	Gloucester Circuit	Daintree Drive, Albion Park	Daintree Drive, Albion Park	
	Gore Avenue	Monkhouse Parade, Shell Cove	Pickersgill Way, Shell Cove	
	Government Road	MR611 Lake Entrance Road, Oak Flats	The Esplanade, Oak Flats	
	Griffith Street	Central Avenue, Oak Flats	Leamington Road, Oak Flats	
	Grove Circuit	Woolworths Avenue, Warilla	Commerce Drive, Warilla	
	Hamilton Road	HW25 Illawarra Highway, Albion Park	Taylor Road, Albion Park	
	Hayes Avenue	Madigan Boulevarde, Mount Warrigal	Power Avenue, Mount Warrigal	
	Hendricks Parade	MacKenzie Avenue, Mount Warrigal	Landy Drive, Mount Warrigal	
	Hillside Drive	Church Street, Albion Park	Daintree Drive, Albion Park	
	Hope street	Wentworth Street, Oak Flats	Fisher Street, Oak Flats	
	Hughes Drive	MR266 Terry Street, Albion Park	Badgery Street, Albion Park	
	Hunter Street	Captain Cook Drive, Barrack Heights	MR611 Lake Entrance Road, Barrack Heights	
	Iluka Road	Barrack Avenue, Barrack Point	Junction Road, Barrack Point	
	Industrial Road	Central Avenue, Oak Flats	Wooroo Street, Albion Park Rail	
	Irvine Street	The Kingsway, Barrack Heights	Leawarra Avenue, Barrack Heights	
	Jarrah Way	Woollybutt Drive, Albion Park Rail	Coachwood Drive, Albion Park Rail	
	Jason Avenue	MR522 Shellharbour Road, Warilla	Barrack Avenue, Barrack Point	
	Jindabyne Road	Wattle Road, Flinders	Munmorah Circuit, Flinders	
	Johnston Street	Davidson Street, Warilla	Landy Drive, Mount Warrigal	
	Jones Avenue	Garrard Avenue, Mount Warrigal	Morgan Avenue, Mount Warrigal	
	Junction Road	Shellcove Road, Barrack Point	Beach Road, Shellharbour	

Road No.	Road Name	Starting point	Finishing point	Comments/Conditions
	Karoo Street	Burroo Street, Albion Park Rail	Koona Street, Albion Park Rail	
	Keross Avenue	MR522 Shellharbour Road, Barrack Heights	Daphne Street, Barrack Heights	
	Killalea Access Road	Killalea Drive, Shell Cove	Killalea State Recreational Park, Shell Cove	
	Killalea Drive	Killalea Access Road, Shell Cove	Southern Cross Boulevarde, Shell Cove	
	King Street	MR611 Lake Entrance Road, Warilla	Windle Street, Lake Illawarra	
	Kingston Street	Hope Street, Oak Flats	Devonshire Crescent, Oak Flats	
	Koda Road	Elm Street, Albion Park Rail	Woollybutt Drive, Albion Park Rail	
	Kondrads Road	Reddall Parade, Mount Warrigal	Landy Drive, Mount Warrigal	
	Koona Street	Shearwater Boulevarde, Albion Park Rail	Wooroo Street, Albion Park Rail	
	Lagoon Street	MR522 Shellharbour Road, Barrack Point	Jason Avenue, Barrack Point	
	Lake Entrance Road	Government Road, Oak Flats	Devonshire Crescent, Oak Flats	
	Lakewood Boulevarde	MR522 Shellharbour Road, Flinders	Munmorah Circuit, Flinders	
	Lamerton Crescent	College Avenue, Shellharbour City Centre	Benson Avenue, Shellharbour City Centre	
	Landy Drive	MR611 Lake Entrance Road, Mount Warrigal	Cuthbert Drive, Mount Warrigal	
	Lawrence Avenue	MacKenzie Avenue, Mount Warrigal	Madigan Boulevarde, Mount Warrigal	
	Leamington Road	The Boulevarde, Oak Flats	Griffith Street, Oak Flats	
	Leawarra Avenue	MR611 Lake Entrance Road, Warilla	Cassia Street, Barrack Heights	
	Liddell Street	Wattle Road, Shellharbour	Shellharbour Workers Club, Shellharbour	
	Lindesay Street	Loftus Drive, Barrack Heights	O'Connell Street, Barrack Heights	
	Little Lake Circuit	Osborne Parade, Warilla	Osborne Parade, Warilla	
	Loftus Street	Lindesay Street, Barrack Heights	Carrington Street, Barrack Heights	
	MacKenzie Avenue	Reddall Parade, Mount Warrigal	Cuthbert Drive, Mount Warrigal	
	Madigan Boulevarde	MR611 Lake Entrance Road, Mount Warrigal	Reddall Parade, Mount Warrigal	
	Maple Street	Croome Road, Albion Park Rail	Ash Avenue, Albion Park Rail	

Road No.	Road Name	Starting point	Finishing point	Comments/Conditions
	Mary Street	MR522 Shellharbour Road, Shellharbour	Darley Street, Shellharbour	
	McGregor Avenue	Barrack Avenue, Barrack Point	Lagoon Street, Barrack Point	
	Memorial Drive	Minga Avenue, Shellharbour City Centre	College Avenue, Shellharbour City Centre	
	Minga Avenue	MR611 Lake Entrance Road, Shellharbour City Centre	Cygnet Avenue, Shellharbour City Centre	
	Monkhouse Parade	Banks Drive, Shell Cove	Southern Cross Boulevarde, Shell Cove	
	Moore Street	Industrial Road, Oak Flats	Wentworth Street, Oak Flats	
	Morgan Avenue	Landy Drive, Mount Warrigal	Madigan Boulevarde, Mount Warrigal	
	Mortlock Drive	Danjera Drive, Albion Park	Ashburton Drive, Albion Park	
	Munmorah Circuit	Willinga Road, Flinders	Lakewood Boulevarde, Flinders	
	North MacQuarie Road	HW25 Illawarra Highway, Albion Park Rail	Calderwood Road, Calderwood	
	Oak Street	Croome Road, Albion Park Rail	Ash Avenue, Albion Park Rail	
	Ocean Beach Drive	Parklands Drive, Blackbutt	MR522 Shellharbour Road, Blackbutt	
	Ocean Street	Reddall Parade, Lake Illawarra	Purr Purr Avenue, Lake Illawarra	
	O'Connell Street	Lindesay Street, Barrack Heights	Captain Cook Drive, Barrack Heights	
	O'Neill Street	King Street, Warilla	Benaud Crescent, Warilla	
	Osborne Parade	Purr Purr Avenue, Lake Illawarra	Little Lake Circuit, Warilla	
	Parklands Drive	Wattle Road, Blackbutt	Ocean Beach Drive, Blackbutt	
	Parma Way	Glider Avenue, Shellharbour City Centre	Glider Avenue, Shellharbour City Centre	
	Peterborough Avenue	Windang Street, Lake Illawarra	Dyson Road, Lake Illawarra	
	Phillip Crescent	Captain Cook Drive, Barrack Heights	Gipps Crescent, Barrack Heights	
	Pickersgill Way	Reynolds Ridge, Shell Cove	Gore Avenue, Shell Cove	
	Pioneer Drive	Moore Street, Oak Flats	Brunderee Road, Blackbutt	

Road No.	Road Name	Starting point	Finishing point	Comments/Conditions
	Pollock Crescent	HW25 Illawarra Highway, Albion Park	HW25 Illawarra Highway, Albion Park	
	Power Drive	Madigan Boulevarde, Mount Warrigal	Hayes Avenue, Mount Warrigal	
	Purr Purr Avenue	Stanley Street, Lake Illawarra	Osborne Parade, Lake Illawarra	
	Queen Street	MR522 Shellharbour Road, Warilla	King Street, Warilla	
	Reddall Parade	Madigan Boulevarde, Mount Warrigal	MR522 Shellharbour Road, Lake Illawarra	
	Reddall Parade	MR522 Shellharbour Road, Lake Illawarra	Entrance Street, Lake Illawarra	
	Reynolds Ridge	Monkhouse Parade, Shell Cove	Pickersgill Way, Shell Cove	
	Riverside Drive	HW1 Princes Highway, Dunmore	Minnamurra River Bridge, Dunmore	
	Russell Street	MR266 Terry Street, Albion Park	HW25 Illawarra Highway, Albion Park	
	Sammat Avenue	Keross Avenue, Barrack Heights	Blackbutt Way, Barrack Heights	
	Scenic Crescent	Crest Road, Albion Park	Crest Road, Albion Park	
	Shearwater Boulevarde	Koona Street, Albion Park Rail	Spoonbill Place, Albion Park Rail	
	Shell Cove Boulevarde	MR522 Shellharbour Road, Shell Cove	Brindabella Drive, Shell Cove	
	Shellcove Road	Cliff Avenue, Barrack Point	Junction Road, Barrack Point	
	Simpson Parade	MR266 Terry Street, Albion Park	Hillside Drive, Albion Park	
	Sophia Street	Church Street, Albion Park	Crest Road, Albion Park	
	Sophia Street	Darley Street, Shellharbour	Towns Street, Shellharbour	
	Southern Cross Boulevarde	Shell Cove Boulevarde, Shell Cove	Bass Point Quarry Haul Road, Shell Cove	
	Spotted Gum Road	Jarrah Way, Albion Park Rail	Woollybutt Drive, Albion Park Rail	
	Stanley Street	Reddall Parade, Lake Illawarra	Addison Street, Lake Illawarra	
	Station Road	HW1 Princes Highway, Albion Park Rail	MR262 Tongarra Road, Albion Park Rail	
	Stephanie Avenue	Veronica Street, Warilla	George Street, Warilla	
	Storey Street	Central Avenue, Oak Flats	Moore Street, Oak Flats	
	Swamp Road	HW1 Princes Highway, Dunmore	Minnamurra River, Dunmore	
	Taylor Road	Calderwood Road, Albion Park	HW25 Illawarra Highway, Albion Park	

Road No.	Road Name	Starting point	Finishing point	Comments/Conditions
	Terry Avenue	George Street, Warilla	MR522 Shellharbour Road, Warilla	
	The Boulevarde	Government Road, Oak Flats	Central Avenue, Oak Flats	
	The Esplanade	Government Road, Oak Flats	Madigan Boulevarde, Mount Warrigal	
	The Kingsway	MR611 Lake Entrance Road, Barrack Heights	Irvine Street, Barrack Heights	
	Ti Tree Avenue	MR262 Tongarra Road, Albion Park Rail	Maple Street, Albion Park Rail	
	Timbs Road	Government Road, Oak Flats	The Boulevarde, Oak Flats	
	Towns Street	Sophia Street, Shellharbour	Wollongong Street, Shellharbour	
	Trumper Street	Reddall Parade, Warilla	Bradman Avenue, Warilla	
	Tuan Street	Glider Avenue, Shellharbour City Centre	Pioneer Drive, Shellharbour City Centre	
	Ulster Avenue	Brookfield Avenue, Barrack Heights	Leawarra Avenue, Barrack Heights	
	Unnamed Road	Bass Point Quarry Road, Shell Cove	Shellharbour Golf Club, Shell Cove	
	Unnamed Road	Croome Road, Albion Park	Croome Road, Albion Park	Around Croome Regional Sporting Complex
	Unnamed Road	Jason Avenue, Barrack Point	Warilla Bowling Club, Barrack Point	
	Unnamed Road	Pioneer Drive, Oak Flats	Oak Flats Railway Station, Oak Flats	
	Veronica Street	MR522 Shellharbour Road, Warilla	Stephanie Avenue, Warilla	
	View Street	Reddall Parade, Lake Illawarra	Purr Purr Avenue, Lake Illawarra	
	Wallaroo Drive	Glider Avenue, Shellharbour City Centre	Wattle Road, Shellharbour City Centre	
	Wattle Road	MR522 Shellharbour Road, Shellharbour	MR611 Lake Entrance Road	
	Wentworth Street	Towns Street, Shellharbour	Darley Street, Shellharbour	
	Wentworth Street	Bridge Avenue, Oak Flats	Leamington Road, Oak Flats	
	William Avenue	MR522 Shellharbour Road, Warilla	Leawarra Avenue, Barrack Heights	
	Willinga Road	Berringer Way, Flinders	Munmorah Circuit, Flinders	
	Windang Street	Reddall Parade, Lake Illawarra	Peterborough Avenue, Lake Illawarra	

Road No.	Road Name	Starting point	Finishing point	Comments/Conditions
	Windang Street	Burroo Street, Albion Park Rail	Koona Street, Albion Park Rail	
	Windemere Avenue	Ashburton Drive, Albion Park	Drysdale Road, Albion Park	
	Windle Street	Reddall Parade, Lake Illawarra	King Street, Lake Illawarra	
	Wollongong Street	Beach Road, Shellharbour	Addison Street, Shellharbour	
	Woodford Avenue	MR522 Shellharbour Road, Warilla	Stephanie Avenue, Warilla	
	Woodlands Drive	Blackbutt Way, Barrack Heights	MR522 Shellharbour Road, Barrack Heights	
	Woollybutt Drive	HW1 Princes Highway, Albion Park Rail	East West Road, Albion Park Rail	
	Woolworths Avenue	MR522 Shellharbour Road, Warilla	Veronica Street, Warilla	
	Wooroo Street	Burroo Street, Albion Park Rail	Koona Street, Albion Park Rail	
	Yellow Rock Road	HW25 Illawarra Highway, Albion Park Rail	Entire Length, Yellow Rock	
	Yerrowa Road	MR611 Lake Entrance Road, Shellharbour City Centre	Central Road, Shellharbour City Centre	
		SHOALHAVEN CITY	COUNCIL	
	Adelaide Street	Greenwell Point Road, Greenwell Point	West Street, Greenwell Point	
	Albany Lane	Clarence Street, Berry	Albany Street, Berry	
	Albany Street	Station Street, Berry	Victoria Street, Berry	
	Alexandria Street	Queen Street, Berry	Station Street, Berry	
	Anemone Avenue	Cyrus Street, Hyams Beach	Tulip Street, Hyams Beach	
	Anson Street	Loralyn Avenue, Sanctuary Point	MR7631 Island Point Road, Sanctuary Point	
	Arthur Street	Isa Road, Worrigee	Asteria Street, Worrigee	
	Asteria Street	Arthur Street, Worrigee	Isa Road, Worrigee	
	Avocet Street	Murre Street, Sussex Inlet	Sussex Inlet Road, Sussex Inlet	
	Basin View Parade	Elanora Avenue, Basin View	Tallyan Point Road, Basin View	
	Bawley Point Road	HW1 Princes Highway, Termeil	Murramarang Road, Bawley Point	
	Beach Street	Elizabeth Drive, Vincentia	The Wool Road, Vincentia	
	Beach Street	Jervis Street, Huskisson	Tapalla Avenue, Huskisson	Park

Road No.	Road Name	Starting point	Finishing point	Comments/Conditions
	Beachway Avenue	Silver Sands Drive, Berrara	Berrara Road, Berrara	
	Beinda Street	HW1 Princes Highway, Bomaderry	Bolong Road, Bomaderry	
	Bendalong Road	HW1 Princes Highway, Bendalong	Nerringilah Road, Bendalong	
	Berrara Road	Beachway Avenue, Berrara	Pope Avenue, Berrara	
	Berry Street	North Street, Nowra	Albatross Road, Nowra	
	Bess Street	Minerva Avenue, Vincentia	Caroline Street, Vincentia	
	Beths Street	Hunt Street, Old Erowal Bay	Prentice Avenue, Old Erowal Bay	
	Black Swan Way	Carlton Crescent, Culburra	Greenbank Grove, Culburra	
	Blackburn Road	Kings Point Drive, Ulladulla	Roadcoach Bus Depot, Ulladulla	
	Boatharbour Drive	Government Road, Sussex Inlet	Wayfarer Drive, Sussex Inlet	
	Booderee Avenue	MR7634 Jervis Bay Road, Erowal Bay	Cyrus Street, Hyams Beach	
	Bridge Road	HW1 Princes Highway, Bomaderry	North Street, Nowra	
	Browns Mountain Road	Illaroo Road, North Nowra	Property 'Willandra', North Nowra	
	Browns Road	HW1 Princes Highway, South Nowra	Mumbulla Street, South Nowra	
	BTU Road	HW1 Princes Highway, South Nowra	Albatross Road, Nowra Hill	
	Burrill Street	Keppel Street, Huskisson	Elizabeth Drive, Huskisson	
	Callala Bay Road	Coonemia Road, Callala Bay	Lackersteen Street, Callala Bay	
	Callala Beach Road	Emmett Street, Callala Beach	Quay Road, Callala Beach	
	Cambewarra Road	HW1 Princes Highway, Bomaderry	Railway Street, Bomaderry	
	Camden Street	Deering Street, Ulladulla	Green Street, Ulladulla	
	Cammaray Drive	Loralyn Avenue, Sanctuary Point	Claylands Drive, Santuary Point	
	Cammaray Drive	Claylands Drive, Sanctuary Point	Anson Street, Sanctuary Point	
	Caravan Park Access	HW1 Princes Highway, Ulladulla	Tabourie Lake Caravan Park, Tabourie Lake	
	Carlton Crescent	The Lake Circuit, Culburra	Black Swan Way, Culburra	

Road No.	Road Name	Starting point	Finishing point	Comments/Conditions
	Caroline Street	Bess Street, Vincentia	Elizabeth Drive, Vincentia	
	Cater Crescent	Sussex Inlet Road, Sussex Inlet	Sussex Inlet Road, Sussex Inlet	
	Cavanaghs Lane	Filter Road, West Nowra	Depot Road, West Nowra	
	Centaur Avenue	Pelican Street, Sanctuary Point	Idlewild Avenue, Sanctuary Point	
	Church Street	Greenwell Point Road, Greenwell Point	Adelaide Street, Greenwell Point	
	Church Street	Thomas Street, Milton	Milton Public School, Milton	
	Clarence Street	Victoria Street, Berry	Albany Lane, Berry	
	Claylands Drive	Cammaray Drive, Sanctuary Point	Cammaray Drive, Sanstaury Point	
	Clifton Street	Macleans Point Road, Sanctuary Point	Greville Avenue, Sanctuary Point	
	Clipper Road	Park Road, Nowra	Kalander Street, Nowra	
	Collier Drive	The Springs Road, Cudmirrah	Myrniong Grove, Cudmirrah	
	Collingwood Street	Tallyan Point Road, Basin View	Basin View Parade, Basin View	
	Concorde Way	Meroo Rd Bomaderry	Entire Length	
	Coolangatta Road	Wharf Road, Berry	Berry Sport & Recreation Centre, Berry	
	Coonemia Road	MR7632 Culburra Road, Culburra	Forest Road, Callala Bay	
	Corks Lane	HW1 Princes Highway, Milton	St Mary's Primary School, Milton	
	Cumberland Avenue	Flinders Road, South Nowra	Investigator Street, South Nowra	
	Cyrus Street	Booderee Avenue, Hyams Beach	Anemone Avenue, Hyams Beach	
	Dacres Street	Murray Street, Vincentia	Lanyon Road, Vincentia	
	Deane Street	MR7631 The Wool Road, St Georges Basin	St Georges Road, St Georges Basin	
	Deering Street	HW1 Princes Highway, Ulladulla	Camden Street, Ulladulla	
	Dent Street	Tomerong Street, Huskisson	Lady Denman Museum, Huskisson	
	Depot Road	Yalwal Road, West Nowra	Cavanaghs Lane, West Nowra	
	Douglas Street	East Street, Nowra	Journal Street, Nowra	
	Douglas Street	West Street, Nowra	Kinghorne Street, Nowra	

Road No.	Road Name	Starting point	Finishing point	Comments/Conditions
	Eastborne Avenue	Penguin Head Road, Culburra	Mona Street, Culburra	
	Edward Wollston Road	MR293 Bolong Road, Coolangatta	Coolangatta Estate, Coolangatta	
	Elanora Parade	Waters Edge Avenue, Basin View	Basin View Parade, Basin View	
	Elizabeth Drive	Burrill Street, Vincentia	Frederick Street, Vincentia	
	Emmett Street	Lackersteen Street, Callala Beach	Callala Beach Road, Callala Beach	
	Ernest Street	Kinghorne Street, Nowra	McDonald Avenue, Nowra	
	Erowal Bay Road	MR7634 Jervis Bay Road, Erowal Bay	Naval Parade, Erowal Bay	
	Fairfax Road	Knoll Parade, Woollamia	MR312 Jervis Bay Road, Woollamia	
	Fairway Drive	Illaroo Road, North Nowra	Greys Beach Pubic Reserve, North Nowra	
	Ferry Lane	Terara Road, Nowra	Riverview Road, Nowra	
	Filter Road	Yalwal Road, West Nowra	Cavanaghs Lane, West Nowra	
	Fitzpatrick Street	Macgibbon Parade, Old Erowal Bay	Beths Street, Old Erowal Bay	
	Flinders Road	HW1 Princes Highway, South Nowra	MR92 Albatross Road, South Nowra	
	Forest Drive	Northwood Drive, Merry Beach	Merry Beach Road, Merry Beach	
	Forest Road	Coonemia Road, Callala Bay	HW1 Princes Highway, South Nowra	Left turn to Princes Hwy only until upgrade of intersection including turn facilities are provided.
	Frederick Street	Elizabeth Drive, Vincentia	Elizabeth Drive, Vincentia	
	Frederick Street	Macleans Point Road, Sanctuary Point	Sanctuary Point Road, Sanctuary Point	
	Glanville Road	Thomson Street, Sussex Inlet	Iverison Road, Sussex Inlet	
	Glanville Road	Lakehaven Drive, Sussex Inlet	Iverison Road, Sussex Inlet	
	Government Road	Sussex Inlet Road, Sussex Inlet	Boatharbour Drive, Sussex Inlet	
	Grand View Street	MR7634 Naval Parade, Erowal Bay	Kallaroo Road, Erowal Bay	
	Grange Road	Hawken Road, St Georges Basin	MR7631 The Wool Road, St Georges Basin	
	Green Street	Camden Street, Ulladulla	St Vincent Street, Ulladulla	
	i .	i .		i .

Road No.	Road Name	Starting point	Finishing point	Comments/Conditions
	Greenbank Grove	Black Swan Way, Culburra	Culburra Road, Culburra	
	Greens Road	Greenwell Point Road, Greenwell Point	Greenwell Point Bowling Club, Greenwell Point	
	Greenwell Point Road	MR7632 Pyree Lane, Pyree	Adelaide Street, Greenwell Point	
	Greville Avenue	Milson Street, Sanctuary Point	Sanctuary Point Road, Sanctuary Point	
	Hawke Street	Owen Street, Huskisson	Keppel Street, Huskisson	
	Hawken Road	HW1 Princes Highway, Tomerong	Grange Road, Tomerong	
	Hawthorn Avenue	Pleasant Way, Bomaderry	Riverview Road, Bomaderry	
	Hillcrest Avenue	HW1 Princes Highway, South Nowra	Old Southern Road, South Nowra	
	Hockey Street	McKay Street, Nowra	Park Road, Nowra	
	Hoffman Drive	The Springs Road, Swanhaven	Lake Drive, Swanhaven	
	Holloway Road	Hillcrest Avenue, South Nowra	Park Road, Nowra	
	Hughes Road	Illaroo Road, Burrier	'Illaroo', Burrier	
	Hunt Street	Merine Street, Old Erowal Bay	Beths Street, Old Erowal Bay	
	Huskisson Road	MR312 Jervis Bay Road, Huskisson	Tomerong Street, Huskisson	
	Hyam Road	Tulip Street, Hyams Beach	Cyrus Street, Hyams Beach	
	Hyam Street	Bridge Road, Nowra	Shoalhaven Street, Nowra	
	Idlewild Avenue	Clifton Street, Sanctuary Point	Kingsford-Smith Crescent, Sanctuary Point	
	Illaroo Road	HW1 Princes Highway, Bomaderry	Hughes Road, North Nowra	
	Island Point Rd	HW1 Princes Hwy	Gumden Lane, St Georges Basin	
	Investigator Street	Cumberland Avenue, South Nowra	Norfolk Avenue, South Nowra	
	Isa Road	Old Southern Road, Worrigee	Arthur Street, Worrigee	
	Iverison Road	Sussex Inlet Road, Sussex Inlet	Glanville Road, Sussex Inlet	
	Jean Street	Kerry Street, Sanctuary Point	The Park Drive, Sanctuary Point	
	Jervis Street	Burrill Street, Huskisson	Beach Street, Huskisson	

Road No.	Road Name	Starting point	Finishing point	Comments/Conditions
	Jervis Street	Lambs Crescent, Vincentia	Elizabeth Drive, Vincentia	
	Jervis Street	Journal Street, Nowra	Lyrebird Park, Nowra	
	John Purcell Way	Hillcrest Avenue, South Nowra	Park Road, Nowra	
	John Street	MR7631 The Wool Road, Basin View	Waters Edge Avenue, Basin View	
	Journal Street	Plunkett Street, Nowra	St Anns Street, Nowra	
	Junction Street	Kinghorne Street, Nowra	Scenic Drive, Nowra	
	Kalandar Street	HW1 Princes Highway, Nowra	MR7632 Greenwell Point Road	
	Kallaroo Road	Grand View Street, Erowal Bay	Naval Parade, Erowal Bay	
	Kells Road	HW1 Princes Highway, Tomerong	Suffolk Road, Tomerong	
	Keppel Street	Hawke Street, Huskisson	Burrill Street, Huskisson	
	Kerry Street	The Wool Lane, Sanctuary Point	Clifton Street, Sanctuary Point	
	King George Street	Naval Parade, Erowal Bay	Grand View Street, Erowal Bay	
	King George Street	Parkes Crescent, Callala Beach	Callala Beach Road, Callala Beach	
	Kinghorne Street	North Street, Nowra	HW1 Princes Highway, South Nowra	
	Kings Point Drive	HW1 Princes Highway, Ulladulla	Blackburn Road, Ulladulla	
	Kingsford-Smith Crescent	Paradise Beach Road, Sanctuary Point	Warrego Drive, Sanctuary Point	
	Knoll Parade	Woollamia Road, Woollamia	Fairfax Road, Woollamia	
	Koloona Drive	Illaroo Road, North Nowra	Camp Kooona & Watersleigh function facilities, North Nowra	
	Lackersteen Street	Callala Bay Road, Callala Bay	Emmett Street, Callala Beach	
	Lake Drive	Hoffman Drive, Swanhaven	Yaroma Avenue, Swanhaven	
	Lakehaven Drive	Glanville Road, Sussex Inlet	Wayfarer Drive, Sussex Inlet	
	Lambs Crescent	Plantation Point Parade, Vincentia	Jervis Street, Vincentia	
	Lanyon Road	Dacres Street, Vincentia	Waldegrave Crescent, Vincentia	
	Lawson Way	Kerry Street, Sanctuary Point	Cammaray Drive, Sanctuary Point	

Road No.	Road Name	Starting point	Finishing point	Comments/Conditions
	Leumeah Street	Macleans Point Road, Sanctuary Point	Sanctuary Point Road, Sanctuary Point	
	Lyons Road	River Road, Sussex Inlet	Sussex Road, Sussex Inlet	
	MacGibbon Parade	MR7631 The Wool Road, Old Erowal Bay	Prentice Avenue, Old Erowal Bay	
	Macleans Point Road	Loralyn Avenue, Sanctuary Point	Greville Avenue, Sanctuary Point	
	Main Road	MR261 Moss Vale Road, Cambewarra	Tipitallee Road, Cambewarra	
	Mathie Street	Tallyan Point Road, Basin View	Basin View Parade, Basin View	
	McArthur Drive	MR312 Jervis Bay Road, Woollamia	MR312 Jervis Bay Road, Woollamia	
	McDonald Avenue	MR92 Albatross Road, Nowra	Maclean Street, Nowra	
	McKay Street	Kalandar Street, Nowra	Hockey Street, Nowra	
	Maclean Street	MR92 Albatross Road, Nowra	McDonald Avenue, Nowra	
	McMahons Road	Illaroo Road, North Nowra	Pitt Street, North Nowra	
	Meriton Street	Island Point Road, Sanctuary Point	Loralyn Avenue, Sanctuary Point	
	Meroo Road	HW1 Princes Highway, Bomaderry	Cambewarra Road, Bomaderry	
	Meroo Street	Cambewarra Road, Bomaderry	MR293 Bolong Road, Bomaderry	
	Merine Street	MR7631 The Wool Road, Old Erowal Bay	Hunt Street, Old Erowal Bay	
	Merry Beach Road	Murramarang Road, Merry Beach	Pretty Beach Road, Merry Beach	
	Millbank Road	Terara Road, Terara	MR7632 Greenwell Point Road, Worrigee	
	Minerva Avenue	Murray Street, Vincentia	Elizabeth Drive, Vincentia	
	Milson Street	Walmer Avenue, Sanctuary Point	Greville Avenue, Sanctuary Point	
	Mona Street	Eastborne Avenue, Culburra	The Lake Circuit, culburra	
	Moss Street	Kinghorne Street, Nowra	Terara Road, Nowra	
	Mumbulla Street	Browns Road, South Nowra	Hillcrest Avenue, South Nowra	
	Murramarang Road	Bawley Point Road, Bawley Point	Merry Beach Road, Merry Beach	
	Murray Street	Frederick Street, Vincentia	Minerva Avenue, Vincentia	

Road No.	Road Name	Starting point	Finishing point	Comments/Conditions
	Murre Street	Sussex Inlet Road, Sussex Inlet	Avocet Street, Sussex Inlet	
	Myrniong Grove	Collier Drive, Berrara	Silver Sands Drive, Berrara	
	Naval Parade	Erowal Bay Road, Erowal Bay	Grand View Street, Erowal Bay	
	Nerringilah Road	Bendalong Road, Bendalong	Nerringilah Eco Centre, Bendalong	
	Norfolk Avenue	Investigator Street, South Nowra	Flinders Road, South Nowra	
	North Street	Kinghorne Street, Nowra	Scenic Drive, Nowra	
	Northwood Drive	Pretty Beach Road, Merry Beach	Forest Drive, Merry Beach	
	Old Southern Road	Quinns Lane, South Nowra	MR7632 Greenwell Point Road, Worrigee	
	Orama Crescent	Orontes Avenue, Orient Point	Orsova Parade, Orient Point	
	Orontes Street	Otranto Avenue, Orient Point	Orama Crescent, Orient Point	
	Orsova Parade	Orama Crescent, Orient Point	Osterley Avenue, Orient Point	
	Osborne Street	Hyam Street, Nowra	St Anns Street, Nowra	
	Osterley Avenue	Orsova Parade, Orient Point	Otranto Avenue, Orient Point	
	Otranto Avenue	Osterley Avenue, Orient Point	Orontes Street, Orient Point	
	Owen Street	Park Street, Huskisson	Hawke Street, Huskisson	
	Page Avenue	Illaroo Road, North Nowra	Pitt Street, North Nowra	
	Panorama Road	Shortcut Road, St Georges Basin	Playing Fields, St Georges Basin	
	Park Road	Hockey Street, Worrigee	Clipper Road, Worrigee	
	Park Row	Prince Edward Avenue, Culburra	Orsova Parade, Orient Point	
	Park Street	Tomerong Street, Huskisson	Owen Street, Huskisson	
	Parkes Crescent	Quay Road, Callala Beach	King George Street, Callala Beach	
	Pelican Street	Idlewild Avenue, Sanctuary Point	Centaur Avenue, Sanctuary Point	
	Penguin Head Road	Prince Edward Avenue	Penguin Hd. (Entire Length)	
	Pine Forest Road	Hawken Road, Tomerong	MR312 Jervis Bay Road, Huskisson	

Road No.	Road Name	Starting point	Finishing point	Comments/Conditions
	Pitt Street	Illaroo Road, North Nowra	McMahons Road, North Nowra	
	Plantation Point Parade	Elizabeth Drive, Vincentia	Lambs Crescent, Vincentia	
	Pleasant Way	HW1 Princes Highway, Bomaderry	Hawthorn Avenue, Bomaderry	
	Plunkett Street	Journal Street, Nowra	West Street Oval, Nowra	
	Pope Avenue	Berrara Road, Berrara	Collier Drive, Berrara	
	Prentice Avenue	Beths Street, Old Erowal Bay	Macgibbon Parade, Old Erowal Bay	
	Pretty Beach Road	Merry Beach Road, Merry Beach	Northwood Drive, Merry Beach	
	Prince Alfred Street	Queen Street, Berry	Wharf Road, Berry	
	Prince Edward Avenue	Culburra Road, Culburra	Park Row, Culburra	
	Quay Road	Callala Beach Road, Callala Beach	Parkes Crescent, Callala Beach	
	Queen Street	HW1 Princes Highway, Berry	entire length, Berry	
	Quinns Lane	HW1 Princes Highway, South Nowra	Old Southern Road, South Nowra	
	Railway Street	Cambewarra Road, Bomaderry	MR293 Bolong Road, Bomaderry	
	Regmoore Close	Strathstone Street, Culburra	Culburra Coaches Depot, Culburra	
	River Road	Suncrest Avenue, Sussex Inlet	Lyons Road, Sussex Inlet	
	Riverview Road	Hawthorn Avenue, Nowra	Ferry Lane, Nowra	
	Rock Hill Road	McMahons Road, North Nowra	Camping Reserve, North Nowra	
	Rugby Road	Flinders Road, South Nowra	Shoalhaven Rugby Park, South Nowra	
	Salisbury Drive	St Anns Street, Nowra	Tarraba Crescent, Nowra	
	Sanctuary Point Road	Greville Avenue, Sanctuary Point	Sanctuary Point Road North, Sanctuary Point	
	Saumarez Street	Elizabeth Drive, Vincentia	Minerva Avenue, Vincentia	
	St Anns Street	Osborne Street, Nowra	Kinghorne Street, Nowra	
	St Anns Street	East Street, Nowra	Salisbury Drive, Nowra	
	St Georges Road	Deane Street, St Georges Basin	Island Point Road, St Georges Basin	
	St Vincent Street	Deering Street, Ulladulla	HW1 Princes Highway, Ulladulla	

Road No.	Road Name	Starting point	Finishing point	Comments/Conditions
	Scenic Drive	Bridge Road, Nowra	Nowra Showground, Nowra	
	Schofields Lane	Kinghorne Street, Nowra	Stewart Place, Nowra	
	Second Avenue	Naval Parade, Erowal Bay	Grand View Street, Erowal Bay	
	Shoalhaven Street	Scenic Drive, Nowra	Douglas Street, Nowra	
	Shortcut Road	MR7631 The Wool Road, St Georges Basin	Panorama Road, St Georges Basin	
	Silver Sands Drive	Myrniong Grove, Berrara	Beachway Avenue, Berrara	
	South Street	Camden Street, Ulladulla	St Vincent Street, Ulladulla	
	Station Road	Prince Alfred Street, Berry	Albany Street, Berry	
	Stewart Place	Schofields Lane, Nowra	Worrigee Street, Nowra	
	Strathstone Street	Culburra Road, Culburra	Regmore Close, Culburra	
	Suncrest Avenue	River Road, Sussex Inlet	River Road, Sussex Inlet	
	Sussex Road	Lyons Road, Sussex Inlet	Iverison Road, Sussex Inlet	
	Sydney Street	Tomerong Street, Huskisson	Owen Street, Huskisson	
	Tallyan Point Road	MR7631 The Wool Road, Basin View	Basin View Parade, Basin View	
	Tarraba Crescent	Salisbury Drive, Nowra	MR7632 Greenwell Point Road, Worrigee	
	Terara Road	Moss Street, Nowra	Millbank Road, Terara	
	Tharwa Road	Elizabeth Drive, Vincentia	Dacres Street, Vincentia	
	The Basin Road	Island Point Road, St Georges Basin	MR7631 The Wool Road, St Georges Basin	
	The Lake Circuit	Mona Street, Culburra	Penguin Head Road, Culburra	
	The Lake Circuit	Penguin Head Road, Culburra	Carlton Crescent, Culburra	
	The Park Drive	Jean Street, St Georges Basin	Larmer Avenue, St Georges Basin	
	The Springs Road	MR7633 Sussex Inlet Road, Sussex Inlet	Collier Drive, Sussex Inlet	
	The Wool Lane	Loralyn Avenue, Sanctuary Point	Cammaray Drive, Sanctuary Point	
	The Wool Road	Gumden Lane, St Georges Basin	Larmer Avenue Sanctuary Point	
	The Wool Road	Sanctuary Point Road North, Old Erowal Bay	Elizabeth Drive, Vincentia	

Road No.	Road Name	Starting point	Finishing point	Comments/Conditions
	Thomas Street	HW1 Princes Highway, Milton	Church Street, Milton	
	Thomson Street	The Springs Road, Sussex Inlet	Glanville Road, Sussex Inlet	
	Tipitallee Road	Illaroo Road, North Nowra	Main Road, Cambewarra	
	Tomerong Street	Huskisson Road, Huskisson	Sydney Street, Huskisson	
	Tulip Street	Anemone Avenue, Hyams Beach	Hyam Road, Hyams Beach	
	Victa Way	Meroo Road, Bomaderry	Fuel Depot, Bomaderry	
	Victoria Street	Prince Alfred Street, Berry	HW1 Princes Highway, Berry	
	Waldegrave Crescent	Murray Street, Vincentia	Saumarez Street, Vincentia	
	Wallace Street	Jervis Street, Nowra	St Anns Street, Nowra	
	Warrego Drive	Kingsford-Smith Crescent, Sanctuary Point	Sanctuary Point Road, Sanctuary Point	
	Waterpark Road	Tallyan Point Road, Basin View	Basin View Parade, Basin View	
	Waters Edge Avenue	John Street, Basin View	Elanora Parade, Basin View	
	Watt Street	Park Street, Huskisson	Sydney Street, Huskisson	
	Wayfarer Drive	Lakehaven Drive, Sussex Inlet	Boatharbour Drive, Sussex Inlet	
	West Cambewarra Road	Illaroo Road, North Nowra	Bernie Regan Sports Field, North Nowra	
	West Street	Greenwell Point Road, Greenwell Point	Adelaide Street, Greenwell Point	
	West Street	North Street, Nowra	Douglas Street, Nowra	
	Wharf Road	Prince Alfred Street, Berry	Coolangatta Road, Berry	
	Woollamia Road	MR312 Jervis Bay Rd	Huskisson Road, Huskisson	
	Worrigee Street	HW1 Princes Highway, Nowra	Nowra Showground, Nowra	
	Wunda Avenue	MR7633 Jacobs Drive, Sussex Inlet	River Road, Sussex Inlet	
	Yalwal Road	MR92 Albatross Road, Nowra	Filter Road, West Nowra	
	Yaroma Avenue	Lake Drive, Swanhaven	Hoffman Drive, Swanhaven	

Road No.	Road Name	Starting point	Finishing point	Comments/Conditions
		SNOWY RIVER SHIRE	E COUNCIL	
	Baker Street	Denison Street, Adaminiby	Cosgrove Street, Adaminiby	
7626	Campbell St	MR394 Ando to Berridale Rd Dalgety	MR7626 Snowy River Way	
	Cosgrove Street	Baker Street, Adaminiby	HW4 Snowy Mountains Highway, Adaminiby	
	Denison Street	HW4 Snowy Mountains Highway, Adaminiby	Baker Street, Adaminiby	
	Friday Flat	MR677 Alpine Way, Thredbo	Friday Flat Bus Terminal, Thredbo	
	Kiah Lake Road	MR585 Middlingbank Road, Berridale	Group Charters Bus Depot, Berridale	
	Kirwan Place	Reedys Cutting Road, Jindabyne	Entire Length, Jindabyne	
	Kiandra-Khancoban Road	HW4 Snowy Mountains Highway, Kiandra	Kings Cross Road, Kiandra	
	Kings Cross Road	Kiandra-Khancoban Road, Kiandra	Mt Selwyn Alpine Ski Resort, Kiandra	
	Kurrajong Street	Park Road, Jindabyne	Entire Length, Jindabyne	Vikas Lodge only point of access on this road.
	Maffra Road	Cooma Monaro Shire Boundary, Cooma	Cooma Monaro Shire Boundary, Maffra	
	Mary Street	Myack Street, Berridale	Robert Street, Berridale	
585	Middlingbank Road	MR286 Kosciuzsko Road, Berridale	HW4 Snowy Mountains Highway, Dry Plain	
394	Myack Street	MR286 Kosciuzsko Road, Berridale	Mary Street, Berridale	
	Nettin Circuit	MR7626 The Barry Way, Jindabyne	MR7626 The Barry Way, Jindabyne	Travel to be anticlockwise only for this road.
	Old Adaminaby Road	HW4 Snowy Mountains Highway, Adaminaby	Denison St, Old Adaminaby	
	Oliver Street	Mary Street, Berridale	Snowy Mountains Coach & Motor Inn, Berridale	Access available from, but no direct exit to MR286 Kosciuzsko Road. Exit via William and Myack Street or Mary and Robert Street.
	Park Road	Thredbo Terrace, Jindabyne	Kurrajong Street, Jindabyne	
	Reedys Cutting Road	MR7626 The Barry Way, Jindabyne	Kirwain Place, Jindabyne	
	Robert Street	Mary Street, Berridale	MR286 Kosciuzsko Road, Berridale	
7626	The Barry Way	MR286 Kosciuzsko Road, Jindabyne	MR7626 Snowy River Way, Jindabyne	

Road No.	Road Name	Starting point	Finishing point	Comments/Conditions
7626	Snowy River Way	MR7626 Campbell St Dalgety	Station Resort, Jindabyne	
	Thredbo Terrace	MR286 Kosciuzsko Road, Jindabyne	MR286 Kosciuzsko Road, Jindabyne	 1. 1st occ of Thredbo Terrace. Entry left in only no exit. 2. 2nd occ of Thredbo Terrace. Right in only, exit both directions.
	Tinworth Road	MR7626 The Barry Way, Jindabyne	Adventist Lodge, Jindabyne	Entry from Jindabyne only
	Unnamed Road	MR7626 Snowy River Way, Jindabyne	Station Resort, Jindabyne	
	William Street	Myack Street, Berridale	Oliver Street, Berridale	
		UPPER LACHLAN SHII	RE COUNCIL	
	Bunnaby Street	Macarthur Street, Taralga	Goulburn To Oberon Road, Taralga	
	Carr Street	Salesyards Road, Crookwell	MR248 Laggan Road, Crookwell	
	Church Street	Goulburn To Oberon Road, Taralga	Macarthur Street, Taralga	
	Clifton Street	MR248 Laggan Road, Crookwell	Gordon Road, Crookwell	
	Collector Road	Gundaroo Street, Gunning	HW2 Hume Highway, Gunning	
	Colyer Street	Wade Etreet, Crookwell	Findhorn Road, Crookwell	
54	Crookwell Road	Marsden Bridge, Goulburn	MR248 Laggan Road, Crookwell	
	Crown Street	MR248 Laggan Road, Crookwell	Phillip Street, Crookwell	
	Denison Street	Sharp Sreet, Crookwell	Colyer Street, Crookwell	
	Elizabeth Street	Phillip Street, Crookwell	MR248 Laggan Road, Crookwell	
	Findhorn Road	Colyer Street, Crookwell	Salesyards Road, Crookwell	
	Gordon Rd	Clifton St Crookwell	Soudan Rd Crookwell	
	Gundaroo Street	MR52 Hume Street, Gunning	Collector Road, Gunning	
248	Laggan Road	MR54 Crookwell Road, Crookwell	Salesyards Road, Crookwell	
	MacArthur Street	Church Street, Taralga	Bunnaby Street, Taralga	
	Phillip Street	Crown Street, Crookwell	Elizabeth Street, Crookwell	
	Robertson Street	Sharp Sreet, Crookwell	Colyer Street, Crookwell	
	Salesyards Road	Findhorn Road, Crookwell	MR248 Laggan Road, Crookwell	

Road No.	Road Name	Starting point	Finishing point	Comments/Conditions
	Sharp Street	Denison Street, Crookwell	Findhorn Road, Crookwell	
	Soudan Rd	Gordon Rd	Wolseley Rd	
256	Taralga Road	Tarlo Street, Goulburn	Bunnaby Street, Taralga	
256	Taralga Road	Bunnaby Street, Taralga	MR258 Wombeyan Caves Road, Richlands	
	Wade Street	Warne Street, Crookwell	Colyer Street, Crookwell	
	Warne Street	MR54 Crookwell Road, Crookwell	Wade Street, Crookwell	
	Wolseley Rd	Soudan Rd	MR248 Laggan Rd	
258	Wombeyan Caves Road	MR256 Taralga Road, Richlands	MR258 Wombeyan Caves Road, Wombeyan Caves	
		WINGECARRIBEE SHIP	RE COUNCIL	
	Access Loop	MR258 Wombeyan Caves Road, Wombeyan Caves	Wombeyan Caves NPW Office, Wombeyan Caves	
	Aitken Road	Park Street, Bowral	Mr261 Kngaloon Road, Bowral	
	Albert Street	Pioneer Street, Mittagong	Bessemer Street, Mittagong	
	Ascot Road	Old South Road, Bowral	Sheffield Road, Bowral	
	Arthur Street	HW25 Argyle Street, Moss Vale	Throsby Street, Moss Vale	
	Bendooley Street	Bundaroo Street, Bowral	MR261 Kangaloon Road, Bowral	
	Bessemer Street	Railway Parade, Mittagong	Lee Street, Mittagong	
	Boardman Road	Rowland Road, Bowral	S H Christian School, Bowral	
	Boolwey Street	St Jude Street, Bowral	MR260 Bong Bong Road, Bowral	
	Boronia Street	Centennial Road, Bowral	Bowral Country Club, Bowral	
	Bowral Street	Old South Road, Bowral	Station Street, Bowral	
	Browley Street	MR372 Berrima Road, Moss Vale	Yarrawa Street, Moss Vale	
	Bundaroo Street	Station Street, Bowral	Woodbine Street, Bowral	
	Burradoo Road	Railway Parade, Burradoo	Mr260 Moss Vale Road, Burradoo	
	Canyonleigh Road	HW2 Hume Highway, Hoddles Crossroads	Tugalong Road, Canyonleigh	
	Centennial Road	Old Hume Highway, Berrima	Kirkham Road, Bowral	

Road No.	Road Name	Starting point	Finishing point	Comments/Conditions
	Charlotte Street	Mr260 Moss Vale Road, Burradoo	Eridge Park Road, Bowral	
	Church Road	Kings Road, Moss Vale	MR260 Moss Vale Road, Bong Bong	Pick up & setting down points at Craigieburn Family Resort.
	Collins Road	Douglas Road, Moss Vale	Lackey Road, Moss Vale	
	Currockbilly Street	MR258 Old Hume Highway, Welby	Joadja Street, Welby	
	Douglas Road	Collins Road, Moss Vale	MR372 Berrima Road, Moss Vale	
	Elizabeth Street	HW25 Illawarra Highway, Moss Vale	Kirkham Street, Moss Vale	
	Eridge Park Road	MR260 Moss Vale Road, Burradoo	Mr261 Kangaloon Road, Burradoo	
	Funston Street	MR260 Moss Vale Road, Bowral	Station Street, Bowral	
	Garrett Street	Lackey Road, Moss Vale	Parkes Road, Moss Vale	
	Holly Street	Bowral Street, Bowral	Merrigang Street, Bowral	
	Holly Road	MR260 Moss Vale Road, Burradoo	Sullivan Street, Burradoo	
	Horderns Road	MR261 Kangaloon Road, East Bowral	Milton Park Country House, East Bowral	
	Joadja Street	Currockbilly Street, Welby	Meranie Street, Welby	
	Kareela Road	Rail Bridge Penrose	Westwood Track, Penrose	
	Kings Road	Church Road, Moss Vale	MR260 Moss Vale Road, Moss Vale	
	Kirkham Road	Oxley Hill Road, Bowral	MR260 Mittagong Road, Bowral	
	Kirkham Street	Elizabeth Street, Moss Vale	HW25 Illawarra Highway, Moss Vale	
	Lackey Road	HW25 Argyle Street, Moss Vale	Collins Road, Moss Vale	
	Lee Street	Bessemer Street, Mittagong	Pioneer Street, Mittagong	
	Lyell Street	MR258 Old Hume Highway, Mittagong	Old Bowral Road, Mittagong	
	Meranie Street	Joadja Street, Welby	MR258 Old Hume Highway, Welby	
	Merrigang Street	Old South Road, Bowral	Station Street, Bowral	
	Narellan Road	Valetta Street, Moss Vale	Young Road, Moss Vale	
	Nowra Road	Yarrawa Road, Moss Vale	MR261 Sheepwash Road, Fitzroy Falls	

Road No.	Road Name	Starting point	Finishing point	Comments/Conditions
	Nowra Road	Yarrawa Road, Moss Vale	HW25 Illawarra Highway, Moss Vale	
	Old Bowral Road	MR260 Bowral Road, Mittagong	MR260 Bowral Road, Mittagong	
	Old Hume Highway	MR258 Wombeyan Caves Road, Welby	MR372 Medway Road, Berrima	
	Old South Road	Kangaloon Road, Bowral	Range Road, Bowral	
	Oxley Drive	Mittagong Road, Bowral	Railway Parade, Mittagong	
	Oxley Hill Road	Old Hume Highway, Berrima	Kirkham Road, bowral	
	Park Road	Sheffield Road, Bowral	Purcell Street, Bowral	
	Parkes Road	Garrett Street, Moss Vale	Mr372 Berrima Road, Moss Vale	
7636	Penrose Road	Goulburn Mulwaree Boundary, Penrose	Anzac Parade, Bundanoon	
	Pine Street	HW25 Illawarra Highway, Moss Vale	Valetta Street, Moss Vale	
	Pioneer Street	Lee Street, Mittagong	Albert Street, Mittagong	
	Queen Street	Merrigang Street, Bowral	Oxley Drive, Bowral	
	Purcell St	Sheaffe st	Ascot Rd	
	Rail Bridge Penrose	Kareela Road, Penrose	Over rail bridge Penrose Road, Penrose	
	Railway Parade	Oxley College, Burradoo	Burradoo Road, Burradoo	
	Railway Parade	Bessemer Street, Mittagong	Range Road, Mittagong	
	Range Road	Old Routh Road, Mittagong	Railway Parade, Mittagong	
	Retford Road	Purcell Street, Bowral	Old South Road, Bowral	
	Rose Street	Merrigang Street, Bowral	Oxley Drive, Bowral	
	Rowland Road	Boardman Road, East Bowral	Boardman Road, East Bowral	
	St Jude Street	Bowral Road, Bowral	Boolwey street, Bowral	
	Sheaffe st	Old South Rd	Purcell St	
	Sheffield Road	Bowral Street, Bowral	Park Road, Bowral	
	Station Street	Funston Street, Bowral	MR260 Mittagong Road, Bowral	
	Sullivan Road	Holly Road, Burradoo	Railway Parade, Burradoo	
	Suttor Road	MR260 Moss Vale Road, Bong Bong	HW25 Illwarra Highway, Moss Vale	

Road No.	Road Name	Starting point	Finishing point	Comments/Conditions
	Throsby Street	Arthur Street, Moss Vale	Yarrawa Road, Moss Vale	
	Tugalong Road	Canyonleigh Road, Canyonleigh	Tugalong Station, Canyonleigh	
	Valetta Street	HW25 Argyle Street, Moss Vale	Narellan Road, Moss Vale	
	Watson Road	Garrett Street, Moss Vale	MR372 Berrima Road, Moss Vale	
	Westwood Track	Kareela Road, Penrose	Property on southern side, 50m along road, Penrose	
	Woodbine Street	Bundaroo Street, Bowral	Rose Street, Bowral	
	Yarrawa Road	Throsby Street, Moss Vale	Nowra Road, Moss Vale	
	Yarrawa Street	Browley Street, Moss Vale	HW25 Argyle Street, Moss Vale	
	Yean Street	MR260 Moss Vale Road, Burradoo	Burradoo Road, Burradoo	
	Young Road	Narellan Road, Moss Vale	HW25 Illawarra Highway, Moss Vale	
		WOLLONDILLY SHIR	E COUNCIL	
	Access Road to St Marys Towers	Douglas Park Drive, Douglas Park	Entire Road, Douglas Park	
	Almond Street	MR95 Picton Road, Wilton	Wilton Road, Wilton	
177	Appin Road	MR177 Church Street, Appin	Campbelltown City Boundary, Appin	
177	Appin Road	HW1 Princes Highway, Bulli Tops	MR610 Wilton Road, Appin	
	Avon Dam Road	Great Southern Road, Bargo	HW2 Hume Highway Ramps, Bargo	
	Avon Dam Road	HW2 Hume Highway Ramps, Bargo	Unnamed Road to Avon Dam	
	Baden Powell Drive	MR177 Appin Road, Wedderburn	Cataract Dam, Wedderburn	
7635	Barbour Road	Lakes Street, Thirlmere	Oaks Street, Thirlmere	
	Bargo River Road	West Parade, Couridjah	MR620 Remembrance Driveway, Tahmoor	
612	Barkers Lodge Road	MR620 Remembrance Driveway, Picton	MR259 Burragorang Road, Oakdale	
	Brian Road	MR177 Appin Road, Appin	Entire Road, Appin	
	Bridge Street	MR620 Remembrance Driveway, Picton	Rail Bridge, Picton	
	Bronzewing Street	MR620 Remembrance Driveway, Tahmoor	York Street, Tahmoor	

Road No.	Road Name	Starting point	Finishing point	Comments/Conditions
	Burragorang Lookout Road	MR259 Burragorang Road, Nattai	Burragorang Lookout and Picnic Area, Nattai	
259	Burragorang Road	Camden Shire Boundary, Camden	Burragorang Lookout, Nattai	
	Burragorang Street	John Street, The Oaks	Merlin Street, The Oaks	
	Camden Road	MR179 Menangle Road, Douglas Park	Railway Line, Douglas Park	
	Cawdor Road	MR620 Remembrance Driveway, Cawdor	Westbrook Road, Cawdor	
	Chandos Road	Harley Steet, Yanderra	Remembrance Driveway, Yanderra	
177	Church Street	MR610 Wilton Road, Appin	MR177 Appin Road, Appin	
	Colden Street	Margaret Street, Picton	MR612 Menangle Road, Picton	
	Cordeaux Dam Road	MR95 Picton Road, Cordeaux	Cordeaux Dam, Cordeaux	
	Douglas Park Drive	MR610 Wilton Road, Wilton	Access Road to St Marys Towers, Douglas Park	
	Dowle Street	Duggan Street, Douglas Park	Camden Road, Douglas Park	
	Duggan Street	Hopson Street, Douglas Park	Dowle Street, Douglas Park	
	East Parade	Unnaned Road at Buxton Shops, Buxton	Bargo River Road, Couridjah	
	Edward Street	Montpelier Drive, The Oaks	Wollondilly Heritage Centre, The Oaks	
	Eighteenth Street	Fourteenth Street, Warragamba	Warragamba Dam Lookout, Warragamba	
	Estonian Road	Oaks Road, Thirlmere	Bonds Road, Thirlmere	
	Farnsworth Avenue	Silverdale Road, Warragamba	Haviland Park, Warragamba	
	Fergusson Road	Lakelands Road, Lakesland	MR612 Barkers Lodge Road, Mowbray Park	
	Finns Road	Woodbridge Road, Menangle	MR620 Remembrance Driveway, Menangle	
	Fourteenth Street	Weir Street, Warragamba	Eighteenth Street, Warragamba	
	Fourth Steet	Farnsworth Avenue, Warragamba	Weir Street, Warragamba	
	Goodlet Steet	Oaks Street, Thirlmere	Mason Street, Thirlmere	
	Great Southern Road	Wellers Road, Bargo	Avon Dam Road, Bargo	
	Harley Street	Yanderra Road, Yanderra	Chandos Street, Yanderra	
	Hassell Place	East Parade, Buxton	Buxton Public School, Buxton	

Road No.	Road Name	Starting point	Finishing point	Comments/Conditions
	Hopson Street	Camden Road, Douglas Park	Duggan Street, Douglas Park	
	Jarvisfield Road	Argyle Street (MR620 Remembrance Driveway), Picton	Antill Park Golf Club, Picton	
	John Street	Montpelier Drive, The Oaks	Silverdale Road, The Oaks	
	Lakesland Road	Oaks Road, Lakesland	Fergusson Road, Lakesland	
	Lumsdaine Street	Prince Street, Picton	Argyle Street (MR620 Remembrance Driveway), Picton	
610	MacArthur Drive	MR95 Picton Road, Wilton	MR610 Wilton Road, Wilton	
	Maldon Bridge Road	MR612 Picton Road, Maldon	Maldon Kart Track, Maldon	
	Margaret Street	Argyle Street (MR620 Remembrance Driveway), Picton	Colden Street, Picton	
	Mason Street	Goodlet Street, Thirlmere	Barbour Road, Thirlmere	
179	Menangle Road	MR612 Menangle Road, Picton	Campbelltown City Boundary, Menangle	
612	Menangle Road	HW2 Hume Highway, Wilton	Argyle Steet, Picton	
	Merlin Street	Edward Street, The Oaks	MR259 Burragorang Road, The Oaks	
	Montpelier Drive	MR612 Barkers Lodge Road, Mowbray Park	John Street, The Oaks	
	Mowbray Park Road	Oaks Road, Lakesland	MR612 Barkers Lodge Road, Mowbray Park	
	Mulhollands Road	MR612 Barkers Lodge Road, Picton	Oaks Road, Lakesland	
	Oaks Road	Matthews Creek, Thirlmere	Lakesland Road, Thirlmere	
	Oaks Street	Matthews Creek, Thirlmere	Thirlmere Way, Thirlmere	
	Old Hume Highway	Wingecarribee Shire Boundary, Bargo	MR620 Remembrance Driveway, Bargo	
95	Picton Road	Wollongong City Boundary, Cordeaux Dam	HW2 Hume Highway, Wilton	
	Prince Street	MR620 Remembrance Driveway, Picton	Lumsdaine Street, Picton	
	Progress Street	MR620 Remembrance Driveway, Tahmoor	Greenacre Drive, Tahmoor	
620	Remembrance Driveway	Hume Highway ramps, Yanderra	Camden Shire Boundary, Cawdor	

Road No.	Road Name	Starting point	Finishing point	Comments/Conditions
	Richardson Street	Westbourne Avenue, Thirlmere	Thirlmere Way, Thirlmere	
	Silica Road	Tylers Road, Bargo	Remembrance Driveway, Bargo	
	Silverdale Road	John Street, The Oaks	Shire Boundary, Wallacia	
	Station Street	MR179 Menangle Road, Menangle	Stevens Road, Menangle	
	Station Street	MR612 Menangle Road, Picton	Picton Railway, Picton	
	Stevens Road	Station Street, Menangle	Menangle Railway Station, Menangle	
7635	Thirlmere Way	Oaks Street Thirlmere	MR620 Remembrance Driveway, Picton	
	Thirlmere Way	MR620 Remembrance Driveway, Tahmoor	Oaks Street, Thirlmere	
	Twenty First Street	Farnsworth Avenue, Warragamba	Twenty Third Street, Warragamba	
	Twenty Third Street	Farnsworth Avenue, Warragamba	Conference Centre, Warragamba	
	Tylers Road	MR620 Remembrance Driveway, Bargo	Silica Road, Bargo	
	Unnamed Road	West Parade, Buxton	East Parade, Buxton Shops, Buxton	
	Unnamed Road	Avon Dam Road, Bargo	Avon Dam, Avon Dam	
	Unnamed Road	Avon Dam Road, Bargo	Nepean Dam, Nepean Dam	
	View Street	Argyle Street (MR620 Remembrance Driveway), Picton	Lumsdaine Street, Picton	
	Warradale Road	Silverdale Road, Warragamba	Farnsworth Avenue, Warragamba	
	Weir Street	Farnsworth Avenue, Warragamba	Fourteenth Street, Warragamba	
	Wellers Road	Great Southern Road, Bargo	MR620 Remembrance Driveway, Bargo	
	Werombi Road	Silverdale Road, Warragamba	Wollondilly Shire Boundary, Camden	
7635	West Parade	Boundary Road, Buxton	Lakes Street, Thirlmere	
	Westbourne Avenue	Oaks Road, Thirlmere	Richardson Street, Thirlmere	
610	Wilton Road	MR610 MacArthur Drive, Wilton	Douglas Park Road, Wilton	
	Wilton Road	Almond Street, Wilton	MR610 MacArthur Drive, Wilton	
	Wonga Road	MR620 Remembrance Driveway, Picton	New Bus Depot, Picton	

Road No.	Road Name	Starting point	Finishing point	Comments/Conditions
	Woodbridge Road	Finns Road, Menangle	MR179 Menangle Road, Menangle	
	Yanderra Road	Harley Street, Yanderra	Remembrance Driveway, Yanderra	
	York Street	Bronzewing Street, Tahmoor	MR620 Remembrance Driveway, Tahmoor	
		WOLLONGONG CITY	COUNCIL COUNCIL	
	Abercrombie Street	Mount Keira Road, West Wollongong	Shaftsbury Avenue, West Wollongong	
	Acacia Avenue	Reserve Street, Gwynneville	Vickery Street, Gwynneville	
	Acacia Street	MR522 Shellharbour Road, Windang	Waratah Street, Windang	
	Achilles Avenue	HW1 Flinders Street, North Wollongong	Exeter Avenue, North Wollongong	
	Ajax Avenue	Montague Street, North Wollongong	HW1 Princes Highway, North Wollongong	
	Albert Street	Princes Highway, Corrimal	Eager Street, Corrimal	
	Albert Street	Ridley Parade, Unanderra	Nudjia Street, Unanderra	
	Aldinga Avenue	Fowlers Road, Dapto	Byamee Street, Dapto	
	Aldridge Avenue	Carroll Road, East Corrimal	Cawley Street, East Corrimal	
	Alfred Street	Chenhall Street, Woonona	HW1 Princes Highway, Woonona	
	Alice Street	Greta Street, Woonona	York Road, Woonona	
	Allan Street	Staff Street, Wollongong	Rowland Avenue, Wollongong	
	Allen Street	Mount Keira Road, West Wollongong	Spring Street, West Wollongong	
	Alukea Road	Central Road, Cordeaux Heights	Derribong Drive, Cordeaux Heights	
	Alvin Parade	Ramah Avenue, Mount Pleasant	Cabbage Tree Lane, Mount Pleasant	
	Amaroo Street	Gibsons Road, Figtree	Cordeaux Road, Figtree	
	Anama Street	Princes Highway, Fairy Meadow	Entire Length, Fairy Meadow	
	Annesley Avenue	Plateau Road, Stanwell Tops	Stonehaven Road, Stanwell Tops	
177	Appin Road	HW1 Princes Highway, Bulli Tops	Wollondilly Shire Boundary, Wedderburn	
	Armour Street	Waley Avenue, Bellambi	Sewerage Treatment Works, Bellambi	
	Armstrong Street	Keira Mine Road, Keiraville	Cochrane Street, Keiraville	

Road No.	Road Name	Starting point	Finishing point	Comments/Conditions
	Arthur Street	Redman Avenue, Thirroul	The Esplanade, Thirroul	
	Asquith Street	Buttenshaw Drive, Austinmer	Balfour Road, Austinmer	
	Atchison Street	HW1 Crown Street, Wollongong	Burelli Street, Wollongong	
	Atkinson Avenue	Lakelands Drive, Dapto	Emerson Road, Dapto	
	Auburn Street	Burelli Street, Wollongong	Bridge Street, Coniston	
	Avalon Terrace	Cleverdon Crescent, Figtree	Grafton Avenue, Figtree	
	Avondale Road	HW1 Princes Highway, Dapto	Goolagong Street, Dapto	
	Baan Baan Street	Osborne Street, Dapto	Mulda Street, Dapto	
	Balfour Road	Asquith Street, Austinmer	Gilchrist Street, Austinmer	
	Balgownie Road	Princes Highway, Balgownie	Brokers Road, Balgownie	
	Balmoral Street	Kembla Street, Balgownie	Russell Street, Balgownie	
	Bambil Crescent	Byamee Street, Dapto	Bangaroo Avenue, Dapto	
	Bangaroo Avenue	Byamee Street, Dapto	Bambil Crescent, Dapto	
	Barber Street	Kelly Street, Berkeley	Gallop Street, Berkeley	
	Barellen Street	Coolabah Road, Dapto	Yalunga Street, Dapto	
	Barnes Street	Winnima Way, Berkeley	Nannawilli Street, Berkeley	
	Bassett Street	McMahons Street, Fairy Meadow	Vereker Street, Fairy Meadow	
	Bath Street	MacCauley Street, Thirroul	Cliff Parade, Thirroul	
	Beach Drive	Park Road, Woonona	Ocean Avenue, Woonona	
	Beatus Street	Coachwood Drive, Unanderra	Tresnan Street, Unanderra	
	Bellambi Lane	York Road, Bellambi	Gladstone Street, Bellambi	
1	Bellambi Lane	HW1 Princes Highway, Russell Vale	HW1 Northern Distributor, Bellambi	
	Bellevue Road	HW1 Princes Highway, Figtree	Brentwood Avenue, Figtree	
	Belmore Street	Governors Lane, Wollongong	Smith Street, Wollongong	
	Beltana Avenue	Emerson Road, Dapto	Lakelands Drive, Dapto	
	Benjamin Road	Cordeaux Road, Mount Kembla	Stafford Road, Mount Kembla	

Road No.	Road Name	Starting point	Finishing point	Comments/Conditions
	Berkeley Road	Glastonbury Avenue, Unanderra	Unanderra Railway Station, Unanderra	
	Berkeley Road	Glastonbury Avenue, Unanderra	Nannawilli Street, Berkeley	
	Binda Street	Robsons Road, Keiraville	Dallas Street, Keiraville	
	Blackall Street	Point Street, Bulli	Beach Street, Bulli	
	Blacket Street	Pleasant Avenue, North Wollongong	Cliff Road, North Wollongong	
	Blackman Parade	Central Road, Unanderra	Tresnan Street, Unanderra	
	Blackwell Street	Laurina Avenue, Helensburgh	Park Avenue, Helensburgh	
	Bligh Street	MacQuarie Street, Gwynneville	Mercury Street, Gwynneville	
	Bloomfield Avenue	Coxs Avenue, Corrimal	Robson Road, Corrimal	
	Bong Bong Road	HW1 Princes Highway, Dapto	Glenlee Drive, Horsley	
	Booreea Boulevarde	Cordeaux Road, Mount Kembla	Derribong Drive, Cordeaux Heights	
	Boronia Avenue	Waratah Street, Windang	Oakland Avenue, Windang	
	Bott Drive	Rothery Street, Bellambi	Waley Avenue, Bellambi	
	Boundary Road	MR522 Shellharbour Road, Windang	Shellharbour Road, Windang	
	Bourke Street	Cowper Street, Fairy Meadow	Montague Street, Fairy Meadow	
	Bourke Street	Princes Highway, Fairy Meadow	Clifford Street, Fairy Meadow	
581	Bourke Street	HW1 Flinders Street, North Wollongong	Kembla Street, North Wollongong	
	Bourke Street	MR581 Corrimal Street, North Wollongong	Cliff Road, North Wollongong	
	Braeside Avenue	Murpheys Lane, Keiraville	Gipps Road, Keiraville	
	Brendena Gardens	Stonehaven Road, Stanwell Tops	Plateau Road, Stanwell Tops	
	Brendon Avenue Brentwood Avenue	Panorama Drive, Farmborough Heights	Farmborough Road, Farmborough Heights	
		Bellevue Road, Figtree	Jacaranda Avenue, Figtree	
	Brian Street	Meadow Street, Tarrawanna	Foothills Road, Tarrawanna	
	Bridge Street	Harold Street, Coniston	MR581 Springhill Road, Coniston	
	Broker Street	HW1 Princes Highway, Russell Vale	East Street, Russell Vale	

Road No.	Road Name	Starting point	Finishing point	Comments/Conditions
	Brokers Road	Duncan Street, Balgownie	Frost Parade, Balgownie	
	Brokers Road	Lang Street, Balgownie	Balgownie Road, Balgownie	
	Brokers Road	The Parkway, Mount Pleasant	Ramah Avenue, Mount Pleasant	
	Brompton Road	Bellambi Lane, Bellambi	Rothery Street, Bellambi	
	Bruce Road	Flagstaff Road, Warrawong	Third Avenue, Warrawong	
	Buena Vista Avenue	MR613 Northcliffe Drive, Lake Heights	Werringa Avenue, Lake Heights	
	Bukari Street	Pooraka Avenue, West Wollongong	Koorabel Avenue, West Wollongong	
	Bulgo Road	Whitty Road, Helensburgh	Tabratong Road, Helensburgh	
	Bulwarra Street	Gipps Road, Keiraville	Robsons Road, Keiraville	
	Burelli Street	Station Street, Wollongong	Harbour Street, Wollongong	
	Burke Road	Emerson Road, Dapto	Mount Brown Road, Mount Brown	
	Bushland Avenue	New Mount Pleasant Road, Mount Pleasant	Entire Road, Mount Pleasant	
	Buttenshaw Drive	Cater Street, Coledale	Asquith Street, Austinmer	
	Byamee Street	Moombara Street, Dapto	Fowlers Road, Koonawarra	
	Cabbage Tree Lane	Alvin Parade, Mount Pleasant	HW1 Princes Highway, Balgownie	
	Caldwell Avenue	Princes Highway, Towradgi	Foothills Road, Tarrawanna	
	Cambridge Avenue	Guest Avenue, Fairy Meadow	Princes Highway, Fairy Meadow	
	Camp Road	Mount Keira Road, Mount Keira	Illawarra District Scout Camp, Mount Keira	
	Campbell Sreet	HW1 Princes Highway, Woonona	Carrington Street, Woonona	
	Campbell Street	HW1 Flinders Street, Wollongong	MR581 Corrimal Street, Wollongong	
	Campbell Street	Carrington Street, Woonona	Ocean Park, Woonona	
	Cannon Street	Compton Street, Dapto	Compton Street, Mount Brown	
	Carbeen Crescent	Derribong Drive, Cordeaux Heights	Staff Road, Cordeaux Heights	
	Carcoola Street	Euroka Street, West Wollongong	Koloona Avenue, West Wollongong	

Road No.	Road Name	Starting point	Finishing point	Comments/Conditions
	Carr Parade	Cook Street, Unanderra	Albert Street, Unanderra	
	Carrington Street	Farrell Road, Bulli	Kareela Road, Woonona	
	Carroll Road	Lake Parade, East Corrimal	Aldridge Avenue, East Corrimal	
	Carters Lane	Towradgi Road, Towradgi	Elliotts Road, Fairy Meadow	
	Catherine Street	Frances Street, Gwynneville	Foley Street, Gwynneville	
	Cawley Street	Rothery Street, Bellambi	Murray Road, East Corrimal	
	Cedar Avenue	Oakland Avenue, Windang	MR522 Shellharbour Road, Windang	
	Cemetery Road	Parkes Street, Helensburgh	Walker Street, Helensburgh	
	Central Road	Cordeaux Road, Cordeaux Heights	HW1 Princes Highway, Unanderra	
	Chalmers Street	Balgownie Road, Balgownie	Duncan Street, Balgownie	
	Channon Street	Terania Street, Russell Vale	Keerong Avenue, Russell Vale	
	Chapman Street	Princes Highway, Fairy Meadow	Entire Length, Fairy Meadow	
	Chapman Street	Hurt Parade, Unanderra	HW1 Princes Highway, Unanderra	
	Charcoal Close	Berkeley Road, Unanderra	Entire Road to cul de sac, Unanderra	
	Charles Road	Meads Avenue, Tarrawanna	Caldwell Avenue, Tarrawanna	
	Chenhall Street	Gray Street, Woonona	Alfred Street, Woonona	
	Church Street	MR581 Bourke Street, North Wollongong	Market Street, Wollongong	
	Church Street	Military Road, Port Kembla	Illawarra Street, Port Kembla	
	Church Street	MR185 Lawrence Hargrave Drive, Thirroul	Sea Foam Avenue, Thirroul	
	Church Street	Stewart Street, Wollongong	Burelli Street, Wollongong	
	Claremont Avenue	Noble Parade, Lake Heights	Ranchby Avenue, Lake Heights	
	Cleveland Road	HW1 Princes Highway, Dapto	Marshall Street, Dapto	
	Cleverdon Crescent	The Avenue, Figtree	Avalon Terrace, Figtree	
	Cliff Parade	The Esplanade, Thirroul	Bath Street, Thirroul	
	Cliff Road	Stuart Park, North Wollongong	Marine Drive, Wollongong	

Road No.	Road Name	Starting point	Finishing point	Comments/Conditions
	Clifford Road	Daisy Street, Fairy Meadow	Bourke Street, Fairy Meadow	
	Coachwood Drive	Staff Road, Unanderra	Waples Road, Unanderra	
	Cochrane Street	Armstrong Street, Keiraville	Robsons Road, Keiraville	
	Collins Street	Francis Street, Corrimal	Wilga Street, Corrimal	
	Compton Street	Emerson Road, Dapto	Cormack Avenue (2nd occ), Mount Brown	
	Cook Street	Central Road, Unanderra	Carr Parade, Unanderra	
	Coolabah Road	Barellen Street, Dapto	Kanahooka Road, Brownsville	
	Coolgardie Street	Park Road, East Corrimal	Pioneer Road, East Corrimal	
	Cordeaux Road	HW1 Princes Highway, Unanderra	Harry Graham Drive, Mount Kembla	
	Cormack Avenue	Compton Street, Mount Brown	HW1 Princes Highway, Mount Brown	
581	Corrimal Street	Bourke Street, North Wollongong	Swan Street, Coniston	
	Cowper Street	Elliotts Road, Fairy Meadow	Bourke Street, Fairy Meadow	
	Cowper Street	Walker Street, Helensburgh	Parkes Street, Helensburgh	
	Cowper Street	Flagstaff Road, Lake Heights	MR522 King Street, Warrawong	
	Cowper Street	Olympic Boulevarde, Port Kembla	MR522 King Street, Warrawong	
	Coxs Avenue	Bloomfield Avenue, Corrimal	Lemrac Avenue, Corrimal	
	Crawford Avenue	Porter Street, Gwynneville	Gipps Road, Gwynneville	
1	Crown Street	Keira Street, Wollongong	Mount Keira Road, Wollongong	
	Crown Street	Marine Drive, Wollongong	Kembla Street, Wollongong	
	Cummins Street	Coachwood Drive, Unanderra	Hargraves Street, Unanderra	
	Daisy Street	Princes Highway, Fairy Meadow	Elliotts Road, Fairy Meadow	
	Dallas Street	Robsons Road, Keiraville	Binda Street, Keiraville	
295	Darcy Road	Military Road, Port Kembla	MR295 Old Port Road, Port Kembla	
	Darcy Road	MR295 Old Port Road, Port Kembla	Gloucester Boulevarde, Port Kembla	

Road No.	Road Name	Starting point	Finishing point	Comments/Conditions
	Darcy Road	Horne Street, Port Kembla	Military Road, Port Kembla	
	Darkes Forest Road	MR678 Princes Highway, Maddens Plains	Entire Length, Maddens Plains	
	David Street	Gilmore Street, West Wollongong	Dempster Street, West Wollongong	
	Dawson Street	Dymock Street, Balgownie	Cabbage Tree Lane, Balgownie	
	Dean Street	Lowden Square, Wollongong	Auburn Street, Wollongong	
	Dempster Street	Rosemont Street, West Wollongong	Rosemont Street, West Wollongong	
	Denham Drive	Throsby Avenue, Horsley	Bong Bong Road, Horsley	
	Denison Street	HW1 Crown Street, Wollongong	Throsby Drive, Wollongong	
	Derribong Drive	Northmeadows Road, Cordeaux Heights	Alukea Road, Cordeaux Heights	
	Dixon Street	Carters Lane, Fairy Meadow	Donald Street, Fairy Meadow	
	Dobinson Street	New Mount Pleasant Road, Mount Pleasant	Brokers Road, Mount Pleasant	
	Donald Street	Dixon Street, Fairy Meadow	Holder Street, Fairy Meadow	
	Dorrigo Avenue	Royal Crescent, Woonona	Railway Parade, Woonona	
	Douglas Road	Pringle Road, Tarrawanna	Meadow Street, Tarrawanna	
	Drummond Street	Gladstone Avenue, Mount St Thomas	MR602 Masters Road, Mount St Thomas	
	Duff Parade	Gregory Avenue, East Corrimal	Railway Street, East Corrimal	
	Dumfries Lane	Foothills Road, Mount Ousley	Strone Avenue, Mount Ousley	
	Duncan Street	Brokers Road, Balgownie	Margaret Street, Balgownie	
	Dymock Street	Ryan Street, Balgownie	Dawson Street, Balgownie	
	Eager Street	Albert Street, Corrimal	Rothery Street, Corrimal	
	East Street	Broker Street, Russell Vale	Hicks Street, Russell Vale	
	Eastern Street	Murpheys Lane, Keiraville	Gipps Road, Keiraville	
	Edgeworth Avenue	William Beach Road, Koonawarra	Lakeside Drive, Koonawarra	
	Edward Street	Kembla Street, North Wollongong	Church Street, North Wollongong	

Road No.	Road Name	Starting point	Finishing point	Comments/Conditions
	Elizabeth Drive	Mount Keira Road, Mount Keira	Mount Keira Lookout, Mount Keira	
	Elizabeth Street	HW1 Princes Highway, Dapto	Marshall Street, Dapto	
	Elizabeth Street	George Street, Towradgi	John Street, Towradgi	
	Elliotts Road	Princes Highway, Fairy Meadow	Squires Way, Fairy Meadow	
	Emerson Road	HW1 Princes Highway, Dapto	Wyndarra Way, Koonawarra	
	Endeavour Drive	Marine Drive, Wollongong	Marine Drive, Wollongong	
	Essex Street	Sussex Street, Berkeley	Hertford Street, Berkeley	
	Euroka Street	Carcoola Street, West Wollongong	Koorabel Avenue, West Wollongong	
	Exeter Avenue	HW1 Flinders Street, North Wollongong	Achilles Avenue, North Wollongong	
	Exmouth Road	Thirroul Road, Kanahooka	Kanahooka Road, Kanahooka	
	Fairloch Avenue	Farmborough Road, Farmborough Heights	Farmborough Road, Farmborough Heights	
	Fairwater Drive	Highcroft Boulevarde, Horsley	Sierra Drive, Horsley	
	Farmborough Road	HW1 Princes Highway, Unanderra	Highview Drive, Farmborough Heights	
	Farrell Road	Trinity Row, Bulli	Carrington Street, Bulli	
	Fields Street	William Beach Road, Koonawarra	Thirroul Road, Koonawarra	
	First Avenue	MR613 Northcliffe Drive, Warrawong	Cowper Street, Warrawong	
	Fisher Street	HW1 Crown Street, West Wollongong	Gilmore Street, West Wollongong	
	Fitzwilliam Street	Military Road, Port Kembla	Kembla Street, Port Kembla	
295	Five Islands Road	Darcy Road, Port Kembla	HW1 Princes Highway, Unanderra	
295	Five Islands Road	MR295 Five Islands Road, Port Kembla	Military Road, Port Kembla	
	Flagstaff Road	George Street, Berkeley	Wattle Street, Warrawong	
	Fletcher Street	Junction Street, Helensburgh	Junction Street, Helensburgh	Helensburgh Primary School
1	Flinders Street	HW1 Northern Distributor, North Wollongong	Smith Street, Wollongong	
295	Flinders Street	MR295 Five Islands Road, Port Kembla	MR295 Old Port Road, Port Kembla	

Road No.	Road Name	Starting point	Finishing point	Comments/Conditions
	Foley Street	Throsby Drive, Gwynneville	Porter Street, Gwynneville	
	Foleys Lane	University Avenue, North Wollongong	Entire Road, North Wollongong	
	Foothills Road	Ramah Avenue, Mount Ousley	Dumfries Lane, Mount Ousley	
	Foothills Road	Francis Street, Corrimal	Meadow Street, Corrimal	
	Foothills Road	Caldwell Avenue, Tarrawanna	Balmoral Street, Balgownie	
	Foreshore Road	MR295 Old Port Road, Port Kembla	No 4 Jetty, Port Kembla	
	Foster Street	Old Station Road, Helensburgh	Vera Street, Helensburgh	
	Fowlers Road	HW1 Princes Highway, Dapto	Lakeside Drive, Koonawarra	
	Frances Crescent	Walker Street, Helensburgh	Walker Street, Helensburgh	
	Frances Street	Gipps Road, Gwynneville	Catherine Street, Gwynneville	
	Francis Street	Bellambi Lane, Bellambi	Lavender Street, Bellambi	
	Francis Street	Underwood Street, Corrimal	Foothills Road, Corrimal	
	Franklin Avenue	Park Road, Bulli	Campbell Street, Woonona	
	Frost Parade	Brokers Road, Balgownie	Tucker Avenue, Balgownie	
	Gallipoli Street	Suvla Street, Port Kembla	Gloucester Boulevarde, Port Kembla	
	Gallop Street	Nolan Street, Berkeley	Winnima Way, Berkeley	
	George Hanley Drive	Virginia Street, North Wollongong	Cliff Road, North Wollongong	
	George Street	MR613 Northcliffe Drive, Berkeley	Nannawilli Street, Berkeley	
	George Street	Hope Street, Towradgi	Elizabeth Street, Towradgi	
	Gerard Avenue	Panorama Drive, Farmborough Heights	Farmborough Road, Farmborough Heights	
	Gibsons Road	HW1 Princes Highway, Figtree	Amaroo Street, Figtree	
	Gilba Road	Fowlers Road, Koonawarra	Elizabeth Point, Koonawarra	
	Gilchrist Street	Balfour Road, Austinmer	Moore Street, Austinmer	
	Gilmore Street	HW1 Crown Street, West Wollongong	Reserve Street, West Wollongong	

Road No.	Road Name	Starting point	Finishing point	Comments/Conditions
	Gipps Road	Foley Road, Gwynneville	Bulwarra Street, Keiraville	
	Gipps Street	Crawford Avenue, Gwynneville	Foley Street, Gwynneville	
	Gipps Street	Church Street, Wollongong	HW1 Flinders Street, Wollongong	
	Gladstone Avenue	HW1 Crown Street, Wollongong	Moran Avenue, Mount St Thomas	
	Gladstone Street	Bellambi Lane, Bellambi	Rothery Street, Bellambi	
	Glastonbury Avenue	MR295 Five Islands Road, Unanderra	Berkeley Road, Unanderra	
	Glenlee Drive	Horsley Drive, Horsley	Bong Bong Road, Horsley	
	Gloria Crescent	Buena Vista Avenue, Lake Heights	Lake Heights Road, Lake Heights	
	Gloucester Boulevarde	Darcy Road, Port Kembla	Military Road, Port Kembla	
	Golf Place	MR522 Shellharbour Road, Primbee	Port Kembla Golf Club, Primbee	
	Goolagong Street	Avondale Road, Dapto	Penrose Drive, Dapto	
	Governors Lane	Railway Parade, Wollongong	Belmore Street, Wollongong	
	Grafton Avenue	Cleverdon Crescent, Figtree	Avalon Terrace, Figtree	
	Grafton Street	Bourke Street, Fairy Meadow	Elliotts Road, Fairy Meadow	
	Graham Avenue	University Avenue, Gwynneville	MR626 Northern Distributor, Gwynneville	
	Grand View Parade	Buena Vista Avenue, Lake Heights	Lake Heights Road, Lake Heights	
	Gray Street	HW1 Princes Highway, Woonona	Mitchell Road, Woonona	
	Greenacre Road	Rosemont Street, West Wollongong	Mercury Street, Gwynneville	
	Greene Street	Third Avenue, Warrawong	Cowper Street, Warrawong	
	Gregory Avenue	Pioneer Road, East Corrimal	Duff Parade, East Corrimal	
	Greta Street	Monie Street, Woonona	Alice Street, Woonona	
	Grevillea Park Road	HW1 Princes Highway, Bulli	Slackey Flat, Bulli	
	Grey Street	Murpheys Lane, Keiraville	Rose Street, Keiraville	
	Guest Avenue	Princes Highway, Fairy Meadow	Cambridge Avenue, Fairy Meadow	

Road No.	Road Name	Starting point	Finishing point	Comments/Conditions
	Gundarin Street	Abercrombie Street, West Wollongong	Pooraka Avenue, West Wollongong	
	Gwyther Avenue	Organs Road, Bulli	Quilkey Place, Bulli	
	Hamilton Street	McGrath Street, Fairy Meadow	McMahons Street, Fairy Meadow	
	Harbour Street	Cliff Road, Wollongong	Bank Street, Wollongong	
	Hargreaves Street	Maynes Parade, Unanderra	Blackman Parade, Unanderra	
	Harold Street	Bridge Street, Coniston	Heaslip Street, Coniston	
	Harper Street	Parkes Street, Helensburgh	Hume Drive, Helensburgh	
	Harry Graham Drive	Cordeaux Road, Mount Kembla	Central Avenue, Mount Kembla	
	Harvey Street	Mulda Street, Dapto	Joan Street, Dapto	
	Hassan Street	Ranchby Avenue, Lake Heights	Lake Heights Road, Lake Heights	
	Hay Avenue	Parkes Street, Helensburgh	Lilyvale Street, Helensburgh	
	Haywards Bay Drive	Yallah Road, Yallah	Wollingurry Street, Haywards Bay	
	Haywards Bay Offload Ramp	HW1 Princes Highway, Yallah	Haywards Bay Road, Haywrards Bay	
	Haywards Bay Onload Ramp	Haywards Bay Road, Haywrards Bay	HW1 Princes Highway, Yallah	
	Headlands Avenue	MR185 Lawrence Hargrave Drive, Austinmer	Yuruga Street, Austinmer	
	Heaslip Street	Gladstone Avenue, Coniston	St Johns Avenue, Mount St Thomas	
	Henley Road	Mary Street, Thirroul	MR185 Lawrence Hargrave Drive, Thirroul	
	Hercules Street	New Dapto Road, Wollongong	Robinson Street, Wollongong	
	Hertford Street	Hooka Creek Road, Berkeley	Sussex Street, Berkeley	
	Hewitts Avenue	MR185 Lawrence Hargrave Drive, Thirroul	MR185 Lawrence Hargrave Drive, Thirroul	
	Hicks Street	HW1 Princes Highway, Russell Vale	Russell Vale Golf Course, Russell Vale	
	High Street	Popes Road, Woonona	Gahans Lane, Woonona	
	Highcroft Boulevarde	Fairwater Drive, Horsley	Bong Bong Road, Horsley	
	Highlands Parade	Hospital Road, Bulli	Sturt Place, Bulli	
	Hillcrest Avenue	Mountain Road, Woonona	HW1 Princes Highway, Woonona	

Road No.	Road Name	Starting point	Finishing point	Comments/Conditions
	Hilltop Avenue	Flagstaff Road, Lake Heights	Noble Parade, Lake Heights	
	Hindmarsh Avenue	Porter Street, North Wollongong	Railway Crescent, North Wollongong	
	Hobart Street	HW1 Princes Highway, Bulli	Haig Road, Bulli	
	Holder Street	Donald Street, Fairy Meadow	Storey Street, Fairy Meadow	
	Hooka Creek Road	MR613 Northcliffe Drive, Berkeley	Fred Finch Park, Berkeley	
	Hope Street	John Street, Towradgi	George Street, Towradgi	
	Hopman Crescent	Nolan Street, Berkeley	Warwick Street, Berkeley	
	Horan Street	Rajani Road, Helensburgh	Parkes Street, Helensburgh	
	Horne Street	Darcy Road, Port Kembla	O'Donnell Street, Port Kembla	
	Horsley Drive	Shone Avenue, Horsley	Bong Bong Road, Horsley	
	Hoskins Avenue	MR522 King Street, Warrawong	Shellharbour Road, Warrawong	
	Hospital Road	HW1 Princes Highway, Bulli	Highlands Parade, Bulli	
	Hume Drive	Parkes Street, Helensburgh	Parkes Street, Helensburgh	
	Huntley Road	Penrose Drive, Dapto	HW1 Princes Highway, Dapto	
	Hurt Parade	Albert Street, Unanderra	Chapman Street, Unanderra	
	Huxley Drive	Horsley Drive, Horsley	Sunnybank Crescent, Horsley	
	Illawarra Street	Church Street, Port Kembla	Shellharbour Road, Warrawong	
	Illowra Crescent	MR522 Shellharbour Road, Primbee	Lakeview Parade, Primbee	
	Immarna Avenue	Yellagong Street, West Wollongong	Euroka Street, West Wollongong	
	Inner Crescent	Flagstaff Road, Warrawong	Cowper Street, Warrawong	
	Investigator Drive	Berkeley Road, Unanderra	Nolan Street, Unanderra	
	Irvine Street	Northfields Lane, Gwynneville	Murpheys Lane, Gwynneville	
	Jacaranda Avenue	Brentwood Avenue, Figtree	O'Briens Road, Figtree	
	Jackson Avenue	MR613 Northcliffe Drive, Warrawong	Stuart Street, Warrawong	

Road No.	Road Name	Starting point	Finishing point	Comments/Conditions
	Jardine Street	Princes Highway, Reidtown	Entire Length, Reidtown	
	Jarvis Road	Lake Avenue, Cringila	Lackawanna Street, Cringila	
	Jemma Street	Farmborough Road, Unanderra	Jenkins Street, Unanderra	
	Jenkins Street	Farmborough Road, Unanderra	Jemma Street, Unanderra	
	Jerematta Street	HW1 Princes Highway, Dapto	Mulda Street, Dapto	
	Joan Street	Thirroul Road, Dapto	Robert Street, Dapto	
	John Street	Towradgi Road, Towradgi	Hope Street, Towradgi	
	John Street	Rose Street, Woonona	Monie Street, Woonona	
	Junction Street	Parkes Street, Helensburgh	Fletcher Street, Helensburgh	
	Jutland Avenue	Lauder Avenue, Wollongong	Union Street, Coniston	
	Kanahooka Road	HW1 Princes Highway, Brownsville	Kanahooka Point, Kanahooka	
	Karingal Avenue	Wyndarra Way, Koonawarra	Gilba Road, Koonawarra	
	Keerong Avenue	HW1 Princes Highway, Russell Vale	Channon Street, Russell Vale	
	Keira Mine Road	Robsons Road, Keiraville	Keira Village Park, Keiraville	
	Keira Street	Smith Street, Wollongong	Crown Street, Wollongong	
	Keira Street	Gipps Street, Wollongong	Smith Street, Wollongong	
	Keira Street	HW1 Crown Street, Wollongong	MR581 Springhill Road, Coniston	
	Kelly Street	Nolan Street, Berkeley	Barber Street, Berkeley	
	Kembla Grange Place	HW1 Princes Highway, Kembla Grange	Kembla Grange Golf Course, Kembla Grange	
	Kembla Street	New Mount Pleasant Road, Balgownie	Balgownie Road, Balgownie	
	Kembla Street	George Hanley Drive, North Wollongong	Bourke Street, North Wollongong	
	Kembla Street	MR581 Corrimal Street, North Wollongong	Edward Street, North Wollongong	
	Kembla Street	Fitzwilliam Street, Port Kembla	Church Street, Port Kembla	
	Kembla Street	Campbell Street, Wollongong	Stewart Street, Wollongong	
	Kemblawarra Road	MR522 King Street, Warrawong	Hoskins Avenue, Warrawong	

Road No.	Road Name	Starting point	Finishing point	Comments/Conditions
	Kendall Street	Meadow Street, Tarrawanna	Meads Avenue, Tarrawanna	
	Kirton Road	Henley Road, Austinmer	Gilchrist Street, Thirroul	
	Koloona Avenue	Carcoola Street, West Wollongong	Walang Avenue, West Wollongong	
	Koorabel Avenue	Euroka Street, West Wollongong	Bukari Street, West Wollongong	
	Kruger Avenue	Boundary Road, Windang	Kruger Avenue, Windang	
	Kulgoa Road	Kareela Road, Woonona	Park Road, Woonona	
	Kundle Street	Coolabah Road, Brownsville	Harvey Street, Dapto	
	Kurrajong Street	Acacia Street, Windang	Wattle Street, Windang	
	Lackawanna Street	Jarvis Road, Cringila	Sheffield Street, Cringila	
	Lady Carrington Road	Otford Road, Otford	Conference Centre, Church Camp, Otford	
393	Lady Wakehurst Drive	MR185 Lawrence Hargrave Drive, Stanwell Tops	McKells Avenue, Waterfall	
	Lake Avenue	MR295 Five Islands Road, Cringila	Flagstaff Road, Lake Heights	
	Lake Heights Road	MR613 Northcliffe Drive, Lake Heights	Flagstaff Road, Lake Heights	
	Lake Parade	Pioneer Road, East Corrimal	Carroll Road, East Corrimal	
	Lakelands Drive	Fowlers Road, Dapto	Fowlers Road, Koonawarra	
	Lakeside Drive	Kanahooka Road, Kanahooka	Fowlers Road, Koonawarra	
	Lakeview Parade	Illowra Crescent, Primbee	Nicolle Road, Primbee	
	Lamerton Drive	O'Briens Road, Figtree	Jacaranda Avenue, Figtree	
	Lang Street	Chalmers Street, Balgownie	Brokers Road, Balgownie	
	Lauder Avenue	Strathearn Avenue, Wollongong	Jutland Avenue, Wollongong	
	Laurina Avenue	Parkes Street, Helensburgh	Blackwell Street, Helensburgh	
	Lavender Street	Francis Street, Bellambi	Gladstone Street, Bellambi	
185	Lawrence Hargrave Drive	HW1 Bulli Pass, Thirroul	F6 Southern Freeway N/B Ramps, Helensburgh	
	Lemrac Avenue	Coxs Avenue, Corrimal	Francis Street, Corrimal	

Road No.	Road Name	Starting point	Finishing point	Comments/Conditions
	Lewis Drive	Murray Park Drive, Figtree	St George Avenue, Figtree	
	Liddle Street	Nicholson Lane, Woonona	Gray Street, Woonona	
	Lilyvale Street	Parkes Street, Helensburgh	Walker Street, Helensburgh	
	Lismore Street	Pioneer Road, Bellambi	Cawley Street, Bellambi	
	London Drive	HW1 Princes Highway, West Wollongong	Therry Street, West Wollongong	
	Longview Crescent	MR185 Lawrence Hargrave Drive, Stanwell Tops	Stonehaven Road, Stanwell Tops	
	Lowden Square	Station Street, Wollongong	Dean Street, Wollongong	
	Lucas Drive	Fairwater Drive, Horsley	Bong Bong Road, Horsley	
	Lucinda Street	Crawford Avenue, Gwynneville	Foley Street, Gwynneville	
	Lysaght Street	HW1 Princes Highway, North Wollongong	Entire Length, North Wollongong	
	MacQuarie Street	New Dapto Road, Gwynneville	Bligh Street, Gwynneville	
	Madoline Street	Sydney Street, Gwynneville	Irvine Street, Gwynneville	
	Mailer Avenue	Strathearn Avenue, Wollongong	McKenzie Avenue, Wollongong	
	Mangerton Road	Norman Street, Mangerton	HW1 Crown Street, Mangerton	
	Margaret Street	Foothills Road, Balgownie	Chalmers Street, Balgownie	
	Marine Drive	Cliff Road, Wollongong	Crown Street, Wollongong	
	Marine Parade	Towradgi Road, Towradgi	Murranar Road, Towradgi	
	Market Place	Market Street, Wollongong	Harbour Street, Wollongong	
	Market Street	Thomas Street, Wollongong	Harbour Street, Wollongong	
	Marshall Mount Road	Huntley Road, Dapto	Calderwood Road, Calderwood	
	Marshall Mount Road North	Marshall Mount Road, Yallah	Entire Road, Yallah	
	Marshall Street	Avondale Road, Dapto	Bong Bong Road, Dapto	
	Mary Street	MR185 Lawrence Hargrave Drive, Thirroul	Henley Road, Thirroul	
602	Masters Road	MR581 Springhill Road, Coniston	The Avenue, Figtree	

Road No.	Road Name	Starting point	Finishing point	Comments/Conditions
	Matilda Way	Winnima Way, Berkeley	Winnima Way, Berkeley	
	Matthews Street	Greenacre Road, Gwynneville	Urunga Street, West Wollongong	
	Maynes Parade	Staff Road, Unanderra	Central Road, Unanderra	
	McCabe Street	HW1 Princes Highway, Dapto	Marshall Street, Dapto	
	McCauley Street	MR185 Lawrence Hargrave Drive, Thirroul	Station Street, Thirroul	
	McGrath Street	Princes Highway, Fairy Meadow	Cabbage Tree Lane, Fairy Meadow	
	McKenzie Avenue	Mailer Avenue, Wollongong	Rowland Avenue, Wollongong	
	McMahon Street	Hamilton Street, Fairy Meadow	Bassett Street, Fairy Meadow	
	McMillan Street	Parkes Street, Helensburgh	Entire Length, Helensburgh	
	McPaul Avenue	Burke Road, Mount Brown	Mount Brown Road, Mount Brown	
	Meadow Street	Foothills Road, Corrimal	Balgownie Road, Balgownie	
	Meads Avenue	Kendall Street, Tarrawanna	Charles Road, Tarrawanna	
	Mercury Street	Sperry Street, West Wollongong	Throsby Drive, Gwynneville	
	Military Road	MR295 Darcy Road, Port Kembla	Gloucester Boulevarde, Port Kembla	
	Miller Street	Auburn Street, Coniston	Tate Street, Coniston	
	Mitchell Road	Alice Street, Woonona	Gray Street, Woonona	
	Monie Street	John Street, Woonona	Greta Street, Woonona	
	Montague Street	Bourke Street, Fairy Meadow	Ajax Avenue, North Wollongong	
	Moombara Street	HW1 Princes Highway, Dapto	Jerematta Street, Dapto	
	Moore Street	Gilchrist Street, Austinmer	MR185 Lawrence Hargrave Drive, Austinmer	
	Moran Avenue	Gladstone Avenue, Mount St Thomas	Taronga Avenue, Mount St Thomas	
	Moray Road	Sturdee Street, Towradgi	Towradgi Road, Towradgi	
	Morrison Avenue	MR185 Lawrence Hargrave Drive, Wombarra	Cater Street, Coledale	
	Mount Brown Road	Burke Road, Mount Brown	HW1 Princes Highway, Mount Brown	

Road No.	Road Name	Starting point	Finishing point	Comments/Conditions
186	Mount Keira Road	MR95 Picton Road, Mount Keira	O'Briens Drift Coal Handling Unit, Mount Keira	
	Mount Keira Road	HW1 Princes Highway, West Wollongong	Elizabeth Drive, Mount Keira	
513	Mount Ousley Road	MR95 Picton Road, Mount Ousley	HW1 Princes Highway, Bulli Tops	
	Mountain Road	Popes Road, Woonona	Hillcrest Avenue, Woonona	
95	Mt Ousley Road	F6 Southern Freeway, Mount Ousley	MR513 Mt Ousley Road, Mount Ousley	
	Mulda Street	Byamee Street, Dapto	Harvey Street, Dapto	
	Murpheys Lane	Robsons Road, Keiraville	Irvine Street, Gwynneville	
	Murranar Road	Marine Parade, Towradgi	Carters Lane, Towradgi	
	Murray Park Road	Bellevue Road, Figtree	O'Briens Road, Figtree	
	Murray Road	Duff Parade, East Corrimal	Cawley Street, East Corrimal	
	Murrogun Crescent	Waples Road, Unanderra	Plumwood Crescent, Unanderra	
	Myee Street	Thirroul Road, Kanahooka	Kanahooka Road, Kanahooka	
	Myrtle Street	Union Street, Coniston	Heaslip Street, Coniston	
	Myrtle Street	Parkes Street, Helensburgh	Boomerang Street, Helensburgh	
	Nannawilli Street	Barnes Street, Berkeley	George Street, Berkeley	
	New Dapto Road	HW1 Crown Street, West Wollongong	MacQuarie Street, Gwynneville	
	New Mount Pleasant Road	Ryan Street, Balgownie	Parrish Avenue, Mount Pleasant	
	Nicholson Lane	HW1 Princes Highway, Woonona	Woonona High School, Woonona	
	Noble Parade	Hilltop Avenue, Lake Heights	Claremont Avenue, Lake Heights	
	Nolan Street	Investigator Drive, Unanderra	HW1 Princes Highway, Unanderra	
	Nolan Street	Investigator Drive, Unanderra	Hertford Street, Berkeley	
	Norman Street	Woodlawn Avenue, Mangerton	Mangerton Road, Mangerton	
613	Northcliffe Drive	MR522 King Street, Warrawong	HW1 Princes Highway, Kembla Grange	
	Northcliffe Drive	MR522 King Street, Warrawong	Illawarra Street, Warrawong	
1	Northern Distributor	Bellambi Lane, Bellambi	HW1 Flinders Street, North Wollongong	

Road No.	Road Name	Starting point	Finishing point	Comments/Conditions
626	Northern Distributor	HW1 Princes Highway, North Wollongong	F6 Southern Freeway, Gwynneville	
	Northfields Avenue	Robsons Road, Keiraville	Irvine Street, Gwynneville	
	Nudjia Street	Central Road, Unanderra	HW1 Princes Highway, Unanderra	
	Oakland Avenue	Boronia Street, Windang	Cedar Avenue, Windang	
	O'Briens Road	Lamerton Drive, Figtree	HW1 Princes Highway, Figtree	
	Ocean Avenue	Beach Drive, Woonona	Royal Crescent, Woonona	
	Ocean Street	Carrington Drive, Bulli	Ocean Park, Bulli	
	Odenpa Road	Derribong Drive, Cordeaux Heights	Derribong Drive, Cordeaux Heights	
	O'Donnell Street	Horne Street, Port Kembla	Church Street, Port Kembla	
	Old Coast Road	MR185 Lawrence Hargrave Drive, Stanwell Park	MR185 Lawrence Hargrave Drive, Stanwell Park	
95	Old Mount Ousley Road	Princes Highway, Fairy Meadow	F6 Southern Freeway, Mount Ousley	
295	Old Port Road	Flinders Street, Port Kembla	Darcy Road, Port Kembla	
95	Old Princes Highway	HW1 Princes Highway, North Wollongong	MR95 Old Mount Ousley Road, Fairy Meadow	
	Old Station Road	Parkes Street, Helensburgh	Foster Street, Helensburgh	
	Olympic Boulevarde	Military Road, Port Kembla	Port Kembla Swimming Pool, Port Kembla	
	Organs Road	HW1 Princes Highway, Bulli	Hospital Road, Bulli	
	Osborne Street	Unara Road, Dapto	Bong Bong Road, Dapto	
	Otford Road	Walker Street, Helensburgh	MR393 Lady Wakehurst Drive, Stanwell Tops	
	Owen Street	Franklin Avenue, Bulli	Carrington Drive, Bulli	
	Oxlade Street	Bruce Road, Warrawong	Inner Crescent, Warrawong	
	Pankhurst Avenue	Vereker Street, Fairy Meadow	McGrath Street, Fairy Meadow	
	Panorama Drive	Waples Road, Unanderra	Lyrebird Way, Farmborough Heights	
	Park Avenue	Blackwell Street, Helensburgh	Boomerang Street, Helensburgh	
	Park Road	Rothery Street, Bellambi	Railway Street, East Corrimal	

Road No.	Road Name	Starting point	Finishing point	Comments/Conditions
	Park Road	HW1 Princes Highway, Bulli	Trinity Row, Bulli	
	Park Road	Mitchell Road, Woonona	Beach Drive, Woonona	
	Parkes Street	MR678 Old Princes Highway, Helensburgh	Walker Street, Helensburgh	
	Parkes Street	Walker Street, Helensburgh	Old Station Road, Helensburgh	
	Parkes Street	Cowper Street, Port Kembla	Shellharbour Road, Port Kembla	
	Parkway Avenue	Winnima Way, Berkeley	Winnima Way, Berkeley	
	Parrish Avenue	New Mount Pleasant Road, Mount Pleasant	Entire Road, Mount Pleasant	
	Parsons Street	Armstrong Street, Keiraville	Robsons Road, Keiraville	
	Patterson Road	MR185 Lawrence Hargrave Drive, Coalcliff	MR185 Lawrence Hargrave Drive, Coalcliff	
	Penrose Drive	Goolagong Street, Dapto	Huntley Road, Dapto	
	Phillip Street	The Lookout, Thirroul	MR185 Lawrence Hargrave Drive, Thirroul	
95	Picton Road	MR513 Mt Ousley Road, Mount Ousley	Wollondilly Shire Boundary, Cordeaux Dam	
	Pioneer Drive	Harriet Spearing Drive, Woonona	Bellambi Lane, Bellambi	
	Pioneer Road	Bellambi Lane, Bellambi	Carters Lane, Towradgi	
	Plateau Road	Brendena Gardens, Stanwell Tops	Annesley Avenue, Stanwell Tops	
	Pleasant Avenue	Virginia Street, North Wollongong	Blacket Street, North Wollongong	
	Plumwood Crescent	Tamarind Drive, Unanderra	Murrogun Crescent, Unanderra	
	Point Street	HW1 Princes Highway, Bulli	Blackall Street, Bulli	
	Pooraka Avenue	Gundarin Street, West Wollongong	Therry Street, West Wollongong	
	Popes Road	HW1 Princes Highway, Woonona	Mountain Road, Woonona	
	Poplar Avenue	Staff Road, Unanderra	Coachwood Drive, Unanderra	
671	Port Kembla Road	MR581 Springhill Road, Coniston	Coal Loader, Coniston	
	Porter Street	Foley Street, Gwynneville	Hindmarsh Avenue, North Wollongong	

Road No.	Road Name	Starting point	Finishing point	Comments/Conditions
	Powell Street	HW1 Crown Street, West Wollongong	Woodlawn Avenue, West Wollongong	
	Prince Edward Drive	Kanahooka Road, Brownsville	Yalunga Street, Dapto	
678	Princes Highway	MR185 Lawrence Hargrave Drive, Helensburgh	F6 Southern Freeway, Bulli Tops	
	Princes Highway	HW1 Bellambi Lane, Russell Vale	MR95 Old Mount Ousley Road, Fairy Meadow	
1	Princes Highway	F6 Southern Freeway, Sublime Point	Bellambi Lane, Russell Vale	
1	Princes Highway	MR295 Five Islands Road, Unanderra	Shellharbour City Boundary, Yallah	
678	Princes Highway	F6 Southern Freeway, Waterfall	MR185 Lawrence Hargrave Drive, Helensburgh	
1	Princes Highway	Mount Keira Road, West Wollongong	MR295 Five Islands Road, Unanderra	
	Pringle Road	Caldwell Avenue, Tarrawanna	Douglas Road, Tarrawanna	
	Quilkey Place	HW1 Princes Highway, Bulli	Gwyther Avenue, Bulli	
	Railway Crescent	Porter Street, North Wollongong	Hindmarsh Avenue, North Wollongong	
	Railway Parade	MR185 Lawrence Hargrave Drive, Thirroul	Entire Length, Thirroul	
	Railway Parade	HW1 Crown Street, Wollongong	Governors Lane, Wollongong	
	Railway Parade	Park Road, Woonona	Harriet Spearing Drive, Woonona	
	Railway Street	Park Road, Bulli	Station Street, Bulli	
	Railway Street	Underwood Street, Corrimal	Pioneer Road, East Corrimal	
	Rajani Road	Parkes Street, Helensburgh	Horan Street, Helensburgh	
	Ralph Black Drive	Montague Street, North Wollongong	Montague Street, North Wollongong	
	Ramah Avenue	Brokers Road, Mount Pleasant	Foothills Road, Mount Ousley	
	Ranchby Avenue	Claremont Avenue, Lake Heights	Hassan Street, Lake Heights	
	Rawlinson Avenue	Gladstone Avenue, Wollongong	Rowland Avenue, Wollongong	
	Raymond Road	MR185 Lawrence Hargrave Drive, Thirroul	Station Street, Thirroul	

Road No.	Road Name	Starting point	Finishing point	Comments/Conditions
	Red Ash Drive	Gahans Lane, Woonona	Woodland Avenue, Woonona	
	Redman Avenue	Arthur Street, Thirroul	Kirton Road, Thirroul	
	Reserve Street	Robsons Road, Keiraville	Gilmore Street, West Wollongong	
	Reservoir Street	Suvla Street, Port Kembla	Gloucester Boulevarde, Port Kembla	
	Ridley Parade	Central Road, Unanderra	Albert Street, Unanderra	
	Robbins Creek Drive	Horsley Drive, Horsley	Bong Bong Road, Horsley	
	Robert Street	Byamee Street, Dapto	Thirroul Road, Kanahooka	
	Robert Street	Russell Street, Woonona	Campbell Street, Woonona	
	Robinson Street	Hercules Street, Wollongong	Denison Street, Wollongong	
	Robson Road	Princes Highway, Corrimal	Bloomfield Avenue, Corrimal	
	Robsons Road	Mount Keira Road, West Wollongong	Binda Street, Keiraville	
	Rose Street	William Street, Keiraville	Robsons Road, Keiraville	
	Rose Street	Mitchell Street, Woonona	John Street, Woonona	
	Rosemont Street	Urunga Street, West Wollongong	Dempster Street, West Wollongong	
	Rosemont Street	Dempster Street, West Wollongong	Greenacre Road, West Wollongong	
	Rothery Street	Princes Highway, Corrimal	Cawley Street (2nd Occ), Bellambi	
	Rowland Avenue	Gladstone Avenue, Wollongong	Mangerton Road, Mangerton	
	Royal Crescent	Ocean Avenue, Woonona	Dorrigo Avenue, Woonona	
	Russell Street	Dymock Street, Balgownie	Balmoral Street, Balgownie	
	Russell Street	Princes Highway, Corrimal	Underwood Street, Corrimal	
	Russell Street	HW1 Princes Highway, Woonona	Robert Street, Woonona	
	Ryan Street	Dymock Street, Balgownie	Balmoral Street, Balgownie	
	Sassafrass Avenue	Boronia Street, Windang	Cedar Avenue, Windang	
	Sea Foam Avenue	Church Street, Thirroul	The Lookout, Thirroul	
	Sellers Crescent	Cawley Road, Bellambi	Rothery Street, Bellambi	

Road No.	Road Name	Starting point	Finishing point	Comments/Conditions
	Shaftsbury Avenue	Abercrombie Street, West Wollongong	London Drive, West Wollongong	
	Sheaffes Road	West Dapto Road, Kembla Grange	Entire Road, West Dapto	
	Sheffield Street	Jarvis Road, Cringila	Cringila Primary School, Cringila	
522	Shellharbour Road	MR522 King Street, Primbee	Sthn Abut Windang Bridge, Windang	
	Shellharbour Road	MR522 King Street, Primbee	Entire Length, Warrawong	
	Shellharbour Road	Boundary Road, Windang	Wattle Street, Windang	
	Shone Avenue	West Dapto Road, West Dapto	Horsley Drive, Horsley	
	Short Street	Princes Highway, Corrimal	Ziems Park, Corrimal	
	Sierra Drive	Fairwater Drive, Horsley	Bong Bong Road, Horsley	
	Smith Street	Belmore Street, Wollongong	Harbour Street, Wollongong	
6006	Southern Freeway	MR95 Picton Road, Mount Ousley	HW1 Princes Highway Junction, Yallah	
6006	Southern Freeway	HW1 Princes Highway Junction, Waterfall	MR678 Old Princes Highway Junction, Bulli Tops	
	Spearing Street	Sydney Street, Gwynneville	Irvine Street, Gwynneville	
	Sperry Street	Mercury Street, West Wollongong	New Dapto Road, West Wollongong	
	Spring Street	Mount Keira Road, West Wollongong	Allen Street, West Wollongong	
581	Springhill Road	MR295 Five Islands Road, Cringila	Swan Street, Coniston	
	Squires Way	Elliotts Road, Fairy Meadow	Virginia Street, North Wollongong	
	St George Avenue	Bellevue Road, Figtree	Lewis Drive, Figtree	
	St Johns Avenue	Western Avenue, Mangerton	The Avenue, Mount St Thomas	
	Staff Road	Central Road, Unanderra	Poplar Avenue, Unanderra	
	Staff Street	HW1 Crown Street, Wollongong	HW1 Crown Street, Wollongong	
	Stafford Road	Cordeaux Road, Mount Kembla	Benjamin Road, Mount Kembla	
	Stanhope Street	HW1 Princes Highway, Woonona	Greta Street, Woonona	
	Station Street	Railway Street, Bulli	HW1 Princes Highway, Bulli	

Road No.	Road Name	Starting point	Finishing point	Comments/Conditions
	Station Street	Unara Road, Dapto	Bong Bong Road, Dapto	
	Station Street	Pioneer Road, East Corrimal	Duff Parade, East Corrimal	
	Station Street	MacCauley Street, Thirroul	Thomas Gibson Park, Thirroul	
	Station Street	HW1 Crown Street, Wollongong	Lowden Square, Wollongong	
	Stewart Street	Harbour Street, Wollongong	Church Street, Wollongong	
	Stirling Street	Annesley Avenue, Stanwell Tops	Brendena Gardens, Stanwell Tops	
	Stonehaven Road	MR185 Lawrence Hargrave Drive, Stanwell Tops	Brendena Gardens, Stanwell Tops	
	Storey Street	Holder Street, Fairy Meadow	Elliotts Road, Fairy Meadow	
	Strathearn Avenue	Lauder Avenue, Wollongong	Rawlinson Avenue, Wollongong	
	Strone Avenue	Dumfries Lane, Mount Ousley	MR95 Old Mount Ousley Road, Mount Ousley	
	Stuart Park Access Road	Cliff Road, North Wollongong	Entire Length, North Wollongong	
	Stuart Street	Parkes Street, Helensburgh	Lilyvale Street, Helensburgh	
	Stuart Street	Jackson Avenue, Warrawong	Walker Street, Warrawong	
	Sturdee Street	Pioneer Road, Towradgi	Moray Road, Towradgi	
	Sublime Point Lookout Road	MR678 Princes Highway, Bulli Tops	Entire Length, Bulli Tops	
	Sussex Street	Essex Street, Berkeley	MR613 Northcliffe Drive, Berkeley	
	Suvla Street	Military Road, Port Kembla	Gallipoli Street, Port Kembla	
	Swan Street	MR581 Corrimal Street, Coniston	Keira Street, Coniston	
	Sydney Street	Madoline Street, Gwynneville	Spearing Street, Gwynneville	
	Tabratong Road	Walker Street, Helensburgh	Otford Road, Helensburgh	
	Tamarind Drive	Coachwood Drive, Unanderra	Plumwood Crescent, Unanderra	
	Tannery Street	HW1 Princes Highway, Unanderra	Blackman Parade, Unanderra	
	Taronga Avenue	Gladstone Avenue, Mount St Thomas	Heaslip Street, Mount St Thomas	
	Tarrawanna Road	Princes Highway, Corrimal	Meadow Street, Tarrawanna	

Road No.	Road Name	Starting point	Finishing point	Comments/Conditions
	Tate Street	Miller Street, Coniston	Bridge Street, Coniston	
	Temple Road	MR185 Lawrence Hargrave Drive, Helensburgh	Walker Street, Helensburgh	
	Terania Street	HW1 Princes Highway, Russell Vale	York Road, Russell Vale	
	Thames Street	HW1 Princes Highway, West Wollongong	Therry Street, West Wollongong	
	The Avenue	HW1 Princes Highway, Figtree	Taronga Avenue, Mount St Thomas	
	The Crescent	Old Station Road, Helensburgh	The Ridge, Helensburgh	
	The Esplanade	MR185 Lawrence Hargrave Drive, Thirroul	Arthur Street, Thirroul	
	The Grove	Gilchrist Street, Austinmer	MR185 Lawrence Hargrave Drive, Austinmer	
	The Lookout	Sea Foam Avenue, Thirroul	Phillip Street, Thirroul	
	The Mall	Thames Street, West Wollongong	London Drive, West Wollongong	
	The Parkway	Balgownie Road, Balgownie	Brokers Road, Mount Pleasant	
	The Ridge	The Crescent, Helensburgh	Fletcher Street, Helensburgh	
	Therry Street	Thames Street, West Wollongong	London Drive, West Wollongong	
	Third Avenue	Bruce Road, Warrawong	Greene Street, Warrawong	
	Thirroul Road	Joan Street, Dapto	Kanahooka Road, Kanahooka	
	Thompson Street	Campbell Street, Woonona	Mitchell Road, Woonona	
	Throsby Avenue	Lucas Drive, Horsley	Denham Drive, Horsley	
	Throsby Drive	Mercury Street, Gwynneville	HW1 Flinders Street, Wollongong	
	Towradgi Road	Princes Highway, Towradgi	Marine Parade, Towradgi	
	Tresnan Street	Blackman Parade, Unanderra	Cummins Street, Unanderra	
	Trinity Row	Beach Street, Bulli	Farrell Road, Bulli	
	Tucker Avenue	Frost Parade, Balgownie	Duncan Street, Balgownie	
	Turpin Avenue	MR522 King Street, Warrawong	Shellharbour Road, Warrawong	
	Unara Road	Station Street, Dapto	HW1 Princes Highway, Dapto	

Road No.	Road Name	Starting point	Finishing point	Comments/Conditions
	Underwood Street	Tarrawanna Road, Corrimal	Collins Street, Corrimal	
	Union Street	Jutland Avenue, Coniston	Myrtle Street, Coniston	
	University Avenue	Irvine Street, Gwynneville	Porter Street, Gwynneville	
	Unnamed Road	Benjamin Road, Mount Kembla	Stafford Road, Mount Kembla	
	Unnamed Road	Berkeley Road, Unanderra	Nan Tien Temple, Unanderra	
	University of Wollongong Access Road	Northfields Avenue, Gwynneville	Northfields Avenue, Gwynneville	
	Uralba Street	Pookara Avenue, West Wollongong	Bellevue Road, Figtree	
	Ursula Road	Franklin Avenue, Bulli	Trinity Row, Bulli	
	Urunga Street	Matthews Street, West Wollongong	Rosemont Street, West Wollongong	
	Vera Street	Foster Street, Helensburgh	Helensburgh Railway Station, Helensburgh	
	Vereker Street	Hamilton Street, Fairy Meadow	Cabbage Tree Lane, Fairy Meadow	
	Vickery Street	Acacia Avenue, Gwynneville	Gipps Road, Gwynneville	
	Virginia Street	MR581 Bourke Street, North Wollongong	George Hanley Drive, North Wollongong	
	Vista Avenue	Waples Road, Farmborough Heights	Panorama Drive, Farmborough Heights	
	Walang Avenue	Koloona Avenue, West Wollongong	Uralba Street, West Wollongong	
	Waley Avenue	Bott Drive, Bellambi	Armour Street, Bellambi	
	Walker Street	MR185 Lawrence Hargrave Drive, Helensburgh	Parkes Street, Helensburgh	
	Walker Street	Parkes Street, Helensburgh	Robertson Street, Helensburgh	
	Walker Street	Stuart Street, Warrawong	MR613 Northcliffe Drive, Warrawong	
	Wallabah Way	Byamee Street, Koonawarra	Lakeside Drive, Koonawarra	
	Wallawa Street	Bellevue Road, Figtree	Harry Graham Park, Figtree	
	Waples Road	Farmborough Road, Unanderra	Vista Avenue, Farmborough Heights	
	Waratah Street	Acacia Street, Windang	Wattle Street, Windang	
	Warwick Street	Nolan Street, Berkeley	Hopman Crescent, Berkeley	

Road No.	Road Name	Starting point	Finishing point	Comments/Conditions
	Wattle Street	Flagstaff Road, Warrawong	MR295 Five Islands Road, Warrawong	
	Wattle Street	MR522 Shellharbour Road, Windang	Shellharbour Road, Windang	
	Wentworth Street	Darcy Road, Port Kembla	Cowper Street, Port Kembla	
	Werowi Street	HW1 Princes Highway, Dapto	Mulda Street, Dapto	
	Werringa Avenue	Buena Vista Avenue, Lake Heights	Flagstaff Road, Lake Heights	
	West Dapto Road	HW1 Princes Highway, Kembla Grange	Shone Avenue Wongawilli	
	Western Avenue	St Johns Avenue, Mangerton	Woodlawn Avenue, Mangerton	
	Whitty Road	Walker Street, Helensburgh	Bulgo Road, Helensburgh	
	Wilga Street	Collins Street, Corrimal	Rothery Street, Corrimal	
	Wilkinson Street	MR613 Northcliffe Drive, Berkeley	Winnima Way, Berkeley	
	Wilkinson Street	Winnima Way, Berkeley	MR613 Northcliffe Drive, Berkeley	
	William Beach Road	Edgeworth Avenue, Koonawarra	Webb Park, Koonawarra	
	William Street	Gipps Road, Keiraville	Robsons Road, Keiraville	
	Windang Road	Lakeview Parade, Primbee	MR522 Shellharbour Road, Primbee	
	Winnima Way	Wilkinson Street, Berkeley	Wilkinson Street, Berkeley	
	Wollonyuh Crescent	Huxley Drive, Horsley	Huxley Drive, Horsley	
	Wongawilli Road	Shone Avenue, Wongawilli	Jersey Farm Rd Wongawilli	
	Woodland Avenue	Red Ash Drive, Woonona	HW1 Princes Highway, Woonona	
	Woodlawn Avenue	St Johns Avenue, Mangerton	Powell Street, West Wollongong	
	Wyllie Road	West Dapto Road, Kembla Grange	Wollongong Lawn Cemetery, Kembla Grange	
	Wyndarra Way	Lakelands Drive, Koonawarra	Lakelands Drive, Koonawarra	
	Yallah Road	Marshall Mount Road, Yallah	HW1 Princes Highway, Yallah	
	Yalunga Street	Barellen Street, Dapto	HW1 Princes Highway, Dapto	
	Yellagong Street	Mount Keira Road, West Wollongong	Pooraka Avenue, West Wollongong	

Road No.	Road Name	Starting point	Finishing point	Comments/Conditions
	York Road	Alice Street, Woonona	Bellambi Lane, Bellambi	
	Yuruga Street	Headlands Avenue, Austinmer	MR185 Lawrence Hargrave Drive, Austinmer	
	Zelang Avenue	Uralba Street, Figtree	Bellevue Road, Figtree	
		WESTERN REC	ZION	
000	1 G P		T	D MUCE
000	Havannah St, Panorama Ave, Conrod Straight {Mt Panorama racing circuit}, Bathurst	Junction of Havannah and Rocket Sts	Entry to Bathurst Goldfields premises	Return journey MUST follow inbound route
000	Mingelo, Derribong and Dugga Sts, Peak Hill	Newell Hwy (SH17)	Newell Hwy (SH17)	
000	Currajong, Victoria, High and Bushman Sts, Parkes	Clarinda St (MR61)	Bogan St (SH17)	
000	Court, Gap and Want Sts, Parkes	Currajong St	Russell St (MR233)	
000	High St, Parkes	Gap St	Clarinda St (MR61)	
000	Church, Hill and Victoria Sts, Parkes	Bogan St (SH17)	Currajong St	
000	Grenfell and Forbes Sts, Parkes	Bogan St (SH17)	Hartigan Ave (SH17)	
000	Woodward, Fisher and Medlyn Sts, Parkes	Forbes Rd (SH17)	Forbes Rd (SH17)	
000	Russell St (MR233), Parkes	Orange Rd (MR61)	Dwyer's Rd	
000	Danilenko St, Parkes	Russell St	Western Road Liners premises	
000	Barton, Lorking and Webb Sts, Parkes	Danilenko St	Newell Hwy (SH17)	
000	Court, Harold and Browne Sts, Forbes	Newell Hwy (SH17)	Newell Hwy (SH17)	
SH5	Great Western Highway	Junction of SH5 and SH 18 (Castlereagh Highway)	Junction SH5 and MR184(Bells Line of Road)	
SH5	Great Western Highway	Junction SH5 and Main St, Lithgow	Mt York Rd, Mt Victoria	Suitable for EASTBOUND TRAVEL ONLY
SH18	Castlereagh Highway	Ilford, junction SH18 and MR215	Junction of SH5 and SH18	
	Bells Line of Road – Chifley Rd – Mort St – Lithgow St – Main St, Lithgow	Great Western Highway	Intersection with Darling Causeway and Bells Line of Road	Suitable for WESTBOUND TRAVEL ONLY Darling Causeway between Bell and Mt Victoria suitable for travel in both directions

Road No.	Road Name	Starting point	Finishing point	Comments/Conditions
000	Brilliant, William, Rocket and Havannah Sts, Bathurst	Mitchell Highway	Railway Station	entry to Bathurst Railway Station
000	Havannah St, Bathurst	Railway Station	Mitchell Highway	exit from Bathurst Railway Station
000	Fitzroy and Talbragar Sts, Dubbo	Mitchell Highway	Railway Station	
000	Talbragar, Darling and Erskine Sts, Dubbo	Railway Station	Newell Highway	
000	Talbragar, Fitzroy and Wingewarra Sts, Birch and Viceroy Avenues and Mountbatten Drive, Dubbo	Railway Station	Frasers Coach Depot	
000	Eskbank Street, Railway Parade, Padley Street, Hosking Avenue, Roy Street, Read Avenue, Tank Street, Bridge Street, Lithgow	Mort Street	Mort Street	access to Lithgow Railway Station direction of travel as indicated by street order
000	Bromide, Beryl, Crystal and Bagot Streets, Broken Hill	Crystal Street	Crystal Street	access between Broken Hill Railway Station and Tourist Information Centre [bus depot]
000	Burrendong Way [RR573], Burrendong Dam Road, Fashions Mount Road, Tara Road to Sport & Recreation Camp & return	Mitchell Highway [SH7]	Mitchell Highway	
000	Willie and Wamboin Streets, Gilgandra	Newell Highway	Oxley Highway	
	T	SOUTH WESTERN	REGION	
	Yass to Cootamundra	Comur St – Yass	Cootamundra Railway Stn	Via Yass Junction (Faulder AV), Bowning, Binalong, Galong, Wallenbeen, Harden
	Victorian Border to Barooga	Victorian Border	Vermont St Barooga	Via Nanguria St, Barooga; Corowa Rd via MR550; Deniliquin Rd Tocumwal; SH17 Newell Hwy Tocumwal.
22	Silver City Highway	Nevill Street, Wentworth	Sturt Highway, Buronga	
14	Sturt Highway	Silver City Highway	NSW / Vic Border, Mildura	
000	Delta Road	Silver City Highway, Wentworth	Silver City Highway, Curlwaa	

Road No.	Road Name	Starting point	Finishing point	Comments/Conditions
	The following route in the township of Deniliquin	Cobb Highway	Cobb Highway	The following route through Deniliquin must be followed: Cobb Hwy, right into Napier St, left into Whitelock St, left in Hardinge St then left onto the Cobb Hwy. Buses temporarily permitted to travel in the opposite direction to that listed so as to access the northern bus stop on Whitelock St until works are completed at the bus stop on the southern side of Whitelock St.
000	Tallawalla Road, Dareton	Silver City Highway	Boronia Road	
	Murray St Tocumwal	Deniliquin Rd Tocumwal	Barooga St, Tocumwal	
	Barooga St, Tocumwal	Murray St, Tocumwal	Morris St, Tocumwal	
	Morris St, Tocumwal	Barooga St, Tocumwal	Deniliquin St, Tocumwal	
000	Streets within the township of Wentworth			
	Sandwych Street	Bridge Street	Beverley Street	
	Adams Street	Adelaide Street	Sandwych Street	
	Adelaide Street	Beverley Street	Darling Street	
	Short Street	Adelaide Street	Cadell Street	
	Murray Street	Short Street	Beverley Street	
	Cadell Street	Short Street	West Street	
	Beverley Street	Cadell Street	Francis Street	
	Author Street	Beverley Street	Darling Street	
	Francis Street	Beverley Street	Darling Street	
	Nevill Street	Adam Street	Darling Street	
	Darling Street	Nevill Street	Adelaide Street	
	Wentworth Street	Armstrong Avenue	Emily Street	
	Emily Street	Wentworth Street	William Street	
	Armstrong Avenue	Darling River Bridge	Wentworth Showgrounds	
239	Henry Lawson Way	Young/Weddin Boundary	Iandra Avenue, Young	
000	Iandra Avenue, Young	Henry Lawson Way	Olympic Hwy (MR78)	

Road No.	Road Name	Starting point	Finishing point	Comments/Conditions
78	Olympic Hwy	Iandra Avenue, Young	Hovell St, Cootamundra	The following route through Young must be followed: Elizabeth St, William St, Zouch St, Cloete St Main St and Short St.
000	Lovell Street, Young	Zouch Street	Main Street	
000	Main Street, Young	Lovell Street	30 metres north of Lovell Street to Railway Station	
000	Lynch Street, Young	30 metres north of Lynch Street	Lovell Street	
000	Zouch Street, Young	Lovell Street	Cloete Street	
000	Cloete Street, Young	Zouch Street	Main Street	
000	Main Street, Young	Cloete Street	Short Street	
78	Short Street, Young	Main Street	Campbell Street	
000	Hovell Street, Cootamundra	Olympic Highway (MR78)	Rail/Coach Interchange at Cootamundra Railway Station	

Appendix B – Routes $\,$ assessed as NOT suitable for Controlled Access Buses *

NORTHERN REGION

Road No.	Road Name	Starting point	Finishing point	Comments/Conditions
76	Waterfall Way	Bellingen	Dorrigo	

HUNTER REGION

Road No	Road Name	Starting point	Finishing point	Comments/Conditions
	NOT APPLICABLE			

SYDNEY REGION

a pt			
	State Roads		
Road Name	Starting Point	Finishing Point	
Galston Rd	Mountview Pde, Hornsby Heights	Calderwood Rd, Galston	
Military Rd – Bradleys Head Rd – Athol Wharf Rd	Spit Rd, Mosman	Taronga Zoo Wharf	
Banks	stown City Council		
Christina Rd – Waldron Rd Carlingford St	Woodville Rd, Villawood	Clapham Rd, Regents Park	
Blue Mo	ountains City Council		
Mount Wilson Rd	Bells Line of Road	Mount Wilson	
Rand	wick City Council		
Botany St	Anzac Pde, Kingsford	Bunnerong Rd, Kingsford	
Doncaster Ave – Abbotsford St	Alison Rd, Kensington	Anzac Pde, Kensington	
Syd	ney City Council		
Bourke St – Phillip St	Botany Rd, Alexandria	Elizabeth St, Redfern	
Dunning Ave	Cressey Sy, Rosebery	Gardeners Rd, Rosebery	
Elizabeth St – Redfern St – Chalmers St	Bourke St, Waterloo	Cleveland St, Redfern	
Joynton Ave	Epsom Rd, Zetland	O'Dea Ave, Zetland	
Mentmore Ave	Cressey Sy, Rosebery	Harcourt Pde, Rosebery	

SOUTHERN REGION

Road No	Road Name	Starting point	Finishing point	Comments/Conditions
HW25	Illawarra hwy	Bottom of Macquarie Pass, Tongarra	MR264 Jamberoo Mountain Rd Robertson	
MR264	Jamberoo Mountain Rd	Jamberoo Mountain Lodge Jamberoo	Knights Hill Rd	
MR261	Moss Vale – Nowra Rd	Myra Vale Rd Fitzroy Falls	Main Rd at Cambewarra	

^{*} This is a list of roads that have been assessed and determined to be unsuitable for Controlled Access Bus operations. If a road does not appear on this list it DOES NOT mean that the road IS suitable for a Controlled Access Bus. Controlled Access Buses can only operate on roads meeting the requirements of the Roads and Traffic Authority's manual on Route Assessment for 14.5 metre buses.

WESTERN REGION

Road No	Road Name	Starting point	Finishing point	Comments/Conditions
MR253	Jenolan Caves Rd	Intersection MR253 and Great Western Hwy (SH5) at Hartley	Jenolan Caves	
MR 253	Jenolan Caves Rd (via Oberon)	Jenolan Caves	Intersection MR253 and Great Western Hwy (SH5) at Bathurst	
SH5	Great Western Highway	Mt York Rd, Mt Victoria	Junction SH5 and Main St, Lithgow	Unsuitable for WESTBOUND TRAVEL ONLY
	Bells Line of Road— Chifley Rd – Mort St – Lithgow St – Main St, Lithgow	Great Western Highway	Intersection with Darling Causeway and Bells Line of Road	Unsuitable for EASTBOUND TRAVEL ONLY
MR54	Bathurst-Ilford Road	Castlereagh Hwy [SH18]	Great Western Hwy [SH5]	
MR216	Sofala-Mudgee Road	Bathurst-Ilford Rd [MR54]	Castlereagh Hwy [SH18]	

SOUTH WESTERN REGION

Road No	Road Name	Starting point	Finishing point	Comments/Conditions
	NOT APPLICABLE			

ROAD TRANSPORT (GENERAL) ACT 2005

Class 3 26-metre B-Double Exemption Notice 2010

I, Michael Bushby, Chief Executive of the Roads and Traffic Authority, pursuant to Part 2 Division 5, of the Road Transport (Mass, Loading and Access) Regulation 2005, do, by this Notice exempt the vehicles described in Part 2 of the Schedule to this Notice from the dimensions, as specified in this Notice, set out in Schedule 2 to the Road Transport (Vehicle Registration) Regulation 2007, subject to any conditions or requirements set out in the Schedule below.

MICHAEL BUSHBY, Chief Executive, Roads and Traffic Authority

SCHEDULE

Explanatory Note:

This Notice replaces the 26-metre B-Double Exemption Notice 2005, that was published in Government Gazette No. 142 at pages 9793 to 9795 on 25 November 2005 and subsequently amended from time to time.

PART 1 – PRELIMINARY

1.1 Citation

This Notice may be cited as the Class 3 26-metre B-Double Exemption Notice 2010.

1.2 Commencement

This Notice takes effect on 1 October 2010.

1.3 Effect

This Notice remains in force up to and including 30 September 2015 unless it is amended or repealed earlier.

1.4 Interpretation

- 1.4.1 Unless stated otherwise in Part 5 of this Notice, the words and expressions used in this Notice have the same meaning as those defined in Road Transport (General) Act 2005.
- 1.4.2 Except where a contrary intention is indicated, the index and notes in the text of this Notice do not form part of this Notice.

PART 2 – APPLICATION

2.1 Application

- 2.1.1 This Notice applies to a B-Double where the combination exceeds the dimension limit specified in clause 74(1)(a) of Schedule 2 to the Road Transport (Vehicle Registration) Regulation 2007, but does not exceed 26-metres.
- 2.1.2 This Notice applies provided that the combination, of the kind described in 2.1.1, is operated in accordance with the provisions of Part 3 Operating and Travel Requirements.

Note: This notice applies to B-Doubles longer than 25-metres that comply with the requirements of this Notice. B-Doubles carrying loads of livestock or motor vehicles are permitted to operate at 26 metres. However, this Notice does not provide an exemption from the dimension limit in Clause 74(1)(c) [dimension of car carriers] or Clause 74(2) [dimension of trailer sets of B-Doubles carrying cattle, sheep, pigs or horses which limits the deck length] of Schedule 2 to the Road Transport (Vehicle Registration) Regulation 2007.

PART 3 – OPERATING AND TRAVEL CONDITIONS

3.1 Operating Conditions

- 3.1.1 All requirements and conditions of this Notice are to be observed when a vehicle is operating as a B-Double pursuant to this Notice.
- 3.1.2 All requirements of the Class 2 B-Double Notice 2010 must be complied with unless the requirement is inconsistent with a provision of this Notice, in which case this Notice prevails.
- 3.1.3 Except where a contrary intention is stated by this Notice, a vehicle operating under this Notice must comply with the statutory requirements of the road transport legislation as defined by section 5 of the Road Transport (General) Act 2005.
- 3.1.4 A copy of this Notice, must be carried in the driving compartment, and must be produced in response to a request by a police officer or an authorised officer.

3.2 Travel Conditions

- 3.2.1 A B-Double operating under this notice may only be driven or stood on routes approved for:
 - a) 25-metre B-doubles under the Class 2 B-Double Notice 2010.
 - b) Road trains under the Class 2 Road Train Notice 2010.

PART 4 – SPECIAL REQUIREMENTS

4.1 Dimensions

4.1.1 The laden or unladen dimensions of a B-Double (including any fittings) must not exceed 26 metres and the distance from centreline of the king-pin of the first trailer to the rear of the combination must not exceed 20.6 metres.

Note: A B-Double may not comprise of a semi-trailer where the distance from the king-pin to the rear of that trailer exceeds 12.3 metres.

4.2 Front Under-run Protection Systems

- 4.2.1 The prime mover must:
 - a) be a Front Under-run Protection Vehicle, which is fitted with an Approval Plate that is affixed on the vehicle cabin and in the proximity of the vehicle's CPA (Compliance) plate/label. The approval plate must be clearly visible to, and readable by, a Police Officer or an Authorised Officer; or
 - b) be fitted with a Front Under-run Protection Device which is fitted with an Approval Plate that is clearly visible to, and readable by, a Police Officer or an Authorised Officer.
- 4.2.2 Any protrusion fitted to the front of a prime mover, must be fitted with an Approval Plate, that is clearly visible to, and readable by, a Police Officer or an Authorised Officer. The Approval Plate must stipulate either that the protrusion is a Front Under-run Protection Device as outlined in 4.2.1 (b) or that the fitted protrusion does not negate the prime mover's compliance with 4.2.1.

Note: Protrusions covered by 4.2.2 are fittings such as 'Bull-bars', 'Roo-bars', 'Nudge-bars' 'Cow-catchers' etc. It does not include driving lights, fog lights, 'running' lights, aerials etc (see clause 2 of Schedule 2 of the Road Transport (Mass, Loading and Access) Regulation 2005).

To comply with 4.2 all vehicles will require an approval plate on their protrusion. Some vehicles may require two approval plates – one on the protrusion and one on the cab of the vehicle.

4.3 Cabin strength

- 4.3.1 The prime mover must comply with Regulation No. 29 made under the UN ECE Agreement (UN ECE R29) for cabin strength.
- 4.3.2 A vehicle complying with Clause 4.3.1 must be fitted with an Approval Plate that is affixed on the vehicle cabin and in the proximity of the vehicle CPA (Compliance) plate/label. The approval plate must be clearly visible to, and readable by, a Police Officer or an Authorised Officer.

4.4 Prime mover must not have a load carrying area

- 4.4.1 The prime mover must not have a load carrying area.
- 4.4.2 For the purposes of Clause 4.4.1, a load does not include:
 - a) the driver or passengers or personal items of the driver or passengers;
 - b) fuel, water, lubricants, and readily removable equipment carried on or in the vehicle that is required for its normal operation.

PART 5 DEFINITIONS

"Approval Plate" means a decal, label or plate issued by a Competent Entity that is made of a material and fixed in such a way that they cannot be removed without being damaged or destroyed and that contains the following information:

- For vehicles complying with Clause 4.2, the Trade name or mark of the Front Under-run Protection Vehicle or Front Under-run Protection Device;
- For vehicles complying with Clause 4.2, the manufacturer of the Front Under-run Protection Vehicle or Front Under-run Protection Device;
- For vehicles complying with Clause 4.2.1 (b), the make of the vehicle or vehicles the component or device has been designed and certified to fit;
- For vehicles complying with Clause 4.2.1 (b), the model or models of vehicle the component or device has been designed and certified to fit;
- For vehicles complying with Clause 4.3, the vehicle manufacturer's name;
- Competent Entity unique identification number;
- Approval Plates relating to 4.2.1 (b) and 4.2.2 must include the Approval Number issued by the Competent Entity;
- Purposes of the approval i.e. approval for a Front Under-run Protection Device, and/or for a Front Under-run Protection Vehicle (UN ECE 93) or for Cab Strength (UN ECE 29).
- Approval Plates relating to Clause 4.2.1 (b) shall bear the words "UN ECE R93 FUPD" or other words or markings with a clearly equivalent meaning.
- Approval Plates relating to Clause 4.2.2 must bear the words "UN ECE R93 FUP Compatible" or other words or markings with a clearly equivalent meaning.

- Approval Plates relating to either Clause 4.2.1(b) and 4.2.2 may include both the words "UN ECE R93 FUPD" and "UN ECE R93 FUP Compatible" or other words or markings with a clearly equivalent meaning. Each statement must be annotated or marked, such as with either a "Yes" or "XXX", so as to clearly and unambiguously signify upon the Plate which statement is applicable (A FUP compatible device is one that complies with Clause 3.2.2).
- Approval Plates relating to Clause 4.3 must include the statement "This vehicle was manufactured to conform with the Cab Strength requirements of UN ECE R29" or words with an equivalent meaning.

"Competent Entity" means a person or organisation appointed by an Australian Authority, and issued with a unique identification number, with the power to certify that the UN ECE requirements for Front Under-run Protection and Cabin Strength have been met, and continue to be met, and who may authorise the fixing of appropriate Approval Plates to a Front Under-run Protection Device or a Front Under-run Protection Vehicle.

A Compliance Plate Approval (CPA) holding heavy vehicle manufacturer is deemed to be a Competent Entity.

A Competent Entity, that is not a CPA holding manufacturer, is only approved to inspect and certify those vehicles that are registered in the same jurisdiction as the Competent Entity's' place of business.

"Front Under-run Protection Device" means a device fitted to a prime mover:

- That complies with UN ECE Regulation No. 93 and meets all of the requirements set out in section 6 "Requirement For FUPDs" of Part I and section 8 "Requirements for Installation of an Approved FUPD" of Part II of those regulations,
- Where compliance with the performance requirements of UN ECE Regulation No. 93 was established by laboratory testing carried out in accordance with the procedures set out in Annex 5 of UN ECE Regulation No. 93, and
- That was tested using the Test Conditions set out in section 1 and the Test Procedure set out in section 3 of Annex 5 of the Guidelines for Implementing Front Underrun Protection and Cab Strength Requirements published by the National Transport Commission (NTC). (Simulation of the test procedure by calculation or other such method as provided for in section 1.3 of Annex 5 is not available under the NTC Guideline, except with the specific approval of the Authority or when approval has been granted using an "E-mark" issued pursuant to Annex 4 of UN ECE Regulation No. 93).

or

• Complies with ADR 84 – Front Underun Impact Protection.

"Front Under-run Protection Vehicle" means a vehicle:

- that complies with UN ECE Regulation No.93 (UN ECE R93) because it is designed and constructed so that it meets all of the requirements of section 10 "Requirements for a vehicle with FUP" of Part III of those regulations. or
- Complies with ADR 84 Front Underun Impact Protection.

ROAD TRANSPORT (GENERAL) ACT 2005

Class 3 Single Steer Axle Mass Limit Exemption Notice 2010

I, Michael Bushby, Chief Executive of the Roads and Traffic Authority pursuant to Division 5, Part 2, of the Road Transport (Mass, Loading and Access) Regulation 2005, do, by this Notice, exempt from the single steer axle mass limit for a motor vehicle other than a complying bus set out in Table 1, and total mass limit specified in Clause 6(1), of Schedule 1 to the Road Transport (Mass, Loading and Access) Regulation 2005, the vehicles described in Part 2 of the Schedule of this Notice subject to any condition or requirement set out in that Schedule.

MICHAEL BUSHBY, Chief Executive, Roads and Traffic Authority

SCHEDULE

Explanatory Note:

This notice replaces the Class 3 Single Steer Axle Mass Limit Exemption Notice 2006, that was published in the *NSW Government Gazette* No. 189 of 22 December 2006, at pages 11843 to 11846 and subsequently amended from time to time.

PART 1 – PRELIMINARY

1.1 Citation

This Notice may be cited as the Class 3 Single Steer Axle Mass Limit Exemption Notice 2010.

1.2 Commencement

This Notice takes effect on 1 October 2010.

1.3 Effect

This Notice remains in force up to and including 30 September 2015 unless it is amended or repealed earlier.

1.4 Interpretation

- 1.4.1 Unless stated otherwise in Part 5 of this Notice, the words and expressions used in this Notice have the same meaning as those defined in the Road Transport (General) Act 2005.
- 1.4.2 Except where a contrary intention is indicated, notes in the text of this Notice do not form part of this Notice.

PART 2 – APPLICATION

- 2.1.1 This Notice applies to vehicles,
 - a) That are not operating under a Permit or Notice made under the Regulation or the Act; or
 - b) Are operating under a Permit or Notice made under Divisions 4, 5 or 7 of Part 2 of the Regulation; or
 - c) Are operating under an Excess Weight Permit;
 - d) With a manufacturer's Gross Vehicle Mass (GVM) of 15 tonnes or more; and
 - e) With a single steer axle mass that exceeds the limit for a motor vehicle other than a complying bus specified in Table 1 of Schedule 1 to the Regulation, but does not exceed the single steer axle mass limit in Part 3; and
 - f) With a steer axle with a manufacturer's rating of at least 6.5 tonnes; and
 - g) Which comply with Front Under-run Protection Device requirements in Part 3; and
 - h) Which comply with cabin strength requirements in Part 3; and
 - i) Which comply with Australian Design Rule (ADR) 80/01, 80/02 or 80/03 requirements in Part 4.
- 2.1.2 This Notice does not apply to a complying bus.

PART 3 – OPERATION AND TRAVEL CONDITIONS

3.1 Operating conditions

- 3.1.1 A copy of this Notice, must be carried in the driving compartment of a vehicle and must be produced in response to a request by a Police Officer or Authorised Officer.
- 3.1.2 All conditions of this Notice are to be observed when a vehicle is operating under this Notice.
- 3.1.3 Unless a contrary intention is stated by this Notice, a vehicle operating under this Notice must comply with all statutory requirements of the road transport legislation as defined by section 5 of the Road Transport (General) Act 2005.
- 3.1.4 Without limiting 3.1.3, any other operating conditions applicable to a vehicle (or combination of which the vehicle forms a part) operating under another notice or permit made under the Road Transport (Mass, Loading and Access) Regulation 2005 or an excess weight permit made under the Road Transport (General) Act are not affected by this Notice, other than to permit the additional single steer axle mass allowable under Part 4 of this Notice.

PART 4 – SPECIAL CONDITIONS

4.1 Mass Limits

- 4.1.1 The single steer axle mass of a vehicle to which this Notice applies may exceed the 6-tonne single steer axle mass limit for a motor vehicle other than a complying bus specified in Table 1, Clause 2 of Schedule 1 of the Road Transport (Mass, Loading and Access) Regulation 2005 by up to 500kg.
- 4.1.2 The additional mass permitted under Clause 4.1.1 is additional to the total mass limit allowable for that vehicle (or combination of which the vehicle forms a part) under the Road Transport (Mass, Loading and Access) Regulation 2005 or a Notice or permit made under Divisions 4, 5 or 7 of Part 2 of the Road Transport (Mass, Loading and Access) Regulation 2005 or an Excess Weight Permit.

4.2 Front Underrun Protective Devices

- 4.2.1 The vehicle must:
 - a) be a Front Under-run Protection Device, which is fitted with an Approval Plate that is affixed on the vehicle cabin and in the proximity of the vehicle's CPA (Compliance) plate/label. The Approval Plate must be clearly visible to, and readable by, a Police Officer or an Authorised Officer; or
 - b) be fitted with a Front Under-run Protection Device which is fitted with an Approval Plate that is clearly visible to, and readable by, a Police Officer or an Authorised Officer.
- 4.2.2 Any protrusion fitted to the front of a vehicle, must be fitted with an Approval Plate, that is clearly visible to, and readable by, a Police Officer or an Authorised Officer. The Approval Plate must stipulate either that the protrusion is a Front Under-run Protection Device as outlined in 4.2.1 (b) or that the fitted protrusion does not negate the vehicle's compliance with 4.2.1.

Note: Protrusions covered by 4.2.2 are fittings such as 'Bull-bars', 'Roo-bars', 'Nudge-bars' 'Cow-catchers' etc. It does not include driving lights, fog lights, 'running' lights, aerials etc. To comply with 3.2 all vehicles will require an approval plate on their protrusion. Some vehicles may require two approval plates – one on the protrusion and one on the cab of the vehicle.

4.3 Cabin strength

- 4.3.1 The vehicle must comply with Regulation No. 29 made under the UN ECE Agreement (UN ECE R29) for cabin strength.
- 4.3.2 A vehicle complying with Clause 4.3.1 must be fitted with an Approval Plate that is affixed on the vehicle cabin and in the proximity of the vehicle CPA (Compliance) plate/label. The Approval Plate must be clearly visible to, and readable by, a Police Officer or an Authorised Officer.

4.4 Australian Design Rule (ADR) 80/01, 02 or 03- verification

- 4.4.1 A vehicle operating under this Notice must comply with:
 - a) ADR 80/01 or
 - b) ADR 80/02, or
 - c) ADR 80/03.
- 4.4.2 For the purposes of this Notice a vehicle fitted with a Compliance Plate dated January 2008 or later, is deemed to comply with ADR 80/01
- 4.4.3 For all other vehicles, compliance with ADR 80/01, ADR 80/02 or ADR 80/03 must be verified by either:
 - a) An Approval Plate that is affixed on the vehicle cabin and in the proximity of the vehicle CPA (Compliance) plate/label. The Approval Plate must be clearly visible to, and readable by, a Police Officer or an Authorised Officer;

or

- b) An original letter from the manufacturer of the vehicle that is carried in the cabin of the vehicle.
- 4.4.4 A letter referred to in Clause 4.4.2 must:
 - a) Declare that the manufacturer holds an Compliance Plate Approval (CPA) from the Australian Government;
 - b) Identify the make, model and Vehicle Identification Number (VIN) of the vehicle; and
 - c) State that the vehicle was supplied into the market fully compliant with Australian Design Rule 80/01, 80/01, 80/02 or ADR 80/03.

PART 5 – DEFINITIONS

"Act" means the Road Transport (General) Act 2005.

- "Approval Plate" means a decal, label or plate issued by a Competent Entity that is made of a material and fixed in such a way that they cannot be removed without being damaged or destroyed and that contains the following information:
 - For vehicles complying with Clause 4.2, the Trade name or mark of the Front Under-run Protection Vehicle or Front Under-run Protection Device;
 - For vehicles complying with Clause 4.2, the manufacturer of the Front Under-run Protection Vehicle or Front Under-run Protection Device;
 - For vehicles complying with Clause 4.2.1(b), the make of the vehicle or vehicles the component or device has been designed and certified to fit;

- For vehicles complying with Clause 4.2.1(b), the model or models of vehicle the component or device has been designed and certified to fit;
- For vehicles complying with Clause 4.3, the vehicle manufacturer's name;
- Competent Entity unique identification number;
- Approval Plates relating to 4.2.1 (b) and 4.2.2 must include the Approval Number issued by the Competent Entity;
 and
- Purposes of the approval i.e. approval for a Front Under-run Protection Device, and/or for a Front Under-run Protection Vehicle (UN ECE 93) or for Cab Strength (UN ECE 29).
- Approval Plates relating to Clause 4.2.1 (b) shall bear the words "UN ECE R93 FUPD" or other words or markings with a clearly equivalent meaning.
- Approval Plates relating to Clause 4.2.2 must bear the words "UN ECE R93 FUP Compatible" or other words or markings with a clearly equivalent meaning.
- Approval Plates relating to either Clause 4.2.1 (b) and 4.2.2 may include both the words "UN ECE R93 FUPD" and "UN ECE R93 FUP Compatible" or other words or markings with a clearly equivalent meaning. Each statement must be annotated or marked, such as with either a "Yes" or "XXX", so as to clearly and unambiguously signify upon the Plate which statement is applicable (A FUP compatible device is one that complies with Clause 4.2.2).
- Approval Plates relating to Clause 4.3 must include the statement "This vehicle was manufactured to conform with the Cab Strength requirements of UN ECE R29" or words with an equivalent meaning.
- Approval plates relating to Clause 4.4 must include the statement "This vehicle was manufactured to comply with Australian Design Rule 80/01 "Emissions Control for Heavy Vehicles" or words with an equivalent meaning.
- "Competent Entity" means a person or organisation appointed by an Australian Road Authority, and issued with a unique identification number, with the power to certify that the UN ECE requirements for Front Under-run Protection and Cab Strength have been met, and continue to be met, and who may authorise the fixing of appropriate Approval Plates to a Front Under-run Protection Device or a Front Under-run Protection Vehicle.
 - A Compliance Plate Approval (CPA) holding heavy vehicle manufacturer is deemed to be a Competent Entity.
 - A Competent Entity, that is not a CPA holding manufacturer, is only approved to inspect and certify those vehicles that are registered in the same jurisdiction as the Competent Entity's' place of business.
 - With respect to ADR80/01, ADR 80/02 and ADR 80/03, a Competent Entity is a Compliance Plate Approval (CPA) holding heavy vehicle manufacturer.
- "Excess Weight Permit" means a permit issued under section 27 of the Act.
- "Front Under-run Protection Device" means a device fitted to a prime mover:
 - That complies with UN ECE Regulation No. 93 and meets all of the requirements set out in section 6 "Requirement For FUPDs" of Part I and section 8 "Requirements for Installation of an Approved FUPD" of Part II of those regulations,
 - Where compliance with the performance requirements of UN ECE Regulation No. 93 was established by laboratory testing carried out in accordance with the procedures set out in Annex 5 of UN ECE Regulation No. 93, and
 - That was tested using the Test Conditions set out in section 1 and the Test Procedure set out in section 3 of Annex 5 of the Guidelines for Implementing Front Underrun Protection and Cab Strength Requirements published by the National Transport Commission (NTC). (Simulation of the test procedure by calculation or other such method as provided for in section 1.3 of Annex 5 is not available under the NTC Guideline, except with the specific approval of the Authority or when approval has been granted using an "E-mark" issued pursuant to Annex 4 of UN ECE Regulation No. 93).
 - Complies with ADR 84 Front Underun Impact Protection.
- "Front Under-run Protection Vehicle" means a vehicle:
 - that complies with UN ECE Regulation No.93 (UN ECE R93) because it is designed and constructed so that it meets all of the requirements of section 10 "Requirements for a vehicle with FUP" of Part III of those regulations. or
 - Complies with ADR 84 Front Underun Impact Protection.

ROAD TRANSPORT (GENERAL) ACT 2005

Class 1 Single Steer Axle Mass Limit Exemption Notice 2010

I, Michael Bushby, Chief Executive of the Roads and Traffic Authority pursuant to Clause 12 of the Road Transport (Mass, Loading and Access) Regulation 2005, do, by this Notice, exempt the vehicles described in Part 2 of the Schedule of this Notice from the single steer axle mass limit for a motor vehicle other than a complying bus set out in Table 1 of Schedule 1 to the Road Transport (Mass, Loading and Access) Regulation 2005, subject to any condition or requirement set out in the Schedule of this Notice.

MICHAEL BUSHBY, Chief Executive, Roads and Traffic Authority

SCHEDULE

Explanatory Note:

This notice replaces the Class 1 Single Steer Axle Mass Limit Exemption Notice 2006, that was published in the *NSW Government Gazette* No.189 of 29 December 2006 at pages 11846 to 11848, and subsequently amended from time to time.

PART 1 – PRELIMINARY

1.1 Citation

This Notice may be cited as the Class 1 Single Steer Axle Mass Limit Exemption Notice 2010.

1.2 Commencement

This Notice takes effect on 1 October 2010.

1.3 Effect

This Notice remains in force up to and including 30 September 2015 unless it is amended or repealed earlier.

1.4 Interpretation

- 1.4.1 Unless stated otherwise in Part 5 of this Notice, the words and expressions used in this Notice have the same meaning as defined in the Road Transport (General) Act 2005.
- 1.4.2 Except where a contrary intention is indicated, notes in the text of this Notice do not form part of this Notice.

PART 2 – APPLICATION

2.1 Application

- 2.1.1 This Notice applies to vehicles that are operating under a Permit or Notice made under Division 3 of Part 2 of the Regulations; and
 - a) have a manufacturer's Gross Vehicle Mass (GVM) of 15 tonnes or more; and
 - b) have a single steer axle mass that exceeds the limit for a motor vehicle other than a complying bus specified in Table 1 of Schedule 1 to the Regulation, but does not exceed the single steer axle mass limit in Part 3; and
 - c) have a steer axle with a manufacturer's rating of at least 6.5 tonnes; and
 - d) comply with Front Under-run Protection Systems requirements in Clause 4.2; and
 - e) comply with cabin strength requirements in Clause 4.3; and
 - f) Which comply with Australian Design Rule (ADR) 80/01, 80/02 or 80/03 requirements in Clause 4.4.

Note: This Notice applies to Class 1 restricted access vehicles that meet the operating conditions set out in this Notice.

PART 3 – OPERATING REQUIREMENTS

3.1 Affect on other operating conditions

- 3.1.1 For a vehicle to which this Notice applies, any other operating conditions applicable to that vehicle (or combination of which the vehicle forms a part) under a Notice or permit made under Divisions 3 of Part 2 of the Regulation, are not affected by this Notice other than to permit the additional single steer axle mass allowable under this Part.
- 3.1.2 A copy of this Notice, must be carried in the driving compartment whenever operating a vehicle under this Notice, and must be produced in response to a request by a policy officer or an authorised officer.

PART 4 – SPECIAL REQUIREMENTS

4.1 Mass Limits

- 4.1.1. The single steer axle mass of a vehicle to which this Notice applies may exceed the 6-tonne single steer axle mass limit for a motor vehicle other than a complying bus specified in Table 1, Clause 2 of Schedule 1 of the Road Transport (Mass, Loading and Access) Regulation 2005 by up to 500kg.
- 4.1.2 The additional mass permitted under Clause 4.1.1 is additional to the total mass limit allowable for that vehicle (or combination of which the vehicle forms a part) under the Regulation or a Notice or permit made under

Division 3 of Part 2 of the Road Transport (Mass, Loading and Access) Regulation 2005 or an Excess Weight Permit.

Note: This Notice does not, provide an exemption from the mass limit set be Clause 12(3) of Schedule 2 to the Road Transport (Mass, Loading and Access) Regulation 2005. An Excess Weight Permit issued under section 27 of the Road Transport (General) Act 2005 is required.

4.2 Front Under-run Protection Systems

- 4.2.1 The vehicle must:
 - a) be a Front Under-run Protection Vehicle, which is fitted with an Approval Plate that is affixed on the vehicle cabin and in the proximity of the vehicle's CPA (Compliance) plate/label. The approval plate must be clearly visible to, and readable by, a Police Officer or an Authorised Officer; or
 - b) be fitted with a Front Under-run Protection Device which is fitted with an Approval Plate that is clearly visible to, and readable by, a Police Officer or an Authorised Officer.
- 4.2.2 Any protrusion fitted to the front of a vehicle, must be fitted with an Approval Plate, that is clearly visible to, and readable by, a Police Officer or an Authorised Officer. The Approval Plate must stipulate either that the protrusion is a Front Under-run Protection Device as outlined in 4.2.1 (b) or that the fitted protrusion does not negate the vehicle's compliance with 4.2.1.

Note: Protrusions covered by 4.2.2 are fittings such as 'Bull-bars', 'Roo-bars', 'Nudge-bars' 'Cow-catchers' etc. It does not include driving lights, fog lights, 'running' lights, aerials etc. To comply with 4.2 all vehicles will require an approval plate on their protrusion. Some vehicles may require two approval plates – one on the protrusion and one on the cab of the vehicle.

4.3 Cabin strength

- 4.3.1 The vehicle must comply with Regulation No. 29 made under the UN ECE Agreement (UN ECE R29) for cabin strength
- 4.3.2 A vehicle complying with Clause 4.3.1 must be fitted with an Approval Plate that is affixed on the vehicle cabin and in the proximity of the vehicle CPA (Compliance) plate/label. The approval plate must be clearly visible to, and readable by, a Police Officer or an Authorised Officer.

4.4 Australian Design Rule (ADR) 80/01, 02 or 03- verification

- 4.4.1 A vehicle operating under this Notice must comply with:
 - (a) ADR 80/01 or
 - (b) ADR 80/02, or
 - (c) ADR 80/03.
- 4.4.2 For the purposes of this Notice a vehicle fitted with a Compliance Plate dated January 2008 or later, is deemed to comply with ADR 80/01.
- 4.4.3 For all other vehicles, compliance with ADR 80/01, ADR 80/02 or ADR 80/03 must be verified by either:
 - a) An Approval Plate that is affixed on the vehicle cabin and in the proximity of the vehicle CPA (Compliance)
 plate/label. The Approval Plate must be easily accessible to, and readable by, a Police Officer or an Authorised
 Officer; or
 - b) An original letter from the manufacturer of the vehicle that is carried in the cabin of the vehicle.
- 4.4.3 A letter referred to in Clause 4.4.2 must:
 - a) Declare that the manufacturer holds an Compliance Plate Approval (CPA) from the Australian Government;
 - b) Identify the make, model and Vehicle Identification Number (VIN) of the vehicle; and
 - c) State that the vehicle was supplied into the market fully compliant with Australian Design Rule 80/01, 80/01, 80/02 or ADR 80/03.

PART 5 – DEFINITIONS

"Approval Plate" means a decal, label or plate issued by a Competent Entity that is made of a material and fixed in such a way that they cannot be removed without being damaged or destroyed and that contains the following information:

- For vehicles complying with Clause 4.2, the Trade name or mark of the Front Under-run Protection Vehicle or Front Under-run Protection Device;
- For vehicles complying with Clause 4.2, the manufacturer of the Front Under-run Protection Vehicle or Front Under-run Protection Device;
- For vehicles complying with Clause 4.2.1 (b), the make of the vehicle or vehicles the component or device has been designed and certified to fit;
- For vehicles complying with Clause 4.2.1 (b), the model or models of vehicle the component or device has been designed and certified to fit;
- For vehicles complying with Clause 4.3, the vehicle manufacturer's name;
- Competent Entity unique identification number;
- Approval Plates relating to 4.2.1 (b) and 4.2.2 must include the Approval Number issued by the Competent Entity;
 and

- Purposes of the approval i.e. approval for a Front Under-run Protection Device, and/or for a Front Under-run Protection Vehicle (UN ECE 93) or for Cab Strength (UN ECE 29).
- Approval Plates relating to Clause 4.2.1(b) shall bear the words "UN ECE R93 FUPD" or other words or markings with a clearly equivalent meaning.
- Approval Plates relating to Clause 4.2.2 must bear the words "UN ECE R93 FUP Compatible" or other words or markings with a clearly equivalent meaning.
- Approval Plates relating to either Clause 4.2.1(b) and 4.2.2 may include both the words "UN ECE R93 FUPD" and "UN ECE R93 FUP Compatible" or other words or markings with a clearly equivalent meaning. Each statement must be annotated or marked, such as with either a "Yes" or "XXX", so as to clearly and unambiguously signify upon the Plate which statement is applicable (A FUP compatible device is one that complies with Clause 3.2.2).
- Approval Plates relating to Clause 4.3 must include the statement "This vehicle was manufactured to conform with the Cab Strength requirements of UN ECE R29" or words with an equivalent meaning.
- Approval plates relating to Clause 4.4 must include the statement "This vehicle was manufactured to comply with Australian Design Rule 80/01 "Emissions Control for Heavy Vehicles" or words with an equivalent meaning

"Competent Entity" means a person or organisation appointed by an Australian Authority, and issued with a unique identification number, with the power to certify that the UN ECE requirements for Front Under-run Protection and Cabin Strength have been met, and continue to be met, and who may authorise the fixing of appropriate Approval Plates to a Front Under-run Protection Device or a Front Under-run Protection Vehicle.

A Compliance Plate Approval (CPA) holding heavy vehicle manufacturer is deemed to be a Competent Entity.

A Competent Entity, that is not a CPA holding manufacturer, is only approved to inspect and certify those vehicles that are registered in the same jurisdiction as the Competent Entity's' place of business.

With respect to ADR80/01, ADR 80/02 and ADR 80/03, a Competent Entity is a Compliance Plate Approval (CPA) holding heavy vehicle manufacturer.

"Front Under-run Protection Device" means a device fitted to a prime mover:

- That complies with UN ECE Regulation No. 93 and meets all of the requirements set out in section 6 "Requirement For FUPDs" of Part I and section 8 "Requirements for Installation of an Approved FUPD" of Part II of those regulations,
- Where compliance with the performance requirements of UN ECE Regulation No. 93 was established by laboratory testing carried out in accordance with the procedures set out in Annex 5 of UN ECE Regulation No. 93, and
- That was tested using the Test Conditions set out in section 1 and the Test Procedure set out in section 3 of Annex 5 of the Guidelines for Implementing Front Underrun Protection and Cab Strength Requirements published by the National Transport Commission (NTC). (Simulation of the test procedure by calculation or other such method as provided for in section 1.3 of Annex 5 is not available under the NTC Guideline, except with the specific approval of the Authority or when approval has been granted using an "E-mark" issued pursuant to Annex 4 of UN ECE Regulation No. 93).

or

• Complies with ADR 84 – Front Underun Impact Protection.

"Front Under-run Protection Vehicle" means a vehicle:

- that complies with UN ECE Regulation No. 93 (UN ECE R93) because it is designed and constructed so that it meets all of the requirements of section 10 "Requirements for a vehicle with FUP" of Part III of those regulations. or
- Complies with ADR 84 Front Underun Impact Protection.

ROAD TRANSPORT (GENERAL) ACT 2005

CLASS 3 CONCESSIONAL MASS LIMITS NOTICE 2010

I, Michael Bushby, Chief Executive of the Roads and Traffic Authority pursuant to Clause 25 of the Road Transport (Mass, Loading and Access) Regulation 2005, do, by this notice, exempt from the mass limits set out in Table 1 of Schedule 1 to the Road Transport (Mass, Loading and Access) Regulation 2005, the vehicles described in Part 2 of the Schedule subject to any condition or requirement set out in the Schedule of this Notice.

MICHAEL BUSHBY, Chief Executive, Roads and Traffic Authority

SCHEDULE

Explanatory Note:

This notice replaces the Concessional Mass Limits Notice 2006, that was published on 16 June 2006 in the *NSW Government Gazette* No. 77 at pages 4421 to 4422 and subsequently amended from time to time.

PART 1 – PRELIMINARY

1.1 Citation

This Notice may be cited as the Class 3 Concessional Mass Limits Notice 2010.

1.2 Commencement

This Notice takes effect on 1 October 2010.

1.3 Effect

This Notice remains in force up to and including 30 September 2015, unless it is amended or repealed earlier.

1.4 Interpretation

- 1.4.1 Unless stated otherwise in Part 5 of this Notice, the words and expressions used in this Notice have the same meaning as those defined in Road Transport (General) Act 2005.
- 1.4.2 Except where a contrary intention is indicated, a note in the text of this Notice do not form part of this Notice.

PART 2 – APPLICATION

2.1 Application

- 2.1.1 Except as provided by Clause 2.1.2, this Notice applies to a vehicles or combinations, complying with the requirements of Parts 3 and 4 of this Notice, that are being operated by an operator accredited under the Mass Management Accreditation Scheme.
- 2.1.2 This Notices does not apply to:
 - (a) Pig trailers or a combination containing one or more pig trailers; or
 - (b) A truck and dog trailer combination operating under the Class 3 Truck and Dog Trailer Combination Notice 2010; or
 - (c) A Special Purpose Vehicle, an agricultural machine or agricultural implement, a low loader, a low loader dolly and a low loader, a jinker or a low loader dolly and a jinker; or
 - (d) A complying bus, an ultra-low floor bus or an articulated ultra-low floor bus or a bus licensed to carry standing passengers; or
 - (e) A vehicle or combination operating under Clause 7 (Higher Mass Limits) of Schedule 1 to the Road Transport (Mass, Loading and Access) Regulation 2005.
 - (f) A vehicle or combination operating under any other permit, Notice or other exemption that allows axle or axle group, not including the steer axle, above those specified in Table 1 of Schedule 1 to the Road Transport (Mass, Loading and Access) Regulation 2005.

PART 3 – OPERATION AND TRAVEL CONDITIONS

3.1 Operating conditions

- 3.1.1 A copy of this Notice, must be carried in the driving compartment of a vehicle operating under this Notice, and must be produced in response to a request by a Police Officer or an authorised officer.
- 3.1.2 All conditions of this Notice must be observed when a vehicle is operating under this Notice.
- 3.1.3 Except where contrary intention is stated by this Notice, a vehicle operating under this Notice, must comply with the statutory requirements of road transport legislation as defined in section 5 of the Road Transport (General) Act 2005.

3.2 Travel conditions

A vehicle or combination operating under this Notice may operate on all roads, except where prohibited by a load limit specified for a road, bridge or causeway by a sign or notice.

PART 4 – SPECIAL CONDITIONS

4.1 Vehicle labels

A label that indicates that the vehicle or combination is operating under the NHVAS Mass Management Accreditation module must be prominently displayed on the hauling unit in a position required by the NHVAS Mass Management Accreditation Scheme.

4.2 Total Mass limits – vehicles or combinations

- 4.2.1 The total mass of a vehicle or combination to which this Notice applies must not exceed the lowest of the following:
 - (a) The sum of the axle and axle group mass limit in Clause 4.3.1.
 - (b) In the case of a bus or rigid truck the vehicle's GVM or
 - (c) the GCM limit specified by the prime mover manufacturer or
 - (d) the sum of the manufacturer's mass limits for the prime mover (or rigid truck or bus) (GVM) and the trailer or trailers (GTM) it is towing, or
 - (e) 5% above the gross mass limit that applies to the vehicle under Table 1, Clause 2, Schedule 1 of the Road Transport (Mass, Loading and Access) Regulation 2005, subject to:
 - (i) A maximum of 1 tonne for a vehicle or vehicle combination with an allowable gross mass not exceeding 55 tonnes;
 - (ii) A maximum of 2 tonne for a vehicle or vehicle combination with an allowable gross mass exceeding 55 tonne

4.3 Axle and axle group mass limits

4.3.1 A vehicle or combination to which this Notice applies must not exceed the axle or axle group mass limit set out in Table 1 of this Notice.

Table 1

14000 1			
Axle Group	Mass Limit		
STEER AXLE GROUPS			
Single steer axle	6.0 tonnes		
Twinsteer axle groups			
Twinsteer axle group without a load-sharing suspension system	10.0 tonnes		
Twinsteer axle group with a load-sharing suspension system	11.0 tonnes		
NON-STEER AXLE GROUPS			
Single axles and single axle groups			
Single axle or single axle group fitted with single tyres with section width of:			
(a) less than 375 mm	6.0 tonnes		
(b) at least 375 mm but less than 450 mm	6.7 tonnes		
(c) at least 450 mm	7.0 tonnes		
Single axle or single axle group fitted with dual tyres	9.0 tonnes		
Tandem axle group –			
fitted with single tyres with a section width of			
(a) less than 375 mm	11.5 tonnes		
(b) 375 mm or more but less than 450 mm	13.8 tonnes		
(c) 450 mm or more	14.5 tonnes		
fitted with single tyres on one axle and dual tyres on the other axle	13.5 tonnes		
fitted with dual tyres	17.0 tonnes		
Tri-axle group –			
• fitted with single tyres with a section width of less than 375 mm on 1, 2 or all axles of the axle			
group	15.0 tonnes		
fitted with single tyres with a section width of at least 375 mm or dual tyres	21.0 tonnes		
Quad-axle group –			
• fitted with single tyres with a section width of less than 375 mm on 1, 2 or all axles of the axle			
group	15.5 tonnes		
fitted with single tyres with a section width of at least 375 mm or dual tyres	21.0 tonnes		

ROADS ACT 1993

Notice of Dedication of Land as Public Road at Castle Hill in The Hills Shire Council area

THE Roads and Traffic Authority of New South Wales, by its delegate, dedicates the land described in the schedule below as public road under section 10 of the Roads Act 1993.

T D Craig

Manager, Compulsory Acquisition & Road Dedication Roads and Traffic Authority of New South Wales

SCHEDULE

All that piece or parcel of land situated in The Hills Shire Council area, Parish of Castle Hill and County of Cumberland, being that part of Lot A Deposited Plan 159377 exclusive of Lots 10 and 11 Deposited Plan 1075777, being also the area of 21 ½ perches conveyed to The Commissioner for Main Roads by Deed of Conveyance Book 2467 No. 15.

Please Note:

The Deposited Plans and Deed of Conveyance referred to above are available at Land and Property Management Authority of New South Wales.

(RTA Papers: 10M3081 Vol 1; RO 31.12443)

Office of Water

WATER ACT 1912

AN application for a licence under section 10 of Part 2 of the Water Act 1912, as amended, has been received as follows:

Vivan Hubert MAWHINNEY and Valerie MAWHINNEY for four pumps and a bywash dam on Sandy Creek being Lot 21, DP 1084138 and a pump and two bywash dams on an unnamed watercourse being Lot 18, DP 750231, all Parish of Tantawangalo, all County of Auckland, for conservation of water and water supply for stock, domestic and farming purposes (dairy washdown) and irrigation of 187.0 hectares (improved pasture) (replacement licence due to amalgamation of licenses 10SL052185, 10SL023744 and 10SL044316 – no increase in area or entitlement – exempt from the 2007 South Coast Rivers embargo) (Reference: 10SL056931) (GA1:813361).

Any inquiries should be directed to (02) 4429 4442.

Written objections, from any local occupier or statutory authority, specifying grounds and how their interests are affected, must be lodged with the NSW Office of Water, PO Box 309, Nowra NSW 2541, within 28 days of the date of this publication.

WAYNE RYAN, Licensing Officer

WATER ACT 1912

APPLICATIONS under Part 2 within a Proclaimed (declared) Local Area under section 5 (4) of the Water Act 1912.

Applications for an authority under section 20 for works within a proclaimed (declared) local area as generally described hereunder have been received from:

Alice Springs Pastoral Co Pty Ltd and Platanus Pty Limited for three pumps and an off river storage on Murrumbidgee River , Lot 2, DP 614863, Parish Caddigat, County Wallace, Lot 17, DP 750538, Parish Duncan, County Beresford for the supply of water for the irrigation of Lot 2, DP 614863, Parish of Caddigat, County Wallace and Lots 17 and 50, DP 750538, Parish Duncan, County Beresford (Ref: 40SA5643) Amalgamation of licenses 40SL42493 and 40SL70472 .

Any inquiries should be directed to (02) 6953 0700. Written objections, from any local occupier or statutory authority specifying grounds and how their interests are affected must be lodged with the NSW Office of Water, PO Box 156, Leeton NSW 2705, within the 28 days of this publication. GA1813362

S. F. WEBB, Licensing Manager

Other Notices

APPRENTICESHIP AND TRAINEESHIP ACT 2001

NOTICE is given that the Commissioner for Vocational Training has made a Vocational Training Order for the recognised traineeship vocation of Practice Management under Section 6 of the Apprenticeship and Traineeship Act 2001.

The Order specifies a number of matters relating to the required training for this vocation, including the term/s of traineeship, probationary period/s, and course/s of study to be undertaken.

The Order will take effect from the date of publication in the NSW Government Gazette.

A copy of the Order may be inspected at any State Training Services Regional Office of the Department of Education and Training or on the Internet at

https://www.training.nsw.gov.au/cib_vto/cibs/cib_478.html

ASSOCIATIONS INCORPORATION ACT 2009

Cancellation of Registration Pursuant to Section 80

TAKE notice that NEWCASTLE HARNESS RACING CLUB INC became registered under the Corporations Act 2001 as a company limited by guarantee on 25 February 2010 and accordingly its registration under the Associations Incorporation Act 2009 is cancelled as of that date.

Date: 21 September 2010.

EMMA-JANE DAY NSW Fair Trading

ASSOCIATIONS INCORPORATION ACT 2009

Cancellation of Registration Pursuant to Section 80

TAKE notice that THE PIONEERS LODGE INC became registered under the Corporations Act 2001 as a company limited by guarantee on 22 February 2010 and accordingly its registration under the Associations Incorporation Act 2009 is cancelled as of that date.

Date: 21 September 2010.

EMMA-JANE DAY NSW Fair Trading

CHARITABLE TRUSTS ACT 1993

Notice Under Section 15
Proposed Cy-Pres Scheme Relating to the 'Bali Peace Park'

SECTION 9 (1) of the Charitable Trusts Act 1993 permits the application of property cy-pres where the spirit of the original trust can no longer be implemented.

Following the anniversary of the 2002 nightclub bombings in Kuta, Bali in which a number of Australians were killed, the Bali Peace Park Incorporated organisation was formed. Its purpose was to raise money to establish a memorial park on the bombsite. Approximately \$17,000 was raised but this money has been diverted to other areas including a Balinese orphanage. There is now \$580.00 remaining in the Bali Peace Park Incorporated bank account.

A new organisation, called the Bali Peace Park Association Incorporated, was established in 2008 with the intention of carrying on the same or similar, purpose as Bali Peace Park Incorporated, namely, to raise funds to buy the site of the former Sari Club nightclub and to construct a spiritual garden in memory of the victims of the bombings.

The charitable purposes of both Bali Peace Park Incorporated and Bali Peace Park Association Incorporated are the same or similar in purpose, being a purpose 'beneficial to the community', which is a charitable purpose.

The Solicitor General, as delegate of the Attorney General in Charitable Trusts Act 1993 matters, has determined that this is an appropriate matter in which the Attorney General should approve a cy-pres scheme under section 12 (1) (a) of the Charitable Trusts Act 1993 for the application of the remaining funds.

The proposed scheme will permit the \$580.00 now remaining and held by Bali Peace Park Incorporated to be applied by the Bali Peace Park Association Incorporated towards the purchase of the Sari Club site to construct a memorial garden to the victims of the 2002 Bali bombings.

Take note that within one month after the publication of this notice any person may make representations or suggestions to the Attorney General in respect of the proposed scheme. Representations should be made to: The Director, Legal Services Branch, NSW DJAG, GPO Box 6, Sydney NSW 2001.

Date: 17 September 2010.

LAURIE GLANFIELD,
Director General,
NSW Department of Justice and Attorney General

COMPANION ANIMALS REGULATION 2008

Order

Organisations Approved by the Chief Executive, Local Government Under Clause 16 (d) of the Companion Animals Regulation 2008

PURSUANT to clause 16 (d) of the Companion Animals Regulation 2008, the organisation listed in Schedule 1 is hereby approved, subject to the conditions contained in Schedule 2.

SCHEDULE 1

Name of organisation	Address of organisation	Name of contact officer for organisation
South Coast Animal Rescue	316A Pine Forest Road Tomerong NSW 2540	Ms Lynette Thurston

SCHEDULE 2

 The exemption under clause 16 (d) of the Companion Animals Regulation 2008 from the requirements of section 9 of the Companion Animals Act 1998 only applies to an animal in the custody of an organisation listed in Schedule 1 if the organisation is holding that animal for the sole purpose of re-housing the animal with a new owner.

- 2. The exemption under clause 16 (d) of the Companion Animals Regulation 2008 from the requirements of section 9 of the Companion Animals Act 1998 only applies to an animal in the custody of an organisation listed in Schedule 1 if the organisation maintains appropriate records that show compliance with the Companion Animals Act 1998, Companion Animals Regulation 2008 and the Guidelines for Approval to be an Organisation Exempt from Companion Animal Registration under clause 16 (d) of the Companion Animals Regulation 2008.
- 3. The exemption under clause 16 (d) of the Companion Animals Regulation 2008 from the requirements of section 9 of the Companion Animals Act 1998 only applies to an animal in the custody of an organisation listed in Schedule 1 if the organisation maintains a register that is made available to the relevant local council and the Division of Local Government, Department of Premier and Cabinet as requested. The Register must list the names of all carers involved in the rehoming of animals and the locations of all animals received under the exemption while in the custody of the organisation.
- The exemption under clause 16 (d) of the Companion Animals Regulation 2008 from the requirements of section 9 of the Companion Animals Act 1998 expires five years from the date of this order, unless revoked or varied at an earlier time.

Date: 15 September 2010.

ROSS WOODWARD.

Chief Executive, Local Government, Delegate of the Director General, Department of Premier and Cabinet

DAMS SAFETY ACT 1978 AND MINING ACT 1992

Order under Section 369 of the Mining Act 1992

Bonalbo Notification Area

THE order published in NSW Government Gazette No. 100 of 22 August 2008 is revoked.

BRIAN COOPER,

PO Box 3720, Parramatta NSW 2124

Chairman, Dams Safety Committee

DAMS SAFETY ACT 1978 AND MINING ACT 1992

Order under Section 369 of the Mining Act 1992

Petrochilos Notification Area

THE Dams Safety Committee pursuant to section 369 of the Mining Act 1992, hereby declares that with regard to Petrochilos Dam, being a prescribed dam under the Dams Safety Act 1978, the land described in the schedule hereto is the notification area of the said dam.

SCHEDULE

The area bounded by straight lines joining the following 4 ordered points on map Bonalbo 9440-IV-S 1:25,000; the points are specified by Map Grid of Australia 1994 coordinates in Zone 56:

Point	MGA94 East	MGA94 North
1	461900	6822800
2	464900	6822800
3	464900	6819800
4	461900	6819800

Map Grid Australia (MGA) co-ordinates for the above points, as well as plan NA-144 showing the area, are available from the Dams Safety Committee.

> BRIAN COOPER, Chairman, Dams Safety Committee

PO Box 3720, Parramatta NSW 2124

DAMS SAFETY ACT 1978 AND MINING ACT 1992

Order under Section 369 of the Mining Act 1992

Wambo Dump Notification Area

THE Dams Safety Committee pursuant to section 369 of the Mining Act 1992, hereby declares that with regard to Wambo Chitter Dump Water Dam, being a prescribed dam under the Dams Safety Act 1978, the land described in the schedule hereto is the notification area of the said dam.

SCHEDULE

The area bounded by straight lines joining the following 6 ordered points on map Singleton 9132-IV-S 1:25,000; the points are specified by Map Grid of Australia 1994 coordinates in Zone 56:

Point	MGA94 East	MGA94 North
1	313300	6396200
2	314400	6395400
3	314200	6393400
4	312700	6392900
5	311800	6394400
6	312400	6395900

Map Grid Australia (MGA) co-ordinates for the above points, as well as plan NA-203 showing the area, are available from the Dams Safety Committee.

BRIAN COOPER,

Chairman, Dams Safety Committee

PO Box 3720, Parramatta NSW 2124

DAMS SAFETY ACT 1978 AND MINING ACT 1992

Order under Section 369 of the Mining Act 1992

Humphries Creek Notification Area

THE Dams Safety Committee pursuant to section 369 of the Mining Act 1992, hereby declares that with regard to Humphries Creek Dam and Humphries Creek Tailings Dam, being prescribed dams under the Dams Safety Act 1978, the land described in the schedule hereto is the notification area of the said dams.

SCHEDULE

The area bounded by straight lines joining the following 7 ordered points on map Drake 9340-II-S 1:25,000; the points are specified by Map Grid of Australia 1994 co-ordinates in Zone 56:

Point	MGA94 East	MGA94 North
1	437600	6804300
2	438500	6805100
3	439900	6804600
4	440700	6802600
5	440300	6801500
6	439100	6801000
7	438000	6802400

Map Grid Australia (MGA) co-ordinates for the above points, as well as plan NA-207 showing the area, are available from the Dams Safety Committee.

BRIAN COOPER, Chairman, Dams Safety Committee

PO Box 3720, Parramatta NSW 2124

DAMS SAFETY ACT 1978 AND MINING ACT 1992

Order under Section 369 of the Mining Act 1992

Junction Reefs Notification Area

THE Dams Safety Committee pursuant to section 369 of the Mining Act 1992, hereby declares that with regard to Junction Reefs Dam, being a prescribed dam under the Dams Safety Act 1978, the land described in the schedule hereto is the notification area of the said dam.

SCHEDULE

The area bounded by straight lines joining the following 4 ordered points on map Canowindra 8630-I and Mandurama 8730-IV-S 1:25,000; the points are specified by Map Grid of Australia 1994 co-ordinates in Zone 55:

Point	MGA94 East	MGA94 North
1	279700	6848006
2	278400	6868006
3	276700	6855006
4	278000	6837006

Map Grid Australia (MGA) co-ordinates for the above points, as well as plan NA-208 showing the area, are available from the Dams Safety Committee.

BRIAN COOPER, Chairman, Dams Safety Committee

PO Box 3720, Parramatta NSW 2124

DAMS SAFETY ACT 1978 AND MINING ACT 1992

Order under Section 369 of the Mining Act 1992

Bulga CHPP Notification Area

THE Dams Safety Committee pursuant to section 369 of the Mining Act 1992, hereby declares that with regard to Bulga CHPP Dam, being a prescribed dam under the Dams Safety Act 1978, the land described in the schedule hereto is the notification area of the said dam.

SCHEDULE

The area bounded by straight lines joining the following 6 ordered points on map Bulga 9132-IV-S 1:25,000; the points are specified by Map Grid of Australia 1994 co-ordinates in Zone 56:

Point	MGA94 East	MGA94 North
1	325200	6383800
2	326000	6383400
3	326700	6382000
4	325300	6380800
5	323700	6381100
6	323300	6382500

Map Grid Australia (MGA) co-ordinates for the above points, as well as plan NA-209 showing the area, are available from the Dams Safety Committee.

BRIAN COOPER, Chairman, Dams Safety Committee

PO Box 3720, Parramatta NSW 2124

EDUCATION ACT 1990

LAND ACQUISITION (JUST TERMS COMPENSATION) ACT 1991

Notice of Compulsory Acquisition of Land for Public School

THE Minister for Education and Training, with the approval of Her Excellency the Governor, declares by delegate that the land described in the schedule below is acquired by compulsory process under the provisions of the Land Acquisition (Just Terms Compensation) Act 1991 for the purposes of the Education Act 1990.

Dated at Sydney, this 17th day of September 2010.

ROGER MILLOTT,

Delegate for the Minister for Education and Training

SCHEDULE

All that piece or parcel of land situated at Mount Hunter in the Local Government Area of Wollondilly, Parish of Camden, County of Camden and State of New South Wales, being Lot 1 in Deposited Plan 816035.

GEOGRAPHICAL NAMES ACT 1966

Notice of Determination of a New Address Locality Within the Lithgow Local Government Area

PURSUANT to the provisions of section 10 of the Geographical Names Act 1966, the Geographical Names Board hereby notifies that it has this day created a new address locality named Good Forest in the Liverpool Local Government Area as shown on map GNB3689-2.

The position and extent of these features are shown in the Geographical Names Register of New South Wales which can be viewed on the Geographical Names Board internet site at www.gnb@nsw.gov.au

WARWICK WATKINS, AM, Chairperson

Geographical Names Board PO Box 143 BATHURST NSW 2795

NATIONAL PARKS AND WILDLIFE ACT 1974

Willandra National Park

Draft Plan of Management

A draft plan of management for Willandra National Park has been prepared and is available free of charge from the NPWS office, 200 Yambil Street, Griffith 2680 (ph 6966 8100) and Willandra National Park, via Hillston (ph 6967 8159). The plan may also be viewed at Hillston Public Library, 184 High Street, Hillston and on the website: www.environment.nsw. gov.au. Submissions on the plan must be received by The Planner, NPWS, PO Box 1049, Griffith NSW 2680 by 31 December 2010.

All submissions received are a matter of public record and are available for public inspection upon request. Your comments on this plan may contain information that is defined as "personal information" under the NSW Privacy and Personal Information Protection Act 1998. The submission of personal information with your comments is voluntary.

PESTICIDES ACT 1999

Notice under Section 48 (4)

NOTICE is hereby given, pursuant to Section 48(4) of the Pesticides Act 1999, that I have granted a Pilot (Pesticide Rating) Licence, particulars of which are stated in the Schedule.

SEAN NUNAN, Team Leader Licensing and Registration by delegation

SCHEDULE

Pilot (Pesticide Rating) Licence

Name and address of Licensee

Date of Granting of Licence

Licensee

Mr Stephen Warren

22 September 2010

PO Box 1601 RENMARK SA 5341

PRACTICE NOTE No. 2

Children's Court of New South Wales

Initiating Report and Service of the relevant portion of the Community Services file in Care Proceedings

Issued 23/7/2010 Amended 27/9/2010

1. Preamble

- 1.1 This amended Practice Note takes effect on 27 September 2010.
- 1.2 The Special Commission of Inquiry into Child Protection Services in New South Wales recommended in its November 2008 Report [at Recommendation 13.3] that applications for care orders under sections 45 and 61 of the Children and Young Persons (Care and Protection) Act 1998 (the Care Act) should be made by way of an application filed in the Children's Court supported by a written report which succinctly and fairly summarises the information available to [Community Services] and contains sufficient information to support a

- determination that a child is in need of care and protection and any interim orders sought, without any requirement for the filing of any affidavit, unless ordered by the Court in circumstances where establishment is contested. It was also recommended that the [Community Services'] file or relevant portion of it, should be made available to the parties.
- 1.3 The purpose of this Practice Note is to implement the recommendations by prescribing the procedure for Community Services to disclose to the parties relevant documents held on its files.
- 1.4 This Practice Note only applies to care applications made under Chapter 5 of the Care Act with the exception of the following applications:
 - applications for rescission or variation of orders under section 90
 - applications on breach of undertakings under section 76 (5)
 - applications on breach of supervision under section 77 (3)
 - applications for assessment orders under sections 53/54/55
 - applications for contact orders under section 86 and
 - applications for emergency care and protection orders under sections 45 (1) (a)/46

2. The prescribed procedure

- 2.1 The relevant portions of the Community Services file are to be served on each party to the proceedings in 2 stages.
- 2.2 Community Services may serve "Stage 1 documents" at the time of service of the Application and Report (Form 1) or at any time up to and including the first occasion the application comes before the court (the first return date). Community Services will then have up to fourteen (14) calendar days from the first return date to provide to the parties further relevant documents from its files ("Stage 2 documents").

2.3 Stage 1 Documents

In the ordinary course, Stage 1 documents are to be served upon the parties with the Application and Report. This is consistent with the parties being informed of the case they must meet as soon as is practicable and with the principle that care proceedings are to proceed as expeditiously as possible. Service on the first return date should be the exception to the rule, rather than standard practice.

- 2.4 The categories of Stage 1 documents to be served by Community Services are copies of:
 - All current orders of the Children's Court and any other order being relied upon for an argument pursuant to section 106A of the Care Act.
 - ii. Such current orders of the Family Court, Federal Magistrates Court and any current enforceable apprehended violence order.
 - iii. A summary (in an agreed format) of reports of risk of significant harm concerning the child*
 - iv. written advices of assessments/examinations from medical practitioners in relation to an

- injury/medical condition where that injury/medical condition has contributed to removal/action being taken
- v. written advices from the police as to relevant incidents, consideration of which has contributed to removal/action being taken
- vi. written advices from any agency providing services to the child or the child's family where consideration of these advices has contributed to removal/action being taken
- vii. parental responsibility contracts/breach notices but only where the breach has prompted the Children's Court application
- viii. birth alerts
- ix. relevant photographs
- x. current case plan(s) and care plan(s)
- xi. any notes of interviews with the child or young person or parents/carers**
 - * The summary will be in the form of a 'person history report' and will provide, the following information:
 - date report received
 - · brief description of harm
 - person alleged to be causing harm
 - outcome (closed without assessment/ investigated and substantiated (in part or whole)/investigated and not substantiated)
 - ** Copies of notes from interviews can be provided in Stage 1 if they were of interviews held within the previous 12 months. These copies are made of the handwritten notes taken during the interview.

2.5 Stage 2 Documents

Community Services will have up to fourteen (14) calendar days following the first return date of the care application, to serve on each of the parties the Stage 2 documents. The categories of documents to be produced at this stage are copies of:

- Any of the categories of documents produced in Stage 1 that are now held by Community Services and have not been previously produced.
- ii. Where an argument is to be conducted pursuant to section 106A of the Care Act copies of Children's Court judgements, orders or transcripts that Community Services retains on its files *
- iii. Information held by Community Services from other agencies only where it is relevant to issues to be considered by the court in determining whether the child is in need of care and protection (for example, a school report where the child's educational needs are not being met)
- iv. A genogram for the child
- v. Any temporary care arrangements (whether current or expired)
- vi. Documents held by Community Services recording what took place at any home visit to

- the home of the child in the previous 12 months prior to the commencement of care proceedings
- vii. Any parental responsibility contracts (whether current or expired)
- viii. Third party assessments held by Community Services where they are relevant to the issues to be determined by the court**
 - * It is recognised that the primary source of information concerning Children's Court proceedings should be the file held by the Children's Court.
 - ** Given that any assessment loses its reliability after a period of time, Community Services will only be required to provide third party assessments as part of Stage 2 Documents where the assessment was undertaken within the last 2 years. Earlier assessments can be sought by subpoena.
- Further procedures applying to the service of both Stage 1 and Stage 2 documents
 - 3.1 With the exception of a genogram and person history report, only documents held by Community Services at the time for service of each stage of documents are required to be produced. Documents are to be produced in the state in which they exist on the Community Services file. Community Services is not required to convert information into a different format for the purposes of inclusion in a bundle of documents. Community Services is not required to source documents that are not in its possession and that do not come into its possession through the course of its work with a family. If a party wishes to rely on documents not contained in the Stage 1 or 2 Documents, the party should subpoena the person or entity that holds the documents.
 - 3.2 This Practice Note deals specifically with initiating a care application and making relevant documents from Community Services files available to the parties. The Practice Note does not deal with the disclosure of material received by Community Services after it serves the Stage 2 documents. However, Community Services officers have an obligation to adhere to the model litigant principle and disclose to the parties all material relevant to the case. If Community Services considers that there are additional documents (which may assist the court or a party) which come into its possession following serving the Stage 1 and Stage 2 bundles of documents, it will also serve those documents on the parties.
 - 3.3 The supply of documents by Community Services in Stages 1 and 2 is subject to compliance with section 29 of the Care Act. Accordingly, information disclosing the identity of a person who made a report, the report and evidence of the contents of the report may be deleted from documents.
 - 3.4 Neither Stage 1 nor Stage 2 documents are required to be paginated.
 - 3.5 Neither Stage 1 nor Stage 2 documents are to be filed in the Court registry.

- 3.6 Upon application by any party the Court may extend or abridge the time to serve either Stage 1 or Stage 2 documents.
- 3.7 A delegate of the Director General will certify that all relevant documents have been produced at Stages 1 and 2 in accordance with form numbers 1A and 1B respectively.
- 3.8 Documents produced by Community Services in either Stage 1 or Stage 2 need not be produced again in response to a subpoena.
- 3.9 Community Services may re-list the matter after giving reasonable notice to the parties to seek the court's approval not to provide a Stage 1 or Stage 2 document on the ground that provision of the document may endanger a person's safety.

His Honour Judge MARK MARIEN, S.C.,

President

PRACTICE NOTE SC EQ 10

Supreme Court Equity Division – Revenue List

Commencement

 This Practice Note was issued on 22 September 2010 and commenced on 1 October 2010.

Application

This Practice Note applies to proceedings in or to be entered in, the Revenue List of the Equity Division of the Supreme Court.

Definitions

3. In this Practice Note:

Act means the Taxation Administration Act 1996

Chief Commissioner means the Chief Commissioner of State Revenue and, where appropriate, includes the Commissioner of State Revenue

Commissioner of Taxation means the Commissioner of Taxation of the Commonwealth of Australia and, where appropriate, includes a Second Commissioner of Taxation or a Deputy Commissioner of Taxation

List means the Revenue List

List Judge means the judge designated by the Chief Justice under section 28 of the Supreme Court Act 1970 to be the Revenue List Judge

UCPR means the Uniform Civil Procedure Rules 2005.

Introduction

- 4. The purpose of this Practice Note is to set out the case management procedures employed in the List for the just, quick and cheap disposal of proceedings.
- Proceedings in the List will be case managed by the List Judge. Practice Note SC Eq 1 will not apply to proceedings in the List.
- 6. It is expected that this Practice Note will be observed in the conduct of proceedings in the List.

Entry in the List on commencement of proceedings

- 7. The plaintiff in proceedings seeking a review of an assessment (or other decision) of the Chief Commissioner under section 97 of the Act must:
 - (a) add "Revenue List" in the heading and title of the Summons filed in the Equity Division;

- (b) follow the procedures applicable to appeals in UCPR Pt 50 r 50, and in particular the Summons must be in the approved form (Form 84) and contain a statement setting out briefly but specifically the grounds relied on in support of the review;
- (c) annex to the affidavit filed with the Summons in compliance with Schedule 10 of UCPR, copies of the relevant notice of assessment (or other decision of the Chief Commissioner), the objection and the notice of determination of the objection given by the Chief Commissioner under section 93 of the Act.
- 8. Where a plaintiff commences other proceedings to be entered in the List , "Revenue List" must be added in the heading and title of the Summons or Statement of Claim in the Equity Division.

Entry into and removal from the List

- 9. The proceedings which may be entered in the List include proceedings commenced in the Common Law Division in which either the Chief Commissioner or the Commissioner of Taxation is a party or in which an issue has arisen in relation to a law under which either of them exercises functions.
- 10. Where proceedings in the Common Law Division or in another specialist list in the Equity Division are entered in the List pursuant to UCPR Pt 45 r 45.2, the Court may give such further directions as to the continuance of the proceedings as it thinks fit.

Appeal Statements

- 11. Each party to proceedings in which the plaintiff seeks a review of the decision of the Chief Commissioner under section 97 of the Act must file and serve an Appeal Statement which states in summary form and without undue formality:
 - (a) the basic elements of the party's case or defence;
 - (b) where applicable, the relief sought;
 - (c) the issues the party believes are likely to arise;
 - (d) the principal matters of fact upon which the party intends to rely;
 - (e) the party's contentions (including the legal grounds for any relief claimed) and the leading authorities supporting those contentions.
- 12. (a) The plaintiff must file and serve the Appeal Statement at the same time that the Summons is filed and served upon the Chief Commissioner;
 - (b) The Chief Commissioner must file and serve the Appeal Statement within 28 days of the date on which the Summons and the plaintiff's Appeal Statement are served on the Chief Commissioner.
- 13. All Appeal Statements must include a Front Sheet identifying the names of the parties and their designation as plaintiff(s) or defendant(s).
- Appeal Statements must identify the real issues in dispute and comply, where possible, with UCPR Pt 14 r 14.6, r 14.7 and r 14.8.

¹ The proceedings which may be entered in the List are set out in UCPR Pt 45 r 45.7A

Initial directions hearing

- 15. The Court will hold an initial directions hearing at a time appointed by the Court:
 - (a) in proceedings to which paragraph 7 applies, after the filing and service by the Chief Commissioner of an Appeal Statement under paragraph 12(b);
 - (b) in proceedings to which either paragraph 8 or paragraph 10 applies, after the entry in the List of the proceedings.
- 16. At the first directions hearing orders will be made and directions given with a view to the just, quick and cheap disposal of the proceedings. The orders and directions may relate to:
 - (a) the filing and service of pleadings;
 - (b) the provision of proper or further particulars;
 - (c) the service of affidavits of evidence by a specified date or dates;
 - (d) in an appropriate case, an order that the parties seek to agree some or all of the facts by a statement of agreed facts;
 - (e) orders for discovery;
 - (f) the issue of subpoenas.
- 2 Affidavits are not filed with the Court until final hearing and, for this reason, provision is made in the Usual Orders for Hearing in Annexure A for originals of the affidavits to be delivered to the Associate to the List Judge shortly before the hearing date.
- 3 The Online Court Protocol is found in Practice Note SC Gen 12.
- 17. At the first directions hearing the List Judge would normally make an order that all future directions hearings will be conducted in the first instance via online court. If such an order is made, all legal practitioners involved in the proceedings (including counsel) must ensure that they are registered users.

Expert evidence

- 18. Under UCPR Pt 31 r 31.19 a party considering or intending to adduce expert evidence at trial must promptly seek directions from the Court in that regard. A party to proceedings in the List must seek those directions:
 - (a) at the first directions hearing;
 - (b) by a request made on online court if the parties agree on the proposed Expert Evidence Directions in accordance with paragraph 13 of Practice Note SC Eq 5; or
 - (c) if the parties do not agree on the proposed Expert Evidence Directions, the issue should be raised on online court and the party who drafted the proposed directions should provide the Court with a copy via a message posted on online court.
- 19. Where experts' reports have been or are to be served (whether or not pursuant to an order or direction of the Court) the Court will, unless otherwise persuaded, direct, upon such terms as it thinks fit, that the parties cause the experts or some of them to confer with a view to identification of and a proper understanding of any points of difference between them and the reasons therefore and a narrowing of such points of difference. The Court may, at the same time or subsequently, direct that the parties and/or the experts, prepare an agreed

statement of points of agreement, and of difference remaining, between experts following such conference and the reasons therefore (see UCPR Pt 31 r 31.20).

Interrogatories

20. Interrogatories will not be permitted other than in exceptional circumstances.

Listing for hearing

- 21. Upon fixing a date for hearing the Court will normally direct that the Usual Orders for Hearing as set out in Annexure A shall apply with or without modification. If for any reason the parties are of the view that the Usual Orders for Hearing should be modified, they must provide a Consent Modified Orders for Hearing by a message posted on online court.
- 22. In an appropriate case the Usual Orders for Hearing (Annexure A) may be modified to contain orders regarding expert evidence and provision of a Court Book (as to which see the Usual Order for Hearing set out in Annexure A to Practice Note SC Eq 1).

Date: 22 September 2010.

J. J. SPIGELMAN, A.C., Chief Justice of New South Wales

Related information

See also:

Taxation Administration Act 1996

Supreme Court Act 1970

Uniform Civil Procedure Rules 2005

Practice Note SC Eq 1 – Case Management

Practice Note SC Eq 5 – Expert Evidence in the Equity Division

Practice Note SC Gen 12 - online court Protocol

Amendment history

This Practice Note was issued on 22 September 2010 and commenced on 1 October 2010.

ANNEXURE A

Usual Orders for Hearing

- 1. No later than 10 working days before the hearing date the Plaintiff shall:
 - (a) deliver to the List Judge's Associate the originals of any affidavits to be filed at the hearing;
 - (b) serve on the Defendant, and deliver to the List Judge's Associate, a list of affidavits to be read, an outline of submissions, a list of authorities and a list of any objections to the Defendant's evidence.
- 2. No later than 5 working days before the hearing date the Defendant shall:
 - (a) deliver to the List Judge's Associate the originals of any affidavits to be filed at the hearing;
 - (b) serve on the Plaintiff, and deliver to the List Judge's Associate, a list of affidavits to be read, an outline of submissions, a list of authorities and a list of any objections to the Plaintiff's evidence.
- 3. No later than 2 working days before the hearing date the Plaintiff shall serve on the Defendant, and deliver to the List Judge's Associate, any written reply.
- 4. Each party has liberty to apply in online court.

PROPERTY, STOCK AND BUSINESS AGENTS ACT 2002

Notification of Approval of Authorised Deposit-Taking Institution

I, PETER DUNCAN, Director General of the Department of Services, Technology and Administration, pursuant to section 87 of the Property, Stock and Business Agents Act 2002, have approved the authorised deposit-taking institution listed in the Schedule below for the purposes of Part 7 of the Act.

SCHEDULE

Manly Warringah Credit Union Limited Dated this 17th day of September 2010.

PETER DUNCAN, Director General

NATIONAL PARKS AND WILDLIFE ACT 1974

THE Department of Environment, Climate Change and Water publishes the following Code of Practice under clause 3A of the National Parks and Wildlife Regulation 2009 (as amended by the National Parks and Wildlife Amendment (Aboriginal Objects and Aboriginal Places) Regulation 2010). This Code of Practice comes into effect from 1 October 2010.

Dated 24 September 2010.





Code of Practice for Archaeological Investigation of Aboriginal Objects in New South Wales

Part 6 National Parks and Wildlife Act 1974

Cover:

View of Mutawintji National Park from a rock art site (Patrick Laughton/DECCW)

© Copyright State of NSW and the Department of Environment, Climate Change and Water NSW

With the exception of photographs, the Department of Environment, Climate Change and Water NSW and State of NSW are pleased to allow this material to be reproduced in whole or in part for educational and non-commercial use, provided the meaning is unchanged and its source, publisher and authorship are acknowledged. Specific permission is required for the reproduction of photographs.

Published by:

Department of Environment, Climate Change and Water NSW 59–61 Goulburn Street PO Box A290 Sydney South 1232

Report pollution and environmental incidents

Environment Line: 131 555 (NSW only) or info@environment.nsw.gov.au

See also www.environment.nsw.gov.au

Phone: (02) 9995 5000 (switchboard)

Phone: 131 555 (environment information and publications requests)

Phone: 1300 361 967 (national parks, climate change and energy efficiency information and

publications requests)

Fax: (02) 9995 5999 TTY: (02) 9211 4723

Email: info@environment.nsw.gov.au Website: www.environment.nsw.gov.au

ISBN 978 1 74232 936 9 DECCW 2010/783 24 September 2010

Printed on recycled paper

Code of Practice for Archaeological Investigation of Aboriginal Objects in New South Wales

Part 6 National Parks and Wildlife Act 1974



Contents

1	Intro	duction	1
	1.1	Purpose of this Code of Practice	1
	1.2	Objective of archaeological investigation	2
	1.3	Preconditions to undertaking an archaeological investigation	2
	1.4	Application of this Code	2
	1.5	Standard and additional requirements	4
	1.6	Minimum qualifications for persons to comply with this Code	4
	1.7	Offences under the NPW Act	4
	1.8	Currency of these requirements	5
	1.9	Amendment of these requirements	5
	1.10	Definitions	5
	1.11	Further information	5
2	Gen	eral requirements applying to all archaeological investigations	6
	2.1	Reviewing existing knowledge	6
		Requirement 1 – Review previous archaeological work	6
		Requirement 2 – Review the landscape context	8
		Requirement 3 – Summarise and discuss the local and regional character of Aboriginal land use and its material traces	10
		Requirement 4 – Predict the nature and distribution of evidence	10
	2.2	Archaeological survey and data collection	12
		Requirement 5 – Archaeological survey	12
		Requirement 6 – Site definition	14
		Requirement 7 – Site recording	14
		Requirement 8 – Location information and geographic reporting	15
		Requirement 9 – Record survey coverage data	16
		Requirement 10 – Analyse survey coverage	18
	2.3	Reporting and assessment of results	20
		Requirement 11 – Archaeological Report content and format	20
	2.4	Record keeping	22
		Requirement 12 – Records	22
	2.5	Non-compliance	22
		Requirement 13 – Notifying DECCW and reporting	22

3 Add	Additional requirements	
3.1	Archaeological test excavation	24
	Requirement 14 – Test excavation which is not excluded from the definition of harm	24
	Requirement 15 – Pre-conditions to carrying out test excavation	25
	Requirement 16 – Test excavation that can be carried out in accordance with this Code	26
	Requirement 17 – When to stop test excavations	28
3.2	Artefact recording	28
	Requirement 18 – Artefact recording	28
	Requirement 19 – Attribute recording	29
	Requirement 20 – Photography and drawing	29
3.3	Rock art	30
	Requirement 21 – AHIMS records	30
	Requirement 22 – Recording rock art	30
3.4	Culturally modified trees	31
	Requirement 23 – Recording culturally modified trees	31
3.5	Middens	33
	Requirement 24 – Recording shell middens	33
3.6	Burials or human remains	34
	Requirement 25 – Aboriginal ancestral remains	34
3.7	Stone artefact disposition and storage	35
	Requirement 26 – Stone artefact disposition and storage	35
Appendix	A – Definitions of terms used in this Code	37
Appendix	B – References	40
Appendix	C – DECCW Environment Protection and Regulation Group	42

1 Introduction

The Director General of the Department of Environment, Climate Change and Water NSW (DECCW) is responsible for protecting and conserving Aboriginal objects and declared Aboriginal places in NSW.

Part 6 of the *National Parks and Wildlife Act 1974* (NPW Act) provides specific protection for Aboriginal objects and declared Aboriginal places by establishing offences of harm. Harm is defined to mean destroying, defacing, damaging or moving an object from the land. There are a number of defences and exemptions to the offence of harming an Aboriginal object or place.

One of the defences is that the harm was carried out under an Aboriginal Heritage Impact Permit (AHIP). Information about AHIPs can be found at: www.environment.nsw.gov.au/licences/achregulation.htm.

This Code of Practice has been adopted by clause 3A of the National Parks and Wildlife Regulation 2009 (NPW Regulation).

1.1 Purpose of this Code of Practice

The purpose of this Code of Practice is to:

1 establish the requirements for undertaking test excavation as a part of archaeological investigation without an AHIP

If you comply with these requirements and you harm an Aboriginal object when undertaking test excavations, your actions will be excluded from the definition of harm and as such you will not be committing an offence of harm to an Aboriginal object.

2 establish the requirements that must be followed when carrying out archaeological investigation in NSW where an application for an AHIP is likely to be made.

Under the NPW Act, the Director General can require that certain information accompany an application for an AHIP. This Code explains what that information is in relation to archaeological investigations.

DECCW recommends that the requirements of this Code also be followed where a proponent may be uncertain about whether or not their proposed activity may have the potential to harm Aboriginal objects or declared Aboriginal places and the proponent is required to:

- undertake further investigation to understand and establish the potential harm their proposal may have on Aboriginal cultural heritage, and
- the further investigation involves archaeological assessment.

For guidance on whether or not further investigation is required, refer to the Due Diligence Code of Practice for the Protection of Aboriginal Objects in NSW available on the DECCW website.

1.2 Objective of archaeological investigation

The objective of any archaeological investigation (where necessary) is to learn about past human societies through the study of material remains and historical, oral and environmental sources. Archaeological investigations locate, identify and study Aboriginal objects, archaeological deposits and potential archaeological deposits, and historical, oral and environmental sources to provide an assessment of the archaeological significance of the objects and the subject area.

In order to fulfil this objective the following steps are taken:

- 1 Clearly describe the aims of the project. The rationale for the archaeological assessment must be clearly defined through these aims.
- 2 Present a feasible and appropriate methodology for the archaeological survey and other investigations to ensure that work can be clearly linked to these aims.
- 3 Present the findings and interpretation of the results within a wider context of archaeological knowledge and Aboriginal history.
- 4 Ensure that the findings and interpretation of the results support the assessment of the archaeological significance of the subject area.

Where archaeological test excavation cannot be undertaken in accordance with this Code, or where the Aboriginal cultural heritage assessment concludes that the proposed activity will result in harm to Aboriginal objects or declared Aboriginal places and an application for an AHIP will be made, the application must be supported by an Aboriginal Cultural Heritage Assessment Report (clause 80D of the NPW Regulation). If an Archaeological Report is required under this Code then that report should be an appendix to an Aboriginal Cultural Heritage Assessment Report.

1.3 Preconditions to undertaking an archaeological investigation

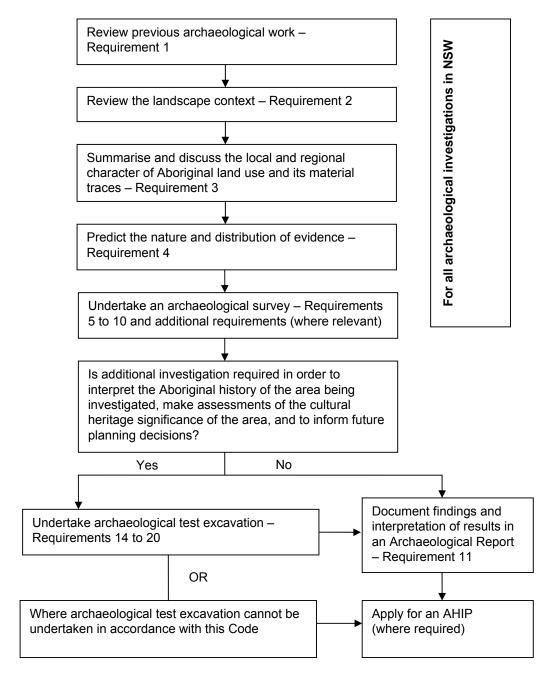
Before undertaking an archaeological investigation you must establish that:

- further investigation is required; for guidance on whether or not further investigation is required you should refer to the *Due Diligence Code of Practice for the Protection* of Aboriginal Objects in NSW available on the DECCW website
- your proposed activity requires assessment under Part 4 or Part 5 of the *Environmental Planning and Assessment Act 1979.*

1.4 Application of this Code

This Code has been developed to support the process of investigating and assessing Aboriginal cultural heritage by specifying the minimum standards for archaeological investigation undertaken in NSW under the NPW Act. Where an Aboriginal cultural heritage assessment requires an archaeological investigation to be undertaken, this must be done in accordance with the requirements of this Code. These requirements are summarised in Figure 1 below.

Figure 1: Requirements of the Code



Other requirements

In addition to the requirements of this Code, you may also need to comply with the requirements of other legislation.

1.5 Standard and additional requirements

This Code contains the **standard requirements** (Section 2) that must be met when carrying out an archaeological investigation in NSW. Depending on the investigation required to adequately characterise the proposed development area or the archaeological site type being investigated, **additional requirements** may also apply (Section 3).

Advisory notes

This Code also contains **advisory notes** about some of the steps that may be taken to comply with the standard requirements. The advisory notes are intended as a guide only and may not be appropriate for every situation. Alternative measures may be taken as long as the standard requirements are complied with.

1.6 Minimum qualifications for persons to comply with this Code

When undertaking archaeological investigations in NSW in compliance with this Code, proponents must use the services of people who are skilled and experienced in archaeology and, in particular, the archaeology of Aboriginal people. These skills and experience may be available in-house or sourced from specialist service providers. For the purposes of the Code, an appropriately skilled and experienced person has:

- a minimum of a bachelor's degree with honours in archaeology or relevant experience in the field of Aboriginal cultural heritage management, and
- the equivalent of two years full-time experience in Aboriginal archaeological investigation, including involvement in a project of similar scope, and
- a demonstrated ability to conduct a project of the scope required through inclusion as an attributed author on a report of similar scope.

1.7 Offences under the NPW Act

The NPW Act establishes a number of offences. The following offences and penalties apply to harm to Aboriginal objects.

Offence	Maximum penalty – Individual	Maximum penalty – Corporation
A person must not knowingly harm or desecrate an Aboriginal object	2,500 penalty units (\$275,000) or imprisonment for 1 year or both	10,000 penalty units (\$1,100,000)
	5,000 penalty units (\$550,000) or imprisonment for 2 years or both (in circumstances of aggravation)	

Offence	Maximum penalty – Individual	Maximum penalty – Corporation
A person must not harm an Aboriginal object (strict	500 penalty units (\$55,000)	2,000 penalty units (\$220,000)
liability offence)	1,000 penalty units (\$110,000) (in circumstances of aggravation)	

If a person carries out an archaeological investigation and they do not follow the requirements of this Code, and they harm an Aboriginal object, they would be committing one of the two offences set out above.

If you plan to carry out an archaeological investigation in a declared Aboriginal place you will need to apply for an AHIP.

1.8 Currency of these requirements

This Code is effective from 1 October 2010.

1.9 Amendment of these requirements

This Code may be amended from time to time. An amendment to this Code will require an amendment to the NPW Regulation to refer to the updated version of this Code.

1.10 Definitions

Key terms and phrases used in this Code are defined in Appendix A. If a word is not defined it must be given the meaning it has under the NPW Act or Regulations. If a word remains undefined it has its ordinary meaning.

1.11 Further information

Further information about the Code can be obtained from DECCW Environment Protection and Regulation Group (EPRG) Regional Offices. These locations are provided in Appendix C.

2 General requirements applying to all archaeological investigations

This section of the Code (Section 2) contains a set of requirements that must be followed if an act is to be excluded from the definition of harm.

Depending on the investigation required to adequately characterise the proposed development area or the Aboriginal objects being investigated, additional requirements as set out in Section 3 may also apply.

2.1 Reviewing existing knowledge

The first step is to compile, analyse and synthesise previous archaeological information and relevant contextual information. This process should indicate the nature and range of material traces of Aboriginal land use to be expected within the specific landscape contexts in the subject area. This knowledge provides a framework for interpreting the material traces within the subject area, and for understanding the cumulative impacts to Aboriginal heritage in the subject area.

Requirement 1 - Review previous archaeological work

Purpose: To synthesise available information from previous archaeological and ethnohistorical studies to provide a context and baseline for what is known about Aboriginal cultural heritage in the subject area. This contributes to the assessment of the archaeological significance of the proposed development area.

Requirement 1a – Previous archaeological work

The review of previous archaeological work must:

- be appropriate to the scale of the proposed activity, its anticipated impacts and the size of the subject area
- include an Aboriginal Heritage Information Management System (AHIMS) search (see Requirement 1b)
- synthesise the known archaeology and ethnohistory of the region using relevant published and unpublished sources (such information is available from AHIMS), published material, local knowledge and other sources
- evaluate the results of any previous reports for the subject area in light of current knowledge
- describe the range and nature of Aboriginal sites and features present within and near the subject area, including presentation of the results in tabulated form (at the very least this must summarise the number of sites by type or features present)
- describe existing predictive models that are relevant to the project and subject area, such as models of past Aboriginal land-use strategies and cultural systems together with models of relevant taphonomic processes that highlight the main issues and regional character of the archaeology; depending on the scale of the project and information available this may be simple or complex

be used to present a map in the Archaeological Report, preferably prepared using a
geographic information system (GIS), showing the location of previously recorded
sites and, where available, areas of previous surveys. Where there are restrictions
placed on data by Aboriginal people, these must be respected and appropriately
documented in the Archaeological Report.

This review must be documented in the Archaeological Report as set out in Requirement 11.

Advisory note

The synthesis of information may take the form of an annotated bibliography of relevant sources or statement of relevant sources.

Always clearly describe which are primary and secondary sources.

Requirement 1b - AHIMS searches

AHIMS searches must:

- be contemporaneous with the project
- include an area larger than, and wholly containing, the subject area
- include an area large enough to allow adequate landscape interpretation, and if available – sites in large enough numbers to allow adequate understanding of the distribution of the sites within the landscape
- include a search for any previous reports relevant to the subject area
- be assessed to determine the robustness of the search, giving consideration to issues that may affect the search results, such as the number, size, intensity and results of previous surveys in the area.

The date of the AHIMS search and AHIMS client service number must be referenced in the Archaeological Report (Requirement 11).

Advisory notes

Refer to the AHIMS webpage for further information.

Some AHIMS searches may already have been conducted at Step 2a of the generic due diligence process described in DECCW's *Due Diligence Code of Practice for the Protection of Aboriginal Objects in NSW*. Those searches can be used for the purpose of the archaeological investigation.

Other registers that should be searched are:

- NSW State Heritage Inventory
- The Australian Heritage database.

Requirement 2 – Review the landscape context

Purpose: The purpose of reviewing the landscape context is to assist in the determination or prediction of:

- the potential of the landscape, over time, to have accumulated and preserved objects
- the ways Aboriginal people have used the landscape in the past, with reference to the presence of resource areas, surfaces for art, other focal points for activities and settlement, and
- the likely distribution of the material traces of Aboriginal land use based on the above.

The landscape description must:

- describe the landscape history at a scale that allows the subject area to be characterised into meaningful components (or units) for the archaeological investigation
- describe the landforms present within the subject area using standard or generally accepted classifications
- identify the primary modes of geomorphic activity in the subject area: aggraded, aggraded or eroded (stable), or eroded, and determine if objects are likely to be concealed below the ground surface or revealed by erosional processes
- identify the forms of erosion within the archaeologically surveyed area, and where appropriate, subject area as a whole
- describe the soils present and, where available, outline their formation history
- describe the land-use history of the subject area
- describe, and if relevant, map the natural resources and natural features that will have influenced the use of the landscape in the past.

The landscape description must be explicitly referenced in the predictive model (see Requirement 4), with regard to the potential for material traces of past Aboriginal land use to accumulate, be preserved and be observed.

The landscape context must be documented in the Archaeological Report as set out in Requirement 11.

Advisory notes

Rationale

Consideration of the landscape is essential to the definition and interpretation of Aboriginal land use across a landscape. The landscape will provide clues as to those areas of land that may have been more intensively used by Aboriginal people in the past, and also provide the context within which the material remains of past Aboriginal occupation may be preserved and detectable. Landscape description is undertaken during both the background phase and fieldwork phase of any archaeological investigation.

Land-use history

Land-use history refers to the past land use (e.g. agricultural) of the subject area. The nature and frequency of different land-use activities must be quantified to assess their effect on the survival of the material traces of past Aboriginal land use (e.g. a single ploughing event may have much less impact on any buried archaeological evidence than decades of annual ploughing; land clearing will have had some impact on subsurface deposits, but may remove culturally modified trees entirely).

Landscape description and recording

For an archaeological survey, the landscape divisions need to be manageable and meaningful units, as derived from, for example, Speight (2009: 15–72). It is these units that will provide the basis for:

- · describing and assessing survey coverage
- assessing the detectability of material traces of Aboriginal occupation
- · assessing archaeological potential
- · considering site variability and patterning.

In areas where other types of published geomorphic or land classification systems are available or commonly used (such as the *Soil Landscapes* series), these may be more appropriate, and may be used in conjunction with The National Committee on Soil and Terrain 'Yellow Book' (2009).

Soils

Soils and landscape information will be recorded for each survey unit (see Requirement 5). This information is expected to derive either from field observations, or ideally from a combination of field observation and available soil mapping.

Speight (2009: 52–54) provides advice and examples for the primary modes of geomorphic activity.

Charman and Murphy (2007: 14–40) and McDonald *et al.* (2009: 133–146) discuss the processes and forms of erosion.

Murphy (2007: 2–13) provides advice on soils and their formation history.

In some cases the advice of a soil scientist or geomorphologist may need to be considered where this will aid in interpreting the site, or landscape and site association.

Paleoenvironmental history

Where available, a statement of the paleoenvironmental history of the subject area should be included.

Additional resources

- List of soil landscapes: www.environment.nsw.gov.au/soils/termsdef.htm
- Glossary: www.environment.nsw.gov.au/soils/glossary.htm
- CSIRO Australian Soil Resource Information System: www.asris.csiro.au/index_ie.html

Requirement 3 – Summarise and discuss the local and regional character of Aboriginal land use and its material traces

Purpose: To present a summary and discussion of the information collected in Requirements 1 and 2.

As set out in Requirement 11, the Archaeological Report must contain a section that synthesises the evidence from Requirements 1 and 2 in a discussion that highlights the main issues and regional character of Aboriginal land use and the material traces that it has produced.

Advisory note

Depending on the scale of the project and the amount and detail of information available, the discussion presented to satisfy this requirement may be simple or complex.

Requirement 4 – Predict the nature and distribution of evidence

Purpose: To present a model, or series of testable statements, about the nature and distribution of evidence of Aboriginal land use in the subject area based on the information collected from Requirements 1, 2 and 3.

Advisory note

For the purposes of satisfying this requirement, predictive models may take the form of simple observations relating past experience and available knowledge, or detailed models and considerations of large landscape areas (see Guilfoyle 2006 and references therein).

Requirement 4a - Predictive model

The predictive model must:

- integrate the distribution of known sites, summarised or modelled using the landscape descriptions derived in Requirement 2 (i.e. landscape units interpreted in terms of their archaeological potential)
- characterise the patterning of material traces from known social and behavioural characteristics evidenced in the ethnohistorical review
- consider the distribution of natural resources, and the probable land-use strategies employed by Aboriginal people in the specific landscape context
- consider the spatial and temporal relationships of sites
- identify what sorts of material traces are predicted to be present, and in what densities
- make inferences about past Aboriginal occupation of the landscape based on the evidence collected and presented.

Advisory note

Natural resources include features such as stone artefact raw materials, ecological communities, and the availability of water including relict water features and micro features that only function after flood episodes or wet periods. Sometimes these features may be evidenced by the vegetation present.

Requirement 4b - Predictive model results

The predictive model results must present statements of archaeological potential about areas – defined as the probability of objects being present (material traces of past land use and archaeological sites) – that can be verified using archaeological methodologies.

The areas of potential must be amended accordingly subsequent to further information – such as information gathered as part of fieldwork

The predictive model must be included in the Archaeological Report as set out in Requirement 11.

Advisory notes

In archaeology, predictive modelling refers to a process that considers variables that may influence the location, distribution and density of sites, features or artefacts across the landscape. As well as a review of the results of previous archaeological work and any available ethnographic information (to make judgements about past Aboriginal settlement of the landscape), the variables often included in a predictive model are environmental and topographic variables such as soils, distance from landscape features, slope, landform elements, and cultural resources (Orton 2000: 77).

Regardless of its size, every project that assesses the archaeological significance of an area of land will require predictive modelling of some sort.

The predictive model provides a basis for sampling strategies to be developed for the archaeological survey and, if required, archaeological test excavation.

More often than not, archaeological predictive models are statements about where in the landscape archaeological remains are likely to occur, rather than models in the sense that they can be mathematically tested. For the purposes of this requirement, both predictive statements and mathematically testable models are considered satisfactory.

It is important that the predictive model is credible, and that the predictions are transparent. The decisions and reasoning behind predictions must be presented logically, and the prediction itself should immediately preface the reasoning (e.g. 'The area is of low potential because ...' or 'Scarred trees will not be present because ...') or follow the reasoning (e.g. '... therefore the area is determined to be of high archaeological potential' or '... for these reasons, stone artefacts are very likely to occur').

Sometimes certain variables will not be relevant to the model; in these cases this needs to be stated, and the reason why explained.

2.2 Archaeological survey and data collection

The purpose of the archaeological survey is to identify and make up-to-date records of known and identified objects (traces of past Aboriginal land use and Aboriginal archaeological sites) within the subject area. The approach and method chosen for the archaeological survey must use the information obtained from Requirements 1 to 4 to ensure that the type of archaeological survey which is planned can logically be expected to yield the information necessary to meet the archaeological objectives stated, as set out in Section 1.2 of this Code.

The archaeological survey will contribute to the understanding of site characteristics, local and regional Aboriginal history and conservation requirements for the proposed activity.

Requirement 5 - Archaeological survey

Purpose: The purpose of the archaeological survey (sometimes called a field survey) is to record all (or a representative sample of all) the material traces and evidence of Aboriginal land use that are:

- · visible at or on the ground surface, or
- exposed in sections or visible as features (e.g. rock shelters, rock art, scar trees)

and to identify those areas where it can be inferred that, although not visible, material traces or evidence of Aboriginal land use have a likelihood of being present under the ground surface (potential archaeological deposits).

Advisory notes

Vehicle traverses

DECCW encourages the use of reconnaissance observations of the subject area prior to implementing a survey strategy. Vehicle traverses are considered to be reconnaissance activities only. They may be used to inform and design a pedestrian survey strategy. If they are to be used in the assessment, vehicle traverses must be recorded and reported separately from pedestrian survey activities, as they will not allow for suitable survey effectiveness calculations.

Definitions

Refer to Appendix A for definitions of *survey units, vehicle traverses,* and *potential archaeological deposits* for the purposes of this Code.

Requirement 5a - Survey sampling strategy

The archaeological survey must not begin until a sampling strategy has been developed. Sampling must:

include all landforms that will potentially be impacted. Where there is more than one
instance of similar or the same landforms that have the potential to be impacted
each individual landform must be sampled.

 place a proportional emphasis on those landforms deemed to have archaeological potential, clearly describing and justifying the reasons for their selection (see Requirement 4).

The sampling strategy must:

- describe how sampling relates to the footprint that is proposed to be impacted by the development
- clearly state when a full coverage survey will be undertaken and justify when it is not.

The sampling strategy must be documented in the Archaeological Report as set out in Requirement 11.

Requirement 5b - Survey requirements

The archaeological survey must:

- survey an area, on foot, for the purposes of discovering Aboriginal objects
- be conducted in accordance with the sampling strategy above
- be carried out using accurately defined and named survey units (see Requirement 5c below)
- include representative photographs of survey units and landforms where informative
- record landform and general soil information (see Requirement 2) for each survey unit
- record the land surface and vegetation conditions encountered during the survey, accounting as appropriate for things like vegetation, rock outcrops, coarse fragments, etc.) and how these impact on the visibility of objects
- record any Aboriginal objects (including those already registered on AHIMS or otherwise known) observed during the survey – see Requirements 6 and 7 and Section 3
- record survey coverage see Requirement 9
- be used to calculate survey effectiveness see Requirement 10, and
- be accurately mapped and presented visually at an appropriate scale as part of the Archaeological Report.

The survey must be documented and summarised in the Archaeological Report as set out in Requirement 11.

Advisory note

Land surface and vegetation conditions encountered during the survey can be recorded using definitions such as those in McDonald *et al.* (2009).

Requirement 5c - Survey units

The archaeological survey, using survey units, must:

 record the beginning and end points of transects or boundaries of survey units as otherwise defined

- map and record the beginning, length, and end points of transects using a handheld GPS receiver, either by recording coordinates at start and end points or using the track function on the GPS to record the area traversed (or both) – see Requirement 8, and
- record the spacing between survey personnel.

The beginning and end of transects, or survey unit boundaries, must be defined by:

- landform boundary
- subject area boundary
- harm area boundary
- · significant change in survey conditions, or
- other arbitrary termination.

Requirement 6 – Site definition

Purpose: To clearly describe acceptable criteria for defining sites and their boundaries.

One (or more) of the following criteria must be used when recording material traces of evidence of Aboriginal land use:

- 1 the spatial extent of the visible objects, or direct evidence of their location
- 2 obvious physical boundaries where present, e.g. mound sites and middens (if visibility is good), a ceremonial ground
- 3 identification by the Aboriginal community on the basis of cultural information.

Advisory notes

An AHIMS Site Recording Form must be completed for all isolated objects or sites.

Definitions of the types of archaeological features that can be recorded on AHIMS are available on the AHIMS webpage.

Note: DECCW does not have a formal definition of an open artefact scatter, such as '2 artefacts within 50 m'. Appropriate boundary criteria and recording should be determined as described in Requirements 6 and 7.

Requirement 7 – Site recording

Purpose: To create a record of the material traces or evidence of Aboriginal land use which is used in the archaeological assessment to interpret the Aboriginal history of the subject area. The first priority in recording any Aboriginal object must always be to avoid or minimise, as far practicable, the risk of harm to the object itself.

Requirement 7a - Information to be recorded

 Site recording must provide the information required to complete the current AHIMS Site Recording Form.

- When applicable use the appropriate AHIMS Feature Recording Form (Artefact, Modified Tree, Groove, Art, Shell).
- Identify the site boundaries and indicate how they have been determined (Requirement 6).
- Provide an accurate site plan, using professional judgement to determine the appropriate scale and precision, showing the site boundaries and all internal features and external or internal reference points.

Requirement 7b - Scales for photography

All photographs must include an appropriate graded metric scale – mm or cm graded scales (such as an International Federation of Rock Art Organisations [IFRAO] standard scale) for macro artefact or feature photography, and tens of cm or m graded scales (such as a range pole, surveying staff or tape measure) for wider angle or context photography.

Requirement 8 – Location information and geographic reporting

Purpose: To accurately and consistently record and report on the location of Aboriginal objects in NSW.

Requirement 8a - Geospatial information

Geospatial information must be recorded using GPS receivers. It must include, but is not limited to, the location of:

- objects and sites
- survey units (both location and area of survey units)
- landscape units (Requirement 2)
- test excavation units (Section 3.1)
- other relevant features.

In situations where a GPS receiver cannot function, accurate recording of the location of Aboriginal objects must be undertaken and the method used documented.

Requirement 8b - Datum and grid coordinates

Datum and grid coordinates must be:

- reported as grid coordinates using the Map Grid of Australia 1994 (MGA94) cartesian coordinate system. MGA94 grid coordinates include:
 - zone (NSW is covered by the zones 54, 55 and 56)
 - easting six digits to the nearest metre
 - northing seven digits to the nearest metre
- checked and confirmed using a 1:25,000-scale topographic map (or the next best available scale where 1:25,000 is not available).

Advisory notes

Additional information is also available on the DECCW website.

The MGA94 is derived from a Universal Transverse Mercator projection (UTM) of the Geocentric Datum of Australia (GDA94) geographic coordinate system.

Coordinates recorded using a cartesian, geographic or local coordinate system other than MGA94 must be transformed into MGA94 coordinates for reporting to DECCW.

Transformations can be performed using GIS software, or dedicated software or spreadsheets produced by Geoscience Australia.

In NSW, topographic map sheets produced after 1999 use the GDA94/MGA94 grid, while those produced before 1999 use the AGD66/84/AMG grid. The map datum and coordinate system must be identified, and if necessary appropriate transformations applied to the derived coordinates (to produce MGA94 coordinates) before submission to DECCW.

Requirement 9 – Record survey coverage data

Purpose: To document the conditions present during the survey in order to assess the effectiveness of the survey. Recording survey coverage data allows an assessment of the obtrusiveness of Aboriginal objects to be made (i.e. whether objects are readily visible, or buried, or otherwise obscured). This is necessary because the obtrusiveness of Aboriginal objects will influence the survey results. The specific conditions affecting the detection of Aboriginal objects can be described in terms of *what reveals* and *what conceals* the objects (see Burke and Smith 2004: 74–80, NPWS 1999).

When recording survey coverage data:

- visibility and exposure must be independently described for each survey unit
- visibility must be determined and recorded to the nearest 10%
- exposure must be described in terms of the natural erosion processes responsible for its creation and any other contributing or primary processes (e.g. stocking, machinery cutting, vehicle tracks)
- exposure must be estimated to the nearest 10% as the mean percentage of the surface area of the survey where exposure was sufficient to reveal Aboriginal objects on the surface of the ground.

When recording survey coverage data in areas where obtrusive, above-surface archaeological features are the dominant form of archaeology, the survey must:

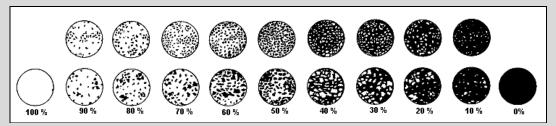
- describe the obtrusiveness of the features present (e.g. 'rock shelters generally large and clearly visible' or 'small and obscured by vegetation')
- quantify the coverage appropriately by describing any sampling procedures (e.g. 'all
 or only some of the visible shelters were inspected' or 'inspection was confined to
 only some terrain units or contours', etc.).

Advisory notes

Some types of Aboriginal sites are obtrusive and readily identified during a survey (e.g. rock art in shelters, culturally modified trees) but many other types of materials and sites (especially open sites containing stone artefacts) can be difficult to locate and can often go unrecorded due to adverse detection conditions such as thick grass cover or a lack of eroded exposures. Thus in any survey there is a bias against observing this unobtrusive form of evidence, although in most landscapes, open sites with stone artefacts (and in coastal contexts, buried shell middens) are the most common type of archaeological evidence.

Refer to Appendix A for an explanation of how exposure and visibility differ, and the meaning of 'exposure' and 'visibility' for the purposes of this Code.

The following visual comparison chart may be used to help estimate visibility and exposure conditions.



(**Visual comparison chart** modified from Terry and Chilingar, 1955, Summary of 'Concerning some additional aids in studying sedimentary formations', by Shvetsov M. S., *Journal of Sedimentary Research* 25: 229–234.)

An example of a survey in an area where obtrusive, above-surface evidence is the dominant form of archaeology is an environment dominated by rock shelters and rock platforms, where art and occupation shelters and petroglyphs on rock platforms would be the most common traces of past Aboriginal land use. The intent of this part of Requirement 9 is that professional experience and discretion are used to record survey coverage in these instances.

Requirement 10 – Analyse survey coverage

Purpose: To ensure that the survey data provides sufficient evidence for an evaluation of the distribution of objects across the landscape, taking into account archaeological potential. This information is essential to the assessment process and archaeological management recommendations (including any requirement for test excavations) that are derived from the assessment process.

The survey results must:

- be presented in the format of the example tables below or include clear justification where this format is not used, and
- include a descriptive summary of the effectiveness of the survey for each landform unit and then for the whole of the subject area.

Advisory notes

The aim of the survey coverage analysis is not to provide an exact percentage of ground or survey area, but a justifiable estimate.

Refer to Appendix A for an explanation of how to fill in the tables, and the meaning of each category.

Survey coverage (example table)

Survey unit	Landform	Survey unit area (sq m)	Visibility %	Exposure %	Effective coverage area (sq m) (= survey unit area x visibility % x exposure %)	Effective coverage % (= effective coverage area/ survey unit area x 100)
Example 1 Ridge	Ridge	10,000	20%	20%	1,000	10%
Example 2 Rolling hills	Rolling hills	7,000	10%	10%	70	1%
Example 3	Ridge	5,000	%08	20%	2,000	40%

Landform summary - sampled areas (example table)

Landform	Landform area	Area effectively surveyed (sq.m)	% of landform effectively surveyed	Number of sites	Number of artefacts or features
		(= effective coverage area)	(= area effectively surveyed / landform area x 100)		
Ridge	15,000	1,000	6.7%	2	150 artefacts
Rolling hills	7,000	7	0.1%	0	0

2.3 Reporting and assessment of results

The Archaeological Report should take the form of an appendix to the Aboriginal Cultural Heritage Assessment Report. The Archaeological Report needs to be a standalone technical report which provides evidence about the material traces of Aboriginal land use that is integrated with the other findings from the assessment of Aboriginal heritage to support the conclusions and management recommendations in the Aboriginal Cultural Heritage Assessment Report.

Requirement 11 – Archaeological Report content and format

General formatting

- All pages must be numbered.
- All sections and sub-sections must be sequentially numbered.
- All tables, charts, plates, figures and appendices must be sequentially numbered.
- Headers or footers with a short project name should be included.

Cover and title page

The cover and title page must include:

- the title, including project name
- the date (month and year)
- local government area
- geographic identifier such as the nearest town or name of the region if this is not included in the title
- consultant 's name
- author(s) of the report
- proponent's name.

Report contents

- **Table of contents** Include a table of contents, including a list of tables, charts, plates, figures and appendices.
- Summary Unless the report is very short, include a summary or abstract at the front of the report. This should be an overview of the main findings, interpretation of the results, and recommendations.
- Introduction Include:
 - details of the proponent
 - explanation of the purpose of the archaeological investigation
 - project brief
 - subject area, and how this is defined
 - objectives of the assessment
 - overall project framework (development application, zoning study, etc.)
- Investigator and contributors Include details of the qualifications and experience of the person carrying out the investigation and a list of contributors and their affiliations, specifically: reviewers, advisors, participants in survey activities

- **Description of development proposal** Describe the proposed development, highlighting activities that have the potential to harm Aboriginal objects
- Previous archaeological work Provide the information set out in Requirement 1
- Landscape context Provide the information set out in Requirement 2
- Regional character Provide the information set out in Requirement 3
- Predictions Provide the information set out in Requirement 4
- **Sampling strategy** Provide the information set out in Requirement 5 and Section 3.1 (where relevant)
- **Field methods** Describe how the archaeological survey, and if relevant, the archaeological test excavation, was conducted and how information was recorded, including the dates and people involved, as set out in Requirements 5, 6, 7, 8, 9 and Section 3.1 (where relevant)
- Results Describe what was found during the survey (and if relevant, archaeological test excavation). Include an interpretation of the results, a table of survey coverage data as set out in Requirement 10, and a table of findings as follows:

Site number	Feature(s)	Survey unit	Landform

- Analysis and discussion The results must be interpreted using an archaeological framework that constructs an Aboriginal settlement history of the subject area.
 - The settlement history must be placed in a local and regional archaeological context.
 - Use graphs, charts and tables to effectively summarise data to support the interpretations where informative.
- Scientific values and significance assessment Identify the archaeological values and assess their significance. The assessment must be supportable and the assessment criteria must reflect best practice assessment processes as set out in the Burra Charter.
- Impact assessment Evaluate and discuss the potential archaeological impacts
 of the proposal. For known sites and areas of archaeological potential, the
 information must also be summarised in a table as follows:

Site number	Type of harm	Degree of harm	Consequence of harm
	Direct / Indirect / None	Total / Partial / None	Total loss of value Partial loss of value No loss of value

 Management and mitigation measures – Evaluate the various options for management of the archaeological impacts, and justify those that are recommended.

- Recommendations These must be clear recommendations for the conservation
 of archaeological values and mitigation of impacts to the values. If further
 archaeological work such as salvage excavation is recommended, justification must
 be provided for this in the 'Management and mitigation' section of the report.
- References Use Harvard style (author, date) referencing.
- Maps and figures These must be used as necessary to support the report, as set out in the preceding requirements.
- Appendices AHIMS and other heritage register information must be included as appendices to the report.

Advisory notes

The Style Manual: For authors, editors and printers (2002) (ISBN 0 7016 3648 3) should be referred to for best practice with abbreviations, notations etc.

Where there are restrictions placed on data or information by Aboriginal people, these must be respected and appropriately documented in the Archaeological Report.

2.4 Record keeping

Requirement 12 – Records

Records generated through implementing the requirements of this Code must be:

- kept in a legible form for at least five years
- provided in a legible form to any authorised officer of DECCW on request.

2.5 Non-compliance

Requirement 13 – Notifying DECCW and reporting

Requirement 13a - Notification of breaches

Any person undertaking works in accordance with the requirements of this Code must notify DECCW of any non-compliance with the Code's requirements that is causing harm to Aboriginal objects or declared Aboriginal places as soon as practicable after the person becomes aware of the incident. Notifications must be made by telephoning the Environment Line on 131 555.

Requirement 13b - Provision of information

Where an authorised officer of DECCW suspects, on reasonable grounds, noncompliance with the requirements of this Code and the non-compliance is causing or is likely to cause harm to Aboriginal objects, the authorised officer may request a written report of the event. The person undertaking works in accordance with the requirements of this Code must make all reasonable inquiries in relation to the event and supply the report to DECCW within such time as may be specified in the request. DECCW may make a written request for further details in relation to the matter(s) if it is not satisfied with the report provided. The person undertaking works in accordance with the requirements of this Code must provide such further details to DECCW within the time specified in the request.

3 Additional requirements

Depending on the investigation required to adequately characterise the proposed development area or the Aboriginal objects being investigated, the following additional requirements may also apply:

- 3.1 Archaeological test excavation
- 3.2 Stone artefact recording
- 3.3 Rock art
- 3.4 Culturally modified trees
- 3.5 Middens
- 3.6 Burials or human remains
- 3.7 Artefact disposition and storage

3.1 Archaeological test excavation

Archaeological test excavation will be necessary when (regardless of whether or not there are objects present on the ground surface) it can be demonstrated through Requirements 1, 2, 3, 4, and 5 that sub-surface Aboriginal objects with potential conservation value have a high probability of being present in an area, and the area cannot be substantially avoided by the proposed activity.

The test excavations permitted by this Code are limited in their scope as described below. The first priority in test excavations, and recording Aboriginal objects during test excavations, must always be to avoid or minimise, as far practicable, the risk of harm to the objects under investigation. This means due care must be taken when excavating and collecting objects, and that unnecessary excavations do not comply with this Code.

Purpose: To collect information about the nature and extent of sub-surface Aboriginal objects, based on a sample derived from sub-surface investigations. Test excavations contribute to the understanding of site characteristics and local and regional prehistory and they can be used to inform conservation goals and harm mitigation measures for the proposed activity.

Requirement 14 – Test excavation which is not excluded from the definition of harm

Acts carried out in the course of sub-surface investigation will not be excluded from harm where they are carried out in the following areas:

- 1 in or within 50 m of an area where burial sites are known or are likely to exist
- 2 in or within 50 m of a declared Aboriginal place
- 3 in or within 50 m of a rock shelter, shell midden or earth mound
- 4 in areas known or suspected to be Aboriginal missions or previous Aboriginal reserves or institutes

5 in areas known or suspected to be conflict or contact sites.

In these circumstances it will be necessary to apply for an AHIP.

Requirement 15 – Pre-conditions to carrying out test excavation

Before archaeological test excavations can start the following conditions must be satisfied:

Requirement 15a – Consultation

Consultation must be undertaken as set out in the NPW Regulation and completed to the stage described in subclause 80C(6) of the Regulation.

Requirement 15b – Test excavation sampling strategy

A sampling strategy must be developed. This strategy must do the following:

- provide a framework for sampling all potential archaeological deposits (PAD) that are at risk of harm (within the subject area)
- describe the differentiation of the PAD to be test-excavated from the surrounding archaeological landscape (i.e. explain why the PAD is anticipated to be of higher significance than the continuous distribution of archaeological material in which it exists), and
 - test those areas of PAD that have no archaeological exposure or visibility, or
 - test the boundaries of known sites (where appropriate)
- confirm areas of low potential (where relevant).
- comply with the methods described in this Code
- describe how the sampling area relates to the area that is proposed to be impacted by the proposed activity.

The sampling strategy must be documented in the Archaeological Report as set out in Requirement 11.

Requirement 15c – Notification

At least 14 days before undertaking any test excavations the relevant DECCW EPRG regional office (refer to Appendix C) must be notified, in writing, of the following:

- the location of the proposed test excavation and the subject area
- the name and contact details of the legal entity with overall responsibility for the project
- the name and contact details of the person who will be carrying out the test excavations where this is different to the legal entity with overall responsibility for the project
- the proposed date of commencement, and estimated date of completion, of the test excavations
- the location of the temporary storage location for any Aboriginal objects uncovered during the test excavations.

A copy of the sampling strategy for test excavation must also be provided.

Requirement 16 – Test excavation that can be carried out in accordance with this Code

Acts occurring in the course of the following test excavations are excluded from the definition of harm if they are carried out in accordance with the requirements of this Code.

Requirement 16a - Test excavations

Acts occurring in the course of test excavations will be excluded from the definition of harm but only if done in order to understand the site characteristics, local and regional prehistory and conservation requirements for the subject area and in accordance with the conditions set out below. This will only be the case where the purpose of the test excavations is to build on the information already obtained through the archaeological investigation carried out in accordance with the requirements of this Code.

- 1 Test excavation units must be placed on a systematic grid appropriate to the scale of the area – either PAD or site – being investigated e.g. 10 m intervals, 20 m intervals, or other justifiable and regular spacing.
- 2 Any test excavation point must be separated by at least 5 m.
- 3 Test excavations units must be excavated using hand tools only.
- 4 Test excavations must be excavated in 50 cm x 50 cm units.
- Test excavations units may be combined and excavated as necessary to understand the site characteristics, however:
 - the maximum continuous surface area of a combination of test excavation units at any single excavation point conducted in accordance with point 1 (above) must be no greater than 3 m²
 - ii) the maximum surface area of all test excavation units must be no greater than 0.5% of the area either PAD or site being investigated.
- Where the 50 cm x 50 cm excavation unit is greater than 0.5% of the area then point 5 (ii) (above) does not apply.
- 7 The first excavation unit must be excavated and documented in 5 cm spits at each area either PAD or site being investigated. Based on the evidence of the first excavation unit, 10 cm spits or sediment profile/stratigraphic excavation (whichever is smaller) may then be implemented.
- 8 All material excavated from the test excavation units must be sieved using a 5 mm aperture wire-mesh sieve.
- 9 Test excavation units must be excavated to at least the base of the identified Aboriginal object-bearing units, and must continue to confirm the soils below are culturally sterile.
- 11 Photographic and scale-drawn records of the stratigraphy/soil profile, features and informative Aboriginal objects must be made for each single excavation point.
- 12 Test excavations units must be backfilled as soon as practicable.
- 13 Following test excavation, an Aboriginal Site Impact Recording form must be completed and submitted to the AHIMS Registrar as soon as practicable, for each AHIMS site that has been the subject of test excavation in accordance with the

requirements of this Code. The DECCW Aboriginal Site Impact Recording Form is available on the DECCW website.

The test excavation should be sufficiently comprehensive to allow characterisation of the Aboriginal objects present without having a significant impact on the archaeological value of the subject area. Nothing in this requirement authorises salvage excavation.

Advisory notes

The information collected during test excavation will be used to:

- interpret the Aboriginal history of the area being investigated
- · assess the cultural heritage significance of the area, and
- inform future planning decisions.

Test excavations should not be carried out in areas identified by Aboriginal people as places of significant social or cultural value and documented as part of the consultation process that must be carried out in accordance with clause 80C of the NPW Regulation.

Combining test excavation units

Test excavation units may be combined in a number of ways depending on the circumstances being investigated and providing Requirement 16a (5) can be met. It will be up to the person carrying out the test excavation to make this decision. Examples include:

- 0.5 m x 0.5 m test excavation unit
- 1 m x 1 m test excavation squares
- 2 m x 1 m test excavation trenches
- 3 m x 1 m test excavation trenches
- 6 m x 0.5 m test excavation trenches
- other irregular shaped excavations as fit for purpose (e.g. a 2 m x 1 m trench with a 0.5 m x 0.5 m square on each end etc.).

Sieving

The use of nested sieves is desirable. However, there is no restriction on the sieve aperture sizes that may be used above a 5 mm sieve in the nest. Where appropriate (e.g. for clayey soils) wet sieving should be used.

Requirement 16b - Objects recovered during test excavations

Any Aboriginal objects that are moved during test excavation must be reburied as soon as practicable in a secure temporary storage location in accordance with Requirement 26 pending any agreement reached as to the long-term management of the salvaged Aboriginal objects.

The person carrying out the test excavation is responsible for ensuring that procedures are put in place so that Aboriginal objects that are reburied are not harmed.

The location of the secure temporary storage location must be submitted to AHIMS with a site update record card for the site(s) in question.

Requirement 17 – When to stop test excavations

Any test excavation carried out under this Requirement must cease when:

- 1 suspected human remains are encountered (see Section 3.6), or
- 2 enough information has been recovered to adequately characterise the objects present with regard to their nature and significance.

Advisory note

To avoid doubt, 'enough information' means that the sample of excavated material clearly and self-evidently demonstrates the deposit's nature and significance, and may include things like:

- locally or regionally high object density
- presence of rare or representative objects
- presence of archaeological features or locally or regionally significant deposits, stratified or not.

3.2 Artefact recording

Stone artefacts are the most common type of Aboriginal object. Usually stone artefacts are the only remains left at the locations where Aboriginal people lived in the past. In the majority of cases the only time a stone artefact site will be recorded prior to harm is during archaeological investigation. This being the case it is important to collect as much information from the sites as possible.

The first priority in artefact recording must always be to avoid harm to the artefact site itself.

Requirement 18 – Artefact recording

Purpose: To document as much information as possible from the stone artefacts and stone artefact sites, without harming them. To make basic inferences about the type of activities that Aboriginal people carried out in different parts of the landscape, as well as identifying significant changes in the technologies used to produce stone artefacts throughout time. Wherever practicable it is preferable that artefacts be recorded in the field and remain on site.

The following requirements apply for both recording or sampling a stone artefact assemblage present on the ground surface.

Requirement 18a – Visible artefacts on the ground surface

- Before picking up any artefact, the position of each artefact to be observed or recorded must be marked with a stake, flag, nail or similar.
- 2 Once their positions are marked, each artefact may then be picked up or moved and recorded (attributes, measurements, photography or drawing).

- 3 The artefact must then be replaced to its original position prior to repeating the process for the next and subsequent artefacts.
- 4 The requirements above do not authorise removal of artefacts from the site.

Requirement 18b – Artefacts in section

Under no circumstances are artefacts to be removed from a section.

Requirement 18c - Partly buried artefacts

Outside test excavations, if an artefact will not readily yield when pulled with fingers then it should remain buried and must not be extricated for recording or observation.

Advisory note

Stone artefact identification

There is a tendency to take the identification of stone artefacts, in particular flaked stone artefacts, for granted. However, 'we should not underestimate the level of skill required to accurately identify stone artefacts' (Hiscock and Clarkson 2000: 100).

The text book produced by Holdaway and Stern (2004) details the identification of and approaches to analysis of flaked stone artefacts. Hiscock (1989) provides a framework for and advice on the reasons and expectations for recording stone artefacts in the field.

Requirement 19 - Attribute recording

- The attributes that must be recorded for artefacts are contained within the DECCW AHIMS Feature Recording Form and Feature Recording Table – Artefact.
- If sampling a surface artefact assemblage, be clear about the sampling method used, and provide appropriate justification and records (e.g. 'sampled because highest density area', 'sampled using 1 m x 1 m square', 'sample area clearly drawn and labelled on a site plan').

Requirement 20 – Photography and drawing

- Up to six diagnostic or representative artefacts may be collected at a time for group photography or drawing without an AHIP (subject to the restrictions below).
- The artefacts must remain on site and must be returned to their original positions, as described in Requirement 18a above.
- Where informative, photographs showing the relationship of the surface conditions and artefacts (e.g. an area of particular artefact density) must be photographed.
- Photographs illustrating the context of the artefacts in relation to the wider landscape must be taken.
- All photographs must include an appropriate graded metric scale mm or cm graded scales (such as an IFRAO standard scale) for macro artefact photography, and tens of cm or m graded scales (such as a range pole, surveying staff or tape measure) for wider angle or context photography.

3.3 Rock art

Rock art is images on rock surfaces. Images made by Aboriginal people on rock surfaces in the past are an Aboriginal object under the NPW Act. The images are usually found on suitable surfaces such as rock platforms, vertical rock surfaces or in rock shelters and caves. The images are usually classed with reference to their means of production:

- pictograms (produced by the adding of pigment to the rock surface painting, drawing, stencilling, printing)
- petroglyphs (produced by breaking through or extracting the rock surface pecking, pounding, abrading, scratching).

The first priority in rock art recording must always be to avoid harm to the art itself (including the panels or surfaces on which the art is located).

Requirement 21 – AHIMS records

The attributes and features that must be recorded for rock art are contained within the DECCW AHIMS Feature Recording Form and Feature Recording Table – Art.

Requirement 22 - Recording rock art

- People undertaking rock art recording must:
 - not physically touch or interfere with any pictogram or petroglyph
 - minimise disturbance to a shelter floor in the immediate vicinity of the rock art to reduce dust mobilisation
 - minimise movement on or over surfaces with petroglyphs
 - avoid, with the exception of necessity (scales, tape measures or drawing frames for recording), putting equipment on the art or the surface containing the art.

• Photograph:

- context landscape, shelter/feature/platform and setting at long-range and medium scales
- internal context to show location of panels and art
- panels and individual motifs use the IFRAO scale (see <u>www.cesmap.it/ifrao/scale.html</u>); the scale must not be attached to the art panel surface with any adhesive media.
- Cross-reference all photographs, drawings and records using consistent identifiers (e.g. indicate panels or photographs on drawings).
- Include a photographic record of good quality (at least 8 megapixel) electronic images to be submitted with the site record.
- Consider the format the photographic data is recorded and provided in.
 Recognising that practitioners will use a range of digital cameras with differing capabilities in day-to-day activities, the preference for submission is (in order) RAW, TIFF, JPG. For archival recording RAW is essential.

Advisory notes

Repeated covering and uncovering of petroglyphs with soil and vegetation will adversely affect preservation conditions. Therefore removal of vegetation and soil covering petroglyphs must not be conducted without a plan for ongoing site management (Lambert 2007: 39, 42–43). This may require an AHIP.

Any rock art recording which involves the following activities requires an AHIP because it will harm the Aboriginal object:

- · touching the art surface
- · tracing or other contact with the art surface
- · removal of pigments or other samples.

AHIMS forms must record as much information as possible. However, if harm is imminent and cannot be avoided, detailed recording by a specialist should be conducted.

3.4 Culturally modified trees

Aboriginal people used trees in many ways and in many environments. Bark was removed from trees for the purpose of making artefacts, vessels, shelters and medicines. In some regions of NSW, trees were carved with patterns and motifs for ceremonial purposes, or to mark burials. Bark was removed as both sheets, for shaped artefacts (e.g. canoes), and fibre for the manufacture of twine. Culturally modified trees can be a common type of archaeological site in areas where older trees survive.

The importance of scarred trees lies in their diversity and in the large amount of information they can tell us – individually, and as a class – about how and what Aboriginal people were doing at different times in the past. For example, scarred trees are the most important line of evidence with which to investigate the Aboriginal uses of wood and bark in the past, and they also record how different technologies such as steel axes were adopted and employed, and can give an insight into food-gathering activities (DEC and Andrew Long 2005).

Requirement 23 – Recording culturally modified trees

- Culturally modified trees must not be harmed during recording. Any harm to a culturally modified tree requires an AHIP.
- The attributes and features that must be recorded for culturally modified trees are contained within the DECCW AHIMS Feature Recording Form and Feature Recording Table – Modified Tree.
- DECCW requires that identification and terminology for archaeological consideration and recording of carved and scarred trees be consistent with that specified in *Aboriginal scarred trees in New South Wales*, a field manual (DEC and Andrew Long 2005), available at www.environment.nsw.gov.au/conservation/AboriginalScarredTrees.htm.
- Where groups of culturally modified trees are present this must be noted, and must be mapped at an appropriate level of detail.

- Photographs with a clearly visible, appropriately sized (mm or cm for close-ups, tens of cm or m for distance and context) graded metric scale must be taken, showing:
 - the complete scar
 - close-up details of the scar where this is present and informative (e.g. tool marks)
 - the tree in its environmental context.
- A sketch of the tree must be made. The sketch should show relevant features such as the location and shape of the scar(s), the location of features such as tool marks, overall condition, damage, other identifying marks, nature of the dry-face and epicormic stems (if present).
- The identification of tree scars as being Aboriginal in origin is often subject to
 uncertainty (DEC and Andrew Long 2005: 36–49). Any uncertainty associated with
 a decision to record a scarred tree as an Aboriginal object should be detailed on the
 Feature Recording Form. The advice of an arborist (where it may resolve an issue
 of potential cultural origin) should be sought prior to a 'possible' scarred tree being
 recorded and registered on AHIMS.

Advisory note

Unlike many other kinds of Aboriginal objects, scarred trees live, grow, and die and are a relatively short-term component of the archaeological record. The objectives in recording scarred trees are to:

- establish the cause and approximate the time of scarring (e.g. Aboriginal, precontact, post-contact, recent, etc.)
- document the features of the scar for recording purposes and as a means of comparison with other trees and other areas, and
- document the conservation status of the tree and the scar for long-term management, monitoring and management decision-making.

The likelihood of previously unrecorded carved trees being located in NSW is low but should not be discounted. 300 sites with carved trees were known in the early years of the 20th century but by mid-century only about a third of these could be located, and by the end of the century only 78 were known to remain in their original locations (Geering *et al.* 1991: 42).

3.5 Middens

Given the poor conditions for the preservation of organic remains at most Aboriginal sites in NSW, shell midden sites, both coastal and inland, provide the greatest insight we have into the past Aboriginal food economy. While the same best practices relevant to the general recording of open sites and closed sites apply equally to middens, best practice for shell middens has much to do with the treatment of faunal remains.

Requirement 24 - Recording shell middens

When recording shell middens the following steps must be followed:

- The attributes and features that must be recorded for middens are contained within the DECCW AHIMS Feature Recording Form and Feature Recording Table – Shell.
- Do not harm the midden in any way.
- Record the full range of shells (to species level if possible) and other materials visible on the surface of exposed middens.
- Provide an estimate of the rank and order of abundance (e.g. pre-dominant, common, rare) of species present.
- Draw and photograph any obvious changes in midden stratigraphy where middens are visible in section.
- Draw and photograph any features (e. g. pits or hearths) present.
- Estimate the density of shell (or bone) present, expressed as a ratio of shell (or bone) to sand (or other sedimentary context) on the basis either of ground surface exposure or exposed sections (e.g. eroding banks).

Advisory notes

Sullivan (1989: 51) provides a checklist of basic information about middens to record in the survey context.

Always be aware that in many cases in NSW, shell middens are also associated with Aboriginal ancestral remains.

Best practice in midden recording includes making the observations necessary to have reasonable confidence in distinguishing natural shell accumulation from an Aboriginal midden. Attenbrow (1992) and Bailey (1994) discuss the main criteria that archaeologists use to distinguish between middens and shell beds. However, there is no foolproof system of distinguishing natural shell deposits from shell midden deposits. Particular problems arise in estuarine contexts and in landscapes modified by European activities. Where there is uncertainty, best practice involves calling for an expert opinion from a person with expertise in coastal geomorphology or the archaeology of shell middens.

Best practice in midden recording includes making a determination on whether a midden has been redeposited or seriously disturbed. Expertise may be required in coastal geomorphology or shell midden archaeology.

The detectability of shell middens is limited by surface-obscuring vegetation as in the case of open sites. Middens may also be buried under metres of sand resulting from normal dune build-up and destabilisation.

Many middens are partially exposed in eroding coastal dunes or coastal and inland creek and river banks and the rest of the midden is covered by sand and vegetation.

3.6 Burials or human remains

Aboriginal ancestral remains may be found in a variety of landscapes throughout NSW, although most frequently they are found in middens, sand dunes, lunettes, bordering dunes and other sandy or soft sedimentary soils.

Aboriginal ancestral remains have a very special importance to Aboriginal people. This must always be acknowledged and respected.

Requirement 25 – Aboriginal ancestral remains

In all cases, the special importance of Aboriginal ancestral remains must be acknowledged and respected and the wishes of the Aboriginal community must be respected when making decisions regarding ancestral remains.

To avoid doubt, the precautionary principle must be applied to all physical remains suspected to be Aboriginal ancestral remains.

If any human remains are disturbed in, on or under the land, you must:

- 1 not further disturb or move these remains
- 2 immediately cease all work at the particular location

3 notify NSW Police

- 4 notify DECCW's Environment Line on 131 555 as soon as practicable and provide available details of the remains and their location
- 5 not recommence any work at the particular location unless authorised in writing by DECCW.

An Aboriginal community representative must be present where it is reasonably suspected burials or human remains may be encountered. If human remains are unexpectedly encountered and they are thought to be Aboriginal, the Aboriginal community must be notified immediately.

Recording of Aboriginal ancestral remains must be undertaken by, or be conducted under the direct supervision of, a specialist physical anthropologist or other suitably qualified person.

Archaeological reporting of Aboriginal ancestral remains must be undertaken by, or reviewed by, a specialist physical anthropologist or other suitably qualified person, with the intent of using respectful and appropriate language and treating the ancestral remains as the remains of Aboriginal people rather than as scientific specimens.

3.7 Stone artefact disposition and storage

Archaeological investigation frequently involves the collection of stone artefact assemblages.

Requirement 26 - Stone artefact disposition and storage

Purpose: To describe the procedures for the disposition of stone artefacts dealt with under AHIPs or this Code.

For Aboriginal objects that are to be submitted to the Australian Museum, contact the Museum for any specific requirements they may have.

For Aboriginal objects that are to be held by an Aboriginal community or other party named in a Care Agreement, refer to that agreement.

For Aboriginal objects kept or returned to the location they originated from:

- A full catalogue, including photographic and drawn records for diagnostic stone artefacts, must be made.
- The catalogue must be in printed form, but may also include an electronic database in the form of a table containing all records.
- All stone artefacts must be either individually bagged or bagged in appropriate and identifiable units (e.g. excavation or collection units) that can be referenced back to the catalogue.
- The stone artefacts must be stored in good quality, double-bagged plastic zip-lock bags.
- The bags must be externally labelled using permanent marker, and an 'independent' label on robust material (e.g. tyvek) written with permanent marker must be placed inside each bag.
- The collection must be placed in a suitable impervious and permanent container, which must be labelled as above, or engraved.

- A full record of the final location of the collection must be made, including:
 - grid coordinates derived as set out in Requirement 8
 - a site plan or mud map referring to permanent features
 - depth of burial, if buried
 - full photographic record of the disposition.
- The record must be submitted to AHIMS with a site update record card for the site(s) in question.

Advisory notes

Many Aboriginal communities wish to have care of Aboriginal objects which have been excavated, disturbed or moved by development activities, erosion or other processes.

The NPW Act allows the transfer of Aboriginal objects to an Aboriginal person or Aboriginal organisation for safekeeping. The person or organisation must enter into a care agreement with DECCW.

A care agreement is a document that sets out the obligations of DECCW and the Aboriginal person or Aboriginal organisation for the long-term safekeeping of the transferred Aboriginal objects. The Aboriginal person or organisation does not become the owner of the Aboriginal objects.

More information can be found at:

<u>www.environment.nsw.gov.au/licences/CareAgreements.htm or by</u> contacting your local DECCW EPRG regional office (see Appendix C).

Appendix A – Definitions of terms used in this Code

Aboriginal object has the same meaning as 'Aboriginal object' in the *National Parks* and *Wildlife Act 1974* (NPW Act): 'any deposit, object or material evidence (not being a handicraft made for sale) relating to the Aboriginal habitation of the area that comprises New South Wales, being habitation before or concurrent with (or both) the occupation of that area by persons of non-Aboriginal extraction, and includes Aboriginal remains'.

Archaeological survey is a method of data collection for Aboriginal heritage assessment. It involves a survey team walking over the land in a systematic way, recording information about how and where the survey is conducted, recording information about the landscape and recording any archaeological sites or materials that are visible on the land surface. The activities undertaken by a survey team do not involve invasive or destructive procedures, and are limited to note taking, photography and making other records of the landscape and archaeological sites (e.g. sketching maps or archaeological features).

Artefact: For the purposes of this Code, 'artefact' has the same meaning as object, (excluding the extension of the term to 'deposits') as defined in the NPW Act.

Conflict site means a site where confrontation occurred between Aboriginal and non-Aboriginal people or between different Aboriginal groups.

Contact site means a site relating to the period of first contact between Aboriginal and non-Aboriginal people.

Culturally modified tree means a tree that has been scarred, carved or modified by an Aboriginal person by:

- (a) the deliberate removal, by traditional methods, of bark or wood from the tree, or
- (b) the deliberate modification, by traditional methods, of the wood of the tree.

Declared Aboriginal place is a statutory concept, meaning any place declared to be an Aboriginal place (under s.84 of the NPW Act) by the Minister administering the NPW Act, by order published in the Gazette, because the Minister is of the opinion that the place is or was of special significance with respect to Aboriginal culture. It may or may not contain Aboriginal objects.

Exposed in section and **section** refers to the vertical exposure of a soil that reveals the stratigraphy or the profile of the soil and any objects it may contain. Sections may:

- be revealed during archaeological excavations (formed by the walls of the excavation)
- occur naturally in creek and river banks, land slips, wind-eroded dune faces or other such naturally formed vertical profiles, or
- be formed artificially, for example in road and railway cuttings.

Exposure is different to visibility because it estimates the area with a likelihood of revealing buried artefacts or deposits rather than just being an observation of the amount of bare ground. It is the percentage of land for which erosion and exposure was sufficient to reveal archaeological evidence on the surface of the ground. Put another way, exposure refers to 'what reveals' (see also Burke and Smith 2004: 78–80, NPWS 1999).

Exposure type refers to the results of erosional processes: sheet wash, gullying, blowouts, salt scalds, tracks or animal pads. As well as erosional processes, ground exposure may be caused by earth-moving machinery (e.g. bulldozers and graders, vehicle traffic etc.).

Full coverage survey means a survey conducted on foot in which all surfaces within the subject area are systematically observed and recorded.

Hand tools include spades, trowels, shovels, pans and brushes.

Landforms are the units (or similar) of land description explained and defined as 'landform elements' in The National Committee on Soil and Terrain (eds) *Australian Soil and Land Survey Field Handbook*. Landforms have a characteristic dimension of about 40 m. There are 70 landform elements defined in the *Australian Soil and Land Survey Field Handbook* (Speight 1990: 16; 17–44). Landforms are the primary subdivisions for the survey stratification.

Material traces of past Aboriginal land use has the same meaning as 'Aboriginal object' in the NPW Act. See 'Aboriginal object'.

Objects has the same meaning as 'Aboriginal object' in the NPW Act. See 'Aboriginal object'.

Potential archaeological deposit (PAD) is an area where sub-surface stone artefacts and/or other cultural materials are likely to occur (DEC 2005: 67).

Rock shelters are vertical or overhanging rock formations, including any flat or not steeply inclined ground surface below the overhang or at the base of the vertical face, which contain, or may be reasonably expected to contain, material traces of past Aboriginal land use (objects).

Section: See 'Exposed in section'.

Sites is sometimes used as another name for Aboriginal objects and material traces of past Aboriginal land use. The term is commonly used in archaeological assessments and discourse.

Survey units are strictly defined by DECCW to include only units of land that have been surveyed on foot. A survey unit may include more than one landform unit, correspond to a landform unit or be smaller than a landform unit depending on how the sampling strategy is structured. The survey unit is the minimum analytical or descriptive unit for the survey, and may be the same as the landform. A single survey unit should not cross the boundaries of different landforms, but there may be more than one survey unit within a landform. Sometimes survey units are also referred to as 'sampling units'.

Subject area refers to the area that is the subject of archaeological investigation. Ordinarily this would include the area that is being considered for development approval, inclusive of the proposed development footprint and all associated land parcels. To avoid doubt, the subject area should be determined and presented on a project-by-project basis.

Types of sites or **types of features** refers to the particular characteristics of material traces of past Aboriginal land use. For example, a rock shelter site is a type of site distinct from a scared tree. In addition, a rock shelter site (and indeed many sites) may contain multiple archaeological or cultural features: rock art, stone artefacts, archaeological deposits.

Vehicle traverses are activities involving the archaeological observation of a subject area from a vehicle.

Visibility is the amount of bare ground (or visibility) on the exposures which might reveal artefacts or other archaeological materials. It is important to note that visibility, on its own, is not a reliable indicator of the detectability of buried archaeological material. Things like vegetation, plant or leaf litter, loose sand, stony ground or introduced materials will affect the visibility. Put another way, visibility refers to 'what conceals' (see also Burke and Smith 2004: 78–80, NPWS 1999).

Definitions used in survey results tables

Survey coverage definitions

Survey unit	See definition above.
Landform	The landform within the survey unit; see definition above.
Survey unit area	The area surveyed, calculated as the length of the survey unit multiplied by the width of the survey unit.
Visibility %	See definition above.
Exposure %	See definition above.
Effective coverage area	The survey unit area multiplied by the visibility % and exposure % – either square metres or hectares.
Effective coverage %	The effective coverage area divided by the survey unit area and multiplied by 100.

Landform summary - sampled areas definitions

Landform	The landform within the survey unit; see definition above.
Landform area	The total area of the landform within the subject area.
Area surveyed	The area of the landform that has been surveyed. Calculated by summing by landform the results in the survey coverage table.
Area effectively surveyed	The area of the landform effectively surveyed. Calculated by grouping by landform the results in the survey coverage table.
% of landform effectively surveyed	The area effectively surveyed divided by the landform area multiplied by 100.
Number of sites	A count of the number of previously recorded and newly recorded sites, grouped by landform.
Number of artefacts or features	Where the data is available, a count of features and artefacts grouped by landform.

Appendix B - References

Attenbrow, V., 1992, 'Shell bed or shell midden,' Australian Archaeology 34: 3–21.

Bailey, G., Chappell J. and Cribb R.,1994, 'The origin of *Anadara* shell mounds at Weipa, North Queensland, Australia,' *Archaeology in Oceania* 19: 69–80.

Burke, H. and Smith C., 2004, *The Archaeologist's Field Handbook*, Allen and Unwin, Crows Nest.

Charman, E. V. and Murphy B. W. (eds), 2007, *Soils: Their Properties and Management*, Oxford University Press, South Melbourne.

DEC and Andrew Long, 2005, *Aboriginal scarred trees in New South Wales, a field manual*, Department of Environment and Conservation NSW, Sydney.

DEC, 2005, Comprehensive Coastal Assessment: Aboriginal Cultural Heritage Data Audit, A report prepared for the Coastal, Rural and Regional Strategy Division of DIPNR as part of the NSW Comprehensive Coastal Assessment by the Department of Environment and Conservation, Hurstville.

Department of Communications, Information Technology and the Arts, Snooks & Co., (ed), 2002, *Style manual, For authors, editors and printers*, 6th edition, John Wiley & Sons, Milton.

Flood, J., Johnson, I. and Sullivan, S. (eds), 1989, *Sites and Bytes: Recording Aboriginal places in Australia*, Australian Heritage Commission Special Australian Heritage Publication Series Number 8, Australian Government Publishing Service, Canberra.

Geering, K., Ravenscroft, M. and Roberts, C., 1991, 'The preservation and management of Aboriginal carved trees,' *Historic Environment* 8: 42–46.

Guilfoyle, D., 2006, *Aboriginal cultural heritage regional studies: an illustrative approach,* Department of Environment and Conservation NSW, Sydney.

Hiscock, P., 1989, 'Artefact recording in the field', In Flood, J., Johnson, I. and Sullivan, S. (eds), 1989, *Sites and Bytes: Recording Aboriginal places in Australia*, Australian Heritage Commission Special Australian Heritage Publication Series Number 8, Australian Government Publishing Service, Canberra, pp. 20–38.

Hiscock and Clarkson, 2000, 'Analysing Australian stone artefacts: An agenda for the twenty first century', *Australian Archaeology* 50: 98–108.

Holdaway, S. and Stern N., 2004, *A Record in Stone: the study of Australia's flaked stone artefacts*, Museum Victoria, Melbourne and Aboriginal Studies Press, Canberra.

Lambert, D., 2007, *Introduction to Rock Art Conservation: A guide to the preservation of Aboriginal rock art*, Department of Environment and Climate Change, Sydney.

McDonald, R. C., Isbell, R. F. and Speight, J. G., 2009, 'Land surface', in The National Committee on Soil and Terrain (eds). *Australian Soil and Land Survey Field Handbook,* CSIRO Publishing, Collingwood, pp. 127–146.

Murphy, B. W., 2007, 'The Nature of Soil', in Charman, E.V. and Murphy, B. W. (eds). *Soils: Their Properties and Management*, Oxford University Press, South Melbourne, pp. 1–13.

NPWS, 1999, *Aboriginal Cultural Heritage Standards and Guidelines Kit*, NSW National Parks and Wildlife Service, Hurstville.

Orton, C., 2000, Sampling in Archaeology, Cambridge University Press, Cambridge.

Speight, J. G., 2009, 'Landform', in The National Committee on Soil and Terrain (eds). *Australian Soil and Land Survey Field Handbook*, CSIRO Publishing, Collingwood, pp. 15–72.

Sullivan, M., 1989, 'Recording shell midden sites,' Flood, J., Johnson, I. and Sullivan, S. (eds), 1989, *Sites and Bytes: Recording Aboriginal places in Australia*, Australian Heritage Commission Special Australian Heritage Publication Series Number 8, Australian Government Publishing Service, Canberra.

Terry and Chilingar, 1955, Summary of 'Concerning some additional aids in studying sedimentary formations', by Shvetsov, M. S., *Journal of Sedimentary Research* 25: 229–234.

The National Committee on Soil and Terrain (eds), 2009, *Australian Soil and Land Survey Field Handbook*, CSIRO Publishing, Collingwood.

Appendix C – DECCW Environment Protection and Regulation Group regional offices

Parramatta

Department of Environment, Climate Change & Water NSW Planning & Aboriginal Heritage Section PO Box 668 PARRAMATTA NSW 2124

Phone: (02) 9995 5000 Fax: (02) 9995 6900

North East

Coffs Harbour

Department of Environment, Climate Change & Water NSW Planning & Aboriginal Heritage Section Locked Bag 914 COFFS HARBOUR NSW 2450

Phone: (02) 6659 8294 Fax: (02) 6651 6187

North West

Dubbo

Department of Environment, Climate Change & Water NSW Environment & Conservation Programs PO Box 2111 DUBBO NSW 2830

Phone: (02) 6883 5330 Fax: (02) 6884 9382

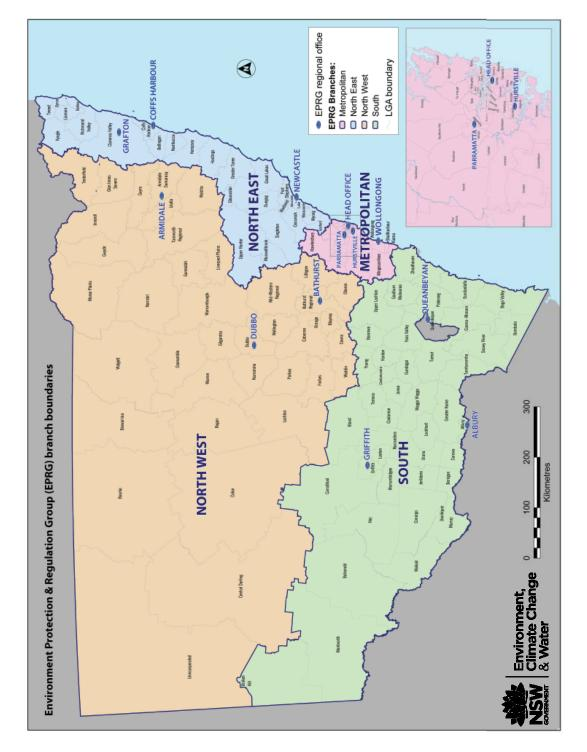
South

Queanbeyan

Department of Environment, Climate Change & Water NSW Landscape & Aboriginal Heritage Protection Section PO Box 733
QUEANBEYAN NSW 2620

Phone: (02) 6229 7188 Fax: (02) 6229 7001

4909



www.environment.nsw.gov.au

GUIDELINES FOR WORKPLACE RETURN TO WORK PROGRAMS

Erratum

THE Guidelines for Workplace Return to Work Programs published in the Government Gazette No. 115 on the 17th September folios 4573 to 4615 contained some errors with respect to page numbers, the ISBN and Catalogue No. This guideline is now republished in full.



GUIDELINES FOR WORKPLACE RETURN TO WORK PROGRAMS

These guidelines are made under section 52 of the Workplace Injury Management and Workers Compensation Act 1998.

These guidelines commence on 1 January 2011

September 2010

Difficulties about return to work?

Contact WorkCover Assistance Service on telephone 13 10 50 or email contact@workcover.nsw.gov.au

Do not delay!

Published by WorkCover NSW.

First published November 1987. Revised November 1993, December 1994, May 1997, March 2000, June 2002, March 2003, September 2010.

This document replaces the 2003 publication 'Guidelines for Employers' Return to Work Programs'.

The Guidelines as stated herein are subject to review and may be amended by WorkCover NSW.

Comments can be sent to:

Director, Provider and Injury Management Services Group WorkCover NSW Locked Bag 2906 Lisarow NSW 2252

WorkCover Publications Hotline, phone 1300 799 003.

Disclaimer

This publication may contain occupational health and safety and workers compensation information. It may include some of your obligations under the various legislations that WorkCover NSW administers. To ensure you comply with your legal obligations you must refer to the appropriate legislation.

Information on the latest laws can be checked by visiting the NSW legislation website (www.legislation.nsw.gov.au).

This publication does not represent a comprehensive statement of the law as it applies to particular problems or to individuals or as a substitute for legal advice. You should seek independent legal advice if you need assistance on the application of the law to your situation.

CONTENTS	PAGE
1. Introduction	1
2. Obligations	3
(i) Employer	3
(ii) Worker	4
(iii) Insurer	5
(iv) Nominated treating doctor	6
(v) Workplace rehabilitation provider	6
3. How to Develop a Workplace Return to Work Program	8
4. Return to Work Program Content	9
(i) Preventing occupational injuries and illness	9
(ii) How the return to work program was developed and implemented including relevant information and training strategies for the workforce	10
(iii) Consulting with workers and unions	11
(iv) Early commencement of injury management and early return to work	12
(v) Providing suitable duties	16
(vi) Returning to work not to disadvantage workers	20
(vii) Checklist for a workplace return to work program	23
5. Return to Work Coordinators	26
6. Engaged Return to Work Coordinator Arrangements	28
7. APPENDICES	30
A Glossary of injury management terms	30
B WorkCover contacts and information	34
C Confidentiality guidelines	35
D Information consent form	39
E Return to work plan	40
F Section 43A of the Workers Compensation Act 1987	41
G Register of injuries	42
H Disputes about return to work	43

1. INTRODUCTION

We all have a social and economic interest in ensuring that injured workers return to work safely and as soon as possible following a workplace injury or illness. The longer an injured worker has to wait for assistance the less likely it is to be effective and the more likely that the worker will develop long term disability and work loss. Hence, early return to work is a central feature of the workers compensation system in NSW.

Recent research ^(1,2,3,4) affirms that the best place to rehabilitate most injured workers is in the workplace. Apart from promoting a quicker recovery, activities undertaken at work have proven to be more therapeutic than prolonged rest or only receiving treatment in a clinic away from the workplace. Having the injured worker at work also allows for the early identification of any issues that may hinder a worker's rehabilitation and the development of strategies to overcome them.

Effective injury management relies on the cooperative efforts of all participants – employers, workers, insurers⁵, doctors and other health practitioners. The key principles underlying the safe, early and durable return to work of injured workers include:

- having systems in place to ensure everyone at the workplace agrees, understands and knows what to do in the event of an injury
- early reporting of injuries and early intervention
- the workplace being the most effective place for the majority of workers to recover from their injury
- · key parties working together.

The requirement that employers be involved in the return to work of injured workers was introduced in the *Workers Compensation Act 1987*. In 1998, *the Workplace Injury Management and Workers Compensation Act* was proclaimed and introduced the concept of injury management to include treatment, rehabilitation and retraining of injured workers, claims management and employment management practices. In addition, the new law changed the name of a 'rehabilitation program' to a 'return to work program'. Further regulatory changes in 1999 changed the name of the rehabilitation coordinator to return to work coordinator and allowed for shared return to work coordinator arrangements between employers.

¹ Waddell G, Burton AK: Is work good for your health and well-being? Norwich, UK: The Stationery Office, 2006

² Burton AK, Kendall NAS, Pearce BG, Birrell LN, Bainbridge LC: Management of upper limb disorders and the biopsychosocial model. Health Safety Executive RR 596: Norwich 2008

³ Bevan S. Fit for work: musculoskeletal disorders and labour market participation. The Work Foundation, London, UK, 2007

WorkCover NSW, Improving outcomes: integrated, active management of workers with soft tissue injury, 2008

⁵ Insurers include Scheme Agents for the nominal insurer and self and specialised insurers who hold a licence under Division 3 of Part 7 of the 1998 Act

Employers must document policies and procedures outlining the system to manage workers who suffer a work related injury or illness. This document, called a return to work program, must be consistent with the injury management program of the employer's insurer. The injury management program is the blueprint statement that sets out how treatment, rehabilitation, claims management and employment practices are to be coordinated to achieve a safe and durable return to work for an injured worker.

Insurer responsibilities

Insurer develops

injury management program

A strategy for managing all aspects of workplace injuries

Employer responsibilities

Employer develops

return to work program

A strategy for managing all aspects of the employer's return to work processes

INJURED WORKER



INJURED WORKER



Insurer responsibilities

Insurer develops for each injured worker

an injury management plan

An individual plan for coordinating and managing the treatment, rehabilitation and return to work of an injured worker

Employer Responsibilities

Employer develops for each injured worker

a return to work plan

An individual plan for coordinating and managing the return to work of an injured worker on suitable duties

The Guidelines for workplace return to work programs will assist employers to comply with their legislative obligations under the Workplace Injury Management and Workers Compensation Act 1998, the Workers Compensation Act 1987 and the Workers Compensation Regulation 2003.

These guidelines apply to Category 1 employers.

A Category 1 employer is an employer:

- with a basic tariff premium exceeding \$50,000 per annum, or
- · who is self insured, or
- who is insured by a specialised insurer, and who employs more than 20 workers.

A Category 2 employer is any employer who is not a Category 1 employer.

Guidelines for shared arrangements for return to work coordinators for Category 1 and Category 2 employers and confidentiality guidelines are also contained in this publication.

A checklist *Return to work program content* to assist all employers to comply with the legislative requirements of injury management is contained in section 4.

2. OBLIGATIONS

(i) Employer

The employer must:

- ensure the health, safety and welfare at work of all workers
- have a workers compensation insurance policy covering all employees
- initiate development of a return to work program with the commencement of business operations and have the program in place within 12 months of becoming an employer
- develop, implement and review the return to work program in consultation with workers and relevant unions at least every two years
- produce the program in printed form
- display a summary of the program prominently in workplaces
- display, at a minimum, a summary in the workplace of the Workers Compensation legislation about giving notice of an injury and the making of a claim
- appoint a trained return to work coordinator with the necessary qualifications, authority and resources to negotiate, develop and implement return to work policies and procedures
- select and nominate approved workplace rehabilitation providers in consultation with workers and relevant unions
- maintain a register of injuries in which workers record details of work-related injuries (refer to Appendix G)
- notify the insurer of all workplace injures within 48 hours
- repay the insurer the equivalent of one week of the injured worker's weekly compensation if the injury is not notified within five days of the employer becoming aware of the injury
- keep a record of wages paid for at least the previous five years (failure to comply may result in a fine of \$500 or prosecution with a penalty of up to \$55,000 – current at time of printing)
- provide wage information to the insurer within 7 days of request from insurer or receipt of information
- notify WorkCover immediately on 13 10 50 of serious incidents
- not dismiss an injured worker because of the injury within six months of the worker first becoming unfit for employment
- provide workers with adequate information about workers compensation and return to work procedures, including their choice of doctor and rehabilitation provider and how to change providers, if required
- advise the worker's nominated treating doctor and insurer on the requirements of the worker's

usual job and availability of suitable duties

- make suitable duties available to injured workers who are certified fit for suitable duties (partially incapacitated) if reasonably practicable to do so
- comply with medical restrictions resulting from the work injury as obtained from the treating doctor
- notify the insurer immediately if unable to provide suitable employment for a partially incapacitated worker and ask the insurer about any impact on premium
- provide a worker with a workers compensation claim form if requested
 http://www.workcover.nsw.gov.au/formspublications/publications/Pages/Workersinjuryclaimform.a
 spx
- send an injured worker's claim form to the insurer within seven days of receipt
- participate and cooperate in the establishment of an injury management plan for an injured worker and give effect to that plan at the workplace
- comply with obligations imposed on the employer in the injury management plan written by the insurer
- cooperate with the insurer in engaging assistance from a workplace rehabilitation provider if the worker faces barriers in returning to work
- cooperate with the insurer in providing retraining or different job opportunities to an injured worker who is unable to return to their pre-injury job
- respect the privacy and confidentiality of medical examinations by arranging a separate discussion between the worker, doctor and employer.

(ii) Workers

Workers must:

- cooperate with the employer to prevent work-related injuries to self and others
- cooperate with the employer to enable the employer to meet their return to work obligations
- cooperate in workplace changes designed to assist the return to work of fellow workers if injured:
 - notify the employer of a workplace injury as soon as possible after the injury happens
 - specify one nominated doctor or medical practice who is prepared to participate in the development and implementation of an injury management plan
 - give consent for the nominated treating doctor to provide information for the purposes of an injury management plan and return to work plan
 - participate and cooperate in the establishment of the initial and subsequent injury management plans
 - make all reasonable efforts to return to work with the pre-injury employer as soon as possible

- comply with the activities detailed in injury management plan(s)
- advise of any difficulties with return to work as soon as practical to prevent delays in addressing any problems.

If the injured worker unreasonably refuses to comply with their injury management plan, the insurer can suspend weekly benefits. Before suspending benefits, the insurer must write to the worker stating the reasons for suspension and what the worker must do to prevent the suspension.

(iii) Insurer

The insurer must:

- ensure that employers are made aware of their legislative obligations in relation to the insurer's injury management program
- within three working days of being notified that a worker has sustained a significant injury, contact
 the employer, worker and (if necessary) the nominated treating doctor. Subsequently, the insurer
 must develop an injury management plan in line with timeframes in the insurer's injury
 management program
- within seven days of being notified by the employer (or the worker, or another person) that a
 worker has sustained a significant injury, begin provisional payments of weekly benefits and
 medical expenses, or advise the worker and the employer why they will not make payments
- consult with the injured worker, employer and nominated treating doctor in the development of an injury management plan
- provide the injured worker, employer and nominated treating doctor with information on the injury management plan initially and as the plan progresses
- inform the worker that their entitlements to weekly benefits can be suspended if they do not reasonably comply with their injury management plan and what they must do to prevent the suspension
- have procedures in place for an injured worker to change their nominated treating doctor and inform the injured worker of these requirements
- consult with the injured worker, employer and nominated treating doctor when referring to a
 workplace rehabilitation provider. Advise the injured worker that they can choose a rehabilitation
 provider and inform the injured worker of the process to be followed when changing a
 rehabilitation provider
- ensure vocational retraining and/or assistance to obtain employment with a new employer is arranged for an injured worker as soon as it is identified that a return to pre-injury duties and provision of suitable duties is no longer possible
- ensure accuracy of payment of weekly benefits in accordance with wage as advised by the employer and legislative requirements

provide injured worker with information about their weekly benefits and entitlements and how they
may change over time.

(iv) Nominated treating doctor

The nominated treating doctor must:

- complete WorkCover medical certificates
- arrange and monitor appropriate treatment
- specify medical restrictions and advise on the suitability of duties offered by the employer
- provide information to the insurer and employer in relation to injury management and return to work plans for the injured worker
- certify time off only if it is medically necessary
- promote an early and safe return to work of the worker
- review the progress of recovery of the injured worker and revise the worker's medical management as needed
- arrange referral to an approved workplace rehabilitation provider, if required, and if not initiated by the employer or insurer
- advise employer/insurer on availability for discussion about injury management and return to work.

(v) Workplace rehabilitation provider

The workplace rehabilitation provider must:

- deliver services to workers, employers and insurers in a cost effective, timely and proactive manner to achieve a safe and durable return to work
- promote an early and safe return to work of the worker
- ensure the needs of the worker and employer are identified by means of adequate and appropriate assessment
- identify barriers to injured worker's return to work and develop strategies to address these
- identify and design suitable duties for the worker to assist the employer to meet their obligations in providing suitable employment
- identify and coordinate rehabilitation strategies that ensure the worker is able to safely perform their duties
- consider workplace industrial relations and human resource matters that may affect the worker's return to work
- focus initially on return to work in the worker's pre-injury employment or, if that is not possible, on other employment in line with the hierarchy of return to work

- arrange appropriate retraining and placement in alternative employment when the worker is unable to return to pre-injury duties
- communicate with relevant parties throughout service provision to ensure progress towards the return to work goal.

3. HOW TO DEVELOP A WORKPLACE RETURN TO WORK PROGRAM

This section outlines the essential elements of a workplace return to work program, with guidelines for its establishment.

A return to work program is a summary of an agreed system that an employer must have in place in readiness for the management of workers who suffer a work-related injury or illness. The return to work program is a system agreed by the employer and worker representatives. It is made up of a series of policies and procedures. The underlying principles of the system and examples of wording are outlined in the following pages. The final wording and format is a decision for each workplace.

The policies and procedures outlined in these guidelines are a minimum requirement for a return to work program. Employers, in consultation with workers, may add additional policies or procedures that are relevant to their workplace. The return to work program for an individual employer must reflect the business practices, culture and environment of the workplace.

The workplace return to work program forms a component of the overall injury management approach of the insurer and must be consistent with that insurer's injury management program. Insurers' programs may require employers to include specific policies and procedures.

The effectiveness and continued relevance of the return to work program should be reviewed on a regular basis and agreed by the relevant parties. All programs should set specific dates for review appropriate to the circumstances of the workplace. At a minimum reviews should be conducted every two years.

4. RETURN TO WORK PROGRAM CONTENT

A return to work program must cover the following key areas:

- preventing occupational injuries and illness
- how the return to work program was developed and implemented including relevant information and training strategies for the workforce
- · consulting with workers and any industrial unions representing those workers
- early commencement of injury management and early return to work
- providing suitable duties and/or vocational retraining/job placement assistance
- returning to work not to disadvantage injured workers.

(i) Preventing occupational injuries and illness

An emphasis on injury prevention in the workplace will reduce workplace injury and illness.

Principles

- Employers must comply with their obligations under the Occupational Health & Safety Act 2000 to
 ensure a safe and healthy working environment and provide for their employees' welfare.
- Employers should understand the requirements regarding identification, assessment, elimination or control of workplace risks to prevent injury and illness.
- The investigation of workplace incidents in a spirit of 'no blame' is an important factor in the development of prevention programs with a focus on identifying safety management system deficiencies.
- Formal consultation procedures between employers and their workers play an important role in helping to provide a safe and healthy working environment. Employers must consult their workers on issues concerning their health, safety and welfare at work.

Example of a policy about preventing occupational injuries and illness:

'This employer is committed to preventing injury and illness through providing a safe and healthy working environment and providing for the welfare of employees.'

Procedures for preventing occupational injuries and illness

 The implementation of a systematic approach to the identification, assessment, elimination or control of hazards which may cause injuries and illness.

Some WorkCover references:

Your guide to workplace health and safety (Catalogue No. WC00425)

Small business safety starter kit (Catalogue No. WC00050)

Subby pack - OHSE contractor management tool (Catalogue No. WC00975)

www.workcover.nsw.gov.au

(ii) How the return to work program was developed and implemented including relevant information and training strategies for the workforce

It is mandatory for Category 1 employers to develop a return to work program, in consultation with their workforce and any industrial unions representing those workers. Category 2 employers can adopt and adapt the standard return to work program available from WorkCover in consultation with workers to better fit their workplace.

Employers can enlist assistance in developing their return to work program from bodies such as a return to work sub-committee of their occupational health and safety committee, an employer association or an approved workplace rehabilitation provider.

Use the WorkCover guidance material that follows. This material sets out the minimum legislative requirements. You may modify the steps in the return to work process to suit your individual organisation but these must comply with the principles set out below.

Principles

- The return to work program outlines a plan of action common to all workers, from early notification
 of an injury through to return to pre-injury duties, redeployment, retraining or assistance to obtain
 employment with a new employer, if required.
- The workplace return to work program must be consistent with the insurer's injury management program and be reviewed at least every two years.
- The return to work program is developed in consultation with workers and any industrial unions representing them.
- The return to work program will include the names of nominated workplace rehabilitation providers, selected in consultation with worker representatives or their union.
- The return to work program should include an outline of relevant information and training strategies for the workforce.
- Injured workers can choose their own workplace rehabilitation provider, in consultation with the employer and insurer.
- The return to work program should include procedures that will apply to workers who are returning to work while receiving treatment.
- Treatment by medical practitioners and other health professionals is intended to facilitate return to work, not impede it. Workers need to nominate a medical practitioner to be involved in managing their treatment and providing advice on return to work activities.
- The return to work program should reflect management commitment to the rehabilitation of injured workers and should be signed or otherwise endorsed by senior management and by senior worker representatives involved in its development.

Example of a policy for developing and implementing the return to work program

'This employer has, through consultation and agreement with worker representatives, developed a return to work program for the management of workers who are injured at work. This program forms part of the operating procedures of the organisation, is consistent with the insurer's injury management program and will be reviewed every two years.'

Procedures for developing and implementing the return to work program

- Write the return to work program in plain English and consider making it available in other languages where required.
- Divide the return to work program into sub-headings:
 - Notification of injury
 - o First aid, medical treatment
 - o Early contact with worker and their treating health practitioners
 - o Identification and role of the return to work coordinator
 - o Nomination and role of the approved workplace rehabilitation provider
 - o Provision of suitable duties
 - Arrangements with the insurer for vocational retraining and job placement assistance when required
 - o Arrangements for dispute resolution
 - Administrative arrangements.
- Appoint an appropriately trained return to work coordinator, and list the name and contact details on the return to work program. The return to work coordinator has a central communication role as the link with all of the key players. More information about the role of the return to work coordinator can be found in section 5 of these Guidelines. The initial role of the return to work coordinator is to develop a return to work program in consultation with the workforce. The return to work coordinator needs to have the appropriate authority and resources to effectively negotiate, develop and implement the program.
- Nominate preferred workplace rehabilitation providers in the return to work program.
 Consideration should be given to the fields of expertise that a particular workplace may require.
 For example, a financial institution may need a rehabilitation provider who is familiar with occupational overuse injuries and/or management of critical incidents. Following consultation, the selection of nominated providers will be agreed between the employer and workers or their representatives. Management will facilitate reasonable access to the workplace by a rehabilitation provider involved in rehabilitation at that workplace. The program should also outline the procedure for changing workplace rehabilitation providers.
- Arrange discussions/meetings with worker representatives to draft the return to work program and to agree on steps to be taken to return injured workers to work as soon as possible.

(iii) Consulting with workers and any industrial unions representing those workers

Under the *Workplace Injury Management and Workers Compensation Act 1998*, the employer is required to consult with the workers and any industrial union representing those workers in developing a return to work program.

Workers must be informed of their rights and obligations regarding return to work and workers compensation. It is in the employer's interest to provide them with clear information to avoid misunderstandings and uncertainty. An open communication policy encourages cooperation and participation in the return to work process.

The form of consultation taken should be noted on the return to work program.

Principles

- Consultation with workers can be facilitated through workplace occupational health and safety committees, unions or other agreed consultative mechanisms.
- The particular needs of workers who do not speak English must be accommodated.

Example of a policy to consult with workers

'This return to work program was developed by... (management representative) in consultation with... (worker representatives).'

'Workers will be regularly informed of their rights and responsibilities and of company policies on return to work through for example workers' induction programs, training courses, staff meetings, newsletters and notice-boards.

Workers will be consulted through a range of mechanisms such as formal consultation with workers and unions, occupational health and safety committees, tool box sessions and staff meetings.'

Procedures for consulting with workers and any industrial unions representing those workers

- The return to work program must be displayed at all workplaces.
- Mechanisms for consulting workers can include:
 - o a formal consultation mechanism with workers and unions
 - occupational health and safety committees where committee members have the appropriate skills and knowledge.
- Information about employer's requirements in relation to return to work processes can be
 communicated by for example worker induction programs, training courses, staff meetings,
 newsletters and notice-boards. A system for use of interpreters for workers who speak languages
 other than English is to be established. (Refer to Appendix B of this publication for information
 about interpreters and language services).

(iv) Early commencement of injury management and early return to work

The prospect for return to work is greatest when the process commences as soon as possible after an injury occurs. The longer an injured worker has to wait for appropriate assistance, the less likely it is to be effective.

Employers are required to notify all injuries to their insurer within 48 hours of being aware of the injury. The insurer has the responsibility to contact the worker and employer within three working days of notification of a significant injury, and to contact the treating doctor if necessary. The purpose of this insurer contact is to gather and provide information to all parties, identify needs, implement appropriate strategies and commence injury management planning.

The employer must participate and cooperate in the development of an injury management plan by the insurer for every worker with a significant injury. This plan will outline all the return to work activities and treatment services for the individual injured worker. The employer and the worker must comply with obligations imposed on them under the injury management plan – the insurer will advise on obligations and potential penalties.

The workplace is the most effective place for the majority of workers to recover from their injury, through the provision of duties consistent with the worker's current work capacity. A constructive relationship between the employer and worker is the key to successful return to work.

The initial steps in injury management

Worker notifies their employer about a work related injury as soon as possible.

Employer ensures that the injury is recorded in the workplace register of injuries.

Worker consults a medical practitioner for treatment and obtains a WorkCover medical certificate.

Employer notifies the injury to the insurer within 48 hours of becoming aware that a worker has sustained an injury.

Insurer contacts the worker, the employer and (if necessary) the nominated treating doctor within three working days of becoming aware of a significant injury to:

- determine treatment and workplace rehabilitation needs
- commence development of an injury management plan

An injury management plan for the injured worker must be developed in line with the time frames outlined in the insurer's injury management program, which is no later than 20 working days.

Where required, provisional weekly payments should commence within seven days of the initial notification of a significant injury (unless there is a reasonable excuse⁶). The insurer may also authorise reasonably necessary treatment expenses, up to \$7,500.

The insurer will notify the worker and employer about any payments it has approved, and the reasons for any payments not approved.

The employer (return to work coordinator) must consult with the worker and their doctor, the insurer, other treating health professionals and the union as necessary to:

- establish a common return to work goal
- identify, agree and offer suitable duties
- design a return to work plan, which specifies the duties to be performed
- monitor the worker's progress and upgrade the return to work plan until the worker has achieved their goal.

_

⁶ WorkCover Guidelines for claiming compensation benefits, part 1, clause 7

Principles

- Employers need to foster a workplace culture, which promotes early return to work.
- There should be immediate treatment of the injury or illness in order to facilitate early management of the injury.
- The recovery period away from the workplace should be as short as possible.
- Priority should be given to an early, safe return to suitable duties following injury or illness, in a manner that takes account of all relevant factors including medical input.
- There should be a staged return to pre-injury duties.
- Training for another job with the current employer, or with a different employer, should be considered as soon as it is known that the injury will prevent a worker from permanently returning to pre-injury duties.

Example of a policy for the early commencement of injury management and early return to work

'This employer will ensure that the return to work process is commenced as soon as possible after an injury in a manner consistent with the worker's medical fitness for work.'

'This employer is committed to ensuring that early return to work by an injured worker is a normal practice and expectation.'

Procedures for the early commencement of injury management and return to work

- The employer will develop a system for early reporting by workers of injuries they sustain, and inform the workforce of their obligations to follow these procedures.
- The employer must have a system for notification of injuries to the insurer within 48 hours of becoming aware of the injury.
- Serious incidents involving a fatality, a serious injury/illness or an immediate threat to life, must be immediately notified to WorkCover's Information Centre by telephoning 13 10 50.
- A system for regular and supportive contact with the worker and the worker's treating doctor should be developed.
- The employer will assist the insurer to develop an injury management plan, inclusive of suitable duties, as soon as possible after notification of the injury.
- The times at which the worker will attend for treatment will be included in return to work plans and will be negotiated between the worker and the employer. Consideration needs to be given to, for example, the location of work and treatment, work routines, productivity and worker responsibilities while at work and at home.
- Treatment should be obtained by workers out of working hours taking into account the worker's circumstances for example:
 - o if a worker is fit for reduced hours, treatment appointments would be out of working hours; or
 - o if a worker is fit for pre-injury hours but would normally have child care responsibilities out of work hours, it is reasonable some treatment appointments can be made during work hours.

- When it is clear the injured worker is not able to be accommodated at the original workplace, assistance is to be provided to the worker to obtain new employment as early as possible. The insurer, employer and the injured worker should discuss how these arrangements are best managed ⁷.
- A confidential return to work file on each injured worker will be established and maintained. The individual files will be held by the return to work coordinator, and access to the worker's own file will be granted, if requested. (Refer to confidentiality guidelines in Appendix C of this publication.) Coordinators will provide assistance to workers who speak languages other than English to understand the correspondence in the files. This may include arranging interpreter services. (Information about the provision of interpreter services and bilingual community resources is available in Appendix B.)

(v) Providing suitable duties and/or vocational retraining/job placement assistance

The fact that a worker is injured does not usually mean they cannot work at all. The most important aspect of an employer's commitment to helping an injured worker to return to work in a timely and safe manner is to provide suitable duties.

At the workplace the employer, designated return to work coordinator or an approved rehabilitation provider is to identify the availability of suitable duties. The successful identification of these will ultimately be determined by the quality of information collected with regard to:

- the worker's capacity for work
- the demands and nature of tasks within the workplace
- how readily these tasks can be matched to help upgrade and improve the worker's capacity to return to pre-injury duties.

Principles

- Employers must comply with section 49 of the 1998 Act, which requires that:
 - o an employer will provide suitable employment (as far as is reasonably practicable) when an injured worker is able to return to work, either on a full-time or part-time basis
 - the suitable employment provided will be (as far as is reasonably practicable) the same as or equivalent to the work being performed at the time of the injury.
- Careful individual assessment of such duties is required. Such assessment should address
 the possible duties, the workplace and the worker's medical restrictions and physical capacity
 and be in accord with occupational health and safety practice.
- Duties provided must be suitable as defined in section 43A of the 1987 Act (copy of section 43A is attached in Appendix F).
- An individual return to work plan must be developed for each injured worker who is to return to
 work on suitable duties. A return to work plan can be developed by a trained return to work
 coordinator or an approved workplace rehabilitation provider. It must be developed in consultation

-

⁷ Section 52 and 53 of the 1998 Act

with all the relevant parties, including the nominated treating doctor.

Copies of the agreed return to work plan should be distributed to the injured worker, employer, treating doctor and any other relevant signatories.

- A return to work plan should be in writing and contain:
 - the job title and location
 - agreed purpose or goal of suitable duties (for example, to return to pre-injury job, or an interim measure to assess capacity to return to pre-injury duties, or to an alternative job)
 - o the supervisor
 - hours/days to be worked
 - o duties, including capacity, restrictions or specific duties to be avoided
 - arrangements to attend treatment or medical appointments
 - commencement date
 - o length of program
 - review dates
 - documented agreement by injured worker, employer representative, nominated treating doctor and, if applicable, union representative.
- In developing return to work plans, consideration should be given to:
 - the special needs of individual workers, for example, the communication needs of workers who speak languages other than English
 - the personal circumstances of injured workers that may impact on suitable duties, for example, child care arrangements
 - industrial issues in the workplace
 - impact on the workload of other workers
 - whether the worker may require training in the suitable duties tasks prior to the return to work plan being implemented.

Example of a policy to provide suitable duties

"... This employer offers suitable duties to partially incapacitated workers. The officer responsible for arranging suitable duties for this workplace is..."

Procedures to provide suitable duties

No duties shall be offered without approval from the nominated treating doctor or, in exceptional
cases, other medical advice. The employer will develop a system for communication with the
worker's nominated treating doctor to confirm medical restrictions and the suitability of duties.

Examples of communication strategies to enhance effective communication include:

- sending the doctor a copy of the injured worker's signed consent form
- o asking the receptionist about the best time to phone the doctor
- o sending a letter or fax to the doctor if unable to speak to them
- o providing the doctor with information about available suitable duties through for example, a list of demands of the tasks, photographs or video, a workplace visit by the doctor
- o notifying the doctor that they can charge for communication with the employer at the AMA and WorkCover agreed rate
- o keeping the conversation as short as possible
- o limiting discussions to the worker's functional abilities
- o faxing a weekly summary of the worker's progress on suitable duties.
- The following (in line with section 43A of the 1987 Act) will be considered when determining whether a job for a partially incapacitated worker is suitable:
 - o the nature of the worker's incapacity and pre-injury employment
 - details of restrictions given in the medical certificate supplied by the treating doctor
 - o the worker's age, education, skills and work experience
 - where the worker resides
 - the provisions of any injury management plan for the worker
 - o any suitable employment for which the worker has received rehabilitation training
 - o the length of time the worker has been seeking suitable employment
 - suitable duties must be productive and meaningful (not token), and not demeaning to the worker
 - o other relevant matters.
- Suitable duties may be provided in many different ways at the same or different workplace, the same job with different hours, modified duties, a different job altogether, training opportunities or a combination of these options. The first option to consider, however, is the duties closest to the worker's pre-injury duties.

The following return to work framework outlines possible return to work outcomes for injured workers. If the first option of return to work to the pre-injury job is not possible, the remaining options should be explored in accordance with the circumstances of the worker and the employer.

The following tables combine return to work outcomes with possible work hours, as a guide to developing return to work plans.

Same employer / Same job

When return to work with the same employer, on the same job is likely, a return to work plan may		
include one or more of these options that address changes to duties or hours:		
Duties	Hours	Goal
suitable duties	normal hours	upgrade to pre-injury duties
pre-injury duties	reduced hours	upgrade to normal hours
suitable duties	reduced hours	upgrade to pre-injury duties and hours

Same employer / Different job

When return to work with the same employer, on a different job is likely, a return to work plan may include one or more of these options:		
Duties Hours Goal		
suitable duties for different job	normal hours	upgrade to normal duties of different job
normal duties of different job	reduced hours	upgrade to normal hours of different job
suitable duties for different job	reduced hours	upgrade to normal duties and hours of different job

Different employer / Similar job

When return to work with a new employer, in a similar job is likely, a return to work plan may		
include one or more of these options:		
Duties	Hours	Goal
suitable duties	normal hours	upgrade to normal duties
normal duties	reduced hours	upgrade to normal hours
suitable duties	reduced hours	upgrade to normal duties and hours

Different employer / Different job

When return to work with a new employer, in a different job is likely, a return to work plan may		
include one or more of these options:		
Duties	Hours	Goal
suitable duties for	normal hours	upgrade to normal duties of different job
different job		
normal duties of	reduced hours	upgrade to normal hours of different job
different job		
suitable duties for	reduced hours	upgrade to normal duties and hours of different job
different job		

- Suitable duties need to be time limited, monitored closely and regularly upgraded towards preinjury hours and duties where appropriate.
- All offers of suitable duties should be in writing, clearly listing the duties to be performed, working hours, physical/medical restrictions, dates and times of treatments and review.
- All appropriate parties should be consulted in the development of, or changes to, suitable duties.
 Consultation on suitable duties should include, where applicable:
 - the return to work coordinator
 - the worker
 - o the worker's line supervisors, usual and proposed
 - the nominated treating doctor
 - o the approved workplace rehabilitation provider
 - any industrial union of employees representing that worker (current and potential)
 - the insurer.
- Return to work plans will be negotiated between the employer and worker. The plan will follow arrangements described in the return to work program and will be endorsed by the nominated treating doctor.
- Rehabilitation providers and return to work coordinators need to work cooperatively with the
 nominated treating doctor, that is, the doctor nominated by the injured worker to participate in the
 development of, and arrangements under, an injury management plan.
- Referrals to approved workplace rehabilitation providers should be considered when the return to
 work plan is complex and beyond the ability of the coordinator to develop. These referrals should
 be discussed with the insurer and worker and made as early as possible.
- If there are disputes about the suitability of duties an injury management consultant can be
 engaged to assist in resolution. Details of injury management consultants are available from the
 WorkCover website or the insurer. The Workers Compensation Commission has powers to
 resolve disputes about the suitability of duties offered.
- When suitable duties cannot be identified at the workplace, WorkCover's Work Trial Program can
 be used to provide suitable duties with another (host) employer. Details can be obtained from the
 rehabilitation provider involved in the case, WorkCover's Provider Services Branch and from
 WorkCover's website www.workcover.nsw.gov.au (refer to Appendix B of this publication).

(vi) Returning to work not to disadvantage injured workers

An injured worker should not be disadvantaged while participating in the process of return to work. The overall objective of the legislation is to ensure successful return to work. Employers and workers should act collaboratively to ensure the success of the system as it is to their mutual benefit.

The spirit of the legislation is one of workplace cooperation between all the parties on all aspects of injury management. The successful return to work of the injured worker should be the paramount concern of all parties at the workplace.

When it is clear the injured worker is not able to be accommodated at the original workplace, assistance is to be provided to the worker to obtain new employment as early as possible. The insurer,

employer and the injured worker should discuss how these arrangements are best managed (reference section 52 and 53 of the 1998 Act).

Principles

- Employers should advise injured workers of their entitlements and their rights and obligations under the Workplace Injury Management and Workers Compensation Act 1998 and the Workers Compensation Act 1987.
- Employers need to include information about dispute prevention and resolution resources in their return to work programs, particularly in relation to problems about suitable duties.
- Sections 240-250 in Part 8 of the Workers Compensation Act 1987 provide that an employer shall not dismiss an injured worker for six months (or the duration of any accident pay specified in the award or agreement that can be accessed by the injured worker) after the worker becomes unfit for employment as a result of a work-related injury. If an injured worker is dismissed because they are not fit for employment as a result of the injury received, the worker can apply to the employer for reinstatement. Application for reinstatement may be made up to two years from dismissal. During this time, the employer must inform any worker who has been engaged to replace the injured worker that the injured worker may be reinstated to the position.
- The Industrial Relations Commission may, on application by the worker, order reinstatement to employment for which the worker is fit (refer to sections 240-250 in Part 8 of the Workers Compensation Act 1987).

Example of policy Returning to work does not disadvantage injured workers

'This employer is committed to ensuring that participation in a return to work plan will not, of itself, disadvantage an injured worker. All efforts will be made to resolve disagreements about the company's return to work program, or its components, through discussions and in a spirit of cooperation.'

Procedures for Returning to work does not disadvantage injured workers

- The employer may permit workers access to their sick leave as per award arrangements, if they
 provide a medical certificate. If the medical condition is subsequently accepted as a compensable
 injury, the worker's sick leave entitlements will be adjusted.
- Injured workers are able to access certain leave entitlements in addition to workers compensation (refer to relevant industrial instruments).
- All monies that the worker is entitled to under the workers compensation legislation will be passed
 on to that worker as soon as practicable after the insurer notifies the employer of those monies.
 (Note: it is an offence to refuse or to delay passing on monies with a fine of up to \$5,500 current
 at time of printing).
- The employer may allow a worker who is injured and had been scheduled for higher duties or a
 training program, to continue to do so, provided that the tasks of the higher duties or training
 program are consistent with medical restrictions.

- The employer may allow a worker who is injured and who is scheduled for a performance appraisal, to continue with that appraisal.
- Every endeavour should be made to resolve any disagreement about the return to work program through discussions amongst the key parties. These could include the return to work coordinator, the injured worker, the treating doctor, the insurer and the supervisor/manager. The discussion may require informal consultation, involvement of the workplace occupational health and safety committee, or it could require the creation of a new workplace consultative arrangement.
- An approved workplace rehabilitation provider, if not already involved, can be utilised to assist in resolving disagreements.
- If there is disagreement about suitable duties or fitness for work, referral to an injury management consultant can be organised through the insurer.
- Disputes regarding the treatment provided, including the need for ongoing treatment, can be
 referred for a second opinion. Independent consultants assess, for example physiotherapy,
 osteopathy, chiropractic, psychological and remedial massage treatment and independent doctors
 can assess medical treatment being offered or provided.
- If the parties are unable to reach agreement, advice can be sought from the WorkCover Assistance Service on 13 10 50.
- If a worker's compensation claim is disputed, the worker or employer may seek resolution through the Workers Compensation Commission. This includes disputes relating to an injury management plan, a return to work plan and suitable duties (see Appendix H).

Example of an in-house policy for solving problems about return to work

Where return to work problems arise all parties will work towards resolution and a mutually acceptable outcome using strategies such as;

- negotiation between the return to work team including the injured worker, their union representative, employer representative, nominated treating doctor and insurer
- contact with the insurer for advice on other available resources such as injury management consultant, workplace rehabilitation provider, WorkCover vocational programs.
- involvement of a person e.g. injury management consultant, workplace rehabilitation provider, mediator to assist in liaison between the parties and problem solving.

Where resolution cannot be achieved the worker and employer may seek further assistance by contacting:

- WorkCover's Claims Assistance Service telephone 13 10 50
- their union or Unions NSW
- an employer association.

(vii) Checklist for a workplace return to work program

The following checklist will assist employers to ensure they are meeting their obligations under the NSW Workplace Injury Management and Workers Compensation Act 1998. It reflects the key policies and procedures outlined in this guideline.

Evidence that the systems or processes are actually used in the workplace may be verified through:

- documents
- records
- discussion with personnel.

KEY ELEMENTS

The return to work program describes procedures for:

1.	Preve	enting occupational injuries and illness			
a)	Inform	nation about the OHS policies and systems in place in the workplace to identify, assess	_		
	and c	ontrol hazards and the strategies to review them.			
b)		egies to consult with workers about OHS issues eg.a workplace OHS Committee is lished.			
c)	Strate	egies to inform and update all staff about workers compensation, return to work and			
		policies and procedures eg induction training, 'toolbox' talks, intranet, staff			
	devel	opment and training programs.			
d)		egies to regularly monitor data and identify potential links between injury management and OHS policy and review procedures.			
2.	Deve	loping and implementing the return to work program			
a)	The return to work program is:				
	i)	written, displayed in each workplace and reviewed every two years			
	ii)	consistent with the insurer's injury management program and contains insurer			
		contact details.			
b)	The r	eturn to work program provides information about:			
	i)	the appointment of an appropriately trained return to work coordinator and their			
		contact details			
	ii)	responsibilities of the return to work coordinator			
	iii)	responsibilities of the insurer			
	iv)	the agreed workplace rehabilitation providers			
	v)	procedures to ensure access to interpreters when necessary			
	vi)	rights and obligations of injured workers			
	vii)	procedures for confidentiality in record keeping and privacy			
	viii)	information and training strategies for the workforce about the program			

3.	Со	Consulting with workers and, where applicable, unions					
	a)		ategies to develop the return to work program in consultation with workers and any on representing those workers.				
	b) Strategies to ensure injured workers are informed about their rights and obligations.						
	c)		dence of consultation and agreement eg signatures of senior management and nior worker representatives.				
4.	Ea	rly c	ommencement of injury management and return to work				
	a)	The	e return to work program describes procedures for:				
		i)	workers to report injuries as soon as possible to their employer				
		ii)	employer to notify the insurer of injuries within 48 hours of employer becoming aware of the injury				
		iii)	return to work coordinator to gain written consent from injured worker to obtain, use and disclose injury management information				
		iv)	return to work coordinator to make contact with nominated treating doctor and				
			injured worker to assist in the development of the injury management plan and return to work plan.	Ш			
5.	Pro	ovid	ing suitable duties (for more details, see section 4. (v) of these Guidelines)				
	a)	The	e return to work program describes the employer's policy and procedures for				
	identifying and providing suitable duties including for example:						
		i)	suitable duties are consistent with the injured worker's capacity and medical restrictions				
		ii)	suitable duties are meaningful and productive				
		iii)	suitable duties are agreed with all relevant parties and written in an individual	П			
			return to work plan				
		iv)	suitable duties are time limited and include review dates, representing a				
			graded return to pre-injury hours/duties				
		v)	changes to suitable duties are initiated in consultation with all parties.	Ш			
		vi)	circumstances under which suitable duties cannot be provided				
	b) The return to work program describes procedures to assist an injured worker find						
	alternative employment if they cannot return to their pre-injury job.						

6.

Re	Returning to work not to disadvantage injured workers				
a)	The return to work program describes procedures to ensure that workers are not disadvantaged.				
b)	Workers are not to be dismissed within six months of becoming unfit for employment as a result of a work-related injury.				
c)	The return to work program describes strategies for preventing and resolving disputes regarding suitable duties including the use of rehabilitation providers, injury management consultants and the WorkCover Assistance Service.				

For more information please contact the WorkCover Provider Services Branch by telephone 1800 801 905 or email provider.services@workcover.nsw.gov.au

5. RETURN TO WORK COORDINATORS

The return to work coordinator is a key person in the return to work process and acts as the link with all of the parties involved. The role involves identifying the needs of the injured workers, understanding any constraints on the employer, and facilitating teamwork between the worker, employer, insurer and treating health professionals to develop and implement a return to work plan. To fulfill this role the coordinator should be familiar with, and have regular access to, all areas of the workplace, and to staff and supervisors with whom it may be necessary to discuss suitable duties.

Every Category 1 employer must designate a return to work coordinator, who must attend WorkCover approved training. The coordinator is to be someone employed by the employer, or someone engaged specifically for that purpose. Employers can enter into shared arrangements for employing a return to work coordinator.

Employers with multiple workplaces often designate staff at the sites to assist the return to work coordinator with the planning of return to work, including the provision and monitoring of suitable duties. These personnel should be assisted to carry out their functions through a formal system of advice and training.

The return to work coordinator must hold:

a WorkCover certificate of attendance at the WorkCover approved two-day course
 Introduction to Return to Work Coordination

or

a WorkCover certificate of attendance at a two-day WorkCover approved training course for rehabilitation coordinators that was conducted prior to February 1995

or

a letter from WorkCover's Provider Services Branch agreeing to exempt the return to work coordinator from the requirement to participate in WorkCover approved training.

The role of the coordinator in return to work planning and management of injured workers is to be outlined in the employer's return to work program. Duties should include:

- developing and implementing the return to work program, educating the workforce, keeping injury and return to work statistics and developing policies to improve systems
- providing information on the return to work process and associated workers compensation benefits to injured workers
- obtaining or sighting the injured worker's consent before obtaining or releasing information about the worker's return to work
- determining the injured worker's needs by discussion with the worker, the nominated treating doctor and other treatment practitioners
- working with the insurer as they develop an injury management plan for the injured worker
- identifying suitable duties and assisting the injured worker to return to work as soon as possible
- preparing a return to work plan (see template at Appendix E of these Guidelines) in consultation with key parties that documents suitable duties and work restrictions
- referring to an approved workplace rehabilitation provider as needed

- being the focal point for all contact relating to the injured worker. Most contact will be with the worker, their supervisor, nominated treating doctor, insurer, rehabilitation provider and union
- coordinating and monitoring progress in treatment, rehabilitation provider services and return to work plans
- assisting in the redeployment of injured workers (either internally or externally) into suitable employment when an injured worker cannot return to pre-injury duties
- collecting information on locally based resources in the community, including bilingual resources, and making this information available to injured workers where necessary
- maintaining and managing confidential case notes and records in line with relevant legislation and guidelines (refer to Guidelines for confidentiality of injury management information at Appendix C).

The role does not include decision making about claim liability or treatment as this is the insurer's responsibility.

Return to work coordinators require the following skills:

- ability to develop and review a return to work program consistent with workplace requirements and the insurer's injury management program
- ability to implement policy and procedures of the return to work program and coordinate the training of staff
- excellent written and verbal communication skills, including negotiation and listening skills
- · conflict resolution skills
- ability to implement and explain the Workplace Injury Management and Workers Compensation Act 1998, the Workers Compensation Act 1987 and any relevant regulations and guidelines
- ability to identify suitable duties, consistent with section 43A of the Workers Compensation Act
 1987
- ability to develop and implement return to work plans for individual workers
- decision making skills
- ability to effectively disseminate information to all relevant parties
- · case and caseload management skills
- organisational and time management skills
- ability to assess personal strengths and weaknesses and identify when professional provider services are required.

For employers who wish to employ a return to work coordinator with formal qualifications the following are recommended:

- health professionals such as occupational therapists, physiotherapists, rehabilitation counsellors, exercise physiologists, nurses or psychologists with workplace rehabilitation experience
- individuals with human resources or occupational health and safety qualifications who have workplace rehabilitation experience and an understanding of the role and expertise of health professionals involved in workplace rehabilitation.

6. ENGAGED RETURN TO WORK COORDINATOR ARRANGEMENTS

The following guidelines cover situations where the return to work coordinator is not an employee of the Category 1 employer but has been engaged for that purpose. Engaging a return to work coordinator can include:

- a shared arrangement between two or more employers who establish a single return to work program and engage a person to be a return to work coordinator on a shared basis for the members of the group.
- the return to work coordinator is not an employee of the employer but has been engaged under another type of work arrangement (eg through a labour hire company or contract arrangement).
 For all intents and purposes the return to work coordinator will be like an employee, apart from the hiring arrangement.

Employers wishing to engage a return to work coordinator (either as an alternative hiring arrangement or on a shared basis) need to provide WorkCover with a copy of their return to work program and be able to demonstrate that:

- workers will not be disadvantaged
- the return to work coordinator has appropriate qualifications and experience
- in a shared arrangement, the employers have a common interest. An example of common interest could be employers in the same industry, or in the same geographical location such as an industrial park or office complex
- the shared or engaged arrangements will provide improvements in the provision of return to work services
- the return to work program is formally reviewed every two years, with the amended program lodged with WorkCover.

Qualifications, experience and role of the engaged return to work coordinator

When a Category 1 employer engages a return to work coordinator under shared arrangements, or through another type of work arrangement, it is essential that injured workers and employers receive a service that is equal or superior to the usual arrangements for employers. For this reason, an engaged return to work coordinator must have the knowledge and skills to fulfill all the duties of a return to work coordinator as outlined in these guidelines. They must have significant experience in workplace rehabilitation preferably as a return to work coordinator and have completed training in a WorkCover approved *Introduction to Return to Work Coordination* course. It is preferable that they have tertiary qualifications.

The cost of an engaged return to work coordinator is not a claims cost.

Employers will need to obtain WorkCover approval prior to entering into a shared arrangement or engaging a return to work coordinator who is not an employee. For more information, phone the WorkCover Provider Services Branch on 1800 801 905.

Shared return to work coordinators for Category 2 employers

There is no requirement for Category 2 employers to appoint a return to work coordinator, however, employer associations and unions may establish shared return to work coordinator arrangements to assist smaller employers (Category 2 employers) to fulfill their obligations.

Where a shared return to work coordinator is used by a Category 2 employer they must:

- have training and experience as specified in these guidelines for shared return to work coordinators
- undertake the duties specified in these guidelines for return to work coordinators.
- be registered with WorkCover to undertake these duties for a specific industry or geographical area. For more information, phone the WorkCover Provider Services Branch on 1800 801 905.

7. APPENDICES

APPENDIX A

GLOSSARY OF INJURY MANAGEMENT TERMS

Approved medical specialists

Approved medical specialists are senior specialists with a sound knowledge of the NSW workers compensation system and workplace-based injury management. They are appointed by the Workers Compensation Commission to assess disputes about medical issues. There are two types of approved medical specialists:

- those who help to resolve disputes about general medical issues regarding the worker's condition, such as cause, treatment options or fitness for employment
- those who help resolve disputes about the evaluation of permanent impairment.
 (Refer to the Commission's website www.wcc.nsw.gov.au)

Approved workplace rehabilitation provider

An organisation approved by WorkCover to provide injured workers with specific rehabilitation services to assist them in return to work. Rehabilitation providers are staffed with occupational health professionals such as occupational therapists, physiotherapists, rehabilitation counsellors, exercise physiologists, psychologists and nurses with occupational health experience (refer to WorkCover's publication *Approval of workplace rehabilitation providers within the new workers compensation system – general guide*).

Injury management consultant

Injury management consultants (IMCs) are registered medical practitioners experienced in occupational injury and workplace-based rehabilitation. IMCs are facilitators who will assist insurers, employers, workers and treating doctors find solutions to the problems in complex return to work plans and injury management. IMCs are not involved in the treatment of an injured worker, nor do they provide any opinion on the current treatment regime.

Referral to an IMC should be considered when the following situations arise: confused goals, complexity of injury or workplace environment; poor communication between insurer/ employer and nominated treating doctor; perceived conflict between the nominated treating doctor's recommendations and the workplace requirements; disagreement about the suitability of duties offered to an injured worker (refer to WorkCover publication *Guidelines for the appointment and functions of injury management consultants*).

Independent medical examiner

An independent medical examiner is a specialist medical practitioner with qualifications relevant to the treatment of the injured worker's injury but who is not in a treating relationship with the worker. A referral for an independent medical examination is only appropriate when information from the treating

medical practitioner(s) is inadequate, unavailable or inconsistent and where the referrer has been unable to resolve the problem directly with these practitioners (refer to WorkCover publication *Guidelines on independent medical examinations and reports*).

Injury management plan

Section 42 of the *Workplace Injury Management and Workers Compensation Act 1998* states that:

'An injury management plan is a plan for coordinating and managing those aspects of injury management that concern the treatment, rehabilitation and retraining of an injured worker, for the purpose of achieving a timely, safe and durable return to work for a particular worker.'

Within three days of notification of a significant injury to a worker, the insurer will contact the worker, the employer and the treating doctor. In the time set out in the insurer's injury management program, the insurer will subsequently develop an injury management plan (which should be completed no more than 20 working days after notification).

Injury management program

An injury management program is a coordinated and managed program that integrates all aspects of injury management including treatment, rehabilitation, retraining, claims management and employment management practices. The purpose of injury management is to achieve a timely, safe and durable return to work for the injured worker.

Section 43 of the 1998 Act states that each insurer must have an injury management program. The insurer must ensure that each employer is aware of this program and the employer's obligations under the program. The employer's return to work program must be consistent with their insurer's injury management program.

Return to work plan

When a worker is to return to work on suitable duties with restrictions, the employer/return to work coordinator or rehabilitation provider must develop and document a return to work plan in consultation with all parties. This plan must be regularly monitored and reviewed by the return to work coordinator or provider. Medical restrictions, suitable duties, hours worked, supervision arrangements, treatment times and review dates must be clearly outlined in the return to work plan.

Return to work program

Section 52 of the *Workplace Injury Management and Workers Compensation Act 1998* states that: 'An employer must establish a return to work program with respect to policies and procedures for the rehabilitation (and, if necessary, vocational re-education) of any injured workers of the employer. An employer's return to work program must not be inconsistent with the injury management program of the employer's insurer and is of no effect to the extent of any such inconsistency.'

Therefore a workplace return to work program only satisfies the requirements of the 1998 Act where there is no inconsistency with the insurer's injury management program.

Any return to work program must be in accordance with these guidelines.

The Act requires that employers develop their return to work programs in consultation with their workers and any industrial union of employees representing them. Return to work programs must be in writing and be displayed in the workplace.

Experience has shown that successful return to work requires all parties to follow the procedures agreed to by employers, their workers, and where applicable, any relevant unions.

Serious incidents

Some examples of a serious incident as listed under clause 344 of the *Occupational Health and Safety Regulation 2001* are:

- an incident where there has been a fatality
- an incident where there has been a serious injury or illness, such as when a person:
 - o has a limb amputated
 - o is placed on a life-support system
 - o loses consciousness
 - o is trapped in machinery or a confined space
 - has burns
- an incident where there is an immediate threat to life such as major damage to machinery or buildings, or the collapse of an excavation.

Significant injury

Significant injury means a workplace injury that is likely to result in the worker being incapacitated for work for a continuous period of more than 7 days, whether or not any of those days are work days and whether or not the incapacity is total or partial or a combination of both (refer to section 42(1) of the 1998 Act).

Vocational retraining

Retraining under section 53 is considered when the injured worker is unable, because of their injury, to return to the same or a similar job with either the pre-injury employer or a different employer. Retraining is considered when assessments conducted by the rehabilitation provider/return to work coordinator have determined that the worker has no marketable transferable skills to seek and secure suitable alternative employment. It provides opportunities for workers to gain qualifications to enable them to continue in productive employment (refer to WorkCover guide *Retraining of injured workers*).

The cost of retraining injured workers under section 53 of the NSW *Workplace Injury Management* and *Workers Compensation Act 1998* is excluded from the worker's claim cost for the purpose of premium calculation.

Work Trial

The Work Trial Program is a voluntary agreement between a host employer, an injured worker, a rehabilitation provider and WorkCover NSW. It involves short-term placement of an injured worker with an employer other than the employer responsible for his/her injury. The purpose of this placement is to either provide a suitable work environment for increasing work capacity or to increase the worker's transferable skills with a view to gaining permanent employment.

The maximum period of time in a Work Trial available to an injured worker is 12 weeks. Under exceptional circumstances WorkCover can approve an extension of time where there is a probability of placement in durable employment at the completion of the Work Trial (refer to WorkCover publication *Work Trial guidelines*).

WorkCover Claims Assistance Service

The Claims Assistance Service (CAS) provides assistance to injured workers and employers with enquiries about workers compensation and injury management. The service provides information about injury and accident notifications, making a claim, entitlements and the dispute resolution process. The aim of the service is to prevent an issue from turning into a dispute that needs to be addressed by the Workers Compensation Commission.

The telephone number of the WorkCover Assistance Service is 13 10 50.

Workers Compensation Commission

The Workers Compensation Commission is an independent statutory tribunal within the justice system in New South Wales to resolve workers compensation disputes between injured workers and employers, eg disputes about weekly compensation for loss of income, payment of medical expenses and compensation for permanent impairment/pain and suffering. It provides a single place to help parties come to agreement about a dispute (conciliation) or, when needed, will make a decision about a dispute (arbitration).

APPENDIX B

WORKCOVER CONTACTS AND INFORMATION

A variety of publications, brochures and information is available from WorkCover NSW, either in hard copy via the Publications Hotline, Information Centre, or electronically via the website.

Website: www.workcover.nsw.gov.au WorkCover Information Centre: 13 10 50

WorkCover Information Centre: contact@workcover.nsw.gov.au

Provider Services Branch: 1800 801 905

Provider Services Branch: provider.services@workcover.nsw.gov.au

Publications Hotline: 1300 799 003

Advice about injury management and workers compensation may also be obtained from any of WorkCover's regional offices whose addresses are listed on WorkCover's website.

INTERPRETERS/LANGUAGE SERVICES

Access to communication assistance for people who speak languages other than English is through: NSW Community Relations Commission and Interpreting Service Phone: 1300 651 500 Department of Immigration and Citizenship, Translating and Interpreting Services: Phone: 13 14 50

Access to communication assistance for people who are deaf, or have a hearing impairment or speech impairment is through the National Relay Service.

- TTY users phone 13 36 77 then ask for 13 10 50.
- Speak and Listen users phone 1300 555 727 then ask for 13 10 50.
- Internet relay users connect to the NRS then ask for 13 10 50.

APPENDIX C

GUIDELINES FOR CONFIDENTIALITY OF INJURY MANAGEMENT INFORMATION

Introduction

These Guidelines have been developed with a view to balancing the employer's and insurer's need for information with the injured worker's right to privacy. They establish policy and procedures for return to work coordinators and approved workplace rehabilitation providers in relation to the confidentiality of injury management information involving injured workers.

What is injury management information?

Injury management information is any information that involves the treatment, rehabilitation, retraining, claims management and employment management practices that are directed to assisting an injured worker to return to work.

It includes:

- file notes, letters, faxes and return to work plans completed by the return to work coordinator
- treating doctor assessment and reports
- specialist doctor assessment and reports if the injured worker was referred to the specialist by the treating doctor.
- approved workplace rehabilitation provider documents such as:
 - referral/approval for workplace rehabilitation service
 - approved rehabilitation provider plans
 - o approved rehabilitation provider progress reports
 - o invoices for workplace rehabilitation services
 - o return to work plans
 - injury management consultant reports.

Injury management information does not include:

- section 40 assessments
- copies of independent medical examiner reports initiated by the insurer
- insurance company print-outs of claims estimates and premium costs
- common law and legal proceedings.

POLICY

Confidentiality of information

All injury management information concerning an injured worker is confidential. Staff with access to such information are to be made aware that it is confidential and should not be discussed with or shown to or read by anyone who is not directly involved in the worker's return to work.

Section 243 of the 1998 Act, the *Federal Privacy Act 1988*, the National Privacy Principles and the *NSW Health Records and Information Privacy Act 2002* apply to the information collected and used for the purposes of handling a worker's claim. In relation to workers compensation claims, medical advice must be kept confidential and information released to other parties only on a "need to know" basis eg medical information would only be released by an insurer to an employer if it was relevant to an injured worker's return to work.

Procedures

1. Access to the return to work file

- a) It is recommended that return to work coordinators maintain a case file on all workers who require assistance to return to work. The case file is a record of the case management of an individual injured worker. Employers should ensure that access to an injured worker's return to work file by people within their organisation is restricted to those with a legitimate need to know. Access should be confined to relevant documents on the case file and limited to:
 - those who have a direct responsibility for coordinating, monitoring or providing return to work services to the injured worker, and
 - those involved in providing clerical and administrative support to these personnel.

Examples of people with a legitimate need to know may therefore include the:

- return to work coordinator
- worker's immediate supervisor
- supervisor of the area in which suitable duties have been identified
- occupational physician/workplace medical officer
- occupational health nurse
- worker's compensation case manager or personnel officer handling workers compensation claims.
- b) Most private sector employers are subject to the Federal Privacy Act 1988. State and Commonwealth government organisations are also subject to Freedom of Information legislation. These Acts are to be read in conjunction with these guidelines.
- c) Employers should ensure that access to selected documents on the case file by people who need to know is limited to information that is relevant to their area of responsibility for the worker. For example, the worker's immediate supervisor may need information relating to the worker's return to work plan but would not need detailed medical information.

- d) The employer should give the worker access to the return to work file and a copy of any injury management information on request unless there is an exception as outlined in the Federal Privacy Act 1988.
 - These exceptions include, for example, that the information relates to existing or anticipated legal proceedings between the organisation and the individual, contains information about or from others, or would prejudice an investigation of possible unlawful activity (fraud).
 - National Privacy Principal 6.5 in the *Federal Privacy Act 1988* provides that if a person establishes that the personal information is not accurate then the organisation must take reasonable steps to correct the information.
- e) If an employer receives a request from the worker for a health report, the author of the report should be contacted before it is released (refer to the National Privacy Principle 6.1(b) in the Federal Privacy Act 1988).

2. Obtaining or releasing injury management information

- a) The WorkCover medical certificate includes a section for the worker to sign, giving consent to the nominated treating doctor, the employer, the insurer, other treating practitioners, rehabilitation providers and WorkCover NSW to exchange information for the purpose of managing the worker's injury and compensation claim.
- b) The employer is a party to this consent and can release information to the relevant parties as specified on the medical certificate.
- c) In the context of the workplace, however, it is appropriate for the employer to review and discuss the relevance and nature of information to be exchanged with the injured worker. This facilitates communication and ensures a clear understanding by all parties.
- d) To ensure the informed consent of the injured worker and that all parties involved in the return to work are included, consent should be obtained by having the worker sign an 'Information Consent Form' (see Appendix D). If necessary, interpreter services may be used to assist the injured worker.
- e) The worker's consent to the employer obtaining or releasing information may be withdrawn at any time. However, workers should be advised that, if consent is withdrawn, return to work may not proceed and it may affect the worker's entitlements to workers compensation benefits.
- f) Employers and providers may only release information concerning individual injured workers for research purposes with the prior written permission of both the worker and WorkCover NSW. For more information, phone the WorkCover Provider Services Branch on 1800 801 905.

3. Management of records

a) Employers should protect return to work files, including electronically stored information, from unauthorised access, interference, misuse, loss and theft. Consideration should be given to lockable filing cabinets, password secured computer systems, and secure arrangements for any transfer of files. b) An employer should keep workers' return to work files separate from other personnel records, as personnel records are often accessed by people other than those specified in point 1(a) above.

4. Storage of closed records

The confidentiality of information in files where return to work is completed and the case/claim is closed, should also be protected. It is recommended that these records be properly stored, secured and retained for a minimum period of seven years.

5. Transmission of information

Where information is transmitted electronically (eg. by fax) care should be taken to protect the confidentiality of the information. For example, prior to faxing information, telephone the recipient to arrange for its collection immediately after transmission.

APPENDIX D

INFORMATION CONSENT FORM					
Claim No					
1	(name) authorise	(name)			
	(title) of	(name of employer/provider)			
to:	. ,				
OBTAIN information either verbanames): a) Doctor	al or written, in relation to my	injury management from (insert specific			
b) Hospital					
c) Rehabilitation Provider					
d) Employer					
e) Other					
1	(name) authorise	(name)			
to:	(title) of	(name of employer/provider)			
RELEASE information concernir information with, representatives		ury management to, and discuss that			
a) Rehabilitation Provider	of the agencies normilated	below (insert specific frames).			
b) Employer					
c) Doctor					
d) Union					
e) Worker's Solicitor					
f) Employment Service					
g) Other					
The information provided will be of a factual nature concerning injury management.					
I understand that I may change	or cancel this authority at any	y time, however my injury management			
and/or Workers Compensation benefits could be affected.					
Signature		Date/			
Signature of Interpreter		Name			

Some organisations are legally entitled to receive injury management information about an injured worker who is claiming workers compensation – insurers and their legal advisers, the WorkCover Authority, a NSW Court of Law and the NSW Workers Compensation Commission.

APPENDIX E

RETURN TO WORK PLAN

The following return to work plan is	has been developed for:			
1. Name:		_		
2. Return to work goal		_		
3. Job title				
4. Work location		_		
5. Supervisor		_		
6. Duties	Considerations and restrictions			
()	()			
()	()			
()	()			
()	()			
()	()			
Specific duties to be avoided				
	s, times, treatment service)	_		
	to work	_		
11. Review dates of return to work	y plan	-		
	γ piair	_		
13. The following parties have agr	eed to the above plan for suitable duties:Date			
	Date			
Return to work coordinator				
Union representative	Date	_		

APPENDIX F

WORKERS COMPENSATION ACT 1987 – SECTION 43A

43A Suitable employment

- (1) For the purposes of sections 38, 38A and 40: suitable employment, in relation to a worker, means employment in work for which the worker is suited, having regard to the following:
 - (a) the nature of the worker's incapacity and pre-injury employment,
 - (b) the worker's age, education, skills and work experience,
 - (c) the worker's place of residence,
 - (d) the details given in the medical certificate supplied by the worker,
 - (e) the provisions of any injury management plan for the worker,
 - (f) any suitable employment for which the worker has received rehabilitation training,
 - (g) the length of time the worker has been seeking suitable employment,
 - (h) any other relevant circumstances.
- (2) In the case of employment provided by the worker's employer, suitable employment includes:
 - (a) employment in respect of which:
 - (i) the number of hours each day or week that the worker performs work, or
 - (ii) the range of duties the worker performs, is suitably increased in stages (in accordance with a rehabilitation plan or return-to-work plan or otherwise), and
 - (b) if the employer does not provide employment involving the performance of work duties suitable training of a vocationally useful kind provided:
 - (i) by the employer at the workplace or elsewhere, or
 - (ii) by any other person or body under arrangements made with the employer, but only if the employer pays an appropriate wage or salary to the worker in respect of the time the worker attends the training concerned.
- (3) However, in any such case, suitable employment does not include:
 - (a) employment that is merely of a token nature and does not involve useful work having regard to the employer's trade or business, or
 - (b) employment that is demeaning in nature, having regard to subsection (1) (a) and(b) and to the worker's other employment prospects.
- (4) A worker is to be regarded as suitably employed if:
 - (a) the worker's employer provides the worker with, or the worker obtains, suitable employment, or (b) the worker has been reinstated to the worker's former employment under Part 7 of Chapter 2 of the Industrial Relations Act 1996.

APPENDIX G

REGISTER OF INJURIES

Form 2	Workers Compensation Regi	ulation	2003	
Particul	lars:			
Name o	of injured worker:			
Address	s:			
Age:	Occupation:			
Industry	y in which worker was engaged:			
Operati	on in which worker was engage	d at time	e of injury:	
Date (o	r deemed date) of injury: /	/	Hour:	am/pm
Nature	of injury:			
Cause	of injury:			
Remark	KS:			
(Signed	d)			
(Addres	ss)			
(Date)				
[Entries	s in this book should, if practicab	le, be m	nade in ink.]	
Note:				ith the name of the employer's insurer and n the inside of the cover of the book.

APPENDIX H

DISPUTES ABOUT RETURN TO WORK

Once all "in house" attempts to resolve problems about return to work have been exhausted, a dispute can be referred to the Workers Compensation Commission (section 306 of the 1998 Act).

Such an action must be considered in the context of the objectives of the Commission, in particular the obligation to provide a timely and effective dispute resolution service in relation to the worker's entitlements under the workers compensation legislation, including, return to work disputes.

Registrar's powers to deal with return to work disputes

Paraphrasing the legislation, the Registrar may deal with the dispute:

- a) by conciliating in connection with the dispute (to bring the parties to agreement) having proper regard to relevant entitlements and obligations under the *Workers Compensation Acts*), or
- b) by directing that an injury management consultant or other suitably qualified person (paid for by the employer) conduct a workplace assessment in connection with the dispute, or
- c) by referring the dispute to the Authority, or
- d) by making a recommendation.

The Registrar may refer the dispute to the Commission (that is an Arbitrator) for determination if a party rejects any recommendation made.

Employer's safeguards

Section 309 provides an employer with some safeguards at a Registrar's hearing of all work injury management disputes, including return to work disputes, so that the best solution can be reached:

- an employer may admit liability without breaching the terms of its insurance policy, and
- whatever the employer admits or says at work injury management or return to work teleconferences cannot be used against the employer in any other matter before the Commission.

Steps in the Commission for commencing and conducting all work injury management disputes, including return to work disputes

Step 1 - Application to the Commission

A worker, employer, or insurer/scheme agent can commence proceedings in the Commission by lodging an Application to Resolve a Workplace Injury Management Dispute (Form 6).

Step 2

Complete the Application (Form 6) and attach to the Application the following documents:

- name of contact person and telephone number for the teleconference
- a document setting out the relief sought

- a detailed statement by the Applicant setting out the history and full details of the following, so far as they are relevant to the return to work dispute:
 - o the alleged failure to provide or perform work duties
 - o how the injury management plan has not been followed
 - o how the return to work plan has not been followed
- all injury management plans
- all return to work plans
- all workplace assessment reports
- medical certificates certifying the worker's limitations for work duties and the period of incapacity
- all medical reports about the worker's capacity for work duties including reports from injury management consultants
- any other information pertinent to the dispute and which is to be relied on
- any investigative report relevant to the return to work dispute.

Do not lodge any X-ray, ultrasound or MRI films or scans with the Commission (Rule 14.1(4)).

Step 3

The Applicant lodges only one (1) Application with all the documents attached in the Commission. The Commission does not issue sealed copies.

Step 4

On the same day as lodging the Application in the Commission, a copy of the Application with all the documents must be sent to the other party.

- If the worker is lodging the Application against the employer, the worker must send a copy of the Application and attached documents not only to the employer but also the employer's insurer (except a self insurer);
- If the employer/insurer is lodging the Application it must send a copy of the Application and attached documents to the worker.

Step 5 - The Reply

The Respondent has 7 days after receiving the Application to lodge a Reply with the Commission and to <u>send a copy to the Applicant</u>. While there is no specified form for a Reply, the Commission's Form 1B can be adapted.

The following documents must be attached to the Reply if they are not <u>already</u> attached to the Application:

- name of contact person and telephone number for the teleconference
- a detailed statement by the Respondent setting out the history and full details of the following, so
 far as they are relevant to the return to work dispute
- the alleged failure to provide or perform work duties
- how the injury management plan has or has not been followed

- · how the return to work plan has or has not been followed
- all injury management plans
- all return to work plans
- · all workplace assessment reports
- medical certificates certifying the worker's capacity for work and the period of incapacity
- all medical reports <u>about the worker's capacity for work duties including reports from injury</u> <u>management consultants</u>
- any other pertinent information that is to be relied on
- any investigative report relevant to the return to work dispute.

Step 6 - Procedure in the Commission

When the Registrar receives a Form 6 Application it will be registered and given a matter number and sent to one of the Registrar's Delegates for action. The parties are to contact the Registry on tel: 1300 368 040 to obtain the matter number.

Prescribed procedures for the production of documents under the *Workers Compensation Commission Rules 2006* do not have application to these disputes.

Step 7 - Teleconference:

The Registrar will usually schedule a telephone conference within 14 days of receipt of the dispute Application and will notify all the parties of the scheduled date and, if the Registrar thinks it is necessary, will request further information from the parties.

The employer, the insurer and the worker, must attend and participate in the teleconference.

Step 8

When the Respondent is notified of the teleconference the Reply must be lodged as a matter of urgency, if not already lodged.

Step 9 – What happens at the teleconference

All the parties will be connected by phone by the Registrar on the telephone numbers supplied.

All the parties present, irrespective of the presence of legal representation, will be encouraged to participate in a full and frank discussion of all the issues in dispute, any relevant background to the dispute and to make suggestions about how the dispute can be resolved to achieve a return to work.

Referral to an Injury Management Consultant or other suitably qualified person

If the dispute cannot be resolved between the parties at the teleconference the Registrar may, on the Registrar's own motion, or at the request of either or both parties refer the dispute to a WorkCover approved injury management consultant (IMC) or other suitably qualified person, who will conduct a workplace assessment and an assessment of the worker's capacity for work.

Both parties will be given an opportunity to make submissions or raise specific questions to be sent to the IMC or other assessor by the Registrar.

Rule 9.7 of the Workers Compensation Commission Rules 2006 sets out the information that will be contained in the Registrar's Direction to the IMC. The Registrar will choose the IMC, make the arrangements for the workplace assessment in consultation with the parties, and send the Direction to the IMC with all the documents lodged by both parties together with any submissions. The parties will be advised of the date and place of the assessment and the medical examination.

Step 10 - Time frame for workplace assessment - rule 9.7 of the Commission Rules:

The IMC must contact the parties and arrange the assessment as soon as practicable, but not more than 7 days after receiving the Registrar's Direction.

After conducting the workplace assessment and examination of the worker the IMC will submit a detailed report and recommendation, as soon as practicable, but not more than 7 days after the assessment.

The Registrar will forward the IMC's report to all parties and give the parties an opportunity to make any submissions as to why the Registrar should not issue a Recommendation in the terms stated by the IMC.

Step 11

If referral is made to an IMC, or other suitably qualified person, a further teleconference may be scheduled to consider any recommendations contained in the report before the Registrar issues the final Recommendation.

Step 12 - Registrar's recommendations after the telephone conference (refer to rule 9.7(7)

After a teleconference and/or an IMC report the Registrar may:

- make a recommendation in the terms of the IMC's recommendation;
- make a recommendation that a party take a necessary or desirable specified action to remedy any
 failure causing the dispute having regard to section 49 of the 1998 Act for the provision of suitable
 employment;
- refuse to make a recommendation;
- refer the matter to the Authority, or
- refer the dispute to the Commission.

Step 13 - Compliance with recommendations of Registrar

A party has 14 days (or such longer period as the Registrar may allow):

- To comply with the recommendation, or
- b) Request the Registrar to refer the dispute to the Commission for determination

If a worker fails to comply with the Registrar's recommendation the worker is not entitled to receive weekly benefits during any period of that failure.

If an employer fails to comply with the Registrar's recommendation the insurer may recover from the employer the amount of weekly benefits paid to the worker during the period of the employer's failure to comply.

Step 14 - Referral of the dispute to the Commission

The Registrar may refer a return to work dispute to the Commission (i.e. an arbitrator) for determination:

- If the matter was not resolved following the recommendation of the Registrar;
- On the Registrar's own motion
- At the request of either party within 14 days of the recommendation and if the Registrar thinks fit.

Step 15 - Powers of the Commission

If the dispute is referred to the Commission for determination, the Commission may make orders with respect to any matter that can be the subject of a recommendation by the Registrar.



Catalogue No. **WC02872** WorkCover Publications Hotline **1300 799 003 WorkCover NSW** 92-100 Donnison Street Gosford NSW 2250 Locked Bag 2906 Lisarow NSW 2252 WorkCover Assistance Service **13 10 50** Website www.workcover.nsw.gov.au

ISBN 978 1 74218 681 8 ©Copyright WorkCover NSW 0910.

PRIVATE ADVERTISEMENTS

COUNCIL NOTICES

BLUE MOUNTAINS CITY COUNCIL

Local Government Act 1993, Section 50 (1), (4), (5)

Notification of Vesting of Land

NOTICE is hereby given pursuant to section 50 (1), (4), (5) of the Local Government Act 1993, that the land in the Schedule below is vested in the Blue Mountains City Council. ROBERT GREENWOOD, General Manager, Blue Mountains City Council, Locked Bag 1005, Katoomba NSW 2780

SCHEDULE

Lot 236 in Deposited Plan 14954, shown on this plan as "Drainage Reserve" and comprising of the land in Certificate of Title Volume 4040, Folio 218. [5478]

BOOROWA COUNCIL

Local Government Act 1993

Land Acquisition (Just Terms Compensation) Act 1991

Notice of Compulsory Acquisition of Land

BOOROWA COUNCIL declares with the approval of Her Excellency the Governor, that the land described in the Schedule below, excluding mines and minerals in the land, is acquired by compulsory process in accordance with the provisions of the Land Acquisition (Just Terms Compensation) Act 1991, for waste disposal facility purposes. Dated at Boorowa, this 2nd day of July 2010. DAVID PHILPOTT, General Manager, Boorowa Council, PO Box 96, Boorowa NSW 2586, phone: (02) 6385 3303.

SCHEDULE

Land

Lot 253 in Deposited Plan 727603.

[5479]

FORBES SHIRE COUNCIL

Roads Act 1993

Naming of Public Road

NOTICE is hereby given that Forbes Shire Council, in pursuance of section 162 of the Roads Act 1993, has named the road running in a northerly direction from Hurford Place, in the proposed subdivision of Lot 34, DP 1137243 as:

Yasmine Court.

Authorised by resolution of Council on 15 July 2010. C. BYWATER, General Manager, Forbes Shire Council, PO Box 333, Forbes NSW 2871. [5480]

GOSFORD CITY COUNCIL

Request For Tender

Redevelopment of Council's Integrated Management System

Project: Provision of Professional Services to assist Gosford City Council in the development and implementation of a Integrated Management System (incorporating

Environmental Management), based on the current Australian and International Standards, National Self-Insurers Audit Tool (NAT) version 2 and relevant Legislation.

Documents: Download free of charge from Council's website at http://www.gosford.nsw.gov.au

Enquiries: Rod Kidd, Project Officer on telephone (02) 4325 8154 or email rod.kidd@gosford.nsw.gov.au.

Closing Date: 1.00pm Tuesday 12th October 2010 [5481]

MURRUMBIDGEE SHIRE COUNCIL

Roads Act 1993

Renaming of Public Roads

NOTICE is hereby given that Murrumbidgee Shire Council, in pursuance of Section 162 of the Roads Act 1993 has renamed the roads described hereunder:

Old Road Name and Location New Road Name Morundah Road - MR596 from Yamma Road Gilbert Road to southern boundary of Murrumbidgee Shire Cattanach Road - section from Rosewood Road MR321 to Rosewood Road Cattanach Road - section from Boona Road Rosewood Road to Eulo Road South Boundary Road - road along Four Corners Road southern boundary of Murrumbidgee Shire from MR321 to Conargo Road Gum Creek Road (from Sturt Highway Conargo Road to Gum Creek/Conargo Road), Gum Creek/Conargo Road and Conargo Road

Authorised by resolution of Council on 18th February 2010. GENERAL MANAGER, Murrumbidgee Shire Council, 21 Carrington Street, Darlington Point NSW 2706.

to intersection with Four Corners Road

[5482

MURRUMBIDGEE SHIRE COUNCIL

Roads Act 1993

Naming of Public Roads

NOTICE is hereby given that Murrumbidgee Shire Council, in pursuance of Section 162 of the Roads Act 1993 has named the roads described hereunder:

Location Road Name

Road through Lot 4 DP32822 and Banandra Road

Lot 13 DP750890 off Uroly Road

Access road to "Eriwah" off Gum Townsend Lane

Creek Road

Authorised by resolution of Council on 18th February 2010. GENERAL MANAGER, Murrumbidgee Shire Council, 21 Carrington Street, Darlington Point NSW 2706.

[5483]

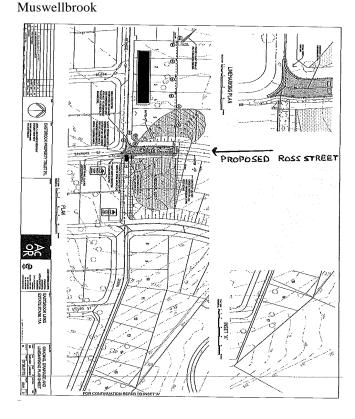
MUSWELLBROOK SHIRE COUNCIL

Naming of proposed public road

NOTICE is hereby given that Muswellbrook Shire Council, in pursuance of the Roads Act 1993 and Roads Regulation 2008, has approved the following new road name for gazettal:

Deposited Plan/Location Lot: 20 DP: 24649 8911 New England Highway Road name

· Ross Street



The above road name has been advertised and notified. No objections to the proposed name have been received during the prescribed 28 day period.

For further information please contact Development Planner, M. S. S. HOLMES on (02) 6549 3745.

Details are also available on Council's Website: www. muswellbrook.nsw.gov.au. [5484]

NARRABRI SHIRE COUNCIL

Naming/Renaming of Roads

NOTICE is hereby given that the Narrabri Shire Council, in pursuance of Division 4, Section 162 of the Roads Act 1993, has proceeded to name/re-name two roads falling under the local jurisdiction. A locality description, within the suburb of 'Jacks Creek', is provided hereunder:

 Current Name – SR65 Rockdale Road, New Name – SR65 Killara Road;

Location – Leave Narrabri to the South on SH17 Newell Highway for approximately 13.8 km, turn left onto SR60 Westport Road, travel approximately 13.9 km and turn left onto this road heading East – 7.88 km in length.

 Current Name – Unnamed Road, New Name – SR62 Rockdale Road; *Location* – Travel approximately 6.98 km along SR65 Killara Road and turn right onto this road heading South – 1.8 km in length.

Authorised by Council resolution 449/2010, on Tuesday, 20th July 2010. P. MARSHALL, General Manager, Narrabri Shire Council, PO Box 261, Narrabri NSW 2390. [5485]

PARKES SHIRE COUNCIL

Roads Act 1993, Section 162.1

Naming of Public Roads

Hoopers Hill Road, Nock Road

NOTICE is hereby given that in accordance with section 162.1 of the Roads Act 1993, as amended, Parkes Shire Council has named the roads shown hereunder:

Hoopers Hill Road Unnamed road from Tullamore

town boundary in Haylock Street to

Main Road 354.

Nock Road Road off SH17 to Bleechmore Road.

No objections to the proposed names were received within the prescribed period of time. A. McCORMACK, General Manager, Parkes Shire Council, PO Box 337, Parkes NSW 2870. [5486]

SHELLHARBOUR CITY COUNCIL

Erratum

THE notification in *New South Wales Government Gazette* No. 90 of 13 July 2007, under the heading "Shellharbour City Council – Naming of Public Roads" the road names Pine Valley Way and Moonah Place were incorrect. They should have read Pine Valley Place and Moonah Way, this notice corrects that error. P. O'ROURKE, Acting General Manager, Shellharbour City Council, PO Box 155, Shellharbour City Centre NSW 2529.

UPPER LACHLAN SHIRE COUNCIL

Roads Act 1993

Order -Section 31

Fixing or varying levels of part of Murray Street, Collector adjacent to collector Creek in the upper Lachlan Shire Council area

THE Upper Lachlan Shire Council, by this Order under Section 31 of the Roads Act 1993, fixes or varies the levels of part of Murray Street, Collector adjacent to Collector Creek as shown on drawings held by Upper Lachlan Shire Council.

Dated 21 September 2010. J. K. BELL, General Manager, Upper Lachlan Shire Council, 44 Spring Street, Crookwell NSW 2583. (ULSC resolution 341/2010). [5488]

WYONG SHIRE COUNCIL

Erratum

THE following notice replaces the notice published in the *New South Wales Government Gazette* of 30 July 2010 No. 96, on page 3702, Folio 5379. The gazettal date remains 30 July, 2010.

WYONG SHIRE COUNCIL

Local Government Act 1993

Land Acquisition (Just Terms Compensation) Act 1991

Notice of Compulsory Acquisition of Land

WYONG SHIRE COUNCIL declares with the approval of Her Excellency the Governor that the easement described in the Schedule below is acquired by compulsory process in accordance with the provisions of the Land Acquisition (Just Terms Compensation) Act 1991 for drainage. Dated at Wyong, 23 July, 2010. MICHAEL WHITTAKER, General Manager, Wyong Shire Council, PO Box 20, Wyong NSW 2259.

SCHEDULE

An easement in gross to drain water 3 and 8 wide and variable width affecting the part(s) of the land within described shown in DP 1014170 therein designated "Easement to drain water 8 wide" and in DP 877668 and therein designated "Easement to drain water 3 wide, 8 wide and variable" and upon the terms provided in Schedule 4A of the Conveyancing Act 1919 affecting Lot 8 DP 1014170, Lot 9 DP 1014170 and Lot 4 DP 877668.

YOUNG SHIRE COUNCIL

Local Government Act 1993, Section 713

Sale of Land for Unpaid Rates and Charges

NOTICE is hereby given to the persons named hereunder that Young Shire Council has resolved, in pursuance of section 713 of the Local Government Act 1993, to sell the land described hereunder of which the persons named appear to be the owners or in which they appear to have an interest, and on which the amount of rates and charges stated in each case as at 30 June 2010, is due:

Owners or persons having an interest in the land	Description of Land	Amount of rates (including extra charges) overdue for more than five (5) years	Amount of all other rates (including extra charges) due and in arrears	Total
(a)	(b)	(c)	(d)	(e)
Victor Vadim MIHAILOFF	Lot 1, DP 323251, 16 Trengove Road, Koorawatha	\$247.18	\$2,282.85	\$2,530.03
Graham John DELBOUX	Lot 5, DP 10992, 12 Crowther Street, Koorawatha	\$2,040.01	\$3,395.10	\$5,435.11
William John OAKES	Lot 1, Sec 26, DP 758734; Lot 2, DP 1135837, 2268 Murringo Road, Murringo	\$1,142.28	\$2,640.73	\$3,783.01
Henry Herbert HARROLD	Lot 59, DP 1126327, 3824 Milvale Road, Milvale	\$1,050.81	\$2,607.81	\$3,658.62
Geoffrey John DUNN; Susan Anne DUNN	Lot 4, Sec 2, DP 758162, 4044 Bribbaree Road, Bribbaree	\$813.88	\$2,360.44	\$3,174.32
Michael PARADISIS	Lot 3, Sec 5, DP 758162, 64 Weedallion Street, Bribbaree	\$952.66	\$2,579.02	\$3,531.68
Gunther Henry Frederick MANNIGAL	Lots 1-2, Sec 9, DP 758162, 26 Railway Street, Bribbaree	\$333.16	\$2,795.96	\$3,129.12
Debbie Anne PORTER	Lots 3-4, Sec 9, DP 758162, 20 Railway Street, Bribbaree	\$333.16	\$2,320.47	\$2,653.63

Owners or persons having an interest in the land	Description of Land	Amount of rates (including extra charges) overdue for more than five (5) years	Amount of all other rates (including extra charges) due and in arrears	Total
(a)	<i>(b)</i>	(c)	<i>(d)</i>	<i>(e)</i>
Matthew ARMSTRONG	Lot 3, Sec 33, DP 758698, 20 Hercules Street, Monteagle	\$187.14	\$2,264.25	\$2,451.39
Stephen John FISHER; Narelle Frances FISHER	Lot 3, DP 244420, Pitstone Road, Young	\$4,923.55	\$3,616.13	\$8,539.68
Loris JOHNSTON; 9559698 Mortgage to Hocana Pty Limited; The Official Trustee in Bankruptcy	Lot 2, DP 588032, 80 Campbell Street, Young		\$7,137.46	\$7,137.46
Thomas Henry COOKE	Lot 7, DP6214, McLerie Street, Young	\$4,081.43	\$7,019.81	\$11,101.24
Robert Victor COCKBURN	Lot 9, DP206025, Milong Street, Young	\$4,081.43	\$7,019.81	\$11,101.24
Guy Patrick POWDERLY; Robert Mark POWDERLY	Lot 14, DP32161, 28 Templemore Street, Young	\$2,900.74	\$9,458.59	\$12,359.33
PUBLIC TRUSTEE; Mervyn Ray REISINGER; Mary Ann REISINGER	Lots 162, 348, 2034, 2036, DP 754611, 4701 Olympic Highway South, Young	\$671.34	\$8,920.79	\$9,592.13

In default of payment to the Council of the amount stated in Column (e) above and any other rates (including extra charges) becoming due and payable after publication of this notice or an arrangement satisfactory to the Council for payment of all such rates being entered into by the rateable person before the time fixed for the sale, the said land will be offered for sale by public auction at the Town Hall, Boorowa Street, Young on Friday 25 February 2011 commencing at 10.00 a.m. Peter VLATKO, General Manager, Young Shire Council, Town Hall, Boorowa Street (Locked Bag 5), Young NSW 2594.

OTHER NOTICES

INTEGRAL ENERGY AUSTRALIA

Erratum

IN *New South Wales Government Gazette* of 5 March 2010, No. 36, page 1214, Advertisement No. 5130, a typographical error occurred in regards to the descriptions in Schedule 1 and 2 of the Notice of Compulsory Acquisition of Easement.

The correct descriptions for Schedule 1 and 2 are:

SCHEDULE 1

Easement for underground cables as set out in Memorandum No. 9262885 filed at Land and Property Information (NSW). For the purpose of this notice, in Memorandum No. 9262885 "lot burdened" means Lot 7042, DP 1059894 and Lot 7003, DP 1059895.

SCHEDULE 2

All that piece or parcel of land at Ulladulla, in the Local Government Area of Shoalhaven, Parish of Ulladulla and County of St Vincent, being:

- the site of the proposed easement for underground cables 1 wide designated (B) in DP 1115491 affecting Lot 7042, DP 1059894; and
- the site of the proposed easement for underground cables 2 wide designated (C) in DP 1115491 affecting Lot 7003, DP 1059895.

This erratum now amends that error and confirms the date of gazettal being that of the original date of gazettal of the Notice. [5491]

Authorised to be printed DENIS H. HELM, Government Printer.

ISSN 0155-6320