

# Government Gazette

OF THE STATE OF NEW SOUTH WALES

Number 79 Friday, 5 August 2011

Published under authority by Government Advertising

## **LEGISLATION**

# Online notification of the making of statutory instruments

Week beginning 25 July 2011

THE following instruments were officially notified on the NSW legislation website (www.legislation.nsw.gov.au) on the dates indicated:

## Regulations and other statutory instruments

Administrative Decisions Tribunal Amendment (Fees) Regulation 2011 (2011-376) — published LW 29 July 2011

Births, Deaths and Marriages Registration Amendment (Fees) Regulation 2011 (2011-377) — published LW 29 July 2011

Civil Procedure Amendment (Fees) Regulation 2011 (2011-378) — published LW 29 July 2011 Criminal Procedure Amendment (Fees) Regulation 2011 (2011-379) — published LW 29 July 2011 Dust Diseases Tribunal Amendment (Fees) Regulation 2011 (2011-380) — published LW 29 July 2011 Local Government (General) Amendment (Electoral Commissioner) Regulation 2011 (2011-391) — published LW 29 July 2011

Public Finance and Audit Amendment Regulation 2011 (2011-381) — published LW 29 July 2011 Public Health Amendment (Hendra Virus Infection) Regulation 2011 (2011-382) — published LW 29 July 2011

Relationships Register Amendment (Fees) Regulation 2011 (2011-383) — published LW 29 July 2011 Succession Amendment (Will Deposit Fee) Regulation 2011 (2011-384) — published LW 29 July 2011

## **Environmental Planning Instruments**

Byron Local Environmental Plan 1988 (Amendment No 143) (2011-386) — published LW 29 July 2011 Byron Local Environmental Plan 1988 (Amendment No 145) (2011-387) — published LW 29 July 2011 Byron Local Environmental Plan 1988 (Amendment No 146) (2011-388) — published LW 29 July 2011 Kyogle Local Environmental Plan No 18 (2011-389) — published LW 29 July 2011

State Environmental Planning Policy (Repeal of Site Compatibility Provisions) 2011 (2011-385) — published LW 29 July 2011

Wollongong Local Environmental Plan 2009 (Amendment No 7) (2011-390) — published LW 29 July 2011

## **OFFICIAL NOTICES**

## **Appointments**

#### **FAIR TRADING ACT 1987**

Fair Trading Advisory Council Appointment of Chairperson and Members

PURSUANT to section 25B of the Fair Trading Act 1987 and Schedule 4A thereto, I hereby appoint the following members to the Fair Trading Advisory Council:

- Ms Elizabeth CROUCH (Chairperson);
- Ms Pamela MORGAN:
- Ms Penny LE COUTEUR;
- Ms Vicki GERAGHTY;
- Ms Margaret HOLE;
- Mr Abdul NAHI;
- Professor Gail PEARSON;
- Mr John POSPISIL;
- Ms Marisa MASTROIANNI;
- Mr James McCALL;
- · Mr Stuart WESTGARTH; and
- Ms Lianne RICHARDS.

This appointment is made for a period commencing on this day and concluding on 31 December 2011.

Dated this 2<sup>nd</sup> day of August 2011.

ANTHONY ROBERTS, M.P., Minister for Fair Trading

#### **FAIR TRADING ACT 1987**

Property Services Advisory Council Appointment of Chairperson and Members

PURSUANT to section 25H of the Fair Trading Act 1987 and Schedule 4A thereto, I hereby appoint the following members to the Property Services Advisory Council:

- Ms Pamela MORGAN (Chairperson);
- Ms Susanne GERVAY:
- Mr Damien HENNESSY;
- Ms Maria LINDERS;
- Mr Phillip LYONS;
- Mr Chris MARTIN;
- Mr Donald WRIGHT;
- · Ms Judith MAHER;
- Mr Timothy McKIBBIN;
- Mr Michael RAYMOND;
- · Mr Dennis BLUTH; and
- Ms Pauline CURRAEY.

This appointment is made for a period commencing on this day and concluding on 31 December 2011.

Dated this 2nd day of August 2011.

ANTHONY ROBERTS, M.P., Minister for Fair Trading

#### FAIR TRADING ACT 1987

Motor Vehicle Industry Advisory Council Appointment of Chairperson and Members

Pursuant to section 25E of the Fair Trading Act 1987 and Schedule 4A thereto, I hereby appoint the following members to the Motor Vehicle Industry Advisory Council:

- Mr James McCALL (Chairperson);
- Ms Gae PINCUS:
- Mr Ronald BOWDEN;
- Mr Grahame McCRAW;
- Mr Robert McDONALD;
- Mr Peter BLANSHARD;
- Mr Jack HALEY:
- Mr Peter GOUDIE; and
- Mr Graham SMITH.

This appointment is made for a period commencing on this day and concluding on 31 December 2011.

Dated this  $2^{nd}$  day of August 2011.

ANTHONY ROBERTS, M.P., Minister for Fair Trading

## **FAIR TRADING ACT 1987**

Retirement Villages Advisory Council Appointment of Chairperson and Members

PURSUANT to section 25K of the Fair Trading Act 1987 and Schedule 4A thereto, I hereby appoint the following members to the Retirement Villages Advisory Council:

- Ms Marisa MASTROIANNI (Chairperson);
- Mr Malcolm McKENZIE;
- Mr Tom GALLETTA;
- Mr Lawrence BOWER;
- Mr Malcolm GLEDHILL;
- Mr Paul SADLER;
- Ms Lynne WILKINS;
- Mr Raymond HARRIS; and
- Mr John COOPER.

This appointment is made for a period commencing on this day and concluding on 31 December 2011.

Dated this 2nd day of August 2011.

ANTHONY ROBERTS, M.P., Minister for Fair Trading

## **HOME BUILDING ACT 1989**

Home Building Advisory Council Appointment of Chairperson and Members

PURSUANT to section 115B of the Home Building Act 1989 and Schedule 1 thereto, I hereby appoint the following members to the Home Building Advisory Council:

- Mr Gregory McCARTHY (Chairperson);
- Ms Penny LE COUTEUR (Deputy Chairperson);
- Mr Jacob MAMUTIL;
- Mr Robert LEACH;
- Mr Corey NUGENT;
- Mr William Peter MEREDITH;
- Mr David BARE;
- Mr Ronald BRACKEN;
- Mr Mark MOREY;
- Mr Colin HARRIS;
- Mr John WORTHINGTON;
- Mr John GARBUTT;
- Mr Guy McGRATH;
- Mr John SUTTON;
- Mr Peter HAACK;
- Dr John HUTCHESON;
- Mr Anthony CAHILL;
- Mr George VARDAS; and
- Mr Garry POOLE.

This appointment is made for a period commencing on this day and concluding on 31 December 2011.

Dated this 2nd day of August 2011.

ANTHONY ROBERTS, M.P., Minister for Fair Trading

## **RESIDENTIAL TENANCIES ACT 2010**

Rental Bond Board Appointment of Members

PURSUANT to section 178(1)(d) of the Residential Tenancies Act 2010, I hereby appoint the following members to the Rental Bond Board:

- Ms Charmaine JONES; and
- Ms Sandra June McGEE.

The appointment is made for a period commencing on this day and concluding on 30 June 2014.

Dated this 28th day of July 2011.

The Hon. ANTHONY ROBERTS, M.P., Minister for Fair Trading

# **Department of Planning**

## **ENVIRONMENTAL PLANNING AND ASSESSMENT ACT 1979**

#### **DECLARATION**

I, the Minister for Planning and Infrastructure, under Clause 276 of the Environmental Planning and Assessment Regulation 2000, declare those parts of the precincts referred to in the Schedule to be released for urban development.

Dated at Sydney, 19th July 2011.

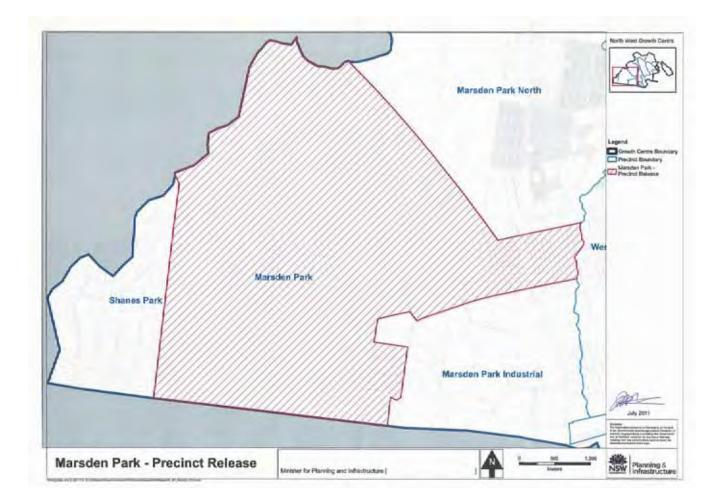
The Hon. BRAD HAZZARD, M.P., Minister for Planning and Infrastructure

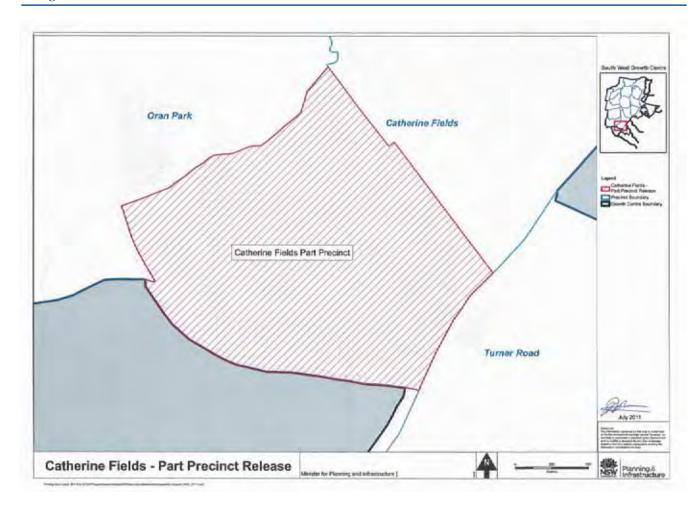
#### **SCHEDULE**

1. Those parts of the precincts of the North West and South West Growth Centres shown with red hatching on the maps held at the Department of Planning and Infrastructure and marked:

Marsden Park - Precinct Release

Catherine Fields - Part Precinct Release





## **Department of Primary Industries**

#### **COAL MINE HEALTH AND SAFETY ACT 2002**

# COAL MINE HEALTH AND SAFETY REGULATION 2006

Use of Electrical Plant in a Hazardous Zone, not of Gazetted type

Exemption Order No. 317584240001/3

I, ROBERT REGAN, Chief Inspector under the Coal Mine Health and Safety Act 2002 (the Chief Inspector), pursuant to Clause 201 of the Coal Mine Health and Safety Regulation 2006 (the Regulation), hereby make the following Order.

Dated this 3rd day of August 2011.

ROBERT REGAN, Chief Inspector, Trade and Investment, Regional Services and Infrastructure (under delegation from Director-General)

#### 1. Commencement and duration

This Order commences when it is signed by the Chief Inspector and has effect until 31 March 2012 inclusive.

#### 2. Exemption

- 2.1 Subject to the conditions in clause 3, operators of any underground coal mine are exempt, in respect of plant referred to in clause 2.2 and to the extent indicated by clause 2.3, from the requirements of clause 19(1) (c) of the Regulation (in relation to the requirement for the use of electrical plant only of a Gazetted type in a hazardous zone).
- 2.2 The exemption applies in respect of the following plant items:

MDA Ex d 1375 Macey 1100V 55A "A" series bolted coupler; and

MDA Ex d 1285 Macey 1100V 150 / 300 / 425A "B" series bolted coupler,

in accordance with the following plant drawings:

'A' Series Bolted Adaptor drawings:

55-10-AD Issue 2 4-08-07; 55-20-AD Issue 2 4-08-07;

'B' Series Bolted Adaptor drawings:

300-10-AD Issue 2 4-08-07; 300-20-AD Issue 2 4-08-07; and

Cooper Electrical Australia – Assembly Work Instruction 26-07-07 Rev 2

2.3 This exemption permits replacement of a (non-conductive) fibre washer with a copper washer to resolve a potential intermittent conduction path between the plug housing and the internal earth ring, but does not otherwise affect the standing of the approval covered by the applicable Gazetted type. No other alteration to the plant items is permitted.

## 3. Conditions

- 3.1 A copy of the drawings and work instruction, detailed in clause 2, and this exemption must be maintained in the plant verification dossier while there is any bolted coupler of a kind identified in that clause in service at the mine concerned.
- 3.2 Prior to washer replacement the circuit is to be deenergized.
- 3.3 Prior to re-energisation of the circuit, each replaced earth screw and washer arrangement is to be inspected for deficiencies in ingress protection (IP rating) into the coupler housing and continuity from coupling housing to earth circuit is to be verified.
- 3.4 A list is to be compiled and maintained of any bolted couplers of a kind identified in clause 2 that are in service at the mine and that have not been upgraded with copper washers.
- 3.5 A copy of this exemption shall be provided to the site check inspector for the mine.
- 3.6 A copy of this exemption and the list of non-modified bolted couplers shall be displayed on the Mine Notice Board for the duration of the exemption, while the non-modified bolted couplers are in service at the mine.

#### **COAL MINE HEALTH AND SAFETY ACT 2002**

Instrument of Appointment

I, BRAD MULLARD, Executive Director, Mineral Resources, Department of Trade and Investment, Regional Infrastructure and Services, pursuant to section 145(1)(d) of the Coal Mine Health and Safety Act 2002 (the Act), hereby appoint as an Investigator the person named in Column 1 of the Schedule below, subject to the limitation of functions specified in Column 2 of the Schedule opposite the person's name.

## **SCHEDULE**

| Column 1<br>Name of Person | Column 2 Limitation of Functions   |
|----------------------------|--|
| Phillip John ROWE.         | The person appointed is not to have any function under section 150 of the Act. |

Dated this 28th day of July 2011.

BRAD MULLARD, Executive Director, Mineral Resources,

Department of Trade and Investment, Regional Infrastructure and Services

(in exercise of the Minister's function under section 127(1)(d), delegated with authority to sub-delegate to the Director-General of the Department of Trade and Investment, Regional Infrastructure and Services, under section 182, and subdelegated under section 184(2))

## **COAL MINE HEALTH AND SAFETY ACT 2002**

#### Instrument of Appointment

I, BRAD MULLARD, Executive Director, Mineral Resources, Department of Trade and Investment, Regional Infrastructure and Services, pursuant to section 145(1)(d) of the Coal Mine Health and Safety Act 2002 (the Act), hereby appoint as an Investigator the person named in Column 1 of the Schedule below, subject to the limitation of functions specified in Column 2 of the Schedule opposite the person's name.

## **SCHEDULE**

| Column 1<br>Name of Person | Column 2 Limitation of Functions   |
|----------------------------|--|
| Jennie Lee STEWART.        | The person appointed is not to have any function under section 150 of the Act. |

Dated this 28th day of July 2011.

BRAD MULLARD,

Executive Director, Mineral Resources.

Department of Trade and Investment, Regional Infrastructure and Services

(in exercise of the Minister's function under section 127(1)(d), delegated with authority to sub-delegate to the Director-General of the Department of Trade and Investment, Regional Infrastructure and Services, under section 182, and subdelegated under section 184(2))

#### MINE HEALTH AND SAFETY ACT 2004

Instrument of Appointment

I, BRAD MULLARD, Executive Director, Mineral Resources, Department of Trade and Investment, Regional Infrastructure and Services, pursuant to section 127(1)(d) of the Mine Health and Safety Act 2004 (the Act), hereby appoint as an Investigator the person named in Column 1 of the Schedule below, subject to the limitation of functions specified in Column 2 of the Schedule opposite the person's name.

## **SCHEDULE**

| Column 1           | Column 2   |
|--------------------|--|
| Name of Person     | Limitation of Functions  |
| Phillip John ROWE. | The person appointed is not to have any function under section 131 of the Act. |

Dated this 28th day of July 2011.

BRAD MULLARD, Executive Director, Mineral Resources,

Department of Trade and Investment, Regional Infrastructure and Services

(in exercise of the Minister's function under section 127(1)(d), delegated with authority to sub-delegate to the Director-General of the Department of Trade and Investment, Regional Infrastructure and Services, under section 182, and subdelegated under section 184(2))

## MINE HEALTH AND SAFETY ACT 2004

Instrument of Appointment

I, BRAD MULLARD, Executive Director, Mineral Resources, Department of Trade and Investment, Regional Infrastructure and Services pursuant to section 127(1)(d) of the Mine Health and Safety Act 2004, hereby appoint as an Investigator the person named in Column 1 of the Schedule below, subject to the limitation of functions specified in Column 2 of the Schedule opposite the person's name.

#### **SCHEDULE**

| Column 1<br>Name of Person | Column 2 Limitation of Functions   |
|----------------------------|--|
| Jennie Lee STEWART.        | The person appointed is not to have any function under section 131 of the Act. |

Dated this 28th day of July 2011.

BRAD MULLARD, Executive Director, Mineral Resources,

Department of Trade and Investment, Regional Infrastructure and Services

(in exercise of the Minister's function under section 127(1)(d), delegated with authority to sub-delegate to the Director-General of the Department of Trade and Investment, Regional Infrastructure and Services, under section 182, and subdelegated under section 184(2))

## STOCK FOODS ACT 1940

Order

Authorisation of Inspector

I, MARK PATERSON, AO, Director General of the Department of Trade and Investment, Regional Infrastructure and Services, pursuant to section 20(1)(a) of the Stock Foods Act 1940 ("the Act"), authorise Michael Leslie THOMPSON to be an inspector for the purposes of the Act.

Dated this 28th day of July 2011.

MARK PATERSON, AO, Director General, Department of Trade and Investment and Regional Infrastructure and Services

#### MINERAL RESOURCES

NOTICE is given that the following applications have been received:

#### EXPLORATION LICENCE APPLICATIONS

(T11-0202)

No. 4316, PINNACLE GOLD PTY LTD (ACN 151 778 424), area of 100 units, for Group 1, dated 6 July 2011. (Armidale Mining Division).

(T11-0246)

No. 4339, PLATSEARCH NL (ACN 003 254 395), area of 100 units, for Group 1, dated 28 July 2011. (Cobar Mining Division).

#### (T11-0247)

No. 4340, THOMSON RESOURCES LTD (ACN 138 358 728), area of 100 units, for Group 1, dated 29 July 2011. (Broken Hill Mining Division).

#### (T11-0248)

No. 4341, P W ENGLISH AND ASSOCIATES PTY LTD (ACN 002 052 913), area of 6 units, for Group 1, dated 29 July 2011. (Inverell Mining Division).

CHRIS HARTCHER, M.P., Minister for Resources and Energy

NOTICE is given that the following application has been withdrawn:

## **EXPLORATION LICENCE APPLICATION**

(T10-0323)

No. 134, MACQUARIE ENERGY PTY LTD (ACN 113 972 473), County of Rous, Map Sheet (9540, 9541). Withdrawal took effect on 27 July 2011.

CHRIS HARTCHER, M.P., Minister for Resources and Energy

NOTICE is given that the following applications for renewal have been received:

#### (T07-5411)

Exploration Licence No. 3326, STRAITS (HILLGROVE) GOLD PTY LTD (ACN 102 660 506), area of 8 units. Application for renewal received 28 July 2011.

#### (T01-0109)

Exploration Licence No. 5880, RIMFIRE PACIFIC MINING NL (ACN 006 911 744), area of 2 units. Application for renewal received 29 July 2011.

#### (T02-0366)

Exploration Licence No. 6106, RIMFIRE PACIFIC MINING NL (ACN 006 911 744), area of 69 units. Application for renewal received 27 July 2011.

## (T03-0059)

Exploration Licence No. 6111, LFB RESOURCES NL (ACN 073 478 574), area of 13 units. Application for renewal received 29 July 2011.

## (T06-4162)

Exploration Licence No. 6844, RAPTOR MINERALS LIMITED (ACN 101 168 343), area of 100 units. Application for renewal received 27 July 2011.

## (T07-0145)

Exploration Licence No. 6850, THOMSON RESOURCES LTD (ACN 138 358 728), area of 50 units. Application for renewal received 27 July 2011.

#### (T07-0146)

Exploration Licence No. 6851, THOMSON RESOURCES LTD (ACN 138 358 728), area of 45 units. Application for renewal received 27 July 2011.

## (T06-7059)

Exploration Licence No. 6853, RAPTOR MINERALS LIMITED (ACN 101 168 343), area of 16 units. Application for renewal received 27 July 2011.

#### (07-0104)

Exploration Licence No. 6854, EMX EXPLORATION PTY LTD (ACN 139 612 427), area of 20 units. Application for renewal received 1 August 2011.

#### (T09-0024)

Exploration Licence No. 7372, PANGAEA MINERALS PTY LIMITED (ACN 120 631 316), area of 48 units. Application for renewal received 29 July 2011.

#### (T09-0027)

Exploration Licence No. 7373, PANGAEA MINERALS PTY LIMITED (ACN 120 631 316), area of 99 units. Application for renewal received 29 July 2011.

#### (T09-0036)

Exploration Licence No. 7378, ST BARBARA LIMITED (ACN 009 165 066), area of 39 units. Application for renewal received 29 July 2011.

#### (T09-0038)

Exploration Licence No. 7380, ST BARBARA LIMITED (ACN 009 165 066), area of 26 units. Application for renewal received 29 July 2011.

#### (T09-0100)

Exploration Licence No. 7393, ILUKA RESOURCES LIMITED (ACN 008 675 018), area of 299 units. Application for renewal received 27 July 2011.

#### (T09-0098)

Exploration Licence No. 7396, ILUKA RESOURCES LIMITED (ACN 008 675 018), area of 311 units. Application for renewal received 1 August 2011.

CHRIS HARTCHER, M.P., Minister for Resources and Energy

#### RENEWAL OF CERTAIN AUTHORITIES

NOTICE is given that the following authorities have been renewed:

#### (10-4923)

Exploration Licence No. 5764, PLATSEARCH NL (ACN 003 254 395) and EAGLEHAWK GEOLOGICAL CONSULTING PTY LTD (ACN 061 324 454), County of Yancowinna, Map Sheet (7134), area of 6 units, for a further term until 21 August 2012. Renewal effective on and from 1 August 2011.

#### (10-5598)

Exploration Licence No. 6292, GOLDEN CROSS OPERATIONS PTY LTD (ACN 050 212 827), County of Argyle, Map Sheet (8728), area of 26 units, for a further term until 12 November 2012. Renewal effective on and from 29 July 2011.

#### (T04-0059)

Exploration Licence No. 6376, FORGE RESOURCES LTD (ACN 139 886 187), County of Beresford, Map Sheet (8725, 8726), area of 24 units, for a further term until 9 February 2013. Renewal effective on and from 1 August 2011.

(T07-0516)

Exploration Licence No. 7103, AUSGOLD EXPLORATION PTY LTD (ACN 078 093 606), Counties of Tandora and Young, Map Sheet (7334, 7434, 7435), area of 124 units, for a further term until 11 March 2012. Renewal effective on and from 22 July 2011.

(T08-0248)

Exploration Licence No. 7319, SILVER CITY MINERALS LIMITED (ACN 130 933 309), Counties of Farnell, Mootwingee and Yancowinna, Map Sheet (7234), area of 87 units, for a further term until 27 February 2013. Renewal effective on and from 1 August 2011.

CHRIS HARTCHER, M.P., Minister for Resources and Energy

#### **LANDS**

## ARMIDALE CROWN LANDS OFFICE 108 Faulkner Street (PO Box 199A), Armidale NSW 2350 Phone: (02) 6770 3100 Fax (02) 6771 5348

# REVOCATION OF RESERVATION OF CROWN LAND

PURSUANT to section 90 of the Crown Lands Act 1989, the reservation of Crown Land specified in Column 1 of the Schedule hereunder, is revoked to the extent specified opposite thereto in Column 2 of the Schedule.

KATRINA HODGKINSON, M.P., Minister for Primary Industries

#### **SCHEDULE**

Column 1

Column 2

Land District: Inverell. Local Government Area: Guyra Shire Council. Locality: Parish Swinton, The part being Lot 199, DP No. 753678, Parish Swinton, County Hardinge, of an area of 734 square metres.

County Hardinge. Reserve No.: 753678. Public Purpose: Future public requirements. Notified: 29 June 2007. Lot 7314, DP No. 1163488,

Parish Swinton, County Hardinge.

Lot 420, DP No. 48732,

Parish Swinton, County Hardinge.

Lot 118, DP No. 753678,

Parish Swinton, County Hardinge.

Lot 132, DP No. 753678,

Parish Swinton, County Hardinge.

Lot 7307, DP No. 1156842,

Parish Swinton, County Hardinge.

Lot 165, DP No. 753678,

Parish Swinton, County Hardinge.

Lot 199, DP No. 753678,

Parish Swinton, County Hardinge.

Lot 7313, DP No. 1163564,

Parish Swinton, County Hardinge.

Lot 7312, DP No. 1163546,

Parish Swinton, County Hardinge.

Lot 7313, DP No. 1163546,

Parish Swinton, County Hardinge.

Lot 7305, DP No. 1163634,

Parish Swinton, County Hardinge.

Lot 7303, DP No. 1163624,

Parish Swinton, County Hardinge.

Lot 7304, DP No. 1163612,

Parish Swinton, County Hardinge.

Lot 7310, DP No. 1163577,

Parish Swinton, County Hardinge.

Lot 7311, DP No. 1163598,

Parish Swinton, County Hardinge.

Lot 7312, DP No. 1163598,

Parish Swinton, County Hardinge.

Lot 7315, DP No. 1163588,

Parish Swinton, County Hardinge.

Lot 52, DP No. 46373,

Parish Swinton, County Hardinge.

Lot 7308, DP No. 1156842,

Parish Swinton, County Hardinge.

Column 1

Column 2

Lot 7309, DP No. 1156842,

Parish Swinton, County Hardinge.

Lot 115, DP No. 753678,

Parish Swinton, County Hardinge.

Lot 196, DP No. 753678,

Parish Swinton, County Hardinge.

Lot 169, DP No. 239339,

Parish Swinton, County Hardinge.

Lot 60, DP No. 753678,

Parish Swinton, County Hardinge.

Lot 140, DP No. 753678,

Parish Swinton, County Hardinge.

Lot 153, DP No. 753678,

Parish Swinton, County Hardinge.

Lot 155, DP No. 753678,

Parish Swinton, County Hardinge.

Lot 158, DP No. 753678,

Parish Swinton, County Hardinge.

Lot 164, DP No. 753678,

Parish Swinton, County Hardinge.

Lot 409, DP No. 728627,

Parish Swinton, County Hardinge.

Lot 406, DP No. 728627,

Parish Swinton, County Hardinge.

Lot 172, DP No. 753678,

Parish Swinton, County Hardinge.

Lot 364, DP No. 722456,

Parish Swinton, County Hardinge.

Lot 200, DP No. 753678,

Parish Swinton, County Hardinge.

Lot 178, DP No. 753678,

Parish Swinton, County Hardinge.

Lot 136, DP No. 753678,

Parish Swinton, County Hardinge.

Lot 121, DP No. 753678,

Parish Swinton, County Hardinge.

Lot 326, DP No. 753678,

Parish Swinton, County Hardinge.

File No.: 08/4370.

Note: Sale to Mrs Marie Lute.

# ALTERATION OF CORPORATE NAME OF RESERVE TRUST

PURSUANT to section 92(3) of the Crown Lands Act 1989, the corporate name of the reserve trust specified in Schedule 1 hereunder, which is trustee of the reserve referred to in Schedule 2, is altered to the corporate name specified in Schedule 3.

KATRINA HODGKINSON, M.P., Minister for Primary Industries

SCHEDULE 1

Reserve (R89536) Reserve Trust.

## SCHEDULE 2

Reserve No.: 89536.

Public Purpose: Girl Guides. Notified: 22 August 1975. File No.: AE83 R 25.

#### **SCHEDULE 3**

Bendemeer Pre-School (R89536) Reserve Trust.

#### ORDER - AUTHORISATION OF ADDITIONAL **PURPOSE UNDER S121A**

PURSUANT to s121A of the Crown Lands Act 1989, I authorise by this Order, the purpose specified in Column 1 to be an additional purpose to the declared purpose of the reserves specified opposite thereto in Column 2 of the Schedule.

> KATRINA HODGKINSON, M.P., Minister for Primary Industries

## **SCHEDULE**

Column 1 Column 2

Reserve No.: 89536. Community purposes.

> Public Purpose: Girl Guides. Notified: 22 August 1975. File No.: AE83 R 25.

#### APPOINTMENT OF TRUST BOARD MEMBERS

PURSUANT to section 93 of the Crown Lands Act 1989, the persons whose names are specified in Column 1 of the Schedule hereunder, are appointed for the terms of office specified, as members of the trust board for the reserve trust specified opposite thereto in Column 2, which has been established and appointed as trustee of the reserve referred to opposite thereto in Column 3 of the Schedule.

> KATRINA HODGKINSON, M.P., Minister for Primary Industries

#### **SCHEDULE**

Column 1 Timothy DEW (new member).

Column 2 Hall Trust.

Column 3 Kingstown Public Reserve No.: 63708. Public Purpose: Public hall.

Notified: 30 December 1932. Reserve No.: 1001336. Public Purpose: Public recreation.

Notified: 19 June 1998. File No.: AE83 R 32.

#### Term of Office

For a term commencing 1 July 2011 and expiring 31 December 2015.

#### **DUBBO CROWN LANDS OFFICE**

45 Wingewarra Street (PO Box 1840), Dubbo NSW 2830 Phone: (02) 6883 3300 Fax: (02) 6884 2067

#### NOTIFICATION OF CLOSING OF ROADS

IN pursuance of the provisions of the Roads Act 1993, the roads hereunder specified are closed and the lands comprised therein are freed and discharged from any rights of the public or any other person to the same as highways.

KATRINA HODGKINSON, M.P., Minister for Primary Industries

#### Description

Local Government Area – Narromine; Land District – Dubbo

Lot 1, DP 1157926, Parish of Gundong, County of Narromine (not being land under the Real Property Act).

File No.: 10/06269.

Note: On closing, the title for Lot 1 shall vest in the State of New South Wales as Crown Land.

#### Description

Local Government Area and Land District of Dubbo
Lots 1 and 2, DP 1160350, Parish of Belmore, County of
Gordon (not being land under the Real Property Act).

File No.: 10/00308.

Note: On closing, the titles for Lots 1 and 2 shall vest in the State of New South Wales as Crown Land.

## Description

Local Government Area and Land District of Warren Lot 1, DP 1138998, Parish of Inglega, County of Gregory (not being land under the Real Property Act).

File No.: DB05 H 85.

Note: On closing, the title for Lot 1 shall vest in the State of New South Wales as Crown Land.

# REVOCATION OF RESERVATION OF CROWN LAND

PURSUANT to section 90 of the Crown Lands Act 1989, the reservation of Crown Land specified in Column 1 of the Schedule hereunder, is revoked to the extent specified opposite thereto in Column 2 of the Schedule.

KATRINA HODGKINSON, M.P., Minister for Primary Industries

#### **SCHEDULE**

Column 1 Column 2

Land District: Dubbo.

Local Government Area:
Dubbo City Council.
Locality: Burrabadine.

Reserve No.: 24018.

The whole being
Lot 7004, DP 1125568,
Parish Burrabadine,
County Narromine of an
area of 1.15 hectares.

Public Purpose: Roadway. Notified: 15 April 1896. File No.: DB04 H 243.

Note: Disposal to adjoining landholder.

#### DISSOLUTION OF RESERVE TRUST

PURSUANT to section 92 (3) of the Crown Lands Act 1989, the reserve trust specified in Column 1 of the Schedule hereunder, which was established in respect of the reserve specified opposite thereto in Column 2 of the Schedule is dissolved.

KATRINA HODGKINSON, M.P., Minister for Primary Industries

#### **SCHEDULE**

Column 1 Column 2

Leadville Water Supply
Trust.

Reserve No.: 97441.
Public Purpose: Water

supply.

Notified: 21 September 1984. File No.: DB89 R 77.

#### APPOINTMENT OF ADMINISTRATOR

Muller Park (D520045) Reserve Trust

PURSUANT to section 117, Crown Lands Act 1989, the person specified in Column 1 of the Schedule hereunder, is appointed to the position of administrator, for the term also specified below, of the reserve trust specified in Column 2 of the Schedule hereunder, which is trustee of the reserve referred to in Column 3 of the Schedule hereunder.

KATRINA HODGKINSON, M.P., Minister for Primary Industries

## **SCHEDULE**

Column 1 Column 2 Column 3

Michael KNEIPP. Muller Park Dedication No. Part D520045,

(D520045) which incorporates 2 tennis complexes within part Lot 1, DP 724304.

Public Purpose: Public recreation.

Notified: 21 May 1892.

For an indefinite term commencing this day.

Note: This notice hereby revokes all previous appointments of Administrators to manage the affairs of the reserve trust specified in Column 2 of the Schedule above.

## **GOULBURN OFFICE**

## 159 Auburn Street (PO Box 748), Goulburn NSW 2580 Phone: (02) 4824 3700 Fax: (02) 4822 4287

## NOTIFICATION OF CLOSING OF A ROAD

IN pursuance of the provisions of the Roads Act 1993, the road hereunder described is closed and the lands comprised therein cease to be public road and the rights of passage and access that previously existed in relation to the road is extinguished. Upon closing, title to the land, comprising the former public road, vests in the body specified in the Schedule hereunder.

KATRINA HODGKINSON, M.P., Minister for Primary Industries

Description

Parish – Colinton; County – Beresford; Land District – Cooma; L.G.A. – Cooma-Monaro Shire Council

Lot 1, DP 1165905 (not being land under the Real Property Act).

File No.: GB05 H 182:BA.

Schedule

On closing, the title for the land in Lot 1, DP 1165905 remains vested in the State of New South Wales as Crown Land.

## **GRAFTON OFFICE**

## 76 Victoria Street (PO Box 272), Grafton NSW 2460 Phone: (02) 6640 3400 Fax: (02) 6642 5375

#### **ROADS ACT 1993**

#### **ORDER**

Transfer of a Crown Road to a Council

IN pursuance of the provisions of section 151, Roads Act 1993, the Crown roads specified in Schedule 1 is hereby transferred to the Roads Authority specified in Schedule 2 hereunder, as from the date of publication of this notice and as from the date, the road specified in Schedule 1, ceases to be Crown road.

KATRINA HODGKINSON, M.P., Minister for Primary Industries

#### SCHEDULE 1

Parish – Ballina; County – Rous; Shire – Ballina Shire Council

Part of Scotia Avenue at Cumbalum; from its intersection with Josephine Street easterly to the south-eastern corner of Lot 282, DP 1141745.

Width to be Transferred: Whole width.

#### SCHEDULE 2

Roads Authority: Ballina Shire Council. Council's Reference: Doc 1730447, 1756445.

LPMA Reference: GF04 H 52.

## **GRIFFITH OFFICE**

## 2nd Floor, Griffith City Plaza,

120–130 Banna Avenue (PO Box 1030), Griffith NSW 2680 Phone: (02) 6960 3600 Fax: (02) 6962 5670

## NOTIFICATION OF CLOSING OF PUBLIC ROAD

IN pursuance of the provisions of the Roads Act 1993, the road hereunder described is closed and the land comprised therein ceases to be a public road and the rights of passage and access that previously existed in relation to the road are extinguished. Upon closing, title to the land, comprising the former public road, vests in the body specified in the Schedule hereunder.

KATRINA HODGKINSON, M.P., Minister for Primary Industries

Description

Parish – Bourke; County – Cooper; Land District – Narrandera; L.G.A. – Carrathool

Road Closed: Lot 1, DP 1156292.

File No.: 10/04509 (JF).

Schedule

On closing, title to the land comprised in Lot 1 remains vested in the Crown as Crown Land.

#### **ORDER**

#### Correction of Defective Instrument

IN pursuance of the provisions of the Roads Act 1993, section 257, the Instrument contained within *New South Wales Government Gazette* No. 78, dated 29 July 2011, Folio 5084, under the heading "GRIFFITH OFFICE, Notification of Closing of a Road", On closing, title to the land comprised in Lot 1 remains vested in the Crown as Crown Land" is deleted and replaced with "On closing, title to the land comprised in Lot 2 remains vested in the Crown as Crown Land".

File No.: 08/10920 (MR).

## **HAY OFFICE**

## 126 Lachlan Street (PO Box 182), Hay NSW 2711 Phone: (02) 6990 1800 Fax: (02) 6993 1135

## NOTIFICATION OF CLOSING OF PUBLIC ROAD

IN pursuance of the provisions of the Roads Act 1993, the road hereunder described is closed and the land comprised therein ceases to be a public road and the rights of passage and access that previously existed in relation to the road are extinguished. On road closure, title to the land comprising the former public road vests in the body specified in the Schedule hereunder.

KATRINA HODGKINSON, M.P., Minister for Primary Industries

Description

Land District of Lake Cargellico; L.G.A. - Bland

Lots 1-3 in DP 1149345, Parishes of Kikoira and Narriah, County of Dowling.

File Nos: 09/00704, 09/15604 and 09/01805.

Schedule

On closing, title for the land comprised in Lots 1-3, DP 1149345 remains vested in the State of New South Wales as Crown Land.

## **MAITLAND OFFICE**

Corner Newcastle Road and Banks Street (PO Box 6), East Maitland NSW 2323 Phone: (02) 4937 9300 Fax: (02) 4934 2252

(new member).

#### **ERRATUM**

IN the New South Wales Government Gazette of 23 November 1990, Folio 10194, under the heading "Assignment of Corporate Names to Reserve Trusts", in the Schedule for Maitland Lands Office, for "Reserve 78618" mentioned in Column "A", the reference to "Trust Manager" shown in Column "D" should have read Wyong Shire Council and not Gosford City Council.

KATRINA HODGKINSON, M.P., Minister for Primary Industries

#### APPOINTMENT OF TRUST BOARD MEMBERS

PURSUANT to section 93 of the Crown Lands Act 1989, the persons whose names are specified in Column 1 of the Schedule hereunder, are appointed for the terms of office specified, as members of the trust board for the reserve trust specified opposite thereto in Column 2, which has been established and appointed as trustee of the reserve referred to opposite thereto in Column 3 of the Schedule.

KATRINA HODGKINSON, M.P., Minister for Primary Industries

## **SCHEDULE**

Column 1 Column 3 Column 2 Phil ANOUETIL The Gosford Reserve No.: 69754. (new member). Horticultural Public Purpose: Viticulture. Institute (R69754) Notified: 20 December 1940. Peter **LAWRENCE** Reserve Trust. File No.: MD05 H 172. (new member). David HALLIDAY

#### Term of Office

For a term commencing the date of this notice and expiring 4 August 2016.

## **NOWRA OFFICE**

## 5 O'Keefe Avenue (PO Box 309), Nowra NSW 2541 Phone: (02) 4428 9100 Fax: (02) 4421 2172

# AUTHORISATION OF ADDITIONAL PURPOSE UNDER S121A

PURSUANT to section 121A of the Crown Lands Act 1989, I authorise by this Order, the purpose specified in Column 1 to be an additional purpose to the declared purpose of the reserve specified opposite thereto in Column 2 of the Schedule.

KATRINA HODGKINSON, M.P., Minister for Primary Industries

#### **SCHEDULE**

#### Description

Land District – Bega; L.G.A. – Bega Valley

Column 1 Column 2

Rural services. Reserve No.: 180074. Public Purpose: Public

recreation.
Location: Wyndham
Sportsground.
Parish: Wyndham.
County: Auckland.

Notified: 1st November 1996. File No.: NA96 R 27.

## NOTIFICATION OF CLOSING OF ROAD

IN pursuance of the provisions of the Roads Act 1993, the road hereunder described is closed and the land comprised therein ceases to be public road and the rights of passage and access that previously existed in relation to the road are extinguished. On road closing, title to the land comprising the former public road vests in the body specified in the Schedule hereunder.

KATRINA HODGKINSON, M.P., Minister for Primary Industries

## Description

Parish – Belmore; County – Georgiana; Land District – Crookwell; Local Government Area – Upper Lachlan Shire

Road Closed: Lot 1, DP 1167513 at Laggan.

File No.: GB07 H 396.

#### Schedule

On closing, the land within Lot 1, DP 1167513 remains vested in the State of New South Wales as Crown Land.

## **ORANGE OFFICE**

## 92 Kite Street (PO Box 2146), Orange NSW 2800

Phone: (02) 6391 4300 Fax: (02) 6362 3896

#### NOTIFICATION OF CLOSING OF PUBLIC ROAD

IN pursuance of the provisions of the Roads Act 1993, the road hereunder described is closed and the land comprised therein ceases to be a public road and the rights of passage and access that previously existed in relation to the road are extinguished. On road closing, title to the land comprising the former public road vests in the body specified in the Schedule hereunder.

## KATRINA HODGKINSON, M.P., Minister for Primary Industries

#### Description

Parish – Waldegrave and Beneree; County – Bathurst; Land District – Orange; L.G.A. – Cabonne and Orange

Road Closed: Lot 2 in Deposited Plan 1152172 and Lots 1-3 in Deposited Plan 1166213.

File No.: CL/00793.

#### Schedule

On closing, title to the land comprised in Lot 2, DP 1152172 and Lots 1-3, DP 1166213 remains vest in the Crown as Crown Land.

# ALTERATION OF CORPORATE NAME OF RESERVE TRUST

PURSUANT to section 92(3) of the Crown Lands Act 1989, the corporate name of the reserve trust specified in Schedule 1 hereunder, which is trustee of the reserve referred to in Schedule 2, is altered to the corporate name specified in Schedule 3.

KATRINA HODGKINSON, M.P., Minister for Primary Industries

#### SCHEDULE 1

Cowra Kindergarten (R91211) Reserve Trust.

## SCHEDULE 2

Reserve No. 91211.

Public Purpose: Kindergarten. Notified: 18 August 1978. File No.: OE81 R 125.

#### SCHEDULE 3

Cowra Early Childhood Services Co-Op Ltd Reserve Trust.

## SYDNEY METROPOLITAN OFFICE

Level 12, Macquarie Tower, 10 Valentine Avenue, Parramatta 2150 (PO Box 3935, Parramatta NSW 2124)
Phone: (02) 8836 5300 Fax: (02) 8836 5365

## APPOINTMENT OF TRUST BOARD MEMBERS

PURSUANT to section 93 of the Crown Lands Act 1989, the person whose names are specified in Column 1 of the Schedule hereunder, are appointed for the term of Office specified, as members of the trust Board for the reserve trust specified opposite thereto in Column 2, which has been established and appointed as trustee of the reserve referred to opposite thereto in Column 3 of the Schedule.

KATRINA HODGKINSON, M.P., Minister for Primary Industries

#### **SCHEDULE**

Column 1 Brendan John Column 2

Column 3
Reserve 1

FLYNN. Trust.

Mount St Joseph Reserve 100102 at Eagle Vale, notified for the purpose

of community purposes on

26 June 1987. File No.: MN84 R 130-002.

Term of Office

For a term commencing the date of this notice and terminating on 31 March 2014.

## **TAMWORTH OFFICE**

# 25-27 Fitzroy Street (PO Box 535), Tamworth NSW 2340 Phone: (02) 6764 5100 Fax: (02) 6766 3805

## NOTIFICATION OF CLOSING OF A ROAD

IN pursuance to the provisions of the Roads Act 1993, the road hereunder specified is closed and the land comprised therein ceases to be a public road and the rights of passage and access that previously existed in relation to the road are extinguished.

KATRINA HODGKINSON, M.P., Minister for Primary Industries

Description

Locality – Bundella; Land District – Gunnedah; L.G.A. – Liverpool Plains

Road Closed: Lot 1 in Deposited Plan 1155786, Parish Premer, County Pottinger.

File No.: 08/1168.

Note: On closing, title to the land comprised in Lot 1 will remain vested in the State of New South Wales as Crown Land.

Description

Locality – Tambar Springs; Land District – Gunnedah; L.G.A. – Gunnedah

Road Closed: Lot 1 in Deposited Plan 1155833, Parish Tambar, County Pottinger.

File No.: 08/1168.

Note: On closing, title to the land comprised in Lot 1 will remain vested in the State of New South Wales as Crown Land.

## TAREE OFFICE

# 98 Victoria Street (PO Box 440), Taree NSW 2430

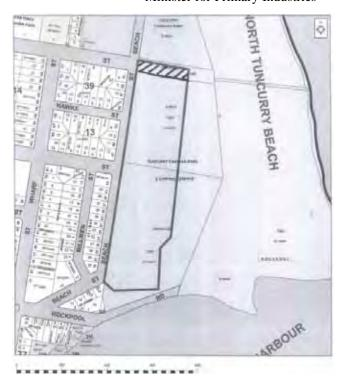
Phone: (02) 6591 3500 Fax: (02) 6552 2816

## **ERRATUM**

IN the notification appearing in the New South Wales Government Gazette No. 20 of 25 February 2011, Folio 1396 and 1392, under the heading 'Revocation of Appointment of a Reserve Trust' and 'Appointment of Reserve Trust as Trustee of a Reserve' for part Reserve No. 86531 being Tuncurry Caravan Park should be amended to exclude the area black hatched on the attached diagram.

File No.: 10/19709.

KATRINA HODGINKSON, M.P., Minister for Primary Industries



#### **ERRATUM**

IN the notification appearing in the *New South Wales Government Gazette* of 29 July 2011, Folio 5089, under the heading "PROPOSED DEDICATION OF CROWN LAND FOR A PUBLIC PURPOSE" the Minister's sign-off should have read KATRINA HODGKINSON, M.P. instead of as shown in that notice.

KATRINA HODGKINSON, M.P., Minister for Primary Industries

## WAGGA WAGGA OFFICE

Corner Johnston and Tarcutta Streets (PO Box 60), Wagga Wagga NSW 2650 Phone: (02) 6937 2700 Fax: (02) 6921 1851

#### NOTIFICATION OF CLOSING OF A ROAD

IN pursuance of the provisions of the Roads Act 1993, the road hereunder described is closed, and the land comprised therein ceases to be a public road and the rights of passage and access that previously existed in relation to the road are extinguished. On road closing, title to the land comprising the former public road vests in the body specified in the schedule hereunder

KATRINA HODGKINSON, M.P., Minister for Primary Industries

## Description

Parish – Bundawarrah; County – Bland; Land District – Temora; L.G.A. – Temora

Lots 1 and 2 in DP 1163913 at Temora.

File No.: WA06 H 216.

#### Schedule

On closing, the land within Lots 1 and 2 in DP 1163913 remains vested in the State of New South Wales as Crown Land.

# REVOCATION OF RESERVATION OF CROWN LAND

PURSUANT to section 90 of the Crown Lands Act 1989, the reservation of Crown Land specified in Column 1 of the Schedule hereunder, is revoked to the extent specified opposite thereto in Column 2 of the Schedule.

KATRINA HODGKINSON, M.P., Minister for Primary Industries

#### **SCHEDULE**

Column 1 Column 2

Land District: Albury.

L.G.A.: Greater Hume Shire.

Locality: Gerogery.

County Goulburn, of an area

Reserve No.: 1030508. of 1.656 hectares.

Public Purpose: Environmental protection and public recreation. Notified: 19 November 2010.

File No.: 09/10631.

#### WESTERN REGION OFFICE

## 45 Wingewarra Street (PO Box 1840), Dubbo NSW 2830

Phone: (02) 6883 5400 Fax: (02) 6884 2067

#### GRANTING OF A WESTERN LANDS LEASE

IT is hereby notified that under the provisions of section 28A of the Western Lands Act 1901, the Western Lands Leases of the lands specified in the following Schedule have been granted to the undermentioned persons.

The leases are subject to the provisions of the Western Lands Act 1901 and the Regulations thereunder.

The land is to be used only for the purpose of Residence.

Initial rent will be \$100.00 per annum and re-assessed thereafter annually on 1st April of each year.

The Conditions and Reservations annexed to such leases are those Conditions published in the *New South Wales Government Gazette* of 20 March 2009, Folios 1416-1418.

All amounts due and payable to the Crown *must* be paid to the Department of Primary Industries, Crown Lands by the due date.

KATRINA HODGKINSON, M.P., Minister for Primary Industries

#### **SCHEDULE**

Administrative District - Walgett North; Shire - Walgett; Parish - Wallangulla/Mebea; County - Finch

| WLL No.   | Nama of Lassaa | File No. | Folio A    | Folio Area<br>Identifier (m2) | Term o        | f Lease       |
|-----------|----------------|----------|------------|-------------------------------|---------------|---------------|
| WLL NO.   | Name of Lessee | rue no.  | Identifier |                               | From          | То            |
| WLL 16341 | Ostoja GLUVIC  | 09/08639 | 22/1065215 | 2498                          | 2 August 2011 | 1 August 2031 |

# ALTERATION OF PURPOSE/CONDITIONS OF A WESTERN LANDS LEASE

IT is hereby notified that in pursuance of the provisions of section 18J, Western Lands Act 1901, the purpose and conditions of the undermentioned Western Lands Lease have been altered as shown.

## KATRINA HODGKINSON, M.P., Minister for Primary Industries

Administrative District – Broken Hill; Shire – Unincorporated Area; Parish of West Wend; County of Menindee; Parish of Enmore; County of Menindee; Parish of Rantyga; County of Menindee

The purpose/conditions of Western Lands Leases 2148 and 4304, being the land contained within Folio Identifiers 267/760958 and 2128/764014 respectively have been altered from "Grazing" to "Grazing and Farm Tourism" effective from 2 August 2011.

As a consequence of the alteration of purpose and conditions rent will be assessed annually in line with the Western Lands Act 1901 and Regulations.

# SPECIAL CONDITIONS ANNEXED TO WESTERN LAND LEASES 2148 AND 4304

- (1) (a) Before using the lease area for farm tourism the lessee shall take steps in the manner provided for in paragraph (c) to identify any aboriginal sites or relics located on that part of the lease area to be used for farm tourism
  - (b) Where the existence and location of any aboriginal site or relic is identified as a result of action taken under this condition or the existence of location of

such a site or relic is otherwise within the knowledge of the lessee, the lessee shall ensure by taking such precautions as may be necessary that the site or relic is not interfered with, damaged, destroyed or defaced.

- (c) The lessee shall consult with the Local Aboriginal Land Council with a view to identifying and locating any aboriginal site or relics on the lease area.
- (d) The lessee shall be familiar with the provisions of the National Parks and Wildlife Act 1974 relating to the protection of, interference with or the damaging or destruction of aboriginal sites or relics.
- (e) If an aboriginal site is discovered the lessee should contact: The Manager, Cultural Heritage Unit, NSW Office of Environment and Heritage, 58-62 Wingewarra St, Dubbo NSW 2830 (Phone: 02 6883 5324).
- (2) The lessee shall not in using the subject land for farm tourism, observe, or allow any other person to observe, activities or cultural works of Aboriginal peoples or Torres Strait Islanders.
- (3) (a) The lessee shall not use any vehicle for the purpose of "farm tourism" (and shall take all reasonable steps to prevent any other person from using any vehicle for the purpose of "farm tourism") on any part of the lease identified under the provisions of the Soil Conservation Act 1938 as protected land or as being environmentally sensitive.
  - (b) The lessee shall ensure that any access tracks must be arranged in such a manner as to minimise the disturbance of any land surface.

- (4) The lessee shall not destroy populations of any endangered or threatened species, damage the critical habitat of endangered species, populations and ecological communities or damage the habitat of any threatened species, populations or ecological communities scheduled in the Threatened Species Conservation Act 1995 on any part of the lease whilst using the land for the purpose of farm tourism and shall prevent any other person from doing the same.
- (5) The lessee shall ensure that any European heritage sites, artefacts, buildings or other areas of significance will not be damaged, destroyed or defaced by either the lessee or other persons present on the leased land.
- (6) The lessee shall ensure that any fuel management and/ or fire trail access should be undertaken in accordance with fire mitigation measures to the satisfaction of the NSW Rural Fire Service.
- (7) The lessee shall undertake any appropriate measures, at his/her own expense as ordered by the Commissioner to rehabilitate any degraded or disturbed areas.
- (8) The lessee shall ensure that all traffic is contained to the designated tracks in order to reduce the impact on soil and vegetation including potential wind and water erosion on those tracks, erect or permit any person to erect any buildings or extend any existing buildings on the land leased except to the satisfaction of the Commissioner.

#### WITHDRAWAL OF LANDS FROM WESTERN LANDS LEASES

PURSUANT to section 35Q of the Western Lands Act 1901, the lands described in Column 1 of the Schedule hereunder, are withdrawn from the leases described in Column 2 of the Schedule for the purpose of being dedicated as public roads.

KATRINA HODGINSON, M.P., Minister for Primary Industries

## **SCHEDULE**

## Descriptions

Counties - Culgoa and Gunderbooka; Administrative District - Bourke; Shire - Bourke

| Column 1<br>Land Withdrawn From<br>Lease (Lot/DP) | Column 2<br>Lease Affected by<br>Withdrawal | Column 3<br>Title affected | Column 4<br>Area Withdrawn from<br>Lease (ha) | Column 5<br>Lease Area Following<br>Withdrawal (ha) |
|---|---|----------------------------|---|---|
| 11/1164216  | 455   | 6214/769066                | 19.69   | 1983  |
| 12/1164216  | 2842  | 908/762119                 | 44.35   | 7606  |
| 13/1164216<br>30/1164216<br>31/1164216            | 6997  | 3803/766216                | 180.6   | 19700   |
| 14/1164216  | 121   | 5901/768792                | 34.15   | 4073  |
| 16/1164216<br>17/1164216<br>28/1164216            | 452   | 2/790310                   | 167.9   | 12642   |
| 18/1164216<br>35/1164216                          | 338   | 5910/768801                | 65.21   | 4104  |
| 19/1164216  | 962   | 5912/768803                | 65.88   | 4010  |
| 20/1164216  | 4505  | 2329/764293                | 3776m2  | 3319  |
| 21/1164216  | 4514  | 2328/764292                | 18.3  | 2384  |
| 22/1164216<br>29/1164216                          | 4717  | 2327/764291                | 153.2   | 15193   |
| 24/1164216  | 5572  | 3323/765579                | 19.94   | 3794  |
| 27/1164216  | 3592  | 1332/762938                | 38.69   | 11059   |
| 32/1164216  | 3650  | 4400/767265                | 148.6   | 19683   |
| 33/1164216  | 3649  | 4399/767264                | 16.99   | 22478   |
| 34/1164216  | 205   | 5902/768793                | 39.43   | 4064  |

File No.:11/02255.

## **RURAL LANDS PROTECTION ACT 1998**

I, KATRINA HODGINSON, M.P., being the Minister administering the Crown Lands Act 1989, do hereby order that pursuant to section 129 of the Rural Lands Protection Act 1998, the establishment of the stock watering place (SWP) specified in Column 1 of the Schedule hereunder, is revoked to the extent specified opposite thereto in Column 2 of the Schedule.

> KATRINA HODGINSON, M.P., Minister for Primary Industries

#### **SCHEDULE**

Column 1 Column 2

Stock Watering Place No. 223. That part within Lot 8, DP Gazette: 17 October 1893. Locality: Enngonia.

1164216 for an area of 8.216 hectares.

Administrative District: Bourke.

Parish: Enngonia. County: Culgoa. File No.: 11/02255.

## REVOCATION OF RESERVATION OF CROWN **LAND**

PURSUANT to section 90 of the Crown Lands Act 1989, the reservation of Crown Land specified in Column 1 of the Schedule hereunder, is revoked to the extent specified opposite thereto in Column 2 of the Schedule.

> KATRINA HODGINSON, M.P., Minister for Primary Industries

## **SCHEDULE**

Column 1 Column 2

Reserve No.: 18894. That part within Lot 10, DP Purpose: Temporary common. 1164216 for an area of 11.92 hectares.

Notified: 28 October 1893. Locality: Enngonia.

Parish: Enngonia. County: Culgoa. File No.: WL86 R 28.

#### DEDICATION OF CROWN LAND AS PUBLIC ROAD

PURSUANT to section 12 of the Roads Act 1993, the Crown Land described hereunder is, from the date of publication of this notice, dedicated as public road. The public road hereby dedicated is declared not to be Crown road within the meaning of the Roads Act 1993.

> KATRINA HODGKINSON, M.P., Minister for Primary Industries

#### **Descriptions**

Counties – Culgoa and Gunderbooka; Administrative District - Bourke; Shire - Bourke

Lot 1, DP 1164216; Lot 3, DP 1164216; Lot 5, DP 1164216; Lot 7, DP 1164216; Lot 8, DP 1164216; Lot 9, DP 1164216; Lot 10, DP 1164216; Lot 11, DP 1164216; Lot 12, DP 1164216; Lot 13, DP 1164216; Lot 14, DP 1164216; Lot 16, DP 1164216; Lot 17, DP 1164216; Lot 18, DP 1164216; Lot 19, DP 1164216; Lot 20, DP 1164216; Lot 21, DP 1164216; Lot 22, DP 1164216; Lot 24, DP 1164216; Lot 27, DP 1164216; Lot 28, DP 1164216; Lot 29, DP 1164216; Lot 30, DP 1164216; Lot 31, DP 1164216; Lot 32, DP 1164216; Lot 33, DP 1164216; Lot 34, DP 1164216 and Lot 35, DP 1164216.

Note: Affected parts of Crown Reserves 1013795, 38867, 18713, 19267 and 90 are hereby revoked.

File No.: 11/02255.

## WATER

#### WATER ACT 1912

AN application for a licence under section 10 of Part 2 of the Water Act 1912, as amended, has been received as follows:

Robert John WEEKES and Patricia WEEKES for 3 bywash dams and a 150 millimeter pump on an unnamed watercourse being Lots 1 and 3, DP 881897, Parish of Bateman, County of St. Vincent, for the conservation of water and water supply for commercial use (accommodation) and irrigation (golf course) (replacement licence – replacing 10SL056027 due to a change of purpose – no increase in entitlement or irrigation area – exempt from the 2007 South Coast Rivers embargo) (Reference: 10SL057141) (GA1822146).

Any inquiries should be directed to (02) 4429 4442.

Written objections, from any local occupier or statutory authority, specifying grounds and how their interests are affected, must be lodged with the NSW Office of Water, PO Box 309, Nowra NSW 2541, within 28 days of the date of this publication.

WAYNE RYAN, Licensing Officer

## WATER ACT 1912

AN application for a licence under section 10 of Part 2 of the Water Act 1912, as amended, has been received as follows:

Noel Ian CROWE for a pump on the Wingecarribee River on Lot 4, section 10, DP 758098, Parish of Berrima, County of Camden, for the irrigation of 2.0 hectares (nursery plants) (replacement licence – replacing 10SL008740 due to amendment of pump location – no increase in annual water entitlement – not subject to the 2003 amended Hawkesbury/Nepean Embargo) (Reference:10SL057041) (GA1822149).

Any inquiries should be directed to (02) 8838 7531.

Written objections, from any local occupier or statutory authority, specifying grounds and how their interests are affected, must be lodged with the NSW Office of Water, PO Box 3720, Parramatta NSW 2124, within 28 days of the date of this publication.

WAYNE CONNERS, Senior Licensing Officer

## **Roads and Traffic Authority**

## **ROAD TRANSPORT (GENERAL) ACT 2005**

Notice under Clause 20 of the Road Transport (Mass, Loading and Access) Regulation 2005

TAMWORTH REGIONAL COUNCIL, in pursuance of Division 4 of Part 2 of the Road Transport (Mass, Loading, Access) Regulation 2005, by this Notice, specify the routes and areas on or in which 25 metre B-Doubles may be used subject to any requirements or conditions set out in the Schedule.

Dated: 15 July 2011.

PAUL BENNETT, General Manager, Tamworth Regional Council (by delegation from the Minister for Roads)

#### **SCHEDULE**

#### 1. Citation

This Notice may be cited as Tamworth Regional Council 25 Metre B-Double Route Notice No. 2/2011.

#### 2. Commencement

This Notice takes effect on date of gazettal

#### 3. Effect

This Notice remains in force until 1 September 2015 unless it is amended or repealed earlier.

#### 4. Application

This Notice applies to those 25 metre B-Double vehicles which comply with Schedule 1 of the Road Transport (Mass, Loading and Access) Regulation 2005 and Schedule 2 of the Road Transport (Vehicle Registration) Regulation 2007.

| Туре | Road Name                  | Starting Point    | Finishing Point |
|------|----------------------------|-------------------|-----------------|
| 25.  | Ponda Rosa Road, Tamworth. | Armstrong Street. | Goddard Lane.   |

## **ROAD TRANSPORT (GENERAL) ACT 2005**

Notice under Clause 20 of the Road Transport (Mass, Loading and Access) Regulation 2005

COUNCIL OF THE CITY OF SYDNEY, in pursuance of Division 4 of Part 2 of the Road Transport (Mass, Loading, Access) Regulation 2005, by this Notice, specify the routes and areas on or in which 25 metre B-Doubles may be used subject to any requirements or conditions set out in the Schedule.

Dated: 28 July 2011.

MONICA BARONE, General Manager, Council of the City of Sydney (by delegation from the Minister for Roads)

#### **SCHEDULE**

#### 1. Citation

This Notice may be cited as Council of the City of Sydney 25 Metre B-Double Route Notice No. 01/2011.

#### 2. Commencement

This Notice takes effect on the date of gazettal.

## 3. Effect

This Notice remains in force until 1 September 2015 unless it is amended or repealed earlier.

#### 4. Application

This Notice applies to those 25 metre B-Double vehicles which comply with Schedule 1 of the Road Transport (Mass, Loading and Access) Regulation 2005 and Schedule 2 of the Road Transport (Vehicle Registration) Regulation 2007.

| Туре | Road Name                | Starting Point              | Finishing Point                    | Conditions                                   |
|------|--------------------------|-----------------------------|------------------------------------|--|
| 25.  | O'Dea Avenue, Waterloo.  | Dowling Street, Waterloo.   | 56 O'Dea Avenue.                   | Left turn only into O'Dea Avenue.            |
| 25.  | Bourke Road, Alexandria. | Collins Street, Alexandria. | Public Weighbridge,<br>Perry Park. | Access only between 10:00am-3.00pm, Mon-Fri. |

## **ROAD TRANSPORT (GENERAL) ACT 2005**

Notice under Clause 20 of the Road Transport (Mass, Loading and Access) Regulation 2005

AUBURN CITY COUNCIL, in pursuance of Division 4 of Part 2 of the Road Transport (Mass, Loading, Access) Regulation 2005, by this Notice, specify the routes and areas on or in which 25 Metre B-Doubles, may be used subject to any requirements or conditions set out in the Schedule.

Dated: 28 July 2011.

JOHN BURGESS, General Manager, Auburn City Council (by delegation from the Minister for Roads)

#### **SCHEDULE**

#### 1. Citation

This Notice may be cited as the Auburn City Council 25 Metre B-Double Notice No. 02/2011.

#### 2. Commencement

This Notice takes effect on the date of gazettal.

## 3. Effect

This trial Notice remains in force until 1 September 2015 unless it is amended or repealed earlier.

#### 4. Application

This Notice applies to those 25m B-Doubles vehicles which comply with Schedule 1 of the Road Transport (Mass, Loading and Access) Regulation 2005 and Schedule 4 of the Road Transport (Vehicle Registration) Regulation 1998.

| Туре | Road Name                   | Starting Point                      | Finishing Point | Condition  |
|------|-----------------------------|-------------------------------------|-----------------|--|
| 25.  | Hill Road, Wentworth Point. | Bennelong Parkway,<br>Homebush Bay. | Burroway Road.  | Re-instatement of previously approved route omitted from 2 September 2010 renewal. |

## **ROAD TRANSPORT (GENERAL) ACT 2005**

Notice under Clause 20 the Road Transport (Mass, Loading and Access) Regulation 2005

DUBBO CITY COUNCIL, in pursuance of Division 4 of Part 2 of the Road Transport (Mass, Loading, Access) Regulation 2005, by this Notice, specify the routes and areas on or in Road Train may be used subject to any requirements or conditions set out in the Schedule.

Date: 26 July 2011.

MARK RILEY, General Manager, Dubbo City Council (by delegation from the Minister for Roads)

SCHEDULE

#### 1. Citation

This Notice may be cited as Dubbo City Council Road Train Route Notice No. 1/2011.

#### 2. Commencement

This Notice takes effect on the date of gazettal.

## 3. Effect

This Notice remains in force until 31 December 2012 unless it is amended or repealed earlier.

#### 4. Application

This Notice applies to those Road Trains vehicles which comply with Schedule 1 of the Road Transport (Mass, Loading and Access) Regulation 2005 and Schedule 2 of the Road Transport (Vehicle Registration) Regulation 2007.

| Туре | Road No. | Road Name   | Starting Point                                      | Finishing Point                                     | Conditions  |
|------|----------|---|---|---|---|
| RT   | MR 572   | Narromine-Eumungerie<br>Road, Dubbo City<br>Council | Gilgandra Shire –<br>Dubbo City Council<br>boundary | Narromine Shire –<br>Dubbo City Council<br>boundary |   |
| RT   | 000      | Collie Road, Dubbo<br>City Council                  | Newell Highway,<br>Dubbo City Council               | Narromine-Eumungerie<br>Road, Dubbo City<br>Council | Newell Highway<br>restriction. Access<br>to Collie Road from<br>the south only. Left<br>in and right out. |

## **Other Notices**

## APPRENTICESHIP AND TRAINEESHIP ACT 2001

NOTICE is given that the Commissioner for Vocational Training has made a Vocational Training Order for the recognised Traineeship Vocation of Business Services (Business), under section 6 of the Apprenticeship and Traineeship Act 2001.

The Order specifies a number of matters relating to the required training for this vocation, including the term/s of training, probationary period/s, and course/s of study to be undertaken.

The order will take effect from the date of publication in the *New South Wales Government Gazette*.

A copy of the order may be inspected at any State Training Services Regional Office of the Department of Education and Communities or on the internet at http://www.training.nsw.gov.au/cib\_vto/cibs/cib\_497.html.

#### CONTAMINATED LAND MANAGEMENT ACT 1997

Declaration of Significantly Contaminated Land Section 11 of the Contaminated Land Management Act 1997

Declaration Number 20101114: Area Number 3251

THE Environment Protection Authority EPA declares the following land to be significantly contaminated land under the Contaminated Land Management Act 1997 "the Act":

#### 1. Land to which this declaration applies "the site"

This declaration applies to 61 Turrella Street, Turrella NSW 2205 described as Lot 1 in Deposited Plan 563180, in the local government area of Rockdale City Council. A map of the site is available for inspection at the offices of NSW Office of Environment and Heritage, Department of Premier and Cabinet, Level 15, 59 Goulburn Street, Sydney NSW.

## 2. Nature of contamination affecting the site:

The EPA has found that the site is contaminated with the following substances "the contaminants":

- Chlorinated solvents tetrachloroethene, trichloroethene, cis-1,2-dichloroethene and dichloromethane.
- Petroleum hydrocarbons TPH C6-C9 and C10-C36.

#### 3. Nature of harm that the contaminants may cause:

The EPA has considered the matters in section 12 of the Act and for the following reasons has determined that the land is contaminated and that the contamination is significant enough to warrant regulation under the Act:

- Groundwater at the site is contaminated with high concentrations of chlorinated solvents and petroleum hydrocarbons exceeding human health and ecological guideline criteria.
- Contaminated groundwater may be migrating offsite where there is the potential for exposure to occur.

#### 4. Further action under the Act

The making of this declaration does not prevent the carrying out of voluntary management of the site and any person may submit a voluntary management proposal for the site to the EPA. If the proposal satisfies the requirements of section 17 of the Act the EPA may agree not to issue a management order to the person or persons bringing the proposal.

#### 5. Submissions invited

The public may make written submissions to the EPA on:

- Whether the EPA should issue a management order in relation to the site; or
- Any other matter concerning the site.

Submissions should be made in writing to:

Manager, Contaminated Sites NSW Office of Environment and Heritage Department of Premier and Cabinet PO Box A290 Sydney South NSW 1232 or faxed to 02 9995 5930

by not later than 27 August 2011.

Date: 27 July 2011.

NIALL JOHNSTON.

Manager, Contaminated Sites, NSW Office of Environment and Heritage, Department of Premier and Cabinet

#### NOTE:

## Management order may follow

If management of the site or part of the site is required, the EPA may issue a management order under section 14 of the Act.

## Amendment/Repeal

This declaration may be amended or repealed. It remains in force until it is otherwise amended or repealed. The subsequent declaration must state the reasons for the amendment or repeal section 44 of the Act.

#### Information recorded by the EPA

Section 58 of the Act requires the EPA to maintain a public record. A copy of this significantly contaminated land declaration will be included in the public record.

#### Information recorded by councils

Section 59 of the Act requires the EPA to give a copy of this declaration to the relevant local council. The council is then required to note on its planning certificate issued pursuant to section 149 2 of the Environmental Planning and Assessment Act that the land is declared significantly contaminated land. The EPA is required to notify council as soon as practicable when the declaration is no longer in force and the notation on the section 149 2 certificate is no longer required.

#### Relationship to other regulatory instrument

This declaration does not affect the provisions of any relevant environmental planning instruments which apply to the land or provisions of any other environmental protection legislation administered by the EPA.

## **CO-OPERATIVES ACT 1992**

Notice under Section 601AB of the Corporations Act 2001 as Applied by Section 325 of the Co-operatives Act 1992

NOTICE is hereby given that the Co-operative mentioned below will be deregistered when two months have passed since the publication of this notice.

Anderson Equipment Co-operative Ltd, NSWC00310.

Dated this 2nd day of August 2011.

R. LUNNEY, Delegate of the Registrar of Co-operatives

#### **CO-OPERATIVES ACT 1992**

Notice under Section 601AB of the Corporations Act 2001 as Applied by Section 325 of the Co-operatives Act 1992

NOTICE is hereby given that the Co-operative mentioned below will be deregistered when two months have passed since the publication of this notice.

Gular Farmers Co-operative Ltd, NSWC00405.

Dated this 2nd day of August 2011.

R. LUNNEY.

Delegate of the Registrar of Co-operatives

#### **HOUSING ACT 2001**

Dedication of Land as Public Reserve

THE New South Wales Land and Housing Corporation by its delegate declares pursuant to the provisions of sections 34 3 and 34 4 of the Housing Act 2001, that the land described in the Schedule below is dedicated as Public Reserve and vested in the Council of the Shire of Cootamundra.

Dated this 22nd day of July 2011.

K. BONE, A/Executive Director, HNSW Assets

#### **SCHEDULE**

The land at Cootamundra within the Local Government Area of Cootamundra, Parish of Cootamundra, County of Harden and described as and being Lot 50, Deposited Plan 803362, on Pinkstone Avenue, Cootamundra.

#### **HOUSING ACT 2001**

Dedication of Land as Public Reserve

THE New South Wales Land and Housing Corporation by its delegate declares pursuant to the provisions of sections 34 3 and 34 4 of the Housing Act 2001, that the land described in the Schedule below is dedicated as Public Reserve and vested in the Council of the City of Sydney.

Dated this 26th day of July 2011.

K. BONE, A/Executive Director, HNSW Assets

#### **SCHEDULE**

The land at Glebe within the Local Government Area of Sydney, Parish of Petersham, County of Cumberland and described as and being Lot 16, Deposited Plan 244897, on Mitchell Street, Glebe.

#### **HOUSING ACT 2001**

Dedication of Land as Public Reserve

THE New South Wales Land and Housing Corporation by its delegate declares pursuant to the provisions of sections 34 3 and 34 4 of the Housing Act 2001, that the land described in the Schedule below is dedicated as Public Reserve and vested in the Council of the Shire of Kempsey.

Dated this 26th day of July 2011.

K. BONE, A/Executive Director, HNSW Assets

#### **SCHEDULE**

The land at West Kempsey within the Local Government Area of Kempsey, Parish of Yarravel, County of Dudley and described as and being Lot 134, Deposited Plan 826640, on North Street, West Kempsey.

#### **HOUSING ACT 2001**

Dedication of Land as Public Reserve

THE New South Wales Land and Housing Corporation by its delegate declares pursuant to the provisions of sections 34 3 and 34 4 of the Housing Act 2001, that the land described in the Schedule below is dedicated as Public Reserve and vested in the Bathurst Regional Council.

Dated this 26th day of July 2011.

K. BONE, A/Executive Director, HNSW Assets

#### **SCHEDULE**

The land at Bathurst South within the Local Government Area of Bathurst Regional, Parish of Bathurst, County of Bathurst and described as and being Lot 93, Deposited Plan 243500, on College Road, Bathurst South.

#### **HOUSING ACT 2001**

Dedication of Land as Public Reserve

THE New South Wales Land and Housing Corporation by its delegate declares pursuant to the provisions of sections 34 3 and 34 4 of the Housing Act 2001, that the land described in the Schedule below is dedicated as Public Reserve and vested in the Council of the Shire of Kempsey.

Dated this 26th day of July 2011.

K. BONE, A/Executive Director, HNSW Assets

#### **SCHEDULE**

The land at West Kempsey within the Local Government Area of Kempsey, Parish of Yarravel, County of Dudley and described as and being Lot 32, Deposited Plan 719585 on Cochrane Street, West Kempsey.

#### **HOUSING ACT 2001**

Dedication of Land as Public Reserve

THE New South Wales Land and Housing Corporation by its delegate declares pursuant to the provisions of sections 34 3 and 34 4 of the Housing Act 2001, that the land described in the Schedule below is dedicated as Public Reserve and vested in the Council of the City of Coffs Harbour.

Dated this 26th day of July 2011.

K. BONE, A/Executive Director, HNSW Assets

#### **SCHEDULE**

The land at Coffs Harbour within the Local Government Area of Coffs Harbour, Parish of Coff, County of Fitzroy and described as and being Lot 141, Deposited Plan 816539, on Bush Cherry Close, Coffs Harbour.

#### **HOUSING ACT 2001**

Dedication of Land as Public Reserve

THE New South Wales Land and Housing Corporation by its delegate declares pursuant to the provisions of sections 34 3 and 34 4 of the Housing Act 2001, that the land described in the Schedule below is dedicated as Public Reserve and vested in the Council of the Shire of Wingecarribee.

Dated this 26th day of July 2011.

K. BONE, A/Executive Director, HNSW Assets

#### **SCHEDULE**

The land at Moss Vale within the Local Government Area of Wingecarribee, Parish of Bong Bong, County of Camden and described as and being Lot 27, Deposited Plan 246057, on Berrima Road, Moss Vale.

## **HOUSING ACT 2001**

Dedication of Land as Public Reserve

THE New South Wales Land and Housing Corporation by its delegate declares pursuant to the provisions of sections 34 3 and 34 4 of the Housing Act 2001, that the land described in the Schedule below is dedicated as Public Reserve and vested in the Council of the City of Blacktown.

Dated this 26th day of July 2011.

K. BONE, A/Executive Director, HNSW Assets

#### **SCHEDULE**

The land at Blacktown within the Local Government Area of Blacktown, Parish of Prospect, County of Cumberland and described as and being Lot 103, Deposited Plan 700954, on Bruce Street, Blacktown.

#### **LOCAL GOVERNMENT ACT 1993**

Exemption of Councils from the Provisions of Section 512 of the Local Government Act 1993

I, DON PAGE, M.P., Minister for Local Government, in pursuance of section 5122 of the Local Government Act 1993, do, by this Order, exempt the councils on the attached schedule from the operation of section 5121b for the financial year 2011/2012.

Dated this 28th day of June 2011.

The Hon. DON PAGE, M.P., Minister for Local Government

#### **SCHEDULE**

| Council                                   | Excess<br>Amount<br>\$ |
|---|------------------------|
| Albury City Council                       | 8,622                  |
| Armidale Dumaresq Council                 | 13,237                 |
| Bogan Shire Council                       | 501                    |
| Bourke Shire Council                      | 3,043                  |
| Burwood Council                           | 1,423                  |
| Cabonne Council                           | 1,867                  |
| Camden Council                            | 2,191                  |
| Coffs Harbour City Council                | 8,387                  |
| Cootamundra Shire Council                 | 2,006                  |
| Fairfield City Council                    | 10,647                 |
| Glen Innes Severn Council                 | 23,614                 |
| Gosford City Council                      | 101,570                |
| Harden Shire Council                      | 52                     |
| Holroyd City Council                      | 12,010                 |
| Kiama, The Council of the Municipality of | 29,577                 |
| Ku-ring-gai Council                       | 18,319                 |
| Lake Macquarie City Council               | 329                    |
| Lismore City Council                      | 694                    |
| Lithgow Council, City of                  | 1,110                  |
| Liverpool Plains Shire Council            | 1,978                  |
| Palerang Council                          | 4,611                  |
| Parkes Shire Council                      | 289                    |
| Parramatta City Council                   | 7,394                  |
| Richmond Valley Council                   | 11,995                 |

| Council                       | Excess<br>Amount<br>\$ |
|-------------------------------|------------------------|
| Rockdale City Council         | 29,013                 |
| Snowy River Shire Council     | 83,979                 |
| Strathfield Municipal Council | 117,709                |
| Tenterfield Shire Council     | 7,747                  |
| Tweed Shire Council           | 646                    |
| Uralla Shire Council          | 1,415                  |
| Warren Shire Council          | 71                     |
| Waverley Council              | 99,181                 |
| Wollondilly Shire Council     | 201,837                |
| Yass Valley Council           | 151                    |

Office of the Minister for Police and Emergency Services Sydney, 1 August 2011

#### **MURDER**

#### ONE HUNDRED THOUSAND DOLLARS \$100,000 REWARD

ON the 29 June 1979, the body of Danuta BILSKI, aged 38 years, was located at Queanbeyan. She had been shot to the back of the head at her place of employment.

Notice is hereby given that a reward of up to one hundred thousand dollars \$100,000 will be paid by the Government of New South Wales for information leading to the arrest and conviction of the person or persons responsible for the death of Danuat BILSKI.

The allocation of this reward will be at the sole discretion of the Commissioner of Police.

The urgent assistance and co-operation of the public is especially sought in the matter. Any information, which will be treated as confidential, may be given at any time of the day or night at any Police Station or by telephone:

Police Headquarters telephone 02 9281 0000 or Crime Stoppers on 1800 333 000

The Hon. MICHAEL GALLACHER, M.L.C., Minister for Police and Emergency Service and Minister for the Hunter

#### POISONS AND THERAPEUTIC GOODS ACT 1966

Order under Clause 175(1) Poisons and Therapeutic Goods Regulation 2008

Withdrawal of Drug Authority

IN accordance with the provisions of Clause 175(1) of the Poisons and Therapeutic Goods Regulation 2008, an Order has been made on Dr Andrew John LOWY, MED0001155050, of 2/55 Ocean Avenue, Double Bay NSW 2260, prohibiting

him until further notice, as a medical practitioner from supplying or having possession of drugs of addiction as authorised by Clause 101 of the Regulation and issuing a prescription for a drug of addiction as authorised by Clause 77 of the Regulation.

This Order is to take effect on and from 3 August 2011.

Dr MARY FOLEY, Director-General

Department of Health, New South Wales, Sydney, 1 August 2011.

# SURVEYING AND SPATIAL INFORMATION ACT 2002

Restoration of Name to the Register of Surveyors

PURSUANT to the provisions of the Surveying and Spatial Information Act 2002, Section 10A 3, the undermentioned Land Surveyors have been restored to the Register of Surveyors.

| Name           | Date of<br>Original<br>Registration | Removal<br>Date | Restoration<br>Date |
|----------------|-------------------------------------|-----------------|---------------------|
| McANESPIE      | 15 March                            | 1 November 2001 | 18 July             |
| Andrew James   | 1985                                |                 | 2011                |
| ROGERS         | 19 March                            | 25 July         | 20 July             |
| Colin Geoffrey | 1982                                | 2000            | 2011                |
|                |                                     | D. I. MOONEY    |                     |

D. J. MOONEY, Acting President S. G. GLENCORSE, Registrar

# SURVEYING AND SPATIAL INFORMATION ACT 2002

## Registration of Surveyors

PURSUANT to the provisions of the Surveying and Spatial Information Act 2002, Section 10 1 a, the undermentioned persons have been Registered as a Land Surveyor in New South Wales under the Mutual Recognition Act 1993 from the dates shown.

NameAddressEffective DateENRIGHT6 Pacific Vista Drive26 July 2011Peter RichardByron Bay 2481

D. J. MOONEY, Acting President S. G. GLENCORSE, Registrar

## PRIVATE ADVERTISEMENTS

## **COUNCIL NOTICES**

#### LACHLAN SHIRE COUNCIL

Local Government Act 1993

Land Acquisition (Just Terms Compensation) Act 1991

Notice of Compulsory Acquisition of Land

LACHLAN SHIRE COUNCIL declares with the approval of Her Excellency the Governor that the land described in the Schedule below, excluding any mines or deposits of minerals in the land, is acquired by compulsory process in accordance with the provisions of the Land Acquisition (Just Terms Compensations) Act 1991, for water supply and storage. GEORGE COWAN, General Manager, Lachlan Shire Council, PO Box 216, Condobolin NSW 2877.

#### **SCHEDULE**

Lot 1, DP 1152905.

[6023]

#### SHOALHAVEN CITY COUNCIL

Naming of Roads

SHOALHAVEN CITY COUNCIL advises that in accordance with section 162.1 of the Roads Act 1993 and Part 2, Division 2, Clause 9, Road Regulations 2008, it has named the following road:

Location

Road Name

Subdivision of Lot 12, DP 708513 off Meroo Road, Bomaderry.

Banool Circuit.

No objections to the proposed name were received within the advertising period. R. PIGG, General Manager, Bridge Road, Nowra NSW 2541. File SF10102-02. [6024]

#### SHOALHAVEN CITY COUNCIL

Roads Act 1993, Section 10

Dedication of Land as Public Road

NOTICE is hereby given that the Council of the City of Shoalhaven at its meeting of 22 February 2011, Minute 11.172, resolved to acquire land for a public road. The land as described in the Schedule below has now been acquired and is hereby dedicated as Council Public Road pursuant to section 10 of the Roads Act 1993. R. D. PIGG, General Manager, Shoalhaven City Council, Bridge Road, Nowra NSW 2541. File 39716E.

#### **SCHEDULE**

Lot 1 inclusive in Deposited Plan 11157089, Parish of Nowra, County of St. Vincent. [6025]

#### SHOALHAVEN CITY COUNCIL

Local Government Act 1993

Land Acquisition (Just Terms Compensation) Act 1991

Notice of Compulsory Acquisition of Land

SHOALHAVEN CITY COUNCIL declares with the approval of Her Excellency the Governor that the easement described in the Schedule below, excluding any mines or deposits of minerals in the land, are acquired by compulsory process in accordance with the provisions of the Land. Acquisition (Just Terms Compensation) Act 1991, for sewage drainage. Dated at Nowra, this 1st day of August 2011. R. PIGG, General Manager, Shoalhaven City Council, PO Box 42, Nowra NSW 2541.

## **SCHEDULE**

Easement to drain sewer 6m wide and variable as shown in DP 1135620. [6026]

#### WOLLONGONG CITY COUNCIL

Roads Act 1993, Section 10

Dedication of Land as Public Road

PURSUANT to section 10 of the Roads Act 1993, Wollongong City Council hereby dedicates the land in the Schedule below as public road. D. FARMER, General Manager, Wollongong City Council, Locked Bag 8821, Wollongong NSW 2500.

#### **SCHEDULE**

Lot 11, DP 1152520, Parrish Avenue, Mount Pleasant.

[6027

## **ESTATE NOTICES**

NOTICE of intended distribution of estate.—Any person having any claim upon the estate of JEWEL MARJORIE POWELL, late of Cremorne Point, in the State of New South Wales, widow, who died on 21 February 2011, must send particulars of the claim to the executors, Stephen Frederic Powell, Dennis John Powell and David Leslie Scutts, care of Truman Hoyle Lawyers, Level 11, 68 Pitt Street, Sydney NSW 2000, within 31 days from the publication of this notice. After that time and after six months from the date of the death of the deceased the assets of the estate and the property may be conveyed and distributed having regard only to the claims of which at the time of conveyance or distribution the executors have notice. Probate was granted in New South Wales on 26 July 2011. TRUMAN HOYLE LAWYERS, Level 11, 68 Pitt Street, Sydney NSW 2000 (DX 263, Sydney), tel.: (02) 9226 9888. Reference: SR 92695.

[6028]

Authorised to be printed DENIS H. HELM, Government Printer.

ISSN 0155-6320