

# Government Gazette

OF THE STATE OF NEW SOUTH WALES

Number 105 Friday, 5 October 2012

Published under authority by the Department of Premier and Cabinet

# **LEGISLATION**

# Online notification of the making of statutory instruments

Week beginning 24 September 2012

THE following instruments were officially notified on the NSW legislation website (www.legislation.nsw.gov.au) on the dates indicated:

# **Proclamations commencing Acts**

Workers Compensation Legislation Amendment Act 2012 No 53 (2012-474) — published LW 28 September 2012

# Regulations and other statutory instruments

Civil Liability (Non-economic Loss) Amendment Order 2012 (2012-475) — published LW 28 September 2012 Motor Accidents (Determination of Non-Economic Loss) Amendment Order 2012 (2012-476) — published LW 28 September 2012

Motor Accidents Compensation (Determination of Loss) Amendment Order 2012 (2012-477) — published LW 28 September 2012

Passenger Transport Amendment (Kings Cross Taxi Fare Pre-payment) Regulation 2012 (2012-486) — published LW 28 September 2012

Sydney Olympic Park Authority Regulation 2012 (2012-478) — published LW 28 September 2012

Transport Administration (General) Amendment (Transport Cleaning Services) Regulation 2012 (2012-479) — published LW 28 September 2012

Workers Compensation Amendment (Transitional) Regulation 2012 (2012-480) — published LW 28 September 2012

# **Environmental Planning Instruments**

Clarence Valley Local Environmental Plan 2011 (Amendment No 3) (2012-482) — published LW 28 September 2012

Lake Macquarie Local Environmental Plan 2004 (Amendment No 66) (2012-483) — published LW 28 September 2012

Narrabri Local Environmental Plan No 54 (2012-484) — published LW 28 September 2012

Port Macquarie-Hastings Local Environmental Plan 2011 (Amendment No 15) (2012-485) — published LW 28 September 2012

State Environmental Planning Policy (Western Sydney Employment Area) Amendment (Industrial Training Facilities) 2012 (2012-481) — published LW 27 September 2012

# **Other Legislation**

# THREATENED SPECIES CONSERVATION ACT 1995

### **Notice of Preliminary Determination**

THE Scientific Committee has made a Preliminary Determination proposing that the following be listed in the relevant Schedule of the Threatened Species Conservation Act 1995.

Critically Endangered Species (Part 1 of Schedule 1A)

Callistemon megalongensis (Craven & S.M. Douglas) Udovicic & R.D. Spencer, a shrub

Any person may make a written submission regarding this Preliminary Determinations. Send submissions to Suzanne Chate, PO Box 1967, Hurstville BC 1481. Submissions close 30 November 2012.

### **Notice of Final Determination**

The Scientific Committee has also made a Final Determination to REJECT a proposal to remove Macrozamia johnsonii D. Jones & K. Hill from Part 1 of Schedule 1 (Endangered Species) of the Threatened Species Conservation Act.

Copies of these Determinations, which contain the reasons for the determinations, may be obtained free of charge on the Internet www.environment.nsw.gov.au, by contacting the Scientific Committee Unit, PO Box 1967 Hurstville BC 1481. Tel: (02) 9585 6940 or Fax (02) 9585 6606 or in person at the Office of Environment and Heritage Information Centre, Level 14, 59-61 Goulburn Street, Sydney. Copies of the determinations may also be obtained from National Parks and Wildlife Service Area Offices and Visitor Centres, subject to availability.

Associate Professor MICHELLE LEISHMAN, Chairperson



# **Notice of Final Determination**

under the

Threatened Species Conservation Act 1995

The Scientific Committee established under the *Threatened Species Conservation Act 1995* has made a final determination to insert the following ecological community as an endangered ecological community under that Act and, accordingly:

(a) Schedule 1 to that Act is amended by inserting in alphabetical order in Part 3:

Coolibah-Black Box Woodland in the Darling Riverine Plains, Brigalow Belt South, Cobar Peneplain and Mulga Lands Bioregions (as described in the final determination of the Scientific Committee to list the ecological community)

(b) Schedule 1 to that Act is amended by omitting from Part 3:

Coolibah-Black Box Woodland of the northern riverine plains in the Darling Riverine Plains and Brigalow Belt South bioregions (as described in the final determination of the Scientific Committee to list the ecological community)

This Notice commences on the day on which it is published in the Gazette. Dated, this 30th day of July 2012.

Associate Professor Michelle Leishman Chairperson of the Scientific Committee

# Copies of final determination and reasons

Copies of the final determination and the reasons for it are available to members of the public (free of charge) as follows:

(a) on the Internet at www.environment.nsw.gov.au,

Page 1

### Notice of Final Determination

- (b) by contacting the Scientific Committee Unit, by post C/- Office of Environment and Heritage, PO Box 1967, Hurstville BC NSW 1481, by telephone (02) 9585 6940 or by facsimile (02) 9585 6989,
- (c) in person at the Office of Environment and Heritage Information Centre, Level 14, 59–61 Goulburn St, Sydney.

### THREATENED SPECIES CONSERVATION ACT 1995

#### **Final Determination**

THE Scientific Committee, established by the Threatened Species Conservation Act, has made a Final Determination to list Coolibah – Black Box Woodland in the Darling Riverine Plains, Brigalow Belt South, Cobar Peneplain and Mulga Lands Bioregions, as an Endangered Ecological Community in Part 3 of Schedule 1 of the Act and as a consequence, to omit reference to Coolibah – Black Box Woodland of the northern riverine plains in the Darling Riverine Plains and Brigalow Belt South Bioregions, from Part 3 of Schedule 1 (Endangered Ecological Communities) of the Act. Listing of Endangered Ecological Communities is provided for by Part 2 of the Act.

The Scientific Committee has found that:

- 1. Coolibah Black Box Woodland of the northern riverine plains in the Darling Riverine Plains and Brigalow Belt South bioregions was listed as an Endangered Ecological Community under the Threatened Species Conservation Act 1995 in May 2004 (NSW Scientific Committee 2004). Since this time a large volume of new data and analyses have become available and the Committee is of the opinion that the determination of this community should be updated in the light of these data (NSW Scientific Committee 2009), along with information from the listing of the community under the Commonwealth Environment Protection and Biodiversity Conservation Act 1999 (TSSC 2011). As part of the revision the Committee considers that the name, Coolibah Black Box Woodland in the Darling Riverine Plains, Brigalow Belt South, Cobar Peneplain and Mulga Lands Bioregions, is more appropriate for this ecological community.
- 2. Coolibah Black Box Woodland in the Darling Riverine Plains, Brigalow Belt South, Cobar Peneplain and Mulga Lands Bioregions is the name given to the ecological community characterised by the species assemblage listed in paragraph 3 and found on the grey, self-mulching clays of periodically waterlogged floodplains, swamp margins, ephemeral wetlands, and stream levees. The structure of the community may vary from tall riparian woodlands to very open 'savanna like' grassy woodlands with a sparse midstorey of shrubs and saplings. The latter is the more common structural form, sometimes with a crown cover less than 1%. Areas subjected to tree clearing or ring-barking may have very little or no tree cover. Typically these woodlands form mosaics with grasslands, shrublands and wetlands. In NSW, the majority of the community occurs within the Darling Riverine Plains and Brigalow Belt South Bioregions, with minor occurrences likely to occur in the Cobar Peneplain and Mulga Lands Bioregions (sensu Thackway & Cresswell 1995). A map of this version of Interim Biogeographic Regionalisation of Australia is available at http://www.environment.nsw.gov.au/committee/ListofScientificCommitteeDeterminations.htm Coolibah Black Box Woodlands of the Darling Riverine Plains and Brigalow Belt South Bioregions is listed as nationally endangered under the Commonwealth Environment Protection and Biodiversity Conservation Act 1999 (TSSC 2011). However, the Commonwealth listing advice excludes some patches here regarded as Coolibah Black Box Woodland in the Darling Riverine Plains, Brigalow Belt South, Cobar Peneplain and Mulga Lands Bioregions on the basis of condition or structure threshholds.
- 3. The composition of the suite of plant assemblages that comprise this ecological community is primarily determined by the frequency and duration of inundation by overbank floods. As a consequence, species composition varies from the channelised parts of the floodplain to the less frequently inundated outer parts of the floodplain and between catchments exposed to different flood regimes. The community is characterised by the following assemblage of species:

Abutilon oxycarpum Acacia excelsa Acacia salicina Alectryon oleifolius subsp. elongatus Alternanthera nodiflora

Aristida platychaeta Atalaya hemiglauca Atriplex muelleri Atriplex vesicaria Boerhavia dominii Brachyscome smithwhitei Capparis mitchellii Casuarina cristata

Chamaesyce drummondii

Chloris truncata
Cyperus bifax
Cyperus victoriensis
Daucus glochidiatus

Einadia nutans subsp. nutans

Ethadia huidhs suosp. huid Eleocharis pallens Eleocharis pusilla Enteropogon acicularis Eremophila bignoniiflora Eremophila mitchellii Eucalyptus coolabah

Eucalyptus populnea subsp. bimbil

Goodenia fascicularis

Acacia cambagei
Acacia pendula
Acacia stenophylla
Alstonia constricta
Apophyllum anomalum
Astrebla lappacea
Atriplex leptocarpa
Atriplex nummularia
Austrodanthonia setacea
Brachyscome dentata
Capparis lasiantha
Carex inversa
Casuarina pauper

Chenopodium nitrariaceum

Chloris ventricosa Cyperus concinnus Dactyloctenium radulans

Dichanthium sericeum subsp. sericeum

Eleocharis acuta
Eleocharis plana
Enchylaena tomentosa
Eragrostis setifolia
Eremophila maculata
Eucalyptus camaldulensis
Eucalyptus largiflorens
Geijera parviflora
Goodenia pusilliflora

Lachnagrostis filiformis Marsilea drummondii Muehlenbeckia florulenta Myoporum montanum Panicum decompositum Paspalidium distans Plantago cunninghamii Pycnosorus globosus Salsola tragus subsp. tragus Sclerolaena birchii Sclerolaena intricata Sclerolaena tubata Solanum esuriale Sporobolus mitchellii Tetragonia tetragonioides Tribulus micrococcus

Walwhalleya subxerophilum

Leptochloa digitata Melaleuca trichostachya Muehlenbeckia horrida Oxalis chnoodes

Parsonsia eucalyptophylla Paspalidium jubiflorum Pratia concolor Rhagodia spinescens

Sclerolaena bicornis var. bicornis

Sclerolaena calcarata

Sclerolaena muricata var. muricata

Sida trichopoda Sporobolus caroli Swainsona galegifolia Thyridolepis mitchelliana Vachellia farnesiana

- 4. The total species list of the community is considerably larger than that given above, with many species present in only one or two sites or in low abundance. The species composition of a site will be influenced by the size of the site, recent rainfall or drought conditions and by its disturbance (including fire and flooding) history. The number of species and the above ground relative abundance of species will change with time since flooding and fire, and may also change in response to changes in fire and water regimes (including changes in flooding and fire frequency). At any one time, above ground individuals of some species may be absent, but the species may be represented below ground in the soil seed banks or as dormant structures such as bulbs, corms, rhizomes, rootstocks or lignotubers. The list of species given above is of vascular plant species; the community also includes micro-organisms, fungi, cryptogamic plants and a diverse fauna, both vertebrate and invertebrate. Some of these components of the community are poorly documented.
- 5. Coolibah Black Box Woodland in the Darling Riverine Plains, Brigalow Belt South, Cobar Peneplain and Mulga Lands Bioregions is currently known from parts of the Local Government Areas of Brewarrina, Central Darling, Cobar, Coonamble, Moree Plains, Narrabri, Walgett, Bourke, Warren and Bogan but may occur elsewhere in these bioregions.
- 6. Coolibah Black Box Woodland in the Darling Riverine Plains, Brigalow Belt South, Cobar Peneplain and Mulga Lands Bioregions is typically formed as a woodland or open woodland with a grassy groundlayer but the size and density of trees will depend on its "successional" stage in relation to natural and anthropogenic disturbance regimes. The definition of Coolibah Black Box Woodland in the Darling Riverine Plains, Brigalow Belt South, Cobar Peneplain and Mulga Lands Bioregions therefore includes the full range of these structurally different 'successional' stages. Major floods, for example, may trigger recruitment of relatively dense cohorts of saplings, which thin naturally over decadal time scales. Ringbarking, tree-poisoning and partial clearing will reduce densities of trees and may or may not trigger recruitment, depending on available seed, soil moisture, grazing regime, cropping or follow-up clearing. Any given stand of the community may have been subject to a combination of such disturbances, which influence its current structure. The composition of the ground layer will vary depending on past and present grazing pressure as well as the drought and water regime (Capon 2003, 2005; Lewis *et al.* 2008).
- 7. Eucalyptus coolabah (Coolibah) is typically the dominant or subdominant tree species in Coolibah Black Box Woodland in the Darling Riverine Plains, Brigalow Belt South, Cobar Peneplain and Mulga Lands Bioregions, and it may occur with or without Acacia stenophylla (River Cooba), Acacia salicina (Cooba), Casuarina cristata (Belah), Eremophila bignoniiflora (Eurah), Eucalyptus largiflorens (Black Box), Eucalyptus camaldulensis (River Red Gum) and Eucalyptus populnea subsp. bimbil (Bimble Box). Eucalyptus largiflorens (Black Box) may become the dominant tree species in parts of the distribution of the community (eg. central-northern riverine plains of NSW, western parts of Darling Riverine Plains Bioregion) and on slightly more elevated parts of the floodplain, but Eucalyptus largiflorens is less common in the north-eastern part of the community's distribution. Eucalyptus populnea subsp. bimbil may occur on the outer floodplain, while *Eucalyptus camaldulensis* is generally restricted to the vicinity of the stream channels. Eucalyptus coolabah is also known to hybridise with other eucalypts (Hill and Johnson 1994) and these hybrids may be present in stands of the community. In some stands, A. stenophylla may be the most common tree, as on parts of the Gwydir floodplain. The typically sparse or clumped midstorey includes Muehlenbeckia florulenta (Lignum), which is most common close to the stream channels and in depressions, and Alectryon oleifolius subsp. elongatus (Rosewood), Alstonia constricta, Eremophila bignoniiflora, Eremophila mitchellii (Budda), Geijera parviflora (Wilga), and Rhagodia spinescens. The understorey may include Astrebla lappacea (Mitchell Grass), Cyperus victoriensis (Yelka), Dactyloctenium radulans (Button Grass), Daucus glochidiatus (Native Carrot), Dichanthium sericeum (Queensland Bluegrass), Eragrostis setifolia (Neverfail), Marsilea drummondii (Common Nardoo), Panicum decompositum (Native Millet), Paspalidium distans, Paspalidium jubiflorum (Warrego Summer Grass), Plantago cunninghamii (Sago-weed) and Pycnosorus globosus (Drumsticks), plus exotic species. Some species apparently vary in abundance in an east-west direction across the range of the community, although the overall floristic character of the community is maintained across its range (NSW Scientific Committee & Mackenzie 2008).
- 8. A number of vegetation mapping studies have been conducted across the distribution of Coolibah Black Box Woodland (Dick 1990; McCosker 2000; Peasley & Walsh 2001; Sivertsen & Metcalfe 2001; Cox *et al.* 2001; White 2001; DeVries *et al.* 2002; Cannon *et al.* 2002; Kerr *et al.* 2003; NFRPC 2004a,b,c; Hunter 2005; Porteners 2006). These all

recognise a mapping unit containing Coolibah and Black Box on floodplains but vary in the extent that they include other dominant species such as *Eucalyptus camaldulensis* (River Red Gum), *E. populnea* subsp. *bimbil* (Bimble Box) and *Acacia stenophylla* (River Cooba) within the relevant mapping units. The most extensive mapping and detailed floristic survey of the region was the wheatbelt study by Sivertsen & Metcalfe (2001) and Cox *et al.* (2001), east of the Barwon River in the Central Division of NSW (see Metcalfe *et al.* 2003 for an overview of the wheatbelt vegetation survey). The Coolibah – Black Box Woodland in the Darling Riverine Plains, Brigalow Belt South, Cobar Peneplain and Mulga Lands Bioregions ecological community includes their units 'R3 – Coolibah Red Gum Woodlands' and 'R10 – Open Coolibah Woodlands' and the majority of vegetation mapped as 'R2 – Floodplain Mosaic'. In the Western Division of NSW, the majority of the community's distribution is covered by vegetation maps prepared by NFRPC (2004a,b,c), on which Coolibah – Black Box Woodland in the Darling Riverine Plains, Brigalow Belt South, Cobar Peneplain and Mulga Lands Bioregions includes map units 'BCO – Black Box/Coolibah Woodland', 'CBE – Coolibah/Belah' and 'COT – Coolibah/Other'.

Several other studies also describe and map vegetation units that are referable to Coolibah – Black Box Woodland in the Darling Riverine Plains, Brigalow Belt South, Cobar Peneplain and Mulga Lands Bioregions. As these studies were generally localised and based on a range of methods, sampling levels, mapping techniques and scales, their classifications and maps do not correspond directly with one another or with those of Sivertsen & Metcalfe (2001) and NFRPC (2004a,b,c). The map units from these additional studies that are wholly or partially referable to the Coolibah – Black Box Woodland in the Darling Riverine Plains, Brigalow Belt South, Cobar Peneplain and Mulga Lands Bioregions community include: map units 2, 3 and 4 of Dick (1990); communities 5, 6, 8 and 13 of McCosker (2000); map units E41, E41a, E41c, E41d, E28a and N13 of Peasley & Walsh (2001); map unit 4d of Cannon *et al.* (2002), parts of broad vegetation types 6 and 7 of Kerr *et al.* (2003); communities 1 and 4 (though possibly also parts of communities 3 and 5) of Hunter & Earl (2002) and Hunter (2005); and map unit 1 of Porteners (2006).

A review of plant communities in western NSW described several plant associations which are part of this community in the Darling Riverine Plains and Brigalow Belt South Bioregions including: 'Black Box Woodland on floodplains mainly in the Darling Riverine Plains bioregion (ID 37)'; 'Coolabah – River Cooba – Lignum woodland of frequently flooded channels mainly in the Darling Riverine Plains bioregion (ID 39)'; and 'Coolabah open woodland with chenopod/grassy ground cover on grey and brown clay floodplains (ID 40)' (Benson *et al.* 2006). Coolibah – Black Box Woodland in the Darling Riverine Plains, Brigalow Belt South, Cobar Peneplain and Mulga Lands Bioregions belongs to the North-west Floodplain Woodlands vegetation class of Keith (2004).

9. Coolibah – Black Box Woodland in the Darling Riverine Plains, Brigalow Belt South, Cobar Peneplain and Mulga Lands Bioregions provides a number of characteristic habitat features of value to particular fauna, including a grassy understorey with scattered fallen logs, areas of deep-cracking clay soils, patches of thick regenerating *Eucalyptus* saplings, and large trees containing a diverse bark and foliage foraging resource and an abundance of small and large hollows. The fertile and relatively mesic environment of these woodlands provides essential resources for the persistence of fauna in the semi-arid region. Coolibah – Black Box Woodland in the Darling Riverine Plains, Brigalow Belt South, Cobar Peneplain and Mulga Lands Bioregions also provides important nesting sites for colonial breeding waterbirds and supports a range of declining woodland birds (Reid 1999; Gosper 2002). McGinness *et al.* (2010) provide details on terrestrial bird species commonly associated with Coolibah – Black Box Woodlands. Fauna species of conservation significance found in Coolibah – Black Box Woodland in the Darling Riverine Plains, Brigalow Belt South, Cobar Peneplain and Mulga Lands Bioregions include the following (Dick & Andrew 1993; Gosper 2002; TSSC 2011):

### **Mammals**

Common Brushtail Possum Trichosurus vulpecula

Corben's Long-eared Bat *Nyctophilus corbeni* (Vulnerable)

Hairy-nosed Freetail Bat Mormopterus eleryi (Endangered)

Koala *Phascolarctos cinereus* (Vulnerable)

Kultarr *Antechinomys laniger* (Endangered)

Little Pied Bat Chalinolobus picatus (Vulnerable)

Long-haired Rat Rattus villosissimus (Vulnerable)

Narrow-nosed Planigale Planigale tenuirostris

Paucident Planigale Planigale gilesi

Sandy Inland Mouse *Pseudomys hermannsburgensis* (Vulnerable)

Stripe-faced Dunnart Sminthopsis macroura (Vulnerable)

Yellow-bellied Sheath-tailed Bat Saccolaimus flaviventris (Vulnerable)

### Birds

Australian Bustard Ardeotis australis (Endangered)

Australian White Ibis Threskiornis molucca

Barking Owl *Ninox connivens* (Vulnerable)

Black-breasted Buzzard Hamirostra melanosternon (Vulnerable)

Black-chinned Honeyeater *Melithreptus gularis gularis* (Vulnerable)

Black-necked Stork Ephippiorhynchus asiaticus (Endangered)

Black-tailed Godwit *Limosa limosa* (Vulnerable)

Blue-billed Duck Oxyura australis (Vulnerable)

Brolga *Grus rubicundaus* (Vulnerable)

Brown Treecreeper (eastern subspecies) Climacteris picumnus victoriae (Vulnerable)

Bush Stone-curlew *Burhinus grallarius* (Endangered)

Crested Bellbird Oreoica gutturalis

Diamond Firetail Stagonopleura guttata (Vulnerable)

Eastern Great Egret Ardea modesta

Flock Bronzewing *Phaps histrionica* (Endangered)

Freckled Duck Stictonetta naevosa (Vulnerable)

Glossy Black-Cockatoo Calyptorhynchus lathami (Vulnerable)

Glossy Ibis Plegadis falcinellus

Grey Falcon Falco hypoleucos (Endangered)

Grey-crowned Babbler (eastern subspecies) Pomatostomus temporalis temporalis (Vulnerable)

Hall's Babbler *Pomatostomus halli* (Vulnerable)

Hooded Robin (south-eastern form) Melanodryas cucullata cucullata (Vulnerable)

Intermediate Egret Ardea intermedia

Magpie Goose *Anseranas semipalmata* (Vulnerable)

Major Mitchell's Cockatoo Cacatua leadbeateri (Vulnerable)

Masked Owl Tyto novaehollandiae (Vulnerable)

Nankeen Night Heron Nycticorax caledonicus

Painted Honeyeater Grantiella picta (Vulnerable)

Pied Honeyeater Cethionyx variegatus (Vulnerable)

Red-tailed Black-Cockatoo Calyptorhynchus banksii samueli (Vulnerable)

Redthroat Pyrrholaemus brunneus (Vulnerable)

Scarlet-chested Parrot *Neophema splendida* (Vulnerable)

Speckled Warbler *Pyrrholaemus sagittatus* (Vulnerable)

Square-tailed Kite *Lophoictinia isura* (Vulnerable)

Squatter Pigeon Geophaps scripta (Endangered)

Straw-necked Ibis Threskiornis spinicollis

Turquoise Parrot *Neophema pulchella* (Vulnerable)

### **Amphibians**

Crucifix Frog Notaden bennettii

New Holland Frog Cyclorana novaehollandiae

Rough Frog Cyclorana verrucosa

Salmon Striped Frog Limnodynastes salmini

Sloane's Froglet Crinia sloanei (Vulnerable)

### Reptiles

Black-headed Monitor Varanus tristis

Collared Whip Snake Demansia torquata (Vulnerable)

Five-clawed Worm-skink *Anomalopus mackayi* (Endangered)

Grey Snake Hemiaspis damelii

Pale-Headed Snake *Hoplocephalus bitorquatus* (Vulnerable)

Ringed Brown Snake *Pseudonaja modesta* (Endangered)

Stimson's Python *Liasis stimsoni* (Vulnerable)

Woma Aspidites ramsayi (Vulnerable)

Zigzag Velvet Gecko *Oedura rhombifer* (Endangered)

- 10. The distribution of Coolibah Black Box Woodland in the Darling Riverine Plains, Brigalow Belt South, Cobar Peneplain and Mulga Lands Bioregions has undergone a large reduction since European settlement, a time scale which is appropriate to the life cycle of its dominant trees. Based on mapping by NFRPC (2004a,b,c) and mapping by Sivertsen & Metcalfe (2001) interpolated by Keith et al. (2009), approximately 26 000 - 29 700 km<sup>2</sup> of Coolibah - Black Box Woodland were estimated to have occurred in the Darling Riverine Plains and Brigalow Belt South Bioregions at the time of European settlement. Based on analyses of aerial photographs, satellite imagery and cropping maps throughout the same region, Keith et al. (2009) estimated that no more than  $10\,300-12\,500\,\mathrm{km^2}$  of the community remained with woody vegetation cover in 2007, representing an overall 61% (plausible bounds [50-67%]) reduction in the distribution of the community. A similar estimate may be obtained by combining estimates of pre-European and extant distributions for three associations (ID 37, 39 and 40) defined by Benson et al. (2006) that are referable to Coolibah – Black Box Woodland in the Darling Riverine Plains, Brigalow Belt South, Cobar Peneplain and Mulga Lands Bioregions. The impact of land clearing has been uneven across the geographic range of the community, with approximately 15 [11-28]% of its estimated pre-European extent remaining in the Moree plains subregion (an area north of 30°S, east and south of the Barwon River and south of the Queensland border defined as 'Band A' subregion in Keith et al. 2009). A much larger proportion remains west of the Barwon River (89 [86-91]%), although more than one-quarter of the remaining community in this part of its distribution was mapped as 'standing dead timber' by NFRPC (2004a,b,c) indicating the impact of widespread ringbarking and poisoning activities.
- 11. Land clearing continues to threaten Coolibah Black Box Woodland in the Darling Riverine Plains, Brigalow Belt South, Cobar Peneplain and Mulga Lands Bioregions. Throughout the mapped distribution of the community during 1998-2004, rates of decline in the extent of Coolibah Black Box Woodland in the Darling Riverine Plains, Brigalow Belt South, Cobar Peneplain and Mulga Lands Bioregions averaged 1.7 [1.4-2.1]% per annum or 135 [114-157] km² per year (Keith *et al.* 2009). If these rates continue, the distribution of Coolibah Black Box Woodland in the Darling Riverine Plains, Brigalow Belt South, Cobar Peneplain and Mulga Lands Bioregions will be reduced to 18 [10-26]%

of its pre-European extent by 2050. Rates of decline varied spatially within the region and over time, with higher rates of decline recorded since 2000 than during the final decades of the twentieth century. A field-validated study based on analysis of aerial photographs in the Moree subregion (representing about one-third of the total distribution), calculated that annual rates of clearing varied between 0.4 and 2.4% per year for map units referrable to the Coolibah - Black Box Woodland in the Darling Riverine Plains, Brigalow Belt South, Cobar Peneplain and Mulga Lands Bioregions community (map units R2, R3 and R10) between 1985 and 2000 (Cox et al. 2001). Further work based on satellite imagery in the same subregion indicates that mean annual rates of decline had increased to 4.5% during the years 2000-2004 (Keith et al. 2009). By 2004, an estimated 32-33% of the 1985 distribution had been cleared. On the Gwydir River floodplain (an area of 3190 km<sup>2</sup> within the Moree subregion), an independent comparison of aerial photographs showed that the cover of Coolibah-dominated woodland declined by 45% between 1996 and 2005, a loss of 621 km<sup>2</sup> in 10 years (DECC in litt. December 2008, Bowen & Simpson 2009). Further losses of 44 km<sup>2</sup> occurred from 2005 to 2008 (Bowen & Simpson 2009). Skully (2003) also mapped appreciable rates of land clearing in southern parts of the Darling Riverine Plains Bioregion that continued through the 1990s into the twenty-first century. West of the Barwon River, the distribution of the community declined by a similar area to that observed in the Moree subregion and rates also accelerated after 1998. However, proportional rates of decline (c. 0.27% per annum) were slower than in the Moree subregion, where less vegetation now remains (Keith et al. 2009). In the western areas where most remaining areas of the community occur, land assigned to Coolibah - Black Box Woodland in the Darling Riverine Plains, Brigalow Belt South, Cobar Peneplain and Mulga Lands Bioregions map units was rated as having the highest capability for agricultural development in the region, alongside grasslands and lignum shrublands (NFRPC 2004a,b,c), suggesting that these areas may be attractive targets for future development. 'Clearing of native vegetation' is listed as a Key Threatening Process under the Threatened Species Conservation Act 1995.

- 12. Reduction in ecological function of Coolibah Black Box Woodland in the Darling Riverine Plains, Brigalow Belt South, Cobar Peneplain and Mulga Lands Bioregions due to habitat fragmentation is associated with the extensive land clearing activity described above. Between 1998 and 2004 the estimated number of patches increased from 1330 to 2280 across the mapped distribution of the community, and their median size declined from 72 ha to 60 ha (Keith et al. 2009). These data indicate a continuation of fragmentation trends documented earlier by Cox et al. (2001). The detrimental effects of habitat fragmentation are well-documented for amphibians (Cushman 2006), birds (Batary & Baldi 2004; Stephens et al. 2004; Martin et al. 2006), reptiles (Mac Nally & Brown 2001), and plants (Hobbs & Yates 2003; Young & Clarke 2000). Gosper (2002) and Pennay (2002) demonstrated for the Darling Riverine Plains and Brigalow Belt South Bioregions, respectively, that the fauna detected on a given site was strongly dependent on vegetation cover in the surrounding landscape. For example, fragmented woodland patches with reduced vegetation cover in the surrounding area were characterised by the presence of ubiquitous 'increaser' bird species and the absence of bird species that are reliant on more intact woodlands (Reid 1999; Gosper 2002).
- 13. Hydrological changes to floodplains, associated with development of river regulation infrastructure and water storage for irrigation in recent decades, are bringing about a large reduction in the ecological function of Coolibah Black Box Woodland in the Darling Riverine Plains, Brigalow Belt South, Cobar Peneplain and Mulga Lands Bioregions. Thoms & Sheldon (2000) evaluated changes in river flows in response to water resource development in the Barwon Darling River system. They estimated a 44% decline in median volume of annual flow between Mungindi and Wilcannia, a 34-61% reduction in the magnitude of floods with a recurrence interval of two years or less and a 7-40% reduction in the magnitude of larger floods. Water extraction during 1988-93 accounted for 57-89% of the total divertible water flow in the Border Rivers, Condamine-Balonne, Gwydir, Macquarie-Bogan and Namoi river systems (Kingsford 2000), all of which contain Coolibah Black Box Woodland in the Darling Riverine Plains, Brigalow Belt South, Cobar Peneplain and Mulga Lands Bioregions. Since 1995, when a basin-wide cap was introduced to limit water diversions, environmental water allocations have reduced diversions in the Gwydir and Macquarie Rivers by 11-12% from 1993-94 levels (Arthington & Pusey 2003). Groundwater levels have also been affected by the reduction in river flows and extraction of groundwater for irrigation (MDBC 2007). Groundwater mounds that underlie the Gwydir wetlands, for example, have fallen by approximately 5 m over the 25 years between 1975 and 2000 (N. Foster, unpubl. data).

Flooding is a key driver of physical and biotic processes in floodplain ecosystems including Coolibah – Black Box Woodland in the Darling Riverine Plains, Brigalow Belt South, Cobar Peneplain and Mulga Lands Bioregions (Boulton & Brock 1999). Floodplain plant communities are largely structured by cycles of wetting and drying (Capon 2003, 2005). The close relationship between flooding and seedling recruitment is well known for a wide range of floodplain plants (Maher 1995; Boulton & Brock 1999). Some species persist in the seed bank and only germinate, grow and reproduce in response to flooding (Capon & Brock 2006), whereas other long-lived species, including Eucalyptus coolabah and E. largiflorens, require specific inundation patterns for germination and establishment of seedlings (Roberts & Marston 2000). Floods also provide the mechanism for connectivity between rivers, wetlands and floodplains, which otherwise remain isolated under dry conditions, restricting the movement of nutrients, organic matter, water and biota (Humphries et al. 1999; Thoms 2003). Periodic inundation and associated re-distribution of nutrients, organic matter and moisture initiates large increases in primary productivity and triggers many floodplain organisms to activate their life-cycles (Junk et al. 1989). Many invertebrate species emerge from dormancy to grow and reproduce (Boulton & Lloyd 1992). This invertebrate biomass is an important food resource for vertebrate predators. Water-logging of floodplain soils triggers emergence, feeding and reproduction in burrowing frogs (Cyclorana, Lymnodynastes, Neobatrachus, Notaden spp.) (Lee & Mercer 1967). The abundance of frogs provides food for snakes, egrets and herons (McCosker 1999). A suite of nomadic waterbird species immigrate large distances to form large temporary breeding colonies at inundated wetlands, in which Coolibah - Black Box Woodland in the Darling Riverine Plains, Brigalow Belt South, Cobar Peneplain and Mulga Lands Bioregions provide roosting sites and other habitat components (Carrick 1962; Frith 1977; Boulton & Lloyd 1992; Kingsford & Auld 2005). Small ground-dwelling mammals, including native rodents, *Planigale*, *Sminthopsis* and *Antechinus* species, which can persist at low population densities during dry periods, increase greatly in abundance after flooding in response to a boom in their insect food (Strahan 1995; Ballinger & Mac Nally 2005). Re-distribution and accumulation of woody debris that occurs during floods (Boulton & Brock 1999) also provides essential habitat structure for a range of mammals, birds and reptiles, and is therefore important for maintaining the diversity of these groups (Mac Nally *et al.* 2001).

The widespread modification of the floodplain by the construction of diversion banks, channels, levees, drains and upstream extraction of water for irrigation has initiated large changes to seasonality, periodicity, duration, frequency, depth and pattern of flood regimes (Boulton & Brock 1999). The persistence of plants and animals that depend on flood events is at risk because they are less likely to complete their life-cycles under the changed water regime. Seedbanks have a limited lifespan (Capon & Brock 2006) and aestivating invertebrates and frogs are limited in their capacity to withstand extended periods without inundation (Boulton & Lloyd 1992). The most recent development of water extraction, including development of Australia's largest private irrigation dam at Cubby Station, has occurred in the Condomine-Balonne River system in Queensland, which feeds the Culgoa and Narran Rivers in NSW. Between 1988 and 2000, both water storage capacity and the area under irrigated agriculture in this catchment increased 20-fold, reducing the number and duration of flood events by up to 30% (Thoms 2003). Thoms (2003) estimated that water diversion and floodplain development reduced potential supply of dissolved organic carbon by 23-50% and completely eliminated supply from flood events with an average return interval of less than two years.

Over the long term, changes in the inundation regime are likely to create a larger area of open grassland and a small area of open coolibah woodland as the zone of frequent inundation continues to become smaller and wetter (Sims 2004). The spatial distribution of these contrasting vegetation types is clearly demarcated by frequency of inundation. Significant areas of recent tree and sapling dieback have been observed in Coolibah – Black Box Woodland in the Darling Riverine Plains, Brigalow Belt South, Cobar Peneplain and Mulga Lands Bioregions during recent years within the Narran Lakes area and the Culgoa National Park (S. Capon, Monash University in litt.; NSW Scientific Committee 2007). These may be early responses to the changed hydrological regime and associated groundwater depth, which are consistent with Sims' (2004) projection. Remnants of Coolibah - Black Box Woodland in the Darling Riverine Plains, Brigalow Belt South, Cobar Peneplain and Mulga Lands Bioregions in other catchments may also be in protracted decline, as individuals of long-lived woody species may persist for many years, but may not be replaced by new plants when they eventually die (Boulton & Brock 1999, White 2001). A reduction in the frequency of flows that reach a critical flow threshold results in less connected inundation patterns and fewer widely-integrated inundation events than under natural conditions (Sims 2004). Consequently, reduced flows and changed flood patterns have had a significant impact on the breeding of colonial waterbirds, with fewer and smaller breeding events as a consequence of water resource development (Kingsford & Thomas 1995; Kingsford & Johnson 1998; Kingsford & Auld 2005). In addition, the habitat quality for woodland birds has been degraded (McGinness et al. 2010). Shifts in plant species composition are also likely to occur, as many species have specialised seed germination requirements related to frequency and duration of inundation (Capon 2003). The reduced availability of groundwater will also affect species within Coolibah – Black Box Woodland in the Darling Riverine Plains, Brigalow Belt South, Cobar Peneplain and Mulga Lands Bioregions that are seasonally or episodically dependent on groundwater (Roberts & Marston 2000). The reduction in the frequency and spatial extent of inundation is widely believed to have reduced the productivity of grassy floodplain woodlands, which affects the sustainability of biodiversity in these systems, as well as the viability of grazing agriculture along the Barwon-Darling system (Senate Standing Committee on Rural and Regional Affairs 2006). 'Alteration to the natural flow regimes of rivers, streams, floodplains and wetlands' is listed as a Key Threatening Process under the Threatened Species Conservation Act 1995. In addition, 'Degradation of native riparian vegetation along New South Wales water courses' is listed as a Key Threatening Process under the Fisheries Management Act 1994, where riparian vegetation includes 'land which adjoins, directly influences, or is influenced by a body of water' and 'wetlands on river floodplains that interact with the river in times of flood' (Fisheries Scientific Committee 2007).

- 14. Persistent heavy grazing has led to a large reduction in the ecological function of Coolibah Black Box Woodland in the Darling Riverine Plains, Brigalow Belt South, Cobar Peneplain and Mulga Lands Bioregions, with potentially long-lasting impacts on palatable native plant species, soil erosion, productivity and weed invasion (Beadle 1948; Maher 1995; Kerle *et al.* 2002; Benson *et al.* 2006; NSW Scientific Committee 2007). These impacts are exacerbated during severe droughts. Heavy total grazing pressure within the community is associated with domestic cattle, as well as feral goats and rabbits (NSW Scientific Committee 2007). Widespread impacts on floodplain woodlands include reduced cover of grasses, tall herbs, sedges and eucalypt seedlings (Robertson & Rowling 2000; Martin & Possingham 2005; DECC in litt. December 2008), increased abundance of unpalatable annual herbs and woody plants (Beadle 1948), declines in bird species and other fauna such as frogs dependent on understorey elements (Jansen and Robertson 2001a, 2001b, 2005; Jansen & Healey 2003; Martin & Possingham 2005) and degradation of microbiotic soil crusts (Fleischner 1994). Overgrazing can exacerbate the habitat degradation and biodiversity loss caused by fragmentation and invasion by feral species (Fleischner 1994; Hobbs 2001). 'Competition and grazing by the feral European Rabbit, Oryctolagus cuniculus (L.)' and 'Competition and habitat degradation by Feral Goats, Capra hircus Linnaeus 1758' are listed as Key Threatening Processes under the Threatened Species Conservation Act 1995.
- 15. Exotic weed species are abundant in many eastern areas of Coolibah Black Box Woodland in the Darling Riverine Plains, Brigalow Belt South, Cobar Peneplain and Mulga Lands Bioregions, but are generally less prevalent in western areas, such as the Culgoa River district (Dick 1990; Hunter 2005). Weed species are significantly more abundant in frequently flooded areas of the floodplain, suggesting dispersal of propagules by flood waters. Furthermore, establishment of introduced weeds from the soil seed bank seems to be promoted by floods of short duration and fast recession and,

conversely, inhibited by floods of long duration and slow recession (S. Capon, Monash University, in litt.), and may therefore be exacerbated by alteration to flow regimes (see above). Weed species of particular concern include Lycium ferocissimum (African boxthorn) and Phyla canescens (Lippia). African Boxthorn forms dense scrub thickets that may exclude native plant species (NSW Scientific Committee 2007). Lippia forms a dense mat-like groundcover, which excludes light, moisture and other resources from native plants, and has a toxic effect on germination of native seeds (Earl 2003; Daley et al. 2005). Lippia has a long tap root and extensive fibrous root system, which makes the species tolerant of drought and able to rapidly colonise bare ground after a return to favourable growing conditions. The spread of Lippia has apparently been accelerated by persistent heavy grazing and alteration of natural patterns of inundation, which have reduced the cover, vigour and competitive advantage of native perennial grasses and other groundcover species (McCosker 1999; Earl 2003; Taylor and Ganf 2005). Lippia survives inundation and is dispersed by seed and vegetative propagules during floods (Whalley et al. 2011), although semi-regular flooding events, particularly at depths greater than 20 cm, apparently favour the growth of native grasses, sedges and forbs over Lippia (McCosker 1999; Earl 2003; Price et al. 2011). Currently, Lippia is widely distributed on clay floodplain soils in eastern catchments of the Darling Riverine Plains bioregion (Earl 2003; Leigh and Watson 2004) and past flood events have resulted in large increases in its distribution (McCosker 1999; Earl 2003). Rapid spread is likely to continue (Earl 2003). On the Gwydir floodplain, for example, Lippia was estimated to have invaded at least 8000 ha between 1996 and 2005 (R. McCosker, in litt.) and is considered to be a major cause of ecosystem degradation on both the Gwydir wetland and Macquarie Marshes (Whalley et al. 2011). Prickly acacia Vachellia farnesiana, formerly known as Acacia farnesiana, occurs frequently in Coolibah - Black Box Woodland in the Darling Riverine Plains, Brigalow Belt South, Cobar Peneplain and Mulga Lands Bioregions east of the Barwon River, and may be considered a weed, depending on management goals for particular areas. This species is distantly related to Australian species of Acacia, and although now widespread on Australian tropical and subtropical floodplains, is thought to have been introduced to the continent prior to European settlement. Invasion of Lippia, African Boxthorn and other introduced plant species are transforming the structure, composition and ecological processes within Coolibah - Black Box Woodland in the Darling Riverine Plains, Brigalow Belt South, Cobar Peneplain and Mulga Lands Bioregions. Weed invasion is therefore resulting in a large reduction in the ecological function of the community. 'Loss and degradation of native plant and animal habitat by invasion of escaped garden plants, including aquatic plants is listed as a Key Threatening Process under the Threatened Species Conservation Act 1995.

- 16. Further threats to Coolibah Black Box Woodland in the Darling Riverine Plains, Brigalow Belt South, Cobar Peneplain and Mulga Lands Bioregions are posed by structural changes associated with ringbarking, poisoning and removal of trees. In the Western Division of NSW more than one-quarter of the remaining Coolibah Black Box Woodland in the Darling Riverine Plains, Brigalow Belt South, Cobar Peneplain and Mulga Lands Bioregions has been mapped as 'standing dead timber' (NFRPC 2004a,b,c; Keith *et al.* 2009), a structurally degraded state resulting from ring-barking and poisoning. Recently, concerns have been raised that natural sapling regeneration after floods is being mis-diagnosed as invasive native scrub in the interpretation of clearing regulations (Maher 1995; Fensham 2008). Although there are perceptions that dense sapling stands support reduced diversity of understorey plants, Good (2011) found similar levels of understorey plant species richness in both open woodlands and dense stands of sapling regeneration. Both *Eucalyptus coolabah* and *E. largiflorens* are currently listed in NSW as species of invasive native scrub, which are exempt from clearing restrictions under the Regulations of the Native Vegetation Act 2005. Drift of herbicides and pesticides may be a localised threat to the community where remnant patches of woodland occur within an extensive matrix of cropping. Roadside vegetation, for example, may be sprayed inadvertently during aerial spraying of adjacent paddocks, resulting in exposure of bare soil and reduced species richness (J. R. Hosking, *in litt.*, 2003).
- 17. A relatively small area of Coolibah Black Box Woodland in the Darling Riverine Plains, Brigalow Belt South, Cobar Peneplain and Mulga Lands Bioregions is contained within existing conservation reserves (TSSC 2011). Culgoa National Park, which contains the major representation of the community, and an unconfirmed record from Paroo-Darling National Park (NSW Scientific Committee & Mackenzie 2008) are located in the western parts of the distribution of the community. Tree decline apparently associated with changes in hydrology, and grazing by feral goats pose significant management challenges for conservation of the Coolibah Black Box Woodland in the Darling Riverine Plains, Brigalow Belt South, Cobar Peneplain and Mulga Lands Bioregions in Culgoa National Park (NSW Scientific Committee 2007). The Macquarie Marshes Nature Reserve, Travelling Stock Reserves and town reserves, such as Moree Common, contain small but important examples of the community in the eastern and southern parts of its distribution.
- 18. Coolibah Black Box Woodland in the Darling Riverine Plains, Brigalow Belt South, Cobar Peneplain and Mulga Lands Bioregions is not eligible to be listed as a Critically Endangered Ecological Community.
- 19. Coolibah Black Box Woodland in the Darling Riverine Plains, Brigalow Belt South, Cobar Peneplain and Mulga Lands Bioregions, is eligible to be listed as an Endangered Ecological Community as, in the opinion of the Scientific Committee, it is facing a very high risk of extinction in New South Wales in the near future, as determined in accordance with the following criteria as prescribed by the Threatened Species Conservation Regulation 2010:

### Clause 17 Reduction in geographic distribution

The ecological community has undergone, is observed, estimated, inferred or reasonably suspected to have undergone, or is likely to undergo within a time span appropriate to the life cycle and habitat characteristics of its component species:

(b) a large reduction in geographic distribution.

# Clause 19 Reduction in ecological function

The ecological community has undergone, is observed, estimated, inferred or reasonably suspected to have undergone, or is likely to undergo within a time span appropriate to the life cycle and habitat characteristics of its component species:

- (b) a large reduction in ecological function,
- as indicated by any of the following:
  - (d) change in community structure
  - (e) change in species composition
  - (f) disruption of ecological processes
  - (g) invasion and establishment of exotic species
  - (h) degradation of habitat
  - (i) fragmentation of habitat

Associate Professor MICHELLE LEISHMAN, Chairperson, Scientific Committee

#### References

- Arthington AH, Pusey BJ (2003) Flow restoration and projection in Australian rivers. *River Research and Applications* 19, 377-395.
- Ballinger A, Mac Nally R (2005) Flooding in Barmah-Millewa forest: catastrophe or opportunity for non-aquatic fauna? *Proceedings of the Royal Society of Victoria* 117, 111-115.
- Batary P, Baldi A (2004) Evidence of an edge effect on avian nest success. Conservation Biology 18, 389-400.
- Beadle NCW (1948) Vegetation and pastures of western New South Wales. Soil Conservation Service: Sydney.
- Benson JS, Allen CB, Togher C, Lemmon J (2006) New South Wales vegetation classification and assessment. Part 1 Plant communities of the NSW western plains. *Cunninghamia* **9**, 383-450.
- Boulton AJ, Brock M (1999) Australian freshwater ecology: processes and management. Gleneagles Publishing: Glen Osmond, Australia.
- Boulton AJ, Lloyd LN (1992) Flooding frequency and invertebrate emergence from dry floodplain sediments of the River Murray, Australia. *Regulated Rivers: Research and Management* 7, 137-151.
- Bowen S, Simpson SL (2009) Changes in Extent and Condition of the Vegetation Communities of the Gwydir Wetlands and Floodplain 1996-2008 Final Report for the NSW Wetland Recovery Program. (NSW Department of Environment Climate Change and Water: Sydney)
- Cannon G, Cannon M, Harding W, McCosker R, Spunner B, Steenbecke G, Watson G (2002) Native vegetation map report No. 3. Bellata, Gravesend, Horton, Boggabri 1:100 000 map sheets. NSW Department of Infrastructure, Planning and Natural Resources, Sydney.
- Capon SJ (2003) Plant community responses to wetting and drying in a large arid floodplain. *River Research and Applications* **19**, 509-520.
- Capon SJ (2005) Flood variability and spatial variation in plant community composition and structure on a large arid floodplain. *Journal of Arid Environments* **60**, 283-302.
- Capon SJ, Brock MA (2006) Flooding, soil seed bank dynamics and vegetation resilience of a hydrologically variable desert floodplain. *Freshwater Biology* **51**, 206-233.
- Carrick R (1962) Breeding, movements and conservation of ibises (Threskiornithidae) in Australia. *CSIRO Wildlife Research* **7**, 71-90.
- Cox J, Sivertsen DP, Bedward M (2001) Clearing of native woody vegetation in the NSW Wheatbelt: extent, rate of loss and implications for biodiversity conservation. *Cunninghamia* 7, 101-155.
- Cushman SA (2006) Effects of habitat loss and fragmentation on amphibians: A review and prospectus. *Biological Conservation* **128**, 231-240.
- DeVries R, Cavallaro M, Scott B, Love J, McCauley A, Pelly V, Wild J, Knight H (2002) Vascular flora and vegetation of the Darling Riverine Plains. Unpublished report to NSW National Parks and Wildlife Service, Western Regional Assessment Unit. Dubbo.
- Daley AT, Tan DKY, Wu HW (2005) Phytotoxic effects of lippia (*Phyla canescens*) on germinating seeds. In 'Proceedings of the 4th World Congress on Allelopathy, August 2005.' (Eds JDI Harper, M An, HW Wu and JH Kent). pp. 223-236 (Charles Sturt University: Wagga)
- Dick R (1990) The vegetation of the Wombeira land system on the floodplains of the Culgoa, Birrie and Narran Rivers in NSW. NSW National Parks and Wildlife Service, Occasional Paper No. 13, Sydney.
- Dick R, Andrew D (1993) A vertebrate fauna survey of the Culgoa and Birrie River floodplains in NSW 1990-1992. NSW National Parks and Wildlife Service, Occasional Paper No. 14, Sydney.
- Earl J (2003) 'The distribution and impacts of Lippia (*Phyla canescens*) in the Murray Darling System.' Report to the Lippia Working Group. Australian Cotton Cooperative Research Centre.
- Fensham RJ (2008) A protocol for assessing applications to selectively clear vegetation in Australia. *Land Use Policy* **25**, 249-258.

- Fisheries Scientific Committee (2007) 'Final recommendation: Degradation of native riparian vegetation along New South Wales water courses.' Fisheries Scientific Committee. http://www.fisheries.nsw.gov.au/threatened\_species/fsc/recomend.
- Fleischner TL (1994) Ecological costs of grazing in western North America. Conservation Biology 8, 629-644.
- Frith HJ (1977) 'Waterfowl in Australia.' (Reed: Sydney).
- Good MK, Price JN, Clarke P, Reid N (2011) Densely regenerating coolibah (*Eucalyptus coolabah*) woodlands are more species-rich than surrounding derived grasslands in floodplains of eastern Australia. *Australian Journal of Botany* **64**, 468-479.
- Gosper C (2002) 'Darling Riverine Plains Biodiversity Survey Technical Report.' National Parks and Wildlife Service, Dubbo.
- Hill KD, Johnson LAS (1994) Systematic studies in the eucalypts, 6. A revision of the coolibahs, *Eucalyptus* subgenus *Symphyomyrtus* section Adnataria series Oliganthe subseries Microthecosae (Myrtaceae). *Telopea* **5**, 743 772.
- Hobbs RJ (2001) Synergisms among habitat fragmentation, livestock grazing, and biotic invasions in southwestern Australia. *Conservation Biology* **15**, 1522-1528.
- Hobbs RJ, Yates CJ (2003) Impacts of habitat fragmentation on plant populations: generalising the idiosyncratic. *Australian Journal of Botany* **51**, 471-488.
- Humphries P, King AJ, Koehn JD (1999) Fish, flows and floodplains: links between freshwater fishes and their environment in the Murray Darling River system, Australia. *Environmental Biology of Fishes* **56**, 151-163.
- Hunter JT (2005) Vegetation of Culgoa National Park, central northern New South Wales. Cunninghamia 9, 275-284.
- Hunter JT, Earl J (2002) Vegetation and floristics of Culgoa National Park. Report to NSW National Parks and Wildlife Service, Bourke.
- Jansen A, Healey M (2003) Frog communities and wetland condition: relationships with grazing by domestic livestock along an Australian river. *Biological Conservation* **109**, 207-219.
- Jansen A, Robertson AI (2001a) Relationships between livestock management and the ecological condition of riparian habitats along an Australian river. *Journal of Applied Ecology* **38**, 63-75.
- Jansen A, Robertson AI (2001b) Riparian bird communities in relation to land management practices in floodplain woodlands of south-eastern Australia. *Biological Conservation* **100**, 173-185.
- Jansen A, Robertson AI (2005) Grazing, ecological conditions and biodiversity in riparian River Red Gum in south-eastern Australia. *Proceedings of the Royal Society of Victoria* **117**, 85-95.
- Junk W, Bayley PB, Sparks RE (1989) The flood pulse concept in river-floodplain systems. *Special Publications of the Canadian Journal of Fisheries and Aquatic Sciences* **106**, 110-127.
- Kerle JA, Gosper C, Achurch H, Laity T (2002) 'Darling Riverine Plains Bioregion background report. NSW biodiversity strategy.' NSW National Parks and Wildlife Service, Dubbo.
- Keith DA (2004) 'Ocean shores to desert dunes: the native vegetation of New South Wales and the ACT.' NSW Department of Environment and Conservation Sydney
- Keith DA, Orscheg C, Simpson CC, Clarke PJ, Hughes L, Kennelly SJ, Major RE, Soderquist TR, Wilson AL, Bedward M (2009) A new approach and case study for estimating extent and rates of habitat loss for ecological communities. *Biological Conservation* **142**, 1469-1479.
- Kerr M, Jowett M, Robson D (2003) Reconstructed Distribution and Extent of Native Vegetation within the Lower Macquarie-Castlereagh Region. NSW National Parks and Wildlife Service, Dubbo.
- Kingsford RT (2000) Ecological impacts of dams, water diversions and river management on floodplain wetlands in Australia. *Austral Ecology* **25**, 109-127.
- Kingsford RT, Auld KM (2005) Waterbird breeding and environmental flow management in the Macquarie Marshes, arid Australia. *River Research and Applications* **21**, 187-200.
- Kingsford RT, Johnson W (1998) Impact of water diversions on colonially-nesting waterbirds in the Macquarie Marshes of arid Australia. *Colonial Waterbirds* **21**, 159-170.
- Kingsford RT, Thomas RF (1995) The Macquarie Marshes in arid Australia and their water birds: a 50 year history of decline. *Environmental Management* **19**, 867-878.
- Lee AK, Mercer AH (1967) Cocoon surrounded desert-adapted frogs. Science 157, 87-88.
- Leigh C, Watson CS (2004) 'Lippia (*Phyla canescens*) in Queensland. Pest Status Review Series Land Protection.' Department of Natural Resources, Mines and Energy, Brisbane, Queensland.
- Lewis T, Clarke PJ, Reid N, Whalley RDB (2008) Perennial grassland dynamics on fertile plains: is coexistence mediated by disturbance? *Austral Ecology* **33**, 128-139.
- Mac Nally R, Brown GW (2001) Reptiles and habitat fragmentation in the box-ironbark forests of central Victoria, Australia: predictions, composition change and faunal nestedness. *Oecologia* **128**, 116-125.
- Mac Nally R, Parkinson A, Horrocks G, Conole L, Tzaros C (2001) Relationships between terrestrial vertebrate diversity, abundance and availability of coarse woody debris on south-eastern Australian floodplains. *Biological Conservation* **99**, 191-205.

- Maher M (1995) 'A thin line: Should densities of Coolibah and Black Box be controlled in the Western Division of New South Wales?' Report to the Western Lands Commission, Dubbo, NSW.
- Martin TG, McIntyre S, Catterall CP, Possingham HP (2006) Is landscape context important for riparian conservation: birds in grassy woodland? *Biological Conservation* **127**, 201-214.
- Martin TG, Possingham H (2005) Predicting the impact of livestock grazing on birds using foraging height data. *Journal of Applied Ecology* **42**, 400-408.
- McCosker RO (1999) 'Gwydir Wetlands: Ecological Response to Flooding.' Landmax Pty Ltd, Kangaroo Point, Queensland.
- McCosker RO (2000) 'Gwydir watercourse vegetation map.' Report to NSW Department of Land and Water Conservation. Landmax Pty Ltd, Kangaroo Point, Queensland.
- McGinness HM, Arthur AD, Reid JRW (2010) Woodland bird declines in the Murray–Darling Basin: are there links with floodplain change? *The Rangeland Journal* **32**, 315-327.
- MDBC (2007) 'Water audit monitoring report 2005/06' Murray Darling Basin Commission, Canberra.
- Metcalfe LM, Sivertsen DP, Tindall D, Ryan KM (2003) Natural vegetation of the New South Wales wheatbelt (Cobar-Nyngan-Gilgandra, Nymagee-Narromine-Dubbo 1:250 000 vegetation sheets). *Cunninghamia* **8**, 253-284.
- NFRPC (2004a) 'Vegetation communities of the northern floodplains. Book 1: Western Division of Walgett Shire, western New South Wales.' Northern Floodplains Regional Planning Committee, Walgett.
- NFRPC (2004b) 'Vegetation communities of the northern floodplains. Book 1: Brewarrina Shire, western New South Wales.' Northern Floodplains Regional Planning Committee, Walgett.
- NFRPC (2004c) 'Vegetation communities of the northern floodplains. Book 1: Bourke Shire, western New South Wales.' Northern Floodplains Regional Planning Committee, Walgett.
- NSW Scientific Committee (2004) 'Coolibah Black Box Woodland of the northern riverine plains in the Darling Riverine Plains and Brigalow Belt South Bioregions. Final Determination.' NSW Scientific Committee, Sydney.
- NSW Scientific Committee (2007) 'NSW Scientific Committee (2007) Field Inspection of Coolibah-Black Box Woodland 6th–9th February 2007.' NSW Scientific Committee, Sydney.
- NSW Scientific Committee, Mackenzie BDE (2008) 'Floristic analysis of Coolibah Black Box Woodland.' NSW Scientific Committee, Sydney.
- NSW Scientific Committee (2009) 'Coolibah Black Box Woodland of the northern riverine plains in the Darling Riverine Plains and Brigalow Belt South bioregions rejection of a nomination to delist the ecological community. Final Determination.' NSW Scientific Committee, Sydney.
- Peasley B, Walsh A (2001) 'Mapping Vegetation Landscapes of the Moree Shire.' Unpublished NHT Report, Department of Land and Water Conservation, Inverell.
- Pennay M (2002) 'Vertebrate fauna survey, analysis and modelling projects. NSW Western Regional Assessments. Brigalow Belt South stage 2.' Resource and Conservation Assessment Commission. http://www.racac.nsw.gov.au/rfa/wra/western.shtml
- Porteners MF (2006) 'Vegetation Survey of Diamunga, Pinegrove and Old Toulby additions to Culgoa National Park.' Report to the NSW Department of Environment and Conservation, Dubbo.
- Price JN, Berney PJ, Ryder D, Whalley RDB, Gross CL (2011) Disturbance governs dominance of an invasive forb in a temporary wetland. *Oecologia* online early. DOI 10.1007/s00442-011-2027-8
- Reid JRW (1999) 'Threatened and declining birds in the New South Wales Sheep-Wheat Belt: I. Diagnosis, characteristics and management.' CSIRO Wildlife and Ecology, Canberra.
- Roberts J, Marston F (2000) 'Water regime of wetland and floodplain plants in the Murray Darling Basin.' CSIRO Land and Water, Technical report 30-00, Canberra.
- Robertson AI, Rowling RW (2000) Effects of livestock on riparian zone vegetation in an arid Australian dryland river. *Regulated Rivers: Research and Management* **16**, 527-541.
- Sivertsen D, Metcalfe L (2001) 'Northern Wheatbelt vegetation mapping. Unpublished 1:250,000 scale vegetation maps and vegetation descriptions covering northern NSW Wheatbelt.' NSW National Parks and Wildlife Service, Hurstville.
- Skully L (2003) Relationships between vegetation clearance and the introduction of legislation in the Nyngan region, central western NSW. *Ecological Management and Restoration* **4**, 150-153.
- Senate Standing Committee on Rural and Regional Affairs (2006) 'Water policy initiatives. Final report.' Department of the Senate, Parliament House, Canberra.
- Sims NC (2004) The landscape-scale structure and functioning of floodplains. PhD thesis, University of Canberra, Australia.
- Snowy Mountains Engineering Corporation (2005) Coolibah Black Box Woodland: Review of listing as an Endangered Ecological Community. Final report. Prepared for NSW Farmers Association. Snowy Mountains Engineering Corporation, North Sydney.
- Stephens SE, Koons DN, Rotella JJ, Willey DW (2004) Effects of habitat fragmentation on avian nesting success: a review of the evidence at multiple spatial scales. *Biological Conservation* **115**, 101-110.

- Strahan R (1995) 'The Mammals of Australia.' (Reed Books: Sydney)
- Taylor B, Ganf GG (2005) Comparative ecology of two co-occurring floodplain plants: the native *Sporobolus mitchellii* and the exotic *Phyla canescens. Marine and Freshwater Research* **56**, 431-440.
- Thackway R, Creswell ID (1995) (Eds) 'An interim biogeographic regionalisation of Australia: a framework for establishing the national system of reserves.' (Australian Nature Conservation Agency Version 4.0: Canberra)
- Thoms MC (2003) Floodplain river ecosystems: lateral connections and the implications of human interference. *Geomorphology* **56**, 335-349.
- Thoms MC, Sheldon F (2000) Water resource development and hydrological change in a large dryland river: the Barwon-Darling River Australia. *Journal of Hydrology* **228**, 10-21.
- TSSC (2011) Commonwealth Listing Advice on Coolibah Black Box Woodlands of the Darling Riverine Plains and the Brigalow Belt South Bioregions. Threatened Species Scientific Committee.
- Whalley RDB, Price JN, Macdonald MJ, Berney PJ (2011) Drivers of change in the Social-Ecological Systems of the Gwydir Wetlands and Macquarie Marshes in northern New South Wales, Australia. *The Rangeland Journal* **33**, 109-119.
- White M (2001) 'Pre-clearing vegetation mapping of the Moree Shire.' Unpublished report. NSW National Parks and Wildlife Service, Hurstville.
- Young A, Clarke G (2000) Genetics, demography and the viability of fragmented populations. (Cambridge University Press: Cambridge)



# Notice of Determination for Provisional Listing on an Emergency Basis

under the

Threatened Species Conservation Act 1995

The Scientific Committee established under the *Threatened Species Conservation Act 1995* has made a determination for provisional listing, on an emergency basis, of the following species as a critically endangered species under that Act, and, accordingly, Schedule 1A to that Act is taken to have been amended by inserting in Part 1 in alphabetical order in the matter relating to Orchidaceae under the heading "Plants":

Corunastylis sp. Charmhaven (NSW896673)

This Notice commences on the day on which it is published in the Gazette. Dated, this 27th day of September 2012.

Associate Professor Michelle Leishman Chairperson of the Scientific Committee

# Copies of final determination and reasons

Copies of the final determination and the reasons for it are available to members of the public (free of charge) as follows:

- (a) on the Internet at www.environment.nsw.gov.au,
- (b) by contacting the Scientific Committee Unit, by post C/- Office of Environment and Heritage, PO Box 1967, Hurstville BC NSW 1481, by telephone (02) 9585 6940 or by facsimile (02) 9585 6606,
- (c) in person at the Office of Environment and Heritage Information Centre, Level 14, 59–61 Goulburn St, Sydney.

s2012-373-04.d02 Page 1

# **OFFICIAL NOTICES**

# **Roads and Maritime Services**

# **ROAD TRANSPORT (GENERAL) ACT 2005**

Notice under Clause 20 of the Road Transport (Mass, Loading and Access) Regulation 2005

CITY OF BOTANY BAY COUNCIL, in pursuance of Division 4 of Part 2 of the Road Transport (Mass, Loading, Access) Regulation 2005, by this Notice, specify the routes and areas on or in which 25 metre B-Doubles may be used subject to any requirements or conditions set out in the Schedule.

Dated: 26 September 2012.

Ms LARA KIRCHNER, General Manager, City of Botany Bay Council (by delegation from the Minister for Roads)

**SCHEDULE** 

### 1. Citation

This Notice may be cited City of Botany Bay Council 25 Metre B-Double Route Notice No. 01/2012.

### 2. Commencement

This Notice takes effect on the date of gazettal.

### 3. Effect

This Notice remains in force until 1 September 2017, unless it is amended or repealed earlier.

### 4. Application

This Notice applies to those 25 metre B-Double vehicles which comply with Schedule 1 of the Road Transport (Mass, Loading and Access) Regulation 2005 and Schedule 2 of the Road Transport (Vehicle Registration) Regulation 2007.

### 5. Routes

Typ	pe Road Name	Starting Point	Finishing Point	Conditions
251	m Baker Street	Wentworth Avenue, Pagewood	1 Moore Street, Pagewood	Access only permitted left turn from Wentworth Avenue to Baker Street, or left turn from Baker Street to Wentworth Avenue

Notice under the Road Transport (Mass, Loading and Access) Regulation 2005

FAIRFIELD CITY COUNCIL, pursuant to Clause 20 of the Road Transport (Mass, Loading and Access) Regulation 2005, hereby amend the Class 2 B-Double Notice 2010, as published in the *New South Wales Government Gazette* No. 108 on 27 August 2010, at pages 4033 to 4284, as set out in the Schedule of this Notice.

Dated: 21 September 2012.

GENERAL MANAGER
Fairfield City Council
(by delegation from the Minister for Roads)

### **SCHEDULE**

### 1. Citation

This Notice may be cited as the Fairfield City Council Class 2 B-Double (Amendment) Notice No. 2/2012.

### 2. Commencement

This Notice takes effect on and from the date of publication in the New South Wales Government Gazette.

### 3. Effect

This Notice remains in force up to and including 1 September 2015, unless it is repealed earlier.

# 4. Amendment

Insert the following route for the council into the table at Appendix 1.

Туре	Road Name	Starting Point	Finishing Point
25.	Denoci Close.	Elizabeth Street, Wetherill Park.	7-10 Denoci Close, Wetherill Park.

Notice under Clause 20 the Road Transport (Mass, Loading and Access) Regulation 2005

GOSFORD CITY COUNCIL, in pursuance of Division 4 of Part 2 of the Road Transport (Mass, Loading, Access) Regulation 2005, by this Notice, specify the routes and areas on or in which 25 metre B-Double vehicles may be used subject to any requirements or conditions set out in the Schedule.

Date: 17 September 2012.

STEPHEN GLEN, A/General Manager, Gosford City Council (by delegation from the Minister for Roads)

### **SCHEDULE**

### 1. Citation

This Notice may be cited as the Gosford City Council 25 metre B-Double route Notice No. 1/2012.

### 2. Commencement

This Notice takes effect on the date of gazettal.

### 3. Effect

This Notice remains in force until 1 September 2015 unless it is amended or repealed earlier.

### 4. Application

This Notice applies to those 25 metre B-Double vehicles which comply with Schedule 1 of the Road Transport (Mass, Loading and Access) Regulation 2005 and Schedule 2 of the Road Transport (Vehicle Registration) Regulation 2007.

### 5. Routes

Туре	Road No.	Road Name	Starting Point	Finishing Point	Conditions
25	7779	The Scenic Road, Kincumber	Empire Bay Drive (MR349)	Cullens Road	
25	7779	Cullens Road, Kincumber	The Scenic Road	Kincumber Landfill entrance	

Notice under Clause 20 the Road Transport (Mass, Loading and Access) Regulation 2005

GOSFORD CITY COUNCIL, in pursuance of Division 4 of Part 2 of the Road Transport (Mass, Loading, Access) Regulation 2005, by this Notice, specify the routes and areas on or in which 25 metre B-Double vehicles may be used subject to any requirements or conditions set out in the Schedule.

Date: 17 September 2012.

STEPHEN GLEN, A/General Manager, Gosford City Council (by delegation from the Minister for Roads)

### **SCHEDULE**

### 1. Citation

This Notice may be cited as the Gosford City Council 25 metre B-Double route Notice No. 2/2012.

### 2. Commencement

This Notice takes effect on the date of gazettal.

# 3. Effect

This Notice remains in force until 1 September 2015 unless it is amended or repealed earlier.

### 4. Application

This Notice applies to those 25 metre B-Double vehicles which comply with Schedule 1 of the Road Transport (Mass, Loading and Access) Regulation 2005 and Schedule 2 of the Road Transport (Vehicle Registration) Regulation 2007.

### 5. Routes

Туре	Road No.	Road Name	Starting Point	Finishing Point	Conditions
25		Railway Street, Woy Woy	Charlton Street (MR349)	Nagari Road	
25		Nagari Road, Woy Woy	Railway Street	Woy Woy landfill entrance	

Notice under Clause 20 the Road Transport (Mass, Loading and Access) Regulation 2005

MAITLAND CITY COUNCIL, in pursuance of Division 4 of Part 2 of the Road Transport (Mass, Loading, Access) Regulation 2005, by this Notice, specify the routes and areas on or in which 25 metre B-Doubles may be used subject to any requirements or conditions set out in the Schedule.

Date: 25 September 2012.

DAVID EVANS, General Manager, Maitland Council (by delegation from the Minister for Roads)

### **SCHEDULE**

### 1. Citation

This Notice may be cited as Maitland Council 25 metre B-Double route Notice No. 2/2012.

### 2 Commencement

This Notice takes effect on the date of gazettal.

### 3 Effect

This Notice remains in force until 1 September 2015 unless it is amended or repealed earlier.

### 4 Amendment

Delete the following route from the table at Appendix 1, under the heading Part 4 - Hunter Region

Туре	Road No.	Road Name	Start Point	Finish Point	Conditions
25		Glenwood Drive, Thornton	Newcastle/Maitland LGA Boundary	54 Glenwood Drive (Hunter Ready Mix Concrete)	

Insert the following route into the table at Appendix 1, under the heading Part 4 - Hunter Region

Туре	Road No.	Road Name	Start Point	Finish Point	Conditions
25		Glenwood Drive, Thornton	Newcastle/Maitland LGA Boundary	72 Glenwood Drive	

Notice under the Road Transport (Mass, Loading and Access) Regulation 2005

I, Peter Duncan, Chief Executive of Roads and Maritime Services, pursuant to Clause 20 of the Road Transport (Mass, Loading and Access) Regulation 2005, hereby amend the Class 2 Road Train Notice 2012, as published in the *NSW Government Gazette* No. 78 on 27 July 2012 at pages 3490 to 3552, as set out in the Schedule of this Notice.

PETER DUNCAN, Chief Executive, Roads and Maritime Services

### **SCHEDULE**

### 1. Citation

This Notice may be cited as the Roads and Maritime Services Class 2 Road Train (Amendment) Notice No. 3/2012.

### 2. Commencement

This Notice takes effect on and from 5:00 am on 28 October 2012.

### 3. Effect

This Notice remains in force up to and including 10:00 am on 28 October 2012 unless it is repealed earlier.

# 4. Amendment

*Insert* the following routes into the table at Appendix 1, under the heading Part 1 – Approved 36.5 metre Road Train routes.

Туре	Road No.	Road Names	Starting Point	Finishing Point	Conditions
RT	-	Huntingwood Drive Jack Brabham Drive	Huntingwood Drive Huntingwood	Olympic Boulevard, Sydney Olympic Park	1: Applies only to those Road Train and B-Triple combinations participating in the charity event Convoy for Kids 2012.
	HW5	Great Western Highway Wallgrove Road			2: Vehicles must assemble as Road Train and B-Triple Combinations at Huntingwood Drive Huntingwood.
	M4 MR200	Western Motorway Homebush Bay			3: Road Train and B-Triple combinations participating in the convoy must be unladen.
	_	Drive Australia Avenue			4: Road Train and B-Triple combinations participating in
	_	Sarah Durack Avenue			the convoy must not begin travel on the approved route prior to 8:00am.
	_	Olympic Boulevard			5: Road Train and B-Triple Combinations participating in the convoy must have Police escort.
					6: 1 x Pilot vehicle must travel at the front of the Road Train and B-Triple convoy.
					7: 1 x Pilot vehicle must travel at the rear of the Road Train and B-Triple convoy.
					8: Road Train and B-Triple Combinations must disassemble to prescriptive combinations at Sydney Olympic Park at the conclusion of the Convoy for Kids charity event and/or prior to leaving Sydney Olympic Park.
					9: Maximum speed of Road Train and B-Triple combinations travelling under this Notice is restricted to 70kph

Notice under the Road Transport (Mass, Loading and Access) Regulation 2005

I, Peter Duncan, Chief Executive Roads and Maritime Services, pursuant to Clause 20 of the Road Transport (Mass, Loading and Access) Regulation 2005, hereby amend the Class 2 Road Train Notice 2010, as published in the *NSW Government Gazette* No. 78 on 27 July 2012 at pages 3490 to 3552, as set out in the Schedule of this Notice.

PETER DUNCAN, Chief Executive, Roads and Maritime Services

### **SCHEDULE**

#### 1. Citation

This Notice is the Roads and Maritime Services Class 2 Road Train (Amendment) Notice No. 4/2012.

### 2. Commencement

This Notice takes effect on and from the date of publication in the NSW Government Gazette.

### 3. Effect

This Notice remains in force up to and including 31 July 2017 unless it is repealed earlier.

### 4. Amendment

*Delete* the following routes from the table at Appendix 1, under the heading Part 1 – Approved 36.5 metre Road Train Routes Balranald Shire Council.

Туре	Road No.	Road Name	Starting Point	Finishing Point	Conditions
36.5m	514	Oxley Road (Hay Penarie Road)	HW21 Cobb Highway	MR67 Balranald/Ivanhoe Road	

*Insert* the following routes into the table at Appendix 1, under the heading Part 1 – Approved 36.5 metre Road Train Routes South West Region.

Туре	Road No.	Road Name	Starting Point	Finishing Point	Conditions
36.5m	21	Cobb Highway	Nicholas Drive, Moama NSW/Victorian Border	Central Darling/Carrathool Shire Boundary	_

*Insert* the following routes into the table at Appendix 1, under the heading Part 1 – Approved 36.5 metre Road Train Routes Balranald Shire Council.

Туре	Road No.	Road Name	Starting Point	Finishing Point	Conditions
36.5m	514	Oxley Road (Hay Penarie Road)	Balranald/Hay Shire Boundary	MR67 Balranald/Ivanhoe Road	

*Insert* the following routes into the table at Appendix 1, under the heading Part 1 – Approved 36.5 metre Road Train Routes Hay Shire Council.

Туре	Road No.	Road Name	Starting Point	Finishing Point	Conditions
36.5m	514	Oxley Road (Hay Penarie Road)	HW21 Cobb Highway	Balranald/Hay Shire Boundary	

#### ROADS ACT 1993

# LAND ACQUISITION (JUST TERMS COMPENSATION) ACT 1991

Notice of Compulsory Acquisition of Land at Gooloogong in the Cabonne Council area.

Roads and Maritime Services by its delegate declares, with the approval of Her Excellency the Governor, that the land described in the schedule below is acquired by compulsory process under the provisions of the Land Acquisition (Just Terms Compensation) Act 1991 for the purposes of the Roads Act 1993.

T D Craig Manager, Compulsory Acquisition & Road Dedication Roads and Maritime Services

### **SCHEDULE**

ALL those pieces or parcels of Crown land situated in the Cabonne Council area, Parish of Nanami and County of Ashburnham, shown as:

Lot 10 Deposited Plan 1169363, being part of the land in Reserve 84323 for Public Recreation notified in Government Gazette No 72 of 9 August 1963, page 2314 and part of the land in Reserve 750175 for Future Public Requirements notified in Government Gazette No 83 of 29 June 2007, page 4183 and said to be in the possession of the Crown and Gooloogong Recreation Reserve Trust;

Lot 11 Deposited Plan 1169363, being part of the severed residue land in Certificate of Title Volume 1191 Folio 13; and

Lot 12 Deposited Plan 1169363, being part of the severed residue land in Certificate of Title Volume 1191 Folio 13 and part of the land in Reserve 84323 for Public Recreation notified in Government Gazette No 72 of 9 August 1963, page 2314 and said to be in the possession of the Crown and Gooloogong Recreation Reserve Trust.

(RMS Papers: SF2012/9258; RO SF2012/1180)

#### ROADS ACT 1993

# LAND ACQUISITION (JUST TERMS COMPENSATION) ACT 1991

Notice of Compulsory Acquisition of Land at Marsden Park in the Blacktown City Council area

Roads and Maritime Services by its delegate declares, with the approval of Her Excellency the Governor, that the land described in the schedule below is acquired by compulsory process under the provisions of the Land Acquisition (Just Terms Compensation) Act 1991 for the purposes of the Roads Act 1993.

T D Craig Manager, Compulsory Acquisition & Road Dedication Roads and Maritime Services

### **SCHEDULE**

ALL those pieces or parcels of land situated in the Blacktown City Council area, Parish of Gidley and County of Cumberland, shown as:

Lot 49 Deposited Plan 1175138, being part of the land in Certificate of Title 3/17048 and said to be in the possession of Fatidin Pty Limited, St George Bank Limited (mortgagee) and the tenant;

Lot 52 Deposited Plan 1175138, being part of the land in Certificate of Title 7/17048 and said to be in the possession of Rose Mary McAdam and Thomas Stephen McAdam (registered proprietors) and Commonwealth Bank of Australia (mortgagee);

Lot 56 Deposited Plan 1175138, being part of the land in Certificate of Title 1/27536 and said to be in the possession of Sakaki Holdings Pty Limited (registered proprietor) and Westpac Banking Corporation (mortgagee); and

Lot 53 Deposited Plan 1175138, being part of the land in Certificate of Title 4/27536 and said to be in the possession of Alexander Karl Savtchenko (registered proprietor) and St George Bank Limited (mortgagee).

(RMS Papers: SF2012/3147)

# Department of Trade and Investment, Regional Infrastructure and Services

#### COAL MINE HEALTH AND SAFETY ACT 2002

### Instrument of Appointment

I, MARK I. PATERSON, A.O., Director General, Department of Trade and Investment, Regional Infrastructure and Services, pursuant to section 145 of the Coal Mine Health and Safety Act 2002 ('the Act'), hereby:

- (a) revoke all previous appointments, including the appointments published in *New South Wales Government Gazette* No. 5 of 12 January 2007, at page 102; and
- (b) appoint Robert William Regan as Chief Inspector, pursuant to section 145 (1) (a) of the Act; and
- (c) appoint the persons whose names are listed in Schedule 1 as inspectors, pursuant to section 145 (1) (b) of the Act; and
- (d) appoint the persons whose names are listed in Schedule 2 as mine safety officers, pursuant to section 145 (1) (c) of the Act; and
- (e) appoint the persons whose names are listed in Schedule 3 as investigators, pursuant to section 145 (1) (d) of the Act.

### SCHEDULE 1

BARRACLOUGH, William ANDERSON, Ian Charles BENTHAM, Steven Alfred COWAN, Graham William FISHER, Mark Stephen HAMSON, Paul Vincent Carey JERVIS, Gordon David KOPPE, Wouter Johan LEGGETT, Raymond William MACDONALD, Glyn Ranald MAGINNIS, Stanley Ferguson MACPHERSON, David Jospeph MORGAN, Edward Walker NICHOLS, David Johnstone SUNOL, Peter Alsina WAUDBY, John Francis

### **SCHEDULE 2**

MARTIN, Timothy Daniel SCULLY, Paul Gregory

### **SCHEDULE 3**

FREEMAN, Mark William MILLINGTON, Steven James PIGGOTT, Alwyn SMITH, Antony

Dated this 18th day of September 2012.

MARK I. PATERSON, A.O.,
Director General,
Department of Trade and Investment,
Regional Infrastructure and Services
(authority delegated by
Minister for Resources and Energy)

#### **MINERALS**

NOTICE is given that the following applications have been received:

### EXPLORATION LICENCE APPLICATIONS

(T12-1227)

No. 4671, BRIAN LIONEL ROACH, area of 99 units, for Group 1, dated 26 September 2012. (Inverell Mining Division).

(T12-1228)

No. 4672, WOODHAWK REMEDIATION SERVICES PTY LTD (ACN 159 667 197), area of 6 units, for Group 1, dated 26 September 2012. (Orange Mining Division).

(T12-1229)

No. 4673, CARPENTARIA EXPLORATION LIMITED (ACN 095 117 981), area of 100 units, for Group 1, dated 26 September 2012. (Orange Mining Division).

(T12-1230)

No. 4674, AXIS CONSULTANTS PTY LTD (ACN 006 804 708), area of 236 units, for Group 1 and Group 3, dated 26 September 2012. (Armidale Mining Division).

(T12-1231)

No. 4675, AXIS CONSULTANTS PTY LTD (ACN 006 804 708), area of 164 units, for Group 1 and Group 3, dated 26 September 2012. (Armidale Mining Division).

(T12-1232)

No. 4676, AXIS CONSULTANTS PTY LTD (ACN 006 804 708), area of 93 units, for Group 1 and Group 3, dated 26 September 2012. (Coffs Harbour Mining Division).

(T12-1233)

No. 4677, AXIS CONSULTANTS PTY LTD (ACN 006 804 708), area of 25 units, for Group 3, dated 26 September 2012. (Armidale Mining Division).

(T12-1234)

No. 4678, AXIS CONSULTANTS PTY LTD (ACN 006 804 708), area of 91 units, for Group 1 and Group 3, dated 27 September 2012. (Coffs Harbour Mining Division).

(T12-1235)

No. 4679, AUGUR RESOURCES LTD (ACN 106 879 690), area of 50 units, for Group 1, dated 27 September 2012. (Orange Mining Division).

(T12-1236)

No. 4680, AXIS CONSULTANTS PTY LTD (ACN 006 804 708), area of 114 units, for Group 1 and Group 3, dated 26 September 2012. (Armidale Mining Division).

(T12-1237)

No. 4681, THE UPPER HUNTER MINING RESOURCES PTY LIMITED (ACN 160 230 571), area of 26 units, for Group 2, dated 26 September 2012. (Singleton Mining Division).

### (T12-1238)

No. 4682, PEEL MINING LIMITED (ACN 119 343 734), area of 100 units, for Group 1, dated 2 October 2012. (Cobar Mining Division).

The Hon. CHRIS HARTCHER, M.P., Minister for Resources and Energy

NOTICE is given that the following applications have been granted:

#### EXPLORATION LICENCE APPLICATIONS

### (T11-0097)

No. 4217, now Exploration Licence No. 7963, MERRIWA WEST PTY LTD (ACN 147 439 325), County of Bligh, Map Sheets (8833, 8834), area of 100 units, for Group 1 and Group 6, dated 13 September 2012, for a term until 13 September 2014.

### (T12-1042)

No. 4498, now Exploration Licence No. 7966, ALLOY RESOURCES LIMITED (ACN 109 361 195), Counties of Bland and Harden, Map Sheets (8528, 8529), area of 61 units, for Group 1, dated 21 September 2012, for a term until 21 September 2014.

The Hon. CHRIS HARTCHER, M.P., Minister for Resources and Energy

NOTICE is given that the following applications for renewal have been received:

### (T02-0071)

Exploration Licence No. 6001, PEREGRINE MINERAL SANDS PTY LTD (ACN 009 307 591), area of 62 units. Application for renewal received 28 September 2012.

# (Z10-5961)

Exploration Licence No. 6003, BIG ISLAND MINING PTY LTD (ACN 112 787 470), area of 29 units. Application for renewal received 26 September 2012.

### (Z10-3930)

Exploration Licence No. 6007, LITHGOW COAL COMPANY PTY LIMITED (ACN 073 632 952), area of 139.6 hectares. Application for renewal received 26 September 2012.

### (Z12-4814)

Exploration Licence No. 6311, AUGUR RESOURCES LTD (ACN 106 879 690) AND ZODIAC RESOURCES PTY LTD (ACN 147 515 839), area of 49 units. Application for renewal received 24 September 2012.

### (Z12-4846)

Exploration Licence No. 7621, ENHANCE PLACE PTY LIMITED (ACN 077 105 867), area of 313 hectares. Application for renewal received 28 September 2012.

The Hon. CHRIS HARTCHER, M.P., Minister for Resources and Energy

# WITHDRAWAL OF APPLICATIONS FOR RENEWAL

NOTICE is given that the applications for renewal in respect of the following authorities have been withdrawn:

### (Z07-0366)

Exploration Licence No. 7060, NEWMONT EXPLORATION PTY LTD (ACN 006 306 690), County of Wellington, Map Sheet (8632), area of 9 units. The authority ceased to have effect on 25 September 2012.

### (T09-0146)

Exploration Licence No. 7434, NEWMONT EXPLORATION PTY LTD (ACN 006 306 690), County of Cunningham, Map Sheet (8432), area of 5 units. The authority ceased to have effect on 25 September 2012.

The Hon. CHRIS HARTCHER, M.P., Minister for Resources and Energy

# CANCELLATION OF AUTHORITIES AT REQUEST OF HOLDERS

NOTICE is given that the following authorities have been cancelled:

### (T09-0089)

Exploration Licence No. 7392, NEWMONT EXPLORATION PTY LTD (ACN 006 306 690), County of Gordon and County of Wellington, Map Sheet (8632), area of 8 units. Cancellation took effect on 26 September 2012.

### (T10-0167)

Exploration Licence No. 7637, ILUKA RESOURCES LIMITED (ACN 008 675 018), County of Menindee and County of Windeyer, Map Sheets (7132, 7232, 7233), area of 483 units. Cancellation took effect on 25 September 2012.

### (T10-0052)

Exploration Licence No. 7662, NEWMONT EXPLORATION PTY LTD (ACN 006 306 690), County of Phillip, Map Sheet (8833), area of 30 units. Cancellation took effect on 26 September 2012.

### (T11-0112)

Exploration Licence No. 7843, GOSSAN HILL GOLD LIMITED (ACN 147 329 833), County of Clarendon, Map Sheet (8527), area of 9 units. Cancellation took effect on 20 September 2012.

The Hon. CHRIS HARTCHER, M.P., Minister for Resources and Energy

# PRIMARY INDUSTRIES

### ANIMAL DISEASES AND ANINMAL PESTS (EMERGENCY OUTBREAKS) ACT 1991

Section 29 Notice

3rd Further Extension of Importation Order – Abalone (No. 7)

I, THERESE MARGARET WRIGHT, Deputy Chief Veterinary Officer, with the powers the Minister has delegated to me pursuant to section 67 of the Animal Diseases and Animal Pests (Emergency Outbreaks) Act 1991 ('the Act') and pursuant to sections 28 and 29 of the Act extend the operation of the importation order titled "Importation Order – Abalone (No. 7)" dated 15 June 2012 and published in the *NSW Government Gazette* No. 62 on 18 June 2012 at pages 2475–2477 for a further period of 30 days from the date this notice is published in the Gazette.

Dated this 27th day of September 2012.

THERESE MARGARET WRIGHT, Deputy Chief Veterinary Officer

Note: The importation order titled "Importation Order – Abalone (No. 7)" dated 15 June 2012 was previously extended by extension notice titled "2nd Further Extension of Importation Order – Abalone (No. 7)" dated 3 September 2012 and published in *NSW Government Gazette* No. 90 on 7 September 2012 at page 3905.

# **FISHERIES MANAGEMENT ACT 1994**

Section 8 Notification

Catch and Release Fishing Closure for Waters Adjacent to the Jabour Weir on the Richmond River

I, GEOFF ALLAN, Executive Director, Fisheries NSW, with the delegated authority of the Minister for Primary Industries and the Director-General of the Department of Trade and Investment, Regional Infrastructure and Services pursuant to sections 227 and 228 of the Fisheries Management Act 1994 ("the Act") and pursuant to section 8 of the Act, do by this notification prohibit the taking of any species of fish by any fishing method from all waters in the Richmond River within an area bounded by 50 metres upstream and 200 metres downstream of the weir face at Jabour Weir except by the methods of fishing specified in Column 1 of the Schedule in accordance with the conditions specified in Column 2 of the Schedule.

### **SCHEDULE**

Column 1 – Fishing method	Column 2 – Conditions
Up to two hand held lines with no more than two single hooks or two artificial flies or lures (with up to three hooks attached to a lure)	<ol> <li>Any fish taken upstream of the weir must be released immediately and with the least possible harm.</li> <li>Any fish taken downstream of the weir must be released with the least possible harm:         <ul> <li>(a) immediately; or</li> <li>(b) as soon as possible upstream of the weir and within the area the subject of the fishing closure.</li> </ul> </li> </ol>

This notification is effective for a period of 5 years from the date of publication of this notification.

Notes: The purpose of this fishing closure is to protect fish attempting to move upstream through the fishway and in particular to protect aggregations of Australian bass on their post spawning upstream migration.

Dated this 2nd day of October 2012.

DR GEOFF ALLAN,
Executive Director, Fisheries NSW,
Department of Primary Industries

(an office within the Department of Trade and Investment Regional Infrastructure and Services)

# **LANDS**

# DUBBO CROWN LANDS OFFICE 45 Wingewarra Street (PO Box 1840), Dubbo NSW 2830 Phone: (02) 6883 3300 Fax: (02) 6884 2067

### **ROADS ACT 1993**

**ORDER** 

Transfer of a Crown Road to a Council

IN pursuance of the provisions of section 151, Roads Act 1993, the Crown roads specified in Schedule 1 is hereby transferred to the Roads Authority specified in Schedule 2 hereunder, as from the date of publication of this notice and as from the date, the road specified in Schedule 1, ceases to be Crown road.

ANDREW STONER, M.P., Minister for Regional Infrastructure and Services

### SCHEDULE 1

Parish – The Plains; County – Oxley; Local Government Authority – Bogan Shire Council

The Crown public road 40.233 metres wide through Lot 5, DP 755311 in an east-west configuration (east of Tottenham Road) and the western 2.5km of road north of Lot 2, DP 755311, known locally as Simpsons Road.

Width to be Transferred: The whole.

# SCHEDULE 2

Roads Authority: Bogan Shire Council.

Reference: 12/05391. Council Reference: AQ.

# **GRAFTON OFFICE**

#### 49-51 Victoria Street (PO Box 272), Grafton NSW 2460 Phone: (02) 6640 3400 Fax: (02) 6642 5375

# APPOINTMENT OF ADMINISTRATOR TO MANAGE A RESERVE TRUST

PURSUANT to section 117, Crown Lands Act 1989, the person specified in Column 1 of the Schedule hereunder, is appointed as administrator for the term also specified, of the reserve trust specified opposite thereto in Column 2, which is trustee of the reserve, or part(s) of the reserves referred to in Column 3 of the Schedule.

> KATRINA HODGKINSON, M.P., Minister for Primary Industries

# **SCHEDULE**

Column 1 Jim BOLGER. Column 2 North Coast Accommodation Trust.

Column 3

Reserve No.: 1013529. Public Purpose: Tourist facilities and services. Notified: 25 May 2007. File No.: 09/07091.

Reserve No.: 8920. Public Purpose: Pilot station. Notified: 4 May 1889. File No.: 09/07091.

Reserve No.: 64933. Public Purpose: Public recreation and resting

Notified: 23 November 1934.

File No.: 09/07091. Reserve No.: 75324. Public Purpose: Future public requirements. Notified: 5 September 1952.

Reserve No.: 140026. Public Purpose: Public recreation and preservation of native flora.

Notified: 11 September 1987.

File No.: 09/07091. Reserve No.: 89602.

File No.: 09/07091.

Public Purpose: Girl Guides. Notified: 3 October 1975.

File No.: 09/07091.

Reserve No.: 1003022. Public Purpose:

Environmental protection. Notified: 6 September 2002. File No.: 09/07091.

Reserve No.: 140081. Public Purpose:

Accommodation and caravan park.

Notified: 5 March 1993. File No.: 09/07091.

Reserve No.: 75925. Public Purpose: Public

recreation.

Notified: 15 May 1953. File No.: 09/07091.

Reserve No.: 49122. Public Purpose: Preservation of native flora and public

recreation.

Column 1 Column 2 Column 3

Notified: 30 July 1913. File No.: 09/07091. Reserve No.: 74701. Public Purpose: Public recreation.

Notified: 18 January 1952. File No.: 09/07091.

Reserve No.: 82999. Public Purpose: Resting place and public recreation. Notified: 6 January 1961. File No.: 09/07091.

Reserve No.: 91536. Public Purpose: Caravan and camping park. Notified: 17 August 1979. File No.: 09/07091.

Part Reserve No.: 55008. Public Purpose: Public

recreation.

Notified: 9 December 1921.

File No.: 09/07091. Part Reserve No.: 64746.

Public Purpose: Public

recreation and resting place.

Notified: 14 September 1934.

File No.: 09/07091.

Part Reserve No.: 82783. Public Purpose: Public

recreation. Notified: 9 September 1960.

File No.: 09/07091. Part Reserve No.: 82910.

Public Purpose: Public recreation.

Notified: 18 November 1960.

File No.: 09/07091. Part Reserve No.: 84696. Public Purpose: Public buildings.

Notified: 10 January 1964. File No.: 09/07091.

Part Reserve No.: 84107. Public Purpose: Public recreation and resting

place.

Notified: 14 December 1962.

File No.: 09/07091.

Part Reserve No.: 1012196. Public Purpose: Access, public requirements, rural services, tourism purposes and environmental and heritage conservation.

Notified: 1 September 2006. File No.: 09/07091.

Reserve No.: 76856. Public Purpose: Public recreation and camping and camping park. Notified: 25 June 1954.

File No.: 09/07091.

Column 1 Column 2 Column 3

> Reserve No.: 83995. Public Purpose: Camping and public recreation. Notified: 21 September 1962. File No.: 09/07091.

Part Reserve No.: 81643. Public Purpose: Public recreation. Notified: 5 June 1959. File No.: 09/07091.

Part Reserve No.: 82780. Public Purpose: Future public requirements. Notified: 9 September 1960. File No.: 09/07091.

For a term commencing 1 October 2012 and expiring 31 March 2013.

# APPOINTMENT OF ADMINISTRATOR TO MANAGE A RESERVE TRUST

PURSUANT to section 117, Crown Lands Act 1989, the person specified in Column 1 of the Schedules hereunder, is appointed as administrator for the term also specified, of the reserve trust specified opposite thereto in Column 2, which is trustee of the reserve referred to in Column 3 of the Schedules.

> ANDREW STONER, M.P., Minister for Regional Infrastructure and Services

### SCHEDULE 1

Column 1 Jim BOLGER. Column 2

Park Reserve

Boambee Creek Trust.

Column 3 Reserve No.: 84835.

Public Purpose: Public recreation.

Notified: 10 April 1964. File No.: 09/07091.

For a term commencing 1 October 2012 and expiring 31 March 2013.

### SCHEDULE 2

Column 1 Jim BOLGER. Column 2

Bellinger Heads Holiday Parks Trust.

Column 3

Reserve No.: 140084. Public Purpose: Caravan

park.

Notified: 3 September 1993. Reserve No.: 82452. Public Purpose: Public

recreation.

Notified: 1 April 1960. File No.: 09/07091.

Part Reserve No.: 37514. Public Purpose: Public

recreation.

Notified: 23 April 1904. File No.: 09/18172.

For a term commencing 1 October 2012 and expiring 31 March 2013.

### **ERRATUM**

IN the notification appearing in the New South Wales Government Gazette No. 94, Folio 4012, of 21 September 2012, under the heading "APPOINTMENT OF RESERVE TRUST AS TRUSTEE OF A RESERVE", under Column 2, replace "part Lot 43, DP 729272" and insert the words "part Lot 423, DP 729272".

> ANDREW STONER, M.P., Minister for Regional Infrastructure and Services

### NOTIFICATION OF CLOSING OF A ROAD

IN pursuance of the provisions of the Roads Act 1993, the road hereunder described is closed and the lands comprised therein cease to be public road and the rights of passage and access that previously existed in relation to the road is extinguished. Upon closing, title to the land, comprising the former public road, vests in the body specified in the Schedule hereunder.

ANDREW STONER, M.P.,

Minister for Regional Infrastructure and Services

# Description

Parish – Newrybar; County – Rous; Land District - Lismore; L.G.A. - Ballina

Road Closed: Lot 1, DP 1154197.

File No.: 08/0465.

#### Schedule

On closing, the land within Lot 1, DP 1154197 remains vested in the State of New South Wales as Crown Land.

### NOTICE OF INTENTION TO GRANT A LEASE OVER RESERVED LAND

PURSUANT to section 34A(2)(b) of the Crown Lands Act 1989, it is notified that the Minister for Lands intends to create a relevant interest by way of a lease for the purposes specified in Column 1 of the Schedule to the party specified in Column 2 of the Schedule in respect of the Reserve specified in Column 3 of the Schedule.

> ANDREW STONER, M.P., Minister for Regional Infrastructure and Services

# **SCHEDULE**

Column 1 Car park.

Column 2 State Property Authority.

Column 3 Part Reserve No. 84696, being Lot 1, DP 1179248.

Purpose: Public buildings. Notified: 10 January 1964. Land District: Grafton. Local Government Area: Clarence Valley Council. Parish: Great Marlow. County: Clarence. Locality: Grafton.

File No.: 11/08852-02.

# MAITLAND OFFICE

# Corner Newcastle Road and Banks Street (PO Box 6), East Maitland NSW 2323 Phone: (02) 4937 9300 Fax: (02) 4934 2252

### **ROADS ACT 1993**

### **ORDER**

Transfer of a Crown Road to a Council

IN pursuance of the provisions of section 151, Roads Act 1993, the Crown road specified in Schedule 1 is transferred to the Roads Authority specified in Schedule 2 hereunder, as from the date of publication of this notice and as from that date, the road specified in Schedule 1 ceases to be a Crown road.

ANDREW STONER, M.P., Minister for Regional Infrastructure and Services

### SCHEDULE 1

Parish – Popran; County – Northumberland; Land District – Gosford; Local Government Area – Gosford

The section of Crown public road being part of Holy Cross Road (about 320 metres west from the intersection with Goolara Road), at Mangrove Mountain, as shown by solid red colour on the diagram hereunder.



# SCHEDULE 2

Roads Authority: Gosford City Council.

Council's Reference: 11854044.

Crown Lands File Reference: 12/06792.

### **ROADS ACT 1993**

### **ORDER**

Transfer of a Crown Road to a Council

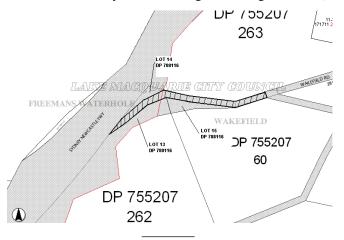
IN pursuance of the provisions of section 151, Roads Act 1993, the Crown road specified in Schedule 1 is hereby transferred to the Roads Authority specified in Schedule 2 hereunder, as from the date of publication of this notice and as from that date, the road specified in Schedule 1 ceases to be Crown road.

ANDREW STONER, M.P., Minister for Regional Infrastructure and Services

### SCHEDULE 1

Parish – Awaba; County – Northumberland; Land District – Newcastle; Local Government Area – Lake Macquarie City Council

That part of the Crown public road known as Wakefield Road 20.115 metres wide and variable width, adjoining Lot 60, DP 755207; Lot 13, DP 788116 and Lot 15, DP 788116 and having a total area of about 1 hectare at Wakefield (being the section shown by black hatching on the diagram below).



### **SCHEDULE 2**

Roads Authority: Lake Macquarie City Council.

File No.: 11/07340, W506499.

### **NEWCASTLE OFFICE**

# 437 Hunter Street, Newcastle NSW 2300 (PO Box 2185, Dangar NSW 2309 Phone: (02) 4925 4104 Fax: (02) 4925 3517

### NOTIFICATION OF CLOSING OF A ROAD

IN pursuance of the provisions of the Roads Act 1993, the road hereunder described is closed and the lands comprised therein cease to be public road and the rights of passage and access that previously existed in relation to the road is extinguished. Upon closing, title to the land, comprising the former public road, vests in the body specified in the Schedule hereunder.

ANDREW STONER, M.P.,

Minister for Regional Infrastructure and Services

Description

Parish – Bala; County – King; Land District – Boorowa; L.G.A. – Boorowa

Road Closed: Lots 1 and 2, DP 1178089.

File Nos: GB07 H 381 and 07/5480: ER.

Schedule

On closing, the land within Lots 1 and 2, DP 1178089 remains vested in the State of New South Wales as Crown Land.

Description

Parish – Nanima; County – Forbes; Land District – Forbes; L.G.A. – Forbes

Road Closed: Lot 1, DP 1178708.

File No.: 12/05026: NB.

Schedule

On closing, the land within Lot 1, DP 1178708 remains vested in the State of New South Wales as Crown Land.

Description

Parish – Mingelo; County – Narromine; Land District – Parkes; L.G.A. – Parkes

Road Closed: Lots 1-2, DP 1178088.

File No.: 10/05666 : AD.

Schedule

On closing, the land within Lots 1-2, DP 1178088 remains vested in the State of New South Wales as Crown Land.

Description

Parish – Yarran; County – Bland; Land District – Young; L.G.A. – Young

Road Closed: Lot 1, DP 1177791.

File No.: 07/4402:JT.

Schedule

On closing, the land within Lot 1, DP 1177791 remains vested in the State of New South Wales as Crown Land.

Description

Parish – Lemington; County – Hunter; Land District – Singleton; L.G.A. – Singleton

Road Closed: Lot 1, DP 1177768.

File No.: 12/03431.

Schedule

On closing, the land within Lot 1, DP 1177768 remains vested in the State of New South Wales as Crown Land.

Description

Parish – Tintern; County – Bathurst; Land District – Cowra; L.G.A. – Cowra

Road Closed: Lot 1, DP 1175504.

File No.: 12/00308.

Schedule

On closing, the land within Lot 1, DP 1175504 remains vested in the State of New South Wales as Crown Land.

Description

Parishes – Olney and Opton; County – King; Land District – Boorowa; L.G.A. – Boorowa

Road Closed: Lots 1 and 2, DP 1178246 (subject to an easement and right of carriageway created by Deposited Plan 1178246).

File No.: GB07H498, 12/02891:BA.

Schedule

On closing, the land within Lots 1 and 2, DP 1178246 remains vested in the State of New South Wales as Crown Land.

### **NOWRA OFFICE**

# 5 O'Keefe Avenue (PO Box 309), Nowra NSW 2541

# Phone: (02) 4428 9100 Fax: (02) 4421 2172

### NOTIFICATION OF CLOSING OF A ROAD

IN pursuance of the provisions of the Roads Act 1993, the road hereunder described is closed and the lands comprised therein cease to be public road and the rights of passage and access that previously existed in relation to the road is extinguished. Upon closing, title to the land, comprising the former public road, vests in the body specified in the Schedule hereunder.

ANDREW STONER, M.P., Minister for Regional Infrastructure and Services

# Description

Parish – Michelago; County – Beresford; Land District – Goulburn; L.G.A. – Cooma-Monaro

Road Closed: Lot 1, DP 1166330.

File No.: 07/5884.

### Schedule

On closing, the land within Lot 1, DP 1166330 remains vested in the State of New South Wales as Crown Land.

### Description

Parish – Kiama; County – Camden; Land District – Kiama; L.G.A. – Kiama

Road Closed: Lot 1, DP 1178500.

File No.: 11/01667.

### Schedule

On closing, the land within Lot 1, DP 1178500 remains vested in the State of New South Wales as Crown Land.

### Description

Parish – Breadalbane; County – Argyle; Land District – Goulburn; L.G.A. – Goulburn Mulwaree

Road Closed: Lot 2, DP 1177274.

File No.: 12/01792.

### Schedule

On closing, the land within Lot 2, DP 1177274 remains vested in the State of New South Wales as Crown Land.

### Description

Parish – Cathcart; County – Wellesley; Land District – Bombala; L.G.A. – Bombala

Road Closed: Lot 1, DP 1177970.

File No.: GB07 H 414.

#### Schedule

On closing, the land within Lot 1, DP 1177970 remains vested in the State of New South Wales as Crown Land.

# **ORANGE OFFICE**

# 92 Kite Street (PO Box 2146), Orange NSW 2800 Phone: (02) 6391 4300 Fax: (02) 6362 3896

### **ROADS ACT 1993**

### **ORDER**

Transfer of Crown Road to Council

IN pursuance of the provisions of section 151, Roads Act 1993, the Crown public roads specified in Schedule 1 are transferred to the Roads Authority specified in Schedule 2 hereunder, as from the date of publication of this notice and as from that date, the roads specified in Schedule 1 cease to be Crown public roads.

ANDREW STONER, M.P., Minister for Regional Infrastructure and Services

# SCHEDULE 1

Parish – Falnash; County – Cook; Land District – Lithgow; Locality – Portland

Sloggets Lane (shown highlighted red on diagram below).



### **SCHEDULE 2**

Roads Authority: Lithgow City Council. Crown Lands Reference: 12/06789. Council Reference: Sloggets Lane.

DISSOLUTION OF RESERVE TRUST

PURSUANT to section 92(3) of the Crown Lands Act 1989, the reserve trust specified in Column 1 of the Schedule hereunder, which was established in respect of the reserve specified opposite thereto in Column 2 of the Schedule, is dissolved.

ANDREW STONER, M.P., Minister for Regional Infrastructure and Services

# **SCHEDULE**

Column 1 Column 2

Dargan Creek Reserve Trust. Reserve No.: 1014490.

Public Purpose: Public |

recreation.

Notified: 29 February 2008.

File No.: 08/1817.

# REVOCATION OF RESERVATION OF CROWN LAND

PURSUANT to section 90 of the Crown Lands Act 1989, the reservations of Crown Land specified in Column 1 of the Schedule hereunder, are revoked to the extent specified opposite thereto in Column 2 of the Schedule.

ANDREW STONER, M.P., Minister for Regional Infrastructure and Services

### **SCHEDULE**

Column 1

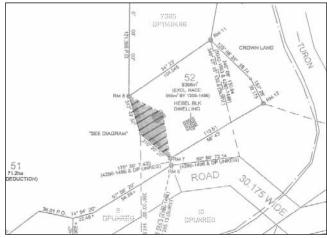
Land District: Bathurst. Local Government Area: Bathurst Regional. Locality: Sofala. Reserve No.: 97960. Public Purpose: Public recreation.

Notified: 25 October 1985. Reserve No.: 1014468. Public Purpose: Access, Public recreation, rural services, tourism purposes, environmental and heritage conservation.

Notified: 13 June 2008. File No.: 11/04279.

Column 2

Lot PT 5, DP No. 755800, Parish Waterbeach, County Roxburgh, an area of approximately 1260 square metres as defined by the area shaded grey with black hatching in the diagram below (shown as part of proposed Lot 52 in unregistered plan of subdivision of Lot 5 in DP 755800 and Lot 56 in DP 755800).



Note: Following part revocation of the reserves identified in Column 1, it is intended to sell the parcel of Crown Land identified in Column 2 by private treaty sale.

# SYDNEY METROPOLITAN OFFICE

# Level 12, Macquarie Tower, 10 Valentine Avenue, Parramatta 2150 (PO Box 3935, Parramatta NSW 2124)

Phone: (02) 8836 5300 Fax: (02) 8836 5365

# NOTIFICATION OF CLOSING OF ROAD

IN pursuance of the provisions of the Roads Act 1993, the roads hereunder described are closed and the land comprised therein cease to be public roads and the rights of passage and access that previously existed in relation to the roads are extinguished. Upon closing, title to the land comprising the former public roads vest in the body specified in the Schedule hereunder.

ANDREW STONER, M.P., Minister for Regional Infrastructure and Services

### Description

Parish – Gidley; County – Cumberland; Land District – Windsor; Local Government Area – Blacktown

Road Closed: Lot 1, DP 1178934, at Glenwood.

File No.: 09/00684.

#### Schedule

On closing, title for the land in Lot 1, DP 1178934, remains vested in Blacktown City Council as operational land.

The road is closed subject to the easement for underground cables 3 wide (whole lot), the easement to drain water 3 wide (whole of lot), as shown in DP 1178934.

### Description

Parish – Prospect; County – Cumberland; Land District – Metropolitan; Local Government Area – Blacktown

Road Closed: Lot 1, DP 1178279, at Arndell Park.

File No.: 10/04385.

#### Schedule

On closing, title for the land in Lot 1, DP 1178279, remains vested in Blacktown City Council as operational land.

### Description

Parish – Alexandria; County – Cumberland; Land District – Metropolitan; Local Government Area – Woollahra

Road Closed: Lot 1, DP 1175450, at Darling Point.

File No.: MN06 H 241.

### Schedule

On closing, title for the land in Lot 1, DP 1178934, remains vested in Woollahra Municipal Council as operational land.

The road is closed subject to the easement for access and support, the easement to drain water, the easement for electricity and other purposes, easement for right of carriageway variable width, as shown in DP 1175450.

# **TAMWORTH OFFICE**

25-27 Fitzroy Street (PO Box 535), Tamworth NSW 2340 Phone: (02) 6764 5100 Fax: (02) 6766 3805

# NOTICE OF PUBLIC PURPOSE PURSUANT TO SECTION 34A(2)(b) OF THE CROWN LANDS ACT 1989

PURSUANT to section 34A(2)(b) of the Crown Lands Act 1989, the Crown reserve specified in Column 2 of the Schedules is to be occupied for the additional purpose specified in Column 1 of the Schedules.

ANDREW STONER, M.P.,

Minister for Regional Infrastructure and Services

### SCHEDULE 1

Column 1 Column 2

Access#. Reserve No.: 52886. Rural services#. Public Purpose: Travelling

stock.

Notified: 5 July 1918. File No.: 11/09209.

# SCHEDULE 2

Column 1 Column 2

Access#. Reserve No.: 20814. Rural services#. Public Purpose: Travelling

stock.

Notified: 19 May 1894. File No.: 11/09209.

# SCHEDULE 3

Column 1 Column 2

Access#. Reserve No.: 31105. Rural services#. Public Purpose: Travelling

stock.

Notified: 30 June 1900. File No.: 11/09209.

Note: #Relevant Interest – to accommodate activities by Coalworks (Vickery South) Pty Ltd as authorised under section 34A of the Crown Lands Act 1989.

#### TAREE OFFICE

# 98 Victoria Street (PO Box 440), Taree NSW 2430 Phone: (02) 6591 3500 Fax: (02) 6552 2816

#### DISSOLUTION OF RESERVE TRUST

# PURSUANT to section 92(3) of the Crown Lands Act 1989, the reserve trust specified in Column 1 of the Schedule

hereunder, which was established in respect of the reserve specified opposite thereto in Column 2 of the Schedule, is dissolved.

> ANDREW STONER, M.P., Minister for Regional Infrastructure and Services

#### **SCHEDULE**

#### Column 1

Manning and Lake Street Community Reserve (R96478)Trust. Assigned name notified in the *New South Wales Government Gazette* of 19 September 2003 (Folio 9455).

For Trust notified in the *New South Wales Government Gazette* of 26 November 1982
(Folio 4466).
File Nos: TE 83 R12
and TE 98 R11.

#### Column 2

Reserve No.: 96478. For public recreation and community purposes. Notified in the *New South Wales Government Gazette* of 26 November 1982 (Folio 4482).

Allotment 4, section 11A, DP 795005. Land District: Taree. Local Government Area: Great Lakes. Parish and Village: Tuncurry. County: Gloucester.

Area: 790.4 square metres.

#### NOTIFICATION OF CLOSING OF A ROAD

IN pursuance of the provisions of the Roads Act 1993, the road hereunder described is closed and the lands comprised therein cease to be public road and the rights of passage and access that previously existed in relation to the road is extinguished. Upon closing, title to the land, comprising the former public road, vests in the body specified in the Schedule hereunder.

#### ANDREW STONER, M.P.,

Minister for Regional Infrastructure and Services

#### Description

Parish – Beranghi; County – Macquarie; Land District – Kempsey; L.G.A. – Kempsey

Road Closed: Lot 69, DP 1165099 and Lot 1, DP 1178476.

File No.: 10/05330.

#### Schedule

On closing, the land within Lot 69, DP 1165099 and Lot 1, DP 1178476 remains vested in the State of New South Wales as Crown Land.

#### WAGGA WAGGA OFFICE

Corner Johnston and Tarcutta Streets (PO Box 60), Wagga Wagga NSW 2650 Phone: (02) 6937 2700 Fax: (02) 6921 1851

#### NOTIFICATION OF CLOSING OF A ROAD

IN pursuance of the provisions of the Roads Act 1993, the road hereunder described is closed and the lands comprised therein cease to be public road and the rights of passage and access that previously existed in relation to the road is extinguished. Upon closing, title to the land, comprising the former public road, vests in the body specified in the Schedule hereunder.

ANDREW STONER, M.P., Minister for Regional Infrastructure and Services

Description

Parish – Bundawarrah; County – Bland; Land District – Temora; L.G.A. – Temora

Road Closed: Lot 4, DP 1175900.

File No.: 11/12965.

Schedule

On closing, the land within Lot 4, DP 1175900 remains vested in the State of New South Wales as Crown Land.

#### WESTERN REGION OFFICE

### 45 Wingewarra Street (PO Box 1840), Dubbo NSW 2830

Phone: (02) 6883 5400 Fax: (02) 6884 2067

## REVOCATION OF RESERVATION OF CROWN LAND

PURSUANT to section 90 of the Crown Lands Act 1989, the reservation of Crown Land specified in Column 1 of the Schedule hereunder, is revoked to the extent specified opposite thereto in Column 2 of the Schedule.

ANDREW STONER, M.P., Minister for Regional Infrastructure and Services

The part within Lot 28, DP

1174784 for an area of 2.53

hectares.

#### **SCHEDULE**

Column 1 Column 2

Reserve No.: 81797. Those parts within Lots 24, Purpose: Regeneration area. Notified: 24 July 1959. Those parts within Lots 24, 26 and 35, DP 1174784 for an area of 30.99 hectares.

Locality: Cobar. Parish: Cobar. County: Robinson. File No.: WL01 R 6.

Reserve No.: 88550. Purpose: Regeneration area. Notified: 7 April 1972.

Locality: Cobar.
Parish: Cobar.
County: Robinson.
File No.: WL98 R 1033.

## DEDICATION OF CROWN LAND AS PUBLIC ROAD

PURSUANT to section 12 of the Roads Act, 1993, the Crown Land described hereunder is, from the date of publication of this notice, dedicated as public road. The public road hereby dedicated is declared not to be Crown road within the meaning of the Roads Act 1993.

ANDREW STONER, M.P., Minister for Regional Infrastructure and Services

#### Descriptions

County – Robinson; Administrative District – Cobar; Shire of Cobar

Lot 24, DP 1174784; Lot 26, DP 1174784; Lot 35, DP 1174784 and Lot 28, DP 1174784.

Note: Affected parts of Crown Reserves 81797 and 88550 are hereby revoked.

File No.: 11/13570.

#### WATER

#### WATER ACT 1912

APPLICATIONS for a licence, under section 113 of Part 5 of the Water Act 1912, as amended, has been received as follows:

THE COAST GOLF AND RECREATION CLUB LIMITED for a bore on Lot 98, DP 270427, Parish of Botany, County of Cumberland, for water supply for recreation (greens and tees) and industrial (machinery shed) purposes and the irrigation of 20.0 hectares (requested entitlement 65.0 megalitres) (new licence). (Reference: 10BL604866).

George Joseph BAUTOVICH and Joan Marie BAUTOVICH for four (4) bores on Lot 135, DP 750014, Parish of Eden Forest, County of Argyle, for water supply for stock and domestic purposes and the irrigation of 55.0 hectares (olive tree plantations, vineyards and pasture) (requested entitlement of 193.0 megalitres) (new licence) (in lieu of previous notice appearing in *New South Wales Government Gazette* No. 40, dated 13 April 2012). (Reference: 10BL604751).

Any inquiries should be directed to (02) 8838 7531.

Written objections, from any local occupier or statutory authority, specifying grounds and how their interests are affected, must be lodged with the NSW Office of Water, PO Box 3720, Parramatta NSW 2124, within 28 days of this publication.

WAYNE CONNERS, Senior Licensing Officer

#### WATER ACT 1912

AN application for a controlled works approval under section 167, Part 8, within a proclaimed (declared) local area under section 5 (4) of the Water Act 1912, has been received from:

EWENMAR PASTORAL CO PTY LIMITED for a controlled work (existing supply channel) on the Macquarie River Floodplain, Lots 58, 59, 80 and 81, DP 752567, Parish of Ewenmar, County of Carrigan, for prevention of inundation (new approval). (Reference: 80CW809663).

Any inquiries should be directed to Mark Campbell (02) 6841 7408.

Written objections, from any local occupier or statutory authority, specifying grounds and how their interests are affected, must be lodged with the NSW Office of Water, PO Box 717, Dubbo NSW 2830, within 28 days of this publication.

RICHARD WHEATLEY, Senior Licensing Officer

### **Other Notices**

#### ASSOCIATIONS INCORPORATION ACT 2009

Reinstatement of Cancelled Association Pursuant to Section 84

TAKE notice that the incorporation of AUSTRALIAN SOCIETY OF LACEMAKERS OF CALAIS INCORPORATED (Y2651913) cancelled on 21 January 2011 is reinstated pursuant to section 84 of the Associations Incorporation Act 2009.

Dated this 28th day of September 2012.

#### ROBYNE LUNNEY.

Manager, Case Management, Registry of Co-operatives & Associations, NSW Fair Trading, Department of Finance & Services

#### ASSOCIATIONS INCORPORATION ACT 2009

Reinstatement of Cancelled Association Pursuant to Section 84

TAKE notice that the incorporation of NEWPORT RUGBY CLUB INC (Y0361348) cancelled on 25 July 2008 is reinstated pursuant to section 84 of the Associations Incorporation Act 2009.

Dated this 28th day of September 2012.

#### ROBYNE LUNNEY,

Manager, Case Management, Registry of Co-operatives & Associations, NSW Fair Trading, Department of Finance & Services

#### ASSOCIATIONS INCORPORATION ACT 2009

Reinstatement of Cancelled Association Pursuant to Section 84

TAKE notice that the incorporation of WINGEN CAMPDRAFT & RODEO ASSOCIATION INCORPORATED (Y0361348) cancelled on 27 July 2012 is reinstated pursuant to section 84 of the Associations Incorporation Act 2009.

Dated this 2nd day of October 2012.

#### ROBYNE LUNNEY,

Manager, Case Management, Registry of Co-operatives & Associations, NSW Fair Trading, Department of Finance & Services

#### **COMPANION ANIMALS REGULATION 2008**

#### **ORDER**

Organisations Approved by the Chief Executive, Local Government under Clause 16 (d)

PURSUANT to Clause 16 (d) of the Companion Animals Regulation 2008, the organisation listed in Schedule 1 is hereby approved, subject to the conditions contained in Schedule 2.

#### SCHEDULE 1

Name of organisation	Address of organisation	Name of contact officer for organisation
Loved Ones	1/31 Harrow Road,	Ms Mandy
Animal	Cambridge Park	Schirmer
Rescue	NSW 2747	Ms Laura Draper

#### SCHEDULE 2

- The exemption under clause 16 (d) of the Companion Animals Regulation 2008 from the requirements of section 9 of the Companion Animals Act 1998 only applies to an animal in the custody of an organisation listed in Schedule 1 if the organisation is holding that animal for the sole purpose of re-housing the animal with a new owner.
- 2. The exemption under clause 16 (d) of the Companion Animals Regulation 2008 from the requirements of section 9 of the Companion Animals Act 1998 only applies to an animal in the custody of an organisation listed in Schedule 1 if the organisation maintains appropriate records that show compliance with the Companion Animals Act 1998, Companion Animals Regulation 2008 and the Guidelines for Approval to be an Organisation Exempt from Companion Animal Registration under clause 16 (d) of the Companion Animals Regulation 2008.
- 3. The exemption under clause 16 (d) of the Companion Animals Regulation 2008 from the requirements of section 9 of the Companion Animals Act 1998 only applies to an animal in the custody of an organisation listed in Schedule 1 if the organisation maintains a register that is made available to the relevant local council and the Division of Local Government, Department of Premier and Cabinet as requested. The Register must list the names of all carers involved in the rehoming of animals and the locations of all animals received under the exemption while in the custody of the organisation.
- 4. The exemption under clause 16 (d) of the Companion Animals Regulation 2008 from the requirements of section 9 of the Companion Animals Act 1998 expires five years from the date of this order, unless revoked or varied at an earlier time.

Date: 25 September 2012.

ROSS WOODWARD,

Chief Executive, Local Government, Delegate of the Director General, Department of Premier and Cabinet

#### **GOVERNMENT ADVERTISING ACT 2011**

Section 5

NSW Government Advertising Guidelines

#### Introduction

These guidelines for New South Wales Government advertising (Guidelines) are published in accordance with section 5 of the Government Advertising Act 2011 (the Act).

To ensure consistency in interpretation, the Guidelines adopt the meanings of words and phrases as defined in the Act. Provisions of the Act prevail to the extent of any inconsistency with the Guidelines.

The Guidelines set out the requirements for the style and content, dissemination of information and cost of Government advertising campaigns, as well as the requirements for cost benefit analyses and peer reviews of Government advertising campaigns.

In exceptional circumstances, the Minister administering the Act may approve deviation from strict compliance with the Guidelines, provided it is not inconsistent with the Act or other laws.

#### 1. Government advertising campaigns

- 1.1 A "Government advertising campaign" is the dissemination to members of the public, of information about a government program, policy or initiative, or about any public health or safety or other matter, that:
  - I. is funded by or on behalf of a Government agency, and
  - II. is disseminated under a commercial advertising distribution agreement by means of radio, television, the Internet, newspapers, billboards, cinemas or other media.

Other media includes, but is not limited to, internet search marketing, mobile device marketing (text, audio and video), posters, mobile billboards and signage on buses, trains, boats, aircraft and taxis.

- 1.2 Government advertising campaigns may only be used to achieve the following objectives:
  - Encouraging changed behaviours or attitudes that will lead to improved public health and safety or quality or life;
  - ii. Maximising public and commercial compliance with laws and regulations;
  - iii. Encouraging use of government products and services;
  - iv. Encouraging public involvement in government decision-making;
  - Raising awareness of a planned or impending initiative and reporting on performance in relation to NSW Government undertakings;
  - vi. Assisting in the preservation of order in the event of a crisis or emergency; and
  - vii. Recruiting staff, disseminating important statutory information and promoting business opportunities with the NSW Government.

#### 2. Style and content

- 2.1 The following principles apply to the style and content of Government advertising campaigns:
  - i. Compliance with all laws (including the Act and State and Commonwealth privacy, media

- and electoral laws) throughout each stage of the development, production and dissemination of the campaign;
- ii. Accuracy in the presentation of all facts, statistics, comparisons and other arguments.
   All statements and claims of fact included in Government advertising campaigns must be able to be substantiated;
- iii. Objective presentation in a fair and accessible manner;
- iv. Political neutrality. Advertisements must be clearly distinguishable from party political messages;
- Sensitivity to cultural needs and issues when communicating with people from diverse ethnic or religious backgrounds;
- vi. Maintenance of the highest standards of decency and good taste in the portrayal of gender and sexuality; and
- vii. Awareness of the communication requirements for people with a disability.
- 2.2 Advertisements produced for and on behalf of the NSW Government should be clearly identifiable as originating from the NSW Government and include clear and consistent branding (by use of the NSW Government logo) and, where required, authorisation tags in accordance with the Broadcasting Services Act 1992 (Cth) (Authorisation Tags).

#### 3. Dissemination of information

Government advertising campaigns must be disseminated by the most cost effective means taking into consideration the nature, size, location and requirements of the target audience.

#### 4. Cost of Government advertising campaigns

- 4.1 Government agencies are accountable for all aspects of the development and implementation of their Government advertising campaigns.
- 4.2 Government agencies are required to:
  - demonstrate in each campaign proposal the specific need being addressed by the proposed advertising activity and explain the rationale for the chosen approach.;
  - ii. allow reasonable and realistic timeframes to undertake advertising, with consideration of required approvals, media deadlines and cost efficiencies; and
  - iii. ensure that the method or medium of advertising is not excessive or extravagant in relation to the objective being pursued.
- 4.3 Additional cost management requirements are contained in the Peer Review and Cost Benefit Analysis arrangements set out in sections 5 and 6 of these Guidelines.

#### Peer review

- 5.1 Where a peer review of a Government advertising campaign is required under the Act, an independent peer review team will examine the campaign against the criteria of:
  - 1. need;
  - 2. strategy; and
  - 3. management.

- 5.2 The examination of campaign need must consider whether:
  - the need for the campaign is supported by sound data or research;
  - ii. there is a strong link between the campaign and Government priorities and objectives;
  - iii. there would be consequences if the campaign did not take place;
  - iv. the objectives of the campaign are clearly set out and realistic; and
  - v. timing is critical to the campaign's effectiveness.
- 5.3 The examination of campaign strategy must consider whether the tactical approach and creative and media strategies are likely to be effective for the campaign issue, objectives and target audience, including whether:
  - the target audience is well defined and understood;
  - ii. the culturally and linguistically diverse and Indigenous communities and their communication needs have been considered as part of the target audience;
  - iii. the campaign goals are clearly defined to demonstrate cost efficiencies;
  - iv. the creative and media strategies are likely to be cost effective and to achieve the campaign objectives;
  - mainstream advertising is the most appropriate medium to achieve the campaign objectives or whether cost-effective non-advertising alternatives are available; and
  - vi. the media strategy reflects the campaign objectives and aligns with the target audience.
- 5.4 The examination of campaign management must establish whether the campaign demonstrates a sound approach to budget management, procurement, evaluation, risk management and stakeholder consultation, including whether:
  - the campaign objectives are measureable and a sound approach and specific timelines to evaluate the campaign have been planned;
  - ii. the size of the campaign budget is appropriate to achieve the campaign objectives;
  - iii. the timing of the campaign allows for costeffective advertising media procurement;
  - iv. campaign production costs are reasonable; and
  - v. potential campaign risks have been identified and, if so, the strategies to manage the risks are in place.

#### 6. Cost benefit analysis

- 6.1 Where a cost benefit analysis of a Government advertising campaign is required under the Act, the analysis must:
  - i. define the objective of the campaign;
  - ii. assess options to achieve the objective;
  - iii. identify and assess costs and benefits, including non-quantifiable aspects, of all reasonable options; and
  - iv. consider the best option to achieve the objective.
- 6.2 The cost benefit analysis must isolate the additional costs and benefits attributable to the advertising

- campaign itself compared to the base-case of not advertising.
- 6.3 The cost benefit analysis must specify the extent to which the expected benefits could be achieved without advertising.
- 6.4 The cost benefit analysis must outline what options other than advertising could be used to successfully implement the program and achieve the program benefits and a comparison of their costs.
- 6.5 If advertising is required, the cost benefit analysis should identify the likely effectiveness of the advertising campaign by quantifying the expected additional costs and benefits that the advertising campaign will generate.

Dated: 5 October 2012.

The Hon. BARRY O'FARRELL, M.P., Premier

#### **ELECTRICITY SUPPLY ACT 1995**

Invitation to Comment

Application for Electricity Retail Supplier Licence

IPART has received an application for an electricity retail supplier's licence under the Electricity Supply Act 1995 from Blue NRG Pty Ltd (ABN 30 151 014 658) to operate in New South Wales.

IPART seeks public submissions on this application. Submissions should address the assessment criteria contained in the Electricity Supply Act.

A copy of this application can be viewed and downloaded from IPART's website at www.ipart.nsw.gov.au

All submissions should reach IPART by COB 20 November 2012. Please direct all enquiries to Ms Carly Price on (02) 9113 7732.

Dated: 5 October 2012.

FIONA TOWERS, Acting Chief Executive Officer, Independent Pricing and Regulatory Tribunal 290.

QVB Post Office NSW 1230

PO Box Q290,

#### NATIONAL PARKS AND WILDLIFE ACT 1974

King Tom's Memorial Headstone Aboriginal Place

IN pursuance of the powers vested in me under section 84 of the National Parks and Wildlife Act 1974, I, the Minister for the Environment, do, by this my order, declare such of the lands described hereunder as an Aboriginal Place. The place shall be known as King Tom's Memorial Headstone Aboriginal Place.

It is my opinion that this place is or was of special significance to Aboriginal culture. The values for which the Aboriginal Place is significant to Aboriginal culture includes, but is not limited to it containing a Memorial Headstone commemorating the life of King Tom of Dunmore, a prominent Aboriginal person of the mid 1800s, and demonstrating respect to him as an Aboriginal Elder. The memorial headstone has been inscribed; "King Tom died in

December 1875" with the word "Sacred" inscribed on the back. The headstone was erected by Europeans as a mark of respect for King Tom shortly after his passing.

This memorial to King Tom is valued highly by the peoples of Wonnarua Nation, the Mindaribba Aboriginal community of Maitland, and the wider community of the Maitland area for its representation of an Aboriginal Elder from the region and his place in the history of the community and the region.

Note: under section 86 of the National Parks and Wildlife Act 1974, it is an offence to harm or desecrate (harm includes destroy, deface or damage) an Aboriginal Place.

Should any activities that may cause harm to this Aboriginal Place be contemplated, consent should be sought from the Director General of the Department of Premier and Cabinet. Activities or works for the conservation or protection of this Aboriginal Place that are carried out by an officer of the Office of Environment and Heritage, or under the direction of such an officer, in accord with section 87A (a) of the Act, may be exempt.

Activities which might harm or desecrate this Aboriginal Place include, but are not limited to, the following: the destruction or vandalism of the Memorial Headstone; the carrying out of a work in, on, or under the Headstone and declared area.

ROBYN PARKER, M.P., Minister for the Environment

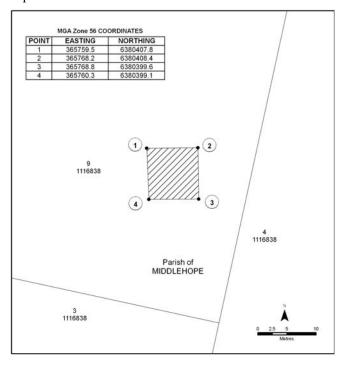
#### GOD SAVE THE QUEEN!

#### **SCHEDULE**

Land Districts - Maitland; LGA - Maitland

County of Durham; Parish of Middlehope; about 76m²; being within Lot 9, DP 1116838, and the area shown hatched in the diagram hereunder:

Papers OEH FIL11/112888



#### NATIONAL PARKS AND WILDLIFE ACT 1974

Notice of Reservation of a Karst Conservation Reserve

I, Professor Marie Bashir, A.C., C.V.O., Governor of the State of New South Wales, with the advice of the Executive Council, reserve the lands described in the Schedule below, as part of Jenolan Karst Conservation Reserve, under the provisions of section 30A (1) of the National Parks and Wildlife Act 1974.

Signed and sealed at Sydney this 26th day of September 2012.

MARIE BASHIR, Governor

By Her Excellency's Command,

ROBYN PARKER, M.P., Minister for the Environment

#### GOD SAVE THE QUEEN!

#### **SCHEDULE**

Land District - Lithgow; LGA - Oberon

County Westmoreland, Parish Duckmaloi, about 56 hectares, being Lot 2, DP 1163698; exclusive of Right of Way shown in plan DP 1042529. Papers OEH/FIL08/10890

#### PESTICIDES ACT 1999

Notice under Section 48 (4)

NOTICE is hereby given, pursuant to section 48 (4) of the Pesticides Act 1999, that I have granted a Pilot (Pesticide Rating) Licence, particulars of which are stated in the Schedule.

SEAN NUNAN, Team Leader, Licensing and Registration by delegation

#### **SCHEDULE**

Pilot (Pesticide Rating) Licence

Name and address of licensee October 2012

PO Box 34,

Date of granting of licence
2 October 2012

Benambra Vic 3900

#### SURVEYING AND SPATIAL INFORMATION ACT 2002

Restoration of Name to the Register of Surveyors

PURSUANT to the provisions of the Surveying and Spatial Information Act 2002, section 10A (3), the undermentioned Land Surveyors has been restored to the Register of Surveyors.

Name	Date of Original Registration	Removal Date	Restoration Date
BEASLEY, Graham Alan	12 September 1986	1 September 2012	17 September 2012

Name	Date of Original Registration	Removal Date	Restoration Date
BROWN, Phillip John	9 September 1988	1 September 2012	13 September 2012
CANNINGS, Jarad Graham	24 March 2011	1 September 2012	13 September 2012
COLMAN, Chris Clifford	2 February 2012	1 September 2012	17 September 2012
EATON, David Daniel	19 March 1993	1 September 2012	13 September 2012
ELFICK, Michael Hele	1 November 1961	1 September 2012	24 September 2012
EMERY, Stephen Robert	26 October 1988	1 September 2012	13 September 2012
GREGOR, John William	10 July 2001	1 September 2012	14 September 2012
HARVEY, Anthony Thomas	10 April 1967	1 September 2012	17 September 2012
HEALEY, John Douglas	24 September 1982	1 September 2012	14 September 2012
HOGAN, Stephen John	21 April 1980	1 September 2012	14 September 2012
KEABLE, Raymond Mervyn	22 December 1997	1 September 2012	7 September 2012
McCROW, Kenneth Bruce	26 September 1961	1 September 2012	14 September 2012
McFALL, Glenn Arthur	23 September 1994	1 September 2012	18 September 2012
MASON, Andrew Philip	14 March 1986	1 September 2012	13 September 2012
MEPSTEAD, David Allan	18 March 1977	1 September 2012	13 September 2012
PHILLIS, Peter Osborne	19 October 2001	1 September 2012	14 September 2012
PYE, Wesley John	3 November 2007	1 September 2012	11 September 2012
ROBSON, Craig	2 May 2002	1 September 2012	11 September 2012
SAUNDERS, Stephen Charles	20 October 1995	1 September 2012	13 September 2012
STERLIGOV, Ivan Victor	28 April 2005	1 September 2012	17 September 2012
WHITE, Douglas James	21 July 1981	1 September 2012	14 September 2012
		D I	MOONEV

D. J. MOONEY, President S. G. GLENCORSE,

Registrar

#### SURVEYING AND SPATIAL INFORMATION **ACT 2002**

Restoration of Name to the Register of Surveyors

PURSUANT to the provisions of the Surveying and Spatial Information Act 2002, section 10A (3), the undermentioned Mining Surveyors Unrestricted has been restored to the Register of Surveyors.

Name	Date of Original Registration	Removal Date	Restoration Date
MAYNARD, Phillip John	24 October 2003	1 September 2012	14 September 2012
MORPHEW, Robert Hilliard	25 July 2003	1 September 2012	18 September 2012
		D. J.	MOONEY, President
		S. G. GLI	ENCORSE, Registrar

#### TRANSPORT ADMINISTRATION ACT 1988 NO. 109

THE Minister for Transport has approved of the relocation of the following railway level crossing under section 99B of the Transport Administration Act 1988 No. 109:

Private Level Crossing Relocation near Bylong on the Sandy Hollow to Ulan Line from at rail kilometres 384.310 to 384.410

All rights, easements and privileges in relation to the rail level crossing at 384.310 are now extinguished.

> GLADYS BEREJIKLIAN, M.P., Minister for Transport

#### TRANSPORT ADMINISTRATION ACT 1988

LAND ACQUISITION (JUST TERMS COMPENSATION) ACT 1991

Notice of Compulsory Acquisition of Land

TRANSPORT FOR NEW SOUTH WALES declares, with the approval of Her Excellency the Governor that the land described in the Schedule below is acquired by compulsory process under the provisions of the Land Acquisition (Just Terms Compensation) Act 1991 as authorised by and for the purposes of the Transport Administration Act 1988.

Dated at Sydney this 12th day of September 2012.

RODD STAPLES, Project Director, North West Rail Link, Transport for NSW

#### **SCHEDULE**

1. All those pieces of land situated in the Local Government Area of The Hills Shire, Parish of Castle Hill, County of Cumberland comprising:

> Lots 198 and 215, DP 752020 and Lot 7006, DP 93757 being Folio Identifiers 198/752020, 215/752020 and 7006/93757 respectively.

> Properties collectively known as Arthur Whitling Park, Old Northern Road, Castle Hill said to be in the ownership of the State of New South Wales.

## PRIVATE ADVERTISEMENTS

#### **COUNCIL NOTICES**

#### MID-WESTERN REGIONAL COUNCIL

Roads Act 1993, Section 162

Naming of Public Road

NOTICE is hereby given that in accordance with section 162 of the Roads Act 1993, as amended, Council has named the road shown hereunder:

Location Name

Road at Mudgee Airport running north off George Campbell Drive, Bombira. Tim Loneragan Drive.

WARWICK BENNETT, General Manager, Mid-Western Regional Council, 86 Market Street (PO Box 156), Mudgee NSW 2850. [6684]

#### TAMWORTH REGIONAL COUNCIL

Roads Act 1993

Naming of Public Roads

NOTICE is hereby given that Tamworth Regional Council, in pursuance of section 162 of the Roads Act 1993, has named the road within the Village of Woolbrook, "Singh Street". PAUL BENNETT, General Manager, Tamworth Regional Council, 437 Peel Street, Tamworth NSW 2340. [6685]

#### TAMWORTH REGIONAL COUNCIL

Section 162, Roads Act 1993

Naming of Public Roads

NOTICE is hereby given that Tamworth Regional Council, in pursuance of section 162 of the Roads Act 1993, has named the road created by the subdivision of Lots 145, 146, 149 and 187 in DP 753851, Browns Lane, Moore Creek – "Snow Gum Close". PAUL BENNETT, General Manager, Tamworth Regional Council, 437 Peel Street, Tamworth NSW 2340.

[6686]

#### WOLLONDILLY SHIRE COUNCIL

Naming of Public Roads

NOTICE is hereby given that Wollondilly Shire Council, in pursuance of section 162 of the Roads Act 1993 and Part 2 of the Roads Regulation 2008, has approved the following new road name for gazettal:

Location Name

New road in subdivision of Keable Close, Lot 312, DP 1136893 off Picton.

Colden Street, Picton.

The road name has been advertised and notified in accordance with the above Regulation. LES McMAHON, General Manager, Wollondilly Shire Council, 62-64 Menangle Street, Picton NSW 2571. [6687]

#### **ESTATE NOTICES**

NOTICE of intended distribution of estate. – Any person having any claim upon the estate of HEDWIG THERESIA PANEC, late of Worrowong Heights, in the State of New South Wales, widow, who died on 11 March 2012, must send particulars of his claim to the substituted executrix, Evelyn Marion McCarron, c.o. Newnhams Solicitors, 233 Castlereagh Street, Sydney NSW 2000, within one (1) calendar month from publication of this notice. After that time the executrix may distribute the assets of the estate having regard only to the claims of which at the time of distribution she has notice. Probate was granted in New South Wales on 6 September 2012. NEWNHAMS SOLICITORS, Level 7, 233 Castlereagh Street, Sydney NSW 2000 (PO Box 21087, World Square NSW 2002), (DX 11495, Sydney Downtown), tel.: (02) 9264 7788. [6688]

#### **OTHER NOTICES**

#### TRANSGRID

Electricity Supply Act 1995

Land Acquisition (Just Terms Compensation) Act 1991

Notice of Compulsory Acquisition of Interest in Land for the Purposes of TransGrid

TRANSGRID, by its delegate Katy Hannouch, declares, with the approval of Her Excellency the Governor, that the interests in land described in the Schedule below are acquired by compulsory process under the Land Acquisition (Just Terms Compensation) Act 1991, for the purposes of the Electricity Supply Act 1995, being for the Western Sydney Supply Project.

Dated at Sydney, this 3rd day of October 2012.

KATY HANNOUCH,

Acting Executive General Manager, People, Strategy & Corporate Services

#### **SCHEDULE**

(Interests in land)

All that piece or parcel of land situated in the Local Government Area of Blacktown, Parish of Melville, County of Cumberland and State of New South Wales, being that part of Folio Identifier 12/1157491, described as Lot 120 in Deposited Plan 1175762 and said to be in the possession of Jacfin Pty. Limited, ACN 000 967 902.

Easement rights as described under the heading "Memorandum of Energy Transmission Easement" in Memorandum No. AE891814C filed in the Land and Property Information NSW pursuant to section 80A of the Real Property Act 1900, over the site described as:

All that piece or parcel of land situated in the Local Government Area of Blacktown, Parish of Melville, County of Cumberland and State of New South Wales, being that part of Folio Identifier 12/1157491, comprised within the site of the proposed "Proposed Easement for Electricity Purposes Variable Width" and designated (E) as shown in Deposited Plan 1175762 and said to be in the possession of Jacfin Pty. Limited, ACN 000 967 902.

[6689]

Authorised to be printed TONY DUCKMANTON, Government Printer.

ISSN 0155-6320