



OF THE STATE OF NEW SOUTH WALES

Number 130

# Friday, 21 December 2012

Published under authority by the Department of Premier and Cabinet

# **LEGISLATION**

# **Online notification of the making of statutory instruments**

Week beginning 10 December 2012

THE following instruments were officially notified on the NSW legislation website (www.legislation.nsw.gov.au) on the dates indicated:

# **Proclamations commencing Acts**

Director of Public Prosecutions Amendment (Disclosures) Act 2012 No 80 (2012-632) — published LW 14 December 2012

Miscellaneous Acts Amendment (Directors' Liability) Act 2012 No 97 (2012-629) — published LW 14 December 2012

# Regulations and other statutory instruments

Children's Court Amendment (Miscellaneous) Rule 2012 (2012-633) — published LW 14 December 2012 Combat Sports Amendment (Prohibited Venues Repeal) Regulation 2012 (2012-630) — published LW 14 December 2012 Director of Public Prosecutions Amendment (Disclosure Certificate) Regulation 2012 (2012-634) published LW 14 December 2012 Growth Centres (Development Corporations) Amendment (UrbanGrowth NSW Development Corporation) Order 2012 (2012-618) — published LW 14 December 2012 Health Administration Amendment (Relevant Health Services Organisation) Regulation 2012 (2012-619) published LW 14 December 2012 Home Building Amendment (Temporary Exemption) Regulation 2012 (2012-620) - published LW 14 December 2012 Property, Stock and Business Agents Amendment (Professional Indemnity Insurance) Regulation 2012 (2012-621) — published LW 14 December 2012 Road Amendment (Power-Assisted Pedal Cycles) Rules 2012 (2012-622) — published LW 14 December 2012 Road Transport (Driver Licensing) Amendment (Power-Assisted Pedal Cycles) Regulation 2012 (2012-623) — published LW 14 December 2012 Road Transport (Vehicle Registration) Amendment (Power-Assisted Pedal Cycles) Regulation 2012 (2012-624) — published LW 14 December 2012 State Property Authority Amendment Order (No 3) 2012 (2012-631) — published LW 14 December 2012 Universities Governing Bodies (University of Newcastle) Order (No 2) 2012 (2012-625) - published LW 14 December 2012

# **Environmental Planning Instruments**

Holroyd Local Environmental Plan 1991 (Amendment No 54) (2012-626) — published LW 14 December 2012 Nambucca Local Environmental Plan 2010 (Amendment No 8) (2012-627) — published

LW 14 December 2012 Sydney Local Environmental Plan 2012 (2012-628) — published LW 14 December 2012

# Orders



# Insurance Premiums Order 2012–2013 Amendment (Prescribed Excess Amount) Order 2012

under the

Workers Compensation Act 1987

#### MARIE BASHIR, Governor

I, Professor Marie Bashir AC, CVO, Governor of the State of New South Wales, with the advice of the Executive Council, and in pursuance of section 168 of the *Workers Compensation Act 1987*, make the following Order. Dated, this 19th day of December 2012.

By Her Excellency's Command,

GREG PEARCE, M.L.C., Minister for Finance and Services

## **Explanatory note**

Section 160 of the *Workers Compensation Act 1987* provides that an employer is required to pay the *prescribed excess amount* to the insurer under a policy of insurance in respect of each weekly compensation claim that the insurer has paid under the policy.

The object of this Order is to amend the *Insurance Premiums Order 2012–2013* to update a reference to the manner in which the prescribed excess amount is to be calculated.

This Order applies in respect of policies of insurance that are to be or have been issued or renewed so as to take effect on or after 4 pm on 31 December 2012 and before 4 pm on 30 June 2013.

This Order is made under sections 160 and 168 of the Workers Compensation Act 1987.

s2012-465-04.d04

 Insurance Premiums Order 2012–2013 Amendment (Prescribed Excess

 Clause 1
 Amount) Order 2012

## Insurance Premiums Order 2012–2013 Amendment (Prescribed Excess Amount) Order 2012

under the

Workers Compensation Act 1987

#### 1 Name of Order

This Order is the Insurance Premiums Order 2012–2013 Amendment (Prescribed Excess Amount) Order 2012.

#### 2 Commencement

This Order commences at 4 pm on 31 December 2012 and is required to be published in the Gazette.

#### 3 Amendment of Insurance Premiums Order 2012–2013

#### Clause 5 Recovery of excess from employer: section 160 of Act

Omit "current weekly wage rate of the worker as determined by section 42 of the Act" from clause 5 (b) (i).

Insert instead "weekly payment of compensation to which the worker is entitled as determined by section 36 of the Act".



# Transport Administration (State Transit Authority—Fares) Amendment Order 2012

under the

Transport Administration Act 1988

I, Peter Rowley, the Chief Executive of the State Transit Authority, in pursuance of section 85 (2) of the *Transport Administration Act 1988*, make the following Order. Dated, this 19th day of December 2012.

Chief Executive, State Transit Authority

## **Explanatory note**

The object of this Order is to amend the *Transport Administration (State Transit Authority—Fares) Order 2010*:

- (a) to increase, from 6 January 2013:
  - (i) single trip, multi-trip and periodical fares for State Transit Authority services in the Sydney Suburban Area, and
  - (ii) bus, intermodal service and intermodal periodical fares for the Authority's services in the Newcastle Suburban Area, and
  - (iii) the fare for a bus term ticket for school travel in either the Sydney or Newcastle Suburban Area, and
- (b) to decrease, from 6 January 2013 return tickets for special sporting and racecourse services, and
- (c) to introduce a special New Year's Eve travel fare which allows unlimited travel on regular Sydney Buses between 3pm on 31 December and midday on 1 January (the following day).

This Order is made under the *Transport Administration Act 1988* including sections 85 (Orders fixing charges) and 87 (General provisions relating to orders fixing charges).

s2012-482-99.d03

Clause 1 Transport Administration (State Transit Authority—Fares) Amendment Order 2012

## Transport Administration (State Transit Authority— Fares) Amendment Order 2012

under the

**Transport Administration Act 1988** 

#### 1 Name of Order

This Order is the *Transport Administration (State Transit Authority—Fares) Amendment Order 2012.* 

#### 2 Commencement

- (1) Except as provided by subclause (2), this Order commences on 6 January 2013 and is required to be published in the Gazette.
- (2) Schedule 1 [1] commences on 30 December 2012.

Transport Administration (State Transit Authority—Fares) Amendment Order 2012

Amendment of Transport Administration (State Transit Authority—Fares) Schedule 1 Order 2010

## Schedule 1 Amendment of Transport Administration (State Transit Authority—Fares) Order 2010

#### [1] Schedule 1 Fares

Insert after the matter relating to Special (Racecourse) Service:

#### Special (New Year's Eve) Service

Unlimited travel on regular bus services	6.00	3.00
between 3pm on 31 December and midday		
on 1 January (the following day)		

#### [2] Schedule 1

Omit the Schedule. Insert instead:

## Schedule 1 Fares

(Clause 3)

#### Single Trip Fares

	Full fare \$	Concession \$
MyBus 1	2.20	1.10
MyBus 2	3.60	1.80
MyBus 3	4.60	2.30

#### **Multi-trip Fares**

	Full fare \$	Concession \$
MyBus TravelTen 1	17.60	8.80
MyBus TravelTen 2	28.80	14.40
MyBus TravelTen 3	36.80	18.40

	Full fare \$	Concession \$
MyMulti Day Pass	22.00	11.00

Transport Administration (State Transit Authority—Fares) Amendment Order 2012

Schedule 1 Amendment of Transport Administration (State Transit Authority—Fares) Order 2010

	Full fare	Concession
	\$	\$
Weekly Periodical Fares		
MyMulti 1	44.00	22.00
MyMulti 2	52.00	26.00
MyMulti 3	61.00	30.50
Monthly Periodical Fares		
MyMulti 1	168.00	Not applicable
MyMulti 2	199.00	Not applicable
MyMulti 3	238.00	Not applicable
Quarterly Periodical Fares		
MyMulti 1	463.00	Not applicable
MyMulti 2	546.00	Not applicable
MyMulti 3	654.00	Not applicable
Yearly Periodical Fares		
MyMulti 1	1,672.00	Not applicable
MyMulti 2	1,976.00	Not applicable
MyMulti 3	2,367.00	Not applicable

	Full fare \$	Concession \$
Special (Sporting) Services		
Old RAS Showground (Moore Park), Sydney Cricket Ground or Sydney Football Stadium (single)	3.50	1.70
Old RAS Showground (Moore Park), Sydney Cricket Ground or Sydney Football Stadium (return)	6.00	3.00
Special (Racecourse) Service		
Royal Randwick Racecourse (single)	3.50	1.70
Royal Randwick Racecourse (return)	6.00	3.00

5092

Transport Administration (State Transit Authority—Fares) Amendment Order 2012

Amendment of Transport Administration (State Transit Authority—Fares) Schedule 1 Order 2010

	Full fare \$	Concession \$
Special (New Year's Eve) Service		
Unlimited travel on regular bus services between 3pm on 31 December and midday on 1 January (the following day)	6.00	3.00
		\$
Family Funday Sunday		\$
<b>Family Funday Sunday</b> Family Funday Sunday ticket		<b>\$</b> 2.50
		•
Family Funday Sunday ticket		•
Family Funday Sunday ticket Pensioner Excursion		2.50

	Full fare \$	Concession \$
Newcastle Multi-Ride 1-Hour bus ticket	3.60	1.80
Newcastle Multi-Ride 4-Hour bus ticket	7.00	3.50
Newcastle Time-Ten Multi-Ride bus ticket	29.00	14.50
Newcastle-Stockton ferry ticket	2.50	1.20
Newcastle Multi-Ride Day bus-ferry ticket	10.60	5.30
Newcastle Orange TravelPass (weekly)	38.00	19.00
Newcastle Orange TravelPass (quarterly)	416.00	Not applicable
Newcastle Orange TravelPass (yearly)	1,513.00	Not applicable
Newcastle Green TravelPass (weekly)	52.00	26.00
Newcastle Green TravelPass (quarterly)	544.00	Not applicable
Newcastle Green TravelPass (yearly)	1,967.00	Not applicable



# Transport Administration (Sydney Ferries—Fares) Repeal Order 2012

under the

Transport Administration Act 1988

I, Fergus Gammie, the Acting Chief Executive Officer of Sydney Ferries, in pursuance of section 85 (2A) of the *Transport Administration Act 1988*, make the following Order.

Dated, this 19th day of December 2012.

Acting Chief Executive Officer, Sydney Ferries

## **Explanatory note**

The object of this Order is to repeal the *Transport Administration (Sydney Ferries—Fares)* Order 2010.

This Order is made under the *Transport Administration Act 1988*, including sections 85 (Orders fixing charges) and 87 (General provisions relating to orders fixing charges).

s2012-487-99.d02

Clause 1 Transport Administration (Sydney Ferries—Fares) Repeal Order 2012

## Transport Administration (Sydney Ferries—Fares) Repeal Order 2012

under the

Transport Administration Act 1988

#### 1 Name of Order

This Order is the *Transport Administration (Sydney Ferries—Fares) Repeal Order 2012.* 

#### 2 Commencement

This Order commences on 6 January 2013 and is required to be published in the Gazette.

#### 3 Repeal

The Transport Administration (Sydney Ferries—Fares) Order 2010 is repealed.

# **Other Legislation**



# **Notice of Final Determination**

under the

**Threatened Species Conservation Act 1995** 

The Scientific Committee established under the *Threatened Species Conservation Act 1995* has made a final determination to list the following species as an endangered species under that Act, and, accordingly, Schedule 1 to that Act is amended by inserting in Part 1 in alphabetical order in the matter relating to Asteraceae under the heading "Plants":

Ozothamnus vagans (C.T. White) Anderb.

This Notice commences on the day on which it is published in the Gazette. Dated, this 5th day of December 2012.

Associate Professor Michelle Leishman Chairperson of the Scientific Committee

## Copies of final determination and reasons

Copies of the final determination and the reasons for it are available to members of the public (free of charge) as follows:

- (a) on the Internet at www.environment.nsw.gov.au,
- (b) by contacting the Scientific Committee Unit, by post C/- Office of Environment and Heritage, PO Box 1967, Hurstville BC NSW 1481, by telephone (02) 9585 6940 or by facsimile (02) 9585 6606,
- (c) in person at the Office of Environment and Heritage Information Centre, Level 14, 59–61 Goulburn St, Sydney.

s2012-412-04.d02

# **OFFICIAL NOTICES** Appointments

#### **CONSTITUTION ACT 1902**

Ministerial Arrangements during the Absence of the Minister for Police and Emergency Services and Minister for the Hunter

PURSUANT to section 36 of the Constitution Act 1902, Her Excellency the Governor, with the advice of the Executive Council, has authorised the Honourable C. P. HARTCHER, M.P., Minister for Resources and Energy, Special Minister for State and Minister for the Central Coast to act for and on behalf of the Minister for Police and Emergency Services and Minister for the Hunter, on and from 30 December 2012, with a view to him performing the duties of the Honourable M. J. GALLACHER, M.L.C., during his absence from duty.

> BARRY O'FARRELL, M.P., Premier

Department of Premier and Cabinet, Sydney. Dated: 19 December 2012.

#### **CONSTITUTION ACT 1902**

Ministerial Arrangements during the Absence from Duty of the Premier and Minister for Western Sydney

PURSUANT to section 36 of the Constitution Act 1902, Her Excellency the Governor, with the advice of the Executive Council, has authorised the Honourable A. J. STONER, M.P., Deputy Premier, Minister for Trade and Investment and Minister for Regional Infrastructure and Services, to act for and on behalf of the Premier, and that the Honourable V. M. DOMINELLO, M.P., Minister for Citizenship and Communities and Minister for Aboriginal Affairs, to act for and on behalf of the Minister for Western Sydney, as on and from 8 January 2013, with a view to them performing the duties of the offices of the Premier, and Minister for Western Sydney respectively during my absence from duty.

> BARRY O'FARRELL, M.P., Premier

Department of Premier and Cabinet, Sydney. Dated: 19 December 2012.

#### **CONSTITUTION ACT 1902**

Ministerial Arrangements during the Absence of the Attorney General and Minister for Justice

PURSUANT to section 36 of the Constitution Act 1902, Her Excellency the Governor, with the advice of the Executive Council, has authorised the Honourable B. HAZZARD, M.P., Minister for Planning and Infrastructure and Minister Assisting the Premier on Infrastructure NSW to act for and on behalf of Minister for Justice, on and from 29 December 2012, with a view to him performing the duties of the Honourable G. E. SMITH, M.P., during his absence from duty.

> BARRY O'FARRELL, M.P., Premier

Department of Premier and Cabinet, Sydney. Dated: 19 December 2012.

#### LIBRARY ACT 1939

NSW Trade and Investment

Appointment of Members to the Library Council of New South Wales

HER Excellency the Governor, with the advice of the Executive Council, has approved, pursuant to section 4 of the Library Act 1939, the appointment of the following persons as members of the Library Council of New South Wales from 1 January 2013 to 31 December 2015 (inclusive):

Mr Michael CAULFIELD (reappointment),

Mr Rodney Mark CAVALIER, AO (new appointment), and

Professor Martin NAKATA (new appointment).

The Hon. GEORGE SOURIS, M.P., Minister for the Arts

#### **MACQUARIE UNIVERSITY ACT 1989**

Notification of Appointment to the Council

I, ADRIAN PICCOLI, M.P., Minister for Education, in pursuance of section 9 (1) (b) of the Macquarie University Act 1989, have appointed the Hon. Patricia FORSYTHE as member of the Macquarie University Council for a term of office commencing on 1 January 2013 and expiring on 31 December 2016.

ADRIAN PICCOLI, M.P., Minister for Education

#### TECHNICAL AND FURTHER EDUCATION COMMISSION ACT 1990

Appointment under Section 13

HER Excellency the Governor, with the advice of the Executive Council, pursuant to the provisions of the Technical and Further Education Commission Act 1990, has appointed the officer listed below to the position as specified:

#### TAFE Commission

Ms Pamela CHRISTIE, Managing Director [25 October 2012 to 7 March 2015].

The Hon. A. PICCOLI, M.P., Minister for Education

# **Roads and Maritime Services**

#### MINISTERIAL DECLARATION (SUPERFICIALLY-DAMAGED MOTOR BIKES) ORDER 2012

under the

Road Transport (General) Act 2005

I, Duncan Gay, Minister for Roads and Ports, pursuant to section 16 of the Road Transport (General) Act 2005, make the following Order.

Dated this 17th day of December 2012.

DUNCAN GAY, Minister for Roads and Ports

#### Explanatory note

The object of this Order is to permit superficially-damaged motor bikes, which are assessed as a total loss on or after the date of commencement of the Order and to which Clause 83X of the Road Transport (Vehicle Registration) Regulation 2007 (the Regulation) would otherwise apply, to be eligible for registration and exempt from the obligation to be the subject of a certificate of compliance.

#### 1 Name of Order

This Order is the Ministerial Declaration (Superficially-Damaged Motor Bikes) Order 2012.

#### 2 Commencement

This Order commences on the day it is published in the NSW Government Gazette.

#### 3 Effect

This Order remains in effect until 30 June 2013 unless earlier revoked.

#### 4 Interpretation

Words and expressions used in this Order have the same meaning as in the Road Transport (Vehicle Registration) Act 1997 (the Act) and the Regulation.

#### 5 Exemption from requirements of clause 83X (1) (d) of the Regulation

Clause 83X (1) (d) of the Regulation is declared not to apply to a motor bike that was assessed as a total loss on or after the date of commencement of this Order and notified to the Authority in accordance with section 16L of the Act.

#### **ROAD TRANSPORT (GENERAL) ACT 2005**

Notice under the Road Transport (Mass, Loading and Access) Regulation 2005

I, PETER DUNCAN, Chief Executive Roads and Maritime Services, pursuant to Clause 25 of the Road Transport (Mass, Loading and Access) Regulation 2005, hereby amend the 4.6 Metre High Vehicle Notice 2008, as published in NSW Government Gazette No. 185 on 21 December 2007 at pages 10618 to 10674, as set out in the Schedule of this Notice.

PETER DUNCAN, Chief Executive, Roads and Maritime Services

#### SCHEDULE

#### 1. Citation

This Notice may be cited as the Roads and Maritime Services 4.6 Metre High Vehicle Notice 2008 (Amendment) Notice No. 11/2012.

#### 2. Commencement

This Notice takes effect on and from the date of publication in the NSW Government Gazette.

#### 3. Effect

This Notice remains in force up to and including 31 December 2012 unless it is repealed earlier.

#### 4. Amendment

Insert the following routes into the table at Appendix 2, under the heading:

Part 1 – 4.6 metre high vehicle routes within the Sydney Region

Road No.	State Route	Starting Point	Finishing Point	Conditions
5	Broadway	Harris Street (MR170), Broadway	Wattle Street (MR594), Broadway	Westbound travel only
5	Broadway	Wattle Street (MR594), Broadway	City Road (HW1), Broadway	
170	Allen Street	Western Distributor (MR165), Pyrmont	Harris Street (MR170), Broadway	
170	Harris Street	Allen Street (MR170), Pyrmont	Thomas Street, Ultimo	
170	Harris Street	Thomas Street, Ultimo	George St/Broadway (HW5)	One Way Southbound
170	Regent Street	George St/Broadway (HW5)	Cleveland Street (MR330), Chippendale	
523	Pyrmont Bridge Road	Wattle Street (MR594), Blackwattle Bay	Western Distributor (MR165), Blackwattle Bay	
528	Dacey Avenue	Anzac Parade (MR171), Moore Park	South Dowling Street (MR593), Moore Park	Note: Overhead branches in kerb lanes
528	Lachlan Street	South Dowling Street (MR593), Moore Park	Bourke Street (MR528), Waterloo	
528	Burke Street	Lachlan Street (MR528), Waterloo	McEvoy Street (MR528), Waterloo	
528	McEvoy Street	Bourke Street (MR528), Waterloo	Botany Road (MR170), Alexandria	
593	Southern Cross Drive and on and off ramps from Wentworth Avenue and Botany Road	M1 Eastern Distributor (6007)/ South Dowling Street (MR593), Zetland	Mill Pond Road (MR194), Botany	Northbound must not proceed to M1 Eastern Distributor – Low Clearance 4.4m. Southbound must exit using Botany Road off ramp – Airport Tunnel Low Clearance 4.4m.

593	South Dowling Street	Cleveland Street (MR330), Surry Hills	M1 Eastern Distributor (6007)/South Dowling Street (MR593), Zetland	
594	Abercrombie Street	Cleveland Street (MR330), Chippendale	Broadway (HW5)	One Way Northbound
594	Wattle Street	Broadway (HW5)	Fig Street (MR594), Wentworth Park	One Way Northbound
594	Fig Street	Wattle Street (MR594), Pyrmont	Western Distributor (6007), Pyrmont	
594	Wattle Street	Fig Street (MR594), Wentworth Park	Pyrmont Bridge Road (MR593), Blackwattle Bay	Limited access at Fig Street railway underpass – Low Clearance 4.6m

#### **ROADS TRANSPORT (GENERAL) ACT 2005**

Notice under Clause 20 of the Road Transport (Mass, Loading and Access) Regulation 2005

BATHURST REGIONAL COUNCIL, in pursuance of Division 4 of Part 2 of the Road Transport (Mass, Loading and Access) Regulation 2005, by this Notice, specify the routes and areas on or in which B-Doubles may be used subject to any requirements or conditions set out in the Schedule.

Date: 27 November 2012.

Mr DAVID JOHN SHERLEY, General Manager, Bathurst Regional Council (By delegation from the Minister for Roads)

#### SCHEDULE

#### 1. Citation

This Notice may be cited as the Bathurst Regional Council B-Doubles Notice No. 02/2012.

#### 2. Commencement

This Notice takes effect on Monday, 31 December 2012.

#### 3. Effect

This Notice remains in force for Monday, 31 December 2012 unless it is amended or repealed.

#### 4. Application

This Notice applies to B-Doubles that comply with Schedule 1 of the Road Transport (Mass, Loading and Access) Regulation 2005 and Schedule 2 of the Road Transport (Vehicle Registration) Regulation 2007.

#### 5. Routes

B-Double routes within the Bathurst Regional Council.

Туре	Road No.	Road Name	Starting Point	Finishing Point
25.	000.	Peel Street, Bathurst	Durham Street, Bathurst	Morrisset Street, Bathurst
25.	000.	Morrisset Street, Bathurst	Peel Street, Bathurst	Commonwealth Street, Bathurst
25.	000.	Commonwealth Street, Bathurst	Morrisset Street, Bathurst	Durham Street, Bathurst

#### **ROAD TRANSPORT (GENERAL) ACT 2005**

Notice under Clause 20 the Road Transport (Mass, Loading and Access) Regulation 2005

NARROMINE SHIRE COUNCIL in pursuance of Division 4 of Part 2 of the Road Transport (Mass, Loading, Access) Regulation 2005, by this Notice, specify the routes and areas on or in which Road Train Vehicles may be used subject to any requirements or conditions set out in the Schedule.

Date: 10 December 2012.

GREG LAMONT, General Manager, Narromine Shire Council (by delegation from the Minister for Roads)

#### SCHEDULE

#### 1. Citation

This Notice may be cited as Narromine Shire Council Road Train Vehicle Route Notice No. 3/2012.

#### 2. Commencement

This Notice takes effect on the date of gazettal.

#### 3. Effect

This Notice remains in force until 30 September 2015 unless it is amended or repealed earlier.

#### 4. Application

This Notice applies to those Road Train vehicles which comply with Schedule 1 of the Road Transport (Mass, Loading and Access) Regulation 2005 and Schedule 2 of the Road Transport (Vehicle Registration) Regulation 2007.

Тур	e Road No.	Road Name	Starting Point	Finishing Point	Conditions
RT	000	Manildra Street, Narromine	Derribong Street	Burraway Street (Mitchell Highway, HW7), Narromine	

#### **ROAD TRANSPORT (GENERAL) ACT 2005**

Notice under Clause 20 of the Road Transport (Mass, Loading and Access) Regulation 2005

TAMWORTH REGIONAL COUNCIL, in pursuance of Division 4 of Part 2 of the Road Transport (Mass, Loading, Access) Regulation 2005, by this Notice, specify the routes and areas on or in which 25 metre B-Doubles may be used subject to any requirements or conditions set out in the Schedule.

Dated: 7 December 2012.

PAUL BENNETT, General Manager, Tamworth Regional Council (by delegation from the Minister for Roads)

#### SCHEDULE

#### 1. Citation

This Notice may be cited as Tamworth Regional Council 25 Metre B-Double Route Notice No. 16/2012.

#### 2. Commencement

This Notice takes effect on date of gazettal.

#### 3. Effect

This Notice remains in force until 1 September 2015, unless it is amended or repealed earlier.

#### 4. Application

This Notice applies to those 25 metre B-Double vehicles which comply with Schedule 1 of the Road Transport (Mass, Loading and Access) Regulation 2005 and Schedule 2 of the Road Transport (Vehicle Registration) Regulation 2007.

Туре	Road No.	Road Name	Starting Point	Finishing Point	Conditions
25 mtr.	Nil.	Bonnay Linton Road, Barraba.	Linton Road.	"Linton Station".	Nil.

#### **ROAD TRANSPORT (GENERAL) ACT 2005**

Notice under Clause 20 of the Road Transport (Mass, Loading and Access) Regulation 2005

TAMWORTH REGIONAL COUNCIL, in pursuance of Division 4 of Part 2 of the Road Transport (Mass, Loading, Access) Regulation 2005, by this Notice, specify the routes and areas on or in which 25 metre B-Doubles may be used subject to any requirements or conditions set out in the Schedule.

Dated: 7 December 2012.

PAUL BENNETT, General Manager, Tamworth Regional Council (by delegation from the Minister for Roads)

#### SCHEDULE

#### 1. Citation

This Notice may be cited as Tamworth Regional Council 25 Metre B-Double Route Notice No. 15/2012.

#### 2. Commencement

This Notice takes effect on date of gazettal.

#### 3. Effect

This Notice remains in force until 1 September 2015, unless it is amended or repealed earlier.

#### 4. Application

This Notice applies to those 25 metre B-Double vehicles which comply with Schedule 1 of the Road Transport (Mass, Loading and Access) Regulation 2005 and Schedule 2 of the Road Transport (Vehicle Registration) Regulation 2007.

Туре	Road No	Road Name	Starting Point	Finishing Point	Conditions
25 mtr.	Nil.	Pera Linton Road, Barraba.	Manilla Barraba Road (MR 63).	"Pera Linton Station".	Nil.

#### **ROAD TRANSPORT (GENERAL) ACT 2005**

Notice under Clause 20 of the Road Transport (Mass, Loading and Access) Regulation 2005

TAMWORTH REGIONAL COUNCIL, in pursuance of Division 4 of Part 2 of the Road Transport (Mass, Loading, Access) Regulation 2005, by this Notice, specify the routes and areas on or in which 25 metre B-Doubles may be used subject to any requirements or conditions set out in the Schedule.

Dated: 7 December 2012.

PAUL BENNETT, General Manager, Tamworth Regional Council (by delegation from the Minister for Roads)

#### SCHEDULE

#### 1. Citation

This Notice may be cited as Tamworth Regional Council 25 Metre B-Double Route Notice No. 14/2012.

#### 2. Commencement

This Notice takes effect on date of gazettal.

#### 3. Effect

This Notice remains in force until 1 September 2015, unless it is amended or repealed earlier.

#### 4. Application

This Notice applies to those 25 metre B-Double vehicles which comply with Schedule 1 of the Road Transport (Mass, Loading and Access) Regulation 2005 and Schedule 2 of the Road Transport (Vehicle Registration) Regulation 2007.

Туре	Road No.	Road Name	Starting Point	Finishing Point	Conditions
25 mtr.	Nil.	Woodsreef Road, Barraba.	Barraba Bingara Road (MR 63).	Linton Road.	Nil.
25 mtr.	Nil.	Linton Road, Barraba.	Woodsreef Road.	Warrabah Road.	Nil.
25 mtr.	Nil.	Warrabah Road, Barraba.	Linton Road.	Uralla Shire Council boundary.	Nil.

#### **ROAD TRANSPORT (GENERAL) ACT 2005**

Notice under Clause 20 the Road Transport (Mass, Loading and Access) Regulation 2005

WELLINGTON COUNCIL, in pursuance of Division 4 of Part 2 of the Road Transport (Mass, Loading, Access) Regulation 2005, by this Notice, specify the routes and areas on or in which 25 metre B-Doubles may be used subject to any requirements or conditions set out in the Schedule.

Date: 17 December 2012.

MICHAEL TOLHURST, General Manager, Wellington Council (by delegation from the Minister for Roads)

#### SCHEDULE

#### 1. Citation

This Notice may be cited as Wellington Council 25 Metre B-Double Route Notice No. 1 /2012.

#### 2. Commencement

This Notice takes effect on the 5 January 2013.

#### 3. Effect

This Notice remains in force for the 5 January 2013 only unless it is amended or repealed earlier.

#### 4. Application

This Notice applies to those 25 Metre B-Double vehicles which comply with Schedule 1 of the Road Transport (Mass, Loading and Access) Regulation 2005 and Schedule 2 of the Road Transport (Vehicle Registration) Regulation 2007.

Туре	Road No.	Road Name	Starting Point	Finishing Point	Conditions
25	000	Gisborne Street, Wellington	Lee Street	Thornton Street	Only 5 January 2013
25	000	Thornton Street, Wellington	Gisborne Street	Maxwell Street	Only 5 January 2013
25	000	Maxwell Street, Wellington	Thornton Street	Arthur Street	Only 5 January 2013

#### **ROAD TRANSPORT (GENERAL) ACT 2005**

Class 1 Agricultural Vehicles (Amendment) Notice 2012

I, Peter Duncan, Chief Executive of Roads and Maritime Services, pursuant to Clause 12 of the Road Transport (Mass, Loading and Access) Regulation 2005, hereby amend the Class 1 Agricultural Vehicles Notice 2012 that was published on 27 July 2012 in the *New South Wales Government Gazette* No. 78 at pages 3428-3455 as set out in the Schedule of this Notice, effective from 1 January 2013.

PETER DUNCAN, Chief Executive, Roads and Maritime Services

#### SCHEDULE

The Class 1 Agricultural Vehicles Notice 2012 that was published on 27 July 2012 in the *New South Wales Government Gazette* No. 78 at pages 3428-3455 remains in force subject to the following amendment:

In Clause 5.2.3, *omit* "4.6 Metre High Vehicle Notice 2008" and *replace* with "4.6 Metre High Vehicle Notice 2013 as amended from time to time".

#### **ROAD TRANSPORT (GENERAL) ACT 2005**

#### Class 1 Load Carrying Vehicles (Amendment) Notice 2012

I, Peter Duncan, Chief Executive of Roads and Maritime Services, pursuant to Clause 12 of the Road Transport (Mass, Loading and Access) Regulation 2005, hereby amend the Class 1 Load Carrying Vehicles Notice 2012 that was published on 27 July 2012 in the *New South Wales Government Gazette* No. 78 at pages 3456-3489 as set out in the Schedule of this Notice, effective from 1 January 2013.

PETER DUNCAN, Chief Executive, Roads and Maritime Services

#### SCHEDULE

The Class 1 Load Carrying Vehicles Notice 2012 that was published on 27 July 2012 in the *New South Wales Government Gazette* No. 78 at pages 3456-3489 remains in force subject to the following amendment:

In Clause 5.2.3, *omit* "current 4.6 Metre High Vehicle Notice 2008" and *replace* with "4.6 Metre High Vehicle Notice 2013 as amended from time to time".

#### **ROAD TRANSPORT (GENERAL) ACT 2005**

Class 1 Special Purpose Vehicles (Amendment) Notice 2012

I, Peter Duncan, Chief Executive of Roads and Maritime Services, pursuant to Clause 12 of the Road Transport (Mass, Loading and Access) Regulation 2005, hereby amend the Class 1 Special Purpose Vehicles Notice 2012 that was published on 19 October 2012 in the *New South Wales Government Gazette* No. 108 at pages 4377-4417, as set out in the Schedule of this Notice, effective from 1 January 2013.

PETER DUNCAN, Chief Executive, Roads and Maritime Services

#### **SCHEDULE**

The Class 1 Special Purpose Vehicles Notice 2012 that was published on 19 October 2012 in the *New South Wales Government Gazette* No. 108 at pages 4377-4417 remains in force subject to the following amendment:

In Clause 5.1.3, *omit* "current 4.6 Metre High Vehicle Notice" and *replace* with "4.6 Metre High Vehicle Notice 2013 as amended from time to time".

#### **ROAD TRANSPORT (GENERAL) ACT 2005**

Class 2 Car Carrier Combination Notice 2011

I, Peter Duncan, Chief Executive of Roads and Maritime Services, pursuant to Clause 20 of the Road Transport (Mass, Loading and Access) Regulation 2005, hereby amend the Class 2 Car Carrier Combination Notice 2011 that was published on 24 December 2010 in the *New South Wales Government Gazette* No. 140 at pages 6148-6149 as set out in the Schedule of this Notice, effective from 1 January 2013.

PETER DUNCAN, Chief Executive, Roads and Maritime Services

#### SCHEDULE

Class 2 Car Carrier Combination Notice 2011 that was published on 24 December 2010 in the *New South Wales Government Gazette* No. 140 at pages 6148-6149, and amended on 18 May 2012 in the *New South Wales Government Gazette* No 50 at page 1528, remains in force subject to the following amendment:

In Clause 3.2.2, *omit* "4.6 Metre High Vehicle Route Notice 2008" and *replace* with "4.6 Metre High Vehicle Notice 2013 as amended from time to time".

#### **ROAD TRANSPORT (GENERAL) ACT 2005**

Class 3 Baled Agricultural Commodities Load Exemption Notice 2012

I, Peter Duncan, Chief Executive of Roads and Maritime Services, pursuant to Clause 25 of the Road Transport (Mass, Loading and Access) Regulation 2005, hereby amend the Class 3 Baled Agricultural Commodities Load Exemption Notice 2012 that was published on 8 June 2012 in the *NSW Government Gazette* No. 60, at pages 2334-2352 as set out in the Schedule of this Notice, effective from 1 January 2013.

PETER DUNCAN, Chief Executive, Roads and Maritime Services

#### SCHEDULE

Class 3 Baled Agricultural Commodities Load Exemption Notice 2012 that was published on 8 June 2012 in the *NSW Government Gazette* No. 60, at pages 2334-2352 remains in force subject to the following amendment:

In Clause 4.3.1, *omit* "4.6 Metre High Vehicle Route Notice 2008" and *replace* with "4.6 Metre High Vehicle Notice 2013 as amended from time to time".

#### **ROAD TRANSPORT (GENERAL) ACT 2005**

4.6 Metre High Vehicle Notice 2013

I, Peter Duncan, Chief Executive of Roads and Maritime Services, pursuant to Clause 10 of Schedule 2 to the Road Transport (Vehicle Registration) Regulation 2007, and Clauses 12, 20 and 25 of the Road Transport (Mass, Loading and Access) Regulation 2005, hereby exempt vehicles that are described in Part 2 of the Schedule to this Notice from the dimensions relating to height as set out in Clause 77 (1) of Schedule 2 to the Road Transport (Vehicle Registration) Regulation 2007 and Clause 8 (1) of Schedule 1 to the Road Transport (Mass, Loading and Access) Regulation 2005 while on the areas or routes specified in Part 3 of the Schedule to this Notice subject to the conditions and requirements set out in the Schedule to this Notice.

PETER DUNCAN, Chief Executive, Roads and Maritime Services

#### SCHEDULE

#### PART 1 - PRELIMINARY

#### 1.1 Citation

This Notice may be cited as the 4.6 Metre High Vehicle Notice 2013.

#### 1.2 Commencement

This Notice takes effect on 1 January 2013.

#### 1.3 Effect

This Notice remains in force until 31 December 2017 unless it is amended or repealed earlier.

#### **1.4 Interpretation**

- (a) Unless stated otherwise, words and expressions used in this Notice have the same meaning as those set out in the Road Transport (General) Act 2005.
- (b) Unless stated otherwise, notes in this Notice do not form part of this Notice.

#### PART 2 - VEHICLE CLASSES

For the purposes of this Notice the following classes of vehicles are specified.

#### 2.1 Class 1 vehicles

- (a) A special purpose vehicle that exceeds 4.3 metres, but does not exceed 4.6 metres, in height;
- (b) A vehicle or combination (including a low loader or load platform combination) that is specially designed for the carriage of a large indivisible item, or is carrying a large indivisible item, that together with any load, exceeds 4.3 metres but does not exceed 4.6 metres in height;

#### 2.2 Class 2 vehicles

- (a) A combination carrying vehicles on more than one deck that together with any load, exceeds 4.3 metres but does not exceed 4.6 metres in height;
- (b) A single motor vehicle, or a combination, that exceeds 4.3 metres but does not exceed 4.6 metres in height and is built to carry cattle, sheep, pigs or horses.

#### 2.3 Class 3 vehicles

- (a) A single motor vehicle, or a combination, that, together with its load exceeds 4.3 metres but does not exceed 4.6 metres in height and is carrying wool, hay bales or other primary produce;
- (b) A single motor vehicle carrying vehicles on more than one deck that, together with its load exceeds 4.3 metres but does not exceed 4.6 metres in height.
- (c) A single motor vehicle, or a combination, that is constructed to exceed 4.3 metres in height, but does not exceed 4.6 metres in height and is carrying freight, other than cattle, sheep, pigs, horses, wool, hay bales, or other primary produce.
- (d) A single motor vehicle, other than a double deck bus, or a combination, that together with any load exceeds 4.3 metres in height, but does not exceed 4.6 metres in height.
- (e) A double deck bus that exceeds 4.3 metres in height, but does not exceed 4.4 metres in height.
- (f) A single motor vehicle or combination carrying a freight container that together with its load exceeds 4.3 metres in height, but does not exceed 4.6 metres in height.

#### PART 3 – VEHICLE ACCESS

#### 3.1 Approved 4.6m high routes and areas

The vehicles described in Part 2 of this Notice may operate on the routes and in the areas specified in Appendix 1 if they comply with Part 4 and the relevant sections of Part 5 of this Notice.

- Note: Approved 4.6 metre high vehicle areas and routes are assessed for their suitability, however over time routes may be obstructed by vegetation or temporary works. Responsibility for due care and diligence remains with the individual driver to avoid any such obstruction.
- Note: For the 'Special Requirements' relating to construction, loading and equipment refer to Clause 5.1 (general freight); 5.2 (stock crates); 5.3 (car carriers); 5.4 (hay bales); 5.5 (wool bales); 5.6 (freight containers).

#### 3.2 B-doubles travelling on 4.6m high routes

A B-double that exceeds 4.3 metres but does not exceed 4.6 metres in height may operate on routes and in the areas permitted in this Notice if:

- (a) it is also permitted to do so by the Class 2 B-Double Notice 2010 as amended from time to time; and
- (b) any relevant conditions set out in the Class 2 B-Double Notice 2010 as amended from time to time, are complied with.

Note: This means the road must be approved for both 4.6m high and B-double travel.

#### 3.3 Road Trains travelling on 4.6m high routes

A road train that exceeds 4.3 metres but does not exceed 4.6 metres in height may operate on the routes and in those areas permitted in this Notice if:

- (a) it is also permitted to do so by the Class 2 Road Train Notice 2012 as amended from time to time; and
- (b) any relevant conditions set out in the Class 2 Road Train Notice 2012 as amended from time to time, are complied with.

Note: This means the road must be approved for both 4.6m high and road train travel.

#### 3.4 Modular B-triples travelling on 4.6m high routes

A modular B-triple that exceeds 4.3 metres but does not exceed 4.6 metres in height may operate on the routes and in those areas permitted in this Notice if:

- (a) it is also permitted to do so by the Class 2 Modular B-triple Notice 2012 as amended from time to time, and
- (b) any relevant conditions set out in the Class 2 Modular B-triple Notice 2012 as amended from time to time, are complied with.

Note: This means the road must be approved for both 4.6m high and modular B-triple travel.

#### 3.5 Car Carriers travelling on 4.6m high routes

A car carrier that exceeds 4.3 metres but does not exceed 4.6 metres in height may operate on the routes and in those areas permitted in this Notice if:

- (a) it also permitted to do so by the Class 2 Car Carrier Combination Notice 2011 as amended from time to time.
- (b) any relevant conditions set out in the Class 2 Car Carrier Combination Notice 2011 as amended from time to time, are complied with.

Note: This means the road must be approved for both 4.6m high and car carrier travel.

#### PART 4 - GENERAL REQUIREMENTS

#### 4.1 Direction of travel

Travel is permitted in both directions on all roads approved for travel under this Notice except where stated in Appendix 1, or where one way traffic only is permitted.

#### 4.2 Copy of Notice must be carried

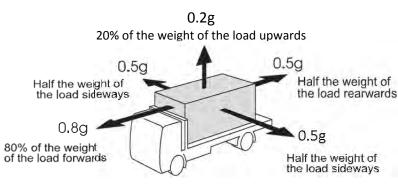
A copy of this Notice, excluding Appendix 1, must be carried in the driving compartment whenever the vehicle is operating under this Notice and must be produced when requested to do so by a police officer or an authorised officer.

#### 4.3 Load security

The load must be secured in accordance with the requirements of the Road Transport (Mass, Loading and Access) Regulation 2005. Therefore a load restraint system must be used which is capable of withstanding the forces which result if the laden vehicle were subjected to each of the following separately:

- (a) 0.8g deceleration in a forward direction;
- (b) 0.5g deceleration in a reward direction;
- (c) 0.5g acceleration in either lateral direction; and
- (d) 0.2g acceleration in either from the load in a vertical direction:

where "g" (the acceleration due to gravity) is equal to 9.81 metres/second/ second (Refer Diagram 4.1).





Note: For additional guidance on load restraint refer to the National Transport Commission (NTC) Load Restraint Guide, Second Edition, 2004. Copies of the Guide can be obtained from Roads and Maritime Services, or may be accessed from the NTC website www.ntc.gov.au

#### PART 5 - SPECIAL REQUIREMENTS

# 5.1 Vehicles constructed to 4.6m carrying general freight (i.e. freight other than vehicles, livestock, or primary produce)

- (a) A vehicle or vehicle combination that is constructed to exceed 4.3 metres in height, but does not exceed 4.6 metres in height and is carrying freight other than vehicles, cattle, sheep, pigs, wool, hay bales, or other primary produce, must;
  - (i) have a maximum deck height of 1.2 metres over at least 50% of its deck length; and
  - (ii) have air suspension on trailers; and
  - (iii) be operated at 10% less than the gross mass limit applicable to the vehicle or combination.

#### 5.2 Multi-deck stock crates

Livestock must not be carried in an upper deck of a multi-deck stock crate unless any lower deck of the stock crate is fully laden.

#### 5.3 Car carriers

Car carriers operating under this Notice must comply with the following requirements.

- (a) Car carriers must not carry a load other than motor vehicles, trailers, and caravans.
- (b) The overall height of the car carrier and its load does not exceed 4.6 metres.
- (c) With the exception of cab/chassis, all vehicles carried as loading must be carried directly on decking fixed to the base vehicle structure and not carried on other vehicles being carried as loading by the base vehicle.
- (d) No vehicle can be carried on an upper deck unless all decks below it, except the well deck, are fully occupied, except under the following circumstances:
  - (i) Where the rear of the upper deck of the car carrier can be lowered, vehicles that cannot fit in the lower deck may be transported on the lowered section of the upper deck if the rest of the lower deck of the car carrier is full (refer Figure 5.1);

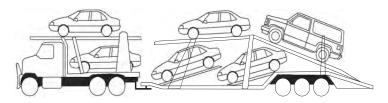


Figure 5.1

(ii) a vehicle may be carried on the upper deck forward of the lowered upper deck if there is a vehicle in the space under it, or the vehicle is above the cabin of the car carrier (refer Figure 5.2). If the vehicle can fit into the lower deck, it must be carried on the lower deck.

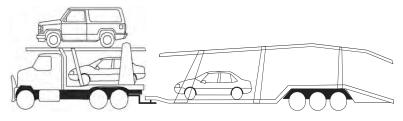


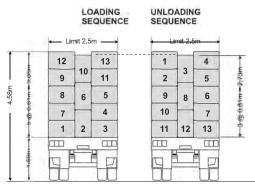
Figure 5.2

- (e) Where a mix of vehicles is carried and there is a difference in the mass of individual vehicles the total mass of the vehicles on the upper deck shall not exceed the total mass of the vehicles on the lower deck.
- (f) For all vehicles, except cab/chassis:
  - (i) a secure and substantial part of the structure of each end of each vehicle carried must be lashed to the structure of the car carrier;
  - (ii) where wheel lashings are relied upon to meet this requirement at least one wheel on each side of each vehicle, must be secured to the car carrier.
- (g) For cab/chassis:
  - (i) at least one end of each vehicle's chassis frame must be lashed to the structure of the car carrier;
  - (ii) the other end may be secured to the chassis frame of another cab/chassis if both ends of the lower cab/chassis are lashed to the structure of the car carrier.
- (h) Except for cab/chassis as above, the securing of one vehicle to another vehicle being carried on the same carrier, is not permitted.

#### 5.4 Hay bales

A vehicle or vehicle combination that exceeds 4.3 metres in height but does not exceed 4.6 metres in height that is transporting hay bales must comply with the load restraint requirements listed in either section 5.4.1 or 5.4.2.

- 5.4.1 Conventional Hay Bale Load Restraint
  - (a) For hay bales 1.5 metres (or more) long, each group of bales laid transversely must be secured to the vehicle structure by webbing and webbing winches;
  - (b) For hay bales less than 1.5 metres long laid transversely, at least every second group of bales and both end bale groups must be secured by webbing and webbing winches, and a cap tarpaulin must cover and secure the top of the entire load;
  - (c) Gates must be provided at each end of the load and held upright by diagonal chains, or equivalent means, attached to the tie rails. (Ropes will not provide sufficient restraint for this purpose);
  - (d) Angle or edge protectors must be placed between the webbing straps and the bales.
  - Note: For hay bales 1.5 metres (or more) long, the loading and unloading pattern and sequence described in Figure 5.3 should be followed to prevent accidents when loading and unloading the vehicle.



BALE SIZE: 8' x 3' x 2' (2.44M x 0.91M x 0.61M)

## Load on 12.5m trailer: 13 x 5 = 65 bales

Figure 5.3

5.4.2 Certified Load Restraint System

A certified load restraint system compliant with the performance standards outlined in Section F and certified in accordance with Section I of the NTC Load Restraint Guide, Second Edition 2004.

A copy of the certification, including all relevant reports and diagrams must be carried in the vehicle at all times when operated at a height exceeding 4.3 metres and must be presented to an authorised officer when requested.

#### 5.5 Wool bales

Wool bales carried under this Notice must comply with the following loading pattern.

- (a) Loading Pattern
  - (i) The first tier comprises two rows of bales placed on their flat with heads together and butts facing outwards. Bales shall be loaded so that no seam of any bale projects beyond the outermost limit of the tray of the vehicle (See Figure 5.4 Loading Pattern)

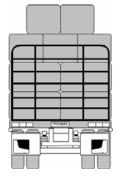


Figure 5.4

- (ii) The second tier is placed on top of the first tier in the same pattern.
- (iii) The third tier comprises three rows of bales placed on their flat with their ends facing to the front and back of the vehicle.
- (iv) The fourth tier comprises no more than two rows of binding bales places on their flat, with at least one row facing to the front and back of the vehicle.
- (v) If the fourth tier comprises only one row of bales, it should be placed along the centre of the vehicle, with the ends of all bales facing the same direction, either outwards or to the front and back of the vehicle.

#### (b) Restraining the load laterally

(i) The outward spread of the lower bales along the sides of the vehicle must be minimised by using separate lashings to restrain the centre of the lower two rows of bales (See Figure 5.5).

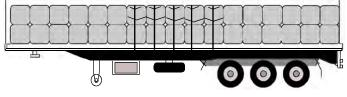


Figure 5.5

- (ii) Lashings (minimum standard 12 mm synthetic ropes) must be tied over the five centre bales.
- (iii) After the third row of bales is added, webbing lashings each of a minimum rated capacity of 2 tonnes must be applied at each bale along the length of the vehicle (See Figure 5.6). Ropes alone are not strong enough for this application. Two webbing lashings must be replaced by rope where there are no suitable winch positions, except for the end two lashings, provided that the two lashings are not side by side.

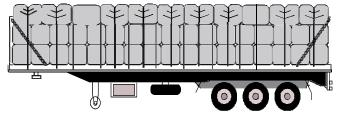


Figure 5.6

(iv) Where a fourth row of two bales is added to the already restrained bottom three rows, it must be restrained by a suitable cap tarpaulin but still having ropes on the front and rear end bales (See Figure 5.7). If a cap tarpaulin is not utilised, ropes or webbing lashings should be applied at each bale along the length of the load.



Figure 5.7

- (c) Restraining the load forwards and rearwards
  - (i) Forward and rearward movement of the load must be restrained by tie-down lashings, with additional restraint from strong head and tail gates.

(ii) Diagonal chains of 2 tonnes minimum rated capacity must be attached to the top of these gates and onto the vehicle tie rail supports to provide additional restraint (See Figure 5.7).

#### 5.6 Freight containers

- (a) Freight containers must not be carried under this Notice unless securely fastened to the carrying vehicle by twist locks.
- (b) Clause 5.6 (a) applies whether a container is laden or unladen, and whether certified for marine use or not.

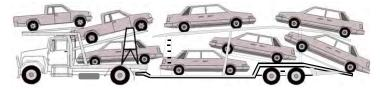
#### PART 6 – DEFINITIONS

'cab/chassis' means an incomplete motor lorry without a body or turntable;

*'lashing'* means a device such as chain, cable or webbing together with suitable fittings which is used to restrain a load; *'primary produce'* means:

- (b) fruit, grain, flowers, vegetables, tobacco, or farm or agricultural produce;
- (c) dairy, poultry, other bird farming, pig farming, bee keeping, oyster or fish culture produce;
- (d) nursery produce;
- (e) sheep, cattle or horses;
- (f) eucalyptus or other oil produce from leaves for distillation.

'well deck' means a deck area which is below the level of the top of the road wheels of the carrying vehicle.



Typical well-deck car carrier

## APPENDIX 1

#### APPROVED 4.6 METRE HIGH VEHICLE ROUTES

Note: The following link helps clarify where a road or council area is located: www.rta.nsw.gov.au/heavyvehicles/oversizeovermass/rav\_maps.html

Type	Road No.	Road Name	Starting Point	Finishing Point	Condition
			Sydney Region		
Access	s to State roa	ds listed below:			
4.6m	1	City Road	Parramatta Road (HW5), Chippendale	Cleveland Street (MR330), Chippendale	
4.6m	1	Princes Highway	Sydney Park Road (MR528), Newtown	Townson Street, Blakehurst	
4.6m	1	Princes Highway	Townson Street, Blakehurst	Ellis Street, Sylvania	Northbound Tom Ugly's Bridge: vehicles over 4.3m and no more than 4.6m high must safely move to the middle lane to avoid low clearance obstacles (overhead bridge truss struts).
4.6m	1	Princes Highway	Ellis Street, Sylvania	Southern Freeway (M1 Princes Motorway), Waterfall	
4.6m	2	Hume Highway	Parramatta Road (HW5), Ashfield	Nepean River, Menangle Park	
4.6m	5	Broadway	Harris Street (MR170), Broadway	Wattle Street (MR594), Broadway	Westbound travel only
4.6m	5	Broadway	Wattle Street (MR594), Broadway	City Road (HW1), Broadway	

Туре	Road No.	Road Name	Starting Point	Finishing Point	Condition
4.6m	5	Great Western Highway	Church Street (HW5), Parramatta	Western Freeway (M4 Western Motorway), Emu Plains	
4.6m	5	Great Western Highway	Russell Street, Emu Plains	Lithgow/Blue Mountains Council Boundary	
4.6m	5	Parramatta Road	City Road (HW1), Chippendale	Old Canterbury Road (MR652), Lewisham	
4.6m	5	Parramatta Road	George Street, Homebush	James Ruse Drive (MR309), Granville	
4.6m	5	Parramatta Road	James Ruse Drive (MR309), Granville	Marsh Street, Granville	No Left Turn from Marsh Street to Parramatta Road
4.6m	5	Church Street	Parramatta Road (HW5), Granville	Great Western Highway (HW5), Parramatta	
4.6m	5	Parramatta Road	Sloane Street, Haberfield	Concord Road/ Leicester Avenue (MR668), Strathfield	
4.6m	10	High Street	Warringah Freeway (MR651), North Sydney	Pacific Highway (HW10), North Sydney	
4.6m	10	Pacific Highway	Windy Banks Interchange, Berowra	Sydney Newcastle Freeway (M1 Pacific Motorway), Cowan	
4.6m	10	Pacific Highway	High Street, North Sydney	Cumberland Highway (Pennant Hills Road) (HW13), Wahroonga	
4.6m	13	Cumberland Highway	Hume Highway (HW2), Liverpool	Pacific Highway (HW10), Wahroonga	
4.6m	139	Beecroft Road	Epping Road (MR373)/Blaxland Road (MR139) east of Epping Railway Overbridge, Epping	Pennant Hills Road (HW13), Pennant Hills	
4.6m	139	Blaxland Road	Victoria Road (MR165), Ryde	Devlin Street (MR139), Ryde	
4.6m	139	Devlin Street	Blaxland Road (MR139), Ryde	Lane Cove Road (MR162), Ryde	
4.6m	139	Blaxland Road	Lane Cove Road (MR162), Ryde	Epping Road (MR373), Epping	
4.6m	154	The Northern Road	Camden Valley Way (MR620)	Richmond Blacktown Road (MR537)	
4.6m	155	Mulgoa Road	Park Road (MR155), Wallacia	Great Western Highway (HW5), Penrith	
4.6m	155	Park Road	The Northern Road (MR154), Luddenham	Mulgoa Road (MR155), Wallacia	

Туре	Road No.	Road Name	Starting Point	Finishing Point	Condition
4.6m	156	Castle Hill Road	Old Northern Road (MR160), Castle Hill	Pennant Hills Road (HW13), West Pennant Hills	
4.6m	157	Old Northern Road	Cecil Avenue (MR160), Castle Hill	Showground Road (MR157), Castle Hill	
4.6m	157	Showground Road	Old Northern Road (MR160)	Windsor Road (MR184), Castle Hill	
4.6m	158	Marsden Road	Victoria Road (MR165), West Ryde	Pennant Hills Road (HW13), Carlingford	
4.6m	159	Sydney Road	Manly Road (MR164), Balgowlah	Belgrave Street, Manly	
4.6m	159	Belgrave Street	Sydney Road, Manly	Pittwater Road, Manly	
4.6m	159	Pittwater Road	Belgrave Street, Manly	Condamine Street (MR164), Brookvale	
4.6m	160	Old Northern Road	Windsor Road (MR184), Baulkham Hills	Cecil Avenue (MR160), Castle Hill	
4.6m	160	Cecil Avenue	Old Northern Road (MR160), Castle Hill	Terminus Street (MR160), Castle Hill	
4.6m	160	Terminus Street	Cecil Avenue (MR160), Castle Hill	Old Northern Road (MR160), Castle Hill	
4.6m	160	Old Northern Road	Terminus Street (MR160), Castle Hill	Wisemans Ferry Road (MR181), Maroota	
4.6m	162	Lane Cove Road	Devlin Street (MR139)	Pacific Highway (HW10), Pymble	
4.6m	162	Mona Vale Road	Pacific Highway (HW10), Pymble	Pittwater Road (MR164), Mona Vale	
4.6m	164	Falcon Street	Pacific Highway (HW10), Crows Nest	Military Road (MR164), Neutral Bay	
4.6m	164	Military Road	Falcon Street (MR164), Neutral Bay	Spit Road (MR164), Spit Junction	
4.6m	164	Spit Road	Military Road (MR164), Spit Junction	Manly Road (MR164), Seaforth	
4.6m	164	Manly Road	Spit Road (MR164), Seaforth	Burnt Bridge Creek Deviation (MR164), Balgowlah	
4.6m	164	Burnt Bridge Creek Deviation	Manly Road (MR164), Balgowlah	Condamine Street (MR164), Manly Vale	
4.6m	164	Condamine Street	Burnt Bridge Creek Deviation (MR164), Manly Vale	Pittwater Road (MR164), Brookvale	
4.6m	164	Pittwater Road	Condamine Street (MR164), Brookvale	Mona Vale Road (MR162)	
4.6m	165	Western Distributor	Bradfield Highway (MR632), Millers Point	Victoria Road (MR165), Rozelle	

Туре	Road No.	Road Name	Starting Point	Finishing Point	Condition
4.6m	165	Victoria Road	West Parade, West Ryde	Church Street (MR637), Parramatta	
4.6m	165	Victoria Road	Western Distributor (MR165), Rozelle	Hermitage Street, West Ryde	
4.6m	166	Burns Bay Road	Victoria Road (MR165), Huntleys Point	Centennial Avenue (MR166), Lane Cove	
4.6m	166	Centennial Avenue	Burns Bay Road, (MR166), Lane Cove	Epping Road (MR373), Lane Cove	
4.6m	167	Stanmore Road	Edgeware Road, Stanmore	New Canterbury Road (MR167), Petersham	
4.6m	167	New Canterbury Road	Stanmore Road (MR167), Petersham	Canterbury Road (MR167), Hurlstone Park	
4.6m	167	Canterbury Road	New Canterbury Road (MR167), Hurlstone Park	Milperra Road (MR167), Revesby	
4.6m	167	Milperra Road	Canterbury Road (MR167), Revesby	Newbridge Road (MR512), Moorebank	
4.6m	168	Croydon Road	Forest Road (MR168), Hurstville	Queens Road (MR168), Hurstville	
4.6m	168	Queens Road	Croydon Road (MR168), Hurstville	Forest Road (MR168), Hurstville	
4.6m	168	Forest Road	Wickham Street (MR168), Arncliffe	Croydon Road (MR168), Hurstville	
4.6m	168	Forest Road	Queens Road (MR168), Hurstville	Henry Lawson Drive (MR508), Peakhurst	
4.6m	168	Marsh Street	Cooks River (Airport Drive), Sydney Airport	West Botany Street (MR168), Arncliffe	
4.6m	168	West Botany Street	Marsh Street (MR168), Arncliffe	Wickham Street (MR168), Arncliffe	
4.6m	168	Wickham Street	West Botany Street (MR168), Arncliffe	Forest Road (MR168), Arncliffe	
4.6m	169	Bay Street	The Grand Parade (MR194), Brighton- Le-Sands	Princes Highway (HW1), Rockdale	
4.6m	170	Harris Street	Thomas Street, Ultimo	George Street/ Broadway (HW5)	One Way Southbound
4.6m	170	Allen Street	Western Distributor (MR165), Pyrmont	Harris Street (MR170), Broadway	
4.6m	170	Harris Street	Allen Street (MR170), Pyrmont	Thomas Street, Ultimo	
4.6m	170	Botany Road	Regent Street (MR170), Alexandria	Bunnerong Road (MR171), Matraville	
4.6m	170	Regent Street	Cleveland Street (MR330), Redfern	Botany Road (MR170), Waterloo	
4.6m	170	Henderson Road	Botany Road (MR170), Waterloo	Wyndham Street (MR170), Waterloo	

#### 5118

Туре	Road No.	Road Name	Starting Point	Finishing Point	Condition
4.6m	170	Wyndham Street	Henderson Road (MR170), Waterloo	Gibbons Street (MR170), Waterloo	
4.6m	170	Gibbons Street	Regent Street (MR170), Redfern	Wyndham Street (MR170), Waterloo	
4.6m	170	Regent Street	George Street/ Broadway (HW5)	Cleveland Street (MR330), Chippendale	
4.6m	171	Anzac Parade	Bunnerong Road (MR171), Kingsford	Cleveland Street (MR330), Moore Park	
4.6m	171	Bunnerong Road	Botany Road (MR170), Matraville	Anzac Parade (MR171), Kingsford	
4.6m	177	Appin Road	Campbelltown/ Wollondilly Council Boundary near Appin	Oxley Street (MR177), Campbelltown	
4.6m	177	Oxley Street	Appin Road (MR177), Campbelltown	Moore Street (MR177), Campbelltown	
4.6m	177	Campbelltown Road	Moore Street (MR177), Leumeah	Hume Highway (HW2), The Cross Roads	
4.6m	177	Moore Street	Oxley Street (MR177), Campbelltown	Campbelltown Road (MR177), Leumeah	
4.6m	178	Narellan Road	Appin Road (MR177), Campbelltown	The Northern Road (MR154), Narellan	
4.6m	181	Pitt Town Road	Windsor Road (MR184), McGraths Hill	Bathurst Street (MR181), Pitt Town	
4.6m	181	Bathurst Street	Pitt Town Road (MR181), Pitt Town	Chatham Street (MR181), Pitt Town	
4.6m	181	Chatham Street	Bathurst Street (MR181), Pitt Town	Eldon Street (MR181), Pitt Town	
4.6m	181	Eldon Street	Chatham Street (MR181), Pitt Town	Cattai Road (MR181), Pitt Town	
4.6m	181	Cattai Road	Eldon Street (MR181), Pitt Town	Wisemans Ferry Road, (MR181) Cattai	
4.6m	181	Old Northern Road	Wisemans Ferry Road (MR181), Maroota	Wisemans Ferry Access (MR225), Wisemans Ferry	
4.6m	181	Wisemans Ferry Road	Cattai Road (MR181), Cattai	Old Northern Road (MR181), Maroota	
4.6m	182	Bridge Street	Macquarie Street (MR184), Windsor	Wilberforce Road (MR182), Freemans Reach	
4.6m	182	Wilberforce Road	Bridge Street (MR184), Freemans Reach	King Road (MR182), Wilberforce	

Туре	Road No.	Road Name	Starting Point	Finishing Point	Condition
4.6m	183	Ricketty Street	Kent Road (MR183), Mascot	Canal Road (MR183), St Peters	
4.6m	183	Canal Road	Ricketty Street (MR183), St Peters	Princes Highway (HW1), St Peters	
4.6m	183	Gardeners Road	Bunnerong Road (MR171), Kingsford	Kent Road (MR183), Mascot	
4.6m	183	Kent Road	Gardeners Road (MR183), Mascot	Ricketty Street (MR183), Mascot	
4.6m	184	Hawkesbury Valley Way	Macquarie Street (MR184), Windsor	Windsor Street (MR184), Richmond	
4.6m	184	Windsor Street	Hawkesbury Valley Way (MR184), Richmond	East Market Street (MR184), Richmond	
4.6m	184	East Market Street	Windsor Street (MR184), Richmond	March Street (MR184), Richmond	
4.6m	184	March Street	East Market Street (MR184), Richmond	Kurrajong Road (MR184), Richmond	
4.6m	184	Kurrajong Road	March Street (MR184), Richmond	Bells Line of Road (MR184), Richmond	
4.6m	184	Bells Line of Road	Kurrajong Road (MR184), Richmond	Darling Causeway (MR184), Bell	
4.6m	184	Darling Causeway	Bells Line of Road (MR184), Bell	Great Western Highway (HW5), Mount Victoria	
4.6m	184	Bridge Street	Windsor Road (MR184), Windsor	Macquarie Street (MR184), Windsor	
4.6m	184	Macquarie Street	Bridge Street (MR184), Windsor	Hawkesbury Valley Way (MR184), Windsor	
4.6m	184	Church Street	Albert Street (MR7273), Parramatta	Windsor Road (MR184), North Parramatta	
4.6m	184	Windsor Road	Church Street (MR184), North Parramatta	Bridge Street (MR184), Windsor	
4.6m	190	Fairford Road	South Western Motorway (M5), Padstow	Stacey Street (MR190), Bankstown	
4.6m	190	Stacey Street	Fairford Road (MR190), Bankstown	Rookwood Road (MR190), Yagoona	
4.6m	190	Joseph Street	Rookwood Road (MR190), Lidcombe	Weeroona Road, Lidcombe	
4.6m	190	Rookwood Road	Hume Highway (HW2), Yagoona	Joseph Street (MR190), Lidcombe	
4.6m	190	Silverwater Road	Parramatta Road (HW5), Auburn	Stewart Street (MR574), Dundas	
4.6m	191	Delhi Road	Epping Road (MR373), North Ryde	Hills Motorway (M2) off ramps, North Ryde	

#### 5120

Туре	Road No.	Road Name	Starting Point	Finishing Point	Condition
4.6m	194	General Holmes Drive	Foreshore Road (MR617), Botany	Botany Road (MR170), Mascot	Limited access at Airport Tunnel – Low Clearance 4.4m.
4.6m	194	Mill Pond Road	General Holmes Drive (MR194), Mascot	Botany Road (MR170), Mascot	
4.6m	194	Sandringham Street	Rocky Point Road (MR199), Sans Souci	The Grand Parade (MR194), Sans Souci	
4.6m	194	The Grand Parade	Sandringham Street (MR194), Sans Souci	Bay Street (MR169), Brighton-Le-Sands	Limited access at Airport Tunnel – Low Clearance 4.4m.
4.6m	199	Rocky Point Road	Taren Point Road (MR199), Sans Souci	Princes Highway (HW1), Kogarah	
4.6m	199	Taren Point Road	Kingsway (MR227), Caringbah	Rocky Point Road (MR199), Sans Souci	
4.6m	200	Wiley Avenue	King Georges Road (MR200), Punchbowl	Roberts Road (MR200), Greenacre	
4.6m	200	Roberts Road	Wiley Avenue (MR200), Greenacre	Centenary Drive (MR200), South Strathfield	
4.6m	200	Centenary Drive	Roberts Road (MR200), South Strathfield	Homebush Bay Drive (MR200), Homebush West	
4.6m	200	Homebush Bay Drive	Centenary Drive (MR200), Homebush West	Concord Road (MR200), Rhodes	
4.6m	200	Concord Road	Homebush Bay Drive (MR200), Rhodes	Church Street (MR200), Ryde	
4.6m	200	Church Street	Concord Road (MR200), Ryde	Devlin Street (MR139), Ryde	
4.6m	200	Devlin Street	Church Street (MR200), Ryde	Blaxland Road (MR139), Ryde	
4.6m	200	King Georges Road	Princes Highway (HW1), Blakehurst	Punchbowl Road (MR549), Punchbowl	
4.6m	227	Kingsway Road	Taren Point Road (MR199), Caringbah	Princes Highway (HW1), Kirrawee	
4.6m	309	James Ruse Drive	Parramatta Road (HW5), Clyde	Cumberland Highway (HW13), North Parramatta	
4.6m	327	Alison Road	Anzac Parade (MR171), Kensington	Avoca Street (MR660), Randwick	
4.6m	328	Warringah Road	Pittwater Road (MR164), Brookvale	Babbage Road (MR328), East Roseville	
4.6m	328	Babbage Road	Warringah Road (MR328), East Roseville	Boundary Street (MR328), Roseville	
4.6m	328	Boundary Street	Babbage Road (MR328), Roseville	Pacific Highway (HW10), Roseville	

Type	Road No.	Road Name	Starting Point	Finishing Point	Condition
4.6m	330	Cleveland Street	Anzac Parade (MR330), Moore Park	City Road (HW1), Chippendale	
4.6m	344	Wentworth Avenue	Bunnerong Road (MR171), Pagewood	Botany Road (MR170), Mascot	
4.6m	373	Carlingford Road	Beecroft Road (MR139), Epping	Cumberland Highway/Pennant Hills Road (HW13), Carlingford	
4.6m	373	Epping Road	Longueville Road (MR373), Lane Cove	Blaxland Road (MR139), Epping	
4.6m	373	Longueville Road	Pacific Highway (HW10), Lane Cove	Epping Road (MR373), Lane Cove	
4.6m	395	Great North Road	Parramatta Road (HW5), Five Dock	Lyons Road (MR395), Five Dock	
4.6m	395	Lyons Road	Great North Road (MR395), Five Dock	Victoria Road (MR165), Drummoyne	
4.6m	397	Frenchs Forest Road	Sydney Road (MR397), Seaforth	Clontarf Street (MR397), Seaforth	
4.6m	397	Clontarf Street	Frenchs Forest Road (MR397), Seaforth	Wakehurst Parkway (MR397), Seaforth	
4.6m	397	Wakehurst Parkway	Clontarf Street (MR397), Seaforth	Pittwater Road (MR164), Narrabeen	
4.6m	397	Sydney Road	Manly Road (MR164), Balgowlah	Frenchs Forest Road (MR397), Seaforth	
4.6m	508	Henry Lawson Drive	Forest Road (MR168), Peakhurst	Woodville Road (MR640), Lansdowne	
4.6m	512	Heathcote Road	South Western Motorway (M5), Moorebank	Newbridge Road (MR512), Moorebank	
4.6m	512	Newbridge Road	Heathcote Road (MR512), Moorebank	Terminus Street (MR578), Liverpool	
4.6m	512	Macquarie Street	Terminus Street (MR512), Liverpool	Hume Highway (HW2), Liverpool	
4.6m	512	Terminus Street	Newbridge Road (MR512), Liverpool	Macquarie Street (MR512), Liverpool	
4.6m	515	Wallgrove Road	Elizabeth Drive (MR535), Cecil Park	Great Western Highway (HW5), Eastern Creek	
4.6m	516	Chifley Road	Bells Line of Road (MR184), Bell	Lithgow/Blue Mountains Council Boundary	
4.6m	523	Pyrmont Bridge Road	Wattle Street (MR594), Blackwattle Bay	Western Distributor (MR165), Blackwattle Bay	
4.6m	528	Lachlan Street	South Dowling Street (MR593), Moore Park	Bourke Street (MR528), Waterloo	
4.6m	528	Bourke Street	Lachlan Street (MR528), Waterloo	McEvoy Street (MR528), Waterloo	

Туре	Road No.	Road Name	Starting Point	Finishing Point	Condition
4.6m	528	McEvoy Street	Botany Road (MR170), Alexandria	Euston Road (MR528), Alexandria	
4.6m	528	McEvoy Street	Bourke Street (MR528), Waterloo	Botany Road (MR170), Alexandria	
4.6m	528	Dacey Avenue	Anzac Parade (MR171), Moore Park	South Dowling Street (MR593), Moore Park	Note: Overhead branches in kerb lanes
4.6m	528	Euston Road	McEvoy Street (MR528), Alexandria	Sydney Park Road (MR528), Alexandria	
4.6m	528	Sydney Park Road	Euston Road (MR528), Alexandria	Princes Highway (HW1), St Peters	
4.6m	529	Forest Way	Warringah Road (MR328), Frenchs Forest	Mona Vale Road (MR162), Terry Hills	
4.6m	534	Cabramatta Road	Hume Highway (HW2), Cabramatta	Elizabeth Drive (MR535), Bonnyrigg	
4.6m	535	Elizabeth Drive	Hume Highway (HW2), Liverpool	The Northern Road (MR154), Luddenham	
4.6m	536	Mamre Road	Elizabeth Drive (MR535), Mt Vernon	Great Western Highway (HW5), St Marys	
4.6m	537	Woodstock Avenue	Duke Street (MR537), Rooty Hill	Rooty Hill Road No.rth (MR537), Rooty Hill	
4.6m	537	Rooty Hill Road North	Woodstock Avenue (MR537), Rooty Hill	Richmond Road (MR643), Oakhurst	
4.6m	537	Richmond Road	Rooty Hill Road (MR537), Oakhurst	Blacktown Road (MR537), Londonderry	
4.6m	537	Blacktown Road	Richmond Road (MR537), Londonderry	Bourke Street (MR7211), Richmond	
4.6m	537	Rooty Hill Road South	Great Western Highway (HW5), Eastern Creek	Eastern Road	
4.6m	549	Milton Street	Hume Highway/ Liverpool Road (HW2), Ashfield	Georges River Road (MR549), Croydon Park	
4.6m	549	Georges River Road	Milton Street (MR549), Croydon Park	Punchbowl Road (MR549), Belfield	
4.6m	549	Punchbowl Road	Georges River Road (MR549), Belfield	Canterbury Road (MR187), Punchbowl	
4.6m	570	Hawkesbury Road	Springwood Road (MR570), Yarramundi	Singles Ridge Road, Winmalee	
4.6m	570	Springwood Road	Castlereagh Road (MR155), Agnes Banks	Hawkesbury Road (MR570), Yarramundi	

Туре	Road No.	Road Name	Starting Point	Finishing Point	Condition
4.6m	574	Stewart Street	Silverwater Road (MR190), Dundas	Marsden Road (MR158), Ermington	
4.6m	593	South Dowling Street	Cleveland Street (MR330), Surry Hills	Eastern Distributor (M1 Pacific Motorway)/ South Dowling Street (MR593), Zetland	
4.6m	593	Southern Cross Drive and on and off ramps from Wentworth Avenue and Botany Road	Eastern Distributor (M1 Pacific Motorway)/ South Dowling Street (MR593), Zetland	Mill Pond Road (MR194), Botany	Northbound must not proceed to M1 Eastern Distributor – Low Clearance 4.4m. Southbound must exit using Botany Road off ramp – Airport Tunnel Low Clearance 4.4m.
4.6m	594	Abercrombie Street	Cleveland Street (MR330), Chippendale	Broadway (HW5)	One Way Northbound
4.6m	594	Fig Street	Wattle Street (MR594), Pyrmont	Western Distributor (MR165), Pyrmont	
4.6m	594	Wattle Street	Broadway (HW5)	Fig Street (MR594), Wentworth Park	One Way Northbound
4.6m	594	Wattle Street	Fig Street (MR594), Wentworth Park	Pyrmont Bridge Road (MR593), Blackwattle Bay	Limited access at Fig Street railway underpass – Low Clearance 4.6m
4.6m	599	Eastern Valley Way	Edinburgh Road (SR2092), Willoughby East	Clive Street (MR599), Castle Cove	
4.6m	599	Clive Street	Eastern Valley Way (MR599), East Roseville	Babbage Road (MR328), East Roseville	
4.6m	599	Boundary Street	Eastern Valley Way (MR599), East Roseville	Babbage Road (MR328), East Roseville	
4.6m	609	The Horsley Drive	Elizabeth Street (MR609), Wetherill Park	Wallgrove Road (MR515), Horsley Park	
4.6m	609	The Horsley Drive	Hume Highway (HW2), Lansdowne	Cumberland Highway (HW13), Smithfield	
4.6m	609	Victoria Street	Cumberland Highway (HW13), Smithfield	Hassall Street (MR646), Wetherill Park	
4.6m	616	Denison Street	Wentworth Avenue (MR344), Eastgardens	Beauchamp Road (MR616), Banksmeadow	
4.6m	616	Beauchamp Road	Denison Street (MR616), Banksmeadow	Botany Road (MR170), Banksmeadow	
4.6m	616	Bumborah Point Road	Botany Road (MR170), Port Botany	Simblist Road, Port Botany	

Туре	Road No.	Road Name	Starting Point	Finishing Point	Condition
4.6m	617	Foreshore Road	Botany Road (MR170), Banksmeadow	General Holmes Drive (MR194), Botany	
4.6m	620	Old Hume Highway	Remembrance Drive (MR620)	Camden Bypass (MR620), Camden	
4.6m	620	Camden Bypass	Old Hume Highway (MR620), Camden	Camden Bypass (MR620) (Narellan Road MR178)), Narellan	
4.6m	620	Camden Valley Way	The Northern Road (MR154), Narellan	Anderson Road, Smeaton Grange	
4.6m	629	Roper Road	Erskine Park Road (MR629), Minchinbury	Carlisle Avenue (MR629), Minchinbury	
4.6m	629	Carlisle Avenue	Roper Road (MR629), Minchinbury	Woodstock Avenue (MR629), Mount Druitt	
4.6m	629	Woodstock Avenue	Carlisle Avenue (MR629), Mount Druitt	Duke Street (MR537), Rooty Hill	
4.6m	629	Erskine Park Road	Mamre Road (MR536), Erskine Park	Roper Road (MR629), Minchinbury	
4.6m	632	Bradfield Highway	Western Distributor (MR165), Millers Point	Warringah Freeway (MR651), North Sydney	
4.6m	634	The River Road	South Western Motorway (M5), westbound on and eastbound off ramps, Revesby	Milperra Road (MR167), Revesby	
4.6m	635	Old Windsor Road	Hart Drive/ Cumberland Highway (HW13), Constitution Hill	Windsor Road (MR184), Kellyville	
4.6m	637	Church Street	Victoria Road (MR165), Parramatta	Albert Street (MR7273), Parramatta	
4.6m	640	Woodville Road	Hume Highway (HW2), Villawood	River Avenue (MR7102), Villawood	
4.6m	640	Woodville Road	River Avenue (MR7102), Villawood	Rawson Road (SR2096), Guildford	
4.6m	640	Woodville Road	Rawson Road (SR2096), Guildford	Parramatta Road (HW5), Granville	Limited access at Rail Underpass approx 200m south of Parramatta Road, Granville – Low Clearance 4.4m.
4.6m	642	Blacktown Road	Prospect Highway (MR644)	Main Street (MR642), Blacktown	
4.6m	642	Main Street	Blacktown Road (MR642), Blacktown	Sunnyholt Road (MR642), Blacktown	

Туре	Road No.	Road Name	Starting Point	Finishing Point	Condition
4.6m	642	Burns Road	Old Windsor Road (MR635), Stanhope Gardens	Memorial Avenue (MR642), Kellyville	
4.6m	642	Memorial Avenue	Burns Road (MR642), Kellyville	Windsor Road (MR184), Kellyville	
4.6m	642	Sunnyholt Road	Main Street (MR642), Blacktown	Old Windsor Road (MR635), Stanhope Gardens	
4.6m	643	Richmond Road	Knox Road (MR7153), Quakers Hill	Rooty Hill Road (MR537), Oakhurst	
4.6m	644	Wall Park Avenue	Blacktown Road (MR642), Blacktown	Prospect Highway (MR644), Seven Hills	
4.6m	644	Prospect Highway	Wall Park Avenue (MR644), Seven Hills	Abbot Road (MR644), Seven Hills	
4.6m	644	Abbot Road	Seven Hills Road (MR644), Seven Hills	Old Windsor Road (MR635), Seven Hills	
4.6m	644	Blacktown Road	Prospect Highway (MR644), Blacktown	Wall Park Avenue (MR644), Blacktown	
4.6m	644	Prospect Highway	Western Freeway (M4 Western Motorway), Prospect	Blacktown Road (MR644), Blacktown	
4.6m	646	Hassall Street	Victoria Street (MR609), Wetherill Park	Gipps Road (MR646), Smithfield	
4.6m	646	Gipps Road	Hassall Street (MR646), Smithfield	Greystanes Road (MR646), Greystanes	
4.6m	646	Greystanes Road	Gipps Road (MR646), Greystanes	Great Western Highway (HW5), Greystanes	
4.6m	649	Gipps Street	Broughton Street (RR7322), Concord	Patterson Street (MR649), Concord	
4.6m	649	Patterson Street	Gipps Street (MR649), Concord	Concord Road (MR668), Concord	
4.6m	650	The Crescent	Victoria Road (MR165), Pyrmont	City West Link Road, Leichhardt	
4.6m	650	City West Link Road	The Crescent, Rozelle	Dobroyd Parade, Leichhardt	
4.6m	650	Dobroyd Parade	City West Link Road (MR650), Dobroyd Point	Wattle Street, Haberfield	
4.6m	650	Wattle Street	Dobroyd Parade, Haberfield	Parramatta Road (HW5), Croydon	
4.6m	651	Gore Hill Freeway	Warringah Freeway (MR651), Naremburn	Pacific Highway (HW10), Lane Cove	
4.6m	651	Victoria Road	Bradfield Highway (MR632), Millers Point	Gore Hill Freeway (MR651), Naremburn	

Туре	Road No.	Road Name	Starting Point	Finishing Point	Condition
4.6m	654	Woodstock Avenue	Westlink Motorway (M7), Rooty Hill	Rooty Hill Road North (MR537), Rooty Hill	
4.6m	657	Moorebank Avenue	Church Road, Moorebank	South Western Motorway (M5), Moorebank	
4.6m	658	Joyce Drive	General Holmes Drive (MR194), Mascot	O'Riordan Street (MR658), Mascot	
4.6m	658	O'Riordan Street	Gardeners Road (MR183), Mascot	Botany Road (MR170), Alexandria	
4.6m	664	Gordon Street	New Canterbury Road (MR167)	Railway Terrace (MR664), Petersham	
4.6m	664	Railway Terrace	Gordon Street (MR664), Petersham	Old Canterbury Road (MR652), Lewisham	
4.6m	665	Stoney Creek Road	Forest Road (MR168), Bexley	Forest Road (MR168), Peakhurst	
4.6m	667	President Avenue	The Grand Parade (MR194), Brighton- Le-Sands	Princes Highway (HW1), Kogarah	
4.6m	668	Concord Road	Parramatta Road (HW5), North Strathfield	Patterson Street (MR649), North Strathfield	
4.6m	668	Sydney Street	Western Freeway (M4 Western Motorway), North Strathfield	Concord Road (MR200), North Strathfield	
4.6m	669	Port Hacking Road No.rth	The Kingsway Road (MR227), Miranda	Princes Highway (HW10), Sylvania	
4.6m	672	McMullen Street	Old Castle Hill Road, Castle Hill	Old Northern Road (MR160), Castle Hill	
4.6m	672	Pennant Street	Showground Road (MR157), Castle Hill	Old Castle Hill Road, Castle Hill	
4.6m	681	Hoxton Park Road	Hume Highway (HW2), Liverpool	Cowpasture Road (MR648), Hinchinbrook	
4.6m	683	Reservoir Road	Western Freeway (M4 Western Motorway), Prospect	Holbeche Road, Prospect	
4.6m	685	Groves Avenue	Windsor Road (MR184), Mulgrave	Railway Road No.rth, Mulgrave	
4.6m	691	Seven Hills Road	Abbot Road (MR635), Seven Hills	Old Windsor Road (MR635), Seven Hills	
4.6m	693	Lenore Drive	Templar Road, Erskine Park	Erskine Park Road (MR629), Erskine Park	
4.6m	6002	Hills Motorway (M2) including on and off ramps	Delhi Road (MR191), North Ryde	Westlink Motorway (M7)/Abbott Road (MR644), Seven Hills	

Туре	Road No.	Road Name	Starting Point	Finishing Point	Condition
4.6m	6003	Sydney Newcastle Freeway (M1 Pacific Motorway) including on and off ramps	Cumberland Highway (Pennant Hills Road) (HW13), Wahroonga	Hawkesbury River Bridge, northern abutment, Mooney Mooney	
4.6m	6004	Western Motorway (M4) including on and off ramps	Parramatta Road (HW5), Strathfield	Russell Street (HW5), Emu Plains	
4.6m	6005	East Motorway (M5) including on and off ramps	Marsh Street (MR168), Arncliffe	South Western Motorway (M5), Beverly Hills	
4.6m	6005	South Western Motorway (M5) including on and off ramps	East Motorway (M5), Beverly Hills	Hume Highway (HW2), Prestons	
4.6m	6009	Westlink Motorway (M7) including on and off ramps	Hills Motorway (M2), Baulkham Hills	South Western Motorway (M5), Prestons	
	1	I	Western Region		
Access	s to State roa	ds listed below:	1		
4.6m	5	Great Western Highway	Castlereagh Highway (HW18), Lithgow	Bathurst/Lithgow Council Boundary	
4.6m	5	Great Western Highway	Lithgow/Bathurst Council Boundary	Mitchell Highway (HW7), Bathurst	
4.6m	6	Mid Western Highway	Mitchell Highway (HW7), Bathurst	Newell Highway (HW17), Marsden	
4.6m	7	Mitchell Highway	Great Western Highway (HW5), Bathurst	Newell Highway (HW17), Dubbo	
4.6m	7	Mitchell Highway	Newell Highway (HW17), Dubbo	NSW/Qld Border, Barringun	
4.6m	8	Barrier Highway	Mitchell Highway (HW7), Nyngan	NSW/SA Border, west of Broken Hill	
4.6m	11	Oxley Highway	Newell Highway (HW17), Coonabarabran	Warrumbungle/ Gunnedah Council Boundary	
4.6m	11	Oxley Highway	Newell Highway (HW17), Gilgandra	Mitchell Highway (HW7), Nevertire	
4.6m	12	Gwydir Highway	Gwydir/Moree Plains Council Boundary	Newell Highway (HW17), Alice Street, Moree	
4.6m	12	Gwydir Highway	Newell Highway (HW17), Moree Bypass Moree	Castlereagh Highway (HW18), north of Walgett	
4.6m	17	Newell Highway	Bland/Weddin Council Boundary	Golden Highway (HW27), Dubbo	
4.6m	17	Newell Highway	Mid Western Highway (HW6), Marsden	NSW/Qld Border at Goondiwindi	
4.6m	18	Castlereagh Highway	Golden Highway (HW27), Dunedoo	Newell Highway (HW17), Gilgandra	

Туре	Road No.	Road Name	Starting Point	Finishing Point	Condition
4.6m	18	Castlereagh Highway	Great Western Highway (HW5), Marrangaroo	Golden Highway (HW27), Craboon	
4.6m	18	Castlereagh Highway	Oxley Highway (HW11), Gilgandra	NSW/Qld Border, Hebel Gate	
4.6m	21	Cobb Highway	Carrathool/Central Darling Council Boundary	Barrier Highway (HW80), near Wilcannia	
4.6m	22	Silver City Highway	Wentworth/ Unincorporated Area Council Boundary, Twin Wells	NSW/Qld Border, Warri Gate	
4.6m	27	Golden Highway	Upper Hunter Shire/ Warrumbungle Shire Council Boundary	Newell Highway (HW17), Dubbo	
4.6m	28	Carnarvon Highway	Gwydir Highway (HW12), Moree	NSW/Qld Border, Mungindi	
4.6m	29	Kamilaroi Highway	Newell Highway (HW17), Narrabri	Mitchell Highway (HW7), Bourke	
4.6m	54	Goulburn Crookwell Bathurst Road	Castlereagh Highway (HW18), Ilford	Great Western Highway (HW5), Kelso	
4.6m	56	Lachlan Valley Way	Boorowa/Cowra Council Boundary	Mid Western Highway (HW6), Cowra	
4.6m	56	Lachlan Valley Way	Mid Western Highway (HW6), west of Cowra	Newell Highway (HW17), Forbes	
4.6m	61	Escort Way	Mitchell Highway (HW7), Orange	The Escort Way (MR377), Boree	
4.6m	61	Henry Parkes Way	Newell Highway (HW17), Forbes Street, Parkes	Lachlan Valley Way (MR57), Condobolin	
4.6m	61	Henry Parkes Way	The Escort Way (MR377), Boree	Newell Highway (HW17), Bogan Street, Parkes	
4.6m	70	Coolabah-Brewarrina Road	Mitchell Highway (HW7), Coolabah	Kamilaroi Highway (HW29), Brewarrina	
4.6m	78	Olympic Highway	Young/Cowra Council Boundary	Mid Western Highway (HW6), Cowra	
4.6m	245	Blayney Millthorpe Road	Mid Western Highway (HW6), Blayney	Whileys Junction- Shadforth Road (MR559), east of Spring Hill	
4.6m	253	Bathurst Oberon Road	Ross Street (MR558), Oberon	Great Western Highway (HW5), near Bathurst	
4.6m	253	Jenolan Caves Road	Great Western Highway (HW5), Hartley	Lithgow/Oberon Council Boundary	

Туре	Road No.	Road Name	Starting Point	Finishing Point	Condition
4.6m	310	Cudal Cowra Road	Mid Western Highway (HW6), Cowra	Boree Condobolin Road (MR377), Cudal	
4.6m	334	Mendooran Coonabarabran Road	Castlereagh Highway (HW18), Mendooran	Newell Highway (HW17), Warkton south of Coonabarabran	
4.6m	359	Boree Molong Road	Orange Bogan Gate Road (MR61), east of Boree	Mitchell Highway (HW7), Molong	
4.6m	377	Boree Condobolin Road	Orange Bogan Gate Road (MR61), Boree	Cowra Forbes Road (MR56), Forbes	
4.6m	410	Kidman Way	Carrathool/Cobar Council Boundary, near Willanthry Bridge	Barrier Highway (HW8), Cobar	
4.6m	421	Cobar Bourke Road	Barrier Highway (HW8), Cobar	Mitchell Highway (HW7), Bourke	
4.6m	516	Bells Line of road	Lithgow/Blue Mountains Council Boundary	Great Western Highway (HW5), Lithgow	
4.6m	558	Duckmaloi Road	Jenolan Caves Road (MR253), south of Hampton	Lithgow/Oberon Council Boundary	
4.6m	559	Whileys Junction- Shadforth Road	Blayney Milthorpe Road (MR245), east of Spring Hill	Mitchell Highway (HW7), Shadforth	
4.6m	633	Mudgee-Wellington Road	Castlereagh Highway (HW18), Slashers Flat	Mitchell Highway (HW7), Wellington	
Access	s to State roa	ds listed below:	South West Region	n	
4.6m	2	Hume Highway including on and offloading ramps and their connecting bridges or underpasses	Upper Lachlan/ Yass Valley Council Boundary	NSW/Vic Border, Albury	
4.6m	4	Snowy Mountains	Snowy River/Tumut Council Boundary	Hume Highway (HW2), Mt Adrah	
4.6m	6	Mid Western Highway	Newell Highway (HW17), West Wyalong	Cobb Highway (HW21), Hay	
4.6m	14	Sturt Highway	Hume Highway (HW2), Tarcutta	Newell Highway (HW17) east, Narrandera	
4.6m	14	Sturt Highway	Newell Highway (HW17), Narrandera	NSW/Vic Border, Mildura	
4.6m	15	Barton Highway	NSW/ACT Border,	Hume Highway	

Туре	Road No.	Road Name	Starting Point	Finishing Point	Condition
4.6m	17	Newell Highway	NSW/Vic Border	Sturt Highway (HW14) west, Narrandera	
4.6m	17	Newell Highway	Sturt Highway (HW14) east, Narrandera	West Wyalong Bypass Road (MR639)	
4.6m	17	Newell Highway	West Wyalong Bypass Road(MR639)	Bland/Weddin Council Boundary	
4.6m	20	Riverina Highway	Newell Highway (HW17), Finley	Cobb Highway (HW21), Deniliquin	
4.6m	20	Riverina Highway	NSW/Vic Border at Bethanga Bridge	Newell Highway (HW17), Finley	
4.6m	21	Cobb Highway	NSW/Vic Border at Moama	Carrathool/Central Darling Council Boundary	
4.6m	22	Silver City Highway	Sturt Highway (HW14), Buronga	Silver City Highway (HW22), Curlwaa	
4.6m	22	Silver City Highway (leads to Calder Highway)	Silver City Highway (HW22), Curlwaa	Creek Road, Curlwaa (before Abbotsford Bridge over Murray River).	Limited access at Abbotsford Bridge over Murray River at Curlwaa – Low Clearance 4.0m.
4.6m	22	Silver City Highway	Creek Road, Curlwaa (after Abbotsford Bridge over Murray River).	Wentworth/ Unincorporated Area Council Boundary, Twin Wells	
4.6m	52	Sutton Road	Federal Highway (HW3), northbound offload ramp	NSW/ACT Border	
4.6m	56	Lachlan Valley Way	Hume Highway (HW2), west of Bowning	Boorowa/Cowra Council Boundary	
4.6m	57	Goldfields Way	Olympic Highway (MR78), south of Old Junee	Newell Highway (HW17), Wyalong	
4.6m	78	Olympic Highway	Dirnaseer Road, Cootamundra	Mackay Street (MR87), Cootamundra	Limited access at Rail Underpass approx 200m west of Salt Clay Road – Low Clearance 4.5m.
4.6m	78	Olympic Highway	Hume Highway (HW2)	Sturt Highway near Wagga Wagga	
4.6m	78	Olympic Highway	Mackay Street (MR87), Cootamundra	Young Shire/Cowra Council Boundary	
4.6m	78	Olympic Highway	Main Street, Junee	Queen Street, Junee	Limited access at Rail Underpass over Illabo Road – Low Clearance 4.5m.
4.6m	78	Olympic Highway	Queen Street, Junee	Dirnaseer Road, Cootamundra	

Туре	Road No.	Road Name	Starting Point	Finishing Point	Condition
4.6m	78	Olympic Highway	Sturt Highway, Wagga Wagga	Main Street, Junee	
4.6m	80	Irrigation Way	Newell Highway (HW17), Narrandera	Kidman Way (MR321), Griffith	
4.6m	80	Kidman Way	Irrigation Way (MR80), Griffith	Hillston-Mossgiel Road (MR80), Hillston	
4.6m	84	Burley Griffin Way	Hume Highway (HW2)	Newell Highway (HW17), Mirrool	
4.6m	84	Burley Griffin Way	Newell Highway (HW17), near Ardlethan	Irrigation Way (MR80), Yoogali (near Griffith)	
4.6m	85	Jingellic Road	NSW/Vic Border, Jingellic	Snowy Mountains Highway (HW4), near Gilmore	
4.6m	86	Federation Way	Federation Bridge over Murray River, northeast of Corowa	Riverina Highway (HW20), northeast of Corowa	
4.6m	279	Tumut Gundagai Road	Snowy Mountains Highway (HW4), Tumut	Hume Highway (HW2), Gundagai	
4.6m	284	Tumbarumba Little Billabong Road	Jingellic Gilmore Road (MR85), near Tumbarumba	Hume Highway (HW2), near Little Billabong	
4.6m	314	Honour Avenue (Corowa Mulwala Road)	Bow Street	Federation Drive (MR86 – Carlyle Road)	
4.6m	314	Melbourne Street	Mulwala Bridge Over Murray River at NSW/Victoria Border south of Mulwala	Corowa Tocumwal Road (MR550), north of Mulwala	
4.6m	314	Spring Drive (Corowa Mulwala Road)	Corowa Tocumwal Road (MR550), north of Mulwala	Adams Street, Corowa	
4.6m	321	Kidman Way	Newell Highway (HW17), near Jerilderie	Irrigation Way (MR80), Griffith	
4.6m	410	Kidman Way	Oxley Avenue, Hillston	Carrathool/Cobar Council Boundary, near Willanthry Bridge	
4.6m	639	West Wyalong Bypass Road (Compton Road)	Showground Road, West Wyalong	Newell Highway (HW17 – Neeld Street), West Wyalong	
4.6m	639	West Wyalong Bypass Road (Showground Road)	Newell Highway (HW17), West Wyalong	Compton Road, West Wyalong	
4.6m	694	Tooleybuc-Balranald Road	NSW/Vic Border, Tooleybuc	Sturt Highway (HW14), south of Balranald	

Type	Road No.	Road Name	Starting Point	Finishing Point	Condition
Access	to State roa	ds listed below:	Southern Region		
				D' ' D 1	
4.6m	1	Princes Highway	Bridge Road, Nowra	Riverview Road, North Narooma	
4.6m	1	Princes Highway	Illaroo Road, North Nowra	Bridge Road, Nowra	
4.6m	1	Princes Highway	Riverside Drive, Narooma	NSW/Vic Border, Timbillica	
4.6m	1	Princes Highway	Riverview Road, North Narooma	Riverside Drive, Narooma	Limited access at Wagonga Inlet Narooma truss bridge – Low Clearance 4.5m
4.6m	1	Princes Highway	Southern Freeway (M1 Princes Motorway), Bulli Tops	Five Islands Road, Unanderra	
4.6m	1	Princes Highway	Southern Freeway (M1 Princes Motorway), Yallah	Illaroo Road, North Nowra	
4.6m	2	Hume Highway including on and offloading ramps and their connecting bridges or underpasses	Nepean River, Menangle Park	Upper Lachlan/ Yass Valley Council Boundary	
4.6m	3	Federal Highway	Hume Highway (HW2), Goulburn	NSW/ACT Border	
4.6m	4	Snowy Mountains	Monaro Highway (HW19), Cooma	Snowy River/Tumut Council Boundary	
4.6m	4	Snowy Mountains Highway	Princes Highway (HW1), Bega	Monaro Highway (HW19), Steeple Flat	
4.6m	19	Monaro Highway	NSW/Vic Border	NSW/ACT Border	
4.6m	25	Illawarra Highway	Princes Highway (HW1) north of Albion Park Rail	Hume Highway (HW2) at Hoddles Cross Roads south of Moss Vale	Limited access at Moss Vale railway underpass – Low Clearance 4.6m
4.6m	51	Kings Highway	NSW/ACT Border	NSW/ACT Border, Queanbeyan	
4.6m	51	Kings Highway	Princes Highway (HW1), Batemans Bay	NSW/ACT Border (approx 8km south of Bungendore)	
4.6m	52	Lanyon Drive	NSW/ACT Border	Canberra Avenue (MR51), Queanbeyan	
4.6m	52	Yass Road	Bungendore Road (MR51), Queanbeyan	NSW/ACT Border	
4.6m	54	Goulburn Crookwell Bathurst Road	Deccan Street, Goulburn	Abercrombie River Bridge	
4.6m	79	Slone Street	Goulburn Doughboy Road (MR79)	Clinton Street (MR79)	
4.6m	79	Clinton Street	Slone Street (MR79)	Auburn Street (MR676)	

Туре	Road No.	Road Name	Starting Point	Finishing Point	Condition
4.6m	79	Goulburn Doughboy Road	Kings Highway (MR51), east of Bungendore	Auburn Street (MR676), Goulburn	
4.6m	95	Mount Ousley Road Picton Road	Princes Highway (HW1), North Wollongong	Hume Highway (HW2), near Wilton	
4.6m	177	Campbelltown Appin Road	Princes Highway (HW1), north of Bulli Pass	Campbelltown/ Wollondilly Council Boundary	
4.6m	185	Lawrence Hargrave Drive	Old Princes Highway (MR678), Helensburgh	Northbound Southern Freeway (6006) offload ramps	
4.6m	185	Lawrence Hargrave Drive	Princes Highway (HW1), Thirroul	Southbound Southern Freeway (6006) offload Ramps	
4.6m	260	Moss Vale Road	Illawarra Highway (HW25), Moss Vale	Hume Highway (HW2), Aylmerton	
4.6m	261	Bomaderry to Bowral Road	Princes Highway (HW1), Bomaderry	Moss Vale Road (MR260), Bowral	
4.6m	286	Kosciuszko Road	Snowy Mountains Highway (HW4), west of Cooma	The Barry Way (MR7626), Jindabyne	
4.6m	295	Flinders Street	Five Islands Road (MR295), Port Kembla	Old Port Road (MR295), Port Kembla	
4.6m	295	Old Port Road	Unnamed Road, Port Kembla	Darcy Road (MR295), Port Kembla	Limited access at Old Port Road railway underpass – Low Clearance 4.5m.
4.6m	295	Darcy Road	Flinders Street (MR295), Port Kembla	Five Islands Road (MR295), Kemblawarra	
4.6m	295	Five Islands Road	King Street (MR522), Kemblawarra	Princes Highway (HW1), Unanderra	
4.6m	295	Five Islands Road	Darcy Road (MR295), Kemblawarra	King Street (MR522), Kemblawarra	
4.6m	295	Old Port Road	Flinders Street (MR295), Port Kembla	Christy Drive, Port Kembla	Limited access at Old Port Road railway underpass – Low Clearance 4.5m.
4.6m	513	Mount Ousley Road	Picton Road (MR95), near Mt Ousley	Princes Highway (HW1), top of Bulli Pass	
4.6m	522	Shellharbour Road	Princes Highway (HW1), Shellharbour	Five Islands Road (MR295), Kemblawarra	
4.6m	581	Corrimal Road	Springhill Road (MR581), Wollongong	Bourke Street (MR581), North Wollongong	
4.6m	581	Bourke Street	Corrimal Road (MR581), North Wollongong	Flinders Street (HW1), North Wollongong	

Туре	Road No.	Road Name	Starting Point	Finishing Point	Condition
4.6m	581	Springhill Road	Five Islands Road (MR295), Cringila	Swan Street, Wollongong	
4.6m	602	Masters Road	Springhill Road (MR581), Mt St Thomas	Southern Freeway (M1 Pacific Motorway), Figtree	
4.6m	611	Lake Entrance Road	Princes Highway (HW1), Oak Flats	Shellharbour Road (MR522), Warilla	
4.6m	612	Picton Road	Hume Highway (HW2), Wilton	Remembrance Drive (MR620), Picton	
4.6m	626	Graham Avenue	University Avenue, Gwynneville	Northern Distributor (MR626), Gwynneville	
4.6m	626	Northern Distributor	Southern Freeway (M1 Princes Motorway), Gwynneville	Princes Highway (HW1), Gwynneville	
4.6m	671	Port Kembla Road	Corrimal Road (MR581), Coniston	Coal Terminal Road, Port Kembla	
4.6m	676	Cowper Street	Hume Street (MR676), Goulburn	Clinton Street (MR676), Goulburn	
4.6m	676	Clinton Street	Cowper Street (MR676), Goulburn	Auburn Street (MR676), Goulburn	
4.6m	676	Hume Street	Hume Highway (HW2), south of Goulburn	Cowper Street (MR676), Goulburn	
4.6m	676	Sydney Road	Union Street (MR256), Goulburn	Hume Highway (HW2), north of Goulburn	
4.6m	6006	Southern Freeway (M1 Princes Motorway)	Southern Freeway (M1 Princes Motorway) Southbound off ramp, Gwynneville	Northern Distributor (MR626) on ramp, Gwynneville	Southbound vehicles must not use shoulder under the bridge at University Avenue, Gwynneville – Low Clearance 4.6m.
4.6m	6006	Southern Freeway (M1 Princes Motorway) including on and off ramps	Northern Distributor (MR626) on ramp, Gwynneville	Princes Highway (HW1), Yallah	
4.6m	6006	Southern Freeway (M1 Princes Motorway) including on and off ramps	Picton Road (MR95), Mt Ousley	Southern Freeway (M1 Princes Motorway) Southbound off ramp, Gwynneville	
4.6m	6006	Southern Freeway (M1 Princes Motorway) including on and off ramps	Princes Highway (HW1), Waterfall	Princes Highway (HW1), Bulli Tops	
Access	s to State roa	ds listed below:	Hunter Region		
4.6m	9	Weakleys Drive	John Renshaw Drive, Beresfield	New England Highway (HW9), Beresfield	

Туре	Road No.	Road Name	Starting Point	Finishing Point	Condition
4.6m	9	New England Highway	Market Street, Muswellbrook	Upper Hunter/ Liverpool Plains Council Boundary	
4.6m	9	New England Highway	Pacific Highway (HW10), Hexham	Bell Street, Muswellbrook	
4.6m	10	Pacific Highway	Henry Parry Drive (MR673), Gosford East	Sydney Newcastle Freeway (M1 Pacific Motorway), Ourimbah	
4.6m	10	Pacific Highway	Industrial Drive (MR316), Mayfield West	Greater Taree/Port Macquarie Council Boundary	
4.6m	10	Pacific Highway	Wyong Road (MR335), Tuggerah	Hunter Street (MR464), Wickham	
4.6m	23	Newcastle Inner City Bypass	Pacific Highway (HW10), Bennetts Green	Charlestown Road (MR23), Kotara	
4.6m	23	Charlestown Road	Newcastle Inner City Bypass (MR23), Kotara	Lookout Road (MR23), New Lambton Heights	
4.6m	23	Lookout Road	Charlestown Road (MR23), New Lambton Heights	Croudace Street (MR23), New Lambton	
4.6m	23	Croudace Street	Lookout Road (MR23), New Lambton	Newcastle Road (MR82), Lambton	
4.6m	23	Newcastle Inner City Bypass	Newcastle Road (MR82), Jesmond	Sandgate Road (MR23), Shortland	
4.6m	23	Sandgate Road	Newcastle Inner City Bypass (MR23), Shortland	Wallsend Road (MR23), Sandgate	
4.6m	23	Wallsend Road	Sandgate Road (MR23), Sandgate	Pacific Highway (HW10), Sandgate	
4.6m	27	Golden Highway	New England Highway (HW9), Mt Thorley	Upper Hunter/ Warrumbungle Council Boundary	
4.6m	30	Central Coast Highway	Sydney Newcastle Freeway (M1 Pacific Motorway), Kariong Interchange	Dane Drive (HW30), Gosford	
4.6m	82	Parry Street	Stewart Avenue (Pacific Highway – HW10)	Donald Street (MR82), Newcastle West	
4.6m	82	Donald Street	Parry Street (MR82), Newcastle West	Griffiths Road (MR82), Hamilton	
4.6m	82	Griffiths Road	Donald Street (MR82), Hamilton	Newcastle Road (MR82), Lambton	
4.6m	82	Newcastle Road	Griffiths Road (MR82), Lambton	Thomas Street (MR82), Wallsend	

Туре	Road No.	Road Name	Starting Point	Finishing Point	Condition
4.6m	82	Newcastle Link Road	Thomas Street (MR82), Wallsend	Sydney Newcastle Freeway (M1 Pacific Motorway), Seahampton	
4.6m	82	Thomas Street	Newcastle Road (MR82), Wallsend	Newcastle Link Road (MR82), Wallsend	
4.6m	195	Main Road	Lang Street (MR195), Kurri Kurri	Cessnock Road (MR195), Gillieston Heights	
4.6m	195	Cessnock Road	Main Road (MR195), Gillieston Heights	New England Highway (HW9), Maitland	
4.6m	195	Lang Road	Victoria Street (MR588), Kurri Kurri	Main Road (MR195), Kurri Kurri	
4.6m	209	Muswellbrook to Denman Road	New England Highway (HW9), Muswellbrook	Golden Highway (HW27), Denman	
4.6m	217	Mandalong Road	Sydney Newcastle Freeway (M1 Pacific Motorway), Morisset Interchange	Freemans Drive, Morisset	
4.6m	220	Inglewood Drive	Sydney Newcastle Freeway (M1 Pacific Motorway), Freemans Interchange	Toronto to Branxton Road (MR220), Freemans Waterhole	
4.6m	220	Toronto to Branxton Road	Inglewood Drive, Freemans Waterhole	Lake Road (MR220), Mount Vincent	
4.6m	220	Lake Road	Toronto to Branxton Road, Mount Vincent	Allandale Street (MR220), Kearsley	
4.6m	220	Allandale Street	Lake Road, Kearsley	Caledonia Street (MR220), Kearsley	
4.6m	220	Caledonia Street	Allandale Street, Kearsley	Cessnock Road (MR220), Aberdare	
4.6m	220	Cessnock Road	Caledonia Street, Aberdare	Colliery Street (MR220), Aberdare	
4.6m	220	Colliery Street	Cessnock Road, Aberdare	Aberdare Road (MR220), Aberdare	
4.6m	220	Aberdare Road	Colliery Street, Aberdare	Vincent Street (MR220), Cessnock	
4.6m	220	Vincent Street	Aberdare Road, Cessnock	Wollombi Road (MR220), Cessnock	
4.6m	220	Wollombi Road	Vincent Street, Cessnock	Allandale Road (MR220), Cessnock	
4.6m	220	Allandale Road	Wollombi Road, Cessnock	Wine Country Drive (MR220), Cessnock	
4.6m	220	Wine Country Drive	Allandale Road, Cessnock	Bridge Street (MR220), Branxton	
4.6m	220	Bridge Street	Wine Country Drive, Branxton	Drinian Street (MR220), Branxton	

Туре	Road No.	Road Name	Starting Point	Finishing Point	Condition
4.6m	220	Clift Street	Drinian Street, Branxton	New England Highway (HW9), Branxton	
4.6m	220	Drinian Street	Bridge Street, Branxton	Clift Street (MR220), Branxton	
4.6m	316	Stewart Avenue	Stewart Avenue (Pacific Highway – HW10), Newcastle West	Hannell Street (MR316), Wickham	
4.6m	316	Hannell Street	Stewart Avenue (MR316), Wickham	Industrial Drive (MR316), Tighes Hill	
4.6m	316	Industrial Drive	Hannell Street (MR316), Tighes Hill	Pacific Highway (HW10), Mayfield West	
4.6m	326	Northcott Drive	Pacific Highway (HW10), Adamstown Heights	Bridges Road (MR326), New Lambton	
4.6m	326	Bridges Road	Northcott Drive (MR326), New Lambton	Turton Road (MR326), New Lambton	
4.6m	326	Turton Road	Bridges Road (MR326), New Lambton	Griffiths Road (MR82), Broadmeadow	
4.6m	335	Wyong Road	Sydney Newcastle Freeway (M1 Pacific Motorway), Tuggerah Interchange	Enterprise Drive (RR7758), Berkley Vale	
4.6m	349	Manns Road	Central Coast Highway (HW30), West Gosford	Pacific Highway (HW10), Narara	
4.6m	509	Sparks Road	Sydney-Newcastle Freeway (6003), Warnervale Interchange	Burnet Road, Halloran	
4.6m	527	Main Road	Macquarie Road (MR527), Cardiff	George Booth Drive (MR527), Edgeworth	
4.6m	527	George Booth Drive	Main Road (MR527), Edgeworth	John Renshaw Drive (MR527), Buchanan	
4.6m	527	Macquarie Road	Myall Road, Cardiff	Main Road (MR527), Cardiff	
4.6m	588	Victoria Street	Tarro Street (MR588), Kurri Kurri	Mitchell Avenue (MR588), Kurri Kurri	
4.6m	588	Mitchell Avenue	Victoria Street (MR588), Kurri Kurri	Northcote Street (MR588), Kurri Kurri	
4.6m	588	Northcote Street	Mitchell Avenue (MR588), Kurri Kurri	Cessnock Road (MR588), Weston	
4.6m	588	Cessnock Road	Northcote Street (MR588), Weston	Maitland Road (MR588), Abermain	
4.6m	588	John Renshaw Drive	New England Highway (HW9), Beresfield	Mulbring Street (MR588), Stanford Merthyr	

Туре	Road No.	Road Name	Starting Point	Finishing Point	Condition
4.6m	588	Mulbring Street	John Renshaw Drive (MR588), Stanford Merthyr	Tarro Street (MR588), Stanford Merthyr	
4.6m	588	Maitland Road,	Cessnock Road (MR588), Abermain	Vincent Street (MR220), Cessnock	
4.6m	588	Tarro Street	Mulbring Street (MR588), Stanford Merthyr	Victoria Street (MR588), Kurri Kurri	
4.6m	674	Charlestown Road	Pacific Highway (HW10), Windale	Hillsborough Road (MR674), Charlestown	
4.6m	675	Motorway Connection	Sydney Newcastle Freeway (M1 Pacific Motorway), Wallarah Creek Interchange	Pacific Highway (HW10), Doyalson	
4.6m	692	Failford Road	Pacific Highway (HW10), Failford	The Lakes Way (MR692), Failford	
4.6m	692	The Lakes Way	Failford Road (MR692), Failford	Tuncurry Road (MR692), Tuncurry	
4.6m	692	Manning Street	Tuncurry Road (MR692), Tuncurry	Lakes Street (MR692), Tuncurry	
4.6m	692	Tuncurry Road	The Lakes Way (MR692), Tuncurry	Manning Street (MR692), Tuncurry	
4.6m	6003	Sydney Newcastle Freeway (M1 Pacific Motorway) including on and off ramps	Hawkesbury River Bridge, northern abutment	John Renshaw Drive (MR588), Beresfield	
			Northern Region		
		ds listed below:		1	
4.6m	9	New England Highway	Upper Hunter/ Liverpool Plains Council Boundary	NSW/Qld Border, Tenterfield	
4.6m	10	Pacific Highway	Greater Taree/Port Macquarie Council Boundary	NSW/Qld Border, Tweed Heads	
4.6m	11	Oxley Highway	Hastings River Drive (MR600), Port Macquarie	New England Highway (HW9), north of Bendemeer	
4.6m	11	Oxley Highway	New England Highway (HW9), Tamworth	Warrumbungle/ Gunnedah Council Boundary	
4.6m	12	Gwydir Highway	Campbell Street (North), Inverell	Gwydir/Moree Plains Council Boundary	
4.6m	12	Gwydir Highway	Pacific Highway (HW10), Grafton	Henderson Street/ Campbell Street (South), Inverell	
4.6m	16	Bruxner Highway	Pacific Highway (HW10), west of Ballina	New England Highway (HW9), Tenterfield	
4.6m	29	Kamilaroi Highway	Gunnedah/Narrabri Council Boundary	Newell Highway (HW17) east of Gunnedah	

Туре	Road No.	Road Name	Starting Point	Finishing Point	Condition
4.6m	29	Kamilaroi Highway	New England Highway (HW9) north of Willow Tree	Gunnedah/Narrabri Council Boundary	
4.6m	63	Tamworth Yetman	Oxley Highway (HW11), Tamworth	Gwydir Highway (HW12), west of Warialda	
4.6m	65	Lismore Bangalow Road	Bruxner Highway (HW16), Lismore	Eltham Road 11km from Lismore	
4.6m	76	Waterfall Way	Pacific Highway (HW10), Raleigh	New England Highway (HW9), Armidale	
4.6m	83	Bent Street (Summerland Way)	Gwydir Highway (HW12), South Grafton	Villiers Street, Grafton	
4.6m	83	Dobie Street (Summerland Way)	Prince Street (MR83), Grafton	Turf Street, Grafton	
4.6m	83	Summerland Way	Dobie Street (MR83), Grafton	NSW/Qld Boarder	
		• •	ncil (for State roads refe	r to South West Region)	
	-	and Local roads listed b		I	
4.6m	688	North Street	Mate Street (MR688)	Young Street (MR688)	
4.6m	688	Thurgoona Drive	Catherine Crescent	Hume Highway southbound off ramp	
4.6m	688	Thurgoona Drive	Hume Highway southbound off ramp	Elizabeth Mitchell Drive	
4.6m	41002	Wagga Road	Hume Freeway (HW2)	Mate Street (MR41002)	
4.6m	41002	Mate Street	Wagga Road (MR41002)	North Street (MR41002)	
4.6m	41002	Wodonga Place	Hume Street (MR41002)	NSW/Vic Border	
4.6m	41002	Young Street	North Street (MR41002)	Borella Road (HW20)	
4.6m		Abercorn Street	Kiewa Street	Townsend Street	
4.6m		Annette Crescent	Catherine Crescent	End of road	
4.6m		Ariel Drive	Bennu Circuit	End of road	
4.6m		Atkins Street	Hume Street	End of road	
4.6m		Batten Street	Boronia Street	End of road	
4.6m		Bennu Circuit	Riverina Highway (HW20)	End of road	
4.6m		Boronia Street	Union Road	Nowra Street	
4.6m		Catherine Crescent	Wagga Road	Thurgoona Drive	
4.6m		Ceres Drive	Terry Court	Racecourse Road	
4.6m		Conrad Place	Dallinger Road	End of road	
4.6m		Dallinger Road	Fallon Street	Dallinger Road/ Union Road	

Туре	Road No.	Road Name	Starting Point	Finishing Point	Condition
4.6m		Dallinger Road	Racecourse Road	End of road	
4.6m		David Street	Hume Street (HW20)	Hovell Street	
4.6m		Drome Street	Borella Road (HW20)	North Street	
4.6m		Eames Street	North Street	Approx 250m east of North Street	
4.6m		East Street	Atkins Street	Schubach Street	
4.6m		Ebden Street	Townsend Street	Wodonga Place (MR688)	
4.6m		Elizabeth Mitchell Drive	Riverina Highway (HW20)	Thurgoona Drive	
4.6m		Fallon Street	Mate Street	Elizabeth Mitchell Drive	
4.6m		Garland Avenue	Fallon Street	End of road	
4.6m		Gerogery Road	Wagga Road	Hub Road	
4.6m		Hoffman Road	Elizabeth Mitchell Drive	End of road	
4.6m		Hope Court	Jelbart Road	End of road	
4.6m		Hovell Street	David Street	470 to 482 Hovell Street	
4.6m		Hub Road	Gerogery Road	End of road, approx 1.7km east of Gerogery Road	
4.6m		Hudson Crescent	Dallinger Road	Reiff Street	
4.6m		Jelbart Road	North Street	Fallon Street	
4.6m		Kaitlers Road	Wagga Road	BTR Factory (approx 340m from Wagga Road)	
4.6m		Kiewa Street	Atkins Street	Abercorn Street	
4.6m		Knight Road	Fallon Street	Wytarra Drive	
4.6m		Leslie Drive	Fallon Street	Wytarra Drive	
4.6m		Macauley Street	Nurigong Street	Panmure Street	
4.6m		Merkel Street	Ceres Drive	Fallon Street	
4.6m		Metry Street	Fallon Street	End of road	
4.6m		North Street	Jelbart Road	Mate Street (MR688)	
4.6m		North Street	Jelbart Road	Drome Street	
4.6m		Nowra Street	Union Road	998 Nowra Street	
4.6m		Nurigong Street	Townsend Street	555 Nurigong Street	
4.6m		Panmure Street	Macauley Street	Olive Street	
4.6m		Phoenix Place	Riverina Highway (HW20)	Ariel Drive	
4.6m		R W Henry Drive	Wagga Road	End of road	
4.6m		Railway Place	Smollett Street	Atkins Street	
4.6m		Ramsden Drive	Fallon Street	Wytarra Drive	

Type	Road No.	Road Name	Starting Point	Finishing Point	Condition
4.6m		Reiff Street	Catherine Crescent	End of road	
4.6m		Smollett Street	Young Street (HW20)	Railway Place	
4.6m		Terry Court	Hoffman Road	End of road	
4.6m		Thurgoona Drive	Wagga Road	Travel Stop Way	
4.6m		Titanium Court	Jelbart Road	End of road	
4.6m		Townsend Street	Abercorn Street	231 Townsend Street	
4.6m		Townsend Street	Ebden Street	Nurigong Street	
4.6m		Townsend Street	Nurigong Street	End of road	
4.6m		Travel Stop Way	Thurgoona Drive (MR688)	End of road	
4.6m		Union Road	Mate Street	Racecourse Road	
4.6m		Wilson Street	Young Street	End of road east of Young Street	
		-		oads refer to Northern Reg	gion)
	-	and Local roads listed b			
4.6m	124	Armidale Bundarra Road	Waterfall Way (MR76)	Armidale/Uralla Council Boundary	
4.6m	7708	Erskine Street	Marsh Street (MR7708)	Old Glen Innes Road (MR7708)	
4.6m	7708	Glen Innes Road	Erskine Street (MR7708)	New England Highway (HW9)	
4.6m	7708	Marsh Street	Barney Street (MR76)	Erskine Street (MR7708)	
4.6m		Allingham Street	Barney Street	Beardy Street	
4.6m		Apple Tree Hill Drive	Cookes Road	Rockvale Road	
4.6m		Barney Street	Dangar Street (MR76)	Niagara Street	
4.6m		Beardy Street	Allingham Street	Gas Depot 70m	
4.6m		Boorolong Road	Handel Street	Town limit	
4.6m		Canambe Street	Grafton Road (Waterfall Way – MR76)	Long Swamp Road	
4.6m		Castledoyle Road	Waterfall Way (MR76)	East Castledoyle Road	
4.6m		Clarks Road	Madgwick Road	End of road	
4.6m		Cluny Road	Madgwick Drive	Link Road	
4.6m		Cookes Road	Erskine Street	Apple Tree Hill Drive	
4.6m		Dangarsleigh Road	Kentucky Street	Gostwyck Road	
4.6m		Depot Road	Long Swamp Road	End of road (approx 400m)	
4.6m		Douglas Street	Speare Avenue	Barney Street (MR76)	
4.6m		Drew Street	McLennan Street	Approx 300m west of McLennan Street	
4.6m		Erskine Street	Marsh Street (MR7708)	Cookes Road	

Туре	Road No.	Road Name	Starting Point	Finishing Point	Condition
4.6m		Erskine Street	Niagara Road	Cookes Road (MR7708)	
4.6m		Galloway Street	Perrott Street	Kentucky Street (MR76)	
4.6m		Golf Links Road	Bundarra Road (MR124)	Armidale Saleyards	
4.6m		Handel Street	Queen Elizabeth Drive	Old Inverell Road	
4.6m		Kellys Plain Road	Perrott Street	Gentles Road	
4.6m		Kentucky Street	Long Swamp Road	Dangar Street (MR76)	
4.6m		Link Road	Cluny Road	New England Highway (HW9)	
4.6m		Long Swamp Road	Canambe Street	Roseneath Lane	
4.6m		Madgwick Drive	Cluny Road	Clarks Road	
4.6m		Mann Street	Castledoyle Road	Canambe Street	
4.6m		Mann Street	Miller Street	Mott Street	
4.6m		Martin Street	Queen Elizabeth Drive	New England Highway (HW9)	
4.6m		McLennon Street	Niagara Road	Miller Street	
4.6m		Miller Street	McLennan Street	Bundarra Road (MR124)	
4.6m		Moore Park Road	Bundarra Road (MR124)	Uralla Road Waterfall Way (MR76)	
4.6m		Mott Street	Bundarra Road (MR124)	200m north of Mann Street	
4.6m		Myrtle Drive	Seaton Street	West Myrtle Drive (end of road)	
4.6m		Niagara Road	Madgwick Drive	Barney Street (MR76)	
4.6m		Old Inverell Road	Handel Street	Shambrook Avenue	
4.6m		Perrott Street	Galloway Street	Kellys Plain Road	
4.6m		Queen Elizabeth Drive	Niagara Road	Handel Street	
4.6m		Rockvale Road	Marsh Street (MR7708)	Armidale-Dumaresq Council Boundary (approx 3km north of Guyra Ebor Road (MR135)	
4.6m		Seaton Road	Myrtle Drive	End of road (approx 200m)	
4.6m		Seaton Street	Long Swamp Road	Myrtle Drive	
4.6m		Shambrook Avenue	Old Inverell Road	Drew Street	
4.6m		Speare Avenue	Taylor Street	Douglas Street	
4.6m		Taylor Street	Kentucky Street	Speare Avenue	

#### **21 December 2012**

Туре	Road No.	Road Name	Starting Point	Finishing Point	Condition
*1	1			s refer to Sydney Region)	
Access	to Regional	and Local roads listed b			
4.6m	2040	Milton Street	Trevenar Street	Georges River Drive (MR549)	
		Auburn City C	ouncil (for State roads re	fer to Sydney Region)	
	to roads wit				
		and Homebush Bay Are and Local roads listed b			
4.6m	2057	East Street	Railway Street	Weeroona Road	
4.6m	2057	Railway Street	Arthur Street	East Street	
4.6m	2037	Wellington Road	Clyde Street	Park Road (MR7102)	
4.011	2090	wennigton Koad	(MR7101)	Falk Koau (WIK/102)	
4.6m	2100	Arthur Street	Railway Street	Centenary Drive (MR200)	
4.6m	7102	Park Road	Carlingford Street	Commercial Drive	
4.6m	7102	Park Road	Wellington Road (MR2096)	Princes Road	
4.6m	7105	Amy Street	Joseph Street (MR190)	Park Road (MR7102)	
4.6m	7105	Weeroona Road	Joseph Street (MR190)	East Street	
4.6m		Australia Avenue	Kevin Coombs Avenue	Sydney Showground Gate 13	
4.6m		Chisholm Road	Wellington Road (MR2096)	Princes Road West	
4.6m		Commercial Drive	Park Road (MR7102)	Princes Road East	
4.6m		John Street	Parramatta Road (HW5)	Hastings Street	
4.6m		Kevin Coombs Avenue	Pondage Link	Austral Avenue	
4.6m		Pondage Link	Hill Road	Edwin Flack Avenue	
4.6m		Princes Road	Park Road	Commercial Drive	
		Ballina Shire Co	ouncil (for State roads ret	fer to Northern Region)	
Access	to Regional	and Local roads listed b	pelow:		
4.6m	146	Teven Road	Tintenbar Road	Bruxner Highway (HW16)	
4.6m	545	Ballina Road	Coast Road (MR545)	Ballina/Byron Council Boundary	
4.6m	545	Coast Road	Angels Beach Drive	Ballina Road (MR545)	
4.6m	555	Wardell Road	Wardell-Goonellabah Road	Pacific Highway (HW10), Wardell	
4.6m	7734	Teven Road	Tintenbar Road	Tuckombil Road	
4.6m	7734	Tintenbar Teven Road	Pacific Highway (HW10)	Eltham Road	
		1	1		

Туре	Road No.	Road Name	Starting Point	Finishing Point	Condition
4.6m	9E+06	River Street	Kerr Street Intersection	Teven Road Interchange West	
4.6m		Angels Beach Drive	Bangalow Road	Coast Road	
4.6m		Back Channel Road	Carlisle Street	5.8km south of Carlisle Street	
4.6m		Bagotville Road	Wardell Road (MR555)	Ballina/Council Boundary	
4.6m		Barnes Lane	Pimlico-Riverbank Road	Whytes Lane East	
4.6m		Burns Point Ferry Road	Pacific Highway (HW10)	Burns Point Ferry Road Richmond River	
4.6m		Carneys Lane	River Drive	Sneesbys Lane	
4.6m		Carrs Lane	River Drive	End of maintenance limit 2.1km east of River Drive	
4.6m		Church Lane	Empire Vale Road	End of maintenance limit 1.3km east of River Drive	
4.6m		Coolgardie Road	Pacific Highway (HW10)	Pimlico Road	
4.6m		Danns Lane	River Drive	End of maintenance limit 0.98km east of River Drive	
4.6m		Eltham Road	Lismore/Ballina Council Boundary	Teven Road	
4.6m		Emigrant Point Road	Hermans Lane	2.1km east of Hermans Lane	
4.6m		Empire Vale Road	River Drive	End of maintenance limit 3.6km east of River Drive	
4.6m		Floods Lane	River Drive	End of maintenance limit 0.7km east of River Drive	
4.6m		Hermans Lane	Pimlico Road	Pimlico-Riverbank Road	
4.6m		Keith Hall Lane	River Drive	End of maintenance limit 2.6km east of River Drive	
4.6m		Kerr Street	Tamarind Drive	River Street	
4.6m		Koellner Road	Pacific Highway (HW10)	250m west of Pacific Highway (HW10)	
4.6m		Lumleys Lane	Wardell Road (MR555) northern end	Wardell Road (MR555) southern end	
4.6m		McAndrews Lane	Pacific Highway (HW10)	250m west of Pacific Highway (HW10)	
4.6m		Meaneys Lane	Pacific Highway (HW10)	End of maintenance limit 2km east of Pacific Highway	

Туре	Road No.	Road Name	Starting Point	Finishing Point	Condition
4.6m		Moylans Lane	River Drive	Reedy Creek Road	
4.6m		Newrybar Swamp Road	Ross Lane (MR7735)	8km north of Ross Lane (MR7735)	
4.6m		North Teven Road	Teven Road (MR7734)	Tintenbar Road	
4.6m		Old Bagotville Road	Bagotville Road	Back Channel Road	
4.6m		Owens Lane	Pacific Highway (HW10)	2km east of Pacific Highway	
4.6m		Patches Beach Road	Sneesbys Lane	2km east of Sneesbys Lane	
4.6m		Perrys Lane	Pimlico-Riverbank Road	Hermans Lane	
4.6m		Pimlico Riverbank Road	Pimlico Road	Perrys Lane	
4.6m		Pimlico Road	Pacific Highway (HW10)	Wilson Street, Wardell	
4.6m		Purdies Lane	River Drive	End maintenance limit 1.1km east of River Drive	
4.6m		Reedy Creek Road	Empire Vale Road	Moylans Lane	
4.6m		River Drive	Pacific Highway (HW10)	Burns Point Ferry Richmond River	
4.6m		River Drive	Pacific Highway (HW10)	South Ballina Beach Road	
4.6m		Sneesbys Lane	3.2km east of River Drive	River Drive	
4.6m		South Ballina Beach Road	River Drive	1.8km east of River Drive	
4.6m		South Ballina Beach Road	River Drive	Mosquito Creek 3.3km east of River Drive	
4.6m		Stokers Lane	Teven Road (MR146)	1.4km west of Teven Road	
4.6m		Tamarind Drive	Cumbalum Interchange (HW10)	Kerr Street	
4.6m		Teven Road	Tuckombil Road	Ballina Road (Bruxner Highway – HW16), Alstonville	
4.6m		Thurgates Lane	Wardell Road (MR555)	1.8km south of Wardell Road	
4.6m		Tintenbar Road	Teven Road (MR7734)	Pacific Highway (HW10)	
4.6m		Uralba Road	Wardell Road	Bruxner Highway (HW16)	
4.6m		Walshs Lane	Pacific Highway (HW10)	1.6km east of Pacific Highway (HW10)	
4.6m		Wardell Road	Daley Street	Wardell-Goonellabah Road	

Туре	Road No.	Road Name	Starting Point	Finishing Point	Condition
4.6m		Wellers Road	Teven Road (MR146)	1.6km west of Teven Road	
4.6m		Westbridge Lane	Bruxner Highway (HW16)	1.2km north of Bruxner Highway (HW16)	
4.6m		Whytes Lane	Pacific Highway (HW10)	Pimlico Road	
4.6m		Whytes Lane East	Pimlico Road	Perrys Lane	

**Balranald Shire Council** (for State roads refer to South West Region) Access to all Regional and Local roads within the Balranald Shire Council area.

Bankstown City Council (for State roads refer to Sydney Region)

Access to all Regional and Local roads within:

- (1) Revesby Industrial Area
- (2) Chullora Industrial Area
- (3) Villawood Industrial Area

Access to Regional and Local roads listed below:

4.6m	7122	Gibson Avenue	Gow Street	76 Gibson Avenue	
4.6m		Woorang Road	Milperra Road (MR167)	End of road	

Bathurst Regional Council (for State roads refer to Western Region)

Access to all Regional and Local roads in the Bathurst Regional Council area, except for:

- (1) Rocket Street Limited access at Rocket Street railway underpass Low Clearance 4.5m.
- (2) Russell Street Limited access at Russell Street railway underpass Low Clearance 4.0m.

Access	to Regiona	Bega Valley Shire and Local roads listed b		refer to Southern Region)	
4.6m	91	South Pambula- Bombala Road	Princes Highway (HW1)	Bega/Bombala Council Boundary	
4.6m	272	Bega-Tathra Road	Howard Avenue	Sapphire Coast Drive (MR7621)	
4.6m	272	Carp Street	Princes Highway (HW1)	East Street	
4.6m	272	East Street	Carp Street	Tathra Road	
4.6m	272	Tathra Road	East Street	Howard Avenue	
4.6m	275	Bega-Candelo Road	Princes Highway (HW1)	William Street	
4.6m	275	Eden Street	William Street	Sharpe Street	
4.6m	275	Sharpe Street	Eden Street	Tantawangalo Mountain Road	
4.6m	275	Tantawangalo Mountain Road	Sharpe Street, Myrtle Mountain Road	Willowdene Farm	
4.6m	275	William Street	Bega-Candelo Road	Eden Street	
4.6m	320	Cobargo-Bermagui Road	Princes Highway (HW1)	Bermagui – Tilba Road (MR272)	
4.6m	7623	Candelo-Wolumla Road	Princes Highway (HW1)	William Street	

Туре	Road No.	Road Name	Starting Point	Finishing Point	Condition
4.6m	7623	Mogilla Road	Sharpe Street	Snowy Mountains Highway (HW4)	
4.6m	7623	Sharpe Street	Eden Street	Mogilla Road	
4.6m	7623	William Street	Candelo-Wolumla Road	Eden Street	
4.6m		Adams Street	Snowy Mountains Highway (HW4)	Yankees Gap Road	
4.6m		Angledale Road	Hergenhans Lane	Ottonville Road	
4.6m		Boundary Road	Princes Highway (HW1)	East Street, Bega	
4.6m		Buckajo Road	Princes Highway (HW1)	Buckajo Road	
4.6m		Buckajo Road	West Street	Roberts Dairy	
4.6m		Glen Oaks Road	Jews Creek Road	Pearce's Dairy	
4.6m		Greendale Road	Princes Highway (HW1)	Pearces Road	
4.6m		Hergenhans Lane	Princes Highway (HW1)	Angledale Road	
4.6m		Jews Creek Road	Greendale Road	Glen Oaks Road	
4.6m		Kerrisons Lane	Princes Highway (HW1)	Bega Saleyards	
4.6m		Myrtle Mountain Road	Mount Darragh Road (MR91)	Tantawangalo Mountain Road (MR275)	
4.6m		Reedy Swamp Road	Tarraganda Lane	Daisybank Dairy	
4.6m		Stevensons Lane	Princes Highway (HW1)	Platt's Dairy	
4.6m		Tarraganda Lane/ Dr George Mountain Road	East Street (MR272)	Rosslynne Orchards Dairy	
4.6m		Towridgee Lane	Candelo-Wolumla Road (MR7623)	Myrtle Mountain Road	
4.6m		Upper Brogo Road	Verona Road	Shiptons Dairy	
4.6m		Upper Cobargo Road	Princes Highway (HW1)	Snowy Mountains Highway (HW4)	
4.6m		Verona Road	Princes Highway (HW1)	Upper Brogo Road	
4.6m		Wandella Road	Princes Highway (HW1)	Motbey Ferguson Road	
4.6m		West Kameruka Road	Bega-Candelo Road (MR275)	Snowy Mountains Highway (HW4)	
4.6m		Wyndham Lane	Bega-Candelo Road (MR275)	Candelo-Wolumla Road (MR7623)	
4.6m		Yankees Gap Road	Adams Street	Pollacks Flat Road	
4.6m		Yowrie Road	Wandella Road	Glenlivet Farm	

Туре	Road No.	Road Name	Starting Point	Finishing Point	Condition
		-		refer to Northern Region)	
Access	s to no Regio		in the Bellingen Shire Co		<u></u>
Access	s to all Regio			efer to South West Region) ouncil area west of the Ne	
	•	and Local roads listed	-		······································
4.6m	226	Barooga Cobram Bridge	NSW/Vic Border	Corowa Tocumwal Road (MR550)	
4.6m	331	Daysdale Road	Corowa/Berrigan Council Boundary	Oaklands Road (MR356)	
4.6m	356	Oaklands Road	Riverina Highway (HW20)	Daysdale Jerilderie Road (MR323)	
4.6m	363	Barooga Berrigan Road	Corowa Tocumwal Road (MR550)	Riverina Highway (HW20)	
4.6m		Burma Road	McCullochs Road	Hutsons Road	
4.6m		Cobram Road	Racecourse Road	Barooga Berrigan Road (MR363)	
4.6m		Coldwells Road	Berrigan Road (MR363)	Back Barooga Road	
4.6m		Corcoran Street	Drummond Street	Berrigan Jerilderie Road (MR564)	
4.6m		Drummond Street	Riverina Highway (HW20)	Corcoran Street	
4.6m		Golfcourse Road	Mulwala Tocumwal Road (MR550)	Barooga Cobram Road (MR226)	
4.6m		Hennessy Street	Hutsons Road	Mulwala Tocumwal Road (MR550)	
4.6m		Howe Street	Riverina Highway (HW20)	Plumptons Road	
4.6m		Huestons Road	Plumptons Road	Lawlors Road	
4.6m		Hutsons Road	Burma Road	Hennessy Street	
4.6m		Kennedys Road	Berrigan Barooga Road (MR363)	Womboin Road	
4.6m		McCullochs Road	Racecourse Road	Thorburns Road	
4.6m		Melrose Lane	Woolshed Road	Berrigan Barooga Road (MR363)	
4.6m		Murray Street	Mulwala Tocumwal Road (MR550)	Racecourse Road	
4.6m		Plumptons Road	Tongs Street	Woolshed Road	
4.6m		Quicks Road	Mulwala Tocumwal Road (MR550)	End of road	
4.6m		Racecourse Road	Newell Highway (HW17)	The Rocks Road	
4.6m		Racecourse Road	Riverina Highway (HW20)	Cobram Road	
4.6m		The Rocks Road	Woolshed Road	Adcocks Road	

Туре	Road No.	Road Name	Starting Point	Finishing Point	Condition
4.6m		Tongs Street	Newell Highway (HW17)	Howe Street	
4.6m		Victoria Park Road	Berrigan Jerilderie Road (MR564)	1.2km east of Shands Road	
4.6m		Woolshed Road	Riverina Highway (HW20)	Tocumwal Mulwala Road (MR550)	

Blacktown City Council (for State roads refer to Sydney Region)

Access to all Regional and Local roads within:

- (1) Arndell Park and Huntingwood Industrial Areas
- (2) Minchinbury Industrial Area
- (3) Seven Hills Industrial Estate
- (4) Pemulwuy Industrial Area
- (5) North Blacktown, Kings Park Industrial Area
- (6) Rooty Hill Industrial Area

Access to Regional and Local roads listed below:

4.6m	7153	Brabham Drive	Great Western Highway (HW5)	Ferrers Road	
4.6m	7153	Eastern Road	Rooty Hill Road (MR537)	Knox Road (MR7153)	
4.6m	7153	Knox Road	Eastern Road	Richmond Road (MR643)	
4.6m	7159	Power Street	Rooty Hill Road No.rth (MR537)	Knox Road (MR7153)	
4.6m		Ferrers Road	Brabham Drive	Eastern Creek Raceway South Gate	

Bland Shire Council (for State roads refer to South West Region)

Access to all Regional and Local roads within the Bland Shire Council area west of the Newell Highway (HW17).

Access to Regional and Local roads listed below:

Blayney Shire Council (for State roads refer to Western Region)

Access to all Regional and Local roads within the Blayney Shire Council area, except for:

- (1) Forest Reefs Road Limited access at railway underpass Low Clearance 3.7m.
- (2) Newbridge Road from Blayney to Moorilda Limited access at viaduct Low Clearance 3.9m.

# Blue Mountains City Council (for State roads refer to Sydney Region)

Access to Regional and Local roads listed below:

4.6m		Singles Ridge Road	Hawkesbury Road (MR570)	Newport Road					
<b>Bogan Shire Council</b> (for State roads refer to Western Region) Access to all Regional and Local roads within the Bogan Shire Council area.									
Access	Bombala Council (for State roads refer to Southern Region) Access to Regional and Local roads listed below:								
4.6m	91	Mount Darragh Road	Bega Valley/Bombala Council Boundary	Monaro Highway (HW19), Bombala					
4.6m	93	Delegate Road	Monaro Highway (HW19)	NSW/Vic Border					
4.6m	394	Ando Road	Monaro Highway (HW19), Ando	Bombala/Comma Monaro Council Boundary					

Туре	Road No.	Road Name	Starting Point	Finishing Point	Condition
4.6m	563	Black Lake Road	Mount Darragh Road (MR91), Cathcart	Monaro Highway (HW19), Bombala	
4.6m		Sandy Lane	Wedmore Road	Delegate Road (MR93)	
4.6m		Wedmore Road	Monaro Highway (HW19)	Sandy Lane	
		Boorowa Coun	cil (for State roads refer t	to South West Region)	·
Access	to Regional	and Local roads listed b	elow:		
4.6m	241	Gunning Boorowa Young Temora Road	Lachlan Valley Way	Boorowa/Lachlan Council Boundary	
4.6m	241	Gunning Boorowa Young Temora Road	Lachlan Valley Way	Young/Boorowa Council Boundary	
		Botany Bay Co	ouncil (for State roads ref	fer to Sydney Region)	
Access	to Regional	and Local roads listed b	elow:		
4.6m	7044	Stephen Road	Botany Road (MR170)	Swinbourne Street	
4.6m		Exell Street	Botany Road (MR170)	McPherson Street	
4.6m		Greenfield Street	Exell Street	Hill Street	
4.6m		Hale Street	Botany Road (MR170)	Commonwealth Wool Stores	
4.6m		Hill Street	Botany Road (MR170)	McPherson Street	
4.6m		McPherson Street	Hill Street	End of road	
4.6m		Port Feeder Road	McPherson Street	End of road	
4.6m		Swinbourne Street	Stephan Road (RR7044)	End of road east of Stephan Road	
		Bourke Shire C	ouncil (for State roads re	fer to Western Region)	1
Access	to all Regio	nal and Local roads with	in the Bourke Shire Cou	ncil area.	
		Brewarrina Shire	Council (for State roads	refer to Western Region	)
Access	to all Regio	nal and Local roads with	in the Brewarrina Shire	Council area.	
		•	Council (for State roads		
Access	to all Regio	nal and Local roads with	in Broken Hill City Cou	ncil area.	
			incil (for State roads refe		
Access	to no Regio		n the Burwood Council a		
Access	to Regional	Byron Shire Co and Local roads listed b	uncil (for State roads refe elow:	er to Northern Region)	
4.6m	463	Argyle Street	Mullumbimby Road (MR463)	Burringbar Street	Route only for sugar cane cartage. Note: Operators are to contact Byron Shire Council at least 10 business days prior to use and meet council requirements.

Туре	Road No.	Road Name	Starting Point	Finishing Point	Condition
4.6m	545	Broken Head Road	Midgen Flat Road	Byron/Ballina Council Boundary	Route only for sugar cane cartage. Note: Operators are to contact Byron Shire Council at least 10 business days prior to use and meet council requirements.
4.6m	689	Gulgan Road	Pacific Highway (HW10), Brunswick Heads interchange	Pacific Highway (HW10), Tyagarah interchange	Route only for sugar cane cartage. Note: Operators are to contact Byron Shire Council at least 10 business days prior to use and meet council requirements.
4.6m		Brunswick Street	Wilfred Street	The Pocket Road	Route only for sugar cane cartage. Note: Operators are to contact Byron Shire Council at least 10 business days prior to use and meet council requirements.
4.6m		Burringbar Street	Argyle Street (MR463)	Dalley Street	Route only for sugar cane cartage. Note: Operators are to contact Byron Shire Council at least 10 business days prior to use and meet council requirements.
4.6m		Coolamon Scenic Drive	Jubilee Avenue	Myocum Road	Route only for sugar cane cartage. Note: Operators are to contact Byron Shire Council at least 10 business days prior to use and meet council requirements.
4.6m		Coopers Lane	Main Arm Road	750m south of Main Arm Road	Route only for sugar cane cartage. Note: Operators are to contact Byron Shire Council at least 10 business days prior to use and meet council requirements.
4.6m		Dalley Street	Tincogan Street	Jubilee Avenue	Route only for sugar cane cartage. Note: Operators are to contact Byron Shire Council at least 10 business days prior to use and meet council requirements.

Туре	Road No.	Road Name	Starting Point	Finishing Point	Condition
4.6m		Jubilee Avenue	Dalley Street	Coolamon Scenic Drive	Route only for sugar cane cartage. Note: Operators are to contact Byron Shire Council at least 10 business days prior to use and meet council requirements.
4.6m		Kennedys Lane	Myocum Road	Pacific Highway (HW10)	Route only for sugar cane cartage. Note: Operators are to contact Byron Shire Council at least 10 business days prior to use and meet council requirements.
4.6m		Main Arm Road	Murwillumbah Road	The Pocket Road	Route only for sugar cane cartage. Note: Operators are to contact Byron Shire Council at least 10 business days prior to use and meet council requirements.
4.6m		McAuleys Lane	Myocum Road	900m North east of Myocum Road	Route only for sugar cane cartage. Note: Operators are to contact Byron Shire Council at least 10 business days prior to use and meet council requirements.
4.6m		Middle Pocket Road	The Pocket Road	Chinamans Hill Road	Route only for sugar cane cartage. Note: Operators are to contact Byron Shire Council at least 10 business days prior to use and meet council requirements.
4.6m		Midgen Flat Road	Broken Head Road	1.5km west of Broken Head Road to the Cane Pad	Route only for sugar cane cartage. Note: Operators are to contact Byron Shire Council at least 10 business days prior to use and meet council requirements.
4.6m		Mullumbimby Road	Gulgan Road (MR689)	Argyle Street	Route only for sugar cane cartage. Note: Operators are to contact Byron Shire Council at least 10 business days prior to use and meet council requirements.

Туре	Road No.	Road Name	Starting Point	Finishing Point	Condition
4.6m		Murwillumbah Road	Tincogan Street	Main Arm Road	Route only for sugar cane cartage. Note: Operators are to contact Byron Shire Council at least 10 business days prior to use and meet council requirements.
4.6m		Myocum Road	Coolamon Scenic Drive	Pacific Highway (HW10), Ewingsdale Interchange	Route only for sugar cane cartage. Note: Operators are to contact Byron Shire Council at least 10 business days prior to use and meet council requirements.
4.6m		Queen Street	Argyle Street (MR463)	Northern end	Route only for sugar cane cartage. Note: Operators are to contact Byron Shire Council at least 10 business days prior to use and meet council requirements.
4.6m		The Pocket Road	Brunswick Street	Walkers Lane	Route only for sugar cane cartage. Note: Operators are to contact Byron Shire Council at least 10 business days prior to use and meet council requirements.
4.6m		Tincogan Street	Dalley Street	Murwillumbah Road	Route only for sugar cane cartage. Note: Operators are to contact Byron Shire Council at least 10 business days prior to use and meet council requirements.
4.6m		Tyagarah Road	Myocum Road	Pacific Highway (HW10)	Route only for sugar cane cartage. Note: Operators are to contact Byron Shire Council at least 10 business days prior to use and meet council requirements.
4.6m		Wilfred Street	Pacific Highway (HW10)	Brunswick Street	Route only for sugar cane cartage. Note: Operators are to contact Byron Shire Council at least 10 business days prior to use and meet council requirements.

5154			OFFICIAL NOTIC	ES	21 December 201
Туре	Road No.	Road Name	Starting Point	Finishing Point	Condition
4.6m		Willows Road	Middle Pocket Road	Southern end	Route only for sugar cane cartage. Note: Operators are to contact Byron Shire Council at least 10 business days prior to use and meet council requirements.
			<b>incil</b> (for State roads refe	•	
Access	s to all Regio		hin the Cabonne Council Incil (for State roads refe		
(1)	Smeaton G and Camde	onal and Local roads with	hin: bounded by Narellan Roa		Avenue, Anderson Road
4.6m	178	Argyle Street	McArthur Street	Edward Street	
4.6m	178	Camden Valley Way	The Northern Road (MR154)	McArthur Street	
4.6m		Edward Street	Argyle Street (MR178)	Camden Saleyards	
(1) (2)	Minto Indu Railway, B Ingleburn Ir	onal and Local roads with astrial Area, bounded by ow Bowing Crescent. adustrial Estate. I and Local roads listed I	Campbelltown, Leumeal	n, Airds, Rose Payten, Pe	mbroke, Ben Lomond,
4.6m	7191	Blaxland Road	Narellan Road (MR178)	Campbelltown Road (MR177)	
4.6m	7193	Queen Street	Campbelltown Road (MR177)	Chamberlain Street	
4.6m	7477	Brooks Road	Hume Highway (HW2)	Williamson Road (MR7197)	
4.6m		Mill Road	Blaxland Road	Paul Wakeling Holden	
4.6m		Williamson Road	Campbelltown Road (MR177)	Stennett Road	
			v Council (for State roads	s refer to Sydney Region)	)
	-	onal and Local roads with			
		and Homebush Bay Are and Local roads listed l			
4.6m		Broughton Street	Gipps Street (MR649)	Ian Parade	

4.6m	Broughton Street	Gipps Street (MR649)	Ian Parade	
4.6m	Frederick Street	Ian Parade	Mortlake Street	
4.6m	Gale Street	Tennyson Road	23 Tennyson Road	
4.6m	Ian Parade	Broughton Street	Frederick Street	
4.6m	Mortlake Street	Frederick Street	Gale Street	
4.6m	Tennyson Road	Gale Street	23 Tennyson Road	

#### **21 December 2012**

Туре	Road No.	Road Name	Starting Point	Finishing Point	Condition
			Council (for State roads	refer to Sydney Region)	
Access	to Regional	and Local roads listed b	elow:	1	
4.6m	2040	Jeffrey Street	King Street (MR2040)	Georges River Drive (MR549)	
4.6m	2040	King Street	Trevenar Street	Jeffrey Street (MR2040)	
		Carrathool Shire C	<b>Council</b> (for State roads re	efer to South West Region	ı)
Access	s to all Regio	onal and Local roads with	nin the Carrathool Shire C	Council area.	
Access	to all Regio		re Council (for State roa nin the Central Darling Sl	•	on)
	0		Council (for State roads r		
Access	s to no Regio	onal or Local roads withi	n the Cessnock City Cour	ncil area.	
Access	s to Regional	Clarence Valley ( and Local roads listed b	C <b>ouncil</b> (for State roads r	efer to Northern Region)	
4.6m	74	Grafton Armidale Road	Gwydir Highway (HW12)	Waterfall Way (MR76)	
4.6m		Dobie Street	Princes Street (MR83)	Villiers Street	
4.6m		Mill Road	Watts Lane	Harwood Sugar Mill Weighbridge entrance approx 260m from Watts Lane	
4.6m		Villiers Street	Dobie Street	Fitzroy Street (MR83)	
4.6m		Watts Lane	Pacific Island (HW10)	Mill Road	
		Cobar Shire Co	ouncil (for State roads ret	fer to Western Region)	
Access	s to all Regio	onal and Local roads with	nin the Cobar Shire Coun	cil area.	
Access	s to no Regio	-	v <b>Council</b> (for State roads n the Coffs Harbour City	-	n)
Access	s to all Regio	•	ouncil (for State roads ref	•	
			ouncil (for State roads re		)
Access	to all Regio		in the Coolamon Shire C	-	
Access	to Regional	and Local roads listed b	pelow:		
4.6m	240	Wagga Wagga- Ardlethan Road	Newell Highway (HW17), Ardlethan	Coolamon/Wagga Wagga Council Boundary near Boundary Road	
4.6m	243	Canola Way (Gundagai Grong Grong Road)	Coolamon/Junee Council Boundary	Coolamon/ Narrandera Council Boundary	
4.6m	543	The Rock Coolamon Road	Wagga Wagga Ardlethan Road (MR240)	Coolamon/Wagga Wagga Council Boundary near Boundary Road	

Туре	Road No.	Road Name	Starting Point	Finishing Point	Condition		
		Cooma-Monaro Shir	e Council (for State road	ls refer to Southern Regio	on)		
Access to Regional and Local roads listed below:							
4.6m	394	Ando Road	Bombala/Cooma Monaro Council Boundary	Cooma Monaro/ Snowy River Council Boundary			
4.6m	7624	Polo Flat Road	Saleyards Road	Monaro Highway (HW19)			
4.6m	7625	Numeralla Road	Monaro Highway (HW19), Cooma	Countegany Road, Numeralla			
4.6m		Airstrip Road	Polo Flat Road	End of road			
4.6m		Carlaminda Road	Polo Flat Road (RR7624)	123 Carlaminda Road			
4.6m		Church Road	Monaro Highway (HW19)	Maffra Road			
4.6m		Clarke Street	Monaro Highway (HW19)	Old Bega Road			
4.6m		Dangelong Road	Tom Groggin Road	Property 'Dangelong' approx 7.5kms			
4.6m		Geebung Street	Polo Flat Road	End of road			
4.6m		Jerangle Road	Monaro Highway (HW19), Bredbo	Cooma/Palerang Council Boundary			
4.6m		Kybeyan Road	Old Bega Road	Tuross Road			
4.6m		Maffra Road	Church Road	Cooma Monaro/ Snowy River Council Boundary			
4.6m		Old Bega Road	Clarke Street	Kybean Road			
4.6m		Saleyards Road	Polo Flat Road	Monaro Highway (HW19)			
4.6m		Springs Road	Monaro Highway (HW19)	End of road			
4.6m		Tom Groggin Road	Monaro Highway (HW19)	Dangelong Road			
		Coonamble Shire	Council (for State roads	refer to Western Region)			
Access	to all Regio	onal and Local roads with	in the Coonamble Shire	Council area.			
				refer to South West Regio	on)		
Access	to Regional	and Local roads listed b	elow:	1			
4.6m	87	Muttama Road	Hume Highway (HW2)	Old Hume Highway, Coolac			
4.6m	87	Gundagai Road/ Muttama Road	Muttama Road (MR87), Coolac	Olympic Highway (MR78), Cootamundra			
4.6m	235	Cootamundra Road	Olympic Highway (MR78)	Burley Griffin Way (MR84)			
4.6m	235	Temora Road	Parker Street	Olympic Highway (MR78)			
4.6m		Adams Street	Murray Street	Parker Street			
		I	1	i			

Type	Road No.	Road Name	Starting Point	Finishing Point	Condition
4.6m		Dirnaseer Road	Suttons Lane	Olympic Highway (MR78)	
4.6m		Murray Street	Wallendoon Street	Adams Street	
4.6m		Old Cootamundra Road	Cootamundra Stockingbal Road (MR235)	Suttons Lane	
4.6m		Parker Street	Wallendoon Street	Olympic Highway (MR78)	
4.6m		Suttons Lane	Old Cootamundra Road	Dirnaseer Road	
4.6m		Wallendoon Street	Olympic Highway (MR78)	Murray Street	
				Fer to South West Region	)
Access	to Regional	and Local roads listed b	elow:	T	1
Туре	Road No.	Road Name	Starting Point	Finishing Point	Condition
4.6m	131	Federation Way	Riverina Highway (HW20)	Albury Urana Road (MR125)	
4.6m	197	Merino Vale Drive	Riverina Highway (HW20)	NSW/Vic Border	
4.6m	197	Murray River Howlong Road	Riverina Highway (HW20)	Bridge Over Murray River, Howlong	
4.6m	550	Corowa Tocumwal Road	Melbourne Street (MR314)	Newell Highway (HW17), Tocumwal	
4.6m		Balldale Coreen Road	Federation Way (MR131)	Mahonga Lane	
4.6m		Balldale Walbundrie Road	Brocklesby Balldale Road	Corowa/Greater Hume Council Boundary	
4.6m		Barooga Road	Corowa Tocumwal Road (MR550)	Romney Street	
4.6m		Bayly Street	Hume Street	Melbourne Street (MR314)	
4.6m		Boat Rock Road	Bull Plain Road	Corowa/Berrigan Council Boundary	
4.6m		Bow Street	Federation Avenue (MR314)	Whitehead Street	
4.6m		Brocklesby Balldale Road	Balldale Walbundrie Road	Corowa/Greater Hume Council Boundary	
4.6m		Bull Plain Road	Mulwala Corowa Road (MR314)	Emu Park Road	
4.6m		Drews Lane	Howlong Goombargana Road	Howlong Kywong Road (MR370)	
4.6m		Dunmore Street	Melbourne Street (MR314)	Hume Street	
4.6m		Edward Street	Mulwala Corowa Road (MR314)	Bridge Street	
4.6m		Emu Park Road	Bull Plain Road	Wandong Road	

Туре	Road No.	Road Name	Starting Point	Finishing Point	Condition
4.6m		Freyers Road	Mulwala Corowa Road (MR314)	Settlers Road	
4.6m		Hopefield Road	Riverina Highway (HW20)	Corowa/Greater Hume Council Boundary	
4.6m		Hopefield Siding Road	Riverina Highway (HW20)	Hopefield Road	
4.6m		Howlong Goombargana Road	Riverina Highway (HW20)	Drews Lane	
4.6m		Hudsons Road	Redlands Road	2.8km north of Redlands Road	
4.6m		Hume Street	Bayly Street	Dunmore Street	
4.6m		Hume Street	Riverina Highway (HW20 – Hawkins Street)	Victoria Street	
4.6m		John Street	Steel Street	Mary Street	
4.6m		Mahonga Lane	Hopefield Road	Hill Top Road	
4.6m		Mary Street	Federation Avenue (MR314)	John Street	
4.6m		McCurdies Lane	Bull Plain Road	Savernake Road	
4.6m		Narrow Plains Road	Federation Way (MR131)	Corowa/Berrigan Council Boundary	
4.6m		North Street	Savernake Road	Romney Street	
4.6m		Norwonga Road	Narrow Plains Road	Corowa/Urana Council Boundary	
4.6m		Oak Lodge Road	Emu Park Road	Narrow Plains Road	
4.6m		Oil Tree Lagoon Road	Hopefield Road	Balldale Walbundrie Road	
4.6m		Parliament Street	Queen Street	Edward Street	
4.6m		Queen Street	Mulwala Corowa Road (MR314)	Parliament Road	
4.6m		Redlands Road	Whitehead Road, Corowa	Riverina Highway (HW20)	
4.6m		Rennie Road	Redlands Road	Bull Plain Road	
4.6m		Savernake Road	Corowa Tocumwal Road (MR550)	Riverina Highway (HW20)	
4.6m		Savernake Road	Corowa Tocumwal Road (MR550)	North Street	
4.6m		Savernake Road	Melbourne Street (MR314)	North Street	
4.6m		Sloane Siding Road	Warmatta Road	Savernake Road	
4.6m		Victoria Street	Murray River Howlong Road (MR197)	Hume Street	
4.6m		Wandong Road	Riverina Highway (HW20)	Emu Park Road	

There a	Dog J M-	Dogd Marrie	Stantin - D-int	Finishin - Daine	Condition
Туре	Road No.	Road Name	Starting Point	Finishing Point	Condition
	Bulkhead R	onal and Local roads with	ouncil (for State roads ref nin the Cowra Shire Coun Way to Fishburn Street -	cil area, except for:	ad Road railway
Access	to all Regio	-	ncil (for State roads refer	•	
(1) (2)	Albion Hill Railway La Rail Under	onal and Local roads with s Road – Limited access ne from approx 3.5km w pass – Low Clearance 4.0 oad from Minore Road to	uncil (for State roads ref ain the Dubbo City Counc at Deep Creek Road Rail rest of Wongarbon, Low F Om. o Mitchell Highway – Lin	cil area, except for: Underpass – Low Cleara Rail Underpass – Limited	access at Railway Lane
			Council (for State roads re	efer to Hunter Region)	
Access 4.6m	to Regional	and Local roads listed b Dowling Street	elow: Mary Street, Dungog	Stroud Hill Road, Dungog	
4.6m	101	Dungog Road	Tocal Road (MR7778), north of Paterson	Mary Street, Dungog	
4.6m	101	Mary Street	Dungog Road, Dungog	Dowling Street, Dungog	
4.6m	101	Stroud Hill Road	Dowling Street, Dungog	The Bucketts Way (MR90), north of Stroud	
4.6m	7764	Bingleburra Road	Park Street, East Gresford	Sugarloaf Road, west of Dungog	
4.6m	7764	Hooke Street	Wangat Road, Dungog	Dowling Road (MR101), Dungog	
4.6m	7764	Park Street	Bingleburra Road, East Gresford	Durham Road	
4.6m	7764	Sugarloaf Road	Bingleburra Road, west of Dungog	Wangat Road, Dungog	
4.6m	7764	Wangat Road	Sugarloaf Road, Dungog	Hooke Street, Dungog	
	. 4.5. oll D.s. ol		<b>Council</b> (for State roads	•	)
Access	s to all Regio		in the Eurobodalla Shire		
	-	onal and Local roads with ark Industrial Area.		ier to Syuncy Region)	
Access	to Regional	and Local roads listed b	elow:		
4.6m	2105	The Horsley Drive	Cumberland Highway (HW13), Smithfield	Elizabeth Street (MR609), Wetherill Park	
4.6m	7102	River Avenue	The Horsley Drive (MR609)	Woodville Road (MR640)	
4.6m	7232	Fairfield Street	Woodville Road (MR640)	The Horsley Drive (MR609)	

Туре	Road No.	Road Name	Starting Point	Finishing Point	Condition
4.6m		Chadderton Street	Hume Highway (HW2)	Compass Transport, Rear 17 Longfield Street	
4.6m		Day Street	Hollywood Drive	51 Day Street	
4.6m		Hollywood Drive	Liverpool Road (HW2)	Day Street	
4.6m		Malta Street	Woodville Road	End of road	
4.6m		Mandarin Street	Fairfield Street (MR7232)	Tangerine Street	
4.6m		Seville Street	Woodville Road (MR640)	102 Seville Street	
4.6m		Tangerine Street	Mandarin Street	Woodville Road (MR640)	
			ouncil (for State roads re		
	-	onal and Local roads with		•	
(1)	James Stree	et – Limited access at Tay	-		
Acces	s to all Regio	•	C <b>ouncil</b> (for State roads ) in the Gilgandra Shire C	refer to Western Region) ouncil area west of the Ne	ewell Highway (HW17)
		and Local roads listed b		ouncil area west of the rw	ewen mgnway (mw m).
4.6m		Mendooran Coonamble Road	Mendooran Belar Creek Road	Newell Highway (HW17)	
			(MR334), Mendooran		
Acces	s to Regional	Glen Innes Severn and Local roads listed b		refer to Northern Region	)
4.6m	136	Irby Street	Wellington Vale Road	Moore Street,	
4.0111	150	nby Sueer	weinington vale Road	Emmaville	
4.6m	136	Moore Street	Glen Innes Road	Irby Street, Emmaville	
4.6m	136	Wellington Vale Road	New England Highway (HW9)	Irby Street, Emmaville	
4.6m	7706	Emmaville Road	Gwydir Highway (HW12)	Moore Street, Emmaville	
4.6m		Bald Nob Road	New England Highway (HW9)	Gwydir Highway (HW12)	
4.6m		Bradleys Lane	Lang Street	Rear of Saleyards	
4.6m 4.6m		Bradleys Lane Derby Street	Lang Street Ferguson Street	Rear of Saleyards Meade Street	
		-	-	-	
4.6m		Derby Street	Ferguson Street	Meade Street	
4.6m 4.6m		Derby Street Derby Street	Ferguson Street Martin Street	Meade Street Wullamulla Street Gwydir Highway	
4.6m 4.6m 4.6m		Derby Street Derby Street Dumaresq Street	Ferguson Street Martin Street Lang Street	Meade Street Wullamulla Street Gwydir Highway (HW12) Glen Innes Severn/ Inverell Council	
4.6m 4.6m 4.6m		Derby Street Derby Street Dumaresq Street Gordons Road	Ferguson Street Martin Street Lang Street Strathbogie Road	Meade Street Wullamulla Street Gwydir Highway (HW12) Glen Innes Severn/ Inverell Council Boundary Gwydir Highway	

Туре	Road No.	Road Name	Starting Point	Finishing Point	Condition
4.6m		Grey Street	Ferguson Street (HW12)	Meade Street	
4.6m		Inverell Street	Strathbogie Road	Moore Street	
4.6m		Kings Plains Road	Polhill Road	Glen Innes Severn/ Inverell Council Boundary (6.5km)	
4.6m		Lambeth Street	Lang Street	Gwydir Highway (HW12)	
4.6m		Lang Street	Dumaresq Street	Bradleys Lane	
4.6m		Lang Street	New England (HW9)	Lambeth Street	
4.6m		Macquarie Street	Lang Street	Short Street	
4.6m		Martin Street	Derby Street	Strathbogie Road	
4.6m		Meade Street	Grey Street	Church Street (HW9)	
4.6m		Moore Street	Inverell Street	Glen Innes Road	
4.6m		Mount Mitchell Road	New England Highway (HW9)	Glen Innes Severn/ Guyra Council Boundary	
4.6m		Oliver Street	New England Highway (HW9)	Buddee Street	
4.6m		Pinkett Road	Red Range Road	Glen Innes Severn/ Guyra Council Boundary	
4.6m		Polhill Road	Wellingrove Road	Kings Plain Road	
4.6m		Rangers Valley Road	New England Highway (HW9)	Rangers Valley Feedlot (1414 Rangers Valley Road)	
4.6m		Rangers Valley Road	Rangers Valley Feedlot (approx 14kms west of New England Highway (HW9)	Emmaville Road	
4.6m		Red Range Road	Buddee Street	Victoria Street, Red Range	
4.6m		Strathbogie Road	Martin Street, Glen Innes	Inverell Street, Emmaville	
4.6m		Wellingrove Road	Strathbogie Road	Polhill Road	
4.6m		Wullamulla Street	Derby Street	Coronation Avenue	
Access	to Regional	Gloucester Shire and Local roads listed b	<b>Council</b> (for State roads elow:	refer to Hunter Region)	
4.6m	90	Bucketts Way	Great Lakes/ Gloucester Council Boundary	Greater Taree/ Gloucester Council Boundary	
4.6m	7719	Thunderbolts Way	The Bucketts Way (MR90)	Gloucester/Walcha Council Boundary	

Туре	Road No.	Road Name	Starting Point	Finishing Point	Condition
		•	Council (for State roads r	refer to Hunter Region)	
Access	to Regional	and Local roads listed	delow:		
4.6m	7757	Pacific Highway	Racecourse Road (7757), Gosford	Henry Parry Drive (MR673), Gosford East	
4.6m	7757	Racecourse Road	Central Coast Highway (HW30), West Gosford	Pacific Highway (7757), Gosford	
4.6m		Kangoo Road	Central Coast Highway (HW30), Kariong	Coles Myer Logistics Centre	
				ls refer to Southern Region)	
Access	to Regional	and Local roads listed	below:		
4.6m	268	Bungendore Tarago Road	Goulburn Doughboy Road (MR79)	Kings Highway (MR51)	
4.6m		Clinton Street	Cowper Street (MR676)	Deccan Street	
4.6m		Cowrang Place	Lillkar Road	End of road	
4.6m		Deccan Place	Clinton Street	Goulburn Crookwell Road (MR54)	
4.6m		Ducks Lane	Hume Street (MR676)	Carr Street	
4.6m		Finlay Road	Hume Street (MR676)	Slone Street	
4.6m		Finlay Road	Hume Street (MR676)	Robinson Street	
4.6m		Garroorigang Road	Sloane Street	Mazamet Road	
4.6m		Grafton Street	Reynolds Street	Slone Street	
4.6m		Lillkar Road	Ducks Lane	End of road	
4.6m		Lockyer Street	Sowerby Street	End of road (approx 450m)	
4.6m		Mazamet Road	Hume Highway (HW2)	End of road	
4.6m		Reynolds Street	Union Street	Grafton Street	
4.6m		Robinson Street	Lansdowne Street	Finlay Road	
4.6m		Slone Street	Goulburn Doughboy Road	Garroorigang Road	
4.6m		Slone Street	Grafton Street	Clinton Street (MR676)	
4.6m		Sowerby Street	Hume Street (MR676)	Lockyer Street	
4.6m		Union Street	Sydney Road (MR676)	Reynolds Street	

Type	Road No.	Road Name	Starting Point	Finishing Point	Condition
		Great Lakes C	ouncil (for State roads re	efer to Hunter Region)	
Access	s to Regional	and Local roads listed b	elow:		
4.6m	90	Bucketts Way	Great Lakes/Port Stephens Council Boundary near Limeburners Creek Road	Great Lakes/ Gloucester Council Boundary	
4.6m		Grey Gum Road	The Lakes Way (MR692), Tuncurry	Dee Crescent	
				refer to South West Regi	on)
Access	s to Regional	and Local roads listed b	elow:	1	1
4.6m	125	Albury-Urana Road	Wagga Road Albury	Vardy Street Urana	
4.6m	282	Wymah Road	Bowna Road	River Road	
4.6m	331	Jingellic Berrigan Road	Jingellic Road (MR85), Jingellic	Lowesdale Urana Road (MR131)	
4.6m	547	Walla Walla Jindera Road	Albury Urana Road (MR125)	Culcairn Walbundrie Road (MR331)	
4.6m		Bath Street	Millswood Road	Bond Street	
4.6m		Bowna Road	Hume Highway (HW2), approx 1km south of Sweetwater Road	Hume Highway (HW2)	
4.6m		Glenellen Road	Gerogery Road	Jindera Walla Park Road (MR547)	
4.6m		Henty Cookardinia Road	Olympic Highway (MR78)	Henty Machinery Field Days Site approx 6.3km from Highway	
4.6m		Hopefield Road	Corowa/Greater Hume Council Boundary	Jingellic Berrigan Road	
4.6m		Millswood Road	Holbrook Wagga Wagga Road (MR211)	Bath Street	
4.6m		River Road	Wymah Road (MR282)	Jingellic Gilmore Road (MR85)	
		Greater Taree Cit	y Council (for State road	ls refer to Hunter Region)	)
Access	s to Regional	and Local roads listed b	elow:		
4.6m	90	Bucketts Way	Gloucester Road (MR192)	Greater Taree/ Gloucester Council Boundary	
4.6m	192	Commerce Street.	Wingham Road, Taree	Victoria Street (Manning River Drive – RR7776)	
4.6m	192	Gloucester Road	The Bucketts Way, Burrells Creek	Moon Street, Wingham	
4.6m	192	Isabella Street	Moon Street, Wingham	Wynter Street, Wingham	
4.6m	192	Moon Street	Gloucester Road, Wingham	Isabella Street, Wingham	

Туре	Road No.	Road Name	Starting Point	Finishing Point	Condition
4.6m	192	The Bucketts Way	The Bucketts Way, Kramback	Gloucester Road, Burrells Creek	
4.6m	192	Wingham Road	Wynter Street, Wingham	Commerce Street, Taree	
4.6m	192	Wynter Street	Isabella Street, Wingham	Wingham Road, Wingham	
4.6m	7761	Old Bar Road	Manning River Drive (RR7776), Purfleet	Red Gum Road, Old Bar	
4.6m	7776	Chatham Avenue	Oxley Street	Manning River Drive	
4.6m	7776	Crescent Avenue	Victoria Street, Taree	Oxley Street	
4.6m	7776	Main Street	Manning River Drive, Taree	Princes Street, Cundletown	
4.6m	7776	Manning River Drive	Chatham Avenue	Main Street	
4.6m	7776	Manning River Drive	Old Bar Road (RR7761), Purfleet	Commerce Street (MR192)	
4.6m	7776	Oxley Street	Crescent Avenue	Chatham Avenue	
4.6m	7776	Princes Street	Main Street, Cundletown	Pacific Highway (HW10 – northern exit of Taree Bypass)	
4.6m	7776	Victoria Street	Macquarie Street	Crescent Avenue	
4.6m		Bushland Drive	Wingham Road (MR192), Taree	Grey Gum Road	
4.6m		Elizabeth Avenue	Whitbread Street, Taree	14 Elizabeth Street	
4.6m		Elizabeth Street	Whitbread Street	14 Elizabeth Street	
4.6m		Florence Street	Wynter Street, Taree	Victoria Street (Manning River Drive – MR7776)	
4.6m		Grey Gum Road	Bushland Drive	Muldoon Street	
4.6m		Macquarie Street	Victoria Street, Taree	Wynter Street	
4.6m		Muldoon Street	Wingham Road (MR192), Taree	Whitbread Street	
4.6m		Nowendoc Road	Gloucester Road (MR192), Killawarra	Wingham Road	
4.6m		Red Gum Road	Old Bar Road (MR7761), Old Bar	Property No. 74, Red Gum Road	
4.6m		Whitbread Street	Muldoon Street	Elizabeth Street	
4.6m		Wynter Street	Commerce Street (MR192), Taree	Florence Street	
Access	s to all Regio	-	<b>Incil</b> (for State roads refended in the Griffith City Count	•	
			-	fer to South West Region)	
Access	s to Regional	and Local roads listed b	elow:		
4.6m	243	Canola Way (Nangus Road)	Hume Highway (HW2), Gundagai	Gundagai/Junee Council Boundary near Sheridans Lane	

Туре	Road No.	Road Name	Starting Point	Finishing Point	Condition
4.6m	278	Wee Jasper Road	Yass/Gundagai Council Boundary	Gundagai/Tumut Council Boundary	
4.6m		Adelong Creek Road	Hume Highway (HW2)	Beerena Road	
4.6m		Adelong Road	Sylvias Gap Road	Gundagai/Tumut Council Boundary	
4.6m		Adjungbilly Road	Gobarralong Road	Threeways Road	
4.6m		Adjungbilly Village Road	Redhill Road	Gundagai/Tumut Council Boundary	
4.6m		Ardmore Road	Burra Road	End of road	
4.6m		Armours Lane	Hoares Road (MR87)	Wambidgee Road	
4.6m		Armstrong Street	Bridge Street	End of road	
4.6m		Attwood Lane	Armours Lane	End of road	
4.6m		Backstation Creek Road	Nangus Road	End of road	
4.6m		Banisters Lane	Burra Road	End of road	
4.6m		Beerena Road	Hume Highway (HW2)	End of road	
4.6m		Benool Road	Bethungra Road	End of road	
4.6m		Bethungra Road	Nangus Road (MR243)	Gundagai/Junee Council Boundary	
4.6m		Black Andrews Road	Nanangroe Road	State Forest	
4.6m		Brawlin Springs Road	Yammatree Road	Gundagai/ Cootamundra Council Boundary	
4.6m		Bridge Street	Finley Road, Muttama	Gundagai Road/ Muttama Road (MR86)	
4.6m		Brungle Road	Tumut Road	Darbalara Road	
4.6m		Bundarbo Road	Gundagai/Harden Council Boundary	Nanangroe Road	
4.6m		Burra Road	Finley Road, Muttama	West Street (MR243)	
4.6m		Carberrys Lane	Hume Highway (HW2)	End of road	
4.6m		Carrs Road	Darbalara Road	End of road	
4.6m		Caulderwood Road	Muttama Road (MR87)	Coggans Road	
4.6m		Chandlers Road	Ours Road	End of road	
4.6m		Charlotte Street	William Street	Phillip Street	
4.6m		Coggans Road	Caulderwood Road	Hume Highway (HW2)	
4.6m		Commons Farm Road	Solider Settlers Road	End of road	
4.6m		Cooba Road	Bethungra Road	End of road	

Туре	Road No.	Road Name	Starting Point	Finishing Point	Condition
4.6m		Cooininee Road	Crowes Road	Hume Highway (HW2)	
4.6m		Cookeys Beach Road	Tarrabandra Road	End of road	
4.6m		Cooneys Creek Road	Hume Highway (HW2)	End of road	
4.6m		Crowes Road	Gobarralong Road	Cooininee Road	
4.6m		Dalkeith Road	O'Briens Road	End of road	
4.6m		Darbalara Road	Brungle Road	Gobarralong Road	
4.6m		Deltroit Road	Hume Highway (HW2)	Old Hume Highway	
4.6m		Dog on Tuckerbox Road	Hume Highway (HW2)	Hume Highway (HW2)	
4.6m		Dollarvale Road	Bethungra Road	Gundagai/Junee Council Boundary	
4.6m		Edwardstown Road	Hume Highway (HW2)	Gocup Road (MR279)	
4.6m		Fairview Road	Wee Jasper Road (MR278)	Gundagai/Tumut Council Boundary	
4.6m		Fernhill Road	Redhill Road	End of road	
4.6m		Finley Road	Bridge Street, Muttama	Wambidgee Road	
4.6m		Five Mile Creek Road	Dog on Tuckerbox Road	End of road	
4.6m		Fullers Lane	Hume Highway (HW2)	End of road	
4.6m		Ginendoe Road	Yammatree Road	End of road	
4.6m		Gobarralong Road	Hume Highway (HW2)	Hopewood Road	
4.6m		Happy Valley Road	Brungle Road	Springfield Property	
4.6m		Harvey Park Lane	Hoares Road, Coolac	End of road	
4.6m		Hazledene Road	Nangus Road	End of road	
4.6m		Hoares Lane	Caulderwood Road	Gundagai Road/ Muttama Road (MR86)	
4.6m		Hopewood Road	Gobarralong Road	Bundarbo Road	
4.6m		Jessops Lagoon Road	Hume Highway (HW2)	Gocup Road (MR279)	
4.6m		Kangaroo Mount Road	Gobarralong Road	End of road	
4.6m		Kangaroo Vale Road	Darbalara Road	End of road	
4.6m		Kimo Road	Nangus Road (MR243)	End of road	
4.6m		Leonards Road	Hume Highway (HW2)	End of road	
4.6m		Lewins Lane	Hume Highway (HW2)	End of road	

Туре	Road No.	Road Name	Starting Point	Finishing Point	Condition
4.6m		Lockhart Road	Brawlin Springs Road	End of road	
4.6m		Long Tunnel Road	Reno Road	End of road	
4.6m		Luadra Road	Adelong Road (MR280)	End of road	
4.6m		Lucerndale Road	Adelong Road (MR280)	End of road	
4.6m		Mahers Road	Burra Road	End of road	
4.6m		Makehams Road	Oakhills Road	End of road	
4.6m		Mantons Road	Burra Road	End of road	
4.6m		Merivale Road	Nanangroe Road	Bundarbo Road	
4.6m		Mingay Road	Hume Highway (HW2)	End of road	
4.6m		Mount Adrah Church Road	Snowy Mountains Highway (HW4)	End of road	
4.6m		Nanangroe Road	Adjungbilly Road	End of road	
4.6m		Nangus Tip Road	Soldier Settlers Road	Nangus Road (MR243)	
4.6m		Native Dog Creek Road	Soldier Settlers Road	End of road	
4.6m		Nea Street	Bridge Street	End of road	
4.6m		Norris Road	Nangus Road (MR243)	End of road	
4.6m		Oakhills Road	Nangus Road	Smarts Road	
4.6m		O'Briens Road	William Street	End of road	
4.6m		Old Hume Highway	Deltroit Road	Hume Highway (HW2)	
4.6m		Oura Road	Nangus Road	Gundagai/Junee Council Boundary	
4.6m		Parsons Creek Road	Adjungbilly Road	Nanangroe Road	
4.6m		Phillip Street	Charlotte Street	O'Briens Road	
4.6m		Rawilla Road	Gundagai Road/ Muttama Road (MR86)	Gundagai/ Cootamundra Council Boundary	
4.6m		Rays Road	Bethungra Road	End of road	
4.6m		Readfords Road	Edwardstown Road	End of road	
4.6m		Redhill Road	Adjungbilly Road	Gundagai/Tumut Council Boundary	
4.6m		Reef Creek Road	Gundagai Road/ Muttama Road (MR86)	End of road	
4.6m		Reno Road	Burra Road	End of road	
4.6m		Riverview Road	Cowes Road	End of road	
4.6m		Rosedale Road	Hume Highway (HW2)	End of road	

Туре	Road No.	Road Name	Starting Point	Finishing Point	Condition
4.6m		Sandy Creek Road	Tarrabandra Road	Brungle Road	
4.6m		Sandy Falls Road	Gobarralong Road	End of road	
4.6m		Scholz Road	Snow Mountains Highway (HW4)	End of road	
4.6m		School Road	Adelong Road	End of road	
4.6m		Sheepstation Creek Road	Burra Road	Willis Road	
4.6m		Slate Quarry Road	Brungle Road	End of road	
4.6m		Smarts Road	Oakhills Road	End of road (approx 1.5km)	
4.6m		Snowball Road	Edwardstown Road	End of road	
4.6m		Soldier Settlers Road	Nangus Road (MR243)	Nangus Road (MR243)	
4.6m		Sommerset Road	Hume Highway (HW2)	End of road	
4.6m		Spring Dam Road	Hume Highway (HW2)	Coggans Road	
4.6m		Springvale Road	Oakhills Road	End of road	
4.6m		Stockdale Road	Hopewood Road	End of road	
4.6m		Stuckeys Road	Brungle Road	End of road	
4.6m		Sylvias Gap Road	Tumblong Road	Hume Highway (HW2)	
4.6m		Tarrabandra Road	Brungle Road	Brungle Road	
4.6m		Tenandra Road	Hulong Street	Bangus Street	
4.6m		Threeways Road	Nanagroe Road	Wee Jasper Road (MR278)	
4.6m		Tumblong Reserve Road	Hume Highway (HW2) (Old Hume Highway)	End of road	
4.6m		Tumblong Road	Sylivias Gap Road	Adelong Road	
4.6m		Wambidgee Road	Gundagai Road/ Muttama Road (MR86)	Burra Road	
4.6m		Warralong Road	Hume Highway (HW2)	End of road	
4.6m		William Street	West Street (MR243)	Charlotte Street	
4.6m		Willis Road	Sheepstation Creek Road	Brawlin Springs Road	
4.6m		Woodstock Lane	Ours Road	Nangus Road (MR243)	
4.6m		Yabtree Road	Old Hume Highway	End of road	
4.6m		Yammatree Road	Burra Road	Gundagai/Junee Council Boundary	
4.6m		Youngs Road	Ours Road	End of road	

**21 December 2012** 

Туре	Road No.	Road Name	Starting Point	Finishing Point	Condition
		nal and Local roads with	in the Gunnedah Shire C	efer to Northern Region) ouncil area, except for:	
. ,	e	d Local roads within Gu			
	separately li		Railway Underpass – Lo	bw Clearance 2.9m.	
				WILL DI	
4.6m		Chandos Street	Kamilaroi Highway (SH29)	Kelvin Road	
4.6m		Abbott Street	Bloomfield Street, Gunnedah	Oxley Highway (HW11), Gunnedah	
4.6m		Barber Street	Warrumbungle Street, Gunnedah	Abbott Street/Oxley Highway (HW11), Gunnedah	
4.6m		Blackjack Road	Oxley Highway (HW11), Gunnedah	Farrar Road, Gunnedah Abattoir	
4.6m		Bloomfield Street	Warrumbungle Street, Gunnedah	Boundary Road, Gunnedah	
4.6m		Boundary Road	Bloomfield Street, Gunnedah	Oxley Highway (HW11), Gunnedah	
4.6m		Farrar Road	Oxley Highway (HW11), Gunnedah	Blackjack Road, Gunnedah	
4.6m		Little Conadilly Street	Rosemary Street, Gunnedah	Approx 65m east from Rosemary Street, Gunnedah	
4.6m		Marquis Street	South Street/Oxley Highway (HW11), Gunnedah	Barber Street, Gunnedah	
4.6m		New Street	Barber Street, Gunnedah	Oxley Highway (HW11), Gunnedah	
4.6m		Quia Road	Farrar Road, Gunnedah	Kamilaroi Highway (HW29), Gunnedah	
4.6m		Railway Avenue	Tempest Street, Gunnedah	New Street, Gunnedah	
4.6m		Rosemary Street	Bloomfield Street, Gunnedah	HW29 Conadilly Street, Gunnedah	
4.6m		Tempest Street	Bloomfield Street, Gunnedah	35m south From Conadilly Street (HW29), Gunnedah	
4.6m		Tempest Street	Barber Street, Gunnedah	Railway Avenue, Gunnedah	
4.6m		View Street	Oxley Highway (HW11), Gunnedah	Wandobah Road, Gunnedah	
4.6m		Wandobah Road	View Street, Gunnedah	Approx 2.7km from View Street, Gunnedah	
4.6m		Warrumbungle Street	Bloomfield Street, Gunnedah	Barber Street, Gunnedah	

Туре	Road No.	Road Name	Starting Point	Finishing Point	Condition
			ouncil (for State roads ref	-	
	-		hin the Guyra Shire Coun	cil area, except for:	
	-	d Local roads within Gu	ıyra town;		
. ,	Albion Flat				
	Amethyst S				
. ,	Dettmans R				
. ,	Kookabook				
	Swimming separately li				
4.6m	135	Guyra Inverell Road	Waterfall Way	Inverell Uralla	
4.0111	155	Guyra niveren Koad	Waterfall Way (MR76)	Walcha Road (MR73)	
4.6m		Balbair Street	Baldersleigh Road	Lagoon Street	
4.6m		Baldersleigh Road	Ollera Street (MR135)	Balbair Street	
4.6m		Coventry Street	Malpas Street	Ryanda Street	
4.6m		Elm Street	Stevenson Street	Southern town limit	
4.6m		Everett Street	New England Highway (HW9)	Waste Transfer Depot	
4.6m		Lagoon Road	Sandon Street	Town limit	
4.6m		Lagoon Street	Ollera Street (MR135)	Balbair Street	
4.6m		Llangothlin Street	Ollera Street (MR135)	Balbair Street	
4.6m		Manse Street	Prisk Street	Stevenson Street	
4.6m		Ollera Street East	Stevenson Street	Ebor Road	
4.6m		Prisk Street	Ollera Street (MR135)	Manse Street	
4.6m		Ryanda Street	Starr Street	Coventry Street	
4.6m		Sandon Street	Lagoon Road	Starr Street	
4.6m		Starr Road	Sandon Street	Elm Street	
4.6m		Stevenson Street	Manse Street	Ollera Street	
Access	to Regional	Gwydir Shire C and Local roads listed b	ouncil (for State roads re	fer to Northern Region)	I
				X 11 X X	
4.6m	133	Bingara Narrabri Road	Tamworth Yetman Road (MR63) Bingara	Newell Highway (HW17)	
4.6m	134	Bingara Delungra Road	Yetman Tamworth Road (MR63)	Ashford Gwydir Highway (HW12)	
4.6m	7705	North Star Road	Yetman Tamworth Road (MR63)	Bruxner Highway (HW16)	
4.6m		Baroma Road	Croppa Moree Road	North Star Road (MR7505)	
4.6m		County Boundary Road	Terling Park Road	Croppa Moree Road	
4.6m		Croppa Creek Road	Croppa Moree Road (Croppa Creek Road)	I.B Bore Road	

Туре	Road No.	Road Name	Starting Point	Finishing Point	Condition
4.6m		Croppa Moree Road	Gwydir/Moree Plains Council Boundary	Croppa Creek Road	
4.6m		I.B Bore Road	Croppa Creek Road	North Star Road (MR7505)	
4.6m		Tamworth-Yetman Road	Bruxner Highway, Yetman	Gwydir Highway, Warialda	
		Harden Shire Co	uncil (for State roads refe	er to South West Region)	
Access	to Regional	and Local roads listed b	elow:		
4.6m	379	Harden Wombat Road	Burley Griffin Way(MR84)	Olympic Highway (MR78)	
4.6m	380	Cunningar Road	Burley Griffin Way (MR84)	Boorowa/Harden Council Boundary	
4.6m	381	Jugiong Road	Riverside Drive (MR381)	Northbound off ramp from Hume Highway (HW2)	
4.6m	381	Jugiong Road	Riverside Drive (MR381)	Burley Griffin Way (MR84)	
4.6m	381	McMahons Reef Road	Riverside Drive (MR381)	Northbound ramp on to Hume Highway (HW2)	
4.6m	381	Riverside Drive	Hume Highway (HW2), approx 400m north of McMahons Reef Road	Hume Highway (HW2), approx 400m south of Kitticarrara Road	
4.6m		Allan Street	Burley Griffin Way (MR84)	Allman Street	
4.6m		Allman Street	Burley Griffin Way (MR84)	Allan Street	
4.6m		Araluen Road	Swift Street	To Gateway (approx 3.6km from Swift Street)	
4.6m		Audley Road	Hume Highway (HW2)	Hume Highway (HW2)	
4.6m		Ayrlie Road	Cullinga Mines Road	Nimby Road	
4.6m		Back Creek Road	Kingsvale Road	Boundary Road	
4.6m		Back Demondrille Road	Vernon Street	Harden Wombat Road (MR379)	
4.6m		Back Nubba Road	Nubba Road	Harden/Cootamundra Boundary	
4.6m		Back Wombat Road	Harden/Young Council Boundary	Manning Street	
4.6m		Barjai Road	Saleyards Road	Barwang Road	
4.6m		Barwang Road	Saleyards Road	Moppity Road	
4.6m		Beggan Beggan Road	Cullinga Mines Road	Harden/Cootamundra Boundary	
4.6m		Belmont Road	Hume Highway (HW2)	Harden/Gundagai Council Boundary	
4.6m		Benmore Road	Blind Creek Road	Benmore Road	

Туре	Road No.	Road Name	Starting Point	Finishing Point	Condition
4.6m		Berremangra Road	McMahons Reef Road	Hume Highway (HW2)	
4.6m		Bethune Road	McMahons Reef Road	Bethune (approx 1.5km from McMahons Reef Road)	
4.6m		Bibaringa Road	Harden/Young Council Boundary	Olympic Highway (MR78)	
4.6m		Bingara Road	Saleyards Road	Barwang Road	
4.6m		Blanya Road	Barwang Road	End of road	
4.6m		Blind Creek Road	Barwang Road	End of road	
4.6m		Bobbara Road	McMahons Street	Harden/Yass Council Boundary	
4.6m		Bonny Doon Road	Kingsvale Road	Bonny Doon Gate (approx 950m from Kingsvale Road)	
4.6m		Bonoak Road	Eulie Road	End of road (approx 2.5km)	
4.6m		Boundary Road	Bibaringa Road	Back Wombat Road	
4.6m		Bouyeo Road	East Street	Wynwood Road	
4.6m		Bouyeo Road	McMahons Reef Road	Woburn Road	
4.6m		Brennans Lane	Harden Wombat Road (MR379)	Wombat Creek Road	
4.6m		Bundarbo Road	Riverside Drive (MR381)	Harden/Gundagai Council Boundary	
4.6m		Chinamans Creek Road	Harden Wombat Road (MR379)	Nubba Road	
4.6m		Chippendale Road	Wombat Creek Road	Chippendale (approx 690m from Wombat Creek Road)	
4.6m		Colarado Road	Burley Griffin Way (MR84)	Harden/Cootamundra Boundary	
4.6m		Colenso Road	Cunningar Road (MR380)	Colenso (approx 1.4km from Cunningar Road)	
4.6m		Corringle Road	Nubba Road	Corringle (approx 1.4km from Nubba Road)	
4.6m		Crescent Street	Galong Road	Bobbara Road	
4.6m		Cullinga Mines Road	Harden Jugiong Road (MR381)	Harden/Cootamundra Boundary	
4.6m		Currawong Road	North Street	Kingsvale Road	
4.6m		Cusack Road	Moppity Road	Cunningar Road (MR380)	
4.6m		Doolan Road	East Street	Approx 200m from Rutland Road	

Туре	Road No.	Road Name	Starting Point	Finishing Point	Condition
4.6m		East Street	Albury Street (MR84)	End of road	
4.6m		Eblana Road	McMahons Reef Road	Glenore (approx 1.8km from McMahons Reef Road)	
4.6m		Ellerslie Road	Olympic Highway (MR78)	End of road	
4.6m		Erin Road	Barwang Road	Jellambi Road	
4.6m		Eubindal Road	Galong Road	Harden/Yass Council Boundary	
4.6m		Eulie Road	Harden Jugiong Road (MR381)	Cunningham Creek	
4.6m		Fairview Road	Cunningar Road (MR380)	Kalangan Road	
4.6m		Fernbank Road	Ventnor Road	Pine Road	
4.6m		Futter Park Road	Harden Jugiong Road (MR381)	Beggan Beggan Road	
4.6m		Galong Road	Burley Griffin Way (MR84)	Crescent Street	
4.6m		Galong Road	Ryan Street	Harden/Boorowa Council Boundary	
4.6m		Garratt Road	McMahons Reef Road	Garratt Ramp (approx 7km from McMahons Reef Road)	
4.6m		Gladstone Road	Harden Wombat Road (MR379)	Back Creek Road	
4.6m		Glen Ayr Road	Harden Jugiong Road (MR381)	Falkirk (approx 10.4km from Harden Jugiong Road)	
4.6m		Glenroy Lane	Back Nubba Road	Burley Griffin Way (MR84)	
4.6m		Gloaming Road	Barwang Road	Jellambi Road	
4.6m		Goorama Road	Cunningar Road (MR380)	Galong Road	
4.6m		Hilltop Road	Harden Jugiong Road (MR381)	Back Jugiong Road	
4.6m		Holman Road	Back Demondrille Road	Currawong Road	
4.6m		Illawong Road	Riverside Drive (MR381)	Kiaora Road	
4.6m		Jellambi Road	Barwang Road	Cunningar Road (MR380)	
4.6m		Kalangan Road	Cunningar Road (MR380)	Galong Road	
4.6m		Kanoona Road	Bouyeo Road	Kanoona Road (end of road)	

Туре	Road No.	Road Name	Starting Point	Finishing Point	Condition
4.6m		Kiaora Road	Illawong Road	Kiaora Gate (approx 920m from Illawong Road)	
4.6m		Killarney Road	Galong Road	Killarney Gate	
4.6m		Kingsvale Road	Harden Wombat Road (MR379)	Kingsvale Village (approx 10km from Illawong Road)	
4.6m		Kingsvale Road	Wombat Road (MR379)	Prunevale Road	
4.6m		Linden Road	Burley Griffin Way (MR84)	McMahons Street	
4.6m		Lulworth Road	Barwang Road	End of road	
4.6m		Lynwood Road	Barwang Road	Cunningar Road (MR380)	
4.6m		McMahon Road	Linden Road	Bobbara Road	
4.6m		McMahons Reef Road	Burley Griffin Way (MR84)	Garrett Road	
4.6m		Merton Road	Currawong Road	Holman Road	
4.6m		Moola Road	McMahons Reef Road	End of road	
4.6m		Moppity Road	Cunningar Road (MR380)	Harden/Young Council Boundary	
4.6m		Newington Road	Burley Griffin Way (MR84)	Lynwood Ramp (approx 4.5km from Burley Griffin Way)	
4.6m		Nimby Road	Harden Jugiong Road (MR381)	Harden/Cootamundra Boundary	
4.6m		Noongal Road	Yammara Road	Barwang Road	
4.6m		North Street	Vernon Street	Currawong Road	
4.6m		Nubba Road	Harden Wombat Road (MR379)	Burley Griffin Way (MR84)	
4.6m		Oaklands Road	Harden Jugiong Road (MR381)	Oaklands (approx 2.6km from MR381 Harden Jugiong Road)	
4.6m		Pine Road	Woodlands Road	Fernbank Road	
4.6m		Prunevale Road	Kingsvale Road	End of road	
4.6m		Race Creek Road	Back Wombat Road	Olympic Highway (MR78)	
4.6m		Rosehill Road	Harden Jugiong Road (MR381)	Harden/Cootamundra Council Boundary	
4.6m		Rutland Road	East Street	Doolan Road	
4.6m		Ryan Road	Bobbara Road	Galong Road	
4.6m		Saleyards Road	Barwang Road	End of road	
4.6m		Simmonds Road	East Street	End of road	
4.6m		Spring Creek Road	Colorado Road	Spring Creek	

Type	Road No.	Road Name	Starting Point	Finishing Point	Condition
4.6m		Substation Road	Burley Griffin Way (MR84)	First Ramp (approx 300m from Burley Griffin Way)	
4.6m		Swift Street	Vernon Street	Araluen Road	
4.6m		Timberley Road	McMahons Reef Road	End of road	
4.6m		Vernon Street	Albury Street (MR84)	Swift Street	
4.6m		Westbourne Road	Berremangra Road	Hume Highway (HW2)	
4.6m		Westend Lane	Hume Highway (HW2)	Westend (approx 1.2km from Hume Highway)	
4.6m		Windora Road	Harden Jugiong Road (MR381)	Windora (approx 1.4km from MR381 Harden Jugiong Road)	
4.6m		Woburn Road	Bouyeo Road	Woburn (approx 1.8km from Bouyeo Road)	
4.6m		Wombat Creek Road	Harden Wombat Road (MR379)	Woodlands Road	
4.6m		Woodlands Road	Gladstone Road	Kingsvale Road	
4.6m		Woodstock Road	Bobbara Road	Woodstock (approx 1km from Bobbara Road)	
4.6m		Wynwood Road	Burley Griffin Way (MR84)	Bouyeo Road	
4.6m		Yammara Road	Saleyards Road	Barwang Road	
			Council (for State roads	refer to Sydney Region)	
Access	to Regional	and Local roads listed b			
4.6m	7209	March Street	Bourke Street	East Market Street (MR537)	
4.6m	7211	Bourke Street	Lennox Street (MR537)	March Street (MR7209)	
4.6m		Park Road	Railway Road	Industry Road	
4.6m		Railway Road	Groves Road (MR685)	Park Road	
Access	to all Regio		ncil (for State roads refer nin the Hay Shire Council		
		Holroyd City C	<b>council</b> (for State roads re	fer to Sydney Region)	
	-	onal and Local roads with Industrial Area.			
Access	to Regional	and Local roads listed b	below:		
4.6m	2106	Hassall Street	The Horsley Drive (SR2105),Wetherill Park	Victoria Street (MR609), Wetherill Park	
4.6m	7222	Fairfield Road	McCredie Road	Dursley Road	
4.6m		Britton Street	Long Street	Tait Street	

Туре	Road No.	Road Name	Starting Point	Finishing Point	Condition
4.6m		Cooper Street	Woodpark Road	Long Street	
4.6m		Cullen Place	Percival Road, Smithfield	End of road (approx 320m	
4.6m		Dennistoun Avenue	Fairfield Road	Sydney Wool Centre	
4.6m		Dupas Road	Woodpark Road	End of road	
4.6m		Dursley Road	Fairfield Road	Pine Road	
4.6m		Hume Road	80m north of Woodpark Road	140m south of Woodpark Road	
4.6m		Jumal Place	Percival Road	End of road	
4.6m		Loftus Road	Pine Road	Boola Avenue	
4.6m		Long Street	Cumberland Highway (HW13), Smithfield	Gipps Road (MR646), Smithfield	
4.6m		McCredie Road	Fairfield Road	End of road west of Fairfield Road	
4.6m		Pavesi Street	Sturt Street	Iris Street	
4.6m		Percival Street	Cumberland Highway (HW13), Smithfield	1.2km north of Cumberland Hwy	
4.6m		Pine Road	Dursley Road	Bell Crescent	
4.6m		Sammut Street	Long Street, Smithfield	Long Street, Smithfield	
4.6m		Sturt Street	Cumberland Highway (HW13)	McCredie Road	
4.6m		Tait Street	Long Street	End of road	
4.6m		Tarlington Place	Gipps Road (MR646), Smithfield	End of road (approx 570m	
4.6m		Woodpark Road	Cumberland Highway (HW13), Smithfield	Hume Road, Smithfield	
		•	Council (for State roads r	efer to Sydney Region)	
	to Regional	and Local roads listed b			
4.6m		Dartford Road	Pennant Hills Road (HW13)	Sefton Road (MR7243)	
4.6m		Sefton Road	Chilvers Road	End of road west of Chilvers Road	
4.6m		Sefton Road	Dartford Road	Chilvers Road	
	_		-	ads refer to Sydney Regio	on)
Access	to no Regio		n the Hunters Hill Munici	-	
Access	to no Regio		Council (for State roads r n the Hurstville City Cou		
			ouncil (for State roads ret	fer to Northern Region)	
		and Local roads listed b			
4.6m	12	Campbell Street	Gwydir Highway (HW12), Inverell	Henderson Street, Inverell	
4.6m	12	Henderson Street	Campbell Street, Inverell	Gwydir Highway (HW12), Inverell	
4.6m	16	Bruxner Highway	Inverell/Tenterfield Council Boundary	Newell Highway (HW17), Boggabilla	

Туре	Road No.	Road Name	Starting Point	Finishing Point	Condition
4.6m	137	Inverell Bonshaw Road	Gwydir Highway (HW12)	Bruxner Highway (HW16)	
4.6m	187	Inverell Yetman Road	Warialda Yetman Road (MR63)	Gwydir Highway (HW12)	
4.6m		Delungra Ashford Road	Gwydir Highway (HW12)	Ely Road	
4.6m		Jardine Road	Gwydir Highway (HW12)	Bannockburn Road/ Yetman Road (MR137)	
4.6m		Rocky Creek Road Emmaville Road	Inverell/Glenn Innes Council Boundary (Gordon Road)	Bruxner Highway (HW16) west of Maidenhead	

Jerilderie Shire Council (for State roads refer to South West Region)

Access to all Regional and Local roads within the Jerilderie Shire Council area west of the Newell Highway (HW17). Access to Regional and Local roads listed below:

4.6m	564	Berrigan Jerilderie Road	Riverina Highway (HW20)	Newell Highway (HW17)	
4.6m		Kennedy Street	Saleyard Road	Jerilderie Saleyard (approx 300m)	
4.6m		Saleyard Road	Newell Highway (HW17)	Kennedy Street	

Junee Shire Council (for State roads refer to South West Region)

Access to all Regional and Local roads within Junee Shire Council area, except for:

- (1) Regional and Local roads within Junee town;
- (2) Regional and Local roads within Bethungra town;
- (3) Regional and Local roads within Illabo town

Unless separately listed.

	1 2			
4.6m	243	Canola Way (Coolamon Road)	Goldfields Road, Old Junee	Coolamon/Junee Council Boundary
4.6m	243	Canola Way (Gundagai Road)	Olympic Highway, Junee	Gundagai/Junee Council Boundary near Sheridans Lane
4.6m	243	Canola Way (Old Junee Road)	Goldfields Road, Old Junee	Olympic Highway, Junee
4.6m		Baylis Street	Ironbong Street (SR78)	Ironbong Road
4.6m		Byrnes Road	Edgar Street	Junee/Wagga Wagga Council Boundary
4.6m		Crowther Street	Turland Street (SR78)	Stanyer Road
4.6m		Dagmar Lane	Belmore Street (MR243)	100m north of Belmore Street
4.6m		Ducker Street	Hill Street	William Street
4.6m		Edgar Street	William Street	Byrnes Road
4.6m		Harold Street	Olympic Highway (MR89 – Kemp Street)	Roedigers Lane
4.6m		Junee Street	Turland Street (SR78)	Brabins Road
4.6m		Lawford Street	Morris Street	Park Street

Туре	Road No.	Road Name	Starting Point	Finishing Point	Condition
4.6m		Lorne Street	Canola Way (MR243 – Belmore Street)	Hill Street	
4.6m		Main Street	Railway Underpass (Olympic Highway (MR78))	Ridge Street	
4.6m		Morris Street	Junee Street	Eurongilly Road	
4.6m		Queen Street	Canola Way (MR243 – Lord Street)	Olympic Highway (MR78 – Illabo Road)	
4.6m		William Street	Ducker Street	Edgar Street	
			Council (for State roads ro	•	
	1	Access to	o Regional and Local roa	ds listed below:	
4.6m		Belgrave Street	Pacific Highway (HW10)	Kemp Street	
4.6m		Collombatti Road	Pacific Highway (HW10)	Great North Road	
4.6m		Great North Road	Pacific Highway (HW10)	Collombatti Road	
4.6m		Harry Boyes Avenue	Queen Street	End of road (approx 350m	
4.6m		Kemp Street	Belgrave Street	Thompson Street	
4.6m		Middleton Street	Pacific Highway (HW10)	Queen Street	
4.6m		Queen Street	South Street	Middleton Street	
4.6m		South Street	Pacific Highway (HW10)	Queen Street	
		Thompson Street	Kemp Street	End of road (approx	

Kiama Municipal Council (for State roads refer to Southern Region)

Access to all Regional and Local roads within the Kiama Municipal Council area, except for:

(1) Jamberoo Mountain Road from Daltons Road to Barren Grounds Parking Area (Budderoo Road)

- (2) Belinda Street from Princes Highway to Gerringong Railway Station entry
- (3) Farmer Street from Shoalhaven Street to Manning Street
- (4) Federal Street from Riverside Drive to Charles Avenue
- (5) Terralong Street from Railway Parade to Manning Street

# Kogarah City Council (for State roads refer to Sydney Region)

Access to Regional and Local roads listed below:

4.6m	624	Park Road	Princes Highway (HW1)	Ramsgate Road (MR624)	
4.6m	624	Ramsgate Road	Park Road (MR624)	Rocky Point Road (MR199)	
4.6m		Terry Street	Princes Highway (HW1)	King Georges Road (MR200)	
Access	to no Regio	Ku-ring-gai Co onal or Local roads within	<b>ouncil</b> (for State roads reads reads reads reads reads the Ku-ring-gai Counci		

Туре	Road No.	Road Name	Starting Point	Finishing Point	Condition
		• 0	cil (for State roads refer	to Northern Region)	
Access	to Regional	and Local roads listed b	elow:		
4.6m	361	Bonalbo Road	Bruxner Highway (HW16)	Mount Lindsay Road (MR622)	
4.6m	544	Bentley Road	Summerland Way (MR83)	Kyogle/Richmond Valley Council Boundary	
4.6m		Hillyards Road	Bentley Road (MR544)	Boorabee Creek Road	
Access	to all Regio	Lachlan Shire C nal and Local roads with		refer to Western Region) ouncil area.	
		Lake Macquarie Ci	ty Council (for State ro	ads refer to Hunter Region)	
Access	to Regional	and Local roads listed b			
4.6m	7769	Myall Road	Macquarie Road (MR527)	Charlestown Road	
4.6m		Charlestown Road	Hillsborough Road (MR674), Charlestown	Newcastle Inner City Bypass (HW23), Kotara	
4.6m		Mitchell Drive	Munibung Road, Cardiff	Car Carrier Depot In Mitchell Road	
4.6m		Munibung Road	Macquarie Road (MR527), Cardiff	Mitchell Drive	
4.6m		Pendlebury Road	Munibung Road	23 Pendlebury Road (Smith Snack Food Depot)	
I		Lane Cove Municip	al Council (for State ro	ads refer to Sydney Region)	1
Access	to no Regio	nal or Local roads within		• • •	
		Leeton Shire Cou	<b>Incil</b> (for State roads ref	Fer to South West Region)	
Access	to all Regio	nal and Local roads with		-	
		Leichhardt Municip	al Council (for State ro	ads refer to Sydney Region)	)
Access	to Regional	and Local roads listed b	elow:		
4.6m	7317	Robert Street	Victoria Road (MR165)	Mullens Street	
4.6m		Robert Street	Mullens Street	White Bay Container Terminal	
		Lismore City Co	<b>uncil</b> (for State roads re	efer to Northern Region)	
Access	to Regional	and Local roads listed b		<i>U</i> ,	
4.6m	148	Coraki Road	Ferris Lane	Walsh Lane	
4.6m	544	Casino Street	Union Street (MR544)	Kyogle Road (MR544)	
4.6m	544	Kyogle Road	Casino Street (MR544)	Lismore/Richmond Valley Council Boundary	
4.6m		Bagotville Road	Broadwater Road	Lismore/Ballina Council Boundary	
4.6m		Bank Street	Court Street	Kilgin Road	
4.6m		Banks Lane	Broadwater Road	End of road	

Type	Road No.	Road Name	Starting Point	Finishing Point	Condition
4.6m		Broadwater Road	Wyrallah Road	Plenkovich Road	
4.6m		Buckendoon School Lane	Wyrallah Road	End of road	
4.6m		Court Street	Forest Road	Bank Street	
4.6m		Dungarubba Lane	Stibbard Lane	Tuckean Island Road	
4.6m		Eltham Road	Lismore Bangalow Road (MR65)	Teven Road	
4.6m		Flood Reserve Road	Rogerson Road	Poole Road	
4.6m		Forest Road	Buckendoon School Lane	Court Street	
4.6m		Frame Road	Tatham Road	Rogerson Road	
4.6m		Goswell Road	Coraki Road (MR148)	End of road	
4.6m		Hoare Lane	Broadwater Road	Tuckean Island Road	
4.6m		Houghlahans Creek Road	Eltham Road	Pearce Road	
4.6m		Kilgin Road	Bank Street	Broadwater Road	
4.6m		Leslie Lane	Wyrallah Road	Tickle Lane	
4.6m		Mason Road	Tucki Road	Mathieson Lane	
4.6m		Mathieson Lane	Mason Road	Wyrallah Road	
4.6m		Maxwell Lane	Paff Lane	Wyrallah Road	
4.6m		McBrien Road	Sheehan Road	End of road	
4.6m		McCaughey Road	Wyrallah Road	End of road	
4.6m		Oaklands Road	Wyrallah Road	Lismore/Richmond Council Boundary	
4.6m		Old Sway Bay Road	Sway Bay Road	Oakland Road	
4.6m		Paff Lane	Tuckurimba Road	Maxwell Lane	
4.6m		Pearce Road	Houghlahans Creek Road	Lismore/Byron Council Boundary	
4.6m		Plenkovich Road	Broadwater Road	End of road	
4.6m		Rogerson Road	Coraki Road (MR148)	Tatham Road	
4.6m		Sheehan Road	Wyrallah Road	Tuckurimba Road	
4.6m		Stibbard Lane	Broadwater Road	Dungarubba Lane	
4.6m		Sway Bay Road	Wyrallah Road	Tuckurimba Road	
4.6m		Tatham Road	Bruxner Highway (HW16)	Lismore/Richmond Valley Council Boundary	
4.6m		Thomson Lane	Wyrallah Road	End of road	
4.6m		Tuckean Island Road	Hoare Lane	Wyrallah Road	
4.6m		Tuckurimba Road	Sway Bay Road	Paff Lane	
4.6m		Union Street	Elliott Road (HW16)	Casino Street (MR544)	

Туре	Road No.	Road Name	Starting Point	Finishing Point	Condition			
4.6m		Williams Lane	Wyrallah Road	End of road				
4.6m		Wyrallah Road	Mathieson Lane	Buckendoon School Lane				
4.6m		Yeagerton Road	Sway Bay Road	Lismore/Richmond Valley Council Boundary				
	Lithgow City Council (for State roads refer to Western Region)							

Access to all Regional and Local roads within the Lithgow City Council area.

Liverpool City Council (for State roads refer to Sydney Region)

Access to all Regional and Local roads within:

(1) Chipping Norton Industrial Area.

Access to Regional and Local roads listed below:

4.6m	7268	Governor Macquarie Drive	Hume Highway (HW2)	Munday Street	
4.6m	7268	Governor Macquarie Drive	Munday Street	Barry Road	
4.6m	7269	Nuwarra Road	Newbridge Road (MR167)	Heathcote Road (MR512)	
4.6m		Church Street	Moorebank Avenue (MR657)	Heathcote Road (MR512)	
4.6m		Greenhills Avenue	Church Street	End of road	
4.6m		Helles Avenue	Moorebank Avenue (MR657)	End of road	
4.6m		Manning Street	Governor Macquarie Drive (MR7268)	Munday Street	
4.6m		Munday Street	Governor Macquarie Drive (MR7268)	Manning Street	

Liverpool Plains Shire Council (for State roads refer to Northern Region)

Access to all Regional and Local roads within Liverpool Plains Shire Council area, except for:

- (1) Regional and Local roads within the townships of Blackville, Quirindi, Wallabadah, Willow Tree, Premer, Spring Ridge, Caroona, Werris Creek, Currabubula and Pine Ridge;
- (2) Merriwa Willow Tree Road
- (3) Chilcotts Creek Road
- (4) Pandora Pass Road
- (5) Swinging Ridges Road from Ardglen to Borambil Creek Road

Unless separately listed.

4.6m	126	Quirindi Wallabadah Road	New England Highway (HW9)	Kamilaroi Highway (HW29)	
4.6m	129	Quirindi Coonabarabran Road	Coonabarabran (Newell Highway (MR17))	Kamilaroi Highway (HW29)	
4.6m	130	Tamworth Quirindi Road	Wallabadah Quirindi Road (MR126)	Oxley Highway (HW11)	
4.6m	358	Merriwa Willow Tree Road	New England Highway (HW9)	Blackville Road	
4.6m	579	Gap Road	Quirindi West Tamworth Road (MR130)	Kamilaroi Highway (HW29)	

Туре	Road No.	Road Name	Starting Point	Finishing Point	Condition
4.6m	579	Werris Creek Gap Road	Tamworth-Quirindi Road (MR130)	Kamilaroi Highway (HW29)	
4.6m		Alford Street	Davis Street (MR130)	Werris Creek Road (MR130)	
4.6m		Allnutt Street	Nowland Street	Borah Creek Road	
4.6m		Bartons Lane	Yarraman Road	Bundella Road	
4.6m		Blackville Road	Yarraman Road	Merriwa Willow Tree Road (MR358)	
4.6m		Bundella Road	Kamilaroi Highway (HW29)	Rockgedgiel Road	
4.6m		Centre Street	Fairburn Street	Cross Street	
4.6m		Cross Street	Centre Street	Hawker Street (MR130)	
4.6m		Dimby Lane	Yarraman Road	Bundella Road	
4.6m		Duke Street	Kamilaroi Highway (HW29)	Russell Street	
4.6m		Elizabeth Street	Martyn Street	Maria Street (MR126)	
4.6m		Ellerslie Street	Coonabarabran Road (MR129)	End of road	
4.6m		Fairburn Street	Hawker Street (MR130)	Centre Street	
4.6m		Henry Street	George Street (MR130)	Davies Street	
4.6m		Lodger Street	Nelson Street (MR126)	End of road	
4.6m		Martyn Street	New England Highway (HW9)	Elizabeth Street	
4.6m		Martyn Street	New England Highway (HW9)	Elizabeth Street	
4.6m		Premer Street	Ellerslie Street	End of road	
4.6m		Pryor Street	George Street (MR130)	End of road	
4.6m		Russell Street	Dewhurst Street (MR128)	End of road near Railway Line east of Dewhurst Street	
4.6m		Russell Street	Kamilaroi Highway (HW29)	End of road near Railway Line west of Dewhurst Street	
4.6m		Russell Street	Single Street (MR130)	Stock Route Road	
4.6m		Silo Road	Gap Road (MR579)	End of road	
4.6m		Steele Street	Darby Road (MR130)	End of road	
4.6m		Stock Route Road	Russell Street	Back Werris Creek Road	
4.6m		Williewarina Road	Coonabarabran Road (MR129)	Bundella Road	

Туре	Road No.	Road Name	Starting Point	Finishing Point	Condition
4.6m		Yarraman Road	Blackville Road	Dimby Lane	
4.6m		Young Street	Allnutt Street	Seven Creeks Road	
		Lockhart Shire Co	ouncil (for State roads ref	Fer to South West Region)	
Access	to Regional	and Local roads listed b	elow:		
4.6m	59	Collingullie Jerilderie Road	Sturt Highway (HW14)	Newell Highway (HW17)	
4.6m	370	Howlong Kywong Road	Sturt Highway (HW14), Narrandera	Riverina Highway (HW20), Corowa	
4.6m	543	The Rock Coolamon Road	Olympic Highway (MR78), The Rock	Wagga Wagga/ Lockhart Council Boundary near South Boundary Road	
		Maitland City C	Council (for State roads r	efer to Hunter Region)	
Access	to Regional	and Local roads listed b	elow:	r	
4.6m	101	High Street	New England Highway (HW9)	Ken Tubman Drive (RR7782)	
4.6m		High Street	Ken Tubman Drive	New England Highway (HW9), South Maitland	
4.6m		Ken Tubman Drive	Allan Walsh Drive (RR7782)	High Street (Heritage Mall)	
4.6m		Ken Tubman Drive	High Street (MR101), Maitland	Allan Walsh Drive (RR7782)	
4.6m		Kyle Street	New England Highway (HW9)	Racecourse Road	
4.6m		Racecourse Road	New England Highway (HW9)	Kyle Street	
		Manly Coun	cil (for State roads refer	to Sydney Region)	
		Access to	Regional and Local road	ds listed below:	
4.6m	2112	Condamine Road	Sydney Road (MR159), Balgowlah	Burnt Bridge Creek Deviation (MR164), Manly Vale	
		Marrickville Co	ouncil (for State roads ref	Fer to Sydney Region)	
		Access to	Regional and Local road	ds listed below:	
4.6m	2099	May Street	Princes Highway (HW1)	Bedwin Road (MR7017)	
4.6m	7017	Bedwin Road	May Street (MR2099)	Edgeware Road (MR7017)	
4.6m	7017	Edgeware Road	Bedwin Road (MR7017)	Stanmore Road (MR167)	
4.6m		Edinburgh Road	Bedwin Road (MR7017)	Victoria Road (MR2021)	
		•		ds refer to Western Region	)
Access	s to all Regio	onal and Local roads with	in Mid-Western Regiona	l Council area.	
				s refer to Western Region)	
	-			e Council area, except for:	2.4
(1)	Gwyderfiel	d Road – Limited access	at Gwydirfield Road rail	way underpass – Low Clea	rance 3.4m.

Туре	Road No.	Road Name	Starting Point	Finishing Point	Condition
				s refer to Sydney Region	)
Access	to no Regio		n the Mosman Municipal		
Access	to all Regio	•	<b>uncil</b> (for State roads refe in the Murray Shire Cou	•	
			-	refer to South West Regi	ion)
Access	to all Regio		in the Murrumbidgee Sh		(01)
				ls refer to Hunter Region	)
Access	to Regional	and Local roads listed b	elow:		
4.6m		Bell Street	Maitland Street (New England Highway – HW9)	Victoria Street	
4.6m		Market Street	Victoria Street, Muswellbrook	Bridge Street (New England Highway – HW9)	
4.6m		Victoria Street	Bell Street, Muswellbrook	Market Street	
		Nambucca Shire (	Council (for State roads r	refer to Northern Region)	
Access	to Regional	and Local roads listed b	elow:		
4.6m		Asher Street	River Street	Partridge Street	
4.6m		Binalong Way	Yarrawonga Street	Yarrawonga Street	
4.6m		Boundary Street	Princess Street	Pacific Highway	
4.6m		Gumma Close	Yarrawonga Street	End of road	
4.6m		Gumma Road	River Street	Council Depot – 1.4km from Pacific Highway	
4.6m		Kylie Street	Yarrawonga Street	Binalong Way	
4.6m		Partridge Street	Willis Street	Pacific Highway	
4.6m		Pioneer Street	Pacific Highway	Old Coast Road	
4.6m		Princess Street	Winifred Street	Boundary Street	
4.6m		River Street	Pacific Highway	Gumma Road	
4.6m		Upper Warrell Creek Road	Pacific Highway	Yarrawonga Street	
4.6m		Winifred Street	Pacific Highway	Princess Street	
4.6m		Yarrawonga Street	Upper Warrell Creek Road	Kylie Street	

Narrabri Shire Council (for State roads refer to Western Region)

Access to all Regional and Local roads within Narrabri Shire Council area, except for:

(1) Braymont Road – Limited access at Boston Street Bridge over Namoi River – Low Clearance 4.0m.

(2) Eulah Creek Road - Limited access at Bullawa Creek Bridge approx 12km east of Narrabri - Low Clearance

(3) Maitland Street - Limited access at Narrabri Railway Underpass - Low Clearance 4.4m.

(4) Selina Street – Limited access at Railway Overpass approx 500m south of Violet Street – Low Clearance 4.4m.

# **21 December 2012**

Type	Road No.	Road Name	Starting Point	Finishing Point	Condition
Access	to all Regio		Council (for State roads r in the Narrandera Shire C		
Access	to Regional	and Local roads listed b	pelow:		
4.6m	243	Canola Way (Gundagai Grong Grong Road)	Newell Highway (HW17), Grong Grong	Coolamon/ Narrandera Council Boundary near Pamandi Road	
			Council (for State roads	•	
Access	to all Regio		nin the Narromine Shire (		
1 2225	to Dagional	•	<b>Council</b> (for State roads a	refer to Hunter Region)	
		and Local roads listed b			
4.6m	223	Lambton Road	Turton Road (MR326), Broadmeadow	Brunker Road (MR604)	
4.6m	464	Maitland Road	Stewart Avenue (Pacific Highway – HW10), Newcastle West	Industrial Drive (MR316), Mayfield West	
4.6m	603	Carnley Avenue	Charlestown Road (HW23), Kotara	Bridges Road (MR326), New Lambton	
4.6m	604	Belford Street	Brunker Road (MR604), Broadmeadow	Tudor Street (MR604), Hamilton	
4.6m	604	Tudor Street	Belford Street (MR604), Hamilton	Parry Street (MR82), Newcastle West	
4.6m	7772	Darling Street	Parker Street (RR7772), Carrington	Robertson Street (MR7772)	
4.6m	7772	Elizabeth Street	Hannell Street (MR316)	Parker Street (MR7772)	
4.6m	7772	Robertson Street	Darling Street (RR7772), Carrington	Bourke Street	
4.6m		Bourke Street	Robertson Street (RR7772), Carrington	Cowper Street	
4.6m		Broadmeadow Road	Griffiths Road (MR82), Broadmeadow	Clyde Street, Hamilton North	
4.6m		Clyde Street	Broadmeadow Road, Hamilton north	No 46 Clyde Street	
4.6m		Cowper Street	Bourke Street, Carrington	Dennison Street	
4.6m		Dennison Street	Cowper Street, Carrington	End of road	
4.6m		Park Avenue	Northcott Drive (MR326), Kotara	Holding Yards near Searle Street	
4.6m		Parker Street	Elizabeth Street (RR7772), Carrington	End of road	

Туре	Road No.	Road Name	Starting Point	Finishing Point	Condition
Access	to all Regio		ncil (for State roads refer	•	
			ouncil (for State roads re		
Access	to Regional	and Local roads listed b			
4.6m	6	Astill Drive	Northern Distributor Road Orange	Colliers Avenue, Orange	
4.6m	237	Cargo Road	Coronation Drive	Orange/Cabonne Council Boundary	
4.6m	237	Coronation Drive	Mitchell Highway (HW7)	Cargo Road	
4.6m	245	Forest Road	Huntley Road	Sharp Road	
4.6m	573	Burrendong Way	Mitchell Highway	Dawsons Gate Road	
4.6m	892	Northern Distributor Road	Icely Road, Orange	Mitchell Highway, Orange	
4.6m	892	Northern Distributor Road	Leeds Parade Orange	Ophir Road, Orange	
4.6m	892	Northern Distributor Road	Ophir Road, Orange	Icely Road, Orange	
4.6m		Anson Street	Sharpe Road	Gardiner Road	
4.6m		Ash Street	Elsham Avenue	Huntley Road	
4.6m		Canobolas Road	Racecourse Road (MR526)	Ploughmans Lane	
4.6m		Clergate Road	Dawson Gates Road	Peisley Street	
4.6m		Dalton Street	Peisley Street	McLachlan Street	
4.6m		Dawson Gates Road	Burrendong Way (MR573)	Clergate Road	
4.6m		Diary Creek Road	Mitchell Highway (HW7)	Elsham Avenue	
4.6m		Edward Street	Mitchell Highway (Bathurst Road)	McNeilly Avenue	
4.6m		Elsham Avenue	McNeilly Avenue	Leewood Drive	
4.6m		Gardiner Road	Anson Street	Woodward Street	
4.6m		Hanrahan Place	Northern Distributor Road	Northern Distributor Road	
4.6m		Huntley Road	Ash Street	Forest Road (MR245)	
4.6m		Leeds Parade	Margaret Street	Abattoirs (approx 5km from Margaret Street)	
4.6m		Leewood Drive	Elsham Avenue southern entrance	Elsham Avenue northern entrance	
4.6m		Margaret Street	McLachlan Street	Leeds Parade	
4.6m		McLachlan Street	Mitchell Highway (Bathurst Road)	Margaret Street	
4.6m		McNeilly Avenue	Edward Street	Elsham Avenue	
4.6m		Northern Distributor Road	Leeds Parade	Mitchell Highway (HW7)	

Type	Road No.	Road Name	Starting Point	Finishing Point	Condition
4.6m		Peisley Street	Clergate Road	Dalton Street	
4.6m		Ploughmans Lane	Canoblas Road	Cargo Road (MR237)	
4.6m		Racecourse Road	Woodward Street	Canoblas Road	
4.6m		Sharpe Road	Forest Road (MR245)	Anson Street	
4.6m		Strathgrove Way	Clergate Road	Clergate Road end of road	
4.6m		Woodward Street	Gardiner Road	Summer Street (HW7)	
Access	to Regional	Palerang Countries and Local roads listed b	ncil (for State roads refer elow:	to Southern Region)	
4.6m	270	Araluen Road	Bombay Road	Cooma Road (MR270)	
4.6m	270	Captains Flat Road	Briars Sharrow Road	Property 'Carwoola' (approx 4km from Briars Sharrow Road	
4.6m	270	Coghill Road	Wallace Street (MR270)	Bombay Road	
4.6m	270	Cooma Road	Araluen Road, Braidwood	Captains Flat Road (MR270)	
4.6m	7625	Cooma Road	Captains Flat Road (MR270)	Property 'Khan Yunis', Krawaree	
4.6m		Bombay Road	Araluen Road (MR270)	Farringdon Road	
4.6m		Briars Sharrow Road	Hoskinstown Road	Captains Flat Road (MR270)	
4.6m		Columbo Road	Kings Highway (MR51)	Property entrance on left (approx 500m)	
4.6m		Farringdon Road	Bombay Road	Entrance to the 'Jinglemoney' Property	
4.6m		Hoskinstown Road	Trucking Yard Lane	Briars Sharrow Road	
4.6m		Kains Cross Road	Cooma Road (MR7625)	Property entrance (approx 4.5km from Krawaree Road	
4.6m		Monkittee Street	Lascelles Street (MR51)	Cowper Street, entrance to 'Bedervale'	
4.6m		Plains Road	Briars Sharrow Road	Property 'Windermere' (approx 2km from Briars Sharrow Road	
4.6m		Trucking Yard Lane	Kings Highway (MR51)	Hoskinstown Road	
4.6m		Wallace Street	Coghill Road	Lascelles Street (MR51)	

Type	Road No.	Road Name	Starting Point	Finishing Point	Condition
		Parramatta City	Council (for State roads	refer to Sydney Region	)
	-	nal and Local roads with			
	•		l by Victoria Road Park F	Road Parramatta River S	ubiaco Crescent.
		and Local roads listed b			
4.6m	2096	Clyde Street	Rawson Road (MR2096)	Wellington Road (MR2096)	
4.6m	2096	Rawson Road	Woodville Road (MR640)	Clyde Street (MR2096)	
4.6m		Atkins Road	Hope Street	Boronia Street	
4.6m		Berry Street	Sutherland Street	Parramatta Road (HW5)	No exit from Berry Street onto Parramatta Road
4.6m		Boronia Street	Spurway Street	Atkins Road	
4.6m		Briens Road	Old Windsor Road (MR635)	Mons Road	
4.6m		Brodie Street	Victoria Road (MR165)	End of road	Limited access at Victoria Road underpass – Low Clearance 4.3m
4.6m		Colquhoun Street	Devon Street	Unwin Street	
4.6m		Colquhoun Street	Grand Avenue	Devon Street	
4.6m		Devon Street	Colquhoun Street	Durham Street	
4.6m		Durham Street	Grand Avenue	Devon Street	
4.6m		Grand Avenue	James Ruse Drive (MR309)	Thackery Street	
4.6m		High Street	Raymond Street	Marion Street	
4.6m		Hope Street	Wharf Road	Atkins Road	
4.6m		Marsh Street	Parramatta Road (HW5)	Sutherland Street	
4.6m		Raymond Street	Church Street (HW5)	High Street	
4.6m		Shirley Street	Unwin Street	End of road	
4.6m		Spurway Street	Victoria Road (MR165)	Boronia Street	
4.6m		Sutherland Street	Marsh Street	Berry Street	
4.6m		Thackery Street	Grand Avenue	Shell Depot Jack Seatons Depot	
4.6m		Unwin Street	Colquhoun Street	Shirley Street	
	1	Penrith City C	ouncil (for State roads re	fer to Sydney Region)	
Access	to Regional	and Local roads listed b		,	
4.6m	155	Castlereagh Road	Andrews Road (MR2048)	Kurrajong Road (MR184)	
4.6m	2048	Andrews Road	The Northern Road (MR154)	Castlereagh Road (MR155)	
4.6m	7167	Forrester Road	Glossop Street (MR7167)	Dunheved Circuit	

Туре	Road No.	Road Name	Starting Point	Finishing Point	Condition
4.6m	7167	Glossop Street	Great Western Highway (HW5)	Forrester Road (MR7167)	
4.6m	7293	Roper Road	Hewitt Street, Colyton	Carlisle Avenue, Minchinbury	
4.6m		Abel Street	Regentville Road	York Road	
4.6m		Ann Street	Lee Holm Road, Dunheved	Power Street, Dunheved	
4.6m		Appin Place	Charles Street, Dunheved	End of road (approx 125m	
4.6m		Batt Street	Mulgoa Road (MR155)	Regentville Road	
4.6m		Bent Street	Anne Street, Dunheved	Power Street, Dunheved	
4.6m		Charles Street	Dunheved Circuit, Dunheved	Links Road, Dunheved	
4.6m		Christie Street	Dunheved Road (MR7288), Werrington	Forrester Road (MR7167), St Marys	
4.6m		Dunheved Circuit	Links Road, Dunheved	Links Road, Dunheved	
4.6m		Hewitt Street	Great Western Highway (HW5)	Roper Road	
4.6m		James Erskine Drive	Mamre Road	Quarry Road	
4.6m		James Erskine Drive	Quarry Road	End of road	
4.6m		John Morphett Place	Lenore Drive	End of road	
4.6m		Kellet Close	Lockwood Road	End of road	
4.6m		Kiewa Road	Niemur Road, Dunheved	End of road (approx 200m	
4.6m		Kurrajong Road	Glossop Street	Case New Holland Driveway	
4.6m		Lee Holm Road	Power Street, Dunheved	Christie Street, Dunheved	
4.6m		Links Road	Forrester Road (MR7167), Dunheved	End of road (approx 2.9km	
4.6m		Lockwood Road	Templar Road	End of road	
4.6m		Maxim Place	Lee Holm Road, Dunheved	End of road (approx 230m	
4.6m		Niemur Road	Links Road, Dunheved	End of road (appox 730m	
4.6m		Power Street	Narang Place, Dunheved	Christie Street, Dunheved	
4.6m		Quarry Road	James Erskine Drive	End of road	
4.6m		Regentville Road	Batt Street	Abel Street	
4.6m		Sarah Andrews Close	James Erskine Drive	End of road	
4.6m		Severn Street	Dunheved Circuit, Dunheved	Vallance Street, Dunheved	

Туре	Road No.	Road Name	Starting Point	Finishing Point	Condition
4.6m		Templar Road	Lenore Drive	End of road	
4.6m		Tresco Street	Bent Street, Dunheved	Christie Street, Dunheved	
4.6m		Triggs Street	Links Road, Dunheved	End of road (approx 175m	
4.6m		Tyrone Place	Lenore Drive	End of road	
4.6m		Unnamed Road	Lenore Lane	End of road	
4.6m		Unnamed Road	Lenore Lane	End of road	
4.6m		Vallance Street	Dunheved Circuit, Dunheved	Links Road, Dunheved	
4.6m		Warrior Place	Lee Holm Road, Dunheved	End of road (approx 210m	
4.6m		Wordoo Street	Power Street	Forrester Road (MR7167), St Marys	
Access	to all State	<b>Pilliga West State</b> Forest roads listed below		refer to Western Region)	
4.6m		C Line Road	Margos Road	Margos Road	
4.6m		Margos Road	Coonamble Pilliga Road (MR383)	C Line Road	
4.6m		Wangan Road	Coonamble Pilliga Road (MR383)	Halls Road, Pilliga West State Forest Boundary	
4.6m		Western Way	Gwabegar Road (MR329)	Coonamble Pilliga Road (MR383)	
			<b>incil</b> (for State roads refe		
Access	s to no Regio		n the Pittwater Council a		
Access	s to all roads	Port Kembla Ports C listed below within the I		ads refer to Southern Reg	ion)
4.6m		Coal Loader Road	Tom Thumb Road	Port Kembla Road (MR671)	
4.6m		Coal Terminal Road	Port Kembla Road (MR671)	Loop Road Around Coal Terminal	
4.6m		Farrer Road	Tom Thumb Road	Grain Handling Terminal	
4.6m		Morton Way	Tom Thumb Road	Grain Handling Terminal	
4.6m		Tom Thumb Road	Springhill Road (MR581), Coniston	Coal Loader Road, Port Kembla North	
4.6m		Unnamed Road (Berth 103)	Tom Thumb Road	End of road (approx 200m	
4.6m		Unnamed Road (Wileys Road)	Tom Thumb Road	End of road, approx 500m	
4.6m		Yampi Road	Tom Thumb Road	Entrance to Car Handling Terminal	

Туре	Road No.	Road Name	Starting Point	Finishing Point	Condition
		-	•	ads refer to Northern Re	gion)
Access	to Regional	and Local roads listed b	elow:		
4.6m	600	Hastings River Drive	Pacific Highway (HW10)	Ocean Drive (MR600)	Access only permitted when Oxley Highway is closed between Pacific Highway and Ocean Drive.
4.6m	600	Ocean Drive	Hastings River Drive	Lake Road	Access only permitted when Oxley Highway is closed between Pacific Highway and Ocean Drive.
4.6m		Belah Road	Blackbutt Road	Jindalee Road	
4.6m		Blackbutt Road	Lake Road	Belah Road	
4.6m		Bolwarra Road	Blackbutt Road	Jambali Road	
4.6m		Central Road	Lake Road	Milton Circuit (Second Entry)	
4.6m		Jambali Road	Bolwarra Road	Belah Road	
4.6m		Jindalee Road	Belah Road	Pearson's Depot	
4.6m		Lake Road	Ocean Drive (MR600)	Central Road	Access only permitted when Oxley Highway is closed between Pacific Highway and Ocean Drive.
4.6m		Lake Road	Oxley Highway (HW11)	Central Road	
4.6m		Milton Circuit	Central Road	Central Road	
Access	to Regional	Port Stephens ( and Local roads listed b	C <b>ouncil</b> (for State roads r elow:	efer to Hunter Region)	
4.6m	90	Bucketts Way	Pacific Highway (HW10) south of Karuah	Great Lakes/Port Stephens Council Boundary near Limeburners Creek Road	
Access	to Regional	Queanbeyan City and Local roads listed b		refer to Southern Region	)
4.6m		Crawford Street	Uriarra Road	Kings Highway (MR51)	
4.6m		Kendall Avenue	Patterson Parade	Canberra Avenue (MR51)	
4.6m		Patterson Parade	Kendall Avenue	End of road	
4.6m		Uriarra Road	NSW/ACT Border	Crawford Street	
Access	to no Regio	•	Council (for State roads 1 n the Randwick City Cou		
				refer to Northern Region	)
Access	to Regional	and Local roads listed b			
4.6m	145	Casino Coraki Road	Bruxner Highway (HW16)	Pacific Highway (HW10)	

Туре	Road No.	Road Name	Starting Point	Finishing Point	Condition
4.6m	153	Woodburn Evans Head Road	Pacific Highway (HW10)	Golf Links Road	
4.6m		Adams Street	East Coraki Road	Casino Coraki Road (MR145)	
4.6m		Auckrams Road	Bruxner Highway (HW16)	End of road	
4.6m		Boggy Creek Road	Bungawalbin Whiporie Road	Reardons Lane	
4.6m		Broadwater Evans Head Road	Pacific Highway (HW10)	Broadwater Quarry Road	
4.6m		Broadwater Quarry Road	Broadwater Evans Head Road	End of road	
4.6m		Bungawalbin Whiporie Road	Boggy Creek Road	Casino Coraki Road (MR145)	
4.6m		Dargaville Drive	Reynolds Road	Casino Saleyards	
4.6m		Darke Lane	Swan Bay New Italy Road	Reardons Lane	
4.6m		East Coraki Road	Adams Street and Ferry Road	Oaklands Road	
4.6m		Fairy Hill Station Road	Reynolds Road	Casino Regional Livestock Centre approx 10km from Queensland Road	
4.6m		Fletts Lane	Casino Coraki Road (MR145)	Old Ferry Road	
4.6m		Golf Links Road	Woodburn Evans Head Road (MR153)	End of road (approx 1.5km)	
4.6m		Lagoon Road	Casino Coraki Road (MR145)	End of Council Maintained Road (approx 3.86km)	
4.6m		McDonald Road	Fig Tree Lane	End of road	
4.6m		Oaklands Road	Richmond/Lismore Council Boundary	East Coraki Road	
4.6m		Old Ferry Road	Casino Coraki Road (MR145)	Fletts Lane	
4.6m		Perkins Bridge Road	Casino Coraki Road (MR145)	Wagners Road Tatham Greenridge Road	
4.6m		Reardons Lane	Casino Coraki Road (MR145)	Darke Lane	
4.6m		Reynolds Road	Queensland Road, Casino	Fairy Hill Station Road	
4.6m		Rileys Hill Road	Pacific Highway (HW10)	Pacific Highway (HW10)	
4.6m		Rocky Mouth Creek Road	Casino Coraki Road (MR145)	2.3km Just After the Bend	
4.6m		Swampy Creek Road	Casino Coraki Road (MR145)	Casino Coraki Road (MR145)	

Туре	Road No.	Road Name	Starting Point	Finishing Point	Condition
4.6m		Swan Bay New Italy Road	Casino Coraki Road (MR145)	Darke Lane	
4.6m		Swan Bay School Road	Casino Coraki Road (MR145)	End of road	
4.6m		Tomki Tatham Road	Richmond/Lismore Council Boundary	Casino Coraki Road (MR145)	
4.6m		Tomki Tatham Road	Richmond/Lismore Council Boundary	Bruxner Highway (HW16)	
		Rockdale City C	Council (for State roads 1	refer to Sydney Region)	
Access	s to Regional	and Local roads listed b	elow:		
4.6m	2032	West Botany Road	Princes Highway (HW1)	President Avenue (MR667)	
		Ryde City Co	uncil (for State roads ref	Fer to Sydney Region)	
Access	s to Regional	and Local roads listed b	elow:		
4.6m		Arras Parade	Victoria Road (MR165)	Turner Avenue	
4.6m		Princes Street	Turner Avenue	Blaxland Road (MR139)	
4.6m		Turner Avenue	Princes Street	Arras Parade	
4.6m		Wharf Road	Victoria Road (MR165)	Hope Street	
Access	s to Regional	Shellharbour City and Local roads listed b		s refer to Southern Region)	
4.6m		Creole Road	Princes Highway (HW1)	End of road (approx 150m)	
4.6m		Dunmore Road	Shellharbour Road (MR522)	Southern Cross Drive	
4.6m		East West Route	Princes Highway (HW1)	Woollybutt Drive	
4.6m		Industrial Road	Pioneer Drive	Industrial Lane	
4.6m		Myall Way	Princes Highway (HW1)	Rivulet Crescent	
4.6m		Pioneer Drive	New Lake Entrance Road (MR611)	Industrial Road	
4.6m		Rivulet Crescent	Myall Way (Western Junction)	Delta Place	
4.6m		Southern Cross Drive	Dunmore Road	Bass Point Quarry Road	
		Shoalhaven City (	Council (for State roads	refer to Southern Region)	
	s to Regional	and Local roads listed b	elow:		
Access			Dringes Highway	Street Vincent Street	
Access 4.6m		Deering Street	Princes Highway (HW1)		

Туре	Road No.	Road Name	Starting Point	Finishing Point	Condition
Access	to Regional	Singleton Co and Local roads listed b	uncil (for State roads refe	er to Hunter Region)	
4.6m	128	Campbell Street	John Street, Singleton	George Street (New England Highway – HW9), Singleton	
4.6m	128	Durham Road	Glendonbrook Road, Gresford	Bingleburra Road (RR7764), Gresford	
4.6m	128	Glendonbrook Road	Gresford Road, Mitchells Flat	Durham Road, Gresford	
4.6m	128	Gresford Road	Queen Street, Redbournberry	Glendonbrook Road, Mitchells Flat	
4.6m	128	John Street	Ryan Avenue, Singleton	Queen Street	
4.6m	128	Putty Road	Golden Highway (HW27), Mount Thorley	Ryan Street, Singleton	
4.6m	128	Queen Street	John Street, Singleton	Gresford Road, Redbournberry	
4.6m	128	Ryan Avenue	Putty Road, Singleton	John Street	
		Snowy River Shire	e Council (for State roads	refer to Southern Region	)
Access	to Regional	and Local roads listed l	pelow:		
4.6m	585	Middlingbank Road	Kosciuszko Road (MR286)	Kiah Lake Road	
4.6m	7626	The Barry Way	Kosciuszko Road (MR286)	Lee Avenue	
4.6m	7626	The Snowy River Way	Lee Avenue	The Barry Way	
4.6m		Arable Road	Kosciuszko Road (MR286)	Property 'Arable", 869 Arable Road	
4.6m		Baggs Street	Sturgeon Street	Lee Avenue	
4.6m		Bobeyan Road	Snowy Mountains Highway (HW4)	Property "Bolaro", 411 Bobeyan Road	
4.6m		Coolamatong Road	Kosciuszko Road (MR286)	Property "Coolamatong" (approx 4kms.	
4.6m		Crawford Street	Sturgeon Street	Lee Avenue	
4.6m		Dry Plains Road	Snowy Mountains Highway (HW4)	Property "Kalimna", Dry Plains Road	
4.6m		Golden Age Road	The Barry Way	Property "the Diggings"	
4.6m		Kiah Lake Road	Middlingbank Road (MR585)	Property "Kiah Lake".	
4.6m		Lee Avenue	The Barry Way (MR7626)	Crawford Street	
4.6m		Myalla Road	Maffra Road, Cooma	Property "Myalla", 1930 Myalla Road	

Туре	Road No.	Road Name	Starting Point	Finishing Point	Condition
4.6m		Old Adaminaby Cemetery Road	Snowy Mountains Highway (HW4)	Property "Moorebank", 407 Old Adaminaby Cemetery Road	
4.6m		Old Adaminaby Road	Snowy Mountains Highway (HW4)	Property "Gooradee", 210 Old Adaminaby Road	
4.6m		Sturgeon Street	Crawford Street	Baggs Street	
4.6m		The Barry Way	Snowy Valley Way (MR7626)	Golden Age Road	
4.6m		Yaouk Road	Snowy Mountains Highway (HW4)	Property "Fontenoy", 3206 Yaouk Road.	

Strathfield Municipal Council (for State roads refer to Sydney Region)

Access to all Regional and Local roads within:

(1) Chullora Industrial Area.

Access to Regional and Local roads listed below:

4.6m	7062	Cosgrove Road	Liverpool Road (HW2)	Punchbowl Road (MR549)
4.6m		Ford Street	Roberts Road (MR200)	Wentworth Street
4.6m		Gould Street	Liverpool Road (HW2)	End of road
4.6m		Mayvic Street	Roberts Road (MR200)	Wentworth Street
4.6m		Naughton Street	Roberts Road (MR200)	Wentworth Street
4.6m		Wentworth Street	Roberts Road (MR200)	End of road

Sutherland Shire Council (for State roads refer to Sydney Region)

Access to Regional and Local roads listed below:

Ассель	to Regiona	i and Local loads listed b			
4.6m		Atkinson Road	Parraweena Road	End of Atkinson Road	
4.6m		Bath Street	Princes Highway (HW1)	Waratah Street	
4.6m		Oak Road	Princes Highway (HW1)	Waratah Street	
4.6m		Parraweena Road	Port Hacking Road (MR669)	Atkinson Road	
4.6m		Waratah Street	Princes Highway (HW1)	Oak Road	
		Sydney City Co	ouncil (for State roads re	fer to Sydney Region)	
Access	to Regiona	l and Local roads listed b	elow:		
4.6m	2008	Bourke Street	Botany Road (MR170)	McEvoy Street (MR528)	
4.6m	7008	Bourke Street	Lachlan Street (MR528)	Phillip Street, Waterloo	
4.6m	7017	Burrows Road	Campbell Road (MR7017)	Canal Road Ricketty Street (MR183)	

Туре	Road No.	Road Name	Starting Point	Finishing Point	Condition
4.6m	7017	Campbell Road	Euston Road	Burrows Road (MR7017)	
4.6m	7061	Bourke Road	Huntley Street (7061)	Collins Street, Beaconsfield	
4.6m	7312	Hickson Road	Sussex Street (MR7312)	Darling Harbour Ports	
4.6m	7312	Sussex Street	Western Dist (MR165)	Hickson Road (MR7312)	
4.6m		Bourke Road	Collins Street, Beaconsfield	Botany Road (MR170)	
4.6m		Bourke Road	Gardeners Road (MR183)	Huntley Street (7061)	
4.6m		Epsom Road	Link Road	Botany Road (MR170)	
4.6m		Link Road	South Dowling Street	Epsom Road	
		Sydney Ports Cor	poration (for State roads	s refer to Sydney Region)	
Access	to all roads	within the Sydney Ports	Corporation Area:		
		•		s refer to Northern Region	)
Access	to Regional	and Local roads listed b	elow:	· · · · · · · · · · · · · · · · · · ·	
4.6m	105	Tamworth Nundle Road	New England Highway (HW9)	Jenkins Road	
4.6m	106	Nundle Wallabadah Road	Tamworth Nundle Road (MR105)	New England Highway (HW9)	
4.6m	132	Bundarra Barraba Road	Walcha Inverell Road (MR73)	Tamworth Yetman Road (MR63)	
4.6m	357	Rangari Road	Manilla Street (MR63)	Tamworth/Gunnedah Council Boundary – 6km west of Marathon Road	
4.6m	7707	Church Street	Goonoo Goonoo Road (MR7707)	Ebsworth Street (MR7707)	
4.6m	7707	Ebsworth Street	Church Street (MR7707)	Oxley Highway (HW11)	
4.6m	7707	Goonoo Goonoo Road	Church Street (MR7707)	Vera Street/Scott Road (HW9)	
4.6m	7718	Forest Way	Topdale Road	Nundle Barry Road	
4.6m		Armstrong Street	Goddard Lane	End of Seal 300m	
4.6m		Armstrong Street	Phoenix Street	End of Seal 120m	
4.6m		Banoon Road	Borah Vale Road	4km north of Borah Vale Road	
4.6m		Barnes Street	Crown Street	Ebsworth Street	
4.6m		Barraba Street	Tamworth Road (MR63)	Namoi River Road	
4.6m		Borah Crossing Road	Corella Road	Rangari Road (MR357)	
4.6m		Borah Road	Rangari Road (MR357)	Hobden Road	

Туре	Road No.	Road Name	Starting Point	Finishing Point	Condition
4.6m		Borah Vale Road	Longarm Road	Banoon Road	
4.6m		Bowlers Lane	Oxley Highway	Bellata Gold Manufacturing Plant, 1km North	
4.6m		Britten Road	Jewry Street	Entrance to Tamworth Jockey Club 600m West	
4.6m		Burgmanns Lane	New England Highway (HW9)	Werris Creek Road (MR130)	
4.6m		Corella Road	Rangari Road (MR357)	Milliwindi Lane	
4.6m		Crown Street	Barnes Street	Ebsworth Street	
4.6m		Dampier Street	Jewry Street	Oxley Highway (HW11)	
4.6m		Ebsworth Street	Bridge Street/Oxley Highway (HW11)	Plain Street	
4.6m		Ebsworth Street	Plain Street	Jewry Street	
4.6m		Goddard Avenue	Wallamore Road	Oxley Highway	
4.6m		Higgins Street	McDonald Road	Rushes Creek Road (RR7711)	
4.6m		Hobden Road	Borah Road	Longarm Road	
4.6m		Jack Smyth Drive	New England Highway	Roundabout at the Intersection of Jack Smyth Drive and the Ringers Road	
4.6m		Jewry Street	Tamworth Yetman Road (MR63)	Dampier Street	
4.6m		Keepit Dam Road	Rushes Creek Road (RR7711)	Tamworth/Gunnedah Council Boundary	
4.6m		Klori Road	Tamworth Road (MR63)	Somerton Road	
4.6m		Longarm Road	3.6km north of Borah Vale Road (Former Barraba Council Boundary)	Tamworth/Gunnedah Council Boundary	
4.6m		McDonald Street	Rangari Road (MR357)	Higgins Street	
4.6m		Middlebrook Road	New England Highway (HW9)	Goonoo Goonoo Station Cattle Yards (approx 14km)	
4.6m		Milliwindi Lane	Corella Road	Wahroonga (approx 450m South)	
4.6m		Namoi River Road	Barraba Street	Strathfield Road	
4.6m		Nundle Barry Road	Jenkins Road	Barry	
4.6m		Phoenix Street	Goddard Lane	End of Seal 700m	
4.6m		Sandy Road	New England Highway (HW9)	49-55 Sandy Road, 2.3 Kilometres east of HW9	

	1		1		
Туре	Road No.	Road Name	Starting Point	Finishing Point	Condition
4.6m		Somerton Road	Tamworth Road (MR63)	Eloura – end of Seal	
4.6m		South Street	Tamworth Road (MR63)	Rushes Creek Road (RR7711)	
4.6m		Strafford Street/Halls Creek Road	Tamworth Road (MR63)	Bungendore Spur Road	
4.6m		Strathfield Road	Namoi River Road	Crow Mountain Road	
4.6m		Wallamore Road	Dampier Street	Gidley Siding Lane	
4.6m		Wirraway Street	Beaufort Street	Jewry Street	
		Temora Shire Co	uncil (for State roads refe	er to South West Region)	
Access	to Regional	and Local roads listed b	elow:		
4.6m	241	Gunning Boorowa Young Temora Road	Old Junee Nyngan Road (MR57)	Temora/Young Council Boundary near Grogan Road	
4.6m		Porters Lane	Burley Griffin Way (MR84)	Jindalee Feedlot (approx 3kms from Burley Griffin Way (MR84)	
		Tenterfield Shire	Council (for State roads	refer to Northern Region)	
Access	to Regional	and Local roads listed b	elow:		
4.6m	16	Bruxner Highway	New England Highway (HW9), north west of Tenterfield	Inverell/Tenterfield Council Boundary	
4.6m	189	Legume/Qld Border	Tenterfield- Woodenbong Road (MR622)	NSW/Qld State Border	
4.6m	622	Mount Lindsay Road	Summerland Way (MR83)	New England Highway (HW9)	
	1	The Hills Shire (	Council (for State roads a	refer to Sydney Region)	
Access	s to Regional	and Local roads listed b	elow:		
4.6m	182	Sackville Road	Wisemans Ferry Road (MR181)	Wilberforce Road (MR503)	
4.6m	7471	Carrington Road	Showground Road (MR157)	Victoria Avenue	
		Tumbarumba Shire	Council (for State roads	refer to South West Regio	on)
Access	to Regional	and Local roads listed b	elow:		
4.6m	627	Alpine Way	Tumbarumba Murray River Road (MR628)	NSW/Vic Border	
4.6m	628	Tumbarumba Murray River Road	Alpine Way (MR627)	Jingellic Gilmore Road (MR85)	
		Tumut Shire Cou	incil (for State roads refe	r to South West Region)	
Access	to Regional	and Local roads listed b	elow:		
4.6m	280	Wondalga Tumblong Road	Jingellic-Gilmore Road (MR85)	Snowy Mountains Highway (HW4)	
4.6m	280	Wondalga Tumblong Road	Tumut Street	Hume Highway	

Туре	Road No.	Road Name	Starting Point	Finishing Point	Condition
4.6m		Bachelor Valley Way	Snowy Mountains Highway (HW4)	Visy Pulp & Paper Facility	
			uncil (for State roads ref	er to Northern Region)	
Access	s to Regional	and Local roads listed b	elow:		
4.6m	142	Alma Street	Wollumbin Street (MR142)	Tweed Valley Way (MR679)	
4.6m	142	Kyogle Road	Riverview Street (MR142)	Bakers Road	
4.6m	142	Riverview Street	High School Road	Wollumbin Street (MR142)	
4.6m	142	Wollumbin Street	Riverview Street (MR142)	Alma Street	
4.6m	143	Queensland Road	Murwillumbah Road	Tomewin Road	
4.6m	399	Numinbah Road	Queensland Road (MR143)	Nobbys Creek Road (MR399)	
4.6m	450	Cudgera Creek Road	Pacific Highway (HW10)	Pottsville Road	
4.6m	679	Tweed Valley Way	Pacific Highway (HW10) Chinderah off ramp	Pacific Highway (HW10) Yelgun Motorway	
4.6m		Bakers Road	Stockers Road	Kyogle Road	
4.6m		Bartletts Lane	Tweed Valley Way	Leddays Creek Road	
4.6m		Boyds Lane	Dulguigan Road	Hoop Pine Road	
4.6m		Brisbane Street	Wollumbin Street	Elizabeth Street	
4.6m		Brooks Road	Numinbah Road	Baromi Road	
4.6m		Bryants Road	Tumbulgum Road	End of road	
4.6m		Buchanan Street	Tweed Valley Way	End of road	
4.6m		Byangum Road	Wollumbin Street	North Arm Road	
4.6m		Cane Road	Tweed Valley Way	Queensland Road (MR143)	
4.6m		Chinderah Bay Drive	Fingal Road off ramp (HW10)	Waugh Street	
4.6m		Clothiers Creek Road	McLeod Street	Norths Lane	
4.6m		Clothiers Creek Road	Rosewood Avenue	Raven Place	
4.6m		Commercial Road	Wollumbin Street	End of road	
4.6m		Dulguigan Road	McAuleys Road	Tomewin Road	
4.6m		Duranbah Road	Environ Road	Cudgen Road	
4.6m		Environ Road	Clothiers Creek Road	Duranbah Road	
4.6m		Hulls Road	Tweed Valley Way (MR679)	End of road	
4.6m		Kellehers Road	Pottsville Road	End of road	
4.6m		Leddays Creek Road	Tweed Valley Way (MR679)	Bartletts Road	

Туре	Road No.	Road Name	Starting Point	Finishing Point	Condition
4.6m		McAuleys Road	Dulguigan Road	Terranora Road (MR541)	
4.6m		McLeods Street	Cane Street	Sugar Mill approx 400m north of Tweed Valley Way	
4.6m		Mistral Road	Tweed Valley Way (MR679)	Stokers Road	
4.6m		Nobbys Creek Road	Numinbah Road	Birrigan Close	
4.6m		Norths Lane	Clothiers Creek Road	Environ Road	
4.6m		Old Lismore Road	Tyalgum Road	End of road	
4.6m		Park Avenue	Byangum Road	Kyogle Road (MR142)	
4.6m		Pottsville Road	Tweed Valley Way (MR679)	Cudgera Creek Road (MR450)	
4.6m		Quans Lane	Tumbulgum Road	End of road	
4.6m		Racecourse Road	Cane Road	North to end of road	
4.6m		Rayles Lane	McAuleys Road	End of road	
4.6m		Reserve Creek Road	Tweed Valley Way	Cudgera Creek Road	
4.6m		Rosewood Avenue	Clothiers Creek Road	Tweed Coast Road (MR450)	
4.6m		Round Mountain Road	Reserve Creek Road	Tweed Coast Road (MR450)	
4.6m		Saunders Lane	Environ Road	Bartletts Road	
4.6m		Stockers Road	Tweed Valley Way (MR679)	Mistral Road	
4.6m		Tumbulgum Road	Racecourse Road	North to Tumbulgum Deadend	
4.6m		Tyalgum Road	Kyogle Road (MR142)	Old Lismore Road	
4.6m		Urliup Road	Dulguigan Road	Braemar Place	
4.6m		Warwick Park Road	Pottsville Road	End of road	
4.6m		Waugh Street	Chinderah Bay Drive	Pacific Highway (HW10)	
4.6m		Wooyung Road	Tweed Valley Way (MR679)	Tweed Coast Road	
		Unincorporated	Area (for State roads re	fer to Western Region)	
Access	to all Regio		in the Unincorporated A		
Access	to Regional	Upper Hunter Shin and Local roads listed b		ls refer to Hunter Region)	
4.6m	105	Gundy Road	New England Highway (HW9), Scone	Scone to Nundle Road, Gundy	
4.6m	618	Vinegaroy Road	Marrangaroo Mullaley Road (MR55)	Golden Highway (HW27)	
4.6m		Isaacs Creek Road	Pages Creek Road	Jenkins Street	
4.6m		Jenkins Street	Isaacs Creek Road	Waverly Road, Timor	

NEW SOUTH WALES GOVERNMENT GAZETTE No. 130

Туре	Road No.	Road Name	Starting Point	Finishing Point	Condition
4.6m		Muffett Street	New England Highway (HW9), Scone,	Scone Saleyards (1.5km from New England Highway)	
4.6m		Pages Creek Road	Scone to Nundle Road, Ellerston	Isaacs Creek Road	
4.6m		Scone to Nundle Road	Gundy Road, Gundy	Moonan Brook Road, Moonan Flat	
4.6m		Scone to Nundle Road	Moonan Brook Road, Moonan Flat	Pages Creek Road, Ellerston	
4.6m		Timor Road	Waverly Road, Timor	New England Highway (HW9), Blandford	
	1	Upper Lachlan Shir	e Council (for State road	s refer to Southern Regio	n)
Access	to Regional	and Local roads listed b	elow:		
4.6m	52	Sutton Road	Goulburn-Ilford Road (MR54)	Federal Highway (HW3), northbound offload ramp	
4.6m	241	Gunning Boorowa Young Temora Road	Yass Street, Gunning	Boorowa/Lachlan Council Boundary	
4.6m	248	Crookwell Boorowa Road	Crookwell Road (MR54)	Upper Lachlan/ Boorowa Council Boundary	
	1	Uralla Shire Co	uncil (for State roads ref	er to Northern Region)	
Access	s to all Regio	onal and Local roads with	nin the Uralla Shire Coun	cil area.	
Access	s to all Regio		<b>Incil</b> (for State roads refended in the Urana Shire Coun	-	
Access	s to Regional	Wagga Wagga City and Local roads listed b		refer to South West Regio	n)
4.6m	211	Holbrook Wagga Wagga Road	Sturt Highway (HW14)	Hume Highway (HW2)	
4.6m	240	Coolamon Ardlethan Road	Olympic Highway (MR78), Wagga Wagga	Coolamon/Wagga Wagga Council Boundary near Boundary Road	
4.6m	384	Tumbarumba Road	Gregadoo East Road	Tywong Street, Ladysmith	
4.6m	384	Tumbarumba Wagga Wagga Road	Sturt Highway (HW14)	Hume Highway (HW2)	
4.6m	384	Tumbarumba Wagga Wagga Road	Tumbarumba Little Billabong Road (MR284)	Hume Highway (HW2)	
4.6m	384	Tumbarumba Wagga Wagga Road	Tumbarumba Road	Hume Highway (HW2)	
4.6m	543	The Rock Coolamon Road	Lockhart Road	Wagga Wagga/ Lockhart Council Boundary near South Boundary Road	

#### 5202

Туре	Road No.	Road Name	Starting Point	Finishing Point	Condition
4.6m	543	The Rock Coolamon Road	Sturt Highway	Coolamon/Wagga Wagga Council Boundary near Boundary Road	
4.6m		Bachali Street	Lewington Street	End of road	
4.6m		Bakers Lane	Edison Road	Sturt Highway (HW14)	
4.6m		Blaxland Road	Sturt Highway (HW14)	Copland Street	
4.6m		Bomen Road	Dampier Street	Olympic Highway (MR78)	
4.6m		Byrnes Road	Oura Road	Junee/Wagga Wagga City Council Boundary	
4.6m		Chaston Street	Dobney Avenue	Mortimer Place	
4.6m		Copland Street	Tasman Road	Blaxland Road	
4.6m		Crompton Road	Livingston Gully Road	A Distance of 4km Northwest	
4.6m		Dampier Street (Bomen Road)	Byrnes Road	Bomen Road	
4.6m		Dangar Place	Edison Road	Southern end of Cul- De-Sac of Street	
4.6m		Dobney Avenue	Pearson Street	Urana Street West	
4.6m		Dobney Avenue	Sturt Highway (HW14)	Pearson Street	
4.6m		Downside to Sheppards Siding Road	Wagga Wagga to Coolamon Road (MR240)	Olympic Highway (MR78)	
4.6m		Edison Road	Tasman Road	Bakers Lane	
4.6m		Eunony Bridge Road	Sturt Highway (HW14)	Oura Road	
4.6m		Glenfield Road	Pearson Street	Holbrook Road	
4.6m		Gregadoo East Road	Livingston Gully Road	Tumbarumba Road (MR384)	
4.6m		Hereford Street	Lewington Street	End of road	
4.6m		Holbrook Road	Glenfield Road/ Red Hill Road Roundabout	Holbrook Road & Bourke Street Intersection (MR211)	
4.6m		Lawson Street	Sturt Highway (HW14)	Copland Street	
4.6m		Lewington Street	Bomen Road	Webb Street	
4.6m		Livingston Gully Road	Crompton Road	Gregadoo East Road	
4.6m		Mortimer Place	Chaston Street	End of road	
4.6m		Oura Road	Eunony Bridge Road	Byrnes Road	
4.6m		Pearson Street	Sturt Highway (HW14)	Urana Street	

Туре	Road No.	Road Name	Starting Point	Finishing Point	Condition
4.6m		Rabaul Place	Urana Street (West)	End of road	
4.6m		Say Street	Copland Street	Schiller Street	
4.6m		Schiller Street	Tasman Road	Lawson Street	
4.6m		Shepherds Siding Road	Olympic Highway (MR78)	Byrnes Road	
4.6m		Sydney Street	HW2 Hume Highway/ Mates Gully Road, south of Tarcutta	HW2 Hume Highway north of Tarcutta	
4.6m		Tasman Road	Sturt Highway (HW14)	Edison Road	
4.6m		The Gap Hall to Downside Road	Wagga Wagga to Coolamon Road (MR240)	The Gap Road	
4.6m		Travers Street	Moorong Street (Olympic Highway (MR78))	Fitzmaurice Street	
4.6m		Tywong Street, Ladysmith	Tumbarumba Road (MR384)	670 Metres to the Western Extent of the Road	
4.6m		Urana Street (West)	Dobney Avenue	Pearson Street Road Reserve	
4.6m		Webb Street	Lewington Street	East and west end of road	
4.6m		Wentworth Street	Lawson Street	Blaxland Road	
		Wakool Shire Co	uncil (for State roads ref	er to South West Region)	
Access	to all Regio	onal and Local roads with	nin the Wakool Shire Cou	incil area.	
Access	to all Regio		ouncil (for State roads re ne Walcha Shire Council	-	
Access	to all Regio	e	<b>ouncil</b> (for State roads renarcing the Walgett Shire Cou	e ,	
			ouncil (for State roads re		
Access	to all Regio		nin the Warren Shire Cou		
1 00000	to no Pagio	8	<b>uncil</b> (for State roads ref n the Warringah Council		
Access	to no Regio		-		
Access	to all Regio		nin Warrumbungle Shire	ds refer to Western Regior Council area.	1)
				ls refer to Sydney Region)	)
Access	to no Regio	• •	n the Waverley Municipa	••••	,
		Weddin Shire C	ouncil (for State roads re	efer to Western Region)	
Access	to all Regio		nin the Weddin Shire Cou	•	
	-	onal and Local roads with	uncil (for State roads ref	il area, except for:	
	-		-	vay underpass – Low Clea	
(2)	Farnham R	oad – Limited access at l	Farnham Road railway ur	derpass – Low Clearance	4.4m.
				efer to South West Region	)
Access	to all Regic	nal and Local roads with	in the Wentworth Shire (	Council area.	

Access to all Regional and Local roads within the Wentworth Shire Council area.

	<b>D</b> 111			<b>T</b> I I I <b>D</b> I	a u i
Туре	Road No.	Road Name	Starting Point	Finishing Point	Condition
Acces	s to Regional	Willoughby City and Local roads listed b	<b>Council</b> (for State roads	refer to Sydney Region)	
4.6m	2092	Edinburgh Road	Eastern Valley Way (MR599)	Alpha Road (MR2092)	
4.6m	2092	Mowbray Road	High Street	Pacific Highway (HW10)	
4.6m		Clarendon Street	Dickson Avenue	Hotham Parade	
4.6m		Clegg Street	Herbert Street	Reserve Road	
4.6m		Dickson Avenue	Reserve Road	Clarendon Street	
4.6m		Edinburgh Road	Alpha Road (MR2092)	High Street	
4.6m		Frederick Street	Reserve Road	Herbert Street	
4.6m		Herbert Street	Pacific Highway (HW10)	Clegg Street	
4.6m		High Street	Edinburgh Road	Mowbray Road (MR2092)	
4.6m		Hotham Parade	Clarendon Street	McLachlan Avenue	
4.6m		Marden Street	McLachlan Avenue	End of road	
4.6m		McLachlan Avenue	Hotham Parade	Marden Street	
4.6m		Reserve Road	Gore Hill Freeway (MR651)	Frederick Street	
		Wingecarribee Shir	e Council (for State road	s refer to Southern Regio	on)
Access	s to Regional	and Local roads listed b	pelow:		
4.6m	258	Old Hume Highway	Moss Vale Road (MR260) Clocktower, Mittagong	Northbound offload ramp from Hume Highway (HW2), Welby	
4.6m	372	Berrima Road	Taylor Avenue	Douglas Road	
4.6m	372	Medway Road	Hume Highway (HW2)	Mereworth Road/ Old Hume Highway (MR645)	
4.6m					
	372	Taylor Avenue	Mereworth Road (MR645)	Berrima Road (MR372)	
4.6m	372 372	Taylor Avenue Waite Street/Berrima Road			
4.6m 4.6m		Waite Street/Berrima	(MR645) Illawarra Highway	(MR372) Douglas Road,	
	372	Waite Street/Berrima Road	(MR645) Illawarra Highway (HW25), Moss Vale Medway Road	(MR372) Douglas Road, Berrima Hume Highway	
4.6m	372	Waite Street/Berrima Road Old Hume Highway	(MR645) Illawarra Highway (HW25), Moss Vale Medway Road (MR372)	(MR372) Douglas Road, Berrima Hume Highway (HW2) Hardie Dux (approx 920m from Douglas	
4.6m 4.6m 4.6m	372 645	Waite Street/Berrima Road Old Hume Highway Collins Road Douglas Road	(MR645)Illawarra Highway (HW25), Moss ValeMedway Road (MR372)Douglas RoadBerrima Road (MR372)Council (for State roads	(MR372)Douglas Road, BerrimaHume Highway (HW2)Hardie Dux (approx 920m from Douglas Road)Collins Road	)

Туре	Road No.	Road Name	Starting Point	Finishing Point	Condition
4.6m	610	Wilton Road	Appin Road (MR177)	Macarthur Water Treatment Plant	
4.6m	620	Remembrance Drive	Hume Highway (HW2)	Wollondilly/Camden Council Boundary	
4.6m		Burke Street	Church Street (MR177)	King Street	
4.6m		Cataract Road	Wilton Road (MR610)	Baines Masonry Blocks Brickworks (approx 60m from Wilton Road)	
4.6m		Finns Road	Menangle Road (MR95)	Remembrance Drive (MR620)	
4.6m		King Street	Burke Street	East to end of road	
4.6m		Technology Drive	Wilton Road (MR610)	End of road	
			Council (for State roads i	refer to Southern Region	)
		and Local roads listed b	1	a 1 -	
4.6m	1	Princes Highway	Five Islands Road, Unanderra	Southern Freeway (M1 Princes Motorway), Yallah	
4.6m	613	Northcliffe Drive	Princes Highway (HW1)	King Street (MR522)	
4.6m	678	Old Princes Highway	Northbound ramps Southern Freeway (M1 Princes Motorway)	Southern Freeway (M1 Princes Motorway)	
4.6m	678	Old Princes Highway	Southern Freeway (M1 Princes Motorway)	Lawrence Hargrave Drive	
4.6m		Christy Drive	Old Port Road (MR295)	No. 6 Jetty	No Left Turn from Christy Drive to Old Port Road
4.6m		Reddalls Road	West Dapto Road, Kembla Grange	Lot 32 Reddalls Road, Kembla Grange	
4.6m		University Avenue	Southern Freeway (M1 Princes Motorway) offload ramp	Graham Avenue	
4.6m		West Dapto Road	Princes Highway (HW1), Kembla Grange	Reddalls Road, Kembla Grange	
		-	al Council (for State roa		n)
Access	s to no Regio		n the Woollahra Municipa		
Access	s to Regional	Wyong Shire C and Local roads listed b	<b>ouncil</b> (for State roads reelow:	efer to Hunter Region)	
4.6m	7758	Enterprise Drive	Wyong Road (MR335), Berkeley Vale	Corella Close	
4.6m		Anzac Road	Pacific Highway (HW10), Tuggerah	Gavenlock Road	

Туре	Road No.	Road Name	Starting Point	Finishing Point	Condition
4.6m		Burnet Road	Sparks Road (MR509), Warnervale	Woolworths Way	
4.6m		Corella Close	Enterprise Drive (RR7758), Berkeley Vale	Sanitarium Road	
4.6m		Gavenlock Road	Anzac Road, Tuggerah	No 53 Gavenlock Road	
4.6m		Pacific Highway	Sydney Newcastle Freeway (M1 Pacific Motorway), Ourimbah	Wyong Road (MR335), Tuggerah	
4.6m		Sanitarium Road	Corella Close, Berkeley Vale	End of road	
4.6m		Warren Road	Burnet Road, Warnervale	Woolworths Way	
4.6m		Woolworth Way	Burnet Road, Warnervale	End of road	
		Yass Valley Cou	ncil (for State roads refer	to South West Region)	
Access	s to Regional	and Local roads listed b	elow:		
4.6m	7610	Yass Valley Way	Barton Highway (HW15)	Yass Valley Saleyards	
4.6m	7610	Yass Valley Way	Hume Highway (HW2 – near Service Centre)	Black Range Road	
4.6m		Black Range Road	Yass Valley Way (MR7610)	Bellvale' Stock Yard (approx 1.3km south west along Black Range Road	
		Young Shire Cou	incil (for State roads refe	r to South West Region)	
	-		nin the Young Shire Coun	•	
(1)	Lovell Stre	et from Nasmyth Street -	- railway underpass – Lov	w Clearance 4.2m.	

## Department of Trade and Investment, Regional Infrastructure and Services

#### MINERAL RESOURCES

NOTICE is given that the following applications have been received:

#### **EXPLORATION LICENCE APPLICATIONS**

(T12-1290)

No. 4732, YOUNG JESS PTY LTD (ACN 102 915 337), area of 6 units, for Group 2, dated 12 December 2012. (Sydney Mining Division).

#### (T12-1291)

No. 4733, KINGSGATE BOWDENS PTY LIMITED (ACN 009 250 051), area of 100 units, for Group 1, dated 13 December 2012. (Orange Mining Division).

#### (T12-1292)

No. 4734, THOMSON RESOURCES LTD (ACN 138 358 728), area of 6 units, for Group 1, dated 14 December 2012. (Cobar Mining Division).

#### MINING LEASE APPLICATION

#### (T12-1215)

No. 434, KBL MINING LIMITED (ACN 129 954 365), area of about 6.059 hectares, for the purpose of stockpiling or depositing of overburden, ore or tailings, dated 13 September 2012. (Orange Mining Division).

#### The Hon. CHRIS HARTCHER, M.P., Minister for Resources and Energy

NOTICE is given that the following applications have been granted:

#### EXPLORATION LICENCE APPLICATIONS (T12-1080)

No. 4533, now Exploration Licence No. 8026, EJ RESOURCES PTY LTD (ACN 157 904 437), Counties of Cunningham and Gipps, Map Sheet (8331), area of 38 units, for Group 1, dated 30 November 2012, for a term until 30 November 2014.

#### (T12-1081)

No. 4534, now Exploration Licence No. 8027, EJ RESOURCES PTY LTD (ACN 157 904 437), County of Gipps, Map Sheet (8331, 8430, 8431), area of 56 units, for Group 1, dated 30 November 2012, for a term until 30 November 2014.

#### (T12-1082)

No. 4535, now Exploration Licence No. 8028, EJ RESOURCES PTY LTD (ACN 157 904 437), County of Robinson, Map Sheet (8034, 8035), area of 94 units, for Group 1, dated 30 November 2012, for a term until 30 November 2014.

#### (T12-1083)

No. 4536, now Exploration Licence No. 8029, EJ RESOURCES PTY LTD (ACN 157 904 437), Counties of Booroondarra and Robinson, Map Sheet (7934, 7935, 8034, 8035), area of 96 units, for Group 1, dated 30 November 2012, for a term until 30 November 2014.

#### (T12-1084)

No. 4537, now Exploration Licence No. 8030, EJ RESOURCES PTY LTD (ACN 157 904 437), Counties of Booroondarra and Robinson, Map Sheet (7934, 8034), area of 90 units, for Group 1, dated 30 November 2012, for a term until 30 November 2014.

#### (T12-1085)

No. 4538, now Exploration Licence No. 8031, EJ RESOURCES PTY LTD (ACN 157 904 437), County of Booroondarra, Map Sheet (7934), area of 48 units, for Group 1, dated 30 November 2012, for a term until 30 November 2014.

#### (T12-1086)

No. 4539, now Exploration Licence No. 8032, EJ RESOURCES PTY LTD (ACN 157 904 437), County of Canbelego, Map Sheet (8235), area of 82 units, for Group 1, dated 30 November 2012, for a term until 30 November 2014.

#### (T12-1087)

No. 4540, now Exploration Licence No. 8033, EJ RESOURCES PTY LTD (ACN 157 904 437), Counties of Canbelego and Flinders, Map Sheet (8234, 8235), area of 72 units, for Group 1, dated 30 November 2012, for a term until 30 November 2014.

#### (T12-1088)

No. 4541, now Exploration Licence No. 8034, EJ RESOURCES PTY LTD (ACN 157 904 437), County of Yanda, Map Sheet (7936), area of 94 units, for Group 1, dated 30 November 2012, for a term until 30 November 2014.

#### (T12-1089)

No. 4542, now Exploration Licence No. 8035, EJ RESOURCES PTY LTD (ACN 157 904 437), County of Yanda, Map Sheet (7935), area of 96 units, for Group 1, dated 30 November 2012, for a term until 30 November 2014.

#### (T12-1090)

No. 4543, now Exploration Licence No. 8036, EJ RESOURCES PTY LTD (ACN 157 904 437), County of Yanda, Map Sheet (7935), area of 78 units, for Group 1, dated 30 November 2012, for a term until 30 November 2014.

#### (T12-1091)

No. 4544, now Exploration Licence No. 8037, EJ RESOURCES PTY LTD (ACN 157 904 437), Counties of Robinson and Yanda, Map Sheet (7935), area of 65 units, for Group 1, dated 30 November 2012, for a term until 30 November 2014.

#### (T12-1092)

No. 4545, now Exploration Licence No. 8038, EJ RESOURCES PTY LTD (ACN 157 904 437), County of Blaxland, Map Sheet (8031, 8131), area of 87 units, for Group 1, dated 30 November 2012, for a term until 30 November 2014.

#### (T12-1093)

No. 4546, now Exploration Licence No. 8039, EJ RESOURCES PTY LTD (ACN 157 904 437), Counties of Blaxland and Dowling, Map Sheet (8031, 8131), area of 92

units, for Group 1, dated 30 November 2012, for a term until 30 November 2014.

#### (T12-1095)

No. 4548, now Exploration Licence No. 8040, EJ RESOURCES PTY LTD (ACN 157 904 437), Counties of Canbelego and Cowper, Map Sheet (8235), area of 100 units, for Group 1, dated 30 November 2012, for a term until 30 November 2014.

#### (T12-1096)

No. 4549, now Exploration Licence No. 8041, EJ RESOURCES PTY LTD (ACN 157 904 437), Counties of Dowling and Nicholson, Map Sheet (8030, 8130), area of 91 units, for Group 1, dated 30 November 2012, for a term until 30 November 2014.

#### (T12-1098)

No. 4551, now Exploration Licence No. 8042, EJ RESOURCES PTY LTD (ACN 157 904 437), Counties of Blaxland and Dowling, Map Sheet (8131), area of 100 units, for Group 1, dated 30 November 2012, for a term until 30 November 2014.

The Hon. CHRIS HARTCHER, M.P., Minister for Resources and Energy

NOTICE is given that the following application has been withdrawn:

#### **EXPLORATION LICENCE APPLICATION**

#### (T12-1282)

No. 4724, SANDFIRE RESOURCES NL (ACN 105 154 185), County of Gordon, County of Kennedy and County of Narromine, Map Sheet (8532). Withdrawal took effect on 17 December 2012.

The Hon. CHRIS HARTCHER, M.P., Minister for Resources and Energy

NOTICE is given that the following applications for renewal have been received:

#### (11-1560)

Authorisation No. 81, TOYOTA TSUSHO MINING (AUSTRALIA) PTY LIMITED, CHUBU ELECTRIC POWER INTEGRA PTY LTD (ACN 149 527 971), JFE STEEL AUSTRALIA (GC) PTY LTD (ACN 113 447 466), NS GLENNIES CREEK PTY LIMITED (ACN 113 447 331) and POS-GC PTY LTD (ACN 113 446 414), area of 439.4 hectares. Application for renewal received 13 December 2012.

#### (C89-0704)

Authorisation No. 423, XSTRATA MT OWEN PTY LIMITED (ACN 003 827 361), area of 555 hectares. Application for renewal received 11 December 2012.

#### (C90-0163)

Authorisation No. 429, XSTRATA MT OWEN PTY LIMITED (ACN 003 827 361), area of 1094 hectares. Application for renewal received 11 December 2012.

#### (12-5835)

Authorisation No. 440, CAMBERWELL COAL PTY LIMITED (ACN 003 825 018), area of 142.6 hectares. Application for renewal received 13 December 2012.

#### (12-5796)

Exploration Licence No. 4474, PMR1 PTY LTD (ACN 145 210 528), area of 4 units. Application for renewal received 12 December 2012.

#### (09-7725)

Exploration Licence No. 5410, ENVIRO-MINING PTY LTD (ACN 081 017 192) and COLMINE CONSULTING PTY LIMITED (ACN 079 857 033), area of 1110 hectares. Application for renewal received 13 December 2012.

#### (09-0153)

Exploration Licence No. 5549, ZEOMIN TECHNOLOGIES PTY LTD (ACN 058 694 849), area of 2 units. Application for renewal received 17 December 2012.

#### (12-5797)

Exploration Licence No. 6691, FORGE RESOURCES LTD (ACN 139 886 187), area of 28 units. Application for renewal received 12 December 2012.

#### (T08-0205)

Exploration Licence No. 7268, ABX1 PTY LTD (ACN 139 790 364), area of 23 units. Application for renewal received 14 December 2012.

#### (T08-0208)

Exploration Licence No. 7269, ABX2 PTY LTD (ACN 139 791 478), area of 45 units. Application for renewal received 17 December 2012.

#### (T10-0054)

Exploration Licence No. 7669, PARNOSA PTY LTD (ACN 089 489 618), area of 58 units. Application for renewal received 17 December 2012.

#### (T11-0039)

Exploration Licence No. 7670, PARNOSA PTY LTD (ACN 089 489 618), area of 46 units. Application for renewal received 16 December 2012.

#### (T10-0166)

Exploration Licence No. 7673, WHITE ROCK (MTC) PTY LTD (ACN 132 461 575), area of 30 units. Application for renewal received 17 December 2012.

#### (T10-0177)

Exploration Licence No. 7679, PMR1 PTY LTD (ACN 145 210 528), area of 32 units. Application for renewal received 12 December 2012.

#### (12-5863)

Mining Lease No. 1303 (Act 1992), CENTENNIAL SPRINGVALE PTY LIMITED (ACN 052 096 812) and SPRINGVALE SK KORES PTY LIMITED (ACN 051 015 402), area of 713 hectares. Application for renewal received 17 December 2012.

> The Hon. CHRIS HARTCHER, M.P., Minister for Resources and Energy

#### **RENEWAL OF CERTAIN AUTHORITIES**

NOTICE is given that the following authorities have been renewed:

#### (12-0567)

Exploration Licence No. 5339, PMR1 PTY LTD (ACN 145 210 528), Counties of Clarke and Sandon, Map Sheet

(9336), area of 5 units, for a further term until 29 January 2014. Renewal effective on and from 12 December 2012.

#### (T02-0459)

Exploration Licence No. 6082, BALAMARA RESOURCES LIMITED (ACN 061 219 985), County of Georgiana, Map Sheet (8729), area of 5 units, for a further term until 18 May 2014. Renewal effective on and from 12 December 2012.

#### (T03-0003)

Exploration Licence No. 6092, TEMPLAR RESOURCES PTY LTD (ACN 085 644 944), County of Ashburnham, Map Sheet (8531), area of 16 units, for a further term until 25 June 2015. Renewal effective on and from 17 December 2012.

#### (T04-0018)

Exploration Licence No. 6246, CARPENTARIA EXPLORATION LIMITED (ACN 095 117 981), County of Narromine, Map Sheet (8532), area of 12 units, for a further term until 24 May 2014. Renewal effective on and from 17 December 2012.

#### (06-0230)

Exploration Licence No. 6631, THOMSON RESOURCES LTD (ACN 138 358 728), Counties of Fitzgerald and Killara, Map Sheet (7636, 7637), area of 39 units, for a further term until 6 September 2014. Renewal effective on and from 3 December 2012.

#### (07-0084)

Exploration Licence No. 6832, CAPITAL MINING LIMITED (ACN 104 551 171), County of Yantara, Map Sheet (7337, 7338), area of 25 units, for a further term until 6 July 2013. Renewal effective on and from 16 August 2012.

#### (07-0296)

Exploration Licence No. 7008, MERIDIAN ACQUISITIONS PTY LTD (ACN 125 825 532), County of Barrona, Map Sheet (7838, 7938), area of 25 units, for a further term until 9 January 2014. Renewal effective on and from 17 December 2012.

#### (07-0156)

Exploration Licence No. 7020, ALKANE RESOURCES LTD (ACN 000 689 216), County of Ashburnham, Map Sheet (8631), area of 25 units, for a further term until 19 January 2015. Renewal effective on and from 17 December 2012.

#### (07-0284)

Exploration Licence No. 7081, FORGE MINERALS PTY LTD (ACN 121 258 713), County of Murchison, Map Sheet (8937, 8938), area of 15 units, for a further term until 14 February 2014. Renewal effective on and from 12 December 2012.

The Hon. CHRIS HARTCHER, M.P., Minister for Resources and Energy

#### WITHDRAWAL OF APPLICATION FOR RENEWAL

NOTICE is given that the application for renewal in respect of the following authority has been withdrawn:

#### (T09-0078)

Exploration Licence No. 7404, JERVOIS MINING LIMITED (ACN 007 626 575), County of Flinders, Map Sheet (8234), area of 3 units. The authority ceased to have effect on 18 December 2012.

The Hon. CHRIS HARTCHER, M.P., Minister for Resources and Energy

#### TRANSFERS

#### (T91-0011)

Mining Lease No. 53 (Act 1973), formerly held by ALLEGIANCE MINING OPERATIONS PTY LTD (ACN 066 454 457) has been transferred to NYMAGEE RESOURCES PTY LTD (ACN 154 131 138). The transfer was registered on 13 December 2012.

#### (T91-0011)

Mining Lease No. 90 (Act 1973), formerly held by ALLEGIANCE MINING OPERATIONS PTY LTD (ACN 066 454 457) has been transferred to NYMAGEE RESOURCES PTY LTD (ACN 154 131 138). The transfer was registered on 13 December 2012.

#### (T91-0011)

Mineral Lease No. 5295 (Act 1906), formerly held by ALLEGIANCE MINING OPERATIONS PTY LTD (ACN 066 454 457) has been transferred to NYMAGEE RESOURCES PTY LTD (ACN 154 131 138). The transfer was registered on 13 December 2012.

#### (T91-0011)

Mineral Lease No. 5828 (Act 1906), formerly held by ALLEGIANCE MINING OPERATIONS PTY LTD (ACN 066 454 457) has been transferred to NYMAGEE RESOURCES PTY LTD (ACN 154 131 138). The transfer was registered on 13 December 2012.

#### (T91-0011)

Private Lands Lease No. 847 (Act 1924), formerly held by ALLEGIANCE MINING OPERATIONS PTY LTD (ACN 066 454 457) has been transferred to NYMAGEE RESOURCES PTY LTD (ACN 154 131 138). The transfer was registered on 13 December 2012.

> The Hon. CHRIS HARTCHER, M.P., Minister for Resources and Energy

#### **PRIMARY INDUSTRIES**

#### ANIMAL DISEASES AND ANIMAL PESTS (EMERGENCY OUTBREAKS) ACT 1991

Section 29 Notice

#### 6th Further Extension of Importation Order Abalone (No. 7)

I, THERESE MARGARET WRIGHT, Deputy Chief Veterinary Officer, with the powers the Minister has delegated to me pursuant to section 67 of the Animal Diseases and Animal Pests (Emergency Outbreaks) Act 1991 ('the Act') and pursuant to sections 28 and 29 of the Act extend the operation of the importation order titled "Importation Order – Abalone (No. 7)" dated 15 June 2012 and published in the *New South Wales Government Gazette* No. 62 on 18 June 2012, at pages 2475-2477 for a further period of 30 days from the date this notice is published in the *New South Wales Government Gazette*.

Dated this the 19th day of December 2012.

THERESE MARGARET WRIGHT, Deputy Chief Veterinary Officer

Note: The importation order titled "Importation Order – Abalone (No. 7)" dated 15 June 2012, was previously extended by extension notice titled "5th Further Extension of Importation Order – Abalone (No. 7)" dated 27 November 2012 and published in *New South Wales Government Gazette* No. 125 on 30 November 2012, at page 4869.

#### FISHERIES MANAGEMENT ACT 1994

#### FISHERIES MANAGEMENT (AQUACULTURE) REGULATION 2012

Clause 33 (4) – Notice of Aquaculture Lease Renewal

THE Minister has renewed the following Class 1 Aquaculture Leases:

OL67/128 within the estuary of Port Stephens, having an area of 0.4527 hectares to Johannes DE KOEYER and Pauline DE KOEYER of Lemon Tree Passage NSW, for a term of 15 years expiring on 19 January 2028.

OL63/127 within the estuary of the Manning River, having an area of 0.9977 hectares to Jason BLOOMFIELD of Mitchells Island NSW, for a term of 15 years expiring on 17 October 2027.

OL70/137 within the estuary of Port Stephens, having an area of 1.1322 hectares to Kenneth Brian LILLEY of Swan Bay NSW, for a term of 15 years expiring on 7 November 2027.

OL68/031 within the estuary of Wallis Lake, having an area of 1.7745 hectares to MW & EA SCIACCA PTY LTD of Tuncurry NSW, for a term of 15 years expiring on 18 January 2028.

OL69/304 within the estuary of Merimbula Lake, having an area of 0.6700 hectares to Jack COLE of Merimbula NSW, for a term of 15 years expiring on 14 November 2027.

> BILL TALBOT, Director, Aquaculture, Conservation and Marine Parks, Fisheries Division, NSW Department of Primary Industries

#### **STOCK DISEASES ACT 1923**

Appointment of Inspectors

Notification No. 545

I, ANDREW COLIN SANGER, Director, Agricultural Compliance, with the delegated authority of the Director General of the Department of Trade and Investment, Regional Infrastructure and Services, pursuant to section 22C of the Stock Diseases Act 1923 ("the Act") and pursuant to section 6 (1) of the Act, hereby appoint Allan Stanley NEILSEN and Eden SUTHERLAND as inspectors for the purposes of the Act.

Dated this 6th day of December 2012.

A. C. SANGER, Director, Agricultural Compliance, Department of Primary Industries (an office within the Department of Trade and Investment, Regional Infrastructure and Services)

## LANDS

## ARMIDALE CROWN LANDS OFFICE 108 Faulkner Street (PO Box 199A), Armidale NSW 2350 Phone: (02) 6770 3100 Fax (02) 6771 5348

#### NOTIFICATION OF CLOSING OF A ROAD

IN pursuance of the provisions of the Roads Act 1993, the road hereunder described is closed and the lands comprised therein cease to be public road and the rights of passage and access that previously existed in relation to the road is extinguished. Upon closing, title to the land, comprising the former public road, vests in the body specified in the Schedule hereunder.

### ANDREW STONER, M.P.,

Minister for Regional Infrastructure and Services

#### Description

Parishes – Enfield and Tiara; County – Vernon; Land District – Walcha; L.G.A. – Walcha

Road Closed: Lot 1, DP 1180822 and Lot 2, DP 1180823.

File No.: AE06 H 246.

#### Schedule

On closing, the land within Lot 1, DP 1180822 and Lot 2, DP 1180823 remains vested in the State of New South Wales as Crown Land.

# DUBBO CROWN LANDS OFFICE 45 Wingewarra Street (PO Box 1840), Dubbo NSW 2830 Phone: (02) 6883 3300 Fax: (02) 6884 2067

#### NOTIFICATION OF CLOSING OF A ROAD

IN pursuance of the provisions of the Roads Act 1993, the road hereunder described is closed and the lands comprised therein cease to be public road and the rights of passage and access that previously existed in relation to the road is extinguished. Upon closing, title to the land, comprising the former public road, vests in the body specified in the Schedule hereunder.

> ANDREW STONER, M.P., Minister for Regional Infrastructure and Services

> > Description

Parish – Turee; County – Bligh; Land District – Dunedoo; L.G.A. – Warrumbungle

Road Closed: Lot 1, DP 1174319.

File No.: 11/03854.

#### Schedule

On closing, the land within Lot 1, DP 1174319 remains vested in the State of New South Wales as Crown Land.

## GRAFTON OFFICE 49-51 Victoria Street (PO Box 272), Grafton NSW 2460 Phone: (02) 6640 3400 Fax: (02) 6642 5375

#### NOTIFICATION OF CLOSING OF A ROAD

IN pursuance of the provisions of the Roads Act 1993, the road hereunder described is closed and the lands comprised therein cease to be public road and the rights of passage and access that previously existed in relation to the road is extinguished. Upon closing, title to the land, comprising the former public road, vests in the body specified in the Schedule hereunder.

> ANDREW STONER, M.P., Minister for Regional Infrastructure and Services

> > Description

Parish – Coldstream; County – Clarence; Land District – Grafton; L.G.A. – Clarence Valley

Road Closed: Lots 1-2, DP 1178101.

File No.: GF05 H 697.

Schedule

On closing, the land within Lots 1-2, DP 1178101 remains vested in the State of New South Wales as Crown Land.

#### Description

Parish – Coldstream; County – Clarence; Land District – Grafton; L.G.A. – Clarence Valley

Road Closed: Lots 3-4, DP 1178101.

File No.: 10/06262.

Schedule

On closing, the land within Lots 3-4, DP 1178101 remains vested in the State of New South Wales as Crown Land.

Description

Parish – Cudgen; County – Rous; Land District – Murwillumbah; L.G.A. – Tweed

Road Closed: Lot 1, DP 1178256.

File No.: 11/03682.

#### Schedule

On closing, the land within Lot 1, DP 1178256 remains vested in the State of New South Wales as Crown Land.

## MOREE OFFICE Frome Street (PO Box 388), Moree NSW 2400 Phone: (02) 6752 5055 Fax: (02) 6752 1707

#### NOTIFICATION OF CLOSING OF A ROAD

IN pursuance of the provisions of the Roads Act 1993, the road hereunder described is closed and the lands comprised therein cease to be public road and the rights of passage and access that previously existed in relation to the road is extinguished. Upon closing, title to the land, comprising the former public road, vests in the body specified in the Schedule hereunder.

> ANDREW STONER, M.P., Minister for Regional Infrastructure and Services

> > Description

Parish – Berrioye; County – Nandewar; Land District – Narrabri; L.G.A. – Narrabri

Road Closed: Lot 2, DP 1144479.

File No.: ME06 H 134.

#### Schedule

On closing, the land within Lot 2, DP 1144479 remains vested in the State of New South Wales as Crown Land.

## NEWCASTLE OFFICE 437 Hunter Street, Newcastle NSW 2300 (PO Box 2185, Dangar NSW 2309 Phone: (02) 4925 4104 Fax: (02) 4925 3517

#### NOTIFICATION OF CLOSING OF A ROAD

IN pursuance of the provisions of the Roads Act 1993, the road hereunder described is closed and the lands comprised therein cease to be public road and the rights of passage and access that previously existed in relation to the road is extinguished. Upon closing, title to the land, comprising the former public road, vests in the body specified in the Schedule hereunder.

> ANDREW STONER, M.P., Minister for Regional Infrastructure and Services

> > Description

Parish – Lemington; County – Hunter; Land District – Singleton; L.G.A. – Singleton

Road Closed: Lots 2-3, DP 1177768.

File No.: 12/03427.

Schedule

On closing, the land within Lots 2-3, DP 1177768 remains vested in the State of New South Wales as Crown Land.

#### Description

Parish – Errol; County – Bathurst; Land District – Blayney; L.G.A. – Blayney

Road Closed: Lot 1, DP 1180676.

File No.: 08/3217.

Schedule

On closing, the land within Lot 1, DP 1180676 remains vested in the State of New South Wales as Crown Land.

Description

Parish – Emu Plains; County – Cunningham; Land District – Condobolin; L.G.A. – Lachlan

Road Closed: Lot 2, DP 1174631.

File No.: 11/13603.

#### Schedule

On closing, the land within Lot 2, DP 1174631 remains vested in the State of New South Wales as Crown Land.

## NOWRA OFFICE 5 O'Keefe Avenue (PO Box 309), Nowra NSW 2541 Phone: (02) 4428 9100 Fax: (02) 4421 2172

#### NOTIFICATION OF CLOSING OF A ROAD

IN pursuance of the provisions of the Roads Act 1993, the road hereunder described is closed and the lands comprised therein cease to be public road and the rights of passage and access that previously existed in relation to the road is extinguished. Upon closing, title to the land, comprising the former public road, vests in the body specified in the Schedule hereunder.

> ANDREW STONER, M.P., Minister for Regional Infrastructure and Services

> > Description

Parish – Cadjangarry; County – Dampier; Land District – Bega; L.G.A. – Bega Valley

Road Closed: Lot 1, DP 1174626.

File No.: 10/19755.

#### Schedule

On closing, the land within Lot 1, DP 1174626 remains vested in the State of New South Wales as Crown Land.

## ORANGE OFFICE 92 Kite Street (PO Box 2146), Orange NSW 2800 Phone: (02) 6391 4300 Fax: (02) 6362 3896

#### REVOCATION OF APPOINTMENT OF RESERVE TRUST

PURSUANT to section 92 (3) (c) of the Crown Lands Act 1989, the appointment of the reserve trust specified in Column 1 of the Schedule hereunder, is revoked in respect of that part of the reserve specified in Column 2 of the Schedule.

> ANDREW STONER, M.P., Minister for Regional Infrastructure and Services

#### SCHEDULE

Column 1 Central Tablelands Heritage Lands Trust. Column 2 Reserve No.: 190027. Public Purpose: Public recreation and communication facilities. Notified: 30 January 1987. Description: Lot 7007, DP 1030717. Area: About 6 hectares. File No.: 12/08272.

#### **APPOINTMENT OF RESERVE TRUST**

PURSUANT to section 92 (1) of the Crown Lands Act 1989, the reserve trust specified in Column 1 of the Schedule hereunder, is appointed to part of the reserve specified in Column 2 of the Schedule.

ANDREW STONER, M.P., Minister for Regional Infrastructure and Services

Column 2

#### SCHEDULE

Column 1

The Reef Reserve (R.88925) Reserve Trust. Reserve No.: 190027. Public Purpose: Public recreation and communication facilities. Notified: 30 January 1987. Description: Lot 7007, DP 1030717. Area: About 6 hectares. File No.: 12/08272.

#### MILLTHORPE SCHOOL OF ARTS

#### Appointment of Trustee

THE positions of all trustees of Millthorpe School of Arts, Lot 22, DP 3098, have been declared vacant and at a special meeting held in accordance with the provisions of section 14 of the Trustees of Schools of Arts Enabling Act 1902, the Millthorpe School of Arts Incorporated was elected trustee in their place. I hereby approve of the appointment of Millthorpe School of Arts Incorporated as the new trustee of Millthorpe School of Arts, according the powers given to me by section 14 of the Trustees of Schools of Arts Enabling Act 1902.

File No.: OE89 R 38.

ANDREW STONER, M.P., Minister for Regional Infrastructure and Services

#### **DISSOLUTION OF RESERVE TRUST**

PURSUANT to section 92 (3) of the Crown Lands Act 1989, the reserve trust specified in Column 1 of the Schedule hereunder, which was established in respect of the reserve specified opposite thereto in Column 2 of the Schedule, is dissolved.

ANDREW STONER, M.P., Minister for Regional Infrastructure and Services

## SCHEDULE

Column 2

*Column 1* Bindogundra Landcare Group Reserve Trust.

Reserve No.: 190125. Public Purpose: Environmental protection. Notified: 30 August 1996. File No.: OE00 R 39.

NEW SOUTH WALES GOVERNMENT GAZETTE No. 130

## SYDNEY METROPOLITAN OFFICE Level 12, Macquarie Tower, 10 Valentine Avenue, Parramatta 2150 (PO Box 3935, Parramatta NSW 2124) Phone: (02) 8836 5300 Fax: (02) 8836 5365

#### NOTIFICATION OF CLOSING OF ROAD

IN pursuance of the provisions of the Roads Act 1993, the roads hereunder described are closed and the land comprised therein cease to be public roads and the rights of passage and access that previously existed in relation to the roads are extinguished. Upon closing, title to the land comprising the former public road vests in the body specified in the Schedule hereunder.

#### ANDREW STONER, M.P.,

Minister for Regional Infrastructure and Services

Description

Parish – Alexandria, County – Cumberland; Land District – Metropolitan; Local Government Area – Sydney

Road Closed: Lot 1, DP 1177664, at Redfern.

File No.: 12/05476.

#### Schedule

On closing, title for the land in Lot 1, DP 1177664, remains vested in The Council of the City of Sydney as operational land.

#### Description

Parish – South Colah; County – Cumberland; Land District – Metropolitan; Local Government Area – Hornsby

Road Closed: Lot 1, DP 1181399, at Hornsby.

File No.: 09/15216.

#### Schedule

On closing, title for the land in Lot 1, DP 1181399, remains vested in Hornsby Shire Council as operational land.

## WESTERN REGION OFFICE 45 Wingewarra Street (PO Box 1840), Dubbo NSW 2830 Phone: (02) 6883 5400 Fax: (02) 6884 2067

#### NOTIFICATION OF CREATION OF EASEMENT

PURSUANT to section 52, Crown Lands Act 1989, the easement described hereunder is created.

ANDREW STONER, M.P., Deputy Premier, Minister for Trade and Investment

Description

Parish – Euston; County – Taila; Land District – Wentworth; Locality – Euston

Purpose: Levee purposes.

Authority Benefited: Balranald Shire Council.

Date of Creation: 6 September 2012.

Land over which Created: Crown Land being Allotment 1, section 1, DP 758402; section 1, DP 758402; Crown Land; Lot 3 in DP 44241; Crown Land; section 11; Allotments 2-7, section 12, DP 758402 and Lot 7301 in DP 1140998.

Shown as: Easement for Levee Purposes Variable Width - on the plan of Plan of Acquisition of Easement registered as DP 1176601 on the 6 September 2012.

Terms:

- 1. Balranald Shire Council (hereinafter called "the Council") its successors and assigns (being the Crown or a Public or Local Authority) its and their servants and all other persons authorised by it or them to act on its or their behalf may:
  - (a) erect, construct, reconstruct, place, inspect, alter, repair, renew, maintain or remove within that part of the Crown land that is affected by this easement any embankment, levee, earth, concrete or rock works, culverts or relief drains, pumps or devices and any supporting or ancillary works or equipment for the purposes of the Council's Flood Mitigation Programme and to repair, inspect, alter, renew, maintain, use and remove any works, plant or equipment of the aforementioned categories which are already constructed or placed in the servient tenement (the ownership of all of which works plant and equipment the Transferors hereby acknowledge is vested in the Council).
  - (b) do anything necessary for that purpose including:
    - (i) entering the servient tenement,
    - (ii) taking anything onto the servient tenement; and

(iii) carrying out work.

- 2. The Owner of the servient tenement must not:
  - (a) interfere with the levee or any works, plant or equipment; and
  - (b) use any part of the servient tenement, in a way which may detract from the stability of or be likely to cause damage to the levee or any associated works, plant or equipment.
- In exercising the powers under 1 Council must:
   (a) ensure all work is done properly;

- (b) cause as little inconvenience as possible to the Owner and any occupier of the servient tenement;
- (c) cause as little damage as possible to the servient tenement and any improvement on it;
- (d) restore the servient tenement as nearly as possible to its former condition; and
- (e) make good any damage.

#### ALTERATION OF PURPOSE/CONDITIONS OF A WESTERN LANDS LEASE

IT is hereby notified that in pursuance of the provisions of section 18J, Western Lands Act 1901, the purpose and conditions of the undermentioned Western Lands Lease have been altered as shown.

> ANDREW STONER, M.P., Deputy Premier, Minister for Trade and Investment

Administrative District – Wentworth; Shire – Wentworth; Parish of Scott; County of Wentworth

The purpose/conditions of Western Lands Leases 650 and 14374, being the land contained within Folio Identifiers 1/1062474, 1/1112323 and 2/1062474 respectively have been altered from "Grazing" and "Grazing and Cultivation" to "Grazing and Cultivation (Dryland and Irrigated)" effective from 19 December 2012.

As a consequence of the alteration of purpose and conditions rent will be assessed annually in line with the Western Lands Act 1901 and Regulations.

The conditions previously annexed to Western Lands Lease 650 and 14374 have been revoked and the following conditions have been annexed thereto.

#### CONDITIONS AND RESERVATIONS ATTACHED TO WESTERN LANDS LEASE Nos. 650 AND 14374

- (1) In the conditions annexed to the lease, the expression "the Minister" means the Minister administering the Western Lands Act 1901, and any power, authority, duty or function conferred or imposed upon the Minister by or under those conditions may be exercised or performed either by the Minister or by such officers of the Department of Primary Industries as the Minister may from time to time approve.
- (2) In these conditions and reservations the expression "the Commissioner" means the Commissioner charged with the administration of the Western Lands Act 1901 ("the Act") in accordance with section 4(2) of the Act.
- (3) (a) For the purposes of this clause the term Lessor shall include Her Majesty the Queen Her Heirs and Successors the Minister and the agents servants employees and contractors of the Lessor Her Majesty Her Majesty's Heirs and Successors and the Minister.
  - (b) The lessee covenants with the Lessor to indemnify and keep indemnified the Lessor from and against all claims for injury loss or damage suffered by any person or body using or being in or upon the

Premises or any adjoining land or premises of the Lessor arising out of the Holder's use of the Premises and against all liabilities for costs charges and expenses incurred by the Lessor in respect of the claim of any such person or body except to the extent that any such claims and demands arise wholly from any negligence or wilful act or omission on the part of the Lessor.

- (c) The indemnity contained in this clause applies notwithstanding that this Lease authorised or required the lessee to undertake or perform the activity giving rise to any claim for injury loss or damage.
- (d) The lessee expressly agrees that the obligations of the Holder under this clause shall continue after the expiration or sooner determination of this Lease in respect of any act deed matter or thing occurring before such expiration or determination.
- (4) The rent of the lease shall be assessed in accordance with Part 6 of the Western Lands Act 1901.
- (5) The rent shall be due and payable annually in advance on 1 July in each year.
- (6) (a) "GST" means any tax on goods and/or services, including any value-added tax, broad-based consumption tax or other similar tax introduced in Australia.

"GST law" includes any Act, order, ruling or regulation, which imposes or otherwise deals with the administration or imposition of a GST in Australia.

- (b) Notwithstanding any other provision of this Agreement:
  - (i) If a GST applies to any supply made by either party under or in connection with this Agreement, the consideration provided or to be provided for that supply will be increased by an amount equal to the GST liability properly incurred by the party making the supply.
  - (ii) If the imposition of a GST or any subsequent change in the GST law is accompanied by or undertaken in connection with the abolition of or reduction in any existing taxes, duties or statutory charges (in this clause "taxes"), the consideration payable by the recipient of the supply made under this Agreement will be reduced by the actual costs of the party making the supply that are reduced directly or indirectly as a consequence of the abolition of or reduction in taxes.
- (7) The lessee must pay all rates and taxes assessed on or in respect of the land leased during the currency of the lease.
- (8) The lessee must hold and use the land leased bona fide for the lessee's own exclusive benefit and must not transfer, convey or assign the land or any portion thereof without having first obtained the written consent of the Minister.
- (9) The lessee must not enter into a sublease of the land leased unless the sublease specifies the purpose for which the land may be used under the sublease, and it is a purpose which is consistent with the purpose for which the land may be used under this lease.

- (10) If the lessee enters into a sublease of the land leased, the lessee must notify the Commissioner of the granting of the sublease within 28 days after it is granted.
- (11) The land leased must be used only for the purpose of Grazing and Cultivation (Dryland and Irrigated).
- (12) The lessee must maintain and keep in reasonable repair all improvements on the land leased during the currency of the lease and shall permit the Minister or the Commissioner or any person authorised by the Minister or the Commissioner at all times to enter upon and examine the whole or any part of the land leased and the buildings or other improvements thereon.
- (13) The lessee must not remove or permit any person to remove gravel, stone, clay, shells or other material for the purpose of sale from the land leased unless the lessee or the person is the holder of a quarry license under regulations made under the Crown Lands Act 1989 or, in respect of land in a State forest, unless the lessee or the person is the holder of a forest materials licence under the Forestry Act 1916, and has obtained the special authority of the Minister to operate on the land, but the lessee may, with the approval of the Commissioner, take from the land such gravel, stone, clay, shells or other material for building and other purposes upon the land as may be required by the lessee.
- (14) The lessee must not erect or permit any person to erect any buildings or extend any existing buildings on the land leased except in accordance with plan and specifications approved by the Council of the local government area.
- (15) The lessee must ensure that the land leased is kept in a neat and tidy condition to the satisfaction of the Commissioner and not permit refuse to accumulate on the land.
- (16) Upon termination or forfeiture of the lease the Commissioner may direct that the former lessee remove any structure or material from the land at his own cost and without compensation. Where such a direction has been given the former lessee must leave the land in a clean and tidy condition free from rubbish and debris.
- (17) The lessee must, within 1 year from the date of commencement of the lease or such further period as the Commissioner may allow, enclose the land leased, either separately or conjointly with other lands held in the same interest, with a suitable fence to the satisfaction of the Commissioner.
- (18) The lessee must not obstruct or interfere with any reserves, roads or tracks or the use thereof by any person.
- (19) The lessee must erect gates on roads within the land leased when and where directed by the Commissioner for public use and must maintain those gates together with approaches thereto in good order to the satisfaction of the Commissioner.
- (20) Any part of a reserve for travelling stock, camping or water supply within the land leased must, during the whole currency of the lease, be open to the use of bona fide travellers, travelling stock, teamsters and carriers without interference or annoyance by the lessee and the lessee must post in a conspicuous place on the reserve a notice board indicating for public

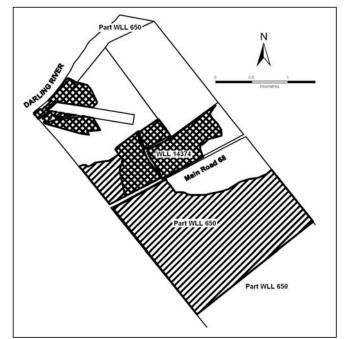
information the purpose of such reserve and, in fencing the land leased, the lessee must provide gates and other facilities for the entrance and exit of travelling stock, teamsters and others. The notice board, gates and facilities must be erected and maintained to the satisfaction of the Commissioner. The lessee must not overstock, wholly or in part, the areas leased within the reserve, the decision as to overstocking resting with the Commissioner.

- (21) The Crown shall not be responsible to the lessee or the lessee's successors in title for provision of access to the land leased.
- (22) The right is reserved to the public of access from a river or creek to the bank of that river or creek adjoining the land leased and the lessee shall not obstruct access along the bank, river or creek to any member of the public.
- (23) The lessee must comply with requirements of section 18DA of the Western Lands Act 1901 which provides that except in circumstances referred to in subsection (3) of that section, cultivation of the land leased or occupied may not be carried out unless the written consent of the Authority has first been obtained and any condition to which the consent is subject under sub section (6) is complied with.
- (24) The lessee must undertake any fuel management and/ or provision of fire trail access in accordance with fire mitigation measures to the satisfaction of the NSW Rural Fire Service.
- (25) The lessee must, as the Commissioner may from time to time direct, foster and cultivate on the land leased such edible shrubs and plants as the Commissioner may consider can be advantageously and successfully cultivated.
- (26) Whenever so directed by the Commissioner, the lessee must, on such part or parts of the land leased as shall be specified in the direction, carry out agricultural practices, or refrain from agricultural practices, of such types and for such periods as the Commissioner may in the direction specify.
- (27) The lessee must not overstock, or permit or allow to be overstocked, the land leased and the decision of the Commissioner as to what constitutes overstocking shall be final and the lessee must comply with any directions of the Commissioner to prevent or discontinue overstocking.
- (28) The lessee must, if the Commissioner so directs, prevent the use by stock of any part of the land leased for such periods as the Commissioner considers necessary to permit of the natural reseeding and regeneration of vegetation and, for that purpose, the lessee must erect within the time appointed by the Commissioner such fencing as the Commissioner may consider necessary.
- (29) The lessee must furnish such returns and statements as the Commissioner may from time to time require on any matter connected with the land leased or any other land (whether within or outside the Western Division) in which the lessee has an interest.
- (30) The lessee must, within such time as may be specified by the Commissioner take such steps and measures as the Commissioner shall direct to destroy vermin and

such animals and weeds as may, under any Act, from time to time be declared (by declaration covering the land leased) noxious in the Gazette and must keep the land free of such vermin and noxious animals and weeds during the currency of the lease to the satisfaction of the Commissioner.

- (31) The lessee must not remove or permit any person to remove gravel, stone, clay, shells or other material for the purpose of sale from the land leased unless the lessee or the person is the holder of a quarry license under regulations made under the Crown Lands Act 1989 or, in respect of land in a State forest, unless the lessee or the person is the holder of a forest materials licence under the Forestry Act 1916, and has obtained the special authority of the Minister to operate on the land, but the lessee may, with the approval of the Commissioner, take from the land such gravel, stone, clay, shells or other material for building and other purposes upon the land as may be required by the lessee.
- (32) If the lessee is an Australian registered company then the following conditions shall apply:
  - I The Lessee will advise the Commissioner of the name, address and telephone number of the Lessee's company secretary, that person being a person nominated as a representative of the company in respect of any dealings to be had with the company. The Lessee agrees to advise the Commissioner of any changes in these details.
  - II Any change in the shareholding of the Lessee's company which alters its effective control of the lease from that previously known to the Commissioner shall be deemed an assignment by the Lessee.
  - III Where any notice or other communication is required to be served or given or which may be convenient to be served or given under or in connection with this lease it shall be sufficiently executed if it is signed by the company secretary.
  - IV A copy of the company's annual financial balance sheet or other financial statement which gives a true and fair view of the company's state of affairs as at the end of each financial year is to be submitted to the Commissioner upon request.
- (33) The lessee must ensure that cultivation and associated activities do not interfere with any road formation within the allowable area.
- (34) The lessee must ensure incised drainage lines, other than manmade structures which carry water after storms are left uncultivated in the channels and for a distance of at least 20 metres on either side of the banks of the channels, except when the Commissioner specifies otherwise.
- (35) The lessee must ensure that all access tracks to the area to be cultivated must be arranged in such a manner as to minimise the disturbance of any land surface or native vegetation and ensure direct access through the area.
- (36) The lessee must establish windbreaks at his/her own expense as may be ordered by Commissioner to provide adequate protection of the soil.
- (37) The lessee must undertake any appropriate measures, at his/her own expense, ordered by the Commissioner to rehabilitate any degraded cultivated areas.

- (38) The lessee must ensure stubble is retained on the soil surface and must not be burnt, except with the approval of the Commissioner or his delegate.
- (39) The lessee must ensure that sand hills and other soils with a surface texture of loamy sand or coarser are left uncultivated unless specifically approved by the commissioner.
- (40) The lessee must ensure that areas with a slope greater than 2% remain uncultivated until any soil conservation measures documented in a plan approved by the Commissioner have been implemented at the lessee's expense.
- (41) The lessee must ensure that land within 60 metres of any texture contrast or duplex soil area remains uncultivated except in accordance with a plan approved by the Commissioner. Texture contrast (or duplex) soils are soil types which have sandy to loamy topsoil abruptly overlying a clay subsoil and are prone to scalding (producing clay pans and hummocks).
- (42) The lessee must ensure that cultivation and cropping do not alter the natural flood regime or obstruct the reasonable passage of floodwaters. Crops are not to be protected by levees.
- (43) The lessee must ensure that no tail water or drainage water run-off will escape or discharge into or onto adjoining lands by any means including surface or subsurface drains or pipes.
- (44) The lessee must only conduct **Dryland Cultivation** of **310 hectares** (on Western Lands Lease 650) shown hatched on the diagram hereunder.
- (45) The lessee must only conduct **Irrigated or Dryland Cultivation** of **70 hectares** (on Western Lands Lease 650) shown cross-hatched on the diagram hereunder.
- (46) The lessee must only conduct **Irrigated or Dryland Cultivation** of **43 hectares** (on Western Lands Lease 14374) shown cross-hatched on the diagram hereunder.



## WATER



## Water distribution rules for extractions under supplementary water (Lowbidgee) access licences from the Murrumbidgee Regulated River Water Source

Covering Nimmie-Caira, Redbank North and Redbank South



www.dpi.nsw.gov.au

Publisher: NSW Department of Primary Industries, Office of Water

Water distribution rules for extractions under supplementary water (Lowbidgee) access licences

First published December 2012

ISBN 978 1 74256 408 1

#### More information

NSW Office of Water in Leeton, phone 02 6953 0700 or www.water.nsw.gov.au

Reference 11632

© State of New South Wales through the Department of Trade and Investment, Regional Infrastructure and Services 2012. You may copy, distribute and otherwise freely deal with this publication for any purpose, provided that you attribute the NSW Department of Primary Industries as the owner.

Disclaimer: The information contained in this publication is based on knowledge and understanding at the time of writing (December 2012). However, because of advances in knowledge, users are reminded of the need to ensure that information upon which they rely is up to date and to check currency of the information with the appropriate officer of the Department of Primary Industries or the user's independent adviser.

Water distribution rules for extractions under supplementary water (Lowbidgee) access licences from the Murrumbidgee Regulated River Water SourceNimmie-Caira, Redbank North and Redbank South

## Acronyms and key terms

Benefitted land	Land within each of the areas established under clause 10 which receive water taken under a supplementary water (Lowbidgee) access licence through the State Water Corporation Lowbidgee works.
	Note: These areas are shown on the map in Schedule 1
Cross flows	Water which flows between the Nimmie and Caira sections of the Nimmie-Caira area of the Lowbidgee
Drainage water	Water that is drained from benefitted land once soil profiles have been adequately replenished in line with standard Lowbidgee flood irrigation practices.
Dry year trigger	Year in which by 15 September the take of water under supplementary water (Lowbidgee) access licence through the water supply works at Maude Weir have ceased and in the opinion of SWC no further supply is likely in the foreseeable future. This trigger only applies to watering of Tier 2 and 3 benefitted land (as shown in map in Schedule 2).
Licence holders	A person or persons who are co-holders of supplementary water (Lowbidgee) access licence.
NOW	NSW Office of Water, a division of the NSW Department of Primary Industries.
SWC	State Water Corporation.
T1A	Tier 1A (stock and domestic), part of the water distribution categories for the Nimmie-Caira area as set out in clause 22(a) of this document.
Т1В	Tier 1B (floodways), part of the water distribution categories for the Nimmie-Caira area as set out in clause 22(b) of this document.
T2	Tier 2 (traditional land), part of the water distribution categories for the Nimmie-Caira area as set out in clause 22(c) of this document.
Т3	Tier 3 (additional land), part of the water distribution categories for the Nimmie-Caira area as set out in clause 22(d) of this document.
The Plan	Water Sharing Plan for the Murrumbidgee Regulated River Water Source 2003
WSUA	Water Supply Under Agreement, which is the supply of an actual physical amount of water by the licence holders to land other than the benefitted land.

Water distribution rules for extractions under supplementary water (Lowbidgee) access licences from the Murrumbidgee Regulated River Water Source

## Contents

Acronyms and key terms	i
Preamble	1
Part 1 - Introduction	2
Part 2 Rules for water distribution within the Nimmie-Caira area	3
General watering priorities	3
Tier 1A watering (T1A)	5
Tier 1B watering (T1B)	5
Tier 2 watering (T2)	5
Tier 3 (T3)	6
Part 3 Rules for water distribution within Redbank North area	7
Part 4 Rules for water distribution within Redbank South area	8
Part 5 Water supply under agreement (WSUA)	9
Part 6 Advice from licence holders	10
Schedule 1 Lowbidgee areas	11
Schedule 2 Nimmie-Caira	12

Water distribution rules for extractions under supplementary water (Lowbidgee) access licences from the Murrumbidgee Regulated River Water Source

## **Preamble**

- 1. The Water Sharing Plan for the Murrumbidgee Regulated River Water Source 2003 ("the Plan") was amended on 4 October 2012 to include the Lowbidgee area, and provisions relating to flood control and flood irrigation in relation to land within the Lowbidgee area.
- 2. Water that had historically been diverted (under a legislative power) for flood irrigation during periods of access to supplementary water in the Murrumbidgee Regulated River Water Source was converted to supplementary water (Lowbidgee) access licence.
- 3. Three supplementary water (Lowbidgee) access licences have been issued for three areas of the Lowbidgee (Nimmie-Caira, Redbank North, and Redbank South). Each licence is coheld.
- 4. Clause 51 of the Plan sets out the rules for extraction of water under supplementary water (Lowbidgee) access licences, including the triggers for permitting extraction. The taking of water under supplementary water access licences and supplementary water (Lowbidgee) access licences will be managed, as far as possible to evenly share access opportunities amongst all supplementary water access licences and supplementary water (Lowbidgee) access licences permitted to access the event in accordance with clause 51.

Note: Available water determinations, supplementary water announcements and net trade in water allocations will set the upper limit on the total volume of water diverted to each area of the Lowbidgee in a single water year

- 5. Pursuant to clause 51(8) of the Plan, water taken under supplementary water (Lowbidgee) access licences must be distributed in accordance with any distribution rules established by the Minister under clause 51A.
- 6. The Minister may establish rules under clause 51A of the Plan for the distribution of water taken under supplementary water (Lowbidgee) access licences in the Lowbidgee area. The Minister must consider the following matters when developing distribution rules:
  - a. providing rules for the orderly, efficient and equitable sharing of water,
  - b. historical rules for water distribution,
  - c. infrastructure capacity constraints,
  - d. the protection, restoration and rehabilitation of floodplains and their dependent ecosystems (including groundwater and wetlands), and
  - e. any other matters the Minister considers relevant.
- 7. This document establishes the rules for internal water distribution for water taken under the supplementary water (Lowbidgee) access licences (the "distribution rules").

Note: This document was approved by the Minister on 13 December 2012.

- 8. Interpretation of this document will be in line with the following principles:
  - a. Words and expressions that are defined in the Acronyms and Key Terms on page 2 of this document have the meanings set out in that table;
  - b. Schedules to the distribution rules form part of the distribution rules;
  - c. Notes in the text of the distribution rules do not form part of the distribution rules; and
  - d. Words in the singular include the plural and words in the plural include the singular.
- 9. The distribution rules established in this document commence on 1 January 2013.

Note: Clause 51A (2) of the Plan provides that the Minister may amend, revoke or replace these distribution rules whenever the Minister considers it necessary to do so.

Water distribution rules for extractions under supplementary water (Lowbidgee) access licences from the Murrumbidgee Regulated River Water Source

## **Part 1 - Introduction**

- 10. For the purposes of these distribution rules, the following areas are established within the area marked as Lowbidgee on the Registered Map for the Plan, namely:
  - a. Nimmie-Caira,
  - b. Redbank North and
  - c. Redbank South.
- Note: The "Registered Map for the Plan" is the Plan Map referred to in clause 4 and Appendix 1 of the Plan.
- 11. The areas established under clause 10 are shown on the map in Schedule 1.
- 12. State Water Corporation (SWC) operates the water supply works that take and distribute water under supplementary water (Lowbidgee) access licences to the benefitted land within the Lowbidgee area ("the Lowbidgee water supply works").

Note: The Lowbidgee water supply works are identified in SWC's water supply work approval (40WA405734) as the Nimmie Creek Offtake Regulator, North Caira Bridge Regulator, South Caira Bridge Regulator, Waugorah Regulator, Yanga Regulator, Glen Dee Regulator and Juanbung Regulator.

13. Clause 51A of the Plan requires that when State Water Corporation operates its Lowbidgee water supply works to take and distribute water under supplementary water (Lowbidgee) access licences it does so in accordance with the distribution rules.

Note 1: This clause does not preclude Lowbidgee water supply works being used to deliver water for environmental purposes or under any other access licence subject to agreement by landholders and approval by SWC.

Note 2: If capacity sharing issues arise due to the use of Lowbidgee water supply works for purposes other than distribution of water under supplementary water (Lowbidgee) access licences, the Lowbidgee licences shall take precedence.

- 14. Sharing of Lowbidgee extractions between the areas established in clause 10 of this document will be in accordance with the SWC operating protocols developed to give effect to clause 51A of the Plan.
- 15. It is acknowledged that once water is taken by licence holders via the Lowbidgee water supply works, the distribution of water to the benefitted land is subject to operational constraints. A reference in these distribution rules to a requirement on SWC to release a particular volume from a work or to inundate a particular area is a requirement on SWC to use its best endeavours to release that volume or achieve that inundation.
- 16. A person who is being supplied with water taken by licence holders via the Lowbidgee water supply works must not apply water to their land or a nominated area of their land, unless instructed to do so by SWC.

Note 1: Clause 59(6A) of the Plan requires that supplementary water (Lowbidgee) access licences have a mandatory condition requiring that water can only be taken in accordance with the distribution rules established by the Minister.

Note 2: Clause 60(4) of the Plan requires a similar mandatory condition for water supply work approvals that take and distribute water under supplementary water (Lowbidgee) access licences. At the commencement of the distribution rules only the SWC Lowbidgee water supply works will have this condition.

Note 3: The distribution rules for all areas of the Lowbidgee distinguish between benefitted land and non-benefitted land that can be supplied as WSUA (see map in Schedule 1). In the Nimmie-Caira area rules for different Tiers also apply. SWC instructions on water taken under a licence will include details of lands which must be watered and which must be complied with.

Note 4: Water use approvals will need to be held by benefitted land holders and where required non-benefitted land holders who request WSUA. The water use approval will authorise the use of water that is distributed to land for flood irrigation purposes provided it is used in accordance with the distribution rules.

Note 5: Water supply works that distribute water to land subject to a water use approval are exempt from the requirement for a water supply work approval.

17. If a person does not comply with an instruction received from SWC referred to in clause 16, the supply of water to that person may be suspended until that person complies with that instruction to the satisfaction of SWC.

Note 1: Any water that is taken under a supplementary water (Lowbidgee) access licence other than in accordance with the distribution rules will be a breach of the licence condition.

Note 2: It is an offence for a person to use water other than in accordance with a water use approval.

# Part 2 Rules for water distribution within the Nimmie-Caira area

## **General watering priorities**

- 18. For the purpose of efficient and equitable water distribution, the Nimmie-Caira area is divided into the following sections:
  - a. Nimmie system; and
  - b. Caira system

as shown in the map in Schedule 2.

 The rules in this Part apply to water taken by licence holders via the nominated water supply works under supplementary water (Lowbidgee) access licence 40AL412442 ("the Nimmie-Caira licence").

Note: The nominated water supply works are Nimmie Creek Offtake Regulator, North Caira Bridge Regulator and South Caira Bridge Regulator.

- 20. Subject to clause 30, water taken by licence holders via the nominated water supply works under the Nimmie-Caira licence is to be made available equally between the Nimmie and Caira systems.
- 21. Each system is to be operated independently except where cross flows are required to comply with clause 30.
- 22. For the purposes of water distribution within the Nimmie-Caira area of the Lowbidgee, the following Tiers are established:
  - a. T1A water distribution for the supply of water for critical stock and domestic purposes on the land shown on the map in Schedule 2 via the replenishment of tanks and/or dams through defined channels including Nimmie creek up to Nap Nap regulator;

Note 1: Clause 24 provides that the distribution of water under T1A rules to properties outside the benefitted land in Nimmie-Caira shown on the map in Schedule 2 is permitted, if required, under these rules. Specifically, the licence holders may make T1A water available as Water Supply Under Agreement (WSUA) to the "Warwaegae" domestic and stock tank; "Rolands" stock tank; "Hells Gate" stock tank; and "Kia Ora" stock tank. Cost recovery arrangements for the supply and use of this water are the responsibility of the Nimmie-Caira licence holders and the landholders of the nominated properties.

Note 2: Up to approximately 10,000 ML/year of the total supplementary water (Lowbidgee) access licence entitlement issued to landholders in the Nimmie-Caira area reflects historic T1A requirements in line with the rules set out in this document.

 T1B - water distribution for the supply of water to the floodways as shown on the map in Schedule 2;

Note: Approximately 50,000 to 60,000 ML/year of the total supplementary water (Lowbidgee) access licence entitlement issued to landholders in the Nimmie-Caira area reflects historic T1B requirements in line with the rules set out in this document.

c. T2 - water distribution for the supply of water to properties shown on the map in Schedule
 2. Floodways, watered under Tier 1B rules are recognised as T2 once water has been fully distributed for T1B;

Note 1: Land within this tier represents the land initially developed for irrigation and is based on the 1983 flooded area used for rating since 1986 as shown on the map in Schedule 2.

Note 2: Clause 24 provides that the distribution of water under T2 rules to properties outside the benefitted land in Nimmie-Caira shown on the map in Schedule 2 is permitted if required under these rules. Specifically, the licence holders may make T2 water available as WSUA for use on approximately 500 hectares of land on the property known as "Warwaegae" to the west and southwest of the domestic and stock tanks. Cost recovery arrangements for the supply and use of this water are the responsibility of the Nimmie-Caira licence holders and the landholder of the nominated property.

d. T3 - water distribution for the supply of water to properties shown on the map in Schedule 2.

Note: Land in this tier was developed for irrigation after the T2 land and has historically been supplied only after T2 land. T3 land is defined as shown on the map in Schedule 2, based on SWC records of benefitted land as at 1 July 2012.

- 23. In any calendar year, water taken under the Nimmie-Caira licence must be distributed to the tiers in the following order of priority:
  - a. T1A then
  - b. T1B, then
  - c. T2, then
  - d. T3.
- 24. Notwithstanding the priorities established under clause 23, the distribution of water under T1A rules and T2 rules to land other than the benefitted land is permitted as specified below:
  - a. T1A water may be made available as WSUA by the Nimmie-Caira licence holders to the "Warwaegae" domestic and stock tank; "Rolands" stock tank; "Hells Gate" stock tank; and "Kia Ora" stock tank; and
  - b. T2 water may be made available as WSUA by the Nimmie-Caira licence holders for use on approximately 500 hectares of land on the property known as "Warwaegae" to the west and southwest of the domestic and stock tanks.
- 25. If, in the opinion of SWC, water has been fully distributed for T3 requirements, the Nimmie-Caira licence holders may either trade that water or make it available as WSUA in accordance with Part 5 of these rules.

Note 1: Rules for trade of entitlement or account water accruing to the supplementary water (Lowbidgee) access licences are set by clauses 53 to 58 of the Plan.

Note 2: Under the distribution rules, if SWC determines that there is no demand for water for T2 or T3 lands using the processes established in clause 28 of this document, water may be offered for trade or as WSUA once the water requirements of T1A and T1B lands have been satisfied.

- 26. Subject to clauses 27 to 30, water must, in the opinion of SWC, be fully distributed to each tier before distribution to the next tier can begin.
- 27. Factors to be considered by SWC in forming the opinion that water has been fully distributed to a tier, under clause 26, are set out:
  - a. in clause 33 for T1A;
  - b. clause 36 for T1B;
  - c. clause 41 for T2; and
  - d. clause 48 for T3.
- 28. SWC must seek expressions of interest from the Nimmie-Caira licence holders within each tier prior to the commencement of diversions under such licence to ascertain demand for water in each tier. The Nimmie-Caira licence holders must notify SWC immediately if their circumstances change after the commencement of diversions.

Note: Licence holders must notify SWC of a change in their circumstances that would impact on SWCs ability to release a particular volume from a work or to inundate a particular area. For example, if a bank or other work failed and a breakout occurred, SWC must be notified immediately upon the licence holder becoming aware of the failure so that SWC can respond and adapt to the changed circumstances.

- 29. When, in the opinion of SWC there is sufficient water available to satisfy multiple tiers, then tiers may be supplied simultaneously.
- 30. When, in the opinion of SWC, it is not possible to rectify uneven water distribution in the Nimmie and Caira systems, water may be made available to subsequent tiers in one system prior to water being fully distributed to the current tier being watered in the other system.

5230

Note: Uneven distribution of water of the Nimmie and Caira systems may arise from differing rates of demand or distributional efficiency of infrastructure.

# Tier 1A watering (T1A)

- 31. SWC must distribute water for T1A twice each calendar year subject to supplementary water availability and operational constraints. The timing of the distribution of water for T1A is to be determined by SWC.
- 32. When, in the opinion of SWC, water has not been fully distributed to T1A at the close of a period of supplementary water access, SWC will make water from subsequent supplementary events available at the point where the distribution of water previously ceased, subject to operational constraints.

Note: This rule applies across calendar years where necessary.

- 33. Before forming an opinion that water has been fully distributed to T1A, SWC must take into account the following factors:
  - a. the availability of water to the Lowbidgee from the supplementary event;
  - b. any interruptions to water supply for this Tier during previous supplementary events
  - c. demand for water when supplementary announcements for the Lowbidgee are made; and
  - d. the efficiency of water distribution.

# Tier 1B watering (T1B)

- 34. Unless SWC is of the opinion that water is not required for T1B, it must distribute water for T1B from the nominated water supply works to Lake Tala once in each calendar year.
- 35. When, in the opinion of SWC, water has not been fully distributed to T1B at the close of a period of supplementary water access, SWC will make water from subsequent supplementary events available at the point where the distribution of water previously ceased, subject to operational constraints.

Note: This rule applies across calendar years where necessary.

- 36. Before forming an opinion that water is required or has been fully distributed to T1B, SWC must take into account the following factors:
  - a. the pattern of previous watering across the Nimmie-Caira area;
  - b. any interruptions to water supply for this Tier during previous supplementary events;
  - c. the availability of water to the Lowbidgee from the supplementary event;
  - d. timing of water availability;
  - e. likely water availability of Lowbidgee extractions in the current calendar year;
  - f. requirements of water dependent ecosystems in the floodways; and
  - g. the efficiency of water distribution.
- 37. Where directed by SWC, Nimmie-Caira licence holders must ensure that all floodway obstructions are open and capable of passing normal weir diversions until SWC has notified licence holders that it is of the opinion that water has been fully distributed to T1B.

# Tier 2 watering (T2)

- 38. Supply of water for T2 land will be distributed to Nimmie-Caira licence holders who expressed interest to SWC in receiving water on their benefitted land, beginning with benefitted land that is closest to the nominated water supply works, and then distributed sequentially down each of the Nimmie and Caira systems.
- 39. When, in the opinion of SWC, water has not been fully distributed to T2 at the close of a period of supplementary water access, SWC will make water from subsequent

<sup>5</sup> NSW Office of Water, December 2012

supplementary events available at the point where the distribution of water previously ceased, subject to operational constraints.

Note: This rule applies across calendar years where necessary.

- 40. T2 benefitted land must not be watered more than once in a calendar year unless SWC is of the opinion that water has been fully distributed to all tiers.
- 41. Before forming an opinion that water has been fully distributed to T2, SWC must take into account the following factors:
  - a. The demand for water for T2 land when supplementary announcements for the Lowbidgee are made;

Note: Demand will be assessed via an expression of interest process set out in clause 28 of this document.

The ability of T2 Nimmie-Caira licence holders to extract available water; and

b. The availability of water from the supplementary event to meet T2 requirements.

Note: Total extraction to the Nimmie-Caira in a given year will be subject to the licensed volume, available water determinations and net effect of any dealings.

42. If Nimmie-Caira licence holders do not request water under T2 when made available by SWC, the benefitted land will be treated as T3 benefitted land for that calendar year.

Note: The effect of this clause is that T2 benefitted lands which were not included in the T2 watering, may still participate in the SWC expression of interest process for T3 water for that and other Lowbidgee supplementary events for that calendar year. From 1 January the following year, the benefitted land would once again be considered by SWC in making water available for T2 water.

- 43. If by 15 September in any year, SWC has finished taking water through the nominated water supply works, and, in the opinion of SWC, no further take of water is likely in the foreseeable future, the following "dry year" rules apply:
  - a. water made available for T2 benefitted lands may be held for a maximum of 5 days after the irrigation bay to which the water was applied is full,
  - b. releases made under this clause must commence with the first landholding to receive water under the supplementary event and then be distributed sequentially down the system until all demand is met or water no longer drains from the T2 lands.

Note: The intent of the dry year rules is to maximise the benefit of limited water by limiting the period of time that each property holds water before releasing it to the next property in this tier.

- 44. Once triggered, dry year rules remain in place until, in SWC's opinion, water availability has or is likely to improve sufficiently to satisfy water requirements of T1A, T1B and T2.
- 45. The distribution of water to T2 land described in clauses 38 to 44 may be varied at any time by agreement with all affected Nimmie-Caira licence holders.

Note: The number of affected licence holders referred to in clause 45 will be determined by the nature of the proposed variation to the distribution rules.

#### **Tier 3 (T3)**

- 46. Supply of water for T3 land will be distributed to Nimmie-Caira licence holders who expressed interest to SWC in receiving water on their benefitted land, beginning with benefitted land that is closest to the nominated water supply works, and then distributed sequentially down each of the Nimmie and Caira systems.
- 47. When, in the opinion of SWC, water has not been fully distributed to T3 at the close of a period of supplementary water access, SWC will make water from subsequent supplementary events within each calendar year available at the point where the distribution of water previously ceased, subject to operational constraints.

Note: The effect of clause 47 is that Tier 3 watering resets to the distribution pattern set out in clause 46 at the start of every calendar year.

<sup>6</sup> NSW Office of Water, December 2012

- 48. Before forming an opinion that water has been fully distributed to T3, SWC must take into account the following factors:
  - a. the availability of water to the Lowbidgee from the supplementary event;
  - b. any interruptions to water supply for this Tier during previous supplementary events;
  - c. demand for water by licence holders with T3 benefitted land when supplementary announcements for the Lowbidgee are made; and

Note. Demand will be assessed via an expression of interest process set out in clause 28 of this document.

- d. the efficiency of water distribution.
- 49. The distribution of water to T3 land described in clauses 46 to 48 may be varied at any time by agreement with all affected Nimmie-Caira licence holders.

Note: The number of affected licence holders referred to in clause 49 will be determined by the nature of the proposed variation to the distribution rules.

# Part 3 Rules for water distribution within Redbank North area

50. The rules in this Part apply to water taken by licence holders via the nominated water supply works under supplementary water (Lowbidgee) access licence 40AL412444 ("the Redbank North licence").

Note: The nominated water supply works are the Glen Dee Regulator and Juanbung Regulator.

- 51. The distribution of water within the Redbank North area will be determined by SWC prior to licence holders taking water for the first time each calendar year. In making its determination under this clause, SWC will be guided by the following general principles:
  - a. Subject to sub clause c water will be distributed sequentially from the top to the bottom of the Redbank North area;
  - b. When SWC is of the opinion that there is sufficient water available, water may be distributed at multiple points within the Redbank North area to ensure water delivery efficiency and availability to Redbank North licence holders is maximised;
  - c. When, in the opinion of SWC, water was not fully distributed the previous calendar year, SWC will distribute water from the point where the distribution of water previously ceased, subject to operational constraints,

and will consider the following factors:

- d. likely volume of water available to the Redbank North licence holder(s)
- e. timing of water availability;
- f. likely water availability of Lowbidgee extractions in the current water year;
- g. recent inundation history, including the pattern of previous watering across the Redbank North area;
- h. demand for water by Redbank North licence holders with benefitted land when supplementary announcements for the Lowbidgee are made;

Note: Demand will be assessed via an expression of interest process set out in clause 53 of this document.

- i. efficiency of water delivery; and
- j. requirements of water dependent ecosystems in Redbank North area.
- 52. Before forming an opinion that water has been fully distributed to Redbank North, SWC must take into account the following factors:
  - a. the availability of water to the Lowbidgee from the supplementary event;
  - b. any interruptions to water supply for this area during previous supplementary events;

<sup>7</sup> NSW Office of Water, December 2012

- c. demand for water by Redbank North licence holders with benefitted land when supplementary announcements for the Lowbidgee are made; and
- d. the efficiency of water distribution.
- 53. SWC must seek expressions of interest from the Redbank North licence holders prior to the commencement of diversions under such licence to ascertain demand for water referred to in clauses 51h and 52(c) above. The Redbank North licence holders must notify SWC immediately if their circumstances change after the commencement of diversions.

Note: Licence holders must notify SWC of a change in their circumstances that would impact on SWCs ability to release a particular volume from a work or to inundate a particular area. For example, if a bank or other work failed and a breakout occurred, SWC must be notified immediately upon the licence holder becoming aware of the failure so that SWC can respond and adapt to the changed circumstances.

- 54. SWC must release water from regulators back into the Murrumbidgee Regulated River, located at the downstream end of the Redbank North area when, in SWC's opinion, floodwaters are threatening bank stability.
- 55. If in the opinion of SWC water has been fully distributed, Redbank North licence holders may either trade that water or make it available under WSUA in accordance with Part 5 of these rules.

Note: Rules for trade of entitlement or account water accruing to the supplementary water (Lowbidgee) access licences are set out in clauses 53 to 58 of the Plan.

56. The distribution of water between properties described in clauses 50 to 55 may be varied at any time by agreement with all affected Redbank North licence holders

Note: The number of affected licence holders referred to in clause 56 will be determined by the nature of the proposed variation to the distribution rules.

# Part 4 Rules for water distribution within Redbank South area

57. The rules in this Part apply to water taken by licence holders from the nominated water supply works under supplementary water (Lowbidgee) access licence 40AL412443 ("the Redbank South licence").

Note: The nominated water supply works are Waugorah Regulator and Yanga Regulator.

58. Water is to be distributed by SWC to the Redbank South area by:

- a. overland flow sequentially from the top to the bottom of the Redbank South area for each event; or
- b. via the Nimmie-Caira infrastructure.

Note 1: Current infrastructure for Redbank South means that the bulk of the diversions to this area of the Lowbidgee will be made from the Redbank weir pool via the Yanga (1AS) regulator or under high flow conditions, the Waugorah (1ES) regulator. Use of this infrastructure prevents interrupted watering events from commencing at the point at which they left off.

Note 2: Distribution of water under the supplementary water (Lowbidgee) access licence to Redbank South via Nimmie-Caira infrastructure would require prior agreement with licence holders with land benefitted by the SWC Lowbidgee works within the Nimmie-Caira area, arrangements for costs associated with the use of this infrastructure and a dealing under s.71W of the Water Management Act 2000.

- 59. The delivery mechanism used for watering within Redbank South area will be determined by SWC prior to each supplementary event which is announced for supplementary water (Lowbidgee) access licences. In making its determination under this clause, SWC will consider:
  - a. likely volume of water available to the licence holder(s);
  - b. timing of water availability;
  - c. likely water availability of Lowbidgee extractions in the current water year;

<sup>8</sup> NSW Office of Water, December 2012

- d. recent inundation history, including the pattern of previous watering across the Redbank South area;
- e. demand for water by Redbank South licence holders with benefitted land when supplementary announcements for the Lowbidgee are made;

Note: Demand will be assess via an expression of interest process set out in clause 62 of this document.

- f. efficiency of water delivery; and
- g. requirements of water dependent ecosystems in Redbank South area.
- 60. If in the opinion of SWC water has been fully distributed, Redbank South licence holders may either trade that water or make it available under WSUA in accordance with Part 5 of these rules.

Note: Rules for trade of entitlement or account water accruing to the supplementary water (Lowbidgee) access licences are set out in clauses 53 to 58 of the Plan.

- 61. Before forming an opinion that water has been fully distributed to Redbank South, SWC must take into account the following factors:
  - a. the availability of water to the Lowbidgee from the supplementary event;
  - b. demand for water by Redbank South licence holders with benefitted land when supplementary announcements for the Lowbidgee are made; and
  - c. the efficiency of water distribution.
- 62. SWC will seek expressions of interest from Redbank South licence holders prior to taking and distributing water to ascertain demand for water referred to in clauses above and 61(b) above. The Redbank South licence holders must notify SWC immediately if their circumstances change after the commencement of diversions.

Note: Licence holders must notify SWC of a change in their circumstances that would impact on SWCs ability to release a particular volume from a work or to inundate a particular area. For example, if a bank or other work failed and a breakout occurred, SWC must be notified immediately upon the licence holder becoming aware of the failure so that SWC can respond and adapt to the changed circumstances.

# Part 5 Water supply under agreement (WSUA)

63. Water may be supplied by the licence holders to land other than the benefitted land as WSUA, if SWC is of the opinion that supply is physically possible and:

- a. water requirements of licence holder(s) in an area of the Lowbidgee, established in clause 10, have been met, or
- b. all affected licence holders agree to any proposed WSUA, or
- c. flows are greater than the requirements of licence holders with benefitted land of that area of the Lowbidgee.

Note 1: Water provided under these arrangements will be accounted for as water ordered by the licence holders and will be debited from their water account.

Note 2: In the Nimmie-Caira area, satisfaction of the requirements in clause 63 relates to all tiers T1A, T1B, T2 and T3.

Note 3: Charges for water provided under these arrangements are a commercial arrangement between the WSUA landholders and the licence holders.

64. Clause 63 does not apply to the distribution of water under clause 24.

- 65. When, in the opinion of SWC there is sufficient water available to satisfy all benefitted land within an area of the Lowbidgee shown in the map in Schedule 1 and land other than the benefited land, then water may be supplied to all areas simultaneously. Provided:
  - a. the supply of water to land other than the benefited land under WSUA does not significantly alter the timing of water supplied to benefitted land; and
  - b. the requirements of clauses 66 and 67 are met.

- 66. The licence holders must obtain the written approval of SWC for any proposed WSUA before any water is supplied under that agreement.
- 67. Any water supplied by licence holders under a WSUA must be in accordance with any requirements of SWC as to how that physical transfer of water is to be effected.

# Part 6 Advice from licence holders

68. SWC must consider advice from licence holders in the relevant area of the Lowbidgee in relation to forming its opinion under the following clauses:

# In the Nimmie-Caira area:

- a. Clauses 25, 26, 27, 28, 29 and 30 relating to satisfaction of water requirements of each Tier;
- b. Clause 31, relating to timing of T1A;
- c. Clause 32 and 33 in relation to the distribution of water for T1A;
- d. Clause 34, 35, 36 and 37, relating to the need for the distribution of water under T1B;
- e. Clause 38 and 41, relating to the distribution of water for T2;
- f. Clause 43 and 44, relating to declaration of 'dry year";
- g. Clause 46, 47 and 48 relating to the distribution of water for T3;
- h. Clause 45 and 49, relating to variation to the rules.

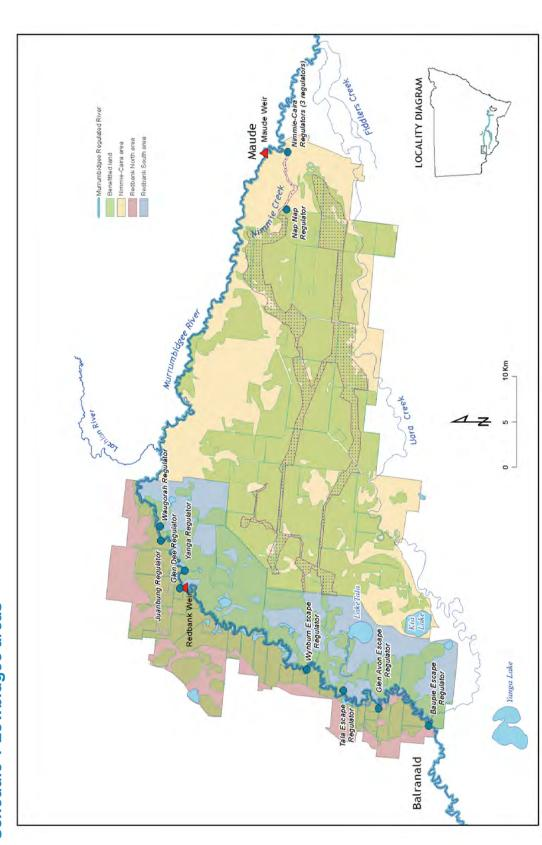
# In the Redbank North area:

- i. Clauses 51, 52 and 53, relating to the distribution of water within the Redbank North area;
- j. Clause 55 relating to the satisfaction of water requirements in the Redbank North area.
- k. Clause 56, relating to variation to the rules.

# In the Redbank South area:

- I. Clause 59 relating to the works used to deliver water;
- m. Clause 60, 61 and 62 relating to the satisfaction of water requirements.

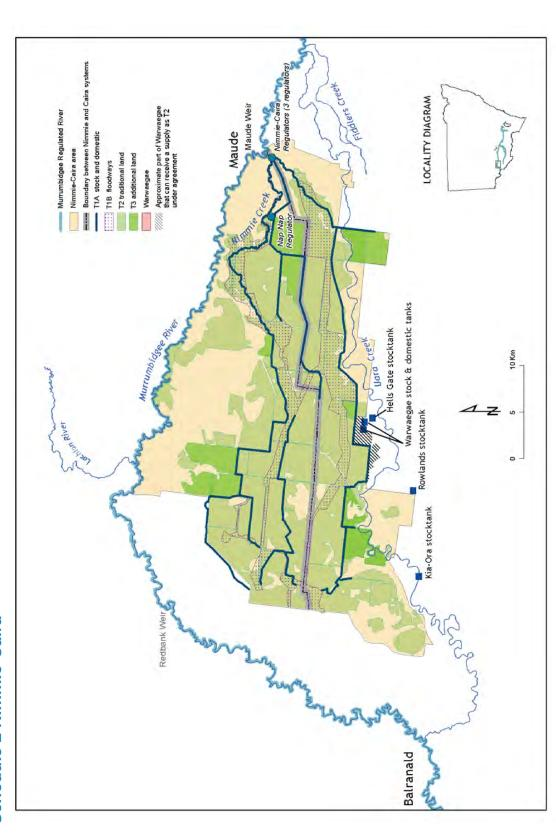




NEW SOUTH WALES GOVERNMENT GAZETTE No. 130









5238

#### WATER ACT 1912

AN application for a licence under section 10 of Part 2 of the Water Act 1912, being within a proclaimed (declared) local area under section 5 (4) of the said Act, has been received as follows:

BATHURST CITY COUNCIL for a cutting of Raglan Creek on Lot 10, DP 814483; Lot 6, DP 1034958 and Lot 1, DP 1086580, Parish of Kelso, County of Roxburgh, for a diversion work. (Reference: 80SL096367).

Any inquiries should be directed to (02) 6841 7414.

Written objections, from any local occupier or statutory authority, specifying grounds and how their interests are affected, must be lodged with the NSW Office of Water, PO Box 717, Dubbo NSW 2830, within 28 days of this publication.

> RICHARD WHEATLEY, Senior Licensing Officer

# **Other Notices**

## APPRENTICESHIP AND TRAINEESHIP ACT 2001

NOTICE is given that the Commissioner for Vocational training has made a Vocational Training Order for the recognised traineeship vocation of:

• Electrotechnology – Computer Assembly and Repair under section 6 of the Apprenticeship and Traineeship Act 2001.

The Order specifies a number of matters relating to the required training for the vocation including the term/s of traineeship, probationary period/s and qualification/s to be undertaken.

The Order will take effect from the date of publication in the *NSW Government Gazette*.

Copies of the Orders may be inspected at any State Training Services Regional office of the Department of Education and Communities or on the Internet at: https://www.training.nsw.gov.au/cib\_vto/cibs/cib\_572.html

#### **APPRENTICESHIP AND TRAINEESHIP ACT 2001**

NOTICE is given that the Commissioner for Vocational training has varied the Vocational Training Order for the recognised traineeship vocation of:

Civil Construction

and trade vocation of:

• Civil Construction Supervision

under section 6 of the Apprenticeship and Traineeship Act 2001.

The Orders specify a number of matters relating to the required training for the vocations including the term/s of traineeship/apprenticeship, probationary period/s and qualification/s to be undertaken.

The Orders will take effect from the date of publication in the *NSW Government Gazette*.

Copies of the Orders may be inspected at any State Training Services Regional office of the Department of Education and Communities or on the Internet at: https://www.training.nsw.gov.au/cib\_vto/cibs/cib\_573.html

Notice is also given that the following recognised traineeship vocations have been repealed:

- Civil Construction Bridge Construction and Maintenance
- Civil Construction Pipe Laying
- Civil Construction Road Construction and Maintenance
- Civil Construction Road Marking
- Civil Construction Tunnel Construction
- Civil Construction Timber Bridge Construction and Maintenance

# APPRENTICESHIP AND TRAINEESHIP ACT 2001

UNDER section 5 of the Apprenticeship and Traineeship Act 2001, the following traineeship vocation is now repealed:

Security Operations

https://www.training.nsw.gov.au/aacs/advice\_instructions/ security\_operations.html

#### **ASSOCIATIONS INCORPORATION ACT 2009**

Reinstatement of Cancelled Association Pursuant to Section 84

TAKE notice that the incorporation of MYUNGSUNG PRESBYTERIAN CHURCH OF SYDNEY INC (Y3044638) cancelled on 29 May 2009 is reinstated pursuant to section 84 of the Associations Incorporation Act 2009.

Dated this 17th day of December 2012.

ROBYNE LUNNEY, Manager, Case Management, Registry of Co-operatives & Associations, NSW Fair Trading, Department of Finance & Services

#### **ASSOCIATIONS INCORPORATION ACT 2009**

Reinstatement of Cancelled Association Pursuant to Section 84

TAKE notice that the incorporation of CONCORD OUT OF SCHOOL HOURS CARE INC (Y0967643) cancelled on 21 August 2009 is reinstated pursuant to section 84 of the Associations Incorporation Act 2009.

Dated this 17th day of December 2012.

ROBYNE LUNNEY, Manager, Case Management, Registry of Co-operatives & Associations, NSW Fair Trading, Department of Finance & Services

#### **ASSOCIATIONS INCORPORATION ACT 2009**

Reinstatement of Cancelled Association Pursuant to Section 84

TAKE notice that the incorporation of BRAIDWOOD JOCKEY CLUB INCORPORATED (Y2157528) cancelled on 29 May 2009 is reinstated pursuant to section 84 of the Associations Incorporation Act 2009.

Dated this 17th day of December 2012.

ROBYNE LUNNEY, Manager, Case Management, Registry of Co-operatives & Associations, NSW Fair Trading, Department of Finance & Services

#### **ASSOCIATIONS INCORPORATION ACT 2009**

Reinstatement of Cancelled Association Pursuant to Section 84

TAKE notice that the incorporation of NAMOI PISTOL CLUB INCORPORATED (INC9874621) cancelled on 4 March 2011 is reinstated pursuant to section 84 of the Associations Incorporation Act 2009.

Dated this 17th day of December 2012.

ROBYNE LUNNEY, Manager, Case Management, Registry of Co-operatives & Associations, NSW Fair Trading, Department of Finance & Services

#### **ASSOCIATIONS INCORPORATION ACT 2009**

Cancellation of Incorporation Pursuant to Section 72

TAKE notice that the incorporation of the following associations is cancelled by this notice pursuant to section 72 of the Associations Incorporation Act 2009.

Cancellation is effective as at the date of gazettal.

Hopelive Incorporated - Inc9887263

Bathurst Tucker Van Incorporated - Inc9893277

Friends of Grantham Incorporated – Y2815123

National Seniors Australia Lake Macquarie Branch Incorporated – Y1963404

Gosford City Food Services Incorporated – Y2363428

Wyong Shire Food Services Incorporated – Inc3443893

Australasian Association for Cognitive and Behaviour Therapy (New South Wales) Incorporated – Y0933030

Tamworth Friends of the Visually Impaired Inc – Y1560041

The Art Club Incorporated - Inc9891275

East Coast Highland Games Association Incorporated - Inc9891975

Epping Youth Development Group Inc - Y1253541

Sinava Australia Incorporated – Inc9895785

Coreen & District Football League Inc – Y0043708

The Jim Wicks Support Fund Incorporated – Inc9884037

Dated this 18th day of December 2012.

ROBYNE LUNNEY, Manager, Case Management, Registry of Co-operatives & Associations, NSW Fair Trading, Department of Finance & Services

#### **CHARITABLE TRUSTS ACT 1993**

Notice Under Section 15

Proposed Scheme Relating to the Henry Salkauskas Art (Purchase) Award (Trust

THE Henry Salkauskas Art (Purchase) Award (Trust) ('the Trust') is an inter-vivos trust established to maintain a fund to facilitate the purchase, by the Trustees of the Art Gallery of New South Wales (AGNSW) of an Australian contemporary art work for addition to the permanent exhibited collection of the AGNSW, for the purpose of honouring the memory of the late Henry Salkauskas. A sum of \$30,000 was transferred by the grantor, Ona-Ana Salkauskas, to the Trustees of the AGNSW to be held on trust.

The Trustees claim that there are now insufficient funds to generate sufficient income to fund the purchase of suitable art works. The AGNSW seeks to have the Trust wound up and the funds transferred to the Art Gallery New South Wales Trust ('Art Gallery Trust') to be contributed to a fund within the Art Gallery Trust to purchase or contribute to the purchase of an Australian contemporary artwork. As at 27 October 2011, the Trust had the sum of \$34,692.47 in capital and the sum of \$3,389.41 described by the AGNSW as 'expendable', presumably income.

Section 12 of the Charitable Trusts Act 1993 allows the Attorney General to, by order, establish a scheme for the administration of any charitable trust. Section 12 (1) (b) provides that the Attorney General may 'establish a scheme to extend or vary the powers of the trustees of a charitable trust or prescribe or vary the manner or mode of administration of a charitable trust, either generally or in a particular case, if it appears to the Attorney General that it is expedient to do so in the interests of the administration of the charitable trust...'.

The Solicitor General, as delegate of the Attorney General in Charitable Trusts Act 1993 matters, has determined that the Henry Salkauskas Art (Purchase) Award (Trust) is a trust for a valid charitable purpose, being a gift either for the 'advancement of education' or 'other purposes beneficial to the community'. The Solicitor General has approved of a scheme which will vary the manner or mode of administration of the Trust by permitting the use of the capital and income to purchase from time to time until the fund is dissipated an Australian contemporary art work for the AGNSW's permanent collection.

Accordingly, the Solicitor General, has approved of the establishment of an administrative scheme pursuant to section 12 (1) (b) of the Charitable Trusts Act 1993 to allow for the use of the capital and income of the Henry Salkauskas Art (Purchase) Award (Trust) to purchase, from time to time until the funds are dissipated, for the AGNSW's permanent collection, an Australian contemporary art work. The purchase to be clearly named and labelled "Henry Salkauskas Art (Purchase) Award (year acquired)."

Take note that within one month after the publication of this notice any person may make representations or suggestions to the Attorney General in respect of the proposed scheme. Enquiries may be made to (02) 9224 5274.

Dated: 11 December 2012.

LAURIE GLANFIELD, Director General, NSW Department of Attorney General and Justice

# **CHARITABLE TRUSTS ACT 1993**

Notice Under Section 15 Proposed Scheme Relating to the Robert Le Gay Brereton Memorial Prize

BY deed dated 4 May 1954, executed by the "founders", Geoffrey Le Gay Brereton, Beryl Armstrong and John Le Gay Brereton and the Trustees of the Art Gallery of New South Wales (AGNSW), the Trustees of the AGNSW were named the Trustees of the Robert Le Gay Brereton Memorial Prize Fund. The Trust was established to promote the study of the art of draughtsmanship and to fund a prize in memory of Robert Le Gay Brereton, a serviceman killed during war service in World War II.

As at 30 September 2011 the Trust was comprised of \$6,372.22 in capital and \$5,457.41 described as expendable (presumably income). Since 2002 the value of the prize has been \$800, reduced from \$1200 in 1988. The trust only permits the income and not capital to be used for the prize.

The AGNSW seeks to have the funds applied cy-pres because it believes that the objects of the trust have failed. The prize was first awarded in 1955 and, according to the AGNSW, the prize has received a low level of interest for most of its existence. The number of entrants has remained below 10 since 2003, with some years the number being 5 or less. The prize was last awarded in 2010. In 2011 there was only one entrant who did not meet the required standard, so no award was made. The prize was not awarded for the same reasons in 1976, 1986 and 2007.

The AGNSW has tried a number of things to increase the level of interest in the prize and now wants the Trust wound up and the funds transferred to a specific fund within the AGNSW Trust to be administered by the AGNSW's Public Program Department.

Section 12 of the Charitable Trusts Act 1993 allows the Attorney General to, by order, establish a scheme for the administration of any charitable trust, such as the Le Gay Brereton Trust. Section 12 (1) (b) provides that the Attorney General may 'establish a scheme to extend or vary the powers of the trustees of a charitable trust or prescribe or vary the manner or mode of administration of a charitable trust, either generally or in a particular case, if it appears to the Attorney General that it is expedient to do so in the interests of the administration of the charitable trust...'.

The Solicitor General, as delegate of the Attorney General in such matters, has determined that the Robert Le Gay Brereton Memorial Prize is a trust for a valid charitable purpose. The Solicitor General has approved of a scheme which will vary the manner or mode of administration of the Trust by permitting the use of the capital and income of the trust to award the prize until the fund is dissipated

Accordingly, the Solicitor General, has approved of the establishment of an administrative scheme pursuant to section 12 (1) (b) of the Charitable Trusts Act 1993 to allow for the use of the capital and income to continue funding the Robert Le Gay Brereton Memorial Prize until the fund is dissipated.

Take note that within one month after the publication of this notice any person may make representations or suggestions to the Attorney General in respect of the proposed scheme. Enquiries may be made to (02) 9224 5274.

Dated: 11 December 2012.

LAURIE GLANFIELD, Director General, NSW Department of Attorney General and Justice

#### **COMPANION ANIMALS REGULATION 2008**

Revocation of Order of Approved Organisation under Clause 16 (d) of the Companion Animals Regulation 2008

THE Order dated 7 January 2010, which approved the organisation referred to in the Schedule below and published in *New South Wales Government Gazette* No. 11, Folio 133 on 15 January 2010, is hereby revoked.

#### **SCHEDULE**

Name of organisation	Address of organisation	Name of contact officer for organisation
Coastal Paws Rescue.	PO Box 216, Toukley NSW 2263.	Ms Corinne TISDELL. Ms Shannon MACLEAN.

Dated: 14 December 2012.

ROSS WOODWARD, Chief Executive, Local Government, Delegate of the Director General, Department of Premier and Cabinet

#### **COMPANION ANIMALS REGULATION 2008**

Order

Organisations Approved by the Chief Executive, Local Government, under Clause 3 (1) of the Companion Animals Regulation 2008

PURSUANT to Clause 3 (1) of the Companion Animals Regulation 2008, the organisation listed in Schedule 1 is hereby approved, subject to the conditions contained in Schedule 2.

SCHEDULE 1

Name of organisation	Address of organisation	Name of contact officer for organisation
The Feline Association of NSW Inc.	PO Box 480, Mt Druitt NSW 2770.	Ms Deborah NUGENT.

#### SCHEDULE 2

- 1. Guidelines for Approval as a Recognised Breeder Body under Clause 3 (1) of the Companion Animals Regulation 2008, enables members of the body to pay the discounted registration fee for a dog or cat that is kept for breeding purposes.
- 2. The Division of Local Government has published a guideline for approval to be a recognised breeder body under clause 3 (1) of the Companion Animals Regulation 2008. Organisations seeking approval must complete the application form contained within the guideline and forward it to the Division of Local Government. Approval is granted by way of an order published in the *New South Wales Government Gazette*.
- 3. The approval is valid for five years from the date of publication in the *New South Wales Government Gazette*.

The Division will notify an organisation holding an approval of the need to re-apply within three months of the expiry date of the approval. If the organisation does not re-apply within the prescribed timeframe, the approval will automatically lapse.

Dated: 14 December 2012.

ROSS WOODWARD, Chief Executive, Local Government, Delegate of the Director General, Department of Premier and Cabinet

#### **COMPANION ANIMALS REGULATION 2008**

#### Addendum

THE Order made under Clause 16 (d) of the Companion Animals Regulation 2008, published in *NSW Government Gazette* No. 44 on 27 April 2012, Folio1038, is hereby modified by deletion of any and all references relating to Border Rescue Grooming and Transport and by the insertion instead of the organisation referred to in Schedule 1 below.

The Order contained in Schedule A of this Addendum has the effect of modifying the original Order made under Clause 16 (d) of the Companion Animals Regulation 2008 and published in *NSW Government Gazette* No. 44 on 27 April 2012, Folio1038. However, it is intended that the Gazettal date of the original Order remains 27 April 2012.

#### SCHEDULE A

#### Order

#### Organisations Approved by the Chief Executive, Local Government, under Clause 16 (d) of the Companion Animals Regulation 2008

PURSUANT to Clause 16 (d) of the Companion Animals Regulation 2008, the organisation listed in Schedule 1 is hereby approved, subject to the conditions contained in Schedule 2.

Name of organisation	Address of organisation	Name of contact officer for organisation
Border Canine Rescue	127 Townsend Street, Howlong NSW 2643	Ms Karen THOMPSON

#### SCHEDULE 1

#### SCHEDULE 2

- 1. The exemption under Clause 16 (d) of the Companion Animals Regulation 2008 from the requirements of section 9 of the Companion Animals Act 1998 only applies to an animal in the custody of an organisation listed in Schedule 1 if the organisation is holding that animal for the sole purpose of re-housing the animal with a new owner.
- 2. The exemption under Clause 16 (d) of the Companion Animals Regulation 2008 from the requirements of section 9 of the Companion Animals Act 1998 only applies to an animal in the custody of an organisation listed in Schedule 1 if the organisation maintains

appropriate records that show compliance with the Companion Animals Act 1998, Companion Animals Regulation 2008 and the Guidelines for Approval to be an Organisation Exempt from Companion Animal Registration under Clause 16 (d) of the Companion Animals Regulation 2008.

- 3. The exemption under Clause 16 (d) of the Companion Animals Regulation 2008 from the requirements of section 9 of the Companion Animals Act 1998 only applies to an animal in the custody of an organisation listed in Schedule 1 if the organisation maintains a register that is made available to the relevant local council and the Division of Local Government, Department of Premier and Cabinet as requested. The Register must list the names of all carers involved in the re-homing of animals and the locations of all animals received under the exemption while in the custody of the organisation.
- 4. The exemption under Clause 16 (d) of the Companion Animals Regulation 2008 from the requirements of section 9 of the Companion Animals Act 1998 expires five years from the date of this order, unless revoked or varied at an earlier time.

Date: 17 December 2012.

ROSS WOODWARD, Chief Executive, Local Government, Delegate of the Director General, Department of Premier and Cabinet

#### **DISTRICT COURT ACT 1973**

District Court of New South Wales

#### Direction

PURSUANT to section 173 of the District Court Act 1973, I direct that the District Court shall sit in its criminal jurisdiction at the place and time shown as follows:

Nowra 10.00am 8 April 2013 (2 weeks)

Dated this 13th day of December 2012.

R. O. BLANCH, Chief Judge

#### **GEOGRAPHICAL NAMES ACT 1966**

Notice to Assign Urban Place Names in the Newcastle Local Government Area

PURSUANT to the provisions of section 10 of the Geographical Names Act 1966, the Geographical Names Board hereby notifies that it has this day assigned the names 'Civic' and 'Honeysuckle' with a designation of Urban Place in the Newcastle Local Government Area.

The position and extent for these features is recorded and shown in the Geographical Names Register of New South Wales which can be viewed on the Geographical Names Board's internet site at www.gnb.nsw.gov.au

> K.RICHARDS, Acting Secretary

Geographical Names Board PO Box 143 Bathurst NSW 2795

# HEALTH ADMINISTRATION ACT 1982

LAND ACQUISITION (JUST TERMS COMPENSATION) ACT 1991

Notice of Acquisition of Land by Compulsory Process for the Purposes of the Health Administration Act 1982

PURSUANT to section 10 of the Health Administration Act 1982 and section 19 (1) of the Land Acquisition (Just Terms Compensation) Act 1991, the Health Administration Corporation by its delegate declares, with the approval of the Governor, that the land described in the Schedule below is by this notice acquired by compulsory process for the purposes of the Health Administration Act 1982.

Signed at Sydney this 14th day of December 2012.

DAVID GATES, Director, Business & Asset Services & Chief Procurement Officer, NSW Ministry of Health a duly authorised delegate of the Health Administration Corporation

# SCHEDULE

Land

ALL THAT piece or parcel of land situated at Tamworth in the Tamworth Local Government Area, Parish of Tamworth, County of Inglis, comprising Lots 1 & 2 in DP 533835, Lots 99 & 335 in DP 753848, part of Lots 108 & 109 in DP 753848, part of Lot 1 in DP 1175412 and part of Lot 7008 in DP 1076546 as shown as Lots 1-5 in Plan of Acquisition DP 1181268.

#### HERITAGE ACT 1977

#### Erratum

THE notice published in the *New South Wales Government Gazette* No. 127 of Tuesday, 11 December 2012, Special Supplement, relating to Heritage Act 1977, Toongabbie Government Farm Archaeological Site, Notice of Listing on the State Heritage Register under Section 37 (1) (b) and Order under Section 57 (2) to Grant Site Specific Exemptions from Approval, should have read under Schedule "B":

#### SCHEDULE "B"

All those pieces or parcels of land known as Lots 222, 223 and 225 of Deposited Plan 234686; Lots 2 and 3 of Deposited Plan 551352; Lot 18 of DP 230547; Lot 7016 of Deposited Plan 1031216; Lot 7018 of Deposited Plan 1031217; Part Lot 1 of Deposited Plan 780050 and Crown Waterway–Non-Tidal, Toongabbie Creek in Parish of St John, County of Cumberland, shown on the plan catalogued HC 2515 in the office of the Heritage Council of New South Wales.

#### HOUSING ACT 2001

Notification of Compulsory Acquisition of Land

THE New South Wales Land and Housing Corporation declares, with the approval of Her Excellency the Governor, that the land described in the Schedule below is acquired by compulsory process under the provisions of the Land Acquisition (Just Terms Compensation) Act 1991 for the purposes of the Housing Act 2001.

Dated this 19th day of December 2012.

MICHAEL COUTTS-TROTTER, Director-General

#### SCHEDULE

The land shown as Lots 1 and 2 on the plan of land at Bateau Bay, in the Local Government Area of Wyong, Parish of Tuggerah, County of Northumberland registered at Land and Property Information NSW as Deposited Plan No. 1174127.

#### NATIONAL PARKS AND WILDLIFE ACT 1974

#### Proclamation

I, Professor MARIE BASHIR, A.C., C.V.O., Governor of the State of New South Wales, with the advice of the Executive Council and in pursuance of the powers vested in me under section 68 of the National Parks and Wildlife Act 1974, with the consent of every owner and occupier do, on the recommendation of the Chief Executive of the Office of Environment and Heritage (OEH), by this my Proclamation declare the lands described hereunder to be a wildlife refuge for the purposes of the abovementioned Act.

To be known as "Lake Parramatta Wildlife Refuge"

Signed and sealed at Sydney this 5th day of December 2012.

MARIE BASHIR, Governor

By Her Excellency's Command,

ROBYN PARKER, M.P., Minister for the Environment

#### GOD SAVE THE QUEEN!

Description

#### Council – Parramatta and The Hills Shire

County Cumberland, Parish Field of Mars, 75 hectares, being Lots 7022 and 7023, DP 1124101; Lot 7304, DP 1148769; Lot 7028, DP 1124167; Lots 1 and 2, DP 540643; Lot 2, DP 581960; Lots 7019, 7020 and 7021, DP 93888, Lots 4 & 5 DP249668, Lot 1, DP 998942; Lots 1, 2, 3 and 4, DP 998941; Lot 1, DP 999429 and Lot 1, DP 210580. OEH FIL 12/5558

#### POISONS AND THERAPEUTIC GOODS ACT 1966

Order Under Clause 175 (1), Poisons and Therapeutic Goods Regulation 2008

#### Withdrawal of Drug Authority

IN accordance with the provisions of Clause 175 (1) of the Poisons and Therapeutic Goods Regulation 2008 an Order has been made on Mr PETER BREINL, PHA0001173051, of 11 Faraday Road, Padstow NSW 2211, prohibiting him until further notice, as a pharmacist from supplying or having possession of, or manufacturing drugs of addiction or manufacturing any preparation, admixture or extract of a drug of addiction as authorised by Clauses 101 and 102 of the Regulation.

This Order is to take effect on and from 27 December 2012.

Dated at Sydney, 19 December 2012.

Dr MARY FOLEY, Director-General, Ministry of Health New South Wales

#### POISONS AND THERAPEUTIC GOODS ACT 1966

Order Under Clause 175 (1), Poisons and Therapeutic Goods Regulation 2008

Withdrawal of Drug Authority

IN accordance with the provisions of Clause 175 (1) of the Poisons and Therapeutic Goods Regulation 2008 an Order has been made on Dr CHING KUN EDMOND KWAN, MED0001062383, of 90 George Street, Parramatta NSW 2150, prohibiting him until further notice, as a medical practitioner from supplying or having possession of drugs of addiction as authorised by Clause 101 of the Regulation and issuing a prescription for a drug of addiction as authorised by Clause 77 of the Regulation.

This Order is to take effect on and from 21 December 2012.

Dated: 19 December 2012.

Dr MARY FOLEY, Director-General, Ministry of Health, New South Wales

# POISONS AND THERAPEUTIC GOODS ACT 1966

Order Under Clause 175 (1), Poisons and Therapeutic Goods Regulation 2008

Restoration of Drug Authority

IN accordance with the provisions of Clause 175 (1) of the Poisons and Therapeutic Goods Regulation 2008, a direction has been issued that the Order that took effect on and from 28 July 2009 for the withdrawal of authority of SHANNAN JOHN AITKEN (NMW0001369517) of 41 Page Avenue, North Nowra NSW 2541 to be in possession of or supply drugs of addiction as authorised by Clauses 101 and 103 of the Regulation shall cease to operate from 6 November 2012.

Dated: 31 October 2012.

Dr MARY FOLEY, Director-General, Ministry of Health, New South Wales

# THREATENED SPECIES CONSERVATION ACT 1995

Notice of Preliminary Determination

THE Scientific Committee has made a Preliminary Determination proposing that the following be listed in the relevant Schedule of the Threatened Species Conservation Act 1995.

**Critically Endangered Species** (Part 1 of Schedule 1A) *Corunastylis* sp. Charmhaven (NSW896673), an orchid

This species was provisionally listed as a Critically Endangered species on 5 October 2012.

Any person may make a written submission regarding this Preliminary Determination. Send submissions to Suzanne Chate, NSW Scientific Committee Unit, PO Box 1967, Hurstville BC 1481. Submissions close 8 March 2013.

A copy of the Determination, which contains the reasons for the determination, may be obtained free of charge on the Internet www.environment.nsw.gov.au, by contacting the Scientific Committee Unit, PO Box 1967, Hurstville BC 1481. Tel: (02) 9585 6940 or Fax (02) 9585 6606, or in person at the Office of Environment and Heritage Information Centre, Level 14, 59-61 Goulburn Street, Sydney. Copies of the determination may also be obtained from National Parks and Wildlife Service Area Offices and Visitor Centres, subject to availability.

> Associate Professor MICHELLE LEISHMAN, Chairperson

#### **TRANSPORT ADMINISTRATION ACT 1988**

LAND ACQUISITION (JUST TERMS COMPENSATION) ACT 1991

Notice of Compulsory Acquisition of Land for the Purpose of Transport for NSW

TRANSPORT FOR NSW, with the approval of Her Excellency the Governor, declares that the land described in the Schedule hereto is acquired by compulsory process under the provisions of the Land Acquisition (Just Terms Compensation) Act 1991, for the purposes of Transport for NSW, as authorised by the Transport Administration Act 1988.

Dated this 18th day of December 2012.

TERRY BRADY, General Manager, Country Rail Contracts, Transport Services Division

#### **SCHEDULE**

All that piece or parcel of land situated at Lochinvar in the Local Government Area of Maitland, Parish of Gosforth, County of Northumberland and State of New South Wales, being identified as Lot 1408, Deposited Plan 1141534 and having an area of 47.8 square metres.

### **TRANSPORT ADMINISTRATION ACT 1988**

Order No. 96

Amendments to Passenger Fares and Coaching Rates Handbook

Commencing on 6 January 2013

RAIL CORPORATION NEW SOUTH WALES, pursuant to section 85 of the Transport Administration Act 1988, makes the following order:

- 1. This Order shall take effect from 6 January 2013.
- The handbook issued by Rail Corporation New South Wales entitled "Passenger Fares and Coaching Rates Handbook – Effective from 2nd January 2012" and adopted and incorporated by reference in Order No. 95 published in the NSW Government Gazette, is withdrawn.

3. The new handbook issued by Rail Corporation New South Wales entitled "Passenger Fares and Coaching Rates Handbook – Effective from 6th January 2013" is adopted by reference in this order and replaces the handbook referred to in 2 above.

The seal of Rail Corporation New South Wales was hereunto affixed in the presence of:

IRENE RUSAK, General Counsel (Witness) ROB MASON, CE RailCorp (Authorised Officer)

# WORK HEALTH AND SAFETY REGULATION 2011

(Clause 684)

# Exemption No. 011/12

I, JOHN WATSON, General Manager, Work Health and Safety Division of the WorkCover Authority of New South Wales, pursuant to Clause 684 of the Work Health and Safety Regulation 2011 grant the following exemption.

Dated this 19th day of December 2012.

JOHN WATSON, General Manager, Work Health & Safety Division, WorkCover Authority of New South Wales

#### Work Health and Safety Regulation 2011 Exemption No. 011/12

# 1. Name of Exemption

This Exemption is the Work Health and Safety Regulation 2011, Exemption No. 011/12.

# 2. Commencement

This Exemption commences on the date of gazettal in the *NSW Government Gazette* and has effect until 31 December 2014.

# 3. Exemption

This Exemption is made by the WorkCover Authority of New South Wales on its own initiative.

This Exemption applies to persons ("prescribed persons") to the extent that those persons are conducting a business or undertaking in relation to inflatable amusement devices, and, without limitation those persons:

- (a) with the management or control of inflatable amusement devices,
- (b) that manufacture inflatable amusement devices,
- (c) that import registrable inflatable amusement devices
- (d) that supply registrable inflatable amusement devices,
- (e) that commission registrable inflatable amusement devices, and
- (f) that conduct annual inspections of inflatable amusement devices

as referred to in the Applicable Provisions.

The prescribed persons are exempt from the Applicable Provisions to the extent specified, and subject to the conditions, in the Schedule to this Exemption.

# 4. Definitions

For the purposes of this Exemption:

- Amusement device is as defined in Clause 5 of the Regulation
- *Applicable Provisions* means Parts 5.2 and 5.3 of the Regulation,
- Inflatable amusement device means an amusement device that is an "inflatable structure or device (continuously blown)"
- *Inflatable structure or device (continuously blown)* means a structure or device relying on a continuous supply of air pressure to maintain its shape, on or in which patrons may play.
- *Regulation* means the Work Health and Safety Regulation 2011
- *Platform height* means the height of the highest part of an inflatable amusement device designed to support persons who use the inflatable amusement device, as measured from the supporting ground to the top surface of the platform on the inflated, but unloaded, inflatable amusement device

# SCHEDULE

This Exemption is limited to the extent, and subject to the conditions, following:

- (a) the inflatable amusement device must have a platform height of less than 3 metres
- (b) nothing in this Exemption affects any other applicable requirement imposed by law in relation to the matters relating to this Exemption, including other maintenance and inspection requirements such as in Clauses 150 and 213 of the Regulation.

# WORK HEALTH AND SAFETY REGULATION 2011

# (Clause 684)

# Exemption No. 012/12

I, JOHN WATSON, General Manager, Work Health and Safety Division of the WorkCover Authority of New South Wales, pursuant to Clause 684 of the Work Health and Safety Regulation 2011 grant the following exemption.

Dated this 19th day of December 2012.

JOHN WATSON, General Manager, Work Health & Safety Division, WorkCover Authority of New South Wales

# Work Health and Safety Regulation 2011 Exemption No. 012/12

# 1. Name of Exemption

This Exemption is the Work Health and Safety Regulation 2011, Exemption No. 012/12.

# 2. Commencement

This Exemption commences on the date of gazettal in the *NSW Government Gazette* and has effect until 31 December 2014.

# 3. Exemption

This Exemption is made by the WorkCover Authority of New South Wales on its own initiative.

This Exemption applies to persons ("prescribed persons") to the extent that those persons are conducting a business or undertaking in relation to inflatable amusement devices, and, without limitation those persons:

(a) with the management or control of inflatable amusement devices, and

(b) that conduct annual inspections of inflatable amusement devices

as referred to in the Applicable Provisions.

The prescribed persons are exempt from the Applicable Provisions to the extent specified, and subject to the conditions, in the Schedule to this Exemption.

# 4. Definitions

For the purposes of this Exemption:

- Amusement device is as defined in Clause 5 of the Regulation
- *Applicable Provisions* means Parts 5.2 of the Regulation,
- *Inflatable amusement device* means an amusement device that is an "inflatable structure or device (continuously blown)"

# *Inflatable structure or device (continuously blown)* means a structure or device relying on a continuous supply of air pressure to maintain its shape, on or in which patrons may play.

*Regulation* means the Work Health and Safety Regulation 2011

**Platform height** means the height of the highest part of an inflatable amusement device designed to support persons who use the inflatable amusement device, as measured from the supporting ground to the top surface of the platform on the inflated, but unloaded, inflatable amusement device

# SCHEDULE

This Exemption is limited to the extent, and subject to the conditions, following:

- (a) the inflatable amusement device must have a platform height of less than 9 metres,
- (b) the persons are exempt from complying with the competent person definition given in Clause 241 (5) of the regulation subject to the person conducting the annual inspection being a person who has acquired through training, qualification or experience the knowledge and skills to inspect the amusement device,
- (c) nothing in this Exemption affects any other applicable requirement imposed by law in relation to the matters relating to this Exemption.

# WORK HEALTH AND SAFETY REGULATION 2011

# (Clause 684)

# Exemption No. 13/12

I, JOHN WATSON, General Manager, Work Health and Safety Division of the WorkCover Authority of New South Wales, pursuant to Clause 684 of the Work Health and Safety Regulation 2011 grant the following exemption.

Dated this 19th day of December 2012.

JOHN WATSON, General Manager, Work Health & Safety Division, WorkCover Authority of New South Wales

# Work Health and Safety Regulation 2011 Exemption No. 13/12

# 1. Name of Exemption

This Exemption is the Work Health and Safety Regulation 2011, Exemption No. 13/12.

#### 2. Commencement

This Exemption commences on the date of gazettal in the *NSW Government Gazette* and has effect until 31 December 2014.

#### 3. Exemption

This Exemption is made by the WorkCover Authority of New South Wales on its own initiative.

It applies to persons with the management or control of earthmoving machinery at a workplace.

Those persons are exempt from the requirements of Clause 217 of the Regulation, subject to the condition in the Schedule to this Exemption.

#### 4. Definitions

For the purposes of this Exemption:

*Earthmoving machinery* has the meaning provided in Clause 5 of the Regulation,

*Regulation* means the Work Health and Safety Regulation 2011,

# SCHEDULE

This Exemption is subject to the following condition:

(a) nothing in this Exemption affects any other applicable requirements imposed by law in relation to the matters relating to this Exemption, including the other operator protection Clauses 214 and 215 of the Regulation.

# **ELECTRICITY SUPPLY ACT 1995**

#### Section 119 (1) (a)

#### Order

I, Christopher Peter Hartcher, M.P., Minister for Resources and Energy, pursuant to section 119 (1) (a) of the Electricity Supply Act 1995 (the Act) declare as follows:

- 1. Each electricity load used by the persons (including any related bodies corporate) specified in the Schedule (the specified person) at the locations set out in the Schedule is partially exempt from the Energy Savings Scheme in Part 9 of the Act. The proportion of each electricity load that is exempt is specified in the Schedule as a percentage (the exempt proportion).
- 2. In applying the exemption granted by paragraph 1 of this Order a scheme participant may deduct from the total value of its liable acquisitions an allowance of 5% of the exempt proportion for losses occurring between the purchase of electricity by the scheme participant and its use by the specified person.
- 3. The exemption granted by paragraph 1 of this Order is effective from 1 January 2013 until revoked. The Order published on 16 December 2011, as amended on 25 June 2012, and all previous orders are revoked on and from 1 January 2013.
- 4. The Scheme Regulator, pursuant to section 120 (5) of the Act, is authorised to make rules with respect to the exemption granted by paragraphs 1 and 2 of this Order (including rules relating to assessment of deductions under Division 5 of the Act).

I am satisfied that each electricity load to which this Order applies is used in connection with an industry or activity that is both emissions intensive and trade exposed and that the exemption is generally consistent with the objects of Part 9 of the Act.

Dated: 18 December 2012.

#### CHRISTOPHER HARTCHER, M.P., Minister for Resources and Energy

Specified Person (name and Australian Business Number)	Specified Location (address)	Activity or industry	Exempt Proportion (per cent)
A.B.C. PAPER & PAPER MILLS PTY LIMITED 41 003 879 098	63-65 Redfern Street, Wetherill Park NSW 2164	Tissue paper manufacturing	60%
ACI OPERATIONS PTY LTD 94 004 230 326	5 Andrews Road, Penrith NSW 2750	Glass Containers Production	60%
ALCOA AUSTRALIA ROLLED PRODUCTS PTY LTD 50 069 853 229	Kiora Crescent, Yenorra NSW 2161	Rolled Aluminium Production	90%
<ul> <li>AMCOR PACKAGING (AUSTRALIA) PTY LTD</li> <li>Trading names: <ul> <li>Amcor Aerosols Australasia</li> <li>Amcor Australasia</li> <li>Amcor Beverage Cans Australasia</li> <li>Amcor Business Services</li> <li>Amcor Cartonboard</li> <li>Amcor Cartons Australasia</li> <li>Amcor Closure Systems Australasia</li> <li>Amcor Fibre Packaging Australasia</li> <li>Amcor Flexibles Australasia</li> <li>Amcor Glass Australasia</li> <li>Amcor Recycling Australasia</li> <li>Amcor St Regis Bates Australasia</li> </ul> </li> </ul>	1891 Botany Road, Matraville NSW 2036	Packaging and industrial paper manufacturing	90%

SCHEDULE

Specified Person (name and Australian Business Number)	Specified Location (address)	Activity or industry	Exempt Proportion (per cent)
<ul> <li>BLUESCOPE STEEL (AIS) PTY LTD</li> <li>Trading names: <ul> <li>Lysaght Building Industries</li> <li>Payroll-Chullora Building Products</li> <li>Coated Steel Aust</li> <li>Steel Flat Products for CSA</li> <li>19 000 019 625</li> </ul> </li> </ul>	Five Islands Road, Port Kembla NSW 2505	Integrated iron and steel manufacturing	90%
BORAL LIMITED 13 008 421 761	Taylor Avenue, New Berrima NSW 2577	Clinker production	90%
BORAL LIMITED 13 008 421 761	Maldon Bridge Road, Picton NSW 2571	Lime production; Clinker production	90%
BORAL LIMITED 13 008 421 761	Hume Street, Marulan South NSW 2579	Lime production	90%
BORAL LIMITED 13 008 421 761	Lot 3 Eubindal Road, Galong NSW 2585	Lime production	90%
BORG MANUFACTURING PTY LTD 31 003 246 357 Operated by Borg Panels Pty Ltd 54 139 584 900	Lowes Mount Road, Oberon NSW 2787	Reconstituted wood-based panels (particleboard) manufacturer	60%
CALTEX AUSTRALIA LIMITED Trading name: • Jet Fuels 40 004 201 307	2 Solander Street, Kurnell NSW 2231	Petroleum refining	90%
<ul> <li>CARTER HOLT HARVEY</li> <li>WOODPRODUCTS AUSTRALIA PTY</li> <li>LIMITED</li> <li>Trading names: <ul> <li>Carter Holt Harvey Wood Products</li> <li>CHH Pinepanels</li> <li>Wood Panels</li> <li>Carter Holt Harvey Wood Panels</li> </ul> </li> <li>93 002 993 106</li> </ul>	Lowes Mount Road, Oberon NSW 2787	Reconstituted wood-based panels (particleboard) manufacturer	60%
CARTER HOLT HARVEY WOODPRODUCTS AUSTRALIA PTY LIMITED Trading names: • Carter Holt Harvey Wood Products • CHH Pinepanels • Wood Panels • Carter Holt Harvey Wood Panels 93 002 993 106	Jepsen Avenue, Tumut NSW 2720	Reconstituted wood-based panels (particleboard) manufacturer	60%
CAUSMAG ORE COMPANY PROPRIETARY LIMITED Trading name: • Causmag International 73 004 301 517	2 Park Avenue, Young NSW 2594	Magnesia production	90%

Specified Person (name and Australian Business Number)	Specified Location (address)	Activity or industry	Exempt Proportion (per cent)
CSR LIMITED 90 000 001 276	Float Glass Plant, 8 Williamson Road, Ingleburn NSW 2565	Bulk Flat glass production	90%
HONAN HOLDINGS PTY LTD 31 000 392 727	36 Bolong Road, Bomaderry NSW 2541	High purity ethanol production	60%
HYDRO ALUMINIUM KURRI KURRI PTY LTD 55 093 266 221	Hart Road, Kurri Kurri NSW 2327	Aluminium Smelting	90%
ILLAWARRA COKE COMPANY PTY LTD 85 000 009 807	Lawrence Hargrave Drive, Coalcliff NSW 2508	Coke oven coke production	90%
ILLAWARRA COKE COMPANY PTY LTD 85 000 009 807	27 Railway Street, Corrimal NSW 2518	Coke oven coke production	90%
LYONDELLBASELL AUSTRALIA (HOLDINGS) PTY LTD 74 066 270 237	Durham Street, Rosehill NSW 2142	Polymer grade propene production	90%
NATIONAL CERAMIC INDUSTRIES AUSTRALIA PTY LIMITED 83 100 467 267	Racecourse Road, Rutherford NSW 2320	Ceramic floor and wall tile production	60%
NORSKE SKOG PAPER MILLS (AUSTRALIA) LIMITED 84 009 477 132	Norske Skog Paper Mill, 117 R.W. Henry Drive, Ettamogah NSW 2642	Newsprint manufacture	90%
ONESTEEL MANUFACTURING PTY LIMITED Trading names: • Onesteel Trak-Lok • Emrails • Onesteel Rod Bar & Wire • Onesteel Whyalla • Onesteel Whyalla Steelworks 42 004 651 325	22 Kellogg Road, Rooty Hill NSW 2766	Carbon steel from cold ferrous feed manufacture Integrated iron and steel manufacturing	90%
Operated by Onesteel NSW Pty Ltd 59 003 312 892			
ONESTEEL MANUFACTURING PTY LIMITED Trading names: • Onesteel Trak-Lok • Emrails • Onesteel Rod Bar & Wire • Onesteel Whyalla • Onesteel Whyalla Steelworks 42 004 651 325	Ingall Street, Mayfield NSW 2304	Carbon steel from cold ferrous feed manufacture Integrated iron and steel manufacturing	90%

Specified Person (name and Australian Business Number)	Specified Location (address)	Activity or industry	Exempt Proportion (per cent)
ONESTEEL MANUFACTURING PTY LIMITED Trading names: • Onesteel Trak-Lok • Emrails • Onesteel Rod Bar & Wire • Onesteel Whyalla • Onesteel Whyalla Steelworks 42 004 651 325 Operated by Commonwealth Steel Company Pty Ltd	Maud Street, Waratah NSW 2298	Carbon steel from cold ferrous feed manufacture Integrated iron and steel manufacturing	90%
58 000 007 698 ORICA AUSTRALIA PTY LTD	Botany Industrial Park,	Chlorine gas and	90%
<ul> <li>Trading names:</li> <li>Orica Australia Pty Ltd</li> <li>Port Botany LPG Storage Joint Venture</li> <li>Orica Explosives</li> <li>99 004 117 828</li> </ul>	16-20 Beauchamp Road, Matraville NSW 2036	sodium hydroxide (caustic soda) production	2070
<ul> <li>ORICA AUSTRALIA PTY LTD</li> <li>Trading names: <ul> <li>Orica Australia Pty Ltd</li> <li>Port Botany LPG Storage Joint Venture</li> <li>Orica Explosives</li> </ul> </li> <li>99 004 117 828</li> </ul>	15 Greenleaf Road, Kooragang NSW 2304	Ammonia production; Ammonium nitrate/ nitric acid production	90%
<ul> <li>PAPER AUSTRALIA PTY LTD</li> <li>Trading names: <ul> <li>Australian Paper</li> <li>Australian Paper Web</li> <li>Australian Office LeadingBrands. com.au</li> <li>Spicers Stationary Group</li> <li>Dalton Web Papers</li> <li>Paperlinx Office</li> <li>Tudor Group</li> </ul> </li> <li>63 061 583 533</li> </ul>	340 Bolong Road, Bomaderry NSW 2541	Printing and writing paper manufacturing	90%
QENOS PTY LTD 62 054 196 771	Botany Industrial Park, 16-20 Beauchamp Road, Matraville NSW 2036	Ethene (ethylene) production; Polymer grade propene production	90%
QENOS PTY LTD 62 054 196 771	Botany Industrial Park, 16-20 Beauchamp Road, Matraville NSW 2036	Polyethylene production	60%
SHELL REFINING (AUSTRALIA) PTY LTD 46 004 303 842	Durham Street, Rosehill NSW 2142	Petroleum refining	90%

Specified Person (name and Australian Business Number)	Specified Location (address)	Activity or industry	Exempt Proportion (per cent)
SIBELCO AUSTRALIA LIMITED Trading names: • Unimin Australia Limited • Commercial Minerals Magnetite • Consolidated Rutile Limited 20 000 971 844	220 Garthowen Road, Attunga NSW 2345	Lime production	90%
<ul> <li>SIBELCO AUSTRALIA LIMITED</li> <li>Trading names: <ul> <li>Unimin Australia Limited</li> <li>Commercial Minerals Magnetite</li> <li>Consolidated Rutile Limited</li> </ul> </li> <li>20 000 971 844</li> </ul>	Charbon Road, Charbon NSW 2848	Lime production	90%
<ul> <li>SIBELCO AUSTRALIA LIMITED</li> <li>Trading names: <ul> <li>Unimin Australia Limited</li> <li>Commercial Minerals Magnetite</li> <li>Consolidated Rutile Limited</li> </ul> </li> <li>20 000 971 844</li> </ul>	Dunedoo Road, Gulgong NSW 2852	Magnetite concentrate production	60%
SOLVAY INTEROX PTY. LTD. Trading name: • Solvay Interox Pty Ltd 70 000 882 137	20-22 McPherson Street, Banksmeadow NSW 2019	Hydrogen peroxide production	60%
<ul> <li>TOMAGO ALUMINIUM COMPANY PTY LTD</li> <li>Trading name: <ul> <li>Tomago Aluminium Company Pty Ltd Joint Venture</li> </ul> </li> <li>68 001 862 228</li> </ul>	Tomago Road, Tomago NSW 2322	Aluminium smelting	90%
VISY INDUSTRIES HOLDINGS PTY LTD Trading names: • Visy Industries Holdings • Visy Flow 56 005 787 968 Operated by Visy Pulp and Paper 30 086 513 144	436 Gadara Street, Tumut NSW 2720	Packaging and industrial paper manufacturing	90%
VISY INDUSTRIES HOLDINGS PTY LTD Trading names: • Visy Industries Holdings • Visy Flow 56 005 787 968 Operated by Visy Paper 49 984 541 896	6 Herbert Place, Smithfield NSW 2164	Packaging and industrial paper manufacturing	90%

### LAND ACQUISITION (JUST TERMS COMPENSATION) ACT 1991

Notice of Compulsory Acquisition of Land in the Local Government Areas of the Hills Shire and Hornsby

TRANSPORT FOR NEW SOUTH WALES declares, with the approval of Her Excellency the Governor that the land described in Item 1 of the Schedule below is acquired by compulsory process under the provisions of the Land Acquisition (Just Terms Compensation) Act 1991 as authorised by and for the purposes of the Transport Administration Act 1988.

Dated at Sydney this 21st day of December 2012.

#### By Her Excellency's Command

#### SCHEDULE

#### 1. ALL THOSE PIECES OF LAND SITUATED IN THE FOLLOWING TABLE:

	· · · · · · · · · · · · · · · · · · ·		
Lot in DP	Local Governement Area	Parish	County
LOT 11 in DP 1180958	HORNSBY	FIELD OF MARS	CUMBERLAND
LOT 22 in DP 1180959	HORNSBY	FIELD OF MARS	CUMBERLAND
LOT 31 in DP 1180960	HORNSBY	FIELD OF MARS	CUMBERLAND
LOT 41 in DP 1180962	HORNSBY	FIELD OF MARS	CUMBERLAND
LOT 51 in DP 1180952	HORNSBY	FIELD OF MARS & SOUTH COLAH	CUMBERLAND
LOT 61 in DP 1180953	THE HILLS SHIRE	SOUTH COLAH	CUMBERLAND
LOT 70 in DP 1180970	HORNSBY & THE HILLS SHIRE	FIELD OF MARS & SOUTH COLAH	CUMBERLAND
LOT 71 in DP 1180970	HORNSBY & THE HILLS SHIRE	FIELD OF MARS	CUMBERLAND
LOT 90 in DP 1180950	HORNSBY	FIELD OF MARS & SOUTH COLAH	CUMBERLAND
LOT 91 in DP 1180950	HORNSBY	FIELD OF MARS & SOUTH COLAH	CUMBERLAND
LOT 92 in DP 1180950	HORNSBY	FIELD OF MARS & SOUTH COLAH	CUMBERLAND
LOT 93 in DP 1180950	HORNSBY	FIELD OF MARS & SOUTH COLAH	CUMBERLAND
LOT 94 in DP 1180950	HORNSBY	FIELD OF MARS & SOUTH COLAH	CUMBERLAND
LOT 100 in DP 1180951	THE HILLS SHIRE	CASTLE HILL	CUMBERLAND
LOT 111 in DP 1180955	THE HILLS SHIRE	CASTLE HILL	CUMBERLAND
LOT 121 in DP 1180956	THE HILLS SHIRE	CASTLE HILL	CUMBERLAND
LOT 130 in DP 1180963	THE HILLS SHIRE	CASTLE HILL	CUMBERLAND
LOT 150 in DP 1180975	THE HILLS SHIRE	CASTLE HILL	CUMBERLAND
LOT 161 in DP 1180965	THE HILLS SHIRE	CASTLE HILL	CUMBERLAND
LOT 162 in DP 1180965	THE HILLS SHIRE	CASTLE HILL	CUMBERLAND
LOT 163 in DP 1180965	THE HILLS SHIRE	CASTLE HILL	CUMBERLAND
LOT 164 in DP 1180965	THE HILLS SHIRE	CASTLE HILL	CUMBERLAND
LOT 165 in DP 1180965	THE HILLS SHIRE	CASTLE HILL	CUMBERLAND
LOT 166 in DP 1180965	THE HILLS SHIRE	CASTLE HILL	CUMBERLAND
LOT 181 in DP 1180966	THE HILLS SHIRE	CASTLE HILL	CUMBERLAND
LOT 182 in DP 1180966	THE HILLS SHIRE	CASTLE HILL	CUMBERLAND
LOT 183 in DP 1180966	THE HILLS SHIRE	CASTLE HILL	CUMBERLAND
LOT 184 in DP 1180966	THE HILLS SHIRE	CASTLE HILL	CUMBERLAND
LOT 185 in DP 1180966	THE HILLS SHIRE	CASTLE HILL	CUMBERLAND
LOT 186 in DP 1180966	THE HILLS SHIRE	CASTLE HILL	CUMBERLAND
LOT 191 in DP 1180967	THE HILLS SHIRE	CASTLE HILL	CUMBERLAND
LOT 192 in DP 1180967	THE HILLS SHIRE	CASTLE HILL	CUMBERLAND
LOT 193 in DP 1180967	THE HILLS SHIRE	CASTLE HILL	CUMBERLAND

AFFECTING THE LAND SHOWN IN THE FOLLOWING TABLES IN LIST ITEMS 2 TO 8

- 2. ALL THOSE PIECES OF LAND SITUATED IN THE LOCAL GOVERNMENT AREA OF HORNSBY, PARISH OF FIELD OF MARS, COUNTY OF CUMBERLAND COMPRISING:
  - LOT 7314 in DP 1156907 PROPERTY: BEECROFT RD, EPPING SAID TO BE IN THE OWNERSHIP OF THE STATE OF NEW SOUTH WALES, AFFECTED BY PLAN OF ACQUISITION LOT 31 in DP 1180960
  - SP13510 PROPERTY: 6 EDENSOR ST, EPPING SAID TO BE IN THE OWNERSHIP OF THE OWNERS OF STRATA SCHEME SP13510
  - CLISDELLS STRATA MANAGEMENT, AFFECTED BY PLAN OF ACQUISITION LOT 31 in DP 1180960 SP14465 – PROPERTY: 10 EDENSOR ST, EPPING SAID TO BE IN THE OWNERSHIP OF THE OWNERS OF
  - STRATA SCHEME SP14465, AFFECTED BY PLAN OF ACQUISITION LOT 31 in DP 1180960 SP14840 – PROPERTY: 14 EDENSOR ST, EPPING SAID TO BE IN THE OWNERSHIP OF THE OWNERS OF
  - STRATA SCHEME SP14840, AFFECTED BY PLAN OF ACQUISITION LOT 31 in DP 1180960 LOT A in DP 338874 – PROPERTY: 3 EDENSOR ST, EPPING SAID TO BE IN THE OWNERSHIP OF MARIE ESTHER MCCARTHY, AFFECTED BY PLAN OF ACQUISITION LOT 31 in DP 1180960
  - LOT 1 in DP 881263 PROPERTY: 1A EDENSOR ST, EPPING SAID TO BE IN THE OWNERSHIP OF THOMAS JOSEPH BELL, KIM ENG LEE, AFFECTED BY PLAN OF ACQUISITION LOT 31 in DP 1180960
  - LOT 2 in DP 881263 PROPERTY: 1 EDENSOR ST, EPPING SAID TO BE IN THE OWNERSHIP OF THOMAS JOSEPH BELL, KIM ENG LEE, AFFECTED BY PLAN OF ACQUISITION LOT 31 in DP 1180960
  - LOT 56 in DP 7531 PROPERTY: 12 RAY RD, EPPING SAID TO BE IN THE OWNERSHIP OF YU-LING CHEN, KAI YU, AFFECTED BY PLAN OF ACQUISITION LOT 31 in DP 1180960
  - LOT 55 in DP 7531 PROPERTY: 14 RAY RD, EPPING SAID TO BE IN THE OWNERSHIP OF JAVAD GHASEMZADEH, ASHRAF DOBEHRIZADEH, AFFECTED BY PLAN OF ACQUISITION LOT 31 in DP 1180960
  - LOT 54 in DP 7531 PROPERTY: 16 RAY RD, EPPING SAID TO BE IN THE OWNERSHIP OF LI LI HUANG CHEN, AFFECTED BY PLAN OF ACQUISITION LOT 31 in DP 1180960
  - LOT 53 in DP 7531 PROPERTY: 18 RAY RD, EPPING SAID TO BE IN THE OWNERSHIP OF GERARD CHARLES BOHUN, HELENA MARJATTA BOHUN, AFFECTED BY PLAN OF ACQUISITION LOT 31 in DP 1180960
  - LOT 52 in DP 7531 PROPERTY: 20 RAY RD, EPPING SAID TO BE IN THE OWNERSHIP OF JULIETTE ANNE LAW, AFFECTED BY PLAN OF ACQUISITION LOT 31 in DP 1180960
  - LOT 51 in DP 7531 PROPERTY: 22 RAY RD, EPPING SAID TO BE IN THE OWNERSHIP OF RANDAL JAMES GREEN, ANGELA PATRICIA GREEN, AFFECTED BY PLAN OF ACQUISITION LOT 31 in DP 1180960
  - LOT 50 in DP 7531 PROPERTY: 24 RAY RD, EPPING SAID TO BE IN THE OWNERSHIP OF BRIAN DEWING, MAREE ANNE THOMPSON, AFFECTED BY PLAN OF ACQUISITION LOT 31 in DP 1180960
  - LOT 49 in DP 7531 PROPERTY: 26 RAY RD, EPPING SAID TO BE IN THE OWNERSHIP OF HONG LI, KUN CHEN, AFFECTED BY PLAN OF ACQUISITION LOT 31 in DP 1180960
  - LOT 48 in DP 7531 PROPERTY: 28 RAY RD, EPPING SAID TO BE IN THE OWNERSHIP OF ROBERT KENNETH NORRIS, MARGARET ANN NORRIS, AFFECTED BY PLAN OF ACQUISITION LOT 31 in DP 1180960
  - LOT 47 in DP 7531 PROPERTY: 30 RAY RD, EPPING SAID TO BE IN THE OWNERSHIP OF EDWARD PHILIP WOODS, AFFECTED BY PLAN OF ACQUISITION LOT 31 in DP 1180960
  - LOT 13 Sect 1 DP13362 PROPERTY: 45 RAY RD, EPPING SAID TO BE IN THE OWNERSHIP OF AUSTIN CARWARDINE, AMANDA-MAREE DE JONG, AFFECTED BY PLAN OF ACQUISITION LOT 31 in DP 1180960
  - LOT 12 Sect 1 DP13362 PROPERTY: 47 RAY RD, EPPING SAID TO BE IN THE OWNERSHIP OF JAMES MATTHEW DAVOREN, AFFECTED BY PLAN OF ACQUISITION LOT 31 in DP 1180960
  - LOT 11 Sect 1 DP13362 PROPERTY: 49 RAY RD, EPPING SAID TO BE IN THE OWNERSHIP OF WILLIAM JAMES HARRIS, ANNE CATHERINE HARRIS, AFFECTED BY PLAN OF ACQUISITION LOT 31 in DP 1180960
  - LOT 10 Sect 1 DP13362 PROPERTY: 51 RAY RD, EPPING SAID TO BE IN THE OWNERSHIP OF STEPHEN BERNARD SCHMIDT, LEONORA RODRIGO MACALMA, AFFECTED BY PLAN OF ACQUISITION LOT 31 in DP 1180960
  - LOT 9 Sect 1 DP13362 PROPERTY: 53 RAY RD, EPPING SAID TO BE IN THE OWNERSHIP OF GRAEME LINDSAY MCVEITY, CARMELA MCVEITY, AFFECTED BY PLAN OF ACQUISITION LOT 31 in DP 1180960

- LOT 8 in DP 11728 PROPERTY: 55 RAY RD, EPPING SAID TO BE IN THE OWNERSHIP OF COLIN GREGORY MCAULIFFE, LYNDSAY ANNE MCAULIFFE, AFFECTED BY PLAN OF ACQUISITION LOT 31 in DP 1180960
- LOT 7 in DP 11728 PROPERTY: 57 RAY RD, EPPING SAID TO BE IN THE OWNERSHIP OF LAURENCE JOHN BYRNE, MARIE ELIZABETH BYRNE, AFFECTED BY PLAN OF ACQUISITION LOT 31 in DP 1180960

LOT 6 Sect 1 DP13362 – PROPERTY: 59 RAY RD, EPPING SAID TO BE IN THE OWNERSHIP OF ANDREW DONALD KEITH JACKSON, AFFECTED BY PLAN OF ACQUISITION LOT 31 in DP 1180960

- LOT 5 Sect 1 DP13362 PROPERTY: 61 RAY RD, EPPING SAID TO BE IN THE OWNERSHIP OF BINH VAN PHAM, THUAN TRINH PHAM, AFFECTED BY PLAN OF ACQUISITION LOT 31 in DP 1180960
- LOT 6 in DP 9631 PROPERTY: 52 RAY RD, EPPING SAID TO BE IN THE OWNERSHIP OF JOHN ERNEST FLEMING, AFFECTED BY PLAN OF ACQUISITION LOT 31 in DP 1180960
- LOT 5 in DP 9631 PROPERTY: 50 RAY RD, EPPING SAID TO BE IN THE OWNERSHIP OF HEDY ANNE MCMANUS, PATRICK THOMAS MCMANUS, AFFECTED BY PLAN OF ACQUISITION LOT 31 in DP 1180960
- LOT 69 in DP 16724 PROPERTY: 11 DUNMORE RD, EPPING SAID TO BE IN THE OWNERSHIP OF JIA QIANG LI, AFFECTED BY PLAN OF ACQUISITION LOT 31 in DP 1180960
- LOT 68 in DP 16724 PROPERTY: 9 DUNMORE RD, EPPING SAID TO BE IN THE OWNERSHIP OF JOHN ALEXANDER DONALD, MARY ANNE CATHERINE DONALD, AFFECTED BY PLAN OF ACQUISITION LOT 31 in DP 1180960
- LOT 67 in DP 16724 PROPERTY: 7 DUNMORE RD, EPPING SAID TO BE IN THE OWNERSHIP OF HAI WEI CHEN, AFFECTED BY PLAN OF ACQUISITION LOT 31 in DP 1180960
- LOT 66 in DP 16724 PROPERTY: 5 DUNMORE RD, EPPING SAID TO BE IN THE OWNERSHIP OF ROBERT IAN RAMSAY, MARGARET ANNE RAMSAY, AFFECTED BY PLAN OF ACQUISITION LOT 31 in DP 1180960
- LOT 65 in DP 16724 PROPERTY: 3 DUNMORE RD, EPPING SAID TO BE IN THE OWNERSHIP OF ALEX HANG SAING KWAAN, JENNIFER TSZ YAN KWAAN, AFFECTED BY PLAN OF ACQUISITION LOT 31 in DP 1180960

LOT 64 in DP 16724 – PROPERTY: 1 DUNMORE RD, EPPING SAID TO BE IN THE OWNERSHIP OF AUDREY BERYL ROBERTSON, AFFECTED BY PLAN OF ACQUISITION LOT 31 in DP 1180960

LOT 92 in DP 16724 – PROPERTY: 4 ROMFORD RD, EPPING SAID TO BE IN THE OWNERSHIP OF NOEL HERRON BARKLEY, AFFECTED BY PLAN OF ACQUISITION LOT 31 in DP 1180960

LOT 91 in DP 16724 – PROPERTY: 6 ROMFORD RD, EPPING SAID TO BE IN THE OWNERSHIP OF MARGARET JEAN BURGESS, AFFECTED BY PLAN OF ACQUISITION LOT 31 in DP 1180960

LOT 90 in DP 16724 – PROPERTY: 8 ROMFORD RD, EPPING SAID TO BE IN THE OWNERSHIP OF WILLIAM ROBERT BALDWIN, AFFECTED BY PLAN OF ACQUISITION LOT 31 in DP 1180960

- LOT 89 in DP 16724 PROPERTY: 10 ROMFORD RD, EPPING SAID TO BE IN THE OWNERSHIP OF JOHN MICALLEF, AFFECTED BY PLAN OF ACQUISITION LOT 31 in DP 1180960
- LOT 88 in DP 16724 PROPERTY: 12 ROMFORD RD, EPPING SAID TO BE IN THE OWNERSHIP OF SUK HING LAU, AFFECTED BY PLAN OF ACQUISITION LOT 31 in DP 1180960
- LOT 87 in DP 16724 PROPERTY: 14 ROMFORD RD, EPPING SAID TO BE IN THE OWNERSHIP OF ALAN WILLIAM ARCHER, PATRICIA FLORANCE ARCHER, AFFECTED BY PLAN OF ACQUISITION LOT 31 in DP 1180960
- LOT 86 in DP 16724 PROPERTY: 16 ROMFORD RD, EPPING SAID TO BE IN THE OWNERSHIP OF JINGZHI WANG, AFFECTED BY PLAN OF ACQUISITION LOT 31 in DP 1180960
- LOT 85 in DP 16724 PROPERTY: 18 ROMFORD RD, EPPING SAID TO BE IN THE OWNERSHIP OF BELINDA YEEWA TAY, AFFECTED BY PLAN OF ACQUISITION LOT 31 in DP 1180960
- LOT 84 in DP 16724 PROPERTY: 20 ROMFORD RD, EPPING SAID TO BE IN THE OWNERSHIP OF PAUL LESLIE CLARENCE, MARGARET JOY CLARENCE, AFFECTED BY PLAN OF ACQUISITION LOT 31 in DP 1180960
- LOT 83 in DP 16724 PROPERTY: 22 ROMFORD RD, EPPING SAID TO BE IN THE OWNERSHIP OF GAVIN LLOYD REWELL, JAN YA-CHUAN WANG, AFFECTED BY PLAN OF ACQUISITION LOT 31 in DP 1180960
- LOT 99 in DP 16724 PROPERTY: 17 ROMFORD RD, EPPING SAID TO BE IN THE OWNERSHIP OF PETER JOHN WADDELL, AFFECTED BY PLAN OF ACQUISITION LOT 31 in DP 1180960
- LOT 100 in DP 16724 PROPERTY: 19 ROMFORD RD, EPPING SAID TO BE IN THE OWNERSHIP OF TERENCE JOHN GILCHRIST, ADELE GILCHRIST, AFFECTED BY PLAN OF ACQUISITION LOT 31 in DP 1180960

#### **OFFICIAL NOTICES**

LOT 101 in DP 16724 - PROPERTY: 21 ROMFORD RD, EPPING SAID TO BE IN THE OWNERSHIP OF GRAEME PAUL MUDDLE, AFFECTED BY PLAN OF ACQUISITION LOT 31 in DP 1180960 LOT 102 in DP 16724 - PROPERTY: 23 ROMFORD RD, EPPING SAID TO BE IN THE OWNERSHIP OF SHU HUA LEE, TSAN-HSUN WANG, AFFECTED BY PLAN OF ACQUISITION LOT 31 in DP 1180960 LOT 103 in DP 16724 - PROPERTY: 25 ROMFORD RD, EPPING SAID TO BE IN THE OWNERSHIP OF MARGARET MARY WATTS, AFFECTED BY PLAN OF ACQUISITION LOT 31 in DP 1180960 LOT 104 in DP 16724 - PROPERTY: 27 ROMFORD RD, EPPING SAID TO BE IN THE OWNERSHIP OF LAI CHUN YIP-CHAN, AFFECTED BY PLAN OF ACQUISITION LOT 31 in DP 1180960 LOT 105 in DP 16724 – PROPERTY: 22 WINDERMERE RD, EPPING SAID TO BE IN THE OWNERSHIP OF ETHEL WATSON MINTON, AFFECTED BY PLAN OF ACQUISITION LOT 31 in DP 1180960 LOT 106 in DP 16724 – PROPERTY: 20 WINDERMERE RD, EPPING SAID TO BE IN THE OWNERSHIP OF KEITH DESMOND BUTLER, MARGARET MARION BUTLER, AFFECTED BY PLAN OF ACQUISITION LOT 31 in DP 1180960 LOT 40 in DP 1156118 - PROPERTY: 48 RAY RD, EPPING SAID TO BE IN THE OWNERSHIP OF YAN YANG, BEN XIN JI, AFFECTED BY PLAN OF ACQUISITION LOT 31 in DP 1180960 LOT 41 in DP 1156118 - PROPERTY: 1B DUNMORE RD, EPPING SAID TO BE IN THE OWNERSHIP OF JOSEPH YOUNES, AFFECTED BY PLAN OF ACQUISITION LOT 31 in DP 1180960 LOT 57 in DP 7531 - PROPERTY: 10 RAY RD, EPPING SAID TO BE IN THE OWNERSHIP OF SHU-YING WONG, SZU-LIANG LIN, AFFECTED BY PLAN OF ACQUISITION LOT 31 in DP 1180960 LOT 14 Sect 1 DP13362 – PROPERTY: 43 RAY RD, EPPING SAID TO BE IN THE OWNERSHIP OF BYUNG HA PARK, SU NAM KIM, AFFECTED BY PLAN OF ACQUISITION LOT 31 in DP 1180960 LOT 29 in DP 16724 - PROPERTY: 40 BAROMBAH RD, EPPING SAID TO BE IN THE OWNERSHIP OF MARGUERITE ELEANOR CASSON, AFFECTED BY PLAN OF ACQUISITION LOT 31 in DP 1180960 LOT 30 in DP 16724 – PROPERTY: 38 BAROMBAH RD, EPPING SAID TO BE IN THE OWNERSHIP OF YOUNG CHANG SUNG, AFFECTED BY PLAN OF ACQUISITION LOT 31 in DP 1180960 LOT 31 in DP 16724 - PROPERTY: 36 BAROMBAH RD, EPPING SAID TO BE IN THE OWNERSHIP OF WILLIE MAN TAK WONG, BECKY LAI KUEN WONG, AFFECTED BY PLAN OF ACQUISITION LOT 31 in DP 1180960 LOT 32 in DP 16724 - PROPERTY: 34 BAROMBAH RD, EPPING SAID TO BE IN THE OWNERSHIP OF HOW-YONG KHOO, LILY KHOO, AFFECTED BY PLAN OF ACQUISITION LOT 31 in DP 1180960 LOT 2 in DP 217861 - PROPERTY: 128 KENT ST, EPPING SAID TO BE IN THE OWNERSHIP OF MINISTER FOR EDUCATION, AFFECTED BY PLAN OF ACQUISITION LOT 31 in DP 1180960 LOT 174 in DP 1150943 - PROPERTY: CASTLE HOWARD RD, CHELTENHAM SAID TO BE IN THE OWNERSHIP OF ROADS AND TRAFFIC AUTHORITY OF NEW SOUTH WALES, AFFECTED BY PLAN OF ACQUISITION LOT 31 in DP 1180960, LOT 41 in DP 1180962 LOT 175 in DP 1150943 - PROPERTY: CASTLE HOWARD RD, CHELTENHAM SAID TO BE IN THE OWNERSHIP OF ROADS AND TRAFFIC AUTHORITY OF NEW SOUTH WALES, AFFECTED BY PLAN OF ACQUISITION LOT 41 in DP 1180962 LOT 5 in DP 871807 – PROPERTY: CASTLE HOWARD RD, CHELTENHAM SAID TO BE IN THE OWNERSHIP OF THE STATE OF NEW SOUTH WALES, AFFECTED BY PLAN OF ACQUISITION LOT 41 in DP 1180962 LOT 6 in DP 854214 - PROPERTY: 1X CASTLE HOWARD RD, CHELTENHAM SAID TO BE IN THE OWNERSHIP OF THE STATE OF NEW SOUTH WALES, AFFECTED BY PLAN OF ACQUISITION LOT 41 in DP 1180962 LOT 5 in DP 854214 - PROPERTY: 1X CASTLE HOWARD RD, CHELTENHAM SAID TO BE IN THE OWNERSHIP OF THE STATE OF NEW SOUTH WALES, AFFECTED BY PLAN OF ACQUISITION LOT 41 in DP 1180962 LOT 13 in DP 842090 - PROPERTY: 1X CASTLE HOWARD RD, CHELTENHAM SAID TO BE IN THE OWNERSHIP OF THE STATE OF NEW SOUTH WALES, AFFECTED BY PLAN OF ACQUISITION LOT 41 in DP 1180962 LOT 80 in DP 1086920 - PROPERTY: 1X CASTLE HOWARD RD, CHELTENHAM SAID TO BE IN THE OWNERSHIP OF THE STATE OF NEW SOUTH WALES, AFFECTED BY PLAN OF ACQUISITION LOT 41 in DP 1180962 LOT 2 in DP 216827 - PROPERTY: 5 CASTLE HOWARD RD, CHELTENHAM SAID TO BE IN THE OWNERSHIP OF PATRICK CHIN, AFFECTED BY PLAN OF ACQUISITION LOT 41 in DP 1180962 LOT 1 in DP 216827 - PROPERTY: 7 CASTLE HOWARD RD, CHELTENHAM SAID TO BE IN THE OWNERSHIP OF ELISABETH JOAN DUCKMANTON, AFFECTED BY PLAN OF ACQUISITION LOT 41

in DP 1180962

- LOT 10 in DP 842090 PROPERTY: 9-21 CASTLE HOWARD RD, CHELTENHAM SAID TO BE IN THE OWNERSHIP OF THE STATE OF NEW SOUTH WALES, AFFECTED BY PLAN OF ACQUISITION LOT 41 in DP 1180962
- LOT 9 in DP 842090 PROPERTY: 9-21 CASTLE HOWARD RD, CHELTENHAM SAID TO BE IN THE OWNERSHIP OF THE STATE OF NEW SOUTH WALES, AFFECTED BY PLAN OF ACQUISITION LOT 41 in DP 1180962
- LOT 20 in DP 842090 PROPERTY: 9-21 CASTLE HOWARD RD, CHELTENHAM SAID TO BE IN THE OWNERSHIP OF THE STATE OF NEW SOUTH WALES, AFFECTED BY PLAN OF ACQUISITION LOT 41 in DP 1180962
- LOT 22 in DP 871807 PROPERTY: CASTLE HOWARD RD, BEECROFT SAID TO BE IN THE OWNERSHIP OF ROADS AND TRAFFIC AUTHORITY OF NEW SOUTH WALES, AFFECTED BY PLAN OF ACQUISITION LOT 41 in DP 1180962
- LOT 1 in DP 871807 PROPERTY: MURRAY FARM RD, BEECROFT SAID TO BE IN THE OWNERSHIP OF ROADS AND TRAFFIC AUTHORITY OF NEW SOUTH WALES, AFFECTED BY PLAN OF ACQUISITION LOT 41 in DP 1180962
- LOT 7311 in DP 1153424 PROPERTY: CASTLE HOWARD RD, BEECROFT SAID TO BE IN THE OWNERSHIP OF THE STATE OF NEW SOUTH WALES, AFFECTED BY PLAN OF ACQUISITION LOT 41 in DP 1180962
- LOT 541 in DP 752028 PROPERTY: 23 CASTLE HOWARD RD, CHELTENHAM SAID TO BE IN THE OWNERSHIP OF THE STATE OF NEW SOUTH WALES, AFFECTED BY PLAN OF ACQUISITION LOT 41 in DP 1180962
- LOT 542 in DP 752028 PROPERTY: 23 CASTLE HOWARD RD, CHELTENHAM SAID TO BE IN THE OWNERSHIP OF THE STATE OF NEW SOUTH WALES, AFFECTED BY PLAN OF ACQUISITION LOT 41 in DP 1180962
- LOT 543 in DP 752028 PROPERTY: 23 CASTLE HOWARD RD, CHELTENHAM SAID TO BE IN THE OWNERSHIP OF THE STATE OF NEW SOUTH WALES, AFFECTED BY PLAN OF ACQUISITION LOT 41 in DP 1180962
- LOT 544 in DP 752028 PROPERTY: 23 CASTLE HOWARD RD, CHELTENHAM SAID TO BE IN THE OWNERSHIP OF THE STATE OF NEW SOUTH WALES, AFFECTED BY PLAN OF ACQUISITION LOT 41 in DP 1180962
- LOT 13 in DP 841495 PROPERTY: 42X AUSTRAL AVE, BEECROFT SAID TO BE IN THE OWNERSHIP OF THE COUNCIL OF THE SHIRE OF HORNSBY, AFFECTED BY PLAN OF ACQUISITION LOT 41 in DP 1180962
- LOT 7310 in DP 1153424 PROPERTY: CASTLE HOWARD RD, BEECROFT SAID TO BE IN THE OWNERSHIP OF THE STATE OF NEW SOUTH WALES, AFFECTED BY PLAN OF ACQUISITION LOT 41 in DP 1180962
- LOT 2 in DP 830088 PROPERTY: 8 KENWICK LANE, BEECROFT SAID TO BE IN THE OWNERSHIP OF GARRIE DAVID GIBSON, PHILLIP JOHN WEGNER, AFFECTED BY PLAN OF ACQUISITION LOT 41 in DP 1180962
- SP72855 PROPERTY: 6 KENWICK LANE, BEECROFT SAID TO BE IN THE OWNERSHIP OF THE OWNERS OF STRATA SCHEME SP72855, AFFECTED BY PLAN OF ACQUISITION LOT 41 in DP 1180962
- LOT B in DP 348759 PROPERTY: 39 AUSTRAL AVE, BEECROFT SAID TO BE IN THE OWNERSHIP OF PETER ULDIS BRACS, PATRICIA MAUREEN GREGORY, AFFECTED BY PLAN OF ACQUISITION LOT 41 in DP 1180962
- LOT 2 in DP 206126 PROPERTY: 4 KENWICK LANE, BEECROFT SAID TO BE IN THE OWNERSHIP OF MICHAEL WILLIAM STUART, AFFECTED BY PLAN OF ACQUISITION LOT 41 in DP 1180962
- LOT 1 in DP 206126 PROPERTY: 2 KENWICK LANE, BEECROFT SAID TO BE IN THE OWNERSHIP OF ROBERT QUILLFELDT, BARBARA JANE QUILLFELDT, AFFECTED BY PLAN OF ACQUISITION LOT 41 in DP 1180962
- LOT 7 in DP 22902 PROPERTY: 7 FIONA RD, BEECROFT SAID TO BE IN THE OWNERSHIP OF DENBY ELIZABETH COLLINGE, AFFECTED BY PLAN OF ACQUISITION LOT 41 in DP 1180962
- LOT 6 in DP 22902 PROPERTY: 9 FIONA RD, BEECROFT SAID TO BE IN THE OWNERSHIP OF ARTHUR GORDON NEWMAN, AFFECTED BY PLAN OF ACQUISITION LOT 41 in DP 1180962
- LOT C in DP 354694 PROPERTY: 2 HULL RD, BEECROFT SAID TO BE IN THE OWNERSHIP OF BARBARA GAEL HOSKEN, AFFECTED BY PLAN OF ACQUISITION LOT 41 in DP 1180962
- LOT 14 in DP 5390 PROPERTY: 20 FIONA RD, BEECROFT SAID TO BE IN THE OWNERSHIP OF GRAEME JOHN STEWART, SUSAN VICTORIA STEWART, AFFECTED BY PLAN OF ACQUISITION LOT 41 in DP 1180962

- LOT 3 in DP 592105 PROPERTY: 18 FIONA RD, BEECROFT SAID TO BE IN THE OWNERSHIP OF JOCELYN EDEY FAZZONE, AFFECTED BY PLAN OF ACQUISITION LOT 41 in DP 1180962
- LOT 1 in DP 400058 PROPERTY: 16 FIONA RD, BEECROFT SAID TO BE IN THE OWNERSHIP OF ERNEST TOBIA, SIMONE FAY TOBIA, AFFECTED BY PLAN OF ACQUISITION LOT 41 in DP 1180962
- LOT 2 in DP 400058 PROPERTY: 14 FIONA RD, BEECROFT SAID TO BE IN THE OWNERSHIP OF CHRISTOPHER MICHAEL LAU, VIRGINIA RAE LAU, AFFECTED BY PLAN OF ACQUISITION LOT 41 in DP 1180962
- LOT A in DP 342444 PROPERTY: 10-12 FIONA RD, BEECROFT SAID TO BE IN THE OWNERSHIP OF MARY ROSALIND SUMNER, AFFECTED BY PLAN OF ACQUISITION LOT 41 in DP 1180962
- LOT 222 in DP 843216 PROPERTY: 96A COPELAND RD, BEECROFT SAID TO BE IN THE OWNERSHIP OF BERNARD ROSCOE HALLAM, DANIELLE LOUISE HALLAM, AFFECTED BY PLAN OF ACQUISITION LOT 41 in DP 1180962
- LOT 111 in DP 600885 PROPERTY: 4 HULL RD, BEECROFT SAID TO BE IN THE OWNERSHIP OF MARK DAMIEN BOURNE, KATRINA JANE HEYWOOD, AFFECTED BY PLAN OF ACQUISITION LOT 41 in DP 1180962
- LOT 3 in DP 327108 PROPERTY: 6 HULL RD, BEECROFT SAID TO BE IN THE OWNERSHIP OF STEPHEN JOHN GRAHAM, REBECCA JANE GRAHAM, AFFECTED BY PLAN OF ACQUISITION LOT 41 in DP 1180962
- LOT 2 in DP 327108 PROPERTY: 8 HULL RD, BEECROFT SAID TO BE IN THE OWNERSHIP OF LINDSAY MARIE BARNES, MARK PHILIP BARNES, AFFECTED BY PLAN OF ACQUISITION LOT 41 in DP 1180962
- LOT 1 in DP 327108 PROPERTY: 10 HULL RD, BEECROFT SAID TO BE IN THE OWNERSHIP OF SIVASUBRAMANIAM KULENDRAN, SUBITHA KULENDRAN, AFFECTED BY PLAN OF ACQUISITION LOT 41 in DP 1180962
- LOT 1 in DP 543690 PROPERTY: 92 COPELAND RD, BEECROFT SAID TO BE IN THE OWNERSHIP OF DAVID RONALD FOLLENT, SUZANNE JOSEPHINE FOLLENT, AFFECTED BY PLAN OF ACQUISITION LOT 41 in DP 1180962
- LOT 3 in DP 503207 PROPERTY: 15 HULL RD, BEECROFT SAID TO BE IN THE OWNERSHIP OF KAY SANDRA MARTYN, AFFECTED BY PLAN OF ACQUISITION LOT 41 in DP 1180962
- LOT 2 in DP 503207 PROPERTY: 17 HULL RD, BEECROFT SAID TO BE IN THE OWNERSHIP OF KAR WING LO, AFFECTED BY PLAN OF ACQUISITION LOT 41 in DP 1180962
- LOT 51 in DP 501169 PROPERTY: 28 GRACE AVE, BEECROFT SAID TO BE IN THE OWNERSHIP OF EDWARD HENRY MANDLA, AFFECTED BY PLAN OF ACQUISITION LOT 51 in DP 1180952
- LOT 50 in DP 501169 PROPERTY: 30 GRACE AVE, BEECROFT SAID TO BE IN THE OWNERSHIP OF ANTHONY JOSEPH CUNNEEN, JOANNE MARGARET TIBBEY, AFFECTED BY PLAN OF ACQUISITION LOT 51 in DP 1180952
- LOT 49 in DP 501169 PROPERTY: 32 GRACE AVE, BEECROFT SAID TO BE IN THE OWNERSHIP OF ROBERT RUSSELL FARR, EDITH ALICE FARR, AFFECTED BY PLAN OF ACQUISITION LOT 51 in DP 1180952
- LOT 45 in DP 26802 PROPERTY: 40 GRACE AVE, BEECROFT SAID TO BE IN THE OWNERSHIP OF JOHN ANTONY RODRICK, AFFECTED BY PLAN OF ACQUISITION LOT 51 in DP 1180952
- LOT 48 in DP 26802 PROPERTY: 34 GRACE AVE, BEECROFT SAID TO BE IN THE OWNERSHIP OF ANTE BABIC, LEANNE MAREE SKINNER, AFFECTED BY PLAN OF ACQUISITION LOT 51 in DP 1180952
- LOT 37A in DP 419902 PROPERTY: 23 GRACE AVE, BEECROFT SAID TO BE IN THE OWNERSHIP OF MARK HARGRAVES BARRACLOUGH, ELIZABETH HELEN BARRACLOUGH, AFFECTED BY PLAN OF ACQUISITION LOT 51 in DP 1180952
- LOT 38A in DP 419902 PROPERTY: 25 GRACE AVE, BEECROFT SAID TO BE IN THE OWNERSHIP OF JOHN ARTHUR WHITFORD, JANET ROSE WHITFORD, BELINDA ROSE MILROY, AFFECTED BY PLAN OF ACQUISITION LOT 51 in DP 1180952
- LOT 39 in DP 26802 PROPERTY: 27 GRACE AVE, BEECROFT SAID TO BE IN THE OWNERSHIP OF BOI DUNG YIP, AFFECTED BY PLAN OF ACQUISITION LOT 51 in DP 1180952
- LOT 60 in DP 800899 PROPERTY: 519 PENNANT HILLS RD, WEST PENNANT HILLS SAID TO BE IN THE OWNERSHIP OF ALPHONSUS DE CERBO, AFFECTED BY PLAN OF ACQUISITION LOT 51 in DP 1180952
- LOT 1 in DP 836741 PROPERTY: 521 PENNANT HILLS RD, WEST PENNANT HILLS SAID TO BE IN THE OWNERSHIP OF ELIZABETH ANNE MCKEE, AFFECTED BY PLAN OF ACQUISITION LOT 51 in DP 1180952

- LOT 361 in DP 827001 PROPERTY: 523 PENNANT HILLS RD, WEST PENNANT HILLS SAID TO BE IN THE OWNERSHIP OF ASHRAF MANSOUR, MARY MANSOUR, AFFECTED BY PLAN OF ACQUISITION LOT 51 in DP 1180952
- LOT B in DP 412649 PROPERTY: 110 CASTLE HILL RD, WEST PENNANT HILLS SAID TO BE IN THE OWNERSHIP OF RODNEY CRAIG NORDSVAN, JACQUELINE PETRONELLA NORDSVAN, AFFECTED BY PLAN OF ACQUISITION LOT 70 in DP 1180970
- LOT 1 in DP 546323 PROPERTY: 122 CASTLE HILL RD, WEST PENNANT HILLS SAID TO BE IN THE OWNERSHIP OF RORY PATRICK O'BRIEN, DIANE LOIS O'BRIEN, AFFECTED BY PLAN OF ACQUISITION LOT 70 in DP 1180970
- LOT 2 in DP 546323 PROPERTY: 122A CASTLE HILL RD, WEST PENNANT HILLS SAID TO BE IN THE OWNERSHIP OF KEEGAN ROSS AU, CATHERINE ANN JONES, AFFECTED BY PLAN OF ACQUISITION LOT 70 in DP 1180970
- LOT 3 in DP 546323 PROPERTY: 122B CASTLE HILL RD, WEST PENNANT HILLS SAID TO BE IN THE OWNERSHIP OF PATRICIA WYNNE JUPP, AFFECTED BY PLAN OF ACQUISITION LOT 70 in DP 1180970
- LOT 1 in DP 286254 PROPERTY: 124A-124E CASTLE HILL RD, WEST PENNANT HILLS SAID TO BE IN THE OWNERSHIP OF SUNSET OAKS, AFFECTED BY PLAN OF ACQUISITION LOT 71 in DP 1180970
- LOT 7 in DP 286254 PROPERTY: 124 CASTLE HILL RD, WEST PENNANT HILLS SAID TO BE IN THE OWNERSHIP OF MICHELLE ANGELA LANGLEY, AFFECTED BY PLAN OF ACQUISITION LOT 71 in DP 1180970
- LOT 6 in DP 286254 PROPERTY: 124A CASTLE HILL RD, WEST PENNANT HILLS SAID TO BE IN THE OWNERSHIP OF ALEXANDER DOUGLAS LANGLEY, AFFECTED BY PLAN OF ACQUISITION LOT 71 in DP 1180970
- LOT 2 in DP 211678 PROPERTY: 126 CASTLE HILL RD, WEST PENNANT HILLS SAID TO BE IN THE OWNERSHIP OF PETER GALLAGHER, AMY MAY GALLAGHER, AFFECTED BY PLAN OF ACQUISITION LOT 70 in DP 1180970
- LOT 1 in DP 211678 PROPERTY: 128 CASTLE HILL RD, WEST PENNANT HILLS SAID TO BE IN THE OWNERSHIP OF ROBERT GRAHAME MCKILLOP, PHILIP LLEWELYN MATHIESON, AFFECTED BY PLAN OF ACQUISITION LOT 70 in DP 1180970
- LOT 4 in DP 31475 PROPERTY: 130 CASTLE HILL RD, WEST PENNANT HILLS SAID TO BE IN THE OWNERSHIP OF MICHAEL JAMES SELKE, AFFECTED BY PLAN OF ACQUISITION LOT 70 in DP 1180970
- LOT 3 in DP 31475 PROPERTY: 130A CASTLE HILL RD, WEST PENNANT HILLS SAID TO BE IN THE OWNERSHIP OF ROBERT JOHN MARLOW, RACHAEL SARA MARLOW, AFFECTED BY PLAN OF ACQUISITION LOT 70 in DP 1180970
- LOT 2 in DP 31475 PROPERTY: 132 CASTLE HILL RD, WEST PENNANT HILLS SAID TO BE IN THE OWNERSHIP OF PHILLIP NOEL BROWN, DEBORAH ANNE SPENCER, AFFECTED BY PLAN OF ACQUISITION LOT 70 in DP 1180970
- LOT 1 in DP 31475 PROPERTY: 134 CASTLE HILL RD, WEST PENNANT HILLS SAID TO BE IN THE OWNERSHIP OF MARIA FEDELE, AFFECTED BY PLAN OF ACQUISITION LOT 70 in DP 1180970
- LOT D in DP 378649 PROPERTY: 136 CASTLE HILL RD, WEST PENNANT HILLS SAID TO BE IN THE OWNERSHIP OF ROBERT JOHN BAKER, LYNNETTE RUTH BAKER, AFFECTED BY PLAN OF ACQUISITION LOT 70 in DP 1180970
- LOT C in DP 378649 PROPERTY: 138 CASTLE HILL RD, WEST PENNANT HILLS SAID TO BE IN THE OWNERSHIP OF CUNGLBUNG PTY LIMITED, AFFECTED BY PLAN OF ACQUISITION LOT 70 in DP 1180970
- LOT 481 in DP 259853 PROPERTY: 140 CASTLE HILL RD, CHERRYBROOK SAID TO BE IN THE OWNERSHIP OF DAVID ANTHONY HIGGINS, CATHERINE ANNE HIGGINS, AFFECTED BY PLAN OF ACQUISITION LOT 70 in DP 1180970
- LOT 2 in DP 1163010 PROPERTY: 112 CASTLE HILL RD, WEST PENNANT HILLS SAID TO BE IN THE OWNERSHIP OF CORINNE JANE CHILCOTT, BRETT JOHN CHILCOTT, AFFECTED BY PLAN OF ACQUISITION LOT 70 in DP 1180970
- LOT 2 in DP 503985 PROPERTY: 120 CASTLE HILL RD, WEST PENNANT HILLS SAID TO BE IN THE OWNERSHIP OF ANNA LYNN JAUCIAN, AFFECTED BY PLAN OF ACQUISITION LOT 70 in DP 1180970
- LOT 1 in DP 1112901 PROPERTY: 120A CASTLE HILL RD, WEST PENNANT HILLS SAID TO BE IN THE OWNERSHIP OF SONIA MARIA DURNEY, AFFECTED BY PLAN OF ACQUISITION LOT 70 in DP 1180970

- LOT 1 in DP 220867 PROPERTY: 139 CASTLE HILL RD, WEST PENNANT HILLS SAID TO BE IN THE OWNERSHIP OF ROBERT IAN MCMILLAN, AFFECTED BY PLAN OF ACQUISITION LOT 90 in DP 1180950
- LOT 1 in DP 210585 PROPERTY: 141 CASTLE HILL RD, WEST PENNANT HILLS SAID TO BE IN THE OWNERSHIP OF ROBERT IAN MCMILLAN, AFFECTED BY PLAN OF ACQUISITION LOT 90 in DP 1180950
- LOT A in DP 153486 PROPERTY: 143 CASTLE HILL RD, WEST PENNANT HILLS SAID TO BE IN THE OWNERSHIP OF MCMILLAN U T PTY LIMITED, AFFECTED BY PLAN OF ACQUISITION LOT 90 in DP 1180950
- LOT 111 in DP 1012828 PROPERTY: 145 CASTLE HILL RD, WEST PENNANT HILLS SAID TO BE IN THE OWNERSHIP OF MCMILLAN U T PTY LIMITED, AFFECTED BY PLAN OF ACQUISITION LOT 90 in DP 1180950
- LOT 110 in DP 1012828 PROPERTY: CASTLE HILL RD, CASTLE HILL SAID TO BE IN THE OWNERSHIP OF MINISTER ADMINISTERING THE ENVIRONMENTAL PLANNING & ASSESSMENT ACT 1979, AFFECTED BY PLAN OF ACQUISITION LOT 90 in DP 1180950
- LOT 21 in DP 1064958 PROPERTY: 1 HIGHS RD, WEST PENNANT HILLS SAID TO BE IN THE OWNERSHIP OF SARKIS BROS DEVELOPMENT PTY LIMITED, AFFECTED BY PLAN OF ACQUISITION LOT 90 in DP 1180950
- LOT 2 in DP 220867 PROPERTY: 137 CASTLE HILL RD, WEST PENNANT HILLS SAID TO BE IN THE OWNERSHIP OF MARL LEONARD GUY, AFFECTED BY PLAN OF ACQUISITION LOT 90 in DP 1180950
- LOT 1012 in DP 878641 PROPERTY: 135 CASTLE HILL RD, WEST PENNANT HILLS SAID TO BE IN THE OWNERSHIP OF JOHN PETER GULCZYNSKI, TERESA MARIA GULCZYNSKI, AFFECTED BY PLAN OF ACQUISITION LOT 90 in DP 1180950
- LOT 26 in DP 828183 PROPERTY: 5 MATTHEW WAY, WEST PENNANT HILLS SAID TO BE IN THE OWNERSHIP OF MILAD ABLA, AFFECTED BY PLAN OF ACQUISITION LOT 90 in DP 1180950
- LOT 201 in DP 786607 PROPERTY: 133 CASTLE HILL RD, WEST PENNANT HILLS SAID TO BE IN THE OWNERSHIP OF LIJIANG PENG, WEI YONG YU, RUOCHENG YU, MINQIANG LI, AFFECTED BY PLAN OF ACQUISITION LOT 90 in DP 1180950
- LOT 13 in DP 1016426 PROPERTY: 18A CARIOCA WAY, WEST PENNANT HILLS SAID TO BE IN THE OWNERSHIP OF JIM MARR, HESTER MARR, AFFECTED BY PLAN OF ACQUISITION LOT 90 in DP 1180950
- LOT A in DP 410898 PROPERTY: 304 CASTLE HILL RD, CASTLE HILL SAID TO BE IN THE OWNERSHIP OF ANGLICAN RETIREMENT VILLAGES DIOCESE OF SYDNEY, AFFECTED BY PLAN OF ACQUISITION LOT 90 in DP 1180950
- LOT B in DP 410898 PROPERTY: 284 CASTLE HILL RD, CASTLE HILL SAID TO BE IN THE OWNERSHIP OF ANGLICAN RETIREMENT VILLAGES DIOCESE OF SYDNEY, AFFECTED BY PLAN OF ACQUISITION LOT 90 in DP 1180950
- LOT C in DP 369584 PROPERTY: 300-302 CASTLE HILL RD, CASTLE HILL SAID TO BE IN THE OWNERSHIP OF ANGLICAN RETIREMENT VILLAGES DIOCESE OF SYDNEY, AFFECTED BY PLAN OF ACQUISITION LOT 90 in DP 1180950
- LOT D in DP 369584 PROPERTY: 284 CASTLE HILL RD, CASTLE HILL SAID TO BE IN THE OWNERSHIP OF ANGLICAN RETIREMENT VILLAGES DIOCESE OF SYDNEY, AFFECTED BY PLAN OF ACQUISITION LOT 90 in DP 1180950
- LOT E in DP 369584 PROPERTY: 296 CASTLE HILL RD, CASTLE HILL SAID TO BE IN THE OWNERSHIP OF ANGLICAN RETIREMENT VILLAGES DIOCESE OF SYDNEY, AFFECTED BY PLAN OF ACQUISITION LOT 90 in DP 1180950
- LOT 1 in DP 654242 PROPERTY: 284 CASTLE HILL RD, CASTLE HILL SAID TO BE IN THE OWNERSHIP OF ANGLICAN RETIREMENT VILLAGES DIOCESE OF SYDNEY, AFFECTED BY PLAN OF ACQUISITION LOT 90 in DP 1180950
- LOT 1 in DP 1059484 PROPERTY: BEECROFT RD, EPPING SAID TO BE IN THE OWNERSHIP OF RAIL CORPORATION NEW SOUTH WALES, AFFECTED BY PLAN OF ACQUISITION LOT 11 in DP 1180958
- LOT 2 in DP 1126362 PROPERTY: BEECROFT RD, EPPING SAID TO BE IN THE OWNERSHIP OF RAIL CORPORATION NEW SOUTH WALES, AFFECTED BY PLAN OF ACQUISITION LOT 11 in DP 1180958
- LOT 1 in DP 1043820 PROPERTY: CAMBRIDGE ST, EPPING SAID TO BE IN THE OWNERSHIP OF RAIL CORPORATION NEW SOUTH WALES, AFFECTED BY PLAN OF ACQUISITION LOT 11 in DP 1180958

LOT 1 in DP 1044145 – PROPERTY: CAMBRIDGE ST, EPPING SAID TO BE IN THE OWNERSHIP OF RAIL CORPORATION NEW SOUTH WALES, AFFECTED BY PLAN OF ACQUISITION LOT 11 in DP 1180958

- LOT 1 in DP 1043818 PROPERTY: BEECROFT RD, EPPING SAID TO BE IN THE OWNERSHIP OF RAIL CORPORATION NEW SOUTH WALES, AFFECTED BY PLAN OF ACQUISITION LOT 11 in DP 1180958
- LOT 1 in DP 245352 PROPERTY: BEECROFT RD, EPPING SAID TO BE IN THE OWNERSHIP OF THE STATE OF NEW SOUTH WALES, AFFECTED BY PLAN OF ACQUISITION LOT 22 in DP 1180959 LOT 2 in DP 245352 – PROPERTY: BEECROFT RD, EPPING SAID TO BE IN THE OWNERSHIP OF THE

STATE OF NEW SOUTH WALES, AFFECTED BY PLAN OF ACQUISITION LOT 22 in DP 1180959 DEVLINS CREEK TRIBUTARY – PROPERTY: EPPING RD, EPPING SAID TO BE IN THE OWNERSHIP OF THE STATE OF NEW SOUTH WALES, AFFECTED BY PLAN OF ACQUISITION LOT 31 in DP 1180960

- DEVLINS CREEK PROPERTY: CASTLE HOWARD ROAD, CHELTENHAM SAID TO BE IN THE OWNERSHIP OF THE STATE OF NEW SOUTH WALES, AFFECTED BY PLAN OF ACQUISITION LOT 41 in DP 1180962
- 3. ALL THOSE PIECES OF LAND SITUATED IN THE LOCAL GOVERNMENT AREA OF HORNSBY, PARISH OF FIELD OF MARS/SOUTH COLAH, COUNTY OF CUMBERLAND COMPRISING:
  - LOT 1 in DP 584894 PROPERTY: 39 CARDINAL AVE, BEECROFT SAID TO BE IN THE OWNERSHIP OF PETER MARTIN RYAN, JANE ELIZABETH FURNISS, AFFECTED BY PLAN OF ACQUISITION LOT 51 in DP 1180952
  - LOT 2 in DP 584894 PROPERTY: 41 CARDINAL AVE, BEECROFT SAID TO BE IN THE OWNERSHIP OF BRETT MERVYN PRICE, MARILLA PHILOMENA PRICE, AFFECTED BY PLAN OF ACQUISITION LOT 51 in DP 1180952
  - LOT 25 in DP 21629 PROPERTY: 43 CARDINAL AVE, BEECROFT SAID TO BE IN THE OWNERSHIP OF MICHAEL JAMES WATTS, AFFECTED BY PLAN OF ACQUISITION LOT 51 in DP 1180952
  - LOT 480 in DP 259853 PROPERTY: 2 EDWARD BENNETT DR, CHERRYBROOK SAID TO BE IN THE OWNERSHIP OF ARTHUR JOSEPH DE LIMA, AFFECTED BY PLAN OF ACQUISITION LOT 70 in DP 1180970
  - LOT 479 in DP 259853 PROPERTY: 4 EDWARD BENNETT DR, CHERRYBROOK SAID TO BE IN THE OWNERSHIP OF SHAMINI CLANCY, MATTHEW IAN CLANCY, AFFECTED BY PLAN OF ACQUISITION LOT 70 in DP 1180970
- 4. ALL THOSE PIECES OF LAND SITUATED IN THE LOCAL GOVERNMENT AREA OF HORNSBY, PARISH OF SOUTH COLAH, COUNTY OF CUMBERLAND COMPRISING:
  - LOT 12 in DP 4867 PROPERTY: 83 COPELAND RD, BEECROFT SAID TO BE IN THE OWNERSHIP OF ROSS VERNON BAIRD, AFFECTED BY PLAN OF ACQUISITION LOT 51 in DP 1180952
  - LOT 111 in DP 831278 PROPERTY: 85 COPELAND RD, BEECROFT SAID TO BE IN THE OWNERSHIP OF GOLDA FAY WATT, AFFECTED BY PLAN OF ACQUISITION LOT 51 in DP 1180952
  - LOT 112 in DP 831278 PROPERTY: 85A COPELAND RD, BEECROFT SAID TO BE IN THE OWNERSHIP OF BOB LIM, PEI HERM LEE, AFFECTED BY PLAN OF ACQUISITION LOT 51 in DP 1180952
  - LOT 10 in DP 4867 PROPERTY: 87 COPELAND RD, BEECROFT SAID TO BE IN THE OWNERSHIP OF LEANNE WALSHAW, GEOFFREY HILL WALSHAW, AFFECTED BY PLAN OF ACQUISITION LOT 51 in DP 1180952
  - LOT 100 in DP 854116 PROPERTY: 89 COPELAND RD, BEECROFT SAID TO BE IN THE OWNERSHIP OF BEVERLEY NANCY LAMB, AFFECTED BY PLAN OF ACQUISITION LOT 51 in DP 1180952
  - LOT 13 in DP 4867 PROPERTY: 7 RORKE ST, BEECROFT SAID TO BE IN THE OWNERSHIP OF CHARLES FREDERICK MINTO, BRENDA YOOK WAH MINTO, AFFECTED BY PLAN OF ACQUISITION LOT 51 in DP 1180952
  - LOT 14 in DP 4867 PROPERTY: 5 RORKE ST, BEECROFT SAID TO BE IN THE OWNERSHIP OF DONALD IAN DAVID BOOKER, ANNETTE THERESE BOOKER, AFFECTED BY PLAN OF ACQUISITION LOT 51 in DP 1180952
  - LOT 15 in DP 4867 PROPERTY: 3 RORKE ST, BEECROFT SAID TO BE IN THE OWNERSHIP OF FAISAL AMEEN, FARHANA FAROOQ, AFFECTED BY PLAN OF ACQUISITION LOT 51 in DP 1180952
  - LOT 23 in DP 4867 PROPERTY: 6 RORKE ST, BEECROFT SAID TO BE IN THE OWNERSHIP OF JOANNE ELIZABETH ANNIS-BROWN, AFFECTED BY PLAN OF ACQUISITION LOT 51 in DP 1180952
  - LOT 22 in DP 4867 PROPERTY: 4 RORKE ST, BEECROFT SAID TO BE IN THE OWNERSHIP OF LYNETTE MARIE STANTON, AFFECTED BY PLAN OF ACQUISITION LOT 51 in DP 1180952
  - LOT 21 in DP 4867 PROPERTY: 2 RORKE ST, BEECROFT SAID TO BE IN THE OWNERSHIP OF ANNE-KATRINE SUNDELL, ELMACH PTY LTD, AFFECTED BY PLAN OF ACQUISITION LOT 51 in DP 1180952
  - LOT 17 in DP 4867 PROPERTY: 67 HANNAH ST, BEECROFT SAID TO BE IN THE OWNERSHIP OF MAHADEVA LOGENDRAN, ANARKALI LOGENDRAN, AFFECTED BY PLAN OF ACQUISITION LOT 51 in DP 1180952

- LOT 18 in DP 4867 PROPERTY: 69 HANNAH ST, BEECROFT SAID TO BE IN THE OWNERSHIP OF ROBERT MICHAEL SPENCER, EILEEN MARGARET SPENCER, AFFECTED BY PLAN OF ACQUISITION LOT 51 in DP 1180952
- LOT 19 in DP 4867 PROPERTY: 71 HANNAH ST, BEECROFT SAID TO BE IN THE OWNERSHIP OF QUOC HUY NGUYEN, LILIANE THAN, AFFECTED BY PLAN OF ACQUISITION LOT 51 in DP 1180952

LOT 20 in DP 4867 – PROPERTY: 73 HANNAH ST, BEECROFT SAID TO BE IN THE OWNERSHIP OF CAROLYN MICHELLE ALLEN, AFFECTED BY PLAN OF ACQUISITION LOT 51 in DP 1180952

LOT 32 in DP 4867 – PROPERTY: 24 BURNS RD, BEECROFT SAID TO BE IN THE OWNERSHIP OF LINDSAY CLYDE STUBBS, AFFECTED BY PLAN OF ACQUISITION LOT 51 in DP 1180952

LOT 25 in DP 23858 – PROPERTY: 84 HANNAH ST, BEECROFT SAID TO BE IN THE OWNERSHIP OF CHAN KWOK CHEUNG, CHAM LAI MING, AFFECTED BY PLAN OF ACQUISITION LOT 51 in DP 1180952

- LOT 24 in DP 23858 PROPERTY: 86 HANNAH ST, BEECROFT SAID TO BE IN THE OWNERSHIP OF URDA CLARA HERBST, AFFECTED BY PLAN OF ACQUISITION LOT 51 in DP 1180952
- LOT 28 in DP 23858 PROPERTY: 86X HANNAH ST, BEECROFT SAID TO BE IN THE OWNERSHIP OF THE COUNCIL OF THE SHIRE OF HORNSBY, AFFECTED BY PLAN OF ACQUISITION LOT 51 in DP 1180952
- LOT 23 in DP 23858 PROPERTY: 88 HANNAH ST, BEECROFT SAID TO BE IN THE OWNERSHIP OF JEAN MULCAHY, AFFECTED BY PLAN OF ACQUISITION LOT 51 in DP 1180952

LOT 22 in DP 23858 – PROPERTY: 90 HANNAH ST, BEECROFT SAID TO BE IN THE OWNERSHIP OF MICHAEL ANTHONY KENNEDY, KAYLENE MAREE KENNEDY, AFFECTED BY PLAN OF ACQUISITION LOT 51 in DP 1180952

- LOT 12 in DP 23858 PROPERTY: 28 CARDINAL AVE, BEECROFT SAID TO BE IN THE OWNERSHIP OF SHAMMI KABIR, AFFECTED BY PLAN OF ACQUISITION LOT 51 in DP 1180952
- LOT 11 in DP 23858 PROPERTY: 28A CARDINAL AVE, BEECROFT SAID TO BE IN THE OWNERSHIP OF KEITH JAMES THOMPSON, KAYE ELIZABETH BENDLE, AFFECTED BY PLAN OF ACQUISITION LOT 51 in DP 1180952
- LOT 10 in DP 23858 PROPERTY: 83 CHAPMAN AVE, BEECROFT SAID TO BE IN THE OWNERSHIP OF RAQIBUS SABUR, AFFECTED BY PLAN OF ACQUISITION LOT 51 in DP 1180952
- LOT 9 in DP 23858 PROPERTY: 81 CHAPMAN AVE, BEECROFT SAID TO BE IN THE OWNERSHIP OF HOONG GHEOW WONG, SOOI HONG WONG, AFFECTED BY PLAN OF ACQUISITION LOT 51 in DP 1180952
- LOT 8 in DP 23858 PROPERTY: 79 CHAPMAN AVE, BEECROFT SAID TO BE IN THE OWNERSHIP OF PETER JOHN WILKINS, PAMELA MAY WILKINS, AFFECTED BY PLAN OF ACQUISITION LOT 51 in DP 1180952
- LOT 4 in DP 20358 PROPERTY: 110 CHAPMAN AVE, BEECROFT SAID TO BE IN THE OWNERSHIP OF GLADYS GWENDOLYN ADAMSON, AFFECTED BY PLAN OF ACQUISITION LOT 51 in DP 1180952
- LOT 3 in DP 20358 PROPERTY: 112 CHAPMAN AVE, BEECROFT SAID TO BE IN THE OWNERSHIP OF MARTIN PATRICK SCULLY, WENDY LEANNE SCULLY, AFFECTED BY PLAN OF ACQUISITION LOT 51 in DP 1180952
- LOT 26 in DP 21629 PROPERTY: 45 CARDINAL AVE, BEECROFT SAID TO BE IN THE OWNERSHIP OF ADAM DOUGLAS REES, AFFECTED BY PLAN OF ACQUISITION LOT 51 in DP 1180952
- LOT 27 in DP 21629 PROPERTY: 47 CARDINAL AVE, BEECROFT SAID TO BE IN THE OWNERSHIP OF NICHOLAS MARTIN WITHFORD, ROBYN MAREE WITHFORD, AFFECTED BY PLAN OF ACQUISITION LOT 51 in DP 1180952
- LOT 28 in DP 21629 PROPERTY: 49 CARDINAL AVE, BEECROFT SAID TO BE IN THE OWNERSHIP OF PAUL LAWRENCE CUMMINS, LEISA JANE CUMMINS, AFFECTED BY PLAN OF ACQUISITION LOT 51 in DP 1180952
- LOT 29 in DP 21629 PROPERTY: 51 CARDINAL AVE, BEECROFT SAID TO BE IN THE OWNERSHIP OF KATHERINE ANN BENDEICH, GREGORY BERNARD BENDEICH, AFFECTED BY PLAN OF ACQUISITION LOT 51 in DP 1180952
- LOT 3 in DP 357453 PROPERTY: 74-78 CASTLE HILL RD, WEST PENNANT HILLS SAID TO BE IN THE OWNERSHIP OF FRONALL PTY LIMITED, AFFECTED BY PLAN OF ACQUISITION LOT 70 in DP 1180970
- LOT 1 in DP 357453 PROPERTY: 80-82 CASTLE HILL RD, WEST PENNANT HILLS SAID TO BE IN THE OWNERSHIP OF FRONALL PTY LIMITED, AFFECTED BY PLAN OF ACQUISITION LOT 70 in DP 1180970

- LOT 1 in DP 135392 PROPERTY: 74-78 CASTLE HILL RD, WEST PENNANT HILLS SAID TO BE IN THE OWNERSHIP OF FRONALL PTY LIMITED, AFFECTED BY PLAN OF ACQUISITION LOT 70 in DP 1180970
- LOT 1B in DP 390145 PROPERTY: 102 CASTLE HILL RD, WEST PENNANT HILLS SAID TO BE IN THE OWNERSHIP OF LOUISE HOEFSMIT, AFFECTED BY PLAN OF ACQUISITION LOT 70 in DP 1180970
- LOT 1A in DP 390145 PROPERTY: 100 CASTLE HILL RD, WEST PENNANT HILLS SAID TO BE IN THE OWNERSHIP OF FRONALL PTY LIMITED, AFFECTED BY PLAN OF ACQUISITION LOT 70 in DP 1180970
- LOT 2 in DP 21965 PROPERTY: 104 CASTLE HILL RD, WEST PENNANT HILLS SAID TO BE IN THE OWNERSHIP OF LORELLE JOY SHELLEY, AFFECTED BY PLAN OF ACQUISITION LOT 70 in DP 1180970
- LOT 4 in DP 21965 PROPERTY: 181 VICTORIA RD, WEST PENNANT HILLS SAID TO BE IN THE OWNERSHIP OF BRENDA JEAN ANGILLEY, AFFECTED BY PLAN OF ACQUISITION LOT 70 in DP 1180970
- LOT 3B in DP 378212 PROPERTY: 183 VICTORIA RD, WEST PENNANT HILLS SAID TO BE IN THE OWNERSHIP OF NORMAN ROY FULL, JUDITH MARGARET FULL, AFFECTED BY PLAN OF ACQUISITION LOT 70 in DP 1180970
- LOT 1 in DP 1166303 PROPERTY: 185 VICTORIA RD, WEST PENNANT HILLS SAID TO BE IN THE OWNERSHIP OF MITRA DAS, RATAN KUMAR DAS, AFFECTED BY PLAN OF ACQUISITION LOT 70 in DP 1180970
- LOT 2 in DP 1166303 PROPERTY: 106 CASTLE HILL RD, WEST PENNANT HILLS SAID TO BE IN THE OWNERSHIP OF MITRA DAS, RATAN KUMAR DAS, AFFECTED BY PLAN OF ACQUISITION LOT 70 in DP 1180970
- LOT 1 in DP 514862 PROPERTY: 192 VICTORIA RD, WEST PENNANT HILLS SAID TO BE IN THE OWNERSHIP OF DAVID KENT CALLCOTT, SANDRA JOY CALLCOTT, AFFECTED BY PLAN OF ACQUISITION LOT 70 in DP 1180970
- LOT 14 in DP 233136 PROPERTY: 108 CASTLE HILL RD, WEST PENNANT HILLS SAID TO BE IN THE OWNERSHIP OF SCOTT PATRICK BILLINGTON, FIONA RACHEL BILLINGTON, AFFECTED BY PLAN OF ACQUISITION LOT 70 in DP 1180970
- LOT 478 in DP 259853 PROPERTY: 6 EDWARD BENNETT DR, CHERRYBROOK SAID TO BE IN THE OWNERSHIP OF BERNARD JOHN HAWKINS, WEI LU HAWKINS, AFFECTED BY PLAN OF ACQUISITION LOT 70 in DP 1180970
- LOT 406 in DP 259853 PROPERTY: 3 EDWARD BENNETT DR, CHERRYBROOK SAID TO BE IN THE OWNERSHIP OF HEAP SENG YEOH, JOSEPHINE CORTEZ YEOH, AFFECTED BY PLAN OF ACQUISITION LOT 70 in DP 1180970
- LOT 405 in DP 259853 PROPERTY: 1 EDWARD BENNETT DR, CHERRYBROOK SAID TO BE IN THE OWNERSHIP OF SCOTT DOUGLAS HEARNE, NICOLE GAY HEARNE, AFFECTED BY PLAN OF ACQUISITION LOT 70 in DP 1180970
- LOT 404 in DP 259853 PROPERTY: 146 CASTLE HILL RD, CHERRYBROOK SAID TO BE IN THE OWNERSHIP OF NISANSALA EKANAYAKE, HARIN ERANDA SAMARASINGHE, AFFECTED BY PLAN OF ACQUISITION LOT 70 in DP 1180970
- LOT 403 in DP 259853 PROPERTY: 148 CASTLE HILL RD, CHERRYBROOK SAID TO BE IN THE OWNERSHIP OF GLEN AUSTIN DWYER, MELISSA JANE DWYER, AFFECTED BY PLAN OF ACQUISITION LOT 70 in DP 1180970
- LOT 402 in DP 259853 PROPERTY: 150 CASTLE HILL RD, CHERRYBROOK SAID TO BE IN THE OWNERSHIP OF GEORGE BAINY, TANIA BAINY, AFFECTED BY PLAN OF ACQUISITION LOT 70 in DP 1180970
- LOT 2 in DP 868209 PROPERTY: 7A CURTIS CL, CHERRYBROOK SAID TO BE IN THE OWNERSHIP OF DAVID ANDREW JOHN WINLEY, ALISON ELIZABETH WINLEY, AFFECTED BY PLAN OF ACQUISITION LOT 70 in DP 1180970
- LOT 1 in DP 868209 PROPERTY: 7B CURTIS CL, CHERRYBROOK SAID TO BE IN THE OWNERSHIP OF ERNEST ROY JOHN LAING, ROSEMARY MARGARET LAING, AFFECTED BY PLAN OF ACQUISITION LOT 70 in DP 1180970
- LOT 1 in DP 511824 PROPERTY: 160-168 CASTLE HILL RD, CHERRYBROOK SAID TO BE IN THE OWNERSHIP OF INALA, AFFECTED BY PLAN OF ACQUISITION LOT 70 in DP 1180970
- LOT 2 in DP 357453 PROPERTY: 74-78 CASTLE HILL RD, WEST PENNANT HILLS SAID TO BE IN THE OWNERSHIP OF FRONALL PTY LIMITED, AFFECTED BY PLAN OF ACQUISITION LOT 70 in DP 1180970

- LOT 5 in DP 21965 PROPERTY: 179 VICTORIA RD, WEST PENNANT HILLS SAID TO BE IN THE OWNERSHIP OF RICHARD JOHN ELLERSHAW, VALERIE JOY ELLERSHAW, AFFECTED BY PLAN OF ACQUISITION LOT 70 in DP 1180970
- LOT 2 in DP 514862 PROPERTY: 190 VICTORIA RD, WEST PENNANT HILLS SAID TO BE IN THE OWNERSHIP OF GERRIT LEIGH DRAYSON, BRYONY LYN DRAYSON, AFFECTED BY PLAN OF ACQUISITION LOT 70 in DP 1180970
- LOT 1 in DP 1010596 PROPERTY: 210 CASTLE HILL RD, CHERRYBROOK SAID TO BE IN THE OWNERSHIP OF GREGORY NEVILLE PARROTT, HILDA EMMA KAREN PARROTT, AFFECTED BY PLAN OF ACQUISITION LOT 90 in DP 1180950
- SP45990 PROPERTY: 212 CASTLE HILL RD, WEST PENNANT HILLS SAID TO BE IN THE OWNERSHIP OF THE OWNERS OF STRATA SCHEME SP45990, AFFECTED BY PLAN OF ACQUISITION LOT 90 in DP 1180950
- LOT 1 in DP 14282 PROPERTY: 214 CASTLE HILL RD, CHERRYBROOK SAID TO BE IN THE OWNERSHIP OF ANDREAS EICHLER, WENDY FIONA HORT, AFFECTED BY PLAN OF ACQUISITION LOT 90 in DP 1180950
- LOT 15 in DP 285097 PROPERTY: 29 ROCHFORD WAY, CHERRYBROOK SAID TO BE IN THE OWNERSHIP OF SREEPARNA PODDER, KOUSHIK PODDER, AFFECTED BY PLAN OF ACQUISITION LOT 91 in DP 1180950
- LOT 16 in DP 285097 PROPERTY: 31 ROCHFORD WAY, CHERRYBROOK SAID TO BE IN THE OWNERSHIP OF RAYMOND JAMES LAINSBURY, LINDA MARGARET LAINSBURY, AFFECTED BY PLAN OF ACQUISITION LOT 91 in DP 1180950
- LOT 17 in DP 285097 PROPERTY: 32 ROCHFORD WAY, CHERRYBROOK SAID TO BE IN THE OWNERSHIP OF GOURI SHANKER DHAR, SHAKUNTULA DHAR, SHIVALI DHAR, ANKUR DHAR, AFFECTED BY PLAN OF ACQUISITION LOT 91 in DP 1180950
- SP51613 PROPERTY: 22 ROCHFORD WAY, CHERRYBROOK SAID TO BE IN THE OWNERSHIP OF THE OWNERS OF STRATA SCHEME SP51613, AFFECTED BY PLAN OF ACQUISITION LOT 90 in DP 1180950
- LOT 2005 in DP 1088072 PROPERTY: 284 CASTLE HILL RD, CASTLE HILL SAID TO BE IN THE OWNERSHIP OF ANGLICAN RETIREMENT VILLAGES DIOCESE OF SYDNEY, AFFECTED BY PLAN OF ACQUISITION LOT 90 in DP 1180950
- LOT 2 in DP 309991 PROPERTY: 284 CASTLE HILL RD, CASTLE HILL SAID TO BE IN THE OWNERSHIP OF ANGLICAN RETIREMENT VILLAGES DIOCESE OF SYDNEY, AFFECTED BY PLAN OF ACQUISITION LOT 90 in DP 1180950
- LOT 1 in DP 270086 PROPERTY:, SAID TO BE IN THE OWNERSHIP OF COMMUNITY ASSOCIATION DP270086, AFFECTED BY PLAN OF ACQUISITION LOT 92 in DP 1180950
- LOT 8 in DP 285531 PROPERTY: 20 SCARBOROUGH WAY, CHERRYBROOK SAID TO BE IN THE OWNERSHIP OF CHUN JOON YOO, AFFECTED BY PLAN OF ACQUISITION LOT 93 in DP 1180950
- LOT 2 in DP 285531 PROPERTY: 17 SCARBOROUGH WAY, CHERRYBROOK SAID TO BE IN THE OWNERSHIP OF RICHARD PAUL SCHOFIELD, LOUISE ANN JONES, AFFECTED BY PLAN OF ACQUISITION LOT 94 in DP 1180950
- LOT 20 in DP 868034 PROPERTY: 26 FOREST CL, CHERRYBROOK SAID TO BE IN THE OWNERSHIP OF PUI KWAN CHUNG, WAI YING WONG, AFFECTED BY PLAN OF ACQUISITION LOT 90 in DP 1180950
- 5. ALL THOSE PIECES OF LAND SITUATED IN THE LOCAL GOVERNMENT AREA OF THE HILLS SHIRE, PARISH OF CASTLE HILL, COUNTY OF CUMBERLAND COMPRISING:
  - LOT 2 in DP 1017451 PROPERTY: 332A OLD NORTHERN RD, CASTLE HILL SAID TO BE IN THE OWNERSHIP OF RAMCHANDRA SURESH NAGARSEKAR, SHARMILY NAGARSEKAR, AFFECTED BY PLAN OF ACQUISITION LOT 100 in DP 1180951
  - LOT 2 in DP 869038 PROPERTY: 44 WINCHCOMBE PL, CASTLE HILL SAID TO BE IN THE OWNERSHIP OF JACQUELINE PAULE ELISE FAHIM, AFFECTED BY PLAN OF ACQUISITION LOT 100 in DP 1180951
  - LOT 1 in DP 869038 PROPERTY: 42 WINCHCOMBE PL, CASTLE HILL SAID TO BE IN THE OWNERSHIP OF SARANJIT SINGH, AFFECTED BY PLAN OF ACQUISITION LOT 100 in DP 1180951
  - LOT 1 in DP 90794 PROPERTY: 334 OLD NORTHERN RD, CASTLE HILL SAID TO BE IN THE OWNERSHIP OF NORMAN ARAMICE ADAMIAN, DAWN ADAMIAN, AFFECTED BY PLAN OF ACQUISITION LOT 100 in DP 1180951
  - LOT 1 in DP 1017451 PROPERTY: 332 OLD NORTHERN RD, CASTLE HILL SAID TO BE IN THE OWNERSHIP OF MICHAEL JOSEPH KELLY, TERRY KELLY, AFFECTED BY PLAN OF ACQUISITION LOT 100 in DP 1180951

- LOT 38 in DP 1035404 PROPERTY: PIONEER PL, CASTLE HILL SAID TO BE IN THE OWNERSHIP OF POLLTOP HOLDINGS PTY LTD, AFFECTED BY PLAN OF ACQUISITION LOT 100 in DP 1180951
- LOT 37 in DP 1035404 PROPERTY: 33 PIONEER PL, CASTLE HILL SAID TO BE IN THE OWNERSHIP OF RICHARD JONATHAN WYLIE, NICOLE ANNE WYLIE, AFFECTED BY PLAN OF ACQUISITION LOT 100 in DP 1180951
- LOT 8 in DP 710258 PROPERTY: 40 WINCHCOMBE PL, CASTLE HILL SAID TO BE IN THE OWNERSHIP OF EKATIPUTRA ONGGO, JULIANI CHANDRA ONGGO, AFFECTED BY PLAN OF ACQUISITION LOT 100 in DP 1180951
- LOT 122 in DP 802561 PROPERTY: 38 WINCHCOMBE PL, CASTLE HILL SAID TO BE IN THE OWNERSHIP OF HELMUT WICK, HELGA WICK, AFFECTED BY PLAN OF ACQUISITION LOT 100 in DP 1180951
- LOT 123 in DP 802561 PROPERTY: 36 WINCHCOMBE PL, CASTLE HILL SAID TO BE IN THE OWNERSHIP OF MICHAEL JOHN MORRIS, BARBARA LEONIE MORRIS, AFFECTED BY PLAN OF ACQUISITION LOT 100 in DP 1180951
- LOT 12 in DP 710258 PROPERTY: 32 WINCHCOMBE PL, CASTLE HILL SAID TO BE IN THE OWNERSHIP OF ALBETTE FRANCES EDWARDS, AFFECTED BY PLAN OF ACQUISITION LOT 100 in DP 1180951
- LOT 11 in DP 710258 PROPERTY: 34 WINCHCOMBE PL, CASTLE HILL SAID TO BE IN THE OWNERSHIP OF JOHN PAPOUTSIS, FLORENCE LOUISE REBECCA PAPOUTSIS, AFFECTED BY PLAN OF ACQUISITION LOT 100 in DP 1180951
- LOT 13 in DP 710258 PROPERTY: 30 WINCHCOMBE PL, CASTLE HILL SAID TO BE IN THE OWNERSHIP OF SEONG JAE PARK, AFFECTED BY PLAN OF ACQUISITION LOT 100 in DP 1180951
- LOT 14 in DP 716664 PROPERTY: 28 WINCHCOMBE PL, CASTLE HILL SAID TO BE IN THE OWNERSHIP OF PHILIP DUNCAN DEANS, ALISON CAI, AFFECTED BY PLAN OF ACQUISITION LOT 100 in DP 1180951
- LOT 3 in DP 710258 PROPERTY: 29 WINCHCOMBE PL, CASTLE HILL SAID TO BE IN THE OWNERSHIP OF MARK LACHLAN MEEHAN, KERRIE ANNE MEEHAN, AFFECTED BY PLAN OF ACQUISITION LOT 100 in DP 1180951
- LOT 2 in DP 835008 PROPERTY: 27 WINCHCOMBE PL, CASTLE HILL SAID TO BE IN THE OWNERSHIP OF TANNOUS DAHER, MARIE DAHER, AFFECTED BY PLAN OF ACQUISITION LOT 100 in DP 1180951
- LOT B in DP 401651 PROPERTY: 296 OLD NORTHERN RD, CASTLE HILL SAID TO BE IN THE OWNERSHIP OF GARTHOWEN PTY LIMITED, AFFECTED BY PLAN OF ACQUISITION LOT 100 in DP 1180951
- LOT A in DP 401651 PROPERTY: 294 OLD NORTHERN RD, CASTLE HILL SAID TO BE IN THE OWNERSHIP OF GARTHOWEN PTY LIMITED, AFFECTED BY PLAN OF ACQUISITION LOT 100 in DP 1180951
- LOT 52 in DP 10761 PROPERTY: 292 OLD NORTHERN RD, CASTLE HILL SAID TO BE IN THE OWNERSHIP OF GARTHOWEN PTY LIMITED, AFFECTED BY PLAN OF ACQUISITION LOT 100 in DP 1180951
- SP85544 PROPERTY: 9 GARTHOWEN CRES, CASTLE HILL SAID TO BE IN THE OWNERSHIP OF THE OWNERS OF STRATA SCHEME SP85544, AFFECTED BY PLAN OF ACQUISITION LOT 100 in DP 1180951
- LOT 2 in DP 700815 PROPERTY: 2-6 MCMULLEN AVE, CASTLE HILL SAID TO BE IN THE OWNERSHIP OF THE HILLS SHIRE COUNCIL, AFFECTED BY PLAN OF ACQUISITION LOT 100 in DP 1180951
- LOT 600 in DP 1025421 PROPERTY: 6-14 CASTLE ST, CASTLE HILL SAID TO BE IN THE OWNERSHIP OF QIC LIMITED, AFFECTED BY PLAN OF ACQUISITION LOT 111 in DP 1180955
- LOT D in DP 411711 PROPERTY: 1 OLD CASTLE HILL RD, CASTLE HILL SAID TO BE IN THE OWNERSHIP OF QIC LIMITED, AFFECTED BY PLAN OF ACQUISITION LOT 111 in DP 1180955
- LOT 101 in DP 774379 PROPERTY: 1 CASTLE ST, CASTLE HILL SAID TO BE IN THE OWNERSHIP OF QIC LIMITED, AFFECTED BY PLAN OF ACQUISITION LOT 121 in DP 1180956
- LOT 102 in DP 774379 PROPERTY: 4 CASTLE ST, CASTLE HILL SAID TO BE IN THE OWNERSHIP OF TELSTRA CORPORATION LIMITED, AFFECTED BY PLAN OF ACQUISITION LOT 121 in DP 1180956
- LOT 2 in DP 747973 PROPERTY: 282 OLD NORTHERN RD, CASTLE HILL SAID TO BE IN THE OWNERSHIP OF SOLOMON ROSENFIELD, BELLA ROSENFIELD, AFFECTED BY PLAN OF ACQUISITION LOT 121 in DP 1180956
- LOT 500 in DP 1006106 PROPERTY: 274-280 OLD NORTHERN RD, CASTLE HILL SAID TO BE IN THE OWNERSHIP OF QIC LIMITED, AFFECTED BY PLAN OF ACQUISITION LOT 121 in DP 1180956

#### **OFFICIAL NOTICES**

5266

LOT 101 in DP 1000798 - PROPERTY: 264-266 OLD NORTHERN RD, CASTLE HILL SAID TO BE IN THE OWNERSHIP OF QIC LIMITED, AFFECTED BY PLAN OF ACQUISITION LOT 121 in DP 1180956 LOT 13 Sect 3 DP2496 - PROPERTY: 2-10 PENNANT ST, CASTLE HILL SAID TO BE IN THE OWNERSHIP OF QIC LIMITED, AFFECTED BY PLAN OF ACQUISITION LOT 121 in DP 1180956 LOT 1 in DP 137044 - PROPERTY: 2-10 PENNANT ST, CASTLE HILL SAID TO BE IN THE OWNERSHIP OF QIC LIMITED, AFFECTED BY PLAN OF ACQUISITION LOT 121 in DP 1180956 LOT 10 in DP 20028 - PROPERTY: 4-22 SHOWGROUND RD, CASTLE HILL SAID TO BE IN THE OWNERSHIP OF QIC LIMITED, AFFECTED BY PLAN OF ACQUISITION LOT 121 in DP 1180956 LOT 9 in DP 135596 - PROPERTY: 4-22 SHOWGROUND RD, CASTLE HILL SAID TO BE IN THE OWNERSHIP OF QIC LIMITED, AFFECTED BY PLAN OF ACQUISITION LOT 121 in DP 1180956 LOT 8 in DP 135596 - PROPERTY: 4-22 SHOWGROUND RD, CASTLE HILL SAID TO BE IN THE OWNERSHIP OF QIC LIMITED, AFFECTED BY PLAN OF ACQUISITION LOT 121 in DP 1180956 LOT 7 in DP 135596 - PROPERTY: 4-22 SHOWGROUND RD, CASTLE HILL SAID TO BE IN THE OWNERSHIP OF QIC LIMITED, AFFECTED BY PLAN OF ACQUISITION LOT 121 in DP 1180956 LOT 6 in DP 135596 - PROPERTY: 4-22 SHOWGROUND RD, CASTLE HILL SAID TO BE IN THE OWNERSHIP OF QIC LIMITED, AFFECTED BY PLAN OF ACQUISITION LOT 121 in DP 1180956 LOT 5 in DP 135596 - PROPERTY: 4-22 SHOWGROUND RD, CASTLE HILL SAID TO BE IN THE OWNERSHIP OF QIC LIMITED, AFFECTED BY PLAN OF ACQUISITION LOT 121 in DP 1180956 LOT 4 in DP 135596 - PROPERTY: 4-22 SHOWGROUND RD, CASTLE HILL SAID TO BE IN THE OWNERSHIP OF QIC LIMITED, AFFECTED BY PLAN OF ACQUISITION LOT 121 in DP 1180956 LOT 3 in DP 135596 - PROPERTY: 4-22 SHOWGROUND RD, CASTLE HILL SAID TO BE IN THE OWNERSHIP OF QIC LIMITED, AFFECTED BY PLAN OF ACQUISITION LOT 121 in DP 1180956 LOT 2 in DP 135596 - PROPERTY: 4-22 SHOWGROUND RD, CASTLE HILL SAID TO BE IN THE OWNERSHIP OF QIC LIMITED, AFFECTED BY PLAN OF ACQUISITION LOT 121 in DP 1180956 LOT 1 in DP 135596 - PROPERTY: 4-22 SHOWGROUND RD, CASTLE HILL SAID TO BE IN THE OWNERSHIP OF QIC LIMITED, AFFECTED BY PLAN OF ACQUISITION LOT 121 in DP 1180956 LOT 9 in DP 28135 - PROPERTY: 24 SHOWGROUND RD, CASTLE HILL SAID TO BE IN THE OWNERSHIP OF QIC LIMITED, AFFECTED BY PLAN OF ACQUISITION LOT 121 in DP 1180956 LOT 8 in DP 28135 - PROPERTY: 26 SHOWGROUND RD, CASTLE HILL SAID TO BE IN THE OWNERSHIP OF QIC LIMITED, AFFECTED BY PLAN OF ACQUISITION LOT 121 in DP 1180956 LOT 7 in DP 28135 - PROPERTY: 28 SHOWGROUND RD, CASTLE HILL SAID TO BE IN THE OWNERSHIP OF QIC LIMITED, AFFECTED BY PLAN OF ACQUISITION LOT 130 in DP 1180963 LOT 10 in DP 1149255 - PROPERTY: 30 SHOWGROUND RD, CASTLE HILL SAID TO BE IN THE OWNERSHIP OF THE UNITING CHURCH IN AUSTRALIA PROPERTY TRUST (NSW), AFFECTED BY PLAN OF ACQUISITION LOT 130 in DP 1180963 LOT 11 in DP 1149255 - PROPERTY: SHOWGROUND RD, CASTLE HILL SAID TO BE IN THE OWNERSHIP OF ROADS AND TRAFFIC AUTHORITY OF NEW SOUTH WALES, AFFECTED BY PLAN OF ACQUISITION LOT 130 in DP 1180963 LOT A in DP 26438 - PROPERTY: 45 SHOWGROUND RD, CASTLE HILL SAID TO BE IN THE OWNERSHIP OF GREGORY JAMES WHITE, CHRISTINE CAROL WHITE, AFFECTED BY PLAN OF ACQUISITION LOT 130 in DP 1180963 LOT 6 in DP 217056 - PROPERTY: 49 SHOWGROUND RD, CASTLE HILL SAID TO BE IN THE OWNERSHIP OF ERNEST FRANCIS QUINTAL, LAVINIA ANNE QUINTAL, AFFECTED BY PLAN OF ACQUISITION LOT 130 in DP 1180963 LOT 5 in DP 217056 - PROPERTY: 51 SHOWGROUND RD, CASTLE HILL SAID TO BE IN THE OWNERSHIP OF PETER MAROUSSIS, CHRISTINE MAROUSSIS, ARISTOMEN MAROUSSIS, AFFECTED BY PLAN OF ACQUISITION LOT 130 in DP 1180963 LOT 11 in DP 502963 - PROPERTY: 53 SHOWGROUND RD, CASTLE HILL SAID TO BE IN THE OWNERSHIP OF THANG PHAM, AFFECTED BY PLAN OF ACQUISITION LOT 130 in DP 1180963 LOT 10 in DP 502963 – PROPERTY: 55 SHOWGROUND RD, CASTLE HILL SAID TO BE IN THE OWNERSHIP OF RONNY KWOK KWONG SO, AFFECTED BY PLAN OF ACQUISITION LOT 130 in DP 1180963 LOT 9 in DP 502963 - PROPERTY: 57 SHOWGROUND RD, CASTLE HILL SAID TO BE IN THE OWNERSHIP OF MING SHANG SHI, AFFECTED BY PLAN OF ACQUISITION LOT 130 in DP 1180963 LOT 2 in DP 207142 - PROPERTY: 59 SHOWGROUND RD, CASTLE HILL SAID TO BE IN THE OWNERSHIP OF WEIREN JIN, AFFECTED BY PLAN OF ACQUISITION LOT 130 in DP 1180963

- LOT 102 in DP 841648 PROPERTY: 61A SHOWGROUND RD, CASTLE HILL SAID TO BE IN THE OWNERSHIP OF NEVILLE SHIVAX BACHANA, FEROZA NEVILLE BACHANA, AFFECTED BY PLAN OF ACQUISITION LOT 130 in DP 1180963
- LOT 1 in DP 135768 PROPERTY: 63 SHOWGROUND RD, CASTLE HILL SAID TO BE IN THE OWNERSHIP OF LEO LEE, AFFECTED BY PLAN OF ACQUISITION LOT 130 in DP 1180963

LOT 101 in DP 839840 – PROPERTY: 65 SHOWGROUND RD, CASTLE HILL SAID TO BE IN THE OWNERSHIP OF JORGE ANTONIO MUSA-GONZALEZ, ALEJANDRA MYRIAM TAPIA-FABRES, AFFECTED BY PLAN OF ACQUISITION LOT 130 in DP 1180963

LOT 1 in DP 844028 – PROPERTY: 67 SHOWGROUND RD, CASTLE HILL SAID TO BE IN THE OWNERSHIP OF OLEGARIO GONZALEZ, SYLVIA GONZALEZ, AFFECTED BY PLAN OF ACQUISITION LOT 130 in DP 1180963

LOT 2 in DP 27223 – PROPERTY: 69 SHOWGROUND RD, CASTLE HILL SAID TO BE IN THE OWNERSHIP OF HANDSURG PTY LTD, AFFECTED BY PLAN OF ACQUISITION LOT 130 in DP 1180963

LOT 1 in DP 309510 – PROPERTY: 71 SHOWGROUND RD, CASTLE HILL SAID TO BE IN THE OWNERSHIP OF ROBYN BOYTON, AFFECTED BY PLAN OF ACQUISITION LOT 130 in DP 1180963

LOT 2 in DP 309510 – PROPERTY: 73 SHOWGROUND RD, CASTLE HILL SAID TO BE IN THE OWNERSHIP OF MAROULLA KANARIS, AFFECTED BY PLAN OF ACQUISITION LOT 130 in DP 1180963

LOT 3 in DP 392868 – PROPERTY: 77 SHOWGROUND RD, CASTLE HILL SAID TO BE IN THE OWNERSHIP OF INALA, AFFECTED BY PLAN OF ACQUISITION LOT 130 in DP 1180963

LOT 1 in DP 392868 – PROPERTY: 81 SHOWGROUND RD, CASTLE HILL SAID TO BE IN THE OWNERSHIP OF WIGG CHIROPRACTIC CENTRE PTY LIMITED, AFFECTED BY PLAN OF ACQUISITION LOT 130 in DP 1180963

LOT 2 in DP 1149253 – PROPERTY: SHOWGROUND RD, CASTLE HILL SAID TO BE IN THE OWNERSHIP OF ROADS AND TRAFFIC AUTHORITY OF NEW SOUTH WALES, AFFECTED BY PLAN OF ACQUISITION LOT 130 in DP 1180963

LOT 21 in DP 1149252 – PROPERTY: SHOWGROUND RD, CASTLE HILL SAID TO BE IN THE OWNERSHIP OF ROADS AND TRAFFIC AUTHORITY OF NEW SOUTH WALES, AFFECTED BY PLAN OF ACQUISITION LOT 130 in DP 1180963

SP41155 – PROPERTY: 68 SHOWGROUND RD, CASTLE HILL SAID TO BE IN THE OWNERSHIP OF THE OWNERS OF STRATA SCHEME SP41155, AFFECTED BY PLAN OF ACQUISITION LOT 130 in DP 1180963

SP42485 – PROPERTY: 70 SHOWGROUND RD, CASTLE HILL SAID TO BE IN THE OWNERSHIP OF THE OWNERS OF STRATA SCHEME SP42485, AFFECTED BY PLAN OF ACQUISITION LOT 130 in DP 1180963

LOT 22 in DP 249837 – PROPERTY: 14 ROWALLAN AVE, CASTLE HILL SAID TO BE IN THE OWNERSHIP OF GEOFFREY ARTHUR THORNE, COLEEN JANICE THORNE, AFFECTED BY PLAN OF ACQUISITION LOT 130 in DP 1180963

LOT 202 in DP 551843 – PROPERTY: 74 SHOWGROUND RD, CASTLE HILL SAID TO BE IN THE OWNERSHIP OF OAKPLUM PTY LIMITED, AFFECTED BY PLAN OF ACQUISITION LOT 130 in DP 1180963

LOT 21 in DP 249837 – PROPERTY: 76 SHOWGROUND RD, CASTLE HILL SAID TO BE IN THE OWNERSHIP OF CRAIG ANTHONY CALLEIA, LEANNE KAY CALLEIA, SPELVETTE PTY LTD, AFFECTED BY PLAN OF ACQUISITION LOT 130 in DP 1180963

LOT 20 in DP 249837 – PROPERTY: 78 SHOWGROUND RD, CASTLE HILL SAID TO BE IN THE OWNERSHIP OF KRISTINE ANNE COLLINS, PETER KENNETH AKERS, AFFECTED BY PLAN OF ACQUISITION LOT 130 in DP 1180963

- LOT 19 in DP 249837 PROPERTY: 80 SHOWGROUND RD, CASTLE HILL SAID TO BE IN THE OWNERSHIP OF SAYED ANTONIOS GERGES, MAY CAMILLE GERGES, AFFECTED BY PLAN OF ACQUISITION LOT 130 in DP 1180963
- LOT 18 in DP 249837 PROPERTY: 82 SHOWGROUND RD, CASTLE HILL SAID TO BE IN THE OWNERSHIP OF JAE GAB KIM, YOUNG RAY KIM, AFFECTED BY PLAN OF ACQUISITION LOT 130 in DP 1180963
- LOT 17 in DP 249837 PROPERTY: 84 SHOWGROUND RD, CASTLE HILL SAID TO BE IN THE OWNERSHIP OF JAMAL MOOSA MURAD, BAYAN MURAD, ARI MURAD, ARINA MURAD, AFFECTED BY PLAN OF ACQUISITION LOT 130 in DP 1180963
- LOT 16 in DP 249837 PROPERTY: 86 SHOWGROUND RD, CASTLE HILL SAID TO BE IN THE OWNERSHIP OF GEORGE COUTSOUDES, AFFECTED BY PLAN OF ACQUISITION LOT 130 in DP 1180963

- LOT 15 in DP 249837 PROPERTY: 88 SHOWGROUND RD, CASTLE HILL SAID TO BE IN THE OWNERSHIP OF MATTHEW GRANT MARTIN, AFFECTED BY PLAN OF ACQUISITION LOT 130 in DP 1180963
- LOT 14 in DP 249837 PROPERTY: 90 SHOWGROUND RD, CASTLE HILL SAID TO BE IN THE OWNERSHIP OF ERIC EDWARD ROBINSON, HEATHER MAY ROBINSON, AFFECTED BY PLAN OF ACQUISITION LOT 130 in DP 1180963
- LOT 13 in DP 249837 PROPERTY: 74 BRITANNIA RD, CASTLE HILL SAID TO BE IN THE OWNERSHIP OF PATRICK WILLIAM DIBBEN, AFFECTED BY PLAN OF ACQUISITION LOT 130 in DP 1180963
- LOT 172 in DP 523792 PROPERTY: 7A GARTHOWEN CRES, CASTLE HILL SAID TO BE IN THE OWNERSHIP OF MEHRAN MISSAGHI, AFSOONGAR MISSAGHI, AFFECTED BY PLAN OF ACQUISITION LOT 100 in DP 1180951
- LOT 20 in DP 1149252 PROPERTY: 66 SHOWGROUND RD, CASTLE HILL SAID TO BE IN THE OWNERSHIP OF DEREK DOWNIE, ELIZABETH ARNAS-DOWNIE, AFFECTED BY PLAN OF ACQUISITION LOT 130 in DP 1180963
- LOT 11 in DP 1111673 PROPERTY: 25A WINCHCOMBE PL, CASTLE HILL SAID TO BE IN THE OWNERSHIP OF MARYAM GHARIBNEJAD, AFFECTED BY PLAN OF ACQUISITION LOT 100 in DP 1180951
- LOT 12 in DP 1111673 PROPERTY: 25 WINCHCOMBE PL, CASTLE HILL SAID TO BE IN THE OWNERSHIP OF MITRA RAHMATI, MOHAMMAD MEHDI RAHMATI, AFFECTED BY PLAN OF ACQUISITION LOT 100 in DP 1180951
- LOT 112 in DP 815789 PROPERTY: 15 GARTHOWEN CRES, CASTLE HILL SAID TO BE IN THE OWNERSHIP OF YING ZHANG, PAN YU JIN, AFFECTED BY PLAN OF ACQUISITION LOT 100 in DP 1180951
- LOT 13 in DP 222257 PROPERTY: 13 GARTHOWEN CRES, CASTLE HILL SAID TO BE IN THE OWNERSHIP OF GARTHOWEN PTY LIMITED, AFFECTED BY PLAN OF ACQUISITION LOT 100 in DP 1180951
- LOT 14 in DP 222257 PROPERTY: 11 GARTHOWEN CRES, CASTLE HILL SAID TO BE IN THE OWNERSHIP OF GARTHOWEN PTY LIMITED, AFFECTED BY PLAN OF ACQUISITION LOT 100 in DP 1180951
- LOT 1 in DP 345710 PROPERTY: 292 OLD NORTHERN RD, CASTLE HILL SAID TO BE IN THE OWNERSHIP OF GARTHOWEN PTY LIMITED, AFFECTED BY PLAN OF ACQUISITION LOT 100 in DP 1180951
- LOT 5 in DP 28135 PROPERTY: 36 SHOWGROUND RD, CASTLE HILL SAID TO BE IN THE OWNERSHIP OF LUIGI ANTONIO ALLOGGIA, AFFECTED BY PLAN OF ACQUISITION LOT 130 in DP 1180963
- LOT 4 in DP 28135 PROPERTY: 38 SHOWGROUND RD, CASTLE HILL SAID TO BE IN THE OWNERSHIP OF MENG PAN NG, CHEN CHOO LEE, AFFECTED BY PLAN OF ACQUISITION LOT 130 in DP 1180963
- LOT 100 in DP 1176890 PROPERTY: 47 SHOWGROUND RD, CASTLE HILL SAID TO BE IN THE OWNERSHIP OF SHOWGROUND PTY LIMITED, AFFECTED BY PLAN OF ACQUISITION LOT 130 in DP 1180963
- LOT 11 in DP 249837 PROPERTY: 94 SHOWGROUND RD, CASTLE HILL SAID TO BE IN THE OWNERSHIP OF BARRY GEORGE MILLNER, ADRIANE DOROTHY MILLNER, AFFECTED BY PLAN OF ACQUISITION LOT 130 in DP 1180963
- LOT 10 in DP 249837 PROPERTY: 96 SHOWGROUND RD, CASTLE HILL SAID TO BE IN THE OWNERSHIP OF PHILLIP MICHAEL HANRAHAN, NANCY HANRAHAN, AFFECTED BY PLAN OF ACQUISITION LOT 130 in DP 1180963
- LOT 9 in DP 249837 PROPERTY: 98 SHOWGROUND RD, CASTLE HILL SAID TO BE IN THE OWNERSHIP OF MANOJ KUMAR SINGH, PINKY SINGH, AFFECTED BY PLAN OF ACQUISITION LOT 130 in DP 1180963
- LOT 140 in DP 246101 PROPERTY: 100 SHOWGROUND RD, CASTLE HILL SAID TO BE IN THE OWNERSHIP OF FERAYDOON BAHRAMI, AFFECTED BY PLAN OF ACQUISITION LOT 130 in DP 1180963
- LOT 139 in DP 246101 PROPERTY: 102 SHOWGROUND RD, CASTLE HILL SAID TO BE IN THE OWNERSHIP OF BONIFACE MATHIAS FERNANDEZ, GIUSEPPINA GIOVANNA FERNANDEZ, AFFECTED BY PLAN OF ACQUISITION LOT 130 in DP 1180963
- LOT 138 in DP 246101 PROPERTY: 104 SHOWGROUND RD, CASTLE HILL SAID TO BE IN THE OWNERSHIP OF MEHRAN SHARIFI-MOGHADDAM, SHABNAM SHARIFI-MOGHADDAM, AFFECTED BY PLAN OF ACQUISITION LOT 130 in DP 1180963

- SP19470 PROPERTY: 7 CARRINGTON RD, CASTLE HILL SAID TO BE IN THE OWNERSHIP OF THE OWNERS OF STRATA SCHEME SP19470 LEN ROBINSON STRATA & COMMUNITY MGT P/L, AFFECTED BY PLAN OF ACQUISITION LOT 150 in DP 1180975
- LOT B in DP 327274 PROPERTY: 9 CARRINGTON RD, CASTLE HILL SAID TO BE IN THE OWNERSHIP OF PARKER HANNIFIN (AUSTRALIA) PTY LIMITED, AFFECTED BY PLAN OF ACQUISITION LOT 150 in DP 1180975

LOT 2 in DP 505589 – PROPERTY: 11 CARRINGTON RD, CASTLE HILL SAID TO BE IN THE OWNERSHIP OF AVERY DENNISON OFFICE PRODUCTS PTY LIMITED, AFFECTED BY PLAN OF ACQUISITION LOT 150 in DP 1180975

- LOT 1 in DP 660382 PROPERTY: 23 VICTORIA AVE, CASTLE HILL SAID TO BE IN THE OWNERSHIP OF CAVASIGN PTY LTD, AFFECTED BY PLAN OF ACQUISITION LOT 150 in DP 1180975
- LOT 1 in DP 558578 PROPERTY: VICTORIA AVE, CASTLE HILL SAID TO BE IN THE OWNERSHIP OF INTEGRAL ENERGY AUSTRALIA, AFFECTED BY PLAN OF ACQUISITION LOT 150 in DP 1180975
- SP82780 PROPERTY: 9 SALISBURY RD, CASTLE HILL SAID TO BE IN THE OWNERSHIP OF THE OWNERS OF STRATA SCHEME SP82780,, AFFECTED BY PLAN OF ACQUISITION LOT 150 in DP 1180975
- SP36193 PROPERTY: 7 SALISBURY RD, CASTLE HILL SAID TO BE IN THE OWNERSHIP OF THE OWNERS OF STRATA SCHEME SP36193

C/- BEAUMONT STRATA MANAGEMENT PTY LTD, AFFECTED BY PLAN OF ACQUISITION LOT 150 in DP 1180975

SP35872 – PROPERTY: 5 SALISBURY RD, CASTLE HILL SAID TO BE IN THE OWNERSHIP OF THE OWNERS OF STRATA SCHEME SP35872

C/- BEAUMONT STRATA MANAGEMENT PTY LTD, AFFECTED BY PLAN OF ACQUISITION LOT 150 in DP 1180975

- LOT 3 in DP 578072 PROPERTY: 111 SHOWGROUND RD, CASTLE HILL SAID TO BE IN THE OWNERSHIP OF KATHERINE PHUONG MY NGU, AFFECTED BY PLAN OF ACQUISITION LOT 130 in DP 1180963
- LOT 1 in DP 564968 PROPERTY: 113-115 SHOWGROUND RD, CASTLE HILL SAID TO BE IN THE OWNERSHIP OF JOSEPH ANTHONY BUDA, TINA SARINA BUDA, AFFECTED BY PLAN OF ACQUISITION LOT 130 in DP 1180963
- LOT 113 in DP 250610 PROPERTY: 13 SEXTON AVE, CASTLE HILL SAID TO BE IN THE OWNERSHIP OF MUKIDU PTY LIMITED, AFFECTED BY PLAN OF ACQUISITION LOT 130 in DP 1180963
- LOT 9 in DP 260588 PROPERTY: 19 SEXTON AVE, CASTLE HILL SAID TO BE IN THE OWNERSHIP OF PHILLIP JOHN MORRISEY, KIM LOUISE MORRISEY, AFFECTED BY PLAN OF ACQUISITION LOT 130 in DP 1180963
- LOT 6 in DP 260588 PROPERTY: 10 CARRINGTON RD, CASTLE HILL SAID TO BE IN THE OWNERSHIP OF ANN MAREE AXFORD, PAUL RONALD AXFORD, AFFECTED BY PLAN OF ACQUISITION LOT 130 in DP 1180963
- LOT 109 in DP 250610 PROPERTY: 117 SHOWGROUND RD, CASTLE HILL SAID TO BE IN THE OWNERSHIP OF QIULING YU, AFFECTED BY PLAN OF ACQUISITION LOT 130 in DP 1180963
- LOT 101 in DP 617912 PROPERTY: 119 SHOWGROUND RD, CASTLE HILL SAID TO BE IN THE OWNERSHIP OF ELIZABETH LEAHY, AFFECTED BY PLAN OF ACQUISITION LOT 130 in DP 1180963
- LOT 110 in DP 250610 PROPERTY: 121 SHOWGROUND RD, CASTLE HILL SAID TO BE IN THE OWNERSHIP OF GERARD KOK YEE LOH, SUSAN JANE LOH, AFFECTED BY PLAN OF ACQUISITION LOT 130 in DP 1180963
- LOT 111 in DP 250610 PROPERTY: 123 SHOWGROUND RD, CASTLE HILL SAID TO BE IN THE OWNERSHIP OF BRIAN GHISLAIN GARRICK, MARIE ANTOINETTE DESIREE JANY GARRICK, AFFECTED BY PLAN OF ACQUISITION LOT 130 in DP 1180963
- LOT 181 in DP 871670 PROPERTY: 15 SEXTON AVE, CASTLE HILL SAID TO BE IN THE OWNERSHIP OF MAHIYAR HIRA, NILUFER ASPI KATELI, AFFECTED BY PLAN OF ACQUISITION LOT 130 in DP 1180963
- LOT 11 in DP 260588 PROPERTY: 15A SEXTON AVE, CASTLE HILL SAID TO BE IN THE OWNERSHIP OF RONALD EDWIN JOHNSTONE, FRANCES ZELMA JOHNSTONE, GREGORY CHARLES JOHNSTONE, KIM LOUISE JOHNSTONE, AFFECTED BY PLAN OF ACQUISITION LOT 130 in DP 1180963
- LOT 10 in DP 260588 PROPERTY: 17 SEXTON AVE, CASTLE HILL SAID TO BE IN THE OWNERSHIP OF KAREN JEAN ARMSTRONG, AFFECTED BY PLAN OF ACQUISITION LOT 130 in DP 1180963

- LOT 1 in DP 260588 PROPERTY: 125 SHOWGROUND RD, CASTLE HILL SAID TO BE IN THE OWNERSHIP OF ROADS AND TRAFFIC AUTHORITY OF NEW SOUTH WALES, AFFECTED BY PLAN OF ACQUISITION LOT 130 in DP 1180963
- LOT 3 in DP 260588 PROPERTY: 4 CARRINGTON RD, CASTLE HILL SAID TO BE IN THE OWNERSHIP OF FADY WARDINI PTY LIMITED, AFFECTED BY PLAN OF ACQUISITION LOT 130 in DP 1180963
- LOT 401 in DP 825089 PROPERTY: 6A CARRINGTON RD, CASTLE HILL SAID TO BE IN THE OWNERSHIP OF CORAL ANN COX, AFFECTED BY PLAN OF ACQUISITION LOT 130 in DP 1180963
- LOT 402 in DP 825089 PROPERTY: 6B CARRINGTON RD, CASTLE HILL SAID TO BE IN THE OWNERSHIP OF MELODY JEANETTE DE PAOLI, AFFECTED BY PLAN OF ACQUISITION LOT 130 in DP 1180963
- LOT 5 in DP 260588 PROPERTY: 8 CARRINGTON RD, CASTLE HILL SAID TO BE IN THE OWNERSHIP OF 8 CARRINGTON ROAD PTY LTD, AFFECTED BY PLAN OF ACQUISITION LOT 130 in DP 1180963
- LOT 1 in DP 657013 PROPERTY: 21 VICTORIA AVE, CASTLE HILL SAID TO BE IN THE OWNERSHIP OF CAVASIGN PTY LTD, AFFECTED BY PLAN OF ACQUISITION LOT 150 in DP 1180975
- LOT 12 in DP 711909 PROPERTY: 15 CARRINGTON RD, CASTLE HILL SAID TO BE IN THE OWNERSHIP OF JEAT PTY. LIMITED, AFFECTED BY PLAN OF ACQUISITION LOT 150 in DP 1180975
- SP21054 PROPERTY: 13 CARRINGTON RD, CASTLE HILL SAID TO BE IN THE OWNERSHIP OF THE OWNERS OF STRATA SCHEME SP21054
  - L J HOOKER, AFFECTED BY PLAN OF ACQUISITION LOT 150 in DP 1180975
- LOT 202 in DP 1120587 PROPERTY: 12 VICTORIA AVE, CASTLE HILL SAID TO BE IN THE OWNERSHIP OF MARK FITZGERALD HOLDINGS PTY LIMITED, AFFECTED BY PLAN OF ACQUISITION LOT 150 in DP 1180975
- LOT 1 in DP 625453 PROPERTY: 14-18 HUDSON AVE, CASTLE HILL SAID TO BE IN THE OWNERSHIP OF SMC PNEUMATICS (AUSTRALIA) PTY LIMITED, AFFECTED BY PLAN OF ACQUISITION LOT 150 in DP 1180975
- SP61087 PROPERTY: 3 SALISBURY RD, CASTLE HILL SAID TO BE IN THE OWNERSHIP OF THE OWNERS OF STRATA SCHEME SP61087
  - C/- BEAUMONT STRATA MANAGEMENT PTY LTD, AFFECTED BY PLAN OF ACQUISITION LOT 150 in DP 1180975
- LOT 102 in DP 736768 PROPERTY: 1 SALISBURY RD, CASTLE HILL SAID TO BE IN THE OWNERSHIP OF THE HILLS LODGE PTY. LIMITED, AFFECTED BY PLAN OF ACQUISITION LOT 150 in DP 1180975
- LOT 1016 in DP 1063033 PROPERTY: 3 COLUMBIA CT, BAULKHAM HILLS SAID TO BE IN THE OWNERSHIP OF THE HILLS SHIRE COUNCIL, AFFECTED BY PLAN OF ACQUISITION LOT 161 in DP 1180965
- LOT 1015 in DP 1063033 PROPERTY: 5 COLUMBIA CT, BAULKHAM HILLS SAID TO BE IN THE OWNERSHIP OF INTEGRAL ENERGY AUSTRALIA, AFFECTED BY PLAN OF ACQUISITION LOT 161 in DP 1180965
- LOT 200 in DP 877496 PROPERTY: 9 COLUMBIA WAY, BAULKHAM HILLS SAID TO BE IN THE OWNERSHIP OF GTL PROPERTIES PTY. LIMITED, AFFECTED BY PLAN OF ACQUISITION LOT 161 in DP 1180965
- SP79869 PROPERTY: 4 COLUMBIA CT, BAULKHAM HILLS SAID TO BE IN THE OWNERSHIP OF THE OWNERS OF STRATA SCHEME SP79869

C/- BEAUMONT STRATA MANAGEMENT PTY LTD, AFFECTED BY PLAN OF ACQUISITION LOT 162 in DP 1180965

- LOT 1 in DP 270512 PROPERTY:, SAID TO BE IN THE OWNERSHIP OF NEXUS NORWEST, AFFECTED BY PLAN OF ACQUISITION LOT 162 in DP 1180965
- LOT 2 in DP 270512 PROPERTY: NORWEST BVD, BAULKHAM HILLS SAID TO BE IN THE OWNERSHIP OF FOOTBALL NSW LIMITED, AFFECTED BY PLAN OF ACQUISITION LOT 162/DP1180965
- LOT 2021 in DP 864912 PROPERTY: 2021 NORWEST BVD, BAULKHAM HILLS SAID TO BE IN THE OWNERSHIP OF OPTUS NETWORKS PTY LIMITED, AFFECTED BY PLAN OF ACQUISITION LOT 163 in DP 1180965
- LOT 1 in DP 270175 PROPERTY:, SAID TO BE IN THE OWNERSHIP OF COMMUNITY ASSOCIATION DP270175

C/- BEAUMONT STRATA MANAGEMENT PTY LTD, AFFECTED BY PLAN OF ACQUISITION LOT 164 in DP 1180965

LOT 7 in DP 270175 – PROPERTY: NORWEST BVD, BAULKHAM HILLS SAID TO BE IN THE OWNERSHIP OF PARKVIEW PROPERTIES (NSW) PTY LIMITED, AFFECTED BY PLAN OF ACQUISITION LOT 164 in DP 1180965

- LOT 2021 in DP 831173 PROPERTY: NORWEST BVD, BAULKHAM HILLS SAID TO BE IN THE OWNERSHIP OF PERPETUAL TRUSTEE COMPANY LIMITED, AFFECTED BY PLAN OF ACQUISITION LOT 163 in DP 1180965
- LOT 1 in DP 270163 PROPERTY: 11-13, 15, 17, 19, 21, 23 BROOKHOLLOW AVE, BAULKHAM HILLS SAID TO BE IN THE OWNERSHIP OF COMMUNITY ASSOCIATION DP270163 C/- BEAUMONT STRATA MANAGEMENT PTY LTD, AFFECTED BY PLAN OF ACQUISITION LOT 165 in DP 1180965
- LOT 1 in DP 270106 PROPERTY: 34, 36, 38, 40, 46 BROOKHOLLOW AVE, BAULKHAM HILLS SAID TO BE IN THE OWNERSHIP OF COMMUNITY ASSOCIATION DP270106, AFFECTED BY PLAN OF ACQUISITION LOT 185 in DP 1180966
- SP56844 PROPERTY: 40 BROOKHOLLOW AVE, BAULKHAM HILLS SAID TO BE IN THE OWNERSHIP OF THE OWNERS OF STRATA SCHEME SP56844
  - C/- BEAUMONT STRATA MANAGEMENT PTY LTD, AFFECTED BY PLAN OF ACQUISITION LOT 185 in DP 1180966
- LOT 7 in DP 270106 PROPERTY: 46 BROOKHOLLOW AVE, BAULKHAM HILLS SAID TO BE IN THE OWNERSHIP OF I.C.FRITH PTY LIMITED, AFFECTED BY PLAN OF ACQUISITION LOT 185 in DP 1180966
- LOT 40 in DP 1003897 PROPERTY: 38A RIDGEHAVEN PL, BAULKHAM HILLS SAID TO BE IN THE OWNERSHIP OF WING KUI CHEUNG, MEI MEI TSE, AFFECTED BY PLAN OF ACQUISITION LOT 181 in DP 1180966
- LOT 39 in DP 1003897 PROPERTY: 38 RIDGEHAVEN PL, BAULKHAM HILLS SAID TO BE IN THE OWNERSHIP OF JANE MARY PURCHAS, AFFECTED BY PLAN OF ACQUISITION LOT 181 in DP 1180966
- LOT 38 in DP 1003897 PROPERTY: 36 RIDGEHAVEN PL, BAULKHAM HILLS SAID TO BE IN THE OWNERSHIP OF JOANNE PORTIA MAULANA, AFFECTED BY PLAN OF ACQUISITION LOT 181 in DP 1180966
- LOT 37 in DP 1003897 PROPERTY: 34 RIDGEHAVEN PL, BAULKHAM HILLS SAID TO BE IN THE OWNERSHIP OF ANDREW JOHN KEEGAN, ROBYN GAI KEEGAN, AFFECTED BY PLAN OF ACQUISITION LOT 181 in DP 1180966
- LOT 1 in DP 270066 PROPERTY:, SAID TO BE IN THE OWNERSHIP OF COMMUNITY ASSOCIATION DP270066, AFFECTED BY PLAN OF ACQUISITION LOT 184 in DP 1180966
- LOT 27 in DP 270066 PROPERTY: 7 PLOVER GLEN, BELLA VISTA SAID TO BE IN THE OWNERSHIP OF GRAHAM ARMITAGE GEORGE, BARBARA ANNE GEORGE, AFFECTED BY PLAN OF ACQUISITION LOT 184 in DP 1180966
- LOT 28 in DP 270066 PROPERTY: 9 PLOVER GLEN, BELLA VISTA SAID TO BE IN THE OWNERSHIP OF JOSEPH MICHAEL DWYER, PENTIDA SAINGTHONG, AFFECTED BY PLAN OF ACQUISITION LOT 184 in DP 1180966
- LOT 29 in DP 270066 PROPERTY: 4 PLOVER GLEN, BELLA VISTA SAID TO BE IN THE OWNERSHIP OF ORSON JACK BAKER, ERI BAKER, AFFECTED BY PLAN OF ACQUISITION LOT 184 in DP 1180966
- LOT 34 in DP 270066 PROPERTY: 19 GOLDFINCH CRES, BELLA VISTA SAID TO BE IN THE OWNERSHIP OF ANDREW JOHN DIXON HILL, AFFECTED BY PLAN OF ACQUISITION LOT 184 in DP 1180966
- LOT 35 in DP 270066 PROPERTY: 21 GOLDFINCH CRES, BELLA VISTA SAID TO BE IN THE OWNERSHIP OF HARISH PARMAR, JAYSHREE PARMAR, AFFECTED BY PLAN OF ACQUISITION LOT 184 in DP 1180966
- LOT 36 in DP 270066 PROPERTY: 23 GOLDFINCH CRES, BELLA VISTA SAID TO BE IN THE OWNERSHIP OF OLIVIA ASSUNTA FABBRO, AFFECTED BY PLAN OF ACQUISITION LOT 184 in DP 1180966
- LOT 37 in DP 270066 PROPERTY: 25 GOLDFINCH CRES, BELLA VISTA SAID TO BE IN THE OWNERSHIP OF ANNE MICHELLE CALLAGHAN, AFFECTED BY PLAN OF ACQUISITION LOT 184 in DP 1180966
- LOT 38 in DP 270066 PROPERTY: 27 GOLDFINCH CRES, BELLA VISTA SAID TO BE IN THE OWNERSHIP OF KUN YANG, YING FU, AFFECTED BY PLAN OF ACQUISITION LOT 184 in DP 1180966
- LOT 39 in DP 270066 PROPERTY: 29 GOLDFINCH CRES, BELLA VISTA SAID TO BE IN THE OWNERSHIP OF AMBER KRISTIE GOODWIN, AFFECTED BY PLAN OF ACQUISITION LOT 184 in DP 1180966

- LOT 47 in DP 270066 PROPERTY: 31 GOLDFINCH CRES, BELLA VISTA SAID TO BE IN THE OWNERSHIP OF YANNIE YIM NI YEUNG, KWOK MAN YEUNG, SAU YING TSANG, AFFECTED BY PLAN OF ACQUISITION LOT 184 in DP 1180966
- LOT 48 in DP 270066 PROPERTY: 33 GOLDFINCH CRES, BELLA VISTA SAID TO BE IN THE OWNERSHIP OF PHILLIP MALCOLM HUNT, AFFECTED BY PLAN OF ACQUISITION LOT 184 in DP 1180966
- LOT 82 in DP 270066 PROPERTY: 1 SKYLARK CCT, BELLA VISTA SAID TO BE IN THE OWNERSHIP OF BENJAMIN FRANCIS JOHN WEST, KATHERINE LOUISE GILL, AFFECTED BY PLAN OF ACQUISITION LOT 184 in DP 1180966
- LOT 83 in DP 270066 PROPERTY: 3 SKYLARK CCT, BELLA VISTA SAID TO BE IN THE OWNERSHIP OF JOHN KEITH HENDERSON, KERRIE MAREE HENDERSON, AFFECTED BY PLAN OF ACQUISITION LOT 184 in DP 1180966
- LOT 84 in DP 270066 PROPERTY: 5 SKYLARK CCT, BELLA VISTA SAID TO BE IN THE OWNERSHIP OF COLIN DANE CLAY, FREDERICA JEAN CLAY, AFFECTED BY PLAN OF ACQUISITION LOT 184 in DP 1180966
- LOT 85 in DP 270066 PROPERTY: 7 SKYLARK CCT, BELLA VISTA SAID TO BE IN THE OWNERSHIP OF OLIVER HINZ, AFFECTED BY PLAN OF ACQUISITION LOT 184 in DP 1180966
- LOT 86 in DP 270066 PROPERTY: 9 SKYLARK CCT, BELLA VISTA SAID TO BE IN THE OWNERSHIP OF SWEE GEOK TAN, AFFECTED BY PLAN OF ACQUISITION LOT 184 in DP 1180966
- LOT 87 in DP 270066 PROPERTY: 11 SKYLARK CCT, BELLA VISTA SAID TO BE IN THE OWNERSHIP OF THANH HUA, LINDA LAM, AFFECTED BY PLAN OF ACQUISITION LOT 184 in DP 1180966
- LOT 44 in DP 270240 PROPERTY: 60 LINDEN WAY, BELLA VISTA SAID TO BE IN THE OWNERSHIP OF LEON MOSES ABRAHAM RAAFF, GERTRUDE MARIA RAAFF, AFFECTED BY PLAN OF ACQUISITION LOT 183 in DP 1180966
- LOT 43 in DP 270240 PROPERTY: 58 LINDEN WAY, BELLA VISTA SAID TO BE IN THE OWNERSHIP OF PUTHMANATHAN REDDY, DHANALUTCHMEE REDDY, AFFECTED BY PLAN OF ACQUISITION LOT 183 in DP 1180966
- LOT 42 in DP 270240 PROPERTY: 56 LINDEN WAY, BELLA VISTA SAID TO BE IN THE OWNERSHIP OF ROGER KENNETH CHAN, AFFECTED BY PLAN OF ACQUISITION LOT 183 in DP 1180966
- LOT 41 in DP 270240 PROPERTY: 54 LINDEN WAY, BELLA VISTA SAID TO BE IN THE OWNERSHIP OF SIMON MARK ROBERTS, AFFECTED BY PLAN OF ACQUISITION LOT 183 in DP 1180966
- LOT 40 in DP 270240 PROPERTY: 52 LINDEN WAY, BELLA VISTA SAID TO BE IN THE OWNERSHIP OF ROBYN CAROLE FULLER, KIM MAREE NELSON, RODNEY JOHN NELSON, AFFECTED BY PLAN OF ACQUISITION LOT 183 in DP 1180966
- LOT 39 in DP 270240 PROPERTY: 50 LINDEN WAY, BELLA VISTA SAID TO BE IN THE OWNERSHIP OF SANDEEP GROVER, AFFECTED BY PLAN OF ACQUISITION LOT 183 in DP 1180966
- LOT 38 in DP 270240 PROPERTY: 48 LINDEN WAY, BELLA VISTA SAID TO BE IN THE OWNERSHIP OF GLORIA FAY PHAIR, AFFECTED BY PLAN OF ACQUISITION LOT 183 in DP 1180966
- LOT 37 in DP 270240 PROPERTY: 46 LINDEN WAY, BELLA VISTA SAID TO BE IN THE OWNERSHIP OF CHRISTINE MARY BRENNAN, TERENCE GERARD PANKHURST, MAUREEN PANKHURST, AFFECTED BY PLAN OF ACQUISITION LOT 183 in DP 1180966
- LOT 36 in DP 270240 PROPERTY: 44 LINDEN WAY, BELLA VISTA SAID TO BE IN THE OWNERSHIP OF LAUREN ANN CRANE, AFFECTED BY PLAN OF ACQUISITION LOT 183 in DP 1180966
- LOT 35 in DP 270240 PROPERTY: 42 LINDEN WAY, BELLA VISTA SAID TO BE IN THE OWNERSHIP OF PETER JAMES BRUNKER, KERRY BRUNKER, MARC BRUNKER, ROCHELLE AMANDA BRUNKER, AFFECTED BY PLAN OF ACQUISITION LOT 183 in DP 1180966
- LOT 34 in DP 270240 PROPERTY: 40 LINDEN WAY, BELLA VISTA SAID TO BE IN THE OWNERSHIP OF JOHN CHRISTOPHER TOWNSEND, JEANETTE THERESE TOWNSEND, AFFECTED BY PLAN OF ACQUISITION LOT 183 in DP 1180966
- LOT 33 in DP 270240 PROPERTY: 38 LINDEN WAY, BELLA VISTA SAID TO BE IN THE OWNERSHIP OF MARK ANTHONY ROSANO, AFFECTED BY PLAN OF ACQUISITION LOT 183 in DP 1180966
- LOT 26 in DP 270240 PROPERTY: 36 LINDEN WAY, BELLA VISTA SAID TO BE IN THE OWNERSHIP OF NICHOLAS JOHN WILLIAMS, AFFECTED BY PLAN OF ACQUISITION LOT 182 in DP 1180966
- LOT 25 in DP 270240 PROPERTY: 34 LINDEN WAY, BELLA VISTA SAID TO BE IN THE OWNERSHIP OF AJAY KUMAR CHAMOLI, LEENA CHAMOLI, AFFECTED BY PLAN OF ACQUISITION LOT 182 in DP 1180966
- LOT 24 in DP 270240 PROPERTY: 32 LINDEN WAY, BELLA VISTA SAID TO BE IN THE OWNERSHIP OF DELLA YEE LEUNG, AFFECTED BY PLAN OF ACQUISITION LOT 182 in DP 1180966

- LOT 23 in DP 270240 PROPERTY: 30 LINDEN WAY, BELLA VISTA SAID TO BE IN THE OWNERSHIP OF SHAHRIAR KASSIRI, AFFECTED BY PLAN OF ACQUISITION LOT 182 in DP 1180966
- LOT 22 in DP 270240 PROPERTY: 28 LINDEN WAY, BELLA VISTA SAID TO BE IN THE OWNERSHIP OF PETER JOHN MAHONY, GAIL LOLA MAHONY, AFFECTED BY PLAN OF ACQUISITION LOT 182 in DP 1180966
- LOT 21 in DP 270240 PROPERTY: 26 LINDEN WAY, BELLA VISTA SAID TO BE IN THE OWNERSHIP OF NABIL DAVID, AFFECTED BY PLAN OF ACQUISITION LOT 182 in DP 1180966
- LOT 20 in DP 270240 PROPERTY: 24 LINDEN WAY, BELLA VISTA SAID TO BE IN THE OWNERSHIP OF MARK WILLIAM PHILLIPS, MARGARET THERESE PHILLIPS, AFFECTED BY PLAN OF ACQUISITION LOT 182 in DP 1180966
- LOT 19 in DP 270240 PROPERTY: 22 LINDEN WAY, BELLA VISTA SAID TO BE IN THE OWNERSHIP OF ALAN GRAYSON PHELPS BULLINGHAM, AFFECTED BY PLAN OF ACQUISITION LOT 182 in DP 1180966
- LOT 18 in DP 270240 PROPERTY: 20 LINDEN WAY, BELLA VISTA SAID TO BE IN THE OWNERSHIP OF ALEX SHING HUANG LAU, RAYMOND CHEUK TENG LAU, AFFECTED BY PLAN OF ACQUISITION LOT 182 in DP 1180966
- LOT 17 in DP 270240 PROPERTY: 18 LINDEN WAY, BELLA VISTA SAID TO BE IN THE OWNERSHIP OF GLEN ALAN PRIESTLEY, NANA CHANG, AFFECTED BY PLAN OF ACQUISITION LOT 182 in DP 1180966
- LOT 1 in DP 270240 PROPERTY:, SAID TO BE IN THE OWNERSHIP OF COMMUNITY ASSOCIATION DP270240, AFFECTED BY PLAN OF ACQUISITION LOT 182 in DP 1180966 & LOT 183 in DP 1180966
- LOT 4 in DP 270163 PROPERTY: 19 BROOKHOLLOW AVE, BAULKHAM HILLS SAID TO BE IN THE OWNERSHIP OF HADN PTY. LIMITED, AFFECTED BY PLAN OF ACQUISITION LOT 165 in DP 1180965
- LOT 10 in DP 270163 PROPERTY: 17 BROOKHOLLOW AVE, BAULKHAM HILLS SAID TO BE IN THE OWNERSHIP OF LAWRENCE JOHN SHEPHERD, KERRY ANNE SHEPHERD, AFFECTED BY PLAN OF ACQUISITION LOT 165 in DP 1180965
- LOT 9 in DP 270163 PROPERTY: 15 BROOKHOLLOW AVE, BAULKHAM HILLS SAID TO BE IN THE OWNERSHIP OF RUDOLF OTT, JOHN ALBERT MOSES, ANGELA CLARE MOSES, AFFECTED BY PLAN OF ACQUISITION LOT 165 in DP 1180965
- SP65212 PROPERTY: 11-13 BROOKHOLLOW AVE, BAULKHAM HILLS SAID TO BE IN THE OWNERSHIP OF THE OWNERS OF STRATA SCHEME SP65212
  - C/- BEAUMONT STRATA MANAGEMENT PTY LTD, AFFECTED BY PLAN OF ACQUISITION LOT 165 in DP 1180965
- SP54644 PROPERTY: 38 BROOKHOLLOW AVE, BAULKHAM HILLS SAID TO BE IN THE OWNERSHIP OF THE OWNERS OF STRATA SCHEME SP54644
  - C/- BEAUMONT STRATA MANAGEMENT PTY LTD, AFFECTED BY PLAN OF ACQUISITION LOT 185 in DP 1180966
- LOT 25 in DP 1046638 PROPERTY: WESTWOOD WAY, BELLA VISTA SAID TO BE IN THE OWNERSHIP OF THE HILLS SHIRE COUNCIL, AFFECTED BY PLAN OF ACQUISITION LOT 181 in DP 1180966
- LOT 20 in DP 1046638 PROPERTY: 3 OBSERVATORY RISE, BELLA VISTA SAID TO BE IN THE OWNERSHIP OF MARCO MUSCARDO, MARLENA MUSCARDO, AFFECTED BY PLAN OF ACQUISITION LOT 181 in DP 1180966
- LOT 19 in DP 1046638 PROPERTY: 5 OBSERVATORY RISE, BELLA VISTA SAID TO BE IN THE OWNERSHIP OF ENID RUTH CHOONG, AFFECTED BY PLAN OF ACQUISITION LOT 181 in DP 1180966
- LOT 18 in DP 1046638 PROPERTY: 7 OBSERVATORY RISE, BELLA VISTA SAID TO BE IN THE OWNERSHIP OF JASIM UDDIN AHMED, KOWSER JAHAN AHMED, AFFECTED BY PLAN OF ACQUISITION LOT 181 in DP 1180966
- LOT 17 in DP 1046638 PROPERTY: 9 OBSERVATORY RISE, BELLA VISTA SAID TO BE IN THE OWNERSHIP OF ROCCO AQUILINA, AGNES AQUILINA, AFFECTED BY PLAN OF ACQUISITION LOT 181 in DP 1180966
- LOT 204 in DP 1020815 PROPERTY: 18 WATERFALL CRES, BELLA VISTA SAID TO BE IN THE OWNERSHIP OF LING ZI CHEN, AFFECTED BY PLAN OF ACQUISITION LOT 191 in DP 1180967
- LOT 203 in DP 1020815 PROPERTY: 20 WATERFALL CRES, BELLA VISTA SAID TO BE IN THE OWNERSHIP OF LUCAS YEE, BETTY YEE, AFFECTED BY PLAN OF ACQUISITION LOT 191 in DP 1180967

- LOT 202 in DP 1020815 PROPERTY: 22 WATERFALL CRES, BELLA VISTA SAID TO BE IN THE OWNERSHIP OF ANDREW JAMES EAGLESTON, MELANIE JANE EAGLESTON, AFFECTED BY PLAN OF ACQUISITION LOT 191 in DP 1180967
- LOT 201 in DP 1020815 PROPERTY: 24 WATERFALL CRES, BELLA VISTA SAID TO BE IN THE OWNERSHIP OF JEROME LEONARD FERNANDEZ, KRISHNA KUMARI FERNANDEZ, AFFECTED BY PLAN OF ACQUISITION LOT 191 in DP 1180967
- LOT 31 in DP 1036558 PROPERTY: NORWEST BVD, BELLA VISTA SAID TO BE IN THE OWNERSHIP OF THE HILLS SHIRE COUNCIL, AFFECTED BY PLAN OF ACQUISITION LOT 191 in DP 1180967
- LOT 1635 in DP 1044497 PROPERTY: 10 CLOVERHILL GR, BELLA VISTA SAID TO BE IN THE OWNERSHIP OF DIANE MARY TAGGART, NORMAN MICHAEL TAGGART, AFFECTED BY PLAN OF ACQUISITION LOT 191 in DP 1180967
- LOT 1636 in DP 1044497 PROPERTY: 12 CLOVERHILL GR, BELLA VISTA SAID TO BE IN THE OWNERSHIP OF XU HONG LIN, JINGHONG LU, AFFECTED BY PLAN OF ACQUISITION LOT 191 in DP 1180967
- LOT 1637 in DP 1044497 PROPERTY: 22-38 NORTHRIDGE AVE, BELLA VISTA SAID TO BE IN THE OWNERSHIP OF NORWEST ASSOCIATION LTD, AFFECTED BY PLAN OF ACQUISITION LOT 191 in DP 1180967
- LOT 8000 in DP 1087092 PROPERTY: 1-11 LEXINGTON DR, BELLA VISTA SAID TO BE IN THE OWNERSHIP OF WOOLWORTHS (PROJECT FINANCE) PTY. LIMITED, AFFECTED BY PLAN OF ACQUISITION LOT 191 in DP 1180967
- LOT 7082 in DP 1037626 PROPERTY: 17-19 LEXINGTON DR, BELLA VISTA SAID TO BE IN THE OWNERSHIP OF B BRAUN AUSTRALIA PTY LIMITED, AFFECTED BY PLAN OF ACQUISITION LOT 191 in DP 1180967
- LOT 7081 in DP 1037626 PROPERTY: 21-23 LEXINGTON DR, BELLA VISTA SAID TO BE IN THE OWNERSHIP OF CAPITAL PROJECTS CORPORATION PTY LIMITED, AFFECTED BY PLAN OF ACQUISITION LOT 191 in DP 1180967
- LOT 7075 in DP 1016973 PROPERTY: 1-3 MERIDIAN PL, BELLA VISTA SAID TO BE IN THE OWNERSHIP OF NORWEST PROPERTY HOLDINGS PTY LTD, AFFECTED BY PLAN OF ACQUISITION LOT 191 in DP 1180967
- LOT 1 in DP 270324 PROPERTY:, SAID TO BE IN THE OWNERSHIP OF COMMUNITY ASSOCIATION DP270324, AFFECTED BY PLAN OF ACQUISITION LOT 192 in DP 1180967
- LOT 11 in DP 270324 PROPERTY: 7 MERIDIAN PL, BELLA VISTA SAID TO BE IN THE OWNERSHIP OF SUZANNE MAREE FITZGERALD, JOHN MARSHALL SIMMONS, AFFECTED BY PLAN OF ACQUISITION LOT 192 in DP 1180967
- SP80821 PROPERTY: 29 LEXINGTON DR, BELLA VISTA SAID TO BE IN THE OWNERSHIP OF THE OWNERS OF STRATA SCHEME SP80821
  - C/- BEAUMONT STRATA MANAGEMENT PTY LTD, AFFECTED BY PLAN OF ACQUISITION LOT 191 in DP 1180967
- SP74252 PROPERTY: 33 LEXINGTON DR, BELLA VISTA SAID TO BE IN THE OWNERSHIP OF THE OWNERS OF STRATA SCHEME SP74252
  - C/- BEAUMONT STRATA MANAGEMENT PTY LTD, AFFECTED BY PLAN OF ACQUISITION LOT 191 in DP 1180967
- SP77109 PROPERTY: 24-32 LEXINGTON DR, BELLA VISTA SAID TO BE IN THE OWNERSHIP OF THE OWNERS OF STRATA SCHEME SP77109

C/- BEAUMONT STRATA MANAGEMENT PTY LTD, AFFECTED BY PLAN OF ACQUISITION LOT 193 in DP 1180967

- LOT 8 in DP 270392 PROPERTY: 24-32 LEXINGTON DR, BELLA VISTA SAID TO BE IN THE OWNERSHIP OF STARWISP PTY LTD, AFFECTED BY PLAN OF ACQUISITION LOT 193 in DP 1180967
- SP81347 PROPERTY: 24-32 LEXINGTON DR, BELLA VISTA SAID TO BE IN THE OWNERSHIP OF THE OWNERS OF STRATA SCHEME SP81347

C/- BEAUMONT STRATA MANAGEMENT PTY LTD, AFFECTED BY PLAN OF ACQUISITION LOT 193 in DP 1180967

SP72801 – PROPERTY: 1 CELEBRATION DR, BELLA VISTA SAID TO BE IN THE OWNERSHIP OF THE OWNERS OF STRATA SCHEME SP72801

C/- BEAUMONT STRATA MANAGEMENT PTY LTD, AFFECTED BY PLAN OF ACQUISITION LOT 193 in DP 1180967

- LOT 1 in DP 270392 PROPERTY:, SAID TO BE IN THE OWNERSHIP OF COMMUNITY ASSOCIATION DP270392
  - C/- BEAUMONT STRATA MANAGEMENT PTY LTD, AFFECTED BY PLAN OF ACQUISITION LOT 193 in DP 1180967

- 6. ALL THOSE PIECES OF LAND SITUATED IN THE LOCAL GOVERNMENT AREA OF THE HILLS SHIRE, PARISH OF FIELD OF MARS, COUNTY OF CUMBERLAND COMPRISING:
  - LOT 1 in DP 507728 PROPERTY: 69B CASTLE HILL RD, WEST PENNANT HILLS SAID TO BE IN THE OWNERSHIP OF FABIAN LUKKEN, CHRISTINE ELIZABETH BROWN, AFFECTED BY PLAN OF ACQUISITION LOT 70 in DP 1180970
  - LOT E in DP 358219 PROPERTY: 71-73 CASTLE HILL RD, WEST PENNANT HILLS SAID TO BE IN THE OWNERSHIP OF ASHISH KUMAR JHA, RUBI JHA, AFFECTED BY PLAN OF ACQUISITION LOT 70 in DP 1180970
  - LOT 3 in DP 135622 PROPERTY: 75 CASTLE HILL RD, WEST PENNANT HILLS SAID TO BE IN THE OWNERSHIP OF GEHAN KALINGA DE SILVA, AFFECTED BY PLAN OF ACQUISITION LOT 70 in DP 1180970
  - LOT 2 in DP 135622 PROPERTY: 79 CASTLE HILL RD, WEST PENNANT HILLS SAID TO BE IN THE OWNERSHIP OF KEVIN STEPHEN LEE, CRISTINA MARIA LEE, AFFECTED BY PLAN OF ACQUISITION LOT 70 in DP 1180970
  - LOT 1 in DP 135622 PROPERTY: 81 CASTLE HILL RD, WEST PENNANT HILLS SAID TO BE IN THE OWNERSHIP OF RICHARD CLARENCE WADE, ISOBEL JOAN WADE, AFFECTED BY PLAN OF ACQUISITION LOT 70 in DP 1180970
  - LOT A in DP 368308 PROPERTY: 83 CASTLE HILL RD, WEST PENNANT HILLS SAID TO BE IN THE OWNERSHIP OF STEVE YANGBIN GUO, YANLING CAO, AFFECTED BY PLAN OF ACQUISITION LOT 70 in DP 1180970
  - LOT 4 in DP 523934 PROPERTY: 85 CASTLE HILL RD, WEST PENNANT HILLS SAID TO BE IN THE OWNERSHIP OF GEORGE PETER HALLAL, YVETTE HALLAL, AFFECTED BY PLAN OF ACQUISITION LOT 70 in DP 1180970
  - LOT 3 in DP 523934 PROPERTY: 85A CASTLE HILL RD, WEST PENNANT HILLS SAID TO BE IN THE OWNERSHIP OF DAVID JOSEPH ANTHONY RODRIGUES, MONICA THERESE RODRIGUES, PHILLIP ANTHONY RODRIGUES, AFFECTED BY PLAN OF ACQUISITION LOT 70 in DP 1180970
  - LOT 8 in DP 135618 PROPERTY: 99 CASTLE HILL RD, WEST PENNANT HILLS SAID TO BE IN THE OWNERSHIP OF CHANRICH PROPERTIES PTY LIMITED, HI-RETURN INVESTMENTS PTY LTD, AFFECTED BY PLAN OF ACQUISITION LOT 70 in DP 1180970
  - LOT 719 in DP 880259 PROPERTY: 101 CASTLE HILL RD, WEST PENNANT HILLS SAID TO BE IN THE OWNERSHIP OF CHANRICH PROPERTIES P/L, HI-RETURN INVESTMENTS P/L, VOTRAINT NO.117 PTY LIMITED, AFFECTED BY PLAN OF ACQUISITION LOT 70 in DP 1180970
  - LOT 717 in DP 880259 PROPERTY: 21 STALEY CT, WEST PENNANT HILLS SAID TO BE IN THE OWNERSHIP OF GARRY CLIFFORD MUNDY, LINDA MUNDY, AFFECTED BY PLAN OF ACQUISITION LOT 70 in DP 1180970
  - LOT 2 in DP 1176245 PROPERTY: 69A CASTLE HILL RD, WEST PENNANT HILLS SAID TO BE IN THE OWNERSHIP OF STUART TIMOTHY HILL, AFFECTED BY PLAN OF ACQUISITION LOT 70 in DP 1180970
  - LOT 1 in DP 1176245 PROPERTY: 69 CASTLE HILL RD, WEST PENNANT HILLS SAID TO BE IN THE OWNERSHIP OF PETER REMAILI, JANET REMAILI, AFFECTED BY PLAN OF ACQUISITION LOT 70 in DP 1180970
- 7. ALL THOSE PIECES OF LAND SITUATED IN THE LOCAL GOVERNMENT AREA OF THE HILLS SHIRE, PARISH OF SOUTH COLAH, COUNTY OF CUMBERLAND COMPRISING:
  - LOT 1 in DP 34887 PROPERTY: 28 CASTLE HILL RD, WEST PENNANT HILLS SAID TO BE IN THE OWNERSHIP OF FULL HOPE (AUST) PTY LIMITED, AFFECTED BY PLAN OF ACQUISITION LOT 61 in DP 1180953
  - LOT 2 in DP 558265 PROPERTY: 556 PENNANT HILLS RD, WEST PENNANT HILLS SAID TO BE IN THE OWNERSHIP OF THE COUNCIL OF THE SHIRE OF HORNSBY, AFFECTED BY PLAN OF ACQUISITION LOT 61 in DP 1180953
  - LOT 1 in DP 124519 PROPERTY: 552-554 PENNANT HILLS RD, WEST PENNANT HILLS SAID TO BE IN THE OWNERSHIP OF LMN FUELS PTY LIMITED, AFFECTED BY PLAN OF ACQUISITION LOT 61 in DP 1180953
  - LOT 2 in DP 594824 PROPERTY: 28 CASTLE HILL RD, WEST PENNANT HILLS SAID TO BE IN THE OWNERSHIP OF FULL HOPE (AUST) PTY LIMITED, AFFECTED BY PLAN OF ACQUISITION LOT 61 in DP 1180953
  - LOT 10 Sect 3 DP1879 PROPERTY: 30 CASTLE HILL RD, WEST PENNANT HILLS SAID TO BE IN THE OWNERSHIP OF MINISTER FOR EDUCATION, AFFECTED BY PLAN OF ACQUISITION LOT 61 in DP 1180953

- LOT 11 Sect 3 DP1879 PROPERTY: 30 CASTLE HILL RD, WEST PENNANT HILLS SAID TO BE IN THE OWNERSHIP OF THE MINISTER FOR EDUCATION, AFFECTED BY PLAN OF ACQUISITION LOT 61 in DP 1180953
- LOT 1 in DP 858789 PROPERTY: 30 CASTLE HILL RD, WEST PENNANT HILLS SAID TO BE IN THE OWNERSHIP OF MINISTER FOR EDUCATION, AFFECTED BY PLAN OF ACQUISITION LOT 61 in DP 1180953
- LOT 3 in DP 227694 PROPERTY: 18 CHURCH ST, WEST PENNANT HILLS SAID TO BE IN THE OWNERSHIP OF SEE HUA PHANG, ENG HONG PHANG, AFFECTED BY PLAN OF ACQUISITION LOT 61 in DP 1180953
- LOT 2 in DP 227694 PROPERTY: 20 CHURCH ST, WEST PENNANT HILLS SAID TO BE IN THE OWNERSHIP OF ABRAHAM SANTOS TINDICK, AFFECTED BY PLAN OF ACQUISITION LOT 61 in DP 1180953
- LOT 3 in DP 508668 PROPERTY: 30A CASTLE HILL RD, WEST PENNANT HILLS SAID TO BE IN THE OWNERSHIP OF NICHOLAS ROBERT MADDEN, FIONA MARGARET MADDEN, AFFECTED BY PLAN OF ACQUISITION LOT 61 in DP 1180953
- LOT 11 in DP 559060 PROPERTY: 32 CASTLE HILL RD, WEST PENNANT HILLS SAID TO BE IN THE OWNERSHIP OF CAROLINE ANNE BEINKE, PHILLIP JAMES ROLAND BEINKE, AFFECTED BY PLAN OF ACQUISITION LOT 61 in DP 1180953
- LOT 10 in DP 559060 PROPERTY: 32A CASTLE HILL RD, WEST PENNANT HILLS SAID TO BE IN THE OWNERSHIP OF HENRY LYNTON JONES, FAY JONES, AFFECTED BY PLAN OF ACQUISITION LOT 61 in DP 1180953
- LOT 4 in DP 227694 PROPERTY: 34 CASTLE HILL RD, WEST PENNANT HILLS SAID TO BE IN THE OWNERSHIP OF ELIZABETH ANN THORBY, AFFECTED BY PLAN OF ACQUISITION LOT 61 in DP 1180953
- LOT 1 in DP 508668 PROPERTY: 36 CASTLE HILL RD, WEST PENNANT HILLS SAID TO BE IN THE OWNERSHIP OF GEORGE ARTHUR STRATFORD, AFFECTED BY PLAN OF ACQUISITION LOT 61 in DP 1180953
- LOT 1 in DP 500355 PROPERTY: 38 CASTLE HILL RD, WEST PENNANT HILLS SAID TO BE IN THE OWNERSHIP OF ADELAIDE VIESER, AFFECTED BY PLAN OF ACQUISITION LOT 61 in DP 1180953
- LOT 5 in DP 30832 PROPERTY: 40 CASTLE HILL RD, WEST PENNANT HILLS SAID TO BE IN THE OWNERSHIP OF SACHIKO MIYAMOTO, KEIICHI MIYAMOTO, JUN MIYAMOTO, KEI MIYAMOTO, AFFECTED BY PLAN OF ACQUISITION LOT 61 in DP 1180953
- LOT 53 in DP 851541 PROPERTY: 42 CASTLE HILL RD, WEST PENNANT HILLS SAID TO BE IN THE OWNERSHIP OF EDUARD DOMINICUS HERLIANTO, LIANA SANTOSA, AFFECTED BY PLAN OF ACQUISITION LOT 61 in DP 1180953
- LOT 10 in DP 807905 PROPERTY: CASTLE HILL RD, WEST PENNANT HILLS SAID TO BE IN THE OWNERSHIP OF THE STATE OF NEW SOUTH WALES, AFFECTED BY PLAN OF ACQUISITION LOT 61 in DP 1180953
- LOT 2 in DP 135416 PROPERTY: 9 CASTLE HILL RD, WEST PENNANT HILLS SAID TO BE IN THE OWNERSHIP OF ALASTAIR MENZIES GRIEVE, BRENDA MARGARET GRIEVE, AFFECTED BY PLAN OF ACQUISITION LOT 61 in DP 1180953
- LOT F in DP 17331 PROPERTY: 13 CASTLE HILL RD, WEST PENNANT HILLS SAID TO BE IN THE OWNERSHIP OF LIAN SEN HUANG, JIAN YING HU, AFFECTED BY PLAN OF ACQUISITION LOT 61 in DP 1180953
- LOT 1 in DP 135325 PROPERTY: 15 CASTLE HILL RD, WEST PENNANT HILLS SAID TO BE IN THE OWNERSHIP OF CGU PTY LIMITED, AFFECTED BY PLAN OF ACQUISITION LOT 61 in DP 1180953
- LOT 1 in DP 135324 PROPERTY: 17 CASTLE HILL RD, WEST PENNANT HILLS SAID TO BE IN THE OWNERSHIP OF PIO BIASUCCI, MARIA BIASUCCI, AFFECTED BY PLAN OF ACQUISITION LOT 61 in DP 1180953
- LOT C in DP 17331 PROPERTY: 19 CASTLE HILL RD, WEST PENNANT HILLS SAID TO BE IN THE OWNERSHIP OF ENRICO LUIGI RICARDO BIASUCCI, AFFECTED BY PLAN OF ACQUISITION LOT 61 in DP 1180953
- LOT 2 in DP 345336 PROPERTY: 21 CASTLE HILL RD, WEST PENNANT HILLS SAID TO BE IN THE OWNERSHIP OF SEBASTIAN COSTA, ROSALBA COSTA, AFFECTED BY PLAN OF ACQUISITION LOT 61 in DP 1180953
- LOT 1 in DP 345336 PROPERTY: 23 CASTLE HILL RD, WEST PENNANT HILLS SAID TO BE IN THE OWNERSHIP OF CAROL ROSE HOOPER, AFFECTED BY PLAN OF ACQUISITION LOT 61 in DP 1180953

- LOT B in DP 340228 PROPERTY: 25 CASTLE HILL RD, WEST PENNANT HILLS SAID TO BE IN THE OWNERSHIP OF PATRICIA ELIZABETH STARLING, AFFECTED BY PLAN OF ACQUISITION LOT 61 in DP 1180953
- LOT Y in DP 394195 PROPERTY: 27 CASTLE HILL RD, WEST PENNANT HILLS SAID TO BE IN THE OWNERSHIP OF MOOREBUX SUPERANNUATION PTY LIMITED, AFFECTED BY PLAN OF ACQUISITION LOT 61 in DP 1180953
- LOT X in DP 394195 PROPERTY: 29 CASTLE HILL RD, WEST PENNANT HILLS SAID TO BE IN THE OWNERSHIP OF MICHAEL WILLIAMSON, MARIANNE REINHILD PLAHN-WILLIAMSON, AFFECTED BY PLAN OF ACQUISITION LOT 61 in DP 1180953
- LOT 22 in DP 1161229 PROPERTY: 11A CASTLE HILL RD, WEST PENNANT HILLS SAID TO BE IN THE OWNERSHIP OF STEVEN WALTER JAMES WILLIAMS, TAMEEKA ANN WILLIAMS, AFFECTED BY PLAN OF ACQUISITION LOT 61 in DP 1180953
- LOT 21 in DP 1161229 PROPERTY: 11 CASTLE HILL RD, WEST PENNANT HILLS SAID TO BE IN THE OWNERSHIP OF AJAY RAJ, AFFECTED BY PLAN OF ACQUISITION LOT 61 in DP 1180953
- LOT 433 in DP 876563 PROPERTY: 31 CASTLE HILL RD, WEST PENNANT HILLS SAID TO BE IN THE OWNERSHIP OF BMY INVESTMENT PTY LIMITED, AFFECTED BY PLAN OF ACQUISITION LOT 61 in DP 1180953
- LOT 432 in DP 876563 PROPERTY: 33 CASTLE HILL RD, WEST PENNANT HILLS SAID TO BE IN THE OWNERSHIP OF KENNETH JOHN DOYLE, AFFECTED BY PLAN OF ACQUISITION LOT 61 in DP 1180953
- 8. The Land listed in the Table at List Item 1 above, is to be excluded from any road or reserve, including the roads and reserves listed in the table below:

Road or Reserve	Fee Simple	Control
Beecroft Road	CROWN RD & 1/1044145 stratum	Roads and Maritime Services
Beecroft Road	CROWN RD & 1/1043818 stratum	Roads and Maritime Services
Beecroft Road	1/1043818 & 2/1043818 stratims	Roads and Maritime Services
Beecroft Road	RD GG 23/08/1940 Fol.3551	Roads and Maritime Services
Beecroft Road	Crown Road	Roads and Maritime Services
Beecroft Road	CROWN RD & GG 23/08/1940 Fol. 3551 & GG 5/11/1913 Fol. 6711	Roads and Maritime Services
Cambridge	Crown Road – Lot 1 DP 1044145 stratum	Hornsby Shire Council
Cambridge	Crown Road Lot 1 DP 1043818 stratum	Hornsby Shire Council
Cambridge	Crown Road	Hornsby Shire Council
Edensor Street	CT1136-137	Hornsby Shire Council
Ray Road	O.S. Road Pt Por 16 granted to William Kent Jr 17/04/1805 Fol.4607	Hornsby Shire Council
Fernhill Avenue	CT 3221-240	Hornsby Shire Council
Ray Road	O.S. Road Pt Por 16 granted to William Kent Jr 17/04/1805 Fol.4607	Hornsby Shire Council
Dunmore Road	CT 2875-206	Hornsby Shire Council
Romford Road	CT 2875-206	Hornsby Shire Council
Barombah Road	CT 2875-206	Hornsby Shire Council
M2 Motorway	A/C 20006-10 lots 174, 175 5/871807 5,6,15,16/854214 13/842090	Roads and Maritime Services
Castle Howard Road	CROWN ROAD	Hornsby Shire Council
Murray Road	CROWN ROAD	Hornsby Shire Council
Austral Avenue	CROWN ROAD	Hornsby Shire Council
Kenwick Lane	CROWN ROAD	Hornsby Shire Council

Road or Reserve	Fee Simple	Control
Fiona Road	CROWN ROAD	Hornsby Shire Council
Hull Road	CROWN Splay CT 3862-53	Hornsby Shire Council
Copeland Road	CROWN ROAD	Hornsby Shire Council
Rorke Street	CT 1098-130	Hornsby Shire Council
Hannah Street	CT 1040-94	Hornsby Shire Council
Chapman Avenue	CT 1040-94	Hornsby Shire Council
Cardinal Avenue	CT 1040-94	Hornsby Shire Council
Grace Avenue	CT 6482-42	Hornsby Shire Council
Pennant Hills Road	10/248021	Roads and Maritime Services
Pennant Hills Road	11/248021	Roads and Maritime Services
Pennant Hills Road	61/248021	Roads and Maritime Services
Pennant Hills Road	62/248021	Roads and Maritime Services
Pennant Hills Road	Res C/F 15/22256	Roads and Maritime Services
Pennant Hills Road	362/827001	Roads and Maritime Services
Pennant Hills Road	CT 5069 Fol.220 N/R F1932	Roads and Maritime Services
Church Street	CT 1040-94	Hornsby Shire Council
Church Street	Pt CT 4373-246 RD.C80289	Hornsby Shire Council
Castle Hill Road	15/807905; GG 4/07/2008 Fol.6623	Roads and Maritime Services
Castle Hill Road	CROWN ROAD G.G 8/11/1861 Fol.2387-8	Roads and Maritime Services
Castle Hill Road	Pt CT 5230-120; GG 4/07/2008 Fol.66623	Roads and Maritime Services
Castle Hill Road	Pt CT 6215-7: GG 4/7/2008 Fol.6623	Roads and Maritime Services
Castle Hill Road	Pt CT 8436-128: GG 4/7/2008 Fol.6623	Roads and Maritime Services
Victoria Road	Pt CT 5762-132	Hornsby Shire Council
Victoria Road	Pt CT 1040-94	Hornsby Shire Council
Edward Bennett Drive	Pt CT 11232-231	Hornsby Shire Council
Castle Hill Road	Pt CT 4687-171; GG 9/07/1937 Fol.2557	Roads and Maritime Services
Castle Hill Road	Pt CT 4852-110	Roads and Maritime Services
Castle Hill Road	O.S Land Resumption Dedication GG 9/06/1944 Fol.1006	Roads and Maritime Services
Castle Hill Road	O.S Land Resumption Dedication GG 9/06/1944 Fol.1006	Roads and Maritime Services
Franklin Road	Pt CT 540-178	Hornsby Shire Council
Franklin Road	Pt CT 4947-63	Hornsby Shire Council
Robert Road	Pt CT 540-178	Hornsby Shire Council
Robert Road	Pt CT 634-215	Hornsby Shire Council
Castle Hill Road	Pt CT 6237-104	Roads and Maritime Services
Castle Hill Road	860/842324 GG 4/7/08 Fol.6624	Roads and Maritime Services
Highs Road	13/877768 GG 4/7/08 Fol.6623	The Hills Shire Council
Castle Hill Road	103/850797 GG 4/7/08 Fol.6624	Roads and Maritime Services

Road or Reserve	Fee Simple	Control
Castle Hill Road	603/851035 GG 4/7/08 Fol.6624	Roads and Maritime Services
Castle Hill Road	17/813901 GG 7/7/08 Fol.6624	Roads and Maritime Services
Castle Hill Road – Highs Road	12/877768 GG 7/7/08 Fol.6624	Roads and Maritime Services
Highs Road	O.S. road – Part Portion 37 granted to Daniel Buckeridge 13/1/1818 & Pt Por 38 granted to Daniel Jedd 13/01/1818	The Hills Shire Council
David Road	Pt CT 540-178	Hornsby Shire Council
David Road	Pt 100/834-080	Hornsby Shire Council
David Road	Pt CT 772-57	Hornsby Shire Council
Castle Hill Road	CROWN ROAD G.G. 8/11/1861 Fol.2387-8	Roads and Maritime Services
Road within	Old System Road. Dedication GG 7-10.1908 Fol.5411	Hornsby Shire Council
Castle Hill Road	CROWN ROAD G.G.8/11/1861 Fol.2387-8	Roads and Maritime Services
Old Northern Road	CROWN ROAD (William IV)	Roads and Maritime Services
Old Northern Road – Castle Hill Road	Pt CT 4937-199,200. GG 4/7/2008 Fol.6624	Roads and Maritime Services
Winchcombe Place	Res CT 10124-21	The Hills Shire Council
Winchcombe Place	Pt CT 6984-209	The Hills Shire Council
Pathway	Pt CT 8408-61 and 62	The Hills Shire Council
McMullen Avenue	CT6439-202 S.587771	The Hills Shire Council
McMullen Avenue	CROWN 10/872327	The Hills Shire Council
Old Northern Road	CROWN ROAD (William IV)	Roads and Maritime Services
Old Castle Hill Road	CROWN ROAD	The Hills Shire Council
Old Castle Hill Road	PT CT 7351-209	The Hills Shire Council
Old Castle Hill Road	Pt CT 6224-141	The Hills Shire Council
Old Castle Hill Road	CROWN dedicated Public Road. G.G 17/11/39 Fol.5412	The Hills Shire Council
Old Castle Hill Road	CROWN dedicated Public Road. G.G. 24/11/1961 Fol.3771 to depth of 50ft	The Hills Shire Council
Castle Place	Pt AC 2112-131	The Hills Shire Council
Castle Place	CT 4156-208 CT 2113-92 CT 5118-194 CT 5109-218 & C/F 2/1031770 STRATUM	The Hills Shire Council
Castle Place	CT 8447.96 CT 12910-1 Stratum N8626	The Hills Shire Council
Castle Street	CT 910-29	The Hills Shire Council
Castle Street	Pt CT 6229-232	The Hills Shire Council
Castle Street	Pt CT 5329-66	The Hills Shire Council
Pennant Street	CT 910-29	The Hills Shire Council
Kentwell Avenue	Pt CT 7345-39	The Hills Shire Council
Showground Road	Crown Road	Roads and Maritime Services
Showground Road	12/221044	Roads and Maritime Services
Showground Road	11/221044	Roads and Maritime Services

Road or Reserve	Fee Simple	Control
Showground Road – Kentwell Avenue	Pt CT 7345-39	Roads and Maritime Services
Showground Road	11/1149255	Roads and Maritime Services
Showground Road	Pt CT 7381-57	Roads and Maritime Services
Showground Road	Pt CT 7334-188	Roads and Maritime Services
Showground Road	Pt CT 7188-83	Roads and Maritime Services
Showground Road	A/26438	Roads and Maritime Services
Showground Road	Pt CT 7345-39	Roads and Maritime Services
Showground Road	Res C/FX/400444	Roads and Maritime Services
Showground Road	Pt CT 2931-243	Roads and Maritime Services
Showground Road	Pt CT 7345-39	Roads and Maritime Services
Showground Road	Pt CT 1932-118	Roads and Maritime Services
Showground Road	Pt CT 5899-75	Roads and Maritime Services
Showground Road	Res CT 12494-22	Roads and Maritime Services
Showground Road	Pt CT 5759-57	Roads and Maritime Services
Showground Road	Res C/FB/398370	Roads and Maritime Services
Showground Road	Pt CT 7562-34	Roads and Maritime Services
Showground Road	2/1149253 Not Dedicated	Roads and Maritime Services
Showground Road	Pt C/F 12/26241 N/R P677781	Roads and Maritime Services
Showground Road	21/1149252 Not Dedicated	Roads and Maritime Services
Showground Road	Pt C/F 10/26241	Roads and Maritime Services
Showground Road	Pt C/F 9/26241	Roads and Maritime Services
Showground Road	Pt CT 13683-174 X673100	Roads and Maritime Services
Showground Road	Pt C/F 3/309510 R960933	Roads and Maritime Services
Showground Road	Pt CT 7514-40	Roads and Maritime Services
Showground Road	Pt CT 11729-12, Pt CT 9630-245-7, P 318023	Roads and Maritime Services
Showground Road	Pt CT 6910-140 & Pt CT 6140-6	Roads and Maritime Services
Showground Road	X/406454 Not Dedicated	Roads and Maritime Services
Showground Road	Pt CT 10937-43	Roads and Maritime Services
Showground Road	Pt CT 5475-89 N352885	Roads and Maritime Services
Showground Road	Pt CT 7597-115	Roads and Maritime Services
Showground Road	Pt CT 5458-202	Roads and Maritime Services
Showground Road & Rowallen Avenue	Pt CT 11729-12 – P 318023	Roads and Maritime Services
Showground Road	2/309510 Not Dedicated	Roads and Maritime Services
Showground Road	1/309510 Not Dedicated	Roads and Maritime Services
Showground Road	2/27223 Not Dedicated	Roads and Maritime Services
Showground Road	Pt CT A/398370	Roads and Maritime Services
Showground Road	3/392868 Not Dedicated	Roads and Maritime Services

Road or Reserve	Fee Simple	Control
Showground Road	44/221043	Roads and Maritime Services
Showground Road	1/392868 Not Dedicated	Roads and Maritime Services
Showground Road	Pt CT 7985-97	Roads and Maritime Services
Showground Road	C/F 34/221043	Roads and Maritime Services
Showground Road	Pt CT 7154-108 & R168654	Roads and Maritime Services
Pathway	Pt CT 12410-112	The Hills Shire Council
Showground Road	Pt CT 4557-141 R168654	Roads and Maritime Services
Britannia Road	Pt CT 12221-102	The Hills Shire Council
Showground Road	Pt CT 12094-198	Roads and Maritime Services
Showground Road	Pt CT 9489-162	Roads and Maritime Services
Showground Road	Pt CT 9489-161	Roads and Maritime Services
Rowallan Ave	Pt CT 910-29	The Hills Shire Council
Rowallan Ave	Pt CT 3870-204	The Hills Shire Council
Carrington Road	CT 1266-64	The Hills Shire Council
Victoria Avenue	CT 1266-64	The Hills Shire Council
Salisbury Road	CT 1266-64	The Hills Shire Council
Hudson Avenue	Res C/F 103/736768	The Hills Shire Council
Hudson Avenue	Pt CT 9124-80 K 736172	The Hills Shire Council
Salisbury Road	CT 1266-64	The Hills Shire Council
Windsor Road	CROWN ROAD (William IV)	Roads and Maritime Services
Windsor Road – Salisbury Road	CT 2562-48 S.232402	Roads and Maritime Services
Windsor Road – Salisbury Road	CT 9124.80	Roads and Maritime Services
Columbia Circuit	Pt CF 102/624844	The Hills Shire Council
Norwest Boulevarde	Pt CF 102/624844	The Hills Shire Council
Norwest Boulevarde	Pt CF 102/624844	The Hills Shire Council
Norwest Boulevarde	Pt CF 5056/854839	The Hills Shire Council
Norwest Boulevarde	Res C/F 3004/1019795	The Hills Shire Council
Pathway	Res C/F 3004/1019795	The Hills Shire Council
Brookhollow Avenue	Pt CF 102/624844	The Hills Shire Council
Reston Grange	Pt CF 102/624844	The Hills Shire Council
Westwood Way	301/881331	The Hills Shire Council
Cloverhill Grove	1035/1043484	The Hills Shire Council
Norwest Boulevarde	2/860175	The Hills Shire Council
Lexington Drive	704/1000143	The Hills Shire Council
Meridian Place	7073/1015434	The Hills Shire Council
Celebration Drive	704/1000143	The Hills Shire Council

9. The Land listed in the Table at List Item 1 above, and the first column of the table below, is to be excluded from any scheme under the Community Land Development Act 1989, including the schemes listed in the second column of the table below. Applications have been made to the Supreme Court of New South Wales to restructure the schemes listed in the second column of the table below as a consequence of the acquisitions, by the Plaint numbers listed in the third column of the table below.

Lot in DP	Excluded Schemes	Plaint Number
LOT 71 in DP 1180970	Neighbourhood Scheme DP286254	2012/391637
LOT 91 in DP 1180950	Neighbourhood Scheme DP285097	2012/391632
LOT 92 in DP 1180950	Community Scheme DP270086	2012/391640
LOT 93 in DP 1180950	Neighbourhood Scheme DP285531 and Community Scheme DP270086	2012/391640
LOT 94 in DP 1180950	Neighbourhood Scheme DP285531 and Community Scheme DP270086	2012/391640
LOT 162 in DP 1180965	Community Scheme DP270512 and Strata Scheme SP79869	2012/391638
LOT 164 in DP 1180965	Community Scheme DP270175	2012/391635
LOT 165 in DP 1180965	Community Scheme DP270163 and Strata Scheme SP65212	2012/391634
LOT 182 in DP 1180966	Community Scheme DP270240	2012/391639
LOT 183 in DP 1180966	Community Scheme DP270240	2012/391639
LOT 184 in DP 1180966	Community Scheme DP270066	2012/391631
LOT 185 in DP 1180966	Community Scheme DP270106, Strata Scheme SP54644 and Strata Scheme SP56844	2012/391633
LOT 192 in DP 1180967	Community Scheme DP270324	2012/391636
LOT 193 in DP 1180967	Community Scheme DP270392, Strata Scheme SP72801, Strata Scheme SP77109 and Strata Scheme SP81347	2012/391641

# **PRACTICE NOTE CIV 1**

#### Local Court of New South Wales

Issued pursuant to section 15 of the Civil Procedure Act 2005 (CPA) and pursuant to section 27 Local Court Act 2007

#### COMMENCED: 23/3/2011 REISSUED: 7/1/2013

## CASE MANAGEMENT OF CIVIL PROCEEDINGS IN THE LOCAL COURT

1	Commencement
2	Application
3	Introduction
PART A	– GENERAL PROVISIONS
4	Directions
5	General adjournments
6	Representation
7	Dismissal
8	Alternative Dispute Resolution
9	Transfer between Small Claims Division and General Division
10	Change of Venue
PART B	– GENERAL DIVISION CASE MANAGEMENT
11	General principle
12	Standard directions
13	First call-over
14	Second call-over/Directions hearing
15	Review
16	Notices of motion
17	Vacating a trial date
18	Appearances by telephone or audio-visual link (AVL) at the trial
PART C	– SMALL CLAIMS DIVISION CASE MANAGEMENT
19	General principles
20	Pre-trial Review
21	Notices of motion
22	Vacating a trial date
23	Trial
24	
	– SUBPOENAS AND APPLICATIONS FOR DISCLOSURE OF DOCUMENTS
25	Issuing subpoenas
26	Seeking leave to issue a subpoena
27 28	Access to Subpoenaed Documents Applications for disclosure of documents
	– EXPERT EVIDENCE
29	Leave to adduce expert evidence
30	General Division – Single expert
31	General Division – Joint experts' report
32	Small Claims Division – Single expert
33	Tendering expert reports at the hearing
	– COSTS
34	Costs at the end of a trial
35	Guideline Amounts
PART G	– MAXIMUM COSTS ORDERS IN THE GENERAL DIVISION
PART H	– PRE-JUDGMENT INTEREST
Anne	exure A – Pre-Trial Review Sheet
Ann	exure B – Small Claims Division Case Management Order
	exure C – General Division Standard Directions
Anno	

# 1 Commencement

1.1 This practice note commences on 7 January 2013.

# 2 Application

2.1 This practice note applies to civil proceedings in the Local Court.

# 3 Introduction

- 3.1 The purpose of this practice note is to update Practice Note Civ 1 dealing with matters relevant to the management of civil proceedings.
- 3.2 The following abbreviations are used in this practice note:
  - o CPA means the Civil Procedure Act 2005
  - o ADR means alternative dispute resolution (including mediation under Part 4 of the CPA and arbitration under Part 5 of the CPA)
  - o LCR means the Local Court Rules 2009
  - o UCPR means the Uniform Civil Procedure Rules 2005
- 3.3 This practice note describes the practice of the Local Court in managing civil proceedings so as to achieve the just, quick and cheap resolution of the real issues in the proceedings: section 56 (1) CPA.
- 3.4 The court's time standards aim to finalise 90% of civil proceedings within 6 months of commencement and 100% within 12 months. Parties must plan to meet these time standards.
- 3.5 The court by this practice note seeks to give effect to the overriding purpose of the CPA and to the finalisation of all civil proceedings within the court's time standards.
- 3.6 A party to civil proceedings is under a duty to assist the court to further the overriding purpose and, to that effect, to participate in the processes of the court and to comply with the directions of the court: section 56 (3) CPA.
- 3.7 This practice note is structured as follows:
  - o Part A General provisions
  - o Part B General Division case management
  - o Part C Small Claims Division case management
  - o Part D Subpoenas and applications for disclosure of documents
  - o Part E Expert evidence
  - o Part F Costs
  - o Part G Maximum costs orders in the General Division
  - o Part H Pre-judgment interest

# PART A – GENERAL PROVISIONS

# 4 Directions

4.1 The Court may give such directions as it thinks fit for the speedy determination of the real issues between the parties to the proceedings.

# 5 General adjournments

5.1 No proceedings are ever stood over generally: see section 66 (1) CPA.

# 6 Representation

- 6.1 Subject to paragraph 6.2, where a party is legally represented, the legal representative (or their agent) must appear on all occasions.
- 6.2 A party or their legal representative may mention the proceedings on behalf of the legal representative for another party except at:
  - o The first call-over in the General Division
  - o When proceedings are listed for hearing
  - o The pre-trial review in the Small Claims Division
  - o Any listing for the return of subpoena.
- 6.2 The legal representative must have sufficient instructions to make and consider offers of settlement and to enable the Court to make all appropriate orders and directions.
- 6.3 If proceedings are adjourned due to a legal representative being insufficiently instructed a costs order may be made against the party.

# 7 Dismissal

- 7.1 If within 9 months after a statement of claim has been filed:
  - (a) A defence or cross claim is not filed, or
  - (b) A default judgment is not entered, or
  - (c) The proceedings are not otherwise disposed of,
  - the proceedings are on the Court's own motion and order dismissed: UCPR 12.9 (2).
- 7.2 The court will not dismiss proceedings under UCPR 12.9 if there are any notices of motion or other applications in the proceedings that have yet to be determined: UCPR 12.9 (4).

# 8 Alternative Dispute Resolution

- 8.1 The court may at any stage refer proceedings to ADR including on the first date the proceedings are listed before the court.
- 8.3 The court may refer proceedings to mediation with or without the consent of the parties.
- 8.4 The court will only refer proceedings to arbitration where there are no complex issues of fact or law and the hearing is estimated to take 3 hours or less.
- 8.5 The court will not refer proceedings in the Small Claims Division or proceedings involving allegations of fraud to arbitration unless special circumstances exist or the parties consent: UCPR 20.8.

## 9 Transfer between Small Claims Division and General Division

9.1 The court may transfer proceedings from the Small Claims Division to the General Division where it considers that the proceedings should be consolidated with other proceedings already commenced in the General Division.

## 10 Change of Venue

- 10.1 An application to change the venue under UCPR Part 8 must be made when the defence is filed, or at such other time as the court allows.
- 10.2 The court will not change the venue to another venue that is less than 100 kilometres from the originating venue unless satisfied that there are exceptional circumstances.
- 10.3 The notice of motion must specify the venue to which the applicant seeks the proceedings to be changed. It must be supported by an affidavit that:
  - o Addresses the matters contained in UCPR r 8.2
  - o Sets out the reasons why the party is seeking to change the venue
  - o If relevant, includes material in support of any assertion of exceptional circumstances.
- 10.4 The registrar will list the proceedings for either a call-over or a pre-trial review within six weeks and will send a copy of the defence, the notice of motion and the affidavit to all other active parties.
- 10.5 If another party objects to the change of venue then the party may, within 14 days of receiving the notice of listing, file and serve an affidavit outlining the reasons why the party says the venue should not be changed.
- 10.6 Unless the court otherwise orders, a notice of motion for change of venue will be determined:
  - o After 14 days from the date that the notice of listing was sent
  - o In the absence of the parties.
- 10.7 Where the court decides to change the venue, the registrar at the originating venue will:
  - o Vacate any listings at the originating venue
  - o Re-list the proceedings at the new venue
  - o Advise the parties of the new listing arrangements.
- 10.8 Where the court decides that the venue not be changed the registrar will:
  - o Advise the parties
  - o Confirm the listing at the originating venue.
- 10.9 Unless the court otherwise orders, the maximum costs order that the court will allow on the notice of motion is \$150 in relation to proceedings in the Small Claims Division and \$300 in relation to proceedings in the General Division.

# PART B - GENERAL DIVISION CASE MANAGEMENT

# 11 General principle

11.1 The court will case manage the proceedings having regard to the objects specified in section 57 (1) CPA.

#### 12 Standard directions

12.1 The proceedings will be listed for a first call-over within six weeks of the date on which the first defence is filed.

# **OFFICIAL NOTICES**

- 12.2 The court will advise the parties of the date of the first call-over and send them a copy of the standard directions (see Annexure A of the practice note).
- 12.3 Unless the court otherwise orders, the parties must comply with the standard directions.

# 13 First call-over

- 13.1 The court will give directions designed to assist in the speedy determination of the real issues between the parties to the proceedings. These may include:
  - o Making orders under CPA Part 6
  - o Allocating a date for return of subpoenas
  - o Referring the proceedings to mediation or arbitration
  - Directing the parties to complete a civil listing advice (see Annexure B of the practice note) that must be filed in court on the next listing date.
- 13.2 The court may set a trial date and a review date.
- 13.3 If the court does not set a trial date and a review date then it will list the proceedings for a second call-over.

## 14 Second call-over/Directions hearing

- 14.1 The second call-over will be held within 28 days of the first call-over.
- 14.2 At the second call-over, the court will:
  - o Fix a trial date and a review date
  - o Give such directions as are necessary to assist in the speedy determination of the real issues between the parties to the proceedings
- 14.3 If the parties are not ready to take a trial date then the proceedings will be set down for a directions hearing before a magistrate.
- 14.4 Unless the court orders otherwise, the directions hearing will be take place within 14 days of the second callover.

## 15 Review

- 15.1 Unless the court otherwise orders, the review will be listed approximately four weeks before the trial date.
- 15.2 Where the parties are legally represented, the legal representative for each party must file in court and serve a completed and signed civil listing advice (Annexure B)
- 15.3 The court will:
  - o Inquire whether the court's directions have been complied with
  - o Inquire whether the proceedings are ready for trial
  - o Satisfy itself as to the accuracy/appropriateness of the time estimates given in the civil listing advice.
- 15.3 If the court's earlier directions have not been complied with then the court may make such orders as it considers appropriate including:
  - o Dismissing the proceedings or a cross claim
  - o Striking out a defence
  - o Making a costs order.
- 15.4 If a party has not served evidence in accordance with the standard directions or other order of the court, then the court may allow further time to serve the evidence on condition that if the evidence is not served within that further time, the party will not be able to rely on the evidence in chief at the hearing without leave of the court.
- 15.5 The court may impose limits on the time to be taken at the trial for:
  - o Opening addresses
  - o Presentation of a party's case including cross-examination
  - o Closing addresses.
- 15.6 A party may not exceed these time limits unless special circumstances exist and the court gives leave to do so.

# 16 Notices of motion

- 16.1 Parties must file any notices of motion as soon as practicable.
- 16.2 A notice of motion will be listed in the general motions list on the first available date and the parties must be ready to deal with the notice of motion on that date.
- 16.3 Parties will not be permitted to cross-examine witnesses at an interlocutory hearing unless they can demonstrate that there are cogent and compelling reasons for doing so having regard to the principles set out in CPA Part 6, Division 1.

## 17 Vacating a trial date

- 17.1 A party who wishes to vacate a trial date must file a notice of motion not less than 21 days prior to the trial date.
- 17.2 A party may apply to vacate a trial date within 21 days of the trial date if unforeseen circumstances arise (e.g. a witness becomes ill). The notice of motion:
  - Must be filed as soon as practicable and not later than the next working day after the party becomes aware of the unforeseen circumstances
  - o May be filed without waiting to obtain the consent of the other party.

#### 18 Appearances by telephone or audio-visual link (AVL) at the trial

- 18.1 Any application for a party or a witness to be given leave to appear by telephone or AVL at the trial must be made at the time the proceedings are listed for hearing.
- 18.2 If leave is granted for a party or a witness to appear by telephone or AVL then the party who sought leave is responsible for:
  - o If relevant, booking the remote AVL facility, paying any costs associated with the use of the AVL and arranging for the attendance of the party or the witness at that facility
  - o If relevant, arranging for the party or the witness to telephone the court at the relevant time during the trial
  - o Providing the party or the witness with a copy of any affidavits or documents to which the party or the witness may be referred while giving his or her evidence.

## PART C – SMALL CLAIMS DIVISION CASE MANAGEMENT

#### **19** General principles

- 19.1 The court will case manage the proceedings having regard to the objects specified in section 57 (1) CPA.
- 19.2 The court will conduct proceedings in the Small Claims Division with as little formality and technicality as the proper consideration of the proceedings permit.

#### 20 Pre-trial Review

- 20.1 The proceedings will be listed for pre-trial review within six weeks of the date on which the first defence is filed.
- 20.2 The court will advise the parties of the date of the pre-trial review.
- 20.3 The objective of the pre-trial review is to provide an opportunity for the court to assist the parties to settle their dispute.
- 20.4 Parties must attend in person or, if legally represented, the legal representative must attend and have authority to settle the dispute.
- 20.5 The court may refer the parties to mediation.
- 20.6 If the proceedings do not settle at the pre-trial review then the parties must:
  - o Identify the issues in dispute and disclose, as far as is known, the witness statements and documents upon which they propose to rely at the hearing
  - o Complete the pre-trial review sheet (Annexure C of the Practice Note) and file it in court at pre-trial review.
- 20.7 Any interlocutory applications (including to issue a subpoena) and any application to orally examine at witness at the trial must be made at the pre-trial review.
- 20.8 When deciding whether to order a witness to attend the trial to be orally examined, the court will consider:
  - o The particular circumstances of the case, including the amount involved
  - o Whether there is a real issue as to credibility
  - Whether there is a significant conflict in the evidence.
- 20.9 The court will generally make the case management order contained in Annexure D of the Practice Note.
- 20.10 If a party does not file and serve documents or witness statements in accordance with the case management order, the party will not be able to rely on those documents or witness statements at the hearing without leave of the court.

#### 21 Notices of motion

21.1 Unless the rules otherwise provide, or leave is granted by the court, interlocutory applications in Small Claims proceedings are to be made orally at the pre-trial review: LCR r 2.10.

#### 22 Vacating a trial date

22.1 A party who wishes to vacate a trial date must file a notice of motion not less than 21 days prior to the trial date.

- 22.2 A party may apply to vacate a trial date within 21 days of the trial date if unforeseen circumstances arise (e.g. a witness becomes ill). A notice of motion:
  - Must be filed as soon as practicable and not later than the next working day after the party becomes aware of the unforeseen circumstances
  - o May be filed without waiting to obtain the consent of the other party.

# 23 Trial

- 23.1 A 'formal trial', that is, the normal adversarial trial where oral evidence is taken on oath, and witnesses are cross-examined is not available in the Small Claims Division.
- 23.2 Subject to any direction of the court, parties do not have the right to call a witness to give evidence, to cross-examine a witness or to give oral evidence at the hearing.
- 23.3 Proceedings will be heard and determined in open court on the basis of the documentary evidence that has been served and filed in accordance with the case management order. If evidence is not served and filed within the time directed then the party will not be able to rely on the evidence without leave of the court.
- 23.4 Where a direction has been made that a witness is to attend for cross-examination, the party relying on the statement of the witness as evidence in chief is responsible for securing the attendance of the witness for cross-examination. The proceedings will be heard and determined on the oral evidence together with the documentary evidence that has been filed and served in accordance with paragraph 23.2.
- 23.5 Parties may attend, make comments, present arguments and make final submissions on the evidence.
- 23.6 The procedure at the trial of the proceedings will be determined by the magistrate or assessor as he or she thinks fit.

## 24 Appearances by telephone or audio-visual link (AVL) at the trial

- 24.1 Any application for a party or a witness to be given leave to appear by telephone or AVL at the trial must be made at the time the proceedings are listed for hearing.
- 24.2 If leave is granted for a party or a witness to appear by telephone or AVL then the party who sought leave is responsible for:
  - o If relevant, booking the remote AVL facility, paying any costs associated with the use of the AVL and arranging for the attendance of the party or the witness at that facility
  - o If relevant, arranging for the party or the witness to telephone the court at the relevant time during the trial
  - Providing the party or the witness with a copy of any affidavits or documents to which the party or the witness may be referred while giving his or her evidence.

# PART D – SUBPOENAS AND APPLICATIONS FOR DISCLOSURE OF DOCUMENTS

#### 25 Issuing subpoenas

25.1 Parties must issue subpoenas as early as possible so that documents can be produced and inspected, and be available for the proper preparation of the case, including engaging any expert witnesses.

#### 26 Seeking leave to issue a subpoena

- 26.1 Litigants in person and parties in Small Claims Division proceedings need the leave of the court to issue a subpoena (UCPR 7.3).
- 26.2 An application for leave to issue a subpoena in the Small Claims Division must be made at the pre-trial review.
- 26.3 A litigant in person may seek leave to issue a subpoena either orally before the court or by lodging the following documents with the registry:
  - o A copy of the subpoena
  - o A letter setting out the reasons why leave is sought to issue the subpoena.
- 26.4 If a person is seeking leave to issue a subpoena to give evidence, the letter must explain why the subpoenaed person's evidence would be relevant. If a person is seeking leave to issue a subpoena to produce, the letter must explain why the documents would be relevant.
- 26.5 The registrar will consider the application in the absence of the public (usually within 24 hours of it being lodged) and advise the applicant of his/her decision.

#### 27 Access to Subpoenaed Documents

- 27.1 The court will make an order about who may access documents that are produced on subpoena.
- 27.2 The issuing party may propose an access order by completing the "Proposed access order" section of the Subpoena to produce with subpoena notice and declaration (form 26A) or the Subpoena to give evidence and produce with subpoena notice and declaration (form 27A).
- 27.3 If the issuing party does not propose an access order then the following default access order will apply: General access to all parties including photocopy access

- 27.4 Wherever possible, a subpoena to produce should seek the production of copies rather than original documents.
- 27.5 The producing party must return a copy of the subpoena with the documents or things that are produced to the court under the subpoena.
- 27.6 Where a large volume of material is produced to the court and inspection cannot conveniently be carried out in the registry, the court may order the parties to:
  - o Arrange a location where the documents can be securely stored and inspected
  - o Organise and pay for the secure transportation of the documents to and from that location
  - o Inspect the documents at that location.
- 27.7 The subpoena can be stood over to another return date if:
  - o Some or all of the documents or things have not been produced by the return date
  - o The producing party and the parties to the proceedings cannot agree as to the terms of an access order
  - o There is a pending application in relation to the subpoena.
- 27.8 The registrar will set a new return date if:
  - o The issuing party and producing party cannot agree on the date.
  - Neither the issuing party nor the producing party appears on the return date, the subpoena has not been complied with or fully complied with and the issuing party applies for a new date in writing within 7 days of the return date.
  - The issuing party must notify all other active parties of the new return date.
- 27.9 When the court no longer requires the subpoenaed material, it will:
  - o Return original material or material that is a mix of original and copied material to the producing party
  - o Securely destroy any copied material.
- 27.10 A party cannot access produced documents until the court has made an order allowing the party to access the documents.
- 27.11 The court will make access orders each day in relation to:
  - o Documents and items that have been produced to the registry before the close of the business day before the return date
  - o Documents and items that are produced in court on the return date where the producing party has no objection to the proposed access order and no other party appears to object to the proposed access order.
- 27.12 Unless the court otherwise orders, an access order will be made in accordance with:
  - o The proposed access order
  - o The default access order if there is no proposed access order.
- 27.13 The access order includes permission to photocopy the documents.
- 27.14 Contested subpoena applications will be listed before the registrar.

#### **28** Applications for disclosure of documents

- 28.1 The Court will not make an order for disclosure of documents (disclosure) [e.g. discovery or where there is an assertion that there has been inadequate compliance with a subpoena or a notice to produce] until the parties have served their evidence, unless there are exceptional circumstances necessitating disclosure.
- 28.2 No order for disclosure will be made unless it is necessary for the resolution of the real issues in dispute in the proceedings.
- 28.3 Unless the court otherwise orders, a notice of motion seeking an order for disclosure must be filed and served no later than 14 days after the evidence has been served.
- 28.4 Any application for an order for disclosure, consensual or otherwise, must be supported by an affidavit setting out:
  - o The reason why disclosure is necessary for the resolution of the real issues in dispute in the proceedings
  - o The classes of documents in respect of which of which disclosure is sought
  - o The likely cost of such disclosure.
- 28.5 The court may impose a limit on the amount of recoverable costs in respect of disclosure.

#### **PART E – EXPERT EVIDENCE**

#### 29 Leave to adduce expert evidence

29.1 No expert evidence can be adduced without leave of the court.

- 29.2 Before the parties seek leave to adduce expert evidence, they must discuss:
  - o The areas in which expert evidence is required
  - Whether they can agree on a single expert in relation to each area of expertise or they wish to retain their own expert.
- 29.3 Parties must advise the court of the result of their discussions when they seek leave to adduce expert evidence.

#### 30 General Division – Single expert

- 30.1 A single expert should be used wherever possible.
- 30.2 If the parties agree on a single expert and the court gives leave to appoint the expert then the parties must promptly engage and brief the single expert.
- 30.3 The single expert must send a copy of his or her report to each party, through their legal representatives.
- 30.4 The parties may ask the single expert to provide a supplementary report taking into account any new or omitted factual material.
- 30.5 Unless the court otherwise orders, a party may put a maximum of 10 written questions to the single expert for the purpose of clarifying matters in the report. The expert must answer the questions within 14 days.
- 30.6 Unless the parties agree or the court otherwise orders, the single expert's fees are to be paid equally by all of the parties

## 31 General Division – Joint experts' report

- 31.1 Where parties cannot agree on a single expert, the court may give leave for each party to call their own expert witness.
- 31.2 The experts are to prepare a joint report outlining the issues in dispute and not in dispute.
- 31.3 Where a joint report is prepared then the parties should expect that the experts will give their evidence concurrently at the hearing unless the court otherwise orders.
- 31.4 Parties must serve experts' reports in accordance with UCPR 31.28.

## 32 Small Claims Division – Single expert

- 32.1 If the court gives leave to adduce expert evidence, then the following directions are taken to have been made unless the court otherwise orders:
  - o Within 14 days of leave being given to adduce expert evidence, the parties must agree on the single expert witness to be retained and obtain that expert's concurrence
  - o If the parties cannot agree on a single expert witness and obtain that expert's concurrence within 14 days, then the parties must immediately notify the court, which will then appoint a single expert.
  - o Within 14 days after the single expert witness has been selected or appointed, the parties must:
  - Agree on how the expert is to be briefed, ensuring that the expert will be briefed with sufficient material to enable him or her to prepare a report.
  - o Brief the expert in the agreed manner.
  - If the parties cannot agree on how the single expert witness is to be briefed, they must immediately notify the court, which will then give directions about how the single expert is to be briefed.
  - o The single expert witness must provide his or her report to the parties within 21 days on which the single expert witness was briefed.
  - o The single expert witness may be requested to provide a supplementary report that takes into account any new or omitted factual material.
  - o Any party may, subject to all just exceptions and section 177 of the Evidence Act 1995:
  - o Tender the single expert witness report/s
  - o Cross-examine the single expert witness.
  - o A single expert witness's fee for preparation of the report and any supplementary report and for attending court (if required to do so) is to be paid by the parties equally, subject to other agreement or direction and subject to any later order concerning the costs of the proceedings
  - o A single expert witness may apply to the court for directions.

# 33 Tendering expert reports at the hearing

33.1 Subject to section 177 of the Evidence Act 1995, any party may:

- Tender an single expert's report, a copy of any questions put to the single expert and the single expert's answers
- o Cross-examine the single expert on the report.
- 33.2 A party who serves an expert's report does not have to tender it at the hearing.

- 33.3 If a party who is served with an expert's report wishes to preserve the option of tendering the expert's report in their case, the party should consider:
  - o "Back serving" the report on the party who commissioned the report
  - o Whether it is necessary to take steps to have that expert witness available for cross-examination at the hearing.

#### PART F – COSTS

#### 34 Costs at the end of a trial

- 34.1 The legal representatives must be prepared to deal with a costs argument at the end of a trial including any application for an award of costs on an indemnity basis.
- 34.2 The court may fix the amount of costs or order that the quantum of costs be as agreed or assessed.
- 34.3 To assist the court to fix the costs, the legal representatives should have available:
  - o A summary of the fair and reasonable costs that will be sought if their client is successful
  - o Evidence of time spent (e.g. copies of time ledger print outs, file notes and memoranda).
- 34.4 The court will not engage in a taxing exercise (i.e. allowing or disallowing individual items on a bill of costs) when fixing an amount of costs. Instead, it will consider whether the time spent on the case was reasonable in all the circumstances.
- 34.5 If parties agree on the quantum of costs after the hearing, they can file consent orders without the need for a further attendance at court.
- 34.6 LCR Part 2 limits the costs that can be awarded at the end of a trial in the Small Claims Division.

#### **35** Guideline Amounts

- 35.1 Schedule 1 of the Legal Profession Regulation 2004 sets the costs that can be awarded for the recovery of certain debts and the enforcement of certain judgments.
- 35.2 The Local Court and the Law Society of NSW have previously developed guidelines for calculating the amount of costs that can be awarded in relatively short and straightforward matters.
- 35.3 The amount of costs that will be awarded in relatively short and straightforward matters will be calculated as follows:
  - Preparation of documents where Schedule 1 of the Legal Profession Regulation 2005 does not apply (e.g. defences, subpoenas) drawing, typing checking, filing and service \$29.00 (per 6 minutes)
  - o Perusals, letters, telephone calls etc \$29.00 (per 6 minutes)
  - o Conferences (client and witnesses) \$29.00 (per 6 minutes)
  - o Attending interlocutory hearings, preparation for trial (including preparing affidavits), attending court (including traveling and waiting time) \$70.00 (per ¼ hour or part thereof)
  - o Disbursements as reasonably incurred
  - o Counsel's fees as reasonably incurred
- 35.4 Where a clerk or paralegal carries out the attendances, costs for that person should be allowed at 40% of the amount for a legal practitioner.
- 35.5 Costs will be increased to reflect future increases in the Consumer Price Index.
- 35.6 This practice note does not affect the court's power award costs on a different basis from the guideline amounts or to make orders for costs on the indemnity basis in appropriate cases.

#### PART G - MAXIMUM COSTS ORDERS IN THE GENERAL DIVISION

- 36.1 This section applies to all proceedings (regardless of when the proceedings commenced) where the amount of the claim is \$20,000 or less and includes proceedings that are transferred from the Small Claims Division to the General Division.
- 36.2 Unless the court otherwise orders, the following orders are taken to have been made when the defence is filed in the proceedings:
  - o If the plaintiff is successful and the claim is for an amount between \$10,000 and \$20,000, then the maximum costs that can be awarded to the plaintiff is 25% of the amount awarded by the court plus any amount that might be allowed in relation to costs incurred up to the filing of the first defence in the proceedings.
  - o If the defendant is successful and the claim is for an amount between \$10,000 and \$20,000, then the maximum costs that can be awarded to the defendant is 25% of the amount claimed by the plaintiff
  - o Where the proceedings were transferred from the Small Claims Division to the General Division, then the maximum costs that can be awarded to the successful party is \$2,500.
- 36.3 A party may file and serve a notice of motion and supporting affidavit seeking to vary the maximum costs order at any time up until two weeks prior to the first review date.

- 36.4 The notice of motion must specify the amount sought as an alternative maximum costs order.
- 36.5 The supporting affidavit must:
  - Explain why it is appropriate to vary the maximum costs order in light of the importance of the subject matter of the proceedings and the complexity of the proceedings
  - o Include an estimate of the costs of the party on an ordinary basis as at the date of the application
  - o Include an estimate of the costs on an ordinary basis that will be incurred between the date of the application and the completion of the trial.
  - o Not annex any bills of costs.
- 36.6 Any other party may file and serve an affidavit in response to the notice of motion. That affidavit may specify an alternative maximum costs order.
- 36.7 If any other party files and serves an affidavit then the notice of motion will be listed before the court.
- 36.8 The court may confirm or vary the amount of the maximum costs order or make such other order as is appropriate.
- 36.9 If a cross-claim has been made in the proceedings then the successful party will be entitled to a costs order as if the cross-claim had been commenced in separate proceedings.
- 36.10 The maximum costs order referred to in paragraph 35.2 does not include the costs of any notice of motion, which will be separately determined by the court at the time of the hearing of the notice of motion.

#### PART H - PRE-JUDGMENT INTEREST

- 37.1 Practitioners and litigants should expect that where, pursuant to section 100 (1) and (2) of the CPA, interest in respect of a pre-judgment period is to be included in a judgment, the court will have regard to the following rates, being rates agreed upon by the Discount and Interest Rate Harmonisation Committee established following a referral by the Council of Chief Justices:
  - (a) In respect of the period from 1 January to 30 June in any year the rate that is 4% above the cash rate last published by the Reserve Bank of Australia before that period commenced, and
  - (b) In respect of the period from 1 July to 31 December in any year the rate that is 4% above the cash rate last published by the Reserve Bank of Australia before that period commenced.

Judge GRAEME HENSON, Chief Magistrate

#### Amendment history

This practice note replaces the former version of Practice Note Civ 1.

Practice Note Civ 1 replaced former Practice Note 1 of 2000, Practice Note 1 of 2001 (insofar as it applies to civil proceedings), Practice Note 1 of 2005, Practice Note 2 of 2005, Practice Note 2 of 2007, Practice Note 3 of 2007, Practice Note 6 of 2007, Practice Note 1 of 2009 and Practice Note 3 of 2010.

Annexure A



Local Court of New South Wales GENERAL DIVISION STANDARD DIRECTIONS

(Pursuant to Practice Note Civ 1)

COURT APPEARANCES

DATE

<u>TIME</u>

**CALL OVER DATE** (Attendance of behalf of all parties is required if a Notice of Listing is received)

(Review and Trial date will be allocated at call-over)

If the parties fail to comply with the court's directions it can be expected that the statement of claim will be dismissed or the defence struck out and orders will be made that the non complying party pays the costs of the other party.

# STANDARD DIRECTIONS

## (applicable only to matters to be heard by the court)

1. The court will allocate a review date at the call-over. Each party or their legal representative must attend the review and file a written summary of the case, including a reference to any relevant case law or statute.

2. Each party must prepare sufficient copies of all of their evidence to enable the court and every party (including that party) to have a copy of the evidence.

3. Each party must serve a copy of **all** of their evidence on **all** other active parties at least **4 weeks** before the review. Unless the court otherwise orders and despite UCPR 35.6, a party must serve copies of any exhibits to affidavits with their evidence.

4. Parties must not file their evidence prior to the hearing unless the court otherwise orders.

5. The parties must discuss whether they agree about any facts and the issues that are in dispute. If the parties agree about any facts and issues in dispute then the plaintiff must file a statement of agreed facts and issues at least 7 days before the hearing. If the parties do not agree about the facts and issues then each party must file a statement of facts and issues at least 7 days before the hearing.

5. Where a party does not serve evidence in accordance with these or any other directions made by the court then the party may not be rely on that evidence at the hearing unless the non-complying party satisfies the court that it is the interests of justice to do so.

6. Failure to comply with the Court's directions may result in the statement of claim or cross claim being dismissed, or the defence being struck out, with costs.

7. Where a legal practitioner is acting as agent for a legal practitioner then he/she must immediately forward a copy of this direction to his/her principal.

# Annexure B

# LOCAL COURT

CIVIL LISTING ADVICE

(IMPORTANT – Where the parties are represented by a barrister or solicitor a completed and signed copy of this document must be given to each party's representative on the review date)

Parties:

Case Number(s):

-V-

**REVIEW DATE:** 

HEARING DATE:

Estimated	Estimated	Estimated	Total Time
Time for	Time for	Time for	Witness
Examination	Examination	Cross	Required:
In Chief:	in Chief	Examination:	
Plaintiff <u>- WITNESSES</u>			
1.			
2.			
3.			
4.			
5.			
6.			
TOTAL:			
Defendant - WITNESSES			
1.			
2.			
3.			
4.			
5.			
6.			
TOTAL:			
ESTIMATE OF LENGTH OF HEARING			
IS AN	Yes/No (pleas	se circle one)	
INTERPRETER			
REQUIRED:			
WHAT LANGUAGE:			
PLAINTIFF'S NAME:			
SOLICITOR/COUNSEL: CONTACT NO:			
SIGNATURE:			
DEFENDANT'S NAME:			
SOLICITOR/COUNSEL: CONTRACT NO:			

5295

Annexure C

# PRE-TRIAL REVIEW SHEET

Plaintiff:

File Number:

Defendant:

PLAINTIFF'S SUMMARY OF CASE:

(This section to be completed by or on behalf of plaintiff)

Documentary evidence intended to be relied upon	at hearing:
Name of Witnesses:	Other Material
1.	1.
2.	2.
3.	3.
4.	4.

Has the plaintiff made offers of settlement, attempted mediation or otherwise attempted to resolve the issues in dispute? Yes/No

DEFENDANT'S SUMMARY OF CASE: (This section to be completed by or on behalf of defendant)

Documentary evidence intended to be relied upon at hearing: Name of Witnesses: Other Material 1. 1. 2.

Ζ.	Ζ.
3.	3.
4.	4.

Issues in dispute:

Motor vehicle claims:

Ownership /Liability /Agency /Quantum /Demurrage /Loss of Use (Circle relevant issues)

Other claims:

Has the defendant made offers of settlement, attempted mediation or otherwise attempted to resolve the issues in dispute? Yes/No

# Annexure D

#### SMALL CLAIMS DIVISION CASE MANAGEMENT ORDER

COURT DETAILS
Court
Division
Registry
Case number
TITLE OF PROCEEDINGS
First plaintiff
Number of plaintiffs
First defendant
Number of defendants
HEARING DETAILS
Date:
Time:
Place:
Last Date for Exchange and Filing of Documentary Evidence:
Case Management Order:

- 1. Unless the court makes an order permitting oral evidence to be given at the hearing, the proceedings will be determined on the basis of the written witness statements and other documentary material that is filed and served no later than the date referred to above (being no later than 14 days before the hearing).
- 2. The court may allow any documents produced under subpoena issued with the leave of the court or produced under a notice to produce to be admitted as evidence.
- 3. If a party fails to file and serve affidavits and other documentary material at least 14 days before the hearing then the court may refuse to allow the party to rely on that evidence at the hearing.
- 4. The hearing will be conducted with as little formality as possible. The rules of evidence do not apply at the hearing.
- 5. Each party will have the opportunity to attend and make comments and present arguments and provide final submissions on the evidence.
- 6. If a party fails to attend the hearing the court may strike out the statement of claim or defence.

Signature (Date)



Independent Pricing and Regulatory Tribunal

# CityRail and Multi Modal tickets from January 2013

**Determination No. 6, 2012** 

© Independent Pricing and Regulatory Tribunal of New South Wales 2012

This work is copyright. The *Copyright Act 1968* permits fair dealing for study, research, news reporting, criticism and review. Selected passages, tables or diagrams may be reproduced for such purposes provided acknowledgement of the source is included.

Det12-06

The Tribunal members for this review are:

Dr Peter J Boxall AO, Chairman

Mr James Cox, Chief Executive Officer and Full Time Member

Mr Simon Draper, Part Time Member

Independent Pricing and Regulatory Tribunal of New South Wales PO Box Q290, QVB Post Office NSW 1230 Level 8, 1 Market Street, Sydney NSW 2000 T (02) 9290 8400 F (02) 9290 2061 www.ipart.nsw.gov.au

ii IPART CityRail and Multi Modal tickets from January 2013

# Contents

Pre	liminary	1	
1	Background – IPART Act	1	
2	Background – Passenger Transport Act	2	
3	Application of this determination	3	
4	Replacement of Determination No. 4, 2008	3	
5	5 Replacement of Determination No. 5, 2008		
6	Compliance with this determination	3	
7	Monitoring	4	
8	Schedules	4	
Sch	nedule 1 Maximum prices	5	
1	Application	5	
2	Ticket Types	5	
3	Maximum prices for Monopoly Train Service Tickets and Multi Modal Tickets	6	
4	RailCorp required to submit pricing proposal	10	
5	IPART assessment of pricing proposal	11	
6	Worked example	11	
Tab	ble 1	13	
Sch	nedule 2 Definitions and interpretation	15	
1	Definitions	15	
2	2 Interpretation		

CityRail and Multi Modal tickets from January 2013 IPART | iii

# Preliminary

# 1 Background – IPART Act

- (a) Section 11 of the *Independent Pricing and Regulatory Tribunal Act 1992* (**IPART Act**) provides IPART with a standing reference to conduct investigations and make reports to the Minister on the determination of the pricing for a government monopoly service supplied by a government agency specified in Schedule 1 of the IPART Act.
- (b) Rail Corporation New South Wales (RailCorp) is listed as a government agency for the purposes of Schedule 1 of the IPART Act. The services of RailCorp declared as government monopoly services under the *Independent Pricing and Regulatory Tribunal (Passenger Transport Services) Order 1998* (Order) are the railway passenger services supplied under the name of "CityRail" by RailCorp excluding the services supplied in accordance with the ticket known as the "SydneyPass" (Monopoly Train Services). Accordingly, IPART may determine the maximum prices for the Monopoly Train Services.

[Note: The Order applies to RailCorp by operation of clause 122, Schedule 7 of the *Transport* Administration Act 1988.]

- (c) State Transit Authority (STA) (but excluding any bus services provided by STA under a service contract to which section 28J of the *Passenger Transport Act 1990* (Passenger Transport Act) applies) is listed as a government agency for the purposes of Schedule 1 of the IPART Act. The services of STA declared as government monopoly services under the Order are the regular passenger services (within the meaning of the Passenger Transport Act) supplied by the STA but excluding the following:
  - services supplied in accordance with the ticket known as the "SydneyPass";
  - (2) the bus service known as the "Airport Express"; and
  - (3) the bus service known as the "Sydney Explorer", the bus service known as the "Bondi and Bay Explorer" and any other similar bus services operating in any other areas,

(STA Monopoly Services).

- (d) The STA Monopoly Services include the ferry services in Newcastle which are provided by the Newcastle Buses and Ferries division of STA (Stockton Ferry Services). Accordingly, IPART may determine the maximum prices for the Stockton Ferry Services.
- (e) In making this determination, IPART has had regard to a broad range of matters, including the matters set out in section 15(1) of the IPART Act.

CityRail and Multi Modal tickets from January 2013 IPART | 1

5301

Preliminary

- (f) In accordance with section 13A of the IPART Act, IPART has fixed a maximum price for the Monopoly Train Services (including those Monopoly Train Services and Stockton Ferry Services provided under Multi Modal Tickets), by fixing the maximum weighted average percentage increase across Fares.
- (g) On 6 April 2010, the Minister made the *Independent Pricing and Regulatory Tribunal (Passenger Transport Services) Amendment Order* 2010 (Amendment Order), which excluded certain services from the scope of the Order for the term of the Amendment Order (Excluded Services). The Excluded Services are the transport passenger services supplied in accordance with:
  - (1) MyTrain 28-day RailPass (including concession);
  - (2) MyTrain 365-day RailPass (including concession);
  - (3) MyTrain Child Off-peak Return; and
  - (4) MyMulti Day Pass.
- (h) The clause of the Amendment Order which sets out the Excluded Services ceases to have effect:
  - (1) 12 months after the commencement of the clause; and
  - (2) on the date on which Schedule 1 of Determination No. 4, 2008 is replaced by a determination of IPART made under Part 3 of the IPART Act,

whichever is later.

[Note: in accordance with clause 4 of the Preliminary section of this determination, this determination replaces Determination no.4, 2008 from the 2013 Commencement Date.]

### 2 Background – Passenger Transport Act

- (a) Under section 16AE(2) of the Passenger Transport Act, IPART is to conduct investigations and make reports to the Minister on the determination of maximum fares for Regular Ferry Services supplied under a Ferry Service Contract (Regulated Ferry Services).
- (b) In making this determination, IPART has had regard to a broad range of matters, including the matters set out in section 16AE(5) of the Passenger Transport Act.
- (c) Under section 28J(2) of the Passenger Transport Act, IPART is to conduct investigations and make reports to the Minister on the determination of maximum fares for Regular Bus Services supplied under a Bus Service Contract (**Regulated Bus Services**).
- (d) In making this determination, IPART has had regard to a broad range of matters, including the matters set out in section 28J(5) of the Passenger Transport Act.
- 2 **IPART** CityRail and Multi Modal tickets from January 2013

Preliminary

### 3 Application of this determination

- (a) This determination sets out the formulae to be applied to determine maximum prices that:
  - (1) RailCorp may charge for services supplied under Monopoly Train Service Tickets; and
  - (2) RailCorp, STA and each Contract Holder may charge for services supplied under Multi Modal Tickets.
- (b) This determination commences on the later of:
  - (1) 6 January 2013; and
  - (2) the date that it is published in the NSW Government Gazette,

(2013 Commencement Date).

(c) This determination applies from the 2013 Commencement Date until this determination is replaced (**Determination Period**).

### 4 Replacement of Determination No. 4, 2008

This determination replaces Determination No. 4, 2008 from the 2013 Commencement Date. The replacement does not affect anything done or omitted to be done, or rights or obligations accrued, under Determination No. 4, 2008 prior to its replacement.

### 5 Replacement of Determination No. 5, 2008

This determination replaces Determination No. 5, 2008 from the 2013 Commencement Date. The replacement does not affect anything done or omitted to be done, or rights or obligations accrued, under Determination No. 5, 2008 prior to its replacement.

### 6 Compliance with this determination

Under section 18(2) of the IPART Act:

- (a) RailCorp may not fix its Fares at a level below the maximum level permitted under clause 3 of schedule 1 of this determination; and
- (b) STA may not fix its Fares for the STA Monopoly Services provided under Multi Modal Tickets at a level below the maximum price fixed in accordance with clause 3 of schedule 1 of this determination,

without the approval of the Treasurer.

CityRail and Multi Modal tickets from January 2013 IPART 3

Preliminary

### 7 Monitoring

IPART may monitor the performance of RailCorp and STA for the purposes of:

- (a) establishing, and reporting annually on, the level of compliance by RailCorp and STA with this determination; and
- (b) preparing an annual review of pricing policies in respect of the government monopoly services the subject of this determination.

### 8 Schedules

- (a) Schedule 1 and the Table in that schedule set out the formulae to be applied to determine maximum prices that:
  - (1) RailCorp may charge for services supplied under Monopoly Train Service Tickets; and
  - (2) RailCorp, STA and each Contract Holder may charge for services supplied under Multi Modal Tickets,

by fixing the maximum weighted average percentage increase across Fares.

(b) Schedule 2 sets out definitions and interpretation provisions used in this determination.

# Schedule 1 Maximum prices

## 1 Application

- (a) This schedule 1 sets out the formulae to be applied to determine the maximum prices that:
  - (1) RailCorp may charge for services supplied under Monopoly Train Service Tickets; and
  - (2) RailCorp, STA and each Contract Holder may charge for services supplied under Multi Modal Tickets,

by fixing the maximum weighted average percentage increase in Fares.

- (b) If:
  - (1) RailCorp introduces any new Ticket Types; or
  - (2) STA or a Contract Holder introduces any new Multi Modal Tickets,

during the Determination Period, this determination will apply to the applicable Fares in accordance with this schedule 1.

- (c) If:
  - (1) RailCorp discontinues any Ticket Type; or
  - (2) STA or a Contract Holder discontinues any Multi Modal Ticket,

during the Determination Period, this determination will apply to remaining Fares in accordance with this schedule 1.

### 2 Ticket Types

- (a) Table 1 of this schedule 1 lists the Ticket Types made available for sale as at the date of this determination.
- (b) RailCorp also offers tickets comprising of travel partly by means of the Monopoly Train Services and partly by other means of transport that are not Monopoly Train Services (including by bus or by ferry) (Link or Intermodal Destination Tickets), that include but are not limited to:
  - (1) Blue Mountains ExplorerLink Tickets;
  - (2) Moore Park Tickets;
  - (3) Bondi Beach Tickets;
  - (4) Tramlink Zone 1 Tickets; and
  - (5) Tramlink Zone 2 Tickets.

Schedule 1 Maximum prices

(c) RailCorp must ensure that the price for the Monopoly Train Service component of Link or Intermodal Destination Tickets does not exceed the maximum price for the equivalent Full Fare for a Single Ticket or Full Fare for a Return Ticket (as the case may be) fixed in accordance with this determination.

### 3 Maximum prices for Monopoly Train Service Tickets and Multi Modal Tickets

RailCorp must ensure that its Fares comply with the formulae set out below.

STA and each Contract Holder must ensure that its Fares for Multi Modal Tickets are equal to the maximum price fixed by RailCorp for the relevant Fare in accordance with this determination.

(a) For the 2013 Period:

$$(1+3.6\%) \times \left(\sum_{i=1}^{n} P_{i2012} \times Q_{i2012}\right) \ge \left(\sum_{i=1}^{n} P_{i2013} \times Q_{i2012}\right)$$

Where:

**n** is the number of Ticket Types.

 $P_{i2012}$  is the Full Fare specified in Table 1 for Ticket Type i.

 $P_{i2013}$  is the Full Fare RailCorp charges for Ticket Type i during the 2013 Period.

**Q**<sub>i2012</sub> is:

- (1) subject to paragraph (2) below:
  - (A) where Ticket Type i is a Monopoly Train Service Ticket, the total number of Ticket Sales for that Ticket Type i during the most recent 12 month period (or for such other period as approved by IPART); and
  - (B) where Ticket Type i is a Multi Modal Ticket, 50% of the total number of Ticket Sales for that Ticket Type i during the most recent 12 month period (or for such other period as approved by IPART); or

6 | IPART CityRail and Multi Modal tickets from January 2013

- (2) if, during the 2013 Period, any of the following events occur:
  - (A) a new Ticket Type is introduced;
  - (B) an existing Ticket Type is discontinued;
  - (C) there is a Fare increase or Fare decrease of a Substitutable Ticket;
  - (D) there is a change in conditions of travel for an existing Ticket Type; or
  - (E) there is not yet 12 months of data on Ticket Sales available for a Ticket Type,

a value approved by IPART for each Ticket Type.

[Note: For the purposes of calculating Q under subparagraph (1) above, Ticket Sales of Link or Intermodal Destination Tickets are to be treated as set out in IPART's compliance spreadsheet (as published on its website and updated from time to time).]

(b) For the 2014 Period:

$$(1+1.3\%) \times (1+\Delta CPI_1) \times \left( \left( \sum_{i=1}^n P_{i2013} \times Q_{i2013} \right) + CF_{2013} \right)$$
$$\geq \left( \sum_{i=1}^n P_{i2014} \times Q_{i2013} \right)$$

Where:

**n** is the number of Ticket Types.

 $P_{i2013}$  is the Full Fare charged for Ticket Type i during the 2013 Period.

 $P_{i2014}$  is the Full Fare RailCorp charges for Ticket Type i during the 2014 Period.

Q<sub>i2013</sub> is:

- (1) subject to paragraph (2) below:
  - (A) where Ticket Type i is a Monopoly Train Service Ticket, the total number of Ticket Sales for that Ticket Type i during the most recent 12 month period (or for such other period as approved by IPART); and
  - (B) where Ticket Type i is a Multi Modal Ticket, 50% of the total number of Ticket Sales for that Ticket Type i during the most recent 12 month period (or for such other period as approved by IPART); or

Schedule 1 Maximum prices

- (2) if, during the 2014 Period, any of the following events occur:
  - (A) a new Ticket Type is introduced;
  - (B) an existing Ticket Type is discontinued;
  - (C) there is a Fare increase or Fare decrease of a Substitutable Ticket;
  - (D) there is a change in conditions of travel for an existing Ticket Type; or
  - (E) there is not yet 12 months of data on Ticket Sales available for a Ticket Type,

a value approved by IPART for each Ticket Type.

[Note: For the purposes of calculating Q under subparagraph (1) above, Ticket Sales of Link or Intermodal Destination Tickets are to be treated as set out in IPART's compliance spreadsheet (as published on its website and updated from time to time).]

 $\Delta$ **CPI**<sub>1</sub> has the meaning given to that term in clause 1.2 of schedule 2 of this determination.

CF<sub>2013</sub> is the 2013 Catch-up Factor which:

(1) is calculated as the Allowed Fare Revenue minus the Proposed Fare Revenue, where:

**Allowed Fare Revenue** is  $(1 + 3.6\%) \times (\sum_{i=1}^{n} P_{i2012} \times Q_{i2012})$ 

**Proposed Fare Revenue** is  $(\sum_{i=1}^{n} P_{i2013} \times Q_{i2012})$ 

**n**,  $P_{i2012}$ , and  $Q_{i2012}$  have the meaning given to those terms in paragraph (a) above; and

- (2) must be equal to or greater than 0.
- (c) For the 2015 Period:

$$(1+1.3\%) \times (1+\Delta CPI_2) \times \left( \left( \sum_{i=1}^n P_{i2014} \times Q_{i2014} \right) + CF_{2014} \right)$$
$$\geq \left( \sum_{i=1}^n P_{i2015} \times Q_{i2014} \right)$$

Where:

**n** is the number of Ticket Types.

 $P_{i2014}$  is the Full Fare charged for Ticket Type i during the 2014 Period.

 $P_{i2015}$  is the Full Fare RailCorp charges for Ticket Type i during the 2015 Period.

8 IPART CityRail and Multi Modal tickets from January 2013

Q<sub>i2014</sub> is:

(1) subject to paragraph (2) below:

- (A) where Ticket Type i is a Monopoly Train Service Ticket, the total number of Ticket Sales for that Ticket Type i during the most recent 12 month period (or for such other period as approved by IPART); and
- (B) where Ticket Type i is a Multi Modal Ticket, 50% of the total number of Ticket Sales for that Ticket Type i during the most recent 12 month period (or for such other period as approved by IPART); or
- (2) if, during the 2015 Period, any of the following events occur:
  - (A) a new Ticket Type is introduced;
  - (B) an existing Ticket Type is discontinued;
  - (C) there is a Fare increase or Fare decrease of a Substitutable Ticket;
  - (D) there is a change in conditions of travel for an existing Ticket Type; or
  - (E) there is not yet 12 months of data on Ticket Sales available for a Ticket Type,

a value approved by IPART for each Ticket Type.

[Note: For the purposes of calculating Q under subparagraph (1) above, Ticket Sales of Link or Intermodal Destination Tickets are to be treated as set out in IPART's compliance spreadsheet (as published on its website and updated from time to time).]

 $\Delta$ **CPI**<sub>2</sub> has the meaning given to that term in clause 1.2 of schedule 2 of this determination.

CF<sub>2014</sub> is the 2014 Catch-up Factor, which:

(1) is calculated as the Allowed Fare Revenue minus the Proposed Fare Revenue, where:

**Allowed Fare Revenue** is  $(1 + 1.3\%) \times (1 + \Delta CPI_1) \times ((\sum_{i=1}^{n} P_{i2013} \times Q_{i2013}) + CF_{2013})$ 

**Proposed Fare Revenue** is  $(\sum_{i=1}^{n} P_{i2014} \times Q_{i2013})$ 

 $\Delta$ **CPI**<sub>1</sub>, **n**, **P**<sub>*i*2013</sub>, **Q**<sub>*i*2013</sub>, and **CF**<sub>2013</sub> have the meaning given to those terms in paragraph (b) above; and

(2) must be equal to or greater than 0.

CityRail and Multi Modal tickets from January 2013 **IPART** 9

Schedule 1 Maximum prices

### 4 RailCorp required to submit pricing proposal

- (a) If RailCorp proposes to, or Transport for NSW requires RailCorp to:
  - (1) increase an existing Fare;
  - (2) change the conditions of travel for an existing Ticket Type;
  - (3) introduce one or more new Ticket Types; or
  - (4) discontinue one or more existing Ticket Types,

(each a **Proposed Fare Change Event**), RailCorp (or Transport for NSW on behalf of RailCorp) must submit to IPART, in accordance with this clause 4, a pricing proposal at least 20 Business Days before the Proposed Fare Change Event takes place (or by such later date as agreed by IPART).

- (b) RailCorp (or Transport for NSW on behalf of RailCorp) is not required to submit a pricing proposal if RailCorp is proposing only to reduce an existing Fare.
- (c) Each pricing proposal submitted by RailCorp (or by Transport for NSW on behalf of RailCorp) must contain the following information:
  - (1) all proposed Fares and Ticket Types;
  - (2) details of the Ticket Sales for the most recent 12 month period (or such other period approved by IPART) for each Ticket Type;
  - (3) the information required in IPART's compliance spreadsheet (as published on its website and updated from time to time);
  - (4) if a new Ticket Type is to be introduced:
    - (A) details of that proposed new Ticket Type and Fare, including:
      - (i) if the Fare is distance-based, zone-based, or time-based;
      - (ii) the number of journeys included (or, if a time-based Fare, the estimated average number of journeys likely to be taken by passengers on that Fare, and the period for which it is valid); and
      - (iii) any other conditions of travel;
    - (B) how the change is expected to impact sales of other Ticket Types; and
    - (C) the expected revenue impact of the change;
  - (5) if a Ticket Type is to be discontinued:
    - (A) details of the Ticket Type to be discontinued;
    - (B) how the change is expected to impact sales of other Ticket Types; and
    - (C) the expected revenue impact of the change; and
  - (6) any other information IPART requires to satisfy itself that RailCorp's proposed fares comply with this determination.
- 10 IPART CityRail and Multi Modal tickets from January 2013

(d) IPART may publish a pricing proposal submitted under this clause 4 on its website.

### 5 **IPART** assessment of pricing proposal

- (a) IPART will notify RailCorp and Transport for NSW if it forms the view that the pricing proposal submitted by RailCorp under clause 4 would, if implemented, result in RailCorp charging passengers Fares that exceed the maximum prices that may be charged under this determination.
- (b) IPART may publish this notice on its website.

### 6 Worked example

Assume for the purposes of this worked example only that:

- ▼ RailCorp has 3 Fares; and
- ▼ the allowed Fare increase between 2012 and 2013 is 3.6%.

(a) Full Fares for 2012 and 2013 are as follow:

Ticket Type	2012 2	
	Full Fare (P <sub>i2012</sub> )	Full Fare (P <sub>i2013</sub> )
MyTrain1 Single	\$4.00	\$4.20
MyTrain 2 Return	\$8.00	\$8.20
MyTrain1 Weekly	\$32.00	\$33.00

(b) number of Ticket Sales are as follows:

Ticket Type	Number of Ticket Sales 1 July 2011 -30 June 2012	
	(Q <sub>i2012</sub> )	
MyTrain1 Single	300	
MyTrain 2 Return	140	
MyTrain1 Weekly	80	

Schedule 1 Maximum prices

To determine whether the Fares for the 2013 Period comply with clause 3(a), schedule 1 of the determination, the following must be calculated:

Ticket Type	Full Fare (P <sub>i2012)</sub>	Number of Ticket Sales (Q <sub>i2012</sub> )	Revenue
	а	b	a * b
MyTrain1 Single	\$4.00	300	\$4*300 = \$1200
MyTrain 2 Return	\$8.00	140	\$8*140 = \$1120
MyTrain1 Weekly	\$32.00	80	\$32*80 = \$2560
Total revenue			\$4880

For a weighted average increase in the 2013 Period of 3.6%, the Allowed Fare Revenue in the 2013 Period will be  $4880 \times (1+3.6\%) = 5056$ .

#### (ii) Proposed Fare Revenue

Ticket Type	Full Fare (P <sub>2013)</sub>	Number of Ticket Sales (Q <sub>i2012</sub> )	Revenue
	а	b	a* b
MyTrain1 Single	\$4.20	300	\$4.20*300 = \$1260
MyTrain 2 Return	\$8.20	140	\$8.20*140 = \$1148
MyTrain1 Weekly	\$33	80	\$33*80 = \$2640
Total revenue			\$5048

The Fares for the 2013 Period comply with clause 3(a), schedule 1 of the determination. The proposed fares for the 2013 Period in the table above would comply with the maximum weighted average fare increase because the Proposed Fare Revenue is less than the Allowed Fare Revenue - \$5048 is less than \$5056.

12 IPART CityRail and Multi Modal tickets from January 2013

# Table 1

Table 1	2012 Full Fares (P <sub>i2012</sub> )
---------	---------------------------------------

Ticket Type	2012 Full Fare (P <sub>i2012</sub> )
MyTrain1 Single	\$3.40
MyTrain2 Single	\$4.20
MyTrain3 Single	\$4.80
MyTrain4 Single	\$6.40
MyTrain5 Single	\$8.20
MyTrain1 Return	\$6.80
MyTrain2 Return	\$8.40
MyTrain3 Return	\$9.60
MyTrain4 Return	\$12.80
MyTrain5 Return	\$16.40
MyTrain1 Off Peak Return	\$4.60
MyTrain2 Off Peak Return	\$5.80
MyTrain3 Off Peak Return	\$6.60
MyTrain4 Off Peak Return	\$8.80
MyTrain5 Off Peak Return	\$11.40
MyTrain1 Weekly	\$26.00
MyTrain2 Weekly	\$33.00
MyTrain3 Weekly	\$39.00
MyTrain4 Weekly	\$50.00
MyTrain5 Weekly	\$59.00
MyTrain1 Fortnightly	\$52.00
MyTrain2 Fortnightly	\$66.00
MyTrain3 Fortnightly	\$78.00
MyTrain4 Fortnightly	\$100.00
MyTrain5 Fortnightly	\$118.00
MyTrain1 Monthly	\$95.00
MyTrain2 Monthly	\$120.00
MyTrain3 Monthly	\$142.00
MyTrain4 Monthly	\$182.00
MyTrain5 Monthly	\$215.00
MyTrain1 Quarterly	\$260.00
MyTrain2 Quarterly	\$330.00
MyTrain3 Quarterly	\$390.00
MyTrain4 Quarterly	\$500.00
MyTrain5 Quarterly	\$590.00
MyTrain1 Yearly	\$1040.00
MyTrain2 Yearly	\$1320.00
MyTrain3 Yearly	\$1560.00

CityRail and Multi Modal tickets from January 2013 IPART 13

Table 1

Ticket Type	2012 Full Fare (P <sub>i2012</sub> )
MyTrain4 Yearly	\$2000.00
MyTrain5 Yearly	\$2360.00
MyMulti Day Pass	\$21.00
MyMulti1 Weekly	\$43.00
MyMulti2 Weekly	\$51.00
MyMulti3 Weekly	\$60.00
MyMulti1 Monthly	\$164.00
MyMulti2 Monthly	\$194.00
MyMulti3 Monthly	\$232.00
MyMulti1 Quarterly	\$452.00
MyMulti2 Quarterly	\$533.00
MyMulti3 Quarterly	\$638.00
MyMulti1 Yearly	\$1632.00
MyMulti2 Yearly	\$1929.00
MyMulti3 Yearly	\$2311.00
Newcastle Green TravelPass Weekly	\$51.00
Newcastle Green TravelPass Quarterly	\$531.00
Newcastle Green TravelPass Yearly	\$1920.00

14 IPART CityRail and Multi Modal tickets from January 2013

### 1 Definitions

### 1.1 General definitions

**2013 Commencement Date** means the 2013 Commencement Date as defined in clause 3(b) of the Preliminary section of this determination.

**2014 Commencement Date** means 5 January 2014 or such other date as specified by IPART.

**2015 Commencement Date** means 4 January 2015 or such other date as specified by IPART.

**2013 Period** means the period commencing on the 2013 Commencement Date and ending on the date immediately before the 2014 Commencement Date.

**2014 Period** means the period commencing on the 2014 Commencement Date and ending on the date immediately before the 2015 Commencement Date.

**2015 Period** means the period commencing on the 2015 Commencement Date and ending on the date immediately before the date that this determination is replaced.

Adult means a person who is aged 16 years or over, and is not entitled to a concession fare.

Bus Service Contract means a contract:

- (a) between a Contract Holder and Transport for NSW under Division 3 of Part 3 of the Passenger Transport Act for the provision of a Regular Bus Service; and
- (b) which authorises or otherwise permits the Contract Holder to charge passengers of the Regular Bus Service a fare for the use of the Regular Bus Service.

**Business Day** means a day other than a Saturday, a Sunday or a public holiday or bank holiday in all of New South Wales.

**Contract Holder** means:

- (a) a party to a Ferry Service Contract under which that party provides Regulated Ferry Services; or
- (b) a party to a Bus Service Contract under which that party provides Regulated Bus Services.

**Determination No. 4, 2008** means IPART's Determination No. 4, 2008 entitled 'CityRail'.

**Determination No. 5, 2008** means IPART's Determination No. 5, 2008 entitled 'TravelPass and DayTripper'.

**Determination Period** means the Determination Period defined in clause 3(c) of the Preliminary section of this determination.

**Fare** means a fare payable by any passenger (Adult or concession) for services supplied under a Monopoly Train Service Ticket or a Multi Modal Ticket, but does not include the fares payable for:

- (a) Trial Fares;
- (b) the tickets known as "Pensioner Excursion Ticket" and "Family Funday Sunday"; and
- (c) Link or Intermodal Destination Tickets.

Ferry Service Contract means a contract:

- (a) between a Contract Holder and Transport for NSW under Division 1A of Part 3 of the Passenger Transport Act for the provision of a Regular Ferry Service; and
- (b) which authorises or otherwise provides for the fares charged by the Contract Holder to be determined in accordance with section 16AE of the Passenger Transport Act.

**Fortnightly** means a ticket that permits unlimited journeys between the stations indicated on the ticket for a period of 14 days (or 15 days if the ticket is purchased after 3pm).

**Full Fare** means a fare payable by an Adult for services supplied under a Monopoly Train Service Ticket or a Multi Modal Ticket, but does not include the fares payable for:

- (a) Trial Fares;
- (b) the tickets known as "Pensioner Excursion Ticket" and "Family Funday Sunday"; and
- (c) Link or Intermodal Destination Tickets.
- 16 | IPART CityRail and Multi Modal tickets from January 2013

**GST** has the meaning given to that term in *A New Tax System* (Goods and Services Tax) Act 1999 (Cth).

**IPART** means the Independent Pricing and Regulatory Tribunal of New South Wales established under the IPART Act.

**IPART Act** means the Independent Pricing and Regulatory Tribunal Act 1992.

Link or Intermodal Destination Tickets means the Link or Intermodal Destination Tickets as defined in clause 2(b) of schedule 1 of this determination.

**Monopoly Train Services** means the Monopoly Train Services as defined in clause 1(b) of the Preliminary section of this determination.

**Monopoly Train Service Ticket** means a ticket made available for sale, which entitles a customer to travel on a particular Monopoly Train Service.

**Monthly** means a ticket that permits unlimited journeys between the stations indicated on the ticket for a period of 28 days.

#### Multi Modal Tickets means:

- (a) MyMulti Tickets;
- (b) Newcastle Green TravelPass Tickets; and
- (c) any new ticket which:
  - (1) is introduced during the Determination Period; and
  - (2) entitles a customer to travel partly by means of the Monopoly Trains Services and partly by means of transport that are not Monopoly Train Services (including by bus or ferry); and
  - (3) is determined by IPART to be a Multi Modal Ticket,

but does not include Link or Intermodal Destination Tickets.

MyMulti Ticket means any of the following tickets:

- (a) a My Multi Day Pass;
- (b) a MyMulti1 Weekly;
- (c) a MyMulti2 Weekly;
- (d) a MyMulti3 Weekly;
- (e) a MyMulti1 Monthly;
- (f) a MyMulti2 Monthly;
- (g) a MyMulti3 Monthly;
- (h) a MyMulti1 Quarterly;

CityRail and Multi Modal tickets from January 2013 IPART | 17

- (i) a MyMulti2 Quarterly;
- (j) a MyMulti3 Quarterly;
- (k) a MyMulti1 Yearly;
- (l) a MyMulti2 Yearly; and
- (m) a MyMulti3 Yearly,

each as described the *CityRail Passenger Fares and Coaching Rates Handbook* (as updated from time to time) available on RailCorp's website at www.cityrail.nsw.gov.au.

**MyTrain1** is a distance band of up to 10 kilometres.

**MyTrain2** is a distance band of 10 kilometres to up to 20 kilometres.

**MyTrain3** is a distance band of 20 kilometres to up to 35 kilometres.

**MyTrain4** is a distance band of 35 kilometres to 65 kilometres.

MyTrain5 is a distance band of greater than 65 kilometres.

**Newcastle Green TravelPass** means a ticket permitting unlimited travel for the period specified on the ticket on:

- (a) Monopoly Train Services within the area bounded by CityRail's Telarah, Newcastle, Toronto and Awaba stations;
- (b) STA's bus services (other than sporting bus services) within the Newcastle Suburban Area; and
- (c) the Stockton Ferry Services.

**Newcastle Suburban Area** means the area bounded by CityRail's Newcastle, Gosford, Dungog, Muswellbrook, Karuah stations and the road coach route between Fassifern and Toronto.

**Off Peak Return** means a Return Ticket where the first journey must be commenced after 9am Monday to Friday or at any time on weekends and public holidays.

**Passenger Transport Act** means the *Passenger Transport Act* 1990.

**Quarterly** means a ticket that permits unlimited journeys between the stations indicated on the ticket for a period of 90 days.

**RailCorp** means the Rail Corporation New South Wales defined in clause 1(b) of the Preliminary section of this determination, constituted under the *Transport Administration Act* 1988.

**18 IPART** CityRail and Multi Modal tickets from January 2013

**Regular Bus Service** has the meaning given to that term in the Passenger Transport Act.

**Regular Ferry Service** has the meaning given to that term in the Passenger Transport Act.

**Regulated Bus Services** means the Regulated Bus Services defined in clause 2(c) of the Preliminary section of this determination.

**Regulated Ferry Services** means the Regulated Ferry Services defined in clause 2(a) of the Preliminary section of this determination.

**Return or Return Ticket** means a ticket permitting one journey from one CityRail station of origin to a CityRail destination station, and one journey returning to the CityRail station of origin. Both journeys must be completed on the day that the ticket is purchased or up to 4.00am on the following day.

**Single or Single Ticket** means a ticket that permits one journey from one CityRail station to another CityRail station. The journey must be completed on the day that the ticket is purchased or up to 4.00am on the following day.

**STA** means the State Transit Authority defined in clause 1(c) of the Preliminary section of this determination, constituted under the *Transport Administration Act* 1988.

**STA Monopoly Services** means the STA Monopoly Services defined in clause 1(c) of the Preliminary section of this determination.

**Stockton Ferry Services** means the Stockton Ferry Services defined in clause 1(d) of the Preliminary section of this determination.

Substitutable Ticket means:

- (a) a ticket for a Monopoly Train Service for which there is an alternative ticket for that same service; or
- (b) a Multi Modal Ticket for which there is an alternative ticket for the same services covered by that ticket.

**Ticket Type** means a ticket for a Monopoly Train Service or a Multi Modal Ticket (including a ticket using smart card or magnetic strip technology) made available for sale to Adult and concession passengers. For the avoidance of doubt, a Monopoly Train Service Ticket or a Multi Modal Ticket that is made available to both Adult and concession passengers will be taken to be one Ticket Type.

Ticket Sale means:

- (a) in the case of a paper ticket, the sale of a Monopoly Train Service Ticket or a Multi Modal Ticket through any vendor; and
- (b) in the case of an e-ticket, the use of an e-ticket for a Fare.

**Transport for NSW** means Transport for NSW as constituted under the *Transport Administration Act* 1988.

Trial Fare means a Fare:

- (a) that is forecast by Transport for NSW or RailCorp to contribute less than:
  - (1) 0.1% of Ticket Sales by CityRail (Ticket Sale Threshold); and
  - (2) 0.1% of fare revenue (**Revenue Threshold**) for RailCorp's CityRail operations,

over any calendar month, and

(b) for which there is an existing Fare for the same services covered by the Trial Fare.

A Fare will cease to be a Trial Fare if:

- (a) in any calendar month:
  - (1) the Ticket Sales for that Fare exceed the Ticket Sale Threshold; or
  - (2) the fare revenue attributable to that Fare exceeds the Revenue Threshold; or
- (b) the Fare is offered for a period of more than 12 months.

**Weekly** means a ticket that permits unlimited journeys between the stations indicated on the ticket for a period of 7 days (or 8 days if the ticket is purchased after 3pm).

**Yearly** means a ticket that permits unlimited journeys between the stations indicated on the ticket for a period of 365 days

#### **1.2 Consumer Price Index**

- (a) CPI means the consumer price index All Groups index number for Sydney as published by the Australian Bureau of Statistics, or if the Australian Bureau of Statistics does not or ceases to publish the index, then CPI will mean an index determined by IPART.
- (b)  $\Delta CPI_1$  and  $\Delta CPI_2$  are calculated as follows:

<sup>20</sup> IPART CityRail and Multi Modal tickets from January 2013

$$\Delta CPI_{1} = \left(\frac{CPI_{Sept 2013}}{CPI_{Sept 2012}}\right) - 1$$
$$\Delta CPI_{2} = \left(\frac{CPI_{Sept 2014}}{CPI_{Sept 2013}}\right) - 1$$

where the subtext (for example <sub>Sept2013</sub>) refers to the CPI for the quarter and year indicated (in the example, the September quarter for 2013).

### 2 Interpretation

### 2.1 General provisions

In this determination:

- (a) headings are for convenience only and do not affect the interpretation of this determination;
- (b) a reference to a schedule, annexure, clause or table is a reference to a schedule, annexure, clause or table to this determination unless otherwise indicated;
- (c) words importing the singular include the plural and vice versa;
- (d) a reference to a law or statute includes regulations, rules, codes and other instruments under it and consolidations, amendments, reenactments or replacements of them;
- (e) where a word is defined, other grammatical forms of that word have a corresponding meaning;
- (f) a reference to a day is to a calendar day;
- (g) a reference to a person includes a reference to the person's executors, administrators, successors, substitutes (including, but not limited to, persons taking by novation), replacements and assigns;
- (h) a reference to an officer includes a reference to the officer which replaces it or which substantially succeeds to its powers or functions;
- (i) a reference to a body, whether statutory or not:
  - (1) which ceases to exist; or
  - (2) whose powers or functions are transferred to another body,

is a reference to the body which replaces it or which substantially succeeds to its powers or functions.

CityRail and Multi Modal tickets from January 2013 IPART 21

5321

Schedule 2 Definitions and interpretation

# 2.2 Explanatory notes, simplified outline, worked examples and clarification notice

- (a) Explanatory notes, simplified outlines and worked examples do not form part of this determination, but in the case of uncertainty may be relied on for interpretation purposes.
- (b) IPART may publish a clarification notice in the NSW Government Gazette to correct any manifest error in or to clarify any part of this determination. Such a clarification notice is taken to form part of this determination.

### 2.3 Prices inclusive of GST

Prices or charges specified in this determination include GST.

22 | IPART CityRail and Multi Modal tickets from January 2013



Independent Pricing and Regulatory Tribunal

# **Rural and Regional Bus Services**

Determination No. 7, 2012

© Independent Pricing and Regulatory Tribunal of New South Wales 2012

This work is copyright. The *Copyright Act 1968* permits fair dealing for study, research, news reporting, criticism and review. Selected passages, tables or diagrams may be reproduced for such purposes provided acknowledgement of the source is included.

ISBN 978-1-922127-47-1 Det12-07

The Tribunal members for this review are:

Dr Peter J Boxall AO, Chairman

Mr James Cox, Chief Executive Officer and Full Time Member

Mr Simon Draper, Part Time Member

Independent Pricing and Regulatory Tribunal of New South Wales PO Box Q290, QVB Post Office NSW 1230 Level 8, 1 Market Street, Sydney NSW 2000 T (02) 9290 8400 F (02) 9290 2061 www.ipart.nsw.gov.au

ii | IPART Rural and Regional Bus Services

## Contents

Prel	iminary	1
1	Background	1
2	Application of this determination	1
3	Replacement of Determination No. 3 of 2011	2
4	Compliance	2
5	Schedules	2
Sch	edule 1 Maximum fares for Rural and Regional Bus Services	3
1	Application	3
2	Maximum fares for Rural and Regional Bus Services for the 2013 Period	3
	Maximum fares for Rural and Regional Bus Services for each Period from the 2014 Period to the 2017 Period	3
4	Change in the Bus Industry Cost Index (BICI)	4
5	Inflator for each BICI Cost Item	5
6	Weight for each BICI Cost Item	5
7	Worked example	6
Tabl Peri		8
Sch	edule 2 Rounding Rule	14
Sch	edule 3 Definitions and interpretation	15
1	Definitions	15
2	Interpretation	21
Арр	endix	22
А	Metro and Outer Metro Contract Region Map	23

Rural and Regional Bus Services IPART iii

### 5325

# Preliminary

### 1 Background

- (a) Section 28J(2) of the *Passenger Transport Act* 1990 (the **Passenger Transport Act**) permits IPART to conduct investigations and make reports to the Minister on the determination of appropriate maximum fares for Regular Bus Services supplied under a Bus Service Contract.
- (b) Rural and regional bus services are Regular Bus Services which are supplied:
  - (1) under a Bus Service Contract; and
  - (2) in a Rural and Regional Contract Region,

(Rural and Regional Bus Services).

(c) In investigating and reporting on the maximum fares for Rural and Regional Bus Services, IPART has had regard to a broad range of matters, including the matters set out in section 28J(5) of the Passenger Transport Act.

### 2 Application of this determination

This determination:

- (a) sets the maximum fares for Rural and Regional Bus Services for the 2013 Period;
- (b) sets the formulae to be applied to determine the maximum fares for Rural and Regional Bus Services for:
  - (1) the 2014 Period;
  - (2) the 2015 Period;
  - (3) the 2016 Period; and
  - (4) the 2017 Period;
- (c) commences on the later of:
  - (1) 1 January 2013; and
  - (2) the date that it is published in the NSW Government Gazette (**2013 Commencement Date**); and
- (d) applies from the 2013 Commencement Date to the date on which this determination is replaced (**Determination Period**).

Rural and Regional Bus Services IPART | 1

Preliminary

### 3 Replacement of Determination No. 3 of 2011

This determination replaces Determination No. 3 of 2011 from the 2013 Commencement Date. The replacement does not affect anything done or omitted to be done, or rights or obligations accrued, under Determination No. 3 of 2011.

### 4 Compliance

- (a) By section 28J(6) of the Passenger Transport Act, a Bus Service Contract is taken to include a term to the effect that a passenger must not be charged a fare exceeding the relevant maximum fare determined under section 28J of the Passenger Transport Act.
- (b) Section 28J(7) of the Passenger Transport Act provides that any contravention of the term implied by section 28J(6) in a Bus Service Contract may be remedied at law or in equity as though the term were an essential term to which the parties had by contract agreed.

### 5 Schedules

- (a) Schedule 1 sets out:
  - (1) the maximum fares for Rural and Regional Bus Services for the 2013 Period (as specified in Table 1); and
  - (2) the formulae to be applied to determine the maximum fares for Rural and Regional Bus Services for each of the following Periods:
    - (A) the 2014 Period;
    - (B) the 2015 Period;
    - (C) the 2016 Period; and
    - (D) the 2017 Period.
- (b) Schedule 2 sets out the rounding rule.
- (c) Schedule 3 sets out the definitions and interpretation provisions.

<sup>2</sup> **IPART** Rural and Regional Bus Services

## 1 Application

This schedule sets:

- (a) the maximum fares for Rural and Regional Bus Services for the 2013 Period; and
- (b) the formulae to be applied to determine the maximum fares for Rural and Regional Bus Services for each of the following Periods:
  - (1) the 2014 Period;
  - (2) the 2015 Period;
  - (3) the 2016 Period; and
  - (4) the 2017 Period.

### 2 Maximum fares for Rural and Regional Bus Services for the 2013 Period

The maximum fares that may be charged by Bus Operators for Rural and Regional Bus Services for the 2013 Period are set out in Table 1 in the column headed "Rounded fare".

### 3 Maximum fares for Rural and Regional Bus Services for each Period from the 2014 Period to the 2017 Period

- (a) A Bus Operator must ensure that its fares do not exceed the maximum fares determined in accordance with the formula set out in paragraph (b) below and the rule set out in paragraph (c) below for each of the following Periods:
  - (1) the 2014 Period;
  - (2) the 2015 Period;
  - (3) the 2016 Period; and
  - (4) the 2017 Period.
- (b)  $M_{s,t} = (1 + \Delta BICI_t + S_t) \times M_{s,t-1}$

Where:

 $\mathbf{M}_{s,t}$  is the maximum unrounded master fare for each Period t and each section s.

Rural and Regional Bus Services IPART 3

 $\mathbf{M}_{s,t-1}$  is the maximum unrounded master fare for each Period t-1 and each section s.

s is each of the 220 sections specified in Table 1 of this Schedule.

**t** is each Period of the Determination Period (from the 2014 Period to the 2017 Period).

t-1 is the Period immediately preceding Period t.

 $\Delta$ **BICI**<sub>t</sub> is the change in the Bus Industry Cost Index (BICI) for each Period t calculated in accordance with clause 4 below.

 $\mathbf{SG}_{t}$  is the superannuation guarantee adjustment for each Period t, which is:

- (1) for the 2014 Period, 0;
- (2) for the 2015 Period, 0.10;
- (3) for the 2016 Period, 0.10; and
- (4) for the 2017 Period, 0.19.

[Note: The formula used to calculate these amounts is set out in further detail in the Final Report accompanying this determination.]

(c) The maximum unrounded fare for each Period t and each section s (Ms,t) must be rounded in accordance with the Rounding Rule set out in Schedule 2.

### 4 Change in the Bus Industry Cost Index (BICI)

The change in the BICI for Period t ( $\Delta BICI_t$ ) is calculated in accordance with the following formula:

$$\frac{\left(\sum_{j=1}^{6} w_{j,t} \times I_{j,t}\right)}{1.003} - 1$$

Where:

**t** is each Period of the Determination Period (from the 2014 Period to the 2017 Period).

j is each of the BICI Cost Items identified in the table in clause 5 below.

 $w_{j,t}$  is the weight for each BICI Cost item j for each Period t calculated in accordance with clause 6 below.

 $I_{j,t}$  is each inflator (specified in clause 5 below or, if the relevant data is not available, an inflator as determined by IPART) for each BICI Cost Item j for each Period t.

4 **IPART** Rural and Regional Bus Services

### 5 Inflator for each BICI Cost Item

The inflator (I) for each BICI Cost Item j for each Period t is as follows:

BICI Cost Item (j)	Inflator (I)
Labour costs	For the 2014 Period: WPI <sub>1</sub> as defined in clause 1.3 of Schedule 3 For the 2015 Period: WPI <sub>2</sub> as defined in clause 1.3 of Schedule 3 For the 2016 Period: WPI <sub>3</sub> as defined in clause 1.3 of Schedule 3 For the 2017 Period: WPI <sub>4</sub> as defined in clause 1.3 of Schedule 3
Bus fuel and lubricants	The Inflator determined by IPART for the relevant Period and published on the IPART website
Bus repair and maintenance	For the 2014 Period: $CPIM_1$ as defined in clause 1.4 of Schedule 3 For the 2015 Period: $CPIM_2$ as defined in clause 1.4 of Schedule 3 For the 2016 Period: $CPIM_3$ as defined in clause 1.4 of Schedule 3 For the 2017 Period: $CPIM_4$ as defined in clause 1.4 of Schedule 3
Insurance	For the 2014 Period: CPIN <sub>1</sub> as defined in clause 1.5 of Schedule 3 For the 2015 Period: CPIN <sub>2</sub> as defined in clause 1.5 of Schedule 3 For the 2016 Period: CPIN <sub>3</sub> as defined in clause 1.5 of Schedule 3 For the 2017 Period: CPIN <sub>4</sub> as defined in clause 1.5 of Schedule 3
Bus capital costs	For the 2014 Period: $BCC_1$ as defined in clause 1.6 of Schedule 3 For the 2015 Period: $BCC_2$ as defined in clause 1.6 of Schedule 3 For the 2016 Period: $BCC_3$ as defined in clause 1.6 of Schedule 3 For the 2017 Period: $BCC_4$ as defined in clause 1.6 of Schedule 3
Other costs	For the 2014 Period: $CPI_1$ as defined in clause 1.2 of Schedule 3 For the 2015 Period: $CPI_2$ as defined in clause 1.2 of Schedule 3 For the 2016 Period: $CPI_3$ as defined in clause 1.2 of Schedule 3 For the 2017 Period: $CPI_4$ as defined in clause 1.2 of Schedule 3

### 6 Weight for each BICI Cost Item

(a) The weight (W) for each BICI Cost Item j for the 2014 Period is specified in the table below:

BICI Cost Item (j)	Weight (W) for t = 1 (2014)	
Labour costs	50.7%	
Bus fuel and lubricants	9.9%	
Bus repair and maintenance	4.6%	
Insurance	2.0%	
Bus capital costs	18.3%	
Other costs	14.5%	

Rural and Regional Bus Services IPART 5

- (b) The weight (W) for each BICI Cost Item j for each Period t of the following Periods:
  - (1) the 2015 Period;
  - (2) the 2016 Period; and
  - (3) the 2017 Period,

is calculated in accordance with the following formula:

$$w_{j,t} = \frac{w_{j,t-1} \times I_{j,t-1}}{\sum_{j=1}^{6} w_{j,t-1} \times I_{j,t-1}}$$

Where:

 $w_{i,t}$  is the weight (%) for each BICI Cost item j for the Period t.

 $w_{j,t-1}$  is the weight (%) for each BICI Cost item j for the Period t-1.

 $I_{j,t-1}$  is each inflator (specified in clause 5 above or, if the relevant data is not available, an inflator as determined by IPART) for the Period t-1 for each BICI Cost Item j.

j is each of the BICI Cost Items identified in the table in clause 5 above.

**t** is each Period of the Determination Period (from the 2015 Period to the 2017 Period inclusive).

**t-1** is the Period immediately preceding Period t.

### 7 Worked example

Assume for the purposes of this worked example only that there are four BICI Cost Items, with weights (W) and inflators (I) for Year 1 as set out in the table below:

BICI Cost Item	Weight (W) for Year 1	Inflator (I) for Year 1
Labour	40%	1.05
Fuel	30%	1.10
Insurance	20%	1.01
Maintenance	10%	1.15
Total	100%	-

# (1) Calculating the change in the Bus Industry Cost Index (△BICI) for Year 1

The change in the Bus Industry Cost Index ( $\Delta$ BICI) for Year 1 is calculated in accordance with clause 4 as follows (rounded to one decimal place):

$$\frac{(40\% * 1.05) + (30\% * 1.10) + (20\% * 1.01) + (10\% * 1.15)}{1.003} - 1 = 6.4\%$$

### Calculating the maximum fares for Year 1

- ▼ Assuming for the purposes of this worked example that the maximum fares (unrounded master fares) for Year 0 are as set out in the table below.
- ▼ The maximum fares for Year 1 are calculated in accordance with clause 3 by multiplying the maximum fare (unrounded master fares) for Year 0 by the percentage increase in prices in Year 1 (6.4% in this example) and then rounding to the nearest 10 cents.

Section	Maximum fare (unrounded master fare) Year 0	Maximum fare (unrounded master fare) Year 1	Maximum fare (rounded fare) Year 1
	(\$)	(\$)	(\$)
1	2.00	2.13	2.10
2	2.50	2.66	2.70
3	3.00	3.19	3.20
4	3.50	3.72	3.70

### **Calculating the weights for Year 2**

 The Weights (W) for Year 2 are calculated in accordance with clause 6 as follows:

(i)	Labour	$\frac{40\%*(1.05)}{106.7\%} = 39.4\%$
(ii)	Fuel	$\frac{30\% * (1.10)}{106.7\%} = 30.9\%$
(iii)	Insurance	$\frac{20\%*(1.01)}{106.7\%} = 18.9\%$
(iv)	Maintenance	$\frac{10\%*(1.15)}{106.7\%} = 10.8\%$

Rural and Regional Bus Services IPART 7

1 Section2 Sections3 Sections4 Sections5 Sections6 Sections7 Sections8 Sections9 Sections10 Sections11 Sections12 Sections13 Sections14 Sections15 Sections16 Sections17 Sections18 Sections18 Sections	2.23 3.30 4.12 4.84 5.47	2.20 3.30 4.10 4.80
3 Sections4 Sections5 Sections6 Sections7 Sections8 Sections9 Sections10 Sections11 Sections12 Sections13 Sections14 Sections15 Sections16 Sections17 Sections	4.12 4.84 5.47	4.10
4 Sections 5 Sections 6 Sections 7 Sections 8 Sections 9 Sections 10 Sections 11 Sections 12 Sections 13 Sections 14 Sections 15 Sections 16 Sections 17 Sections	4.84 5.47	
5 Sections 6 Sections 7 Sections 8 Sections 9 Sections 10 Sections 11 Sections 12 Sections 13 Sections 14 Sections 15 Sections 16 Sections 17 Sections	5.47	1 80
6 Sections 7 Sections 8 Sections 9 Sections 10 Sections 11 Sections 12 Sections 13 Sections 14 Sections 15 Sections 16 Sections 17 Sections		4.00
7 Sections 8 Sections 9 Sections 10 Sections 11 Sections 12 Sections 13 Sections 14 Sections 15 Sections 16 Sections 17 Sections		5.50
8 Sections 9 Sections 10 Sections 11 Sections 12 Sections 13 Sections 14 Sections 15 Sections 16 Sections 17 Sections	6.10	6.10
9 Sections 10 Sections 11 Sections 12 Sections 13 Sections 14 Sections 15 Sections 16 Sections 17 Sections	6.61	6.60
10 Sections 11 Sections 12 Sections 13 Sections 14 Sections 15 Sections 16 Sections 17 Sections	7.14	7.10
<ul> <li>11 Sections</li> <li>12 Sections</li> <li>13 Sections</li> <li>14 Sections</li> <li>15 Sections</li> <li>16 Sections</li> <li>17 Sections</li> </ul>	7.63	7.60
<ul> <li>12 Sections</li> <li>13 Sections</li> <li>14 Sections</li> <li>15 Sections</li> <li>16 Sections</li> <li>17 Sections</li> </ul>	8.08	8.10
<ul> <li>13 Sections</li> <li>14 Sections</li> <li>15 Sections</li> <li>16 Sections</li> <li>17 Sections</li> </ul>	8.49	8.50
<ul><li>14 Sections</li><li>15 Sections</li><li>16 Sections</li><li>17 Sections</li></ul>	8.94	8.90
15 Sections 16 Sections 17 Sections	9.31	9.30
16 Sections 17 Sections	9.74	9.70
17 Sections	10.11	10.10
	10.42	10.40
18 Sections	10.81	10.80
	11.18	11.20
19 Sections	11.48	11.50
20 Sections	11.85	11.90
21 Sections	12.16	12.20
22 Sections	12.52	12.50
23 Sections	12.82	12.80
24 Sections	13.10	13.10
25 Sections	13.43	13.40
26 Sections	13.69	13.70
27 Sections	14.01	14.00
28 Sections	14.26	14.30
29 Sections	14.53	14.50
30 Sections	14.83	14.80
31 Sections	15.09	15.10
32 Sections	15.39	15.40
33 Sections	15.66	15.70
34 Sections	15.91	15.90
35 Sections	16.15	16.20
36 Sections	16.44	16.40
37 Sections	10.44	

8 IPART Rural and Regional Bus Services

NEW SOUTH WALES GOVERNMENT GAZETTE No. 130

39 Sections       17.17       1         40 Sections       17.42       1         41 Sections       17.63       1         42 Sections       18.11       1         43 Sections       18.11       1         44 Sections       18.54       1         45 Sections       18.81       1         46 Sections       19.02       1         48 Sections       19.25       1         49 Sections       19.49       1         50 Sections       19.70       1         51 Sections       20.11       22         53 Sections       20.36       22         54 Sections       20.73       2         55 Sections       20.73       2         55 Sections       21.16       2         56 Sections       21.40       2         59 Sections       21.83       2         61 Sections       23.00       2         62 Sections       23.34       2         63 Sections       23.34       2         64 Sections       23.34       2         65 Sections       23.34       2         65 Sections       23.52       2         <	Single Ride Ticket <sup>a</sup>	Unrounded master fare (\$)	Rounded fare (\$)
40 Sections       17.42       1         41 Sections       17.63       1         42 Sections       18.11       1         43 Sections       18.11       1         44 Sections       18.34       1         45 Sections       18.54       1         46 Sections       19.02       1         47 Sections       19.25       1         48 Sections       19.49       1         50 Sections       19.70       1         51 Sections       19.93       1         52 Sections       20.36       2         54 Sections       20.36       2         55 Sections       20.73       2         56 Sections       21.16       2         55 Sections       21.40       2         59 Sections       21.40       2         59 Sections       21.40       2         60 Sections       21.83       2         61 Sections       23.00       2         62 Sections       23.00       2         63 Sections       23.34       2         64 Sections       23.34       2         65 Sections       23.52       2 <td< td=""><td>38 Sections</td><td>16.92</td><td>16.90</td></td<>	38 Sections	16.92	16.90
41 Sections       17.63       1         42 Sections       17.88       1         43 Sections       18.11       1         44 Sections       18.34       1         45 Sections       18.81       1         46 Sections       18.81       1         47 Sections       19.02       1         48 Sections       19.25       1         49 Sections       19.49       1         50 Sections       19.70       1         51 Sections       20.36       2         52 Sections       20.36       2         55 Sections       20.56       2         55 Sections       20.73       2         56 Sections       21.16       2         59 Sections       21.40       2         59 Sections       21.83       2         61 Sections       21.98       2         62 Sections       22.21       2         63 Sections       23.00       2         64 Sections       23.34       2         65 Sections       23.34       2         65 Sections       23.34       2         65 Sections       23.52       2 <td< td=""><td>39 Sections</td><td>17.17</td><td>17.20</td></td<>	39 Sections	17.17	17.20
42 Sections       17.88       1         43 Sections       18.11       1         44 Sections       18.34       1         45 Sections       18.84       1         46 Sections       19.02       1         47 Sections       19.02       1         48 Sections       19.25       1         49 Sections       19.49       1         50 Sections       19.93       1         51 Sections       20.11       2         53 Sections       20.36       2         54 Sections       20.36       2         55 Sections       20.73       2         56 Sections       20.97       2         57 Sections       21.16       2         59 Sections       21.83       2         60 Sections       21.83       2         61 Sections       22.24       2         62 Sections       23.34       2         63 Sections       23.34       2         64 Sections       23.34       2         65 Sections       23.34       2         65 Sections       23.34       2         65 Sections       23.52       2 <td< td=""><td>40 Sections</td><td>17.42</td><td>17.40</td></td<>	40 Sections	17.42	17.40
43 Sections       18.11       1         44 Sections       18.34       1         45 Sections       18.54       1         46 Sections       19.02       1         47 Sections       19.02       1         48 Sections       19.25       1         49 Sections       19.49       1         50 Sections       19.70       1         51 Sections       20.36       2         53 Sections       20.36       2         54 Sections       20.73       2         55 Sections       20.97       2         56 Sections       21.16       2         58 Sections       21.40       2         59 Sections       21.83       2         60 Sections       21.83       2         61 Sections       22.21       2         63 Sections       23.00       2         64 Sections       23.34       2         65 Sections       23.34       2         66 Sections       23.34       2         67 Sections       23.34       2         69 Sections       23.77       2         71 Sections       28.92       2 <td< td=""><td>41 Sections</td><td>17.63</td><td>17.60</td></td<>	41 Sections	17.63	17.60
44 Sections       18.34       1         45 Sections       18.54       1         46 Sections       19.02       1         48 Sections       19.02       1         48 Sections       19.25       1         49 Sections       19.49       1         50 Sections       19.70       1         51 Sections       20.11       2         53 Sections       20.36       2         54 Sections       20.36       2         55 Sections       20.97       2         56 Sections       21.40       2         59 Sections       21.83       2         60 Sections       21.83       2         61 Sections       22.84       2         62 Sections       23.34       2         63 Sections       23.34       2         64 Sections       23.34       2         65 Sections       23.34       2         66 Sections       23.34       2         67 Sections       23.377       2         68 Sections       23.34       2         69 Sections       23.34       2         69 Sections       28.92       2 <t< td=""><td>42 Sections</td><td>17.88</td><td>17.90</td></t<>	42 Sections	17.88	17.90
45 Sections       18.54       1         46 Sections       19.02       1         47 Sections       19.02       1         48 Sections       19.25       1         49 Sections       19.49       1         50 Sections       19.70       1         51 Sections       19.93       1         52 Sections       20.11       2         53 Sections       20.36       2         54 Sections       20.36       2         55 Sections       20.73       2         56 Sections       20.97       2         56 Sections       21.40       2         59 Sections       21.83       2         60 Sections       21.83       2         61 Sections       22.84       2         62 Sections       22.84       2         63 Sections       23.34       2         64 Sections       23.34       2         65 Sections       23.34       2         66 Sections       23.37       2         67 Sections       23.52       2         67 Sections       23.52       2         70 Sections       28.92       2 <td< td=""><td>43 Sections</td><td>18.11</td><td>18.10</td></td<>	43 Sections	18.11	18.10
46 Sections       18.81       1         47 Sections       19.02       1         48 Sections       19.25       1         49 Sections       19.49       1         50 Sections       19.70       1         51 Sections       19.93       1         52 Sections       20.11       2         53 Sections       20.36       2         54 Sections       20.73       2         55 Sections       20.97       2         56 Sections       20.97       2         57 Sections       21.16       2         58 Sections       21.40       2         59 Sections       21.83       2         60 Sections       21.83       2         61 Sections       21.83       2         62 Sections       22.21       2         63 Sections       23.00       2         64 Sections       23.00       2         65 Sections       23.34       2         66 Sections       23.34       2         67 Sections       23.34       2         68 Sections       23.52       2         70 Sections       23.52       2 <td< td=""><td>44 Sections</td><td>18.34</td><td>18.30</td></td<>	44 Sections	18.34	18.30
47 Sections       19.02       1         48 Sections       19.25       1         49 Sections       19.49       1         50 Sections       19.70       1         51 Sections       19.93       1         52 Sections       20.11       22         53 Sections       20.36       22         54 Sections       20.56       22         55 Sections       20.73       22         56 Sections       20.97       22         57 Sections       21.16       2         58 Sections       21.40       2         59 Sections       21.83       2         61 Sections       21.83       2         61 Sections       21.98       2         62 Sections       22.21       2         63 Sections       22.40       2         64 Sections       23.00       2         65 Sections       23.317       2         66 Sections       23.34       2         69 Sections       23.32       2         70 Sections       23.52       2         71 Sections       28.92       2         72 Sections       28.92       2	45 Sections	18.54	18.50
48 Sections       19.25       1         49 Sections       19.49       1         50 Sections       19.70       1         51 Sections       19.93       1         52 Sections       20.11       22         53 Sections       20.36       22         54 Sections       20.73       22         55 Sections       20.97       22         56 Sections       21.16       22         57 Sections       21.83       22         60 Sections       21.83       22         60 Sections       22.84       22         61 Sections       23.34       22         62 Sections       23.34       22         65 Sections       23.34       22         65 Sections       23.77       22         65 Sections       23.77       22         70 Sections       23.77       22         71 Sections       28.92       22         72 Sections       28.92       22         73 Sections       28.92       22         74 Sections       28.92       22         75 Sections       28.92       24	46 Sections	18.81	18.80
49 Sections       19.49       1         50 Sections       19.70       1         51 Sections       20.11       2         53 Sections       20.36       2         54 Sections       20.56       2         55 Sections       20.73       2         56 Sections       20.97       2         57 Sections       21.16       2         58 Sections       21.40       2         59 Sections       21.83       2         60 Sections       21.83       2         61 Sections       22.21       2         63 Sections       22.84       2         64 Sections       23.30       2         65 Sections       23.34       2         66 Sections       23.34       2         67 Sections       23.77       2         70 Sections       23.77       2         71 Sections       28.92       2         73 Sections       28.92       2         74 Sections       28.92       2         75 Sections       28.92       2	47 Sections	19.02	19.00
50 Sections       19.70       1         51 Sections       20.11       2         53 Sections       20.36       2         54 Sections       20.56       2         55 Sections       20.73       2         56 Sections       20.97       2         57 Sections       21.16       2         58 Sections       21.40       2         59 Sections       21.83       2         60 Sections       21.98       2         61 Sections       21.98       2         62 Sections       22.21       2         63 Sections       22.40       2         64 Sections       23.00       2         65 Sections       23.00       2         65 Sections       23.34       2         65 Sections       23.34       2         65 Sections       23.52       2         70 Sections       23.52       2         71 Sections       28.92       2         72 Sections       28.92       2         73 Sections       28.92       2         74 Sections       28.92       2         75 Sections       28.92       2	48 Sections	19.25	19.30
51 Sections       19.93       1         52 Sections       20.11       2         53 Sections       20.36       2         54 Sections       20.73       2         55 Sections       20.73       2         56 Sections       20.97       2         57 Sections       21.16       2         58 Sections       21.40       2         59 Sections       21.83       2         60 Sections       21.98       2         61 Sections       21.98       2         62 Sections       22.21       2         63 Sections       22.40       2         64 Sections       22.40       2         65 Sections       23.00       2         65 Sections       23.00       2         66 Sections       23.34       2         67 Sections       23.52       2         70 Sections       23.52       2         71 Sections       28.92       2         72 Sections       28.92       2         73 Sections       28.92       2         74 Sections       28.92       2         75 Sections       28.92       2	49 Sections	19.49	19.50
52 Sections       20.11       2         53 Sections       20.36       2         54 Sections       20.73       2         55 Sections       20.97       2         56 Sections       21.16       2         57 Sections       21.40       2         58 Sections       21.40       2         59 Sections       21.83       2         60 Sections       21.83       2         61 Sections       21.98       2         62 Sections       22.21       2         63 Sections       22.40       2         64 Sections       23.00       2         65 Sections       23.34       2         66 Sections       23.34       2         69 Sections       23.77       2         70 Sections       28.92       2         71 Sections       28.92       2         73 Sections       28.92       2         74 Sections       28.92       2         75 Sections       28.92       2	50 Sections	19.70	19.70
53 Sections       20.36       2         54 Sections       20.56       2         55 Sections       20.73       2         56 Sections       20.97       2         57 Sections       21.16       2         58 Sections       21.40       2         59 Sections       21.83       2         60 Sections       21.83       2         61 Sections       21.98       2         62 Sections       22.21       2         63 Sections       22.40       2         64 Sections       22.54       2         65 Sections       23.00       2         66 Sections       23.34       2         69 Sections       23.77       2         70 Sections       28.92       2         71 Sections       28.92       2         73 Sections       28.92       2         74 Sections       28.92       2         75 Sections       28.92       2	51 Sections	19.93	19.90
54 Sections       20.56       2         55 Sections       20.73       2         56 Sections       20.97       2         57 Sections       21.16       2         58 Sections       21.40       2         59 Sections       21.56       2         60 Sections       21.83       2         61 Sections       21.98       2         62 Sections       22.21       2         63 Sections       22.40       2         64 Sections       22.54       2         65 Sections       23.00       2         65 Sections       23.34       2         66 Sections       23.34       2         67 Sections       23.37       2         70 Sections       23.77       2         71 Sections       28.92       2         73 Sections       28.92       2         74 Sections       28.92       2         75 Sections       28.92       2	52 Sections	20.11	20.10
55 Sections       20.73       2         56 Sections       20.97       2         57 Sections       21.16       2         58 Sections       21.40       2         59 Sections       21.83       2         60 Sections       21.83       2         61 Sections       21.98       2         62 Sections       22.21       2         63 Sections       22.40       2         64 Sections       22.54       2         65 Sections       23.00       2         65 Sections       23.34       2         66 Sections       23.34       2         67 Sections       23.77       2         70 Sections       23.77       2         71 Sections       28.92       2         72 Sections       28.92       2         73 Sections       28.92       2         74 Sections       28.92       2         75 Sections       28.92       2	53 Sections	20.36	20.40
56 Sections       20.97       2         57 Sections       21.16       2         58 Sections       21.40       2         59 Sections       21.56       2         60 Sections       21.83       2         61 Sections       21.98       2         62 Sections       22.21       2         63 Sections       22.40       2         64 Sections       22.54       2         65 Sections       23.00       2         66 Sections       23.17       2         68 Sections       23.34       2         69 Sections       23.77       2         70 Sections       28.92       2         71 Sections       28.92       2         73 Sections       28.92       2         74 Sections       28.92       2         75 Sections       28.92       2	54 Sections	20.56	20.60
57 Sections       21.16       2         58 Sections       21.40       2         59 Sections       21.56       2         60 Sections       21.83       2         61 Sections       21.98       2         62 Sections       22.21       2         63 Sections       22.240       2         64 Sections       22.54       2         65 Sections       23.00       2         66 Sections       23.34       2         68 Sections       23.34       2         69 Sections       23.77       2         70 Sections       28.92       2         71 Sections       28.92       2         73 Sections       28.92       2         74 Sections       28.92       2         75 Sections       28.92       2	55 Sections	20.73	20.70
58 Sections       21.40       2         59 Sections       21.56       2         60 Sections       21.83       2         61 Sections       21.98       2         62 Sections       22.21       2         63 Sections       22.40       2         64 Sections       22.54       2         65 Sections       23.00       2         66 Sections       23.17       2         68 Sections       23.34       2         69 Sections       23.77       2         70 Sections       28.92       2         71 Sections       28.92       2         73 Sections       28.92       2         74 Sections       28.92       2         75 Sections       28.92       2	56 Sections	20.97	21.00
59 Sections       21.56       2         60 Sections       21.83       2         61 Sections       21.98       2         62 Sections       22.21       2         63 Sections       22.40       2         64 Sections       22.54       2         65 Sections       23.00       2         66 Sections       23.17       2         67 Sections       23.34       2         69 Sections       23.77       2         70 Sections       28.92       2         71 Sections       28.92       2         74 Sections       28.92       2         75 Sections       28.92       2	57 Sections	21.16	21.20
60 Sections21.83261 Sections21.98262 Sections22.21263 Sections22.40264 Sections22.54265 Sections23.00266 Sections23.00267 Sections23.34268 Sections23.52270 Sections23.77271 Sections28.92273 Sections28.92274 Sections28.92275 Sections	58 Sections	21.40	21.40
61 Sections21.98262 Sections22.21263 Sections22.40264 Sections22.54265 Sections23.00266 Sections23.00267 Sections23.17268 Sections23.34269 Sections23.77270 Sections28.92271 Sections28.92273 Sections28.92274 Sections28.92275 Sections28.922	59 Sections	21.56	21.60
62 Sections       22.21       2         63 Sections       22.40       2         64 Sections       22.54       2         65 Sections       22.84       2         66 Sections       23.00       2         67 Sections       23.17       2         68 Sections       23.34       2         69 Sections       23.77       2         70 Sections       28.92       2         71 Sections       28.92       2         73 Sections       28.92       2         74 Sections       28.92       2         75 Sections       28.92       2	60 Sections	21.83	21.80
63 Sections       22.40       2         64 Sections       22.54       2         65 Sections       23.00       2         66 Sections       23.17       2         67 Sections       23.34       2         69 Sections       23.77       2         70 Sections       23.77       2         71 Sections       28.92       2         73 Sections       28.92       2         74 Sections       28.92       2         75 Sections       28.92       2	61 Sections	21.98	22.00
64 Sections22.54265 Sections22.84266 Sections23.00267 Sections23.17268 Sections23.34269 Sections23.52270 Sections23.77271 Sections28.92272 Sections28.92273 Sections28.92274 Sections28.92275 Sections28.922	62 Sections	22.21	22.20
65 Sections22.84266 Sections23.00267 Sections23.17268 Sections23.34269 Sections23.52270 Sections23.77271 Sections28.92272 Sections28.92273 Sections28.92274 Sections28.92275 Sections28.922	63 Sections	22.40	22.40
66 Sections23.00267 Sections23.17268 Sections23.34269 Sections23.52270 Sections23.77271 Sections28.92272 Sections28.92273 Sections28.92274 Sections28.92275 Sections28.922	64 Sections	22.54	22.50
67 Sections       23.17       2         68 Sections       23.34       2         69 Sections       23.52       2         70 Sections       23.77       2         71 Sections       28.92       2         72 Sections       28.92       2         73 Sections       28.92       2         74 Sections       28.92       2         75 Sections       28.92       2	65 Sections	22.84	22.80
68 Sections       23.34       2         69 Sections       23.52       2         70 Sections       23.77       2         71 Sections       28.92       2         72 Sections       28.92       2         73 Sections       28.92       2         74 Sections       28.92       2         75 Sections       28.92       2	66 Sections	23.00	23.00
69 Sections       23.52       2         70 Sections       23.77       2         71 Sections       28.92       2         72 Sections       28.92       2         73 Sections       28.92       2         74 Sections       28.92       2         75 Sections       28.92       2	67 Sections	23.17	23.20
70 Sections       23.77       2         71 Sections       28.92       2         72 Sections       28.92       2         73 Sections       28.92       2         74 Sections       28.92       2         75 Sections       28.92       2	68 Sections	23.34	23.30
71 Sections       28.92       2         72 Sections       28.92       2         73 Sections       28.92       2         74 Sections       28.92       2         75 Sections       28.92       2	69 Sections	23.52	23.50
72 Sections       28.92       2         73 Sections       28.92       2         74 Sections       28.92       2         75 Sections       28.92       2	70 Sections	23.77	23.80
73 Sections       28.92       2         74 Sections       28.92       2         75 Sections       28.92       2	71 Sections	28.92	28.90
74 Sections       28.92       2         75 Sections       28.92       2	72 Sections	28.92	28.90
75 Sections 28.92 2	73 Sections	28.92	28.90
	74 Sections	28.92	28.90
76 Sections 28.92 2	75 Sections	28.92	28.90
	76 Sections	28.92	28.90
77 Sections 28.92 2	77 Sections	28.92	28.90
78 Sections 28.92 2	78 Sections	28.92	28.90

Rural and Regional Bus Services IPART 9

Single Ride Ticket <sup>a</sup>	Unrounded master fare (\$)	Rounded fare (\$)
79 Sections	28.92	28.90
80 Sections	28.92	28.90
81 Sections	29.96	30.00
82 Sections	30.99	31.00
83 Sections	30.99	31.00
84 Sections	30.99	31.00
85 Sections	30.99	31.00
86 Sections	33.06	33.10
87 Sections	33.06	33.10
88 Sections	33.06	33.10
89 Sections	33.06	33.10
90 Sections	33.06	33.10
91 Sections	36.16	36.20
92 Sections	36.16	36.20
93 Sections	36.16	36.20
94 Sections	36.16	36.20
95 Sections	36.16	36.20
96 Sections	39.25	39.30
97 Sections	39.25	39.30
98 Sections	39.25	39.30
99 Sections	39.25	39.30
100 Sections	39.25	39.30
101 Sections	39.25	39.30
102 Sections	39.25	39.30
103 Sections	41.32	41.30
104 Sections	41.32	41.30
105 Sections	41.32	41.30
106 Sections	41.32	41.30
107 Sections	41.32	41.30
108 Sections	43.39	43.40
109 Sections	43.39	43.40
110 Sections	43.39	43.40
111 Sections	43.39	43.40
112 Sections	43.39	43.40
113 Sections	43.39	43.40
114 Sections	45.45	45.50
115 Sections	45.45	45.50
116 Sections	45.45	45.50
117 Sections	45.45	45.50
118 Sections	45.45	45.50
119 Sections	45.45	45.50

10 | IPART Rural and Regional Bus Services

Single Ride Ticket <sup>a</sup>	Unrounded master fare (\$)	Rounded fare (\$)
120 Sections	45.45	45.50
121 Sections	45.45	45.50
122 Sections	45.45	45.50
123 Sections	45.45	45.50
124 Sections	45.45	45.50
125 Sections	46.49	46.50
126 Sections	46.49	46.50
127 Sections	46.49	46.50
128 Sections	46.49	46.50
129 Sections	46.49	46.50
130 Sections	46.49	46.50
131 Sections	46.49	46.50
132 Sections	46.49	46.50
133 Sections	46.49	46.50
134 Sections	46.49	46.50
135 Sections	46.49	46.50
136 Sections	46.49	46.50
137 Sections	46.49	46.50
138 Sections	46.49	46.50
139 Sections	46.49	46.50
140 Sections	46.49	46.50
141 Sections	46.49	46.50
142 Sections	46.49	46.50
143 Sections	46.49	46.50
144 Sections	46.49	46.50
145 Sections	46.49	46.50
146 Sections	46.49	46.50
147 Sections	46.49	46.50
148 Sections	46.49	46.50
149 Sections	46.49	46.50
150 Sections	47.52	47.50
151 Sections	47.52	47.50
152 Sections	47.52	47.50
153 Sections	47.52	47.50
154 Sections	47.52	47.50
155 Sections	47.52	47.50
156 Sections	47.52	47.50
157 Sections	47.52	47.50
158 Sections	47.52	47.50
159 Sections	47.52	47.50
160 Sections	47.52	47.50

Rural and Regional Bus Services IPART | 11

Single Ride Ticket <sup>a</sup>	Unrounded master fare (\$)	Rounded fare (\$)
161 Sections	47.52	47.50
162 Sections	47.52	47.50
163 Sections	47.52	47.50
164 Sections	47.52	47.50
165 Sections	47.52	47.50
166 Sections	47.52	47.50
167 Sections	47.52	47.50
168 Sections	47.52	47.50
169 Sections	49.58	49.60
170 Sections	50.62	50.60
171 Sections	50.62	50.60
172 Sections	50.62	50.60
173 Sections	50.62	50.60
174 Sections	50.62	50.60
175 Sections	50.62	50.60
176 Sections	50.62	50.60
177 Sections	50.62	50.60
178 Sections	50.62	50.60
179 Sections	50.62	50.60
180 Sections	50.62	50.60
181 Sections	50.62	50.60
182 Sections	50.62	50.60
183 Sections	50.62	50.60
184 Sections	50.62	50.60
185 Sections	50.62	50.60
186 Sections	50.62	50.60
187 Sections	50.62	50.60
188 Sections	50.62	50.60
189 Sections	50.62	50.60
190 Sections	50.62	50.60
191 Sections	50.62	50.60
192 Sections	50.62	50.60
193 Sections	50.62	50.60
194 Sections	50.62	50.60
195 Sections	50.62	50.60
196 Sections	50.62	50.60
197 Sections	50.62	50.60
198 Sections	51.65	51.70
199 Sections	51.65	51.70
200 Sections	51.65	51.70
201 Sections	51.65	51.70

12 **IPART** Rural and Regional Bus Services

Table 1Maximum fares for Rural and Regional BusServices for the 2013 Period

Single Ride Ticket <sup>a</sup>	Unrounded master fare (\$)	Rounded fare (\$)
202 Sections	51.65	51.70
203 Sections	51.65	51.70
204 Sections	51.65	51.70
205 Sections	51.65	51.70
206 Sections	51.65	51.70
207 Sections	51.65	51.70
208 Sections	51.65	51.70
209 Sections	51.65	51.70
210 Sections	53.72	53.70
211 Sections	53.72	53.70
212 Sections	53.72	53.70
213 Sections	53.72	53.70
214 Sections	53.72	53.70
215 Sections	53.72	53.70
216 Sections	53.72	53.70
217 Sections	53.72	53.70
218 Sections	53.72	53.70
219 Sections	53.72	53.70
220 Sections	57.85	57.80

<sup>a</sup> Transport for NSW sets concession fares at a discount to the maximum fares set out in this table.

Rural and Regional Bus Services IPART | 13

# Schedule 2 Rounding Rule

- (a) Where the Rounding Rule is specified to apply, an amount should be rounded to the nearest 10 cents.
- (b) For the avoidance of doubt, if an unrounded fare is equal to \$Y and 5×Z cents (where Z is equal to 1, 3, 5, 7, 9, 11, 13, 15, 17 or 19), then the rounded ticket price for that ticket will be \$Y and 5×(Z+1) cents.

14 IPART Rural and Regional Bus Services

# 1 Definitions

# 1.1 General definitions

In this determination:

**2013 Commencement Date** means the 2013 Commencement Date as defined in clause 2(c) of the Preliminary section of this determination.

**2014 Commencement Date** means 1 January 2014 or such other date as specified by IPART.

**2015 Commencement Date** means 1 January 2015 or such other date as specified by IPART.

**2016 Commencement Date** means 1 January 2016 or such other date as specified by IPART.

**2017 Commencement Date** means 1 January 2017 or such other date as specified by IPART.

**2013 Period** means the period commencing on the 2013 Commencement Date and ending on the date immediately before the 2014 Commencement Date.

**2014 Period** means the period commencing on the 2014 Commencement Date and ending on the date immediately before the 2015 Commencement Date.

**2015 Period** means the period commencing on the 2015 Commencement Date and ending on the date immediately before the 2016 Commencement Date.

**2016 Period** means the period commencing on the 2016 Commencement Date and ending on the date immediately before the 2017 Commencement Date.

**2017 Period** means the period commencing on the 2017 Commencement Date and ending on the date immediately before the date that this determination is replaced.

Bus Operator means a bus operator who holds a Bus Service Contract.

**Bus Service Contract** means a contract with the Director-General of Transport for NSW under Division 3 of Part 3 of the Passenger Transport Act for the provision of a Regular Bus Service in a Rural and Regional Contract Region.

**Determination No. 3 of 2011** means IPART's Determination No. 3 of 2011 entitled "Rural and Regional Bus Services".

Rural and Regional Bus Services IPART 15

**Determination Period** means the determination period as defined in clause 2(d) of the section of this determination entitled "Preliminary".

**GST** means the Goods and Services Tax as defined in *A New Tax System* (Goods and Services Tax) Act 1999 (Cth).

**IPART** means the Independent Pricing and Regulatory Tribunal of New South Wales established under the IPART Act.

**IPART Act** means the Independent Pricing and Regulatory Tribunal Act 1992.

**Passenger Transport Act** means the Act defined in clause 1(a) of the Preliminary section of this determination.

**Period** means the 2013 Period, the 2014 Period, the 2015 Period, the 2016 Period or the 2017 Period (as the case may be).

**Regular Bus Service** has the meaning given to that term in the Passenger Transport Act.

**Rural and Regional Bus Services** means the services defined in clause 1(b) of the Preliminary section of this determination.

**Rural and Regional Contract Region** means all areas of New South Wales other than the regions numbered and labelled "Metro Bus Contract/Region" or "Outer Metro Bus Contract/Region" in the map attached as Appendix A to this determination.

**Single Ride Ticket** means a ticket for a single bus journey for the number of Sections specified on the ticket. The journey must be completed on the day on which the ticket is validated on the bus.

**Section** means a distance of approximately 1.6 kilometres into which a bus route is divided up for calculating fares.

**Transport for NSW** means Transport for NSW as constituted under the *Transport Administration Act* 1988.

#### 1.2 Consumer Price Index

(a)

$$CPI_{1} = \frac{CPI_{Sep2012} + CPI_{Dec2012} + CPI_{Mar2013} + CPI_{Jun2013}}{CPI_{Sep2011} + CPI_{Dec2011} + CPI_{Mar2012} + CPI_{Jun2012}}$$

$$CPI_{2} = \frac{CPI_{Sep2013} + CPI_{Dec2013} + CPI_{Mar2014} + CPI_{Jun2014}}{CPI_{Sep2012} + CPI_{Dec2012} + CPI_{Mar2013} + CPI_{Jun2013}}$$

$$CPI_{3} = \frac{CPI_{Sep2014} + CPI_{Dec2014} + CPI_{Mar2015} + CPI_{Jun2015}}{CPI_{Sep2013} + CPI_{Dec2013} + CPI_{Mar2014} + CPI_{Jun2014}}$$

$$CPI_{4} = \frac{CPI_{Sep2015} + CPI_{Dec2015} + CPI_{Mar2016} + CPI_{Jun2016}}{CPI_{Sep2014} + CPI_{Dec2014} + CPI_{Mar2015} + CPI_{Jun2015}}$$

- (b) CPI means the consumer price index All Groups index number for Sydney as published by the Australian Bureau of Statistics, or if the Australian Bureau of Statistics does not or ceases to publish the index, then CPI will mean an index to be determined by IPART.
- (c) The subtext (for example *sep2013*) when used in relation to CPI in paragraph (a) above refers to the CPI for the quarter and year indicated (in the example, the September quarter for 2013).

#### 1.3 Wage Price Index

(a)

$$WPI_{1} = \frac{WPI_{Sep2012} + WPI_{Dec2012} + WPI_{Mar2013} + WPI_{Jun2013}}{WPI_{Sep2011} + WPI_{Dec2011} + WPI_{Mar2012} + WPI_{Jun2012}}$$

$$WPI_{2} = \frac{WPI_{Sep2013} + WPI_{Dec2013} + WPI_{Mar2014} + WPI_{Jun2014}}{WPI_{Sep2012} + WPI_{Dec2012} + WPI_{Mar2013} + WPI_{Jun2013}}$$

$$WPI_{3} = \frac{WPI_{Sep2014} + WPI_{Dec2014} + WPI_{Mar2015} + WPI_{Jun2015}}{WPI_{Sep2013} + WPI_{Dec2013} + WPI_{Mar2014} + WPI_{Jun2014}}$$

$$WPI_{4} = \frac{WPI_{Sep2015} + WPI_{Dec2015} + WPI_{Mar2016} + WPI_{Jun2016}}{WPI_{Sep2014} + WPI_{Dec2014} + WPI_{Mar2015} + WPI_{Jun2015}}$$

Rural and Regional Bus Services IPART | 17

- (b) WPI means the wage price index All Groups index number for Sydney as published by the Australian Bureau of Statistics, or if the Australian Bureau of Statistics does not or ceases to publish the index, then WPI will mean an index to be determined by IPART.
- (c) The subtext (for example *sep2013*) when used in relation to WPI in paragraph (a) above refers to the WPI for the quarter and year indicated (in the example, the September quarter for 2013).

# 1.4 Consumer Price Index (maintenance and repair of motor vehicles)

(a)

$$CPIM_{1} = \frac{CPIM_{Sep2012} + CPIM_{Dec2012} + CPIM_{Mar2013} + CPIM_{Jun2013}}{CPIM_{Sep2011} + CPIM_{Dec2011} + CPIM_{Mar2012} + CPIM_{Jun2012}}$$

$$CPIM_{2} = \frac{CPIM_{Sep2013} + CPIM_{Dec2013} + CPIM_{Mar2014} + CPIM_{Jun2014}}{CPIM_{Sep2012} + CPIM_{Dec2012} + CPIM_{Mar2013} + CPIM_{Jun2013}}$$

$$CPIM_{3} = \frac{CPIM_{Sep2014} + CPIM_{Dec2014} + CPIM_{Mar2015} + CPIM_{Jun2015}}{CPIM_{Sep2013} + CPIM_{Dec2013} + CPIM_{Mar2014} + CPIM_{Jun2014}}$$

$$CPIM_{4} = \frac{CPIM_{Sep2015} + CPIM_{Dec2015} + CPIM_{Mar2016} + CPIM_{Jun2016}}{CPIM_{Sep2014} + CPIM_{Dec2014} + CPIM_{Mar2015} + CPIM_{Jun2015}}$$

- (b) CPIM means the consumer price index, maintenance and repair of motor vehicles, index number for Sydney as published by the Australian Bureau of Statistics, or if the Australian Bureau of Statistics does not or ceases to publish the index, then CPIM will mean an index to be determined by IPART.
- (c) The subtext (for example *sep2013*) when used in relation to CPIM in paragraph (a) above refers to the CPIM for the quarter and year indicated (in the example, the September quarter for 2013).

#### 1.5 Consumer Price Index (insurance)

(a)

$$CPIN_{1} = \frac{CPIN_{Sep2012} + CPIN_{Dec2012} + CPIN_{Mar2013} + CPIN_{Jun2013}}{CPIN_{Sep2011} + CPIN_{Dec2011} + CPIN_{Mar2012} + CPIN_{Jun2012}}$$

$$CPIN_{2} = \frac{CPIN_{Sep2013} + CPIN_{Dec2013} + CPIN_{Mar2014} + CPIN_{Jun2014}}{CPIN_{Sep2012} + CPIN_{Dec2012} + CPIN_{Mar2013} + CPIN_{Jun2013}}$$

$$CPIN_{3} = \frac{CPIN_{Sep2014} + CPIN_{Dec2014} + CPIN_{Mar2015} + CPIN_{Jun2015}}{CPIN_{Sep2013} + CPIN_{Dec2013} + CPIN_{Mar2014} + CPIN_{Jun2014}}$$

$$CPIN_{4} = \frac{CPIN_{Sep2015} + CPIN_{Dec2015} + CPIN_{Mar2016} + CPIN_{Jun2016}}{CPIN_{Sep2014} + CPIN_{Dec2014} + CPIN_{Mar2015} + CPIN_{Jun2015}}$$

- (b) CPIN means the consumer price index, insurance, index number for Sydney as published by the Australian Bureau of Statistics, or if the Australian Bureau of Statistics does not or ceases to publish the index, then CPIN will mean an index to be determined by IPART.
- (c) The subtext (for example *sep2013*) when used in relation to CPIN in paragraph (a) above refers to the CPIN for the quarter and year indicated (in the example, the September quarter for 2013).

Rural and Regional Bus Services IPART 19

#### 1.6 Bus capital costs

(a)

$$BCC_{1} = \frac{\left[CPI_{Sep2012} + CPI_{Dec2012} + CPI_{Mar2013} + CPI_{Jun2013}\right] * i_{1} * (1 + i_{1})^{144} / ((1 + i_{1})^{144} - 1)}{\left[CPI_{Sep2011} + CPI_{Dec2011} + CPI_{Mar2012} + CPI_{Jun2012}\right] * i_{0} * (1 + i_{0})^{144} / ((1 + i_{0})^{144} - 1)}$$

$$BCC_{2} = \frac{\left[CPI_{Sep2013} + CPI_{Dec2013} + CPI_{Mar2014} + CPI_{Jun2014}\right] * i_{2} * (1 + i_{2})^{144} / ((1 + i_{2})^{144} - 1)}{\left[CPI_{Sep2012} + CPI_{Dec2012} + CPI_{Mar2013} + CPI_{Jun2013}\right] * i_{1} * (1 + i_{1})^{144} / ((1 + i_{1})^{144} - 1)}$$

$$BCC_{3} = \frac{\left[CPI_{Sep2014} + CPI_{Dec2014} + CPI_{Mar2015} + CPI_{Jun2015}\right] * i_{3} * (1 + i_{3})^{144} / ((1 + i_{3})^{144} - 1)}{\left[CPI_{Sep2013} + CPI_{Dec2013} + CPI_{Mar2014} + CPI_{Jun2014}\right] * i_{2} * (1 + i_{2})^{144} / ((1 + i_{2})^{144} - 1)}$$

$$BCC_4 = \frac{\left[CPI_{Sep2015} + CPI_{Dec2015} + CPI_{Mar2016} + CPI_{Jun2016}\right] * i_4 * (1 + i_4)^{144} / ((1 + i_4)^{144} - 1)}{\left[CPI_{Sep2014} + CPI_{Dec2014} + CPI_{Mar2015} + CPI_{Jun2015}\right] * i_3 * (1 + i_3)^{144} / ((1 + i_3)^{144} - 1)}$$

Where:

**i** is the Reserve Bank of Australia's business indicator rate, weighted average of credit outstanding, for loans of less than \$2 million (as set out in 'Table D8 – Bank Lending to Business' of the Reserve Bank's Statistical Tables) or, if the Reserve Bank does not or ceases to publish the data, then i will mean an interest rate to be determined by IPART.

$$i_{0} \text{ is } \frac{i_{Sep2011} + i_{Dec2011} + i_{Mar2012} + i_{Jun2012}}{48}$$

$$i_{1} \text{ is } \frac{i_{Sep2012} + i_{Dec2012} + i_{Mar2013} + i_{Jun2013}}{48}$$

$$i_{2} \text{ is } \frac{i_{Sep2013} + i_{Dec2013} + i_{Mar2014} + i_{Jun2014}}{48}$$

$$i_{3} \text{ is } \frac{i_{Sep2014} + i_{Dec2014} + i_{Mar2015} + i_{Jun2015}}{48}$$

$$i_{4} \text{ is } \frac{i_{Sep2015} + i_{Dec2015} + i_{Mar2016} + i_{Jun2016G}}{48G}$$

CPI is as defined in clause 1.2 of Schedule 3.

(b) The subtext (for example <sub>Sep2013</sub>) when used in relation to CPI and i in paragraph (a) above refers to the CPI and i for the quarter and year indicated (in the example, the September quarter for 2013).

[Note: Bus capital costs are amortised over a twelve year period using a monthly formula.]

# 2 Interpretation

## 2.1 General provisions

In this determination:

- (a) headings are for convenience only and do not affect the interpretation of this determination;
- (b) a reference to a schedule, annexure, clause or table is a reference to a schedule, annexure, clause or table to this determination unless otherwise indicated;
- (c) words importing the singular include the plural and vice versa;
- (d) a reference to a law or statute includes regulations, rules, codes and other instruments under it and consolidations, amendments, reenactments or replacements of them;
- (e) where a word is defined, other grammatical forms of that word have a corresponding meaning;
- (f) a reference to a day is to a calendar day;
- (g) a reference to a person includes a company, partnership, joint venture, association, corporation, other body corporate or government agency;
- (h) a reference to an officer includes a reference to the officer who replaces him or her, or who substantially succeeds to his or her powers or functions; and
- (i) a reference to a body, whether statutory or not:
  - (1) which ceases to exist; or
  - (2) whose powers or functions are transferred to another body,

is a reference to the body which replaces it or which substantially succeeds to its powers or functions.

# 2.2 Explanatory notes, simplified outline, worked examples and clarification notice

- (a) Explanatory notes, simplified outlines and worked examples do not form part of this determination, but in the case of uncertainty may be relied on for interpretation purposes.
- (b) IPART may publish a clarification notice in the NSW Government Gazette to correct any manifest error in or to clarify any part of this determination. Such a clarification notice is taken to form part of this determination.

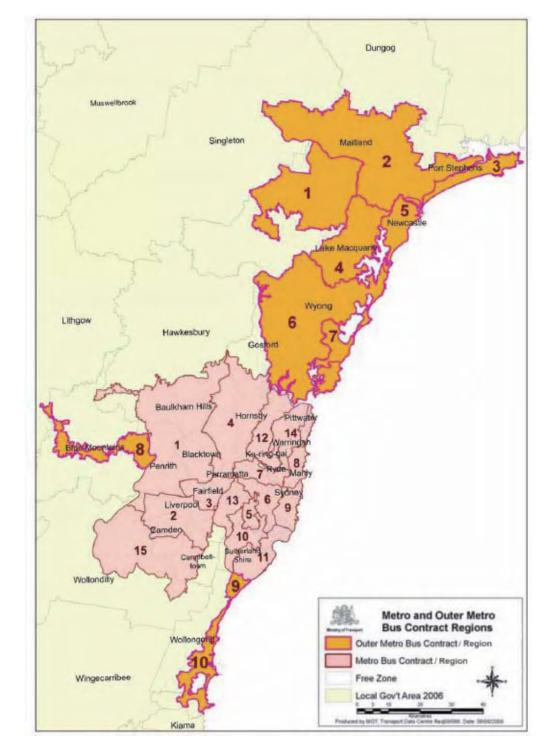
# 2.3 Fares inclusive of GST

Fares specified in this determination include GST.

Rural and Regional Bus Services IPART 21

Appendix

22 IPART Rural and Regional Bus Services



# A Metro and Outer Metro Contract Region Map

Rural and Regional Bus Services IPART 23

#### WORKERS COMPENSATION (CHIROPRACTIC FEES) ORDER 2013

under the

Workers Compensation Act 1987

I, Julie Newman, Chief Executive Officer of the WorkCover Authority of New South Wales, make the following Order pursuant to section 61 (2) of the Workers Compensation Act 1987.

Dated this 19th day of December 2012.

JULIE NEWMAN, Chief Executive Officer, WorkCover Authority

#### **Explanatory Note**

Treatment by a Chiropractor is one of the categories of medical and related treatment covered under the Workers Compensation Act 1987. This Order sets the maximum fees for which an employer is liable under the Act for treatment by a Chiropractor of an injured worker's work related injury.

Schedule A to this Order provides for maximum fees for Chiropractors generally. Schedule B to this Order provides higher maximum fee levels for WorkCover approved Chiropractors. WorkCover approved Chiropractors have participated in training courses approved or run by WorkCover.

This Order makes provision for Chiropractic Management Plans and the approval by workers compensation insurers of certain Chiropractic services. This Order makes provision for Chiropractic Management Plans and the approval by workers compensation insurers of certain Chiropractic services. Injured workers are not liable for the cost of any medical or related treatment. Employers are liable for the cost of treatment. Employers are only liable to pay the amounts for Chiropractic services set out in this order.

#### Workers Compensation (Chiropratic Fees) Order 2013

#### 1. Name of Order

This Order is the Workers Compensation (Chiropractic Fees) Order 2013.

#### 2. Commencement

This Order commences on 1 January 2013.

#### 3. Definitions

In this Order:

*Case Conference* means a face-to-face meeting or teleconference with any or all of the following parties: nominated treating doctor, workplace rehabilitation provider, employer, insurer, injured worker to discuss a worker's return to work plan and/or strategies to improve a worker's capacity for work. File notes of case conferences are to be documented in the Chiropractor's records indicating discussion and outcomes. This information may be required for invoicing purposes. Discussions between treating doctors and practitioners relating to treatment are considered a normal interaction between referring doctor and practitioner and are not to be charged as a case conference item.

Chiropractor means a Chiropractor registered under the Health Practitioner Regulation National Law (NSW) No. 86a.

*Chiropractic Management Plan* means a document used by the Chiropractor to indicate treatment timeframes and anticipated outcomes for an injured worker to the relevant workers compensation insurer.

A Chiropractic Management Plan provides the mechanism to request approval from the relevant workers compensation insurer for treatment beyond:

- (a) the initial eight (8) consultations (when an injured worker has not attended for any previous treatment of a physical nature for this injury) or
- (b) the initial consultation/treatment (when an injured worker has attended for previous treatment of a physical nature for this injury).

A Chiropractic Management Plan can request approval for up to an additional eight (8) chiropractic consultations unless otherwise approved by the insurer.

Chiropractic services refer to all treatment services provided by a Chiropractor and listed in Schedules A and B.

- *Complex treatment* means treatment related to complex pathology and clinical presentation including, but not limited to, extensive burns, complicated hand injuries involving multiple joints and tissues and some complex neurological conditions, spinal cord injuries, head injuries and major trauma. Provision of complex treatment requires pre-approval from the insurer. It is expected that only a small number of claimants will require treatment falling within this category.
- *Group/class intervention* occurs where a Chiropractor delivers a common service to more than one person at the same time. Examples are exercise and education groups. Maximum class size is six (6) participants. A Chiropractic Management Plan is required for each worker participant.

GST has the same meaning as in the New Tax System (Goods and Services Tax) Act 1999 (Cth).

*Home visit* applies in cases where, due to the effects of the injuries sustained, the worker is unable to travel. The home visit must be the best and most cost-effective option allowing the Chiropractor to travel to the worker's home to deliver treatment. Provision of home treatment requires pre-approval from the insurer.

*Initial consultation and treatment* means the first session provided by the Chiropractor in respect of an injury which includes:

- history taking,
- physical assessment,
- diagnostic formulation,
- goal setting and planning treatment,
- treatment/service,
- clinical recording,
- communication with referrer, and
- preparation of a Chiropractic Management Plan when indicated.
- *Normal practice* means premises in or from which a Chiropractor regularly operates a chiropractic practice and treats patients. It also includes facilities where service may be delivered on a regular or contract basis.
- *Report Writing* occurs when a Chiropractor is requested by the insurer to compile a written report other than the Chiropractic Management Plan, providing details of the worker's treatment, progress and work capacity. The insurer must provide pre-approval for such a service. Payment will not be made in advance of receipt of the report.
- Standard consultation and treatment means treatment sessions provided subsequent to the Initial consultation and includes:
  - re-assessment,
  - treatment/service,
  - clinical recording, and
  - preparation of a Chiropractic Management Plan.

The Act means the Workers Compensation Act 1987.

- *Travel* occurs when the most appropriate clinical management of the patient requires the Chiropractor to travel away from their normal practice. Travel costs do not apply where the Chiropractor provides contracted service to facilities such as a private hospital, hydrotherapy pool, workplace or gymnasium. Where multiple patients are being treated in the same visit, it is expected that the travel charge will be divided accordingly. The insurer must provide pre-approval for such a service.
- *Two distinct areas* means where two separate compensable injuries or conditions are assessed and treated and where treatment applied to one condition does not affect the symptoms of the other injury e.g. neck condition plus post fracture wrist. It does not include a condition with referred symptoms to another area.

WorkCover means the WorkCover Authority of New South Wales.

- *WorkCover approved Chiropractor* means a Chiropractor who has, either before or after the commencement of this Order, by a date notified by WorkCover, been approved by WorkCover to provide Chiropractic services and, at the time of providing the service, has a current, active WorkCover approval number
- *Work Related Activity assessment, consultation and treatment* means a one hour session provided on a one to one basis for Work Related Activity delivered to a patient that is new to the practice and includes:
  - review of the previous treatment,
  - · assessment of current condition including functional status,
  - goal setting,
  - treatment/work related activity planning,
  - · clinical recording,
  - · communication with key parties, and
  - preparation of a management plan when indicated.

#### 4. Application of Order

This Order applies to treatment provided on or after 1 January 2013 whether it relates to an injury received before, on or after that date.

#### 5. Maximum fees for chiropractic treatment generally

- (1) The maximum fee amount for which an employer is liable under the Act for treatment of an injured worker by a Chiropractor, being treatment of a type specified in Column 1 of Schedule A to this Order, is the corresponding amount specified in Column 2 of that Schedule.
- (2) If it is reasonably necessary for a Chiropractor to provide treatment of a type specified in any of items CHX005, CHX006, CHX071, CHX072 or CHX073 in Schedule A at the worker's home, the maximum fee amount for which an employer would otherwise be liable under the Act for that type of treatment is increased by an amount calculated at the rate per kilometre (for the number of kilometres of travel reasonably involved) specified for item CHX009 in Column 2 of Schedule A.
- (3) This clause does not apply to treatment by a WorkCover approved Chiropractor.

#### 6. Higher maximum fees for treatment by WorkCover approved Chiropractors

- (1) The maximum fee amount for which an employer is liable under the Act for treatment of an injured worker by a Chiropractor, who is a WorkCover approved Chiropractor, being treatment of a type specified in Column 1 of Schedule B to this Order, is the corresponding amount specified in Column 2 of that Schedule.
- (2) If it is reasonably necessary for a Chiropractor to provide treatment of a type specified in any of items CHA005, CHA006, CHA071, CHA072 or CHA073 in Schedule B at the worker's home, the maximum fee amount for which an employer would otherwise be liable under the Act for that type of treatment is increased by an amount calculated at the rate per kilometre (for the number of kilometres of travel reasonably involved) specified for item CHA009 in Column 2 of Schedule B.

#### 7. Goods and Services Tax

- (1) Chiropractic treatment services provided by a Chiropractor directly to a worker are GST free.
- (2) Case conference, report writing and travel services provided by a Chiropractor are subject to GST.

Item	Column 1 Type of Treatment	Column 2 Maximum Amount (\$) (excl GST)
Normal Practice	, ·	·
CHX001	Initial consultation and treatment	50
CHX002	Standard consultation and treatment	40
CHX031	Initial consultation and treatment of two (2) distinct areas	75
CHX032	Standard consultation and treatment of two (2) distinct areas	60
CHX033	Complex treatment	80
CHX010	Group/class intervention	30/participant
CHX004	Spine X-rays performed by a Chiropractor	99.20
Home Visit		
CHX005	Initial consultation and treatment	62
CHX006	Standard consultation and treatment	50
CHX071	Initial consultation and treatment of two (2) distinct areas	94
CHX072	Standard consultation and treatment of two (2) distinct areas	75
CHX073	Complex treatment	100
Other	·	·
CHX081	Case conference	100/hour
CHX082	Report writing	100 (maximum)
CHX009	Travel	1.00 per kilometre

### SCHEDULE A – Maximum fees for Chiropractors generally

Item	Column 1 Type of Treatment	Column 2 Maximum Amount (\$) (excl GST)
Normal Practice		
CHA001	Initial consultation and treatment	84.70
CHA002	Standard consultation and treatment	70.90
CHA031	Initial consultation and treatment of two (2) distinct areas	126.20
CHA032	Standard consultation and treatment of two (2) distinct areas	106.90
CHA033	Complex treatment	141.70
CHA010	Group/class intervention	50.30/participant
CHA004	Spine X-rays performed by a Chiropractor	127.80
Home Visit		·
CHA005	Initial consultation and treatment	103.10
CHA006	Standard consultation and treatment	82.40
CHA071	Initial consultation and treatment of two (2) distinct areas	152.00
CHA072	Standard consultation and treatment of two (2) distinct areas	130.10
CHA073	Complex treatment	167.40
Other		
CHA081	Case conference, Report writing	167.40/hour 167.40 (maximum)
CHA082	Work Related Activity assessment, consultation and treatment	167.40 (maximum)
CHA009	Travel	1.55/kilometre

#### SCHEDULE B - Maximum fees for WorkCover approved Chiropractors

#### WORKERS COMPENSATION (COUNSELLING FEES) ORDER 2013

under the

Workers Compensation Act 1987

I, Julie Newman, Chief Executive Officer of the WorkCover Authority of New South Wales, make the following Order pursuant to section 61 (2) of the Workers Compensation Act 1987.

Dated this 19th day of December 2012.

JULIE NEWMAN, Chief Executive Officer, WorkCover Authority

#### **Explanatory Note**

Treatment by a Counsellor is one of the categories of medical and related treatment covered under the Workers Compensation Act 1987. This Order sets the maximum fees for which an employer is liable under the Act for treatment by Counsellor of an injured worker's work related injury.

This Order makes provision for Psychology/Counselling Management Plans and the approval by workers compensation insurers of certain Counselling services. No fees are payable for counselling treatment provided by a person who is not a WorkCover approved Counsellor. Injured workers are not liable for the cost of any medical or related treatment. Employers are liable for the cost of treatment. Employers are only liable to pay the amounts for Counselling services set out in this order.

#### Workers Compensation (Counselling Fees) Order 2013

#### 1. Name of Order

This order is the Workers Compensation (Counselling Fees) Order 2013.

#### 2. Commencement

This Order commences on 1 January 2013.

#### 3. Definitions

#### In this Order:

- *Case Conference* means a face-to-face meeting or teleconference with any or all of the following parties nominated treating doctor, workplace rehabilitation provider, employer, insurer, injured worker to discuss a worker's return to work plan and/or strategies to improve a worker's capacity for work. File notes of case conferences are to be documented in the Counsellor's records indicating discussion and outcomes. This information may be required for invoicing purposes. Discussions between treating doctors and practitioners relating to treatment are considered a normal interaction between referring doctor and practitioner and are not to be charged as a case conference item.
- *Counselling services* refer to all counselling services delivered by a WorkCover approved Counsellor and each service is to be billed according to Schedule A.

Counsellor means a WorkCover approved Counsellor.

*Group intervention* occurs where a Counsellor delivers a common service to more than one person at the same time, for example; Group Therapy. Maximum class size is six (6) participants. A Psychology/Counselling Management Plan is required for each worker.

GST has the same meaning as in the New Tax System (Goods and Services Tax) Act 1999 (Cth).

*Initial consultation* means the first session provided by the WorkCover approved Counsellor in respect of an injury and may include:

- history taking
- assessment
- goal setting and treatment planning
- treatment
- clinical recording
- communication with referrer and insurer.

The service is one to one for the entire session.

- *Psychology/Counselling Management Plan* means the document used by the Counsellor to indicate treatment timeframe and anticipated outcomes for an injured worker to the relevant workers compensation insurer. A Psychology/ Counselling Management Plan provides the mechanism to request approval from the relevant workers compensation insurer for up to six (6) consultations after the first six sessions have been provided.
- **Report writing** occurs when a Counsellor is requested by the insurer to compile a written report, other than the management plan, providing details of the worker's treatment, progress and work capacity. The insurer must provide pre-approval for such a service. Payment will not be made in advance of receipt of the report.

*Standard consultation* means a session provided subsequent to the Initial consultation by the WorkCover approved Counsellor in respect of an injured worker and may include:

reassessment

- treatment
- clinical recording and preparation of a management plan (if required).
- The service is one to one for the entire session.

The Act means the Workers Compensation Act 1987.

*Travel* occurs when the most appropriate management of the injured worker requires the Counsellor to travel away from their normal practice. Travel costs do not apply where the Counsellor provides contracted service to facilities such as a private hospital or workplace. The insurer must provide pre-approval for such a service.

WorkCover means the WorkCover Authority of New South Wales.

*WorkCover approved Counsellor* means a counsellor who has, either before or after the commencement of this Order, by a date notified by WorkCover, been approved by WorkCover to provide counselling services and, at the time of providing the service, has a current, active WorkCover approval number.

#### 4. Application of Order

This Order applies to treatment provided on or after 1 January 2013, whether it relates to an injury received before, on or after that date.

#### 5. Maximum fees for Counselling services

- (1) The maximum fee amount for which an employer is liable under the Act for treatment of an injured worker by a Counsellor, being treatment of a type specified in Column 1 of Schedule A to this Order, is the corresponding amount specified in Column 2 of that Schedule.
- (2) If it is reasonably necessary for a Counsellor to provide treatment of a type specified in any of items COU002, COU003 or COU005 in Schedule A at a place other than the usual practice, the maximum fee amount for which an employer would otherwise be liable under the Act for that type of treatment is increased by an amount calculated at the rate per kilometer (for the number of kilometers of travel reasonably involved) specified for item COU006 in Column 2 of Schedule A.

#### 6. Goods and Services Tax (GST)

Counselling services provided by a Counsellor are subject to GST.

Item	Column 1 Type of Treatment	Column 2 Maximum Amount (\$) (excl GST)
COU002	Initial consultation	148.50
COU003	Standard consultation	133.00
COU004	Report Writing	133.00/hour (max 1 hour)
COU005	Case Conferencing	133.00/hour pro rata
COU006	Travel	1.55 per kilometre
COU007	Group	42.20/participant

SCHEDULE A - Maximun	n fees for counsellors
----------------------	------------------------

#### WORKERS COMPENSATION (EXERCISE PHYSIOLOGY FEES) ORDER 2013

under the

Workers Compensation Act 1987

I, Julie Newman, Chief Executive Officer of the WorkCover Authority of New South Wales, make the following Order pursuant to section 61 (2) of the Workers Compensation Act 1987.

Dated this 19th day of December 2012.

JULIE NEWMAN, Chief Executive Officer, WorkCover Authority

#### **Explanatory Note**

Treatment by a remedial gymnast is one of the categories of medical and related treatment covered under the Workers Compensation Act 1987. For the purposes of this Order, the term remedial gymnast is interchangeable with Exercise Physiologist. This Order sets the maximum fees for which an employer is liable under the Act for treatment by an Exercise Physiologist of an injured worker's work related injury.

This Order makes provision for Exercise Physiology Management Plans and the approval by workers compensation insurers of certain Exercise Physiology services. No fees are payable for Exercise Physiology services provided by a person who is not a WorkCover approved Exercise Physiologist. Injured workers are not liable for the cost of any medical or related treatment. Employers are liable for the cost of treatment. Employers are only liable to pay the amounts for Exercise Physiology services set out in this order.

#### Workers Compensation (Exercise Physiology Fees) Order 2013

#### 1. Name of Order

This order is the Workers Compensation (Exercise Physiology Fees) Order 2013.

#### 2. Commencement

This Order commences on 1 January 2013.

#### 3. Definitions

In this Order:

*Case Conference* means a face-to-face meeting or teleconference with any or all of the following parties – nominated treating doctor, workplace rehabilitation provider, employer, insurer, injured worker – to discuss a worker's return to work plan and/or strategies to improve a worker's capacity for work. File notes of case conferences are to be documented in the exercise physiologist's records indicating discussion and outcomes. This information may be required for invoicing purposes. Discussions between treating doctors and practitioners relating to treatment are considered a normal interaction between referring doctor and practitioner and are not to be charged as a case conference item.

Exercise physiologist means a WorkCover approved Exercise Physiologist.

- *Exercise Physiology Management Plan* means the document used by the Exercise Physiologist to indicate treatment timeframe and anticipated outcomes for an injured worker to the relevant workers compensation insurer. An Exercise Physiology Management Plan provides the mechanism to request approval from the relevant workers compensation insurer for up to eight (8) consultations. If treatment is ongoing a further Exercise Physiology Management Plan must be submitted and approved before treatment can be delivered and in each such case approval can only be given for up to eight (8) consultations.
- *Exercise Physiology services* refers to all services delivered by a WorkCover approved Exercise Physiologist and each service is to be billed according to Schedules A and B. Exercise Physiology services are limited to clinical exercise prescription, instruction and supervision, health education and exercise-based lifestyle and behaviour modification services.
- *Group/class intervention* occurs where an Exercise Physiologist delivers the same service that is, the same exercise and instruction, to more than one person at the same time. Maximum class size is six (6) participants. An Exercise Physiology Management Plan is required for each worker.

GST has the same meaning as in the New Tax System (Goods and Services Tax) Act 1999 (Cth).

*Initial consultation and treatment* means the first session provided by the Exercise Physiologist in respect of an injury which is of one hour duration, provided on a one to one basis for the entire consultation and includes:

- history taking
- physical assessment
- goal setting and planning treatment
- treatment/service
- clinical recording
- communication with referrer
- preparation of a management plan when indicated.

- *Normal practice* means premises in or from which an Exercise Physiologist regularly operates an exercise physiology practice and treats patients. It also includes facilities where service may be delivered on a regular or contract basis such as a hydrotherapy pool, gymnasium, private hospital or workplace.
- **Reduced supervision treatment** occurs where an Exercise Physiologist delivers a service, which may or may not be the exact same exercise and instruction, to more than one person at the same time. Maximum number of persons per session is three (3), with the exercise physiologist-to-patient ratio being one-to-one for at least 30% of the session time.
- **Report writing** occurs when an Exercise Physiologist is requested by the insurer to compile a written report, other than the Exercise Physiology management plan, providing details of the worker's treatment, progress and work capacity. The insurer must provide pre-approval for such a service. Payment will not be made in advance of receipt of the report.
- Standard consultation and treatment means one-to-one treatment sessions for one hour provided subsequent to the Initial consultation and includes:
  - re-assessment,
  - treatment,
  - recording of notes and
  - preparation of a Exercise Physiology Management Plan when indicated.

The Act means the Workers Compensation Act 1987.

*Travel* occurs when the most appropriate management of the patient requires the Exercise Physiologist to travel away from their normal practice. Travel costs do not apply where the Exercise physiologist provides contracted service to facilities such as a private hospital, hydrotherapy pool, workplace or gymnasium. Where multiple patients are being treated in the same visit, it is expected that the travel charge will be divided accordingly. The insurer must provide pre-approval for such a service.

WorkCover means the WorkCover Authority of New South Wales.

*WorkCover approved Exercise Physiologist* means an Exercise Physiologist who has, either before or after the commencement of this Order, by a date notified by WorkCover, been approved by WorkCover to provide Exercise Physiology services and, at the time of providing the service, has a current, active WorkCover approval number.

#### 4. Application of Order

This Order applies to treatment provided on or after 1 January 2013, whether it relates to an injury received before, on or after that date.

#### 5. Maximum fees for exercise physiology treatment

- (1) The maximum fee amount for which an employer is liable under the Act for treatment of an injured worker by a Exercise Physiologist, being treatment of a type specified in Column 1 of Schedule A to this Order, is the corresponding amount specified in Column 2 of that Schedule.
- (2) If it is reasonably necessary for a Exercise physiologist to provide treatment of a type specified in any of items EPA001 to EPA004 in Schedule A at a place other than the usual practice, the maximum fee amount for which an employer would otherwise be liable under the Act for that type of treatment is increased by an amount calculated at the rate per kilometre (for the number of kilometres of travel reasonably involved) specified for item EPA008 in Column 2 of Schedule A.

#### 6. Goods and Services Tax

Exercise physiology services are subject to GST.

Item	Column 1 Type of Treatment	Column 2 Maximum Amount (\$) (excl GST)
EPA001	Initial consultation and treatment	133.70
EPA002	Standard consultation and treatment	133.70
EPA003	Reduced supervision treatment	58.40
EPA004	Group/class intervention	42.60/participant
EPA005	Additional expenses	As agreed with insurer
EPA006	Case conference	133.70/hour
EPA007	Report writing	133.70 (maximum)
EPA008	Travel	1.55/kilometre

SCHEDULE A – Maximum fees for Exercise physiologists

#### WORKPLACE INJURY MANAGEMENT AND WORKER'S COMPENSATION (INDEPENDENT CONSULTANTS) FEES ORDER 2013

under the

Workplace Injury Management and Workers Compensation Act 1998

I, Julie Newman, Chief Executive Officer of the WorkCover Authority of New South Wales, make the following Order pursuant to section 339 of the Workplace Injury Management and Workers Compensation Act 1988.

Dated this 19th day of December 2012.

JULIE NEWMAN, Chief Executive Officer, WorkCover Authority

#### Workplace Injury Management and Workers Compensation (Independent Consultants) Fees Order 2013

#### 1. Name of Order

This Order is the Workplace Injury Management and Workers Compensation (Independent Consultants) Fees Order 2013.

#### 2. Commencement

This Order commences on 1 January 2013.

#### 3. Definitions

In this Order:

GST means the goods and services tax payable under the GST Law.

GST Law has the same meaning as in the A New Tax System (Goods and Services Tax) Act 1999 (Cth).

- *Independent Consultant* means an allied health practitioner approved by WorkCover for the purposes of providing independent consultations.
- *Independent Consultation* means a review of the treatment provided by an allied health practitioner in consultation with the treating allied health practitioner for the purposes of determining whether treatment is reasonably necessary and may include review of relevant documentation, discussion with the allied health practitioner, interview and examination of the injured worker and provision of a report.

The Act means the Workplace Injury Management and Workers Compensation Act 1998.

WorkCover means the WorkCover Authority of New South Wales.

#### 4. Application of Order

This order only applies to Independent physiotherapy, psychology, counselling, chiropractic and osteopathy Consultants services provided on or after 1 January 2013, whether it relates to an injury received before, on or after that date.

#### 5. Fees for Independent Consultants

- (a) This clause applies to maximum fees, which may be charged and recovered by Independent Consultants.
- (b) For the purposes of section 339 of the Act, the maximum fee for provision of services in respect of the provision of any report for use in connection with a claim for compensation or an appearance as a witness in proceedings before the Workers Compensation Commission or a court in connection with a claim for compensation is as set out in Schedule 1.

#### 6. Goods and Services Tax

Services provided by an Independent Consultant are subject to GST.

#### SCHEDULE 1

Item	Service description fee	Maximum fee (\$) (excl GST)
IIN101	Independent Consultation (may include assessment, interview, examination, discussion and report)	197.10per hour
IIN101	Cancellation with notice of 2 business days or more	98.60
IIN101	Non-attendance or cancellation with less than 2 business days' notice	197.10

under the

Workers Compensation Act 1987

I, Julie Newman, Chief Executive Officer of the WorkCover Authority of New South Wales, make the following Order, pursuant to section 61 (2) of the Workers Compensation Act 1987.

Dated this 19th day of December 2012.

JULIE NEWMAN, Chief Executive Officer, WorkCover Authority

#### **Explanatory Note**

Treatment by a registered osteopath is one of the categories of medical and related treatment covered under the Workers Compensation Act 1987. This Order sets the maximum fees for which an employer is liable under the Act for treatment by an Osteopath of an injured worker's work related injury.

Schedule A to this Order provides for maximum fees for osteopaths generally. Schedule B to this Order provides higher maximum fee levels for WorkCover approved Osteopaths. WorkCover approved Osteopaths have participated in training courses approved or run by WorkCover.

This Order makes provision for Osteopathy Management Plans and the approval by workers compensation insurers of certain Osteopathy services. Injured workers are not liable for the cost of any medical or related treatment. Employers are liable for the cost of treatment. Employers are only liable to pay the amounts for Osteopathy services set out in this order.

#### Workers Compensation (Osteopathy Fees) Order 2013

#### 1. Name of Order

This Order is the Workers Compensation (Osteopathy Fees) Order 2013.

#### 2. Commencement

This Order commences on 1 January 2013.

#### 3. Definitions

In this Order:

- *Case Conference* means a face-to-face meeting or teleconference with any or all of the following parties -nominated treating doctor, workplace rehabilitation provider, employer, insurer, injured worker to discuss a worker's return to work plan and/or strategies to improve a worker's capacity for work. File notes of case conferences are to be documented in the Osteopath's records indicating discussion and outcomes. This information may be required for invoicing purposes. Discussions between treating doctors and practitioners relating to treatment are considered a normal interaction between referring doctor and practitioner and are not to be charged as a case conference item.
- *Complex treatment* means treatment related to complex pathology and clinical presentation including, but not limited to, extensive burns, complicated hand injuries involving multiple joints and tissues and some complex neurological conditions, spinal cord injuries, head injuries and major trauma. Provision of complex treatment requires pre-approval from the insurer. It is expected that only a small number of claimants will require treatment falling within this category.
- *Group/class intervention* occurs where an Osteopath delivers a common service to more than one person at the same time. Examples are exercise and education groups. Maximum class size is six (6) participants. An Osteopathy Management Plan is required for each worker participant.

GST has the same meaning as in the New Tax System (Goods and Services Tax) Act 1999 (Cth).

- *Home visit* applies in cases where, due to the effects of the injuries sustained, the worker is unable to travel. The home visit must be the best and most cost-effective option allowing the Osteopath to travel to the worker's home to deliver treatment. Provision of home treatment requires pre-approval from the insurer.
- *Initial consultation and treatment* means the first session provided by the Osteopath in respect of an injury which includes:
  - history taking,
  - physical assessment,
  - diagnostic formulation,
  - goal setting and planning treatment,
  - treatment/service,
  - clinical recording,
  - communication with referrer, and
  - preparation of a management plan when indicated.

*Normal practice* means premises in or from which an Osteopath regularly operates an Osteopathy practice and treats patients. It also includes facilities where service may be delivered on a regular or contract basis such as a gymnasium, private hospital or workplace.

Osteopath means an osteopath registered under the Health Practitioner Regulation National Law (NSW) No. 86a.

- **Osteopathy Management Plan** means the document used by the Osteopath to indicate treatment timeframe and anticipated outcomes for an injured worker to the relevant workers compensation insurer. An osteopathy management plan provides the mechanism to request approval from the relevant workers compensation insurer for treatment beyond:
  - (a) the initial eight (8) consultations (when an injured worker has not attended for any previous treatment of a physical nature for this injury) or
  - (b) the initial consultation/treatment (when an injured worker has attended for previous treatment of a physical nature for this injury).

An Osteopathy Management Plan can request approval for up to an additional eight (8) osteopathy consultations unless otherwise approved by the insurer.

Osteopathy refers to all treatment services provided by an Osteopath and listed in Schedules A and B.

- *Report Writing* occurs when an Osteopath is requested by the insurer to compile a written report, other than the Osteopathy Management Plan, providing details of the worker's treatment, progress and work capacity. The insurer must provide pre-approval for such a service. Payment will not be made in advance of receipt of the report.
- Standard consultation and treatment means treatment sessions provided subsequent to the Initial consultation and includes:
  - re-assessment,
  - intervention/treatment,
  - clinical recording, and
  - preparation of a Osteopathy Management Plan when indicated.

The Act means the Workers Compensation Act 1987.

- *Travel* occurs when the most appropriate clinical management of the patient requires the osteopath to travel away from their normal practice. Travel costs do not apply where the osteopath provides contracted service to facilities such as a private hospital, workplace or gymnasium. Where multiple patients are being treated in the same visit, it is expected that the travel charge will be divided accordingly. The insurer must provide pre-approval for such a service.
- *Two distinct areas* means where two (2) separate compensable injuries or conditions are assessed and treated and where treatment applied to one condition does not affect the symptoms of the other injury e.g. neck condition plus post fracture wrist. It does not include a condition with referred symptoms to another area.

WorkCover means the WorkCover Authority of New South Wales.

- *WorkCover approved osteopath* means an Osteopath who has, either before or after the commencement of this Order, by a date notified by WorkCover, been approved by WorkCover to provide Osteopathy services and, at the time of the service, has a current, active WorkCover approval number
- *Work Related Activity* assessment, consultation and treatment means a one hour session provided on a one to one basis for work related activity delivered to a patient that is new to the practice and includes:
  - review of the previous treatment,
  - assessment of current condition including functional status,
  - goal setting,
  - treatment and work related activity planning
  - clinical recording,
  - communication with key parties, and
  - preparation of a management plan when indicated.

#### 4. Application of Order

This Order applies to treatment provided on or after 1 January 2013 whether it relates to an injury received before, on or after that date.

#### 5. Maximum fees for Osteopathy treatment generally

- (1) The maximum fee amount for which an employer is liable under the Act for treatment of an injured worker by an Osteopath, being treatment of a type specified in Column 1 of Schedule A to this Order, is the corresponding amount specified in Column 2 of that Schedule.
- (2) If it is reasonably necessary for an Osteopath to provide treatment of a type specified in any of items OSX007 to OSX011 in Schedule A at the worker's home, the maximum fee amount for which an employer would otherwise be liable under the Act for that type of treatment is increased by an amount calculated at the rate per kilometre (for the number of kilometres of travel reasonably involved) specified for item OSX014 in Column 2 of Schedule A.
- (3) This clause does not apply to treatment by a WorkCover approved Osteopath.

## 6. Higher maximum fees for WorkCover approved Osteopaths

- (1) The maximum fee amount for which an employer is liable under the Act for treatment of an injured worker by a osteopath, who is a WorkCover approved Osteopath, being treatment of a type specified in Column 1 of Schedule B to this Order, is the corresponding amount specified in Column 2 of that Schedule.
- (2) If it is reasonably necessary for a Osteopath to provide treatment of a type specified in any of items OSA007 to OSA011 in Schedule B at the worker's home, the maximum fee amount for which an employer would otherwise be liable under the Act for that type of treatment is increased by an amount calculated at the rate per kilometre (for the number of kilometres of travel reasonably involved) specified for item OSA014 in Column 2 of Schedule B.

# 7. Goods and Services Tax

- (1) Osteopathy services provided by a registered osteopath directly to the injured worker are GST free.
- (2) Case conference, report writing and travel services provided by an osteopath in relation to their treatment of a worker are subject to GST.

Item	Column 1 Type of Treatment	Column 2 Maximum Amount (\$) (excl GST)
Normal Practice		
OSX001	Initial consultation and treatment	50
OSX002	Standard consultation and treatment	40
OSX003	Initial consultation and treatment of two (2) distinct areas	75
OSX004	Standard consultation and treatment of two (2) distinct areas	60
OSX005	Complex treatment	80
OSX006	Group/class intervention	30/participant
Home Visit		
OSX007	Initial consultation and treatment	62
OSX008	Standard consultation and treatment	50
OSX009	Initial consultation and treatment of two (2) distinct areas	94
OSX010	Standard consultation and treatment of two (2) distinct areas	75
OSX011	Complex treatment	100
Other	· ·	1
OSX012	Case conference	100/hour
OSX013	Report writing	100 (maximum)
OSX014	Travel	1.00 per kilometre

SCHEDULE A – Maximum fees for Osteopaths generally

#### **OFFICIAL NOTICES**

Item	Column 1 Type of Treatment	Column 2 Maximum Amount (\$) (excl GST)
Normal Practice		
OSA001	Initial consultation and treatment	83.70
OSA002	Standard consultation and treatment	70.90
OSA003	Initial consultation and treatment of two (2) distinct areas	126.20
OSA004	Standard consultation and treatment of two (2) distinct areas	106.90
OSA005	Complex treatment	141.70
OSA006	Group/class intervention	50.30/participant
Home Visit		·
OSA007	Initial consultation and treatment	103.10
OSA008	Standard consultation and treatment	82.40
OSA009	Initial consultation and treatment of two (2) distinct areas	152.00
OSA010	Standard consultation and treatment of two (2) distinct areas	130.10
OSA011	Complex treatment	167.40
Other		
OSA012	Case conference, Report writing	167.40/hour 167.40 (maximum)
OSA013	Work Related Activity assessment, consultation and treatment	167.40 (maximum)
OSA014	Travel	1.55/kilometre

#### SCHEDULE B - Maximum fees for WorkCover approved Osteopaths

#### WORKERS COMPENSATION (PHYSIOTHERAPY FEES) ORDER 2013

under the

Workers Compensation Act 1987

I, Julie Newman, Chief Executive Officer of the WorkCover Authority of New South Wales, pursuant to section 61 (2) of the Workers Compensation Act 1987, make the following Order.

Dated this 19th day of December 2012.

JULIE NEWMAN, Chief Executive Officer, WorkCover Authority

#### **Explanatory Note**

Treatment by a Physiotherapist is one of the categories of medical and related treatment covered under the Workers Compensation Act 1987. This Order sets the maximum fees for which an employer is liable under the Act for treatment by a Physiotherapist of an injured worker's work related injury.

Schedule A to this Order provides for maximum fees for Physiotherapists generally. Schedule B to this Order provides higher maximum fee levels for WorkCover approved physiotherapists.

This Order makes provision for Physiotherapy Management Plans and the approval by workers compensation insurers of certain physiotherapy services. Injured workers are not liable for the cost of any medical or related treatment. Employers are liable for the cost of treatment. Employers are only liable to pay the amounts for physiotherapy services set out in this order.

#### Workers Compensation (Physiotherapy Fees) Order 2013

#### 1. Name of Order

This Order is the Workers Compensation (Physiotherapy Fees) Order 2013.

#### 2. Commencement

This Order commences on 1 January 2013.

#### 3. Definitions

In this Order:

- *Case Conference* means a face-to-face meeting or teleconference with any or all of the following parties nominated treating doctor, workplace rehabilitation provider, employer, insurer, injured worker to discuss a worker's return to work plan and/or strategies to improve a worker's ability to return to work. File notes of case conferences are to be documented in the physiotherapist's records indicating discussion and outcomes. This information may be required for invoicing purposes. Discussions between treating doctors and practitioners relating to treatment are considered a normal interaction between referring doctor and practitioner and are not to be charged as a case conference item.
- *Complex treatment* means treatment related to complex pathology and clinical presentation including, but not limited to, extensive burns, complicated hand injuries involving multiple joints and tissues and some complex neurological conditions, spinal cord injuries, head injuries and major trauma. Provision of complex treatment requires pre-approval from the insurer. It is expected that only a small number of claimants will require treatment falling within this category.
- *Group/class intervention* occurs where a physiotherapist delivers a common service to more than one person at the same time. Examples are aquatic physiotherapy classes and exercise groups. Maximum class size is six (6) participants. A physiotherapy management plan is required for each worker participant.

GST has the same meaning as in the New Tax System (Goods and Services Tax) Act 1999 (Cth).

- *Home visit* applies in cases where, due to the effects of the injuries sustained, the worker is unable to travel. The home visit must be the best and most cost-effective option allowing the physiotherapist to travel to the worker's home to deliver treatment. Provision of home treatment requires pre-approval from the insurer.
- *Initial consultation and treatment* means the first session provided by the physiotherapist in respect of an injury which includes:
  - history taking,
  - physical assessment,
  - diagnostic formulation,
  - goal setting and planning treatment,
  - treatment/service,
  - clinical recording,
  - communication with referrer, and
  - preparation of a management plan when indicated.

- *Normal practice* means premises in or from which a physiotherapist regularly operates a physiotherapy practice and treats patients. It also includes facilities where service may be delivered on a regular or contract basis such as a hydrotherapy pool, gymnasium, private hospital or workplace.
- *Physiotherapist* means a physiotherapist registered under the Health Practitioner Regulation National Law (NSW) No. 86a.
- *Physiotherapy management plan* means the document used by the physiotherapist to indicate treatment timeframe and anticipated outcomes for an injured worker to the relevant workers compensation insurer. A Physiotherapy Management Plan provides the mechanism to request approval from the relevant workers compensation insurer for treatment beyond:
- (a) the initial eight (8) consultations (when an injured worker has not attended for any previous treatment of a physical nature for this injury) or
- (b) the initial consultation/treatment (when an injured worker has attended for previous treatment of a physical nature for this injury).
- A Physiotherapy Management Plan can request approval for up to an additional eight (8) physiotherapy consultations unless otherwise approved by the insurer.

Physiotherapy services refers to all treatment services delivered by a Physiotherapist and listed in schedules A and B.

- *Report Writing* occurs when a Physiotherapist is requested by the insurer to compile a written report, other than the Physiotherapy Management Plan, providing details of the worker's treatment, progress and work capacity. The insurer must provide pre-approval for such a service. Payment will not be made in advance of receipt of the report.
- Standard consultation and treatment means treatment sessions provided subsequent to the Initial consultation and treatment and includes:
  - re-assessment,
  - intervention/treatment,
  - clinical recording, and
  - preparation of a Physiotherapy Management Plan when indicated.

The Act means the Workers Compensation Act 1987.

- *Travel* occurs when the most appropriate clinical management of the patient requires the physiotherapist to travel away from their normal practice. Travel costs do not apply where the Physiotherapist provides contracted service to facilities such as a private hospital, hydrotherapy pool, workplace or gymnasium. Where multiple patients are being treated in the same visit, it is expected that the travel charge will be divided accordingly. The insurer must provide pre-approval for such a service.
- *Two (2) distinct areas* means where two (2) entirely separate compensable injuries or conditions are assessed and treated and where treatment applied to one condition does not affect the symptoms of the other injury e.g. neck condition plus post fracture wrist. It does not include a condition with referred symptoms to another area.

WorkCover means the WorkCover Authority of New South Wales.

*WorkCover approved Physiotherapist* means a physiotherapist who has, either before or after the commencement of this Order, by a date notified by WorkCover, been approved by WorkCover to provide physiotherapy services and, at the time of providing the service, has a current, active WorkCover approval number.

*Work related activity assessment, consultation and treatment* means a one hour session provided on a one to one basis for a work related activity delivered to a patient that is new to the practice and includes:

- review of the previous treatment,
- assessment of current condition including functional status,
- goal setting,
- treatment planning/work related activity planning,
- clinical recording,
- communication with key parties, and
- preparation of a management plan when indicated.

#### 4. Application of Order

This Order applies to treatment provided on or after 1 January 2013 whether it relates to an injury received before, on or after that date.

#### 5. Maximum fees for physiotherapy treatment generally

- (1) The maximum fee amount for which an employer is liable under the Act for treatment of an injured worker by a physiotherapist, being treatment of a type specified in Column 1 of Schedule A to this Order, is the corresponding amount specified in Column 2 of that Schedule.
- (2) If it is reasonably necessary for a physiotherapist to provide treatment of a type specified in any of items PTX007 to PTX011 in Schedule A at the worker's home, the maximum fee amount for which an employer would otherwise be liable under the Act for that type of treatment is increased by an amount calculated at the rate per kilometre (for the number of kilometres of travel reasonably involved) specified for item PTX014 in Column 2 of Schedule A.
- (3) This clause does not apply to treatment by a WorkCover approved physiotherapist.

#### 6. Higher maximum fees for WorkCover approved physiotherapists

- (1) The maximum fee amount for which an employer is liable under the Act for treatment of an injured worker by a WorkCover approved physiotherapist, being treatment of a type specified in Column 1 of Schedule B to this Order, is the corresponding amount specified in Column 2 of that Schedule.
- (2) If it is reasonably necessary for a WorkCover approved physiotherapist to provide treatment of a type specified in any of items PTA007 to PTA011 in Schedule B at the worker's home, the maximum fee amount for which an employer would otherwise be liable under the Act for that type of treatment is increased by an amount calculated at the rate per kilometre (for the number of kilometres of travel reasonably involved) specified for item PTA014 in Column 2 of Schedule B.

#### 7. Goods and Services Tax

- (1) Physiotherapy treatment services provided by a Physiotherapist directly to a worker are GST free.
- (2) Case conference, report writing and travel services provided by a Physiotherapist in relation to treatment of a worker are subject to GST.

Item	Column 1 Type of Treatment	Column 2 Maximum Amount (\$) (excl GST)
Normal Practice		
PTX001	Initial consultation and treatment	50
PTX002	Standard consultation and treatment	40
PTX003	Initial consultation and treatment of two (2) distinct areas	75
PTX004	Standard consultation and treatment of two (2) distinct areas	60
PTX005	Complex treatment	80
PTX006	Group/class intervention	30/participant
Home Visit		
PTX007	Initial consultation and treatment	62
PTX008	Standard consultation and treatment	50
PTX009	Initial consultation and treatment of two (2) distinct areas	94
PTX010	Standard consultation and treatment of two (2) distinct areas	75
PTX011	Complex treatment	100
Other		
PTX012	Case conference	100/hour
PTX013	Report writing	100 (maximum)
PTX014	Travel	1.00 per kilometre

#### SCHEDULE A - Maximum fees for Physiotherapists generally

#### **OFFICIAL NOTICES**

Item	Column 1 Type of Treatment	Column 2 Maximum Amount (\$) (excl GST)
Normal Practice		
PTA001	Initial consultation and treatment	83.70
PTA002	Standard consultation and treatment	70.90
PTA003	Initial consultation and treatment of two (2) distinct areas	126.20
PTA004	Standard consultation and treatment of two (2) distinct areas	106.90
PTA005	Complex treatment	141.70
PTA006	Group/class intervention	50.30/participant
Home Visit		
PTA007	Initial consultation and treatment	103.10
PTA008	Standard consultation and treatment	82.40
PTA009	Initial consultation and treatment of two (2) distinct areas	152.00
PTA010	Standard consultation and treatment of two (2) distinct areas	130.10
PTA011	Complex treatment	167.40
Other		
PTA012	Case conference, Report writing	167.40/hour 167.40 (maximum)
PTA013	Work Related Activity assessment, consultation and treatment	167.40 (maximum)
PTA014	Travel	1.55/kilometre

#### SCHEDULE B - Maximum fees for WorkCover approved Physiotherapists

#### WORKERS COMPENSATION (PSYCHOLOGY FEES) ORDER 2013

under the

Workers Compensation Act 1987

I, Julie Newman, Chief Executive Officer of the WorkCover Authority of New South Wales, pursuant to section 61 (2) of the Workers Compensation Act 1987, make the following Order.

Dated this 19th day of December 2012.

JULIE NEWMAN, Chief Executive Officer, WorkCover Authority

#### **Explanatory Note**

Treatment by a psychologist is one of the categories of medical and related treatment covered under the Workers Compensation Act 1987. This Order sets the maximum fees for which an employer is liable under the Act for treatment by a psychologist of an injured worker's work related injury.

This Order makes provision for Psychology/Counselling Management Plans and the approval by workers compensation insurers of certain Psychology services. No fees are payable for psychology treatment provided by a person who is not a WorkCover approved Psychologist.

Injured workers are not liable for the cost of any medical or related treatment. Employers are liable for the cost of treatment. Employers are only liable to pay the amounts for Psychology services set out in this order.

#### Workers Compensation (Psychology Fees) Order 2013

#### 1. Name of Order

This order is the Workers Compensation (Psychology Fees) Order 2013.

#### 2. Commencement

This Order commences on 1 January 2013.

#### 3. Definitions

In this Order:

*Case Conference* means a face-to-face meeting or teleconference with any or all of the following parties – nominated treating doctor, workplace rehabilitation provider, employer, insurer, injured worker – to discuss a worker's return to work plan and/or strategies to improve a worker's ability to return to work. File notes of case conferences are to be documented in the Psychologists' records indicating discussion and outcomes. This information may be required for invoicing purposes. Discussions between treating doctors and practitioners relating to treatment are considered a normal interaction between referring doctor and practitioner and are not to be charged as a case conference item.

*Group intervention* occurs where a Psychologist delivers a common service to more than one person at the same time, for example; Group Therapy. Maximum class size is six (6) participants. A Psychology/Counselling Management Plan is required for each worker.

GST has the same meaning as in the New Tax System (Goods and Services Tax) Act 1999 (Cth).

*Initial consultation* means the first session provided by the WorkCover approved Psychologist in respect of an injury and may include:

- history taking
- assessment
- goal setting and treatment planning
- treatment
- clinical recording
- communication with referrer and insurer.
- The service is one to one for the entire session.

Psychologist means a WorkCover approved Psychologist.

- *Psychology/Counselling Management Plan* means the document used by the Psychologist to indicate treatment timeframe and anticipated outcomes for an injured worker to the relevant workers compensation insurer. A Psychology/Counselling Management Plan provides the mechanism to request approval from the relevant workers compensation insurer for up to six (6) consultations after the first six (6) sessions have been provided.
- *Psychology* refers to all treatment services delivered by a WorkCover approved Psychologist and each service is to be billed according to Schedule A.
- **Report writing** occurs when a Psychologist is requested by the insurer to compile a written report, other than the Management Plan, providing details of the worker's treatment, progress and work capacity. The insurer must provide pre-approval for such a service. Payment will not be made in advance of receipt of the report.

*Standard consultation* means a session provided subsequent to the Initial consultation by the WorkCover approved Psychologist in respect of an injured worker and may include:

- reassessment
- treatment
- clinical recording and preparation of a management plan (if required)
- The service is one to one for the entire session.

The Act means the Workers Compensation Act 1987.

*Travel* occurs when the most appropriate management of the injured worker requires the Psychologist to travel away from their normal practice. Travel costs do not apply where the Psychologist provides contracted service to facilities such as a private hospital or workplace. The insurer must provide pre-approval for such a service.

WorkCover means the WorkCover Authority of New South Wales.

*WorkCover approved Psychologist* means a Psychologist who has, either before or after the commencement of this Order, by a date notified by WorkCover, been approved by WorkCover to provide Psychology services and, at the time the service is provided, has a current, active WorkCover approval number.

#### 4. Application of Order

This Order applies to treatment provided on or after 1 January 2013, whether it relates to an injury received before, on or after that date.

#### 5. Maximum fees for Psychology treatment

- (1) The maximum fee amount for which an employer is liable under the Act for treatment of an injured worker by a Psychologist, being treatment of a type specified in Column 1 of Schedule A to this Order, is the corresponding amount specified in Column 2 of that Schedule.
- (2) If it is reasonably necessary for a Psychologist to provide treatment of a type specified in any of items PSY001, PSY002 or PSY004 in Schedule A at a place other than the usual practice, the maximum fee amount for which an employer would otherwise be liable under the Act for that type of treatment is increased by an amount calculated at the rate per kilometre (for the number of kilometres of travel reasonably involved) specified for item PSY005 in Column 2 of Schedule A.

#### 6. Goods and Services Tax

- (1) Psychology treatment services provided by a Psychologist directly to the injured worker are GST free.
- (2) Case conference, report writing and travel services provided by a Psychologist in relation to treatment of an injured worker are subject to GST.

Item	Column 1 Type of Treatment	Column 2 Maximum Amount (\$) (excl GST)
PSY001	Initial consultation	199.50
PSY002	Standard consultation	166.30
PSY003	Report Writing	166.30/hour (max 1 hour)
PSY004	Case Conferencing	166.30/hour pro rata
PSY005	Travel	1.55 per kilometre
PSY006	Group	49.90/participant

#### WORKERS COMPENSATION (REMEDIAL MASSAGE THERAPY SERVICES FEES) ORDER 2013

under the

Workers Compensation Act 1987

I, Julie Newman, Chief Executive Officer of the WorkCover Authority of New South Wales, make the following Order pursuant to section 61 (2) of the Workers Compensation Act 1987.

Dated this 19th day of December 2012.

JULIE NEWMAN, Chief Executive Officer, WorkCover Authority

#### **Explanatory Note**

Treatment by a "masseur" is one of the categories of medical and related treatment covered under the Workers Compensation Act 1987. For the purposes of this Order, the term masseur is interchangeable with Remedial Massage Therapist. This Order sets the maximum fees for which an employer is liable under the Act for reasonably necessary treatment by a WorkCover approved Remedial Massage Therapist of an injured worker's work related injury.

This Order makes provision for Remedial Massage Therapy Management Plans and the approval by workers compensation insurers of certain remedial massage therapy services. Injured workers are not liable for the cost of any medical or related treatment. Employers are liable for the cost of treatment. Employers are only liable to pay the amounts for Remedial Massage Therapy services set out in this order.

#### Workers Compensation (Remedial Massage Therapy Services Fees) Order 2013

#### 1. Name of Order

This Order is the Workers Compensation (Remedial Massage Therapy Services Fees) Order 2013.

#### 2. Commencement

This Order commences on 1 January 2013.

#### 3. Definitions

In this order:

GST has the same meaning as in the New Tax System (Goods and Services Tax) Act 1999 (Cth).

Remedial Massage Therapist means a WorkCover approved remedial massage therapist.

**Remedial Massage Therapy Management Plan** means the document used by the Remedial Massage Therapist to indicate treatment timeframe and anticipated outcomes for an injured worker to the relevant workers compensation insurer. A Remedial Massage Therapy Management Plan provides the mechanism to request approval from the relevant workers compensation insurer for treatment beyond:

- (a) the initial five (5) consultations (when an injured worker has not attended for any previous treatment of a physical nature for this injury) or
- (b) the initial consultation/treatment (when an injured worker has attended for previous treatment of a physical nature for this injury).
- A *Remedial Massage Therapy Management Plan* can request approval for up to an additional five (5) consultations unless otherwise approved by the insurer.
- *Remedial Massage Therapy services* refers to treatment services provided by a WorkCover approved remedial massage therapist and is limited to soft tissue massage targeting specific musculoskeletal injuries.

The Act means the Workers Compensation Act 1987.

WorkCover means the WorkCover Authority of New South Wales.

*WorkCover approved Remedial Massage Therapist* means a Remedial Massage Therapist who who has, either before or after the commencement of this Order, by a date notified by WorkCover, who has, either before or after the commencement of this Order, by a date notified by WorkCover, been approved by WorkCover to provide Remedial Massage Therapy services and, at the time the service is provided, has a current, active WorkCover approval number.

#### 4. Application of Order

This Order applies to treatment provided on or after 1 January 2013, whether it relates to an injury received before, on or after that date.

#### 5. Maximum fees for remedial massage therapy

- (1) The maximum fee amount for which an employer is liable under the Act for treatment of an injured worker by a Remedial Massage Therapist, being treatment of a type specified in Column 1 of Schedule A to this Order, is the corresponding amount specified in Column 2 of that Schedule.
- (2) No fees are payable for remedial massage therapy provided by a person who is not a WorkCover approved Remedial Massage Therapist.

### 6. Goods and Services Tax (GST)

Remedial massage therapy services are subject to GST.

SCHEDULE A – Maximum fees for WorkCover approved Remedial Mas	sage Therapists
---	-----------------

Item	Column 1 Type of Treatment	Column 2 Maximum Amount (\$) (excl GST)
RMA 001	Consultation and treatment (60 minutes duration)	\$72.90
RMA 002	Consultation and treatment (45 minutes duration)	\$54.70
RMA 003	Consultation and treatment (30 minutes duration)	\$36.50

#### WORKPLACE INJURY MANAGEMENT AND WORKERS COMPENSATION (INJURY MANAGEMENT CONSULTANTS FEES) ORDER 2013

#### under the

Workplace Injury Management and Workers Compensation Act 1998

I, Julie Newman, Chief Executive Officer of the WorkCover Authority of New South Wales, make the following Order pursuant to section 339 of the Workplace Injury Management and Workers Compensation Act 1998.

Dated this 19th day of December 2012.

JULIE NEWMAN, Chief Executive Officer, WorkCover Authority

#### Workplace Injury Management and Workers Compensation (Injury Management Consultants Fees) Order 2013

#### Part 1 Preliminary

#### 1. Name of Order

This Order is the Workplace Injury Management and Workers Compensation (Injury Management Consultants Fees) Order 2013.

#### 2. Commencement

This Order commences on 1 January 2013.

#### 3. Definitions

In this Order:

GST means the goods and services tax payable under the GST Law; and

GST Law has the same meaning as in the A New Tax System (Goods and Services Tax) Act 1999 (Cth).

- *Late attendance* means that the worker or interpreter arrives unreasonably late, to the degree that a full examination is prevented from being conducted in the time allocated.
- *Injury Management Consultant* is a Medical Practitioner approved by the WorkCover Authority under section 45A of the Act to perform the functions as outlined in the WorkCover Guidelines on Injury Management Consultants (2012).
- *Medical Practitioner* means a person registered under the Health Practitioner Regulation National Law (NSW) No. 86a in the medical profession, who is approved by the WorkCover Authority of New South Wales as an Injury Management Consultant under section 45A of the Act.

The Act means the Workplace Injury Management and Workers Compensation Act 1998.

#### 4. Application of Order

This Order applies to all Injury Management Consultant services provided on or after the commencement date of this Order, whether it relates to an injury received before, on, or after that date.

#### Part 2 Fees for Injury Management Consultants

#### 5. Maximum Fees for Injury Management Consultants

- a) For the purposes of section 339 of the Act, the maximum hourly fee for the provision of services by an Injury Management Consultant in connection with a claim for compensation or work injury damages is as set out in Schedule 1; and
- b) An Injury Management Consultant may not charge for more than 3 hours of work in the absence of express written agreement in advance from the relevant insurer or the Workers Compensation Commission.
- c) An Injury Management Consultant may charge a cancellation fee specified in item IIN106 where a worker provides 2 working days notice of cancellation.
- d) An Injury Management Consultant may charge a cancellation fee specified in item IIN107 where a worker provides less than 2 working days notice of cancellation, fails to attend their scheduled appointment, or the worker (or interpreter) attends unreasonably late preventing a full examination being conducted.
- e) An Injury Management Consultant's report is to be provided to the referrer within 10 working days of the examination, or in the case where no examination has been conducted, within 10 working days of the request having been received, or within a different timeframe if agreed between the parties. Payment for reports will not be made in advance of receipt of the report.
- f) The incorrect use of payment classification codes can result in penalties, including the medical provider being asked to repay monies to WorkCover that the provider has incorrectly received.

#### 6. Goods and Services Tax

(1) An amount fixed by this Order is exclusive of GST. An amount fixed by this Order may be increased by the amount of any GST payable in respect of the service to which the cost relates, and the cost so increased is taken to be the amount fixed by this Order. This clause does not permit an Injury Management Consultant to charge or recover more than the amount of GST payable in respect of the service to which the cost relates.

Payment Classification Code	Service description	Fee
IIN105	Assessments, examinations, file reviews, discussions and reports	\$296.20 per hour to a maximum of 3 hours (unless authorised in advance by the insurer or Workers Compensation Commission).
IIN106	Cancellation with 2 working days notice	\$148.10
IIN107	Cancellation with less than 2 working days notice, non attendance at scheduled appointment or unreasonably late attendance by worker or interpreter that prevents full examination being conducted	\$296.20
IIN108	Examination conducted with the assistance of an interpreter	\$370.30 per hour (examination only). Discussions with other parties and report to be charged under IIN105 at \$296.20 per hour.

#### SCHEDULE 1 – Rates for Injury Management Consultants

# WORKPLACE INJURY MANAGEMENT AND WORKERS COMPENSATION

#### (MEDICAL EXAMINATIONS AND REPORTS) ORDER 2013

#### under the

Workplace Injury Management and Workers Compensation Act 1998

I, Julie Newman, Chief Executive Officer of the WorkCover Authority of New South Wales, make the following Order pursuant to section 339 of the Workplace Injury Management and Workers Compensation Act 1998.

Dated this 19th day of December 2012.

JULIE NEWMAN, Chief Executive Officer, WorkCover Authority

#### Workplace Injury Management and Workers Compensation (Medical Examinations and Reports) Order 2013

#### Part 1 Preliminary

#### 1. Name of Order

This Order is the Workplace Injury Management and Workers Compensation (Medical Examinations and Reports) Order 2013.

#### 2. Commencement

This Order commences on 1 January 2013.

#### 3. Definitions

In this Order:

The Act means the Workplace Injury Management and Workers Compensation Act 1998;

Approved Medical Specialist means an Approved Medical Specialist appointed by the President of the Workers Compensation Commission conducting an examination as part of dispute resolution proceedings at the Workers Compensation Commission. Schedules 3 and 4 of this Order apply.

*File Review* means a review of the file when the practitioner is able to provide a report on the basis of a file review alone. *GST* means the goods and services tax payable under the GST Law;

GST Law has the same meaning as in the A New Tax System (Goods and Services Tax) Act 1999 (Cth);

*Guidelines* mean the WorkCover Guidelines on Independent Medical Examinations and Reports current at the time;

- *Late attendance* means that the worker or interpreter arrives unreasonably late, to the degree that a full examination is prevented from being conducted in the time allocated.
- *Medical Examination Report* means an examination and report completed by an Independent Medical Examiner or a treating Medical Practitioner where additional information is required by either party to a current or potential dispute. For example, when there is lack of agreement regarding liability, causation, capacity for work or treatment between key parties and the Medical Practitioner is requested to provide their opinion, This does not include reports on the routine management of the worker's injury. Fees for this type of communication are included in the relevant treatment fees Order.

Medical Examination Reports may be requested to assist decision making on any part of the claim when the management reports available do not adequately address the issue. Schedules 1 and 2 of this Order apply.

Medical Examination Reports are categorised as follows:

- a. Standard Reports are reports relating solely to a single event or injury in relation to -
  - causation; or
  - capacity for work; or
  - treatment; or
  - simple permanent impairment assessment of one body system.
- b. Moderately Complex Reports are
  - reports relating to issues involving a combination of two of the following:
    - o causation
    - o capacity for work
    - o treatment
    - o simple permanent impairment assessment of one body system

or

• reports of simple permanent impairment assessment of two body systems or more than one injury to a single body system.

- c. Complex Reports are -
  - reports relating to issues involving a combination of 3 or more of the following:
    - o causation
    - o capacity for work
    - o treatment
    - o permanent impairment assessment of one body system

or

- a complex method of permanent impairment assessment on a single body system or multiple injuries involving more than one body system.
- Payment for reports will not be made in advance of receipt of the report.

*Medical Practitioner* means a person registered under the Health Practitioner Regulation National Law (NSW) No. 86a in the medical profession.

Senior Approved Medical Specialist means a Senior Approved Medical Specialist appointed by the President of the Workers Compensation Commission under section 320 (2A) of the Act. Schedule 5 of this Order applies.

#### 4. Application of Order

This Order applies to an examination or report provided on or after the commencement date of this Order, whether it relates to an injury received before, on or after that date.

#### Part 2 Fees for medical assessments

#### 5. Maximum fees for medical assessments

For the purposes of section 339 of the Act, the maximum fees for the provision of services by health service providers in connection with a claim for compensation or work injury damages is as follows:

- a. the rate of fees for a medical examination by General Practitioners as set out in Schedule 1,
- b. the rate of fees for a medical examination by Medical Specialists as set out in Schedule 2,
- c. the rate of fees for a medical examination carried out by an Approved Medical Specialist (AMS) on referral by the Workers Compensation Commission as set out in Schedule 3,
- d. the rate of fees for a medical examination carried out by an Approved Medical Specialist on an appeal panel as set out in Schedule 4.
- e. the incorrect use of medical assessments fees items can result in penalties, including the medical provider being asked to repay monies to WorkCover that the provider has incorrectly received.

#### 6. Goods and Services Tax

(1) An amount fixed by this Order is exclusive of GST. An amount fixed by this Order may be increased by the amount of any GST payable in respect of the service to which the cost relates, and the cost so increased is taken to be the amount fixed by this Order. This clause does not permit a Medical Practitioner to charge or recover more than the amount of GST payable in respect of the service to which the cost relates.

#### 7. Payments under Schedules 1 & 2

- (1) The party requesting a report as listed in these Schedules is to either:
  - a. agree the category of report being requested with the doctor in advance and confirm the request in writing indicating that payment will be made within 10 days of receipt of a properly completed report and invoice; or
  - b. pay in accordance with a contractual arrangement between the medical practice and the referring body on receipt of a properly completed tax invoice.

The contractual arrangement cannot agree to a fee above the maximum fee prescribed in this Order.

Schedules 1 and 2 apply to reports obtained for the purpose of proving or disproving an entitlement, or the extent of an entitlement to workers compensation or work injury damages. Schedules 1 and 2 do not apply to medical or related treatment reports. Fees for those reports (which usually contain questions to assist the insurer determine prognosis for recovery and timeframes for return to work) are fixed under section 61 of the Workers Compensation Act 1987.

(2) Fees fixed in these Schedules are recoverable only where the conditions for payment as set out in Part 3 of Schedule 6 of the Workers Compensation Regulation 2010 have been complied with.

Part 3 item 4 (which applies to a treating Medical Practitioner report) provides:

"If a claim or dispute is resolved whether before or after proceedings commenced:

Claimant

- a. nil fee payable, unless paragraph (b) applies, or
- b. fee allowed in accordance with any applicable fee Order where:
  - (i) request for report made to insurer; and

- (ii) either:
  - insurer does not provide report within 14 days, or
  - report supplied by insurer does not address the report requirements of the claimant, and
- (iii) report is served on insurer.

## Insurer:

a. fee allowed in accordance with any applicable fee Order.

Part 3 item 6 (which applies to clinical notes and records), provides conditions for payment in similar terms as above for item 4, but the period of time for an insurer to provide clinical records is fixed at 7 days. In accordance with section 339 of the Workplace Injury Management and Workers Compensation Act 1998, a Medical Practitioner is not entitled to be paid or recover any fee for providing a service that exceeds the fee fixed under this Order.

SCHEDIILE 1 Datas for Madia	al Examination by	Concrel Prestitioners
SCHEDULE 1 – Rates for Medic	ai Examination by	General Practitioners

Payment Classification Code	Service description	Fee
IMG001 or WIG001	Examination and report in accordance with the Guidelines – standard case (see definition of Medical Examination Report)	\$513.60
IMG002 or WIG002	Examination conducted with the assistance of an interpreter and report in accordance with Guidelines – standard case (see definition of Medical Examination Report)	\$573.60
IMG005 or WIG005	Cancellation with less than 2 working days' notice, non attendance at scheduled appointment or unreasonably late attendance by worker or interpreter that prevents full examination being conducted	\$126.00
IMG006 or WIG006	File Review and report	\$380.20
IMG007 or WIG007	Supplementary report where additional information is provided and requested	\$253.50
IMG008 or WIG008	Update examination and report of worker previously reviewed, where there is no intervening incident	\$320.20
IMG009 or WIG009	Travel	Reimbursed in accordance with the travelling allowances set out in Table 1 (Allowances) to Part B (Monetary Rates) of the Crown Employees (Public Service Conditions of Employment) Award 2009

## SCHEDULE 2 - Rates for Medical Examination by Medical Specialists

Payment Classification Code	Service description	Fee
IMS001 or WIS001	Examination and report in accordance with the Guidelines – standard case (see definition of Medical Examination Report)	\$694.00
IMS002 or WIS002	Examination conducted with the assistance of an interpreter and report in accordance with Guidelines – standard case (see definition of Medical Examination Report)	\$866.60
IMS003 or WIS003	ENT report (includes audiological testing), in accordance with the Guidelines – standard case (see definition of Medical Examination Report)	\$694.00

# **OFFICIAL NOTICES**

Payment Classification Code	Service description	Fee
IMS031 or WIS031	ENT report (includes audiological testing) when examination conducted with the assistance of an interpreter and report in accordance with Guidelines – standard case (see definition of Medical Examination Report)	\$866.60
IMS004 or WIS004	Examination and report in accordance with the Guidelines – moderate complexity including ENT reports (see definition of Medical Examination Report)	\$1040.40
IMS005 or WIS005	Examination conducted with the assistance of an interpreter and report in accordance with Guidelines – moderate complexity including ENT reports (see definition of Medical Examination Report)	\$1214.20
IMS006 or WIS006	Examination and report in accordance with Guidelines – complex case (see definition of Medical Examination Report)	\$1380.30
IMS007 or WIS007	Examination conducted with the assistance of an interpreter and report in accordance with Guidelines – complex case (see definition of Medical Examination Report)	\$1728.00
IMS008 or WIS008	Examination and report in accordance with the Guidelines – psychiatric	\$1214.20
IMS081 or WIS081	Examination conducted with the assistance of an interpreter and report in accordance with the Guidelines – psychiatric	\$1520.10
IMS091 or WIS091	Cancellation with 2 working days' notice	\$174.00
IMS092 or WIS092	Cancellation with less than 2 working days' notice, non attendance at scheduled appointment or unreasonably late attendance by worker or interpreter that prevents full examination being conducted	\$348.00
IMS010 or WIS010	File Review and report	\$520.20
IMS011 or WIS011	Supplementary report where additional information is provided and requested	\$346.40
IMS012 or WIS012	Update examination and report of worker previously reviewed, where there is no intervening incident	\$513.80
IMS013 or WIS013	Travel	Reimbursed in accordance with the travelling allowances set out in Table 1 (Allowances) to Part B (Monetary Rates) of the Crown Employees (Public Service Conditions of Employment) Award 2009
IMS014 or WIS014	Consolidation of assessments from different medical specialists by Lead Assessor to determine total percentage whole person impairment	\$174.00

## SCHEDULE 3 - Rates for Approved Medical Specialists

These rates are payable to an Approved Medical Specialist on referral from the Workers Compensation Commission for the purpose of resolving a dispute

Service description	Fee
Examination and report in accordance with Workers Compensation Commission standards – standard case	\$1240.00
Examination and report in accordance with Workers Compensation Commission standards – multiple medical assessments eg. for permanent impairment and general medical disputes	\$1661.00
Ear, nose and throat, includes audiological testing	\$1453.70
Examination and report in accordance with the Workers Compensation Commission standards – psychiatric	\$2074.30
Cancellation with less than 7 calendar days' notice	\$413.40
Cancellation with less than 2 working days' notice, non attendance at scheduled appointment or unreasonably late attendance by worker or interpreter that prevents full examination being conducted	\$826.70
Consolidation of medical assessment certificates by Lead Assessor	\$413.40
Re-examination + medical assessment certificate or reconsideration at request of Commission	\$620.70
When interpreter present at examination	Plus \$212.60
Miscellaneous Fee at the discretion of the Registrar or delegate	\$413.40 per hour
Travel	Reimbursed in accordance with the travelling allowances set out in Table 1 (Allowances) to Part B (Monetary Rates) of the Crown Employees (Public Service Conditions of Employment) Award 2009.

SCHEDULE 4 – Rates for Approved Medical Specialists on Appeal Panels

These rates are payable to an Approved Medical Specialist when participating as a member of an Appeal Panel at the Workers Compensation Commission.

Service description	Fee
Assessment, initial telephone conference and decision on papers	\$826.70
Examination of worker and report by AMS	Fee as per Schedule 3 applies
Cancellation with less than 7 calendar days' notice	\$413.40
Cancellation with less than 2 working days' notice, non attendance at scheduled appointment or unreasonably late attendance by worker or interpreter that prevents full examination being conducted	\$826.80
Assessment, telephone conference, appeal hearing and decision	\$1867.00
Additional Hearing or teleconference when convened by Arbitrator	\$347.70 per hour
Travel	Reimbursed in accordance with the travelling allowances set out in Table 1 (Allowances) to Part B (Monetary Rates) of the Crown Employees (Public Service Conditions of Employment) Award 2009.

## SCHEDULE 5 – Rates for Senior Approved Medical Specialists

These rates are payable to Senior Approved Medical Specialists appointed by the Workers Compensation Commission.

Service Description	Fee
Provision of professional development to Approved Medical Specialists; input into relevant practice and procedures at the Workers Compensation Commission	\$536.50 per hour

## WORKERS COMPENSATION (MEDICAL PRACTITIONER FEES) ORDER 2013

under the

Workers Compensation Act 1987

I, Julie Newman, Chief Executive Officer of the WorkCover Authority of New South Wales, make the following Order pursuant to section 61 (2) of the Workers Compensation Act 1987.

Dated this 19th day of December 2012.

JULIE NEWMAN, Chief Executive Officer, WorkCover Authority

#### **Explanatory Note**

Treatment by a Medical Practitioner is one of the categories of medical or related treatment covered under the Workers Compensation Act 1987. This Order sets the maximum fees for which an employer is liable under the Act for treatment by a Medical Practitioner of an injured worker's work-related injury.

The effect of the Order is to prevent a Medical Practitioner from recovering from the injured worker or employer any extra charge for treatments covered by the Order.

In accordance with the Workers Compensation Legislation Amendment Act 2012, mental health treatment items AA905 and AA910 (as per the AMA List of Medical Services and Fees) require prior insurer approval. (Note: this prior approval requirement does not apply to workers exempt from the 2012 reforms: police officers, paramedics, fire fighters, volunteer bush fire fighters, emergency services volunteers, workers who make claims under the Dust Diseases Act 1942 or the Coal Insurance Act 2001).

The Order does not apply to services provided by a Specialist Surgeon.

The Order adopts the List of Medical Services and Fees published by the Australian Medical Association (AMA), except where specified in this Order. To bill an AMA item, a Medical Practitioner must be confident they have fulfilled the service requirements as specified in the item descriptor. Where a comprehensive item is used, separate items cannot be claimed for any of the individual items included in the comprehensive service.

The incorrect use of any item referred to in this Order can result in penalties, including the medical provider being asked to repay monies to WorkCover that the provider has incorrectly received.

## Workers Compensation (Medical Practitioner Fees) Order 2013

#### 1. Name of Order

This Order is the Workers Compensation (Medical Practitioner Fees) Order 2013

#### 2. Commencement

This Order commences on 1 January 2013.

#### 3. Definitions

In this Order:

- AMA List means the document entitled List of Medical Services and Fees published by the Australian Medical Association and dated 1 November 2012.
- Assistant at Operation means a Medical Practitioner, but only where an assistant's fee is allowed for in the Commonwealth Medical Benefits Schedule, or where indicated in the WorkCover Order or approved in advance by the insurer. An assistant fee may only be applicable for surgical procedures EA010 to MY115.

In accordance with NSW health policy (File No. C17061, Doc No.: PD2005\_018), assistant fees cannot be charged for WorkCover cases performed in a public hospital when the assistant is a Registrar. If the Registrar is on rotation to an approved private hospital, the relevant assistant fee may be charged. Payment of these fees is to be directed into a hospital or departmental trust fund account and the invoice should include details of this account. Workcover reserves the right to conduct an audit of assistant fee payments to ensure their proper distribution into the named trust fund.

*Certificate of Capacity* has the same meaning as in the Act.

GST means the goods and services tax payable under the GST Law.

GST Law has the same meaning as in the A New Tax System (Goods and Services Tax) Act 1999 (Cth).

*Medical Practitioner* means a person registered under the Health Practitioner Regulation National Law (NSW) No. 86a in the medical profession who is not a Specialist Surgeon.

*Out-of-hours services* only apply in an emergency where the clinic is not normally open at that time, and urgent treatment is provided. This fee is not to be utilised in the situation where a consultation is conducted within the advertised hours of a clinic.

*Specialist Surgeon* means a Medical Practitioner who holds a fellowship of the Royal Australasian College of Surgeons. *The Act* means the Workers Compensation Act 1987.

## 4. Application of Order

This Order applies to treatment provided on or after the commencement date of this Order, whether it relates to an injury received before, on, or after that date.

## 5. Maximum fees for Medical Practitioners

- (1) This clause applies to medical and related treatment provided by a Medical Practitioner in respect of which a fee is specified in the AMA List, except:
  - Medical services identified in the AMA List by AMA numbers AC500, AC510, AC520, AC530, AC600 and AC610 (Professional Attendances by a Specialist), if these medical services are provided by a Specialist Surgeon;
  - b. Medical services identified in the AMA List by AMA Numbers EA010 to MZ705 (Surgical Operations) if these medical services are provided by a Specialist Surgeon;
  - c. Medical services identified in the AMA List by AMA Number MZ900 (Assistant Surgeon's fee);
  - d. Medical services identified in the AMA List by AMA numbers OP200, OP210 and OP220 (magnetic resonance imaging MRI).
- (2) The maximum amount payable for magnetic resonance imaging (MRI) is:
  - \$700 for one region of the body or two contiguous regions of the body
  - \$1050 for three or more contiguous regions of the body, or two or more entirely separate regions of the body (eg. wrist and ankle).
- (3) The maximum amount payable for a Certificate of Capacity is \$22.20. This fee is payable only once per claim.
- (4) The maximum hourly rate payable to a General Practitioner is \$252.00 or \$21 per 5 minutes (plus GST). The maximum hourly rate payable to a Specialist is \$348.00 or \$29 per 5 minutes (plus GST). These rates may cover, for example, case conferences, visits to worksites and additional reports requested from treating doctors. These should be billed under the WorkCover payment classification code WCO002 and reflect the time taken (to the nearest 5 minutes) to deliver the service.
- Note: No fee is payable for liaison with other health providers involved in the treatment of the injured worker (eg. specialist Medical Practitioners, allied health practitioners) unless the communication is additional to that required for the management of patients with comparable injuries/conditions that are not work related.
- (5) The maximum fee for providing copies of medical records (including Specialist's notes and reports) is \$30 (for 33 pages or less) and an additional \$1.00 per page if more than 33 pages.
- (6) Subject to subclauses (1), (2), (3), (4), (5), and clause 7 (Nil fee for certain medical services), the maximum amount for which an employer is liable under the Act for any claim for medical or related treatment to which this clause applies is the fee listed, in respect of the medical or related treatment concerned, in the AMA List.

## 6. Specialist consultations

The initial Specialist consultation fee includes the first consultation and report to the referring General Practitioner, copied to the insurer.

The report will contain:

- a. The patient's diagnosis and present condition;
- b. The patient's capacity for work or for suitable employment;
- c. The need for treatment or additional rehabilitation; and
- d. Collateral conditions that are likely to impact on the management of the worker's condition (in accordance with privacy considerations).

In accordance with the Act, consultations with specialist medical practitioners beyond the initial consultation for the injury require prior approval by the insurer.

Additional reports requested that do not relate to the routine management of a worker's injury and are not required as part of a dispute or potential dispute should be billed under WCO002 at a rate of \$348.00/hour or \$29 per 5 minutes (plus GST) for Specialists. The hourly rate is to be pro-rated into 5 minute blocks to reflect the time taken to prepare the report. These reports may contain questions to assist the insurer determine prognosis for recovery and timeframes for return to work. If the report is requested as part of a current or potential dispute (for example, when there is lack of agreement regarding liability, causation, capacity for work or treatment between key parties and the treating medical practitioner is requested to provide their opinion), the Workplace Injury Management and Workers Compensation (Medical Examination and Reports) Order 2013 applies.

Payment will not be made in advance of receipt of any report.

## 7. Nil fee for certain medical services

The AMA List includes items that are not relevant to medical services provided to injured workers. As such, the fee set for the following items is nil:

a. General Practitioner – Urgent attendances after hours items (Medical services identified in the AMA List by AMA number AA007)

- All time based General Practitioner fees items (Medical services identified in the AMA List by AMA numbers AA190 – AA320)
- c. Enhanced primary care items (Medical services identified in the AMA List by AMA numbers AA501 AA850)
- d. All shared health summary items (Medical services identified in the AMA List by AMA numbers AA340 AA343)
- e. Telehealth items (Medical services identified in the AMA List by AMA numbers AA170 AA210 and AP050 AP105).
- Note: Whilst telephone consultations with injured workers do not attract a fee, video consultations are permissible when approved in advance by the insurer. Insurers will consider if the video consultation is reasonably necessary, appropriate and likely to be effective when making a decision whether to approve these services. Video consultation treatment services are to be paid in accordance with the consultation items in this Order.

No fee is payable for cancellation or non-attendance by a worker for treatment services with a Medical Practitioner.

## 8. Goods and Services Tax

(1) An amount fixed by this Order is exclusive of GST. An amount fixed by this Order may be increased by the amount of any GST payable in respect of the service to which the cost relates, and the cost so increased is taken to be the amount fixed by this Order. This clause does not permit a Medical Practitioner to charge or recover more than the amount of GST payable in respect of the service to which the cost relates.

## WORKERS COMPENSATION (ORTHOPAEDIC SURGEON FEES) ORDER 2013

under the

Workers Compensation Act 1987

I, Julie Newman, Chief Executive Officer of the WorkCover Authority of New South Wales, make the following Order pursuant to section 61 (2) of the Workers Compensation Act 1987.

Dated this 19th day of December 2012.

JULIE NEWMAN, Chief Executive Officer, WorkCover Authority

## **Explanatory Note**

Treatment by a medical practitioner who is an orthopaedic surgeon is a medical or related treatment covered under the Workers Compensation Act 1987. This Order sets the maximum fees for which an employer is liable under the Act for treatment by an orthopaedic surgeon of an injured worker's work-related injury.

The effect of the Order is to prevent an orthopaedic surgeon from recovering from the injured worker or employer any extra charge for treatments covered by the Order.

The Order adopts the items listed as Orthopaedic Procedures in the List of Medical Services and Fees published by the Australian Medical Association (AMA).

To bill an AMA item number a surgeon must be confident they have fulfilled the service requirements as specified in the item descriptor. Where a comprehensive item number is used, separate items should not be claimed for any of the individual items included in the comprehensive service.

Where only one service is rendered, only one item should be billed. Where more than one service is rendered on one occasion of service, the appropriate item for each discrete service may be billed, provided that each item fully meets the item descriptor. Where an operation comprises a combination of procedures which are commonly performed together and for which there is an AMA item that specifically describes the combination of procedures then only that item should be billed. The invoice should cover the total episode of treatment.

All surgical invoices must be accompanied by a detailed operation report clearly outlining the mechanism of injury, intra-operative findings and the procedures performed.

The incorrect use of AMA items can result in penalties, including the medical provider being asked to repay monies to WorkCover that the provider has incorrectly received.

## Workers Compensation (Orthopaedic Surgeon Fees) Order 2013

## 1. Name of Order

This Order is the Workers Compensation (Orthopaedic Surgeon Fees) Order 2013.

2. Commencement

This Order commences on 1 January 2013.

## 3. Definitions

In this Order (including Schedule A):

- *Aftercare visits* has the same meaning as in the AMA List and is covered by the surgical procedure fee during the first six weeks following the date of surgery or until wound healing has occurred. However, unrelated visits or incidental reasons for visits that are not regarded as routine aftercare should be explained with accounts rendered. The consulting surgeon will issue a "certificate" detailing the worker's capacity for work and anticipated after-care on discharge from hospital or after the first post injury consultation.
- Assistant at operation means a medical practitioner, but only where an assistant's fee is allowed for in the Commonwealth Medicare Benefits Schedule, or where indicated in the WorkCover schedule or approved in advance by the insurer. An assistant fee may only be applicable for surgical procedures EA010 to MY115.

In accordance with NSW health policy (File No. C17061, Doc No.: PD2005\_018), assistant fees cannot be charged for WorkCover cases performed in a public hospital when the assistant is a registrar. If the registrar is on rotation to an approved private hospital training rotation, the relevant assistant fee may be charged. Payment of these fees is to be directed into a hospital or departmental trust fund account and the invoice should include details of this account. Workcover reserves the right to conduct an audit of assistant fee payments to ensure their proper distribution into the named trust fund.

- AMA list means the document entitled List of Medical Services and Fees published by the Australian Medical Association and dated 1 November 2012.
- *Extended initial consultation* means a consultation involving significant multiple trauma or complex "red flag" spinal conditions (systemic pathology, carcinoma, infection, fracture or nerve impingement) involving a lengthy consultation and extensive physical examination.

GST means the goods and services tax payable under the GST Law; and

*GST Law* has the same meaning as in the A New Tax System (Goods and Services Tax) Act 1999 of the Commonwealth. *Initial consultation and report* covers the first consultation and the report to the referring General Practitioner and insurer

The report will contain:

- the patient's diagnosis and present condition;
- the patient's capacity for work or for suitable employment;
- the need for treatment or additional rehabilitation; and
- collateral conditions that are likely to impact on the management of the worker's condition (in accordance with privacy considerations).

Receipt of this information and "certificates" post treatment will provide sufficient information for insurers, employers and workplace rehabilitation providers to develop management plans.

- *Instrument fee* covers procedures where the surgeon supplies all the equipment or a substantial number of specialised instruments in exceptional circumstances and must be justified. This fee does not apply for all operations or if only incidental instruments (non critical) are supplied by the surgeon. Routine items such as loupes are not included.
- *Medical Practitioner* means a person registered under the Health Practitioner Regulation National Law (NSW) No. 86a in the medical profession.
- *Multiple operations or injuries* refers to situations that require two or more operations or for the treatment of two or more injuries carried out at the same time. The fee for the main procedure or injury is to be paid in full as per Schedule A and 75% of the charge specified in Schedule A for each additional item number or injury is payable, unless specifically listed in the Schedule as a multiple procedure item.
- *Opinion on file request* includes retrieval of a file from whatever source, reading time, and reporting where a request for such an opinion has been made in writing to the orthopaedic surgeon and in accordance with privacy principles. Fees for this service will not be pre-paid in whole or part.
- *Orthopaedic procedures* are those listed in the AMA list but do not include the cost of bandages, dressings, plaster of Paris bandages, splints, metallic fixation agents, and prosthetic implants which may be charged in addition to the fee set out in the Schedule A, if purchased by the surgeon. The fee for orthopaedic procedures includes aftercare visits.
- *Orthopaedic Surgeon* means a Medical Practitioner who is currently a Fellow of the Australian Orthopaedic Association or who is recognised by Medicare Australia as a specialist in orthopaedic surgery. It includes an orthopaedic surgeon who is a staff member at a public hospital providing services at the hospital.
- *Out of hours consultations* means call-outs to a public or private hospital or a private home for urgent cases before 8.00am or after 6:00pm. This fee is not to be utilised where a consultation is conducted for non-urgent cases outside of these hours.
- **Revision surgery** refers to a procedure carried out to correct earlier surgery. Only where the revision surgery is performed by a surgeon other than the original surgeon, shall it attract a fee of 50% of the amount for the principal procedure in the initial surgery, in addition to the fee payable for the new procedure, except where the new procedure is specified as a revision procedure in the AMA list.
- *Subsequent consultation* is a consultation not included in the normal aftercare that applies following surgery. The cost of the latter is included in the fee for the orthopaedic procedure.

The Act means the Workers Compensation Act 1987.

## 4. Application of Order

This Order applies to treatment provided on or after the commencement date of this Order, whether it relates to an injury received before, on or after that date.

## 5. Maximum fees for treatment by orthopaedic surgeon

- (1) The maximum fee amount for which an employer is liable under the Act for treatment of an injured worker by an Orthopaedic Surgeon, being treatment of a type specified in Column 1 of Schedule A to this Order, is the corresponding amount specified in Column 3 of that Schedule.
- (2) A fee charged by an Orthopaedic Surgeon for a patient's treatment (including the management of fractures and other conditions) will be in addition to the fee in Schedule A for the original examination and report.

## 6. Billing items for hand surgery (Schedule B)

Schedule B provides mandatory guidelines for billing items used in hand and wrist surgery only.

Table 1 details items that are not applicable to hand surgery procedures.

Table 2 details items with restricted application for hand surgery and where clinical justification is required that they are reasonably necessary given the circumstances of the case.

## 7. Billing items for shoulder and elbow surgery (Schedule C)

Schedule C provides mandatory guidelines that must be followed for billing items used in shoulder and elbow surgery only.

Any item number where the term "flag" is used in the Clinical Indication column highlights a potential exception that will require further justification. Should a surgeon seek an exception to the guidelines, the surgeon must provide a written explanation to support the request. Further expert medical opinion may be sought by WorkCover to assist with approving surgery requests or invoices.

## 8. GST

An amount fixed by this Order is exclusive of GST. An amount fixed by this Order may be increased by the amount of any GST payable in respect of the service to which the cost relates, and the cost so increased is taken to be the amount fixed by this Order. This clause does not permit a Medical Practitioner to charge or recover more than the amount of GST payable in respect of the service to which the cost relates.

## SCHEDULE A - Maximum Fees for Orthopaedic Surgeons

Item	Column 1 Type of service	Column 2 AMA Item(s)	Column 3 Maximum amount
Consu	ltations		
1.	Initial consultation and report	AC500 (MBS 104)	\$289.70
2.	Extended initial consultation and report	AC500 (MBS104)	\$399.20
3.	Subsequent consultation	AC510 (MBS 105)	\$199.60
4.	Out of hours consultation		\$167.40 in addition to consultation fee
Proced	lures		
5.	Orthopaedic procedures	ML005 (MBS 46300) to MY115 (MBS 50130)	150% of AMA Schedule
6.	Instrument fee	WCO003	\$199.60
7.	Assistant at operation	MZ900	\$334.80 or 20% of the fee for surgical procedures where the assistant fee applies, whichever is greater
8.	Multiple operations or injuries		Primary item number is to be paid in full, and additional item numbers at 75% of scheduled fee
9.	Aftercare visits		As per AMA Schedule
Insure	r/lawyer requests		
10	Opinion on file request		\$199.60
11.	Telephone requests		\$38.70 per 3-5 minute phone call
12.	Lost reports and reprints		\$135.20 per report
13.	Treating Specialist Report (where additional information that is not related to the routine injury management of the patient, is requested by either party to a potential or current dispute)		Please refer to the Workplace Injury Management and Workers Compensation (Medical Examinations and Reports) Order 2013 – Schedule 2
14.	Fees for providing copies of clinical notes and records		Please refer to the Workers Compensation (Medical Practitioners Fees) Order 2013 – Section 5 (5)

## SCHEDULE B - Billing Items used in Hand Surgery

# Table 1: Item numbers and descriptors no longer applicable to hand surgery procedures

CMBS item code	AMA item code	Descriptor	Reason for decline
Nil	CV233/ CV082	INJECTION OF AN ANAESTHETIC AGENT, ulnar, radial or median nerve of main trunk, one or more of, not being associated with a brachial plexus block MINOR NERVE BLOCK (specify type) to provide post operative pain relief (this does not include subcutaneous infiltration)	The MBS does not allow a claim for nerve blocks performed as a method of postoperative analgesia. Infiltration is included in both the anaesthetic schedule AND in the surgical item number fee if performed by the surgeon. This item can only be used in circumstances where a formal nerve block is performed by the surgeon as the only form of anaesthesia and no charge is raised for another anaesthetic service.

# NEW SOUTH WALES GOVERNMENT GAZETTE No. 130

CMBS item code	AMA item code	Descriptor	Reason for decline
45051	MG540	CONTOUR RECONSTRUCTION for pathological deformity, insertion of foreign implant (non biological but excluding injection of liquid or semisolid material) by open operation	This relates to the insertion of foreign implant for pathological deformity by an open operation i.e. facial reconstruction and was not intended for usage in hand surgery.
45445	MH480	FREE GRAFTING (split skin) as inlay graft to 1 defect including elective dissection using a mould (including insertion of and removal of mould)	The appropriate item number is MH490/45448.
47954	MR170	TENDON, repair of, not being a service to which another item in this Group applies	This item is from the orthopaedic group of item numbers. There already exist appropriate item numbers in the hand surgery section.
47966	MR210	TENDON OR LIGAMENT TRANSFER, not being a service to which another item in this Group applies	This item is from the orthopaedic group of item numbers. There already exist appropriate item numbers in the hand surgery section.
47969	MR220	TENOSYNOVECTOMY, not being a service to which another item in this Group applies	This item is from the orthopaedic group of item numbers. There already exist appropriate item numbers in the hand surgery section.
47972	MR230	TENDON SHEATH, open operation for tenovaginitis, not being a service to which another item in this Group applies	This item is from the orthopaedic group of item numbers. There already exist appropriate item numbers in the hand surgery section.
48403	MS015	PHALANX OR METATARSAL, osteotomy or osteectomy of, with internal fixation	This item is from the orthopaedic group of item numbers and relates to foot surgery only. There already exist appropriate item numbers in the hand surgery section.
50103	MY015	JOINT, arthrotomy of, not being a service to which another item in this Group applies	This item is from the orthopaedic group of item numbers. There already exist appropriate item numbers in the hand surgery section.
50104	MY025	JOINT, synovectomy of, not being a service to which another item in this Group applies	This item is from the orthopaedic group of item numbers. There already exist appropriate item numbers in the hand surgery section.
50109	MY045	JOINT, arthrodesis of, not being a service to which another item in this Group applies	This item is from the orthopaedic group of item numbers. There already exist appropriate item numbers in the hand surgery section.
50127	MY105	JOINT OR JOINTS, arthroplasty of, by any technique not being a service to which another item applies	This item is from the orthopaedic group of item numbers. There already exist appropriate item numbers in the hand surgery section.
60506	OF820	FLUOROSCOPY using a mobile image intensifier, in conjunction with a surgical procedure lasting less than 1 hour, not being a service to which another item in this table applies (R)	This item cannot be claimed for use of image intensification when operated by the surgeon in the absence of a radiographer.
60509	OF824	FLUOROSCOPY using a mobile image intensifier, in conjunction with a surgical procedure lasting 1 hour or more, not being a service associated with a service to which another item in this table applies (R)	This item cannot be claimed for use of image intensification when operated by the surgeon in the absence of a radiographer.
	900001	Workcover certificate	This is for general practitioners and not treating specialists.

CMBS item code	AMA item code	Descriptor	Clinical indication
105	AC510	Each attendance SUBSEQUENT to the first in a single course of treatment	Follow up consultations will not be paid within the 6 week period following a procedure as this is included in normal aftercare.
30023	EA075	WOUND OF SOFT TISSUE, traumatic, deep or extensively contaminated, debridement of, under general anaesthesia or regional or field nerve block, including suturing of that wound when performed (Assist.)	This item applies to heavily contaminated wounds and removal of devitalized tissue in deep wounds. The majority of clean lacerations in acute hand injuries will attract item number EA095/30029. Debridements are also not applicable when removing percutaneous wire fixation. There will be a limit of one debridement per digit.
30029	EA095	SKIN AND SUBCUTANEOUS TISSUE OR MUCOUS MEMBRANE, REPAIR OF WOUND OF, other than wound closure at time of surgery, not on face or neck, small (NOT MORE THAN 7CM IN LENGTH), involving deeper tissue, not being a service to which another item in Group 3.4 applies.	This item is for use in wound suture when no other vital tissue is involved. It cannot be used in conjunction with 30023 (EA075) for the same wound/zone of injury, nor when repair of a deeper structure is also performed and claimed for.
30223	EA755	LARGE HAEMATOMA, LARGE ABSCESS, CARBUNCLE, CELLULITIS OR SIMILAR LESION, requiring admission to hospital or day-hospital facility, INCISION WITH DRAINAGE OF (excluding aftercare)	This item cannot be used in conjunction with 30023 (EA075) for the same wound/zone of injury.
30238	EA825	FASCIA, DEEP, repair of, FOR HERNIATED MUSCLE	This item is rarely indicated and cannot be used in conjunction with: EA075/30023, MR240/47975, MR250/47978, MR260/47981.
33815/ 33818	ET560/ ET570	MAJOR ARTERY OR VEIN OF EXTREMITY, repair of wound of, with restoration of continuity, by lateral suture/MAJOR ARTERY OR VEIN OF EXTREMITY, repair of wound of, with restoration of continuity, by direct anastomosis	This item is applicable for repair of radial, ulnar or brachial arteries proximal to wrist crease.
39312	LN 740	NEUROLYSIS, internal (interfascicular) neurolysis of using microsurgical techniques	This item is never indicated in acute trauma. It is rarely indicated in elective surgery and is reserved for use in revision nerve decompression surgery. This item is not to be used in conjunction with MU400: Wrist carpal tunnel release (division of transverse carpal ligament), by open procedure.
39315	LN750	NERVE TRUNK, nerve graft to, (cable graft) including harvesting of nerve graft using microsurgical techniques	This item can only be charged once per named nerve trunk, regardless of the number and distal distribution of individual cables. This item cannot be used in conjunction with LN790, LN800 or LN810
39318	LN760	CUTANEOUS NERVE (including digital nerve), nerve graft to, using microsurgical techniques	This item cannot be used in conjunction with LN790, LN800 or LN810. This item cannot be used for prosthetic neural tubes or wraps. In this setting, LN 700 or LN710 are applicable.
39324	LN790/ 800	NEURECTOMY, NEUROTOMY or removal of tumour from superficial peripheral nerve, by open operation	This item cannot be used in conjunction with LN810.

Table 2: Item numbers with restricted application for hand surgery – clinical justification required

CMBS item code	AMA item code	Descriptor	Clinical indication
39330	LN810	NEUROLYSIS by open operation without transposition, not being a service associated with a service to which Item LN740 applies	This item is not for the identification of nerves during surgical exposure. It is not to be used in combination with LN700. This item is not to be used in conjunction with MU400: Wrist carpal tunnel release (division of transverse carpal ligament) by open procedure. However, LN810 and MU400 can be used together for combined open carpal tunnel release and cubital tunnel release surgery. This item is not to be used in conjunction with ML235 Tendon sheath of hand/wrist open operation for stenosing tenovaginitis.
45203	MH115	SINGLE STAGE LOCAL FLAP, where indicated to repair 1 defect, complicated or large, and excluding flap for male pattern baldness and excluding H-flap or double advancement flap	This item is rarely indicated in the hand and wrist as a large defect will not be readily amenable to a local flap reconstruction. It is not to be used for suturing of traumatic skin flaps.
45206	MH125	SINGLE STAGE LOCAL FLAP where indicated to repair 1 defect, on eyelid, nose, lip, ear, neck, hand, thumb, finger or genitals, excluding H-flap or double advancement flap	This item can only be used once for a z-plasty.
45500	MJ025	MICROVASCULAR REPAIR using microsurgical techniques, with restoration of continuity of artery or vein of distal extremity or digit	This item relates to microvascular repair of an artery or vein. This item will not be paid for repair of dorsal veins with volar skin intact, branches of digital arteries, branches of radial/ ulnar vessels and venae comitantes of major arteries. Microvascular repairs distal to the metacarpophalangeal joint will also require clinical documentation of appropriate surgical technique utilising an operating microscope.
45501/ 45502	MJ030/ MJ035	MICROVASCULAR ANASTOMOSIS of artery using microsurgical techniques, for re-implantation of limb or digit/ MICROVASCULAR ANASTOMOSIS of vein using microsurgical techniques, for re-implantation of limb or digit	These items specifically relate to replantation of limb and digit i.e. The amputated portion must be completely detached.
45503	MJ045	MICRO-ARTERIAL or MICRO- VENOUS graft using microsurgical techniques	This item includes the remuneration for harvesting the graft and performing any microvascular anastomoses to the graft.
45515	MJ075	SCAR, other than on face or neck, NOT MORE THAN 7 CMS IN LENGTH, revision of, as an independent procedure, where undertaken in the operating theatre of a hospital or approved day hospital facility, or where performed by a specialist in the practice of his or her specialty	This item cannot be used in conjunction with other items e.g. nerve repair, tendon repair, flap repair (i.e. intended to be an independent procedure).
45563	MJ245	NEUROVASCULAR ISLAND FLAP, including direct repair of secondary cutaneous defect if performed, excluding flap for male pattern baldness	This item is for a true island flap, elevated on a neurovascular pedicle for an existing traumatic defect. This item is not to be claimed for VY advancement flaps where MH125/45206 is applicable.

CMBS item code	AMA item code	Descriptor	Clinical indication
46325	ML105	CARPAL BONE replacement or resection arthroplasty using adjacent tendon or other soft tissue including associated tendon transfer or realignment when performed	This item is primarily intended for use in reconstruction for basal thumb arthritis. It is not approved for excision of the pisiform.
46327	ML115	INTER-PHALANGEAL JOINT or METACARPOPHALANGEAL JOINT, arthrotomy of	This item is not to be used in addition to EA075/30023 when arthrotomy is performed to facilitate joint lavage within an open wound.
46330	ML125	INTER-PHALANGEAL JOINT or METACARPOPHALANGEAL JOINT, ligamentous or capsular repair with or without arthrotomy	This item is only permitted for repair of named ligaments where preoperative or intraoperative findings document significant joint instability.
46333	ML135	INTER-PHALANGEAL JOINT or METACARPOPHALANGEAL JOINT, ligamentous repair of using free tissue graft or implant	This item is only permitted for repair of named ligaments using free grafts or alloplast where preoperative or intraoperative findings document significant joint instability. This item cannot be used for reattachment of ligament using a bone anchor. ML125/46330 is the approved number.
46336	ML145	INTER-PHALANGEAL JOINT or METACARPOPHALANGEAL JOINT, synovectomy, capsulectomy or debridement of, not being a service associated with any other procedure related to that joint	This item cannot be claimed in conjunction with any other item or procedure related to the joint. This item cannot be used in conjunction with EA075/30023.
46339	ML155	EXTENSOR tendons or FLEXOR tendons of hand or wrist synovectomy of	This item is <u>not</u> indicated for use with surgery for de Quervain's tenovaginitis ML235/46363 and is rarely indicated in routine carpal tunnel surgery.
46396	ML345	PHALANX or METACARPAL of the hand, osteotomy or osteectomy of	This item is applicable for removing excess bone formation in an <i>intact</i> bone. This is no longer to be applied to removal of loose pieces of bone in trauma or bone shortening for terminalisation or replantation. This is part of the debridement and is included in EA075/30023 if applicable.
46414	ML405	ARTIFICIAL TENDON PROSTHESIS, INSERTION OF in preparation for tendon grafting	Tenolysis (ML545, ML535 : 46450, 46453) or tenotomy (MR20047963) of the tendon to be grafted cannot be billed with this item.
46438	ML485	MALLET FINGER, closed pin fixation of	This item is not to be used in conjunction with MP005/47300
46450/ 46453	ML535/ ML545	EXTENSOR TENDON, TENOLYSIS OF, following tendon injury, repair or graft FLEXOR TENDON, TENOLYSIS OF, following tendon injury, repair or graft	These items are applicable for freeing tendons from scar following previous surgery or trauma. They are not indicated in an acute hand injury. ML545 cannot be claimed in conjunction with release of trigger finger.
46504	ML765	NEUROVASCULAR ISLAND FLAP, for pulp innervation	These items are only to be used for a heterodigital neurovascular island flap used to resurface pulp loss (e.g. Littler flap, first dorsal metacarpal artery or Kite flap).
46513/ 46516	ML795/ ML805	Digital nail of finger or thumb removal of	This item should not be used in association with nailbed repair (ML665/46486 or ML675/46489)

CMBS item code	AMA item code	Descriptor	Clinical indication
46516	ML805	DIGITAL NAIL OF FINGER This item is OR THUMB, removal of in the operating theatre of a hospital or approved day hospital facility	This item is not to be used in association with primary or secondary nail bed repair (ML665/46486, ML675/46489)
46522	ML825	FLEXOR TENDON SHEATH OF FINGER OR THUMB – open operation and drainage for infection	This item is applicable only for drainage of suppurative flexor tenosynovitis. It does not apply to washout of flexor sheath in acute injury.
47306	MP025	Distal PHALANX of FINGER or THUMB treatment of by open reduction	This item is not appropriate to be used in conjunction with ML665/46486 where a distal tuft fracture is manipulated into position.
47920	MR088	BONE GROWTH STIMULATOR, insertion of	This is only indicated where a mechanical bone growth stimulator has been inserted. It is not for the insertion of OP1 or other bone morphogenic proteins in the setting of hand surgery
47921	MR090	ORTHOPAEDIC PIN OR WIRE, insertion of, as an independent procedure	This item cannot be claimed when the k-wire has been used as part of fracture fixation.
47927	MR110	BURIED WIRE, PIN OR SCREW, 1 or more of, which were inserted for internal fixation purposes, removal of, in the operating theatre of a hospital or approved day hospital facility – per bone	This item applies for removal of <i>buried</i> k-wire. Where a k-wire or wires cross more than 2 bones, only 1 item number is claimable.
48239/ 47306	MR630/ MR640	BONE GRAFT (with or without internal fixation), not being a service to which another item in this Group applies	These items cannot be claimed in conjunction with fracture fixation numbers or the following item numbers : ML005, ML015, ML355, ML365, ML375, MR560-MR620.
48400	MS005	PHALANX, METATARSAL, ACCESSORY BONE OR SESAMOID BONE, osteotomy or osteectomy of, excluding services to which Item MX660 or MX670 applies	This item is only applicable to sesamoidectomy.
48406	MS025	FIBULA, RADIUS, ULNA, CLAVICLE, SCAPULA (other than acromion), RIB, TARSUS OR CARPUS, osteotomy or osteectomy of	This item <u>is</u> the appropriate number for excision of the pisiform. This item is <u>not</u> appropriate for simple removal of bone prominence, ostephytes or small quantities of excess bone.
49212	MU470	WRIST, arthrotomy of	This item is not to be used in conjunction with excision of primary or recurrent wrist ganglia. (ML725/46500,ML755/46503)
50106	MY035	JOINT, stabilisation of, involving 1 or more of: repair of capsule, repair of ligament or internal fixation, not being a service to which another item in this Group applies	This item is applicable for stabilization of CMC joints only.

Additional assistance:

- 1. Where questions arise in individual clinical situations supply of additional information will be considered to assist in determinations.
- 2. In an open fracture wound that requires debridement, a 50% loading for open fracture fixation can be applied. Debridement item 30023/EA075 is not to be used when applying this loading
- 3. After hours loading for cases only applies when a surgeon is called back to perform a procedure(s) in isolation rather than for cases scheduled after 6.00 pm on a weekday or a routine weekend operating list.

## Requirements for claims for payment

All claims for payment will need to be accompanied by the following

- 1. Detailed operation record including a description of the initial injury, structures that were repaired including the anatomic location and technique of repair.
- 2. Usage of any of the restricted item numbers (Table 2) should be accompanied by clinical justification in order to process the claim.
- 3. For any proposed surgery a list of proposed applicable item numbers will need to be provided prior to approval being given.
- 4. WorkCover reserves the right to insist on independent clinical assessment prior to the payment of invoices and approvals for surgical procedures.

## SCHEDULE C – Billing Items Used in Shoulder and Elbow Surgery

The Order adopts the WorkCover Qld Shoulder and Elbow Surgery Guidelines with minor modifications. These are outlined below and their use is mandatory when billing for shoulder and elbow surgery.

AMA/CMBS item code	Descriptor	Clinical indication			
	BONE GRAFTS				
MR550/48215	Humerus, bone graft to, with internal fixation				
MR640/48242	Bone graft, with internal fixation	Not being a service to which another item in this group applies			
MS005/48400	Phalanx, metatarsal, accessory bone or sesamoid bone, osteotomy or osteectomy of, excluding services to which item MX660 or MX670 applies, any of items MX660, MX670, MR130 or MR140 apply				
MS025/48406	Fibula, radius, ulna, clavicle, scapula (other than acromion), rib, tarsus or carpus, osteotomy or osteectomy of	Excluding services to which items MR130/47933 or MR140/47936 apply Not to be used in combination with MT770/48951 Flag if this item is used in combination with any other shoulder item codes (MT600/48900 to MT800/48960)			
MS035/48409	Fibula, radius, ulna, clavicle, scapula (other than acromion), rib, tarsus or carpus, osteotomy or osteectomy of, with internal fixation,	Excluding services to which items MR130/47933 or MR140/47936 apply Not to be used in combination with MT770/48951 Flag if this item is used in combination with any other shoulder items (MT600/48900 to MT800/48960)			
MS045/48412	HUMERUS, osteotomy or osteectomy of, excluding services to which items MR130 or MR140 apply	Flag if this item is used for tennis elbow surgery			
	SHO	ULDERS			
MT600/48900	Excision or coraco-acromial ligament or removal of calcium deposit from cuff or both	Open operation not arthroscopic Use of this item rarely seen in WorkCover NSW claims Flag if this item is used twice or more			
MT610/48903	Decompression of subacromial space by acromioplasty	Open operation, also known as open acromioplasty or subacromial decompression (SAD)			
MT620/48906	Repair of rotator cuff, including excision of coraco-acromial ligament	Known as open cuff repair without acromioplasty Not to be used in combination with MT600/48900. If MS025 is performed it cannot be used with MT770			
MT630/48909	Repair of rotator cuff, including decompression of subacromial space by acromioplasty	Known as open rotator cuff repair with acromioplasty with excision of AC joint Not being a service to which item MT610/48903 applies <b>Flag if this item is used with MX670/49851</b>			

AMA/CMBS item code	Descriptor	Clinical indication
MT640/48912	Shoulder arthrotomy	Use of this item rarely seen in WorkCover NSW claims Flag if this item is used in combination with any other item code for shoulder surgery
MT650/48915	Hemi-arthroplasty	Use of this item rarely seen in WorkCover NSW claims Maybe appropriate for shoulder fractures only
MT660/48918	Total replacement arthroplasty including rotator cuff repair	Use of this item rarely seen in WorkCover NSW claims
MT670/48921	Revision of total replacement arthroplasty	Use of this item rarely seen in WorkCover NSW claims
MT680/48924	Revision of total replacement arthroplasty with bone graft to scapula or humerus	Use of this item rarely seen in WorkCover NSW claims
MT690/48927	Removal of shoulder prosthesis	Use of this item rarely seen in WorkCover NSW claims
MT700/48930	Stabilisation for recurrent anterior/ posterior dislocation	Known as open shoulder stabilisation (including repair of labrum) If recurrent, treatment option: highly recommend looking in claimant's history to determine if surgery is to treat the aggravation or pre-existing condition
MT710/48933	Stabilisation for multidirectional dislocation	Mostly used for open procedures
MT720/48936	Synovectomy as an independent procedure	Use of this item rarely seen in WorkCover NSW claims Flag if this item is used in combination with any other item code
MT730/48939	Arthrodesis with synovectomy	Use of this item rarely seen in WorkCover NSW claims Flag if this item is used once or more
MT740/48942	Arthrodesis with synovectomy, removal of prosthesis and bone grafting	Use of this item rarely seen in WorkCover NSW claims Flag if this item is used once or more
MT750/48945	Diagnostic arthroscopy	Not to be used with any <b>arthroscopic</b> procedure of the shoulder region May be used with open surgery i.e. MT630/48909,MT620/ 48906,MT710/48933
MT760/48948	Arthroscopic surgery, with one or more: removal loose bodies, decompression of calcium deposits, debridement labrum/synovium/rotator cuff, chondroplasty	Not to be used with any other <b>arthroscopic</b> procedure of the shoulder region Preparatory for an open procedure Appropriate with MT620/48906 and MT630/48909, May be used with MT700/48930 and MT710/48933
MT770/48951	Arthroscopic division of the coraco-acromial ligament including acromioplasty	Not to be used with any other <b>arthroscopic</b> procedure of the shoulder region Not to be used in combination with EA365/30111 or MT780/48954
MT780/48954	Arthroscopic total synovectomy including release of contracture (shoulder)	Known as frozen shoulder release; stand alone item code Not to be used with any other <b>arthroscopic</b> procedure of the shoulder region Not to be used in combination with MT770/48951 <b>Flag if this item is used with any other item number for</b> <b>shoulder surgery</b>

AMA/CMBS item code	Descriptor	Clinical indication
MT790/48957	Arthroscopic stabilisation for recurrent instability including labral tear or reattachment	Not to be used with any other <b>arthroscopic</b> procedure of the shoulder region If recurrent treatment option, highly recommend looking in claimant's history to determine if surgery is to treat the aggravation or pre-existing condition <b>Flag if this item number used with any other item</b> <b>number for shoulder surgery</b>
MT800/48960	Reconstruction or repair of, including rotator cuff by arthroscopic, arthroscopic assisted or mini open means; arthroscopic acromioplasty; or resection of acromioclavicular joint by separate approach	Not to be used with any procedure of the shoulder region Not to be used in combination with any other item number for shoulder surgery May be used with 18256 Not to be used with <b>EA365/30111</b> <b>Flag if this item number is used in combination with</b> <b>MT770/48951 or MT790/48957</b>
	EL	BOW
MU035/49100	Arthrotomy with removal one or more lavage, removal of loose body or division of contracture	Not to be used for tennis elbow surgery
MU045/49103	Ligamentous stabilisation	Not to be used in conjunction with LN810/39330 Acceptable to use LN810/39330 if the ulnar nerve requires mobilisation or decompression at the time of stabilisation (operation notes should reflect this). Transposition LN770/39321 is commonly used. Ulnar nerve transposition can occur frequently in large elbow operations. It may be necessary to perform neurolysis of more than one nerve such as radial and ulnar, if there was significant previous injury or previous surgery
MU055/49106	Arthrodesis with synovectomy	Use of this item rarely seen in WorkCover NSW claims <b>Flag if this item code is used</b>
MU065/49109	Total synovectomy	Known as <b>common contracture release</b> Use of this item rarely seen in WorkCover NSW claims May be appropriate with oesteotomy ie. MS045/48412 orMS025/ 48406 <b>Flag if used</b>
MU075/49112	Silastic replacement of radial head	Seen with fractures and dislocations May be associated with other item numbers i.e. MU045/49103 or MU075/49112 Not to be used in combination with MU065/49109 <b>Flag if used</b>
MU085/49115	Total joint replacement	Use of this item rarely seen in WorkCover NSW claims Flag if used
MU086/49116	Total replacement arthroplasty, revision including removal of prosthesis	Use of this item rarely seen in WorkCover NSW claims Flag if used
MU087/49117	Total replacement arthroplasty, revision procedure with bone grafting or removal or prosthesis	Use of this item rarely seen in WorkCover NSW claims Flag if used
MU095/49118	Diagnostic arthroscopy	Not to be used with any other <b>arthroscopic</b> procedure of the elbow region Appropriate for use with open elbow surgery
MU105/49121	Arthroscopic surgery of elbow	Involving any one or more of: drilling of defect, removal of loose body, release of contracture or adhesions, chondroplasty, or osteoplasty (not a service associated with any other <b>arthroscopic</b> procedure of the elbow joint)

AMA/CMBS item code	Descriptor	Clinical indication			
	OTHER				
EA365/30111	Bursa (large) including olecranon, calcaneum or patella, excision of	May be used in combination with olecranon bursa Flag if used in combination with any shoulder surgery Not to be used in combination with MT800/48960			
LN810/39330	Neurolysis by open operation without transposition	Not being a service associated with a service to which item LN740/39312 applies Can be used in combination with elbow surgery Not to be used in combination with MT760/48948 Flag if used in combination with any item codes for shoulder surgery			
	LIMB LENGTHENING ANI	D DEFORMITY CORRECTION			
MZ330/50405	Elbow, flexorplasty, or tendon transfer to restore elbow function	May be seen in distal biceps reconstruction Use of this item rarely seen in WorkCover NSW claims – set of item numbers address congenital conditions <b>Flag if used</b>			
	OTHE	R JOINTS			
MY035/50106	Joint, stabilisation of, involving one or more of: repair of capsule, repair of ligament or internal fixation	Not being a service to which another item in this Group applies Appropriate to be used with MT610/48903 and MR210/47966			
MY055/50112	Cicatricial flexion or extension contraction of joint, correction of, involving tissues deeper than skin and subcutaneous tissue, not being a service to which another item in this group applies	Not to be used with any other <b>arthroscopic</b> procedure of the shoulder region Not to be used in combination with item code MT780/48954 <b>Flag if used in combination with any item code for</b> <b>elbow and shoulder surgery</b> Implies a release for stiffness after injury or surgery. May occur with other numbers in relation to a large release of the stiff elbow. Three to five item numbers should be in association with an operation that took two to three hours and is usually a revision situation or after serious trauma. The complexity should be reflected in the history of injury, number of prior operations, duration of surgery, complexity of the operation note.			
MY065/50115	Joint or joints, manipulation of, performed in the operating theatre of a hospital	Not to be used for an 'examination' of a joint under general anaesthetic prior to an operation, where the general anaesthetic is for the operation itself Not being a service associated with a service to which another item in this group applies <b>Flag if this item code is used two or more times</b>			
MY105/50127	Joint or joints, arthroplasty of, by any technique	Not being a service to which another item applies Not to be used in combination with any item code for shoulder, elbow or sternoclavicular surgery			
	GEN	VERAL			
MP455/47429	Humerus, proximal, treatment of fracture of, by open reduction				
MP465/47432	Humerus, proximal, treatment of intra-articular fracture of, by open reduction				
MP485/47438	Humerus, proximal, treatment of fracture of, and associated dislocation of shoulder, by open reduction				

AMA/CMBS item code	Descriptor	Clinical indication
MP495/47441	Humerus, proximal, treatment of intra-articular fracture of, and associated dislocation of shoulder, by open reduction	
MR020/47903	Epicondylitis, open operation for	Tennis elbow Not to be used in combination with MS045/48412 <b>Flag if used</b>
MR110/47927	Buried wire, pin or screw, one or more of, which were inserted for internal fixation purposes, removal of, in the operating theatre of a hospital	Per bone
MR120/47930	Plate, rod or nail and associated wires, pins or screws, one or more of, all of which were inserted for internal fixation purposes, removal of	Not being a service associated with a service to which item MR100/47924 or MR110/47927 applies – per bone
MR170/47954	Tendon, repair of, as an independent procedure	Can be used in treating biceps tenodesis Flag if used with any other item code
MR190/47960	Tenotomy, subcutaneous	Not being a service to which another item in this group applies
MR200/47963	Tenotomy, open, with or without tenoplasty	Not being a service to which another item in this group applies Could be used in combination with MT770/48951 or MT800/48960
MR210/47966	Tendon or ligament, transfer,	As an independent procedure Could be used in combination with MT770/48951 or MT800/48960
MR220/47969	Tenosynovectomy	Not being a service to which another item in this group applies Should not be used for tennis elbow or shoulder surgery <b>Flag if used for shoulder or elbow procedures</b>

#### WORKERS COMPENSATION (SURGEON FEES) ORDER 2013

under the

Workers Compensation Act 1987

I, Julie Newman, Chief Executive Officer of the WorkCover Authority of New South Wales, make the following Order pursuant to section 61 (2) of the Workers Compensation Act 1987.

Dated this 19th day of December 2012.

JULIE NEWMAN, Chief Executive Officer, WorkCover Authority

#### **Explanatory Note**

Treatment by a medical practitioner who is a surgeon is a medical or related treatment covered under the Workers Compensation Act 1987. This Order sets the maximum fees for which an employer is liable under the Act for treatment by a surgeon of an injured worker's work-related injury.

(Note: Treatment by an orthopaedic surgeon is covered by the Workers Compensation (Orthopaedic Surgeon Fees) Order 2013. However, maximum fees under this Order may apply to procedures carried out by an orthopaedic surgeon which are covered by the Workers Compensation (Orthopaedic Surgeon Fees) Order 2013).

The effect of the Order is to prevent a surgeon from recovering from the injured worker or employer any extra charge for treatments covered by the Order.

The Order adopts the items listed as Surgical Procedures in the List of Medical Services and Fees published by the Australian Medical Association (AMA).

To bill an AMA item number a surgeon must be confident they have fulfilled the service requirements as specified in the item descriptor. Where a comprehensive item number is used, separate items should not be claimed for any of the individual items included in the comprehensive service.

Where only one service is rendered, only one item should be billed. Where more than one service is rendered on one occasion of service, the appropriate item for each discrete service may be billed, provided that each item fully meets the item descriptor. Where an operation comprises a combination of procedures, which are commonly performed together, and for which there is an AMA item that specifically describes the combination of procedures, then only that item should be billed. The invoice should cover the total episode of treatment.

All surgical invoices must be accompanied by a detailed operation report clearly outlining the mechanism of injury, intra-operative findings and the procedures performed.

The incorrect use of AMA items can result in penalties, including the medical provider being asked to repay monies to WorkCover that the provider has incorrectly received.

## Workers Compensation (Surgeon Fees) Order 2013

## 1. Name of Order

This Order is the Workers Compensation (Surgeon Fees) Order 2013.

## 2. Commencement

This Order commences on 1 January 2013.

## 3. Definitions

In this Order (including Schedules A, B and C):

- *Aftercare visits* has the same meaning as in the AMA List and is covered by the surgical procedure fee during the first six weeks following the date of surgery or until wound healing has occurred. However unrelated visits or incidental reasons for visits that are not regarded as routine aftercare should be explained with accounts rendered. The consulting surgeon will issue a "certificate" detailing the worker's capacity for work and anticipated aftercare, on discharge from hospital or after the first post injury consultation.
- Assistant at operation means a medical practitioner but only where an assistant's fee is allowed for in the Commonwealth Medicare Benefits Schedule, or where indicated in the WorkCover schedule or approved in advance by the insurer. In accordance with NSW health policy (File No. C17061, Doc No.: PD2005\_018), assistant fees cannot be charged for WorkCover cases performed in a public hospital when the assistant is a registrar. If the registrar is on rotation to an approved private hospital training rotation, the relevant assistant fee may be charged. Payment of these fees is to be directed into a hospital or departmental trust fund account and the invoice should include details of this account. Workcover reserves the right to conduct an audit of assistant fee payments to ensure their proper distribution into the named trust fund.
- AMA list means the document entitled List of Medical Services and Fees published by the Australian Medical Association and dated 1 November 2012.

## **OFFICIAL NOTICES**

*Extended initial consultation* means a consultation involving significant multiple trauma or complex "red flag" spinal conditions (systemic pathology, carcinoma, infection, fracture or nerve impingement) involving a lengthy consultation and extensive physical examination.

GST means the goods and services tax payable under the GST Law; and

GST Law has the same meaning as in the A New Tax System (Goods and Services Tax) Act 1999 of the Commonwealth.

*Initial consultation and report* covers the first consultation and the report to the referring General Practitioner and insurer.

The report will contain:

- the patient's diagnosis and present condition;
- the patient's capacity for work or for suitable employment;
- the need for treatment or additional rehabilitation; and
- collateral conditions that are likely to impact on the management of the worker's condition (in accordance with privacy considerations).

Receipt of this information and "certificates" post treatment will provide sufficient information for insurers, employers and workplace rehabilitation providers to develop management plans.

- *Instrument fee* covers procedures where the surgeon supplies all the equipment or a substantial number of specialised instruments in exceptional circumstances and must be justified. This fee does not apply for all operations or if only incidental instruments (non critical) are supplied by the surgeon. Routine items such as loupes are not included.
- *Medical Practitioner* means a person registered under the Health Practitioner Regulation National Law (NSW) No. 86a in the medical profession.
- *Multiple operations or injuries* refers to situations that require two or more operations or for the treatment of two or more injuries carried out at the same time. The fee for the main procedure or injury is to be paid in full as per Schedule A and 75% of the charge specified in Schedule A for each additional item number or injury is payable, unless specifically listed in the Schedule as a multiple procedure item.
- *Opinion on file request* includes retrieval of a file from whatever source, reading time, and reporting where a request for such an opinion has been made in writing to the surgeon and in accordance with privacy principles. Fees for this service will not be pre-paid in whole or part.
- *Out of hours consultations* means call-outs to a public or private hospital or a private home for urgent cases before 8.00am or after 6:00pm. This fee is not to be utilised where a consultation is conducted for non-urgent cases outside of these hours.
- *Revision surgery* refers to a procedure carried out to correct earlier surgery. Only where the revision surgery is performed by a surgeon other than the original surgeon, shall it attract a fee of 50% of the amount for the principal procedure in the initial surgery, in addition to the fee payable for the new procedure, except where the new procedure is specified as a revision procedure in the AMA list.
- *Surgical procedures* are those listed in the AMA list but do not include the cost of bandages, dressings, plaster of Paris bandages, splints, metallic fixation agents, and prosthetic implants which may be charged in addition to the fee set out in the Schedule A, if purchased by the surgeon. The fee for surgical procedures includes aftercare visits.
- *Subsequent consultation* is a consultation not included in the normal aftercare that applies following surgery. The cost of the latter is included in the fee for the surgical procedure.
- *Surgeon* means a medical practitioner who is currently a Fellow of the Royal Australasian College of Surgeons. It includes a surgeon who is a staff member at a public hospital providing services at the hospital and a surgeon who is recognised by Medicare Australia as a Specialist Surgeon.

The Act means the Workers Compensation Act 1987.

## 4. Application of Order

This Order applies to treatment provided on or after the commencement date of this Order, whether it relates to an injury received before, on or after that date.

## 5. Maximum fees for treatment by surgeon

- (1) The maximum fee amount for which an employer is liable under the Act for treatment of an injured worker by a surgeon, being treatment of a type specified in Column 1 of Schedule A to this Order, is the corresponding amount specified in Column 3 of that Schedule.
- (2) A fee charged by a Surgeon for a patient's treatment (including the management of fractures and other conditions) will be in addition to the fee in Schedule A for the original examination and report.

## 6. Billing items for hand surgery (Schedule B)

Schedule B provides mandatory guidelines that must be followed for billing items used in hand and wrist surgery only.

Table 1 details items that are not applicable to hand surgery procedures.

Table 2 details items with restricted application for hand surgery and where clinical justification is required that they are reasonably necessary given the circumstances of the case.

## 7. Billing items for shoulder and elbow surgery (Schedule C)

Schedule C provides mandatory guidelines that must be followed for billing items used in shoulder and elbow surgery only.

Any item number where the term "flag" is used in the "Clinical Indication" column highlights a potential exception that will require further justification. Should a surgeon seek an exception to the mandatory guidelines the surgeon must provide a written explanation to support the request. Further expert medical opinion may be sought by WorkCover to assist with approving surgery requests or invoices.

## 8. GST

An amount fixed by this Order is exclusive of GST. An amount fixed by this Order may be increased by the amount of any GST payable in respect of the service to which the cost relates, and the cost so increased is taken to be the amount fixed by this Order. This clause does not permit a Medical Practitioner to charge or recover more than the amount of GST payable in respect of the service to which the cost relates.

	SCHEDULE A – Maximum Fees for Surgeon				
Item	Column 1 Type of service	Column 2 AMA Item(s)	Column 3 Maximum amount		
Consul	ltations				
1.	Initial consultation and report	AC500 (MBS 104) AC600 (MBS 6007)	\$289.70		
2.	Extended initial consultation and report	AC500 (MBS104) AC600 (MBS 6007)	\$399.20		
3.	Subsequent consultation and report	AC510 (MBS 105) AC610 (MBS 6009)	\$199.60		
4.	Out of hours consultation		\$167.40 in addition to consultation fee		
Proced	lures				
5.	Surgical procedures	EA015 (MBS 30001) to MY115 (MBS 50130)	150% of AMA Schedule		
6.	Instrument fee	WCO003	\$199.60		
7.	Assistant at operation	MZ900	\$334.80 or 20% of the fee for surgical procedures where the assistant fee applies, whichever is greater		
8.	Multiple operations or injuries		Primary item number is to be paid in full, and additional item numbers at 75% of scheduled fee		
9.	Aftercare visits		As per AMA Schedule		
Insure	r/lawyer requests				
10.	Opinion on file request		\$199.60		
11.	Telephone requests		\$38.70 per 3-5 minute phone call		
12.	Lost reports and reprints		\$135.20 per report		
13.	Treating specialist reports (where additional information that is not related to the routine injury management of the patient, is requested by either party to a potential or current dispute).		Please refer to the Workplace Injury Management and Workers Compensation (Medical Examinations and Reports) Order 2013 Schedule 2		
14.	Fees for providing copies of clinical notes and records		Please refer to the Workers Compensation (Medical Practitioners Fees) Order 2013 – Section 5 (5))		

# SCHEDULE B - Billing Items used in Hand Surgery

# Table 1: Item numbers and descriptors no longer applicable to hand surgery procedures

CMBS item code	AMA item code	Descriptor	Reason for decline
Nil	CV233/ CV082	INJECTION OF AN ANAESTHETIC AGENT, ulnar, radial or median nerve of main trunk, one or more of, not being associated with a brachial plexus block MINOR NERVE BLOCK (specify type) to provide post operative pain relief (this does not include subcutaneous infiltration)	The MBS does not allow a claim for nerve blocks performed as a method of postoperative analgesia. Infiltration is included in both the anaesthetic schedule AND in the surgical item number fee if performed by the surgeon. This item can only be used in circumstances where a formal nerve block is performed by the surgeon as the only form of anaesthesia and no charge is raised for another anaesthetic service.
45051	MG540	CONTOUR RECONSTRUCTION for pathological deformity, insertion of foreign implant (non biological but excluding injection of liquid or semisolid material) by open operation	This relates to the insertion of foreign implant for pathological deformity by an open operation i.e. facial reconstruction and was not intended for usage in hand surgery.
45445	MH480	FREE GRAFTING (split skin) as inlay graft to 1 defect including elective dissection using a mould (including insertion of and removal of mould)	The appropriate item number is MH490./45448,
47954	MR170	TENDON, repair of, not being a service to which another item in this Group applies	This item is from the orthopaedic group of item numbers. There already exist appropriate item numbers in the hand surgery section.
47966	MR210	TENDON OR LIGAMENT TRANSFER, not being a service to which another item in this Group applies	This item is from the orthopaedic group of item numbers. There already exist appropriate item numbers in the hand surgery section.
47969	MR220	TENOSYNOVECTOMY, not being a service to which another item in this Group applies	This item is from the orthopaedic group of item numbers. There already exist appropriate item numbers in the hand surgery section.
47972	MR230	TENDON SHEATH, open operation for tenovaginitis, not being a service to which another item in this Group applies	This item is from the orthopaedic group of item numbers. There already exist appropriate item numbers in the hand surgery section.
48403	MS015	PHALANX OR METATARSAL, osteotomy or osteectomy of, with internal fixation	This item is from the orthopaedic group of item numbers and relates to foot surgery only. There already exist appropriate item numbers in the hand surgery section.
50103	MY015	JOINT, arthrotomy of, not being a service to which another item in this Group applies	This item is from the orthopaedic group of item numbers. There already exist appropriate item numbers in the hand surgery section.
50104	MY025	JOINT, synovectomy of, not being a service to which another item in this Group applies	This item is from the orthopaedic group of item numbers. There already exist appropriate item numbers in the hand surgery section.
50109	MY045	JOINT, arthrodesis of, not being a service to which another item in this Group applies	This item is from the orthopaedic group of item numbers. There already exist appropriate item numbers in the hand surgery section.
50127	MY105	JOINT OR JOINTS, arthroplasty of, by any technique not being a service to which another item applies	This item is from the orthopaedic group of item numbers. There already exist appropriate item numbers in the hand surgery section.
60506	OF820	FLUOROSCOPY using a mobile image intensifier, in conjunction with a surgical procedure lasting less than 1 hour, not being a service to which another item in this table applies (R)	This item cannot be claimed for use of image intensification when operated by the surgeon in the absence of a radiographer.

CMBS item code	AMA item code	Descriptor	Reason for decline
60509	OF824	FLUOROSCOPY using a mobile image intensifier, in conjunction with a surgical procedure lasting 1 hour or more, not being a service associated with a service to which another item in this table applies (R)	This item cannot be claimed for use of image intensification when operated by the surgeon in the absence of a radiographer.
	900001	Workcover certificate	This is for general practitioners and not treating specialists.

Table 2: Item numbers with restricted application for hand surgery - clinical justification required

CMBS item code	AMA item code	Descriptor	Clinical indication
105	AC510	Each attendance SUBSEQUENT to the first in a single course of treatment	Follow up consultations will not be paid within the 6 week period following a procedure as this is included in normal aftercare.
30023	EA075	WOUND OF SOFT TISSUE, traumatic, deep or extensively contaminated, debridement of, under general anaesthesia or regional or field nerve block, including suturing of that wound when performed (Assist.)	This item applies to heavily contaminated wounds and removal of devitalized tissue in deep wounds. The majority of clean lacerations in acute hand injuries will attract item number EA095/30029. Debridements are also not applicable when removing percutaneous wire fixation. There will be a limit of one debridement per digit.
30029	EA095	SKIN AND SUBCUTANEOUS TISSUE OR MUCOUS MEMBRANE, REPAIR OF WOUND OF, other than wound closure at time of surgery, not on face or neck, small (NOT MORE THAN 7CM IN LENGTH), involving deeper tissue, not being a service to which another item in Group 3.4 applies.	This item is for use in wound suture when no other vital tissue is involved. It cannot be used in conjunction with EA075/30023 for the same wound/zone of injury, nor when repair of a deeper structure is also performed and claimed for.
30223	EA755	LARGE HAEMATOMA, LARGE ABSCESS, CARBUNCLE, CELLULITIS OR SIMILAR LESION, requiring admission to hospital or day-hospital facility, INCISION WITH DRAINAGE OF (excluding aftercare)	This item cannot be used in conjunction with EA075/30023 for the same wound/zone of injury.
30238	EA825	FASCIA, DEEP, repair of, FOR HERNIATED MUSCLE	This item is rarely indicated and cannot be used in conjunction with: EA075/30023 MR240/47975 MR250/47978 MR260/47981
33815/ 33818	ET560/ ET570	MAJOR ARTERY OR VEIN OF EXTREMITY, repair of wound of, with restoration of continuity, by lateral suture/MAJOR ARTERY OR VEIN OF EXTREMITY, repair of wound of, with restoration of continuity, by direct anastomosis	This item is applicable for repair of radial, ulnar or brachial arteries proximal to wrist crease.
39312	LN 740	NEUROLYSIS, internal (interfascicular) neurolysis of using microsurgical techniques	This item is never indicated in acute trauma. It is rarely indicated in elective surgery and is reserved for use in revision nerve decompression surgery. This item is not to be used in conjunction with MU400: Wrist carpal tunnel release (division of transverse carpal ligament), by open procedure.

CMBS item code	AMA item code	Descriptor	Clinical indication
39315	LN750	NERVE TRUNK, nerve graft to, (cable graft) including harvesting of nerve graft using microsurgical techniques	This item can only be charged once per named nerve trunk, regardless of the number and distal distribution of individual cables. This item cannot be used in conjunction with LN790, LN800 or LN810
39318	LN760	CUTANEOUS NERVE (including digital nerve), nerve graft to, using microsurgical techniques	This item cannot be used in conjunction with LN790, LN800 or LN810. This item cannot be used for prosthetic neural tubes or wraps. In this setting, LN 700 or LN710 are applicable.
39324	LN790/ 800	NEURECTOMY, NEUROTOMY or removal of tumour from superficial peripheral nerve, by open operation	This item cannot be used in conjunction with LN810.
39330	LN810	NEUROLYSIS by open operation without transposition, not being a service associated with a service to which Item LN740 applies	This item is not for the identification of nerves during surgical exposure. It is not to be used in combination with LN700. This item is not to be used in conjunction with MU400: Wrist carpal tunnel release (division of transverse carpal ligament) by open procedure. However, LN810 and MU400 can be used together for combined open carpal tunnel release and cubital tunnel release surgery. This item is not to be used in conjunction with ML235 Tendon sheath of hand/wrist open operation for stenosing tenovaginitis.
45203	MH115	SINGLE STAGE LOCAL FLAP, where indicated to repair 1 defect, complicated or large, and excluding flap for male pattern baldness and excluding H-flap or double advancement flap	This item is rarely indicated in the hand and wrist as a large defect will not be readily amenable to a local flap reconstruction. It is not to be used for suturing of traumatic skin flaps.
45206	MH125	SINGLE STAGE LOCAL FLAP where indicated to repair 1 defect, on eyelid, nose, lip, ear, neck, hand, thumb, finger or genitals, excluding H-flap or double advancement flap	This item can only be used once for a z-plasty.
45500	MJ025	MICROVASCULAR REPAIR using microsurgical techniques, with restoration of continuity of artery or vein of distal extremity or digit	This item relates to microvascular repair of an artery or vein. This item will not be paid for repair of dorsal veins with volar skin intact, branches of digital arteries, branches of radial/ ulnar vessels and venae comitantes of major arteries. Microvascular repairs distal to the metacarpophalangeal joint will also require clinical documentation of appropriate surgical technique utilising an operating microscope.
45501/ 45502	MJ030/ MJ035	MICROVASCULAR ANASTOMOSIS of artery using microsurgical techniques, for re-implantation of limb or digit/ MICROVASCULAR ANASTOMOSIS of vein using microsurgical techniques, for re-implantation of limb or digit	These items specifically relate to replantation of limb and digit i.e: the amputated portion must be completely detached.
45503	MJ045	MICRO-ARTERIAL or MICRO- VENOUS graft using microsurgical techniques	This item includes the remuneration for harvesting the graft and performing any microvascular anastomoses to the graft.

CMBS item code	AMA item code	Descriptor	Clinical indication
45515	MJ075	SCAR, other than on face or neck, NOT MORE THAN 7 CMS IN LENGTH, revision of, as an independent procedure, where undertaken in the operating theatre of a hospital or approved day hospital facility, or where performed by a specialist in the practice of his or her specialty	This item cannot be used in conjunction with other items e.g. nerve repair, tendon repair, flap repair (i.e. intended to be an independent procedure).
45563	MJ245	NEUROVASCULAR ISLAND FLAP, including direct repair of secondary cutaneous defect if performed, excluding flap for male pattern baldness	This item is for a true island flap, elevated on a neurovascular pedicle for an existing traumatic defect. This item is not to be claimed for VY advancement flaps where MH125/45206 is applicable.
46325	ML105	CARPAL BONE replacement or resection arthroplasty using adjacent tendon or other soft tissue including associated tendon transfer or realignment when performed	This item is primarily intended for use in reconstruction for basal thumb arthritis. It is not approved for excision of the pisiform.
46327	ML115	INTER-PHALANGEAL JOINT or METACARPOPHALANGEAL JOINT, arthrotomy of	This item is not to be used in addition to EA075/30023 when arthrotomy is performed to facilitate joint lavage within an open wound.
46330	ML125	INTER-PHALANGEAL JOINT or METACARPOPHALANGEAL JOINT, ligamentous or capsular repair with or without arthrotomy	This item is only permitted for repair of named ligaments where preoperative or intraoperative findings document significant joint instability.
46333	ML135	INTER-PHALANGEAL JOINT or METACARPOPHALANGEAL JOINT, ligamentous repair of using free tissue graft or implant	This item is only permitted for repair of named ligaments using free grafts or alloplast where preoperative or intraoperative findings document significant joint instability. This item cannot be used for reattachment of ligament using a bone anchor. ML125/46330 is the approved number.
46336	ML145	INTER-PHALANGEAL JOINT or METACARPOPHALANGEAL JOINT, synovectomy, capsulectomy or debridement of, not being a service associated with any other procedure related to that joint	This item cannot be claimed in conjunction with any other item or procedure related to the joint. This item cannot be used in conjunction with EA075/30023.
46339	ML155	EXTENSOR tendons or FLEXOR tendons of hand or wrist synovectomy of	This item is <u>not</u> indicated for use with surgery for de Quervain's tenovaginitis ML235/46363) and is rarely indicated in routine carpal tunnel surgery.
46396	ML345	PHALANX or METACARPAL of the hand, osteotomy or osteectomy of	This item is applicable for removing excess bone formation in an <i>intact</i> bone. This is no longer to be applied to removal of loose pieces of bone in trauma or bone shortening for terminalisation or replantation. This is part of the debridement and is included in EA075/30023 if applicable.
46414	ML405	ARTIFICIAL TENDON PROSTHESIS, INSERTION OF in preparation for tendon grafting	Tenolysis (ML545, ML535 : 46450, 46453) or tenotomy (MR20047963) of the tendon to be grafted cannot be billed with this item
46438	ML485	MALLET FINGER, closed pin fixation of	This item is not to be used in conjunction with MP005/47300

CMBS item code	AMA item code	Descriptor	Clinical indication
46450/ 46453	ML535/ ML545	EXTENSOR TENDON, TENOLYSIS OF, following tendon injury, repair or graft FLEXOR TENDON, TENOLYSIS OF, following tendon injury, repair or graft	These items are applicable for freeing tendons from scar following previous surgery or trauma. They are not indicated in an acute hand injury. ML545 cannot be claimed in conjunction with release of trigger finger.
46504	ML765	NEUROVASCULAR ISLAND FLAP, for pulp innervation	These items are only to be used for a heterodigital neurovascular island flap used to resurface pulp loss (e.g. Littler flap, first dorsal metacarpal artery or Kite flap).
46513/ 46516	ML795/ ML805	Digital nail of finger or thumb removal of	This item should not be used in association with nailbed repair (ML665/46486 or ML675/46489)
46516	ML805	DIGITAL NAIL OF FINGER This item is OR THUMB, removal of in the operating theatre of a hospital or approved day hospital facility	This item is not to be used in association with primary or secondary nail bed repair (ML665/46486, ML675/46489)
46522	ML825	FLEXOR TENDON SHEATH OF FINGER OR THUMB – open operation and drainage for infection	This item is applicable only for drainage of suppurative flexor tenosynovitis It does not apply to washout of flexor sheath in acute injury.
47306	MP025	Distal PHALANX of FINGER or THUMB treatment of by open reduction	This item is not appropriate to be used in conjunction with ML665/46486 where a distal tuft fracture is manipulated into position.
47920	MR088	BONE GROWTH STIMULATOR, insertion of	This is only indicated where a mechanical bone growth stimulator has been inserted. It is not for the insertion of OP1 or other bone morphogenic proteins in the setting of hand surgery
47921	MR090	ORTHOPAEDIC PIN OR WIRE, insertion of, as an independent procedure	This item cannot be claimed when the k-wire has been used as part of fracture fixation.
47927	MR110	BURIED WIRE, PIN OR SCREW, 1 or more of, which were inserted for internal fixation purposes, removal of, in the operating theatre of a hospital or approved day hospital facility – per bone	This item applies for removal of <i>buried</i> k-wire. Where a k-wire or wires cross more than 2 bones, only 1 item number is claimable.
48239/ 47306	MR630/ MR640	BONE GRAFT (with or without internal fixation), not being a service to which another item in this Group applies	These items cannot be claimed in conjunction with fracture fixation numbers or the following item numbers : ML005, ML015, ML355, ML365, ML375, MR560-MR620.
48400	MS005	PHALANX, METATARSAL, ACCESSORY BONE OR SESAMOID BONE, osteotomy or osteectomy of, excluding services to which Item MX660 or MX670 applies	This item is only applicable to sesamoidectomy.
48406	MS025	FIBULA, RADIUS, ULNA, CLAVICLE, SCAPULA (other than acromion), RIB, TARSUS OR CARPUS, osteotomy or osteectomy of	This item <u>is</u> the appropriate number for excision of the pisiform. This item is <u>not</u> appropriate for simple removal of bone prominence, ostephytes or small quantities of excess bone.
49212	MU470	WRIST, arthrotomy of	This item is not to be used in conjunction with excision of primary or recurrent wrist ganglia. (ML725/46500,ML755/46503/)

CMBS item code	AMA item code	Descriptor	Clinical indication
50106	MY035	JOINT, stabilisation of, involving 1 or more of: repair of capsule, repair of ligament or internal fixation, not being a service to which another item in this Group applies	This item is applicable for stabilization of CMC joints only.

Additional assistance:

- 1. Where questions arise in individual clinical situations supply of additional information will be considered to assist in determinations.
- 2. In an open fracture wound that requires debridement, a 50% loading for open fracture fixation can be applied. Debridement item 30023/EA075 is not to be used when applying this loading
- 3. After hours loading for cases only applies when a surgeon is called back to perform a procedure(s) in isolation rather than for cases scheduled after 6.00 pm on a weekday or a routine weekend operating list.

Requirements for claims for payment

All claims for payment will need to be accompanied by the following

- 1. Detailed operation record including a description of the initial injury, structures that were repaired including the anatomic location and technique of repair.
- 2. Usage of any of the restricted item numbers (Table 2) should be accompanied by clinical justification in order to process the claim.
- 3. For any proposed surgery a list of proposed applicable item numbers will need to be provided prior to approval being given.
- 4. WorkCover reserves the right to insist on independent clinical assessment prior to the payment of invoices and approvals for surgical procedures.

# SCHEDULE C - Billing Items used in Shoulder and Elbow Surgery

The Order adopts the WorkCover Qld Shoulder and Elbow Surgery Guidelines with minor modifications. These are outlined below and their use is mandatory when billing for shoulder and elbow surgery.

AMA/CMBS item code	Descriptor	Clinical indication	
	BONE GRAFTS		
MR550/48215	Humerus, bone graft to, with internal fixation		
MR640/48242	Bone graft, with internal fixation	Not being a service to which another item in this group applies	
MS005/48400	Phalanx, metatarsal, accessory bone or sesamoid bone, osteotomy or osteectomy of, excluding services to which item MX660 or MX670 applies, any of items MX660, MX670, MR130 or MR140 apply		
MS025/48406	Fibula, radius, ulna, clavicle, scapula (other than acromion), rib, tarsus or carpus, osteotomy or osteectomy of	Excluding services to which items MR130/47933 or MR140/47936 apply Not to be used in combination with MT770/48951 Flag if this item is used in combination with any other shoulder item codes (MT600/48900 to MT800/48960)	
MS035/48409	Fibula, radius, ulna, clavicle, scapula (other than acromion), rib, tarsus or carpus, osteotomy or osteectomy of, with internal fixation,	Excluding services to which items MR130/47933 or MR140/47936 apply Not to be used in combination with MT770/48951 Flag if this item is used in combination with any other shoulder items (MT600/48900 to MT800/48960)	
MS045/48412	HUMERUS, osteotomy or osteectomy of, excluding services to which items MR130 or MR140 apply	Flag if this item is used for tennis elbow surgery	

AMA/CMBS item code	Descriptor	Clinical indication
	SHOU	JLDERS
MT600/48900	Excision or coraco-acromial ligament or removal of calcium deposit from cuff or both	Open operation not arthroscopic Use of this item rarely seen in WorkCover NSW claims Flag if this item is used twice or more
MT610/48903	Decompression of subacromial space by acromioplasty	Open operation, also known as open acromioplasty or subacromial decompression (SAD)
MT620/48906	Repair of rotator cuff, including excision of coraco-acromial ligament	Known as open cuff repair without acromioplasty Not to be used in combination with MT600/48900. If MS025 is performed it cannot be used with MT770
MT630/48909	Repair of rotator cuff, including decompression of subacromial space by acromioplasty	Known as open rotator cuff repair with acromioplasty with excision of AC joint Not being a service to which item MT610/48903 applies <b>Flag if this item is used with MX670/49851</b>
MT640/48912	Shoulder arthrotomy	Use of this item rarely seen in WorkCover NSW claims Flag if this item is used in combination with any other item code for shoulder surgery
MT650/48915	Hemi-arthroplasty	Use of this item rarely seen in WorkCover NSW claims Maybe appropriate for shoulder fractures only
MT660/48918	Total replacement arthroplasty including rotator cuff repair	Use of this item rarely seen in WorkCover NSW claims
MT670/48921	Revision of total replacement arthroplasty	Use of this item rarely seen in WorkCover NSW claims
MT680/48924	Revision of total replacement arthroplasty with bone graft to scapula or humerus	Use of this item rarely seen in WorkCover NSW claims
MT690/48927	Removal of shoulder prosthesis	Use of this item rarely seen in WorkCover NSW claims
MT700/48930	Stabilisation for recurrent anterior/ posterior dislocation	Known as open shoulder stabilisation (including repair of labrum) If recurrent, treatment option: highly recommend looking in claimant's history to determine if surgery is to treat the aggravation or pre-existing condition
MT710/48933	Stabilisation for multidirectional dislocation	Mostly used for open procedures
MT720/48936	Synovectomy as an independent procedure	Use of this item rarely seen in WorkCover NSW claims Flag if this item is used in combination with any other item code
MT730/48939	Arthrodesis with synovectomy	Use of this item rarely seen in WorkCover NSW claims Flag if this item is used once or more
MT740/48942	Arthrodesis with synovectomy, removal of prosthesis and bone grafting	Use of this item rarely seen in WorkCover NSW claims Flag if this item is used once or more
MT750/48945	Diagnostic arthroscopy	Not to be used with any <b>arthroscopic</b> procedure of the shoulder region May be used with open surgery i.e. MT630/48909,MT620/ 48906,MT710/48933
MT760/48948	Arthroscopic surgery, with one or more: removal loose bodies, decompression of calcium deposits, debridement labrum/synovium/rotator cuff, chondroplasty	Not to be used with any other <b>arthroscopic</b> procedure of the shoulder region Preparatory for an open procedure Appropriate with MT620/48906 and MT630/48909, May be used with MT700/48930 and MT710/48933

AMA/CMBS item code	Descriptor	Clinical indication
MT770/48951	Arthroscopic division of the coraco-acromial ligament including acromioplasty	Not to be used with any other <b>arthroscopic</b> procedure of the shoulder region Not to be used in combination with EA365/30111 or MT780/48954
MT780/48954	Arthroscopic total synovectomy including release of contracture (shoulder)	Known as frozen shoulder release; stand alone item code Not to be used with any other <b>arthroscopic</b> procedure of the shoulder region Not to be used in combination with MT770/48951 <b>Flag if this item is used with any other item number for shoulder surgery</b>
MT790/48957	Arthroscopic stabilisation for recurrent instability including labral tear or reattachment	Not to be used with any other <b>arthroscopic</b> procedure of the shoulder region If recurrent treatment option, highly recommend looking in claimant's history to determine if surgery is to treat the aggravation or pre-existing condition <b>Flag if this item number used with any other item</b> <b>number for shoulder surgery</b>
MT800/48960	Reconstruction or repair of, including rotator cuff by arthroscopic, arthroscopic assisted or mini open means; arthroscopic acromioplasty; or resection of acromioclavicular joint by separate approach	Not to be used with any procedure of the shoulder region Not to be used in combination with any other item number for shoulder surgery May be used with 18256 Not to be used with <b>EA365/30111</b> <b>Flag if this item number is used in combination with</b> <b>MT770/48951 or MT790/48957</b>
	EL	BOW
MU035/49100	Arthrotomy with removal one or more lavage, removal of loose body or division of contracture	Not to be used for tennis elbow surgery
MU045/49103	Ligamentous stabilisation	Not to be used in conjunction with LN810/39330 Acceptable to use LN810/39330 if the ulnar nerve requires mobilisation or decompression at the time of stabilisation (operation notes should reflect this). Transposition LN770/39321 is commonly used. Ulnar nerve transposition can occur frequently in large elbow operations. It may be necessary to perform neurolysis of more than one nerve such as radial and ulnar, if there was significant previous injury or previous surgery
MU055/49106	Arthrodesis with synovectomy	Use of this item rarely seen in WorkCover NSW claims Flag if this item code is used
MU065/49109	Total synovectomy	Known as <b>common contracture release</b> Use of this item rarely seen in WorkCover NSW claims May be appropriate with oesteotomy ie. MS045/48412 orMS025/ 48406 <b>Flag if used</b>
MU075/49112	Silastic replacement of radial head	Seen with fractures and dislocations May be associated with other item numbers i.e. MU045/49103 or MU075/49112 Not to be used in combination with MU065/49109 <b>Flag if used</b>
MU085/49115	Total joint replacement	Use of this item rarely seen in WorkCover NSW claims <b>Flag if used</b>
MU086/49116	Total replacement arthroplasty, revision including removal of prosthesis	Use of this item rarely seen in WorkCover NSW claims Flag if used

AMA/CMBS item code	Descriptor	Clinical indication
MU087/49117	Total replacement arthroplasty, revision procedure with bone grafting or removal or prosthesis	Use of this item rarely seen in WorkCover NSW claims <b>Flag if used</b>
MU095/49118	Diagnostic arthroscopy	Not to be used with any other <b>arthroscopic</b> procedure of the elbow region Appropriate for use with open elbow surgery
MU105/49121	Arthroscopic surgery of elbow	Involving any one or more of: drilling of defect, removal of loose body, release of contracture or adhesions, chondroplasty, or osteoplasty (not a service associated with any other <b>arthroscopic</b> procedure of the elbow joint)
	0.	ΓHER
EA365/30111	Bursa (large) including olecranon, calcaneum or patella, excision of	May be used in combination with olecranon bursa Flag if used in combination with any shoulder surgery Not to be used in combination with MT800/48960
LN810/39330	Neurolysis by open operation without transposition	Not being a service associated with a service to which item LN740/39312 applies Can be used in combination with elbow surgery Not to be used in combination with MT760/48948 Flag if used in combination with any item codes for shoulder surgery
	LIMB LENGTHENING ANI	D DEFORMITY CORRECTION
MZ330/50405	Elbow, flexorplasty, or tendon transfer to restore elbow function	May be seen in distal biceps reconstruction Use of this item rarely seen in WorkCover NSW claims – set of item numbers address congenital conditions Flag if used
	OTHE	R JOINTS
MY035/50106	Joint, stabilisation of, involving one or more of: repair of capsule, repair of ligament or internal fixation	Not being a service to which another item in this Group applies Appropriate to be used with MT610/48903 and MR210/47966
MY055/50112	Cicatricial flexion or extension contraction of joint, correction of, involving tissues deeper than skin and subcutaneous tissue, not being a	Not to be used with any other arthroscopic procedure of the shoulder region Not to be used in combination with item code MT780/48954
	service to which another item in this group applies	Flag if used in combination with any item code for elbow and shoulder surgery Implies a release for stiffness after injury or surgery. May occur with other numbers in relation to a large release of the stiff elbow. Three to five item numbers should be in association with an operation that took two to three hours and is usually a revision situation or after serious trauma. The complexity should be reflected in the history of injury, number of prior operations, duration of surgery, complexity of the operation note.
MY065/50115	Joint or joints, manipulation of, performed in the operating theatre of a hospital	Not to be used for an 'examination' of a joint under general anaesthetic prior to an operation, where the general anaesthetic is for the operation itself Not being a service associated with a service to which another item in this group applies <b>Flag if this item code is used two or more times</b>
MY105/50127	Joint or joints, arthroplasty of, by any technique	Not being a service to which another item applies Not to be used in combination with any item code for shoulder, elbow or sternoclavicular surgery

# **OFFICIAL NOTICES**

AMA/CMBS item code	Descriptor	Clinical indication
GENERAL		
MP455/47429	Humerus, proximal, treatment of fracture of, by open reduction	
MP465/47432	Humerus, proximal, treatment of intra-articular fracture of, by open reduction	
MP485/47438	Humerus, proximal, treatment of fracture of, and associated dislocation of shoulder, by open reduction	
MP495/47441	Humerus, proximal, treatment of intra-articular fracture of, and associated dislocation of shoulder, by open reduction	
MR020/47903	Epicondylitis, open operation for	Tennis elbow Not to be used in combination with MS045/48412 <b>Flag if used</b>
MR110/47927	Buried wire, pin or screw, one or more of, which were inserted for internal fixation purposes, removal of, in the operating theatre of a hospital	Per bone
MR120/47930	Plate, rod or nail and associated wires, pins or screws, one or more of, all of which were inserted for internal fixation purposes, removal of	Not being a service associated with a service to which item MR100/47924 or MR110/47927 applies – per bone
MR170/47954	Tendon, repair of, as an independent procedure	Can be used in treating biceps tenodesis Flag if used with any other item code
MR190/47960	Tenotomy, subcutaneous	Not being a service to which another item in this group applies
MR200/47963	Tenotomy, open, with or without tenoplasty	Not being a service to which another item in this group applies Could be used in combination with MT770/48951 or MT800/48960
MR210/47966	Tendon or ligament, transfer,	As an independent procedure Could be used in combination with MT770/48951 or MT800/48960
MR220/47969	Tenosynovectomy	Not being a service to which another item in this group applies Should not be used for tennis elbow or shoulder surgery <b>Flag if used for shoulder or elbow procedures</b>

# **PRIVATE ADVERTISEMENTS**

# **COUNCIL NOTICES**

## ARMIDALE DUMARESQ COUNCIL

Roads Act 1993

## Naming of Roads

NOTICE is hereby given that Armidale Dumaresq Council, in pursuance of section 162 of the Roads Act 1993, has officially named the road as shown hereunder:

Location	Road Name
In the subdivision of land situated	Erwin Place.
at 22 Uralla Road, being Lot 2,	
DP 883322.	

S. BURNS, General Manager, Armidale Dumaresq Council, 135 Rusden Street (PO Box 75A), Armidale NSW 2350. [6796]

## **BEGA VALLEY SHIRE COUNCIL**

Roads Act 1993 Naming of Roads

NOTICE is hereby given that the Bega Valley Shire Council, pursuant to section 162 (1) of the Roads Act 1993, has approved the following new road names for gazettal:

-
Road Name
Four Winds Road.
Roach Street.
Lord Street.
Quinn Lane.
Elliot Lane.

The above road names have been advertised and notified. No objections to the proposed names have been received during the prescribed 28 day period. Authorised by a resolution of Council on 9 October 2012. PETER TEGART, General Manager, Bega Valley Shire Council, PO Box 492, Bega NSW 2550. [6797]

## **CAMPBELLTOWN CITY COUNCIL**

Roads Act 1993, Section 10

## Dedication of Land as Public Road

NOTICE is hereby given pursuant to section 10 of the Roads Act 1993 that the land described in the Schedule below is dedicated to the public as road. PAUL TOSI, General Manager, Campbelltown City Council, PO Box 57, Campbelltown NSW 2560.

## **SCHEDULE**

## LAKE MACQUARIE CITY COUNCIL

## Renaming of Roads

LAKE MACQUARIE CITY COUNCIL advises that in accordance with section 162.1 of the Roads Act 1993 and Part 2, Division 2, Clause 9, Roads Regulations 2008, it has renamed the following roads.

#### *Location/Description:*

Lot 3 in DP 535630.

Re-naming of an unformed section of closed road previously known as part of Southampton Avenue, Buttaba, west of Clydebank Road being Part of Lot 391, DP 729419.

#### Road Name:

Fred Avery Drive.

*Origin of Name:* Fred Avery established one of the earliest real estate agencies in Toronto and his company continues to trade with the third generation of owners

## Naming of Roads

NOTICE is hereby given that Lake Macquarie City Council has approved the naming of the private roads shown below: *Location/Description:* 

Subdivision of Lot 101, DP 1173660 at Beath Crescent, Kahibah.

#### Private Road Name:

Baden Close.

*Origin:* Robert Baden Powell, Englishman whom was associated with the Scott movement and visited the area relating to Glenrock Lagoon and its Scout camp being first establishment in 1925.

#### Private Road Name:

Bryant Way.

*Origin:* The first coal discovered in Australia must be given to the escaped convicts William and Mary Bryant on their journey to Timor. They discovered coal near the entrance to Glenrock Lagoon in 1791.

No objections to the proposed names were received within the advertising period. BRIAN BELL, General Manager, Lake Macquarie City Council, Box 1906, Hunter Region Mail Centre NSW 2310. [6799]

## LIVERPOOL CITY COUNCIL

Roads Act 1993 – Section 162

Roads Regulation 2008 - Section 9

Naming of Public Roads

THE following road names are for the proposed subdivision of Georges Fair in Moorebank at Lot 4444, DP 1161609:

Horizon Circuit Escura Crescent Terracotta Road Elan Close [6798]

Velour Crescent

Vogue Avenue

Silverleaf Lane

The following road names are for a proposed subdivision in Voyager Point at Lot 7, DP 803038:

Bullrush Crescent

Moss Street

Snowflake Street

F. PORTELLI, General Manager, Liverpool City Council, Locked Bag 7064, Liverpool BC NSW 1871. [6800]

## NARRANDERA SHIRE COUNCIL

Local Government Act 1993, Section 553 (a)

Revision of area subject to the Red Hill Road water supply special charge as detailed in advertisement of 5 June 2009

NOTICE is given in accordance with section 553 (a) of the Local Government Act 1993, as amended, that a water main of the Council has been extended to service the lands described in the accompanying Schedule.

The owners of all lands within the prescribed distance of 225 metres of the Red Hill Road water main will be liable for a water supply special charge in accordance with section 552 (1) of the Local Government Act 1993, and an annual water supply service charge in accordance with section 501 (1) of the Local Government Act 1993, from the expiration of twenty-one (21) days after the publication of this notice.

Once connected to the Red Hill Road water main, subject properties will be liable for water consumption charges in accordance with section 502 of the Local Government Act 1993.

RAYMOND CHARLES PLUIS, General Manager, Narrandera Shire Council, 141 East Street, Narrandera NSW 2700.

## **SCHEDULE**

Lot 2, DP 785518, Red Hill Road, Narrandera. Lot 272, DP 751719, Red Hill Road, Narrandera. Lot 274, DP 751719, Red Hill Road, Narrandera. Lot 276, DP 751719, Bundidgerry Road, Narrandera. Lot 3, DP 1175717, 509 Newell Highway, Narrandera. Lot 1, DP 1175717, Bundidgerry Road, Narrandera. Lot 2, DP 1175717, Bundidgerry Road, Narrandera. Lot 178, DP 751719, 535 Newell Highway, Narrandera. Lot 257, DP 751719, Red Hill Road, Narrandera. Lot 256, DP 751719, Red Hill Road, Narrandera. Lot 255, DP 751719, Red Hill Road, Narrandera. Lot 254, DP 751719, Red Hill Road, Narrandera. Lot 177, DP 751719, Red Hill Road, Narrandera. Lot 176, DP 751719, north of Red Hill Road, Narrandera. Lot 175, DP 751719, north of Red Hill Road, Narrandera. [6801]

## PORT MACQUARIE-HASTINGS COUNCIL

Roads Act 1993

## **Roads Regulation 2008**

NOTICE is hereby given that the Port Macquarie-Hastings Council in pursuance of section 162 of the Roads Act 1993 and the provisions of the Roads Regulation 2008, has renamed the road as described in the Schedule below. TONY HAYWARD, General Manager, Port Macquarie-Hastings Council, Corner Lord and Burrawan Streets, Port Macquarie NSW 2444.

## **SCHEDULE**

Road Renamed	New Name
Pacific Parkway.	Burrawan Forest Drive
	[6802]

## **TWEED SHIRE COUNCIL**

Roads Act 1993

Land Acquisition (Just Terms Compensation) Act 1991

Notice of Compulsory Acquisition of Land

TWEED SHIRE COUNCIL declares with the approval of Her Excellency the Governor that the lands described in the Schedule below, excluding any mines or deposits of minerals in the lands, are acquired by compulsory process in accordance with the provisions of the Land Acquisition (Just Terms Compensation) Act 1991, for road widening. Dated at Murwillumbah, this 18th day of December 2012. DAVID KEENAN, General Manager, Tweed Shire Council, PO Box 816, Murwillumbah NSW 2484.

## SCHEDULE

Lot 1, DP 1178620.	
Lot 2, DP 1178620.	
Lot 3, DP 1178620.	
Lot 4, DP 1178620.	[6803]

## **TWEED SHIRE COUNCIL**

Roads Act 1993, Section 10

## Dedication of Land as Public Road

NOTICE is hereby given that the Tweed Shire Council, by resolution of Council dated 25 October 2012, has resolved to dedicate the land described hereunder as public road pursuant to section 10 of the Roads Act 1993. DAVID KEENAN, General Manager, Tweed Shire Council, PO Box 816, Murwillumbah NSW 2484.

## **SCHEDULE**

Lots 1-4, DP 1178620.

[6804]

# 5407

## **UPPER HUNTER SHIRE COUNCIL**

Local Government Act 1993

Roads (General) Regulation 2008

Naming of Public Road

IT is hereby notified that Council has resolved to adopt the names:

The roads created within the Valley View Estate at Aberdeen in order of construction as Highland Way, Hereford Street, Angus Place, Galloway Drive and Devon Street.

Authorised by resolution of Council dated 26 May 2008.

The roads created within the Rosedale subdivision, Scone in order of construction as Rosella Street, Kookaburra Road and Lorikeet Street.

Authorised by resolution of Council dated 23 June 2008.

The roads created within the Trig Point Estate subdivision at Segenhoe in order of construction as Cavalry Line Road and Light Horse Parade.

Authorised by resolution of Council dated 28 July 2008.

The roads created within the Scone North Industrial Park in order of construction as Makybe Diva Street, Rogan Josh Road and Saintly Road.

Authorised by resolution of Council dated 17 August 2010.

The road off Bhima Drive Scone within the Figtree Monty subdivision at Scone as Widden Close.

Authorised by resolution of Council dated 26 March 2012.

Rose Bush Lane for the laneway off O'Connell Street, Murrurundi.

Authorised by resolution of Council dated 17 December 2012.

DARYL DUTTON, General Manager, Upper Hunter Shire Council, PO Box 208, Scone NSW 2337. [6805]

## WENTWORTH SHIRE COUNCIL

Roads Act 1993, Section 162

Naming of Public Roads

NOTICE is hereby given that Wentworth Shire Council, pursuant to the abovementioned Act, has renamed the following road located within Wentworth Shire Council.

Town:

Wentworth.

Current Gazetted Road Name:

Neville Street East.

New Gazetted Road Name:

Smyth Street.

Start Point of Road: Wentworth Street.

End Point of Road:

Dead end of road.

Authorised by resolution of Council on 3rd October 2012. PETER KOZLOWSKI, General Manager, Wentworth Shire Council, PO Box 81, Wentworth NSW 2648. [6806]

## **ESTATE NOTICES**

NOTICE of intended distribution of estate. - Estate of BETTY FOWLER DUNN, New South Wales Grant made 31 August 2012. - Any person having any claim including an application or notice of intended application for a family provision order upon the estate of BETTY FOWLER DUNN, late of Kirrawee, in the State of New South Wales, widow, who died on 13 April 2012, must send particulars of the claim to the executors, Laura Anne Dunn and Frances Marion Gall, care of Colin J. Duff at 7 Morts Road, Mortdale NSW 2223, not more than 30 days after publication of this notice. After that time the legal personal representative intends to distribute the property in the estate having regard only to the claims affecting the estate of the deceased of which at the time of distribution the legal personal representative had notice. COLIN J. DUFF, Solicitors, 7 Morts Road, Mortdale NSW 2223 (DX 11307, Hurstville), tel.: (02) 9570 2022. Reference: CJD:IG:2124989. [6807]

NOTICE of intended distribution of estate. – Any person having any claim upon the estate of CELESTINO PELLIZZARI, late of Fairfield, in the State of New South Wales, who died on 30th day of April 2012, must send particulars of their claim to the executrix, c.o. Mercuri & Co, Solicitors, 1/43a Cresent Street, Rozelle NSW 2039, within one (1) calendar month from publication of this notice. After that time the executrix may distribute the assets of the estate having regard only to the claims of which at the time of distribution she has notice. Probate was granted in New South Wales on 17 December 2012. MERCURI & CO, Solicitors, 1/43a Cresent Street, Rozelle NSW 2039 (PO Box 719, Drummoyne NSW 1470), tel.: (02) 9818 8375. [6808]

## **COMPANY NOTICES**

NOTICE of voluntary liquidation. - The Corporations Law and in the matter of THE ORKNEY PTY LIMITED, ACN 000 145 291. – Notice is hereby given that at an extraordinary general meeting of the members of the company duly convened and held on the 19th day of December 2012, the following resolutions were passed: "That the company be wound up voluntarily and that Mrs Robanne Howie be appointed liquidator for the purpose of such winding up". Creditors of the company are required to prove their debts or claims within one (1) month from the date of publication of this notice. Failing which they will be excluded from any distribution made and from objecting to any such distribution. Formal Proof of Debt forms are available on application to the Liquidator. Dated this 19th December 2012. R. HOWIE, Liquidator, c.o. K. B. Raymond & Co., Level 2, 131 Clarence Street, Sydney NSW 2000 (GPO Box 4684, Sydney NSW 2001), tel.: (02) 9299 6521. [6809]

## **OTHER NOTICES**

## AUSGRID

Electricity Supply Act 1995

Land Acquisition (Just Terms Compensation) Act 1991

Notice of Compulsory Acquisition of Interests in Land for the Purposes of the Electricity Supply Act 1995

AUSGRID declares with the approval of Her Excellency the Governor that the Interest in Land described in Schedule 1 below is acquired by compulsory process under the provisions of the Land Acquisition (Just Terms Compensation) Act 1991 for the purposes of the construction, protection, operation and maintenance of the City East Cable Tunnel by Ausgrid as authorised under the Electricity Supply Act 1995.

Dated this 19th day of December 2012.

Signed for and on behalf of Ausgrid of 570 George Street, Sydney by TREVOR ARMSTRONG its duly constituted Attorney pursuant to Power of Attorney registered Book 4641 No. 639.

## SCHEDULE 1

Easement for a sub-stratum tunnel in the terms set out in Memorandum No. AG877191 filed at NSW Land & Property Information over all that piece or parcel of land situated at Sydney, in the Local Government Area of Sydney, Parish of St Philip, County of Cumberland and State of New South Wales, being part of Lot 20 in Deposited Plan 1105208 (Certificate of Title folio identifier 20/1105208) shown in DP 1169655, but excluding:

- 1. the easement for services affecting the whole of the land shown so burdened in DP 1074069; and
- 2. the easement for support affecting the whole of the land shown so burdened in DP 1074069. [6810]

## AUSGRID

## Electricity Supply Act 1995

Land Acquisition (Just Terms Compensation) Act 1991

Notice of Compulsory Acquisition of Interests in Land for the Purposes of the Electricity Supply Act 1995

AUSGRID declares with the approval of Her Excellency the Governor that the Interest in Land described in Schedule 1 below is acquired by compulsory process under the provisions of the Land Acquisition (Just Terms Compensation) Act 1991 for the purposes of the construction, protection, operation and maintenance of the City East Cable Tunnel by Ausgrid as authorised under the Electricity Supply Act 1995.

Dated this 19th day of December 2012.

Signed for and on behalf of Ausgrid of 570 George Street, Sydney by TREVOR ARMSTRONG its duly constituted Attorney pursuant to Power of Attorney registered Book 4641 No. 639.

## SCHEDULE 1

Easement for a sub-stratum tunnel in the terms set out in Memorandum No. AG877191 filed at NSW Land & Property Information over all that piece or parcel of land situated at Darlinghurst, in the Local Government Area of Sydney, Parish of Alexandria, County of Cumberland and State of New South Wales, being part of Lot 2 in Deposited Plan 108126 (Certificate of Title folio identifier 2/108126) shown in DP 1169649, but excluding:

1. easement for support 0.15 metres wide affecting the part(s) shown so burdened in DP 1009188. [6811]

## AUSGRID

Electricity Supply Act 1995

Land Acquisition (Just Terms Compensation) Act 1991

Notice of Compulsory Acquisition of Interests in Land for the Purposes of the Electricity Supply Act 1995

AUSGRID declares with the approval of Her Excellency the Governor that the Interest in Land described in Schedule 1 below is acquired by compulsory process under the provisions of the Land Acquisition (Just Terms Compensation) Act 1991 for the purposes of the construction, protection, operation and maintenance of the City East Cable Tunnel by Ausgrid as authorised under the Electricity Supply Act 1995.

Dated this 19th day of December 2012.

Signed for and on behalf of Ausgrid of 570 George Street, Sydney by TREVOR ARMSTRONG its duly constituted Attorney pursuant to Power of Attorney registered Book 4641 No. 639.

## SCHEDULE 1

Easement for a sub-stratum tunnel in the terms set out in Memorandum No. AG877191 filed at NSW Land & Property Information over all that piece or parcel of land situated at Sydney, in the Local Government Area of Sydney, Parish of Alexandria, County of Cumberland and State of New South Wales, being part of Lot 15 in Deposited Plan 6064 (Certificate of Title folio identifier 15/6064) shown in DP 1169649. [6812]

## AUSGRID

## Electricity Supply Act 1995

Land Acquisition (Just Terms Compensation) Act 1991

Notice of Compulsory Acquisition of Interests in Land for the Purposes of the Electricity Supply Act 1995

AUSGRID declares with the approval of Her Excellency the Governor that the Interest in Land described in Schedule 1 below is acquired by compulsory process under the provisions of the Land Acquisition (Just Terms Compensation) Act 1991 for the purposes of the construction, protection, operation and maintenance of the City East Cable Tunnel by Ausgrid as authorised under the Electricity Supply Act 1995.

Dated this 19th day of December 2012.

Signed for and on behalf of Ausgrid of 570 George Street, Sydney by TREVOR ARMSTRONG its duly constituted Attorney pursuant to Power of Attorney registered Book 4641 No. 639.

## **SCHEDULE 1**

Easement for a sub-stratum tunnel in the terms set out in Memorandum No. AG877191 filed at NSW Land & Property Information over all that piece or parcel of land situated at Sydney, in the Local Government Area of Sydney, Parish of St Philip, County of Cumberland and State of New South Wales, being part of Lot 50 in Deposited Plan 1038651 (Certificate of Title folio identifier 50/1038651) shown in DP 1169653, but excluding:

1. the easement to permit encroaching basement wall to remain 0.05 wide affecting the part(s) shown so burdened in DP1063901;

5409

- the easement for electricity purposes pursuant to Government Gazette dated 8 November 1963, Folios 3377 and 3378, affecting the whole of the land; and
- 3. the easement for underground cables pursuant to *Government Gazette* dated 20 May 1966 Folio 1987 affecting the
- 4. whole of the land. [6813]

## AUSGRID

## Electricity Supply Act 1995

Land Acquisition (Just Terms Compensation) Act 1991

Notice of Compulsory Acquisition of Interests in Land for the Purposes of the Electricity Supply Act 1995

AUSGRID declares with the approval of Her Excellency the Governor that the Interest in Land described in Schedule 1 below is acquired by compulsory process under the provisions of the Land Acquisition (Just Terms Compensation) Act 1991 for the purposes of the construction, protection, operation and maintenance of the City East Cable Tunnel by Ausgrid as authorised under the Electricity Supply Act 1995.

Dated this 19th day of December 2012.

Signed for and on behalf of Ausgrid of 570 George Street, Sydney by TREVOR ARMSTRONG its duly constituted Attorney pursuant to Power of Attorney registered Book 4641 No. 639.

## SCHEDULE 1

Easement for a sub-stratum tunnel in the terms set out in Memorandum No. AG877191 filed at NSW Land & Property Information over all that piece or parcel of land situated at Darlinghurst, in the Local Government Area of Sydney, Parish of Alexandria, County of Cumberland and State of New South Wales, being part of Lot 1 in Deposited Plan 576799 (Certificate of Title Volume 12782 Folio 14) shown in DP 1169649. [6814]

#### AUSGRID

#### Electricity Supply Act 1995

Land Acquisition (Just Terms Compensation) Act 1991

Notice of Compulsory Acquisition of Interests in Land for the Purposes of the Electricity Supply Act 1995

AUSGRID declares with the approval of Her Excellency the Governor that the Interest in Land described in Schedule 1 below is acquired by compulsory process under the provisions of the Land Acquisition (Just Terms Compensation) Act 1991 for the purposes of the construction, protection, operation and maintenance of the City East Cable Tunnel by Ausgrid as authorised under the Electricity Supply Act 1995.

Dated this 19th day of December 2012.

Signed for and on behalf of Ausgrid of 570 George Street, Sydney by TREVOR ARMSTRONG its duly constituted Attorney pursuant to Power of Attorney registered Book 4641 No. 639.

## SCHEDULE 1

Easement for a sub-stratum tunnel in the terms set out in Memorandum No. AG877191 filed at NSW Land & Property Information over all that piece or parcel of land situated at Sydney, in the Local Government Area of Sydney, Parish of Alexandria, County of Cumberland and State of New South Wales, being part of Lot 3 in Deposited Plan 1046458 (Certificate of Title not issued, prior Certificate of Title Folio Identifier 1/843791) shown in DP 1169649, but excluding:

1. the easement for rock anchors and support 3 wide and variable (being dealing number 9645270 affecting part of the land shown so burdened and designated 'A' in DP1046458. [6815]

#### AUSGRID

#### Electricity Supply Act 1995

Land Acquisition (Just Terms Compensation) Act 1991

Notice of Compulsory Acquisition of Interests in Land for the Purposes of the Electricity Supply Act 1995

AUSGRID declares with the approval of Her Excellency the Governor that the Interest in Land described in Schedule 1 below is acquired by compulsory process under the provisions of the Land Acquisition (Just Terms Compensation) Act 1991 for the purposes of the construction, protection, operation and maintenance of the City East Cable Tunnel by Ausgrid as authorised under the Electricity Supply Act 1995.

Dated this 19th day of December 2012.

Signed for and on behalf of Ausgrid of 570 George Street, Sydney by TREVOR ARMSTRONG its duly constituted Attorney pursuant to Power of Attorney registered Book 4641 No. 639.

## SCHEDULE 1

Easement for a sub-stratum tunnel in the terms set out in Memorandum No. AG877191 filed at NSW Land & Property Information over all that piece or parcel of land situated at Sydney, in the Local Government Area of Sydney, Parish of Alexandria, County of Cumberland and State of New South Wales, being part of Lot 11 in Deposited Plan 588102 (Certificate of Title Volume 13387 Folio 62) shown in DP 1169649. [6816]

## AUSGRID

#### Electricity Supply Act 1995

Land Acquisition (Just Terms Compensation) Act 1991

Notice of Compulsory Acquisition of Interests in Land for the Purposes of the Electricity Supply Act 1995

AUSGRID declares with the approval of Her Excellency the Governor that the Interest in Land described in Schedule 1 below is acquired by compulsory process under the provisions of the Land Acquisition (Just Terms Compensation) Act 1991 for the purposes of the construction, protection, operation and maintenance of the City East Cable Tunnel by Ausgrid as authorised under the Electricity Supply Act 1995.

Dated this 19th day of December 2012.

Signed for and on behalf of Ausgrid of 570 George Street, Sydney by TREVOR ARMSTRONG its duly constituted Attorney pursuant to Power of Attorney registered Book 4641 No. 639.

## **SCHEDULE** 1

Easement for a sub-stratum tunnel in the terms set out in Memorandum No. AG877191 filed at NSW Land & Property Information over all that piece or parcel of land situated at Sydney, in the Local Government Area of Sydney, Parish of St Philip, County of Cumberland and State of New South Wales, being part of Lot 1 in Deposited Plan 239163 (Certificate of Title folio identifier 1/239163) shown in DP 1169654. [6817]

#### AUSGRID

#### Electricity Supply Act 1995

Land Acquisition (Just Terms Compensation) Act 1991

Notice of Compulsory Acquisition of Interests in Land for the Purposes of the Electricity Supply Act 1995

AUSGRID declares with the approval of Her Excellency the Governor that the Interest in Land described in Schedule 1 below is acquired by compulsory process under the provisions of the Land Acquisition (Just Terms Compensation) Act 1991 for the purposes of the construction, protection, operation and maintenance of the City East Cable Tunnel by Ausgrid as authorised under the Electricity Supply Act 1995.

Dated this 19th day of December 2012.

Signed for and on behalf of Ausgrid of 570 George Street, Sydney by TREVOR ARMSTRONG its duly constituted Attorney pursuant to Power of Attorney registered Book 4641 No. 639.

#### SCHEDULE 1

Easement for a sub-stratum tunnel in the terms set out in Memorandum No. AG877191 filed at NSW Land & Property Information over all that piece or parcel of land situated at Sydney, in the Local Government Area of Sydney, Parish of St Philip, County of Cumberland and State of New South Wales, being part of Lot 1 in Deposited Plan 112602 (Certificate of Title folio identifier 1/112602) shown in DP 1169654. [6818]

#### AUSGRID

#### Electricity Supply Act 1995

Land Acquisition (Just Terms Compensation) Act 1991

Notice of Compulsory Acquisition of Interests in Land for the Purposes of the Electricity Supply Act 1995

AUSGRID declares with the approval of Her Excellency the Governor that the Interest in Land described in Schedule 1 below is acquired by compulsory process under the provisions of the Land Acquisition (Just Terms Compensation) Act 1991 for the purposes of the construction, protection, operation and maintenance of the City East Cable Tunnel by Ausgrid as authorised under the Electricity Supply Act 1995.

Dated this 19th day of December 2012.

Signed for and on behalf of Ausgrid of 570 George Street, Sydney by TREVOR ARMSTRONG its duly constituted Attorney pursuant to Power of Attorney registered Book 4641 No. 639.

#### SCHEDULE 1

Easement for a sub-stratum tunnel in the terms set out in Memorandum No. AG877191 filed at NSW Land & Property Information over all that piece or parcel of land situated at Sydney, in the Local Government Area of Sydney, Parish of St Philip, County of Cumberland and State of New South Wales, being part of Lot 1 in Deposited Plan 1033475 (Certificate of Title folio identifier 1/1033475) shown in DP 1169654. [6819]

## AUSGRID

Electricity Supply Act 1995

Land Acquisition (Just Terms Compensation) Act 1991

Notice of Compulsory Acquisition of Interests in Land for the Purposes of the Electricity Supply Act 1995

AUSGRID declares with the approval of Her Excellency the Governor that the Interest in Land described in Schedule 1 below is acquired by compulsory process under the provisions of the Land Acquisition (Just Terms Compensation) Act 1991 for the purposes of the construction, protection, operation and maintenance of the City East Cable Tunnel by Ausgrid as authorised under the Electricity Supply Act 1995.

Dated this 19th day of December 2012.

Signed for and on behalf of Ausgrid of 570 George Street, Sydney by TREVOR ARMSTRONG its duly constituted Attorney pursuant to Power of Attorney registered Book 4641 No. 639.

#### **SCHEDULE 1**

Easement for a sub-stratum tunnel in the terms set out in Memorandum No. AG877191 filed at NSW Land & Property Information over all that piece or parcel of land situated at Sydney, in the Local Government Area of Sydney, Parish of Alexandria, County of Cumberland and State of New South Wales, being part of Lot 1 in Deposited Plan 84223 (Certificate of Title folio identifier 1/84223) shown in DP 1169649. [6820]

#### AUSGRID

#### Electricity Supply Act 1995

Land Acquisition (Just Terms Compensation) Act 1991

Notice of Compulsory Acquisition of Interests in Land for the Purposes of the Electricity Supply Act 1995

AUSGRID declares with the approval of Her Excellency the Governor that the Interest in Land described in Schedule 1 below is acquired by compulsory process under the provisions of the Land Acquisition (Just Terms Compensation) Act 1991 for the purposes of the construction, protection, operation and maintenance of the City East Cable Tunnel by Ausgrid as authorised under the Electricity Supply Act 1995.

Dated this 19th day of December 2012.

Signed for and on behalf of Ausgrid of 570 George Street, Sydney by TREVOR ARMSTRONG its duly constituted Attorney pursuant to Power of Attorney registered Book 4641 No. 639.

#### **SCHEDULE 1**

Easement for a sub-stratum tunnel in the terms set out in Memorandum No. AG877191 filed at NSW Land & Property Information over all that piece or parcel of land situated at Sydney, in the Local Government Area of Sydney, Parish of St Philip, County of Cumberland and State of New South Wales, being part of Lot 100 in Deposited Plan 1017870 (Certificate of Title folio identifier 100/101870) shown in DP1169655, but excluding:

1. the covenant registered number 2524628 affecting the part shown so burdened in the title diagram, being DP1017870; and 2. easement for encroachment of flashing and drainage affecting the part(s) shown so burdened and marked 'A' in DP 1067067. [6821]

#### AUSGRID

#### Electricity Supply Act 1995

Land Acquisition (Just Terms Compensation) Act 1991

Notice of Compulsory Acquisition of Interests in Land for the Purposes of the Electricity Supply Act 1995

AUSGRID declares with the approval of Her Excellency the Governor that the Interest in Land described in Schedule 1 below is acquired by compulsory process under the provisions of the Land Acquisition (Just Terms Compensation) Act 1991 for the purposes of the construction, protection, operation and maintenance of the City East Cable Tunnel by Ausgrid as authorised under the Electricity Supply Act 1995.

Dated this 19th day of December 2012.

Signed for and on behalf of Ausgrid of 570 George Street, Sydney by TREVOR ARMSTRONG its duly constituted Attorney pursuant to Power of Attorney registered Book 4641 No. 639.

#### SCHEDULE 1

Easement for a sub-stratum tunnel in the terms set out in Memorandum No. AG877191 filed at NSW Land & Property Information over all that piece or parcel of land situated at Darlinghurst, in the Local Government Area of Sydney, Parish of Alexandria, County of Cumberland and State of New South Wales, being part of Common Property in Strata Plan 49764 (Certificate of Title folio identifier CP/SP49764) shown in DP 1169649. [6822]

#### AUSGRID

#### Electricity Supply Act 1995

Land Acquisition (Just Terms Compensation) Act 1991

Notice of Compulsory Acquisition of Interests in Land for the Purposes of the Electricity Supply Act 1995

AUSGRID declares with the approval of Her Excellency the Governor that the Interest in Land described in Schedule 1 below is acquired by compulsory process under the provisions of the Land Acquisition (Just Terms Compensation) Act 1991 for the purposes of the construction, protection, operation and maintenance of the City East Cable Tunnel by Ausgrid as authorised under the Electricity Supply Act 1995.

Dated this 19th day of December 2012.

Signed for and on behalf of Ausgrid of 570 George Street, Sydney by TREVOR ARMSTRONG its duly constituted Attorney pursuant to Power of Attorney registered Book 4641 No. 639.

#### SCHEDULE 1

Easement for a sub-stratum tunnel in the terms set out in Memorandum No. AG877191 filed at NSW Land & Property Information over all that piece or parcel of land situated at Sydney, in the Local Government Area of Sydney, Parish of St Philip, County of Cumberland and State of New South Wales, being part of Common Property in Strata Plan 67311 (Certificate of Title folio identifier CP/SP67311) shown in DP 1169653. [6823]

## AUSGRID

Electricity Supply Act 1995

Land Acquisition (Just Terms Compensation) Act 1991

Notice of Compulsory Acquisition of Interests in Land for the Purposes of the Electricity Supply Act 1995

AUSGRID declares with the approval of Her Excellency the Governor that the Interest in Land described in Schedule 1 below is acquired by compulsory process under the provisions of the Land Acquisition (Just Terms Compensation) Act 1991 for the purposes of the construction, protection, operation and maintenance of the City East Cable Tunnel by Ausgrid as authorised under the Electricity Supply Act 1995.

Dated this 19th day of December 2012.

Signed for and on behalf of Ausgrid of 570 George Street, Sydney by TREVOR ARMSTRONG its duly constituted Attorney pursuant to Power of Attorney registered Book 4641 No. 639.

#### **SCHEDULE 1**

Easement for a sub-stratum tunnel in the terms set out in Memorandum No. AG877191 filed at NSW Land & Property Information over all that piece or parcel of land situated at Sydney, in the Local Government Area of Sydney, Parish of St Philip, County of Cumberland and State of New South Wales, being part of Common Property CP/SP62988 (Certificate of Title folio identifier CP/SP62988) shown in DP 1169653, but excluding:

1. the easement for electricity purposes variable width and the easement for electricity purposes 0.915 wide as both shown in DP 124780 pursuant to lease registered number E189582. [6824]

## AUSGRID

## Electricity Supply Act 1995

Land Acquisition (Just Terms Compensation) Act 1991

Notice of Compulsory Acquisition of Interests in Land for the Purposes of the Electricity Supply Act 1995

AUSGRID declares with the approval of Her Excellency the Governor that the Interest in Land described in Schedule 1 below is acquired by compulsory process under the provisions of the Land Acquisition (Just Terms Compensation) Act 1991 for the purposes of the construction, protection, operation and maintenance of the City East Cable Tunnel by Ausgrid as authorised under the Electricity Supply Act 1995.

Dated this 19th day of December 2012.

Signed for and on behalf of Ausgrid of 570 George Street, Sydney by TREVOR ARMSTRONG its duly constituted Attorney pursuant to Power of Attorney registered Book 4641 No. 639.

## SCHEDULE 1

Easement for a sub-stratum tunnel in the terms set out in Memorandum No. AG877191 filed at NSW Land & Property Information over all that piece or parcel of land situated at Sydney, in the Local Government Area of Sydney, Parish of St Philip, County of Cumberland and State of New South Wales, being part of Common Property in Strata Plan 22784 (Certificate of Title folio identifier CP/SP22784) shown in DP 1169653. [6825]

## AUSGRID

#### Electricity Supply Act 1995

Land Acquisition (Just Terms Compensation) Act 1991

Notice of Compulsory Acquisition of Interests in Land for the Purposes of the Electricity Supply Act 1995

AUSGRID declares with the approval of Her Excellency the Governor that the Interest in Land described in Schedule 1 below is acquired by compulsory process under the provisions of the Land Acquisition (Just Terms Compensation) Act 1991 for the purposes of the construction, protection, operation and maintenance of the City East Cable Tunnel by Ausgrid as authorised under the Electricity Supply Act 1995.

Dated this 19th day of December 2012.

Signed for and on behalf of Ausgrid of 570 George Street, Sydney by TREVOR ARMSTRONG its duly constituted Attorney pursuant to Power of Attorney registered Book 4641 No. 639.

#### SCHEDULE 1

Easement for a sub-stratum tunnel in the terms set out in Memorandum No. AG877191 filed at NSW Land & Property Information over all that piece or parcel of land situated at Sydney, in the Local Government Area of Sydney, Parish of St James, County of Cumberland and State of New South Wales, being part of Lot 1 in Deposited Plan 222751 (Certificate of Title folio identifier 1/222751) shown in DP 1169653. [6826]

#### AUSGRID

#### Electricity Supply Act 1995

Land Acquisition (Just Terms Compensation) Act 1991

Notice of Compulsory Acquisition of Interests in Land for the Purposes of the Electricity Supply Act 1995

AUSGRID declares with the approval of Her Excellency the Governor that the Interest in Land described in Schedule 1 below is acquired by compulsory process under the provisions of the Land Acquisition (Just Terms Compensation) Act 1991 for the purposes of the construction, protection, operation and maintenance of the City East Cable Tunnel by Ausgrid as authorised under the Electricity Supply Act 1995.

Dated this 19th day of December 2012.

Signed for and on behalf of Ausgrid of 570 George Street, Sydney by TREVOR ARMSTRONG its duly constituted Attorney pursuant to Power of Attorney registered Book 4641 No. 639.

## SCHEDULE 1

Easement for a sub-stratum tunnel in the terms set out in Memorandum No. AG877191 filed at NSW Land & Property Information over all that piece or parcel of land situated at Darlinghurst, in the Local Government Area of Sydney, Parish of Alexandria, County of Cumberland and State of New South Wales, being part of Common Property in Strata Plan 20734 (Certificate of Title folio identifier CP/SP20734) shown in DP 1169649, but excluding:

1. the easements to drain water affecting the parts shown so burdened in DP 607290. [6827]

## AUSGRID

Electricity Supply Act 1995

Land Acquisition (Just Terms Compensation) Act 1991

Notice of Compulsory Acquisition of Interests in Land for the Purposes of the Electricity Supply Act 1995

AUSGRID declares with the approval of Her Excellency the Governor that the Interest in Land described in Schedule 1 below is acquired by compulsory process under the provisions of the Land Acquisition (Just Terms Compensation) Act 1991 for the purposes of the construction, protection, operation and maintenance of the City East Cable Tunnel by Ausgrid as authorised under the Electricity Supply Act 1995.

Dated this 19th day of December 2012.

Signed for and on behalf of Ausgrid of 570 George Street, Sydney by TREVOR ARMSTRONG its duly constituted Attorney pursuant to Power of Attorney registered Book 4641 No. 639.

#### **SCHEDULE 1**

Easement for a sub-stratum tunnel in the terms set out in Memorandum No. AG877191 filed at NSW Land & Property Information over all that piece or parcel of land situated at Darlinghurst, in the Local Government Area of Sydney, Parish of Alexandria, County of Cumberland and State of New South Wales, being part of Common Property in Strata Plan 17393 (Certificate of Title folio identifier CP/SP17393) shown in DP 1169649, but excluding:

1. the easements to drain water affecting the parts shown so burdened in DP 607290. [6828]

## AUSGRID

## Electricity Supply Act 1995

Land Acquisition (Just Terms Compensation) Act 1991

Notice of Compulsory Acquisition of Interests in Land for the Purposes of the Electricity Supply Act 1995

AUSGRID declares with the approval of Her Excellency the Governor that the Interest in Land described in Schedule 1 below is acquired by compulsory process under the provisions of the Land Acquisition (Just Terms Compensation) Act 1991 for the purposes of the construction, protection, operation and maintenance of the City East Cable Tunnel by Ausgrid as authorised under the Electricity Supply Act 1995.

Dated this 19th day of December 2012.

Signed for and on behalf of Ausgrid of 570 George Street, Sydney by TREVOR ARMSTRONG its duly constituted Attorney pursuant to Power of Attorney registered Book 4641 No. 639.

#### **SCHEDULE 1**

Easement for a sub-stratum tunnel in the terms set out in Memorandum No. AG877191 filed at NSW Land & Property Information over all that piece or parcel of land situated at Darlinghurst, in the Local Government Area of Sydney, Parish of Alexandria, County of Cumberland and State of New South Wales, being part of Lot 1 in Deposited Plan 108126 (Certificate of Title folio identifier 1/108126) shown in DP 1169649. [6829]

## AUSGRID

#### Electricity Supply Act 1995

#### Land Acquisition (Just Terms Compensation) Act 1991

Notice of Compulsory Acquisition of Interests in Land for the Purposes of the Electricity Supply Act 1995

AUSGRID declares with the approval of Her Excellency the Governor that the Interest in Land described in Schedule 1 below is acquired by compulsory process under the provisions of the Land Acquisition (Just Terms Compensation) Act 1991 for the purposes of the construction, protection, operation and maintenance of the City East Cable Tunnel by Ausgrid as authorised under the Electricity Supply Act 1995.

Dated this 19th day of December 2012.

Signed for and on behalf of Ausgrid of 570 George Street, Sydney by TREVOR ARMSTRONG its duly constituted Attorney pursuant to Power of Attorney registered Book 4641 No. 639.

#### SCHEDULE 1

Easement for a sub-stratum tunnel in the terms set out in Memorandum No. AG877191 filed at NSW Land & Property Information over all that piece or parcel of land situated at Darling Harbour, in the Local Government Area of Sydney, Parish of St Philip, County of Cumberland and State of New South Wales, being part of Lot 5 in Deposited Plan 1033719 (Certificate of Title not issued, prior Certificate of title folio identifier 148/864285) shown in DP 1169655. [6830]

## AUSGRID

Electricity Supply Act 1995

Land Acquisition (Just Terms Compensation) Act 1991

Notice of Compulsory Acquisition of Interests in Land for the Purposes of the Electricity Supply Act 1995

AUSGRID declares with the approval of Her Excellency the Governor that the Interest in Land described in Schedule 1 below is acquired by compulsory process under the provisions of the Land Acquisition (Just Terms Compensation) Act 1991 for the purposes of the construction, protection, operation and maintenance of the City East Cable Tunnel by Ausgrid as authorised under the Electricity Supply Act 1995.

Dated this 19th day of December 2012.

Signed for and on behalf of Ausgrid of 570 George Street, Sydney by TREVOR ARMSTRONG its duly constituted Attorney pursuant to Power of Attorney registered Book 4641 No. 639.

#### **SCHEDULE 1**

Easement for a sub-stratum tunnel in the terms set out in Memorandum No. AG877191 filed at NSW Land & Property Information over all that piece or parcel of land situated at Sydney, in the Local Government Area of Sydney, Parish of St Philip, County of Cumberland and State of New South Wales, being part of Lot 4 in Deposited Plan 1074069 (Certificate of Title folio identifier 4/1074069) shown in DP 1169655, but excluding:

- 1. the easement for services affecting the whole of the land shown so burdened in DP 1074069; and
- 2. the easement for support affecting the whole of the land shown so burdened in DP 1074069. [6831]

# SHIRE OF TENTERFIELD

## Sale of Land for Overdue Rates

NOTICE is hereby given to the persons named hereunder that the Council of the Shire of Tenterfield has resolved, in pursuance of section 713 of the Local Government Act 1993, to sell the land described hereunder of which the persons named appear to be owners or in which they appear to have an interest and on which the rates stated in each case, as at 23 November 2012, is due:

A. M. BUSCHER and C. L. TOWNSEND.       DP 758540.       Image: Composition of the text of the text of the text of the text of tex of text of text of text of text of text of	Assessment Number	Owners or Persons having an Interest in the Land	Description of Land	Amount of Rates (including Extra Charges) Overdue for more than Five Years	Amount of All Other Rates (including Extra Charges) Due and in Arrears	Outstanding Rates and Charges	Other Debts	Total
A. M. BUSCHER and C. L. TOWNSEND.       DP 758540.       Image: Composition of the term of term o		(A)	(B)	(C)	(D)		(F)	
Official Trustee in Bankrupty.         DP 751503.         International of the section of the sectio	20610	A. M. BUSCHER and		\$2,676.95	\$5,376.48	\$8,053.43		\$8,053.43
Mortgage to Australia and New Zealand Banking Group Limited.       Mortgage to Australia and New Zealand Banking Group Limited.       Lots 5 and 6, section 12, DP 7688.       \$908.12       \$9,104.69       \$10,012.81       \$10,012         26856       L. MADDY.       Lots 5 and 6, section 12, DP 7688.       \$908.12       \$9,104.69       \$10,012.81       \$10,012         30882       G. J. ROWE. Mortgage to Custom Credit Corporation Limited.       Lot 19, DP 735029.       \$161.73       \$2,166.09       \$2,327.82       \$2,327         36863       R. K. CLIFFORD. Permanent Custodians Limited.       Lot 1, DP 740299.       \$26.62       \$3,793.91       \$3,820.53       \$3,820         40667       Z. M. POWER. Mortgage to Westpac Banking Corporation.       Lots 2 and 3, section 40, DP 758359.       \$390.06       \$2,479.29       \$2,869.35       \$2,869         44230       J. R. McGUIRE.       Lots 45, 48 and 50, DP 751499.       \$3,085.95       \$3,089.90       \$6,175.85       \$6,175.85	24737			\$758.68	\$2,166.09	\$2,924.77		\$2,924.77
DP 7688.       DP 7688.       DP 7688.       DP 7688.       DP 7688.         30882       G. J. ROWE. Mortgage to Custom Credit Corporation Limited.       Lot 19, DP 735029.       \$161.73       \$2,166.09       \$2,327.82       \$2,327         36863       R. K. CLIFFORD. Permanent Custodians Limited.       Lot 1, DP 740299.       \$26.62       \$3,793.91       \$3,820.53       \$3,820         40667       Z. M. POWER. Mortgage to Westpac Banking Corporation.       Lots 2 and 3, section 40, DP 758359.       \$390.06       \$2,479.29       \$2,869.35       \$2,869         44230       J. R. McGUIRE.       Lots 45, 48 and 50, DP 751499.       \$3,085.95       \$3,089.90       \$6,175.85       \$6,175	51581	Mortgage to Australia and New Zealand Banking Group	Lot 8, DP 753286.	\$2,464.12	\$2,723.52	\$5,187.64		\$5,187.64
Mortgage to Custom Credit Corporation Limited.         Image: Corporation Limited.         Image: Corporation Limited.         Image: Corporation Limited.         Image: Corporation Limited.         Image: Lot 1, DP 740299.         \$26.62         \$3,793.91         \$3,820.53         \$3,820           40667         Z. M. POWER. Mortgage to Westpac Banking Corporation.         Lots 2 and 3, section 40, DP 758359.         \$390.06         \$2,479.29         \$2,869.35         \$2,869           44230         J. R. McGUIRE.         Lots 45, 48 and 50, DP 751499.         \$3,085.95         \$3,089.90         \$6,175.85         \$6,175	26856	L. MADDY.		\$908.12	\$9,104.69	\$10,012.81		\$10,012.81
Permanent Custodians Limited.         Permanent Custodians	30882	Mortgage to Custom Credit	Lot 19, DP 735029.	\$161.73	\$2,166.09	\$2,327.82		\$2,327.82
Mortgage to Westpac Banking Corporation.         DP 758359.         Corporation         Corporation           44230         J. R. McGUIRE.         Lots 45, 48 and 50, DP 751499.         \$3,085.95         \$3,089.90         \$6,175.85         \$6,175	36863	Permanent Custodians	Lot 1, DP 740299.	\$26.62	\$3,793.91	\$3,820.53		\$3,820.53
DP 751499.	40667	Mortgage to Westpac Banking		\$390.06	\$2,479.29	\$2,869.35		\$2,869.35
51169 R. J. MURPHY. Lot 2, DP 113261. \$1,743.92 \$2,166.09 \$3,910.01 \$3,910	44230	J. R. McGUIRE.		\$3,085.95	\$3,089.90	\$6,175.85		\$6,175.85
	51169	R. J. MURPHY.	Lot 2, DP 113261.	\$1,743.92	\$2,166.09	\$3,910.01		\$3,910.01

In default of payment to the Council of the amount stated in Column (E) above and any other Rates (including extra charges) becoming due and payable after publication of this notice, before the time fixed for the sale, the said Land will be offered for sale by Public Auction in the Tenterfield School of Arts, on Saturday, 6 April 2013, commencing at 10:00 a.m. LOTTA JACKSON, General Manager, Tenterfield Shire Council, PO Box 214, Tenterfield NSW 2372. [6832]

# WALGETT SHIRE COUNCIL

Notice of Proposal to Sell Land

THIS notice is published by Walgett Shire Council pursuant to section 715 of the Local Government Act 1993 (NSW).

Council proposes to sell the following land for unpaid rates and charges at public auction:

		Dwellings on Assessmen	ts			
Assessment	Property Address and Folio Number	Persons known to Council to have an interest in the land	Land Area in Sqm	Amount of rates, charges and interest outstanding for more than 5 years	Amount of all other rates, charges and interest outstanding	Total amount outstanding as at 30 November 2012
7856	Lot 9, section 8, DP 758199, 13 Balaclava Street, Burren Junction.	Estate of the Late Ellen Carr FROST.	2023	\$4,880.33	\$4,737.06	9,617.39
8813	Lot 2, section 13, DP 758227 and Lot 10, section 13, DP 758227, 22-24 Colin Street, Carinda.	AYERS PTY LTD.	4047	\$1,599.28	\$14,838.94	\$16,438.22
9209	Lot 1, section 14, DP 758227, 18-20 McNamara Street, Carinda.	Estate of the Late Francis SMITH.	2023	\$1,184.42	\$5,866.37	\$7,050.79
9910	Lot 8, section 2, DP 758262, 9-11 Church Street, Collarenebri.	Christopher John SMITH and Dawn Hazel SMITH	2023	\$4,346.72	\$14,413.05	\$18,759.77
9928	Lot 9, section 2, DP 758262, 5-7 Church Street, Collarenebri.	Valmai Doris GALLAGHER.	2023	\$3,440.20	\$14,079.31	\$17,519.51
10496	Lot 8, DP 650707, 9-11 George Street, Collarenebri.	Valmai Doris GALLAGHER.	1985	\$3,440.21	\$14,079.30	\$17,519.51
10595	Lot 4, section 9, DP 758262, WLL 9208, 28 George Street, Collarenebri.	Shane Lindsay MILLSTEAD.	1012	\$29,506.99	\$22,780.47	\$52,287.46
10801	Lot 7, section 12, DP 758262, 33-35 High Street, Collarenebri.	Valmai GALLAGHER.	2023	\$2,787.45	\$14,050.55	\$16,838.00
11197	Lot 2, section 7, DP 758262, 6-8 Narran Street, Collarenebri.	Valmai Doris GALLAGHER.	2023	\$3,441.21	\$14,307.26	\$17,748.47
11809	Lot 5, section 18, DP 758262, 78-80 Wilson Street, Collarenebri.	Valmai Doris GALLAGHER.	2023	\$3,240.50	\$14,181.21	\$17,421.71

Vacant Land							
Assessment	Property Address and Folio Number	Persons known to Council to have an interest in the land	Land Area in Sqm	Amount of rates, charges and interest outstanding for more than 5 years	Amount of all other rates, charges and interest outstanding	Total amount outstanding as at 30 November 2012	
6544	Lot 41, DP 802933, 75 Warrena Street, Walgett.	Majorie THORNE.	1012	\$19,295.85	\$2,007.02	\$21,302.87	
6569	Lot 1, section 10, DP 759036, 20 Peel Street, Walgett.	Craig Neville REID.	2023	\$6,393.16	\$2,078.25	\$8,471.41	
10447	Lot 1, DP 213571, 56 Earl Street, Collarenebri.	Ari MOGILEVSKY.	1018	\$5,441.90	\$1,971.25	\$7,413.15	

If all rates and charges payable (including overdue rates and charges) are not paid or an arrangement satisfactory to Council is not entered into by the rateable person before the time fixed for sale, Council will proceed with the sale.

Auctioneer's Name: To be advised.

Date of Auction: Saturday, 13th April 2013.

Place of Auction: Walgett Shire Council Chambers, 77 Fox Street, Walgett.

Time of Auction: 10:30 a.m.

Any requests for information should be directed to Council:

77 Fox Street (PO Box 31), Walgett NSW 2832.

Telephone: (02) 6828 1399

Facsimile: (02) 6828 1608

Email: admin@walgett.nsw.gov.au

Donald Ramsland, General Manager, Walgett Shire Council, 77 Fox Street (PO Box 31), Walgett NSW 2832. [6833]