

### Government Gazette

OF THE STATE OF NEW SOUTH WALES

Number 57 Friday, 1 June 2012

Published under authority by Government Advertising

### **LEGISLATION**

### Online notification of the making of statutory instruments

Week beginning 21 May 2012

THE following instruments were officially notified on the NSW legislation website (www.legislation.nsw.gov.au) on the dates indicated:

### **Proclamations commencing Acts**

Business Names (Commonwealth Powers) Act 2011 No 44 (2012-209) — published LW 25 May 2012

### Regulations and other statutory instruments

Assisted Reproductive Technology Amendment (Transitional Provisions Relating to Donated Gametes) Regulation 2012 (2012-201) — published LW 25 May 2012

Local Government (General) Amendment (Narrabri Elections) Regulation 2012 (2012-202) — published LW 25 May 2012

### **Environmental Planning Instruments**

Blue Mountains Local Environmental Plan 2005 (Amendment No 23) (2012-204) — published LW 25 May 2012

Campbelltown (Urban Area) Local Environmental Plan 2002 (Amendment No 24) (2012-205) — published LW 25 May 2012

Mosman Local Environmental Plan 2012 (Amendment No 1) (2012-206) — published LW 25 May 2012 Port Stephens Local Environmental Plan 2000 (Amendment No 37) (2012-207) — published LW 25 May 2012 State Environmental Planning Policy (Major Development) Amendment (Vincentia Coastal Village Site) 2012 (2012-203) — published LW 25 May 2012

Wollongong Local Environmental Plan 2009 (Amendment No 11) (2012-208) — published LW 25 May 2012

### **Proclamation**



# Water Management (Lower Gingham Private Irrigation District No 1) Proclamation 2012

under the

Water Management Act 2000

The Honourable Thomas Frederick Bathurst, Lieutenant-Governor

I, the Honourable Thomas Frederick Bathurst, Lieutenant-Governor of the State of New South Wales, with the advice of the Executive Council, and in pursuance of section 143 of the *Water Management Act 2000*, make the following Proclamation.

Signed and sealed at Sydney, this 30th day of May 2012.

By His Excellency's Command,

KATRINA HODGKINSON, M.P., Minister for Primary Industries

GOD SAVE THE QUEEN!

Water Management (Lower Gingham Private Irrigation District No 1) Proclamation 2012

Clause 1

## Water Management (Lower Gingham Private Irrigation District No 1) Proclamation 2012

under the

Water Management Act 2000

### 1 Name of Proclamation

This Proclamation is the Water Management (Lower Gingham Private Irrigation District No 1) Proclamation 2012.

### 2 Commencement

This Proclamation commences on the day on which it is published in the Gazette

### 3 Definitions

(1)In this Proclamation:

the Act means the Water Management Act 2000.

the plan means the plan marked "Gingham Pipeline Project PID Plan" (Plan No INV0806-PL08c) published by the Office of Water and deposited at the offices of the Department of Primary Industries referred to in clause 6.

**relevant petition** means the petition lodged with the Minister under section 142 of the Act for the constitution of lands as a private water supply district to be known as the Lower Gingham Private Irrigation District No 1 (notice of the particulars of which were published pursuant to that section in Gazette No 15 of 18 February 2011 at page 773).

(2) Notes included in this Proclamation do not form part of this Proclamation.

### 4 Constitution of certain lands as Lower Gingham Private Irrigation District No 1

The lands described in columns 1 and 2 of the table in Annexure B of the relevant petition are constituted as a water supply district to be known as the Lower Gingham Private Irrigation District No 1.

WS12/180 Page 2

Water Management (Lower Gingham Private Irrigation District No 1)
Proclamation 2012

Clause 5

### 5 Boundaries of Private Irrigation District

The boundaries of the Lower Gingham Private Irrigation District No 1 are as shown by the distinctive marking indicating "PID Boundary" on the plan.

### 6 Office of Ministerial Corporation at which plan of private irrigation district is exhibited

The plan is exhibited at the offices of the Office of Water, Department of Primary Industries, Government Office Block, 66-68 Frome Street, Moree.

### 7 Corporate name of private irrigation board for district

The corporate name of the private irrigation board for the Lower Gingham Private Irrigation District No 1 is Lower Gingham PID No 1 Board.

### 8 Time and place for first election of members of Board

The first election of members of the Lower Gingham PID No 1 Board must be held on 6 July 2012 at 10.00am at the 'Morialta Woolshed', 'Quisisana', Watercourse Road, Moree 2400.

**Note.** Clause 68 of the *Water Management (General) Regulation 2011* (Uncontested elections) provides that if the number of persons who have been duly nominated as candidates by the close of nominations does not exceed the number of persons to be elected, each of those persons is taken to have been elected.

Clause 69 of the Regulation (Contested elections) provides that if the number of persons who have been duly nominated as candidates by the close of nominations exceeds the number of persons to be elected, a ballot must be held.

WS12/180 Page 3

### **OFFICIAL NOTICES**

### **Appointments**

### CRIMES (ADMINISTRATION OF SENTENCES) ACT 1999

State Parole Authority
Appointment of Community Member

HIS Excellency the Lieutenant Governor, with the advice of the Executive Council and pursuant to the provisions of the Crimes (Administration of Sentences) Act 1999, has approved the appointment of Barrie EAST as a community member of the State Parole Authority for a period of three (3) years dating on and from 23 May 2012 until 22 May 2015.

GREG SMITH, Minister for Justice

### CRIMES (ADMINISTRATION OF SENTENCES) ACT 1999

State Parole Authority
Appointment of Community Member

HIS Excellency the Lieutenant Governor, with the advice of the Executive Council and pursuant to the provisions of the Crimes (Administration of Sentences) Act 1999, has approved the appointment of Douglas EATON as a community member of the State Parole Authority for a period of three (3) years dating on and from 23 May 2012 until 22 May 2015.

GREG SMITH, Minister for Justice

### **EDUCATION ACT 1990**

Notification of an Appointment to the Board of Studies

I, ADRIAN PICCOLI, M.P., Minister for Education, in pursuance of Schedule 1, Clause 8 of the Education Act 1990, re-appoint Dr Timothy WRIGHT as a member of the Board of Studies, being a nominee provided under section 100 (3) (d), for a term commencing on and from 30 June 2012 until 29 June 2015.

ADRIAN PICCOLI, M.P., Minister for Education

### **LOCAL GOVERNMENT ACT 1993**

Appointment as the Member of the Local Government Pecuniary Interest and Disciplinary Tribunal

THE Honourable THOMAS FREDERICK BATHURST, Lieutenant-Governor of the State of New South Wales, with the advice of the Executive Council and pursuant to section 488 and Schedule 4 of the Local Government Act 1993, has appointed Adrian GALASSO, S.C., as the Member of the Local Government Pecuniary Interest and Disciplinary Tribunal for the period commencing on 30 May 2012 and expiring on 30 June 2014.

DON PAGE, M.P., Minister for Local Government

### **Roads and Maritime Services**

### **ROADS ACT 1993**

**ORDER** 

MARIE BASHIR, Governor

I, Professor MARIE BASHIR, AC, CVO, Governor of the State of New South Wales, with the advice of the Executive Council, and in pursuance of the definition of *approved toll camera* in section 250A of the Roads Act 1993, do, by this my Order, approve the following types of digital camera as being designed to take a photograph of a vehicle as it is driven past a toll point and to record on the photograph the matters specified in that definition:

Types of digital camera:

Kapsch VR SU Colour FX-970 and Kapsch VR SU LPN FX-967

Signed at Sydney, this 9th day of May 2012.

By Her Excellency's Command,

DUNCAN GAY, M.L.C., Minister for Roads and Ports

Notice under the Road Transport (Mass, Loading and Access) Regulation 2005

I, PETER DUNCAN, Chief Executive Roads and Maritime Services, pursuant to Clause 20 of the Road Transport (Mass, Loading and Access) Regulation 2005, hereby amend the Class 2 Road Train Notice 2010, as published in the *New South Wales Government Gazette* No. 117 on 24 September 2010, at pages 4671 to 4718, as set out in the Schedule of this Notice.

PETER DUNCAN, Chief Executive, Roads and Maritime Services

### **SCHEDULE**

### 1. Citation

This Notice may be cited as the Roads and Maritime Services Class 2 Road Train (Amendment) Notice No. 2/2012.

### 2. Commencement

This Notice takes effect on and from the date of publication in the New South Wales Government Gazette.

### 3. Effect

This Notice remains in force up to and including 30 September 2015, unless it is repealed earlier.

### 4. Amendment

Insert the following routes into the table at Appendix 1, under the heading Part 1 –Approved 36.5 metre Road Train routes NSW South West Region.

Туре	Road No.	Road Name	Starting Point	Finishing Point
RT.	MR80.	Irrigation Way (Wamoon Avenue).	Entrance to Rice Distribution Centre on Wamoon Avenue, 70m west of Acacia Avenue, West Leeton.	Canal Street, Leeton.
RT.	MR80.	Irrigation Way.	Canal Street, Leeton.	Murrami Road, Murrami.

Notice under Clause 20 of the Road Transport (Mass, Loading and Access) Regulation 2005

FORBES SHIRE COUNCIL, in pursuance of Division 4 of Part 2 of the Road Transport (Mass, Loading, Access) Regulation 2005, by this Notice, specify the routes and areas on or in which 25 metre B-Doubles/Road Train may be used subject to any requirements or conditions set out in the Schedule.

Dated: 11 May 2012.

CARISSA BYWATER, General Manager, Forbes Shire Council (by delegation from the Minister for Roads)

### **SCHEDULE**

### 1. Citation

This Notice may be cited as Forbes Shire Council 25 Metre B-Double Notice No. 01/2012.

### 2. Commencement

This Notice takes effect on the date of gazettal.

### 3. Effect

This Notice remains in force until 30 September 2015, unless it is amended or repealed earlier.

### 4. Application

This Notice applies to those 25 metre B-Double vehicles which comply with Schedule 1 of the Road Transport (Mass, Loading and Access) Regulation 2005 and Schedule 2 of the Road Transport (Vehicle Registration) Regulation 2007.

### 5. Routes

Туре	Road No.	Road Name	Starting Point	Finishing Point	Conditions
25	R829	Warrul Road, Forbes Shire Council.	Newell Highway (HW17S) intersection with Warrul Road, approx 3km south of Forbes.	95 Warrul Road, Forbes (approx 0.93km west along Warrul Road, from intersection with HW17S).	not permitted between

Notice under Clause 20 of the Road Transport (Mass, Loading and Access) Regulation 2005

CABONNE COUNCIL, in pursuance of Division 4 of Part 2 of the Road Transport (Mass, Loading, Access) Regulation 2005, by this Notice, specify the routes and areas on or in which 25 metre B-Doubles may be used subject to any requirements or conditions set out in the Schedule.

Dated: 23rd May 2012.

G. L. P. FLEMING, General Manager, Cabonne Council (by delegation from the Minister for Roads)

### **SCHEDULE**

### 1. Citation

This Notice may be cited as Cabonne Council 25 Metre B-Double Route Notice No. 1/2012.

### 2. Commencement

This Notice takes effect on date of gazettal.

### 3. Effect

This Notice remains in force until 30 September 2015, unless it is amended or repealed earlier.

### 4. Application

This Notice applies to those 25 Metre B-Double vehicles which comply with Schedule 1 of the Road Transport (Mass, Loading and Access) Regulation 2005 and Schedule 2 of the Road Transport (Vehicle Registration) Regulation 2007.

### 5. Routes

Туре	Road No.	Road Name	Starting Point	Finishing Point	Conditions
25.	MR238.	Nangar Road, Cabonne Council.	Entrance to Oakleigh Feedlot, 1315 Nangar Road.	MR237 Nangar Road/ Warraderry Way intersection.	80km/hr speed limit applies.
25.	MR237.	Warraderry Way, Cabonne Council.	MR237 Nangar Road/ Warraderry Way intersection.	Entrance to Graincorp Silos, 5914 Warraderry Way, Nyrang Creek.	80 km/hr speed limit applies.

Notice under the Road Transport (Mass, Loading and Access) Regulation 2005

ORANGE CITY COUNCIL, in pursuance of the Road Transport (Mass, Loading, Access) Regulation 2005, makes the amendment in the Schedule to the routes and areas previously specified on or in which 19m B-Doubles may be used.

Dated: 28 May 2012.

GARY STYLES
General Manager
Orange City Council
(by delegation from the Minister for Roads)

### **SCHEDULE**

### 1. Citation

This Notice may be cited as the Orange City Council 19m B-Doubles Repeal Notice No. 2/2012.

### 2. Commencement

This Notice takes effect on the date of gazettal.

### 3. Amendment

The General B Double Permit Notice 2010, is amended by omitting the following from that Notice:

Туре	Road	Starting Point	Finishing Point
19m.	Dairy Creek Road, Orange.	Mitchell Highway.	Elsham Avenue.
19m.	Whiley Road, Spring Hill.	Carcoar Street, Spring Hill.	Millthorpe Road.

Notice under the Road Transport (Mass, Loading and Access) Regulation 2005

ORANGE CITY COUNCIL, in pursuance of the Road Transport (Mass, Loading, Access) Regulation 2005, make the amendment in the Schedule to the routes and areas previously specified on or in which 19 metre B-Doubles may be used.

Dated: 28 May 2012.

GARY STYLES
General Manager
Orange City Council
(by delegation from the Minister for Roads)

### **SCHEDULE**

### 1. Citation

This Notice may be cited as the Orange City Council 19 metre B-Double Notice No. 3/2012.

### 2. Commencement

This Notice takes effect on the date of gazettal.

### 3. Effect

This Notice remains in force until 1 September 2015, unless it is amended or repealed earlier.

### 4. Application

This Notice applies to those 19 metre B-Double vehicles where gross weight exceeds 50 tonnes which comply with Schedule 1 of the Road Transport (Mass, Loading and Access) Regulation 2005 and Schedule 2 of the Road Transport (Vehicle Registration) Regulation 2007.

### 5. Routes

Туре	Road Name	Starting Point	Finishing Point
19m.	Dairy Creek Road, Orange.	Mitchell Highway.	Lone Pine Road.
19m.	Blowes Road, Orange.	Lone Pine Road.	Elsham Avenue.
19m.	Whiley Road, Spring Hill.	Chapman Street.	Millthorpe Road.

Notice under Clause 20 of the Road Transport (Mass, Loading and Access) Regulation 2005

SINGLETON COUNCIL, in pursuance of Division 4 of Part 2 of the Road Transport (Mass, Loading, Access) Regulation 2005, by this Notice, specify the routes and areas on or in which 25 metre B-Doubles may be used subject to any requirements or conditions set out in the Schedule.

Dated: 28th May 2012.

M. SHAH,
Manager Works for
L. Hyam,
General Manager,
Singleton Council
(by delegation from the Minister for Roads)

### **SCHEDULE**

### 1. Citation

This Notice may be cited as Singleton Council 25 metre B-Double Route Notice No. 1/2012.

### 2. Commencement

This Notice takes effect on the date of gazettal.

### 3. Effect

This Notice remains in force until 1 September 2015, unless it is amended or repealed earlier.

### 4. Application

This Notice applies to those 25 metre B-Double vehicles which comply with Schedule 1 of the Road Transport (Mass, Loading and Access) Regulation 2005 and Schedule 2 of the Road Transport (Vehicle Registration) Regulation 2007.

#### 5. Route

Туре	Road Name	Starting Point	Finishing Point
25.	Comleroi Road, Warkworth.	Golden Highway.	Entry to "Archerfield" access road, Warkworth – 3.35km from the Golden Highway.

Notice under Clause 20 of the Road Transport (Mass, Loading and Access) Regulation 2005

HARDEN SHIRE COUNCIL in pursuance of Division 4 of Part 2 of the Road Transport (Mass, Loading, Access) Regulation 2005, by this Notice, specify the routes and areas on or in which 25 metre B-Doubles may be used subject to any requirements or conditions set out in the Schedule.

Dated: 28 May 2012.

MAX KERSHAW, General Manager, Harden Shire Council (by delegation from the Minister for Roads)

### **SCHEDULE**

### 1. Citation

This Notice may be cited Harden Shire Council 25 Metre B-Double Route Notice No. 01/2012.

### 2. Commencement

This Notice takes effect on the date of gazettal.

### 3. Effect

This Notice remains in force until 1 September 2015, unless it is amended or repealed earlier.

### 4. Application

This Notice applies to those 25 metre B-Double vehicles which comply with Schedule 1 of the Road Transport (Mass, Loading and Access) Regulation 2010 and Schedule 2 of the Road Transport (Vehicle Registration) Regulation 2007.

### 5. Routes

Туре	Road No.	Road Name	Starting Point	Finishing Point
25.	MR381.	Jugiong Road.	Albury Street (MR84).	Futter Park Road.
25.		Futter Park Road.	Jugiong Road (MR381).	Beggan Beggan Road.

Notice under Clause 20 of the Road Transport (Mass, Loading and Access) Regulation 2005

GOULBURN MULWAREE COUNCIL, in pursuance of Division 4 of Part 2 of the Road Transport (Mass, Loading, Access) Regulation 2005, by this Notice, specify the routes and areas on or in which 19 metre B-Doubles may be used subject to any requirements or conditions set out in the Schedule.

Dated: 29 May 2012.

CHRIS BERRY, General Manager, Goulburn Mulwaree Council (by delegation from the Minister for Roads)

### **SCHEDULE**

### 1. Citation

This Notice may be cited as Goulburn Mulwaree Council 19 Metre B-Double Route Notice No. 1/2012.

### 2. Commencement

This Notice takes effect on the date of gazettal.

### 3. Effect

This Notice remains in force until 1 September 2015, unless it is amended or repealed earlier.

### 4. Application

This Notice applies to those 19 metre B-Double vehicles where gross weight exceeds 50 tonnes which comply with Schedule 1 of the Road Transport (Mass, Loading and Access) Regulation 2005 and Schedule 2 of the Road Transport (Vehicle Registration) Regulation 2007.

### 5. Routes

Туре	Road Name	Starting Point	Finishing Point
19m.	Jerrara Road, Marulan.	HW2 Hume Highway.	Glynmar Road.
19m.	Glynmar Road, Marulan.	Jerrara Road.	Property 'Morland', 270 Glynmar Road.

### **ROADS ACT 1993**

Order - Section 159

Establishment of Public Reserve at East Albury in the Albury City Council area

Roads and Maritime Services, by this order, under Section 159 of the Roads Act 1993, places the land described in the following schedule under the control of Albury City Council.

T D Craig Manager Compulsory Acquisition and Road Dedication Roads and Maritime Services

### **SCHEDULE**

All those pieces or parcels of land situated in the Albury City Council area, Parish of Albury and County of Goulburn, being:

Lots 1 to 6 inclusive Deposited Plan 1172095;

Lot 1 Deposited Plan 39179;

Lots A and B Deposited Plan 164377;

Lot 24 Deposited Plan 243603;

Lots 1 and 2 Deposited Plan 784682; and

Lot 4 Section B Deposited Plan 32698.

(RMS Papers: SF2012/010370 Vol 1; RO 2/4.158)

### **ROADS ACT 1993**

Notice of Dedication of Land as Public Road at East Albury in the Albury City Council area

Roads and Maritime Services, by its delegate, dedicates the land described in the schedule below as public road under section 10 of the Roads Act 1993.

T D Craig Manager Compulsory Acquisition and Road Dedication Roads and Maritime Services

### **SCHEDULE**

All those pieces or parcels of land situated in the Albury City Council area, Parish of Albury and County of Goulburn, shown as Lots 22, 24 and 25 Deposited Plan 1172095.

(RMS Papers: SF2012/010370 Vol 1; RO 2/4.158)

## Department of Trade and Investment, Regional Infrastructure and Services

#### MINERAL RESOURCES

NOTICE is given that the following application has been received:

### EXPLORATION LICENCE APPLICATION

(T12-1137)

No. 4590, GOLD AND COPPER RESOURCES PTY LIMITED (ACN 124 534 863), area of 21 units, for Group 1, dated 29 May 2012. (Orange Mining Division).

CHRIS HARTCHER, M.P., Minister for Resources and Energy

NOTICE is given that the following applications have been granted:

### EXPLORATION LICENCE APPLICATIONS

(T11-0120)

No. 4238, now Exploration Licence No. 7927, CLANCY EXPLORATION LIMITED (ACN 105 578 756), County of Kennedy, Map Sheet (8432), area of 67 units, for Group 1, dated 4 May 2012, for a term until 4 May 2014. As a result of the grant of this title, Exploration Licence No. 6822 has ceased to have effect.

### (T11-0124)

No. 4240, now Exploration Licence No. 7928, SILVER MINES LIMITED (ACN 107 452 942), Counties of Bligh, Lincoln and Napier, Map Sheet (8733, 8734, 8833, 8834), area of 93 units, for Group 1, dated 4 May 2012, for a term until 4 May 2014.

### (T11-0139)

No. 4255, now Exploration Licence No. 7926, NEWMONT EXPLORATION PTY LTD (ACN 006 306 690), County of Gordon, Map Sheet (8632), area of 12 units, for Group 1, dated 2 May 2012, for a term until 2 May 2014.

### (T11-0175)

No. 4289, now Exploration Licence No. 7939, NEWMONT EXPLORATION PTY LTD (ACN 006 306 690), Counties of Georgiana and Westmoreland, Map Sheet (8830), area of 52 units, for Group 1, dated 16 May 2012, for a term until 16 May 2014.

### (T11-0176)

No. 4290, now Exploration Licence No. 7940, NEWMONT EXPLORATION PTY LTD (ACN 006 306 690), County of Kennedy, Map Sheet (8532), area of 18 units, for Group 1, dated 16 May 2012, for a term until 16 May 2014.

### (T11-0232)

No. 4325, now Exploration Licence No. 7930, PLATSEARCH NL (ACN 003 254 395), Counties of Kennedy and Narromine, Map Sheet (8532, 8533), area of 100 units, for Group 1, dated 4 May 2012, for a term until 4 May 2014.

### (T11-0322)

No. 4405, now Exploration Licence No. 7933, AWATI RESOURCES PTY LTD (ACN 106 020 419), Counties of Evelyn and Tongowoko, Map Sheet (7238, 7239), area of

64 units, for Group 1, dated 10 May 2012, for a term until 10 May 2014.

### (T11-0342)

No. 4426, now Exploration Licence No. 7934, AWATI RESOURCES PTY LTD (ACN 106 020 419), County of Evelyn, Map Sheet (7238), area of 36 units, for Group 1, dated 10 May 2012, for a term until 10 May 2014.

CHRIS HARTCHER, M.P., Minister for Resources and Energy

NOTICE is given that the following applications for renewal have been received:

(T82-1488)

Exploration Licence No. 3767, CLIMAX AUSTRALIA PTY LIMITED (ACN 002 164 598), area of 20 units. Application for renewal received 25 May 2012.

### (12-2614)

Exploration Licence No. 5965, HUNTER VALLEY ENERGY COAL PTY LTD (ACN 062 894 464), area of 4131 hectares. Application for renewal received 23 May 2012.

### (06-0058)

Exploration Licence No. 6567, MERIDIAN ACQUISITIONS PTY LTD (ACN 125 825 532), area of 12 units. Application for renewal received 24 May 2012.

### (06-0079)

Exploration Licence No. 6589, NEWCREST MINING LIMITED (ACN 005 683 625), area of 4 units. Application for renewal received 25 May 2012.

### (06-0137)

Exploration Licence No. 6593, NEWCREST OPERATIONS LIMITED (ACN 009 221 505), area of 19 units. Application for renewal received 25 May 2012.

CHRIS HARTCHER, M.P., Minister for Resources and Energy

### RENEWAL OF CERTAIN AUTHORITIES

NOTICE is given that the following authorities have been renewed:

### (07-8121)

Exploration Licence No. 6114, SILVER MINES LIMITED (ACN 107 452 942), County of Clive, Map Sheet (9239), area of 6 units, for a further term until 13 August 2013. Renewal effective on and from 23 May 2012.

### (07-0073)

Exploration Licence No. 6744, BEMAX RESOURCES LIMITED (ACN 009 247 858), County of Wentworth, Map Sheet (7329, 7330, 7430), area of 114 units, for a further term until 1 April 2013. Renewal effective on and from 20 March 2012.

### (07-0136)

Exploration Licence No. 6838, CTK CONSTRUCTIONS PTY LTD (ACN 001 889 836), County of Macquarie, Map Sheet (9434), area of 4 units, for a further term until 24 July 2013. Renewal effective on and from 23 May 2012.

### (07-0378)

Exploration Licence No. 6996, HILL END GOLD LIMITED (ACN 072 692 365), County of Wellington, Map Sheet (8732, 8832), area of 96 units, for a further term until 21 December 2013. Renewal effective on and from 23 May 2012.

### (07-7147)

Exploration (Prospecting) Licence No. 1050, CONRAD SILVER MINES PTY LTD (ACN 106 967 506), County of Hardinge, Map Sheet (9138), area of 4 units, for a further term until 22 October 2014. Renewal effective on and from 18 May 2012.

### (11-4823)

Consolidated Mining Lease No. 4 (Act 1992), NOVACOAL AUSTRALIA PTY LIMITED (ACN 000 013 990), Parish of Howick, County of Durham; Parish of Liddell, County of Durham; Parish of Ravensworth, County of Durham and Parish of Savoy, County of Durham, Map Sheet (9033-2-S), area of 2162 hectares, for a further term until 3 June 2033. Renewal effective on and from 7 May 2012.

CHRIS HARTCHER, M.P., Minister for Resources and Energy

### **TRANSFERS**

### (11-4970)

Exploration Licence No. 7717, formerly held by GEOCENTRIC EXPLORATION PTY LTD (ACN 097 559 067) has been transferred to DRL (GUNDAGAI) PTY LIMITED (ACN 147 939 599). The transfer was registered on 21 May 2012.

### (11-4970)

Exploration Licence No. 7718, formerly held by GEOCENTRIC EXPLORATION PTY LTD (ACN 097 559 067) has been transferred to DRL (ADELONG) PTY LIMITED (ACN 147 939 491). The transfer was registered on 21 May 2012.

### (11-4970)

Exploration Licence No. 7730, formerly held by GEOCENTRIC EXPLORATION PTY LTD (ACN 097 559 067) has been transferred to DRL (IRONBARKS) PTY LIMITED (ACN 147 939 544). The transfer was registered on 21 May 2012.

### (11-4970)

Exploration Licence No. 7804, formerly held by GEODISCOVERY PTY LTD (ACN 141324423) has been transferred to DRL (MOUNT MARGARET) PTY LIMITED (ACN 147 939 562). The transfer was registered on 21 May 2012.

CHRIS HARTCHER, M.P., Minister for Resources and Energy

### **PRIMARY INDUSTRIES**

### FISHERIES MANAGEMENT ACT 1994

Fisheries Management (Aquaculture) Regulation 2007

Clause 39 (4) – Notice of Aquaculture Lease Renewal

THE Minister has renewed the following Class 1 Aquaculture Leases:

OL81/155 within the estuary of Wagonga Inlet, having an area of 0.2628 hectares to Wayne DAVIES and Phillip DAVIES of Wallaga Lake NSW, for a term of 15 years expiring on 11 March 2027.

OL80/124 within the estuary of Wagonga Inlet, having an area of 0.9759 hectares to NAROOMA BRIDGE OYSTERS PTY LIMITED of Clifton Hill Vic, for a term of 15 years expiring on 28 October 2026.

OL80/050 within the estuary of the Manning River, having an area of 0.4487 hectares to Jason BLOOMFIELD of Mitchells Island, for a term of 15 years expiring on 28 February 2027.

OL96/004 within the estuary of the Hastings River, having an area of 1.8927 hectares to BAYSALT PTY LTD of Port Macquarie, for a term of 15 years expiring on 27 June 2026.

OL95/024 within the estuary of the Hastings River, having an area of 0.3115 hectares to Leonard GIRDLER of Port Macquarie, for a term of 15 years expiring on 24 March 2027.

OL80/138 within the estuary of Camden Haven, having an area of 2.3585 hectares to ROB ARMSTRONG OYSTERS PTY LTD of Laurieton, for a term of 15 years expiring on 19 October 2026.

OL88/034 within the estuary of the Manning River, having an area of 0.7438 hectares to ARMSTRONG OYSTERS PTY LTD of Laurieton, for a term of 15 years expiring on 21 February 2027.

Clause 37 (3) – Notice of Granting of Class 1 Aquaculture Lease

THE Minister has granted the following Class 1 Aquaculture Lease:

OL58/131 within the estuary of the Hawkesbury River, having an area of 2.4449 hectares to DENIS CHRISTIE & ASSOCIATES PTY LTD of Brooklyn NSW, for a term of 15 years expiring on 24 February 2027.

BILL TALBOT,
Director,
Aquaculture, Conservation and Marine Parks,
Fisheries Division,
NSW Department of Primary Industries

### **RURAL ASSISTANCE ACT 1989**

Revocation and Appointment of Chief Executive of the New South Wales Rural Assistance Authority

His Excellency the Honourable Thomas Frederick Bathurst, Lieutenant-Governor of the State of New South Wales in the Commonwealth of Australia

I, the Honourable THOMAS FREDERICK BATHURST, Lieutenant-Governor of the State of New South Wales, with the advice of the Executive Council, pursuant to section 11 of the Rural Assistance Act 1989, hereby:

- Revoke the appointment of GEORGE DAVEY as Chief Executive of the New South Wales Rural Assistance Authority, dated 3 December 2008 and published in the New South Wales Government Gazette No. 155 on 5 December 2008, at page 11784; and
- 2. Appoint MICHAEL BULLEN as Chief Executive of the New South Wales Rural Assistance Authority from the date of the Lieutenant-Governor's approval until 30 November 2014.

Signed and sealed at Sydney, this 23rd day of May 2012.

By His Excellency's Command,

KATRINA ANN HODGKINSON, M.P., Minister for Primary Industries

GOD SAVE THE QUEEN!

### **LANDS**

### ARMIDALE CROWN LANDS OFFICE

108 Faulkner Street (PO Box 199A), Armidale NSW 2350 Phone: (02) 6770 3100 Fax (02) 6772 8782

### NOTIFICATION OF CLOSING OF A ROAD

IN pursuance of the provisions of the Roads Act 1993, the road hereunder described is closed and the lands comprised therein cease to be public road and the rights of passage and access that previously existed in relation to the road is extinguished. Upon closing, title to the land, comprising the former public road, vests in the body specified in the Schedule hereunder.

> ANDREW STONER, M.P., Minister for Regional Infrastructure and Services

### Description

Parish – Glen Innes; County – Gough; Land District – Armidale; L.G.A. - Glen Innes Severn Shire

Road Closed: Lot 1, DP 1169610.

File No.: AE06 H 132.

#### Schedule

On closing, the land within Lot 1, DP 1169610 remains vested in the State of New South Wales as Crown Land.

### Description

Parishes - Tia and Tiara; County - Vernon; Land District - Walcha; L.G.A. - Walcha

Road Closed: Lots 3-4, DP 1169618.

File No.: AE07 H 86.

### Schedule

On closing, the land within Lots 3-4, DP 1169618 remains vested in the State of New South Wales as Crown Land.

### Description

Parish – Butler; County – Sandon; Land District – Armidale; L.G.A. – Armidale Dumaresq

Road Closed: Lot 1, DP 1173995.

File No.: 09/04472.

### Schedule

On closing, the land within Lot 1, DP 1173995 remains vested in the State of New South Wales as Crown Land.

### ADDITION TO RESERVED CROWN LAND

PURSUANT to section 88 of the Crown Lands Act 1989, the Crown Land specified in Column 1 of the Schedule hereunder, is added to the reserved land as specified opposite thereto in Column 2 of the Schedule.

> ANDREW STONER, M.P., Minister for Regional Infrastructure and Services

> > Column 2

### **SCHEDULE**

Column 1 Land District: Armidale. Local Government Area: Clarence Valley. Locality: Hernani. Lot 7012, DP 1029617. Parish: Hernani. County: Fitzroy.

Area: 8448 square metres. File No.: 09/18601.

Reserve No.:1033748. Public Purpose: Access, government purposes, public recreation and recreational fishing. Notified: 18 November 2011. Lot 7338, DP 1165771, Parish Wallarah, County Northumberland. Lot 7316, DP 755227, Parish Gosford, County Northumberland. Part Lot 7310, DP 1165406. Parish Gosford, County Northumberland. Lot 91, DP 751462, Parish Lookout,

County Clarke. New Area: Approx. 38.614

hectares.

Note: This addition does not revoke any current reserves within these areas.

### **ERRATUM**

IN the notice appearing in New South Wales Government Gazette dated 17 February 2012, Folio 456, under the heading "Appointment of Administrator to Manage a Reserve Trust", the person specified in Column 1 should read Kevin Cameron.

File No.: 12/00950.

ANDREW STONER, M.P., Minister for Regional Infrastructure and Services

### **GOULBURN OFFICE**

### 159 Auburn Street (PO Box 748), Goulburn NSW 2580

### Phone: (02) 4824 3700 Fax: (02) 4822 4287

### NOTIFICATION OF CLOSING OF A ROAD

IN pursuance of the provisions of the Roads Act 1993, the road hereunder described is closed and the lands comprised therein cease to be public road and the rights of passage and access that previously existed in relation to the road is extinguished. Upon closing, title to the land, comprising the former public road, vests in the body specified in the Schedule hereunder.

ANDREW STONER, M.P.,

Minister for Regional Infrastructure and Services

### Description

Parishes – Gulgin and Mila; County – Wellesley; Land District – Bombala; L.G.A. – Bombala

Road Closed: Lots 1-2, DP 1175015.

File No.: GB07 H 411.

### Schedule

On closing, the land within Lots 1-2, DP 1175015 remains vested in the State of New South Wales as Crown Land.

### Description

Parish – Murringo; County – Monteagle; Land District – Young; L.G.A. – Young

Road Closed: Lot 1, DP 1174474.

File No.: 09/00835.

### Schedule

On closing, the land within Lot 1, DP 1174474 remains vested in the State of New South Wales as Crown Land.

### Description

Parish – Bungarby; County – Wellesley; Land District – Bombala; L.G.A. – Bombala

Road Closed: Lot 1, DP 1174574.

File No.: GB07 H 476.

### Schedule

On closing, the land within Lot 1, DP 1174574 remains vested in the State of New South Wales as Crown Land.

### Description

Parish – Bywong; County – Murray; Land District – Queanbeyan; L.G.A. – Palerang

Road Closed: Lot 1, DP 1175007 (subject to right of carriageway created by Deposited Plan 1175007).

File No.: GB07 H 322.

#### Schedule

On closing, the land within Lot 1, DP 1175007 remains vested in the State of New South Wales as Crown Land.

### Description

Parishes – Dalton and Dixon; County – King; Land District – Gunning; L.G.A. – Upper Lachlan Shire

Road Closed: Lot 1, DP 1174773 (subject to easement created by Deposited Plan 1174773).

File No.: GB07 H 442.

### Schedule

On closing, the land within Lot 1, DP 1174773 remains vested in the State of New South Wales as Crown Land.

### **GRAFTON OFFICE**

### 76 Victoria Street (PO Box 272), Grafton NSW 2460

Phone: (02) 6640 3400 Fax: (02) 6642 5375

### NOTIFICATION OF CLOSING OF A ROAD

IN pursuance of the provisions of the Roads Act 1993, the road hereunder described is closed and the lands comprised therein cease to be public road and the rights of passage and access that previously existed in relation to the road is extinguished. Upon closing, title to the land, comprising the former public road, vests in the body specified in the Schedule hereunder.

ANDREW STONER, M.P.,

Minister for Regional Infrastructure and Services

### Description

Parish – North Casino; County – Rous; Land District – Casino; L.G.A. – Richmond Valley

Road Closed: Lot 1, DP 1174111.

File No.: 07/3648.

### Schedule

On closing, the land within Lot 1, DP 1174111 remains vested in the State of New South Wales as Crown Land.

### Description

Parish – Ulmarra; County – Clarence; Land District – Grafton; L.G.A. – Clarence Valley

Road Closed: Lot 3, DP 1175004.

File No.: 10/15874.

### Schedule

On closing, the land within Lot 3, DP 1175004 remains vested in the State of New South Wales as Crown Land.

### Description

Parish – Byron; County – Rous; Land District – Lismore; L.G.A. – Byron

Road Closed: Lot 1, DP 1173147.

File No.: GF07 H 111.

### Schedule

On closing, the land within Lot 1, DP 1173147 remains vested in the State of New South Wales as Crown Land.

### Description

Parish – Ulmarra; County – Clarence; Land District – Grafton; L.G.A. – Clarence Valley

Road Closed: Lot 3, DP 1173932.

File No.: 11/04337.

#### Schedule

On closing, the land within Lot 3, DP 1173932 remains vested in the State of New South Wales as Crown Land.

### Description

Parishes – Copmanhurst and Eaton; County – Clarence; Land District – Grafton; L.G.A. – Clarence Valley

Road Closed: Lots 1-7, DP 1173288.

File No.: GF07 H 100.

### Schedule

On closing, the land within Lots 1-7, DP 1173288 remains vested in the State of New South Wales as Crown Land.

### **MAITLAND OFFICE**

Corner Newcastle Road and Banks Street (PO Box 6), East Maitland NSW 2323 Phone: (02) 4937 9300 Fax: (02) 4934 2252

### APPOINTMENT OF TRUST BOARD MEMBERS

PURSUANT to section 93 of the Crown Lands Act 1989, the persons whose names are specified in Column 1 of the Schedule hereunder are appointed, for the terms of office specified, as members of the trust board for the reserve trust specified opposite thereto in Column 2, which has been established and appointed as trustee of the reserve referred to opposite thereto in Column 3 of the Schedule.

ANDREW STONER, M.P., Minister for Regional Infrastructure and Services

### **SCHEDULE**

Column 1 Column 2 Column 3

Terrence Sandgate Reserve No.: 1005308. ST GEORGE Cemetery Trust. Public Purpose: Urban

(new member). services.

Phillip Maurice Notified: 16 January 2004. WILLIAMS File No.: MD87 R 2.

(new member).

### Term of Office

For a term commencing the date of this notice and expiring 15 January 2014.

### **MOREE OFFICE**

Frome Street (PO Box 388), Moree NSW 2400 Phone: (02) 6750 6400 Fax: (02) 6752 1707

### NOTIFICATION OF CLOSING OF A ROAD

IN pursuance of the provisions of the Roads Act 1993, the road hereunder described is closed and the lands comprised therein cease to be public road and the rights of passage and access that previously existed in relation to the road is extinguished. Upon closing, title to the land, comprising the former public road, vests in the body specified in the Schedule hereunder.

ANDREW STONER, M.P., Minister for Regional Infrastructure and Services

Description

Parish – Bingara; County – Murchison; Land District – Bingara; L.G.A. – Gwydir

Road Closed: Lots 1-2, DP 1173942.

File No.: ME05 H 84.

Schedule

On closing, the land within Lots 1-2, DP 1173942 remains vested in the State of New South Wales as Crown Land.

### **NEWCASTLE OFFICE**

### 437 Hunter Street, Newcastle NSW 2300 (PO Box 2185, Dangar NSW 2309 Phone: (02) 4925 4104 Fax: (02) 4925 3517

### NOTIFICATION OF CLOSING OF A ROAD

IN pursuance of the provisions of the Roads Act 1993, the road hereunder described is closed and the lands comprised therein cease to be public road and the rights of passage and access that previously existed in relation to the road is extinguished. Upon closing, title to the land, comprising the former public road, vests in the body specified in the Schedule hereunder.

ANDREW STONER, M.P.,

Minister for Regional Infrastructure and Services

Description

Parish – Broughton; County – Durham; Land District – Singleton; L.G.A. – Singleton

Road Closed: Lot 1, DP 1174928.

File No.: 10/05513.

Schedule

On closing, the land within Lot 1, DP 1174928 remains vested in the State of New South Wales as Crown Land.

Description

Parish – Boona West; County – Cunningham; Land District – Condobolin; L.G.A. – Lachlan

Road Closed: Lots 1-2, DP 1173385.

File No.: CL/00609.

Schedule

On closing, the land within Lots 1-2, DP 1173385 remains vested in the State of New South Wales as Crown Land.

Description

Parish – Tomaree; County – Gloucester; Land District – Newcastle; L.G.A. – Port Stephens

Road Closed: Lot 2, DP 1160439 (not being land under the Real Property Act).

File No.: MD05 H 565.

Schedule

On closing, the land within Lot 2, DP 1160439 remains vested in the State of New South Wales as Crown Land.

### NOTICE OF PUBLIC PURPOSE PURSUANT TO SECTION 34A (2) (B) OF THE CROWN LANDS ACT 1989

PURSUANT to section 34A(2)(b) of the Crown Lands Act 1989, the Crown reserve specified in Column 1 of the Schedule is to be occupied for the additional purpose specified in Column 2 of the Schedule.

ANDREW STONER, M.P., Minister for Regional Infrastructure and Services

**SCHEDULE** 

Column 1

Column 2

Communication facilities

Reserve No.: 79316.

Public Purpose: Public recreation.

Notified: 1 February 1957.

Locality: Tenambit.

### **ORANGE OFFICE**

### 92 Kite Street (PO Box 2146), Orange NSW 2800

Phone: (02) 6391 4300 Fax: (02) 6362 3896

### RESERVATION OF CROWN LAND

PURSUANT to section 87 of the Crown Lands Act 1989, the Crown Land specified in Column 1 of the Schedule hereunder, is reserved as specified opposite thereto in Column 2 of the Schedule.

ANDREW STONER, M.P.,

Minister for Regional Infrastructure and Services

### **SCHEDULE**

Column 1 Column 2

Land District: Bathurst.

Local Government Area:
Bathurst Regional Council.

Reserve No.: 1035128.
Public Purpose: Environmental protection.

Locality: Sunny Corner.

Lot 15, section 7, DP No. 758935, Parish Castleton, County Roxburgh.

Lot 14, section 7, DP No. 758935,

Parish Castleton, County Roxburgh.

Lot 13, section 7, DP No. 758935,

Parish Castleton, County Roxburgh.

Lot 12, section 7, DP No. 758935,

Parish Castleton, County Roxburgh.

Lot 11, section 7, DP No. 758935,

Parish Castleton, County Roxburgh.

Lot 10, section 7, DP No. 758935,

Parish Castleton, County Roxburgh.

Lot 9, section 7, DP No. 758935,

Parish Castleton, County Roxburgh.

Lot 8, section 7, DP No. 758935,

Parish Castleton, County Roxburgh.

Lot 7, section 7, DP No. 758935, Parish Castleton, County Roxburgh.

ransh Cashelon, County Roxburg

Lot 6, section 7, DP No. 758935,

Parish Castleton, County Roxburgh.

Lot 5, section 7, DP No. 758935,

Parish Castleton, County Roxburgh.

Lot 4, section 7, DP No. 758935,

Parish Castleton, County Roxburgh. Lot 3, section 7, DP No. 758935,

Parish Castleton, County Roxburgh.

Lot 2, section 7, DP No. 758935,

Parish Castleton, County Roxburgh.

Lot 1, section 7, DP No. 758935,

Parish Castleton, County Roxburgh.

Lot 20, section 6, DP No. 758935, Parish Castleton, County Roxburgh.

Lot 19, section 6, DP No. 758935,

Parish Castleton, County Roxburgh.

Lot 1, section 6, DP No. 758935,

Parish Castleton, County Roxburgh.

Lot 18, section 6, DP No. 758935,

Parish Castleton, County Roxburgh. Lot 17, section 6, DP No. 758935,

Parish Castleton, County Roxburgh.

Area: About 1.971 hectares.

File No.: 11/09006.

### APPOINTMENT OF RESERVE TRUST AS TRUSTEE OF A RESERVE

PURSUANT to section 92(1) of the Crown Lands Act 1989, the reserve trust specified in Column 1 of the Schedule hereunder, is appointed as trustee of the reserve specified opposite thereto in Column 2 of the Schedule.

ANDREW STONER, M.P.,

Minister for Regional Infrastructure and Services

### **SCHEDULE**

Column 1 Column 2

Sunny Corner Historic Reserve No.: 1035128.

Reserve Trust. Public Purpose: Environmental

protection. Notified: This day. File No.: 11/09006.

### NOTIFICATION OF CLOSING OF PUBLIC ROAD

IN pursuance of the provisions of the Roads Act 1993, the road hereunder described is closed and the land comprised therein ceases to be a public road and the rights of passage and access that previously existed in relation to the road are extinguished. On road closing, title to the land comprising the former public road vests in the body specified in the Schedule hereunder.

KATRINA HODGKINSON, M.P., Minister for Primary Industries

### Description

Parish – Barton; County – Ashburnham; Land District – Orange

Road Closed: Lot 100 in Deposited Plan 1172924.

File No.: 11/12712.

Note: On closing, the land within Lot 100 in DP 1172924 remains vested in Cabonne Council as operational land for the purposes of the Local Government Act 1993.

Council Reference: 304127: JT/RE.

### Description

Parish – Beneree; County – Bathurst; Land District – Orange; L.G.A. – Orange

Road Closed: Lot 2, DP 1152775.

File No.: 09/00626.

### Schedule

On closing, the land within Lot 2, DP 1152775 remains vested in the State of New South Wales as Crown Land.

### SYDNEY METROPOLITAN OFFICE

## Level 12, Macquarie Tower, 10 Valentine Avenue, Parramatta 2150 (PO Box 3935, Parramatta NSW 2124)

Phone: (02) 8836 5300 Fax: (02) 8836 5365

### **ROADS ACT 1993**

### **ORDER**

Transfer of a Crown Road to Council

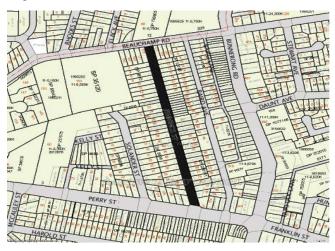
IN pursuance of the provisions of section 151, Roads Act 1993, the Crown roads specified in Schedule 1 are transferred to the Roads Authority specified in Schedule 2 hereunder, as from the date of publication of this notice and as from that date the road specified in Schedule 1 ceases to be Crown roads.

ANDREW STONER, M.P., Minister for Regional Infrastructure and Services

### SCHEDULE 1

Land District – Metropolitan; Local Government Area – Randwick; Parish – Botany; County – Cumberland

The whole of the Crown public road known as Jennings Street, Matraville, as shown by solid black shading on the diagram hereunder.



### SCHEDULE 2

Roads Authority: Randwick City Council.

File No.: 07/2593.

### SCHEDULE 1

Land District – Metropolitan; Local Government Area – Randwick; Parish – Botany; County – Cumberland

The unformed section of the Crown public road known as Denison Street, Matraville, between Beauchamp Road and Perry Street as shown by solid black shading on the diagram hereunder.



### SCHEDULE 2

Roads Authority: Randwick City Council.

File No.: 07/2593.

### **ERRATUM**

IN the notification appearing in the *New South Wales Government Gazette* of the 25 May 2012, Folio 2238, under the heading "Notification of Closing of Road" County should be Camden not Cumberland.

File No.: 10/17450.

ANDREW STONER, M.P., Minister for Regional Infrastructure and Service

### ESTABLISHMENT OF RESERVE TRUST

PURSUANT to section 92(1) of the Crown Lands Act 1989, the reserve trust specified in Column 1 of the Schedules hereunder, is established under the name stated in that Column and is appointed as trustee of the reserve specified opposite thereto in Column 2 of the Schedules.

ANDREW STONER, M.P., Minister for Regional Infrastructure and Services

### SCHEDULE 1

Column 1 Column 2

Eucla Reserve Trust. Reserve No.: 88606.
Public Purpose: Public

recreation.

Notified: 2 June 1972. File No.: 12/03357.

### SCHEDULE 2

Column 1 Column 2

Lucas Reserve Trust. Reserve No.: 88607.
Public Purpose: Public

recreation.

Notified: 2 June 1972. File No.: 12/03359.

Column 1 Column 2

Harrison Avenue Reserve

Trust.

Reserve No.: 88620.

Public Purpose: Public recreation.

Notified: 9 June 1972. File No.: 12/03360.

**SCHEDULE 4** 

Column 1 Column 2

Byrne Avenue Reserve Trust.

Reserve No.: 88788. Public Purpose: Public

recreation.

Notified: 8 December 1972.

File No.: 12/03361.

**SCHEDULE 5** 

Column 1 Column 2

Woomera Reserve Trust. Reserve No.: 88879.

Public Purpose: Public

recreation.

Notified: 23 March 1973.

File No.: 12/03362.

SCHEDULE 6

Column 1 Column 2

Quarry Reserve Trust. Reserve No.: 89523.

Public Purpose: Public

recreation.

Notified: 1 August 1975.

File No.: 12/03363.

SCHEDULE 7

Column 2 Column 1

Johnston Parade Reserve

Trust.

Reserve No.: 90795. Public Purpose: Public

recreation.

Notified: 10 June 1977. File No.: 12/03364.

**SCHEDULE 8** 

Column 1 Column 2

Reserve No.: 90822. Ella Reserve Trust.

Public Purpose: Public

recreation.

Notified: 8 July 1977.

File No.: 12/03365.

**SCHEDULE 9** 

Column 1 Column 2

Gabee Reserve Trust. Reserve No.: 90823.

Public Purpose: Public

recreation.

Notified: 8 July 1977. File No.: 12/03366.

SCHEDULE 10

Column 2 Column 1

Beatty Street Reserve Trust. Reserve No.: 91159.

Public Purpose: Public

recreation.

Notified: 16 June 1978. File No.: 12/03367.

SCHEDULE 11

Column 2 Column 1

Gibson Place Reserve Trust. Reserve No.: 91652.

Public Purpose: Public

recreation.

Notified: 7 December 1979.

File No.: 12/03368.

SCHEDULE 12

Column 1 Column 2

Jennifer Street Reserve Trust. Reserve No.: 100014.

Public Purpose: Public

recreation.

Notified: 5 September 1986.

File No.: 12/03369.

SCHEDULE 13

Column 1 Column 2

Neptune Park Reserve Trust. Dedication No.: 1000137.

Public Purpose: Public

recreation.

Notified: 11 June 1886. File No.: 12/03370.

**SCHEDULE 14** 

Column 1 Column 2

Grant Reserve Trust. Dedication No.: 500280.

Public Purpose: Public baths

Notified: 22 April 1886. File No.: 12/03371.

**SCHEDULE 15** 

Column 1 Column 2

Yarra Road Reserve Trust. Reserve No.: 44355.

Public Purpose: Public

recreation.

Notified: 15 September 1909.

File No.: 12/03324.

**SCHEDULE 16** 

Column 1 Column 2

Maroubra Bay Recreation

and Access Reserve Trust.

Dedication No.: 500182. Public Purpose: Access and

public recreation.

Notified: 13 October 1909.

File No.: 12/03325.

**SCHEDULE 17** 

Column 1 Column 2

Dedication No.: 500384. Broadarrow Reserve Trust.

Public Purpose: Public

recreation.

Notified: 21 December 1910. File No.: MN98 H 247. Reserve No.: 78118. Public Purpose: Public

recreation.

Notified: 2 December 1955.

File No.: 12/03329.

Column 1 Column 2

Benvenue Reserve Trust. Reserve No.: 61905.

Public Purpose: Public

recreation.

Notified: 6 June 1930.

File No.: 12/03326.

### **SCHEDULE 19**

Column 1 Column 2

Holmes Street Reserve Trust. Reserve No.: 61907.

Public Purpose: Public

recreation.

Notified: 6 June 1930. File No.: 12/03327.

### **SCHEDULE 20**

Column 1 Column 2

**Endeavour Avenue** Reserve No.: 62339. Reserve Trust. Public Purpose: Public

recreation.

Notified: 14 November 1930.

File No.: MN00 R 5. Reserve No.: 88604. Public Purpose: Public

recreation.

Notified: 26 May 1972. File No.: MN80 R 49.

### **SCHEDULE 21**

Column 1 Column 2

Reserve No.: 71492. Frenchmans Bay Reserve Trust. Public Purpose: Public

recreation.

Notified: 27 April 1945. File No.: MN00 R 5.

### **SCHEDULE 22**

Column 1 Column 2

Bligh Street Reserve Trust. Reserve No.: 88394.

Public Purpose: Public

recreation.

Notified: 5 November 1971.

File No.: 12/03330.

### **SCHEDULE 23**

Column 1 Column 2

Duri Reserve Trust. Reserve No.: 88605.

Public Purpose: Public

recreation.

Notified: 2 June 1972. File No.: 12/03331.

### APPOINTMENT OF CORPORATION TO MANAGE RESERVE TRUST

PURSUANT to section 95 of the Crown Lands Act 1989, the corporation specified in Column 1 of the Schedules hereunder, is appointed to manage the affairs of the reserve trust specified opposite thereto in Column 2, which is trustee of the reserve referred to in Column 3 of the Schedules.

ANDREW STONER, M.P.,

Minister for Regional Infrastructure and Services

### SCHEDULE 1

Column 1 Column 2 Column 3

Randwick City Eucla Reserve

Reserve No.: 88606. Public Purpose: Public Council. Trust. recreation.

Notified: 2 June 1972. File No.: 12/03357.

For a term commencing the date of this notice.

### SCHEDULE 2

Column 1 Column 2 Column 3

Randwick City Lucas Reserve

Council. Trust.

Reserve No.: 88607. Public Purpose: Public recreation.

Notified: 2 June 1972. File No.: 12/03359.

For a term commencing the date of this notice.

### SCHEDULE 3

Column 1 Column 2 Column 3

Harrison Avenue Randwick City

Reserve No.: 88620. Council. Reserve Trust. Public Purpose: Public

recreation.

Notified: 9 June 1972. File No.: 12/03360.

For a term commencing the date of this notice.

### **SCHEDULE 4**

Column 1 Column 2 Column 3

Randwick City Byrne Avenue Council.

Reserve No.: 88788. Reserve Trust. Public Purpose: Public

recreation.

Notified: 8 December 1972.

File No.: 12/03361.

For a term commencing the date of this notice.

### SCHEDULE 5

Column 1 Column 2 Column 3

Randwick City Reserve No.: 88879. Woomera Council. Reserve Trust.

Public Purpose: Public

recreation.

Notified: 23 March 1973. File No.: 12/03362.

For a term commencing the date of this notice.

### SCHEDULE 6

Column 1 Column 2

Randwick City Quarry Reserve

Council Trust Column 3 Reserve No.: 89523.

Public Purpose: Public recreation.

Notified: 1 August 1975.

File No.: 12/03363.

For a term commencing the date of this notice.

### SCHEDULE 7

Column 1 Column 2 Column 3

Johnston Parade Randwick City

Council. Reserve Trust. Reserve No.: 90795. Public Purpose: Public

recreation.

Notified: 10 June 1977. File No.: 12/03364.

For a term commencing the date of this notice.

Column 1 Column 2 Column 3

Randwick City Council. Trust.

Ella Reserve Reserve No.: 90822. Public Purpose: Public recreation.

Notified: 8 July 1977. File No.: 12/03365.

Column 1 Column 2 Randwick City Council.

Yarra Road Reserve Trust.

Reserve No.: 44355. Public Purpose: Public

Column 3

recreation.

Notified: 15 September 1909. File No.: 12/03324.

For a term commencing the date of this notice. For a term commencing the date of this notice.

### **SCHEDULE 9**

Column 1 Column 2 Randwick City Gabee Reserve Council. Trust.

Reserve No.: 90823. Public Purpose: Public recreation. Notified: 8 July 1977.

Column 3

File No.: 12/03366.

Maroubra Bay Trust.

Column 3 Dedication No.: 500182. public recreation. Notified: 13 October 1909.

For a term commencing the date of this notice.

### SCHEDULE 10

Column 1 Column 2 Randwick City **Beatty Street** Council. Reserve Trust.

Column 3 Reserve No.: 91159. Public Purpose: Public recreation. Notified: 16 June 1978.

For a term commencing the date of this notice.

### SCHEDULE 11

Column 1 Randwick City Council.

Column 2 Gibson Place

Reserve Trust.

Column 3

Reserve No.: 91652. Public Purpose: Public recreation.

File No.: 12/03367.

Notified: 7 December 1979. File No.: 12/03368.

For a term commencing the date of this notice.

### **SCHEDULE 12**

Column 1 Randwick City Council.

Column 2

Column 3

Jennifer Street Reserve Trust.

Reserve No.: 100014. Public Purpose: Public

recreation.

Notified: 5 September 1986. File No.: 12/03369.

For a term commencing the date of this notice.

### SCHEDULE 13

Column 1 Column 2 Randwick City Council

Neptune Park Reserve Trust. Column 3

Dedication No.: 1000137. Public Purpose: Public recreation.

Notified: 11 June 1886. File No.: 12/03370.

For a term commencing the date of this notice.

For a term commencing the date of this notice.

### SCHEDULE 14

Column 1 Column 2 Randwick City Council.

Grant Reserve Trust.

Column 3 Dedication No.: 500280. Public Purpose: Public baths site.

Notified: 22 April 1886. File No.: 12/03371.

SCHEDULE 16

**SCHEDULE 15** 

Column 1 Column 2 Randwick City Council.

Recreation and Access Reserve Public Purpose: Access and

File No.: 12/03325.

For a term commencing the date of this notice.

### SCHEDULE 17

Column 1 Column 2 Randwick City Council.

Broadarrow Reserve Trust. Dedication No.: 500384. Public Purpose: Public

Column 3

recreation. Notified: 21 December 1910. File No.: MN98 H 247.

Reserve No.: 78118. Public Purpose: Public recreation.

Notified: 2 December 1955. File No.: 12/03329.

For a term commencing the date of this notice.

### SCHEDULE 18

Column 1 Column 2 Column 3 Benvenue

Randwick City Council. Reserve Trust.

Reserve No.: 61905. Public Purpose: Public

recreation. Notified: 6 June 1930. File No.: 12/03326.

For a term commencing the date of this notice.

### SCHEDULE 19

Column 1 Column 2 Randwick City Council.

Holmes Street Reserve Trust. Column 3 Reserve No.: 61907. Public Purpose: Public

recreation. Notified: 6 June 1930. File No.: 12/03327.

For a term commencing the date of this notice.

### SCHEDULE 20

Column 1 Column 2 Randwick City Endeavour Council. Avenue Reserve Trust.

Column 3

Reserve No.: 62339. Public Purpose: Public recreation. Notified: 14 November 1930.

File No.: MN00 R 5. Reserve No.: 88394. Public Purpose: Public recreation.

Notified: 26 May 1972. File No.: MN80 R 49.

For a term commencing the date of this notice.

Column 1 Column 2

Column 3

Randwick City Council.

Frenchmans Bay Reserve Trust. Reserve No.: 71492. Public Purpose: Public recreation.

Notified: 27 April 1945. File No.: MN00 R 5.

For a term commencing the date of this notice.

### **SCHEDULE 22**

Column 1
Randwick City

Council.

Column 2

Reserve Trust.

Bligh Street

 $Column\,3$ 

Reserve No.: 88394. Public Purpose: Public

recreation.

Notified: 5 November 1971. File No.: 12/03330.

For a term commencing the date of this notice.

### SCHEDULE 23

Column 1
Randwick City
Council.

Column 2 Duri Reserve

Trust.

Column 3

Reserve No.: 88605. Public Purpose: Public

recreation.

Notified: 2 June 1972. File No.: 12/03331.

For a term commencing the date of this notice.

### APPOINTMENT OF AN ADMINISTRATOR OF A RESERVE TRUST

Pursuant to section 117 of the Crown Lands Act 1989, the person specified in Schedule 1 hereunder, is appointed to be the administrator of the reserve trusts specified in Schedule 2, which is the trustee of the reserves referred to in Schedule 3, for a term up to six months commencing from the date of this notice.

KATRINA HODGKINSON, M.P., Minister for Primary Industries

### SCHEDULE 1

John GARDINER.

### SCHEDULE 2

Field of Mars Cemetery Uniting Church Portion Trust.

Field of Mars Cemetery Baptist Portion Trust.

### SCHEDULE 3

Area at Ryde, dedicated for the purpose of general cemetery in the *New South Wales Government Gazettes* of 29 April 1884; 17 September 1920 (addition) and 3 October 1969 (addition).

Dedication Numbers: 500803 and 500805 respectively.

File Nos: MN84 R 105, MN83 R 93 and DOC 12/066556.

### TAMWORTH OFFICE

25-27 Fitzroy Street (PO Box 535), Tamworth NSW 2340 Phone: (02) 6764 5100 Fax: (02) 6766 3805

### NOTIFICATION OF CLOSING OF A ROAD

IN pursuance of the provisions of the Roads Act 1993, the road hereunder described is closed and the lands comprised therein cease to be public road and the rights of passage and access that previously existed in relation to the road is extinguished. Upon closing, title to the land, comprising the former public road, vests in the body specified in the Schedule hereunder.

ANDREW STONER, M.P., Minister for Regional Infrastructure and Services

Description

Parishes – Namoi and Tulcumba; Counties – Darling and Nandewar; Land District – Gunnedah; L.G.A. – Gunnedah

Road Closed: Lot 1, DP 1173869.

File No.: 07/3505.

Schedule

On closing, the land within Lot 1, DP 1173869 remains vested in the State of New South Wales as Crown Land.

### TAREE OFFICE

98 Victoria Street (PO Box 440), Taree NSW 2430 Phone: (02) 6591 3500 Fax: (02) 6552 2816

### NOTIFICATION OF CLOSING OF A ROAD

IN pursuance of the provisions of the Roads Act 1993, the road hereunder described is closed and the lands comprised therein cease to be public road and the rights of passage and access that previously existed in relation to the road is extinguished. Upon closing, title to the land, comprising the former public road, vests in the body specified in the Schedule hereunder.

ANDREW STONER, M.P., Minister for Regional Infrastructure and Services

Description

Parish – Forster; County – Gloucester; Land District – Taree; L.G.A. – Great Lakes

Road Closed: Lot 1, DP 1172370.

File No.: TE06 H 86.

Schedule

On closing, the land within Lot 1, DP 1172370 remains vested in the State of New South Wales as Crown Land.

### WAGGA WAGGA OFFICE

Corner Johnston and Tarcutta Streets (PO Box 60), Wagga Wagga NSW 2650 Phone: (02) 6937 2700 Fax: (02) 6921 1851

### NOTIFICATION OF CLOSING OF A ROAD

IN pursuance of the provisions of the Roads Act 1993, the road hereunder described is closed and the lands comprised therein cease to be public road and the rights of passage and access that previously existed in relation to the road is extinguished. Upon closing, title to the land, comprising the former public road, vests in the body specified in the Schedule hereunder.

ANDREW STONER, M.P.,

Minister for Regional Infrastructure and Services

Description

Parish – Buraja; County – Hume; Land District – Corowa; L.G.A. – Corowa

Road Closed: Lots 1-3, DP 1174788.

File No.: 12/00464.

Schedule

On closing, the land within Lots 1-2, DP 1174788 remains vested in the State of New South Wales as Crown Land.

On closing, the land within Lot 3, DP 1174788 becomes vested in the State of New South Wales as Crown Land.

Council's Reference: JJB:LA.

Description

Parish – Junee; County – Clarendon; Land District – Wagga Wagga; L.G.A. – Junee

Road Closed: Lot 1, DP 1174594.

File No.: 11/03255.

Schedule

On closing, the land within Lot 1, DP 1174594 remains vested in the State of New South Wales as Crown Land.

### WESTERN REGION OFFICE

### 45 Wingewarra Street (PO Box 1840), Dubbo NSW 2830

Phone: (02) 6883 5400 Fax: (02) 6884 2067

### APPOINTMENT OF CORPORATION TO MANAGE RESERVE TRUST

PURSUANT to section 95 of the Crown Lands Act 1989, the corporation specified in Column 1 of the Schedule hereunder, is appointed to manage the affairs of the reserve trust specified opposite thereto in Column 2, which is trustee of the reserve referred to in Column 3 of the Schedule.

### ANDREW STONER, M.P.,

Minister for Regional Infrastructure and Services

### **SCHEDULE**

Column 1Column 2Column 3Sunset StripLake MenindeeReserve No.: 86859.ProgressPlantationPublic Purpose: Plantation.Association Inc.Reserve Trust.Notified: 13 September 1968.File No.: WL90 R 57-3.

For a term commencing this day and expiring 31 May 2015.

### ALTERATION OF PURPOSE/CONDITIONS OF A WESTERN LANDS LEASE

IT is hereby notified that in pursuance of the provisions of section 18J, Western Lands Act 1901, the purpose and conditions of the undermentioned Western Lands Lease have been altered as shown.

ANDREW STONER, M.P.,

Minister for Regional Infrastructure and Services

Administrative District – Wentworth; Shire – Wentworth; Parishes of Palinyewah and Emu; County of Wentworth

The purpose/conditions of Western Lands Lease 942, being the land contained within Folio Identifiers 2/1173863, 5133/720112, 6563/769367, 6564/769368 and 6565/769369 have been altered from "Grazing, Cultivation (Irrigated) & Conservation" to "Grazing and Conservation" effective from 29 May 2012.

As a consequence of the alteration of purpose and conditions rent will be assessed annually in line with the Western Lands Act 1901 and Regulations.

The conditions previously annexed to Western Lands Lease 942 have been revoked and the following conditions have been annexed thereto.

### CONDITIONS AND RESERVATIONS ATTACHED TO WESTERN LANDS LEASE WLL No. 942

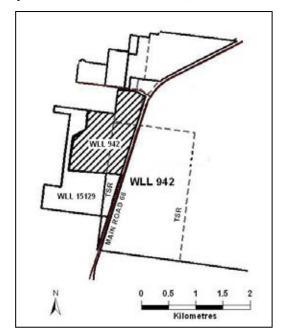
- (1) In the conditions annexed to the lease, the expression "the Minister" means the Minister administering the Western Lands Act 1901, and any power, authority, duty or function conferred or imposed upon the Minister by or under those conditions may be exercised or performed either by the Minister or by such officers of the Land and Property Management Authority as the Minister may from time to time approve.
- (2) In these conditions and reservations the expression "the Commissioner" means the Commissioner charged with the administration of the Western Lands Act 1901 ("the Act") in accordance with section 4(2) of the Act.

- (a) For the purposes of this clause the term Lessor shall include Her Majesty the Queen Her Heirs and Successors the Minister and the agents servants employees and contractors of the Lessor Her Majesty Her Majesty's Heirs and Successors and the Minister.
- (b) The lessee covenants with the Lessor to indemnify and keep indemnified the Lessor from and against all claims for injury loss or damage suffered by any person or body using or being in or upon the Premises or any adjoining land or premises of the Lessor arising out of the Holder's use of the Premises and against all liabilities for costs charges and expenses incurred by the Lessor in respect of the claim of any such person or body except to the extent that any such claims and demands arise wholly from any negligence or wilful act or omission on the part of the Lessor.
- (c) The indemnity contained in this clause applies notwithstanding that this Lease authorised or required the lessee to undertake or perform the activity giving rise to any claim for injury loss or damage.
- (d) The lessee expressly agrees that the obligations of the Holder under this clause shall continue after the expiration or sooner determination of this Lease in respect of any act deed matter or thing occurring before such expiration or determination.
- (4) The rent of the lease shall be assessed in accordance with Part 6 of the Western Lands Act 1901.
- (5) The rent shall be due and payable annually in advance on 1 July in each year.
- (6) (a) "GST" means any tax on goods and/or services, including any value-added tax, broad-based consumption tax or other similar tax introduced in Australia.
  - "GST law" includes any Act, order, ruling or regulation, which imposes or otherwise deals with the administration or imposition of a GST in Australia.
  - (b) Notwithstanding any other provision of this Agreement:
    - (i) If a GST applies to any supply made by either party under or in connection with this Agreement, the consideration provided or to be provided for that supply will be increased by an amount equal to the GST liability properly incurred by the party making the supply.
    - (ii) If the imposition of a GST or any subsequent change in the GST law is accompanied by or undertaken in connection with the abolition of or reduction in any existing taxes, duties or statutory charges (in this clause "taxes"), the consideration payable by the recipient of the supply made under this Agreement will be reduced by the actual costs of the party making the supply that are reduced directly or indirectly as a consequence of the abolition of or reduction in taxes.

- (7) The lessee shall pay all rates and taxes assessed on or in respect of the land leased during the currency of the lease.
- (8) The lessee shall hold and use the land leased bona fide for the lessee's own exclusive benefit and shall not transfer, convey or assign the land or any portion thereof without having first obtained the written consent of the Minister.
- (9) The lessee shall not enter into a sublease of the land leased unless the sublease specifies the purpose for which the land may be used under the sublease, and it is a purpose which is consistent with the purpose for which the land may be used under this lease.
- (10) If the lessee enters into a sublease of the land leased, the lessee must notify the Commissioner of the granting of the sublease within 28 days after it is granted.
- (11) The land leased shall be used only for the purpose of **Grazing & Conservation**.
- (12) The lessee shall maintain and keep in reasonable repair all improvements on the land leased during the currency of the lease and shall permit the Minister or the Commissioner or any person authorised by the Minister or the Commissioner at all times to enter upon and examine the whole or any part of the land leased and the buildings or other improvements thereon.
- (13) The lessee shall not erect or permit any person to erect any buildings or extend any existing buildings on the land leased except to the satisfaction of the Commissioner.
- (14) The lessee shall ensure that the land leased is kept in a neat and tidy condition to the satisfaction of the Commissioner and not permit refuse to accumulate on the land.
- (15) Upon termination or forfeiture of the lease the Commissioner may direct that the former lessee shall remove any structure or material from the land at his own cost and without compensation. Where such a direction has been given the former lessee shall leave the land in a clean and tidy condition free from rubbish and debris.
- (16) The lessee shall not obstruct or interfere with any reserves, roads or tracks on the land leased, or the lawful use thereof by any person.
- (17) The lessee shall erect gates on roads within the land leased when and where directed by the Commissioner for public use and shall maintain those gates together with approaches thereto in good order to the satisfaction of the Commissioner.
- (18) The right is reserved to the public of free access to, and passage along, the bank of any watercourse adjoining the land leased and the lessee shall not obstruct access or passage by any member of the public to or along the bank.
- (19) Any part of a reserve for travelling stock, camping or water supply within the land leased shall, during the whole currency of the lease, be open to the use of bona fide travellers, travelling stock, teamsters and carriers without interference or annoyance by the lessee and the lessee shall post in a conspicuous place on the reserve a notice board indicating for public

- information the purpose of such reserve and, in fencing the land leased, the lessee shall provide gates and other facilities for the entrance and exit of travelling stock, teamsters and others. The notice board, gates and facilities shall be erected and maintained to the satisfaction of the Commissioner. The lessee shall not overstock, wholly or in part, the areas leased within the reserve, the decision as to overstocking resting with the Commissioner.
- (20) The Crown shall not be responsible to the lessee or the lessee's successors in title for provision of access to the land leased.
- (21) The lessee shall comply with requirements of section 18DA of the Western Lands Act 1901 which provides that except in circumstances referred to in subsection (3) of that section, cultivation of the land leased or occupied may not be carried out unless the written consent of the Authority has first been obtained and any condition to which the consent is subject under sub section (6) is complied with.
- (22) The lessee shall undertake any fuel management and/ or provision of fire trail access in accordance with fire mitigation measures to the satisfaction of the NSW Rural Fire Service.
- (23) The lessee shall, as the Commissioner may from time to time direct, foster and cultivate on the land leased such edible shrubs and plants as the Commissioner may consider can be advantageously and successfully cultivated.
- (24) Whenever so directed by the Commissioner, the lessee shall, on such part or parts of the land leased as shall be specified in the direction, carry out agricultural practices, or refrain from agricultural practices, of such types and for such periods as the Commissioner may in the direction specify.
- (25) The lessee shall not overstock, or permit or allow to be overstocked, the land leased and the decision of the Commissioner as to what constitutes overstocking shall be final and the lessee shall comply with any directions of the Commissioner to prevent or discontinue overstocking.
- (26) The lessee shall, if the Commissioner so directs, prevent the use by stock of any part of the land leased for such periods as the Commissioner considers necessary to permit of the natural reseeding and regeneration of vegetation and, for that purpose, the lessee shall erect within the time appointed by the Commissioner such fencing as the Commissioner may consider necessary.
- (27) The lessee shall furnish such returns and statements as the Commissioner may from time to time require on any matter connected with the land leased or any other land (whether within or outside the Western Division) in which the lessee has an interest.
- (28) The lessee shall, within such time as may be specified by the Commissioner take such steps and measures as the Commissioner shall direct to destroy vermin and such animals and weeds as may, under any Act, from time to time be declared (by declaration covering the land leased) noxious in the Gazette and shall keep the land free of such vermin and noxious animals and weeds during the currency of the lease to the satisfaction of the Commissioner.

- (29) The lessee shall not remove or permit any person to remove gravel, stone, clay, shells or other material for the purpose of sale from the land leased unless the lessee or the person is the holder of a quarry license under regulations made under the Crown Lands Act 1989 or, in respect of land in a State forest, unless the lessee or the person is the holder of a forest materials licence under the Forestry Act 1916, and has obtained the special authority of the Minister to operate on the land, but the lessee may, with the approval of the Commissioner, take from the land such gravel, stone, clay, shells or other material for building and other purposes upon the land as may be required by the lessee.
- (30) The lessee shall within 3 months from the date of addition of these conditions to the lease erect and maintain to the satisfaction of the Commissioner a stock-proof fence around that part of the leased land being **133 hectares** as indicated by hatching on the diagram below.
- (31) The lessee shall ensure that during the term of the lease all domestic stock is excluded from that part of the lease specified in condition (30 above).



### ALTERATION OF PURPOSE/CONDITIONS OF A WESTERN LANDS LEASE

IT is hereby notified that in pursuance of the provisions of section 18J, Western Lands Act 1901, the purpose and conditions of the undermentioned Western Lands Lease have been altered as shown.

ANDREW STONER, M.P., Minister for Regional Infrastructure and Services

Administrative District – Wentworth; Shire – Wentworth; Parishes of Palinyewah and Emu; County of Wentworth

The purpose/conditions of Western Lands Lease 15129, being the land contained within Folio Identifier 1/1173863 have been altered from "Grazing, Cultivation (Irrigated) & Conservation" to "Cultivation (Irrigated)" effective from 29 May 2012.

As a consequence of the alteration of purpose and conditions rent will be assessed annually in line with the Western Lands Act 1901 and Regulations.

The conditions previously annexed to Western Lands Lease 15129 have been revoked and the following conditions have been annexed thereto.

### CONDITIONS AND RESERVATIONS ATTACHED TO WESTERN LANDS LEASE WLL No. 15129

- (1) In the conditions annexed to the lease, the expression "the Minister" means the Minister administering the Western Lands Act 1901, and any power, authority, duty or function conferred or imposed upon the Minister by or under those conditions may be exercised or performed either by the Minister or by such officers of the Land and Property Management Authority as the Minister may from time to time approve.
- (2) In these conditions and reservations the expression "the Commissioner" means the Commissioner charged with the administration of the Western Lands Act 1901 ("the Act") in accordance with section 4(2) of the Act.
- (a) For the purposes of this clause the term Lessor shall include Her Majesty the Queen Her Heirs and Successors the Minister and the agents servants employees and contractors of the Lessor Her Majesty Her Majesty's Heirs and Successors and the Minister.
  - (b) The lessee covenants with the Lessor to indemnify and keep indemnified the Lessor from and against all claims for injury loss or damage suffered by any person or body using or being in or upon the Premises or any adjoining land or premises of the Lessor arising out of the Holder's use of the Premises and against all liabilities for costs charges and expenses incurred by the Lessor in respect of the claim of any such person or body except to the extent that any such claims and demands arise wholly from any negligence or wilful act or omission on the part of the Lessor.
  - (c) The indemnity contained in this clause applies notwithstanding that this Lease authorised or required the lessee to undertake or perform the activity giving rise to any claim for injury loss or damage.
  - (d) The lessee expressly agrees that the obligations of the Holder under this clause shall continue after the expiration or sooner determination of this Lease in respect of any act deed matter or thing occurring before such expiration or determination.
- (4) The rent of the lease shall be assessed in accordance with Part 6 of the Western Lands Act 1901.
- (5) The rent shall be due and payable annually in advance on 1 July in each year.
- (6) (a) "GST" means any tax on goods and/or services, including any value-added tax, broad-based consumption tax or other similar tax introduced in Australia.

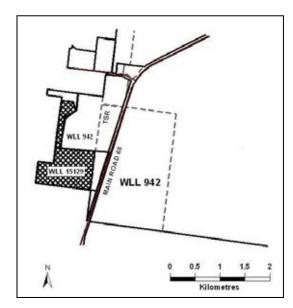
"GST law" includes any Act, order, ruling or regulation, which imposes or otherwise deals with the administration or imposition of a GST in Australia.

- (b) Notwithstanding any other provision of this Agreement:
  - (i) If a GST applies to any supply made by either party under or in connection with this Agreement, the consideration provided or to be provided for that supply will be increased by an amount equal to the GST liability properly incurred by the party making the supply.
  - (ii) If the imposition of a GST or any subsequent change in the GST law is accompanied by or undertaken in connection with the abolition of or reduction in any existing taxes, duties or statutory charges (in this clause "taxes"), the consideration payable by the recipient of the supply made under this Agreement will be reduced by the actual costs of the party making the supply that are reduced directly or indirectly as a consequence of the abolition of or reduction in taxes.
- (7) The lessee shall pay all rates and taxes assessed on or in respect of the land leased during the currency of the lease.
- (8) The lessee shall hold and use the land leased bona fide for the lessee's own exclusive benefit and shall not transfer, convey or assign the land or any portion thereof without having first obtained the written consent of the Minister.
- (9) The lessee shall not enter into a sublease of the land leased unless the sublease specifies the purpose for which the land may be used under the sublease, and it is a purpose which is consistent with the purpose for which the land may be used under this lease.
- (10) If the lessee enters into a sublease of the land leased, the lessee must notify the Commissioner of the granting of the sublease within 28 days after it is granted.
- (11) The land leased shall be used only for the purpose of **Cultivation (Irrigated)**.
- (12) The lessee shall maintain and keep in reasonable repair all improvements on the land leased during the currency of the lease and shall permit the Minister or the Commissioner or any person authorised by the Minister or the Commissioner at all times to enter upon and examine the whole or any part of the land leased and the buildings or other improvements thereon.
- (13) The lessee shall not erect or permit any person to erect any buildings or extend any existing buildings on the land leased except to the satisfaction of the Commissioner.
- (14) The lessee shall ensure that the land leased is kept in a neat and tidy condition to the satisfaction of the Commissioner and not permit refuse to accumulate on the land.
- (15) Upon termination or forfeiture of the lease the Commissioner may direct that the former lessee shall remove any structure or material from the land at his own cost and without compensation. Where such a direction has been given the former lessee shall leave the land in a clean and tidy condition free from rubbish and debris.

- (16) The lessee shall not obstruct or interfere with any reserves, roads or tracks on the land leased, or the lawful use thereof by any person.
- (17) The lessee shall erect gates on roads within the land leased when and where directed by the Commissioner for public use and shall maintain those gates together with approaches thereto in good order to the satisfaction of the Commissioner.
- (18) The right is reserved to the public of free access to, and passage along, the bank of any watercourse adjoining the land leased and the lessee shall not obstruct access or passage by any member of the public to or along the bank.
- (19) Any part of a reserve for travelling stock, camping or water supply within the land leased shall, during the whole currency of the lease, be open to the use of bona fide travellers, travelling stock, teamsters and carriers without interference or annoyance by the lessee and the lessee shall post in a conspicuous place on the reserve a notice board indicating for public information the purpose of such reserve and, in fencing the land leased, the lessee shall provide gates and other facilities for the entrance and exit of travelling stock, teamsters and others. The notice board, gates and facilities shall be erected and maintained to the satisfaction of the Commissioner. The lessee shall not overstock, wholly or in part, the areas leased within the reserve, the decision as to overstocking resting with the Commissioner.
- (20) The area within the approved cultivation area partly covers Travelling Stock and Camping Reserves 537 and 564 and suitable arrangements must be made with the relevant Livestock, Health and Pest Authority prior to commencement of any development. If suitable arrangements cannot be made with the Livestock Health and Pest Authority, the matter will be determined by the Western Lands Commissioner
- (21) The Crown shall not be responsible to the lessee or the lessee's successors in title for provision of access to the land leased.
- (22) The lessee shall comply with requirements of section 18DA of the Western Lands Act 1901 which provides that except in circumstances referred to in subsection (3) of that section, cultivation of the land leased or occupied may not be carried out unless the written consent of the Authority has first been obtained and any condition to which the consent is subject under sub section (6) is complied with.
- (23) The lessee shall not interfere with the timber on any of the land leased which is within a State forest, timber reserve or flora reserve unless authorisation has been obtained under the provisions of the Forestry Act 1916 and shall not prevent any person or persons duly authorised in that behalf from taking timber on the land leased. The lessee shall not have any property right in the timber on the land leased and shall not ringbark, kill, destroy or permit the killing or destruction of any timber unless authorised under the Forestry Act 1916 or unless approval has been issued in accordance with the Native Vegetation Act 2003, but the lessee may take such timber as the lessee may reasonably require for use on the land leased, or on any contiguous land held in the same interest, for building, fencing or firewood.

- (24) The lessee shall undertake any fuel management and/ or provision of fire trail access in accordance with fire mitigation measures to the satisfaction of the NSW Rural Fire Service.
- (25) The lessee shall, as the Commissioner may from time to time direct, foster and cultivate on the land leased such edible shrubs and plants as the Commissioner may consider can be advantageously and successfully cultivated.
- (26) Whenever so directed by the Commissioner, the lessee shall, on such part or parts of the land leased as shall be specified in the direction, carry out agricultural practices, or refrain from agricultural practices, of such types and for such periods as the Commissioner may in the direction specify.
- (27) The lessee shall not overstock, or permit or allow to be overstocked, the land leased and the decision of the Commissioner as to what constitutes overstocking shall be final and the lessee shall comply with any directions of the Commissioner to prevent or discontinue overstocking.
- (28) The lessee shall, if the Commissioner so directs, prevent the use by stock of any part of the land leased for such periods as the Commissioner considers necessary to permit of the natural reseeding and regeneration of vegetation and, for that purpose, the lessee shall erect within the time appointed by the Commissioner such fencing as the Commissioner may consider necessary.
- (29) The lessee shall furnish such returns and statements as the Commissioner may from time to time require on any matter connected with the land leased or any other land (whether within or outside the Western Division) in which the lessee has an interest.
- (30) The lessee shall, within such time as may be specified by the Commissioner take such steps and measures as the Commissioner shall direct to destroy vermin and such animals and weeds as may, under any Act, from time to time be declared (by declaration covering the land leased) noxious in the Gazette and shall keep the land free of such vermin and noxious animals and weeds during the currency of the lease to the satisfaction of the Commissioner.
- (31) The lessee shall not remove or permit any person to remove gravel, stone, clay, shells or other material for the purpose of sale from the land leased unless the lessee or the person is the holder of a quarry license under regulations made under the Crown Lands Act 1989 or, in respect of land in a State forest, unless the lessee or the person is the holder of a forest materials licence under the Forestry Act 1916, and has obtained the special authority of the Minister to operate on the land, but the lessee may, with the approval of the Commissioner, take from the land such gravel, stone, clay, shells or other material for building and other purposes upon the land as may be required by the lessee.
- (32) The lessee shall not clear any native vegetation within the area shown cross-hatched on the diagram hereunder unless written approval has been granted by the local Catchment Management Authority.
- (33) The lessee shall ensure that cultivation and associated activities do not interfere with any road formation within the allowable area.

- (34) The lessee shall not cultivate within the channel of incised drainage lines (other than man made structures) which carry water after storms in the channels, nor cultivate within a distance of 20 metres on either side of the banks of the channels, except when otherwise specified by the Western Lands Commissioner.
- (35) The lessee shall establish windbreaks at his/her own expense, as may be ordered by the Western Lands Commissioner to provide adequate protection of the soil.
- (36) The lessee shall ensure that stubble and other crop residue is retained on the soil surface and shall not be burnt, except with the written approval of the Western Lands Commissioner or his delegate. Where such approval is granted, stubble burning shall be carried out with the approval as per requirements of the NSW Rural Fire Services.
- (37) The lessee shall undertake any appropriate measures, at his/her own expense, ordered by the Commissioner to rehabilitate any degraded cultivated areas.
- (38) The lessee must ensure that sandhills and other soils with a surface texture of loamy sand or coarser are left uncultivated unless specifically approved by the commissioner.
- (39) Texture contrast (or duplex) soils are soil types which have a sandy to loamy topsoil abruptly overlaying a clay subsoil and are prone to scolding (producing claypans and hummocks). Land within 60 metres of any texture contrast or duplex soil area shall not be cultivated except in accordance with a plan approved by the Commissioner.
- (40) Areas with a slope greater than 2% shall not be cultivated until any soil conservation measures documented in a plan approved by the Commissioner have been implemented at the lessee' expense.
- (41) Cultivation and cropping are not to alter the natural flood regime. Crops are not to be protected by levees.
- (42) There shall be no cultivation within at least 150 metres of the western side of the centre line of the road formation of Main Road 68. The lessee shall ensure that cultivation and associated activities do not interfere with any other road formation within the allowable area.
- (43) The lessee shall ensure that no run-off will escape onto adjoining lands.
- (44) The lessee shall ensure that the installation of any monitoring bores, and the ongoing monitoring and testing of groundwater, as required as a condition of a Water Use Approval/Water Access Licence, is undertaken.
- (45) The lessee shall only cultivate an area of **101 ha** as indicated by the cross hatched area on the diagram hereunder.



## WATER

### **WATER ACT 1912**

AN application for a licence under Part 2, section 10 of the Water Act 1912, within a proclaimed (declared) local area under section 5 (4) has been received as follows:

Peter THOMAS and Moria Faith THOMAS for a pump on Reedy Creek on Lots 28 and 30, DP 750109, Parish of McDonald, County of Arrawatta, for irrigation of 2.5 hectares (replacement licence – change pump site and additional lands to be irrigated). (Local Office Reference: 90SL101084). (GA1828474).

Any inquiries should be directed to (02) 6701 9620.

Written objections, from any local occupier or statutory authority, specifying grounds and how their interests are affected, must be lodged with the NSW Office of Water, PO Box 550, Tamworth NSW 2340, within 28 days of this publication.

DAVID THOMAS, Senior Licensing Officer

### WATER ACT 1912

AN application for a licence under section 10 of Part 2 of the Water Act 1912, being within a proclaimed (declared) local area under section 5 (4) of the said Act, has been received as follows:

Patrick HERTSLET and Paulene Marie HERTSLET for 1 x 80mm centrifugal pump on the Barwon River on Lot 4159, DP 766665, Parish of Cato, County of Narran, for water supply for stock and domestic purposes (new licence). (Reference: 85SL105074). (GA1828472).

Any inquiries should be directed to (02) 6841 7414.

Written objections, from any local occupier or statutory authority, specifying grounds and how their interests are affected, must be lodged with the NSW Office of Water, PO Box 717, Dubbo NSW 2830, within 28 days of this publication.

RICHARD WHEATLEY, Senior Licensing Officer

### WATER ACT 1912

APPLICATIONS for licences under Part 5 of the Water Act 1912, as amended have been received as follows:

Reginald Harry HAMBLIN for an existing artesian bore, Lot 3568, DP 765920, Parish Herbert, County of Yantara, for water supply for stock and domestic purposes (replacement of the Salisbury Downs No. 1 bore for the The Three B's Bore Water Trust). (Reference: 85BL242052). (GA1828475).

Albert Stanton LACEY for an existing artesian bore, Lot 480, DP 761347, Parish Border, County of Farnell, for water supply for stock purposes (new licence). (Reference: 85BL242053). (GA1828475).

Any inquiries should be directed to (02) 6841 7414.

Written objections, from any local occupier or statutory authority, specifying grounds and how their interests are affected, must be lodged with the NSW Office of Water, PO Box 717, Dubbo NSW 2830, within 28 days of this publication.

RICHARD WHEATLEY, Senior Licensing Officer

### WATER ACT 1912

AN application for a new licence under Part 5 of the Water Act 1912, as amended has been received as follows:

JENNIE BIRD, for a proposed artesian bore, Lot 1884, DP 763810, Parish Yandaroo, County of Barrona, for water supply for stock purposes (new licence). (Reference: 85BL242049). (GA1828476).

Any inquiries should be directed to (02) 6841 7414.

Written objections, from any local occupier or statutory authority, specifying grounds and how their interests are affected, must be lodged with the NSW Office of Water, PO Box 717, Dubbo NSW 2830, within 28 days of this publication.

RICHARD WHEATLEY, Senior Licensing Officer

## **Other Notices**

### **ANTI-DISCRIMINATION ACT 1977**

**Exemption Order** 

UNDER the provisions of section 126 of the Anti-Discrimination Act 1977, an exemption is given from sections 8 and 51, of the Anti-Discrimination Act 1977, to Clarence Valley Council, to designate and recruit for an Aboriginal receptionist at Grafton Community and Function Centre.

This exemption will remain in force for a period of ten years from the date given.

Dated this 17th day of May 2012.

STEPAN KERKYASHARIAN, A.O., President, Anti-Discrimination Board of NSW

### APPRENTICESHIP AND TRAINEESHIP ACT 2001

NOTICE is given that the Commissioner for Vocational Training has made Vocational Training Orders for the recognised traineeship vocations of:

- Property Services Agency;
- Property Services Operations;
- Property Services Real Estate and
- Property Services Stock and Station Agency,

under section 6 of the Apprenticeship and Traineeship Act 2001.

The Orders specify a number of matters relating to the required training for these vocations, including the term/s of training, probationary period/s, and course/s of study to be undertaken.

The Orders will take effect from the date of publication in the *New South Wales Government Gazette*.

Copies of the Orders may be inspected at any State Training Services Regional Office of the Department of Education and Communities or on the Internet at https://www.training.nsw.gov.au/cib\_vto/cibs/cib\_542.html.

Notice is also given that the recognised traineeship vocation of Property Services – Business Broking is now repealed.

### APPRENTICESHIP AND TRAINEESHIP ACT 2001

NOTICE is given that the Commissioner for Vocational Training has made Vocational Training Orders for the recognised traineeship vocations of:

- Seafood Industry Aquaculture;
- Seafood Industry Processing and
- Seafood Industry Sales and Distribution,

under section 6 of the Apprenticeship and Traineeship Act 2001.

The Orders specify a number of matters relating to the required training for these vocations, including the term/s of training, probationary period/s, and course/s of study to be undertaken.

The Orders will take effect from the date of publication in the *New South Wales Government Gazette*.

Copies of the Orders may be inspected at any State Training Services Regional Office of the Department of Education and Communities or on the Internet at https://www.training.nsw.gov.au/cib\_vto/cibs/cib\_541.html.

Notice is also given that the recognised traineeship vocation of Seafood Industry Skills is now repealed.

### ASSOCIATIONS INCORPORATION ACT 2009

Cancellation of Registration Pursuant to Section 80

TAKE notice that AUSTRALASIAN ASSOCIATION OF CONVENIENCE STORES INCORPORATED (Y1153448) became registered under the Corporations Act 2001 as Australasian Association of Convenience Stores Limited – ACN 156 638 023, a public company limited by guarantee on 3 May 2012 and accordingly its registration under the Associations Incorporation Act 2009 is cancelled as of that date.

Dated: 24 May 2012.

SUSAN McLOUGHLIN, NSW Fair Trading

## ASSOCIATIONS INCORPORATION ACT 2009

Cancellation of Registration Pursuant to Section 80

TAKE notice that THE GREAT LAKES NURSING HOME INC (Y1139340) became registered under the Corporations Act 2001 as Great Lakes Nursing Home Ltd – ACN 137 523 605, a public company limited by guarantee on 5 July 2010 and accordingly its registration under the Associations Incorporation Act 2009 is cancelled as of that date.

Dated: 25 May 2012.

SUSAN McLOUGHLIN, NSW Fair Trading

## **ASSOCIATIONS INCORPORATION ACT 2009**

Cancellation of Registration Pursuant to Section 80

TAKE notice that TANDERRA LITHGOW INC (Y0307648) became registered under the Corporations Act 2001 as Tanderra Lithgow Ltd – ACN 145 608 199, a public company limited by guarantee on 3 September 2010 and accordingly its registration under the Associations Incorporation Act 2009 is cancelled as of that date.

Dated: 25 May 2012.

SUSAN McLOUGHLIN, NSW Fair Trading

## **CONTAMINATED LAND MANAGEMENT ACT 1997**

Declaration of Significantly Contaminated Land (Section 11 of the Contaminated Land Management

(Section 11 of the Contaminated Land Management Act 1997)

Declaration Number 20121113; Area Number 3307

THE Environment Protection Authority (EPA) declares the following land to be significantly contaminated land under the Contaminated Land Management Act 1997 ("the Act"):

### 1. Land to which this declaration applies ("the site")

This declaration applies to parts of the land that is located at Lot 3, Jackson Place, Earlwood and is identified as Lot 1 in DP 557246 within the local government area of Canterbury City Council. A map of the site is available for inspection at the offices of the Environment Protection Authority, 59-61 Goulburn Street, Sydney NSW.

## 2. Nature of contamination affecting the site:

The EPA has found that the site is contaminated with the following substances ("the contaminants"):

- Lead:
- DDT (including breakdown products); and
- Asbestos.

### 3. Nature of harm that the contaminants may cause:

The EPA has considered the matters in section 12 of the Act and for the following reason has determined that the land is contaminated and that the contamination is significant enough to warrant regulation under the Act: Volunteer workers and recreational users of the site may become exposed to the lead, DDT (and its breakdown products) and asbestos impacted surface soil localised in hot spot areas.

## 4. Further action under the Act

The making of this declaration does not prevent the carrying out of voluntary management of the site and any person may submit a voluntary management proposal for the site to the EPA. If the proposal satisfies the requirements of section 17 of the Act the EPA may agree not to issue a management order to the person or persons bringing the proposal.

### 5. Submissions invited

The public may make written submissions to the EPA on:

- Whether the EPA should issue a management order in relation to the site; or
- Any other matter concerning the site.

Submissions should be made in writing to:

Manager, Contaminated Sites, Environment Protection Authority, PO Box A290, Sydney South NSW 1232 or faxed to (02) 9995 5930

by not later than 11 June 2012.

Date: 25 May 2012.

JOHN COFFEY,

Acting Manager, Contaminated Sites, Environment Protection Authority

### NOTE:

## Management order may follow

If management of the site or part of the site is required, the EPA may issue a management order under section 14 of the Act.

## Amendment/Repeal

This declaration may be amended or repealed. It remains in force until it is otherwise amended or repealed. The subsequent declaration must state the reasons for the amendment or repeal (section 44 of the Act).

### Information recorded by the EPA

Section 58 of the Act requires the EPA to maintain a public record. A copy of this significantly contaminated land declaration will be included in the public record.

## Information recorded by councils

Section 59 of the Act requires the EPA to give a copy of this declaration to the relevant local council. The council is then required to note on its planning certificate issued pursuant to section149 (2) of the Environmental Planning and Assessment Act that the land is declared significantly contaminated land. The EPA is required to notify council as soon as practicable when the declaration is no longer in force and the notation on the section 149 (2) certificate is no longer required.

### Relationship to other regulatory instrument

This declaration does not affect the provisions of any relevant environmental planning instruments which apply to the land or provisions of any other environmental protection legislation administered by the EPA.

### **CO-OPERATIVES ACT 1992**

Notice under Section 601AB of the Corporations Act 2001 as Applied by Section 325 of the Co-operatives Act 1992

NOTICE is hereby given that the Co-operative mentioned below will be deregistered when two months have passed since the publication of this notice:

### WALANBAA MAYI BREWARRINA CO-OPERATIVE LIMITED

Dated this 24th day of May 2012 at Bathurst.

R. LUNNEY,

Delegate of the Registrar of Co-Operatives

## **CO-OPERATIVES ACT 1992**

Notice under Section 601AC of the Corporations Act 2001 as Applied by Section 325 of the Co-operatives Act 1992

NOTICE is hereby given that the Co-operative mentioned below will be deregistered when three months have passed since the publication of this notice:

> CAMPING WORLD AUSTRALIA CO-OPERATIVE LIMITED

Dated this 28th day of May 2012 at Bathurst.

R. LUNNEY, Delegate of the Registrar Co-operatives & Associations

### **DISTRICT COURT ACT 1973**

District Court of New South Wales

#### Direction

PURSUANT to section 32 of the District Court Act 1973, I direct that the District Court shall sit in its civil jurisdiction at the place and time shown as follows:

Griffith 10.00am 18 June 2012 (1 week)

**Sittings Cancelled** 

Tamworth 10.00am 3 September 2012 (3 weeks)

In lieu of 3 September 2012

(1 week)

Taree 10.00am 12 June 2012 (1 week)

In lieu of 12 June 2012

(2 weeks)

Dated this 29th day of May 2012.

R. O. BLANCH, Chief Judge

### **GEOGRAPHICAL NAMES ACT 1966**

Notice of Discontinuance of School Names

PURSUANT to the provisions of section 14 of the Geographical Names Act 1966, the Geographical Names Board hereby notifies that it has this day DISCONTINUED the school names listed below:

The Lagoon Public School
Wongwibinda Public School
Newbridge Public School
Grevillia Public School
Bendick Murrell Public School
Rookhurst Public School
Mallanganee Public School
Burcher Public School
Balldale Public School
Yarramalong Public School
Williamtown Public School
Nanima Public School
Nevertire Public School
Pyramul Public School.

KEVIN RICHARDS, Acting Secretary,

Geographical Names Board PO Box 143, Bathurst 2795

## **HEALTH SERVICES ACT 1997**

Order Fixing a Scale of Fees in Respect of Ambulance Services

PURSUANT to section 67D of the Health Services Act 1997, I, Dr Mary Foley, Director-General of the Ministry of Health, as the duly appointed delegate of the Minister for Health, do by this order hereby:

- revoke the currently applying scale of fees in respect of ambulance services; and
- 2. fix a scale of fees in respect of ambulance services provided by the Director-General to the extent and in the manner set forth in the following Schedule, with effect on and from 1 July 2012.

Dr MARY FOLEY, Director-General

### **SCHEDULE**

### 1 In this order:

- "primary emergency service" means the provision
  of ambulance services by road ambulance, fixed
  wing aircraft or helicopter or a combination of these,
  from the scene of an accident, illness or injury to a
  public hospital or other destination nominated by the
  Ambulance Service of NSW.
- "primary non-emergency service" means an ambulance road service that is booked no later than 6pm on the day prior to service delivery with the service to commence and be completed between the hours of 8am and 6pm on the nominated service delivery date, otherwise the primary emergency service charge will apply. [All services provided by a dedicated Patient Transport vehicle, where available, irrespective of time of booking or time of transport, are classified as "non-emergency services"].
- "inter-hospital emergency service" means the provision of ambulance services by road ambulance, fixed wing aircraft or helicopter or a combination of these, from one public hospital to another public hospital.
- "inter-hospital non-emergency service" means an ambulance road service that is booked no later than 6pm on the day prior to service delivery with the service to commence and be completed between the hours of 8am and 6pm on the nominated service delivery date, otherwise the inter-hospital emergency service charge will apply. [All services provided by a dedicated Patient Transport vehicle, where available, irrespective of time of booking or time of transport, are classified as "non-emergency services"].
- "treat-not-transport service" means a service
  where a patient is provided with ambulance services
  at the scene of an accident, illness or injury and does
  not require ambulance transport to a health facility or
  any other destination.
- "standby services" means a service where an ambulance or ambulances are required to stand by at scenes such as industrial accidents for the purpose of providing services to emergency workers or others at the scene of the incident. Neither transport nor treatment may be required.

### Fees

- 2 The fee for a **primary emergency service** by road ambulance and/or fixed wing ambulance and/or helicopter shall be charged on a kilometre basis calculated pursuant to clause 8, on the scale of \$650 callout charge, plus an additional charge of \$5.86 for each kilometre or part thereof.
- The fee for a **primary non-emergency service** by road ambulance shall be charged on a kilometre basis calculated pursuant to clause 8, on the scale of \$261 callout charge, plus an additional charge of \$1.61 for each kilometre or part thereof.
- The fee for an **inter-hospital emergency service** by ambulance shall be charged as follows:
  - road ambulance on a kilometre basis calculated pursuant to clause 8, on the scale of \$561 callout charge, plus an additional charge of \$5.60 for each kilometre or part thereof.

- fixed wing ambulance on a kilometre basis calculated pursuant to clause 8, on the scale of \$3,458 callout charge, plus an additional charge of \$1.62 for each kilometre or part thereof (road travel associated with fixed wing cases is charged at the \$5.60 for each kilometre or part thereof).
- helicopter on a time basis calculated pursuant to clause 9 on the scale of \$5,936 charge for the first thirty (30) minutes or part thereof, with any further period charged at a rate of \$129.91 per six (6) minutes or part thereof.

Charges for road or fixed wing transport under this clause shall be paid by the hospital or health service sending the person being transported. However in the case of helicopter transport under this clause, the transport fee shall be apportioned equally between the hospital or health service sending the person being transported and the hospital or health service receiving that person.

- 5 The fee for an **inter-hospital non-emergency service** by ambulance shall be charged as follows:
  - road ambulance on a kilometre basis calculated pursuant to clause 8, on the scale of \$257 callout charge, plus an additional charge of \$1.59 for each kilometre or part thereof.
- 6 The fee for a **treat-not-transport service** shall be calculated in accordance with the primary emergency service fee scale under clause 2.
- 7 A standby service fee, payable by the owners of premises or vehicles involved in dangerous incidents or events where an ambulance is required to be present (for example at chemical spills or other industrial accidents), shall be calculated in accordance with:
  - the primary emergency service fee scale under clause
     2 for the first hour or part thereof; and in addition
  - \$46.80 for every 15 minutes or part thereof after the first hour.

### **Calculation of Transport Kilometres**

- 8 The total number of kilometres for the provision of services by ambulance (or ambulances) shall be calculated by determining the total number of kilometres that are travelled by road or, in the case of transportation by fixed wing aircraft or helicopter, that would have been travelled by road had no fixed wing aircraft or helicopter been available, in accordance with the distance
  - (a) from the base ambulance station nearest to the location where the person was picked up/treated by ambulance, to that pick up/treatment location; and
  - (b) from that pick up location (where transport occurs), to the place where that person disembarked from the ambulance (or, where more than one ambulance was used in the transport, disembarked from the last ambulance used in that transport); and
  - (c) from that place of disembarkation/location of treatment, to the base ambulance station referred to in subclause (a).

# **Calculation of Transport Time for Helicopters** (Inter-hospital)

9 The number of minutes for a **service by helicopter (other than a primary response service)** shall be calculated from the time the helicopter engine or engines are turned on, or, if the engines are already on, the time at which the

helicopter is dispatched by an air ambulance controller, to the time the helicopter engine or engines are turned off at the helicopter's operational base or the time at which the helicopter is otherwise dispatched by an air ambulance controller or other authority.

### Charging criteria

- 10 Where **two or more** persons are transported/treated concurrently by the same ambulance or ambulances, each person shall be charged a fee calculated in accordance with clauses 2 (but subject to clause 12), 3 (but subject to clause 13) or 6 as appropriate to the class of the transport used as defined under clause 1.
- 11 Clause 10 shall not apply when **two or more** persons are transferred concurrently by ambulance (or ambulances) between any public hospitals in New South Wales as part of an inter-hospital emergency service or an inter-hospital non-emergency service as defined under clause 1, but subject to the operation of clauses 14 and 15.
- 12 Residents of NSW shall be charged at a rate of 51% of the rate set under this order for a primary emergency service under clause 2, provided that such total fee shall not exceed \$5,433.
- 13 Residents of NSW shall be charged for primary nonemergency services in accordance with clause 3, provided that such total fee shall not exceed \$5,433.
- 14 Public hospitals in NSW shall be charged for interhospital emergency services in accordance with clause 4, provided that such total fee shall not exceed \$5,250 in relation to road ambulance and fixed wing ambulance transport.
- 15 Public hospitals in NSW shall be charged for interhospital non-emergency services in accordance with clause 5, provided that such total fee shall not exceed \$5,250.

## **HEALTH SERVICES ACT 1997**

Order Amending the Scale of Fees for Hospital and Other Health Services

PURSUANT to section 69 of the Health Services Act 1997, I, Dr Mary Foley, Director-General of the Ministry of Health, as the duly appointed delegate of the Minister for Health, do by this order hereby amend the currently applying Scale of Fees for hospital services and other health services to the extent and in the manner set forth in the Schedule below to take effect on and from 1 July 2012.

Dr MARY FOLEY, Director-General

## **SCHEDULE**

Delete in its entirety "Part 5 – NSW NEWBORN AND PAEDIATRIC EMERGENCY TRANSPORT SERVICES (NETS) CHARGES" and insert instead the following matter:

## PART 5 – NSW NEWBORN AND PAEDIATRIC EMERGENCY TRANSPORT SERVICES (NETS) CHARGES

5.1 This Part sets out the charges for services provided by the unit of Western Sydney Local Health District known as NSW newborn and paediatric Emergency Transport Service (NETS). For the purposes of this Part 5 only the following terms are defined:

- "inter-hospital emergency service" means the provision of NETS services by road, fixed wing aircraft or helicopter or a combination of these, from a public hospital to another public hospital;
- "primary emergency service" means the provision of NETS services by road, fixed wing aircraft or helicopter or a combination of these, from a private hospital to a public hospital or other destination nominated by NETS.

### **Fees**

- 5.2 The fee for a **primary emergency service** by road and/or fixed wing service and/or helicopter shall be charged on a kilometre basis calculated pursuant to paragraph 5.4, on the scale of \$650 callout charge, plus an additional charge of \$5.86 for each kilometre or part thereof.
- 5.3 The fee for an **inter-hospital emergency service** by NETS shall be charged as follows:
  - 5.3.1 road service on a kilometre basis calculated pursuant to paragraph 5.4, on the scale of \$561 callout charge, plus an additional charge of \$5.60 for each kilometre or part thereof.
  - 5.3.2 fixed wing service on a kilometre basis calculated pursuant to paragraph 5.4, on the scale of \$3,458 callout charge, plus an additional charge of \$1.62 for each kilometre or part thereof (road travel associated with fixed wing cases is charged at the rate of \$5.60 for each kilometre or part thereof).
  - 5.3.3 helicopter service on a time basis calculated pursuant to paragraph 5.5 on the scale of \$5,936 charge for the first thirty (30) minutes or part thereof, with any further period charged at a rate of \$129.91 per six (6) minutes or part thereof.

Charges for road or fixed wing transport under this clause shall be paid by the hospital or health service sending the person being transported. However in the case of helicopter transport under this clause, the transport fee shall be apportioned equally between the hospital or health service sending the person being transported and the hospital or health service receiving that patient.

## **Calculation of Transport Kilometres**

- 5.4 The total number of kilometres for the provision of NETS services shall be calculated by determining the total number of kilometres that are travelled by road or, in the case of transportation by fixed wing aircraft or helicopter that would have been travelled by road had no fixed wing aircraft or helicopter been available, in accordance with the distance:
  - 5.4.1 from the NETS base nearest to the location where the patient was picked up or treated by the NETS service; and
  - 5.4.2 from that pick up location (where transport occurs), to the place where that patient disembarked from the NETS transport; and
  - 5.4.3 from that place of disembarkation (or where no transport occurs, from the treatment location), back to the NETS base referred to in subclause 5.4.1.

# Calculation of Transport Time for Helicopters (Inter-hospital emergency services only)

5.5 The number of minutes for a NETS service by helicopter for the purposes of clause 5.3.3 shall be calculated from the time the helicopter engine or engines are turned on, or, if the engines are already on, the time at which the helicopter is dispatched by an air ambulance controller, to the time the helicopter engine or engines are turned off at the helicopter's operational base or the time at which the helicopter is otherwise dispatched by an air ambulance controller or other authority.

### **Charging Criteria**

- 5.6 Where **two or more** patients are transported/treated concurrently by the same NETS primary emergency service, each patient shall be charged a fee calculated in accordance with clause 5.2 but subject to the operation of clause 5.8.
- 5.7 Paragraph 5.6 shall not apply when two or more patients are transferred concurrently by the same NETS service between any public hospitals in New South Wales, as part of an inter-hospital emergency service, but subject to the operation of clauses 5.3 and 5.9.
- 5.8 Residents of NSW shall be charged at a rate of 51% of the rate for a primary emergency service under clause 5.2 of this order, provided that such total fee shall not exceed \$5,433.
- 5.9 Public hospitals in NSW shall be charged for interhospital emergency services in accordance with clause 5.3 of this order, provided that such total fee shall not exceed \$5,250 in relation to road and fixed wing services transport.

### **LOCAL GOVERNMENT ACT 1993**

Notice under Section 566 (3)

I, the Hon. Don Page, M.P., Minister for Local Government, in pursuance of section 566 (3) of the Local Government Act 1993, do by this notice specify that for the period 1 July 2012 to 30 June 2013, both inclusive, the maximum rate of interest that may be set by a council in respect of rates and charges that remain unpaid after they become due and payable shall be 10 per cent per annum.

Dated this 21st day of May 2012.

The Hon. DON PAGE, M.P., Minister for Local Government

## NATIONAL PARKS AND WILDLIFE ACT 1974

Paroo-Darling National Park and State Conservation Area Plan of Management

A plan of management for Paroo-Darling National Park and State Conservation Area was adopted by the Minister for the Environment on 17 April 2012. Copies of the plan may be obtained from the NPWS office at 183 Argent Street, Broken Hill (phone 08 8080 3200) and from the Paroo Darling National Park Visitor Centre, Keraro Road, White Cliffs (phone 08 8083 7900). The plan is also on the website: www.environment.nsw.gov.au.

## NATIONAL PARKS AND WILDLIFE ACT 1974

Bellambi Point Aboriginal Place

IN pursuance of the powers vested in me under section 84 of the National Parks and Wildlife Act 1974, I, the Minister for the Environment, do, by this my order, declare such of the lands described hereunder as an Aboriginal Place. The place shall be known as Bellambi Point Aboriginal Place.

It is my opinion that this place is or was of special significance to Aboriginal culture. The values for which the Aboriginal Place is significant to Aboriginal culture includes, but is not limited to it being part of a substantial coastal "kitchen midden" containing a rich and diverse array of archaeological evidence of the long occupation and use of the area by Aboriginal people. The area is a traditional burial place and is intended to be an area for the repatriation of ancestral remains and cultural materials previously removed from the location.

The area is a rich resource place and acted as a bush schoolroom, a place where children learnt from their Elders about their history and traditional stories as well as about traditional practices such as collecting and using bush foods and natural medicines. The area is highly valued by the Dharawal and Wodi Wodi peoples of the Illawarra region for its natural beauty where elements of the vegetation, rock formations, coastal landscape, and nearby creek and lagoon add to the aesthetic and spiritual value of the place.

Note: under section 86 of the National Parks and Wildlife Act 1974, it is an offence to harm or desecrate (harm includes destroy, deface or damage) an Aboriginal Place.

Should any activities that may cause harm to this Aboriginal Place be contemplated, consent should be sought from the Director General of the Department of Premier and Cabinet. Activities or works for the conservation or protection of this Aboriginal Place that are carried out by an officer of the Office of Environment and Heritage or under the direction of such an officer, in accord with section 87A (a) of the Act may be exempt.

Activities which might harm or desecrate this Aboriginal Place include, but are not limited to, the following: the erection of a building in the area; the carrying out of a work in, on or under the area; the subdivision of the area; and the clearing of native vegetation in the area

ROBYN PARKER, M.P., Minister for the Environment

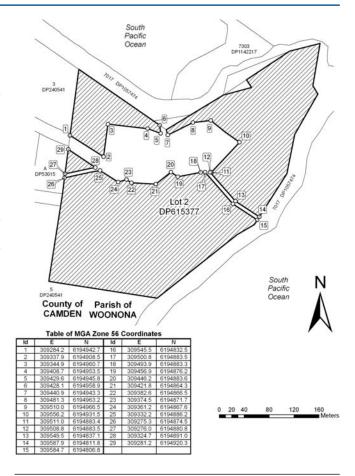
## GOD SAVE THE QUEEN!

## **SCHEDULE**

Land District – Kiama; LGA – Wollongong

County of Camden, Parish of Woonona, about 8.5 hectares, being part of Lot 2, DP 615377 as shown hatched in diagram hereunder:

Papers: FIL 10/8197



### POISONS AND THERAPEUTIC GOODS ACT 1966

Order Under Clause 175 (1), Poisons and Therapeutic Goods Regulation 2008

Withdrawal of Drug Authority

IN accordance with the provisions of clause 175 (1) of the Poisons and Therapeutic Goods Regulation 2008 an Order has been made on Dr Patrick Joseph HAWKES, MED0001052755 of Bay Village Medical Centre, 1 Bay Village Road, Bateau Bay NSW 2261, prohibiting him until further notice, as a medical practitioner from supplying or having possession of drugs of addiction as authorised by clause 101 of the Regulation and issuing a prescription for a drug of addiction as authorised by clause 77 of the Regulation.

This Order is to take effect on and from 6 June 2012.

Dated: 30 May 2012.

Dr MARY FOLEY, Director-General, Ministry of Health, New South Wales

### **ROAD TRANSPORT (GENERAL) ACT 2005**

Ministerial Declaration (Footpath Exemption for Cyclists with a Disability) Order 2012

I, DUNCAN GAY, M.L.C., Minister for Roads and Ports, pursuant to section 16 of the Road Transport (General) Act 2005, make the following Order.

Dated this 22nd day of May 2012.

DUNCAN GAY, M.L.C., Minister for Roads and Ports

## 1. Citation

This Order is the Ministerial Declaration (Footpath Exemption for Cyclists with a Disability) Order 2012.

### 2. Commencement

This Order takes effect on the date that it is published in the *New South Wales Government Gazette*.

### 3. Effect

This Order remains in force for a period of two years from the commencement of this Order, unless revoked earlier.

### 4. Definitions

Unless stated otherwise, words and expressions used in this Order have the same meaning as those defined in the NSW Road Rules 2008.

Words stated are to be interpreted in this Order as follows:

Cyclist with a Disability has the meaning of a person riding a bicycle who has a disability that makes it impracticable or unsafe for the cyclist to ride on the road.

Note: A cyclist with a hearing impairment would be a Cyclist with a Disability.

### 5. Application

This exemption will apply in the road environment situation where, other than a road, the footpath is the only other accessible path. This exemption will not apply if a shared path or a bicycle path is available for use near the footpath.

This exemption will apply to any person riding a bicycle who is twelves years old or older.

### 6. Exemption

A Cyclist with a Disability, as defined under clause 4 of this Order, is exempt from rule 250(1) of the NSW Road Rules 2008.

### 7. Conditions

The conditions for this Order are:

- (a) The Cyclist with a Disability must have a medical certificate signed by a legally qualified registered medical practitioner.
- (b) The medical certificate must:
  - i. be on the medical practitioner's letterhead; and
  - ii. clearly state that the cyclist has a disability which makes it impracticable or unsafe for the cyclist to ride on the road; and
  - iii. show the date of issue; and
  - iv. specify whether this is a permanent condition or temporary condition, and if the Cyclist with a Disability is suffering a temporary condition, the letter from the medical practitioner is valid for 12 months.
- (c) The Cyclist with a Disability must comply with conditions (if any) stated on the medical certificate.
- (d) The Cyclist with a Disability must carry the medical certificate, at the time of riding the bicycle.
- (e) The Cyclist with a Disability must produce the medical certificate, when requested to do so by a police officer or authorised person.

**Explanatory Notes:** 

Rule 250 (1) of the Road Rules 2008 (NSW) prohibits a person who is twelve years old or older from riding a bicycle on a footpath, unless:

- (a) if the rider is an adult the rider is accompanying and supervising a child under 12 years old; or
- (b) if the rider is not an adult the rider is under the supervision of an adult who is also supervising a child under 12 years old; or
- (c) if the rider is a postal worker the rider in the course of his or her duties as a postal worker.

This Order is applied when a rider of a bicycle is twelve years old or older; and is riding in the road environment situation where, other than a road, the footpath is the only other accessible path. It is not applied where a shared path or a bicycle path is available for use by the rider near the footpath.

This Order is declared an Exemption Order to rule 250 (1) of the Road Rules 2008 (NSW) for a rider with a disability that makes it impracticable or unsafe for the person to ride on the road in specified circumstances.

This Order is effective to exempt an eligible Cyclist with a Disability if the conditions specified under clause 7 of this Order are met.

Other than as provided for in this Order, such person is required to comply with all other applicable Road Rules.

This Order only applies in New South Wales.

### **SUBORDINATE LEGISLATION ACT 1989**

The Explosives Regulation 2012 is Now Open for Public Comment

ISSUES associated with the draft regulation are outlined in the Regulatory Impact Statement (RIS) and comment is welcome on these and/or any other areas.

The Explosives Regulation 2005 is subject to a staged repeal process under the Subordinate Legislation Act 1989 that is due to occur on 1 September 2012. The draft Explosives Regulation 2012 is a remake of the Explosives Regulation 2005. This remake has been conducted by WorkCover in consultation with key industry stakeholders and has the proposed alterations and improvements:

- Changing the name of the 'Unsupervised Handling Licence' (UHL) to 'Security
- Clearance' thereby clarifying the role of the security clearance
- Moving some licence conditions into the Regulation for the purpose of clarifying the penalties associated with their breach
- Introducing disqualifying offences, and clarifying who is entitled to make an
- application for a licence
- Introducing the safety management plan to ensure greater detail is provided on process safety
- Improvements to licencing arrangements including the introduction of a mine operator licence
- Introducing disposal plans
- An exception for research and development. This
  is a case of making an allowance for activities that
  currently occur every day (i.e. handling unauthorised

explosives in R&D) but are technically not permitted by the existing Regulation

 Other machinery items that will improve the administration and function of the Regulation

To make comment and view the draft Explosives Regulation and Regulatory Impact Statement visit workcover. nsw.gov.au. Public comment closes 5pm AEST on Wednesday, 20 June 2012. All enquiries can be directed to Kate Coates on (02) 4321 5615 or at kate.coates@workcover.nsw.gov.au

### SUBORDINATE LEGISLATION ACT 1989

Public Consultation on Proposed Native Vegetation Regulation 2012

NOTICE is given, in accordance with section 5 of the Subordinate Legislation Act 1989, of the intention to make a regulation under the Native Vegetation Act 2003, to be known as the Native Vegetation Regulation 2012 (proposed Regulation).

The proposed Regulation in conjunction with a proposed Environmental Outcomes Assessment Methodology (EOAM) and proposed Private Native Forestry (PNF) Code of Practice, is to replace the Native Vegetation Regulation 2005 and current EOAM and PNF Code of Practice.

The objective of the proposed Regulation is to provide details of how landholders can meet the objectives of the Native Vegetation Act 2003, by making provision for what clearing of native vegetation is permitted and how it can be undertaken.

A Regulatory Impact Statement (RIS) has been prepared in accordance with the Subordinate Legislation Act 1989. The RIS considers the costs and benefits of the proposed Regulation. The RIS, proposed Regulation, proposed EOAM and proposed PNF Code of Practice are on public exhibition until 24 August 2012 and available on the Office of Environment and Heritage web site at http://www.environment.nsw.gov.au/vegetation/ReviewofNVRegulations.htm.

Written comments or submissions on the proposed Regulation are invited from the public. Submissions can be sent by mail, fax or email to:

Native Vegetation Regulation Review, Conservation Policy and Strategy Section, NSW Office of Environment and Heritage, PO Box A290, Sydney South NSW 1232.

Fax: (02) 9995 6791.

Email: native.vegetation@environment.nsw.gov.au.

Public submissions are invited by midnight Friday, 24 August 2012.

### TRANSPORT ADMINISTRATION ACT 1988

LAND ACQUISITION (JUST TERMS COMPENSATION) ACT 1991

Notice of Compulsory Acquisition of Land for the Purposes of Transport for NSW

TRANSPORT for NSW, with the approval of His Excellency the Lieutenant-Governor with the advice of the Executive Council, declares that the lands described in Schedule 1 and Schedule 2 hereto are acquired by compulsory process under the provisions of the Land Acquisition (Just Terms Compensation) Act 1991, for the purposes of Transport for NSW, as authorised by the Transport Administration Act 1988.

Dated this 28th day of May 2012.

CHRIS LOCK, Deputy Director General, Transport Projects Division, Transport for NSW

### SCHEDULE 1

All of that land situate at Sydney in the Local Government Area of Sydney, Parish of St Philip, County of Cumberland and State of New South Wales, Lot 10 in Deposited Plan 716299 being premises known as 30 Clarence Street, Sydney and said to be in the possession of Transport for NSW.

### SCHEDULE 2

All of that land situate at Sydney in the Local Government Area of Sydney, Parish of St Philip, County of Cumberland and State of New South Wales, Lot 1 in Deposited Plan 232805 being premises known as 36-38 Clarence Street, Sydney and said to be in the possession of Transport for NSW.

TCA Reference: 1828465\_2.

## PRIVATE ADVERTISEMENTS

## **COUNCIL NOTICES**

### CAMDEN COUNCIL

Roads Act 1993, Section 10

Notice of Dedication of Land as Public Road

NOTICE is hereby given that pursuant to section 10 of the Roads Act 1993, Camden Council hereby dedicates the land described in the Schedule below as public road. GREG WRIGHT, General Manager, Camden Council, PO Box 183, Camden NSW 2570.

### **SCHEDULE**

Lot 1, DP 1174229, Springs Road, Spring Farm. [6484]

### LIVERPOOL CITY COUNCIL

Erratum

Roads Act 1993 - Section 162

Naming of Council Roads

THE roads originally gazetted in the *New South Wales Government Gazette* of 22 April 2005:

Afflick Gardens should be correctly spelt as Affleck Gardens.

Byrant Avenue should be correctly spelt as Bryant Avenue.

Lonergan Avenue should be correctly spelt at Loneragan Avenue.

Purius Street should be correctly spelt as Purvis Street.

Richie Terrace should be correctly spelt as Ritchie

Richie Lane should be correctly spelt as Ritchie Lane.

Shaw Lane should be correctly spelt as Shawe Lane.

Shortbridge Avenue should be correctly spelt as Shortridge Avenue.

F. PORTELLI, General Manager, Liverpool City Council, Locked bag 7064, Liverpool BC NSW 1871. [6485]

## LIVERPOOL CITY COUNCIL

Roads Act 1993 – Section 162

Naming of Council Roads

THE following road names are for the proposed subdivision of Elizabeth Hills:

Parklands, Herring, Clarence, Gorgon, Rowley, Alluvial and Pipistrelle.

F. PORTELLI, General Manager, Liverpool City Council, Locked bag 7064, Liverpool BC NSW 1871. [6486]

### MID-WESTERN REGIONAL COUNCIL

Roads Act 1993, Section 162

Naming of Public Road

NOTICE is hereby given that in accordance with section 162 of the Roads Act 1993, as amended, Council has named the road shown hereunder:

Location

New Road Name

Section of Cooyal Street, Gulgong, from the intersection with

White Street.

White Street to the intersection with Herbert Street.

WARWICK BENNETT, General Manager, Mid-Western Regional Council, 86 Market Street (PO Box 156), Mudgee NSW 2850, tel.: (02) 6378 2850. [6487]

### MID-WESTERN REGIONAL COUNCIL

Roads Act 1993, Section 10

Dedication of Land as Public Road

PURSUANT to section 10 of the Roads Act 1993, Mid-Western Regional Council hereby dedicates the land as detailed in the Schedule below as public road. WARWICK BENNETT, General Manager, Mid-Western Regional Council, 86 Market Street, Mudgee NSW 2850.

### **SCHEDULE**

Lot 3, Deposited Plan 1013363 at Cope, Parish of Cope, County of Bligh. [6488]

## MUSWELLBROOK SHIRE COUNCIL

Roads Act 1993, Section 10

NOTICE is hereby given that Muswellbrook Shire Council dedicates the lands described in the Schedule below as public road under section 10 of the Roads Act 1993. S. McDONALD, General Manager, Muswellbrook Shire Council, PO Box 122, Muswellbrook NSW 2333.

## **SCHEDULE**

Lots 6 and 7, DP 1148041.

[6489]

### PENRITH CITY COUNCIL

PURSUANT to Clause 9 of the Roads Regulation 2008, notice is hereby given of the naming of the following roads.

Proposed New Name/Location

Thornton Park Drive, Penrith.

Lord Sheffield Circuit, Penrith.

Sydney Smith Drive, Penrith.

Empire Circuit, Penrith.

William Hart Crescent, Penrith.

Mountain View Crescent, Penrith.

Aviators Way, Penrith.

Bristol Street, Penrith.

Bartlett Place, Penrith.

Van Praag Avenue, Penrith.

Cricketers Avenue, Penrith.

Cleveland Lane, Penrith.

Cannonball Lane, Penrith.

Bartlett Lane, Penrith.

Stratton Lane, Penrith.

Benstead Lane, Penrith.

Empire Lane, Penrith.

Seymour Lane, Penrith.

Burrows Street, Penrith.

For further information please contact The General Manager, Mr Alan Stoneham, Penrith City Council on (02) 4732 7777. [6490]

## OTHER NOTICES

### **SHERIFF'S OFFICE**

Notice of Sale

UNLESS the Writ for Levy of Property issued from the Supreme Court, Sydney, Court Case No. 2010/00393396, is previously satisfied, the Sheriff's Office at Parramatta intends to sell by Public Auction the following Real Property of Antonio LO GIUDICE and Giuseppina (Josephine) LO GIUDICE located at 6 Haven Street, Merrylands NSW 2160, being the whole of land in Certificate of Title Folio Identifier 42/15443, containing a dwelling thereon.

The sale will be held on site, 6 Haven Street, Merrylands NSW, at 12:00 noon, Saturday, 9 June 2012. Please address all enquiries relating to the proposed sale and copies of contract to Chad Makary at Raine & Horne Real Estate, tel.: (02) 9635 4788. EDDIE TEMURCUOGLU, OIC, Sheriff's Office, Liverpool, tel.: (02) 9794 7922. [6491]

Authorised to be printed TONY DUCKMANTON, Government Printer.

ISSN 0155-6320