

## **Government Gazette** OF THE STATE OF

NEW SOUTH WALES

Number 141

Friday, 25 October 2013

Published under authority by the Department of Premier and Cabinet

## **LEGISLATION**

## **Online notification of the making of statutory instruments**

Week beginning 14 October 2013

THE following instruments were officially notified on the NSW legislation website (www.legislation.nsw.gov.au) on the dates indicated:

## Regulations and other statutory instruments

Building Professionals Amendment (Exemptions) Regulation 2013 (2013-597) — published
LW 18 October 2013
Co-operatives National Regulations (2013-601) — published LW 18 October 2013
Order declaring state of emergency in respect of bush fires (2013-603) — published LW 20 October 2013
Order regarding volunteers taking part in emergency operations (2013-602) — published LW 18 October 2013

## **Environmental Planning Instruments**

Cessnock Local Environmental Plan 2011 (Amendment No 5) (2013-598) — published LW 18 October 2013 Eurobodalla Local Environmental Plan 2012 (Amendment No 3) (2013-599) — published LW 18 October 2013

Lake Macquarie Local Environmental Plan 2004 (Amendment No 81) (2013-600) — published LW 18 October 2013

# **OFFICIAL NOTICES**

## **Roads and Maritime Services**

## ROAD TRANSPORT (GENERAL) ACT 2005

Notice under the Road Transport (Mass, Loading and Access) Regulation 2005

GUNDAGAI SHIRE COUNCIL pursuant to Clause 20 of the Road Transport (Mass, Loading and Access) Regulation 2005, hereby amend the Class 2 B-Double Notice 2010, as published in the *New South Wales Government Gazette* No. 108 on 27 August 2010, at pages 4033 to 4284, as set out in the Schedule of this Notice.

Dated: 9 October 2013.

MICHAEL BRADY, General Manager, Gundagai Shire Council (by delegation from the Minister for Roads)

## SCHEDULE

### 1. Citation

This Notice may be cited as the Gundagai Shire Council B-Double (Amendment) Notice No. 01/2013.

### 2. Commencement

This Notice takes effect on and from the date of publication in the New South Wales Government Gazette.

## 3. Effect

This Notice remains in force up to and including 1 September 2015, unless it is repealed earlier.

### 4. Amendment

Insert the following routes for the council into the table at Appendix 1.

Туре	Road Name	Starting Point	Finishing Point
25m.	Nanangroe.	Intersection of Green Gully Road (1.2km length north to).	Nanangroe State Forest access road.

#### **OFFICIAL NOTICES**

#### **ROAD TRANSPORT (GENERAL) ACT 2005**

#### Notice under the Road Transport (Mass, Loading and Access) Regulation 2005

MOREE PLAINS SHIRE COUNCIL, pursuant to Clause 20 of the Road Transport (Mass, Loading and Access) Regulation 2005, hereby amend the Class 2 Road Train Notice 2012, as published in the *New South Wales Government Gazette* No. 78 on 27 July 2012, at pages 3490 to 3552, as set out in the Schedule of this Notice.

Mr DAVID ABER, General Manager, Moree Plains Shire Council (by delegation from the Minister for Roads)

### SCHEDULE

#### 1. Citation

This Notice may be cited as the Moree Plains Shire Council Class 2 Road Train (Amendment) Notice No. 4/2013.

#### 2. Commencement

This Notice takes effect on and from the date of publication in the New South Wales Government Gazette.

#### 3. Effect

This Notice remains in force up to and including 31 July 2017, unless it is repealed earlier.

#### 4. Amendment

Delete the following routes for the council from the table at Appendix 1 under the heading: Part 1 – Approved 36.5 metre Road Train Routes Moree Plains Shire Council.

Туре	Road No.	Road Name	Starting Point	Finishing Point	Conditions
36.5m.					

Insert the following routes for the council from the table at Appendix 1 under the heading:

Part 1 – Approved 36.5 metre Road Train Routes Moree Plains Shire Council.

Туре	Road No.	Road Name	Starting Point	Finishing Point	Conditions
36.5m.	000.	Greenbah Road, Moree.	Coolibah Street.	Boundary Street.	
36.5m.	000.	Heber Street, Moree.	Boundary Street.	Edward Street.	
36.5m.	000.	Edward Street, Moree.	Heber Street.	Gwydir Street.	

#### **ROAD TRANSPORT (GENERAL) ACT 2005**

Notice under Clause 20 of the Road Transport (Mass, Loading and Access) Regulation 2005

NARRANDERA SHIRE COUNCIL, in pursuance of Division 4 of Part 2 of the Road Transport (Mass, Loading, Access) Regulation 2005, by this Notice, specify the routes and areas on or in which Road Train Vehicles may be used subject to any requirements or conditions set out in the Schedule.

Dated: 14 October 2013.

R. C. PLUIS, General Manager, Narrandera Shire Council (by delegation from the Minister for Roads)

### SCHEDULE

#### 1. Citation

This Notice may be cited as Narrandera Shire Council Notice No. 01/2013.

#### 2. Commencement

This Notice takes effect on the date of publication in the New South Wales Government Gazette.

### 3. Effect

This Notice remains in force until 30 September 2015, unless it is amended or repealed earlier.

#### 4. Application

This Notice applies to those Road Train vehicles which comply with Schedule 1 of the Road Transport (Mass, Loading and Access) Regulation 2010 and Schedule 2 of the Road Transport (Vehicle Registration) Regulation 2007.

#### 5. Routes

Туре	Road Name	Starting Point	Finishing Point	Conditions
RT.	Whitton Street.	Cadell Street (Newell Highway).	130m west along Whitton Street (from intersection of Newell Highway to west side of Manildra Mill weighbridge).	No parking of road trains in Whitton Street Flour Mill is to establish a queuing system to control truck movements into mill.

#### **OFFICIAL NOTICES**

#### **ROAD TRANSPORT (GENERAL) ACT 2005**

#### Notice under the Road Transport (Mass, Loading and Access) Regulation 2005

PARKES SHIRE COUNCIL, pursuant to Clause 20 of the Road Transport (Mass, Loading and Access) Regulation 2005, hereby amend the Class 2 B-Double Notice 2010, as published in the *New South Wales Government Gazette* No. 108 on 27 August 2010, at pages 4033 to 4284, as set out in the Schedule of this Notice.

KENT BOYD General Manager, Parkes Shire Council (by delegation from the Minister for Roads)

#### SCHEDULE

#### 1. Citation

This Notice may be cited as the Parkes Shire Council B-Double (Amendment) Notice No. 4/2013.

#### 2. Commencement

This Notice takes effect on and from the date of publication in the New South Wales Government Gazette.

#### 3. Effect

This Notice remains in force up to and including 1 September 2015, unless it is repealed earlier.

#### 4. Amendment

Insert the following routes for the council into the table at Appendix 1.

Туре	Road No.	Road Name	Starting Point	Finishing Point	Conditions
25m.	49.	Coopers Road, Parkes Shire.	Brolgan Road (SR40).	5 km south of railway line at the western property entrance to "Sunny Brae".	Speed restriction 80 km/h. During periods of wet weather, Parkes Shire Council to be consulted regarding possible road closures.
25m.	47.	London Road, Parkes Shire.	Coopers Road (SR49).	Start of unsealed road near property access to Mr G. A. and Mrs M. L. SOMERS, 3.8 km from Coopers Road.	Speed restriction 80 km/h. Access prohibited 8:00 am to 9:00 am. During periods of wet weather, Parkes Shire Council to be consulted regarding possible road closures.80 km/h speed limit.

#### **ROAD TRANSPORT (GENERAL) ACT 2005**

#### Notice under the Road Transport (Mass, Loading and Access) Regulation 2005

PARKES SHIRE COUNCIL, pursuant to Clause 20 of the Road Transport (Mass, Loading and Access) Regulation 2005, hereby amend the Class 2 Road Train Notice 2010, as published in the NSW Government Gazette No. 78 on 27 July 2012 at pages 3490 to 3552, as set out in the Schedule of this Notice.

KENT BOYD, General Manager, Parkes Shire Council (by delegation from the Minister for Roads)

### SCHEDULE

#### 1. Citation

This Notice may be cited as the Parkes Shire Council Class 2 Road Train (Amendment) Notice No. 2/2013.

#### 2. Commencement

This Notice takes effect from Monday, 28 October 2013.

#### 3. Effect

This Notice remains in force up to and including 1 September 2015 unless it is repealed earlier.

#### 4. Amendment

Delete the following route for the Council from the table at Appendix 1 under the heading: Part 1 – Approved 36.5 metre Road Train Routes Parkes Shire Council.

Туре	Road No.	Road Name	Starting Point	Finishing Point	Conditions
36.5m	83	Middle Trundle Road	MR61, Henry Parkes Way (Parkes Condobolin Road)	Five Chain Lane	Speed limit of 80km/hr. No access between sunset and sunrise. No access 7:30-9:00am and 3:00-4:30pm on school days. Note – check with council for road closures.

#### Insert the following route for the Council into the table at Appendix 1 under the heading: Part 1 – Approved 36.5 metre Road Train Routes Parkes Shire Council.

Туре	Road No.	Road Name	Starting Point	Finishing Point	Conditions
36.5m	83	Middle Trundle Road, Parkes	Henry Parkes Way (MR61W), Parkes Shire	Bogan Gate – Tullamore Road (MR350N), Parkes Shire	Speed limit of 80km/hr. No access between sunset and sunrise. No access 7:30-9:00am and 3:00-4:30pm on school days. Note – check with council for road closures.

#### **OFFICIAL NOTICES**

#### **ROAD TRANSPORT (GENERAL) ACT 2005**

Notice under Clause 20 of the Road Transport (Mass, Loading and Access) Regulation 2005

RICHMOND VALLEY COUNCIL, in pursuance of Division 4 of Part 2 of the Road Transport (Mass, Loading, Access) Regulation 2005, by this Notice, specify the routes and areas on or in which 4.6 metre High Vehicles may be used subject to any requirements or conditions set out in the Schedule.

Dated: 18 October 2013.

JOHN WALKER, General Manager, Richmond Valley Council, (by delegation from the Minister for Roads)

### SCHEDULE

#### 1. Citation

This Notice may be cited as Richmond Valley Council 4.6 Metre High Vehicle Route Notice No. 03/2013.

#### 2. Commencement

This Notice takes effect on the date of gazettal.

#### 3. Effect

This Notice remains in force until 1 September 2015, unless it is amended or repealed earlier.

#### 4. Application

This Notice applies to those 4.6 metre high vehicles which comply with Schedule 1 of the Road Transport (Mass, Loading and Access) Regulation 2005 and Schedule 2 of the Road Transport (Vehicle Registration) Regulation 2007.

#### 5. Routes

Туре	Road No.	Road Name	Starting Point	Finishing Point
4.6m.	MR544.	Bentley Road.	Lismore LGA Boundary.	Kyogle LGA Boundary.

#### ROADS ACT 1993

Order - Section 159

Establishment of Public Reserve at Bombo in the Kiama Municipal Council area

Roads and Maritime Services, by this order, under Section 159 of the Roads Act 1993, places the land described in the following schedule under the control of Kiama Municipal Council.

T D Craig Manager, Compulsory Acquisition & Road Dedication Roads and Maritime Services

#### SCHEDULE

All that piece or parcel of land situate in the Kiama Municipal Council area, Parish of Kiama and County of Camden, being Lot 5 Deposited Plan 1188370.

(RMS Papers: SF2013/169008/1; RO 1/236.1387)

#### **ROADS ACT 1993**

Notice of Dedication of Land as Public Road at Orange in the Orange City Council area

Roads and Maritime Services, by its delegate, dedicates the land described in the schedule below as public road under section 10 of the Roads Act 1993.

T D Craig Manager, Compulsory Acquisition & Road Dedication Roads and Maritime Services

#### SCHEDULE

All those pieces or parcels of land situated in the Orange City Council area, Parish of Clinton and County of Bathurst, shown as Lots 32, 33 and 53 to 59 inclusive Deposited Plan 246174.

(RMS Papers: SF2013/169007/1; RO 345.1206/1)

#### ROADS ACT 1993

LAND ACQUISITION (JUST TERMS COMPENSATION) ACT 1991

Notice of Compulsory Acquisition of Land at Catherine Field in the Camden Council area

Roads and Maritime Services by its delegate declares, with the approval of Her Excellency the Governor, that the land described in the schedule below is acquired by compulsory process under the provisions of the Land Acquisition (Just Terms Compensation) Act 1991 for the purposes of the Roads Act 1993.

T D Craig Manager, Compulsory Acquisition & Road Dedication Roads and Maritime Services

#### SCHEDULE

ALL that piece or parcel of land situated in the Camden Council area, Parish of Cook and County of Cumberland, shown as Lot 2 Deposited Plan 1176655, being part of the land in Certificate of Title F/401548, excluding the easement for water supply 2 metres wide vide Deposited Plan 1004139 from the acquisition of the said Lot 2.

The land is said to be in the possession of Stefan Dzwonnik (registered proprietor) and Roads and Maritime Services (lessee).

(RMS Papers: SF2013/33474; RO SF2012/38041)

## Department of Trade and Investment, Regional Infrastructure and Services

#### COAL MINE HEALTH AND SAFETY ACT 2002

Instrument of Appointment

I, BRAD MULLARD, Executive Director, Mineral Resources, Department of Trade and Investment, Regional Infrastructure and Services, pursuant to section 148 of the Coal Mine Health and Safety Act 2002 (the Act), hereby appoint William BARRACLOUGH, who is an inspector appointed under the Act, to exercise the functions of the Chief Inspector under the Act, from midnight Friday, 18 October 2013, to midnight Sunday, 1 December 2013.

Dated this 18th day of October 2013.

BRAD MULLARD, Executive Director, Mineral Resources, Department of Industry and Investment (under subdelegation from Director-General of authority delegated by Minister for Mineral Resource)

#### MINERALS

NOTICE is given that the following applications have been received:

#### **EXPLORATION LICENCE APPLICATIONS**

#### (T13-1160)

No. 4898, AMMOS RESOURCE MANAGEMENT PTY LTD (ACN 164 981 686), area of 2 units, for Group 10, dated 17 October 2013. (Singleton Mining Division).

#### (T13-1161)

No. 4899, SANDFIRE RESOURCES NL (ACN 105154185), area of 53 units, for Group 1, dated 17 October 2013. (Orange Mining Division).

#### (T13-1162)

No. 4900, THOMSON RESOURCES LTD (ACN 138 358 728), area of 20 units, for Group 1, dated 18 October 2013. (Wagga Wagga Mining Division).

#### (T13-1164)

No. 4901, CHRISTOPHER JOHN HUGHES AND WARWICK SAMUEL HUGHES, area of 15 units, for Group 1, dated 18 October 2013. (Orange Mining Division).

#### (T13-1165)

No. 4902, BIG ISLAND MINING PTY LTD (ACN 112 787 470), area of 100 units, for Group 1, dated 18 October 2013. (Sydney Mining Division).

#### (T13-1166)

No. 4903, GOLD AND COPPER RESOURCES PTY LIMITED (ACN 124 534 863), area of 5 units, for Group 1, dated 18 October 2013. (Orange Mining Division).

#### (T13-1167)

No. 4904, THARSIS MINING PTY LTD (ACN 135 552 742), area of 100 units, for Group 1, dated 18 October 2013. (Broken Hill Mining Division).

No. 4905, OCHRE RESOURCES PTY LTD (ACN 112 833 351), area of 62 units, for Group 1, dated 21 October 2013. (Cobar Mining Division).

#### (T13-1169)

No. 4906, BOND RESOURCES PTY LTD (ACN 154 478 421), area of 100 units, for Group 6, dated 22 October 2013. (Inverell Mining Division).

The Hon. CHRIS HARTCHER, M.P., Minister for Resources and Energy

NOTICE is given that the following applications have been granted:

#### EXPLORATION LICENCE APPLICATIONS

#### (10-2437)

No. 4008, now Exploration Licence No. 8175, COAL & ALLIED OPERATIONS PTY LTD (ACN 000 023 656), Counties of Hunter and Northumberland, Map Sheet (9132, 9133), area of 67.2 hectares, for Group 9, dated 23 September 2013, for a term until 23 September 2018.

#### (T12-1174)

No. 4624, now Exploration Licence No. 8178, SOROLAO DEVELOPMENTS PTY LTD (ACN 145 266 075), Counties of Gough and Hardinge, Map Sheet (9138), area of 45 units, for Group 1 and Group 6, dated 17 October 2013, for a term until 17 October 2016.

#### (T12-1214)

No. 4663, now Exploration Licence No. 8181, AURAMATRIX PTY LTD (ACN 155 226 618), County of Gough, Map Sheet (9138), area of 6 units, for Group 6, dated 17 October 2013, for a term until 17 October 2016.

#### (T13-1105)

No. 4843, now Exploration Licence No. 8179, SILVER CITY MINERALS LIMITED (ACN 130 933 309), County of Yancowinna, Map Sheet (7134, 7234), area of 10 units, for Group 1, dated 17 October 2013, for a term until 17 October 2015.

#### (T13-1119)

No. 4857, now Exploration Licence No. 8180, SILVER CITY MINERALS LIMITED (ACN 130 933 309), County of Yancowinna, Map Sheet (7234), area of 8 units, for Group 1, dated 17 October 2013, for a term until 17 October 2015.

> The Hon. CHRIS HARTCHER, M.P., Minister for Resources and Energy

NOTICE is given that the following applications have been withdrawn:

#### **EXPLORATION LICENCE APPLICATIONS**

#### (T11-0241)

No. 4334, KIMBERLEY DIAMONDS LTD (ACN 150 737 563), County of Ashburnham, County of Gordon and County of Wellington, Map Sheet (8631, 8632, 8732). Withdrawal took effect on 3 October 2013.

#### (T13-1143)

No. 4881, CLANCY EXPLORATION LIMITED (ACN 105 578 756), County of Roxburgh and County of Wellington, Map Sheet (8832). Withdrawal took effect on 16 October 2013.

#### The Hon. CHRIS HARTCHER, M.P., Minister for Resources and Energy

NOTICE is given that the following applications for renewal have been received:

#### (07-0316)

Exploration Licence No. 6918, KOKONG HOLDINGS PTY LTD (ACN 008 622 348), area of 12 units. Application for renewal received 21 October 2013.

#### (T09-0127)

Exploration Licence No. 7403, PEEL MINING LIMITED (ACN 119 343 734), area of 40 units. Application for renewal received 21 October 2013.

#### (T09-0114)

Exploration Licence No. 7408, CASTILLO COPPER LIMITED (ACN 137 606 476), area of 4 units. Application for renewal received 21 October 2013.

#### (T09-0115)

Exploration Licence No. 7412, CASTILLO COPPER LIMITED (ACN 137 606 476), area of 4 units. Application for renewal received 21 October 2013.

#### (T11-0209)

Exploration Licence No. 7857, ABX2 PTY LTD (ACN 139 791 478), area of 17 units. Application for renewal received 21 October 2013.

#### (T11-0198)

Exploration Licence No. 7858, ABX1 PTY LTD (ACN 139 790 364), area of 49 units. Application for renewal received 17 October 2013.

The Hon. CHRIS HARTCHER, M.P., Minister for Resources and Energy

#### **RENEWAL OF CERTAIN AUTHORITIES**

NOTICE is given that the following authorities have been renewed:

#### (M81-3187)

Authorisation No. 311, GLOUCESTER COAL LTD (ACN 008 881 712) AND CIM STRATFORD PTY LTD (ACN 070 387 914), County of Gloucester, Map Sheet (9233), area of 5120 hectares, for a further term until 28 November 2017. Renewal effective on and from 14 October 2013.

#### (11-1142)

Authorisation No. 315, GLOUCESTER COAL LTD (ACN 008 881 712) AND CIM STRATFORD PTY LTD (ACN 070 387 914), County of Gloucester, Map Sheet (9233, 9333), area of 7430 hectares, for a further term until 28 November 2017. Renewal effective on and from 14 October 2013.

Exploration Licence No. 5892, CENTENNIAL MANDALONG PTY LIMITED (ACN 101 508 892), County of Northumberland, Map Sheet (9131), area of 172.5 hectares, for a further term until 31 July 2017. Renewal effective on and from 14 October 2013.

#### (C04-0050)

Exploration Licence No. 6169, WILPINJONG COAL PTY LTD (ACN 104 594 694), County of Phillip, Map Sheet (8833), area of 1436 hectares, for a further term until 28 November 2017. Renewal effective on and from 14 October 2013.

#### (06-6533)

Exploration Licence No. 6639, CENTENNIAL MANNERING PTY LTD (ACN 101 509 120), County of Northumberland, Map Sheet (9131, 9231), area of 1289 hectares, for a further term until 31 July 2017. Renewal effective on and from 14 October 2013.

#### (12-5113)

Exploration Licence No. 6640, CENTENNIAL MYUNA PTY LIMITED (ACN 101 508 981), County of Northumberland, Map Sheet (9131, 9231), area of 1599 hectares, for a further term until 23 October 2017. Renewal effective on and from 14 October 2013.

#### (T07-0578)

Exploration Licence No. 7186, WARATAH COAL PTY LTD (ACN 114 165 669), County of Fitzroy, Map Sheet (9438), area of 4616 hectares, for a further term until 11 August 2014. Renewal effective on and from 14 October 2013.

#### (T09-0051)

Exploration Licence No. 7355, PEAK GOLD MINES PTY LTD (ACN 001 533 777), Counties of Flinders and Mouramba, Map Sheet (8133, 8134, 8233), area of 25 units, for a further term until 24 June 2016. Renewal effective on and from 11 October 2013.

#### (T09-0065)

Exploration Licence No. 7388, CENTREX METALS LIMITED (ACN 096 298 752), Counties of Argyle and Murray, Map Sheet (8728, 8827, 8828), area of 81 units, for a further term until 20 August 2015. Renewal effective on and from 22 October 2013.

#### (T10-0067)

Exploration Licence No. 7588, MINOTAUR OPERATIONS PTY LTD (ACN 108 925 284), Counties of Gordon and Lincoln, Map Sheet (8632, 8633), area of 101 units, for a further term until 4 August 2014. Renewal effective on and from 11 October 2013.

#### (T10-0165)

Exploration Licence No. 7730, DRL (IRONBARKS) PTY LIMITED (ACN 147 939 544), Counties of Forbes and Gipps, Map Sheet (8430), area of 13 units, for a further term until 4 May 2015. Renewal effective on and from 11 October 2013.

#### (T10-0286)

Exploration Licence No. 7734, BUNDARRA RESOURCES PTY LTD (ACN 147466966), County of Arrawatta, Map Sheet (9039, 9040, 9139, 9140), area of 99 units, for a further term until 6 May 2015. Renewal effective on and from 15 October 2013.

#### (T11-0028)

Exploration Licence No. 7753, LANSDALE EXPLORATION PTY LIMITED (ACN 162 209 814), County of Hardinge, Map Sheet (9137), area of 6 units, for a further term until 27 May 2015. Renewal effective on and from 15 October 2013.

#### (T11-0087)

Exploration Licence No. 7800, TARONGA MINES PTY LTD (ACN 126 854 288), Counties of Clive and Gough, Map Sheet (9239), area of 67 units, for a further term until 4 July 2015. Renewal effective on and from 16 October 2013.

#### (T11-0088)

Exploration Licence No. 7801, TARONGA MINES PTY LTD (ACN 126 854 288), County of Gough, Map Sheet (9238, 9239), area of 34 units, for a further term until 4 July 2015. Renewal effective on and from 17 October 2013.

The Hon. CHRIS HARTCHER, M.P., Minister for Resources and Energy

#### WITHDRAWAL OF APPLICATIONS FOR RENEWAL

NOTICE is given that the applications for renewal in respect of the following authorities have been withdrawn:

#### (T04-0008)

Exploration Licence No. 6233, GOLDMINCO RESOURCES PTY LTD (ACN 109 981 795), Counties of Bathurst and Wellington, Map Sheet (8731), area of 5 units. The authority ceased to have effect on 16 October 2013.

#### (T08-0084)

Exploration Licence No. 7246, GOLDMINCO CORPORATION (ACN 669 382 832), County of Gipps, Map Sheet (8330), area of 35 units. The authority ceased to have effect on 16 October 2013.

The Hon. CHRIS HARTCHER, M.P., Minister for Resources and Energy

#### CANCELLATION OF AUTHORITIES AT REQUEST OF HOLDERS

NOTICE is given that the following authorities have been cancelled:

#### (08-7834)

Exploration Licence No. 6339, ARK MINES LIMITED (ACN 123 668 717), County of Cowper, Map Sheet (8036, 8136), area of 11 units. Cancellation took effect on 17 October 2013.

#### (T03-0890)

Exploration Licence No. 6341, ARK MINES LIMITED (ACN 123 668 717), County of Yanda, Map Sheet (8036), area of 24 units. Cancellation took effect on 17 October 2013.

The Hon. CHRIS HARTCHER, M.P., Minister for Resources and Energy

#### PART CANCELLATION

NOTICE is given that the following authority has been cancelled in part:

#### (T11-0322)

Exploration Licence No. 7933, AWATI RESOURCES PTY LTD (ACN 106 020 419).

Description of area cancelled:

An area of 29 units has been cancelled. For further information contact Titles Branch.

Part cancellation took effect on 20 September 2013.

The authority now embraces an area of 35 units.

#### (06-3582)

Mining Lease No. 1504 (Act 1992), PEREGRINE MINERAL SANDS PTY LTD, (ACN 009 307 591), IMPERIAL MINING (AUST) PTY LTD, (ACN 062 193 266) and PROBO MINING PTY LTD, (ACN 079 938 819).

Description of area cancelled:

An area of 4096 square metres has been cancelled. For further information contact Titles Branch.

Part cancellation took effect on 4 September 2009.

The authority now embraces an area of 33.81km<sup>2</sup>

The Hon. CHRIS HARTCHER, M.P., Minister for Resources and Energy

## **PRIMARY INDUSTRIES**

#### ANIMAL DISEASES AND ANIMAL PESTS (EMERGENCY OUTBREAKS) ACT 1991

Appointment of Inspectors

I, IAN ROTH, Chief Veterinary Officer, pursuant to section 68 of the Animal Diseases and Animal Pests (Emergency Outbreaks) Act 1991 ("the Act") appoint the persons named in the Schedule below, as inspectors for the purposes of exercising the functions of an inspector under the Act

#### SCHEDULE

Hank BOWER Christo HASELDEN David James KELLY Jai SHICK Kenneth James SIMPSON Wesley John YOUNG

Dated this 22nd day of October 2013.

IAN ROTH, Chief Veterinary Officer, Department of Primary Industries (an office within the Department of Trade and Investment, Regional Infrastructure and Services)

#### GAME AND FERAL ANIMAL CONTROL ACT 2002

#### **Public Notice**

#### Proposed Declaration of Public Lands Available for Hunting Game Animals

I, KATRINA ANN HODGKINSON, M.P., Minister for Primary Industries, pursuant to section 20 (3) of the Game and Feral Animal Control Act 2002 and in accordance with Clause 20 of the Game and Feral Animal Control Regulation 2012 give public notice of a proposed declaration under section 20 of the Game and Feral Animal Control Act 2002. I propose to declare that from 1 December 2013 to 1 December 2023, game animals on public land described below may be hunted by persons duly licensed under the Game and Feral Animal Control Act 2002.

Airly, Albert, Attunga, Avon River, Awaba, Bachelor, Back Creek, Back Yamma, Badja, Bagawa, Bago, Balgay, Ballengarra, Banyabba, Baradine, Barcoongere, Barrington Tops, Belanglo, Bellangry, Ben Bullen, Benandarah, Benbraggie, Bermagui, Bibblewindi, Billapaloola, Billilimbra, Bimbi, Bingara, Binya, Blenheim, Blow Clear West, Boambee, Bodalla, Bolaro, Bom Bom, Bombala, Bonalbo, Bondi, Bondo, Boona, Boonanghi, Boonoo, Boorabee, Boorook, Boundary Creek, Bourbah, Bowman, Boyben, Boyne, Braemar, Brassey, Breeza, Bretts, Bril Bril, Broken Bago, Brother, Bruces Creek, Buckenbowra, Buckingbong, Buckra Bendinni, Bulahdelah, Bulbodney, Bulga, Bulls Ground, Bungabbee, Bungawalbin, Bungongo, Burrawan, Butterleaf, Bylong, Cairncross, Camira, Campbells Island, Canbelego, Candole, Canobolas, Carabost, Carawandool, Cargelligo, Carrai, Carwong, Cathcart, Chaelundi, Cherry Tree, Chichester, Clandulla, Clive, Clouds Creek, Clyde, Collombatti, Comboyne, Comleroy, Conapaira East, Conapaira South, Coneac, Conglomerate, Coolangubra, Coomore Creek, Coopernook, Cope, Copeton, Coricudgy,

Corrabare, Corringle, Cowal, Cowarra, Craigie, Culgoora, Cumbil, Cumbine, Curraburrama, Currambene, Currowan, Dalmorton, Dampier, Diehappy, Dingo, Divines, Dog Rocks, Doona, Doubleduke, Doyles River, Dungeree, East Boyd, East Cookeys Plains, Ellangowan, Ellis, Enfield, Essington, Etoo, Euglo South, Euligal, Eurabba, Ewingar, Flat Rock, Forest Land, Fosterton, Fullers, Ganmain, Gibberagee, Gibraltar Range, Gilgunnia, Gilgurry, Gillenbah, Gilwarny, Girard, Girilambone, Giro, Gladstone, Glen Allen, Glen Elgin, Glenbog, Glenugie, Glenwood, Gnupa, Grahway, Grange, Green Hills, Gunningbland, Gurnang, Hampton, Hanging Rock, Heaton, Hyland, Ingalba, Ingebirah, Irishman, Jacks Creek, Jellore, Jenolan, Johns River, Kalateenee, Kandos, Kangaroo River, Kerewong, Kerringle, Kew, Keybarbin, Kinross, Kippara, Kiwarrak, Knorrit, Koondrook, Lachlan Range, Lansdowne, Leard, Lester, Lidsdale, Lorne, Lower Bucca, Lower Creek, Lowes Mount, Malara, Manna, Mannus, Maragle, Marara, Marengo, Maria River, Masseys Creek, Matong, Mcdonald, Mcpherson, Medowie, Mejum, Merrinele, Merriwindi, Meryla, Miandetta, Micalong, Middle Brother, Minnon, Mistake, Mogo, Momo, Moogem, Moonpar, Moruya, Mount Belmore, Mount Boss, Mount David, Mount Marsh, Mount Mitchell, Mount Nobby, Mount Pikapene, Mount Tilga, Mount Topper, Mullions Range, Mulyandry, Mumbulla, Mundaroo, Murda, Murraguldrie, Murrah, Myall River, Myrtle, Nadgee, Nalbaugh, Nambucca, Nana Creek, Nangerybone, Narraway, Nerang Cowal, Nerong, Neville, Newfoundland, Newnes, Newry, North Branch, North Brooman, Nowendoc, Nowra, Nulla-Five Day, Nullica, Nullo Mountain, Nundle, Nungatta, Nymboida, Oakes, Oakwood, Olney, Orara East, Orara West, Orr, Ourimbah, Palmer, Pappinbarra, Parkhurst, Pennsylvania, Penrose, Perricoota, Pilliga East, Pilliga West, Pine Brush, Pine Creek, Pokolbin, Pullabooka, Putty, Queens Lake, Quegobla, Ramornie, Ravensworth, Red Hill, Riamukka, Roseberg, Roses Creek, Royal Camp, Sandgate, Scotchman, Severn, Shallow Crossing, Sheas Nob, South Brooman, Southgate, Spring Ridge, Stewarts Brook, Strahorn, Styx River, Sugarloaf, Sunny Corner, Tabbimoble, Tailby, Talgong, Tallaganda, Tallegar, Tamban, Tanja, Tantawangalo, Taratta, Tarkeeth, Termeil, Terrible Billy, Thorndale, Thumb Creek, Timbillica, Tomalla, Torrington, Tottenham, Towamba, Tuckers Nob, Tuckland, Tuggolo, Tumut, Turon, Uffington, Upsalls Creek, Vickery, Viewmont, Vittoria, Vulcan, Wallaroo, Wallingat, Wandella, Wandera, Wang Wauk, Warraderry, Washpool, Watagan, Way Way, Weddin, Wedding Bells, Wee Jasper, Weelah, Wharfdale, Whiporie, Wilbertroy, Wild Cattle Creek, Wingello, Wittenbra, Wolgan, Woomargama, Wyrra, Yadboro, Yambulla, Yarratt, Yathong, Yerriyong, Yessabah.

Note:

- (a) Section 5 (1) of the Game and Feral Animal Control Act 2002 defines a game animal as any animal specified in schedule 3 to that Act that is living in the wild.
- (b) Section 18 of the Game and Feral Animal Control Act 2002 requires a person to hold a restricted game hunting licence to hunt game animals on declared public land (there are limited exemptions to this requirement in section 17).
- (c) A person who hunts game on the declared land must gain written permission from Forestry Corporation of NSW or the Director-General of the Department

al Infrastructure and

of Trade and Investment, Regional Infrastructure and Services prior to accessing the declared land.

(d) Section 20 (10) of the Game and Feral Animal Control Act 2002 makes clear that a declaration under section 20 does not confer authority for anything that is inconsistent with the requirements of any other Act or law.

The proposed declaration can be access via the NSW Department of Primary Industries website www.dpi.nsw.gov.au

> KATRINA ANN HODGKINSON, M.P., Minister for Primary Industries

#### MCGARVIE SMITH INSTITUTE INCORPORATION ACT 1928

Appointment of a Trustee of the McGarvie Smith Institute

THE Trustees of the McGarvie Smith Institute, pursuant to section 7 (5) (b) of the McGarvie Smith Institute Incorporation Act 1928 by resolution passed at a meeting of the trustees duly held on 2 September 2013 hereby appoint Dr Bruce James STANDEN, of Pymble in the State of New South Wales, as a trustee of the McGarvie Smith Institute.

> R. A. FARRAR, Chairman and Trustee, McGarvie Smith Institute

#### **STOCK DISEASES ACT 1923**

Authorisation of Inspector to Issue Penalty Notices

I, ANDREW COLIN SANGER, Director, Biosecurity Compliance, with the delegated authority of the Director General of the Department of Trade and Investment, Regional Infrastructure and Services pursuant to section 22C of the Stock Diseases Act 1923 ("the Act") and pursuant to section 20O (3) of the Act, authorise Steve Alan PARKER, an inspector under the Act, to exercise the power conferred by section 20O (2) of the Act to serve a penalty notice on a person if it appears to the inspector that the person has committed an offence against the Act or the regulations made under the Act, being an offence that is prescribed by the regulations made under the Act for the purposes of section 20O of the Act.

Dated this 22nd day of October 2013.

A. C. SANGER, Director, Biosecurity Compliance, Department of Primary Industries (an office within the Department of Trade and Investment, Regional Infrastructure and Services)

## LANDS

## ARMIDALE CROWN LANDS OFFICE 108 Faulkner Street (PO Box 199A), Armidale NSW 2350 Phone: (02) 6770 3100 Fax (02) 6771 5348

## REVOCATION OF RESERVATION OF CROWN LAND

PURSUANT to section 90 of the Crown Lands Act 1989, the reservation of Crown land specified in Column 1 of the Schedule hereunder, is revoked to the extent specified opposite thereto in Column 2 of the Schedule.

ANDREW STONER, M.P., Minister for Regional Infrastructure and Services

Column 2

#### **SCHEDULE**

Column 1 Land District: Inverell. Local Government Area: Guyra. Reserve No.: 753654. Public Purpose: Future public requirements. Notified: 29 June 2007. File No.: 08/1730.

The part being Lot 1, DP 1185569, Parish Copes Creek, County Hardinge.

Column 1 Jetty (Relevant Interest – S34A Licence 511504). File No.: 13/04224. Pipeline (Relevant Interest – S34A Licence – RI 519680). File No.: 13/04224. *Column 2* Reserve No.: 56146. Public Purpose: Generally. Notified: 11 May 1923.

ANDREW STONER, M.P.,

#### SCHEDULE 2

NOTICE OF PURPOSE OTHER THAN THE

DECLARED PURPOSE PURSUANT TO SECTION 34A(2) OF THE CROWN LANDS ACT 1989

PURSUANT to section 34A(2)(b) of the Crown Lands Act

1989, the Crown reserve with the declared public purpose

specified in Column 2 of the Schedules, is to be used or occupied for a purpose other than the declared purpose

Minister for Regional Infrastructure and Services

SCHEDULE 1

specified in Column 1 of the Schedules.

Column 1 Jetty (Relevant Interest – S34A Licence – RI 511504).

#### Column 2 Reserve No.: 1011268. Public Purpose: Future public requirements. Notified: 3 February 2006.

File No.: 13/04224.

## **REVOCATION OF TEMPORARY COMMON**

PURSUANT to section 61A of the Commons Management Act 1989, the land set aside as temporary common specified in Column 1 of the Schedule hereunder, is revoked to the extent specified opposite thereto in Column 2 of the Schedule.

> ANDREW STONER, M.P., Minister for Regional Infrastructure and Services

#### **SCHEDULE**

Column 1 Land District: Inverell. Local Government Area: Guyra. Reserve No.: 25558. Public Purpose: Temporary common. Notified: 27 February 1897. File No.: 08/1730. *Column 2* The part being Lot 1, DP 1185569, Parish Copes Creek, County Hardinge.

## Phone: (02) 6883 3300

#### NOTICE OF PURPOSE OTHER THAN THE DECLARED PURPOSE PURSUANT TO SECTION 34A(2) OF THE CROWN LANDS ACT 1989

PURSUANT to section 34A(2)(b) of the Crown Lands Act 1989, the Crown reserve with the declared public purpose specified in Column 2 of the Schedule, is to be used or occupied for a purpose other than the declared purpose specified in Column 1 of the Schedule.

> ANDREW STONER, M.P., Minister for Regional Infrastructure and Services

#### **SCHEDULE**

Column I	
Grazing (Relevant Interest	
– LI517088).	

Column 2 Reserve No.: 94374. Public Purpose: Future public requirements. Notified: 13 March 1981. File No.: 13/11449.

#### APPOINTMENT OF TRUST BOARD MEMBERS

PURSUANT to section 93 of the Crown Lands Act 1989, the persons whose names are specified in Column 1 of the Schedules hereunder, are appointed for the terms of office specified, as members of the trust board for the reserve trust specified opposite thereto in Column 2, which has been established and appointed as trustee of the reserve referred to opposite thereto in Column 3 of the Schedules.

> ANDREW STONER, M.P., Minister for Regional Infrastructure and Services

#### **SCHEDULE 1**

Column 1	Column 2	Column 3			
Leonie Joy	Nevertire Public	Dedication No.: 520086.			
GILLIES	Hall Trust.	Public Purpose: Public hall.			
(re-appointment).		Notified: 11 September 1936.			
Bettina Kay		File No.: DB81 R 67.			
LESLIE					
(re-appointment).					
Anthony Charles V	VATERS				
(re-appointment).					
Heather Joy DRUC	CE				
(re-appointment).					
Samuel Peter LAWLER					
(new member).					
Kim Ian RUSS					
(new member).					

#### Term of Office

For a term commencing the date of this notice and expiring 24 October 2018.

#### **SCHEDULE 2**

Column 3

Reserve No.: 57785.

Public Purpose: Public recreation.

Notified: 6 February 1925. File No.: DB81 R 209.

Column 1	Column 2
Allan	Ballimore
DIGGLEMAN	Recreation
(new member).	Reserve Trust.

#### Term of Office

For a term commencing the date of this notice and expiring 4 September 2018.

SCHEDULE 3	
------------	--

Column 1 Column 2 Simon Paul NICOD Reserve Trust. (new member). Renee Nicole MULLER (new member). Bruce Robert MARSHALL (new member). Michael Joseph FETCH (new member).

Column 3

Wollar Recreation Reserve No.: 6704. Public Purpose: Public recreation. Notified: 30 June 1888. File No.: 08/2844.

#### Term of Office

For a term commencing 3 December 2013 and expiring 2 December 2018.

#### **SCHEDULE 4**

Column 1	Column 2	Column 3
Belinda Louise	Brocklehurst	Reserve No.: 91437.
NUGENT	Horse and Pony	Public Purpose: Non-profit
(new member).	Club Reserve	making organisations.
	Trust.	Notified: 20 April 1979.
		File No.: 08/2850.

#### Term of Office

For a term commencing the date of this notice and expiring 4 September 2018.

#### **SCHEDULE 5**

Column 1 Column 2 Borah Creek Gregory James JERRY (new member). Matthew James **KNIGHT** (new member). Philippus Lodenickus VAN SCHALKWYK (new member). Judith Beryl WILKINSON (re-appointment). Thomas TOYNTON

Column 3 Reserve No.: 66806. Public Hall Trust. Public Purpose: Public hall. Notified: 11 June 1937. File No.: DB81 R 192-002.

(re-appointment).

#### Term of Office

For a term commencing 3 December 2013 and expiring 2 December 2018.

#### SCHEDULE 6

Column 1	Column 2	Column 3		
Warren John CROAKE (re-appointment).	Windeyer Recreation Reserve Trust.	Reserve No.: 36326. Public Purpose: Public recreation.		
Paul Christopher BYRNE (re-appointment).		Notified: 5 September 1903. File No.: DB80 R 113-003.		
George Innes				
Montgomerie HAMILTON				
(re-appointment).				
John Robert VIZE				

(new member).

#### Term of Office

For a term commencing the date of this notice and expiring 24 October 2018.

#### **SCHEDULE 7**

Column 1 Column 2 Wongarbon Amanda ROCKELL Recreation (re-appointment). Reserve Trust. Les TOWNSEND (re-appointment). Elizabeth Anne TOWNSEND (re-appointment). Deborah Susan ROCKELL (re-appointment).

Column 3 Reserve No.: 7523. Public Purpose: Public recreation and other public purposes. Notified: 20 October 1888. File No.: DB80 R 224-002.

#### Term of Office

For a term commencing the date of this notice and expiring 17 October 2018.

#### **SCHEDULE 8**

Term of Office

**REMOVAL FROM OFFICE OF ADMINISTRATOR** 

**OF RESERVE TRUST** 

PURSUANT to section 119(1a) of the Crown Lands Act

1989, the Administrator specified in Schedule 1 hereunder,

is removed from the office of manager of the reserve trust

specified in Schedule 2, which is trustee of the reserve

Minister for Regional Infrastructure and Services

SCHEDULE 1

**SCHEDULE 2** 

**SCHEDULE 3** 

ANDREW STONER, M.P.,

For a term commencing the date of this notice and expiring

Column 1 Column 2 Gareth Fitzroy PEACOCKE Reserve and (new member). Hall Trust. Barry John MORGAN (re-appointment). Stewart McINTYRE (re-appointment). Peter Grant HYLAND (re-appointment). Vincent Lawrence McANENEY (re-appointment). Carolyn PASCOE (re-appointment).

17 October 2018.

referred to in Schedule 3.

Michael KNEIPP.

Public Purpose: Public recreation and public hall. Notified: 25 October 1929. File No.: DB81 R 58.

#### **ESTABLISHMENT OF RESERVE TRUST**

PURSUANT to section 92(1) of the Crown Lands Act 1989, the reserve trust specified in Column 1 of the Schedules hereunder, is established under the name stated in that Column and is appointed as trustee of the reserve specified opposite thereto in Column 2 of the Schedules.

> ANDREW STONER, M.P., Minister for Regional Infrastructure and Services

> > Column 2

#### **SCHEDULE 1**

Column 1 Muller Park RSL Tennis Reserve Trust.

Part Reserve No.: 520045. Public Purpose: Public recreation. Notified: 21 May 1892. File No.: DB81 R 63.

Note 1: Being that part of Lot 1, DP 724304 as shown without hatching on diagram below.

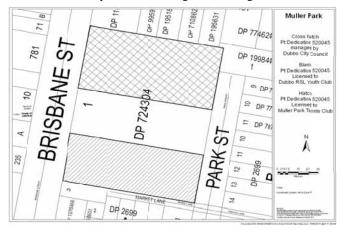
#### **SCHEDULE 2**

Column 2

Part Reserve No.: 520045. Public Purpose: Public recreation. Notified: 21 May 1892. File No.: DB81 R 63.

Note 2: Being that part of Lot 1, DP 724304 as shown by hatch on diagram below.

Note 3: Muller Park (D520045) Reserve Trust which is managed by Dubbo City Council continues to manage the remaining part of Lot 1, DP 724304 as shown by cross hatching on the diagram below.



#### APPOINTMENT OF CORPORATION TO MANAGE **RESERVE TRUST**

PURSUANT to section 95 of the Crown Lands Act 1989, the corporation specified in Column 1 of the Schedules hereunder, is appointed to manage the affairs of the reserve trust specified opposite thereto in Column 2, which is trustee of the reserve referred to in Column 3 of the Schedules.

ANDREW STONER, M.P.,

Minister for Regional Infrastructure and Services

Dedication No.: Part 520045 which incorporates 2 tennis complexes within Part Lot 1, DP 724304. Public Purpose: Public recreation.

Muller Park (D520045) Reserve Trust.

Notified: 21 May 1892. File No.: DB81 R 63.

## 4584

Toongi Recreation Reserve No.: 61476.

Column 1

Muller Park Tennis Reserve Trust.

Column 3

#### SCHEDULE 1

Column 1 C	Column 2
Memorial Club. T	Auller Park RSL Tennis Reserve Trust.

umn 2Column 3ller Park RSL<br/>nis Reserve<br/>st.Part Reserve No.: 520045.<br/>Public Purpose: Public<br/>recreation.<br/>Notified: 21 May 1892.<br/>File No.: DB81 R 63

For a term commencing this day.

#### SCHEDULE 2

Column 1	Column 2	Column 3
Muller Park Tennis Club Inc.	Muller Park Tennis Reserve	Part Reserve No.: 520045. Public Purpose: Public
	Trust.	recreation.
		Notified: 21 May 1892.
		File No.: DB81 R 63.

For a term commencing this day.

#### **GOULBURN OFFICE** 159 Auburn Street, Goulburn NSW 2580 (PO Box 2215, Dangar NSW 2309) Phone: (02) 4824 3700 Fax: (02) 4822 4287

#### NOTICE OF PURPOSE OTHER THAN THE **DECLARED PURPOSE PURSUANT TO SECTION** 34A(2) OF THE CROWN LANDS ACT 1989

PURSUANT to section 34A(2)(b) of the Crown Lands Act 1989, the Crown reserve with the declared public purpose specified in Column 2 of the Schedules, is to be used or occupied for a purpose other than the declared purpose specified in Column 1 of the Schedules.

> ANDREW STONER, M.P., Minister for Regional Infrastructure and Services

#### **SCHEDULE** 1

Column 1

Column 2 Reserve No.: 750537. - S34A Licence - RI 514637). Public Purpose: Future public requirements. Notified: 29 June 2007. File No.: 13/09322.

#### **SCHEDULE 2**

#### Column 1

Grazing (Relevant Interest -Section 34A Licence -RI 516605).

Residence (Relevant Interest

Column 2 Reserve No.: 201. Public Purpose: Road purposes. Notified: 22 September 1884. File No.: 12/05425.

#### **GRAFTON OFFICE** 49-51 Victoria Street, Grafton NSW 2460 (PO Box 2185, Dangar NSW 2309) Phone: 1300 886 235 Fax: (02) 6642 5375

## **APPOINTMENT OF RESERVE TRUST**

PURSUANT to section 92(1) of the Crown Lands Act 1989, the existing reserve trust specified in Column 1 of the Schedule hereunder, is appointed as trustee of the reserve specified in Column 2 of the Schedule.

### ANDREW STONER, M.P., Minister for Regional Infrastructure and Services

#### **SCHEDULE**

Column 1

Column 2 Clarence Coast Reserve Trust. Part Reserve: 58617. Public Purpose: Public recreation. Notified: 26 February 1926. Lots/DP: Lot 7301, DP 1143847; Lot 2, DP 1000916 and Lots 7026 and 7027, DP 1114310, Parish Yamba, County Clarence. Locality: Yamba. File No.: GF04 R 2.

#### NOTIFICATION OF CLOSING OF A ROAD

IN pursuance of the provisions of the Roads Act 1993, the road hereunder described is closed and the lands comprised therein cease to be public road and the rights of passage and access that previously existed in relation to the road is extinguished. Upon closing, title to the land, comprising the former public road, vests in the body specified in the Schedule hereunder.

> ANDREW STONER, M.P., Minister for Regional Infrastructure and Services

> > Description

Parish – Glen Innes; County – Gough; Land District – Glen Innes; L.G.A. – Glen Innes Severn Shire

Road Closed: Lot 6, DP 1188707.

File No.: AE07 H 135.

#### Schedule

On closing, the land within Lot 6, DP 1188707 remains vested in the State of New South Wales as Crown land.

#### Description

Parish – Swinton; County – Hardinge; Land District – Inverell; L.G.A. – Guyra

Road Closed: Lot 1, DP 118348.

File No.: AE06 H 119.

#### Schedule

On closing, the land within Lot 1, DP 118348 remains vested in the State of New South Wales as Crown land.

Description

Parish – Glen Innes; County – Gough; Land District – Glen Innes; L.G.A. – Glen Innes Severn Shire

Road Closed: Lot 1, DP 1188712.

File No.: AE07 H 135.

Schedule

On closing, the land within Lot 1, DP 1188712 remains vested in the State of New South Wales as Crown land.

#### Description

Parish – Glen Innes; County – Gough; Land District – Glen Innes: L.G.A. – Glen Innes Severn Shire

Road Closed: Lot 2, DP 1188710.

File No.: AE07 H 135.

#### Schedule

On closing, the land within Lot 2, DP 1188710 remains vested in the State of New South Wales as Crown land.

#### Description

Parish – Falconer; County – Sandon; Land District – Armidale; L.G.A. – Guyra

Road Closed: Lots 1-2. DP 1187181.

File No.: AE06 H 413.

Schedule

On closing, the land within Lots 1-2, DP 1187181 remains vested in the State of New South Wales as Crown land.

#### Description

Parishes – St Clair and Andy: County – Vernon: Land District – Walcha; L.G.A. – Walcha

Road Closed: Lots 1-2, DP 1188536.

File No.: AE06 H 386.

#### Schedule

On closing, the land within Lots 1-2, DP 1188536 remains vested in the State of New South Wales as Crown land.

#### Description

Parish – Ditmas; County – Gough; Land District – Glen Innes: L.G.A. – Glen Innes Severn Shire

Road Closed: Lot 1, DP 1187937

File No.: 07/4456.

#### Schedule

On closing, the land within Lot 1, DP 1187937 remains vested in the State of New South Wales as Crown land.

#### Description

Parishes – Apsley, Norton and St Clair; County – Vernon; Land District – Walcha; L.G.A. – Walcha

Road Closed: Lots 1-3, DP 1188713.

File No.: 07/2548.

#### Schedule

On closing, the land within Lots 1-3, DP 1188713 remains vested in the State of New South Wales as Crown land.

#### Description

Parish – Glen Innes; County – Gough; Land District – Glen Innes; L.G.A. – Glen Innes Severn Shire Road Closed: Lot 4, DP 1188709. File No.: AE07 H 135.

#### Schedule

On closing, the land within Lot 4, DP 1188709 remains vested in the State of New South Wales as Crown land.

#### Description

Parishes – Stonehenge and Beardy Plains; County – Gough; Land District – Glen Innes; L.G.A. – Glen Innes Severn Shire

Road Closed: Lots 1-2, DP 1188351. File No.: 07/2441.

#### Schedule

On closing, the land within Lots 1-2, DP 1188351 remains vested in the State of New South Wales as Crown land.

#### Description

Parish – Armidale; County – Sandon; Land District – Armidale; L.G.A. – Armidale Dumaresq Road Closed: Lot 1, DP 1189427. File No.: 08/9420.

#### Schedule

On closing, the land within Lot 1, DP 1189427 remains vested in the State of New South Wales as Crown land.

#### NOTICE OF PURPOSE OTHER THAN THE DECLARED PURPOSE PURSUANT TO SECTION 34A(2) OF THE CROWN LANDS ACT 1989

PURSUANT to section 34A(2)(b) of the Crown Lands Act 1989, the Crown reserve with the declared public purpose specified in Column 2 of the Schedules, is to be used or occupied for a purpose other than the declared purpose specified in Column 1 of the Schedules.

> ANDREW STONER, M.P., Minister for Regional Infrastructure and Services

#### **SCHEDULE 1**

#### Column 2

Grazing (Relevant Interest -S34A Licence – RI 511117).

Column 1

Reserve No.: 93855. Public Purpose: Future public requirements. Notified: 17 October 1980. File No.: 13/03615.

#### Column 1

Column 1

#### Grazing (Relevant Interest -S34A Licence – RI 517682). Storage Area (Relevant Interest - S34A Licence -RI 517682).

Column 2

Dedication No.: 540087. Public Purpose: Public hall. Notified: 1 October 1954. File No.: 13/11767.

#### **SCHEDULE 3**

SCHEDULE 2

#### Column 2

Grazing (Relevant Interest -Section 34A Licence – RI 520518).

Reserve No.: 752817. Public Purpose: Future public requirements. Notified: 29 June 2007. File No.: 13/12814.

#### APPOINTMENT OF TRUST BOARD MEMBERS

PURSUANT to section 93 of the Crown Lands Act 1989, the persons whose names are specified in Column 1 of the Schedules hereunder, are appointed for the terms of office specified, as members of the trust board for the reserve trust specified opposite thereto in Column 2, which has been established and appointed as trustee of the reserve referred to opposite thereto in Column 3 of the Schedules.

> ANDREW STONER, M.P., Minister for Regional Infrastructure and Services

#### **SCHEDULE** 1

Column 1 Column 2 Mary Lee UKI Public Hall CONNERY and Recreation Reserve Trust. (re-appointment). Kathleen MILLS (re-appointment). Carolyn Grace JONES (re-appointment). Kenneth Geoffrey RIPPIN (re-appointment). Carla Rae WILSON (re-appointment). Geoffrey Stephen COLWILL (re-appointment). Narelle Louise BLESSINGTON (new member).

Column 3 Reserve No.: 140022. Public Purpose: Public hall and public recreation. Notified: 31 July 1987.

File No.: 11/11405.

#### Term of Office

For a term commencing the date of this notice and expiring 24 October 2018.

#### **SCHEDULE 2**

Column 1	Column 2	Column 3
Duncan James	Mullumbimby	Dedication No.: 540009.
DEY	Showground	Public Purpose: Showground.
(new member).	Trust.	Notified: 29 November 1929.
		File No.: 11/08663.

#### Term of Office

For a term commencing the date of this notice and expiring 30 November 2014.

**NEW SOUTH WALES GOVERNMENT GAZETTE No. 141** 

## HAY OFFICE 126 Lachlan Street (PO Box 182), Hay NSW 2711 Phone: (02) 6990 1800 Fax: (02) 6993 1135

#### ROADS ACT 1993

#### ORDER

#### Transfer of a Crown Road to a Council

IN pursuance of the provisions of section 151, Roads Act 1993, the Crown road specified in Schedule 1 is transferred to the Roads Authority specified in Schedule 2 hereunder, as from the date of publication of this notice and as from that date, the road specified in Schedule 1 ceases to be a Crown road.

ANDREW STONER, M.P., Minister for Regional Infrastructure and Services

#### SCHEDULE 1

Parish – Thulabin; County – Townsend; Land District – Deniliquin; Local Government Area – Conargo

The Crown road 30.175m wide and variable, west of Lot 126, DP 756330 (as highlighted in the diagram below).



#### SCHEDULE 2

Roads Authority: Conargo Shire Council. Lands File Reference: 13/11925.

## MAITLAND OFFICE 141 Newcastle Road, East Maitland NSW 2323 (PO Box 2215, Dangar NSW 2309) Phone: (02) 1300 886 235 Fax: (02) 4934 2252

#### ROADS ACT 1993

#### ORDER

#### Transfer of a Crown Road to a Council

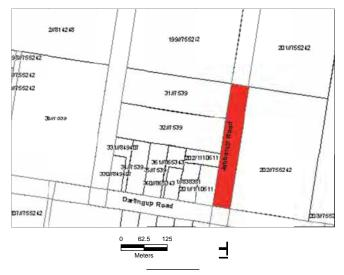
IN pursuance of the provisions of section 151, Roads Act 1993, the Crown road specified in Schedule 1 is transferred to the Roads Authority specified in Schedule 2 hereunder, as from the date of publication of this notice and as from that date the road specified in Schedule 1 ceases to be a Crown road.

ANDREW STONER, M.P., Minister for Regional Infrastructure and Services

#### SCHEDULE 1

#### Parish – Morisset; County – Northumberland; Land District – Gosford; Local Government Area – Lake Macquarie

The Crown section of public road being part Jabbarup Road, Wyee, approximately 20.261m wide and 141m in length, from Lot 31, DP 7539 to the intersection of Darlingup Road, Wyee (as highlighted in the diagram below).



#### **SCHEDULE 2**

Roads Authority: Lake Macquarie City Council.

Council's Reference: F2013/00854.

Lands File Reference: 13/14356.

## NEWCASTLE OFFICE 437 Hunter Street, Newcastle NSW 2300 (PO Box 2215, Dangar NSW 2309) Phone: (02) 1300 886 235 Fax: (02) 4925 3517

#### NOTIFICATION OF CLOSING OF A ROAD

IN pursuance of the provisions of the Roads Act 1993, the road hereunder described is closed and the lands comprised therein cease to be public road and the rights of passage and access that previously existed in relation to the road is extinguished. Upon closing, title to the land, comprising the former public road, vests in the body specified in the Schedule hereunder.

> ANDREW STONER, M.P., Minister for Regional Infrastructure and Services

> > Description

Parish – Kincumber; County – Northumberland; Land District – Gosford; L.G.A. – Gosford

Road Closed: Lot 1, DP 1189072.

File No.: 13/00684.

Schedule

On closing, the land within Lot 1, DP 1189072 remains vested in the State of New South Wales as Crown land.

#### Description

Parish – Carrawabbity; County – Ashburnham; Land District – Forbes; L.G.A. – Forbes

Road Closed: Lot 1, DP 1189549.

File No.: CL/00725.

Schedule

On closing, the land within Lot 1, DP 1189549 remains vested in the State of New South Wales as Crown land.

Description

Parish – Lewis; County – Wellington; Land District – Orange; L.G.A. – Cabonne

Road Closed: Lots 2-4, DP 1187928 (subject to easement created by Deposited Plan DP 1187928).

File No.: 08/3374.

#### Schedule

On closing, the land within Lots 2-4, DP 1187928 remains vested in the State of New South Wales as Crown land.

#### Description

Parishes – Coreen West and Wangamong; County – Denison; Land District – Corowa; L.G.A. – Corowa

Road Closed: Lots 1-2 and 4, DP 1189562.

File No.: 13/03523.

#### Schedule

On closing, the land within Lot 1, DP 1189562 remains vested in the State of New South Wales as Crown land.

On closing, the land within Lots 2 and 4, DP 1189562 becomes vested in the State of New South Wales as Crown Land.

Council's Reference: W382235.

Description

Parish – Cameron; County – Flinders; Land District – Nyngan; L.G.A. – Bogan

Road Closed: Lot 1, DP 1189451.

File No.: 09/11641:JT.

#### Schedule

On closing, the land within Lot 1, DP 1189451 remains vested in the State of New South Wales as Crown land.

#### Description

Parish – Bundaburrah; County – Forbes; Land District – Forbes; L.G.A. – Forbes

Road Closed: Lot 4, DP 1188064 (subject to right of carriageway created by Deposited Plan 1188064).

File No.: 10/03790:AD.

#### Schedule

On closing, the land within Lot 4, DP 1188064 remains vested in the State of New South Wales as Crown land.

#### Description

Parish – Gillenbine; County – Cunningham; Land District – Parkes; L.G.A. – Lachlan

Road Closed: Lot 1, DP 1188860.

File No.: CL/00418.

#### Schedule

On closing, the land within Lot 1, DP 1188860 remains vested in the State of New South Wales as Crown land.

#### Description

Parish – Wolongong; County – Cunningham; Land District – Condobolin; L.G.A. – Lachlan

Road Closed: Lot 1, DP 1188550.

File No.: 08/0252.

#### Schedule

On closing, the land within Lot 1, DP 1188550 remains vested in the State of New South Wales as Crown land.

#### Description

Parish – Gulgong; County – Phillip; Land District – Mudgee; L.G.A. – Mid-Western Regional

Road Closed: Lot 2, DP 1189235.

File No.: 11/03405.

#### Schedule

On closing, the land within Lot 2, DP1189235 becomes vested in the State of New South Wales as Crown land.

Council's Reference: W404531.

#### Description

Parishes – Wharfdale and Bulbodny; County – Flinders; Land District – Nyngan; L.G.A. – Bogan Road Closed: Lot 1, DP 1188499.

File No.: CL/00769.

CL/00/07.

#### Schedule

On closing, the land within Lot 1, DP 1188499 remains vested in the State of New South Wales as Crown land.

Description

Parish – Torrens; County – Bathurst; Land District – Bathurst; L.G.A. – Blayney Road Closed: Lot 1, DP 1188782.

File No.: CL/00808.

#### Schedule

On closing, the land within Lot 1, DP 1188782 remains vested in the State of New South Wales as Crown land.

#### Description

Parish – Stubbo; County – Bligh; Land District – Mudgee; L.G.A. – Mid-Western Regional Road Closed: Lot 1, DP 1188740. File No.: 12/07504.

#### Schedule

On closing, the land within Lot 1, DP 1188740 remains vested in the State of New South Wales as Crown land.

#### Description

Parish – Neville; County – Bathurst; Land District – Blayney; L.G.A. – Blayney Road Closed: Lots 1-4, DP 1188379.

File No.: 13/00380.

#### Schedule

On closing, the land within Lots 1-4, DP 1188379 remains vested in the State of New South Wales as Crown land.

#### Description

Parish – Lowther; County – Westmoreland; Land District – Lithgow; L.G.A. – Lithgow Road Closed: Lot 1, DP 1180547.

File No.: CL/00139.

#### Schedule

On closing, the land within Lot 1, DP 1180547 remains vested in the State of New South Wales as Crown land.

#### Description

Parish – Milda; County – Ewenmar; Land District – Coonamble; L.G.A. – Gilgandra Road Closed: Lot 1, DP 1174483. File No.: 11/04026.

#### Schedule

On closing, the land within Lot 1, DP 1174483 remains vested in the State of New South Wales as Crown land.

#### Description

Parish – Billimari; County – Bathurst; Land District – Cowra; L.G.A. – Cowra

Road Closed: Lot 1, DP 1187661.

File No.: 08/0131.

Schedule

On closing, the land within Lot 1, DP 1187661 remains vested in the State of New South Wales as Crown land.

#### Description

Parish – Gulgong; County – Phillip; Land District – Mudgee; L.G.A. – Mid-Western Regional

Road Closed: Lot 1, DP 1189235.

File No.: 11/03403.

#### Schedule

On closing, the land within Lot, 1, DP 1189235 becomes vested in the State of New South Wales as Crown land.

Council's Reference: W404531.

#### Description

Parish – Curtis; County – Oxley; Land District – Warren; L.G.A. – Warren

Road Closed: Lot 1, DP 1188847 (subject to easement created by Deposited Plan 1188847).

File No.: 12/01986.

#### Schedule

On closing, the land within Lot 1, DP 1188847 remains vested in the State of New South Wales as Crown land.

#### Description

Parish – Arajoel; County – Mitchell; Land District – Wagga Wagga; L.G.A. – Wagga Wagga

Road Closed: Lots 2-3, DP 1188241.

File No.: 13/00410.

#### Schedule

On closing, the land within Lot 2 and part Lot 3, DP 1188241 remains vested in the State of New South Wales as Crown land.

On closing, the land within part Lot 3, DP 1188241 becomes vested in the State of New South Wales as Crown Land.

Council's No.: DW:SJ:R40-010.

#### Description

Parish – Arajoel; County – Mitchell; Land District – Wagga Wagga; L.G.A. – Wagga Wagga

Road Closed: Lot 1, DP 1188241.

File No.: 12/07288.

#### 4593

#### Schedule

On closing, the land within Lot 1, DP 1188241 remains vested in the State of New South Wales as Crown land.

#### Description

Parish – Mitta Mitta; County – Clarendon; Land District – Gundagai; L.G.A. – Junee and Gundagai

Road Closed: Lots 1-2, DP 1182371

File No.: WA05 H 377:JT.

#### Schedule

On closing, the land within Lot 2 and Part Lot 1, DP 1182371 remains vested in the State of New South Wales as Crown land.

On closing, the land within Part Lot 1, DP 1182371 becomes vested in the State of New South Wales as Crown land.

Council's Reference: CL500935.

## NOWRA OFFICE 5 O'Keefe Avenue (PO Box 309), Nowra NSW 2541 Phone: (02) 4428 9100 Fax: (02) 4421 2172

### NOTIFICATION OF CLOSING OF A ROAD

IN pursuance of the provisions of the Roads Act 1993, the road hereunder described is closed and the lands comprised therein cease to be public road and the rights of passage and access that previously existed in relation to the road is extinguished. Upon closing, title to the land, comprising the former public road, vests in the body specified in the Schedule hereunder.

> ANDREW STONER, M.P., Minister for Regional Infrastructure and Services

> > Description

Parish – Krawarree; County – Murray; Land District – Braidwood; L.G.A. – Palerang

Road Closed: Lot 2, DP 1188973.

File No.: 13/04252.

#### Schedule

On closing, the land within Lot 2, DP 1188973 remains vested in the State of New South Wales as Crown land.

#### NOTICE OF PURPOSE OTHER THAN THE DECLARED PURPOSE PURSUANT TO SECTION 34A(2) OF THE CROWN LANDS ACT 1989

PURSUANT to section 34A(2)(b) of the Crown Lands Act 1989, the Crown reserve with the declared public purpose specified in Column 2 of the Schedules, is to be used or occupied for a purpose other than the declared purpose specified in Column 1 of the Schedules.

ANDREW STONER, M.P., Minister for Regional Infrastructure and Services

## SCHEDULE 1

Column 1 Grazing (Relevant Interest – S34A Licence – RI 510274). *Column 2* Reserve No.: 752154. Public Purpose: Future public requirements. Notified: 29 June 2007. File No.: 13/00615.

#### **SCHEDULE 2**

Column 2

Column 1

Grazing (Relevant Interest – Section 34A Licence – RI 519702). Reserve No.: 750203. Public Purpose: Future public requirements. Notified: 29 June 2007. File No.: 13/12423.

## ORANGE OFFICE 92 Kite Street (PO Box 2146), Orange NSW 2800 Phone: (02) 6391 4300 Fax: (02) 6362 3896

#### NOTICE OF PURPOSE OTHER THAN THE DECLARED PURPOSE PURSUANT TO SECTION 34A(2) OF THE CROWN LANDS ACT 1989

PURSUANT to section 34A(2)(b) of the Crown Lands Act 1989, the Crown reserve with the declared public purpose specified in Column 2 of the Schedules, is to be used or occupied for a purpose other than the declared purpose specified in Column 1 of the Schedules.

ANDREW STONER, M.P., Minister for Regional Infrastructure and Services

#### SCHEDULE 1

#### Column 1

and Reserve N

Environmental Protection and Sustainable Grazing (Relevant Interest – Section 34A Licence – RI 519707). Reserve No.: 94682. Public Purpose: Future public requirements. Notified: 1 May 1981. File No.: 13/12446.

#### SCHEDULE 2

Column 1

Land Buffer Zone (Relevant Interest – S34A Licence – RI 516999). Column 2 Reserve No.: 755769. Public Purpose: Future public requirements. Notified: 29 June 2007. File No.: 13/11277.

#### ESTABLISHMENT OF RESERVE TRUST

PURSUANT to section 92(1) of the Crown Lands Act 1989, the reserve trust specified in Column 1 of the Schedule hereunder, is established under the name stated in that Column and is appointed as trustee of the reserve specified opposite thereto in Column 2 of the Schedule.

> ANDREW STONER, M.P., Minister for Regional Infrastructure and Services

> > Column 2

#### SCHEDULE

#### Column 1

Dark Corner Public Recreation Reserve Trust. Reserve No.: 42393. Public Purpose: Public recreation. Notified: 22 January 1908. File No.: OE82 R 21. APPOINTMENT OF TRUST BOARD MEMBERS

PURSUANT to section 93 of the Crown Lands Act 1989, the persons whose names are specified in Column 1 of the Schedule hereunder, are appointed for the terms of office specified, as members of the trust board for the reserve trust specified opposite thereto in Column 2, which has been established and appointed as trustee of the reserve referred to opposite thereto in Column 3 of the Schedule.

## ANDREW STONER, M.P.,

Minister for Regional Infrastructure and Services

#### SCHEDULE

Column 1	Column 2	Column 3		
Graham	Edith Recreation	Reserve No.: 44182.		
FISHER-SMITH	Reserve Trust.	Public Purpose: Public		
(re-appointment). recreation.				
Heather Lesley		Notified: 28 July 1909.		
JAMIESON File No.: OE81 R 1.				
(re-appointment).				
Glenn Andrew SHE	ERLOCK			
(re-appointment).				
Georgina STUART				
(new member).				
Raymond Charles FITZPATRICK				
(re-appointment).				

#### Term of Office

For a term commencing 28 November 2013 and expiring 27 November 2018.

**OFFICIAL NOTICES** 

## SYDNEY METROPOLITAN OFFICE Level 12, Macquarie Tower, 10 Valentine Avenue, Parramatta 2150 (PO Box 3935, Parramatta NSW 2124) Phone: (02) 8836 5300 Fax: (02) 8836 5365

#### REVOCATION OF APPOINTMENT OF RESERVE TRUST

PURSUANT to section 92 (3) (c) of the Crown Lands Act 1989, the appointment of the reserve trust specified in Column 1 of the Schedule hereunder, as trustee of the reserve(s), or part(s) of the reserve(s), specified opposite thereto in Column 2 of the Schedule, is revoked.

> ANDREW STONER, M.P., Minister for Regional Infrastructure and Services

#### **SCHEDULE**

Column 1

Catholic Metropolitan

Cemeteries Trust.

Column 2 Dedication No.: 500802. Public Purpose: General cemetery. Notified: 29 April 1884. File No.: 12/04099.

#### APPOINTMENT OF RESERVE TRUST AS TRUSTEE OF A RESERVE

PURSUANT to section 92 (1) of the Crown Lands Act 1989, the reserve trust specified in Column 1 of the Schedule hereunder, is appointed as trustee of the reserve specified opposite thereto in Column 2 of the Schedule.

ANDREW STONER, M.P., Minister for Regional Infrastructure and Services

#### SCHEDULE

*Column 1* Northern Metropolitan Cemeteries Trust. *Column 2* Dedication No.: 500802. Public Purpose: General cemetery. Notified: 29 April 1884. File No.: 12/04099.

## REVOCATION OF RESERVATION OF CROWN LAND

PURSUANT to section 90 (1) of the Crown Lands Act 1989, the reservation of Crown land specified in Column 1 of the Schedule hereunder, is revoked to the extent specified opposite thereto in Column 2 of the Schedule.

ANDREW STONER, M.P., Minister for Regional Infrastructure and Services

#### SCHEDULE

Column 1

*Column 2* Lot 47, DP 263492.

Land District: Metropolitan. Council: Sutherland. Parish: Holsworthy. County: Cumberland. Location: Illawong. Reserve: 752034. Purpose: For future public requirements. Column 1

Column 2

Notified: 29 June 2007, Folio 4182. File No.: MN02 H 301.

#### DEDICATION OF CROWN LAND AS PUBLIC ROAD

IN pursuance of the provisions of section 12, Roads Act 1993, the Crown land specified in Schedule 1 is dedicated as public road, not being a Crown public road, under the control of the Roads Authority specified in Schedule 2 hereunder, as from the date of publication of this notice.

ANDREW STONER, M.P., Minister for Regional Infrastructure and Services

#### **SCHEDULE 1**

Land District: Metropolitan.

Local Government Area: Sutherland.

Parish: Holsworthy.

County: Cumberland.

Lot 47, DP 263492.

#### **SCHEDULE 2**

Roads Authority: Sutherland Shire Council.

File No.: MN02 H 301.

Council's Reference: CP/02/130062.

### **RESERVATION OF CROWN LAND**

PURSUANT to section 87 of the Crown Lands Act 1989, the Crown land specified in Column 1 of the Schedules hereunder, is reserved as specified opposite thereto in Column 2 of the Schedules.

ANDREW STONER, M.P., Minister for Regional Infrastructure and Services

#### SCHEDULE 1

Column 1Column 2Land District: Metropolitan.Reserve No.: 1037468.Local Government Area:<br/>Pittwater Council.Public Purpose: Access.Locality: McCarrs Creek.Public Purpose: Access.Lot 7318, DP No. 1187837#,<br/>Parish Broken Bay,<br/>County Cumberland.Area: About 834 square metres.File No.: MN79 R 57.File No.: MN79 R 57.

Disclaimer: Please note that the above Lot numbers marked # are for Departmental use only.

#### SCHEDULE 2

Column 1

Column 2 Reserve No.: 1037828. Public Purpose: Public recreation.

Local Government Area: Pittwater Council. Locality: Whale Beach. Lot 7350, DP No. 1187838# and Lot 7344, DP No. 1166027, Parish Narrabeen, County Cumberland. Area: About 19.47 hectares. File No.: 13/14397.

Land District: Metropolitan.

Note: This reservation revokes that part of Reserve 752046 being the whole of Lot 7344, DP 116027.

Disclaimer: Please note that the above Lot numbers marked # are for Departmental use only.

#### APPOINTMENT OF RESERVE TRUST AS TRUSTEE OF A RESERVE

PURSUANT to section 92(1) of the Crown Lands Act 1989, the reserve trust specified in Column 1 of the Schedule hereunder, is appointed as trustee of the reserve specified opposite thereto in Column 2 of the Schedule.

> ANDREW STONER, M.P., Minister for Regional Infrastructure and Services

> > Column 2

#### SCHEDULE

Column 1

McCarrs Creek Public Recreation (R91656) Reserve Trust. Reserve No.: 1037468. Public Purpose: Access. Notified: This day. File No.: MN79 R 57.

#### ESTABLISHMENT OF RESERVE TRUST

PURSUANT to section 92(1) of the Crown Lands Act 1989, the reserve trust specified in Column 1 of the Schedule hereunder, is established under the name stated in that Column and is appointed as trustee of the reserve specified opposite thereto in Column 2 of the Schedule.

> ANDREW STONER, M.P., Minister for Regional Infrastructure and Services

> > Column 2

#### SCHEDULE

#### Column 1

Whale Beach Rock Baths (R1037828) Reserve Trust.

Reserve No.: 1037828. Public Purpose: Public recreation. Notified: This day. File No.: 13/14397.

#### APPOINTMENT OF CORPORATION TO MANAGE RESERVE TRUST

Pursuant to section 95 of the Crown Lands Act 1989, the corporation specified in Column 1 of the Schedule hereunder, is appointed to manage the affairs of the reserve trust specified opposite thereto in Column 2, which is trustee of the reserve referred to in Column 3 of the Schedule.

#### SCHEDULE

Column 1 Column 2 Pittwater Council. Whale Beach Rock Baths (R1037828) Reserve Trust. *Column 3* Reserve No.: 1037828. Public Purpose: Public recreation. Notified: This day. File No.: 13/14397.

For a term commencing the date of this notice

## WAGGA WAGGA OFFICE Corner Johnston and Tarcutta Streets (PO Box 60), Wagga Wagga NSW 2650 Phone: (02) 6937 2700 Fax: (02) 6921 1851

#### ERRATUM

THE notification appearing in the *New South Wales Government Gazette* of the 16 November 2012, Folio 4693, under the heading Revocation of Appointment of Reserve Trust.

The Reserve number should have read "Reserve No. 1011568".

## REVOCATION OF RESERVATION OF CROWN LAND

PURSUANT to section 90 of the Crown Lands Act 1989, the reservation of Crown land specified in Column 1 of the Schedule hereunder, is revoked to the extent specified opposite thereto in Column 2 of the Schedule.

> ANDREW STONER, M.P., Minister for Regional Infrastructure and Services

#### SCHEDULE

Column 1 Land District: Gundagai. Local Government Area: Gundagai. Locality: Darbalara. Reserve No.: 751000. Public Purpose: Future public requirements. Notified: 29 June 2007. File No.: 12/03672. Column 2 Lot 271, DP 751000, Parish Wagara, County Buccleuch.

#### ROADS ACT 1993

Order

#### Transfer of Crown Road to a Council

IN pursuance of the provisions of section 151, Roads Act 1993, the Crown public roads specified in Schedule 1 are transferred to the Roads Authority specified in Schedule 2 hereunder, as from the date of publication of this notice and as from that date, the roads specified in Schedule 1 cease to be Crown public road.

ANDREW STONER, M.P., Minister for Regional Infrastructure and Services

#### SCHEDULE 1

Parishes – Holbrook and Woomargama; County – Goulburn; Land District – Albury; Shire – Greater Hume Shire Council

Crown public roads being 20.115 metres wide and shown as Lot 34, DP 1156130; Lots 23, 25 and 29, DP 1157532; Lots 41, 48 and 51, DP 1158310; Lots 63, 64 and 65, DP 1181674 and Lot 34, DP 1180780 at Woomargama.

#### **SCHEDULE 2**

Roads Authority: Greater Hume Shire Council.

File No.: 13/14482.

Reference: W523814.

#### SCHEDULE 1

Parish – Minjary; County – Wynyard; Land District – Tumut; Shire – Tumut Shire Council

Crown public road being 30.175 metres wide and known at Junction Street in the village of Minjary and located west of sections 13 and 15, DP 758677.

#### **SCHEDULE 2**

Roads Authority: Tumut Hume Shire Council.

File No.: 13/14546.

Reference: W523112.

#### NOTICE OF PURPOSE OTHER THAN THE DECLARED PURPOSE PURSUANT TO SECTION 34A(2) OF THE CROWN LANDS ACT 1989

PURSUANT to section 34A(2)(b) of the Crown Lands Act 1989, the Crown reserve with the declared public purpose specified in Column 2 of the Schedules, is to be used or occupied for a purpose other than the declared purpose specified in Column 1 of the Schedules.

ANDREW STONER, M.P., Minister for Regional Infrastructure and Services

#### SCHEDULE 1

Column 1

Column 1

Environmental Protection and Sustainable Grazing (Relevant Interest – Licence 519254). Column 2

Column 2

Reserve No.: 757235.

Public Purpose: Future

Notified: 29 June 2007.

File No.: 13/12191.

Reserve No.: 93814.

File No.: 13/10051.

Public Purpose: Future

public requirements.

public requirements.

Reserve No.: 2370. Public Purpose: Public purposes. Notified: 23 February 1880. File No.: 13/12191.

#### **SCHEDULE 2**

Environmental Protection and Sustainable Grazing (Relevant Interest – Licence 519254).

#### SCHEDULE 3

#### Column 1

Column 1

Environmental Protection and Sustainable Grazing (Relevant Interest – S34A Licence – RI 514902).

Notified: 17 October 1980.

Column 2

SCHEDULE 4

#### Column 2

Environmental Protection and Sustainable Grazing (Relevant Interest – Section 34A Licence – RI 520167). Reserve No.: 755896. Public Purpose: Future public requirements. Notified: 29 June 2007. File No.: 13/12614.

#### **SCHEDULE 5**

#### Column 1

Agriculture (Relevant Interest – Licence 516526). Environmental Protection and Sustainable Grazing (Relevant Interest – Licence 516526). Column 2

Reserve No.: 750861. Public Purpose: Future public requirements. Notified: 29 June 2007. File No.: 13/10929.

#### **APPOINTMENT OF TRUST BOARD MEMBERS**

PURSUANT to section 93 of the Crown Lands Act 1989, the persons whose names are specified in Column 1 of the Schedules hereunder, are appointed for the terms of office specified, as members of the trust board for the reserve trust specified opposite thereto in Column 2, which has been established and appointed as trustee of the reserve referred to opposite thereto in Column 3 of the Schedules.

> ANDREW STONER, M.P., Minister for Regional Infrastructure and Services

#### **SCHEDULE 1**

Column 1	Column 2
Mark Wesley	Balldale
LAVIS	Recreation
(re-appointment).	Reserve Trust.
Peter James	
WILSON	
(re-appointment).	
Andrew MITCHEL	L
(re-appointment).	
Antonia Louise JOS	SS
(re-appointment).	

*Column 3* Dedication No.: 620011. Public Purpose: Public recreation. Notified: 21 September 1917. File No.: WA80 R 158-02.

#### **SCHEDULE 2**

Column 1Column 2Vickie AnneCarabostWILLIAMSRecreation(re-appointment).Reserve Trust.Leslie JohnWILLIAMS(re-appointment).Robert Alfred GALE(re-appointment).(re-appointment).

*Column 3* Reserve No.: 47919. Public Purpose: Public recreation.

Notified: 3 July 1912. File No.: WA80 R 18.

#### Term of Office

For a term commencing 1 December 2013 and expiring 30 November 2018.

#### **SCHEDULE 3**

Column 1 Column 2 Column 3 Annette Ethel Oberne BURBIDGE Recreation (re-appointment). Reserve Trust. Marilyn Joy STARR (new member). Robert Stanley ELLIS (re-appointment). Julie Margaret ADAMS (new member). Ainsley Jennifer WOLTER (new member).

Reserve No.: 87200. Public Purpose: Public recreation. Notified: 30 May 1969. File No.: WA81 R 9.

#### Term of Office

For a term commencing 1 December 2013 and expiring 30 November 2018.

#### Term of Office

For a term commencing the date of this notice and expiring 24 October 2018.

## WESTERN REGION OFFICE 45 Wingewarra Street (PO Box 1840), Dubbo NSW 2830 Phone: (02) 6883 5400 Fax: (02) 6884 2067

#### ALTERATION OF PURPOSE/CONDITIONS OF A WESTERN LANDS LEASE

IT is hereby notified that in pursuance of the provisions of section 18J, Western Lands Act 1901, the purpose and conditions of the undermentioned Western Lands Lease have been altered as shown.

> ANDREW STONER, M.P., Minister for Regional Infrastructure and Services

Administrative District – Walgett; Shire – Walgett; Parishes of Bon Bon and Mooroo; County of Finch

The purpose of Western Land Leases 5355 and 10942, being the land contained within Folio Identifiers 3077/765302 and 4435/767420 respectively have been altered from "Grazing" to "Grazing and Cultivation (Dryland)" effective from 1 October 2013.

The purpose of Western Lands Lease 3713 being the land contained within Folio Identifier 1685/767412 has been altered from "Pastoral" to "Grazing and Cultivation (Dryland)" effective from 1 October 2013.

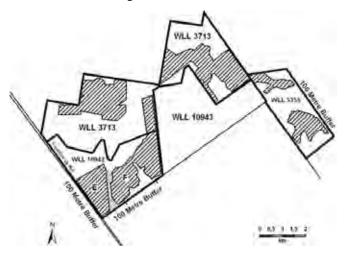
As a consequence of the alteration of purpose and conditions rent will be assessed annually in line with the Western Lands Act 1901 and Regulations.

The conditions of Western Land Leases 3713, 5355 and 10942 have been altered effectively from 1 October 2013 by the inclusion of the following Special Conditions.

#### SPECIAL CONDITIONS ATTACHED TO WESTERN LANDS LEASES Nos 3713, 5355 and 10942

- (1) The lessee shall only cultivate an area of 1,521 hectares as indicated by the yellow edged area on the diagram hereunder.
  - (a) Cultivation is permitted over the whole area covered by this Consent unless the Commissioner has required that specific areas remain uncultivated.
  - (b) The lessee must ensure that sandhills and other soils with a surface texture of loamy sand or coarser are left uncultivated unless specifically approved by the Commissioner.
  - (c) The lessees shall ensure land within 60 metres of any texture contrast or duplex soil area remains uncultivated except in accordance with a plan approved by the Commissioner. Texture contrast (or duplex) soils are soil types which have a sandy to loamy topsoil abruptly overlying a clay subsoil and are prone to scalding (producing clay pans and hummocks).
  - (d) The lessee shall ensure areas with a slope greater than 2% remain uncultivated until any soil conservation measures documented in a plan approved by the Commissioner have been implemented at the lessees' expense.
  - (e) The lessee shall ensure incised drainage lines, other than man-made structures, which carry water after storms are left uncultivated in the channels and for a distance of at least 20 metres on either side of the banks of the channels except when the Commissioner specifies otherwise.

- (f) The lessee shall ensure that cultivation and associated activities do not interfere with any road formation within the allowable area.
- (g) The lessee shall undertake any appropriate measures, at his/her own expense, ordered by the Commissioner to rehabilitate any degraded cultivated areas.
- (h) The lessee shall establish windbreaks at his/her own expense as may be ordered by the Commissioner to provide adequate protection of the soil.
- (i) The lessee shall ensure that cultivation and cropping do not alter the natural flood regime. Crops are not to be protected by levees.
- (j) The lessee shall undertake any fuel management and/ or provision of fire trail access in accordance with fire mitigation measures.
- (k) There shall be no cultivation within 100 metres of the Southern property boundary fence-line of Western Lands Lease 10942 as indicated on the diagram
- There shall be no cultivation within 100 metres of Cumborah Road on the South Western boundary of Western Lands Lease 10942 as indicated on the diagram.
- (m) There shall be no cultivation within 100 metres of the Eastern property boundary fence-line of Western Lands Lease 5355 as indicated on the diagram.
- (n) There shall be no cultivation at any time between Area E and Area F as indicated on the diagram with cross hatching.



#### NOTICE OF PURPOSE OTHER THAN THE DECLARED PURPOSE PURSUANT TO SECTION 34A(2) OF THE CROWN LANDS ACT 1989

PURSUANT to section 34A(2)(b) of the Crown Lands Act 1989, the Crown reserve with the declared public purpose specified in Column 2 of the Schedule, is to be used or occupied for a purpose other than the declared purpose specified in Column 1 of the Schedule.

ANDREW STONER, M.P., Minister for Regional Infrastructure and Services

#### SCHEDULE

Commin 1	Colur	nn	1
----------	-------	----	---

Dugout (Relevant Interest – Section 34A Licence – RI 516843). Column 2 Reserve No.: 1013834. Public Purpose: Future public requirements. Notified: 29 June 2007. File No.: 13/11241.

### WATER

#### WATER ACT 1912

AN application for a licence, under section 10 of Part 2 of the Water Act 1912, has been received as follows:

Andrew James MUNRO for a dam on Nowlands Creek on Lots 5 and 29, DP 751483, Parish Ward, County Clarke, for conservation of water for stock purposes (Reference: 30SL067248).

Any inquiries should be directed to (02) 6641 6500.

Written objections, from any local occupier or statutory authority, specifying grounds and how their interests are affected, must be lodged with the NSW Office of Water, Locked Bag 10, Grafton NSW 2460, within 28 days of this publication.

> PETER HACKETT, Water Regulation Officer

#### WATER ACT 1912

APPLICATIONS for approval under Part 8 of the Water Act 1912, being within a proclaimed (declared) local area under section 5(4) of the said Act have been received as follows:

#### Macquarie River Valley

Peter John THOMAS and Marion Isobel THOMAS for existing levees and water storage on the Macquarie River Floodplain on Lot 2, DP 213583 and Lots 1, 2, 3, 4 and 5, DP 787897, all within the Parish of Mumblebone, County of Gregory, for prevention of inundation of land by floodwaters and water storage. (New Approval: 80CW809674).

IAI AUSTRALIA FIND II PTY LTD for 2 x levee on the Macquarie River Floodplain on Lots 81 to 83 and 85, DP 753476; Lot 84, DP 755275; Lot 2, DP 799229, in the Parish of Geerigan and Lot 112, DP 753476, in the Parish of Mumblebone and crown roads adjacent to listed lots, all within the County of Gregory, for the prevention of inundation of land by floodwaters; and above ground channels on Lots 84 and 85, DP 755275; Lot 87, DP 753476; Lots 2 and 3, DP 799229 and Lot 83, DP 753476, in the Parish of Geerigan and Lots 86, 88 and 95, DP 753476 and Lot 2, DP 860583, in the Parish of Mumblebone and crown roads adjacent to listed lots, all within the county of Gregory, for the purpose of conveyance of water. (New Approval: 80CW809668).

Any inquiries should be directed to (02) 6841 7414.

Written objections, from any local occupier or statutory authority, specifying grounds and how their interests are affected, must be lodged with the NSW Office of Water, PO Box 717, Dubbo NSW 2830, within 28 days of this publication.

> RICHARD WHEATLEY, Senior Water Regulation Officer

## **Other Notices**

#### ASSOCIATIONS INCORPORATION ACT 2009

Reinstatement of Cancelled Association Pursuant to Section 84

TAKE notice that the incorporation of GOSFORD CITY MODEL RAILROAD INCORPORATED (Y2129044) cancelled on 20 February 2009 is reinstated pursuant to section 84 of the Associations Incorporation Act 2009.

Dated this 23rd day October of 2013.

CHRISTINE GOWLAND, Delegate of the Commissioner, NSW Fair Trading

#### ASSOCIATIONS INCORPORATION ACT 2009

Cancellation of Incorporation Pursuant to Section 72

TAKE notice that the incorporation of the following associations is cancelled by this notice pursuant to section 72 of the Associations Incorporation Act 2009.

Cancellation is effective as at the date of gazettal.

Cowra District Business Education Management Group Incorporated – Y2947345

Lewisham Old Boys' Rugby League Football Club Incorporated – Inc9890779

Dubbo Physique Association Incorporated - Inc9893271

Prager Bushland Conservation Group Incorporated – Inc9894468

Michael Murnane Appeal Incorporated - Inc9882371

Blue Dragon Children's Foundation Incorporated – Inc9881392

Wagga Wagga Primary Schools Cricket Association Incorporated – Y1624824

The Blacktown and District Bicentennial Museum Association Inc – Y0609627

Bombala Literary Arts Centre Incorporated – Inc9874678

Barham Festival Committee Incorporated – Inc9889299

Dated this 23rd day of October 2013.

ROBYNE LUNNEY, Delegate of the Commissioner, NSW Fair Trading

#### **MENTAL HEALTH ACT 2007**

Section 109

#### Declaration of Mental Health Facility

I, DR MARY FOLEY, Director General of the NSW Ministry of Health, pursuant to section 109 of the Mental Health Act 2007, DO HEREBY

- (a) DECLARE the following premises of Wagga Wagga Base Hospital to be a declared mental health facility for the purposes of the Mental Health Act 2007:
  - Mental Health Acute Inpatient Unit, located on Level 1 of the Mental Health Building, Wagga Wagga Base Hospital, corner Edwards Street and Docker Street, Wagga Wagga NSW 2650

- Mental Health High Dependency Unit, located on Level 1 of the Mental Health Building, Wagga Wagga Base Hospital, corner Edwards Street and Docker Street, Wagga Wagga NSW 2650
- Mental Health Sub-Acute Inpatient Unit, located on Level 2 of the Mental Health Building, Wagga Wagga Base Hospital, corner Edwards Street and Docker Street, Wagga Wagga NSW 2650
- (b) DECLARE this facility to be designated as a "mental health assessment and inpatient treatment" facility.

Signed this 17th day of October 2013.

Dr MARY FOLEY, Director General

#### **MENTAL HEALTH ACT 2007**

Section 109

#### Declaration of Mental Health Facility

I, DR MARY FOLEY, Director General of the NSW Ministry of Health, pursuant to section 109 of the Mental Health Act 2007, and section 43 of the Interpretation Act 1987, DO HEREBY

- (a) REVOKE the Order published in the NSW Government Gazette of 14 August 1987 declaring Gissing House of Wagga Wagga Base Hospital to be a place for the admission and temporary treatment of mentally ill persons for the purposes of the Mental Health Act 1958 (which was taken to be a hospital in accordance with clause 4 (1) of Schedule 7 of the Mental Health Act 1990, which in turn was taken to be a declared mental health facility in accordance with clause 5 (1) of Schedule 6 of the Mental Health Act 2007); and
- (b) DECLARE the following premises of Wagga Wagga Base Hospital to be a declared mental health facility for the purposes of the Mental Health Act 2007:
  - Gissing House, located on Lewis Drive, Wagga Wagga Base Hospital, corner Edwards Street and Docker Street, Wagga Wagga NSW 2650
- (c) DECLARE this facility to be designated as a "mental health assessment and inpatient treatment" facility.

Signed this 17th day of October 2013.

Dr MARY FOLEY, Director General

#### NATIONAL PARKS AND WILDLIFE ACT 1974

#### Worimi Conservation Lands Draft Plan of Management

A draft plan of management for the Worimi Conservation Lands (incorporating Worimi National Park, Worimi Regional Park and Worimi State Conservation Area) has been prepared by the WCL Board of Management and is on exhibition until 17 February 2014.

Copies of the plan may be viewed at the Worimi Local Aboriginal Land Council (2163 Nelson Bay Road, Williamtown), Karuah Local Aboriginal Land Council (16

25 October 2013

Mustons Road, Karuah), Port Stephens Council (116 Adelaide Street, Raymond Terrace), Port Stephens Visitor Information Centre (60 Victoria Parade, Nelson Bay), Newcastle City Council (282 King Street, Newcastle), Maitland City Council (285-287 High Street, Maitland), at the National Parks and Wildlife Service's Lower North Coast Regional Office (12B Teramby Road, Nelson Bay) and at local libraries in the Port Stephens, Newcastle and Maitland areas. The draft plan and supporting information can also be viewed and downloaded at www.worimiconservationlands.com.

Written submissions on the plan must be received by Monday, 17 February 2014, either via the website, by mail to The Planner, WCL, Locked Bag 99, Nelson Bay NSW 2315 or by email to draftplan@worimiconservationlands.com.

All submissions received are a matter of public record and are available for public inspection upon request. Your comments on this plan may contain information that is defined as "personal information" under the NSW Privacy and Personal Information Protection Act 1998. The submission of personal information with your comments is voluntary.

#### NATIONAL PARKS AND WILDLIFE ACT 1974

Bugong National Park and Tapitallee Nature Reserve Draft Plan of Management

> Bomaderry Creek Regional Park Draft Plan of Management

THE above draft plans of management have been prepared and are now on exhibition until Monday, 3 February 2014.

Copies of the plans may be viewed at the NPWS South Coast Region Office, 55 Graham Street, Nowra (phone: 4423 2170); the NPWS Nowra Area Office, Flatrock Road, West Nowra; Fitzroy Falls Visitor Centre; Minnamurra Rainforest Centre and Nowra Library, 10 Berry Street, Nowra. The plans can also be viewed and downloaded from the web www.environment.nsw.gov.au (use 'quicklinks' to 'park management plans').

Written submissions on the plans must be received by 3 February 2014 and can be sent: by mail to The Planning Officer, NPWS, PO Box 707, Nowra NSW 2541; or lodged via the website.

All submissions received by NPWS are a matter of public record and are available for inspection upon request. Your comments on these plans may contain information that is defined as "personal information" under the NSW Privacy and Personal Information Protection Act 1998. The submission of personal information with your comments is voluntary.

#### NATIONAL PARKS AND WILDLIFE ACT 1974

Jenolan Karst Conservation Reserve Draft Plan of Management

A draft plan of management for Jenolan Karst Conservation Reserve has been prepared and is on exhibition until Thursday, 23 January 2014.

Copies of the plan may be viewed at the NPWS Kanangra Area Office, 30 Ross Street, Oberon NSW 2787; or the NPWS Blue Mountains Regional Office, Level 1, 39 Whitton Street, North Katoomba NSW 2780; Office of Environment and Heritage Head Office, Level 14, 59-61 Goulburn Street, Sydney (9995 5000); Oberon Visitor Centre, 48 Ross Street, Oberon NSW 2790; Caves House Jenolan Caves and the Jenolan Caves Tours Booking Office, 4655 Jenolan Caves Road, Jenolan Caves NSW 2790. The plan is also on the website: www.environment.nsw.gov.au (use 'quicklinks' to 'park management plans').

Written submissions on the plan must be received by The Planner, NPWS, PO Box 1020, Dubbo NSW 2830 through the website by Thursday, 23 January 2014.

All submissions received by NPWS are a matter of public record and are available for public inspection upon request. Your comments on this plan may contain information that is defined as "personal information" under the NSW Privacy and Personal Information Protection Act 1998. The submission of personal information with your comments is voluntary.

#### POISONS AND THERAPEUTIC GOODS ACT 1966

Order Under Clause 175 (1), Poisons and Therapeutic Goods Regulation 2008

#### Restoration of Drug Authority

IN accordance with the provisions of Clause 175 (1) of the Poisons and Therapeutic Goods Regulation 2008, a direction has been issued that the Order that took effect on and from 3 September 2004 prohibiting Mr Andrew BIRCHNELL (PHA0000990154) of 1/42 Queen Street, Warners Bay NSW 2282, from supplying or having possession of, or manufacturing drugs of addiction as authorised by clauses 101 (1) and 102 of the Poisons and Therapeutic Goods Regulation 2008, for the purpose of his profession as a registered pharmacist, shall cease to operate from 23 October 2013.

Dated: 16 October 2013.

Dr MARY FOLEY, Director-General, New South Wales Ministry of Health

#### POISONS AND THERAPEUTIC GOODS ACT 1966

Order under Clause 175 (1), Poisons and Therapeutic Goods Regulation 2008

#### Withdrawal of Drug Authority

IN accordance with the provisions of Clause 175 (1) of the Poisons and Therapeutic Goods Regulation 2008 an Order has been made on Ms Samantha TRAVERS (NMW0001328908) of 25A Cromwell Street, Croydon NSW 2132 prohibiting her, until further notice, as a nurse from having possession of and supplying drugs of addiction as authorised by Clauses 101 and 103 of the Regulation.

This Order is to take effect on and from 1 November 2013.

Dated at Sydney, 23 October 2013.

Dr MARY FOLEY, Director-General, Ministry of Health, New South Wales.

### **OFFICIAL NOTICES**

## SURVEYING AND SPATIAL INFORMATION ACT 2002

Restoration of Name to the Register of Surveyors

PURSUANT to the provisions of the Surveying and Spatial Information Act 2002, section 10A (3), the undermentioned Land Surveyors has been restored to the Register of Surveyors.

Name	Date of Original Registration	Removal Date	Restoration Date
BROWNE, Geoffrey Alymore	29 March 1968	1 September 2013	27 September 2013
HOFFMANN, Sandra Marie	7 April 2009	1 September 2011	27 September 2013
PENGELLY, Ian Frederick Thomas	12 September 1986	1 September 2013	27 September 2013

D. J. MOONEY, President M. C. SPITERI, Registrar

#### SURVEYING AND SPATIAL INFORMATION ACT 2002

Restoration of Name to the Register of Surveyors

PURSUANT to the provisions of the Surveying and Spatial Information Act 2002, section 10A (3), the undermentioned Mining Surveyors (Unrestricted) have been restored to the Register of Surveyors.

Name	Date of Original Registration	Removal Date	Restoration Date
MORPHEW,	25 July 2003	1 September	30 September
Robert Hilliard		2013	2013
PRICE,	31 October	1 September	10 October
Kevin	2003	2013	2013
SMITH,	10 February	1 September	27 September
Justin James	2004	2013	2013

D. J. MOONEY, President M. C. SPITERI, Registrar

#### THOROUGHBRED RACING ACT 1996 AUSTRALIAN JOCKEY AND SYDNEY TURF CLUBS MERGER ACT 2010

#### Statutory Reviews

THE Minister for Tourism, Major Events, Hospitality and Racing and the Minister for the Arts, is undertaking statutory reviews of the Thoroughbred Racing Act 1996 and Australian Jockey and Sydney Turf Club Act 2010. Due to the related nature of the legislation the reviews are being conducted in parallel. Copies of the Acts are available at www.legislation. nsw.gov.au. The reviews will determine whether the policy objectives of the Acts remain valid and whether the terms of the Acts remain appropriate for securing those objectives.

Written submissions to the reviews are invited from Monday, 18 November 2013. Any interested person and organisation may make a submission to the reviews. Explanatory Papers providing information about the reviews and the two Acts will be available from the NSW Office of Liquor, Gaming and Racing's website www.olgr.nsw.gov.au/ thoroughbredreviews from that date.

Submissions should be provided in Microsoft Word format and sent by email to thoroughbred.reviews@olgr.nsw.gov.au. Submissions can also be forwarded to:

> Thoroughbred Reviews, Policy and Strategy Branch, NSW Office of Liquor, Gaming and Racing, GPO Box 7060, Sydney NSW 2001

The closing date for submissions is 13 December 2013.

#### THREATENED SPECIES CONSERVATION ACT 1995

Order to Revoke and to Remove all Private Native Forestry Exclusions from Biodiversity Certification of the Native Vegetation Reform Package

I, Robyn Parker, Minister for the Environment:

- 1. Revoke the order to include private native forestry in the biodiversity certification of the native vegetation reform package, published in the *NSW Government Gazette* on 1 August 2007; and
- 2. Amend the order conferring biodiversity certification on the native vegetation reform package published in the *NSW Government Gazette* on 25 November 2005 by deleting the following paragraphs from that order:
  - "Pursuant to section 126C (4) of the Act, I exclude private native forestry from the certification of the native vegetation reform package."
  - "Private native forestry means the clearing of native vegetation for a purpose described in paragraph (i) (Private Native Forestry) of Schedule 3 to SEPP 46, as referred to in clause 41 (1) of the Native Vegetation Regulation 2005."

This order is made under section 126C of the Threatened Species Conservation Act 1995 and section 43 of the Interpretation Act 1987.

This order is to take effect on and from 23 September 2013 or when it is published in the *NSW Government Gazette*, whichever is the later.

Signed at Sydney, this 11th day of October 2013.

ROBYN PARKER, M.P., Minister for the Environment

*Note:* This order ensures that biodiversity certification of the native vegetation reform package extends to all private native forestry.

#### **TRANSPORT ADMINISTRATION ACT 1988** LAND ACQUISITION (JUST TERMS

COMPENSATION) ACT 1991

Notice of Compulsory Acquisition of Land for the Purposes of Transport for NSW

TRANSPORT for NSW, with the approval of Her Excellency the Governor, declares that the land described in the Schedule hereto is acquired by compulsory process under the provisions of the Land Acquisition (Just Terms Compensation) Act 1991 for the purposes of Transport for NSW, as authorised by the Transport Administration Act 1988.

Dated this 18th day of October 2013.

TERRY BRADY, General Manager, Country Rail Contracts Transport Services Division

#### **SCHEDULE**

All those pieces or parcels of land situated in the Locality of Willow Tree in the Local Government Area of Liverpool Plains, Parish of Willow Tree, County of Buckland and State of New South Wales, being identified as Lots 1, 2 and 3 in Deposited Plan 1177406, having an approximate area of 899.4 square metres said to be in the ownership of Liverpool Plains Shire Council.

#### **TRANSPORT ADMINISTRATION ACT 1988**

LAND ACQUISITION (JUST TERMS COMPENSATION) ACT 1991

Notice of Compulsory Acquisition of Land for the Purposes of Transport for NSW

TRANSPORT for NSW, with the approval of Her Excellency the Governor, declares that the land described in the Schedule hereto is acquired by compulsory process under the provisions of the Land Acquisition (Just Terms Compensation) Act 1991 for the purposes of Transport for NSW, as authorised by the Transport Administration Act 1988.

Dated this 18th day of October 2013.

TERRY BRADY, General Manager, Country Rail Contracts, Transport Services Division

#### SCHEDULE

All those pieces or parcels of land situated in the locality of Valla in the Local Government Area of Nambucca Valley, Parish of Valley Valley, County of Raleigh and State of New South Wales, being identified as Lot 1 in Deposited Plan 1176917, Lot 2 in Deposited Plan 1176917, Lot 3 in Deposited Plan 1176917, Lot 4 in Deposited Plan 1176917, Lot 5 in Deposited Plan 1176917, Lot 6 in Deposited Plan 1176917 and Lot 7 in Deposited Plan 1176917, having an area of 9,906 square metres and said to be in the ownership of Nambucca Shire Council.

## **PRIVATE ADVERTISEMENTS**

### **COUNCIL NOTICES**

#### **BLACKTOWN CITY COUNCIL**

#### Erratum

THE following notice replaces one advertised on page 4313, folio 7213 of the New South Wales Government Gazette No. 124 dated 4 October 2013. The gazettal date remains 4 October 2013.

Local Government Act 1993

Land Acquisition (Just Terms Compensation) Act 1991

Notice of Compulsory Acquisition of Land

BLACKTOWN CITY COUNCIL declares with the approval of Her Excellency the Governor that the lands described in the Schedule below, excluding any mines or deposits of minerals in the lands, are acquired by compulsory process in accordance with the provisions of the Land Acquisition (Just Terms Compensation) Act 1991 for public recreation. Dated at Blacktown this 18th day of September 2013. KERRY ROBINSON, General Manager, Blacktown City Council, PO Box 63, Blacktown NSW 2148.

#### **SCHEDULE**

Lot 1, DP 783759	
Lot 7, DP 521959	
Lot 7, DP 1167471	[7240]

#### LIVERPOOL CITY COUNCIL

#### Roads Act 1993, Section 10

#### Notice of Dedication of Land as Public Road

NOTICE is hereby given that The Council of the City of Liverpool dedicates the land described in the Schedule below as public road under section 10 of the Roads Act 1993. FAROOQ PORTELLI, General Manager, The Council of the City of Liverpool, Locked Bag 7064, Liverpool BC NSW 1871.

#### **SCHEDULE**

All that piece or parcel of land known as Lot 12 in Deposited Plan 1185132 in the City of Prestons, Parish of St Luke, County of Cumberland and as described in Folio Identifier 1/1170977. [7241]

#### LIVERPOOL CITY COUNCIL

#### Roads Act 1993, Section 10

#### Notice of Dedication of Land as Public Road

NOTICE is hereby given that The Council of the City of Liverpool dedicates the land described in the Schedule below as public road under section 10 of the Roads Act 1993. FAROOQ PORTELLI, General Manager, The Council of the City of Liverpool, Locked Bag 7064, Liverpool BC NSW 1871.

#### **SCHEDULE**

All that piece or parcel of land known as Lot 1 in Deposited Plan 1186495 in the City of Holsworthy, Parish of Holsworthy, County of Cumberland and as described in Folio Identifier 1/1186495. [7242]

#### SHOALHAVEN CITY COUNCIL

Roads Act 1993, Section 10

#### Dedication of Land as Public Road

NOTICE is hereby given that the Council of the City of Shoalhaven at its meeting of 21 May 2012, Minute 12.565, resolved to acquire land for a public road. The land as described in the Schedule below has now been acquired and is hereby dedicated as Council public road pursuant to section 10 of the Roads Act 1993. R. D. PIGG, General Manager, Shoalhaven City Council, Bridge Road, Nowra NSW 2541. File 35338E.

#### **SCHEDULE**

Lots 1, 2, 5 and 7 inclusive in Deposited Plan 111606, Parish of Wandrawandian, County of St Vincent. [7243]

#### SHOALHAVEN CITY COUNCIL

Roads Act 1993, Section 10

Dedication of Land as Public Road

NOTICE is hereby given that the Council of the City of Shoalhaven at its meeting of 20 December 2011, Minute 11.1366, resolved to acquire land for a public road. The land as described in the Schedule below has now been acquired and is hereby dedicated as Council public road pursuant to section 10 of the Roads Act 1993. R. D. PIGG, General Manager, Shoalhaven City Council, Bridge Road, Nowra NSW 2541. File 35780E.

#### **SCHEDULE**

Lots 1, 2, 3, 4, 5, 6, 7, 8, 9, 10, 11, 12, 13, 14, 15, 16, 17, 18, 19, 20, 21 and 22 inclusive in Deposited Plan 1182165, Parish of Currambene, County of St Vincent. [7244]

#### **TENTERFIELD SHIRE COUNCIL**

Roads Act 1993, Section 162

#### Road Re-Naming

NOTICE is hereby given that Tenterfield Shire Council, in accordance with section 162 of the Roads Act 1993, has named the following road located within Tenterfield Shire:

Location	New Road Name
Between New England Highway	Bruxner Way.
west to Council's boundary.	

LOTTA JACKSON, General Manager, Tenterfield Shire Council, PO Box 214, Tenterfield NSW 2372. [7245]

#### WAGGA WAGGA CITY COUNCIL

Roads Act 1993

Notice of Dedication of Land as Public Road at North Wagga Wagga in the Wagga Wagga City Council area


WAGGA WAGGA CITY COUNCIL, by its General Manager, dedicates the land described in the schedule below as public road under section 16 of the Roads Act 1993. PHIL PINYON, General Manager, Wagga Wagga City Council, PO Box 20, Wagga Wagga NSW 2650.

#### **SCHEDULE**

All that piece or parcel of land situated in the Wagga Wagga City Council Area, Parish of North Wagga, County of Clarendon shown as a laneway measuring 2145 metres long by 20.115 metres wide in the diagram hereunder.

#### Description of Land and Title Particulars

Deed book 162, No. 240, off George Street, North Wagga Wagga.



## WOOLLAHRA MUNICIPAL COUNCIL

Notification of Dedication as a Public Road

ON 17 June 2013, Woollahra Municipal Council resolved to dedicate the land as a public road in accordance with section 16 of the Roads Act 1993. Dated: 15 October 2013. GARY LEONARD JAMES, General Manager, Woollahra Municipal Council, PO Box 61, Double Bay NSW 1360.

#### Descriptions

Part of the residue land comprised in Conveyance Book 257 No. 945 comprising Wingadal Place, Point Piper, Parish of Alexandria and County of Cumberland.

Note: On dedication, title for the land will remain vested in Woollahra Municipal Council as public road. [7247]

#### WYONG SHIRE COUNCIL

Naming of Roads in Subdivisions

NOTICE is hereby given that in accordance with Part 162.1 of the Roads Act 1993, as amended, Council has named the road shown hereunder:

#### Location

Lot 1532, DP 1159478 25 Oakwood Street, Wadalba Name

Koda Lane

No objections to the proposed name were received within the prescribed period of time. M. WHITTAKER, General Manager, Council Chambers, PO Box 20, Wyong NSW 2259. [7248]

#### WYONG SHIRE COUNCIL

Erratum

Correction Notice under Section 162 of the Roads Act 1993

A notice published in the New South Wales Government Gazette No. 35, dated 8 April 2011, Folio 5805, the naming of the road was in error and is corrected as follows:

Location Section of Riveroak Drive, Mardi

Correct Name Freshwater Road [7249]

### **COMPANY NOTICES**

NOTICE of voluntary liquidation under section 491 (2) of the Corporations Act 2001. – LLOIS PTY LTD (in liquidation), ACN 000 905 797. – Notice is hereby given that a meeting of shareholders of Llois Pty Ltd duly convened and held on 10 October 2013, it was resolved that the company be wound up voluntarily as a Members Voluntary Liquidation and that the assets of the company may be distributed in whole or in part to the members in specie should the liquidator so desire and by ordinary resolution that Roger James Poignand be appointed liquidator. Dated 17 October 2013. ROGER JAMES POIGNAND, Liquidator, c.o. Chapple & Company Pty Ltd, 8 Cherry Place, Castle Cove NSW 2069, tel.: (02) 9882 2808. [7250]

### **BLAYNEY SHIRE COUNCIL**

Local Government Act 1993, Section 713

Sale of Land for Overdue Rates

NOTICE is hereby given to the persons named hereunder that the Blayney Shire Council has resolved, in pursuance of section 713 of the Local Government Act 1993, to sell the land described hereunder, of which the persons named appear to be the owners or in which they appear to have an interest and on which the rates in each case, as at 31 August 2013, are due.

Assess. Number	Owner or persons having an interest in the land	Description of Land	Amount of Rates (including extra charges) overdue for more than 5 years	Amount of all other Rates (including extra charges) due and in arrears	Total
(a)		(b)	(c) \$	(d) \$	(e) \$
A341113	HOOD, William	Lot 10, DP 112647, 888 Moorilda Road, Moorilda	992.48	1,720.05	2,712.53
A337245	MURPHY, William Patrick	Lot 4, Sec 21, DP 758062, 3 Turner Street, Barry	1,470.04	2,699.49	4,169.53
A343898	THOMSON, Hector Colin and THOMSON, Jean Kathie	Lot 1, DP 1123120, Steel Street, Mandurama	52.11	934.72	986.83
A343945	SAUNDERS, Matthew	Lot 4, DP 900114, Nyes Gate Road, Millthorpe	46.31	831.96	878.27
A344006	AKEHURST, Deborah Margaret and AKEHURST, Christopher John	Lot 8, DP 525642, 3145 Mid Western Highway, Blayney	46.33	740.13	786.46
A323107	GIBBINGS, Jane Lovell	Lot 1, DP 798289, 17 Campbell Street, Newbridge	3,594.22	3,323.90	6,918.12
A323181	GIBBINGS, Jane Lovell	Lot 3, DP 798289, 2 Curtain Street, Newbridge	4,130.10	1,955.98	6,086.08
A322876	O'BRIEN, Clara Johanna and SMITH, Kathleen Grace	Lot B, DP 379260, 1a Bourke Street, Newbridge	7,055.36	1,666.39	8,721.75
A323490	TOOMEY, Eugene James and TOOMEY, Mary	Lot E, DP 383876, 24 Trunkey Road, Newbridge	3,512.79	3,073.63	6,586.42
A323115	MADDEN, Paul Wayne	Lot 6, DP 798289, 15 Campbell Street, Newbridge	558.91	1,809.03	2,367.94
A335471	OFFICIAL TRUSTEE OF BANKRUPTCY (GORDON, Hugh Charles)	Lot 3, DP 7159; Lots 1/5, DP132088; Lots125/128, 134, 140/141, DP750398; Lot 1, DP 999206, Lots 131/133, DP 1080934, 945 Village Road, Blayney	23,727.10	34,161.34	57,888.44

In default of payment to Council of the amount stated in Column (e) above and any other rates (including extra charges) becoming due and payable after the publication of this notice, or any arrangements satisfactory to Council for payment of all such rates being entered into by the rateable person, before the time fixed for sale, the said land will be offered for sale by public auction at Blayney Shire Community Centre, Blayney by Council's auctioneer, Ray White Emms Mooney of 28 Adelaide Street, Blayney on Friday, 14 February 2014, commencing at 10am. GLENN WILCOX, General Manager, Blayney Shire Council, PO Box 62, Blayney NSW 2799. [7251]

### **CONARGO SHIRE COUNCIL**

Local Government Act 1993

Sale of Land for Overdue Rates

NOTICE is hereby given to the persons named hereunder that the Council of Conargo has resolved in pursuance of section 713 of the Local Government Act 1993, to sell the land described hereunder of which the persons named appear to be the owners or in which they appear to have an interest and on which the amount of rates stated in each case, as at 22 October 2013.

Owner or person having interest in the land	Description of Land	Amount of rates (including charges) overdue for more than five years	Interest accrued on amount in columns (c) and (e)	Amount of all other rates (including charges) due and in arrears	Total
(a)	(b)	(c)	( <i>d</i> )	(e)	(g)
Donald G. McKenzie	Lot 5, Sec 11, DP 759045, Parish of Wangonilla (Brodribb Street, Wanganella)	\$275.00	\$570.58	\$1,930.00	\$2,775.58
John R. and Melissa A. Morris and Mitiamo Pastoral Company Pty Ltd	Lot B, DP 384489, Parish of Narrama (Riverina Highway, Blighty)	\$71.00	\$387.98	\$1,787.00	\$2,245.98
Ian W. Thomson	Lot 55, DP 756305, Parish of Narrama (Campbells Road, Mayrung)	\$0.00	\$342.40	\$1,390.93	\$1,733.33
J. C. Alford	Lot 7, Sec 18, DP 758293	\$525.00	\$733.34	\$1,930.00	\$3,188.34
J. Graham	Lot 5, Sec 15, DP 758293	\$525.00	\$733.34	\$1,930.00	\$3,188.34
W. Henry	Lot 3, Sec 19, DP 758293	\$525.00	\$733.34	\$1,930.00	\$3,188.34
E. G. Kettle	Lot 4, Sec 15, DP 758293	\$525.00	\$733.34	\$1,930.00	\$3,188.34
W. E. King	Lot 6, Sec 19, DP 758293	\$525.00	\$733.34	\$1,930.00	\$3,188.34
E. Lawton	Lot 2, Sec 15, DP 759006	\$525.00	\$733.34	\$1,930.00	\$3,188.34
S. McMeckany	Lot 8, Sec 14, DP 758293	\$525.00	\$733.34	\$1,930.00	\$3,188.34
A. Murphy	Lot 4, Sec 18, DP 758293	\$525.00	\$733.34	\$1,930.00	\$3,188.34
F. R. Murphy	Lot 8, Sec 15, DP 458293	\$525.00	\$733.34	\$1,930.00	\$3,188.34
G E Nichols	Lot 2 Sec 19 DP 458293	\$525.00	\$733.34	\$1,930.00	\$3,188.34
J. Quarterman	Lot 8, Sec 19, DP 758293	\$525.00	\$733.34	\$1,930.00	\$3,188.34
C. W. Raleigh	Lot 3, Sec 15, DP 758293	\$525.00	\$733.34	\$1,930.00	\$3,188.34
J. R. Leigh	Lot 2, Sec 15, DP 758293	\$525.00	\$733.34	\$1,930.00	\$3,188.34
J. Raleigh	Lot 1, Sec 15, DP 758293	\$525.00	\$733.34	\$1,930.00	\$3,188.34
W. T. Raleigh	Lot 7, Sec 14, DP 758293	\$525.00	\$733.34	\$1,930.00	\$3,188.34
J. Graham	Lot 5, Sec 15, DP 758293	\$525.00	\$733.34	\$1,930.00	\$3,188.34
A. Smith	Lot 4, Sec 19, DP 758293	\$525.00	\$733.34	\$1,930.00	\$3,188.34
W. Thomson	Lot 10, Sec 19, DP 758293	\$525.00	\$733.34	\$1,930.00	\$3,188.34
W. K. Thomson	Lot 9, Sec 19, DP 758293	\$525.00	\$733.34	\$1,930.00	\$3,188.34
J. White	Lot 5, Sec 18, DP 758293	\$525.00	\$733.34	\$1,930.00	\$3,188.34
A. Woodfull	Lot 1, Sec 19, DP 758293	\$525.00	\$733.34	\$1,930.00	\$3,188.34

NEW SOUTH WALES GOVERNMENT GAZETTE No. 141

Owner or person having interest in the land	Description of Land	Amount of rates (including charges) overdue for more than five years	Interest accrued on amount in columns (c) and (e)	Amount of all other rates (including charges) due and in arrears	Total
(a)	(b)	(c)	(d)	(e)	(g)
Unknown	Lot 1, DP 933893	\$525.00	\$733.34	\$1,930.00	\$3,188.34
R. P. Clancy	Pt Lot 6, Sec 23, DP 759045	\$525.00	\$733.34	\$1,930.00	\$3,188.34
Unknown	Lot 2, Sec 9, DP 759045	\$525.00	\$733.34	\$1,930.00	\$3,188.34
E. S. Drury and T. W. A. Devonald	Lot 6, Sec 21, DP 759060	\$525.00	\$733.34	\$1,930.00	\$3,188.34
Unknown	Lot 3, Sec 9, DP 759045	\$525.00	\$733.34	\$1,930.00	\$3,188.34
C. N. Gilbert	Pt Lot 4, Sec 23, DP 759045	\$525.00	\$733.34	\$1,930.00	\$3,188.34
A. L. Gilbert	Lot 3, Sec 23, DP 759045	\$525.00	\$733.34	\$1,930.00	\$3,188.34
W. Humphrey	Lots 9,10, Sec 10, DP 758138	\$525.00	\$733.34	\$1,930.00	\$3,188.34
F. C. Klemm	Lot 6, Sec 25, DP 758060	\$525.00	\$733.34	\$1,930.00	\$3,188.34
G. E. Lee	Lot 8, Sec 10, DP 758138	\$525.00	\$733.34	\$1,930.00	\$3,188.34
Unknown	Lots 9, 10, Sec 1, DP 758138	\$525.00	\$733.34	\$1,930.00	\$3,188.34
Unknown	Lots 9, 10, Sec 8, DP 758138	\$525.00	\$733.34	\$1,930.00	\$3,188.34
Unknown	Lots 6, 7, Sec 6, DP 758138	\$525.00	\$733.34	\$1,930.00	\$3,188.34
Unknown	Lots 1, 5, Sec 6, DP 758138	\$525.00	\$733.34	\$1,930.00	\$3,188.34
Unknown	Lot 8, Sec 6, DP 758138	\$525.00	\$733.34	\$1,930.00	\$3,188.34
R. Murchison and S. McCulloch	Lot 5, DP 1120364	\$525.00	\$733.34	\$1,930.00	\$3,188.34
W. Goudge and R. Sibley	Lot 5, Sec 25, DP 758060	\$525.00	\$733.34	\$1,930.00	\$3,188.34
C. Smith	Lot 28, DP 756346	\$525.00	\$733.34	\$1,930.00	\$3,188.34
G. Thomson	Lots 1, 10, Sec 25, DP 758060	\$525.00	\$733.34	\$1,930.00	\$3,188.34
F. T. Tritchler	Pt Lot 5, Sec 23, DP 759045	\$525.00	\$733.34	\$1,930.00	\$3,188.34
S. McMeckany	Lots 3, 8, Sec 18, DP 758293	\$275.00	\$570.58	\$1,930.00	\$2,775.58

In default of payment to the Council of the amount stated in column (g) above and any other rates (including extra charges) becoming due and payable after publication of this notice, or an arrangement satisfactory to the Council for payment of all such rates being entered into by the rateable person, before the time fixed for the sale, the said land will be offered separately for sale by public auction at the Council Chambers, Pretty Pine Recreation Reserve, Pretty Pine NSW 2710 on Friday, 31 January 2014 at 10.00am. BARRY W. BARLOW, General Manager, Conargo Shire Council, 122 End Street, Deniliquin NSW 2710 [7252]

ISSN 0155-6320

Authorised to be printed TONY DUCKMANTON, Government Printer.