

Government Gazette

OF THE STATE OF NEW SOUTH WALES

Number 147

Friday, 1 November 2013

Published under authority by the Department of Premier and Cabinet

LEGISLATION

Online notification of the making of statutory instruments

Week beginning 21 October 2013

THE following instruments were officially notified on the NSW legislation website (www.legislation.nsw.gov.au) on the dates indicated:

Proclamations commencing Acts

Transport Legislation Amendment Act 2011 No 41 (2013-604) — published LW 25 October 2013 Water Management Act 2000 No 92 (2013-605) — published LW 25 October 2013

Regulations and other statutory instruments

Environmental Planning and Assessment Amendment (State Significant Infrastructure Declaration) Order 2013 (2013-606) — published LW 25 October 2013 Local Government (General) Amendment (Performance Management) Regulation 2013 (2013-607) published LW 25 October 2013 Transport Administration (General) Amendment (WestConnex Delivery Authority) Regulation 2013 (2013-608) — published LW 25 October 2013 Water Sharing Plan for the Barwon-Darling Unregulated and Alluvial Water Sources Amendment Order 2013 (2013-609) — published LW 25 October 2013 Water Sharing Plan for the Belubula Regulated River Water Source Amendment Order 2013 (2013-610) published LW 25 October 2013 Water Sharing Plan for the Murrumbidgee Regulated River Water Source Amendment Order 2013 (2013-611) — published LW 25 October 2013 Water Sharing Plan for the Namoi Unregulated and Alluvial Water Sources Amendment Order 2013 (2013-611) — published LW 25 October 2013

Environmental Planning Instruments

Byron Local Environmental Plan 1988 (Amendment No 153) (2013-613) — published LW 25 October 2013 Cooma-Monaro Local Environmental Plan 2013 (2013-614) — published LW 25 October 2013 Corowa Local Environmental Plan 2012 (Amendment No 1) (2013-615) — published LW 25 October 2013 Lismore Local Environmental Plan 2012 (Amendment No 4) (2013-616) — published LW 25 October 2013 Lismore Local Environmental Plan 2012 (Amendment No 5) (2013-617) — published LW 25 October 2013 Marrickville Local Environmental Plan 2011 (Amendment No 1) (2013-619) — published LW 25 October 2013 Rockdale Local Environmental Plan 2011 (Amendment No 6) (2013-618) — published LW 25 October 2013

Assents to Acts

ACTS OF PARLIAMENT ASSENTED TO

Legislative Assembly Office, Sydney, 23 October 2013

IT is hereby notified, for general information, that Her Honour The Administrator has, in the name and on behalf of Her Majesty, this day assented to the under mentioned Acts passed by the Legislative Assembly and Legislative Council of New South Wales in Parliament assembled, viz.:

Act No. 74 – An Act to amend the Firearms Act 1996 to make further provision with respect to firearms prohibition orders and offences; to amend the Restricted Premises Act 1943 to make further provision with respect to premises attended by reputed criminals; to amend the Crime Commission Act 2012 to provide for the investigation by the Crime Commission of the criminal activities of criminal groups; and for other purposes. [Firearms and Criminal Groups Legislation Amendment Bill]

Act No. 75 – An Act to amend the Game and Feral Animal Control Act 2002 to abolish the Game Council; and for other purposes. **[Game and Feral Animal Control Amendment Bill]**

Act No. 76 – An Act to amend the Liquor Act 2007 and the Liquor Regulation 2008 to implement the second stage of a plan of management in relation to the Kings Cross precinct; and for other purposes. [Liquor Amendment (Kings Cross Plan of Management) Bill]

RONDA MILLER, Clerk of the Legislative Assembly

OFFICIAL NOTICES

Appointments

CONSTITUTION ACT 1902

CONSTITUTION ACT 1902

Ministerial Arrangements during the Absence of the Minister for Primary Industries and Minister for Small Business

PURSUANT to section 36 of the Constitution Act 1902, Her Excellency the Governor, with the advice of the Executive Council, has authorised the Honourable A. J. STONER, M.P., Deputy Premier, Minister for Trade and Investment and Minister for Regional Infrastructure and Services to act for and on behalf of the Minister for Primary Industries and Minister for Small Business, on and from 3 November 2013, with a view to his performing the duties of the Honourable K. A. HODGKINSON, M.P., during her absence from duty.

> BARRY O'FARRELL, M.P., Premier

Department of Premier and Cabinet, Sydney. 30 October 2013.

Ministerial Arrangements during the Absence of the Minister for Transport

PURSUANT to section 36 of the Constitution Act 1902, Her Excellency the Governor, with the advice of the Executive Council, has authorised the Honourable D. J. GAY, M.L.C., Minister for Roads and Ports to act for and on behalf of the Minister for Transport from 2 November 2013, with a view to his performing the duties of the Honourable G. BEREJIKLIAN, M.P., during her absence from duty.

> BARRY O'FARRELL, M.P., Premier

Department of Premier and Cabinet, Sydney. 30 October 2013.

Roads and Maritime Services

ROAD TRANSPORT (GENERAL) ACT 2005

Notice under the Road Transport (Mass, Loading and Access) Regulation 2005

BLAND SHIRE COUNCIL, pursuant to Clause 20 of the Road Transport (Mass, Loading and Access) Regulation 2005, hereby amend the Class 2 Road Train Notice 2012, as published in the *New South Wales Government Gazette* No. 78 on 27 July 2012, at pages 3490 to 3552, as set out in the Schedule of this Notice.

RAY SMITH, General Manager, Bland Shire Council (by delegation from the Minister for Roads)

SCHEDULE

1. Citation

This Notice may be cited as the Bland Shire Council Class 2 Road Train (Amendment) Notice No. 1/2013.

2. Commencement

This Notice takes effect on and from the date of publication in the New South Wales Government Gazette.

3. Effect

This Notice remains in force up to and including 31 July 2017, unless it is repealed earlier.

4. Amendment

Delete the following route for the council from the table at Appendix 1 under the heading Part 1 – Approved 36.5 metre Road Train Routes Bland Shire Council.

Туре	Road No.	Road Name	Starting Point	Finishing Point
36.5m.	000.	Calleen Street.	Central Road (North end).	200m west from Central Road.

Insert the following route for the council from the table at Appendix 1 under the heading Part 1 – Approved 36.5 metre Road Train Routes Bland Shire Council.

Туре	Road No.	Road Name	Starting Point	Finishing Point
36.5m.	000.	Calleen Street, West Wyalong.	Central Road (North end).	Central Road (South end).

OFFICIAL NOTICES

ROAD TRANSPORT (GENERAL) ACT 2005

Notice under the Road Transport (Mass, Loading and Access) Regulation 2005

CONARGO SHIRE COUNCIL pursuant to Clause 20 of the Road Transport (Mass, Loading and Access) Regulation 2005, hereby amend the Class 2 Road Train Notice 2012, as published in the *New South Wales Government Gazette* No. 78 on 27 July 2012, at pages 3490 to 3552, as set out in the Schedule of this Notice.

Dated: 22 October 2013.

BARRY W. BARLOW, General Manager, Conargo Shire Council (by delegation from the Minister for Roads)

SCHEDULE

1. Citation

This Notice may be cited as the Conargo Shire Council Class 2 Road Train (Amendment) Notice No. 06/2013.

2. Commencement

This Notice takes effect on and from the date of publication in the New South Wales Government Gazette.

3. Effect

This Notice remains in force up to and including 31 July 2017, unless it is repealed earlier.

4. Amendment

Insert the following routes for the council from the table at Appendix 1 under the heading Part 1 – Approved 36.5 metre Road Train Routes Conargo Shire Council.

Туре	Road No.	Road Name	Starting Point	Finishing Point	Conditions
36.5m.	MR296.	Pretty Pine Yanga Tank Road.	Box Creek Bridge, 26.4km west of the Cobb Highway HW21.	Wakool Shire / Conargo Shire Boundary.	Only open between the 4 November 2013 until the 1 December 2013.

ROAD TRANSPORT (GENERAL) ACT 2005

Notice under the Road Transport (Mass, Loading and Access) Regulation 2005

COWRA SHIRE COUNCIL pursuant to Clause 20 of the Road Transport (Mass, Loading and Access) Regulation 2005, hereby amend the Class 2 B-Double Notice 2010, as published in the *New South Wales Government Gazette* No. 108 on 27 August 2010, at pages 4033 to 4284, as set out in the Schedule of this Notice.

PAUL DEVERY, General Manager, Cowra Shire Council (by delegation from the Minister for Roads)

SCHEDULE

1. Citation

This Notice may be cited as the Cowra Shire Council B-Double (Amendment) Notice No. 1/2013.

2. Commencement

This Notice takes effect on Friday, 13 December 2013.

3. Effect

This Notice remains in force up to and including Friday, 13 December 2013, unless it is repealed earlier.

4. Amendment

Insert the following routes for the council into the table at Appendix 1.

Туре	Road No.	Road Name	Starting Point	Finishing Point	Conditions
25m.	000.	Lachlan Street, Cowra.	Mid-Western Highway (Kendal Street).	Liverpool Street.	Friday, 13 December from 4:30pm to 10:30pm.
25m.	000.	Liverpool Street, Cowra.	Lachlan Street.	College Drive	Friday, 13 December from 4:30pm to 10:30pm.
25m.	000.	College Drive, Cowra.	Liverpool Street.	Mid-Western Highway (Lynch Street).	Friday, 13 December from 4:30pm to 10:30pm.

5047

ROADS ACT 1993

Notice of Dedication of Land as Public Road at Bobs Farm in the Port Stephens Council area

Roads and Maritime Services, by its delegate, dedicates the land described in the schedule below as public road under section 10 of the Roads Act 1993.

T D Craig Manager, Compulsory Acquisition & Road Dedication Roads and Maritime Services

SCHEDULE

All that piece or parcel of land situated in the Port Stephens Council area, Parish of Tomaree and County of Gloucester, shown as Lot 1 Deposited Plan 622229.

(RMS Papers: SF2013/170291/1; RO SF2013/018854)

ROADS ACT 1993

Notice of Dedication of Land as Public Road at Blighty and Warragoon in the Conargo Shire Council area

Roads and Maritime Services, by its delegate, dedicates the land described in the schedule below as public road under section 10 of the Roads Act 1993.

T D Craig Manager, Compulsory Acquisition & Road Dedication Roads and Maritime Services

SCHEDULE

All those pieces or parcels of land situated in the Conargo Shire Council area, Parish of Narrama and Thurgoon, County of Townsend, shown as:

Lot 1991 Deposited Plan 1179387; and

Lot 311 Deposited Plan 1179386.

(RMS Papers: SF2013/170288/1; RO SF2012/015007)

ROADS ACT 1993

Notice of Dedication of Land as Public Road at Bronte in the Waverly Council area

Roads and Maritime Services, by its delegate, dedicates the land described in the schedule below as public road under section 10 of the Roads Act 1993.

T D Craig Manager, Compulsory Acquisition & Road Dedication Roads and Maritime Services

SCHEDULE

All those pieces or parcels of land situated in the Waverly Council area, Parish of Alexandria and County of Cumberland, being:

Lot 7 Deposited Plan 241275;

Lots 1 to 4 inclusive Deposited Plan 534247;

The area of 6 $^{2/10}$ perches shown on Deposited Plan 336822; and

Lot 1 Deposited Plan 337099.

(RMS Papers: SF2013/170285/1; RO SF2013/162305/1)

ROADS ACT 1993

Order – Section 67

Parramatta Council area

Declaration of additional access point to a controlled access road on part of Silverwater Road at Ermington

I, the Minister for Roads and Ports, pursuant to Section 67 of the Roads Act, 1993, by this order specify, in the schedule hereunder, an additional point along Silverwater Road at Ermington, declared to be a controlled access road in Government Gazette No. 134 of 15 October 1965 on page 3363, at which access may be gained to or from another public road.

HON DUNCAN GAY MLC MINISTER FOR ROADS AND PORTS

Between the points A and B shown in RMS Plan 0190 354 AC 4002.

(RMS Papers SF2013/164513 Pt 1)

Department of Trade and Investment, Regional Infrastructure and Services

COAL MINE HEALTH AND SAFETY ACT 2002

Instrument of Revocation of Appointment

I, BRAD MULLARD, Executive Director, Mineral Resources, NSW Trade and Investment, Regional Infrastructure and Services, pursuant to section 145(1) of the Coal Mine Health and Safety Act 2002 ('the Act'), revoke, with effect from midnight on 28 October 2013, the appointment of William BARRACLOUGH as Chief Inspector under the Act.

Dated this 28th day of October 2013.

BRAD MULLARD, Executive Director, Mineral Resources, Department of NSW Trade and Investment, Regional Infrastructure and Services (under subdelegation from Director-General of authority delegated by Minister for Resources and Energy)

WORK HEALTH AND SAFETY ACT 2011

Work Health and Safety Regulation 2011

Use of Plant at Coal Workplaces – Design Registration Requirements

Exemption No. 089223/5

I, BILL BARRACLOUGH, Acting Director, Mine Safety Operations, Department of Trade and Investment, Regional Infrastructure and Services ('the Department'), pursuant to Clause 684 of the Work Health and Safety Regulation 2011, and with the delegated authority of the Director General of the Department, hereby grant the exemption set out in the Schedule below.

Dated this 23rd day of October 2013.

BILL BARRACLOUGH, Acting Director, Mine Safety Operations, Department of Trade and Investment, Regional Infrastructure and Services

SCHEDULE

Exemption of Employers in relation to Design Registration requirements for Shotfiring Apparatus used underground at Coal Workplaces

1. Commencement and duration

This exemption commences on 1 November 2013 and has effect until 31 August 2014 inclusive.

2. Meaning of expressions used

In this exemption:

- shotfiring apparatus is a collective term encompassing circuit testers, exploders and exploder testing devices.
- exploder means a self-contained portable apparatus designed and constructed for producing an electric current for firing detonators.

- exploder tester means apparatus for testing the output characteristics of an exploder on a routine basis as a means of assessing its continued ability to perform its designed duty.
- circuit tester means apparatus for testing the continuity and indicating the condition (resistance) of a detonator circuit.
- employer means employer within the meaning of clause 136(5) of the Occupational Health and Safety Regulation 2001 as applied by clause 53 of Schedule 18B to the Work Health and Safety Regulation 2011.

3. Exemption

Subject to the conditions specified in clause 4, any employer is exempted from compliance with clause 136(5) of the Occupational Health and Safety Regulation 2001 as applied by clause 53 of Schedule 18B to the Work Health and Safety Regulation 2011 in relation to the use of shotfiring apparatus in any underground mine at any coal workplace.

4. Conditions

The conditions referred to in Clause 3 are as follows:

- (a) the shotfiring apparatus design must be registered or approved for use in an underground coal mine pursuant to a valid registration approval granted under the Coal Mines Regulation Act 1912, the Coal Mines Regulation Act 1982 or the Coal Mine Health and Safety Act 2002; and
- (b) the shotfiring apparatus must be used in accordance with an explosives management plan implemented pursuant to clause 37 of the Coal Mine Health and Safety Regulation 2006 and any associated notice published at any time in the *New South Wales Government Gazette*.

MINERAL RESOURCES

NOTICE is given that the following applications have been received:

EXPLORATION LICENCE APPLICATIONS

(T13-1170)

No. 4907, LACHLAN METALS PTY LTD (ACN 163 580 603), area of 100 units, for Group 1, dated 23 October 2013. (Sydney Mining Division).

(T13-1171)

No. 4908, SANDFIRE RESOURCES NL (ACN 105 154 185), area of 13 units, for Group 1, dated 24 October 2013. (Orange Mining Division).

(T13-1172)

No. 4909, GOLD AND COPPER RESOURCES PTY LIMITED (ACN 124 534 863), area of 5 units, for Group 1, dated 24 October 2013. (Orange Mining Division).

(T13-1173)

No. 4910, STANDARD IRON PTY LTD (ACN 131 971 438), area of 31 units, for Group 1, dated 24 October 2013. (Orange Mining Division).

(T13-1174)

No. 4911, STANDARD IRON PTY LTD (ACN 131 971 438), area of 68 units, for Group 1, dated 24 October 2013. (Wagga Wagga Mining Division).

(T13-1175)

No. 4912, STANDARD IRON PTY LTD (ACN 131 971 438), area of 29 units, for Group 1, dated 24 October 2013. (Orange Mining Division).

(T13-1176)

No. 4913, STANDARD IRON PTY LTD (ACN 131 971 438), area of 64 units, for Group 1, dated 24 October 2013. (Wagga Wagga Mining Division).

(T13-1177)

No. 4914, RESOLVE GEO PTY LTD (ACN 100 586 534), area of 5 units, for Group 1, Group 2 and Group 3, dated 25 October 2013. (Inverell Mining Division).

(T13-1178)

No. 4916, GOLD AND COPPER RESOURCES PTY LIMITED (ACN 124 534 863), area of 23 units, for Group 1, dated 29 October 2013. (Orange Mining Division).

The Hon. CHRIS HARTCHER, M.P., Minister for Resources and Energy

MINING LEASE APPLICATION

(T13-1163)

No. 460, CARPENTARIA EXPLORATION LIMITED (ACN 095 117 981), area of about 187 square kilometres, to mine for bauxite, dolomite, gypsum, ilmenite and iron minerals, dated 18 October 2013. (Broken Hill Mining Division).

The Hon. CHRIS HARTCHER, M.P., Minister for Resources and Energy

NOTICE is given that the following applications have been granted:

EXPLORATION LICENCE APPLICATIONS

(T13-1046)

No. 4786, now Exploration Licence No. 8167, MMG EXPLORATION PTY LTD (ACN 119 136 659), County of Yancowinna, Map Sheet (7134), area of 9 units, for Group 1, dated 16 September 2013, for a term until 16 September 2016.

(T13-1086)

No. 4826, now Exploration Licence No. 8177, THOMSON RESOURCES LTD (ACN 138 358 728), County of Killara, Map Sheet (7636), area of 12 units, for Group 1, dated 17 October 2013, for a term until 17 October 2016.

The Hon. CHRIS HARTCHER, M.P., Minister for Resources and Energy

NOTICE is given that the following applications have been refused:

EXPLORATION LICENCE APPLICATIONS

(T10-0221)

No. 4085, Anthony Gilbert MARTIN, County of Auckland, County of Beresford and County of Wellesley, Map Sheet (8724). Refusal took effect on 22 October 2013.

(T13-1069)

No. 4809, NEWPORT RESOURCES PTY LTD (ACN 144 633 107), County of Murchison, Map Sheet (8937, 8938). Refusal took effect on 25 October 2013.

The Hon. CHRIS HARTCHER, M.P., Minister for Resources and Energy

NOTICE is given that the following applications have been withdrawn:

EXPLORATION LICENCE APPLICATIONS

(T13-1021)

No. 4762, PERILYA BROKEN HILL LIMITED (ACN 099 761 289), County of Menindee, Map Sheet (7133). Withdrawal took effect on 21 October 2013.

(T13-1145)

No. 4883, SANDFIRE RESOURCES NL (ACN 105 154 185), County of Gipps, Map Sheet (8331). Withdrawal took effect on 24 October 2013.

The Hon. CHRIS HARTCHER, M.P., Minister for Resources and Energy

NOTICE is given that the following applications for renewal have been received:

(08-1621)

Authorisation No. 143, DENDROBIUM COAL PTY LTD (ACN 098 744 088), area of 4934 hectares. Application for renewal received 24 October 2013.

(C03-0534)

Authorisation No. 285, DIRECTOR GENERAL NSW DEPARTMENT OF TIRIS ON BEHALF OF THE CROWN, area of 807 hectares. Application for renewal received 30 October 2013.

(07-5405)

Exploration Licence No. 5614, PERILYA BROKEN HILL LIMITED (ACN 099 761 289), area of 7 units. Application for renewal received 29 October 2013.

(04-0609)

Exploration Licence No. 6386, PERILYA BROKEN HILL LIMITED (ACN 099 761 289), area of 6 units. Application for renewal received 29 October 2013.

(05-0169)

Exploration Licence No. 6447, PERILYA BROKEN HILL LIMITED (ACN 099 761 289), area of 4 units. Application for renewal received 29 October 2013.

(07-0082)

Exploration Licence No. 6925, IRONBARK ZINC LIMITED (ACN 118 751 027), area of 20 units. Application for renewal received 28 October 2013.

(08-4778)

Exploration Licence No. 7241, DIRECTOR GENERAL NSW DEPARTMENT OF TIRIS ON BEHALF OF THE CROWN, area of 2575 square kilometres. Application for renewal received 30 October 2013.

(13-3522)

Mining Lease No. 1336 (Act 1992), OCEANIC COAL AUSTRALIA LIMITED (ACN 003 856 782), JFE MINERAL (AUSTRALIA) PTY. LTD. (ACN 007 294 117), MARUBENI COAL PTY. LTD. (ACN 009 932 236) and OCAL MACQUARIE PTY LIMITED (ACN 054 532 884), area of 1.92 hectares. Application for renewal received 29 October 2013.

(T93-0604)

Private Lands Lease No. 1380 (Act 1924), MUDGEE DOLOMITE & LIME PTY. LIMITED (ACN 076 313 034), area of 3.74 hectares. Application for renewal received 29 October 2013.

The Hon. CHRIS HARTCHER, M.P., Minister for Resources and Energy

RENEWAL OF CERTAIN AUTHORITIES

NOTICE is given that the following authorities have been renewed:

(07-3744)

Authorisation No. 230, DIRECTOR GENERAL NSW DEPARTMENT OF TIRIS ON BEHALF OF THE CROWN, Counties of Hunter, Phillip and Roxburgh, Map Sheet (8932), area of 347 square kilometres, for a further term until 4 August 2017. Renewal effective on and from 14 October 2013.

(06-1264)

Authorisation No. 278, DIRECTOR GENERAL NSW DEPARTMENT OF TIRIS ON BEHALF OF THE CROWN, County of Camden, Map Sheet (8929, 9029), area of 309.1 square kilometres, for a further term until 15 November 2016. Renewal effective on and from 14 October 2013.

(11-0040)

Authorisation No. 286, DIRECTOR GENERAL NSW DEPARTMENT OF TIRIS ON BEHALF OF THE CROWN, Counties of Bligh, Brisbane, Gowen, Hunter, Lincoln, Napier, Phillip and Pottinger, Map Sheet (8734, 8735), area of 7859 square kilometres, for a further term until 2 April 2016. Renewal effective on and from 14 October 2013.

(C89-0704)

Authorisation No. 423, MT OWEN PTY LIMITED (ACN 003 827 361), County of Durham, Map Sheet (9133), area of 555 hectares, for a further term until 21 December 2015. Renewal effective on and from 14 October 2013.

(07-5411)

Exploration Licence No. 3326, HILLGROVE MINES PTY LTD (ACN 102 660 506), County of Sandon, Map Sheet (9236), area of 8 units, for a further term until 22 August 2015. Renewal effective on and from 25 October 2013.

(C03-0417)

Exploration Licence No. 4444, CENTENNIAL MYUNA PTY LIMITED (ACN 101 508 981), County of Northumberland, Map Sheet (9231), area of 5164 hectares, for a further term until 23 October 2017. Renewal effective on and from 16 October 2013.

(12-3673)

Exploration Licence No. 4968, CENTENNIAL MANDALONG PTY LIMITED (ACN 101 508 892), County of Northumberland, Map Sheet (9131), area of 823 hectares, for a further term until 31 July 2017. Renewal effective on and from 16 October 2013.

(12-2036)

Exploration Licence No. 5417, COAL & ALLIED OPERATIONS PTY LTD (ACN 000 023 656), County of Durham, Map Sheet (9033), area of 193 hectares, for a further term until 8 May 2015. Renewal effective on and from 14 October 2013.

(T01-0106)

Exploration Licence No. 5918, DRONVISA PTY LIMITED (ACN 002 070 680), County of Phillip, Map Sheet (8833), area of 2 units, for a further term until 22 January 2015. Renewal effective on and from 24 October 2013.

(04-0538)

Exploration Licence No. 6320, ALKANE RESOURCES LTD (ACN 000 689 216), Counties of Bligh and Wellington, Map Sheet (8732), area of 28 units, for a further term until 11 October 2015. Renewal effective on and from 10 October 2013.

(06-2614)

Exploration Licence No. 6676, DIRECTOR GENERAL NSW DEPARTMENT OF TIRIS ON BEHALF OF THE CROWN, Counties of Bligh, Brisbane and Phillip, Map Sheet (8832, 8833, 8932, 8933), area of 562 square kilometres, for a further term until 20 November 2016. Renewal effective on and from 14 October 2013.

(07-0103)

Exploration Licence No. 6768, NEW SOUTH RESOURCES LIMITED (ACN 119557416), County of Clarendon, Map Sheet (8428), area of 7 units, for a further term until 1 May 2015. Renewal effective on and from 17 October 2013.

(09-6332)

Exploration Licence No. 6904, GLOUCESTER COAL LTD (ACN 008 881 712), County of Gloucester, Map Sheet (9233, 9333), area of 1760 hectares, for a further term until 9 October 2014. Renewal effective on and from 14 October 2013.

(T08-0125)

Exploration Licence No. 7307, STANDARD IRON PTY LTD (ACN 131 971 438), County of Canbelego, Map Sheet (8135, 8235), area of 50 units, for a further term until 27 August 2014. Renewal effective on and from 11 October 2013.

(T08-0127)

Exploration Licence No. 7309, STANDARD IRON PTY LTD (ACN 131 971 438), County of Gipps, Map Sheet (8231), area of 20 units, for a further term until 27 August 2014. Renewal effective on and from 8 October 2013.

(T08-0129)

Exploration Licence No. 7310, STANDARD IRON PTY LTD (ACN 131 971 438), County of Flinders, Map Sheet (8233), area of 34 units, for a further term until 27 August 2014. Renewal effective on and from 24 October 2013.

(T08-0130)

Exploration Licence No. 7311, STANDARD IRON PTY LTD (ACN 131 971 438), County of Flinders, Map Sheet (8233), area of 42 units, for a further term until 27 August 2014. Renewal effective on and from 8 October 2013.

(T08-0131)

Exploration Licence No. 7312, STANDARD IRON PTY LTD (ACN 131 971 438), County of Urana, Map Sheet (8227), area of 57 units, for a further term until 27 February 2015. Renewal effective on and from 2 October 2013.

(T08-0133)

Exploration Licence No. 7314, STANDARD IRON PTY LTD (ACN 131 971 438), Counties of Mitchell and Urana, Map Sheet (8227), area of 70 units, for a further term until 27 February 2015. Renewal effective on and from 2 October 2013.

(T10-0041)

Exploration Licence No. 7600, GOLD AND COPPER RESOURCES PTY LIMITED (ACN 124 534 863), County of Ashburnham, Map Sheet (8630, 8631), area of 29 units, for a further term until 24 August 2014. Renewal effective on and from 14 October 2013.

(T10-0306)

Exploration Licence No. 7742, COALWORKS LIMITED (ACN 114 702 831), County of Urana, Map Sheet (8126, 8127), area of 23 units, for a further term until 16 May 2015. Renewal effective on and from 21 October 2013.

(T10-0245)

Exploration Licence No. 7829, CARPENTARIA EXPLORATION LIMITED (ACN 095 117 981), Counties of Farnell and Yancowinna, Map Sheet (7134, 7234), area of 50 units, for a further term until 2 September 2016. Renewal effective on and from 25 October 2013.

(10-1302)

Private Lands Lease No. 1267 (Act 1924), QUALITY EARTHS (AUSTRALIA) PTY LTD (ACN 100 865 307), Parish of Gunambill, County of Urana, Map Sheet (8126-4-N, 8127-3-S), area of 32.17 hectares, for a further term until 22 April 2031. Renewal effective on and from 14 October 2013.

The Hon. CHRIS HARTCHER, M.P., Minister for Resources and Energy

REFUSAL OF APPLICATIONS FOR RENEWAL

NOTICE is given that the applications for renewal in respect of the following authorities have been refused:

(07-0277)

Exploration Licence No. 6949, Anthony Gilbert MARTIN, County of Beresford, Map Sheet (8725), area of 29 units. The authority ceased to have effect on 22 October 2013.

(T07-0312)

Exploration Licence No. 7069, Anthony Gilbert MARTIN, County of Beresford, Map Sheet (8725), area of 48 units. The authority ceased to have effect on 22 October 2013.

> The Hon. CHRIS HARTCHER, M.P., Minister for Resources and Energy

WITHDRAWAL OF APPLICATION FOR RENEWAL

NOTICE is given that the application for renewal in respect of the following authority has been withdrawn:

(T04-2654)

Mining Lease No. 1493 (Act 1992), Barry James DOBBS and Karen Mary DOBBS, Parish of Wallangulla, County of

Finch, Map Sheet (8439-2-S), area of 9920 square metres. The authority ceased to have effect on 27 October 2013.

The Hon. CHRIS HARTCHER, M.P., Minister for Resources and Energy

REQUESTED CANCELLATION OF AUTHORITIES AT REQUEST OF HOLDERS

NOTICE is given that the following authorities have been requested to be cancelled:

(06-0106)

Exploration Licence No. 6570 (Act 1992), TIRONZ PTY LIMITED (ACN 118 491 581), County of Richmond and County of Rous, Map Sheet (9539, 9540), area of 22 units. Request of cancellation was received on 28 October 2013.

The Hon. CHRIS HARTCHER, M.P., Minister for Resources and Energy

CANCELLATION OF AUTHORITIES AT REQUEST OF HOLDERS

NOTICE is given that the following authorities have been cancelled:

(06-0106)

Exploration Licence No. 6570, TIRONZ PTY LIMITED (ACN 118 491 581), County of Richmond and County of Rous, Map Sheet (9539, 9540), area of 22 units. Cancellation took effect on 29 October 2013.

(T11-0267)

Exploration Licence No. 7895, CLIFFORD QUARRIES PTY LIMITED (ACN 001 904 874), County of Brisbane, Map Sheet (9034), area of 4 units. Cancellation took effect on 23 October 2013.

(T12-1018)

Exploration Licence No. 7972, ZODIAC RESOURCES PTY LTD (ACN 147 515 839), County of Hawes and County of Vernon, Map Sheet (9235, 9335), area of 99 units. Cancellation took effect on 22 October 2013.

> The Hon. CHRIS HARTCHER, M.P., Minister for Resources and Energy

TRANSFERS

(12 - 3310)

Exploration Licence No. 5645, formerly held by ARGENT MINERALS LIMITED (ACN 124 780 276) has been transferred to ARGENT (KEMPFIELD) PTY LTD (ACN 155 759 550). The transfer was registered on 24 October 2013.

(12 - 3310)

Exploration Licence No. 5748, formerly held by ARGENT MINERALS LIMITED (ACN 124 780 276) has been transferred to ARGENT (KEMPFIELD) PTY LTD (ACN 155 759 550). The transfer was registered on 24 October 2013.

(T08-0069)

Exploration Licence No. 6178, formerly held by GOLD FIELDS AUSTRALASIA PTY LTD (ACN 087 624 600) and CLANCY EXPLORATION LIMITED (ACN 105 578 756) has been transferred to GOLD FIELDS AUSTRALASIA PTY LTD (ACN 087 624 600). The transfer was registered on 24 October 2013.

(T08-0069)

Exploration Licence No. 6328, formerly held by GOLD FIELDS AUSTRALASIA PTY LTD (ACN 087 624 600) and CLANCY EXPLORATION LIMITED (ACN 105 578 756) has been transferred to GOLD FIELDS AUSTRALASIA PTY LTD (ACN 087 624 600). The transfer was registered on 24 October 2013.

(T08-0069)

Exploration Licence No. 6553, formerly held by GOLD FIELDS AUSTRALASIA PTY LTD (ACN 087 624 600) and CLANCY EXPLORATION LIMITED (ACN 105 578 756) has been transferred to GOLD FIELDS AUSTRALASIA PTY LTD (ACN 087 624 600). The transfer was registered on 24 October 2013.

(T08-0069)

Exploration Licence No. 6554, formerly held by GOLD FIELDS AUSTRALASIA PTY LTD (ACN 087 624 600) and CLANCY EXPLORATION LIMITED (ACN 105 578 756) has been transferred to GOLD FIELDS AUSTRALASIA PTY LTD (ACN 087 624 600). The transfer was registered on 24 October 2013.

(T08-0069)

Exploration Licence No. 6662, formerly held by GOLD FIELDS AUSTRALASIA PTY LTD (ACN 087 624 600) and CLANCY EXPLORATION LIMITED (ACN 105 578 756) has been transferred to GOLD FIELDS AUSTRALASIA PTY LTD (ACN 087 624 600). The transfer was registered on 24 October 2013.

(T08-0069)

Exploration Licence No. 6913, formerly held by GOLD FIELDS AUSTRALASIA PTY LTD (ACN 087 624 600) and CLANCY EXPLORATION LIMITED (ACN 105 578 756) has been transferred to GOLD FIELDS AUSTRALASIA PTY LTD (ACN 087 624 600). The transfer was registered on 24 October 2013.

(07-0119)

Exploration Licence No. 6937, formerly held by CLANCY EXPLORATION LIMITED (ACN 105 578 756) has been transferred to GOLD FIELDS AUSTRALASIA PTY LTD (ACN 087 624 600). The transfer was registered on 24 October 2013.

(12-3310)

Exploration Licence No. 7134, formerly held by ARGENT MINERALS LIMITED (ACN 124 780 276) has been transferred to ARGENT (KEMPFIELD) PTY LTD (ACN 155 759 550). The transfer was registered on 24 October 2013.

(T08-0069)

Exploration Licence No. 7200, formerly held by GOLD FIELDS AUSTRALASIA PTY LTD (ACN 087 624 600) and CLANCY EXPLORATION LIMITED (ACN 105 578 756) has been transferred to GOLD FIELDS AUSTRALASIA PTY LTD (ACN 087 624 600). The transfer was registered on 24 October 2013.

(T11-0325)

Exploration Licence No. 7924, formerly held by RENISON CONSOLIDATED MINES NL (ACN 003 049 714) has been transferred to KOKONG HOLDINGS PTY LTD (ACN 008 622 348). The transfer was registered on 17 September 2013.

> The Hon. CHRIS HARTCHER, M.P., Minister for Resources and Energy

EXPIRY

Mining Purposes Lease No. 275 (Act 1973), FIRE OPALS MINING & TRADING CO PTY. LTD., Parish of Wallangulla, County of Finch and Parish of Wallangulla, County of Finch. This title expired on 27 October 2013.

> The Hon. CHRIS HARTCHER, M.P., Minister for Resources and Energy

TRANSFER APPLICATION

NOTICE is given that the following application for transfer has been received:

(13/3664)

Exploration Licence No. 8026, EJ RESOURCES PTY LTD (ACN 157 904 437), to FIFTH ELEMENT EXPLORATION PTY LIMITED (ACN 166 027 327), Counties of Cunningham and Gipps, Map Sheet (8331), area of 38 units. Application for Transfer received on 25 October 2013.

(13/3664)

Exploration Licence No. 8027, EJ RESOURCES PTY LTD (ACN 157 904 437), to FIFTH ELEMENT EXPLORATION PTY LIMITED (ACN 166 027 327), County of Gipps, Map Sheets (8331, 8431, 8430), area of 56 units. Application for Transfer received on 25 October 2013.

(13/3664)

Exploration Licence No. 8140, EJ RESOURCES PTY LTD (ACN 157 904 437), to FIFTH ELEMENT EXPLORATION PTY LIMITED (ACN 166 027 327), Counties of Oxley and Narromine, Map Sheets (8433, 8434, 8533, 8534), area of 76 units. Application for Transfer received on 25 October 2013.

(13/3664)

Exploration Licence No. 8141, EJ RESOURCES PTY LTD (ACN 157 904 437), to FIFTH ELEMENT EXPLORATION PTY LIMITED (ACN 166 027 327), Counties of Lincoln and Gowen, Map Sheets (8633, 8634, 8733, 8734), area of 74 units. Application for Transfer received on 25 October 2013.

The Hon. CHRIS HARTCHER, M.P., Minister for Resources and Energy

PRIMARY INDUSTRIES

FISHERIES MANAGEMENT ACT 1994

FISHERIES MANAGEMENT (AQUACULTURE) REGULATION 2012

Clause 31 (3) – Notice of Granting of Class 1 Aquaculture Lease

THE Minister has granted the following Class 1 Aquaculture Leases:

OL84/061 within the estuary of Wallis Lake, having an area of 0.2577 hectares to SW & NL THOMPSON PTY LTD as Trustee for the Thompson Family Trust of Tuncurry NSW, for a term of 15 years expiring on 22 April 2028.

OL93/002 within the estuary of Wallis Lake, having an area of 0.6912 hectares to SW & NL THOMPSON PTY LTD as Trustee for the Thompson Family Trust of Tuncurry NSW, for a term of 15 years expiring on 22 April 2028.

Clause 33 (4) - Notice of Aquaculture Lease Renewal

THE Minister has renewed the following Class 1 Aquaculture Leases:

OL68/069 within the estuary of the Clyde River, having an area of 1.4992 hectares to ALCOLAC HOLDINGS PTY LIMITED of Batehaven NSW, for a term of 15 years expiring on 30 April 2028.

OL82/219 within the estuary of the Clyde River, having an area of 0.4440 hectares to ALCOLAC HOLDINGS PTY LIMITED of Batehaven NSW, for a term of 15 years expiring on 10 April 2028.

OL68/285 within the estuary of the Clyde River, having an area of 1.9938 hectares to Stefanos PASCHALIDIS of Batemans Bay NSW, for a term of 15 years expiring on 22 July 2028.

OL83/039 within the estuary of the Clyde River, having an area of 2.3815 hectares to Stefanos PASCHALIDIS of Batemans Bay NSW, for a term of 15 years expiring on 4 September 2028.

OL64/085 within the estuary of Tuross Lake, having an area of 2.0850 hectares to Glenn JONES of Tuross Head NSW, for a term of 15 years expiring on 2 April 2028.

OL97/028 within the estuary of the Manning River, having an area of 4.0315 hectares to Gary Ruprecht and Errol Ruprecht of Mitchells Island, NSW, for a term of 15 years expiring on 10 February 2028.

OL64/219 within the estuary of the Manning River, having an area of 1.0879 hectares to CLIFT OYSTERS PTY LTD of Tuncurry NSW, for a term of 15 years expiring on 23 July 2028.

OL68/064 within the estuary of Wallis Lake, having an area of 0.4376 hectares to Gregory Alan CLIFF and Craig Andrew CLIFF of Forster NSW, for a term of 15 years expiring on 21 January 2028.

OL82/066 within the estuary of Wonboyn River, having an area of 0.8533 hectares to Peter FLETCHER of Nullica NSW, for a term of 15 years expiring on 17 August 2028.

OL81/139 within the estuary of the Brunswick River, having an area of 0.1446 hectares to Geoffrey Ian LAWLER

of East Ballina NSW, for a term of 15 years expiring on 23 August 2028.

OL82/093 within the estuary of the Pambula River, having an area of 0.1358 hectares to Andrew John BAKER and Katherine Yvonne BAKER of Pambula Beach NSW, for a term of 15 years expiring on 9 August 2028.

OL83/169 within the estuary of Wallis Lake, having an area of 0.7480 hectares to M S VERDICH & SONS PTY LTD of Forster NSW, for a term of 15 years expiring on 6 October 2028.

OL67/188 within the estuary of Brisbane Water, having an area of 3.6659 hectares to Colin Stanley PHILLIPS of Salt Ash NSW, for a term of 15 years expiring on 15 October 2028.

OL69/156 within the estuary of the Manning River, having an area of 0.6038 hectares to CLIFT OYSTERS PTY LTD of Tuncurry NSW, for a term of 15 years expiring on 20 October 2028.

BILL TALBOT, Director, Aquaculture, Conservation and Marine Parks, Fisheries Division, NSW Department of Primary Industries

FISHERIES MANAGEMENT ACT 1994

Section 8 Notification – Fishing Closure

Mulloway (Argyrosomus japonicus)

I, KATRINA ANN HODGKINSON, M.P., Minister for Primary Industries, pursuant to section 8 of the Fisheries Management Act 1994 ("the Act"), do by this notification:

- 1. prohibit the taking of mulloway (*Argyrosomus japonicus*) from ocean waters, by any method, by endorsement holders in the Ocean Trap and Line Fishery, Ocean Trawl Fishery and Lobster Fishery except when the mulloway (*Argyrosomus japonicus*) has an overall length of 70 cm or greater.
- 2. prohibit the taking of mulloway (*Argyrosomus japonicus*) from ocean waters, by any method, by endorsement holders in the Ocean Hauling Fishery, except when the mulloway (*Argyrosomus japonicus*) has an overall length of 70 cm or greater and the conditions in Schedule 1 are complied with.
- 3. prohibit the taking of mulloway (*Argyrosomus japonicus*) from estuarine waters, by any method, by endorsement holders in the Estuary General Fishery, except when:
 - (a) the mulloway (*Argyrosomus japonicus*) has an overall length of 70 cm or greater;
 - (b) in the case of a person who is the holder of the meshing endorsements in the Estuary General Fishery, the conditions in Schedule 2 are complied with.
- 4. prohibit the taking of mulloway (*Argyrosomus japonicus*) from all waters, by any method, by recreational fishers, except when the mulloway (*Argyrosomus japonicus*) has an overall length of 70 cm or greater and the conditions in Schedule 3 are complied with.

SCHEDULE 1

Conditions

Endorsement holders must not take or be in possession of more than 500 kg whole weight of mulloway (*Argyrosomus japonicus*) on each day.

SCHEDULE 2

Conditions

Meshing endorsement holders must not take or be in possession of more than 10 mulloway (*Argyrosomus japonicus*) that have an overall length of between 45 cm and 70 cm on each day.

SCHEDULE 3

Conditions

Recreational fishers must not take or be in possession of more than 2 mulloway (*Argyrosomus japonicus*) on each day.

In this notification:

"*Estuary General Fishery*" means the share management fishery of that name, as described in Schedule 1 to the Act.

"Ocean Hauling Fishery" means the share management fishery of that name, as described in Schedule 1 to the Act.

"Ocean Trawl Fishery" means the share management fishery of that name, as described in Schedule 1 to the Act.

"Ocean Trap and Line Fishery" means the share management fishery of that name, as described in Schedule 1 to the Act.

"Lobster Fishery" means the share management fishery of that name, as described in Schedule 1 to the Act.

"recreational fisher" means a fisher who takes fish by any method, otherwise than for sale.

This fishing closure is effective for a period of five (5) years commencing on publication of this notification, unless sooner amended or revoked.

Dated this 16th day of October 2013.

KATRINA ANN HODGKINSON, M.P., Minister for Primary Industries

LANDS

ARMIDALE CROWN LANDS OFFICE 108 Faulkner Street (PO Box 199A), Armidale NSW 2350 Phone: (02) 6770 3100 Fax (02) 6771 5348

ROADS ACT 1993

ORDER

Transfer of Crown Roads to a Council

IN pursuance of the provisions of section 151, Roads Act 1993, the Crown public roads specified in each Schedule 1 are transferred to the Roads Authority specified in the corresponding Schedule 2 hereunder, as from the date of publication of this notice and as from that date, the roads specified in each Schedule 1, cease to be Crown public roads.

ANDREW STONER, M.P., Minister for Regional Infrastructure and Services

SCHEDULE 1

Parish and Town – Glen Innes; County – Gough; Land District – Glen Innes; L.G.A. – Glen Innes Severn

Crown lane, 10.06m wide and var. at Glen Innes, as shown by solid black shading on the diagram hereunder.



SCHEDULE 2

Roads Authority: Glen Innes Severn Council. File No.: 12/08316. W524022.

Council's Reference: Malcolm Donnelly.

NOTICE OF PURPOSE OTHER THAN THE DECLARED PURPOSE PURSUANT TO SECTION 34A(2) OF THE CROWN LANDS ACT 1989

PURSUANT to section 34A(2)(b) of the Crown Lands Act 1989, the Crown reserve with the declared public purpose specified in Column 2 of the Schedules, is to be used or occupied for a purpose other than the declared purpose specified in Column 1 of the Schedules.

ANDREW STONER, M.P., Minister for Regional Infrastructure and Services

Column 2

Column 2

SCHEDULE 1

Column 1

Access for Mineral Prospecting (Relevant Interest – Issue of S34A Licence 520249). Reserve No.: 95978. Public Purpose: Future public requirements. Notified: 11 June 1982.

File No.: 13/12761.

Reserve No.: 56146.

Public Purpose: Generally.

Notified: 11 May 1923.

SCHEDULE 2

Column 1

Access (Relevant Interest – Section 34A Licence – RI 514208. File No.: 13/09969). Car Parking (Relevant Interest – Section 34A Licence – RI 514208. File No.: 13/09969). Pump and Pipeline (Relevant Interest – RI514993. File No.: 13/10824).

SCHEDULE 3

Column 1

Pump and Pipeline (Relevant Interest – RI514993). Column 2 Reserve No.: 1011268. Public Purpose: Future public requirements. Notified: 3 February 2006. File No.: 13/10824.

DUBBO CROWN LANDS OFFICE 45 Wingewarra Street (PO Box 1840), Dubbo NSW 2830 Phone: (02) 6883 3300 Fax: (02) 6884 2067

NOTICE OF PURPOSE OTHER THAN THE DECLARED PURPOSE PURSUANT TO SECTION 34A(2) OF THE CROWN LANDS ACT 1989

PURSUANT to section 34A(2)(b) of the Crown Lands Act 1989, the Crown reserve with the declared public purpose specified in Column 2 of the Schedule, is to be used or occupied for a purpose other than the declared purpose specified in Column 1 of the Schedule.

ANDREW STONER, M.P., Minister for Regional Infrastructure and Services

SCHEDULE

Column 1

Grazing (Relevant Interest – S34A Licence – RI 514211).

Column 2 Reserve No.: 750766. Public Purpose: Future public requirements. Notified: 29 June 2007. File No.: 13/09408.

APPOINTMENT OF TRUST BOARD MEMBERS

PURSUANT to section 93 of the Crown Lands Act 1989, the persons whose names are specified in Column 1 of the Schedule hereunder, are appointed for the terms of office specified, as members of the trust board for the reserve trust specified opposite thereto in Column 2, which has been established and appointed as trustee of the reserve referred to opposite thereto in Column 3 of the Schedule.

ANDREW STONER, M.P.,

Minister for Regional Infrastructure and Services

SCHEDULE

Column 1 Column 2 Aimee Maree Leadville CURTIS Recreation (new member) Reserve Trust. James Richard CURTIS (new member). Stuart CURTIS (re-appointment). Janice Joyce OWEN (re-appointment). Elizabeth Denise WHACKETT (re-appointment).

Column 3 Dedication No.: 520079. Public Purpose: Public recreation. Notified: 17 October 1896. File No.: 08/2207.

Term of Office

For a term commencing 5 December 2013 and expiring 4 December 2018.

GOULBURN OFFICE 159 Auburn Street, Goulburn NSW 2580 (PO Box 2215, Dangar NSW 2309) Phone: (02) 4824 3700 Fax: (02) 4822 4287

ROADS ACT 1993

ORDER

Transfer of Crown Road to a Council

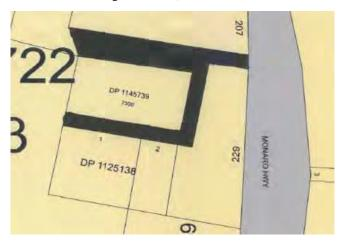
IN pursuance of the provisions of section 151 of the Act, the Crown road specified in Schedule 1 is transferred to the roads authority specified in Schedule 2 hereunder, as from the date of publication of this notice and as from that date the road specified in Schedule 1 ceases to be a Crown road.

> ANDREW STONER, M.P., Minister for Regional Infrastructure and Services

SCHEDULE 1

Parish – Michelago; County – Beresford; Land District – Cooma; L.G.A. – Cooma-Monaro Shire.

Description: Crown roads south of Lot 207, DP 750549 and east and south of Lot 7003, DP 1145739 (as shown by black colour in diagram below).



SCHEDULE 2

Roads Authority: Cooma-Monaro Shire Council.

Council Reference: RO/ROA/19.

Reference: 13/14516.

GRAFTON OFFICE 49-51 Victoria Street, Grafton NSW 2460 (PO Box 2185, Dangar NSW 2309) Phone: 1300 886 235 Fax: (02) 6642 5375

ROADS ACT 1993

ORDER

Correction of Defective Instrument

AS per the notification of Notification of Closing of a Road which appeared in *New South Wales Government Gazette* dated 25 October, 2013, Folio 4587, part of the description is hereby amended. Under heading of "Description" the words "Lot 1, DP 118348" are deleted and replaced with the words "Lot 1, DP 1188348".

File No.: AE06 H 119.

NOTIFICATION OF CLOSING OF A ROAD

IN pursuance of the provisions of the Roads Act 1993, the road hereunder described is closed and the lands comprised therein cease to be public road and the rights of passage and access that previously existed in relation to the road is extinguished. Upon closing, title to the land, comprising the former public road, vests in the body specified in the Schedule hereunder.

ANDREW STONER, M.P., Minister for Regional Infrastructure and Services

Description

Parish – Greenbah; County – Courallie; Land District – Moree; L.G.A. – Moree Plains

Road Closed: Lot 1, DP 1188530.

File No.: 07/5368.

Schedule

On closing, the land within Lot 1, DP 1188530 remains vested in the State of New South Wales as Crown land.

Description

Parish – Wingham; County – Macquarie; Land District – Taree; L.G.A. – Greater Taree

Road Closed: Lot 1, DP 1189430.

File No.: 07/6124.

Schedule

On closing, the land within Lot 1, DP 1189430 remains vested in the State of New South Wales as Crown land.

Description

Parish – Loadstone; County – Rous; Land District – Casino; L.G.A. – Kyogle

Road Closed: Lot 1, DP 1187930.

File No.: 12/00562.

Schedule

On closing, the land within Lot 1, DP 1187930 remains vested in the State of New South Wales as Crown land.

Description

Parish – Stratheden; County – Rous; Land District – Casino; L.G.A. – Kyogle Road Closed: Lot 1, DP 1187942.

File No.: 07/3935.

Schedule

On closing, the land within Lot 1, DP 1187942 remains vested in the State of New South Wales as Crown land.

Description

Parishes – St Clair and Tia; County – Vernon; Land District – Walcha; L.G.A. – Walcha Road Closed: Lot 1, DP 1188629 and Lot 2, DP 1188630. File No.: AE07 H 89.

Schedule

On closing, the land within Lot 1, DP 1188629 and Lot 2, DP 1188630 remains vested in the State of New South Wales as Crown land.

Description

Parish – Duval; County – Sandon; Land District – Armidale; L.G.A. – Armidale Dumaresq Road Closed: Lot 1, DP 1188553.

File No.: 07/4480.

Schedule

On closing, the land within Lot 1, DP 1188553 remains vested in the State of New South Wales as Crown land.

Description

Parish – Congi; County – Inglis; Land District – Armidale; L.G.A. – Walcha Road Closed: Lot 1, DP 1188631.

File No.: 10/03978.

Schedule

On closing, the land within Lot 1, DP 1188631 remains vested in the State of New South Wales as Crown land.

Description

Parish – Mullumbimby; County – Rous; Land District – Murwillumbah; L.G.A. – Byron Road Closed: Lot 1, DP 1189358.

File No.: 13/11613.

Schedule

On closing, the land within Lot 1, DP 1189358 remains vested in the State of New South Wales as Crown land.

Description

Parish – Jasper; County – Rous; Land District – Lismore; L.G.A. – Byron

Road Closed: Lot 1, DP 1189818. File No.: GF06 H 335.

Schedule

On closing, the land within Lot 1, DP 1189818 remains vested in the State of New South Wales as Crown land.

Description

Parish – Glen Innes; County – Gough; Land District – Glen Innes; L.G.A. – Glen Innes Severn Shire

Road Closed: Lot 2, DP 1190097.

File No.: 08/10674.

Schedule

On closing, the land within Lot 2, DP 1190097 remains vested in the State of New South Wales as Crown land.

Description

Parish – Lowry; County – Hawes; Land District – Walcha; L.G.A. – Walcha

Road Closed: Lot 4, DP 1188381 (subject to easement/ right of carriageway created by Deposited Plan 1188381).

File No.: 07/4450.

Schedule

On closing, the land within Lot 4, DP 1188381 remains vested in the State of New South Wales as Crown land.

Description

Parish – Nullum; County – Rous; Land District – Murwillumbah; L.G.A. – Tweed

Road Closed: Lot 2, DP 1189053.

File No.: 07/5167.

Schedule

On closing, the land within Lot 2, DP 1189053 remains vested in the State of New South Wales as Crown land.

Description

Parish – Copmanhurst; County – Clarence; Land District – Grafton; L.G.A. – Clarence Valley

Road Closed: Lot 1, DP 1188496.

File No.: GF05 H 953.

Schedule

On closing, the land within Lot 1, DP 1188496 remains vested in the State of New South Wales as Crown land.

ROADS ACT 1993

ORDER

Transfer of Crown Roads to a Council

IN pursuance of the provisions of section 151, Roads Act 1993, the Crown public roads specified in each Schedule 1 are transferred to the Roads Authority specified in the corresponding Schedule 2 hereunder, as from the date of publication of this notice and as from that date, the roads specified in each Schedule 1, cease to be Crown public roads.

ANDREW STONER, M.P., Minister for Regional Infrastructure and Services

SCHEDULE 1

Village of Drake; Parish – West Fairfield; County – Drake; Land District – Casino; L.G.A. – Tenterfield

Crown road 20.115m wide and var. known as Carrington Street, at Drake, as shown by solid black shading on the diagram hereunder.



SCHEDULE 2

Roads Authority: Tenterfield Shire Council. File No.: 12/08303. W523194. Council's Reference: DR/SMW.

NOTICE OF PURPOSE OTHER THAN THE DECLARED PURPOSE PURSUANT TO SECTION 34A(2) OF THE CROWN LANDS ACT 1989

PURSUANT to section 34A(2)(b) of the Crown Lands Act 1989, the Crown reserve with the declared public purpose specified in Column 2 of the Schedules, is to be used or occupied for a purpose other than the declared purpose specified in Column 1 of the Schedules.

ANDREW STONER, M.P., Minister for Regional Infrastructure and Services

SCHEDULE 1

Column 1Column 2Grazing (Relevant Interest –
Section 34AReserve No.: 30810.
Public Purpose: Access.
Notified: 7 April 1900.
File No.: 13/12478.

SCHEDULE 2

Column 1 Access (Relevant Interest – Section 34A Licence – RI 514208). Car Parking (Relevant Interest – Section 34A Licence – RI 514208). ULE 2 *Column 2* Reserve No.: 140091. Public Purpose:

Public Purpose: Accommodation. Notified: 25 August 1995. File No.: 13/09969.

SCHEDULE 3

Column 2

Column 1 Encroachments (Relevant Interest – S34A Licence – RI 511023). Landscaping (Relevant Interest – S34A Licence – RI 511023).

Reserve No.: 755695. Public Purpose: Future public requirements. Notified: 29 June 2007. File No.: 13/03625.

SCHEDULE 4

Column 1
Jetty (Relevant Interest –
S34A Licence – RI 511504).

Column 2 Reserve No.: 1011748. Public Purpose: Regional requirements. Notified: 18 August 2006. File No.: 13/04224.

GRIFFITH OFFICE 2nd Floor, Griffith City Plaza, 120–130 Banna Avenue (PO Box 1030), Griffith NSW 2680 Phone: (02) 6960 3600 Fax: (02) 6962 5670

REVOCATION OF RESERVATION OF CROWN LAND

PURSUANT to section 90 of the Crown Lands Act 1989, the reservation of Crown land specified in Column 1 of the Schedules hereunder, are revoked to the extent specified opposite thereto in Column 2 of the Schedules.

ANDREW STONER, M.P., Minister for Regional Infrastructure and Services

SCHEDULE 1

Column 1

Column 2

Land District: Narrandera. Local Government Area: Carrathool. Locality: Rankin Springs. Reserve No.: 751690. Public Purpose: Future public requirements. Notified: 29th June 2007. File No.: 12/03780.

Land District: Narrandera.

Local Government Area:

Locality: Rankin Springs. Reserve No.: 60322.

Public Purpose: Rubbish depot. Notified: 2nd March 1928. File No.: 12/03780.

Lots 50 and 53, DP No. 751690, Parish Conapaira, County Cooper.

SCHEDULE 2

Column 1

Carrathool.

Column 2 Lot 51, DP No. 751690, Parish Conapaira, County

Cooper.

HAY OFFICE 126 Lachlan Street (PO Box 182), Hay NSW 2711 Phone: (02) 6990 1800 Fax: (02) 6993 1135

NOTIFICATION OF CLOSING OF A ROAD

IN pursuance of the provisions of the Roads Act 1993, the road hereunder described is closed and the lands comprised therein cease to be public road and the rights of passage and access that previously existed in relation to the road is extinguished. Upon closing, title to the land, comprising the former public road, vests in the body specified in the Schedule hereunder.

> ANDREW STONER, M.P., Minister for Regional Infrastructure and Services

> > Description

Parishes – Gillenbah and Wood; County – Mitchell; Land District – Narrandera; L.G.A. – Narrandera

Road Closed: Lots 1-2, DP 1178519.

File No.: 10/14415.

Schedule

On closing, the land within Lots 1-2, DP 1178519 remains vested in the State of New South Wales as Crown land.

NOTICE OF PURPOSE OTHER THAN THE DECLARED PURPOSE PURSUANT TO SECTION 34A(2) OF THE CROWN LANDS ACT 1989

PURSUANT to section 34A(2)(b) of the Crown Lands Act 1989, the Crown reserve with the declared public purpose specified in Column 2 of the Schedules, is to be used or occupied for a purpose other than the declared purpose specified in Column 1 of the Schedules.

ANDREW STONER, M.P.,

Minister for Regional Infrastructure and Services

SCHEDULE 1

Column 2

Pump and Pipeline (Relevant Interest – Section 34A Licence – RI 514874). Reserve No.: 1011549. Public Purpose: Environmental protection, public recreation, rural services, tourist facilities and services and community services. Notified: 5 May 2006.

File No.: 13/10910.

Column 2

SCHEDULE 2

Column 1

Column 1

Environmental Protection and Sustainable Grazing (Relevant Interest – Section 34A Licence – RI 519928). Reserve No.: 1028309. Public Purpose: Nature conservation. Notified: 2 July 2010. File No.: 13/12530.

MAITLAND OFFICE 141 Newcastle Road, East Maitland NSW 2323 (PO Box 2215, Dangar NSW 2309) Phone: (02) 1300 886 235 Fax: (02) 4934 2252

ROADS ACT 1993

ORDER

Transfer of a Crown Road to a Council

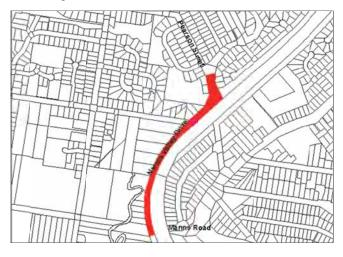
IN pursuance of the provisions of section 151, Roads Act 1993, the Crown road specified in Schedule 1 is transferred to the Roads Authority specified in Schedule 2 hereunder, as from the date of publication of this notice and as from that date, the road specified in Schedule 1 ceases to be a Crown road.

ANDREW STONER, M.P., Minister for Regional Infrastructure and Services

SCHEDULE 1

Parish – Gosford; County – Northumberland; Land District – Gosford; Local Government Area – Gosford

The Crown section of public road being part of Narara Valley Drive, Narara, approximately 24m wide and 670m in length, from Pearson Street to Manns Road (as highlighted in the diagram below).





SCHEDULE 2

Roads Authority: Gosford Council.

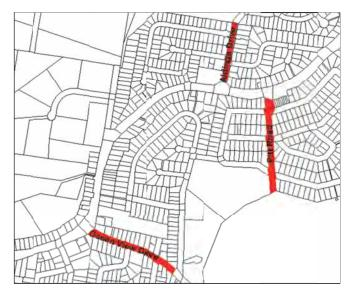
Council's Reference: 10591788.

Lands File Reference: 13/13387.

SCHEDULE 1

Parish – Kincumber; County – Northumberland; Land District – Gosford; Local Government Area – Gosford

The Crown section of public road being Ocean View Drive, Aldinga Drive and Pitt Road at Wamberal (as highlighted in the diagram below).





SCHEDULE 2

Roads Authority: Gosford Council.

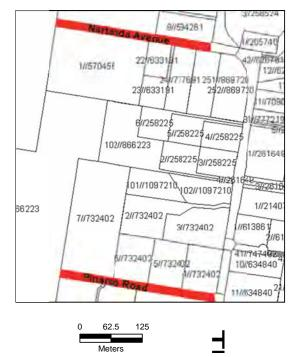
Council's Reference: 10591788.

Lands File References: 13/13390, 13/13391 and 13/13393.

SCHEDULE 1

Parish – Kincumber; County – Northumberland; Land District – Gosford; Local Government Area – Gosford

The Crown section of public road Pinaroo Road, Wamberal, approximately 20.115m wide and 402m in length, and Nartanda Avenue, Wamberal, approximately 20.115m wide and 399m in length (as highlighted in the diagram below).



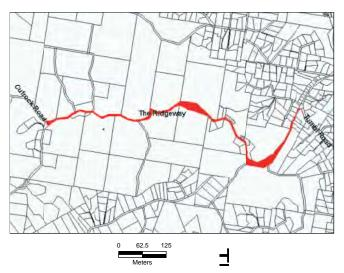
SCHEDULE 2

Roads Authority: Gosford Council. Council's Reference: 10591788. Lands File References: 13/13394 and 13/13395.

SCHEDULE 1

Parish – Tuggerah; County – Northumberland; Land District – Gosford; Local Government Area – Gosford

The Crown section of public road being The Ridgeway, Lisarow (from Tumbi Road to eastern end of Cutrock Road), variable width and approximately 4.435km in length (as highlighted in the diagram below).



SCHEDULE 2 Roads Authority: Gosford Council. Council's Reference: 10591788. Lands File Reference: 13/13396.

SCHEDULE 1

Parish – Kincumber; County – Northumberland; Land District – Gosford; Local Government Area – Gosford

The Crown section of public road being Whalan Avenue at Forresters Beach, approximately 19.75m wide and approximately 314m in length, from The Entrance Road to North Scenic Road (as highlighted in the diagram below).



SCHEDULE 2 Roads Authority: Gosford City Council. Council's Reference: 10591788. Lands File Reference: 13/13397.

MOREE OFFICE Frome Street (PO Box 388), Moree NSW 2400 Phone: (02) 6752 5055 Fax: (02) 6752 1707

NOTICE OF PURPOSE OTHER THAN THE DECLARED PURPOSE PURSUANT TO SECTION 34A(2) OF THE CROWN LANDS ACT 1989

PURSUANT to section 34A(2)(b) of the Crown Lands Act 1989, the Crown reserve with the declared public purpose specified in Column 2 of the Schedules, is to be used or occupied for a purpose other than the declared purpose specified in Column 1 of the Schedules.

ANDREW STONER, M.P., Minister for Regional Infrastructure and Services

SCHEDULE 1

Column 1

Column 2

Dam (Relevant Interest – Section 34A Licence – RI 519706). Grazing (Relevant Interest – Section 34A Licence – RI 519706). Reserve No.: 750476. Public Purpose: Future public requirements. Notified: 29 June 2007. File No.: 13/12442.

SCHEDULE 2

Column 1

Column 2

Water Storage (Relevant Interest – Section 34A Licence – RI 516723). Cultivation (Relevant Interest – Section 34A Licence – RI 516723).

Reserve No.: 39104. Public Purpose: Travelling stock. Notified: 19 April 1905. File No.: 13/11275.

SCHEDULE 3

Column 1

Grazing (Relevant Interest – Issue of S34A Licence 518074). *Column 2* Reserve No.: 756021. Public Purpose: Future public requirements. Notified: 29 June 2007. File No.: 13/11980.

NEWCASTLE OFFICE 437 Hunter Street, Newcastle NSW 2300 (PO Box 2215, Dangar NSW 2309) Phone: (02) 1300 886 235 Fax: (02) 4925 3517

NOTIFICATION OF CLOSING OF A ROAD

IN pursuance of the provisions of the Roads Act 1993, the road hereunder described is closed and the lands comprised therein cease to be public road and the rights of passage and access that previously existed in relation to the road is extinguished. Upon closing, title to the land, comprising the former public road, vests in the body specified in the Schedule hereunder.

ANDREW STONER, M.P.,

Minister for Regional Infrastructure and Services

Description

Parish – Gulgong; County – Phillip; Land District – Mudgee; L.G.A. – Mid-Western Regional

Road Closed: Lot 3, DP 1189235.

File No.: 11/03407.

Schedule

On closing, the land within Lot 3, DP 1189235 becomes vested in the State of New South Wales as Crown Land.

Council's Reference: W404531.

Description

Parishes – Thurgoona and Bowna; County – Goulburn; Land District – Albury; L.G.A. – Albury

Road Closed: Lot 4, DP 1186208.

File No.: 12/06211:JT.

Schedule

On closing, the land within Lot 4, DP 1186208 remains vested in the State of New South Wales as Crown land.

Description

Parishes – Turribung and Algalah; County – Narromine; Land District – Dubbo; L.G.A. – Narromine

Road Closed: Lots 1 and 2, DP 1182049 (subject to right of carriageway created by Deposited Plan DP 1182049).

File Nos: 10/00476 and 10/00477.

Schedule

On closing, the land within Lots 1 and 2, DP 1182049 remains vested in the State of New South Wales as Crown land.

Description

Parish – Beablebar; County – Oxley; Land District – Nyngan; L.G.A. – Warren

Road Closed: Lot 1, DP 1189606.

File No.: 09/11548.

Schedule

On closing, the land within Lot 1, DP 1189606 remains vested in the State of New South Wales as Crown land.

Description

Parish – St Luke; County – Cumberland; Land District – Metropolitan; L.G.A. – Fairfield

Road Closed: Lot 1, DP 1178116 subject to an easement for services and restriction on the use of land created by Deposited Plan DP 1178116.

File No.: MN05 H 112.

Schedule

On closing, the land within Lot 1, DP 1178116 remains vested in Fairfield City Council as operational land for the purposes of the Local Government Act 1993.

Council Reference: 12/03122.

Description

Parish – Balabla; County – Bland; Land District – Young; L.G.A. – Young

Road Closed: Lot 2, DP 1175005.

File No.: 10/06792 : BA.

Schedule

On closing, the land within Lot 2, DP 1175005 remains vested in the State of New South Wales as Crown land.

Description

Parish – Bombala; County – Wellesley; Land District – Bombala; L.G.A. – Bombala

Road Closed: Lots 2-3, DP 1189304.

File No.: 12/02931.

Schedule

On closing, the land within Lots 2-3, DP 1189304 remains vested in the State of New South Wales as Crown land.

Description

Parish – Cullen Bullen; County – Roxburgh; Land District – Lithgow; L.G.A. – Lithgow

Road Closed: Lot 1, DP 1188282 (subject to easement for transmission line; easement for overhead power lines; easement for access created by Deposited Plan DP 1188282).

File No.: 09/11870.

Schedule

On closing, the land within Lot 1, DP 1188282 remains vested in the State of New South Wales as Crown land.

Description

Parish – Mount Lawson; County – Georgiana; Land District – Bathurst; L.G.A. – Oberon

Road Closed: Lots 1-3, DP 1189063.

File No.: CL/00675.

Schedule

On closing, the land within part Lot 2, DP 1189063 and Lot 3, DP 1189063 remains vested in the State of New South Wales as Crown land.

On closing, the land within Lot 1, DP 1189063 and part Lot 2, DP 1189063 becomes vested in the State of New South Wales as Crown Land.

Council's Reference: E31.6.2.

Description

Parish – Martindale; County – Hunter; Land District – Muswellbrook; L.G.A. – Muswellbrook

Road Closed: Lot 1, DP 1190084.

File No.: MD05 H 98.

Schedule

On closing, the land within Lot 1, DP 1190084 remains vested in the State of New South Wales as Crown land.

Description

Parish – Caledonia; County – Lincoln; Land District – Dubbo; L.G.A. – Dubbo

Road Closed: Lot 1, DP 1189087.

File No.: DB05 H 540.

Schedule

On closing, the land within Lot 1, DP 1189087 remains vested in the State of New South Wales as Crown land.

NOTICE OF PUBLIC PURPOSE PURSUANT TO SECTION 34A (2) (B) OF THE CROWN LANDS ACT 1989

PURSUANT to section 34A(2)(b) of the Crown Lands Act 1989, the Crown reserve specified in Column 1 of the Schedule is to be occupied for the additional purpose specified in Column 2 of the Schedule.

> ANDREW STONER, M.P., Minister for Regional Infrastructure and Services

> > Column 2

SCHEDULE

Column 1

Reserve No.: 180061. Public Purpose: Community purposes and public recreation. Notified: 16 April 1993. Parish: Coolangatta. County: Camden. Communication facilities.

NOWRA OFFICE 5 O'Keefe Avenue (PO Box 309), Nowra NSW 2541 Phone: (02) 4428 9100 Fax: (02) 4421 2172

NOTIFICATION OF CLOSING OF A ROAD

IN pursuance of the provisions of the Roads Act 1993, the road hereunder described is closed and the lands comprised therein cease to be public road and the rights of passage and access that previously existed in relation to the road is extinguished. Upon closing, title to the land, comprising the former public road, vests in the body specified in the Schedule hereunder.

> ANDREW STONER, M.P., Minister for Regional Infrastructure and Services

> > Description

Parish – Cambewarra; County – Camden; Land District – Nowra; L.G.A. – Shoalhaven

Road Closed: Lot 2, DP 1186877.

File No.: NA06 H 98.

Schedule

On closing, the land within Lot 2, DP 1186877 remains vested in the State of New South Wales as Crown land.

Description

Parish – Kiamma; County – Georgiana; Land District – Crookwell; L.G.A. – Upper Lachlan Shire

Road Closed: Lot 1, DP 1186207.

File No.: 10/05178.

Schedule

On closing, the land within Lot 1, DP 1186207 remains vested in the State of New South Wales as Crown land.

NOTICE OF PURPOSE OTHER THAN THE DECLARED PURPOSE PURSUANT TO SECTION 34A(2) OF THE CROWN LANDS ACT 1989

PURSUANT to section 34A(2)(b) of the Crown Lands Act 1989, the Crown reserve with the declared public purpose specified in Column 2 of the Schedules, is to be used or occupied for a purpose other than the declared purpose specified in Column 1 of the Schedules.

ANDREW STONER, M.P.,

Minister for Regional Infrastructure and Services

SCHEDULE 1

Column 2

Boatshed (Relevant Interest – Section 34A Licence – RI 492298). Oyster Farming Activities (Relevant Interest – Section 34A Licence – RI 492298). Ramp (Relevant Interest – Section 34A Licence – RI 492298).

Column 1

Reserve No.: 752137. Public Purpose: Future public requirements. Notified: 29 June 2007. File No.: 11/12736.

SCHEDULE 2

Column 2

Column 1 Festival (Relevant Interest – Section 34A Licence – RI 521687).

Reserve No.: 755967. Public Purpose: Future public requirements. Notified: 29 June 2007. File No.: 13/13474.

SCHEDULE 3

Column 1	Column 2
Festival (Relevant Interest –	Reserve No.: 1011528.
Section 34A	Public Purpose: Access and
Licence – RI 521687).	public requirements,
	tourism purposes and
	environmental and
	heritage conservation.
	Notified: 9 June 2006.
	File No.: 13/13474.

Note: Existing reservations under the Crown Lands Act are not revoked.

ORANGE OFFICE 92 Kite Street (PO Box 2146), Orange NSW 2800 Phone: (02) 6391 4300 Fax: (02) 6362 3896

NOTICE OF PURPOSE OTHER THAN THE DECLARED PURPOSE PURSUANT TO SECTION 34A(2) OF THE CROWN LANDS ACT 1989

PURSUANT to section 34A(2)(b) of the Crown Lands Act 1989, the Crown reserve with the declared public purpose specified in Column 2 of the Schedules, is to be used or occupied for a purpose other than the declared purpose specified in Column 1 of the Schedules.

ANDREW STONER, M.P., Minister for Regional Infrastructure and Services

SCHEDULE 1

Column 1

Column 2

Environmental Protection and Sustainable Grazing (Relevant Interest – Section 34A Licence – RI 520438). Reserve No.: 94787. Public Purpose: Future public requirements. Notified: 15 May 1981. File No.: 13/12739.

SCHEDULE 2

Column 1

Environmental Protection and Sustainable Grazing (Relevant Interest – RI515688).

Column 2

Reserve No.: 755769. Public Purpose: Future public requirements. Notified: 29 June 2007. File No.: 13/10083.

NEW SOUTH WALES GOVERNMENT GAZETTE No. 147

Column 1

Land District: Tamworth.

Local Government Area:

Tamworth Regional.

public requirements.

Notified: 29 June 2007.

File No.: 12/03905.

Reserve No.: 753848. Public Purpose: Future

Locality: North Tamworth.

MWORTH OFFICE

TAMWORTH OFFICE 25-27 Fitzroy Street (PO Box 535), Tamworth NSW 2340 Phone: (02) 6764 5100 Fax: (02) 6766 3805

NOTIFICATION OF CLOSING OF A ROAD

IN pursuance of the provisions of the Roads Act 1993, the road hereunder described is closed and the lands comprised therein cease to be public road and the rights of passage and access that previously existed in relation to the road is extinguished. Upon closing, title to the land, comprising the former public road, vests in the body specified in the Schedule hereunder.

> ANDREW STONER, M.P., Minister for Regional Infrastructure and Services

> > Description

Parishes – Gill; County – Inglis; Land District – Tamworth; L.G.A. – Tamworth Regional

Road Closed: Lots 1-2, DP 1160551.

File No.: 08/1180.

Schedule

On closing, the land within Lots 1-2, DP 1160551 remains vested in the State of New South Wales as Crown land.

Description

Parish – Gunnadilly; County – Buckland; Land District – Quirindi; L.G.A. – Liverpool Plains

Road Closed: Lot 1, DP 1187352.

File No.: 10/14094.

Schedule

On closing, the land within Lot 1, DP 1187352 remains vested in the State of New South Wales as Crown land.

Description

Parish – Tarpoly; County – Darling; Land District – Tamworth; L.G.A. – Tamworth Regional

Road Closed: Lot 1, DP 1182285.

File No.: 08/1941.

Schedule

On closing, the land within Lot 1, DP 1182285 remains vested in the State of New South Wales as Crown land.

Description

Parishes – Hobden and Tarpoly; County – Darling; Land District – Tamworth; L.G.A. – Tamworth Regional

Road Closed: Lot 1, DP 1187347.

File No.: TH05 H 291.

Schedule

On closing, the land within Lot 1, DP 1187347 remains vested in the State of New South Wales as Crown land.

Description

Parish – Namoi; County – Darling; Land District – Tamworth; L.G.A. – Gunnedah

Road Closed: Lot 1, DP 1187348.

File No.: 08/1184.

Schedule

On closing, the land within Lot 1, DP 1187348 remains vested in the State of New South Wales as Crown land.

REVOCATION OF RESERVATION OF CROWN LAND

PURSUANT to section 90 of the Crown Lands Act 1989, the reservation of Crown land specified in Column 1 of the Schedule hereunder, is revoked to the extent specified opposite thereto in Column 2 of the Schedule.

ANDREW STONER, M.P., Minister for Regional Infrastructure and Services

SCHEDULE

Column 2

The part being Lots 39-40, 50-55, 67, 69 and 72-75, DP No. 1161239, Parish Tamworth, County Inglis.

TAREE OFFICE 98 Victoria Street (PO Box 440), Taree NSW 2430 Phone: (02) 6591 3500 Fax: (02) 6552 2816

ROADS ACT 1993

ORDER

Transfer of Crown Road to a Council

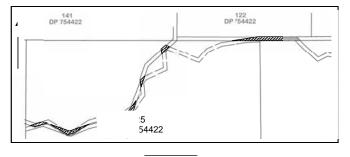
IN pursuance of the provisions of section 151, Roads Act 1993, the Crown road specified in Schedule 1 is transferred to the roads authority specified in Schedule 2 hereunder, as from the date of publication of this notice and as from that date the road specified in Schedule 1 ceases to be a Crown road.

ANDREW STONER, M.P., Minister for Regional Infrastructure and Services.

SCHEDULE 1

Parish – Killawarra; County – Macquarie; Land District – Taree; Locality – Dollys Flat; Local Government Area – Greater Taree City Council

Crown public road as indicated by black hatching on diagram below.



SCHEDULE 2

Roads Authority: Greater Taree City Council. File No.: TE03 H 237.

NOTIFICATION OF CLOSING OF PUBLIC ROAD

IN pursuance of the provisions of the Roads Act 1993, the road hereunder described is closed and the land comprised therein ceases to be a public road and the rights of passage and access that previously existed in relation to the road are extinguished.

> ANDREW STONER, M.P., Minister for Regional Infrastructure and Services.

Description

Land District – Kempsey; Local Government Area – Kempsey Shire Council

Road Closed: Lot 1, DP 1186675 at Dondingalong, Parish Kalateenee, County Dudley.

File No.: 12/03486.

Note: On closing, the land within Lot 1, DP 1186675 remains vested in Kempsey Shire Council as operational land for the purposes of the Local Government Act 1993.

Council Reference: LA7531.

WAGGA WAGGA OFFICE

Corner Johnston and Tarcutta Streets (PO Box 60), Wagga Wagga NSW 2650 Phone: (02) 6937 2700 Fax: (02) 6921 1851

NOTICE OF PURPOSE OTHER THAN THE DECLARED PURPOSE PURSUANT TO SECTION 34A(2) OF THE CROWN LANDS ACT 1989

PURSUANT to section 34A(2)(b) of the Crown Lands Act 1989, the Crown reserve with the declared public purpose specified in Column 2 of the Schedules, is to be used or occupied for a purpose other than the declared purpose specified in Column 1 of the Schedules.

ANDREW STONER, M.P., Minister for Regional Infrastructure and Services

SCHEDULE 1

Column 1

Column 2

Environmental Protection and Sustainable Grazing (Relevant Interest – Section 34A Licence – RI 510447). Reserve No.: 93364. Public Purpose: Future public requirements. Notified: 15 August 1980. File No.: 13/03341.

SCHEDULE 2

Column 1

Environmental Protection and Sustainable Grazing (Relevant Interest – Section 34A Licence – RI 506129).

Column 2

Reserve No.: 751415. Public Purpose: Future public requirements. Notified: 29 June 2007. File No.: 12/06638.

WESTERN REGION OFFICE 45 Wingewarra Street (PO Box 1840), Dubbo NSW 2830 Phone: (02) 6883 5400 Fax: (02) 6884 2067

ALTERATION OF PURPOSE/CONDITIONS OF A WESTERN LANDS LEASE

IT is hereby notified that in pursuance of the provisions of section 18J, Western Lands Act 1901, the purpose and conditions of the undermentioned Western Lands Lease have been altered as shown.

> ANDREW STONER, M.P., Minister for Regional Infrastructure and Services

Administrative District – Wentworth; Shire – Wentworth; Parishes of Cliffs and Gol Gol; County of Wentworth

The purpose/conditions of Western Lands Lease 14564, being the land contained within Folio Identifier 4/1182353 have been altered from "Grazing" to "Grazing and Cultivation (Dryland)" effective from 29 October, 2013.

As a consequence of the alteration of purpose and conditions rent will be assessed annually in line with the Western Lands Act 1901 and Regulations.

The conditions have been altered by the inclusion of the following special conditions.

SPECIAL CONDITIONS ATTACHED TO WESTERN LANDS LEASE 14564

- (1) The land leased must be used only for the purpose of **Grazing and Cultivation (Dryland)**.
- (2) The lessee must ensure that sand hills and other soils with a surface texture of loamy sand or coarser are left uncultivated unless specifically approved by the Commissioner.
- (3) The lessee must ensure land within 60 metres of any texture contrast or duplex soil area remains uncultivated except in accordance with a plan approved by the Commissioner. Texture contrast (or duplex) soils are soil types which have a sandy to loamy topsoil abruptly overlaying a clay subsoil and are prone to scolding (producing clay pans and hummocks).
- (4) The lessee must ensure areas with a slope greater than 2% remain uncultivated until any soil conservation measures documented in a plan approved by the Commissioner have been implemented at the lessee' expense.
- (5) The lessee must ensure incised drainage lines, other than man made structures, which carry water after storms are left uncultivated in the channels and for a distance of at least 20 metres on either side of the banks of the channels except when Commissioner specifies otherwise.
- (6) The lessee must undertake any appropriate measures, at his/her own expense, ordered by the Commissioner to rehabilitate any degraded cultivated areas.
- (7) The lessee must establish windbreaks at his/her own expense, as may be ordered by the Western Lands Commissioner to provide adequate protection of the soil.

- (8) The lessee must ensure that cultivation and cropping do not alter the natural flood regime. Crops are not to be protected by levees.
- (9) The lessee must ensure stubble is retained on the soil surface and shall not be burnt, except with the approval of the Commissioner or his delegate.
- (10) The lessee shall only cultivate an area of 510 hectares as shown hatched on the diagram below.



ORDER – AUTHORISATION OF ADDITIONAL PURPOSE UNDER S121A

PURSUANT to s121A of the Crown Lands Act 1989, I authorise by this Order, the purpose specified in Column 1 to be an additional purpose to the declared purpose of the reserves specified opposite thereto in Column 2 of the Schedule.

ANDREW STONER, M.P., Minister for Regional Infrastructure and Services

SCHEDULE

Column 1 Urban Services. Column 2

Reserve No.: 77904. Public Purpose: Public recreation. Notified: 26 August 1955. File No.: WL88 R 2-2.

Other Notices

ANTI-DISCRIMINATION ACT 1977

Exemption Order

UNDER the provisions of section 126 of the Anti-Discrimination Act 1977, an exemption is given from sections 25 and 51, of the Anti-Discrimination Act 1977, to the Independent Commission against Corruption, to designate and recruit a female surveillance operative.

This exemption will remain in force for a period of three years from the date given.

Dated: 17 October 2013.

STEPAN KERKYASHARIAN, AO, President Anti-Discrimination Board of NSW

ASSOCIATIONS INCORPORATION ACT 2009

Cancellation of Incorporation pursuant to Section 72

TAKE notice that the incorporation of the following Associations is cancelled by this notice pursuant to section 72 of the Associations Incorporation Act 2009.

Cancellation is effective as at the date of gazettal.

Black and Blue Old Fellas Incorporated - INC9887403

Moja's Shelter Incorporated – INC9892227

Baradine Community Group Incorporated - INC9887885

 $Coastal \ Rights \ Association \ Incorporated \ -INC9885176$

I.H.M. & Son Inc – INC9881526

- The Rock & District Senior Citizens Incorporated Y3025643
- Philadelphia Anglican Church Incorporated INC9892492

Livingwell Christian Church Incorporated – INC9882679

- Wild at Heart Conservation Society Incorporated INC9894163
- Sydney Family and Friends Association Incorporated Y2579347

Peloton Incorporated - INC9883997

Tamworth Vetnetwork Incorporated - Y2699236

NLCM Incorporated – INC9880060

Agha Petros Association Incorporated - Y2443137

Elnafir Community Gardens Group Incorporated – INC9893743

Dated 30th day of October 2013.

ROBYNE LUNNEY, Delegate of the Commissioner, NSW Fair Trading

GEOGRAPHICAL NAMES ACT 1966

Notice of Discontinuation of School Names

PURSUANT to the provisions of section 14 of the Geographical Names Act 1966, the Geographical Names Board hereby notifies that it has this day DISCONTINUED the school names listed below:

'Gubbata Public School', Folio 1321, 23 May 1980.

'Mirrool Public School' Folio 4079, 16 August 1974.

- 'Combaning South Public School', Folio 3263, 23 September 1970.
- 'Springdale Public School', Folio 3262, 25 September 1970.
- 'Wallundry Public School', Folio 3262, 25 September 1970.

D. MOONEY, Chairman

Geographical Names Board, PO Box 143, Bathurst NSW 2795.

MENTAL HEALTH ACT 2007

Section 109

Declaration of Mental Health Facility

I, DR MARY FOLEY, Director General of the NSW Ministry of Health, pursuant to section 109 of the Mental Health Act 2007, DO HEREBY:

- (a) DECLARE the Newcastle Mental Health Service (Community Team), situated in the Barracks Building of the James Fletcher Hospital campus, Watt Street, Newcastle NSW 2300, to be a declared mental health facility under the Mental Health Act 2007; and
- (b) DECLARE the facility to be designated in the class of facilities known as "community or health care agency class" for the purposes of section 109 (2) (a); and
- (c) RESTRICT the facility to the provision of services and performance of functions necessary for or associated with the administration or management of community treatment orders under the following provisions of the Mental Health Act 2007:
 - i. Part 3 of Chapter 3 (except for sections 61, 61A, 62 and 63);
 - ii. Chapter 4; and
 - iii. Chapter 5 (except for sections 111 and 112 and Division 2 of Part 2)

Signed, this 28th day of October 2013.

Dr MARY FOLEY, Director General

POISONS AND THERAPEUTIC GOODS ACT 1966

Authorisation to Supply Poisons and Restricted Substances

PUSUANT to Clauses 170 and 171 of the Poisons and Therapeutic Goods Regulation 2008, I, Dr Kerry CHANT, Chief Health Officer, a duly appointed delegate of the Director-General of the Ministry of Health, do hereby grant AUTHORITY to registered nurses and registered midwives, hereby specified as a class of persons, to supply those poisons and restricted substances listed in the Schedule hereunder either singly or in combination, pursuant to Clauses 17 and 53 of that Regulation and subject to the following conditions:

(1) The registered nurse or registered midwife is employed in a public health organisation within the meaning of the Health Services Act 1997. (2) The supply of the poison or restricted substances is in accordance with the NSW Health Policy Directive PD2013_035, Statewide Standing Orders for the Supply or Administration of Medication for Public Health Response.

SCHEDULE

adrenaline

ceftriaxone

ciprofloxacin

lignocaine

oseltamivir

rifampicin

zanamivir

The previous authorisation to supply restricted substances with respect to oseltamivir and zanamivir dated 11 May 2009 and published in the *New South Wales Government Gazette* No. 72 on 13 May 2009, is hereby revoked.

Dated: Sydney, 23 October 2013.

Dr KERRY CHANT, Chief Health Officer, Ministry of Health, New South Wales

POISONS AND THERAPEUTIC GOODS ACT 1966

Erratum

Correction Notice under Clause 175(1) Poisons and Therapeutic Goods Regulation 2008

IN a notice published in the *New South Wales Government Gazette* No. 141, dated 25 October 2013, on page 4604, an error was made in the health practitioner's name.

The correct name is Mr Adam BIRCHNELL.

The following notice replaces the abovementioned notice. The gazettal date remains the same.

POISONS AND THERAPEUTIC GOODS ACT 1966

Order under Clause 175(1) Poisons and Therapeutic Goods Regulation 2008

Restoration of Drug Authority

IN accordance with the provisions of Clause 175 (1) of the Poisons and Therapeutic Goods Regulation 2008, a direction has been issued that the Order that took effect on and from 3 September 2004, prohibiting Mr Adam BIRCHNELL (PHA0000990154), of 1/42 Queen Street, Warners Bay NSW 2282, from supplying or having possession of, or manufacturing drugs of addiction as authorised by Clauses 101(1) and 102 of the Poisons and Therapeutic Goods Regulation 2008, for the purpose of his profession as a registered pharmacist, shall cease to operate from 23 October 2013.

Dr MARY FOLEY, Director-General

New South Wales Ministry of Health 29 October 2013

PROFESSIONAL STANDARDS ACT 1994

Notification Pursuant to Section 13

PURSUANT to section 13 of the Professional Standards Act 1994, I authorise the publication of the Professional Surveyors Occupational Association Scheme. The Scheme will commence on 11 November 2013.

> GREG SMITH, M.P., Attorney General

PROFESSIONAL STANDARDS ACT 1994 (NSW)

Professional Surveyors Occupational Association Scheme

Preamble

- A. The Professional Surveyors Occupational Association Inc (PSOA) is an occupational association.
- B. PSOA has made an application to the Professional Standards Council, constituted under the Professional Standards Act 1994 (NSW) (the Act), for a scheme under the Act.
- C. The scheme is prepared by PSOA for the purposes of limiting occupational liability to the extent to which such liability may be limited under the Act.
- D. The scheme propounded by PSOA is to apply to all members of the PSOA and to certain other persons by operation of the Act.
- E. PSOA has furnished the Council with a detailed list of the risk management strategies intended to be implemented in respect of its members and the means by which those strategies are intended to be implemented.
- F. The scheme is intended to commence on Monday, 11 November 2013 and remain in force for five (5) years from its commencement, unless prior to that time it is revoked, its operation ceases, or it is extended pursuant to S32 of the Act.
- G. The scheme is intended to operate as a scheme of New South Wales, the Australian Capital Territory, the Northern Territory, Queensland and Victoria.

The PSOA Scheme

1. Occupational Association

1.1 The PSOA Scheme (the Scheme) is a scheme under the Professional Standards Act 1994 (NSW) (the Act) prepared by the Professional Surveyors Occupational Association Inc (PSOA) whose business address is Level 10, 97-99 Bathurst Street, Sydney NSW.

2. Persons to whom the scheme applies

- 2.1 The scheme applies to all members of the PSOA who or which comply with the requirements of the PSOA and the insurance requirements set out in 3.1.
- 2.2 The scheme will also apply to certain other persons by operation of the Act.
- 2.3 The scheme also applies to all persons to whom the scheme applied under clause 2.1 or 2.2 at the time of any act or omission giving rise to occupational liability.

3. Limitation of Liability

3.1 If a person who was, at the time of the act or omission giving rise to occupational liability a category A member or a category B member or a category C member against whom a proceeding relating to occupational liability is brought is able to satisfy the court that such member has the benefit of an insurance policy or policies:

- (a) of a kind which complies with the standards determined by PSOA,
- (b) insuring such member against that occupational liability, and
- (c) under which the amount payable in respect of the occupational liability relating to the cause of action (including any amount payable by way of excess under or in relation to the policy) is not less than the amount of the monetary ceiling (maximum amount of liability) specified in clause 3.2 hereof as applying to such members at the time at which the act or omission giving rise to the cause of action occurred, the person is not liable in damages in relation to that cause of action above the amount so specified.
- 3.2 The monetary ceiling (maximum amount of liability) required for the purposes of limitation of liability under this scheme at the time at which the act or omission giving rise to the cause of action occurred is to be determined according to the following table:

Class	Description	Monetary Ceiling
		(Maximum
		amount of
		liability)
1.	Category A member	\$1,000,000
2.	Category B member	\$2,000,000
3.	Category C member	\$5,000,000

- 3.3 This scheme limits the occupational liability in respect of a cause of action founded on an act or omission occurring during the period when the scheme was in force of any person to whom the scheme applied at the time the act or omission occurred.
- 3.4 Relevant definitions for the purpose of this clause are as follows:

"*total annual fee income*" means the amount charged during a financial year for services provided by or on behalf of:

- (a) a body corporate who is a member of PSOA
- (b) a partnership some of whose members are members of PSOA to whom the scheme applies
- (c) a sole trader who is a member of PSOA to whom this scheme applies.

"financial year" means a financial accounting period ending 30 June.

"category A member" means a person who is a member of PSOA to whom the scheme applies and who is:

- (a) a body corporate whose total annual fee income for the most recent financial year is less than \$2,500,000.00 :
- (b) an individual or body corporate who is a member of a partnership, where the total annual fee

income of such partnership for the most recent financial year is less than \$2,500,000.00; or

(c) a sole trader whose total annual fee income for the most recent financial year is less than \$2,500,000.00.

"category B member" means a person who is a member of PSOA to whom the scheme applies and who is:

- (a) a body corporate whose total annual fee income for the most recent financial year is \$2,500,000.00 or more, but is less than \$5,000,000:
- (b) an individual or body corporate who is a member of a partnership, where the total annual fee income of such partnership for the most recent financial year is \$2,500,000.00 or more, but less than \$5,000,000; or
- (c) a sole trader whose total annual fee income for the most recent financial year is \$2,500,000.00 or more, but less than \$5,000,000.

"category C member" means a person who is a member of PSOA to whom the scheme applies and who is:

- (a) a body corporate whose total annual fee income for the most recent financial year is \$5,000,000 million or more;
- (b) an individual or body corporate who is a member of a partnership, where the total annual fee income of such partnership for the most recent financial year is \$5,000,000 or more; or
- (c) a sole trader whose total annual fee income for the most recent financial year is \$5,000,000 or more.
- 3.5 This scheme only affects liability for damages arising from a single cause of action to the extent to which the liability results in damages exceeding \$1,000,000.

4. Conferral of discretionary authority

4.1 Pursuant to s24 of the Act, this scheme confers on PSOA a discretionary authority to specify, on application of a member of PSOA to whom the scheme applies and in relation to that person, a higher monetary ceiling (maximum amount of liability) not exceeding \$30 million, than would otherwise apply under the scheme in relation to the person either in all cases or in any specified case or class of case.

5. Application

5.1 The scheme will operate as a scheme of New South Wales, the Australian Capital Territory, the Northern Territory, Queensland and Victoria.

6. Duration

6.1 This scheme will be in force for a period of 5 years from the date of commencement.

5077

TRANSPORT ADMINISTRATION ACT 1988

LAND ACQUISITION (JUST TERMS COMPENSATION) ACT 1991

and

ROADS ACT 1993

Notice of Compulsory Acquisition of Land for the purposes of Transport for NSW

TRANSPORT for NSW, with the approval of Her Excellency the Governor, with the advice of the Executive Council, declares that the lands described in Schedule 1 and Schedule 2 hereto are acquired by compulsory process under the provisions of the Land Acquisition (Just Terms Compensation) Act 1991 and the Roads Act 1993, for the purposes of Transport for NSW, as authorised by the Transport Administration Act 1988.

Dated this 25th day of October 2013.

CHRIS LOCK, Deputy Director General, Transport Projects, Transport for NSW

SCHEDULE 1

All that piece or parcel of land situated at Cronulla in the Local Government area of Sutherland Shire, Parish of Sutherland, County of Cumberland and State of New South Wales, being Lot 100 in Deposited Plan 1165320 and said to be in the possession of Sutherland Shire Council.

SCHEDULE 2

All that piece or parcel of land situated at Kirrawee, in the Local Government area of Sutherland Shire, Parish of Sutherland, County of Cumberland and State of New South Wales, being Lot 102 in Deposited Plan 1159806 and said to be in the possession of Sutherland Shire Council.

TfNSW Reference: 1235342_2.

PRIVATE ADVERTISEMENTS

COUNCIL NOTICES

SUTHERLAND SHIRE COUNCIL

Roads Act 1993

Roads (General) Regulation 2008, Part 2, Division 2

Naming of Roads

NOTICE is hereby given that Sutherland Shire Council, in pursuance of section 162 of the Roads Act 1993 and Part 2 of the Roads (General) Regulation 2008, has named the following roads in the suburb of Greenhills Beach whose extents are defined in Deposited Plans DP 1158488, DP 1165294, DP 1158488, DP 1165296, DP 1170197, DP 1170198, DP 1170199, DP 1179100, DP 1179103 and DP 1179104.

Road Names:

Cable Street, Cottesloe Street, Greenhills Street, Hyams Street, Shipstern Street, Torquay Street, Trinity Street, Wategos Street and Whitehaven Street.

The above road names were advertised and no objections to the proposed names have been received. JOHN RAYNER, General Manager, Sutherland Shire Council, Locked Bag 17, Sutherland NSW 1499. [7253]

COMPANY NOTICES

NOTICE of resolution under the Corporations Act, Subsection 491(2).–B. & G. POWELL PTY LTD (ACN 000 590 152).–Notice is hereby given that the members resolved on 24 September 2013, to place the Company known as B. & G. Powell Pty Ltd (ACN 000 590 152), into voluntary liquidation and that Mr Clifford William Sheridan of 21 Watson Street, Young NSW 2594, be appointed liquidator of the Company. Dated this 24th day of September 2013. CLIFFORD WILLIAM SHERIDAN, Liquidator, 21 Watson Street, Young NSW 2594, tel.: (02) 6382 1700. [7254]

NOTICE of Dissolution of Partnership.–Notice is hereby given that the business partnership between Essenel Pty Ltd (ACN 130 418 030) and Barling Enterprises Pty Ltd (ACN 132 862 018), trading as Regional Plant Hire (ABN 77 910 916 073), has been dissolved with effect from 31 December 2012. EVERINGHAM SOLOMONS SOLICITORS, Level 2, 201 Marius Street, Tamworth NSW 2340, tel.: (02) 6766 1066. [7255]

OTHER NOTICES

AUSGRID

Electricity Supply Act 1995

Land Acquisition (Just Terms Compensation) Act 1991

Notice of Compulsory Acquisition of Land at Bateau Bay

AUSGRID declares, with the approval of His Excellency the Lieutenant-Governor and the Executive Council, that the interest in land described in Schedule 1 of this notice affecting the land described in Schedule 2 of this notice is acquired by compulsory process in accordance with the provisions of the Land Acquisition (Just Terms Compensation) Act 1991, for the purposes of the Electricity Supply Act 1995. In so far as any Native Title rights and interests may exist over any of the Land described in Schedule 2 native title has been extinguished by the construction of public works in accordance with s23B(7) of the Native Title Act 1993 (Cth).

Dated: 25 October 2013.

Signed for and on behalf of Ausgrid of 570 George Street, Sydney, by Trevor Mark ARMSTRONG its duly constituted Attorney pursuant to Power of Attorney registered Book 4641, No. 639.

SCHEDULE 1

Easement for electricity purposes on the terms set out in Memorandum No. AG823691 filed at land and property information as if the easement was an easement for electricity works.

SCHEDULE 2

All that piece or parcel of land at Bateau Bay, in the local government area of Wyong, Parish of Tuggerah and County of Northumberland, being the site of the proposed easement for electricity and other purposes 2 metres wide affecting Lot 468, DP 44962 and designated (E) on DP 1180182. [7256]

ISSN 0155-6320

Authorised to be printed TONY DUCKMANTON, Government Printer.