

Government Gazette

OF THE STATE OF NEW SOUTH WALES

Number 86

Friday, 10 October 2014

Published under the authority of the Government by the Parliamentary Counsel

LEGISLATION

Other Legislation



New South Wales

Parole Orders (Transfer) (Corresponding Laws) Notice 2014

under the

Parole Orders (Transfer) Act 1983

I, Bradley Ronald Hazzard, Minister for Justice, in pursuance of the *Parole Orders (Transfer) Act 1983*, make the following Notice.

BRAD HAZZARD, MP Minister for Justice

Explanatory note

The object of this Notice is to declare certain laws of other Australian jurisdictions to be corresponding laws to the *Parole Orders (Transfer) Act 1983* of New South Wales. Under that Act, parole orders made under a law of New South Wales can be registered under those corresponding laws and enforced in the relevant jurisdictions.

This Notice is made under the definition of *corresponding law* in section 3, and section 13, of the *Parole Orders (Transfer) Act 1983*.

s2014-352-11.d05

Parole Orders (Transfer) (Corresponding Laws) Notice 2014

under the

Parole Orders (Transfer) Act 1983

1 Name of Notice

This Notice is the Parole Orders (Transfer) (Corresponding Laws) Notice 2014.

2 Commencement

This Notice commences on the day on which it is published in the Gazette.

3 Definition

In this Notice: *the Act* means the *Parole Orders (Transfer) Act 1983.*

4 Declaration of laws as corresponding laws

The following laws are declared to be corresponding laws for the purposes of the Act:

- (a) *Crimes (Sentence Administration) Act 2005* of the Australian Capital Territory,
- (b) Parole Orders (Transfer) Act of the Northern Territory,
- (c) Parole Orders (Transfer) Act 1984 of Queensland,
- (d) Parole Orders (Transfer) Act 1983 of South Australia,
- (e) Parole Orders (Transfer) Act 1983 of Tasmania,
- (f) Parole Orders (Transfer) Act 1983 of Victoria,
- (g) Parole Orders (Transfer) Act 1984 of Western Australia.

5 Revocation of previous notices

Any previous notices declaring laws to be corresponding laws for the purposes of the Act are revoked.

Department of Trade and Investment, Regional Infrastructure and Services

MINERAL RESOURCES

NOTICE is given that the following application has been received:

EXPLORATION LICENCE APPLICATION

(T14-1140)

No. 5089, PEEL MINING LIMITED (ACN 119 343 734), area of 28 units, for Group 1, dated 7 October, 2014. (Cobar Mining Division).

The Hon ANTHONY ROBERTS, MP, Minister for Resources and Energy

NOTICE is given that the following applications for renewal have been received:

(05-3970)

Authorisation No. 338, ENDEAVOUR COAL PTY LIMITED (ACN 099 830 476), area of 3295 hectares. Application for renewal received 1 October, 2014.

(12-5497)

Exploration Licence No. 6656, MINCOR COPPER PTY LTD (ACN 120 024 777), area of 10 units. Application for renewal received 2 October, 2014.

(T11-0300)

Exploration Licence No. 7970, GOLDEN CROSS OPERATIONS PTY. LTD. (ACN 050 212 827), area of 1 units. Application for renewal received 3 October, 2014.

(T11-0343)

Exploration Licence No. 7973, ARK MINES LIMITED (ACN 123 668 717), area of 23 units. Application for renewal received 3 October, 2014.

(T10-0300)

Exploration Licence No. 7974, WATTLE RESOURCES N.L. (ACN 138 383 114), area of 4 units. Application for renewal received 3 October, 2014.

The Hon ANTHONY ROBERTS, MP, Minister for Resources and Energy

RENEWAL OF CERTAIN AUTHORITIES

NOTICE is given that the following authorities have been renewed:

(11-1560)

Authorisation No. 81, TOYOTA TSUSHO MINING (AUSTRALIA) PTY LIMITED, CHUBU ELECTRIC POWER INTEGRA PTY LTD (ACN 149 527 971), JFE STEEL AUSTRALIA (GC) PTY LTD (ACN 113 447 466), NS GLENNIES CREEK PTY LIMITED (ACN 113 447 331) AND POS-GC PTY LTD (ACN 113 446 414), County of Durham, Map Sheet (9133), area of 439.4 hectares, for a further term until 16 December, 2015. Renewal effective on and from 22 September, 2014.

(14-0921)

Exploration Licence No. 6224, THOMSON RESOURCES LTD (ACN 138 358 728), Counties of Killara and Landsborough, Map Sheet (7736), area of 20 units, for a further term until 4 April, 2017. Renewal effective on and from 1 October, 2014.

(10-3245)

Exploration Licence No. 6273, WHITE ROCK (MTC) PTY LTD (ACN 132 461 575), Counties of Buller, Clive and Drake, Map Sheet (9340), area of 61 units, for a further term until 14 June, 2016. Renewal effective on and from 26 September, 2014.

(T10-0027)

Exploration Licence No. 7503, CENTREX METALS LIMITED (ACN 096 298 752), County of Argyle, Map Sheet (8827, 8828), area of 16 units, for a further term until 7 April, 2016. Renewal effective on and from 29 September, 2014.

(T09-0282)

Exploration Licence No. 7544, MINERALS AUSTRALIA PTY LTD (ACN 124 475 538), Counties of Goulburn and Hume, Map Sheet (8225, 8226), area of 20 units, for a further term until 10 May, 2016. Renewal effective on and from 1 October, 2014.

(T94-0340)

Mineral Claim Converted To Lease No. 156 (Act 1992), PETER WARREN ENGLISH, Parish of Piedmont, County of Murchison, Map Sheet (9037-4-S), area of 1.95 hectares, for a further term until 6 December, 2019. Renewal effective on and from 25 June, 2014.

> The Hon ANTHONY ROBERTS, MP, Minister for Resources and Energy

WITHDRAWAL OF APPLICATION FOR RENEWAL

NOTICE is given that the application for renewal in respect of the following authority has been withdrawn:

(13-1228)

Exploration Licence No. 5152, NICO YOUNG PTY LTD (ACN 132 050 205), County of Monteagle, Map Sheet (8529, 8530), area of 10 units. The authority ceased to have effect on 11 September, 2014.

The Hon ANTHONY ROBERTS, MP, Minister for Resources and Energy

EXPIRY

Special Lease No. 400 (Act 1906), MINERAL DEPOSITS (OPERATIONS) PTY LTD (ACN 083 091 963), Parish of Fens, County of Gloucester; and Parish of Fens, County of Gloucester. This title expired on 5 October, 2014.

The Hon ANTHONY ROBERTS, MP, Minister for Resources and Energy

PRIMARY INDUSTRIES

PLANT DISEASES (BANANA DISEASES) ORDER 2014

under the

Plant Diseases Act 1924

I, SATENDRA KUMAR, Director Plant Biosecurity and Product Integrity, with the delegated authority of the Minister for Primary Industries in pursuance of section 3A of the Plant Diseases Act 1924 ("the Act") and in pursuance of sections 3 (2) and 4 of the Act, being of the opinion that the importation, introduction or bringing of certain pathogens, banana plant material, bananas and other things into New South Wales is likely to introduce the diseases Banana Freckle and Panama Disease Tropical Race 4 into New South Wales, make the following Order regulating the importation, introduction or bringing of certain pathogens, banana plant material, bananas and other things into New South Wales.

Dated this 3rd day of October 2014.

SATENDRA KUMAR,

Director Plant Biosecurity and Product Integrity, Department of Primary Industries, (an office within the Department of Trade and Investment, Regional Infrastructure and Services)

Notes: The Department's reference is O-446.

PLANT DISEASES (BANANA DISEASES) ORDER 2014

under the

Plant Diseases Act 1924

1 Name of Order

This Order is the *Plant Diseases (Banana Diseases)* Order 2014.

2 Commencement

This Order commences on the date it is published in the *NSW Government Gazette*.

3 Interpretation

In this Order:

banana means the fruit of any plant belonging to the family Musaceae.

Banana freckle means the disease of banana plant material and bananas caused by fungal species within the genus Phyllosticta that are primarily pathogenic on banana plant material and bananas, excluding the species *Phyllosticta maculata*.

Banana freckle area freedom certificate means a certificate:

- (a) approved by the officer responsible for plant biosecurity in the State or Territory, and
- (b) certifying that the State or Territory, or part of the State or Territory, is free of Banana freckle.

banana plant material means any plant or part of a plant (excluding fruit) belonging to the family Musaceae.

Panama disease Tropical race 4 means the disease caused by the Tropical race 4 strain of the fungus *Fusarium oxysporum* f.s.p. *cubense*.

Panama disease Tropical race 4 area freedom certificate means a certificate:

- (a) approved by the officer responsible for plant biosecurity in the State or Territory, and
- (b) certifying that the State or Territory, or part of the State or Territory, is free of Panama disease Tropical race 4.

the Act means the Plant Diseases Act 1924.

used agricultural equipment means any equipment, machinery or vehicle that has been used in the cultivation, harvesting or transportation of banana plant material or bananas.

used packaging means any covering, packaging or other thing that has come into contact with any of the following:

- (a) fungal species within the genus *Phyllosticta* that are primarily pathogenic on banana plant material and bananas, excluding the species *Phyllosticta maculata*;
- (b) the Tropical race 4 strain of the fungus *Fusarium oxysporum* f.s.p. *cubense*; or
- (c) anything infected with Banana freckle or Panama disease Tropical race 4.

Note: *covering* or *package* have the same meaning as in the Act.

4 **Revocation of Proclamation P204**

Pursuant to sections 4 and 3 (2) of the Act and clause 8 of Schedule 3 to the Act, Proclamation P204 titled "Proclamation to regulate the importation, introduction or bringing into NSW of regulated items that are likely to introduce the Tropical race 4 of Panama disease" published in *NSW Government Gazette* No. 136 on 25 September 2009 at pages 5225 and 5226 is revoked, as is any proclamation revived as a result of this revocation.

5 Prohibition on introduction of certain pathogens and anything infected with Banana freckle or Panama disease Tropical race 4

Pursuant to section 4 (1) of the Act, the importation, introduction or bringing into New South Wales of any of the following is prohibited:

- (a) fungal species within the genus *Phyllosticta* that are primarily pathogenic on banana plant material and bananas, excluding the species *Phyllosticta maculata*;
- (b) the Tropical race 4 strain of the fungus *Fusarium oxysporum* f.s.p. *cubense*; or
- (c) anything infected with Banana freckle or Panama disease Tropical race 4.

Regulation of the movement of banana plant material

Pursuant to section 4 (1) of the Act, banana plant material must not be imported, introduced or brought into New South Wales unless:

(a) a Banana freckle area freedom certificate is currently in force in respect of the State or Territory, or part of the State or Territory, where the banana plant material (or the plant from

6

which banana plant material was derived) was grown or packed; and

(b) a Panama disease Tropical race 4 area freedom certificate is currently in force in respect of the State or Territory, or part of the State or Territory, where the banana plant material (or the plant from which banana plant material was derived) was grown or packed.

7 Regulation of the movement of bananas

Pursuant to section 4 (1) of the Act, bananas must not be imported, introduced or brought into New South Wales unless a Banana freckle area freedom certificate is currently in force in respect of the State or Territory, or part of the State or Territory, where the bananas were grown or packed.

8 Regulation of the movement of used agricultural equipment

Pursuant to section 4 (1) of the Act, used agricultural equipment must not be imported, introduced or brought into New South Wales unless:

- (a) a Banana freckle area freedom certificate is currently in force in respect of the State or Territory, or part of the State or Territory, in which the used agricultural equipment was last used; and
- (b) a Panama disease Tropical race 4 area freedom certificate is currently in force in respect of the State or Territory, or part of the State or Territory, in which the used agricultural equipment was last used.

9 Regulation of the movement of used packaging

Pursuant to section 4 (1) of the Act, used packaging must not be imported, introduced or brought into New South Wales unless:

- (a) a Banana freckle area freedom certificate is currently in force in respect of the State or Territory, or part of the State or Territory, in which the used packaging was last used; and
- (b) a Panama disease Tropical race 4 area freedom certificate is currently in force in respect of the State or Territory, or part of the State or Territory, in which the used packaging was last used.

10 Regulation of the movement of soil in which bananas have been grown or that contains banana plant material

Pursuant to section 4 (1) of the Act, soil in which bananas have been grown or soil that contains banana plant material ("the soil") must not be imported, introduced or brought into New South Wales unless:

- (a) a Banana freckle area freedom certificate is currently in force in respect of the State or Territory, or part of the State or Territory, from which the soil was derived; and
- (b) a Panama disease Tropical race 4 area freedom certificate is currently in force in respect of the State or Territory, or part of the State or Territory, from which the soil was derived.

11 Regulation of the movement of soil that has contained banana plant material

Pursuant to section 4 (1) of the Act, soil that has contained banana plant material must not be imported, introduced or brought into New South Wales unless a Panama disease Tropical race 4 area freedom certificate is currently in force in respect of the State or Territory, or part of the State or Territory, from which the soil that has contained banana plant material was derived.

3391

PLANT DISEASES (NSW GREATER SUNRAYSIA PEST FREE AREA AND FRUIT FLY OUTBREAK AND SUSPENSION AREAS) ORDER (NO 2) 2014

under the

Plant Diseases Act 1924

I, SATENDRA KUMAR, Director Plant Biosecurity and Product Integrity, with the delegated authority of the Minister for Primary Industries in pursuance of section 3A of the *Plant Diseases Act 1924*, and in pursuance of sections 3 (2) and 4 of that Act being of the opinion that the importation, introduction or bringing of host fruit into specified portions of New South Wales is likely to introduce the pest Queensland fruit fly (*Bactrocera tryoni*) into specified portions of New South Wales, make the following Order regulating the importation, introduction or bringing of host fruit into specified portions of New South Wales.

Dated this 8th day of October 2014

SATENDRA KUMAR, Director Plant Biosecurity and Product Integrity, Department of Primary Industries (an office within the Department of Trade and Investment, Regional Infrastructure and Services)

Notes:

- 1. The Department's reference is O-445.
- 2. Section 26(1) of the *Plant Diseases Act 1924* makes it an offence, with a maximum penalty of 100 penalty units, to sell or move host fruit with the knowledge that the host fruit is infested with Queensland fruit fly.

PLANT DISEASES (NSW GREATER SUNRAYSIA PEST FREE AREA AND FRUIT FLY OUTBREAK AND SUSPENSION AREAS) ORDER (NO 2) 2014

under the

Plant Diseases Act 1924

1 Name of Order

This Order is the *Plant Diseases (NSW Greater Sunraysia Pest Free Area and Fruit Fly Outbreak and Suspension Areas) Order (No 2) 2014.*

2 Commencement

This Order commences on the date it is published in the NSW Government Gazette.

3 Interpretation

(1) In this Order:

approved systems approach means the risk management measures relevant to the type of host fruit, as specified in Schedule 9.

approved treatment means the treatment and manner and timing of harvest and packing relevant to the type of host fruit, as specified in Schedule 8.

APVMA means the Australian Pesticides and Veterinary Medicines Authority.

area freedom certificate means a certificate:

- (a) approved by the officer responsible for plant biosecurity in the State or Territory where the host fruit was grown or packed, and
- (b) certifying that the State or Territory or that part of the State or Territory where the host fruit was grown or packed is known to be free of Queensland fruit fly.

assorted tropical and sub-tropical fruits – inedible peel means the host fruit specified in Schedule 4, being host fruit classified as such in accordance with the Codex Classification of Foods and Animal Feeds.

authorised person means an inspector or a person authorised pursuant to section 11 (3) of the Act.

berries means the host fruit specified in Schedule 6, being host fruit classified as such in accordance with the Codex Classification of Foods and Animal Feeds.

cart note means a written document that, in relation to the wine grapes that are the subject of the consignment, includes (at least) the following information:

- (a) the quantity of wine grapes being supplied;
- (b) the variety of wine grapes being supplied;
- (c) the name and contact details of the grower of the wine grapes;
- (d) the physical address of the property on which the wine grapes were grown;
- (e) the name and physical address of the winery receiving the wine grapes;
- (f) the name and signature of the person signing the cart note; and

(g) the date the cart note is signed.

certificate means a Plant Health Certificate or a Plant Health Assurance Certificate.

Certification Assurance Arrangement means an arrangement approved by the Department of Primary Industries which enables a business accredited under the arrangement to certify that certain quarantine requirements have been satisfied for the movement of host fruit to interstate and/or intrastate markets.

Note: An example of an approved Certification Assurance Arrangement is a Compliance Agreement (CA) or the *Interstate Certification Assurance (ICA) Scheme*.

citrus fruits means the host fruit specified in Schedule 5, being host fruit classified as such in accordance with the Codex Classification of Foods and Animal Feeds.

Codex Classification of Foods and Animal Feeds means the listing of food commodities in trade classified into groups on the basis of the commodity's similar potential for pesticides residues, as published by the Joint Food and Agriculture Organization of the United Nations (FAO)/World Health Organisation (WHO) Food Standards Programme Codex Alimentarius Commission (publication available at http://www.codexalimentarius.net).

composite lots means a consignment comprising packages of different types of host fruit sourced from one or more suppliers.

free of broken skin means the skin has no pre-harvest cracks, punctures, pulled stems or other breaks which penetrate through the skin and that have not healed with callus tissue.

Greater Sunraysia (NSW Portion) Pest Free Area means the portion of New South Wales described in Schedule 1.

Greater Sunraysia (Victoria Portion) Pest Free Area means the part of Victoria declared as a restricted area for the control of Queensland fruit fly, known as the Greater Sunraysia Pest Free Area, under section 20 of the *Plant Health and Plant Products Act 1995* (Vic) or section 32 of the *Plant Biosecurity Act 2010* (Vic).

host fruit means fruit of a type specified in Schedule 3 that is fresh, but does not include processed fruit.

lot means a discrete quantity of fruit received from one grower at one time.

Outbreak Area means an area described in Column 1 of Schedule 2.

Pest Free Area means the Greater Sunraysia (NSW Portion) Pest Free Area and the Greater Sunraysia (Victoria Portion) Pest Free Area.

Plant Health Assurance Certificate means a document (known as a Plant Health Assurance Certificate) issued by a business accredited under a Certification Assurance Arrangement.

Plant Health Certificate means a document (known as a Plant Health Certificate) issued by:

- (a) an authorised person; or
- (b) a person authorised to issue such a certificate under a law of another State or Territory that relates to plant biosecurity.

processed fruit means fruit that has been subjected to a processing activity such as cooking, drying, canning, juicing or freezing and includes:

- (a) berries that have been packaged after having been individually inspected and found to be free of splits and blemishes; and
- (b) pre-prepared fresh fruit that has been chopped, sliced or shredded, and packaged.

Queensland fruit fly means the pest Bactrocera tryoni (Froggatt).

secure conditions, in relation to the transport of host fruit, means the host fruit:

- (a) is in unvented packages; or
- (b) is in vented ptackages in which the vents are secured with gauze or mesh having a maximum aperture of 1.6mm; or
- (c) has been shrink wrapped and sealed as a palletised unit.

Suspension Area means an area described in Column 2 of Schedule 2.

the Act means the Plant Diseases Act 1924.

Vic QFF Restricted Area means any part of Victoria declared as a restricted area for the control of Queensland fruit fly (other than the restricted area known as the Greater Sunraysia Pest Free Area), under section 20 of the *Plant Health and Plant Products Act 1995* (Vic) or section 32 of the *Plant Biosecurity Act 2010* (Vic).

Note: *Department*, *covering* or *package*, *inspector*, *occupier* and *owner* all have the same meaning as in the Act.
(2) In this Order, longitude and latitude coordinates are decimal degrees based upon the GDA 94 datum.

4 Revocation of Plant Diseases (NSW Greater Sunraysia Pest Free Area and Fruit Fly Outbreak and Suspension Areas) Order 2014

Pursuant to sections 4 and 3 (2) of the Act, the *Plant Diseases (NSW Greater Sunraysia Pest Free Area and Fruit Fly Outbreak and Suspension Areas) 2014* (having the Department's reference O-442) published in *NSW Government Gazette* No. 20 on 14 February 2014 at pages 611 to 628 is revoked, as is any Order revived as a result of this revocation.

5 Regulation of the movement of host fruit (excluding wine grapes)

- (1) Pursuant to section 4(1) of the Act, the importation, introduction or bringing of host fruit (excluding wine grapes) into specified portions of New South Wales is regulated as specified in this clause.
- (2) Host fruit (excluding wine grapes) from any area outside the Greater Sunraysia (NSW Portion) Pest Free Area must not be moved into the Greater Sunraysia (NSW Portion) Pest Free Area, unless:
 - (a) the host fruit is grown and packed within the Greater Sunraysia (Victoria Portion) Pest Free Area (excluding any Outbreak Area, Suspension Area or Vic QFF Restricted Area) and legibly marked with:
 - (i) the name and postcode of the city or town nearest to the locality where the host fruit was grown; and
 - (ii) a description of the contents of the package; or
 - (b) the movement is as specified in Schedule 7 and complies with the relevant conditions of exception set out in Schedule 7.
- (3) Host fruit (excluding wine grapes) that originates from or has moved through an Outbreak Area, Suspension Area or Vic QFF Restricted Area, must not be moved into the Greater Sunraysia (NSW Portion) Pest Free Area for the purpose of proceeding to a destination that is outside the Greater Sunraysia (NSW Portion) Pest Free Area, unless:
 - (a) the host fruit has been inspected and found to be free of Queensland fruit fly and complies with the following conditions:
 - (i) the host fruit is transported under secure conditions; and
 - (ii) the host fruit is accompanied by
 - (A) a Plant Health Certificate certifying:
 - 1. the origin of the host fruit; and
 - 2. that the host fruit has been inspected and found to be free of Queensland fruit fly; or
 - (B) a Plant Health Assurance Certificate issued under a Certification Assurance Arrangement; or

Note: The procedure under an approved Certification Assurance Arrangement is ICA-47 *Inspection of fresh fruits and vegetables for freedom from Fruit Fly.*

- (b) the movement is as specified in Schedule 7 and complies with the relevant conditions of exception set out in Schedule 7.
- (4) Host fruit (excluding wine grapes) that originates from or has moved through an Outbreak Area, Suspension Area or Vic QFF Restricted Area, must not be moved into the Greater Sunraysia (NSW Portion) Pest Free Area unless the movement is as specified in Schedule 7 and complies with the relevant conditions of exception set out in Schedule 7.

6 Certification requirements for the movement of host fruit (excluding wine grapes)

- (1) The movement of any host fruit (excluding wine grapes) in accordance with clause 1 of Schedule 7 must be accompanied by:
 - (a) a Plant Health Certificate certifying:
 - (i) the origin of the host fruit; and
 - (ii) that the host fruit has been grown and packed in an area free of Queensland fruit fly; or
 - (b) a Plant Health Assurance Certificate issued under a Certification Assurance Arrangement.
- (2) The movement of any host fruit (excluding wine grapes) in accordance with clause 2 of Schedule 7 must be accompanied by:
 - (a) a Plant Health Certificate certifying:
 - (i) the origin of the host fruit; and
 - (ii) that the host fruit has received an approved treatment; or
 - (iii) that the host fruit has been grown and packed in accordance with an approved systems approach; or
 - (b) a Plant Health Assurance Certificate issued under a Certification Assurance Arrangement.
- (3) Host fruit (excluding wine grapes) that has been moved in accordance with clause 5 (3) (a) or Schedule 7 and the accompanying certificate must, on arrival in the Greater Sunraysia (NSW Portion) Pest Free Area, be presented:
 - (a) to a business accredited under a Certification Assurance Arrangement; or
 - (b) to an authorised person,
 - for verification that the host fruit corresponds with the accompanying certificate.

7 Regulation of the movement of wine grapes

(1) Pursuant to section 4 (1) of the Act, the importation, introduction or bringing of wine grapes into specified portions of New South Wales is regulated as specified in this clause.

- (2) Wine grapes from any area outside the Greater Sunraysia (NSW Portion) Pest Free Area (excluding an area within the Pest Free Area for which an area freedom certificate is currently in force) must not be moved into the Greater Sunraysia (NSW Portion) Pest Free Area unless:
 - (a) the following conditions are complied with:
 - (i) the owner or occupier of the property or facility from which the wine grapes originate ensures the wine grapes are loaded on the transport vehicle in a way that prevents spillage during transportation; and
 - (ii) the wine grapes are processed within 24 hours of receipt by the winery receiving the grapes; or
 - (b) the movement is as specified in Schedule 7 and complies with the relevant conditions of exception set out in Schedule 7.
- (3) Wine grapes that originate from or have moved through an Outbreak Area, Suspension Area or Vic QFF Restricted Area, must not be moved into the Greater Sunraysia (NSW Portion) Pest Free Area unless:
 - (a) the following conditions are complied with:
 - (i) the owner or occupier of the property or facility from which the wine grapes originate ensures the wine grapes are loaded on the transport vehicle in a way that prevents spillage during transportation; and
 - (ii) the wine grapes are processed within 24 hours of receipt by the winery receiving the grapes; or
 - (b) the movement is as specified in Schedule 7 and complies with the relevant conditions of exception set out in Schedule 7.

Certification requirements for the movement of wine grapes

- (1) The movement of wine grapes in accordance with clause 7 (2) (a) or clause 7 (3) (a) must be accompanied by a cart note.
- (2) The movement of wine grapes in accordance with clause 1 of Schedule 7 must be accompanied by:
 - (a) a Plant Health Certificate certifying:
 - (i) the origin of the wine grapes; and
 - (ii) that the wine grapes have been grown and packed in an area free of Queensland fruit fly; or
 - (b) a Plant Health Assurance Certificate issued under a Certification Assurance Arrangement.
- (3) The movement of wine grapes in accordance with clause 2 of Schedule 7 must be accompanied by:
 - (a) a Plant Health Certificate certifying:
 - (i) the origin of the wine grapes; and
 - (ii) that the wine grapes have received an approved treatment; or
 - (iii) that the wine grapes have been grown and packed in accordance with an approved systems approach; or
 - (b) a Plant Health Assurance Certificate issued under a Certification Assurance Arrangement.
- (4) Wine grapes that have been moved in accordance with clause 7 (2), clause 7 (3) or Schedule 7 and the accompanying certificate or cart note must, on arrival in the Greater Sunraysia (NSW Portion) Pest Free Area, be presented:
 - (a) to a business accredited under a Certification Assurance Arrangement; or
 - (b) to an authorised person, or
 - (c) in the case of a cart note, to the winery receiving the wine grapes,

for verification that the host fruit corresponds with the accompanying certificate or cart note.

- (5) A cart note that is required by this clause to accompany a movement of wine grapes must:
 - (a) be retained by the winery receiving the wine grapes for at least 2 years from receipt of the wine grapes; and
 - (c) upon request by an authorised person, be made available to the authorised person.

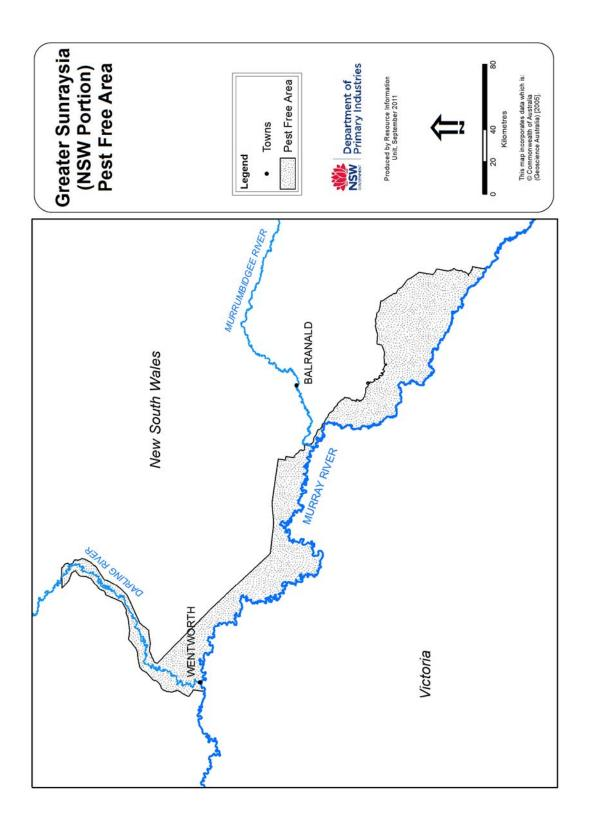
SCHEDULE 1 Greater Sunraysia (Nsw Portion) Pest Free Area

The area of land bounded by a line commencing at the intersection of the Murray River and the western boundary of the Parish of Wentworth, County of Wentworth, then in a generally northerly direction by the Parish of Wentworth boundary to its intersection with the Silver City Highway, then in a north westerly direction along the Silver City Highway to the intersection of the Silver City Highway and High Darling Road, then in a north easterly direction along High Darling Road to the intersection of High Darling Road and Polia Road, then in northerly direction along Polia Road to grid line 070 (grid reference 366070, Cuthero), then in a straight line in an easterly direction to Pooncarie - Menindee Road (grid reference 465070 Pooncarie), then in a south easterly direction along Pooncarie - Menindee Road, which becomes Tarcoola Street, which becomes Wentworth - Pooncarie Road, then in a generally south westerly direction along Wentworth - Pooncarie Road to the intersection of Wentworth – Pooncarie Road and an unnamed road (grid reference 943518, Para), then in a south westerly direction along the unnamed road to the intersection with an unnamed road (grid reference 204207, Mildura East), then in a south westerly direction along the unnamed road to the intersection with an unnamed road (grid reference 174111, Mildura East), then in a south easterly direction along the unnamed road to the intersection of the unnamed road and the Sturt Highway (grid reference 230035, Karadoc), then in a south easterly direction along the Sturt Highway to the intersection with an unnamed road (grid reference 537763, Robinvale), then in a northerly direction along the unnamed road to the intersection with an unnamed road (grid reference 547778, Robinvale), then in a generally easterly direction along the unnamed road to the intersection with Leslie Drive (grid reference 604767, Robinvale), then in an easterly direction

8

along Leslie Drive to an intersection with an unnamed road (grid reference 620766, Robinvale), then along the unnamed road to an intersection with an unnamed road (grid reference 627765, Robinvale), then in a south easterly direction along the unnamed road to the intersection with the Sturt Highway (grid reference 631760, Robinvale), then in a generally easterly direction along the Sturt Highway to an intersection with an unnamed road (grid reference 988714, Waldaira Lake), then in a southerly direction along the unnamed road to the intersection with an unnamed road (grid reference 983675, Waldaira Lake), then in a generally south easterly direction along the unnamed road to the intersection with an unnamed road (grid reference 040600, Waldaira Lake), then in a straight line in a south easterly direction to the intersection of Weimby -Benongal Road and Weimby Road (grid reference 084536, Waldaira Lake), then in a south easterly direction along Weimby Road, which becomes Weimby - Kyalite Road, to the intersection of Weimby - Kyalite Road and an unnamed road (grid reference 256383, Windomal), then in a straight line in a southerly direction to Wakool River (grid reference 256348, Windomal), then in a south easterly direction along Wakool River to the intersection of Wakool River and Moulamein Road, then in a generally easterly direction along Moulamein Road, to the intersection with the Moulamein Barham Road, then in a generally south westerly direction along the Moulamein Barham Road to its intersection with the northern boundary of the Parish of Barham, County of Wakool, then in a generally south easterly direction along the eastern boundary of the Parish of Barham to its intersection with the Murray River, then in a generally north westerly direction along the Murray River to the point of commencement.

'Cuthero' 1:100,000 Topographic Map 7331	'Pooncarie' 1:100,000 Topographic Map 7431
'Karadoc' 1:50,000 Topographic Map 7329-S	'Robinvale' 1:50,000 Topographic Map 7428-N
'Mildura East' 1:50,000 Topographic Map 7329-N	'Waldaira Lake' 1:50,000 Topographic Map 7528-N
'Para' 1:100,000 Topographic Map 7330	'Windomal' 1:50,000 Topographic Map 7528-S



SCHEDULE 2 Outbreak Areas and Suspension Areas

	Column 1	Column 2
Item	Outbreak Area	Suspension Area
O289	Gol Gol February 2011 NSW	
	The area within a 1.5 km radius of the coordinates decimal degrees -34.18113 South and 142.20536 East ("the Gol Gol February 2011 Outbreak Area").	The area within a 15 km radius of coordinates decimal degrees -34.18113 South and 142.20536 East, excluding the Gol Gol February 2011 Outbreak Area.
O315	Koondrook March 2011 NSW	
	The area within a 1.5 km radius of the coordinates decimal degrees -35.637301 South and 144.123469 East ("the Koondrook March 2011 Outbreak Area").	The area within a 15 km radius of coordinates decimal degrees -35.637301 South and 144.123469 East, excluding the Koondrook March 2011 Outbreak Area.
O361	Barham North East May 2011 NSW	
	The area within a 1.5 km radius of the coordinates decimal degrees -35.61861 South and 144.14619 East ("the Barham North East May 2011 Outbreak Area").	The area within a 15 km radius of coordinates decimal degrees -35.61861 South and 144.14619 East, excluding the Barham North East May 2011 Outbreak Area.
0379	Barham May 2011 NSW	
	The area within a 1.5 km radius of the coordinates decimal degrees -35.63273 South and 144.13378 East ("the Barham May 2011 Outbreak Area").	The area within a 15 km radius of coordinates decimal degrees -35.63273 South and 144.13378 East, excluding the Barham May 2011 Outbreak Area.
O386	Buronga December 2011 NSW	
	The area within a 1.5 km radius of the coordinates decimal degrees -34.16898 South and 142.18479 East ("the Buronga December 2011 Outbreak Area").	The area within a 15 km radius of coordinates decimal degrees -34.16898 South and 142.18479 East, excluding the Buronga December 2011 Outbreak Area.
	The area within a 1.5 km radius of the coordinates decimal degrees -35.643103 South and 144.167898 East ("the Barham East December 2011 Outbreak Area").	The area within a 15 km radius of coordinates decimal degrees -35.643103 South and 144.167898 East, excluding the Barham East December 2011 Outbreak Area.
0391	Swan Hill February 2012 Vic	
	The area within a 1.5 km radius of the coordinates decimal degrees -35.349197 South and 143.56171 East ("the Swan Hill February 2012 Outbreak Area").	The area within a 15 km radius of coordinates decimal degrees -35.349197 South and 143.56171 East, excluding the Swan Hill February 2012 Outbreak Area.
O400	Murrabit February 2012 Vic	
	The area within a 1.5 km radius of the coordinates decimal degrees -35.504460 South and 143.961320 East ("the Murrabit February 2012 Outbreak Area").	The area within a 15 km radius of coordinates decimal degrees -35.504460 South and 143.961320 East, excluding the Murrabit February 2012 Outbreak Area.
O422	Tooleybuc Town April 2012 NSW	
	The area within a 1.5 km radius of the coordinates decimal degrees -35.0293923 South and 143.3375838 East ("the Tooleybuc Town April 2012 Outbreak Area").	The area within a 15 km radius of coordinates decimal degrees -35.0293923 South and 143.3375838 East, excluding the Tooleybuc Town April 2012 Outbreak Area.
O442	Buronga West December 2013 NSW	
	The area within a 1.5 km radius of the coordinates decimal degrees -34.17459 South and 142.16891 East ("the Buronga West December 2013 Outbreak Area").	The area within a 15 km radius of coordinates decimal degrees -34.17459 South and 142.16891 East, excluding the Buronga West December 2013 Outbreak Area.

O442	Narrung December 2013 Vic	
	The area within a 1.5 km radius of the coordinates decimal degrees -34.78011 South and 143.24878 East ("the Narrung December 2013 Outbreak Area").	The area within a 15 km radius of coordinates decimal degrees -34.78011 South and 143.24878 East, excluding the Narrung December 2013 Outbreak Area.
O442	Wood Wood December 2013 Vic	
	The area within a 1.5 km radius of the coordinates decimal degrees -35.10618 South and 143.3464 East ("the Wood Wood December 2013 Outbreak Area").	The area within a 15 km radius of coordinates decimal degrees -35.10618 South and 143.3464 East, excluding the Wood Wood December 2013 Outbreak Area.
O442	Murrabit East December 2013 Vic	
	The area within a 1.5 km radius of the coordinates decimal degrees -35.54253 South and 143.98056 East ("the Murrabit East December 2013 Outbreak Area").	The area within a 15 km radius of coordinates decimal degrees -35.54253 South and 143.98056 East, excluding the Murrabit East December 2013 Outbreak Area.
O442	Swan Hill North January 2014 Vic	
	The area within a 1.5 km radius of the coordinates decimal degrees -35.33448 South and 143.54963 East ("the Swan Hill North January 2014 Outbreak Area").	The area within a 15 km radius of coordinates decimal degrees -35.33448 South and 143.54963 East, excluding the Swan Hill North January 2014 Outbreak Area.
O442	Lake Boga West January 2014 Vic	
	The area within a 1.5 km radius of the coordinates decimal degrees -35.4671 South and 143.59681 East ("the Lake Boga West January 2014 Outbreak Area").	The area within a 15 km radius of coordinates decimal degrees -35.4671 South and 143.59681 East, excluding the Lake Boga West January 2014 Outbreak Area.
O442	Mildura North February 2014 Vic	
	The area within a 1.5 km radius of the coordinates decimal degrees -34.16632 South and 142.15543 East ("the Mildura North February 2014 Outbreak Area").	The area within a 15 km radius of coordinates decimal degrees -34.16632 South and 142.15543 East, excluding the Mildura North February 2014 Outbreak Area.
O445	Kerang January 2013 Vic	
	The area within a 1.5 km radius of the coordinates decimal degrees -35.72551 South and 143.91942 East ("the Kerang January 2013 Outbreak Area").	The area within a 15 km radius of coordinates decimal degrees -35.72551 South and 143.91942 East, excluding the Kerang January 2013 Outbreak Area.
O445	Kerang South April 2013 Vic	
	The area within a 1.5 km radius of the coordinates decimal degrees -35.739896 South and 143.924066 East ("the Kerang South April 2013 Outbreak Area").	The area within a 15 km radius of coordinates decimal degrees -35.739896 South and 143.924066 East, excluding the Kerang South April 2013 Outbreak Area.
O445	Mildura South January 2014 Vic	
	The area within a 1.5 km radius of the coordinates decimal degrees -34.21388 South and 142.14209 East ("the Mildura South January 2014 Outbreak Area").	The area within a 15 km radius of coordinates decimal degrees -34.21388 South and 142.14209 East, excluding the Mildura South January 2014 Outbreak Area.
O445	Murrawee March 2014 Vic	
	The area within a 1.5 km radius of the coordinates decimal degrees -35.29251 South and 143.53023 East ("the Murrawee March 2014 Outbreak Area").	The area within a 15 km radius of coordinates decimal degrees -35.29251 South and 143.53023 East, excluding the Murrawee March 2014 Outbreak Area.

O445	Goodnight North March 2014 NSW	
	The area within a 1.5 km radius of the coordinates decimal degrees -34.90771 South and 143.33809 East ("the Goodnight North March 2014 Outbreak Area").	The area within a 15 km radius of coordinates decimal degrees -34.90771 South and 143.33809 East, excluding the Goodnight North March 2014 Outbreak Area.
O445	Gol Gol North April 2014 NSW	
	The area within a 1.5 km radius of the coordinates decimal degrees -34.16792 South and 142.2184 East ("the Gol Gol North April 2014 Outbreak Area").	The area within a 15 km radius of coordinates decimal degrees -34.16792 South and 142.2184 East, excluding the Gol Gol North April 2014 Outbreak Area.
O445	Mildura Airport April 2014 Vic	
	The area within a 1.5 km radius of the coordinates decimal degrees -34.202534 South and 142.122241 East ("the Mildura Airport April 2014 Outbreak Area").	The area within a 15 km radius of coordinates decimal degrees -34.202534 South and 142.122241 East, excluding the Mildura Airport April 2014 Outbreak Area.
O445	Mourquong (Arumpo) April 2014 NSW	
	The area within a 1.5 km radius of the coordinates decimal degrees -34.13565 South and 142.18804 East ("the Mourquong (Arumpo) April 2014 Outbreak Area").	The area within a 15 km radius of coordinates decimal degrees -34.13565 South and 142.18804 East, excluding the Mourquong (Arumpo) April 2014 Outbreak Area.
O445	Kenley April 2014 Vic	
	The area within a 1.5 km radius of the coordinates decimal degrees -34.84716539 South and 143.3388704 East ("the Kenley April 2014 Outbreak Area").	The area within a 15 km radius of coordinates decimal degrees -34.84716539 South and 143.3388704 East, excluding the Kenley April 2014 Outbreak Area.
O445	Speewa May 2014 NSW	
	The area within a 1.5 km radius of the coordinates decimal degrees -35.21423 South and 143.58526 East ("Speewa May 2014 Outbreak Area").	The area within a 15 km radius of coordinates decimal degrees -35.21423 South and 143.58526 East, excluding the Speewa May 2014 Outbreak Area.
O445	Mildura Central May 2014 Vic	
	The area within a 1.5 km radius of the coordinates decimal degrees -34.18226 South and 142.15495 East ("the Mildura Central May 2014 Outbreak Area").	The area within a 15 km radius of coordinates decimal degrees -34.18226 South and 142.15495 East, excluding the Mildura Central May 2014 Outbreak Area.
O445	Robinvale South May 2014 Vic	
	The area within a 1.5 km radius of the coordinates decimal degrees -34.61471 South and 142.75298 East ("the Robinvale South May 2014 Outbreak Area").	The area within a 15 km radius of coordinates decimal degrees -34.61471 South and 142.75298 East, excluding the Robinvale South May 2014 Outbreak Area.
O445	Mourquong (Link) May 2014 NSW	
	The area within a 1.5 km radius of the coordinates decimal degrees -34.13672 South and 142.1562 East ("the Mourquong (Link) May 2014 Outbreak Area").	The area within a 15 km radius of coordinates decimal degrees -34.13672 South and 142.1562 East, excluding the Mourquong (Link) May 2014 Outbreak Area.
O445	Lake Boga Town May 2014 Vic	
	The area within a 1.5 km radius of the coordinates decimal degrees -35.462369 South and 143.628598 East ("the Lake Boga Town May 2014 Outbreak Area").	The area within a 15 km radius of coordinates decimal degrees -35.462369 South and 143.628598 East, excluding the Lake Boga Town May 2014 Outbreak Area.

O445	Nichols Point June 2014 Vic	
	The area within a 1.5 km radius of the coordinates decimal degrees -34.19399 South and 142.18494 East ("the Nichols Point June 2014 Outbreak Area").	The area within a 15 km radius of coordinates decimal degrees -34.19399 South and 142.18494 East, excluding the Nichols Point June 2014 Outbreak Area.
O445	Swan Hill South West September 2014 NSW	
	The area within a 1.5 km radius of the coordinates decimal degrees -35.359101 South and 143.539998 East ("the Swan Hill South West September 2014 Outbreak Area").	The area within a 15 km radius of coordinates decimal degrees -35.359101 South and 143.539998 East, excluding the Swan Hill South West September 2014 Outbreak Area.
O445	Mildura Town September 2014 NSW	
	The area within a 1.5 km radius of the coordinates decimal degrees -34.20318 South and 142.15662 East ("the Mildura Town September 2014 Outbreak Area").	The area within a 15 km radius of coordinates decimal degrees -34.20318 South and 142.15662 East, excluding the Mildura Town September 2014 Outbreak Area.

Abiu	Durian	Orange
Acerola	Eggplant	Passionfruit
Achachairu	Feijoa	Papaya
Apple	Fig	Peach
Apricot	Granadilla	Peacharine
Avocado	Grape	Pear
Babaco	Grapefruit	Pepino
Banana	Guava	Persimmon
Black sapote	Hog plum	Plum
Blackberry	Jaboticaba	Plumcot
Blueberry	Jackfruit	Pomegranate
Boysenberry	Jew plum	Prickly pear
Brazil cherry (Grumichama)	Ju jube	Pummelo (Pomelo)
Breadfruit	Kiwifruit	Quince
Caimito (Star apple)	Lemon	Rambutan
Cape gooseberry	Lime	Raspberry
Capsicum	Loganberry	Rollinia
Carambola (Starfruit)	Longan	Rose apple
Cashew Apple	Loquat	Santol
Casimiro (White sapote)	Lychee (Litchi)	Sapodilla
Cherimoya	Mandarin	Shaddock
Cherry	Mango	Soursop
Chilli	Mangosteen	Sweetsop (Sugar apple)
Citron	Medlar	Strawberry
Cumquat	Miracle fruit	Tamarillo
Custard apple	Mulberry	Tangelo

SCHEDULE 3 Host fruit

Date	Nashi	Tomato
Dragon fruit	Nectarine	Wax jambus

SCHEDULE 4 Assorted tropical and sub-tropical fruits – inedible peel

	-
Granadilla	Рарауа
Guava (inedible peel varieties only)	Persimmon (inedible peel varieties only)
Jackfruit	Pomegranate
Kiwifruit (inedible peel varieties only)	Prickly pear
	Rambutan
Longan	Sapodilla
Lychee (Litchi)	Soursop
Mango	Sweetsop (Sugar apple)
Mangosteen	Wax jambus
Passionfruit	
	Guava (inedible peel varieties only) Jackfruit Jackfruit (inedible peel varieties only) Longan Lychee (Litchi) Mango Mangosteen

SCHEDULE 5 Citrus fruits

Citron	Lime	Pummelo (Pomelo)
Grapefruit	Mandarin	Shaddock
Lemon	Orange	Tangelo

SCHEDULE 6 Berries

Blackberry	Grape	Raspberry
Blueberry	Loganberry	Strawberry
Boysenberry	Mulberry	

SCHEDULE 7 Exceptions for movement of host fruit

1 Host fruit grown and packed in an area free of Queensland fruit fly

Movement of host fruit from an area free of Queensland fruit fly, subject to the following conditions:

- (a) Prior to movement, the owner or occupier of the property or facility where the host fruit originates must ensure that:
 - (i) any transport vehicles, used bins or used packaging or coverings containing host fruit are free of soil, plant residues and other organic matter; and
 - (ii) any previous incorrect information displayed on the outer covering of the package is removed and the outer covering is legibly marked with the following information:
 - (A) the district of production; and
 - (B) the name, address, postcode and the State or Territory of both the grower and the packer; or where the packer is sourcing from multiple growers, the name, address, postcode and the State or Territory of the packer; and
 - (C) a brief description of the contents of the package; or
 - (iii) where the property or facility is owned or occupied by a business accredited under a Certification Assurance Arrangement, the host fruit is packed and labelled in accordance with any conditions prescribed in the Certification Assurance Arrangement.
- (b) The host fruit is transported under secure conditions.

Note: The procedure under an approved Certification Assurance Arrangement for the purposes of this clause is *ICA-23 Certification of area or property freedom based on monitoring by the accrediting authority.*

2 Host fruit that has received an approved treatment or that has been grown and packed in accordance with an approved systems approach

Movement of host fruit that has, prior to movement, received an approved treatment or that has been grown and packed in accordance with an approved systems approach, subject to the following conditions:

- (a) The owner or occupier of the property or facility from which the host fruit originates must ensure the host fruit remains under secure conditions which prevent infestation by Queensland fruit fly, from post harvest to the time of dispatch and that the host fruit is transported under secure conditions; and
- (b) Prior to movement, the owner or occupier of the property or facility where the host fruit is packed must ensure that:
 - (i) any used packaging or coverings containing host fruit are free of soil, plant residues and other organic matter; and
 - (ii) in the case of host fruit that has been consigned:
 - (A) as a lot for the purpose of producing smaller packs of host fruit and has been repacked in smaller packs; or
 - (B) as a packed lot for the purpose of producing composite lots,

the host fruit has been received, handled, stored and repacked under secure conditions which prevent infestation by Queensland fruit fly; and

- (iii) any individual package contains only one kind of host fruit; and
- (iv) all previous incorrect information displayed on the outer covering of the package is removed and the outer covering is legibly marked with the following information:
 - (A) the district of production; and
 - (B) the name, address, postcode and the State or Territory of both the grower and the packer; or where the packer is sourcing from multiple growers, the name, address, postcode and the State or Territory of the packer; and
 - (C) a brief description of the contents of the package;
 - or
- (v) where the property or facility is owned or occupied by a business accredited under a Certification Assurance Arrangement, the host fruit is packed and labelled in accordance with the Certification Assurance Arrangement.

SCHEDULE 8 Approved treatments for host fruit

1 Definitions

In this Schedule:

hard condition, in the case of avocados, means the flesh is not soft or softening, the skin is not cracked and there is no unbroken skin.

hard green condition, in the case of bananas, means the fruit is hard and green, with no sign of colouration when assessed over the entire surface area and there is no unbroken skin.

immature green condition, in the case of babaco and papaya (excluding defective flower-end type papaya), means the fruit is hard and green and has no ripe colouration.

mature green condition, in the case of:

- (a) babaco and papaya (excluding defective flower-end type papaya), means the fruit is hard and has no more than 25% of ripe colouring at the time of packing.
- (b) bananas, means the flesh is hard and not flexible, the skin is green and shows no yellow colouration except for areas towards the flower end of a fruit where the sun has bleached the skin but the flesh beneath is still hard, and has no pre-harvest cracks, splits, punctures or other breaks that penetrate through to the flesh.
- (c) black sapote, means the skin is free from any black colouring and there is no unbroken skin.
- (d) passionfruit, means the skin is smooth and unwrinkled and there is no unbroken skin.
- (e) Tahitian lime, means the skin has no yellow colouration and there is no unbroken skin.

unbroken skin means the skin has no pre-harvest cracks, punctures, pulled stems or other breaks which penetrate through the skin and that have not healed with callus tissue.

2 Dimethoate Dip

- (1) Assorted tropical and sub-tropical fruits inedible peel (excluding black sapote, breadfruit, jackfruit, longan, defective flower-end type papaya, mango, persimmon, custard apple, cherimoya, soursop, sweetsop and other Annona spp.), abiu, chilli, rollinia, santol and tamarillo:
 - (a) treated postharvest by full immersion in a dip containing 400 mg/L dimethoate for:
 - (i) a period of 1 minute; or
 - (ii) in the case of passionfruit, dipping for a period of 10 seconds provided the fruit remains wet for a further 60 seconds; and

- (2) Citrus fruits:
 - (a) treated postharvest by full immersion in a dip containing 400 mg/L dimethoate for a period of 1 minute; and
 - (b) dipping must be the final treatment before packing, except where a non-recovery gloss coating (wax) and/or compatible fungicide may be added within 24 hours of treatment.
- (3) Mangoes (Kensington Pride, Calypso, R2E2 and Honey Gold varieties only):
 - (a) a sample of the lot inspected before treatment and found free of Queensland fruit fly larvae; and
 - (b) treated postharvest by full immersion in a dip containing 400 mg/L dimethoate for a period of 1 minute; and (b) limit is a standard for a limit in the factor of th
 - (c) dipping must be the final treatment before packing.

Note: The procedure under an approved Certification Assurance Arrangement is *ICA-01 Dipping with dimethoate or fenthion*.

3 Dimethoate Flood Spray

- (1) Assorted tropical and sub-tropical fruits inedible peel (excluding black sapote, breadfruit, jackfruit, longan, defective flower-end type papaya, mango, persimmon, custard apple, cherimoya, soursop, sweetsop and other Annona spp.), abiu, rollinia, santol and tamarillo:
 - (a) treated postharvest by flood spraying in a single layer with a mixture containing 400 mg/L dimethoate at a rate of at least 16 L/minute/m² of the area being flood sprayed, providing complete coverage of the fruit for a minimum of 10 seconds after which the fruit must remain wet for a further 60 seconds; and
 - (b) spraying must be the final treatment before packing.
- (2) Citrus fruits:
 - (a) treated postharvest by flood spraying in a single layer with a mixture containing 400 mg/L dimethoate at a rate of at least 16 L/minute/m² of the area being flood sprayed, providing complete coverage of the fruit for a minimum of 10 seconds after which the fruit must remain wet for a further 60 seconds; and
 - (b) spraying must be the final treatment before packing, except where a non-recovery gloss coating (wax) and/ or compatible fungicide may be added within 24 hours of treatment.
- (3) Mangoes (Kensington Pride, Calypso, R2E2 and Honey Gold varieties only):
 - (a) a sample of the lot is inspected before treatment and found free of Queensland fruit fly larvae; and
 - (b) treated postharvest by flood spraying in a single layer with a mixture containing 400 mg/L dimethoate with a rate of at least 16 L/minute/m² of the area being flood sprayed, providing complete coverage of the fruit for a minimum of 10 seconds after which the fruit must remain wet for a further 60 seconds; and
 - (c) spraying must be the final treatment before packing.

Note: The procedure under an approved Certification Assurance Arrangement is *ICA-02 Flood spraying with dimethoate or fenthion.*

4 Fenthion Dip

- (1) Assorted tropical and sub-tropical fruits inedible peel (excluding caimito, mango, persimmon, custard apple, cherimoya, soursop, sweetsop and other Annona spp. and defective flower-end type papaya):
 - (a) treated postharvest by full immersion in a dip containing 412.5 mg/L fenthion for:
 - (i) a period of 1 minute; or
 - (ii) in the case of longan, lychee, passionfruit and rambutan, dipping for a period of 10 seconds provided the fruit remains wet for a further 60 seconds; and
 - (b) dipping must be the final treatment before packing.
- (2) Chilli (excluding hollow fruited chilli):
 - (a) treated postharvest by full immersion in a dip containing 412.5 mg/L fenthion for a period of 1 minute; and(b) dipping must be the final treatment before packing.
- (3) Mangoes (Kensington Pride, Calypso, R2E2 and Honey Gold varieties only):
 - (a) a sample of the lot inspected before treatment and found free of Queensland fruit fly larvae; and
 - (b) treated postharvest by full immersion in a dip containing 412.5 mg/L fenthion for a period of 1 minute; and
 - (c) dipping must be the final treatment before packing.

Note: The procedure under an approved Certification Assurance Arrangement is *ICA-01 Dipping with dimethoate or fenthion*.

5 Fenthion Flood Spray

- (1) Assorted tropical and sub-tropical fruits inedible peel (excluding mango, persimmon, custard apple, cherimoya, soursop, sweetsop and other Annona spp. and defective flower-end type papaya) and chilli:
 - (a) treated postharvest by flood spraying, in a single layer with a mixture containing 412.5 mg/L fenthion at a rate of at least 16 L/minute/m² of the area being flood sprayed, providing complete coverage of the host fruit for a minimum of 10 seconds after which the host fruit must remain wet for a further 60 seconds; and
 - (b) spraying must be the final treatment before packing.

- (2) Mangoes (Kensington Pride, Calypso, R2E2 and Honey Gold varieties only):
 - (a) a sample of the lot inspected before treatment and found free of Queensland fruit fly larvae; and
 - (b) treated postharvest by flood spraying in a single layer with a mixture containing 412.5 mg/L fenthion at a rate of at least 16 L/minute/ m² of the area being flood sprayed, providing complete coverage of the host fruit for a minimum of 10 seconds after which the host fruit must remain wet for a further 60 seconds; and
 - (c) spraying must be the final treatment before packing.

Note: The procedure under an approved Certification Assurance Arrangement is *ICA-02 Flood spraying with dimethoate or fenthion*.

6 Fenthion Non-Recirculating Spray

- (1) Avocados treated in a single layer non-recirculating system with a mixture containing 412.5 mg/L fenthion at a rate of at least 0.6 L/minute/m², providing complete coverage of the host fruit for a minimum of 10 seconds after which the host fruit must remain wet for a further 60 seconds.
- (2) Mangoes (Kensington Pride, Calypso, R2E2 and Honey Gold varieties only):
 - (a) a sample of the lot inspected before treatment and found free of Queensland fruit fly larvae; and
 - (b) treated in a single layer non-recirculating system with a mixture containing 412.5 mg/L fenthion at a rate of at least 1.2 L/minute/m², providing complete coverage of the host fruit for a minimum of 10 seconds after which the host fruit must remain wet for a further 60 seconds.

Note: The procedure under an approved Certification Assurance Arrangement is *ICA-03 Low volume non-recirculated spraying with fenthion*.

7 Methyl Bromide Fumigation

- (1) Any host fruit:
 - (a) fumigated postharvest with a fumigant containing 1000 g/kg methyl bromide as its only active constituent for 2 hours at the following rates:
 - (i) $10.0^{\circ}C 14.9^{\circ}C$ at 48 g/m³; or
 - (ii) $15.0^{\circ}C 20.9^{\circ}C$ at 40 g/m³; or
 - (iii) $21.0^{\circ}C + at 32 \text{ g/m}^3$; and

(b) in the case of defective flower end-type papaya, is in a mature green condition.

(2) In this clause:

mature green condition means the fruit is hard and has no more than 25% ripe colouring at the time of packing. **Note:** The procedure under an approved Certification Assurance Arrangement is *ICA-04 Fumigating with methyl bromide*.

8 Postharvest Cold Treatment

- (1) Any host fruit (excluding lemons), treated postharvest at a temperature of:
 - (a) $0^{\circ}C \pm 0.5^{\circ}C$ for a minimum of 14 days; or
 - (b) $1.0^{\circ}C \pm 0.5^{\circ}C$ to $3.0^{\circ}C \pm 0.5^{\circ}C$ for a minimum of 16 days.

(2) Lemons treated post harvest at a temperature of $0.0^{\circ}C \pm 0.5^{\circ}C$ to $3.0^{\circ}C \pm 0.5^{\circ}C$ for a minimum of 14 days.

Note: The procedure under an approved Certification Assurance Arrangement is *ICA-07 Cold treatment*.

9 Hot Water Treatment

Mangoes treated by full immersion in hot water at a temperature of 46.0°C for a minimum of 10 minutes, as measured in the water and at or as near as practicable to the seed of 3 fruits.

Note: The procedure under an approved Certification Assurance Arrangement is ICA-10 Hot water treatment of mangoes.

10 High Temperature Forced Air

Papaya treated in a hot air chamber, at a temperature of 47.2°C for at least 3.5 hours as measured in the seed cavity.

11 Vapour Heat Treatment

Mangoes treated by vapour heat at a temperature of:

- (a) 46.5°C for 20 minutes; or
- (b) 47.0°C for 15 minutes.

Note: The procedure under an approved Certification Assurance Arrangement is ICA-05 Vapour heat treatment of mangoes under AQIS supervision.

12 Gamma Irradiation

Any host fruit approved for irradiation by the Food Standards Australia New Zealand (FSANZ) treated post harvest with gamma irradiation at a minimum dose of 150Gy.

Note: The procedure under an approved Certification Assurance Arrangement is ICA-55 Irradiation treatment.

13 Mature green condition

(1) Black sapote, passionfruit and Tahitian lime harvested and packed in a mature green condition.

Note: The procedure under an approved Certification Assurance Arrangement is ICA-15 Mature green condition of passionfruit, Tahitian limes and black sapotes.

(2) Banana harvested and packed in a mature green condition.

Note: The procedure under an approved Certification Assurance Arrangement is *ICA-16 Certification of mature green condition of bananas*.

14 Immature green condition

Papaya (excluding defective flower-end type papaya) and babaco harvested and packed in an immature green condition. **Note:** The procedure under an approved Certification Assurance Arrangement is *ICA-08 Mature green condition and immature green condition of papaw and babaco*.

15 Hard green condition

Bananas (Cavendish variety only) in a hard green condition at the time of packing.

Note: The procedure under an approved Certification Assurance Arrangement is *ICA-06 Certification of hard green bananas*.

16 Hard condition

Avocados (Hass and Lamb Hass cultivars only) harvested in a hard condition and stored in secured conditions within 24 hours of harvest.

Note: The procedure under an approved Certification Assurance Arrangement is *ICA-30 Hard condition of avocado for Mediterranean fruit fly and Queensland fruit fly.*

17 Unbroken skins

Durian, jaboticaba, jackfruit, longan, lychee, mangosteen, pomegranate and rambutan harvested and packed with unbroken skin.

Note: The procedure under an approved certification assurance arrangement is ICA-13 Unbroken skin condition of approved fruits.

SCHEDULE 9 Approved systems approaches for host fruit

1 Pre-harvest treatment and postharvest inspection

- (1) Capsicum and chilli:
 - (a) treated pre-harvest with:
 - (i) dimethoate in accordance with all label and APVMA permit directions for the in-field control of Queensland fruit fly; or
 - (ii) a program of cover sprays with a chemical containing 500 g/L trichlorfon or 440 g/L maldison (capsicum only) applied a minimum of 21 days prior to harvest in accordance with all label and APVMA permit directions for the control of Queensland fruit fly; or
 - (iii) for capsicum only, grown in Queensland or the Northern Territory and treated with a program of fenthion cover sprays in accordance with all label and APVMA permit directions for the control of Queensland fruit fly; and
 - (b) inspected postharvest, where a sample of the lot is inspected and found free of Queensland fruit fly.

Note: The procedure under an approved Certification Assurance Arrangement is ICA-26 Pre-harvest treatment and postharvest inspection of tomatoes, capsicums, chillies and eggplant.

- (2) Eggplant and tomato:
 - (a) treated pre-harvest with a program of cover sprays with a chemical containing 500 g/L trichlorfon applied a minimum of 21 days prior to harvest in accordance with all label and APVMA permit directions for the control of Queensland fruit fly; and
 - (b) inspected postharvest, where a sample of the lot is inspected and found free of Queensland fruit fly.

Note: The procedure under an approved Certification Assurance Arrangement is *ICA-26 Pre-harvest treatment* and postharvest inspection of tomatoes, capsicums, chillies and eggplant.

- (3) Tomato:
 - (a) treated pre-harvest with a program of cover sprays with a chemical containing 500 g/L trichlorfon or 440 g/L maldison applied a minimum of 21 days prior to harvest in accordance with all label and APVMA permit directions for the control of Queensland fruit fly; and
 - (b) harvested and packed in a mature green condition.
 - (c) In subclause (3) (b):

mature green condition means the tomato has no more than a 2 cm diameter area of pink to red colour at the stylar end at the time of colour sorting after harvest.

Note: The procedure under an approved Certification Assurance Arrangement is ICA-27 Mature green condition of tomatoes.

(4) Capsicum and tomatoes grown in the Bowen – Gumlu region, Queensland:(a) produced between 1 May to 30 November inclusive; and

- (b) treated pre-harvest with a program of cover sprays with a chemical containing:
 - (i) 100 g/L bifenthrin; or
 - (ii) 250 g/L bifenthrin; or
 - (iii) 225 g/L methomyl;

in accordance with all label requirements and APVMA permit directions for the control of Queensland fruit fly; and

- (c) inspected postharvest at the rate of
 - (i) a minimum of 2% of the consignment; or
 - (ii) 600 units,

whichever is the greater, and found free of Queensland fruit fly larvae.

Note: The procedure under an approved Certification Assurance Arrangement is *ICA-48 Pre-harvest treatment* and postharvest inspection of tomatoes and capsicums in the Bowen – Gumlu region.

- (5) Blueberry:
 - (a) treated pre-harvest with a program of cover sprays with a chemical containing:
 - (i) 400 g/L dimethoate; or
 - (ii) 500 g/L trichlorfon; or
 - (iii) 440 g/L maldison,

in accordance with all label and APVMA permit directions for the control of Queensland fruit fly; and

(b) sampled and inspected postharvest and found free of Queensland fruit fly larvae.

Note: The procedure under an approved Certification Assurance Arrangement is *ICA-21 Pre-harvest treatment* and inspection of stonefruit, blueberries, persimmon and pomefruit.

- (6) Stonefruit (except cherries, nectarines and plums):
 - (a) treated pre-harvest with a program of cover sprays with a chemical containing:
 - (i) 500 g/L trichlorfon; or
 - (ii) 440 g/L maldison; or
 - (iii) any combination of trichlorfon, maldison and a product containing 500 g/L clothianidin,

in accordance with all label or APVMA permit directions for the control of Queensland fruit fly; and

(b) inspected post-harvest and found free of Queensland fruit fly larvae and free of broken skins.

Note: The procedure under an approved Certification Assurance Arrangement is *ICA-21 Pre-harvest treatment* and inspection of approved host fruit.

- (7) Cherries:
 - (a) treated pre-harvest with a program of cover sprays with a chemical containing:
 - (i) 500 g/L trichlorfon; or
 - (ii) 440 g/L maldison,

in accordance with all label directions for the control of Queensland fruit fly; and

(b) inspected postharvest at the rate of 1 package in every 100 and found free of Queensland fruit fly larvae and free of broken skins.

Note: The procedure under an approved Certification Assurance Arrangement is ICA-21 Pre-harvest treatment and inspection of stonefruit, blueberries, persimmon and pomefruit.

- (8) Persimmon, nectarine and plum:
 - (a) treated pre-harvest with a program of cover sprays with a chemical containing:
 - (i) 500 g/L trichlorfon; or
 - (ii) 440 g/L maldison; or
 - (iii) any combination of trichlorfon, maldison and a product containing 500 g/L clothianidin,

in accordance with all label or APVMA permit directions for the control of Queensland fruit fly; or

- (b) treated pre-harvest with a program of cover sprays with a chemical containing 550 g/L fenthion and followed with at least two (2) cover sprays with a chemical containing:
 - (i) 500 g/L trichlorfon; or
 - (ii) 440 g/L maldison; or
 - (iii) 500g/L clothianidin; or
 - (iv) any combination of trichlorfon, maldison and clothianidin,

in accordance with all label or APVMA permit directions for the control of Queensland fruit fly; and

(c) inspected post-harvest and found free of Queensland fruit fly larvae and free of broken skins.

Note: The procedure under an approved Certification Assurance Arrangement is *ICA-21 Pre-harvest treatment* and inspection of approved host fruit.

(9) Pome fruit:

- (a) treated pre-harvest with a program of cover sprays with a chemical containing:
 - (i) 500 g/L trichlorfon; or
 - (ii) any combination of trichlorfon and a product containing 500 g/L clothianidin,

in accordance with all label or APVMA permit directions for the control of Queensland fruit fly; and

(b) inspected post-harvest and found free of Queensland fruit fly larvae and free of broken skins.

Note: The procedure under an approved Certification Assurance Arrangement is *ICA-21 Pre-harvest treatment* and inspection of approved host fruit.

- (10) Table grape:
 - (a) treated pre-harvest with a program of:
 - (i) bait sprays applied to every alternate row of vines at the rate of at least 100 mL per 8 m of vine, at a maximum interval of 7 days commencing 6 weeks prior to harvest to the completion of harvest with:
 - (A) an insecticide containing 15.4 L of 0.24 g/L spinosad per 100 L of water; or
 - (B) a mixture containing 2 L yeast autolysate protein and 435 mL of 1150 g/L maldison per 100 L of water; or
 - (ii) cover sprays applied to all vines with a chemical containing:
 - (A) 500 g/L trichlorfon; or
 - (B) 440 g/L maldison, or
 - (C) 550 g/L fenthion followed with at least three (3) cover sprays with a chemical containing 500 g/L trichlorfon or 440 g/L maldison,

in accordance with all label and APVMA permit directions for the control of Queensland fruit fly; or

- (b) treated with a combined program of bait sprays and cover sprays applied in accordance with all the requirements of (i) and (ii) above, at intervals determined by the type of spray in the most recent application; and
- (c) inspected postharvest where a sample of the fruit is inspected and found free of Queensland fruit fly larvae. **Note:** The procedure under an approved Certification Assurance Arrangement is *ICA-20 Pre-harvest treatment and inspection of grapes*.
- (11) Strawberries grown in south east Queensland:
 - (a) treated with a pre-harvest field control program of Male Annihilation Technique (MAT) devices consisting of:
 - (i) MAT devices being placed on the perimeter of the source property at 20 metre intervals and attached to available vegetation (for example, trees and woody shrubs) or artificial structures; and
 - (ii) the MAT devices being placed in accordance with clause 1 (10) (a) (i) from the time of planting and renewed every three months until all plants are removed; and
 - (b) treated with a program of perimeter bait sprays containing:
 - (i) 0.24 g/L spinosad; or
 - (ii) 440 g/L maldison; or
 - (iii) 1000 g/L maldison; or
 - (iv) 1150 g/L maldison,

in accordance with all label requirements and APVMA permit directions applied as either:

- (i) a strip spray; or
- (ii) a spot spray; and
- (iii) at a maximum interval of 7 days commencing from:
 - (A) the time of planting; or
 - (B) in the case of ration crops (being the second or later crops taken from the regrowth of a crop after it has been harvested once) 1 May; and
- (iv) applied to the strawberry blocks until:
 - (A) the completion of harvest of all strawberries from the source property; or
 - (B) all strawberries have been removed from the block; or
 - (C) all strawberry plants have been sprayed out or removed from the block; or
 - (D) the pre-harvest cover spray program specified in paragraph 1 (10) (c) has commenced; and
- (c) treated with a program of cover sprays applied to each block of strawberries grown on the property at an interval of every 7 to 10 days, commencing prior to 10 August until the completion of harvest:

- (i) with a chemical containing:
 - (A) 500 g/L trichlorfon; or
 - (B) 440 g/L maldison; or
 - (C) 1000 g/L maldison; or
 - (D) 1150 g/L maldison,

in accordance with all label requirements and APVMA permit directions for the control of Queensland fruit fly; or

- (ii) with:
 - (A) a chemical containing 120 g/L spinetoram applied at the maximum rate of 400 mL per hectare of plants and in accordance with all label requirements and APVMA permit directions; and
 - (B) a program of bait sprays applied in accordance with paragraph 1 (10) (b); and
- (d) grown under a field hygiene program including:
 - (i) the disposal of infested or untreated fruit; and
 - (ii) the management of abandoned or spent strawberry blocks,
 - in a manner generally accepted as likely to prevent the spread of Queensland fruit fly; and
- (e) inspected during harvest and postharvest in accordance with the specifications of *ICA-34 Pre-harvest field control and inspection of strawberries* and found free from live Queensland fruit fly larvae.

Note: The procedure under an approved Certification Assurance Arrangement is *ICA-34 Pre-harvest field control* and inspection of strawberries.

2 Pre-harvest treatment and inspection, and post harvest treatment

- (1) Custard apple, cherimoya, soursop, sweetsop and other Annona spp:
 - (a) treated pre-harvest with a program of:
 - (i) cover sprays applied to all host fruit trees at a maximum interval of 14 days commencing 6 weeks prior to harvest to the completion of harvest with a mixture containing:
 - (A) 75 mL of 550 g/L fenthion per 100 L of mixture; or
 - (B) 75 mL of 400 g/L dimethoate per 100 L of mixture; or
 - (ii) bait sprays applied at the rate of at least 100 mL to all host fruit trees at a maximum interval of 7 days commencing 6 weeks prior to harvest to the completion of harvest with a mixture containing:
 - (A) 2 L yeast autolysate protein and 435 mL of 1150 g/L maldison per 100 L of water; or
 - (B) 2 L yeast autolysate protein and 780 mL of 500 g/L trichlorfon per 100 L of water; or
 - (C) 15.4 L of 0.24 g/L spinosad per 100 L of water; and
 - (b) inspected postharvest where a sample of the lot is inspected and found free of Queensland fruit fly larvae and free of broken skins; and
 - (c) treated postharvest (final treatment before packing):
 - (i) by full immersion for a period of 1 minute in a dip containing:
 - (A) 400 mg/L dimethoate; or
 - (B) 412.5 mg/L fenthion; or
 - (ii) by flood spraying in a single layer at a rate of at least 16 L/minute/m² of the area being flood sprayed, providing complete coverage of the fruit for a minimum of 10 seconds after which the fruit must remain wet for a further 60 seconds with a mixture containing:
 - (A) 400 mg/L dimethoate; or
 - (B) 412.5 mg/L fenthion.

Note: The procedure under an approved Certification Assurance Arrangement is *ICA-18 Treatment and inspection* of custard apple and other Annona spp., in conjunction with *ICA-01 Dipping with dimethoate or fenthion or ICA-02 Flood spraying with dimethoate or fenthion*.

- (2) Mangoes (excluding Kensington Pride, Calypso, R2E2 and Honey Gold varieties):
 - (a) treated pre-harvest with a program of:
 - (i) cover sprays applied to all host fruit trees at a maximum interval of 14 days commencing 6 weeks prior to harvest to the completion of harvest with a mixture containing:
 - (A) 75 mL of 550 g/L fenthion per 100 L of mixture; or
 - (B) 75 mL of 400 g/L dimethoate per 100 L of mixture; or
 - (ii) bait sprays applied at the rate of at least 100 mL to all host fruit trees at a maximum interval of 7 days commencing 6 weeks prior to harvest to the completion of harvest with a mixture containing:
 - (A) 15.4 L of 0.24 g/L spinosad per 100 L of water; or
 - (B) 2 L yeast autolysate protein and 435 mL of 1150 g/L maldison per 100 L of water; and

- (b) inspected postharvest where a sample of the lot is inspected and found free of Queensland fruit fly larvae; and
- (c) treated postharvest (final treatment prior to packing):
 - (i) by full immersion for a period of 1 minute in a dip containing:
 - (A) 400 mg/L dimethoate; or
 - (B) 412.5 mg/L fenthion; or
 - (ii) by flood spraying in a single layer at a rate of at least 16 L/minute/m² of the area being flood sprayed, providing complete coverage of the fruit for a minimum of 10 seconds after which the fruit must remain wet for a further 60 seconds with a mixture containing:
 - (A) 400 mg/L dimethoate; or
 - (B) 412.5 mg/L fenthion,
 - (iii) in a single layer non-recirculating system with a mixture containing 412.5 mg/L fenthion at a rate of at least 1.2 L/minute/m², providing complete coverage of the host fruit for a minimum of 10 seconds after which the host fruit must remain wet for a further 60 seconds.

Note: The procedure under an approved Certification Assurance Arrangement is *ICA-19 Treatment and inspection of mangoes*, in conjunction with *ICA-01 Dipping with dimethoate or fenthion* or *ICA-02 Flood spraying with dimethoate or fenthion* or *ICA-03 Low volume non-recirculated spraying with fenthion*.

3 Fruit fly monitoring, pre-harvest baiting, and postharvest inspection

- (1) Citrus fruits (excluding Meyer lemons) grown in Queensland, west of the coastal ranges and south of latitude 22 south and harvested during the period 1 March to 25 August inclusive:
 - (a) treated with a program of bait sprays applied to all host fruit trees in accordance with all label requirements at a maximum interval of 7 days commencing 12 weeks prior to harvest to the completion of harvest with:
 - (i) a mixture containing 2 L yeast autolysate protein; and
 - (A) 435 mL of 1150 g/L maldison per 100 L of water; or
 - (B) 400 g of 500 g/kg chlorpyrifos per 100 L of water; or
 - (C) 400 mL of 500 g/L chlorpyrifos per 100 L of water; or
 - (D) 780 mL of 500 g/L trichlorofon per 100 L of water; or
 - (ii) a mixture containing 15.4 L of spinosad per 100 L of water; and
 - (b) treated with a program of Queensland fruit fly trapping and monitoring using at least 2 Lynfield traps or equivalent fruit fly traps that comply with the *Code of Practice for the Management of Queensland Fruit Fly*, placed so that every tree within the orchard is within 400 m of a trap, which are inspected at least every 7 days; and
 - (c) inspected postharvest where a sample of the lot is inspected after packing and found free of Queensland fruit fly larvae.

Note: The procedure under an approved Certification Assurance Arrangement is *ICA-28 Pre-harvest treatment* (*bait spraying*) and inspection of citrus.

- (2) Host fruit grown and packed within a suspension area (excluding an outbreak area) which is under an active eradication program:
 - (a) treated with a program of Queensland fruit fly trapping and monitoring with at least 1 Queensland fruit fly trap installed on the property, monitored in accordance with the *Code of Practice for the Management of Queensland fruit fly*; and
 - (b) treated with a program of bait sprays applied:
 - (i) a minimum of 2 weeks prior to harvest to the completion of harvest; and
 - (ii) to all host fruit trees with fruit at a stage susceptible to Queensland fruit fly (unless receiving an alternative program of cover sprays), and
 - (iii) in accordance with all label and APVMA permit directions; and
 - (iv) with a mixture containing:
 - (A) 435 mL of 1150 g/L maldison with 2 litres of yeast autolysate protein lure per 100 litres of water; or
 - (B) 15.4 L of 0.24 g/L spinosad per 100 L of water; and
 - (c) inspected postharvest in accordance with the specification of *ICA-56 Pre-harvest baiting and inspection protocol for Pest Free Areas* and found free of Queensland fruit fly larvae.

Note: The procedure under an approved Certification Assurance Arrangement is *ICA-56 Pre-harvest baiting and inspection protocol for Pest Free Areas.*

4 Untreated wine grapes for processing

Wine grapes:

(a) contained in bins or containers cleaned free from all plant debris and soil prior to packing and loading; and

- (b) transported in a vehicle ("the transport vehicle"):
 - (i) cleaned free from all plant debris and soil prior to movement; and
 - (ii) secured so as to prevent infestation by Queensland fruit fly and spillage during transportation by:
 - (A) covering with a tarpaulin, shade cloth, bin cover or other covering; or
 - (B) containing within the transport vehicle; and
 - (iii) travelling by the most direct route to the receiving processor; and
- (c) upon receipt at the receiving processor:
 - (i) processed within 24 hours of receipt; and
 - (ii) all measures to avoid spillage of host fruit are taken and where spillages occur, are disposed of in a manner generally accepted as likely to prevent the spread of Queensland fruit fly; and
 - (iii) all processing wastes are disinfested by heat or freezing, or are buried.

Note: The procedure under an approved certification assurance arrangement is ICA-33 Movement of Wine Grapes.

5 Host fruit grown and packed in accredited pest free place of production

(1) In this clause:

accredited pest free place of production means the place where the host fruit is grown, assembled, inspected, packed, stored, certified and dispatched in accordance with either of the following Certification Assurance Arrangements and that is currently accredited under either of the following Certification Assurance Arrangements:

(a) CA-01 Queensland fruit fly pest free place of production; or

(b) CA-14 Pest free place of production – QFF Monitoring and Inspection – Open Air Facility, Tumbarumba.

equivalent trap means a fruit fly trap that complies with the *Code of Practice for the Management of Queensland Fruit Fly.*

host plant means a plant that produces host fruit.

pest buffer area means the area between 500 metres and 1,000 metres of the pest free production facility.

pest free production facility means an enclosed facility, that is within an accredited pest free place of production, at which the entry, internal and exit doors are able to be sealed so as to prevent the entry of Queensland fruit fly. *pest surveillance area* means the area within 500 metres of the pest free production facility.

- (2) Tomatoes grown in a pest free production facility and that are:
 - (a) treated with the following program of Queensland fruit fly trapping and monitoring:
 - (i) a minimum of 4 Lynfield traps or equivalent traps positioned within the pest free production facility; and
 - (ii) a minimum of 4 Lynfield traps or equivalent traps positioned within the pest surveillance area so that every host plant within the pest surveillance area is within 400 metres of a trap; and
 - (iii) a minimum of 4 Lynfield traps or equivalent traps positioned within the pest buffer area so that every host plant within the pest buffer area is within 1000 metres of a trap; and
 - (iv) the traps are inspected at least every 7 days; and
 - (v) the traps are monitored by a person accredited to monitor traps under a Certification Assurance Arrangement and whose name appears on the training register maintained under a Certification Assurance Arrangement; and
 - (b) not treated with any chemical for the control of Queensland fruit fly; and
 - (c) inspected postharvest:
 - (i) at the rate of 2 packages in 100 packages; or
 - (ii) where 1 to 4 male Queensland fruit fly are trapped within a 14 day period within the pest free production facility, at the rate of 1 package in 25 packages; and
 - (d) grown under a hygiene program which includes the disposal of over ripe, rotten or reject tomatoes outside the pest surveillance area in a manner generally accepted as likely to prevent the establishment and spread of Queensland fruit fly; and
 - (e) grown under a program under which all host plants within the pest surveillance area and within the pest buffer area are treated with a product with known efficacy for the control of Queensland fruit fly and in accordance with all label requirements and APVMA permit directions for the control of Queensland fruit fly.

Note: The procedure under an approved Certification Assurance Arrangement is *CA-01 Queensland fruit fly pest free place of production*.

- (3) Blueberries grown within an accredited pest free place of production at Tumbarumba and that are:
 - (a) treated with the following program of Queensland fruit fly trapping and monitoring:
 - (i) a minimum of 4 Lynfield traps or equivalent traps positioned within the accredited pest free place of production so that every host plant within the accredited pest free place of production is within 400 metres of a trap; and

- (ii) the traps are inspected at least every 7 days; and
- (iii) the traps are monitored starting at least 4 weeks prior to the commencement of harvest and continued to completion of harvest; and
- (iv) the traps are monitored by a person accredited to monitor traps under a Certification Assurance Arrangement and whose name appears on the training register maintained under a Certification Assurance Arrangement; and
- (b) not treated with any chemical for the control of Queensland fruit fly; and
- (c) inspected postharvest:
 - (i) at the rate of 2 packages in 100 packages; or
 - (ii) where 1 to 4 male Queensland fruit fly are trapped within a 14 day period, at the rate of 1 package in 25 packages; and
- (d) grown under a hygiene program which includes the disposal of over ripe, rotten or reject blueberries in a manner generally accepted as likely to prevent the establishment and spread of Queensland fruit fly; and
- (e) grown under a program under which all host plants other than blueberry host plants are excluded from within the accredited pest free place of production.

Note: The procedure under an approved Certification Assurance Arrangement is CA-14 Pest free place of production – *QFF Monitoring and Inspection – Open Air Facility, Tumbarumba.*

LANDS

ARMIDALE CROWN LANDS OFFICE 108 Faulkner Street (PO Box 199A), Armidale NSW 2350 Phone: (02) 6770 3100 Fax (02) 6771 5348

NOTICE OF PURPOSE OTHER THAN THE DECLARED PURPOSE PURSUANT TO SECTION 34A(2) OF THE CROWN LANDS ACT 1989

PURSUANT to section 34A (2) (b) of the Crown Lands Act 1989, the Crown reserve with the declared public purpose specified in Column 2 of the Schedule, is to be used or occupied for a purpose other than the declared purpose specified in Column 1 of the Schedule.

KEVIN HUMPHRIES, M.P., Minister for Natural Resources, Lands and Water

SCHEDULE

Column 1 Bridge Construction (Relevant Interest – S34a Licence – RI 535856); Road Construction (Relevant Interest – S34a Licence – RI 535856); Access (Relevant Interest – S34a Licence – RI 535856) *Column 2* Reserve No. 96040 Public Purpose: future public requirements Notified: 11 June 1982 File Reference: 14/05277

GOULBURN OFFICE 159 Auburn Street, Goulburn NSW 2580 (PO Box 2215, Dangar NSW 2309) Phone: (02) 4824 3700 Fax: (02) 4822 4287

APPOINTMENT OF TRUST BOARD MEMBERS

PURSUANT to section 93 of the Crown Lands Act 1989, the persons whose names are specified in Column 1 of the Schedule hereunder are appointed, for the terms of office specified in that Column, as members of the trust board for the reserve trust specified opposite thereto in Column 2, which has been established and appointed as trustee of the reserve referred to opposite thereto in Column 3 of the Schedule.

> KEVIN HUMPHRIES, M.P. Minister for Natural Resources, Lands and Water

SCHEDULE 1

Column 1	Column 2	Column 3
Darren SARGENT	Murrumburrah	Dedication No.
(re-appointment)	Showground	530014
Robert Edward	Trust	
STEWART		Public Purpose:
(re-appointment)		showground
Barry Neville		-
ALCORN		Notified: 25
(re-appointment)		August 1909
Neville John		-
ALCORN		File Reference:
(re-appointment)		GB80R180-004
Ross Roy		
FLANERY		
(new member)		
Brenda Joy		
MCDONALD		
(re-appointment)		
Kevin William		
BRADFORD		
(re-appointment)		
For a term commen	ncing the date of th	nis notice and expiring

09 October 2019.

SCHEDULE 2

Column 1	Column 2	Column 3
James Victor	Murrumburrah	Reserve No.
ROWORTH	High School	1033988
(new member)	Reserve Trust	Public
		Purpose:
		public school
		purposes
		Notified: 23
		December 2011
		File Reference:
		14/05056
-		

For a term commencing the date of this notice and expiring 22 December 2016.

SCHEDULE 3

Column 2 Column 3 Rve Park Reserve No. Showground Trust

82961

Column 2 Column 1 Colleen Evelyn BARTON (new member) Edwin Charles **GIBBONS** (re-appointment) Darryl Donald MEDWAY (re-appointment) Philip John GORHAM (re-appointment)

Column 3 Public Purpose: showground public recreation Notified: 16 December 1960 File Reference: GB80R174-004

For a term commencing 06 November 2014 and expiring 05 November 2019.

SCHEDULE 4

Column 3 Column 1 Column 2 Robert Claude Jerrawa Reserve No. Anthony Showground 74024 SMEDLEY Trust Public Purpose: (re-appointment) addition Rebecca SMEDLEY public recreation (new member) Notified: 9 Harold Charles February 1951 HEAT (re-appointment) Reserve No. Carolyn BLAKELEY 35398 Public Purpose: (new member) public recreation John Melville THOMPSON Notified: 6 (re-appointment) December 1902 Gloria June File Reference: **NEWMAN** GB80R280-004 (re-appointment) For a term commencing the date of this notice and expiring 09 October 2019.

SCHEDULE 5

Column 1 Column 2 Koorawatha Albert Henry HOUGHTON Showground (re-appointment) Trust David Allan KNOX (re-appointment) Andrew Ernest LOUGHHEAD (re-appointment) Raymond Paul WOOD (new member) Robert Charles TRENGOVE (re-appointment) Leslie Ross HYDE (new member) Daniel Colin HAZELTON (new member)

Column 3 Reserve No. 30102

Public Purpose: public recreation Notified: 28 October 1899 File Reference: GB80R209-002

For a term commencing 01 December 2014 and expiring 30 November 2019

OFFICIAL NOTICES

GRAFTON OFFICE 49-51 Victoria Street, Grafton NSW 2460 (PO Box 2185, Dangar NSW 2309) Phone: 1300 886 235 Fax: (02) 6642 5375

NOTIFICATION OF CLOSING OF A ROAD

IN pursuance of the provisions of the Roads Act 1993, the road hereunder described is closed and the lands comprised therein cease to be public road and the rights of passage and access that previously existed in relation to the road is extinguished. Upon closing, title to the land, comprising the former public road, vests in the body specified in the Schedule hereunder.

> Kevin Humphries, M.P., Minister for Natural Resources, Lands and Water

> > Description

Parish – Winton; County – Inglis; Land District – Armidale; LGA – Tamworth Regional

Road Closed: Lot 1 DP 1197690

File No: AE06H96

Schedule

On closing, the land within Lot 1, DP 1197690 remains vested in the State of New South Wales as Crown land.

NOTIFICATION OF CLOSING OF A ROAD

IN pursuance of the provisions of the Roads Act 1993, the road hereunder described is closed and the lands comprised therein cease to be public road and the rights of passage and access that previously existed in relation to the road is extinguished. Upon closing, title to the land, comprising the former public road, vests in the body specified in the Schedule hereunder.

> KEVIN HUMPHRIES, M.P., Minister for Natural Resources, Lands and Water

> > Description

Parish – Jiggi; County – Rous; Land District – Casino; LGA – Lismore

Road Closed: Lot 1, DP 1194679 File No: 07/4131

Schedule

On closing, the land within Lot 1, DP 1194679 remains vested in the State of New South Wales as Crown land.

NOTIFICATION OF CLOSING OF A ROAD

IN pursuance of the provisions of the Roads Act 1993, the road hereunder described is closed and the lands comprised therein cease to be public road and the rights of passage and access that previously existed in relation to the road is extinguished. Upon closing, title to the land, comprising the former public road, vests in the body specified in the Schedule hereunder.

KEVIN HUMPHRIES, M.P., Minister for Natural Resources, Lands and Water Description

Parish – Baan Baa; County – Pottinger; Land District – Narrabri; LGA – Narrabri

Road Closed: Lot 1, DP 1199918 File No : 14/02550

Schedule

On closing, the land within Lot 1, DP 1199918 remains vested in the State of New South Wales as Crown land.

NOTIFICATION OF CLOSING OF A ROAD

IN pursuance of the provisions of the Roads Act 1993, the road hereunder described is closed and the lands comprised therein cease to be public road and the rights of passage and access that previously existed in relation to the road is extinguished. Upon closing, title to the land, comprising the former public road, vests in the body specified in the Schedule hereunder.

> KEVIN HUMPHRIES, M.P., Minister for Natural Resources, Lands and Water

> > Description

Parish – Bendemeer; County – Inglis Land District – Armidale; LGA – Tamworth Regional

Road Closed: Lot 1, DP 1199298

File No: 14/01295

Schedule

On closing, the land within Lot 1, DP 1199298 remains vested in the State of New South Wales as Crown land.

NOTIFICATION OF CLOSING OF A ROAD

IN pursuance of the provisions of the Roads Act 1993, the road hereunder described is closed and the lands comprised therein cease to be public road and the rights of passage and access that previously existed in relation to the road is extinguished. Upon closing, title to the land, comprising the former public road, vests in the body specified in the Schedule hereunder.

KEVIN HUMPHRIES, M.P., Minister for Natural Resources, Lands and Water

Description

Parish – Coocook; County – Goulburn Land District – Albury; LGA – Greater Hume

Road Closed: Lot 1, DP 1191526 File No: WA07H130

Schedule

On closing, the land within Lot 1, DP 1191526 remains vested in the State of New South Wales as Crown land.

NOTIFICATION OF CLOSING OF A ROAD

IN pursuance of the provisions of the Roads Act 1993, the road hereunder described is closed and the lands comprised therein cease to be public road and the rights of passage and access that previously existed in relation to the road is extinguished. Upon closing, title to the land, comprising the former public road, vests in the body specified in the Schedule hereunder.

> KEVIN HUMPHRIES, M.P., Minister for Natural Resources, Lands and Water

> > Description

Parish – Scott; County – Gough Land District – Glen Innes; LGA – Glen Innes Severn Shire

Road Closed: Lot 1, DP 1199296 File No : 14/01403

Schedule

On closing, the land within Lot 1, DP 1199296 remains vested in the State of New South Wales as Crown land.

NOTIFICATION OF CLOSING OF A ROAD

IN pursuance of the provisions of the Roads Act 1993, the road hereunder described is closed and the lands comprised therein cease to be public road and the rights of passage and access that previously existed in relation to the road is extinguished. Upon closing, title to the land, comprising the former public road, vests in the body specified in the Schedule hereunder.

> KEVIN HUMPHRIES, M.P., Minister for Natural Resources, Lands and Water

> > Description

Parish – Moorwatha; County – Hume Land District – Albury; LGA – Greater Hume

Road Closed: Lot 1, DP 1199294

File No: WA07H456

Schedule

On closing, the land within Lot 1, DP 1199294 remains vested in the State of New South Wales as Crown land.

NOTIFICATION OF CLOSING OF A ROAD

IN pursuance of the provisions of the Roads Act 1993, the road hereunder described is closed and the lands comprised therein cease to be public road and the rights of passage and access that previously existed in relation to the road is extinguished. Upon closing, title to the land, comprising the former public road, vests in the body specified in the Schedule hereunder.

KEVIN HUMPHRIES, M.P.,

Minister for Natural Resources, Lands and Water

Description

Parish – Coocook; County – Goulburn Land District – Albury; LGA – Greater Hume

Road Closed: Lot 2, DP 1191525

File No : 13/04124

Schedule

On closing, the land within Lot 2, DP 1191525 remains vested in the State of New South Wales as Crown land.

NOTIFICATION OF CLOSING OF A ROAD

IN pursuance of the provisions of the Roads Act 1993, the road hereunder described is closed and the lands comprised therein cease to be public road and the rights of passage and access that previously existed in relation to the road is extinguished. Upon closing, title to the land, comprising the former public road, vests in the body specified in the Schedule hereunder.

> KEVIN HUMPHRIES, M.P., Minister for Natural Resources, Lands and Water

Description

Parishes – Boyd, Bloxsome; County – Gough Land District – Glen Innes; LGA – Glen Innes Severn Shire

Road Closed: Lots 4–5, DP 1195809, Lots 1–3, DP 1195811 File No: 14/01953

Schedule

On closing, the land within Lots 1–3, DP 1195811, Lot 5, DP 1195809 and the parts of Lot 4, DP 1195809 that were Crown road remains vested in the State of New South Wales as Crown land; and the parts of Lot 4, DP 1195809 that were Council road becomes vested in the State of New South Wales as Crown land.

NOTIFICATION OF CLOSING OF A ROAD

IN pursuance of the provisions of the Roads Act 1993, the road hereunder described is closed and the lands comprised therein cease to be public road and the rights of passage and access that previously existed in relation to the road is extinguished. Upon closing, title to the land, comprising the former public road, vests in the body specified in the Schedule hereunder.

> KEVIN HUMPHRIES, M.P., Minister for Natural Resources, Lands and Water

> > Description

Parish – Gillenbah; County – Mitchell; Land District – Narrandera; LGA – Narrandera

Road Closed: Lots 1–2, DP 1196730

File No: 13/04223

Schedule

On closing, the land within Lots 1–2, DP 1196730 remains vested in Narrandera Shire Council as operational land for the purposes of the Local Government Act 1993.

NOTIFICATION OF CLOSING OF A ROAD

IN pursuance of the provisions of the Roads Act 1993, the road hereunder described is closed and the lands comprised therein cease to be public road and the rights of passage and access that previously existed in relation to the road is extinguished. Upon closing, title to the land, comprising the former public road, vests in the body specified in the Schedule hereunder.

> KEVIN HUMPHRIES, M.P., Minister for Natural Resources, Lands and Water

> > Description

Parish – Eaton; County – Clarence; Land District – Grafton; LGA – Clarence Valley

Road Closed: Lot 1, DP 1197133

File No: 14/01666

Schedule

On closing, the land within Lot 1, DP 1197133 remains vested in the State of New South Wales as Crown land.

NEWCASTLE OFFICE 437 Hunter Street, Newcastle NSW 2300 (PO Box 2215, Dangar NSW 2309) Phone: 1300 886 235 Fax: (02) 4925 3517

NOTIFICATION OF CLOSING OF A ROAD

IN pursuance of the provisions of the Roads Act 1993, the road hereunder described is closed and the lands comprised therein cease to be public road and the rights of passage and access that previously existed in relation to the road is extinguished. Upon closing, title to the land, comprising the former public road, vests in the body specified in the Schedule hereunder.

> KEVIN HUMPHRIES, M.P., Minister for Natural Resources, Lands and Water

> > Description

Parish – Wellington; County – Wellington; Land District – Wellington; LGA – Wellington

Road Closed: Lot 1 DP 1200200

File No: 13/03513

Schedule

On closing, the land within Lot 1, DP 1200200 remains vested in the State of New South Wales as Crown land.

NOTIFICATION OF CLOSING OF A ROAD

IN pursuance of the provisions of the Roads Act 1993, the road hereunder described is closed and the lands comprised therein cease to be public road and the rights of passage and access that previously existed in relation to the road is extinguished. Upon closing, title to the land, comprising the former public road, vests in the body specified in the Schedule hereunder.

> KEVIN HUMPHRIES, M.P., Minister for Natural Resources, Lands and Water

> > Description

Parish – Cullulla; County – Argyle Land District – Goulburn; LGA – Goulburn Mulwaree

Road Closed: Lot 1, DP 1199241 (subject to easement/ right of carriageway created by Deposited Plan 1199241)

File No: 07/5960

Schedule

On closing, the land within Lot 1, DP 1199241 remains vested in the State of New South Wales as Crown land.

NOTIFICATION OF CLOSING OF A ROAD

IN pursuance of the provisions of the Roads Act 1993, the road hereunder described is closed and the lands comprised therein cease to be public road and the rights of passage and access that previously existed in relation to the road is extinguished. Upon closing, title to the land, comprising the former public road, vests in the body specified in the Schedule hereunder.

> KEVIN HUMPHRIES, M.P., Minister for Natural Resources, Lands and Water

Description

Parish – Waugoola; County – Bathurst Land District – Cowra; LGA – Cowra

Road Closed: Lot 1, DP 1199099 File No: 08/3408

Schedule

On closing, the land within Lot 1, DP 1199099 remains vested in the State of New South Wales as Crown land.

NOTIFICATION OF CLOSING OF A ROAD

IN pursuance of the provisions of the Roads Act 1993, the road hereunder described is closed and the lands comprised therein cease to be public road and the rights of passage and access that previously existed in relation to the road is extinguished. Upon closing, title to the land, comprising the former public road, vests in the body specified in the Schedule hereunder.

> KEVIN HUMPHRIES, M.P., Minister for Natural Resources, Lands and Water

> > Description

Parish – Cullulla; County – Argyle Land District – Goulburn; LGA – Goulburn Mulwaree

Road Closed: Lot 2, DP 1199242

File No: 14/01278

Schedule

On closing, the land within Lot 2, DP 1199242 remains vested in the State of New South Wales as Crown land.

NOTIFICATION OF CLOSING OF A ROAD

IN pursuance of the provisions of the Roads Act 1993, the road hereunder described is closed and the lands comprised therein cease to be public road and the rights of passage and access that previously existed in relation to the road is extinguished. Upon closing, title to the land, comprising the former public road, vests in the body specified in the Schedule hereunder.

KEVIN HUMPHRIES, M.P., Minister for Natural Resources, Lands and Water

Description

Parish – Kenilworth; County – Bathurst Land District – Cowra; LGA – Cowra

Road Closed: Lot 2, DP 1197902 File No: 09/00873

Schedule

On closing, the land within Lot 2, DP 1197902 remains vested in the State of New South Wales as Crown land.

NOTIFICATION OF CLOSING OF A ROAD

IN pursuance of the provisions of the Roads Act 1993, the road hereunder described is closed and the lands comprised therein cease to be public road and the rights of passage and access that previously existed in relation to the road is extinguished. Upon closing, title to the land, comprising the former public road, vests in the body specified in the Schedule hereunder.

> KEVIN HUMPHRIES, M.P., Minister for Natural Resources, Lands and Water

> > Description

Parishes – Kinilibah, Maror; Counties – Bourke, Clarendon; Land District – Wagga Wagga; LGA – Coolamon, Junee

Road Closed: Lots 1–2, DP 1198928 File No: 10/08037:JT

Schedule

On closing, the land within Lots 1–2, DP 1198928 remains vested in the State of New South Wales as Crown land.

NOTIFICATION OF CLOSING OF A ROAD

IN pursuance of the provisions of the Roads Act 1993, the road hereunder described is closed and the lands comprised therein cease to be public road and the rights of passage and access that previously existed in relation to the road is extinguished. Upon closing, title to the land, comprising the former public road, vests in the body specified in the Schedule hereunder.

> KEVIN HUMPHRIES, M.P., Minister for Natural Resources, Lands and Water

> > Description

Parishes – Ponsonby, Lowry; County – Bathurst; Land District – Bathurst; LGA – Bathurst Regional

Road Closed: Lot 1, DP 1200109 (subject to Right of Access created by Deposited Plan 1200109)

File No: CL/00317

Schedule

On closing, the land within Lot 1, DP 1200109 remains vested in the State of New South Wales as Crown land.

NOTIFICATION OF CLOSING OF A ROAD

IN pursuance of the provisions of the Roads Act 1993, the road hereunder described is closed and the lands comprised therein cease to be public road and the rights of passage and access that previously existed in relation to the road is extinguished. Upon closing, title to the land, comprising the former public road, vests in the body specified in the Schedule hereunder.

> KEVIN HUMPHRIES, M.P., Minister for Natural Resources, Lands and Water

Description

Parish – Seymour; County – St Vincent; Land District – Braidwood; LGA – Palerang

Road Closed: Lot 1, DP 1198350

File No: 14/02988 RS

Schedule

On closing, the land within Lot 1, DP 1198350 remains vested in the State of New South Wales as Crown land.

NOTIFICATION OF CLOSING OF A ROAD

IN pursuance of the provisions of the Roads Act 1993, the road hereunder described is closed and the lands comprised therein cease to be public road and the rights of passage and access that previously existed in relation to the road is extinguished. Upon closing, title to the land, comprising the former public road, vests in the body specified in the Schedule hereunder.

> KEVIN HUMPHRIES, M.P., Minister for Natural Resources, Lands and Water

Description

Parishes – Burra, Tumbarumba; County – Selwyn; Land District – Tumbarumba; LGA – Tumbarumba

Road Closed: Lot 1, DP 1199622

File No: 12/06337 RS

Schedule

On closing, the land within Lot 1, DP 1199622 remains vested in the State of New South Wales as Crown land.

NOWRA OFFICE 5 O'Keefe Avenue (PO Box 309), Nowra NSW 2541 Phone: (02) 4428 9100 Fax: (02) 4421 2172

NOTIFICATION OF CLOSING OF A ROAD

IN pursuance of the provisions of the Roads Act 1993, the road hereunder described is closed and the lands comprised therein cease to be public road and the rights of passage and access that previously existed in relation to the road is extinguished. Upon closing, title to the land, comprising the former public road, vests in the body specified in the Schedule hereunder.

> KEVIN HUMPHRIES, M.P. Minister for Natural Resources, Lands and Water

> > Description

Parish – Heathcote; County – Cumberland; Land District – Metropolitan; LGA – Wollongong

Road Closed: Lot 1, DP 1177294 (subject to easement/ right of carriageway created by Deposited Plan 1177294)

File No: 09/08239

Schedule

On closing, the land within Lot 1 DP 1177294 becomes vested in the State of New South Wales as Crown Land.

Council's reference: 28.15.01.029

ORANGE OFFICE 92 Kite Street (PO Box 2146), Orange NSW 2800 Phone: (02) 6391 4300 Fax: (02) 6362 3896

ROADS ACT 1993

Order

Transfer of Crown Road to Council

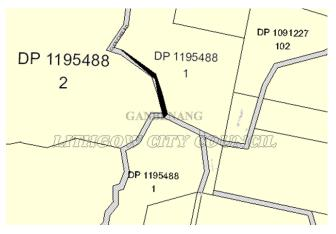
IN pursuance of the provisions of section 151, Roads Act 1993, the Crown public roads specified in Schedule 1 are transferred to the Roads Authority specified in Schedule 2, hereunder, as from the date of publication of this notice and as from that date, the roads specified in Schedule 1 cease to be Crown public roads.

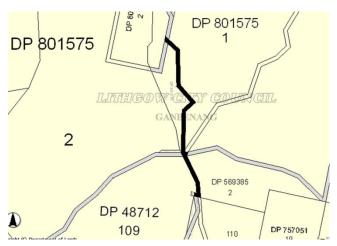
KEVIN HUMPHRIES, MP., Minister for Natural Resources, Lands and Water

Schedule 1

Parish – Ganbenang; County – Westmoreland Locality – Ganbenang; Land District – Lithgow

Crown Road being part of Glen Chee Road east of Lot 2, DP 1195488 and west of Lot 1, DP 1195488 including the intersection. Crown Road being part of Glen Chee Road west of Lot 1, DP 801575 and Lot 2, DP 569385 including intersections. Shown by the solid black shading in the diagrams hereunder:





Schedule 2 Roads Authority: Lithgow City Council File No: 14/07377; W540230

APPOINTMENT OF TRUST BOARD MEMBERS

PURSUANT to section 93 of the Crown Lands Act 1989, the persons whose names are specified in Column 1 of the Schedule hereunder are appointed, for the terms of office specified in that Column, as members of the trust board for the reserve trust specified opposite thereto in Column 2, which has been established and appointed as trustee of the reserve referred to opposite thereto in Column 3 of the Schedule.

KEVIN HUMPHRIES, M.P.,

Minister for Natural Resources, Lands and Water

SCHEDULE

Racecourse Trust

Column 2

Grenfell

Column 1 Donald ROBINSON (re-appointment) Michael Henry NEALON (re-appointment) Geoffrey **MCCLELLAND** (re-appointment) Ian William Norrie JONES (re-appointment) Wallace Clive BARKER (re-appointment) Terry Edward CARROLL (re-appointment) Andrew HOOPER (re-appointment)

Column 3 Dedication No. 590037 Public Purpose: racecourse Notified: 23 November 1928 File Reference: OE81R80-003

For a term commencing the date of this notice and expiring 09 October 2019.

SCHEDULE

Column 1	Column 2	Column 3
Adam John	Gooloogong	Reserve No.
NORRIE	Public	95500
(new member)	Recreation And	Public Purpose:
Christopher John	Racecourse Trust	racecourse
MARR		public recreation
(new member)		Notified: 3 July
Scott Geoffrey		1981
IDIENS		File Reference:
(new member)		OE80R188-003
Eor o torm comm	onging the data of this	notice and expiring

For a term commencing the date of this notice and expiring 09 October 2019.

TAREE OFFICE 98 Victoria Street (PO Box 440), Taree NSW 2430 Phone: (02) 6591 3500 Fax: (02) 6552 2816

DRAFT PLAN OF MANAGEMENT FOR THE HASTINGS REGIONAL CROWN RESERVE PRECINCT 'A' AT PORT MACQUARIE, PORT MACQUARIE-HASTINGS LOCAL GOVERNMENT AREA

Under Part 5, Division 6 of the Crown Lands Act 1989 and Crown Lands Regulation 2006

A draft Plan of Management has been prepared for Precinct 'A' of the Hastings Regional Crown Reserve comprising the Crown reserves described below.

The draft plan can be viewed on the Crown Lands website www.crownland.nsw.gov.au; NSW Trade & Investment, Crown Lands, 98 Victoria Street, Taree and Port Macquarie-Hastings Council, corner of Lord and Burrawan Streets, Port Macquarie.

The public are invited to make representations on the draft plan. The plan will be on exhibition for a period of 28 days commencing 10 October 2014. Submissions will be received until 7 November 2014 and should be addressed to Area Manager Crown Lands – Mid North Coast, NSW Trade & Investment, 98 Victoria Street, Taree or by email to taree.crownlands@crownland.nsw.gov.au

Kevin Humphries, MP, Minister for Natural Resources, Lands and Water, Minister for Western NSW

Description of Crown Lands

Land District – Port Macquarie; LGA – Port Macquarie-Hastings; Parish – Macquarie; County – Macquarie

Crown Land

Reserves: The land known as Hastings Regional Crown Reserve Precinct 'A' and comprising:

R89831 for Future Public Requirements notified 4 June 1976 comprising Lot 565, DP 754434.

R79171 for Public Recreation notified 7 December 1956 comprising Lots 413 & 415, DP 754434.

R56146 from Sale or Lease Generally notified 11 May 1923 and R1011268 for Future Public Requirements notified 3 February 2006 comprising Crown land below MHWM.

R754434 for Future Public Requirements notified 18 July 2008 comprising unmeasured Crown lands, Lot 18, DP 1066284 and Lot 546 DP 754434.

R82916 for Public Recreation notified 2 December 1960 comprising Lot 7025, DP 1060950, Lot 7065, DP 1060070, Lot 467, DP 754434, Lot 7064, DP 1060497, Lot 7024, DP 1060496, Lots 467 & 612, DP 754434.

R1011488 for Future Requirements notified 7 April 2006 and additions notified 28 April 2006 & 8 February 2008 comprising Lots 7002 to 7003, DP 1026692, Lot 7080, DP 1095801, Lot 701, DP 1026899, Lot 7084, DP 1105463, Lots 702 to 705, DP729806, Lots 476, 508 & 510 to 511, DP 754434, Lot 7081, DP 1095800, Lot 7082, DP 1095799.

R87617 for Public Recreation notified 9 January 1970 comprising Lots 7002 to 7003, DP 1026692.

R87617 for Parking notified 25 July 1969 comprising Lot 701, DP 1026899.

R82306 for Public Recreation notified 29 January 1960 comprising Lots 476, 510, 545, 548, 564, DP 754434, Lot 7047, DP 1070511, Lot 701, DP 1024924, Lot 7048, DP 1070509, Lot 677, DP 722594 and Part Lot 7083, DP 1101646.

R210073 for Police Purposes notified 13 October 1989 comprising Lot 674, DP 722652.

R185 for Court House and Watch House comprising Lot 675, DP 722652.

R210087 from Sale notified 15 June 1990 comprising Lot 639, DP 257052.

Location: Port Macquarie File No: 08/6384

WAGGA WAGGA OFFICE Corner Johnston and Tarcutta Streets (PO Box 60), Wagga Wagga NSW 2650 Phone: (02) 6937 2700 Fax: (02) 6921 1851

APPOINTMENT OF TRUST BOARD MEMBERS

PURSUANT to section 93 of the Crown Lands Act 1989, the persons whose names are specified in Column 1 of the Schedule hereunder are appointed, for the terms of office specified in that Column, as members of the trust board for the reserve trust specified opposite thereto in Column 2, which has been established and appointed as trustee of the reserve referred to opposite thereto in Column 3 of the Schedule.

KEVIN HUMPHRIES, M.P., Minister for Natural Resources, Lands and Water

Schedule						
Column 1	Column 2	Column 3				
Column 1 Betty Winstom CRIBB (new member) Peter James CLOUT (new member) Andrew Michael BROCK (new member) Elsie Ann DRISCOLL (re-appointment) Thomas Myles SULLIVAN (re-appointment) Raymond Michael CRANE (new member) Margaret Gai WILLIAMS (re-appointment)	<i>Column 2</i> Coolac Recreation Reserve and Public Hall Trust	Column 3 Dedication No. 620029 Public Purpose: public recreation Notified: 13 April 1888 Reserve No. 47671 Public Purpose: public hall Notified: 27 March 1912 File Reference: WA99R6-03				
	mencing 15 October	2014 and expiring				

Column 1 Geoffrey Laurence LEMON (re-appointment) James Frederick WARREN (re-appointment) Allan Mellville SMART (re-appointment) Phillip Malcolm MAKEHAM (re-appointment) David **GUYMER** (re-appointment)

Schedule

Column 2 Nangus Recreation Reserve And Public Hall Trust *Column 3* Reserve No. 97396 Public Purpose: public recreation public hall Notified: 17 August 1984 File Reference: WA79R98-02

For a term commencing the date of this notice and expiring 09 October 2019.

WESTERN REGION OFFICE 45 Wingewarra Street, Dubbo NSW 2830 (PO Box 2185, Dangar NSW 2309) Phone: (02) 6883 5400 Fax: (02) 6884 2067

GRANTING OF A WESTERN LANDS LEASE

IT is hereby notified that under the provisions of Section 28A of the Western Lands Act 1901, the Western Lands Leases of the lands specified in the following Schedule have been granted to the undermentioned persons.

The leases are subject to the provisions of the Western Lands Act 1901 and the Regulations thereunder. The land is to be used only for the purpose of Residence.

Initial rent will be \$100.00 per annum and re-assessed thereafter annually on 1 April of each year.

The Conditions and Reservations annexed to such leases are those Conditions published in the *New South Wales Government Gazette* of 20 March 2009, Folios 1416–1418.

All amounts due and payable to the Crown must be paid to the Department of Trade & Investment, Crown Lands by the due date.

> KEVIN HUMPHRIES, M.P., Minister for Natural Resources, Lands and Water

Administrative District – Walgett North; Shire – Walgett; Parish – Wallangulla/Mebea; County – Finch

WII No	16202
WLL No	16202
Name of Lessee	Frantisek SVEHLA
File No	08/7783
Folio identifier	151/1120765
Area m ²	2483
Term of Lease	From 1 October 2014 To 30 September 2034

NOTICE OF PURPOSE OTHER THAN THE DECLARED PURPOSE PURSUANT TO SECTION 34A (2) OF THE CROWN LANDS ACT 1989

PURSUANT to section 34A (2) (b) of the Crown Lands Act 1989, the Crown reserve with the declared public purpose specified in Column 2 of the Schedule, is to be used or occupied for a purpose other than the declared purpose specified in Column 1 of the Schedule.

KEVIN HUMPHRIES, M.P.,

Minister for Natural Resources, Lands and Water

Schedule

Column 1 Pipeline (Relevant Interest – section 34A Licence 536476 14/05754); Pump Site (Relevant Interest – section 34A Licence 536476 14/05754)

Column 2

Reserve No. 1013826 Public Purpose: future public requirements Notified: 29 June 2007 File Reference: 14/05754

Other Notices

ASSOCIATIONS INCORPORATION ACT 2009

Cancellation of incorporation pursuant to section 76

TAKE notice that the incorporation of the following associations is cancelled by this notice pursuant to section 76 of the Associations Incorporation Act 2009.

- Lotus Club International Incorporated Inc9877887
- Maroubra Surfers Association Incorporated Inc9883363
- Maximum Health Incorporated Inc9879792
- Mount Sinai Education Fund Incorporated Inc9883008
- Muktijoddya Sanhati Parishad Australia Incorporated - Inc9881549
- Southside Surfriders Incorporated Inc9881287

Swag Incorporated – Inc9882078

- Australia Bangladesh Friendship Society Incorporated – Inc9880295
- Khanaye Honare Iran (Persian Art Association) Incorporated – Inc9879149
- Matraville Indigenous Women's Association Incorporated – Inc9884423
- Australia Forum Incorporated Inc9885211
- Snape Park Tennis Association Inc Inc9880323

South Coast Timbers Alliance Incorporated - Inc9881986

- Tennis Industry Association Incorporated Inc9881130
- Australian Investment Management Association Incorporated – Inc9878197
- High Rugby Friends Incorporated Inc9885428
- S.u.n. Strengthen.Unite.Nurture Incorporated Inc9885628
- The Australian Youth Against Landmines Association Incorporated – Inc9881914
- Aark Incorporated Inc9879961
- Associazione Partenopea Australia Incorporated Inc9880245
- Consumers Association for Union Members NSW Incorporated – Inc9880432
- Consumers Association for Usu Members Incorporated - Inc9880431
- Functional Conditioning Association Incorporated Inc9885266
- A P E S T C P C Incorporated Inc9879124
- Balmain Community Project Incorporated Inc9880001
- Birchgrove Park Historical Preservation Society Incorporated – Inc9885579
- Laughter Clubs NSW Incorporated Inc9877963
- Sh'ma Incorporated Inc9882554
- Australian Dragon & Lion Dance Sports Incorporated - Inc9879251
- Friends of Scott Parkin Incorporated Inc9884447
- Future Possibilities Australia Incorporated Inc9878266
- Lawconsumers Incorporated Inc9881956
- R.e.g.e.n. Incorporated Inc9883147

- The Guardians of Grace, Blessing and Sustenance (Australia) Incorporated Inc9883505
- Turkish Social Centre (Dulwich Hill) Incorporated Inc9881016
- Combined Arts Incorporated Inc9884542
- Data Mining Association of Australia Incorporated Inc9881141
- Associazione Azzuri Australiani NSW Incorporated Inc9877778
- Lions Club of Canada Bay Incorporated Inc9882528
- Palestine Media Watch Australia Palmwa Incorporated - Inc9881618
- Sydney Pharoahs Coptic Sports Association Incorporated - Inc9878456
- Spread Your Wings Incorporated Inc9883374
- Yesfanz Incorporated Inc9881569
- Adult Business Association of NSW Incorporated Inc9885625
- Danger Road Anti Drug Crusade Incorporated Inc9880951
- Moggie Magic Incorporated Inc9882498
- PSG Pistol Club Incorporated Inc9878097
- The Commons Institute Incorporated Inc9881889
- Australian Association of Registered Training Organisations Inc – Inc9884687
- Silent Voices Incorporated Inc9883525
- Wisemans Ferry Golf Club Incorporated Inc9884796
- Croatian Folkloric Group Dalmacija Sydney Incorporated – Inc9878598
- 7107 Incorporated Inc9883391
- Bula Bula Sport, Recreation & Culture Incorporated Inc9881756
- Gumption Ubertheatre Incorporated Inc9884525
- International Association for Jazz Education NSW Incorporated – Inc9885395
- Rose Bay Kayak & Surf-Ski Club Incorporated Inc9878578
- The Family Life Cycle Research Association Incorporated – Inc9882375
- Prayer Centre For New Life Incorporated Inc9879612 China Institute Incorporated – Inc9883628
- Artarmon Saejang (New Direction) Church Incorporated – Inc9879383
- Zenith Trampoline Sports Club Incorporated Inc9880663
- National Australia Informatics Association Incorporated - Inc9881798
- Jesus Korea Sungkyul Church Oceania Division Incorporated – Inc9885364
- Father Mission Centre Australia Incorporated Inc9880519
- Aust-Sino Resources & Media Development Association Incorporated – Inc9883504
- Australian International Yanhuang Culture & Research Association Incorporated – Inc9885216

Austral Latino Relief Fund Incorporated – Inc9878201 Advisory Council on Democratic and Peaceful Unification Incorporated - Inc9882451 West Ryde Denistone Jrlfc Incorporated - Inc9881263 The Word Incorporated - Inc9879620 The Association of Korean Writers in Australia Incorporated - Inc9881210 Saddle Bag Church Incorporated – Inc9883668 Oceania Evangelical Holiness Churches Incorporated Inc9885307 Vinegar Hill Association Incorporated - Inc9879110 Villawood Mission Incorporated - Inc9881838 Professional Transport and Movers Association Incorporated – Inc9881977 The Carabez Alliance Incorporated – Inc9884014 Cordelia's Canine Rescue Incorporated - Inc9885362 Help for Armenia Incorporated - Inc9881157 Highlands Ridge Residents Association Incorporated - Inc9877841 North Western Sydney American Football Club Incorporated - Inc9883240 Oakhill College Old Boys Soccer Club Incorporated -Inc9883116 Australasian Fishing Bait Association Incorporated -Inc9880539 Hanibaal Charitable Association Incorporated -Inc9878558 Sudanese Refugee Assistance Group Incorporated -Inc9880017 The Can Association Incorporated - Inc9881536 Burmese Buddhist Association Sydney Incorporated -Inc9878062 Christian Leadership and Missions Ministries Incorporated - Inc9880762 Club Australia Incorporated - Inc9884805 Holroyd Rangers Soccer Club Incorporated - Inc9880126 International A.P.B.T Association Incorporated -Inc9883000 Luo Community Association of Australia Incorporated – Inc9883395 Sydney Harvest Church Incorporated - Inc9883150 St Mary's Old Girls Association Sydney Incorporated – Inc9877835 Sithralaya Tamil Cultural Association Incorporated -Inc9883125 Syr Sons Association Incorporated - Inc9879144 United Cultural Dancers of Liberia Incorporated -Inc9882057 Young Christian Temperance Union in Australia Inc -Inc9880402 Abyei Community Association NSW Incorporated -Inc9883393 Australia China Association for Advancement of Commerce & Industry Incorporated – Inc9883328 Australia Gui Zhou Association Incorporated -Inc9883226 Ethnic Woman Association Inc - Inc9882590

OTICES	3425
The Intellectual Australian Incorporated – Inc987	Arabian Writers Association 9093
International Slip Resi Incorporated – Inc988	stance Authority (ISRA) 4552
Afghans New Cultural Asso – Inc9881082	caition (ANCA) Incorporated
Alsajjad Islamic Society I	ncorporated – Inc9877562
Associazione Aspromonte	Incorporated – Inc9883182
Australia The June 4 Co Sydney Incorporated -	ommemoration Committee - Inc9883622
Desi Multicultural Arts A Inc9882092	Association Incorporated -
Family Picture Club Incor	porated – Inc9885608
Shanghai Student Society	Incorporated – Inc9882164
Sydney Jesuslove Church	Incorporated – Inc9882782
The Tribe Incorporated – I	nc9881269
Australian Christian M Incorporated – Inc987	Aiddle East Association 9857
FLAYM (Free Lebanese-A Incorporated – Inc988	ustralian Youth Movement) 3288
Great Light Church Incorp	orated – Inc9881968
International Youth Fe Inc9881208	llowship Incorporated -
Jhee Pucha Australia Incor	porated – Inc9885543
Kanchenzonga Society Inc	corporated – Inc9880223
Palestine Relief Fund Inco	rporated – Inc9884609
Sarangsam Presbyteria Inc9883725	n Church Incorporated -
The Ends of the Earth Lo Inc9881382	ving Church Incorporated -
Achehnese Community o Inc9880939	f Australia Incorporated -

- Australia New Culture Association Incorporated Inc9877618
- Australian Iraqi Friendship Association Incorporated - Inc9879222
- Bangladesh Awami Juboleague of Australia Incorporated - Inc9881665
- Cook Islands Christian Church Dulwich Hill Incorporated - Inc9877891

Indonesian Solidarity Incorporated - Inc9879647

Australian Chinese Advertising Association Incorporated - Inc9881723

- Cook Islands Community Governing Body in Australia Incorporated – Inc9882374
- Revolution Car Club Incorporated Inc9884680
- Lesbians on the Coast Incorporated Inc9885787
- Hospital Patient Radio Incorporated Inc9878585
- Friends of Cappers Gully Incorporated Inc9878079
- Central Coast Young Widows & Widowers Incorporated - Inc9879733
- Brumby Adoption Association Incorporated Inc9882103

Adoption Advocacy Service Incorporated – Inc9881662 Ad Hoc Community Theatre Incorporated – Inc9885517 Sports Ministry Australia Incorporated – Inc9881620

- Pencil Pal Incorporated Inc9880219
- Australian Unity Association of N.S.W Incorporated - Inc9882099
- XYZ Inc Inc9883127
- Xteam Incorporated Inc9879136
- The Silvertails Cat Club of Australasia Incorporated Inc9880144
- Redfern Computer Centre Incorporated Inc9879949
- Panel Beaters of Australia Incorporated Inc9883448
- "Whirlwind O Whisper" Art Society Incorporated Inc9877638
- The Rwandans & Burundians Association of NSW Incorporated – Inc9880592
- New Mexico Land Management Group Incorporated - Inc9877644
- World Chinese Business Association Incorporated Inc9882954
- New England Herpetological Society Inc Inc9880094
- Gamilaraay Aboriginal Music Association Inc Inc9878088
- Chaianne Ramage Foundation Incorporated Inc9883386
- JDC Rodeo Incorporated Inc9882532
- Greta Rugby League Football Club Incorporated Inc9883206
- Cessnock Supporters Mixed Darts Association Incorporated – Inc9881313
- Paxton Swampies Rugby League Football Club Incorporated – Inc9881209
- Multicultural Christian Fellowship Incorporated Inc9880987
- Singleton District Ball Inc. Inc9879943
- Velocity Car Club Incorporated Inc9879465
- Australian National Pekin Club Incorporated Inc9885270
- Cacatua General Services Inc Inc9883440
- 1800 Kustoms Incorporated Inc9884420
- The Vintage Golf Club Incorporated Inc9881134
- The Australian Game Club Incorporated Inc9882600
- Quad Riders of New South Wales Incorporated Inc9878348
- Russell Page Fellowship for Contemporary Dance Incorporated – Inc9882818
- Russell Page Fellowship for Contemporary Dance Incorporated – Inc9882818
- Wentworth Touring Club Incorporated Inc9883593
- Aust-China Business Alliance Association Incorporated - Inc9880200
- Aust-China Economy Culture Association Incorporated - Inc9879918
- Aust-China International Commercial Association Incorporated – Inc9879917
- New South Wales Dog Daycare Association Incorporated - Inc9884457
- Sydney RSC Incorporated Inc9884636

Umoja Association Incorporated - Inc9881884

Australian Committee of 100 Incorporated - Inc9878232

House of Blessing Incorporated - Inc9880801

Open Up Redfern Park Incorporated – Inc9882453

- Waitangi Day Incorporated Inc9883352
- Malaysian Chinese Association Club Australia Incorporated – Inc9882483
- Vietnam News Agency Sydney Office Incorporated - Inc9878146
- Association of Turkish Community of Pensioners of N.S.W. Incorporated Inc9883886
- Bikolpo Dhara Bangladesh Australia Incorporated Inc9882049
- Campbelltown-Minto Merchants' Association Incorporated – Inc9881989

Star Association of Australia Incorporated - Inc9877651

"Gnawn Then" Aboriginal Community Housing and Youth Services Incorporated – Inc9881675

Sansaem Church Incorporated – Inc9881514

Portuguese Aged Care Incorporated - Inc9883490

Cancellation is effective as at the date of gazettal.

Dated this 3rd day of October 2014

ROBYNE LUNNEY, Delegate of the Commissioner, NSW Fair Trading

ASSOCIATIONS INCORPORATION ACT 2009

Cancellation of incorporation pursuant to section 74

TAKE notice that the incorporation of the following associations is cancelled by this notice pursuant to section 74 of the Associations Incorporation Act 2009.

- ONEG TV Association Incorporated Inc9892584
- Cubby House Toy Library Inc Y0033026
- Sutherland Shire Adult Leisure Learning Centre Inc Y1600403
- Urunga Care Hostel Association Inc Y1563522
- Orange Meditation & Spiritual Awareness Group Incorporated – Inc9877353
- Universal Compassion Institute Association Incorporated - Inc1301055
- Summerland Olives Incorporated Y2985923

Scleroderma/Lupus Support Society Inc – Y1019010

Community Access Care-Pair Incorporated - Y0482822

Bayside Church Incorporated - Inc9879787

- Trac Wagga Wagga Equestrian Incorporated Inc1300484
- Berrima Business Houses Association Incorporated Y2446030
- Hay Community Fund Incorporated Inc9890994
- Church Street Community Garden Incorporated Inc9891285
- Friends of Bondi Pavilion Incorporated Inc9886248
- Agape Alliance Church (Hoi Thanh Tin Lanh Tinh Thuong) Incorporated – Inc9889626
- Newcastle Christian Fellowship Incorporated Inc9890528
- Tumbarumba Pre-School Kindergarten Inc Y0080015

The Para Meadows Foundation Incorporated – Inc9877666

Health and Wellbeing Initiative Incorporated – Inc9893192

Canada Bay Community Recreation Association Incorporated – Y1196423

Artist Ministries Incorporated - Inc9874341

Cancellation is effective as at the date of gazettal.

Dated this 8th day of October 2014.

ROBYNE LUNNEY, Delegate of the Commissioner, NSW Fair Trading

ASSOCIATIONS INCORPORATION ACT 2009

Cancellation of incorporation pursuant to section 76

TAKE notice that the incorporation of the following associations is cancelled by this notice pursuant to section 76 of the Associations Incorporation Act 2009.

Fair Share Microfinrise Incorporated - Inc9884119

Friends of Lane Cove Incorporated – Inc9879481

Ryde Occasional Care Incorporated – Inc9883630

Shri Hanuman Mandir Incorporated – Inc9883549

Woodford Bay Community Group Incorporated – Inc9882352

Austradan Sudanese Society Incorporated - Inc9880712

- Australia Korean Grocery Society Incorporated Inc9882524
- Shenzhen Community in Australia Incorporated Inc9878410
- Sydney Korean Evangelical Holiness Church Sunday School and Baek Hap Korean Language School Incorporated – Inc9882321

Sydney Premier Club Incorporated - Inc9880056

- Northside Community Association Incorporated Inc9882359
- Armenian Youth Federation Juniors Incorporated Inc9882272
- Tourism Hospitality & Catering Institute of Australia Incorporated – Inc9880025
- Cultural Commune Sydney Incorporated Inc9884349
- The Korean Silver Education Centre Incorporated Inc9880837
- Cricket North Shore Incorporated Inc9880172
- Relay Education Fund Incorporated Inc9879259

Sydney Peace Church Incorporated - Inc9883044

N.E.C.P.A. Australia Incorporated – Inc9882467

Australia Lebanon Business Council Incorporated – Inc9883724

Devotion Incorporated - Inc9883576

Hornsby Humanitarians Incorporated - Inc9884283

New South Wales Broomball Association Inc – Inc9878029

The Ku-Ring-Gai Society Incorporated – Inc9881137

Stork Families Incorporated – Inc9881431

- The International RFID Business Association (RFIDBA) Incorporated – Inc9885730
- Aboriginal and Torres Strait Islander Employment Network Incorporated – Inc9879861
- Action for Africa Incorporated Inc9880658
- Close Call Productions Incorporated Inc9880601
- Waverley Community Garden Incorporated Inc9879554
- TAA Entertainment Incorporated Inc9883998
- Macedonian Democratic Unity Incorporated Inc9880428
- Online Recruitment Marketing Council Incorporated - Inc9882154
- United Commercial Fishermens Association of Australia Incorporated – Inc9882211
- Early Music Network Australia Incorporated Inc9883326
- Zia Sanghskritik Sangathan (ZISAS) Incorporated Inc9880032
- Centre for Health and Spirituality Incorporated Inc9878536
- Chevra Hatzolah Sydney Incorporated Inc9881984
- Friends of Cefallinians Committee Incorporated Inc9879377

"Ektara" Cultural Association Incorporated - Inc9879702

Bangladesh Community of Australia Incorporated – Inc9880128

Overseas Chinese Cultural Fund Organisation Incorporated – Inc9878068

- The Hellenic Arts Council of Australia and New Zealand Incorporated – Inc9878522
- Association of Franchisees 7 Eleven Stores in NSW Incorporated – Inc9883483
- Equinox Art Incorporated Inc9885378
- Feast2feed Incorporated Inc9882504
- International Students Association of Australia Incorporated – Inc9879690

Don't Worry Be Happy Incorporated - Inc9883466

- Lake Macquarie Aboriginal Elders Incorporated Inc9885488
- Ka-U-Ma Pondee Incorporated Inc9881237
- Earthcare Earthshare Incorporated Inc9879746
- The Rotaract Club of the Hunter Incorporated Inc9882066

TLC T. R. U. S. T. Incorporated - Inc9883987

Marks Point Tae Kwon Do Incorporated - Inc9879621

Black on Track Incorporated - Inc9879564

Dora Creek Dance & Drama Incorporated – Inc9879495 Sacred Visions Incorporated – Inc9882604

Power Basketball Association Incorporated – Inc9884471

Central Coast Aboriginal Womens Association Incorporated – Inc9878402

North Central Coast Bodyboarders Incorporated – Inc9879570

- Cars with Muscle Incorporated Inc9879416
- Eclectic Performing Arts Alliance Incorporated Inc9878457
- Gosford Full Gospel Church Incorporated Inc9883203 Whale Call Incorporated – Inc9884382
- South Sydney Rabbitohs Central Coast Supporters Club Incorporated – Inc9883954
- Shepherd's Place Christian Community Lifestyle Recovery Centre Incorporated – Inc9879872
- Central Coast SAAP Network Incorporated Inc9884560
- Mother Nature's Parents Club Incorporated Inc9879820
- Family, Advocacy Information & Referral Incorporated - Inc9881314
- Skydive Adventure Club Incorporated Inc9880781
- City Coast Christian Church Incorporated Inc9885456
- The Woodport Inn Fishing Club Incorporated Inc9885276
- Thalia Productions Incorporated Inc9879788
- Lansdowne Development Group Incorporated Inc9884449
- Chillout Surf Classic Incorporated Inc9881658
- Diamond Beach Youth Association Incorporated Inc9879572
- Wingham Services Club Pipes and Drums Incorporated - Inc9882771
- ITUA Incorporated Inc9881902
- Moree Community Housing Incorporated Inc9884563
- Fountain Gate Family Church Incorporated Inc9879980
- 2020 Vision Project Incorporated Inc9882541
- Boggabri Campdraft Club Incorporated Inc9884753 The 50's Revival Incorporated – Inc9881685
- Charles Cale Line Harles Children
- Glen Innes Celts Inline Hockey Club Incorporated Inc9878733
- Dance Council Of Australia Regional Branch Incorporated – Inc9884458
- Australian Rock n Roll Dance Council Regional Board Incorporated – Inc9884642
- Uralla Book Festival Incorporated Inc9879560
- Tuembandian Murrawan Incorporated Inc9882240
- Silver City Men's Group Incorporated Inc9881205
- Sanctuary Providence Incorporated Inc9884105 Newlinc Incorporated – Inc9877570
- New England Singers Incorporated Inc9881632
- Mad Cap Promotions Incorporated Inc9882544
- Centrals Cricket Club Incorporated Inc9884467
- Carbon For Life Incorporated Inc9884750
- Bolivarian Circle Sydney Incorporated Inc9883629
- Boomeralia Development Foundation Incorporated Inc9877231
- Hope 4 Kids Incorporated Inc9881308
- Maileua Youth Club Incorporated Inc9881239
- ATIU Sydney Rugby Union Football Club Incorporated - Inc9879816
- Australian & Chinese Friendship Network Incorporated - Inc9880694

- Every Sunday Sydney Basketball Association Incorporated – Inc9877899
- Shoalhaven Food & Wine Spectacular Incorporated Inc9883683
- Thanh Mau Shrine Incorporated Inc9880335
- Indo Care Services Incorporated Inc9879113
- Ogaden Mother and Child Care Incorporated Inc9879116
- Egyptian Australian Businessmen Association Australia Incorporated – Inc9880212
- Egyptian Fruit & Veg Importers Association Australia Incorporated – Inc9880248
- Birrong Sports Oz Tag Incorporated Inc9884402
- Descendants of the Republic of Vietnam Incorporated Inc9885762
- New Muslims Association of Australia Incorporated Inc9879967
- Australian Iraqi Community Council (AICC) Incorporated – Inc9879631
- Bankstown House of Prayer Incorporated Inc9883901
- Beit Chabab Association Incorporated Inc9884448
- Calvary Christian International Ministries Incorporated - Inc9882004
- Idea Institute Incorporated Inc9882358
- Kiwi Anuanom Club Incorporated Inc9878305
- Legal House Community Services Incorporated Inc9879769
- Supreme Halal Meat Certification Services Incorporated - Inc9879616
- Uniface Users Group ANZ Incorporated Inc9884138
- Yirol Community Association in NSW Australia Incorporated – Inc9884565
- B-Fair Incorporated Inc9878447
- Harvest International Christian Centre Incorporated Inc9883128
- Sunni Islamic Mission of Australia Incorporated Inc9881200
- Abul Fazl Islamic Centre Incorporated Inc9879755
- Amrit Kirtan Association Australia Incorporated Inc9878188
- Association of Liberian Community In NSW (ALCIN) Incorporated – Inc9882277
- Haneulsarang Church Incorporated Inc9878576
- Hospital Security Officers Association Incorporated Inc9878672
- Inland Development Organisation Incorporated Inc9881177
- La.O.S Laikos Orthodoxos Synagermos Inc Inc9880693
- Phoenix United Incorporated Inc9885407
- Rumbek Community in Australia Incorporated Inc9879783
- St Josephs Zgharta Soccer Club Incorporated Inc9879076
- Australian Society of Graduate Tamils Incorporated Inc9879182
- Cook Islands N.S.W. Rugby Club Incorporated Inc9879602

Economics, Commerce and Finance Society Incorporated - Inc9885345 Ethnobotany Association of Australia Incorporated -Inc9878259 Emam Ali Community Incorporated - Inc9879784 Hazaristan Welfare & Cultural Association Incorporated – Inc9877768 Juhaina Development Association Incorporated -Inc9884359 Liberian United Women Association Inc – Inc9883123 Sydney Afghan Cultural & Welfare Association Incorporated – Inc9879304 Sydney Moata'a Sports Association Incorporated -Inc9884126 The Creole Heritage Centre of Sydney Incorporated -Inc9881985 Dar Us Sallam Mosque Incorporated - Inc9882048 Interfaith Youth Friendship Centre Incorporated -Inc9883527 Lansvale Phu Dong Soccer Club Incorporated -Inc9878535 Namwest Association Incorporated - Inc9878540 Namwest Cycling Club Incorporated - Inc9879352 Oromo Relief Association Australia Incorporated -Inc9880242 Tavake Oma Rugby Club Incorporated – Inc9882388 Toa-Ko-Ma'afu Club Incorporated - Inc9879385 ALCA (Australian Latino American Community Association) Incorporated - Inc9878078 Fiji Ex-Servicemens Association Inc - Inc9880821 The Council of Caodist Association in Australia Incorporated - Inc9880381 Awareness Education Australia Incorporated -Inc9879717 Islamic Realm Incorporated - Inc9882458 Light of Faith Incorporated - Inc9882966 Westside Community Care Incorporated - Inc9879470 Anhar Al Hayat (Rivers of Life) Incorporated -Inc9885810 Bhar El Ghazal Youth Union Incorporated – Inc9882643 Break Through Believer Ministries Incorporated -Inc9880291 Buddhist Community Radio Incorporated - Inc9880707 Amigos del Folklore Condores en Australia Incorporated Inc9879959 Argentino Folk Ballet Incorporated - Inc9877896 Australia-China Business Association Incorporated -Inc9883049 Australian Kurdish Media Group Association NSW Incorporated - Inc9877833 Church of Tonga in Australia Incorporated – Inc9885610 Western Red Devils Soccer Club Incorporated -Inc9879550 Sydney Mission Choir Incorporated - Inc9882494 Australian Nanobusiness Alliance Incorporated -Inc9882303 Under His Wings Ministries Incorporated - Inc9883502

Jesus & Hope Mission Incorporated – Inc9882433

Divotees Social Golf Club Incorporated – Inc9877997

- Tkl World Nature Harmonization Association Incorporated – Inc9885568
- Australian Bih Fishing Club Bistro Incorporated Inc9879736
- The Family Court Corruption Watchdog Incorporated Inc9882473

Sydney Korean Soccer Club Incorporated – Inc9878051

Qadosh 12 Incorporated - Inc9882974

- New Life Mission Training Centre Incorporated Inc9880011
- Living Waters Church Incorporated Inc9881351

Kwang Yong Kak Won Incorporated – Inc9881126

Iranian Youth Welfare Association Incorporated – Inc9882548

Calvary Chapel Of Sydney Incorporated - Inc9881324

Bleiburg Memorial Sydney Committee Incorporated – Inc9881011

Vyasa Research Institute Inc – Inc9884646

Oztag N.S.W. Incorporated - Inc9880944

OLHC Sports Club Incorporated – Inc9882769

HQ Holden Racing NSW Incorporated - Inc9879874

Australians for the Responsible Marketing and Sale of Alcohol Incorporated – Inc9882328

Australian Business & Cultural Association Incorporated - Inc9881561

Australia Grace Church Incorporated - Inc9882335

Yanbian and Pyungyang Association Incorporated – Inc9880811

Cancellation is effective as at the date of gazettal.

Dated this 8th day of October 2014

ROBYNE LUNNEY, Delegate of the Commissioner, NSW Fair Trading

COMPANION ANIMALS REGULATION 2008

Revocation of Order of approved organisation under clause 16 (d) of the Companion Animals Regulation 2008

THE Order dated 19 April 2012, which approved the organisation referred to in Schedule 1 below and published in *NSW Government Gazette* No 44, Folio 1038 on 27 April 2012, and the Addendum notice amending the name of the approved organisation as referred to in Schedule 2 below and published in *NSW Government Gazette* No 130, Folio 5243 on 21 December 2012 are hereby revoked.

Schedule 1

Name of organisation:	Border Rescue, Grooming & Transport
Address of organisation:	20 Ambrose Crescent WODONGA VIC 3690
Name of contact officer for organisation:	Ms Karen Thompson

Schedule	2
----------	---

Name of organisation:	Border Canine Rescue
Address of organisation:	127 Townsend Street HOWLONG NSW 2643
Name of contact officer for organisation:	Ms Karen Thompson
Dated: 3 October 2014	1.

STEVE ORR Acting Chief Executive Office of Local Government and Director General for the purposes of the Companion Animals Act 1998

GEOGRAPHICAL NAMES ACT 1966

PURSUANT to the provisions of section 8 of the Geographical Names Act 1966, the Geographical Names Board hereby notifies that it proposes to assign the name:

Charles Bean Sportsfield for a Sportsground bounded by Dunstan Grove, Eton Road and Shout Ridge, Lindfield in the Ku-ring-gai LGA.

The position and extent for this feature is recorded and shown within the Geographical Names Register of New South Wales. The proposal can also be viewed and submissions lodged on the Geographical Names Board website at (www.gnb.nsw.gov.au) from Friday 10 October until Monday 10 November 2014, alternatively written submissions may be lodged with the Secretary, Geographical Names Board, 346 Panorama Ave, Bathurst, NSW 2795.

In accordance with section 9 of the Geographical Names Act 1966 all submissions lodged may be subject to a freedom of information application and may be viewed by third party to assist the Board in considering this proposal.

> D MOONEY, Chairman

Geographical Names Board PO Box 143 BATHURST NSW 2795

GEOGRAPHICAL NAMES ACT 1966

Notice to Discontinue a Geographical Name

PURSUANT to the provisions of section 14 of the Geographical Names Act 1966, the Geographical Names Board hereby notifies that it has this day discontinued the name 'Umina Public School' designation School.

The position and extent for this feature is recorded and shown in the Geographical Names Register of New South Wales. This information can be accessed through the Board's website at www.gnb.nsw.gov.au

> D MOONEY, Chairman

Geographical Names Board PO Box 143 BATHURST NSW 2795

GEOGRAPHICAL NAMES ACT 1966

PURSUANT to the provisions of section 8 of the Geographical Names Act 1966, the Geographical Names Board hereby notifies that it proposes to assign the name:

Caerleon Park for a reserve which comprises Part Lot 21, DP 1186131, located within the Caerleon Estate Subdivision, Caerleon, in the Mid-Western Regional Local Government Area.

The position and extent for this feature is recorded and shown within the Geographical Names Register of New South Wales. The proposal can also be viewed and submissions lodged on the Geographical Names Board website at (www.gnb.nsw.gov.au) from Friday 10 October until Monday 10 November 2014, alternatively written submissions may be lodged with the Secretary, Geographical Names Board, 346 Panorama Ave, Bathurst NSW 2795.

In accordance with section 9 of the Geographical Names Act 1966 all submissions lodged may be subject to a freedom of information application and may be viewed by third party to assist the Board in considering this proposal.

> D MOONEY, Chairman

Geographical Names Board PO Box 143 BATHURST NSW 2795

GEOGRAPHICAL NAMES ACT 1966

PURSUANT to the provisions of section 8 of the Geographical Names Act 1966, the Geographical Names Board hereby notifies that it proposes to assign the name:

Gudgeon Park for a reserve comprising Lot 11, DP 1182613, Doug Gudgeon Drive Mudgee.

The position and extent for this feature is recorded and shown within the Geographical Names Register of New South Wales. The proposal can also be viewed and submissions lodged on the Geographical Names Board website at (www.gnb.nsw.gov.au) from Friday 10 October until Monday 10 November 2014, alternatively written submissions may be lodged with the Secretary, Geographical Names Board, 346 Panorama Ave, Bathurst, NSW 2795.

In accordance with section 9 of the Geographical Names Act 1966 all submissions lodged may be subject to a freedom of information application and may be viewed by third party to assist the Board in considering this proposal.

> D MOONEY, Chairman

Geographical Names Board PO Box 143 BATHURST NSW 2795

GEOGRAPHICAL NAMES ACT 1966

PURSUANT to the provisions of section 10 of the Geographical Names Act 1966, the Geographical Names Board has this day assigned the name listed hereunder as a geographical name.

Thomson Lake for a lake located on the western side of the Main Southern Railway, adjacent to the southern

NEW SOUTH WALES GOVERNMENT GAZETTE No 86

perimeter of the University of Western Sydney Campbelltown Campus.

The position and extent for this feature is recorded and shown within the Geographical Names Register of New South Wales. This information can be accessed through the Board's website at www.gnb.nsw.gov.au.

> D MOONEY, Chairman

Geographical Names Board PO Box 143 BATHURST NSW 2795

GEOGRAPHICAL NAMES ACT 1966

PURSUANT to the provisions of section 14 of the Geographical Names Act 1966, the Geographical Names Board has this day discontinued the name listed hereunder as a geographical name.

Eggleton Reserve for a reserve comprising Part Lot 102, DP 1080069 located within the Macarthur Gardens Residential Development, Campbelltown.

The position and extent for this feature is recorded and shown within the Geographical Names Register of New South Wales. This information can be accessed through the Board's website at www.gnb.nsw.gov.au

> D MOONEY, Chairman

Geographical Names Board PO Box 143 BATHURST NSW 2795

GEOGRAPHICAL NAMES ACT 1966

Notice of Formally Naming a Reserve within the Parramatta Local Government Area

PURSUANT to the provisions of section 10 of the Geographical Names Act 1966, the Geographical Names Board hereby notifies that it has this day assigned the name **Shannons Paddock** for a reserve located between Darcy Road, Lydbrook Street and Reid Avenue in the suburb of Wentworthville.

The position and extent of this feature is shown in the Geographical Names Register of New South Wales which can be viewed on the Geographical Names Board's internet site at www.gnb.nsw.gov.au.

D MOONEY, Chairman

Geographical Names Board PO Box 143

BATHURST NSW 2795

HEALTH ADMINISTRATION ACT 1982

New South Wales Maternal and Perinatal Mortality Review Committee

Terms of Reference

I, Mary Foley, Secretary, Ministry of Health acting as delegate of the Minister for Health, do hereby authorise the

NSW Maternal and Perinatal Mortality Review Committee (MPMRC) to conduct investigations and research in accordance with section 23 of the Health Administration Act 1982 (the Act) as follows:

1. Primary Purpose

The primary purpose of the MPMRC is to subject all maternal and perinatal deaths occurring in NSW to peer review in order to:

- Classify the death
- Identify a cause of death
- Ascertain any preventable factors
- Identify lessons to be learnt.

2. Accountability

The MPMRC reports to the Minister for Health through the Secretary, Ministry of Health. The Chief Executive Officer of the Clinical Excellence Commission will report to the Secretary, Ministry of Health on clinical and system-wide matters impacting on the safety of maternal and perinatal services as well as any issues relating to maternal and perinatal health and well-being.

3. Key Responsibilities and Functions

- i. In relation to maternal deaths occurring in New South Wales (NSW), to:
 - (a) Classify maternal deaths based on the World Health Organisation (WHO) classifications as direct, indirect or incidental
 - (b) Examine the circumstances leading to a maternal death in order to identify any issues of management which may have contributed to the death and/or any potentially preventable factors
 - (c) Provide confidential feedback as appropriate to individual clinicians or groups of clinicians who were involved in the care of the woman
 - (d) Provide recommendations for practice to the NSW Ministry of Health, relevant Pillars, public health organisations and licensed private health facilities on matters arising from the consideration of maternal deaths that may improve maternity care or prevent future morbidity or mortality in NSW.
- ii. In relation to perinatal deaths occurring in NSW, to:
 - (a) Review data and case summary reports on perinatal deaths
 - (b) Identify groups of perinatal deaths which may provide information for the development of policies, guidelines or standards designed to reduce perinatal morbidity and mortality
 - (c) Provide recommendations for practice to the NSW Ministry of Health, relevant Pillars and or Local Health Districts, on matters arising from the review of perinatal deaths that may improve perinatal care or prevent perinatal morbidity or mortality in NSW.
- iii. Provide expert advice on clinical issues relating to maternity and neonatal care that may be brought to the Committee's attention by the NSW Ministry of Health, the Pillars, individual clinicians or other professional bodies.

- iv. Contribute advice for the preparation of regular reports of aggregate data on maternal and perinatal mortality.
- v. Provide clinical and epidemiological advice on the surveillance of maternal and perinatal mortality.
- vi. Review these procedures from time to time as required.
- vii. To assist it to undertake its functions the MPMRC will exchange information as follows:
 - (a) The Chairperson via the secretariat attends to enquiries and correspondence addressed to the MPMRC
 - (b) The MPMRC communicates with clinicians by confidential correspondence, if relevant, throughout the review process
 - (c) The Committee provides the maternal and perinatal mortality data on an annual basis which is reported in the Mothers and Babies Report
 - (d) The MPMRC provides annual maternal mortality data for the National Maternal Mortality report
 - (e) An Annual report will be provided to the NSW Minister for Health via the Ministry of Health.

4. Committee

The MPMRC is constituted under section 20 of the Health Administration Act 1982 and all Committee members are appointed by the Minister for Health or the delegate of the Minister.

5. Chair

In carrying out its role, the MPMRC will be chaired by a member of the MPMRC as appointed by the Minister for Health for a term to be determined by the Minister for Health.

The Chairperson is to be a senior academic obstetrician recommended by the Chief Executive of NSW Kids and Families for consideration, and if approved, appointed by the NSW Minister for Health.

In the absence of the Chairperson a senior academic obstetrician will chair the meeting.

6. Membership

The MPMRC will comprise a membership of up to 15 members including the Chair.

The membership of the committee will consist of members who represent the following areas of expertise:

- Obstetrics
 - o Specialist
 - o Senior Academic
 - o General Practitioner (GP)
- Perinatal Pathology
- Aboriginal Health
- Paediatrics
 - o General
 - o Neonatal
- High Risk Pregnancy
- Perinatal Infant Mental Health
- Epidemiology

- Health Services Management
- Emergency response and transport
- Rural and remote
- Feto Maternal Medicine
- Midwifery.

7. Working Parties

The MPMRC may establish time limited working parties as required, to undertake its functions, with appropriate representation from relevant groups. Working parties will be bound by confidentiality agreements.

8. Secretariat

The Secretariat for the MPMRC will be provided by the Clinical Excellence Commission. During the transition of the Committee to the Clinical Excellence Commission, NSW Kids and Families will provide secretariat support.

9. Case Review Preparation

NSW Kids and Families will provide support to the Secretariat through the ascertainment of cases, sourcing of relevant documents and undertaking reviews for case presentations at each meeting.

10. Privilege under Section 23

The MPMRC is an authorised committee under the terms of section 23 of the Act and, as such, material created or obtained in connection with the carrying out of the committee's functions is privileged and cannot be disclosed or released other than as set out within these Terms of Reference without the approval of the Minister for Health or the Minister's authorised delegate.

11. Section 23 Committees

The exchange of information between committees established under the Health Administration Act 1982 as necessary to enable the committees to undertake their functions is hereby authorised. These Committees include and are not limited to:

- Special Committee Investigating Deaths Under Anaesthesia (SCUIDA)
- Collaborating Hospitals' Audit of Surgical Mortality (CHASM)
- Mental Health Sentinel Event Review Committee.

12. Meetings

The Committee will ordinarily meet five to six times a year for two hours on dates agreed by its members.

13. Attendance

Attendance is defined as either face-to-face, teleconference or video conference. It is expected that members will make reasonable effort to attend a minimum of four meetings a year; with face-to-face the preferred option.

14. **Quorum**

A quorum will be fifty per cent plus one, and one of the members needs to be a senior academic obstetrician.

15. Reporting

The MPMRC will report to the Secretary via the Chief Executive of NSW Kids and Families and the Chief Executive Officer of the Clinical Excellence Commission on clinical and system-wide matters impacting on the safety of maternal and perinatal services as well as any issues relating to maternal and perinatal health and well-being.

Working party/s are to report through the Chair of the Committee.

16. Review of Membership and Terms of Reference

The terms of reference, membership and objectives will be reviewed every three (3) years (unless an earlier review is warranted) to determine if the MPMRC is meeting its objectives.

Dated: 30 September 2014

Dr MARY FOLEY, Secretary, Ministry of Health

HOUSING ACT 2001

Notification of Compulsory Acquisition of Land

The New South Wales Land and Housing Corporation declares, with the approval of Her Excellency the Governor, that the land described in the Schedule below is acquired by compulsory process under the provisions of the Land Acquisition (Just Terms Compensation) Act 1991 for the purposes of the Housing Act 2001.

Dated this 23rd day of September 2014

MICHAEL COUTTS-TROTTER, Secretary, Department of Family and Community Services

Schedule

The land shown as Lots 49 and 50 on the plan of land at Taree, in the City of Taree, Parish of Taree, County of Macquarie, registered at Land and Property Information NSW as Deposited Plan No 1164075.

LAND TAX MANAGEMENT ACT 1956

Land Tax Threshold

THIS determination of the Land Tax threshold is made under section 62TBA of the Land Tax Management Act 1956, as amended by the State Revenue and Other Legislation Amendment (Budget Measures) Act 2006.

Indexation Factor

It is hereby notified that pursuant to section 62TBB(3) of the Land Tax Management Act 1956, 11.710% has been determined as the percentage by which average land values of land within residential, commercial and industrial zones have changed between 1 July 2013 and 1 July 2014. The indexation factor is determined at 11.710% for the 2015 land tax year.

Indexed Amount

It is hereby notified that pursuant to section 62TBA(7) (a) of the Land Tax Management Act 1956 that \$468,000 is the determined indexed amount for the 2015 land tax year.

Average of Indexed Amounts

It is hereby notified that pursuant to section 62TBA(7)(b) of the Land Tax Management Act 1956 that the average of the indexed amounts pursuant to section 62TBA(7)(b) is

\$432,000; and the indexed amounts used to calculate that average amount are:

For the 2013 land tax year \$408,000 For the 2014 land tax year \$419,000 For the 2015 land tax year \$468,000

Determination of the Tax Threshold

Under section 62TBA (2) of the Land Tax Management Act 1956, the tax threshold for the 2015 land tax year is the average of the indexed amounts \$432,000 or the \$412,000 tax threshold for the 2014 land tax year, whichever is the greater.

It is hereby notified that pursuant to section 62TBA (7) (c) of the Land Tax Management Act 1956, that the amount of \$432,000 has been determined as the tax threshold for the 2015 land tax year.

Determination of the Premium Rate Threshold

Under section 62TBC (2) of the Land Tax Management Act 1956, the premium rate threshold for the 2014 land tax year is \$2,519,000.

The land tax threshold for the 2014 land tax year is \$412,000.

The land tax threshold for the 2015 land tax year under Section 62TBA (7) (c) as determined above is \$432,000.

It is hereby notified that pursuant to Section 62TBC (4) of the Land Tax Management Act 1956, that the amount of \$2,641,000 has been determined as the premium rate threshold for the 2015 land tax year.

SIMON GILKES, Valuer General

POISONS AND THERAPEUTIC GOODS ACT 1966

Order under clause 175 (1), Poisons and Therapeutic Goods Regulation 2008

Withdrawal of Drug Authority

IN accordance with the provisions of clause 175 (1) of the Poisons and Therapeutic Goods Regulation 2008 an order has been made on Dr Kwong Yiu Lo, MED0000941508, of 4 Gunbalanya Ave, Beecroft NSW 2119, prohibiting him until further notice, as a medical practitioner from supplying or having possession of drugs of addiction as authorised by clause 101 of the Regulation and issuing a prescription for a drug of addiction as authorised by clause 77 of the Regulation.

This order is to take effect on and from 3 October 2014.

Dated at Sydney, 30 September 2014.

Dr MARY FOLEY, Secretary, NSW Health

POISONS AND THERAPEUTIC GOODS ACT 1966

Order under clause 175 (1), Poisons and Therapeutic Goods Regulation 2008

Withdrawal of Drug Authority

IN accordance with the provisions of clause 175 (1) of the Poisons and Therapeutic Goods Regulation 2008 an Order has been made on Ms Nadejda Ovchinnikov of 12 Doyle

10 October 2014

Place, Baulkham Hills NSW 2153 prohibiting her, until further notice, as a registered nurse from having possession of and supplying drugs of addiction as authorised by clause 101(1) the Regulation.

This Order is to take effect on and from 3 October 2014.

Dated at Sydney, 1 October 2014.

Dr MARY FOLEY, Secretary, NSW Health

PASSENGER TRANSPORT REGULATION 2007

Clause 76 (1) (c) Designation of Routes

Order

Bus passenger services

Transport for NSW, pursuant to clause 76 of the Passenger Transport Regulation 2007, does by this Order designate each of the following bus routes as a route for which a smartcard may be used:

Operator: The Entrance Red Bus Services Pty Ltd

Routes:

15	16	17	18	19	
20	21	22	23	24	25
26	27	28	29		

30

40	41	42	43	44	45
47	48				

Alesco Berkeley Vale	Bateau Bay PS
Berkeley Vale PS	Brooke Av PS
CC Adventist	CC Grammar
CC Rudolf Steiner	Chertsey PS
Chittaway PS	Erina Heights PS
Erina HS	Gosford East PS
Gosford HS	Gosford PS
Green Pt Christian	Henry Kendall HS
Holgate PS	Hunter Sports HS
Killarney PS	Lakes Grammar
Lisarow HS	Narara Valley HS
OLR Shelly Bch	Ourimbah PS
St Cecilias PS	St Edwards HS
St John Fisher	St Josephs HS
St Patricks PS	St Peters
St Philips	Star of the Sea

Terrigal HS	Terrigal PS
The Entrance PS	TLSC Berkeley Vale
TLSC The Entrance	TLSC Tumbi Umbi
Tuggerah PS	Wamberal PS
Woodport PS	Wyoming PS
Wyong Christian	Wyong HS
Wyong PS	

Date of effect

This Order takes effect on 16 October 2014.

Dated: 2 October 2014.

FERGUS GAMMIE, Deputy Director-General, Transport Services, (a Delegate of Transport for NSW)

PASSENGER TRANSPORT REGULATION 2007

Clause 76 (1) (c) Designation of Routes

Order

Bus passenger services

Transport for NSW, pursuant to clause 76 of the Passenger Transport Regulation 2007, does by this Order designate each of the following bus routes as a route for which a smartcard may be used:

Operator: Busways Gosford Pty Limited

Routes:

32/4	33	33/4	34	34/2	36
37/8	38	38/7			
1			1		
50/3	53	53/64	54	54/0	55
57	58	59			
1	1	1	_	1	
64	65	66A	66C	67	68
78	79)			
	I				
81	82	2			
				1	
91	92	93	94	95	95X
97	98	99			
	37/8 50/3 57 64 78 81	37/8 38 50/3 53 57 58 64 65 78 79 81 82 91 92	37/8 38 38/7 50/3 53 53/64 57 58 59 64 65 66A 78 79 81 82 91 92 93	37/8 38 38/7 50/3 53 53/64 54 57 58 59 64 65 66A 66C 78 79 81 82 91 92 93 94	37/8 38 38/7 50/3 53 53/64 54 54/0 57 58 59 59 50/3 64 65 66A 66C 67 78 79 78 91 92 93 94 95

901	902	903	904	905	906	907
908	909	910	911	912	913	914
915	916	917	918	919	920	921
922	923	924	926	927	928	930
931	932	935	937	939	940	941
942	943	944	945	946	947	948
949	961	962	963	964	965	966
968	969	970	971	972	973	974
976	977	978	979	980	982	983

Date of effect

This Order takes effect on 13 October 2014.

Dated: 2 October 2014.

FERGUS GAMMIE, Deputy Director-General, Transport Services, (a Delegate of Transport for NSW)

PASSENGER TRANSPORT REGULATION 2007

Clause 76 (1) (c) Designation of Routes

Order

Bus passenger services

Transport for NSW, pursuant to clause 76 of the Passenger Transport Regulation 2007, does by this Order designate each of the following bus routes as a route for which a smartcard may be used:

Operator: Rover Motors Pty Ltd

Routes:

160	162	163	164	165	166	167
168	171	172				

1	1A	2	3	4	5	6
7	8	9	10	11	12	13
14	15	16	17	18	19	21
22	23	24	25	27	28	29
30	31	32				

K1	K2	K3	K4
L1	L2	L3	L4

Date of effect

This Order takes effect on 14 October 2014.

Dated: 2 October 2014.

FERGUS GAMMIE, Deputy Director-General, Transport Services, (a Delegate of Transport for NSW)

PASSENGER TRANSPORT REGULATION 2007

Clause 76 (1) (c) Designation of Routes

Order

Bus passenger services

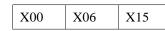
Transport for NSW, pursuant to clause 76 of the Passenger Transport Regulation 2007, does by this Order designate each of the following bus routes as a route for which a smartcard may be used:

Operator: State Transit Authority

Routes:

206	209	251	252	254	255	256
258	261	285	286	287	288	290
292	293	294	295	297		

500	505	506	507	513	515	518
520	521	523	524	533	534	536
538	540	541	543	544	545	546
547	549	550	551	552	553	



560	561	565	567a	568	570	571
572a	574	575	576	579a	579c	580
580a	581a	582	587	588a	590a	590b
591c	592	594	595	596	597	598a

X18

598b 599

600	604g	605c	606f	619a	621	624h
630f	632	632b	633a	634	634a	635b
635c	636b	637m	639a	640	642a	647a
650e	652	654	657e	664e	665a	666
667d	668	670f	671d	686	688b	689b
690	690j	692	694a	695	695c	695d

696a

700	701a	702	703	703a	704	705
706	707	708	709	710b	711a	712a
713	714a	715a	716a	717	718	719a
720a	721	722e	723a	724	725	726
726a	727	728	729	730a	732a	733
734	735	736e	737e	738c	739d	742f
743b	744b	745b	751	752b	753b	753c
754c	755a	756	757c	758	759	760d

761	762	763c	764	772	774a	775a
777a	778b	779a	781b	782c		

To facilitate the progressive introduction of smartcard technology on the Operator's bus fleet, this Order applies only to buses displaying a sign "Opal bus" or "Opal on this bus".

Date of effect

This Order takes effect on 10 October 2014.

Dated: 2 October 2014.

FERGUS GAMMIE, Deputy Director-General, Transport Services, (a Delegate of Transport for NSW)

PASSENGER TRANSPORT REGULATION 2007

Clause 76(1)(c) Designation of Routes

Order

Bus passenger services

Transport for NSW, pursuant to clause 76 of the Passenger Transport Regulation 2007, does by this Order designate each of the following bus routes as a route for which a smartcard may be used:

Operator: Nortale Pty Ltd

Routes:

10	11	12	12/3	13	13/2
78					
80					
91	98				
904	906	907	912	927	930
931	936	945	966]

Date of effect

This Order takes effect on 13 October 2014.

Dated: 2 October 2014.

FERGUS GAMMIE, Deputy Director-General, Transport Services, (a Delegate of Transport for NSW)

PASSENGER TRANSPORT REGULATION 2007

Clause 76 (1) (c) Designation of Routes

Order

Bus passenger services

Transport for NSW, pursuant to clause 76 of the Passenger Transport Regulation 2007, does by this Order designate each of the following bus routes as a route for which a smartcard may be used: Operator: Port Stephens Coaches (Nelson Bay) Pty Limited Routes:

130	131	132	133	134	135
LS1	LS2	LS3	LS4	LS5	LS6
LS7	LS8	LS9	LS10		

Hunter Valley Grammar

Newcastle 1	Newcastle 2
Newcastle 3	Newcastle 4
Newcastle 5	Newcastle 6

Tomaree High School

Date of effect

This Order takes effect on 15 October 2014.

Dated: 2 October 2014.

FERGUS GAMMIE, Deputy Director-General, Transport Services, (a Delegate of Transport for NSW)

ROADS ACT 1993

Proclamation

Her Excellency Professor The Honourable Dame Marie Bashir, AD, CVO

I, Professor The Honourable Dame Marie Bashir AD, CVO Governor of the State of New South Wales in the Commonwealth of Australia, with the advice of the Executive Council, on the recommendation of the Minister for Family and Community Services and, in pursuance of section 13 of the Roads Act 1993, do, by this my Proclamation, dedicate as a public road the land referred to in the Schedule of this Proclamation.

Signed and sealed at Sydney, this 17th day of September 2014

By Her Excellency's Command,

The Hon GABRIELLE UPTON, MP, Minister for Family and Community Services

GOD SAVE THE QUEEN!

Schedule

The Land being Lot 50, now forming part of Marjorie Street, Taree on the plan of land at Taree, in the Local Government Area of Greater Taree, Parish of Taree, County of Macquarie registered in the Land and Property Information NSW as Deposited Plan No 1164075.

3437

RURAL FIRES ACT 1997

Local Bush Fire Danger Period Variation

PURSUANT to section 82 of the Rural Fires Act 1997 as amended, the Commissioner of the NSW Rural Fire Service, following consultation with the local stakeholders, declares the following Local Bush Fire Danger Period Variation:

Area of Variation:

Griffith City Council Leeton Shire Council Murrumbidgee Shire Council Narranderra Shire Council

The Local Bush Fire Danger period has been extended for the period 13 October 2014 until 31 March 2015.

During this period permits pursuant to section 87 of the Rural Fires Act 1997 as amended will be required for the lighting of fire for the purposes of land clearance or fire breaks.

Dated: 7 October 2014.

ROB ROGERS, AFSM, Deputy Commissioner, Director, Operational Services (Delegate)

3438

CRIMES (ADMINISTRATION OF SENTENCES) ACT 1999

GOVERNOR

I, the Honourable David Hurley AC, DSC, Governor of the State of New South Wales, with the advice of the Executive Council, and pursuant to section 225 of the Crimes (Administration of Sentences) Act 1999, do, by this proclamation, vary the proclamation of Cessnock Correctional Centre published in the *Government Gazette* on 1 March 2002 and varied on 23 April 2010 and 15 February 2013; and in variation thereof I declare Cessnock Correctional Centre to be the area comprised within the boundaries hereunder (together with all buildings or premises which are now or may hereafter be erected thereon), viz.:

All that piece or parcel of land situate in the local government area of Cessnock, Parish of Pokolbin and County of Northumberland, being part of Lot 3, Deposited Plan 76202, shown by the shading on Plan Catalogue No 57245 in the Plan Room of the NSW Department of Finance & Services, reproduced hereunder and having an area of 14.58 hectares or thereabouts.

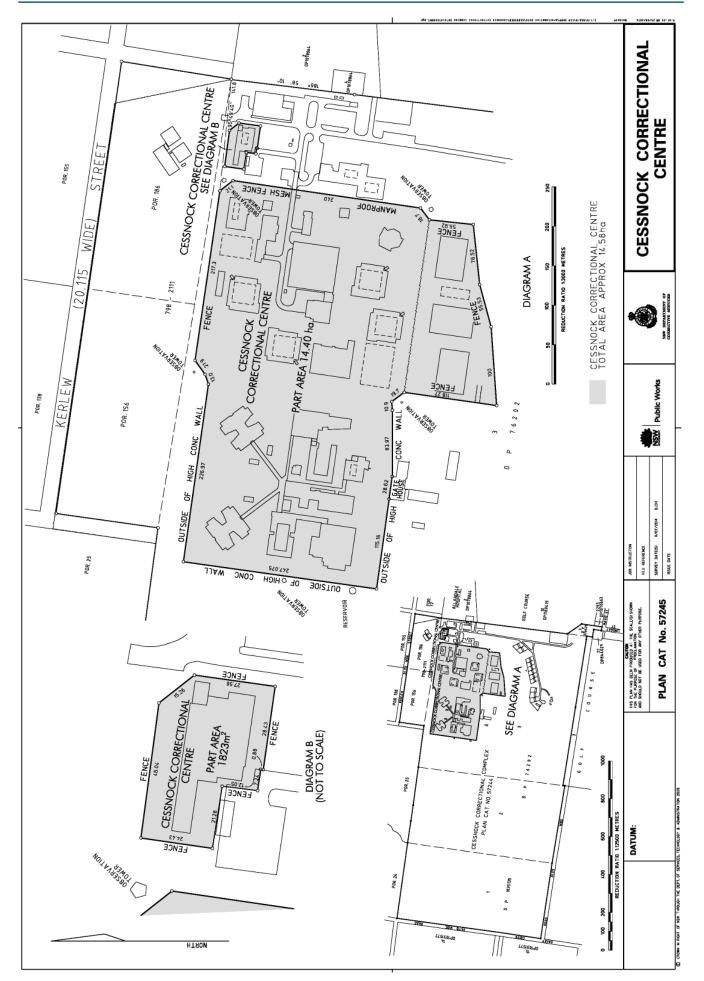
This proclamation is to take effect on and from the date of publication in the NSW Government Gazette.

Signed and sealed at Sydney, this 2nd day of October 2014.

By His Excellency's Command.

BRAD HAZZARD, MP, Attorney General and Minister for Justice

GOD SAVE THE QUEEN!



3440

CRIMES (ADMINISTRATION OF SENTENCES) ACT 1999

GOVERNOR

I, the Honourable David Hurley AC, DSC, Governor of the State of New South Wales, with the advice of the Executive Council, and pursuant to section 224(3) of the Crimes (Administration of Sentences) Act 1999, do, by this proclamation, vary the proclamation of Cessnock Correctional Complex published in the *Government Gazette* on 1 March 2002 and varied on 19 September 2008, 23 April 2010, 14 October 2011 and 15 February 2013; and in variation thereof I declare Cessnock Correctional Complex to be the area comprised within the boundaries hereunder (together with all buildings or premises which are now or may hereafter be erected thereon), viz.:

All that piece or parcel of land situate in the local government area of Cessnock, Parish of Pokolbin and County of Northumberland, being Lot 1, Deposited Plan 1035135, Lot 2, and part of Lot 3, Deposited Plan 76202, Lot 3, Deposited Plan 226429 and Lots 156 and 186, Deposited Plan 755252, shown by the shading on Plan Catalogue Number 57244 in the Plan Room of NSW Department of Finance & Services, reproduced hereunder and having an area of 131.9 hectares or thereabouts.

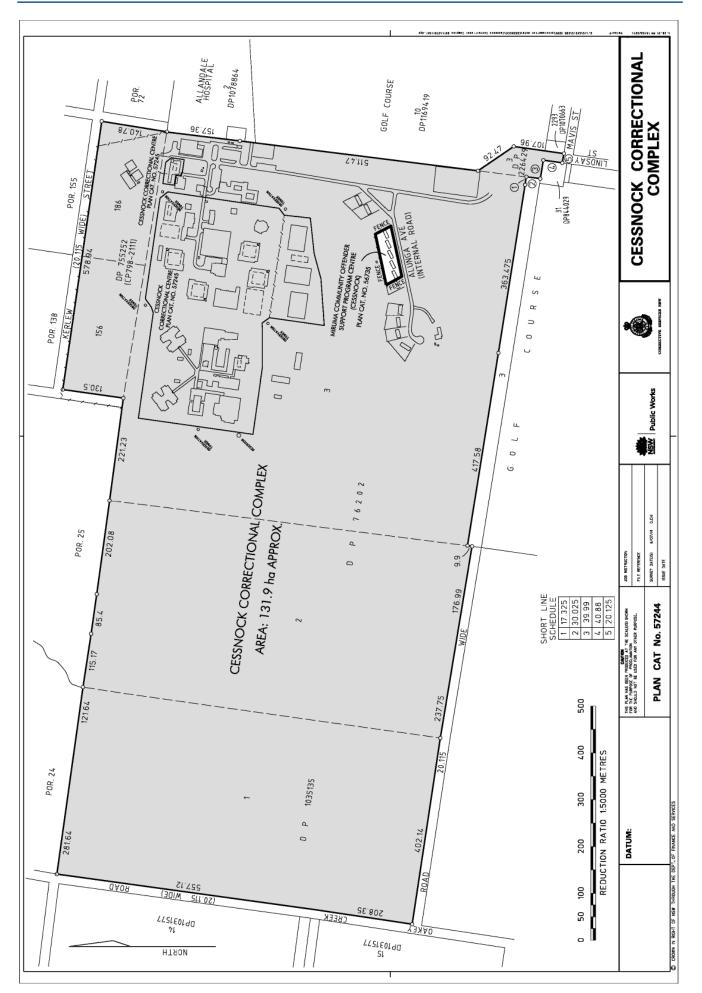
This proclamation is to take effect on and from the date of publication in the NSW Government Gazette.

Signed and sealed at Sydney, this 2nd day of October 2014.

By His Excellency's Command.

BRAD HAZZARD, MP, Attorney General and Minister for Justice

GOD SAVE THE QUEEN!



PRIVATE ADVERTISEMENTS

COUNCIL NOTICES

CABONNE COUNCIL

Notice of Dedication of Land as a Public Road

Roads Act 1993, Section 10

NOTICE is hereby given that pursuant to section 10 of the Roads Act 1993, Cabonne Council hereby dedicates the land described in the Schedule below as public road.

Schedule

Lots 1181 & 1183, DP 1179438, Parish of Towac, County of Wellington.

ANDREW L. HOPKINS, General Manager, Cabonne Council, PO Box 17, MOLONG NSW 2866
[7689]

KEMPSEY SHIRE COUNCIL

Local Government Act 1993

Land Acquisition (Just Terms Compensation) Act 1991

Notice of Compulsory Acquisition of Land

KEMPSEY SHIRE COUNCIL declares with the approval of Her Excellency the Governor that the land described in the Schedule below, excluding any mines or deposits of minerals in the land, is acquired by compulsory process in accordance with the provisions of the Land Acquisition (Just Terms Compensation) Act 1991 for a sewer treatment facility.

Dated at Kempsey this 2nd day of October 2014.

DAVID RAWLINGS, General Manager, Kempsey Shire Council, 22 Tozer Street, West Kempsey NSW 2440

Schedule

Lot 7307, DP 1163967

RANDWICK CITY COUNCIL

Roads Act 1993, section 162 (1)

Roads Regulation 2008, Division 2, clause 9

Naming of Public Roads

NOTICE is hereby given that Council, in pursuance of the abovementioned Act and Regulation, has assigned the following road names to the Little Bay Cove Development (DA/812/2011), at Little Bay in the City of Randwick as described below:

Galaup Street, Solarch Avenue, Bamburr Way, Dickinson Way, Belbowrie Road, Lapwing Street, Cawood Avenue, Fairway Terrace, Marang Lane, Dune Street, Cordia Street

Authorised by the Randwick City Council on 11 June 2013. RAY BROWNLEE, General Manager, Randwick City Council, 30 Frances Street, Randwick NSW 2031. [7691]

SHOALHAVEN CITY COUNCIL

Naming of Roads

SHOALHAVEN CITY COUNCIL advises that in accordance with section 162 of the Roads Act 1993 and Part 2 of the Roads Regulation 2008 it has named the following roads:

Road Names: Curta Place, Caladenia Crescent, Brassia Rise, Gracilis Rise, Alata Crescent, Venosa Way and the extension of Basil Street (existing).

Location: Subdivision of Lot 14 DP 1187623, off Basil Street, South Nowra

No objections to the proposed names were received within the advertising period.

R. PIGG, General Manager, Bridge Rd, Nowra NSW 2541.

File SF9181-05

[7692]

[7693]

WOLLONDILLY SHIRE COUNCIL

ERRATUM

Local Government Act 1993/Roads Act 1993

Land Acquisition (Just Terms Compensation) Act 1991

Notice of Compulsory Acquisition of Land

THE notice appearing in the *New South Wales Government Gazette* No. 82 of 3 October 2014, Folio 7686 by Wollondilly Shire Council purporting to compulsorily acquire land over private land was published in error. This erratum notice revokes that notice.

LUKE JOHNSON, General Manager, Wollondilly Shire Council, 62–64 Menangle Street, Picton NSW 2571.

Dated 8th of October 2014

OTHER NOTICES

PUBLIC NOTICE

Proposed termination of Strata Scheme No 70637, being property situated at 69 Sydney Road, North Goulburn NSW 2580

NOTICE is given of an intention to apply to the Registrar General for an order terminating the above Strata Scheme and the consequent winding up of the Body Corporate pursuant to section 51A of the Strata Schemes (Freehold Development) Act 1973.

Any person having any claim against the Body Corporate of the above Strata Scheme or any estate or interest in or claim against any of the lots comprised in the Strata Scheme is required on or before 29 October 2014 to send particulars of the estate, interest or claim to 14 Pritchard Street, Swan Hill, VIC 3585. [7694]

[7690]

TRANSPORT ADMINISTRATION ACT 1988

Land Acquisition (Just Terms Compensation) Act 1991

Notice of Compulsory Acquisition of Land in the Local Government Areas of The Hills Shire

Transport for NSW declares, with the approval of His Excellency the Lieutenant-Governor that the interest in land described in the Schedule below is acquired by compulsory process under the provisions of the Land Acquisition (Just Terms Compensation) Act 1991 as authorised by and for the purposes of the Transport Administration Act 1988.

The Minister for Transport has approved Transport for NSW being entitled to immediate vacant possession of the interest in land described in the Schedule below pursuant to section 34 (2) of the Land Acquisition (Just Terms Compensation) Act 1991.

Dated at Sydney, this 2nd day of July 2014. RODD STAPLES, Project Director, North West Rail Link, Transport for NSW.

Schedule 1

All those pieces of land situated in the Local Government Area of The Hills Shire, Parish of Castle Hill, County of Cumberland comprising:

- Part Lot 2 in DP 1107809; Property 21 Balmoral Road, Kellyville said to be in the ownership of 888 Gold Dragon Developments Pty Limited.
- Part Lot 39 in DP 10702; Property 19 Balmoral Road, Kellyville said to be in the ownership of Raymond and Kit Chu
- Part Lot 1 in DP 1107809; Property Balmoral Road, Kellyville said to be in the ownership of Sydney Water. [7695]

ISSN 0155-6320

By Authority JILL WAYMENT, Government Printer