

Government Gazette

of the State of New South Wales Number 88 Friday, 4 November 2016

The *New South Wales Government Gazette* is the permanent public record of official notices issued by the New South Wales Government. It also contains local council and other notices and private advertisements.

The Gazette is compiled by the Parliamentary Counsel's Office and published on the NSW legislation website (<u>www.legislation.nsw.gov.au</u>) under the authority of the NSW Government. The website contains a permanent archive of past Gazettes.

To submit a notice for gazettal - see Gazette Information.

GOVERNMENT NOTICES Miscellaneous Instruments

NATIONAL PARKS AND WILDLIFE ACT 1974

Notice of Reservation of a National Park

I, General The Honourable David Hurley AC DSC (Ret'd), Governor of the State of New South Wales, with the advice of the Executive Council, reserve the lands described in the Schedules 1 & 2 below as part of **Kalyarr National Park**, under the provisions of section 30A (1) of the *National Parks and Wildlife Act 1974*.

Signed and sealed at Sydney this 26th day of October, 2016.

DAVID HURLEY Governor

By His Excellency's Command,

MARK SPEAKMAN SC, MP Minister for the Environment

GOD SAVE THE QUEEN

Land District – Hay LGA – Balranald & Hay Counties Waljeers and Waradgery, Parishes Corrong, Thellangering, Thellangering West, Dowling, Palmer and Darcoola, totalling about 20,240.7 hectares.

Schedule 1

About 20,152.7 hectares, being the Lots and Deposited Plans listed in the table below

		-	
Lot	Deposited Plan		Lo
1	120899		22
1	133871		27
2	133871		28
3	133871		29
4	133871		30
1	134042		49
3	134977		50
9	756620		5
10	756620		52
11	756620		53
12	756620		54
13	756620		1
14	756620		27
15	756620		1
16	756620		2
17	756620		3
18	756620		4
19	756620		5
20	756620		6
21	756620		7

and Deposited P		
lot	Deposited Plan	
22	756620	
27	756620	
28	756620	
29	756620	
30	756620	
49	756620	
50	756620	
51	756620	
52	756620	
53	756620	
54	756620	
1	756746	
27	756746	
1	756747	
2	756747	
3	756747	
4	756747	
5	756747	
6	756747	

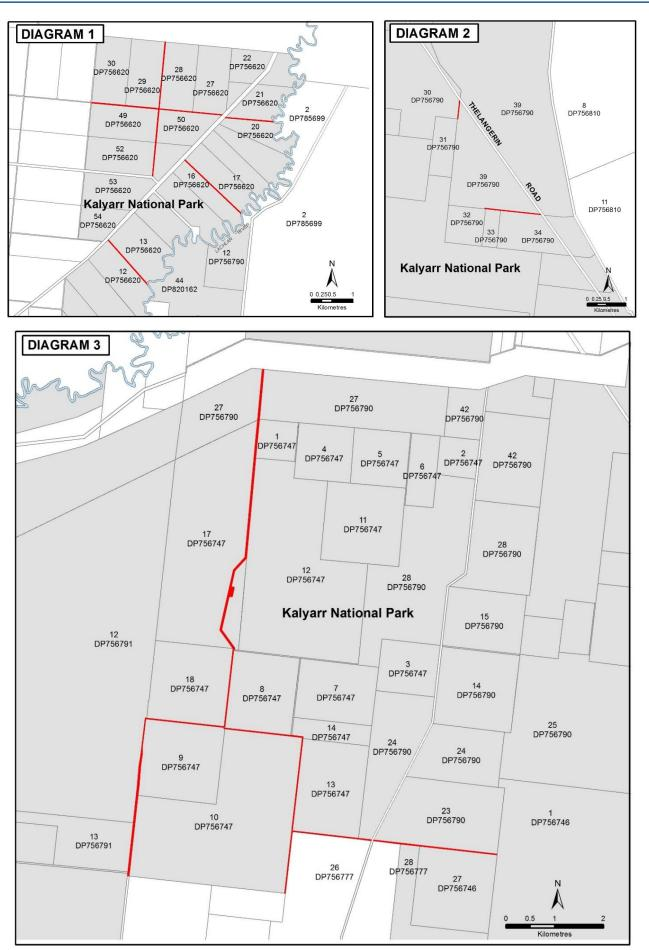
756747

Lot	Deposited Plan
8	756747
9	756747
10	756747
11	756747
12	756747
13	756747
14	756747
17	756747
18	756747
28	756777
5	756790
6	756790
12	756790
13	756790
14	756790
15	756790
17	756790
18	756790
19	756790
21	756790

Lot	Deposited Plan
23	756790
24	756790
25	756790
27	756790
28	756790
29	756790
30	756790
31	756790
32	756790
33	756790
34	756790
35	756790
36	756790
39	756790
40	756790
41	756790
42	756790
43	820162
44	820162
3	115776

Schedule 2

About 88 hectares, being the road reserves shown red in diagrams 1–3 below



OEH Papers: EF14/7249, EF14/7105

Planning and Environment Notices

ENVIRONMENTAL PLANNING AND ASSESSMENT ACT 1979

LAND ACQUISITION (JUST TERMS COMPENSATION) ACT 1991

Notice of Compulsory Acquisition of land at Riverstone in the Blacktown City Council area

Landcom (trading as UrbanGrowth NSW) declares, with the approval of His Excellency the Governor, that the land described in the schedule below is acquired by compulsory process under the provisions of the Land Acquisition (Just Terms Compensation) Act 1991 for the purposes of Precinct A (Stages 1-3) of the Riverstone Scheduled Lands Project pursuant to Schedule 5 of the Environmental Planning and Assessment Act 1979 (NSW).

David Pitchford Chief Executive Landcom (trading as UrbanGrowth NSW)

SCHEDULE

ALL those pieces or parcels of land situated in the Blacktown City Council area, Parish of St Matthew and County of Cumberland, shown as:

- 1. Lots 66-70 in section 29 of deposited plan 1480, being the whole of the land comprised in Certificate of Title Folio Identifier Auto Consol 7439-128; and
- 2. Lot 60-65 in section 29 of deposited plan 1480, being the whole of the land comprised in Certificate of Title Folio Identifier Auto Consol 6574-179; and
- 3. Lots 54-59 in section 29 of deposited plan 1480, being the whole of the land comprised in Certificate of Title Folio Identifiers Auto Consol 817-31 and Auto Consol 7194-199; and
- 4. Lots 52-53 in section 29 of deposited plan 1480, Lots 46-51 in deposited plan 456639 and Lots 40-45 in deposited plan 135718, being the whole of the land comprised in Certificate of Title Folio Identifier Auto Consol 13180-51 and part of the land comprised in Certificate of Title Folio Identifier Auto Consol 4642-138; and
- 5. Lots 40-51 in section 30 of deposited plan 1480, being the whole of the land comprised in Certificate of Title Folio Identifier Auto Consol 11040-25; and
- 6. Lots 39, 52 and 53 in section 30 of deposited plan 1480, being the whole of the land comprised in Certificate of Title Folio Identifier Auto Consol 11040-26; and
- 7. Lot 38 in section 30 of deposited plan 1480, being the whole of the land comprised in Certificate of Title Folio Identifier 38/30/1480; and
- 8. Lots 36-37 in section 30 of deposited plan 1480, being the whole of the land comprised in Certificate of Title Folio Identifiers 36/30/1480 and 37/30/1480; and
- 9. Lots 34-35 in section 30 of deposited plan 1480, being part of the land comprised in Certificate of Title Folio Identifier Auto Consol 8456-192; and
- 10. Lot 33 in section 30 of deposited plan 1480, being the whole of the land comprised in Certificate of Title Folio Identifier 33/30/1480; and

- 11. Lots 21-32 and 63-70 in section 30 of deposited plan 1480, being the whole of the land comprised in Certificate of Title Folio Identifier Auto Consol 5536-225, but excluding any estate or interest in covenant registered dealing number B136469; and
- 12. Lots 15-19 in section 30 of deposited plan 1480, being the whole of the land comprised in Certificate of Title Folio Identifier Auto Consol 8437-13; and
- 13. Lots 9-14 and 75-85 in section 30 of deposited plan 1480, being the whole of the land comprised in Certificate of Title Folio Identifier Auto Consol 5322-33; and
- 14. Lots 7-8 in section 30 of deposited plan 1480, being part of the land comprised in Certificate of Title Folio Identifier Auto Consol 8456-192; and
- 15. Lots 5-6 in section 30 of deposited plan 1480, being the whole of the land comprised in Certificate of Title Folio Identifiers 5/30/1480 and 6/30/1480; and
- 16. Lots 3-4 in section 30 of deposited plan 1480, being part of the land comprised in Certificate of Title Folio Identifier Auto Consol 8456-192; and
- 17. Lots 1-2 in section 30 of deposited plan 1480, being the whole of the land comprised in Certificate of Title Folio Identifier Auto Consol 8435-150; and
- 18. Lots 86-90 in section 30 of deposited plan 1480, being the whole of the land comprised in Certificate of Title Folio Identifier Auto Consol 5536-226; and
- 19. Lot 1 in deposited plan 790369, being the whole of the land comprised in Certificate of Title Folio Identifier 1/790369; and
- 20. Lots 61-62 in section 30 of deposited plan 1480, being the whole of the land comprised in Certificate of Title Folio Identifiers 61/30/1480 and 62/30/1480; and
- 21. Lot 60 in section 30 of deposited plan 1480, being the whole of the land comprised in Certificate of Title Folio Identifier 60/30/1480; and
- 22. Lots 58-59 in section 30 of deposited plan 1480, being the whole of the land comprised in Certificate of Title Folio Identifiers 58/30/1480 and 59/30/1480; and
- 23. Lots 56-57 in section 30 of deposited plan 1480, being the whole of the land comprised in Certificate of Title Folio Identifier Auto Consol 6500-202; and
- 24. Lots 54-55 in section 30 of deposited plan 1480, being part of the land comprised in Certificate of Title Folio Identifier Auto Consol 8450-170; and
- 25. Lots 31-32 in section 31 of deposited plan 1480, being the whole of the land comprised in Certificate of Title Folio Identifiers 31/31/1480 and 32/31/1480, but excluding any estate or interest in covenant registered dealing number C33285; and
- 26. Lots 33-35 in section 31 of deposited plan 1480, being the whole of the land comprised in Certificate of Title Folio Identifier Auto Consol 8334-6, but excluding any estate or interest in covenant registered dealing number C33285; and
- 27. Lots 29-30 in section 31 of deposited plan 1480, being the whole of the land comprised in Certificate of Title Folio Identifiers 29/31/1480 and 30/31/1480; and
- 28. Lots 21-24 and 25-28 in section 31 of deposited plan 1480, being part of the land comprised in Certificate of Title Folio Identifier Auto Consol 8456-192 and the whole of the land comprised in Certificate of Title Folio Identifier Auto Consol 6427-241; and

- 29. Lots 17-19 in section 31 of deposited plan 1480, being the whole of the land comprised in Certificate of Title Folio Identifier Auto Consol 12524-236; and
- 30. Lots 14-16 in section 31 of deposited plan 1480, being the whole of the land comprised in Certificate of Title Folio Identifier Auto Consol 12524-235; and
- 31. Lots 12-13 in section 31 of deposited plan 1480, being the whole of the land comprised in Certificate of Title Folio Identifier Auto Consol 8400-207; and
- 32. Lots 10-11 in section 31 of deposited plan 1480, being the whole of the land comprised in Certificate of Title Folio Identifier Auto Consol 8652-137; and
- 33. Lots 8-9 in section 31 of deposited plan 1480, being the whole of the land comprised in Certificate of Title Folio Identifier Auto Consol 8652-136; and
- 34. Lots 1-7 in section 31 of deposited plan 1480, being the whole of the land comprised in Certificate of Title Folio Identifiers 1/31/1480, Auto Consol 8663-165, Auto Consol 8663-166 and Auto Consol 8663-167; and
- 35. Lots 72-90 in section 31 of deposited plan 1480, being the whole of the land comprised in Certificate of Title Folio Identifiers Auto Consol 2008-26 and Auto Consol 1022-165; and
- 36. Lots 67-70 in section 31 of deposited plan 1480, being the whole of the land comprised in Certificate of Title Folio Identifiers Auto Consol 12499-3 and Auto Consol 12499-4; and
- 37. Lots 65-66 in section 31 of deposited plan 1480, being the whole of the land comprised in Certificate of Title Folio Identifier Auto Consol 12499-2; and
- 38. Lots 63-64 in section 31 of deposited plan 1480, being the whole of the land comprised in Certificate of Title Folio Identifier Auto Consol 12499-1; and
- 39. Lots 61-62 in section 31 of deposited plan 1480, being the whole of the land comprised in Certificate of Title Folio Identifier Auto Consol 7574-104; and
- 40. Lots 59-60 in section 31 of deposited plan 1480, being the whole of the land comprised in Certificate of Title Folio Identifier Auto Consol 20000-197A; and
- 41. Lots 59-60 in section 31 of deposited plan 1480, being the whole of the land comprised in Certificate of Title Folio Identifier Auto Consol 20000-197B; and
- 42. Lots 59-60 in section 31 of deposited plan 1480, being the whole of the land comprised in Certificate of Title Folio Identifier Auto Consol 20000-197C; and
- 43. Lots 57-58 in section 31 of deposited plan 1480, being the whole of the land comprised in Certificate of Title Folio Identifier Auto Consol 7574-100; and
- 44. Lots 52-56 in section 31 of deposited plan 1480, being the whole of the land comprised in Certificate of Title Folio Identifier Auto Consol 3501-88, but excluding any estate or interest in covenant registered dealing number A987223; and
- 45. Lots 40-45 in section 32 of deposited plan 1480, being part of the land comprised in Certificate of Title Folio Identifier Auto Consol 8456-192; and
- 46. Lots 38-39 in section 32 of deposited plan 1480, being the whole of the land comprised in Certificate of Title Folio Identifier Auto Consol 8325-176; and

- 47. Lots 28, 29-31, 32-37 and 56-61 in section 32 of deposited plan 1480, being the whole of the land comprised in Certificate of Title Folio Identifiers Auto Consol 5460-109 and Auto-Consol 1102-153, but excluding any estate or interest in conditions registered dealing no A574344; and
- 48. Lots 25-27 in section 32 of deposited plan 1480, being the whole of the land comprised in Certificate of Title Folio Identifiers 25/32/1480, 26/32/1480 and 27/32/1480, but excluding any estate or interest in conditions registered dealing no A574344; and
- 49. Lots 21-24 in section 32 of deposited plan 1480, being the whole of the land comprised in Certificate of Title Folio Identifier Auto Consol 5460-108, but excluding any estate or interest in conditions registered dealing no A574344; and
- 50. Lots 18-19 in section 32 of deposited plan 1480, being the whole of the land comprised in Certificate of Title Folio Identifier Auto Consol 8360-165; and
- 51. Lot 16 in section 32 of deposited plan 1480, being the whole of the land comprised in Certificate of Title Folio Identifier 16/32/1480; and
- 52. Lot 17 in section 32 of deposited plan 1480, being the whole of the land comprised in Certificate of Title Folio Identifier 17/32/1480; and
- 53. Lot 14 in section 32 of deposited plan 1480, being the whole of the land comprised in Certificate of Title Folio Identifier 14/32/1480; and
- 54. Lot 15 in section 32 of deposited plan 1480, being the whole of the land comprised in Certificate of Title Folio Identifier 15/32/1480; and
- 55. Lots 12-13 in section 32 of deposited plan 1480, being the whole of the land comprised in Certificate of Title Folio Identifiers 12/32/1480 and 13/32/1480; and
- 56. Lots 1-5 in section 32 of deposited plan 1480, but excluding any estate or interest in easement registered dealing no F622371 and conditions registered dealing no A457660, together with Lots 6-11 in section 32 of deposited plan 1480, being the whole of the land comprised in Certificate of Title Folio Identifiers Auto Consol 2934-95, 6/32/1480, 7/32/1480, 8/32/1480 and Auto Consol 938-134; and
- 57. Lots 86-90 in section 32 of deposited plan 1480, being the whole of the land comprised in Certificate of Title Folio Identifier Auto Consol 5792-197, but excluding any estate or interest in easement registered dealing no F622371; and
- 58. Lots 80-82 in section 32 of deposited plan 1480, together with Lots 83-85 in section 32 of deposited plan 1480, but excluding any estate or interest in easement registered dealing no F622371, being the whole of the land comprised in Certificate of Title Folio Identifiers 80/32/1480, Auto Consol 977-91 and Auto Consol 2323-14; and
- 59. Lots 74-79 in section 32 of deposited plan 1480, being the whole of the land comprised in Certificate of Title Folio Identifiers Auto Consol 8629-123 and Auto Consol 8629-124; and
- 60. Lots 72-73 in section 32 of deposited plan 1480, being the whole of the land comprised in Certificate of Title Folio Identifier Auto Consol 8360-166; and
- 61. Lots 69-70 in section 32 of deposited plan 1480, being the whole of the land comprised in Certificate of Title Folio Identifier Auto Consol 5460-112, but excluding any estate or interest in conditions registered dealing no A574344; and

- 62. Lots 66-68 in section 32 of deposited plan 1480, being the whole of the land comprised in Certificate of Title Folio Identifiers 66/32/1480, 67/32/1480 and 68/32/1480, but excluding any estate or interest in conditions registered dealing no A574344; and
- 63. Lots 64-65 in section 32 of deposited plan 1480, being the whole of the land comprised in Certificate of Title Folio Identifier Auto Consol 8381-74; and
- 64. Lots 62-63 in section 32 of deposited plan 1480, being the whole of the land comprised in Certificate of Title Folio Identifiers 62/32/1480 and 63/32/1480, but excluding any estate or interest in conditions registered dealing no A574344; and
- 65. Lots 52-55 in section 32 of deposited plan 1480, being the whole of the land comprised in Certificate of Title Folio Identifiers Auto Consol 10603-183 and Auto Consol 5460-111, but excluding any estate or interest in conditions registered dealing no A574344; and
- 66. Lots 46-51 in section 32 of deposited plan 1480, being the whole of the land comprised in Certificate of Title Folio Identifier Auto Consol 3626-81, but excluding any estate or interest in covenant registered dealing number B109480.

The land described in paragraph 1 is said to be in the possession of Terence William Hanly and Penelope Julie Peninton.

The land described in paragraph 2 is said to be in the possession of Huafa Investments Pty Ltd ACN 602 901 931.

The land described in paragraph 3 is said to be in the possession of Hualei Investment Pty Limited ACN 602 905 546.

The land described in paragraph 4 is said to be in the possession of Norma Jean Pike.

The land described in paragraph 5 is said to be in the possession of Michele Burzese, Teresa Burzese and Francesco Taranto and Nancy Taranto.

The land described in paragraph 6 is said to be in the possession of Stephen Patrick Maait and Yvonne Catherine Maait.

The land described in paragraphs 7, 12, 15, 22, 24, 27 and 46 is said to be in the possession of Blacktown City Council.

The land described in paragraph 8 is said to be in the possession of Shufeng Liu.

The land described in paragraphs 9, 14, 16, 28, 45, and 57 is said to be in the possession of Minister Administering the Environmental Planning and Assessment Act, 1979.

The land described in paragraph 10 is said to be in the possession of Renuka Janardhan and Janardhana Lingappa.

The land described in paragraph 11 is said to be in the possession of Nazarene Paul Teuma.

The land described in paragraph 13 is said to be in the possession of George Kendon Tattersall and Annette Tattersall.

The land described in paragraph 17 is said to be in the possession of Jason Yee.

The land described in paragraph 18 is said to be in the possession of Arun Bose and Susmita Bose.

The land described in paragraph 19 is said to be in the possession of Joseph Pace.

The land described in paragraph 20 is said to be in the possession of Colin Anderson.

The land described in paragraph 21 is said to be in the possession of Peter Mitchell and Judy Mitchell.

The land described in paragraph 23 is said to be in the possession of Guido Vella and Brigitte Vella.

The land described in paragraph 25 is said to be in the possession of Salvatore Joseph Esposito and Jospehine Frances Esposito.

The land described in paragraph 26 is said to be in the possession of Puneet Kaur Gill.

The land described in paragraph 29 is said to be in the possession of Giuseppe Aiossa, Maria Aiossa, Anthony Francesco Aiossa, David George Aiossa and Michael Gerard Aiossa.

The land described in paragraph 30 is said to be in the possession of Dessalegn Sium Ayallew and Susan Nisperos Ayallew.

The land described in paragraph 31 is said to be in the possession of Victor Morkos and Terez Morkos.

The land described in paragraph 32 is said to be in the possession of Roy Stanley Laybutt.

The land described in paragraph 33 is said to be in the possession of Paul John Glew.

The land described in paragraph 34 is said to be in the possession of Sydney Growth Centre Projects Pty Ltd ACN 600 702 010.

The land described in paragraph 35 is said to be in the possession of Gina Teresa Laguzza, Rosemary Burzese, Marisa Burzese and Graziella Burzese.

The land described in paragraph 36 is said to be in the possession of Rade Blanusa and Bosiljka Blanusa.

The land described in paragraph 37 is said to be in the possession of Elizabeth Anne O'Neill.

The land described in paragraph 38 is said to be in the possession of Stephen Risko and Dragica Risko.

The land described in paragraph 39 is said to be in the possession of Glen Robert Davies.

The land described in paragraph 40 is said to be in the possession of Carolyn Ann Boyton.

The land described in paragraph 41 is said to be in the possession of Margaret Anne Shafer.

The land described in paragraph 42 is said to be in the possession of Carolyn Ann Boyton, Scott Anthony Boyton and Stephen Leslie Boyton.

The land described in paragraph 43 is said to be in the possession of Arun Prakash Mahalingam and Gayathri Subbaiah.

The land described in paragraph 44 is said to be in the possession of Steven James Armstrong and Craig Andrew Armstrong.

The land described in paragraph 47 is said to be in the possession of Goran Sasic and Sarah Sasic.

The land described in paragraph 48 is said to be in the possession of Anil Kumar and Frans Liem and Tjen Jin Lay.

The land described in paragraph 49 is said to be in the possession of Domenico Antonio Tassone.

The land described in paragraph 50 is said to be in the possession of Dragomir Dedic and Persa Dedic.

The land described in paragraph 51 is said to be in the possession of Shane Mark Smith and Angela Kim Jones.

The land described in paragraphs 52 and 55 is said to be in the possession of Laura Ann Williams.

The land described in paragraphs 53 and 54 is said to be in the possession of Shane Mark Smith.

The land described in paragraph 56 is said to be in the possession of CYT Development Pty Ltd ACN 607716398.

The land described in paragraph 58 is said to be in the possession of NJY Holdings NSW Pty Ltd ACN 610520244.

The land described in paragraph 59 is said to be in the possession of Adrian Bian-Sim Looi and Michael Sin-Yee Looi.

The land described in paragraph 60 is said to be in the possession of Adriana De Haas.

The land described in paragraph 61 is said to be in the possession of Collin Stuart Wambeek, Deepika Shiromani Wambeek, Vernon George Wambeek and Marie Philomena Wambeek.

The land described in paragraph 62 is said to be in the possession of McCall Gardens Community Limited ACN 058 889 679.

The land described in paragraph 63 is said to be in the possession of Vida Bannura and Nabeel Elgafi.

The land described in paragraph 64 is said to be in the possession of Kaku Singh and Anil Kumar.

The land described in paragraph 65 is said to be in the possession of Wasi Akhtar, Zeba Akhtar, Syed Tazveen Hussain and Shireen Hussain.

The land described in paragraph 66 is said to be in the possession of Trent Wayne Blewitt and Marli Jade Blewitt.

Roads and Maritime Notices

MARINE SAFETY ACT 1998

Section 12 (2)

Marine Notice Regulation of Vessels – Exclusion Zone

Location

St Georges Basin – near the locality of Basin View, within an area bounded by:

- the Port Lateral Marker in the vicinity of Picnic Point heading west into St Georges Basin, and
- Tallyan Point to the North, and
- One Tree Point to the South.

Duration

8:00am to 5:00pm Saturday 5th and Sunday 6th November 2016.

Detail

Competitive ski racing will be conducted on the waters of the southern end of St Georges Basin, involving the use of high speed power vessels which will be active in the area on both days during the above times. There will also be support vessels present to manage the event, persons in the water from time to time, and persons being towed at speed using tow-lines – presenting a significant potential hazard to other waterway users.

All vessel operators and persons using the waters of St Georges Basin should keep a proper lookout, keep well clear of competing and support vessels, and heed the exclusion zone.

An **EXCLUSION ZONE** is specified during the event, which will be marked by buoys, and will be created at the location specified above.

Unauthorised vessels and persons are strictly prohibited from entering the exclusion zone which will also be patrolled by Roads and Maritime and Water Police vessels.

Penalties may apply (section 12 (5) – Marine Safety Act 1998)

For full details visit the Roads and Maritime Services website – <u>www.rms.nsw.gov.au/maritime</u>

Marine Notice: SO1681

Date: 28 October 2016

ANGUS MITCHELL Executive Director NSW Maritime Delegate

MARINE SAFETY ACT 1998

Section 12 (2)

Marine Notice

Regulation of Vessels – Exclusion Zone

Location

Lake Mulwala – near the locality of the Yarrawonga Foreshore (on the Victorian shore), within an area bounded by:

• the length of the Melbourne Street bridge towards Yarrawonga, then

- East and North along the Yarrawonga foreshore to the Yarrawonga Yacht Club then
- An arc in a westerly direction towards the Capri Waters Country Club at Mulwala then,
- Along the foreshore in a southerly direction to the Melbourne Street bridge at Mulwala.

Duration

11:00am to 6:00pm Friday 11th November 2016, and 7:00am to 6:00pm on both Saturday 12th and Sunday 13th November 2016.

Detail

Competitive powerboat racing will be conducted on the waters of the southern end of Lake Mulwala – as specified above – involving the use of high speed power vessels which will be active in the area on all three days during the above times.

There will also be support vessels on the water to manage the event. Competing vessels will race at high speed which will present a significant potential hazard to other waterway users.

An **EXCLUSION ZONE** for the course is specified during the event, which will be marked by buoys at the location specified above.

All vessel operators and persons using the waters of Lake Mulwala should keep a proper lookout, keep well clear of competing and support vessels, and heed the exclusion zone.

Unauthorised vessels and persons are strictly prohibited from entering the exclusion zone which will also be patrolled by Roads and Maritime and Police patrol vessels.

Transit lane

A 'transit lane' will be established along the foreshore from Capri Waters Country Club to the Melbourne Street bridge, Mulwala, within which a patrol vessel may, at times during the event, authorise local vessel traffic to pass safely through the course as needed. Vessels navigating the transit lane must do so at a speed not exceeding 4 knots, must produce no wash, and must comply with any direction given.

Penalties may apply (section 12 (5) - Marine Safety Act 1998)

For full details visit the Roads and Maritime Services website – www.rms.nsw.gov.au/maritime

Marine Notice: SO1656

Date: 31 October 2016

ANGUS MITCHELL Executive Director NSW Maritime Delegate

MARINE SAFETY ACT 1998

Section 12 (2)

Marine Notice

Regulation of Vessels – Exclusion Zone

Location

Jervis Bay – on waters close to shore at Callala Beach, between the land-based features of Centre Street and Sir Henry Crescent.

Duration

6:00am to 12:00pm Saturday 10th December 2016 and 6:00am to 10:00am on Sunday 11th December 2016.

Detail

The swimming leg of a triathlon will be conducted on the waters of Jervis Bay at the location specified above.

An **EXCLUSION ZONE** is specified during the event and will be created at the location detailed above. Course rounding buoys will be placed and the **EXCLUSION ZONE** will extend for 50 metres outside the buoys at the above times.

Unauthorised vessels and persons are strictly prohibited from entering the exclusion zone which will also be patrolled by Roads and Maritime and Water Police vessels.

All vessel operators and persons using the waters of Jervis Bay should keep a proper lookout, keep well clear of competing swimmers and support vessels, and heed the exclusion zone.

Penalties may apply (section 12 (5) – Marine Safety Act 1998).

For full details visit the Roads and Maritime Services website – <u>www.rms.nsw.gov.au/maritime</u>

Marine Notice: SO1683

Date: 31 October 2016

ANGUS MITCHELL Executive Director NSW Maritime Delegate

MARINE SAFETY REGULATION 2016

Clause 22 (1)

Direction Notice

Prohibition of Unauthorised Navigation in Certain Areas

I, David Hunter, General Manager Boating Operations, NSW Maritime Division, a delegate of Roads and Maritime Services (RMS), pursuant to clause 22 (1) of the *Marine Safety Regulation 2016* (the Regulation), hereby DIRECT the prohibition of general navigation or other entry by the public (including the operation of vessels, surfboards, paddle craft, swimmers or other floating apparatus) within the area specified in Schedule 1. This prohibition is in place between sunrise and sunset and is directed for reasons of safety associated with ongoing commercial activities in the area (the hiring out of personal watercraft for leisure use).

This prohibition does not apply to vessels operated by or on behalf of the 'regulated facility', provided such operations are managed under a current Direction (relating to the use of the specified area for the hire and drive of personal watercraft) issued to the regulated facility under clause 56 of the Regulation. In addition, this prohibition does not apply in any individual case where RMS has expressed in writing that it is not to apply, to any activity authorised by an aquatic licence issued by RMS, or with the express permission of the operator of the regulated facility.

Object

The Object of this Notice is to establish an exclusive area of operation within which a commercial operator may hire out personal watercraft to licensed and unlicensed drivers safely. This Direction Notice (in addition to local signage and buoyage) advises members of the public of the location of the exclusive use area, and prohibits entry into the area. The Notice serves to warn the general public of the risk of collision with hired personal watercraft, establishes the boundaries within which the commercial activity should be restricted, and also serves to protect participants driving hired personal watercraft from collision with outside vessels.

Definition

"regulated facility" means the operator of the commercial enterprise at Corrigan's Beach, Batemans Bay involved in the hiring out of personal watercraft (commonly known as a 'jetski') to the public, such enterprise being regulated by a Direction from Roads and Maritime Services and operating under a Certificate of Operation issued by the Australian Maritime Safety Authority.

Publication

Pursuant to clause 22 (2) of the Regulation, this Notice is published in the *NSW Government Gazette*.

This Notice takes effect on **1 November 2016** and will continue in force until revoked.

This Notice may be revoked or modified at any time by RMS.

Date: 1 November 2016

DAVID HUNTER Delegate

Schedule 1

Specified Area – Batemans Bay

General Use of the Waterway by the Public Prohibited

In the precinct of Corrigans Beach, near the locality of Batemans Bay bounded by the following co-ordinates and marked by buoys:

- a. 35° 43.554'S and 150° 12.142'E being the north eastern corner, to
- b. 35° 43.718'S and 150° 12.243'E being the south eastern, to
- c. 35° 43.747'S and 150° 12.171'E being the south western, to
- d. 35° 43.583'S and 150° 12.071'E being the north western corner.

MARINE SAFETY REGULATION 2016

Clause 140 (1)

Exemption Order

Hire and Drive Personal Watercraft – Licence Exemption at Regulated Facility (Batemans Bay)

I, David Hunter, General Manager Boating Operations, NSW Maritime Division, a delegate of Roads and Maritime Services (RMS), pursuant to clause 140 (1) of the *Marine Safety Regulation 2016* (the Regulation), hereby **EXEMPT** the operators of hire and drive personal watercraft at the regulated facility in Schedule 1 of this Order from the requirements of clause 103 (1) of the Regulation – being the requirement to hold a personal watercraft driving licence – **SUBJECT TO** the conditions set out in Schedule 2 of this Order.

Object

The object of this Exemption Order is to allow unlicensed persons to drive a personal watercraft at the regulated hire and drive facility specified in Schedule 1 of this Order, while that facility is subject to a Certificate of Operation under the *Marine Safety (Domestic Commercial Vessel) National Law Act 2012* of the Commonwealth for the hiring out of personal watercraft.

Schedule 1

Regulated Personal Watercraft Hire and Drive Facility

Corrigan's Beach, near Batemans Bay – regulated under Certificate of Operation HD0326.

Schedule 2

General Conditions

1. This Order does not apply to:

- a) Any person who is ineligible to hold a boat driving licence or is the subject of a boat driving licence suspension or disqualification under the *Marine Safety Act 1998*, or an equivalent disqualification in any other State or Territory; or
- b) A person who is the subject of a written notice from Roads and Maritime Services specifying that this Order does not apply to the person.
- 2. This Order applies only to the operator of a hire and drive personal watercraft who is:
 - a) driving the personal watercraft in accordance with the terms and conditions of a hire agreement with the regulated facility; and
 - b) operating within the marked boundaries (yellow buoys) of the area allocated to the regulated facility by Direction under clause 56 of the Regulation; and
 - c) wearing an appropriate lifejacket within the meaning of Part 6 of the Regulation.
- 3. This Order ceases to apply in the event that the regulated personal watercraft hire and drive facility ceases to be subject to a Certificate of Operation issued by the Australian Maritime Safety Authority or ceases to be regulated subject to a Direction issued to it by Roads and Maritime Services under clause 56 of the Regulation.

Note:

Failure to comply with the conditions of this Order by a personal watercraft operator means that the Exemption ceases to apply to that person and if the person does not hold a personal watercraft driving licence, they may be liable for an offence contrary to clause 103 of the Regulation.

Publication

Pursuant to clause 140 (3) (b) of the Regulation, this Order is published in the NSW Government Gazette.

This Order takes effect on **1** November 2016 and will continue in force until revoked.

This Order may be revoked at any time by RMS.

Date: 1 November 2016

DAVID HUNTER Delegate

ROADS ACT 1993

LAND ACQUISITION (JUST TERMS COMPENSATION) ACT 1991

Notice of Compulsory Acquisition of Land at Alexandria in the Sydney City Council Area

Roads and Maritime Services by its delegate declares, with the approval of His Excellency the Governor, that the land described in the schedule below is acquired by compulsory process under the provisions of the *Land Acquisition (Just Terms Compensation) Act 1991* for the purposes of the *Roads Act 1993*.

K DURIE

Manager, Compulsory Acquisition & Road Dedication Roads and Maritime Services

Schedule

All that piece or parcel of land situated in the Sydney City Council area, Parish of Alexandria and County of Cumberland, shown as Lot 214 Deposited Plan 1222870, being part of the land in Certificate of Title 17/270785.

The land is said to be in the possession of Sydney City Council.

Lot 214 Deposited Plan 1222870 is excluded from the community scheme of Community Plan DP 270785.

317819 of 2016 is the plaint number for the action instituted in the Supreme Court of New South Wales to restructure community scheme DP 270785 if necessary as a consequence of the compulsory acquisition of Lot 214 Deposited Plan 1222870.

(RMS Papers: SF2016/158877; RO SF2015/183010)

ROADS ACT 1993

LAND ACQUISITION (JUST TERMS COMPENSATION) ACT 1991

Notice of Compulsory Acquisition of Land at Bringelly in the Liverpool City Council Area

Roads and Maritime Services by its delegate declares, with the approval of His Excellency the Governor, that the land described in the schedule below is acquired by compulsory process under the provisions of the *Land Acquisition (Just Terms Compensation) Act 1991* for the purposes of the *Roads Act 1993*.

K DURIE

Manager, Compulsory Acquisition & Road Dedication Roads and Maritime Services

Schedule

All that piece or parcel of land situated in the Liverpool City Council area, Parish of Bringelly and County of Cumberland shown as, Lot 32 Deposited Plan 1222355, being part of the land in Certificate of Title 912/803166.

The land is said to be in the possession of Kishore Kumar and Saleshni Kumar (registered proprietors) and Westpac Banking Corporation (mortgagee).

(RMS Papers: SF2016/015190; RO SF2015/138595)

ROADS ACT 1993

ORDER

Section 52

Strathfield, Canada Bay, Burwood and Inner West Council Areas

Declaration as Tollway of the proposed WestConnex- M4 East between Homebush Bay Drive at Homebush West and Wattle Street and Parramatta Road at Haberfield

I, the Minister for Roads, Maritime and Freight, pursuant to section 52 of the *Roads Act 1993*, by this order declare to be tollway the proposed road described in the schedule under.

The Hon DUNCAN GAY, MLC Minister for Roads, Maritime and Freight

Schedule

The road and proposed road described on Roads and Maritime Services plan 6004 093 AC 4003 (in 4 sheets), and shown on the said plan as proposed road to be declared tollway, being the WestConnex-M4 East between Homebush Bay Drive at Homebush West and Wattle Street and Parramatta Road at Haberfield.

(RMS Papers SF2014/152985)

ROADS ACT 1993

ORDER

Parramatta and Cumberland Council Areas

Repeal of Classification as Tollway of part of the M4 Motorway and Declaration as Tollway of the proposed WestConnex-M4 Widening between Pitt Street at Holroyd and Homebush Bay Drive at Homebush West

I, the Minister for Roads, Maritime and Freight, by this order, hereby: -

- repeal the order published in *Government Gazette* No 60 dated 15 May 1992 on page 3368 which declared to be tollwork (now tollway) certain works and proposed works between Silverwater Road, Silverwater and James Ruse Drive, Granville and between Coleman Street, Mays Hill and the existing Western Freeway, Prospect, but only in so far as the order pertains to the aforesaid works between Silverwater Road, Silverwater and James Ruse Drive, Granville; and
- 2. declare to be tollway, pursuant to section 52 of the *Roads Act 1993*, the proposed road described in the schedule under.

The Hon DUNCAN GAY, MLC Minister for Roads, Maritime and Freight

Schedule

The road and proposed road described on Roads and Maritime Services plan 6004 354 AC 4002 (in 4 sheets), and shown on the said plans as proposed road to be declared tollway, being the WestConnex-M4 Widening between Pitt Street at Holroyd and Homebush Bay Drive at Homebush West.

(RMS Papers SF2014/152985)

Mining and Petroleum Notices

Notice is given that the following applications have been received:

EXPLORATION LICENCE APPLICATIONS

(T16-1154)

No 5382, COPETON DIAMOND MINES PTY LTD (ACN 601 157 475), area of 7 units, for Group 1 and Group 6, dated 31 October 2016. (Mining Division).

(T16-1155)

No 5383, COPETON DIAMOND MINES PTY LTD (ACN 601 157 475), area of 34 units, for Group 1 and Group 6, dated 1 November 2016. (Mining Division).

The Hon ANTHONY ROBERTS, MP Minister for Industry, Resources and Energy

Notice is given that the following applications have been granted:

MINING LEASE APPLICATIONS

(T13-1600)

Singleton No 457, now Mining Lease No 1744 (Act 1992), CENTENNIAL MANDALONG PTY LIMITED (ACN 101 508 892), Parish of Mandolong, County of Northumberland; Parish of Olney, County of Northumberland; and Parish of Wyong, County of Northumberland, Map Sheet (9131-1-S), area of 409 hectares, to mine for coal, dated 6 October 2016, for a term until 6 October 2037. As a result of the grant of this title, Exploration Licence No 6317 has partly ceased to have effect.

(T14-1507)

Singleton No 476, now Mining Lease No 1739 (Act 1992), HUNTER VALLEY ENERGY COAL PTY LTD (ACN 062 894 464), Parish of Brougham, County of Durham; and Parish of Wynn, County of Durham, Map Sheet (9033-2-N, 9033-2-S), area of 46.79 hectares, for the purpose of all purposes, dated 25 July 2016, for a term until 25 July 2037.

The Hon ANTHONY ROBERTS, MP Minister for Industry, Resources and Energy

Notice is given that the following applications have been withdrawn:

ASSESSMENT LEASE APPLICATION

(T14-1503)

No 54, OCEANIC COAL AUSTRALIA PTY LIMITED (ACN 003 856 782), Parish of Marwood, County of Durham; and Parish of Sedgefield, County of Durham.

Withdrawal took effect on 26 September 2016.

MINING LEASE APPLICATIONS

(T13-1417)

Singleton No 11, AGL UPSTREAM INVESTMENTS PTY LIMITED (ACN 115 063 744), Parish of Avon, County of Gloucester, (9233-1-N). Withdrawal took effect on 26 October 2016.

(T13-1418)

Singleton No 12, AGL UPSTREAM INVESTMENTS PTY LIMITED (ACN 115 063 744), Parish of Avon, County of Gloucester; and Parish of Gloucester, County of Gloucester, (9233-1-N, 9233-1-S). Withdrawal took effect on 26 October 2016.

PETROLEUM APPLICATIONS

(T13-1417)

No 11 lodged by AGL UPSTREAM INVESTMENTS PTY LIMITED (ACN 115 063 744) over 449.55 hectares in the (Singleton Mining Division).

(T13-1418)

No 12 lodged by AGL UPSTREAM INVESTMENTS PTY LIMITED (ACN 115 063 744) over 4581.43 hectares in the (Singleton Mining Division).

The Hon ANTHONY ROBERTS, MP Minister for Industry, Resources and Energy

Notice is given that the following applications for renewal have been received:

(T13-1109)

Exploration Licence No 8195, SANDFIRE RESOURCES NL (ACN 105 154 185), area of 26 units. Application for renewal received 28 October 2016.

(T13-1108)

Exploration Licence No 8196, SANDFIRE RESOURCES NL (ACN 105 154 185), area of 52 units. Application for renewal received 28 October 2016.

(T14-1104)

Exploration Licence No 8320, ILUKA RESOURCES LIMITED (ACN 008 675 018), area of 15 units. Application for renewal received 1 November 2016.

The Hon ANTHONY ROBERTS, MP Minister for Industry, Resources and Energy

RENEWAL OF CERTAIN AUTHORITIES

Notice is given that the following authorities have been renewed:

(15/2569)

Authorisation No 206, TAHMOOR COAL PTY LTD (ACN 076 663 968), County of Camden, Map Sheet (9029), area of 3808 hectares, for a further term until 21 January 2017. Renewal effective on and from 27 October 2016.

(14/2136)

Exploration Licence No 2033, CLIMAX AUSTRALIA PTY LIMITED (ACN 002 164 598), County of Bathurst, Map Sheet (8630, 8730), area of 32 units, for a further term until 6 July 2021. Renewal effective on and from 21 October 2016.

(M2006/6587)

Exploration Licence No 2743, PERILYA BROKEN HILL LIMITED (ACN 099 761 289), Counties of Menindee and

Yancowinna, Map Sheet (7133), area of 15 units, for a further term until 6 November 2016. Renewal effective on and from 26 October 2016.

(12/5039)

Exploration Licence No 2934, PEELWOOD PTY LTD (ACN 158 043 059), County of Georgiana, Map Sheet (8729), area of 6 units, for a further term until 22 October 2017. Renewal effective on and from 21 October 2016.

(15/0850)

Exploration Licence No 5277, SAXONVALE COAL PTY. LIMITED (ACN 003 526 467), Counties of Hunter and Northumberland, Map Sheet (9132), area of 2054 hectares, for a further term until 7 April 2021. Renewal effective on and from 1 November 2016.

(07/4677)

Exploration Licence No 5878, TRIAUSMIN PTY LTD (ACN 062 002 475), County of Flinders, Map Sheet (8233), area of 8 units, for a further term until 23 July 2018. Renewal effective on and from 21 October 2016.

(14/0423)

Exploration Licence No 5983, ISOKIND PTY LIMITED (ACN 081 732 498), County of Robinson, Map Sheet (8035), area of 11 units, for a further term until 30 August 2021. Renewal effective on and from 21 October 2016.

(16/1410)

Exploration Licence No 6111, LFB RESOURCES NL (ACN 073 478 574), County of Bathurst, Map Sheet (8730, 8731), area of 13 units, for a further term until 12 August 2022. Renewal effective on and from 27 October 2016.

(12/0699)

Exploration Licence No 6167, PERILYA BROKEN HILL LIMITED (ACN 099 761 289), County of Yancowinna, Map Sheet (7133), area of 1 units, for a further term until 4 December 2019. Renewal effective on and from 21 October 2016.

(16/0951)

Exploration Licence No 6273, WHITE ROCK (MTC) PTY LTD (ACN 132 461 575), Counties of Buller, Clive and Drake, Map Sheet (9340), area of 61 units, for a further term until 14 June 2018. Renewal effective on and from 21 October 2016.

(12/3577)

Exploration Licence No 6274, STRATEGIC METALS AUSTRALIA PTY LTD (ACN 167 122 714), County of King, Map Sheet (8628, 8629), area of 3 units, for a further term until 14 July 2018. Renewal effective on and from 21 October 2016.

(16/1339)

Exploration Licence No 6281, MINERALS AUSTRALIA PTY LTD (ACN 124 475 538), County of Hume, Map Sheet (8226), area of 16 units, for a further term until 10 August 2018. Renewal effective on and from 27 October 2016.

(16/1402)

Exploration Licence No 6286, AWATI RESOURCES PTY LTD (ACN 106 020 419), Counties of Evelyn and

Tongowoko, Map Sheet (7238, 7239), area of 49 units, for a further term until 22 August 2017. Renewal effective on and from 21 October 2016.

(12/5735)

Exploration Licence No 6354, BOWDENS SILVER PTY LIMITED (ACN 009 250 051), County of Phillip, Map Sheet (8832), area of 10 units, for a further term until 6 December 2020. Renewal effective on and from 27 October 2016.

(16/1039)

Exploration Licence No 6576, IRONBARK ZINC LIMITED (ACN 118 751 027), County of Bligh, Map Sheet (8733), area of 4 units, for a further term until 20 June 2018. Renewal effective on and from 27 October 2016.

(16/1300)

Exploration Licence No 6607, NIMROD RESOURCES LIMITED (ACN 130 842 063), Counties of Gunderbooka and Irrara, Map Sheet (8038), area of 82 units, for a further term until 2 August 2018. Renewal effective on and from 27 October 2016.

(16/0871)

Exploration Licence No 6785, TRITTON RESOURCES PTY LTD (ACN 100 095 494), Counties of Canbelego and Flinders, Map Sheet (8234, 8235), area of 60 units, for a further term until 22 May 2021. Renewal effective on and from 27 October 2016.

(07/0284)

Exploration Licence No 7081, FORGE MINERALS PTY LTD (ACN 121 258 713), County of Murchison, Map Sheet (8937, 8938), area of 8 units, for a further term until 14 February 2018. Renewal effective on and from 21 October 2016.

(15/2627)

Exploration Licence No 7437, AWATI RESOURCES PTY LTD (ACN 106 020 419), County of Evelyn, Map Sheet (7238), area of 11 units, for a further term until 23 December 2017. Renewal effective on and from 21 October 2016.

(15/1020)

Exploration Licence No 7542, ULAN COAL MINES LTD (ACN 000 189 248), County of Bligh, Map Sheet (8833), area of 749 hectares, for a further term until 6 May 2020. Renewal effective on and from 1 November 2016.

(16/0753)

Exploration Licence No 7544, MINERALS AUSTRALIA PTY LTD (ACN 124 475 538), Counties of Goulburn and Hume, Map Sheet (8226), area of 10 units, for a further term until 10 May 2018. Renewal effective on and from 27 October 2016.

(14/1504)

Exploration Licence No 7548, NEO RESOURCES LIMITED (ACN 007 708 429), County of Roxburgh, Map Sheet (8831), area of 9 units, for a further term until 21 May 2018. Renewal effective on and from 21 October 2016.

(T11-0030)

Exploration Licence No 7806, CROWL CREEK EXPLORATION LIMITED (ACN 139 933 109), County of Kennedy, Map Sheet (8232), area of 2 units, for a further term until 13 July 2018. Renewal effective on and from 27 October 2016.

(T10-0155)

Exploration Licence No 7820, CROWL CREEK EXPLORATION LIMITED (ACN 139 933 109), County of Cunningham, Map Sheet (8232), area of 24 units, for a further term until 8 August 2018. Renewal effective on and from 21 October 2016.

(T11-0166)

Exploration Licence No 7942, NEWNES KAOLIN PTY LTD (ACN 065 564 794), County of Roxburgh, Map Sheet (8931), area of 2 units, for a further term until 23 May 2018. Renewal effective on and from 21 October 2016.

(16/1436)

Exploration Licence No 7975, BC EXPLORATION PTY LTD (ACN 144 885 165), Counties of Georgiana and Westmoreland, Map Sheet (8830), area of 12 units, for a further term until 11 October 2022. Renewal effective on and from 27 October 2016.

(T12-1216)

Exploration Licence No 8061, OCHRE RESOURCES PTY LTD (ACN 112 833 351), Counties of Clarendon and Wynyard, Map Sheet (8527), area of 49 units, for a further term until 13 March 2018. Renewal effective on and from 27 October 2016.

(T12-1262)

Exploration Licence No 8104, ANGEL JADE PTY LTD (ACN 146 720 578), Map Sheet (), area of 44 units, for a further term until 14 June 2018. Renewal effective on and from 1 November 2016.

(T12-1298)

Exploration Licence No 8107, IRONBARK ZINC LIMITED (ACN 118 751 027), Map Sheet (), area of 9 units, for a further term until 24 June 2018. Renewal effective on and from 21 October 2016.

(T12-1222)

Exploration Licence No 8113, PEEL (CSP) PTY LTD (ACN 600550141), Counties of Blaxland and Mouramba, Map Sheet (8133), area of 36 units, for a further term until 26 June 2019. Renewal effective on and from 21 October 2016.

(T13-1026)

Exploration Licence No 8120, LFB RESOURCES NL (ACN 073 478 574), County of Bathurst, Map Sheet (8731), area of 12 units, for a further term until 28 June 2021. Renewal effective on and from 21 October 2016.

(T12-1238)

Exploration Licence No 8125, PEEL (CSP) PTY LTD (ACN 005 501 41), Counties of Mouramba and Robinson, Map Sheet (8034, 8134), area of 30 units, for a further term until 26 June 2019. Renewal effective on and from 21 October 2016.

(T12-1033)

Exploration Licence No 8265, GOLD AND COPPER RESOURCES PTY LIMITED (ACN 124 534 863), County of Bathurst, Map Sheet (8630, 8730), area of 21 units, for a further term until 30 April 2022. Renewal effective on and from 21 October 2016.

The Hon ANTHONY ROBERTS, MP Minister for Industry, Resources and Energy

REQUEST FOR TRANSFER

(V16-7142)

Exploration Licence No 5977, Conrad Silver Mines Pty Ltd (ACN 106 967 506), to Conrad Resources Pty Ltd (ACN 614 125 521) County of Hardinge, Map Sheet (9239) area of 16 units.

Application for Transfer was received on 26 October 2016.

(V16-7142)

Exploration (Prospecting) Licence No 1050, Conrad Silver Mines Pty Ltd (ACN 106 967 506), to Conrad Resources Pty Ltd (ACN 614 125 521) County of Hardinge, Map Sheet (9138) area of 4 units.

Application for Transfer was received on 26 October 2016.

(V16-7138)

Mining Lease No 5992, Conrad Silver Mines Pty Ltd (ACN 106 967 506), to Conrad Resources Pty Ltd (ACN 614 125 521) County of Hardinge, Map Sheet (9138-3-S) area of 12.1406 hectares.

Application for Transfer was received on 26 October 2016.

(V16-7138)

Mining Lease No 6040, Conrad Silver Mines Pty Ltd (ACN 106 967 506), to Conrad Resources Pty Ltd (ACN 614 125 521) County of Hardinge, Map Sheet (9138-3-S) area of 15.63 hectares.

Application for Transfer was received on 26 October 2016.

(V16-7138)

Mining Lease No 6041, Conrad Silver Mines Pty Ltd (ACN 106 967 506), to Conrad Resources Pty Ltd (ACN 614 125 521) County of Hardinge, Map Sheet (9138-3-S) area of 11.55 hectares.

Application for Transfer was received on 26 October 2016.

The Hon ANTHONY ROBERTS, MP Minister for Industry, Resources and Energy

Energy Notices

ELECTRICITY RETAINED INTEREST CORPORATIONS ACT 2015

Order under Section 5 (2)

I, Gladys Berejiklian, Treasurer of the State of New South Wales, pursuant to section 5 (2) of the *Electricity Retained Interest Corporations Act 2015*, order that the corporation constituted by section 5 (1) for the part of the retained interest that is referrable to Ausgrid's distribution system is to have the corporate name "Electricity Retained Interest Corporation – Ausgrid".

This order takes effect on the commencement of the *Electricity Retained Interest Corporations Act 2015*.

Dated this 2nd day of August 2016.

The Hon GLADYS BEREJEKLIAN, MP Treasurer of the State of New South Wales

Primary Industries Notices

BIOSECURITY ACT 2015

Proposed Regulation and Regulatory Impact Statement

The NSW Government is proposing to make a new Regulation, the *Biosecurity Regulation 2017*. The proposed Regulation will be made under the *Biosecurity Act 2015* and will enable the commencement of the Act in 2017.

The primary object of the Act will provide a framework for the prevention, elimination and minimisation of biosecurity risks posed by pests, diseases and contaminants to the economy, environment and communities of NSW. The proposed Regulation seeks to ensure the objectives of the Act are achieved by specifying the requirements for the management of certain biosecurity risks and to enable the administration of the Act.

The proposed Regulation and Regulatory Impact Statement will be available for public comment from **Monday 14 November 2016** to **Sunday 29 January 2017** at www.dpi.nsw.gov.au/biosecurity/biosecurity-act-2015 or call 1800 808 095 for further information.

Written submissions on the proposed Regulation will be accepted by post or email.

Post

Biosecurity Regulation Submissions Locked Bag 21 Orange NSW 2800

Email

 $\underline{submissions.biosecuritylegislation@dpi.nsw.gov.au}$

Submissions close at 5pm on Sunday 29 January 2017

LOCAL LAND SERVICES REGULATION 2014

Local Land Services (Delayed Election Date) Order 2016

I, Niall Blair, Minister for Primary Industries, in pursuance of clause 11 of Schedule 1 to the *Local Land Services Regulation 2014*, being of the opinion that it would be inconvenient to hold a general election of the elected members of any local board in time for the members to take office when required by clause 10 (b) of Schedule 1 to the *Local Land Services Regulation 2014*, make the following Order.

Dated this 27th day of October 2016

NIALL BLAIR, MLC Minister for Primary Industries

LOCAL LAND SERVICES (DELAYED ELECTION DATE) ORDER 2016

under the

Local Land Services Regulation 2014

1 Name of Order

This Order is the Local Land Services (Delayed Election Date) Order 2016.

2 Commencement

This Order commences on the date it is published in the *NSW Government Gazette*.

3 Interpretation

(1) In this Instrument:

the Regulation means the *Local Land Services Regulation 2014.*

(2) Unless otherwise defined in this Instrument, words and expressions that are defined in the Act or the Regulation have the same meaning in this Instrument.

4 Appointment of a later election day

Pursuant to clause 11 (2) of Schedule 1 to the Regulation, the day by which the next general election for elected members of all local boards must be held is 31 May 2017.

Crown Lands Notices

1300 886 235 www.crownland.nsw.gov.au

ARMIDALE OFFICE

APPOINTMENT OF TRUST BOARD MEMBERS

Pursuant to section 93 of the *Crown Lands Act 1989*, the persons whose names are specified in Column 1 of the Schedule hereunder are appointed, for the terms of office specified in that Column, as members of the trust board for the reserve trust specified opposite thereto in Column 2, which has been established and appointed as trustee of the reserve referred to opposite thereto in Column 3 of the Schedule.

The Hon NIALL BLAIR, MLC Minister for Lands and Water

Schedule

Column 1	Column 2	Column 3
Daniel James JOHNSON (new member) Colin William MARLOW (new member) Belynda Jane MONCKTON (new member) Jenni Lyreece JOHNSON (new member)	Gilgai Public Hall And Recreation Reserves Trust	Reserve No 89717 Public Purpose: Public Recreation Public Hall Notified: 30 January 1976 Reserve No 77683 Public Purpose: Public Recreation Notified: 10 June 1955
For a term commencing the date of this notice and expiring 31 December 2019.		Reserve No 37860 Public Purpose: Public Recreation Notified: 25 June 1904
		Dedication No 510039 Public Purpose: War Memorial Notified: 15 September 1922 File Reference: AE80R84-004

DUBBO OFFICE

NOTICE OF PURPOSE OTHER THAN THE DECLARED PURPOSE PURSUANT TO SECTION 34A (2) (b) OF THE CROWN LANDS ACT 1989

Pursuant to section 34A (2) (b) of the *Crown Lands Act 1989*, the Crown reserve(s) specified in Column 2 of the Schedule is to be used or occupied under a relevant interest granted for the purpose(s) specified in Column 1 of the Schedule where such use or occupation is other than the declared purpose of the reserve.

The Hon NIALL BLAIR, MLC Minister for Lands and Water

Schedule

Column 1 Grazing Column 2

Reserve No 752898 Public Purpose: Future Public Requirements Notified: 29 June 2007 File Reference: 15/04021

GOULBURN OFFICE

NOTICE OF PURPOSE OTHER THAN THE DECLARED PURPOSE PURSUANT TO SECTION 34A (2) (b) OF THE CROWN LANDS ACT 1989

Pursuant to section 34A (2) (b) of the *Crown Lands Act 1989*, the Crown reserve(s) specified in Column 2 of the Schedule is to be used or occupied under a relevant interest granted for the purpose(s) specified in Column 1 of the Schedule where such use or occupation is other than the declared purpose of the reserve

Schedule

The Hon NIALL BLAIR, MLC Minister for Lands and Water

Column 1 Grazing Column 2

Reserve No 66 Public Purpose: Camping Notified: 21 May 1879 File Reference: 16/01167

GRAFTON OFFICE

ROADS ACT 1993

ORDER

Correction of Defective Instrument

As per the notification of "Notification of Closing of a Road" which appeared in *Government Gazette* dated 23 September 2016, folio 2659, part of the description is hereby amended. Under heading of "Description" the words "Land District – Armidale Regional" and "LGA – Armidale Dumaresq"; are deleted and replaced with "Land District – Armidale" and "LGA – Armidale Regional". Ref: 15/09881

NOTIFICATION OF CLOSING OF A ROAD

In pursuance of the provisions of the *Roads Act 1993*, the road hereunder described is closed and the lands comprised therein cease to be public road and the rights of passage and access that previously existed in relation to the road is extinguished. Upon closing, title to the land, comprising the former public road, vests in the body specified in the Schedule hereunder.

The Hon NIALL BLAIR, MLC Minister for Lands and Water

Description

Parish – Tuckurimba; County – Rous Land District – Lismore; LGA – Lismore

Road Closed: Lot 1 DP 1224062 File No: 15/06034

Schedule

On closing, the land within Lot 1 DP 1224062 remains vested in the State of New South Wales as Crown land.

NOTIFICATION OF CLOSING OF A ROAD

In pursuance of the provisions of the *Roads Act 1993*, the road hereunder described is closed and the lands comprised therein cease to be public road and the rights of passage and access that previously existed in relation to the road is extinguished. Upon closing, title to the land, comprising the former public road, vests in the body specified in the Schedule hereunder.

The Hon NIALL BLAIR, MLC Minister for Lands and Water

Description

Parish – Coventry; County – Clarke Land District – Glen Innes; LGA – Armidale Regional

Road Closed: Lot 2 DP 1209628 File No: 14/11045

Schedule

On closing, the land within Lot 2 DP 1209628 remains vested in the State of New South Wales as Crown land.

NOTIFICATION OF CLOSING OF A ROAD

In pursuance of the provisions of the *Roads Act 1993*, the road hereunder described is closed and the lands comprised therein cease to be public road and the rights of passage and access that previously existed in relation to the road is extinguished. Upon closing, title to the land, comprising the former public road, vests in the body specified in the Schedule hereunder.

The Hon NIALL BLAIR, MLC Minister for Lands and Water

Description

Parish - Bluff Land; County - Clive Land District - Tenterfield; LGA - Tenterfield

Road Closed: Lot 2 DP 1223641 File No: 16/04713

Schedule

On closing, the land within Lot 2 DP 1223641 becomes vested in the State of New South Wales as Crown Land.

Council's reference: OCR20162356

GRIFFITH OFFICE

NOTICE OF PURPOSE OTHER THAN THE DECLARED PURPOSE PURSUANT TO SECTION 34A (2) (b) OF THE CROWN LANDS ACT 1989

Pursuant to section 34A (2) (b) of the *Crown Lands Act 1989*, the Crown reserve(s) specified in Column 2 of the Schedule

is to be used or occupied under a relevant interest granted for the purpose(s) specified in Column 1 of the Schedule where such use or occupation is other than the declared purpose of the reserve.

The Hon NIALL BLAIR, MLC Minister for Lands and Water

Schedule

Column 1 Grazing

Column 2

Reserve No 91005 Public Purpose: Future Public Requirements Notified: 23 December 1977 File Reference: 16/02682 Reserve No 95177 Public Purpose: Future Public Requirements

Notified: 12 June 1981

File Reference 16/02682

HAY OFFICE

NOTICE OF PURPOSE OTHER THAN THE DECLARED PURPOSE PURSUANT TO SECTION 34A (2) (b) OF THE CROWN LANDS ACT 1989

Pursuant to section 34A (2) (b) of the *Crown Lands Act 1989*, the Crown reserve(s) specified in Column 2 of the Schedule is to be used or occupied under a relevant interest granted for the purpose(s) specified in Column 1 of the Schedule where such use or occupation is other than the declared purpose of the reserve.

The Hon NIALL BLAIR, MLC Minister for Lands and Water

Schedule

Column 2

Column 1

Drainage

Reserve No 751159 Public Purpose: Future Public Requirements Notified: 29 June 2007 File Reference: 15/05485

MAITLAND OFFICE

ROADS ACT 1993

ORDER

Transfer of a Crown Road to a Council

In pursuance of the provisions of section 151, *Roads Act* 1993, the Crown roads specified in Schedule 1 are transferred to the Roads Authority specified in Schedule 2, hereunder, as from the date of publication of this notice and as from that date, the roads specified in Schedule 1 cease to be Crown road.

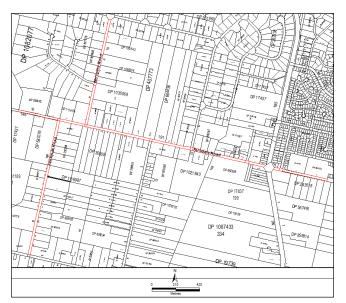
The Hon NIALL BLAIR, MLC Minister for Lands and Water

Schedule 1

Parish – Stowell & Sutton County – Gloucester Land District – Maitland & Newcastle Local Government Area – Port Stephens

Crown public roads at Medowie being the whole of Fairlands Road and Waropara Road and part Ferodale Road from the western boundary of Lot 92 DP 566432 extending east approx. 2.78km and terminating at the eastern boundary of Lot 1 DP 554053 as highlighted in red outline in the diagram below.

Schedule 2



Roads Authority: Port Stephens Council Council's Reference: PSC2016-00884 Lands File Reference: 16/08780

MOREE OFFICE

NOTICE OF PURPOSE OTHER THAN THE DECLARED PURPOSE PURSUANT TO SECTION 34A (2) (b) OF THE CROWN LANDS ACT 1989

Pursuant to section 34A (2) (b) of the *Crown Lands Act 1989*, the Crown reserve(s) specified in Column 2 of the Schedule is to be used or occupied under a relevant interest granted for the purpose(s) specified in Column 1 of the Schedule where such use or occupation is other than the declared purpose of the reserve.

The Hon NIALL BLAIR, MLC Minister for Lands and Water

Schedule

Column 1

Bore; pipeline; power/ transmission line; pump site; access; access; yard

Column 2

Reserve No 40384 Public Purpose: Travelling Stock, Camping Notified: 11 April 1906 File Reference: 16/07374

NEWCASTLE OFFICE

NOTIFICATION OF CLOSING OF A ROAD

In pursuance of the provisions of the *Roads Act 1993*, the road hereunder described is closed and the lands comprised therein cease to be public road and the rights of passage and access that previously existed in relation to the road is extinguished. Upon closing, title to the land, comprising the former public road, vests in the body specified in the Schedule hereunder.

The Hon NIALL BLAIR, MLC Minister for Lands and Water

Description

Parish – Forbes; County – Ashburnham Land District – Forbes; LGA – Forbes

Road Closed: Lot 1 DP 1220782 File No: 08/0186

Schedule

On closing, the land within Lot 1 DP 1220782 remains vested in the State of New South Wales as Crown land.

NOTIFICATION OF CLOSING OF A ROAD

In pursuance of the provisions of the *Roads Act 1993*, the road hereunder described is closed and the lands comprised therein cease to be public road and the rights of passage and access that previously existed in relation to the road is extinguished. Upon closing, title to the land, comprising the former public road, vests in the body specified in the Schedule hereunder.

The Hon NIALL BLAIR, MLC Minister for Lands and Water

Description

Parish – Tomaree; County – Gloucester Land District – Newcastle; LGA – Port Stephens

Road Closed: Lot 1 DP 1225542 File No: 16/07472:JT

Schedule

On closing, the land within Lot 1 DP 1225542 remains vested in the State of New South Wales as Crown land.

NOTIFICATION OF CLOSING OF A ROAD

In pursuance of the provisions of the *Roads Act 1993*, the road hereunder described is closed and the lands comprised therein cease to be public road and the rights of passage and access that previously existed in relation to the road is extinguished. Upon closing, title to the land, comprising the former public road, vests in the body specified in the Schedule hereunder.

The Hon NIALL BLAIR, MLC Minister for Lands and Water

Description

Parish – Dungary; County – Narromine Land District – Dubbo; LGA – Western Plains Regional

Road Closed: Lot 1 DP 1223888 File No: 16/05001

Schedule

On closing, the land within Lot 1 DP 1223888 remains vested in the State of New South Wales as Crown land.

NOTIFICATION OF CLOSING OF A ROAD

In pursuance of the provisions of the *Roads Act 1993*, the road hereunder described is closed and the lands comprised therein cease to be public road and the rights of passage and access that previously existed in relation to the road is extinguished. Upon closing, title to the land, comprising the former public road, vests in the body specified in the Schedule hereunder.

The Hon NIALL BLAIR MLC Minister for Lands and Water

Description

Parish – Murrah; County – Dampier Land District – Bega; LGA – Bega Valley

Road Closed: Lot 4 DP 1224637 File No: 15/04769

Schedule

On closing, the land within Lot 4 DP 1224637 remains vested in Bega Valley Shire Council as operational land for the purposes of the *Local Government Act 1993*.

In accordance with section 44 of the *Roads Act 1993*, the Crown consents to the land in Lot 4 DP 1224637 remaining vested in Bega Valley Shire Council as operational land, to be given by the Council as compensation for other land acquired by the Council for the purpose of the Roads Act.

Council Reference: MR272

NOTIFICATION OF CLOSING OF A ROAD

In pursuance of the provisions of the *Roads Act 1993*, the road hereunder described is closed and the lands comprised therein cease to be public road and the rights of passage and access that previously existed in relation to the road is extinguished. Upon closing, title to the land, comprising the former public road, vests in the body specified in the Schedule hereunder.

The Hon NIALL BLAIR MLC Minister for Lands and Water

Description

Parish – Coolangubra; County – Auckland Land District – Bega; LGA – Bega Valley

Road Closed: Lot 1 DP 1219906 File No: 14/03921

Schedule

On closing, the land within Lot 1 DP 1219906 remains vested in the State of New South Wales as Crown land.

NOTIFICATION OF CLOSING OF A ROAD

In pursuance of the provisions of the *Roads Act 1993*, the road hereunder described is closed and the lands comprised therein cease to be public road and the rights of passage and access that previously existed in relation to the road is extinguished. Upon closing, title to the land, comprising the former public road, vests in the body specified in the Schedule hereunder.

The Hon NIALL BLAIR MLC Minister for Lands and Water

Description

Parish – Trangie; County – Narromine Land District – Dubbo; LGA – Narromine

Road Closed: Lots 1–2 DP 1221739 File No: 09/10158

Schedule

On closing, the land within Lots 1–2 DP 1221739 remains vested in the State of New South Wales as Crown land.

NOTIFICATION OF CLOSING OF A ROAD

In pursuance of the provisions of the *Roads Act 1993*, the road hereunder described is closed and the lands comprised therein cease to be public road and the rights of passage and access that previously existed in relation to the road is extinguished. Upon closing, title to the land, comprising the former public road, vests in the body specified in the Schedule hereunder.

The Hon NIALL BLAIR, MLC Minister for Lands and Water

Description

Parish – Westby; County – Mitchell Land District – Wagga Wagga; LGA – Wagga Wagga

Road Closed: Lot 1 DP 1224186 File No: 16/02740

Schedule

On closing, the land within Lot 1 DP 1224186 remains vested in the State of New South Wales as Crown land.

ORANGE OFFICE

NOTICE OF PURPOSE OTHER THAN THE DECLARED PURPOSE PURSUANT TO SECTION 34A (2) (b) OF THE CROWN LANDS ACT 1989

Pursuant to section 34A (2) (b) of the *Crown Lands Act 1989*, the Crown reserve(s) specified in Column 2 of the Schedule is to be used or occupied under a relevant interest granted for the purpose(s) specified in Column 1 of the Schedule where such use or occupation is other than the declared purpose of the reserve.

The Hon NIALL BLAIR, MLC Minister for Lands and Water

Schedule

Column 2

Column 1

Training purposes

Reserve No 81412 Public Purpose: Public Recreation Notified: 20 February 1959 File Reference: 16/08867 Reserve No 1014548 Publjic Purpose: Access and Public Requirements, Rural Services, Tourism Purposes and Environmental and Heritage Conservation Notified: 30 May 2008 File Reference: 16/08867

SYDNEY METROPOLITAN OFFICE

ALTERATION OF CORPORATE NAME OF RESERVE TRUST

Pursuant to section 92 (3) of the *Crown Lands Act 1989*, the corporate name of the reserve trust specified in Schedule 1 hereunder, which is trustee of the reserve referred to in Schedule 2, is altered to the corporate name specified in Schedule 3.

The Hon NIALL BLAIR, MLC Minister for Lands and Water

Schedule 1

Bargo Public Recreation (R65999) Reserve Trust

Schedule 2

Reserve No 65999 Public Purpose: Public Recreation Notified: 22 May 1936 File Reference: MN79R98

Schedule 3

Bargo Sportsground Reserve Trust

ESTABLISHMENT OF RESERVE TRUST

Pursuant to section 92 (1) of the *Crown Lands Act 1989*, the reserve trust specified in Column 1 of the Schedule hereunder is established under the name stated in that Column and is appointed as trustee of the reserve specified opposite thereto in Column 2 of the Schedule.

The Hon NIALL BLAIR, MLC Minister for Lands and Water

Schedule

Column 1Column 2Kelso Waste Management
Reserve TrustReserve No 74740
Public Purpose: Ru

Public Purpose: Rubbish Depot Notified: 15 February 1952 File Reference: 08/3188

TAMWORTH OFFICE

REVOCATION OF RESERVATION OF CROWN LAND

Pursuant to section 90 of the *Crown Lands Act 1989*, the reservation of Crown land specified in Column 1 of the Schedule hereunder is revoked to the extent specified opposite thereto in Column 2 of the Schedule.

The Hon NIALL BLAIR, MLC Minister for Lands and Water

Schedule

Column 2

Column 1

Land District: Tamworth Local Government Area: Tamworth Regional Council Locality: Manilla Reserve No 73906 Public Purpose: Future Public Requirements Notified: 8 December 1950 File Reference: 16/04113 The part being Lot 248 DP No 752178 Parish Dinawirindi County Darling of an area of 2.86ha

TAREE OFFICE

NOTICE OF PURPOSE OTHER THAN THE DECLARED PURPOSE PURSUANT TO SECTION 34A (2) (b) OF THE CROWN LANDS ACT 1989

Pursuant to section 34A (2) (b) of the *Crown Lands Act 1989*, the Crown reserve(s) specified in Column 2 of the Schedule is to be used or occupied under a relevant interest granted for the purpose(s) specified in Column 1 of the Schedule where such use or occupation is other than the declared purpose of the reserve.

The Hon NIALL BLAIR, MLC Minister for Lands and Water

Schedule

Column 2

Column 1

Environmental protection

Reserve No 753168 Public Purpose: Future Public Requirements Notified: 29 June 2007 File Reference: 16/07667 Reserve No 1011970 Public Purpose: Access and Public Requirements, Tourism Purposes and Environmental and Heritage Conservation Notified: 28 July 2006 File Reference: 16/07667

WESTERN REGION OFFICE

ALTERATION OF PURPOSE/CONDITIONS OF A WESTERN LANDS LEASE

It is hereby notified that in pursuance of the provisions of section 18J *Western Lands Act 1901*, the purpose and conditions of the undermentioned Western Lands Lease have been altered as shown.

The Hon NIALL BLAIR, MLC Minister for Lands and Water

Administrative District – Cobar Shire – Cobar, County – Booroondarra and Robinson

The purpose of Western Land Leases 2833 and 6243, being the land contained within Folio Identifiers 5937/768824, 3642/768825 & 861/761983 have been altered from "Grazing" to "Grazing & Cultivation (Dryland)" effective from 28 October 2016.

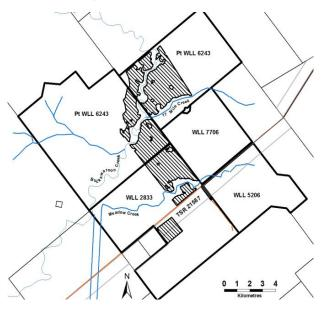
As a consequence of the alteration of purpose/conditions rent will be assessed annually in line with the *Western Lands Act 1901* and Regulations.

The conditions have been altered by the inclusion of the special conditions following.

Special Conditions attached to Western Land Leases No: 2833 & 6243

- 1. The land leased must be used only for the purpose of Grazing & Cultivation (Dryland).
- 2. The lessee must ensure that sandhills and other soils with a surface texture of loamy sand or coarser are left uncultivated unless specifically approved by the Commissioner.
- 3. The lessee must ensure land within 60 metres of any texture contrast or duplex soil area remains uncultivated except in accordance with a plan approved by the Commissioner. Texture contrast (or duplex) soils are soil types which have a sandy to loamy topsoil abruptly overlying a clay subsoil and are prone to scalding (producing clay pans and hummocks).
- 4. The lessee must ensure areas with a slope greater than 2% remain uncultivated until any soil conservation measures documented in a plan approved by the Commissioner have been implemented at the lessee's expense.
- 5. The lessee must ensure incised drainage lines, other than man-made structures, which carry water after storms are left uncultivated in the channels and for a distance of at least 20 metres on either side of the banks of the channels except when the Commissioner specifies otherwise.
- 6. There shall be no cultivation within 50 metres of any established road used by the public.
- 7. The lessee must ensure stubble is retained on the soil surface and must not be burnt, except with the approval of the Commissioner or his delegate.
- 8. The lessee must undertake any appropriate measures, at his/her own expense, ordered by the Commissioner to rehabilitate any degraded cultivated areas.

- 9. The lessee must establish windbreaks at his/her own expense as may be ordered by the Commissioner to provide adequate protection of the soil.
- 10. The lessee must ensure that cultivation and cropping do not alter the natural flood regime or obstruct the reasonable passage of floodwaters. Crops are not to be protected by levees.
- 11. The cultivation area partially covers Travelling Stock Reserve 21587 and if not addressed already, suitable arrangements must be made with the relevant Local Land Services Office immediately to allow for access when required. If suitable arrangements cannot be made with the relevant Local Land Services Office, the matter will be determined by the Commissioner.
- 12. The lessee shall ensure no cultivation or ancillary works associated with cultivation are undertaken within 100 metres of Meadow Creek except with the specific approval of the Commissioner.
- 13. The lessee shall ensure no cultivation or ancillary works associated with cultivation are undertaken within 100 metres of 17 Mile Creek except with the specific approval of the Commissioner.
- 14. The lessee is authorised to dryland cultivate an area of 1,916 hectares on Western Lands Lease 6243 and are area of 955 hectares on Western Lands Leas 2833 as indicated by the hatched areas on the diagram hereunder. A total of 2,871 hectares can be cultivated.



Water Notices

HUNTER WATER ACT 1991

LAND ACQUISITION (JUST TERMS COMPENSATION) ACT 1991

Notice of Compulsory Acquisition of Interest in Land (Easements) at Wangi Wangi and Myuna Bay

Hunter Water Corporation declares, with the approval of His Excellency the Governor and the Executive Council that the interests in Land described in the Schedule below is acquired by compulsory process in accordance with the provisions of the *Land Acquisition (Just Terms Compensation) Act 1991*, for water supply purposes under the *Hunter Water Act 1991*.

Dated at Sydney, the 28th day of October 2016.

JIM BENTLEY Managing Director Hunter Water Corporation

Schedule

Parish – Awaba; County – Northumberland Land District – Wangi Wangi; LGA – Lake Macquarie

Interest in Land

Easement rights being Easement for Water Supply pursuant to section 88A of the *Conveyancing Act 1919* affecting that part of Lot 2 DP 810981 identified as (A) Easement for Water Supply 4 wide, 8 wide & variable in DP 1115188.

Parish – Awaba; County – Northumberland Land District – Myuna Bay; LGA – Lake Macquarie

Interest in Land

Easement rights being Easement for Water Supply pursuant to section 88A of the *Conveyancing Act 1919* affecting that part of Lot 386 DP 727264 identified as (A) Easement for Water main 8 wide and variable in DP 1115193.

Hunter Water Reference HW2008-1071

HUNTER WATER ACT 1991

LAND ACQUISITION (JUST TERMS COMPENSATION) ACT 1991

Notice of Compulsory Acquisition of Interests in Land (Freehold and Easement) at Karuah

Hunter Water Corporation declares, with the approval of His Excellency the Governor and the Executive Council that the interests in Land described in the Schedule below is acquired by compulsory process in accordance with the provisions of the *Land Acquisition (Just Terms Compensation) Act 1991*, for sewerage purposes under the *Hunter Water Act 1991*.

Dated at Sydney, the 28th day of October 2016.

JIM BENTLEY Managing Director Hunter Water Corporation

Schedule

Parish – Tarean; County – Gloucester Land District – Karuah; LGA – Port Stephens

Land

Lot 2 DP 1057485

Interest in Land

Easement rights being Easement for Drainage of Sewage pursuant to section 88A of the *Conveyancing Act 1919* affecting that part of Lot 7013 DP 1108628 identified as (G) Easement for Sewermain 4 wide in DP 1057485.

Hunter Water Reference HW2008-1785/5

WATER ACT 1912

An application for a licence under section 10 of the *Water Act 1912*, as amended, has been received as follows:

PATRICK WILLIAM ROBERTS AND GAI LOUISE ROBERTS, for a pump on Pappinbarra River on Lot 2; DP 617447, Parish of Pappinbarra, County of Macquarie, for irrigation and farming purposes (6 megalitres). Entitlement by way of permanent transfer (Ref: 2016-0561).

Any inquiries should be directed to (02) 6641 500. Written objections, from any local occupier or statutory authority, specifying grounds and how their interests are affected, must be lodged with WaterNSW, Locked Bag 10, Grafton NSW 2460 within 28 days of this publication.

MARK BONNER Water Regulation Officer Water NSW

Other Government Notices

ANTI-DISCRIMINATION ACT 1977

Exemption Order

Under the provisions of section 126 of the *Anti-Discrimination Act 1977* (NSW), an exemption is given from sections 17 and 51 of the *Anti Discrimination Act 1977* (NSW), to Charles Sturt University, to restrict entry to its *Djirruwang* Program including the Bachelor of Health Science (Mental Health) to Aboriginal and Torres Strait Islander persons only, and to advertise this program.

This exemption will remain in force for 10 years.

Dated this 31st day of October 2016

ELIZABETH WING Acting President Anti-Discrimination Board of NSW

ANTI-DISCRIMINATION ACT 1977

Exemption Order

Under the provisions of section 126 of the *Anti-Discrimination Act 1977* (NSW), an exemption is given from sections 8 and 51 of the *Anti Discrimination Act 1977* (NSW), to Lismore City Council, to advertise, recruit and employ the roles of Customer Service Officer and Trainee Customer Service Officer for Aboriginal and Torres Strait Islander people only.

This exemption will remain in force for 5 years.

Dated this 26th day of October 2016

ELIZABETH WING Acting President Anti-Discrimination Board of NSW

APPRENTICESHIP AND TRAINEESHIP ACT 2001

Notice is given that the Commissioner for Vocational Training has **established** a Vocational Training Order for the recognised **apprenticeship** Vocation:

Manufactured Textile Products

and traineeship Vocations:

- Footwear
- TCF Production Operations
- TCF Production Support
- TCF Service and Repair

under section 6 of the *Apprenticeship and Traineeship Act* 2001.

The Order specifies a number of matters relating to the required training for the Vocation including the terms of the apprenticeship and traineeship probationary periods and qualifications to be undertaken.

The Order will take effect from the date of publication in the *NSW Government Gazette*.

Copies of the Order may be inspected at any Training Services NSW regional office of the NSW Department of Industry or on the internet at:

https://www.training.nsw.gov/cib_vto/cibs/cib_668.html

Notice is also given that the following recognised traineeship Vocations have been **repealed**:

- Footwear Production and Repair
- Textile Fabrication
- Textile Production
- Technical Textile and Non-wovens

APPRENTICESHIP AND TRAINEESHIP ACT 2001

Notice is given that the Commissioner for Vocational Training has **established** a Vocational Training Order for the recognised **traineeship** Vocations of:

- Meat Processing Livestock Handling
- Meat Processing Packing Operations

under section 6 of the *Apprenticeship and Traineeship Act* 2001.

The Order specifies a number of matters relating to the required training for the Vocation including the terms of the traineeship probationary periods and qualifications to be undertaken.

The Order will take effect from the date of publication in the *NSW Government Gazette*.

Copies of the Order may be inspected at any Training Services NSW regional office of the NSW Department of Industry or on the internet at:

https://www.training.nsw.gov/cib_vto/cibs/cib_662.html

APPRENTICESHIP AND TRAINEESHIP ACT 2001

Notice is given that the Commissioner for Vocational Training has **established** a Vocational Training Order for the recognised **apprenticeship** Vocation of:

• Signs and Graphics

under section 6 of the *Apprenticeship and Traineeship Act* 2001.

The Order specifies a number of matters relating to the required training for the Vocation including the terms of the apprenticeship probationary period and qualification to be undertaken.

The Order will take effect from the date of publication in the *NSW Government Gazette*.

Copies of the Order may be inspected at any Training Services NSW regional office of the NSW Department of Industry or on the internet at:

https://www.training.nsw.gov/cib_vto/cibs/cib_663.html

Notice is also given that the following recognised traineeship Vocation has been **repealed**:

• Signage

ASSOCIATIONS INCORPORATION ACT 2009

Cancellation of Incorporation Pursuant to Section 74

Take notice that the incorporation of the following associations is cancelled by this notice pursuant to section 74 of the *Associations Incorporation Act 2009*.

CUDGEGONG VALLEY MUSEUM GROUP INCORPORATED	INC9885053
SHORTLAND RECREATIONAL FISHING CLUB INCORPORATED	INC9875489
SUPERANNUATED COMMONWEALTH OFFICERS ASSOCIATION (NEW SOUTH WALES) INCORPORATED	Y0316010
UNITED RESIDENTS ACTION GROUP INCORPORATED	Y2845405

Cancellation is effective as at the date of gazettal.

Dated this 2nd day of October 2016.

JODIE MATHESON Delegate of the Commissioner NSW Fair Trading

ASSOCIATIONS INCORPORATION ACT 2009

Cancellation of Registration pursuant to Section 76

Take notice that the registration of the following associations is cancelled by this notice pursuant to section 76 of the *Associations Incorporation Act 2009*.

AVIATION MEDICINE NSW INCORPORATED	INC9878239
BAIRO LING INCORPORATED	Y1776009
BELMORE RESIDENT'S ACTION GROUP INCORPORATED	INC9883037
EARTHDANCE SYDNEY ASSOCIATION INCORPORATED	INC9887359
EMBROIDME FRANCHISEES' ASSOCIATION INCORPORATED	INC9885937
FORGE NSW INCORPORATED	INC9882839
HANDS OF HELP INCORPORATED	INC9883882
HOLY FAMILY AFTER SCHOOL CARE CENTRE LINDFIELD INC	Y1069823
LOCAL GOVERNMENT PUBLIC RELATIONS ASSOCIATION OF AUSTRALIA INCORPORATED	Y1396413
MACARTHUR VETERANS TENNIS ASSOCIATION INCORPORATED	INC9887949
METHODIST CHURCH OF SAMOA IN NEWCASTLE INC	INC9883319
MOREE WOMEN'S DOMESTIC VIOLENCE ASSISTANCE INCORPORATED	INC9882409
MURRAY MASTERS INCORPORATED	INC9887716
NSW SORRY DAY COMMITTEE INCORPORATED	INC9888221

RANKINS SPRINGS RUGBY LEAGUE FOOTBALL CLUB INC	Y0274340
SAINTS RLFC INCORPORATED	INC9889218
SAMOA METHODIST CHURCH CABRAMATTA NSW AUSTRALIA INCORPORATED	INC9884219
ST COLUMBA'S NORTH LEICHHARDT OSHC INCORPORATED	Y2324833
STAR CITY SOCIAL CLUB INCORPORATED	Y3029533
STEPPING OUT ON TOUR INCORPORATED	INC9888142
SYDNEY NEW COVENANT PRESBYTERIAN CHURCH INCORPORATED	INC9885796
THE FEDERATION OF ASSOCIATIONS OF THE BECHARRIE REGION INCORPORATED	INC9887348
THE NSW MAORI SCHOOL OF LEARNING INC	INC9884751
TORONTO CHRISTIAN LIFE CENTRE INCORPORATED	Y2610932
TOUKLEY RUGBY LEAGUE FOOTBALL CLUB INC	Y1469215

Cancellation is effective as at the date of gazettal.

Dated this 4th November 2016

CHRISTINE GOWLAND Delegate of the Commissioner NSW Fair Trading

ASSOCIATIONS INCORPORATION ACT 2009

Cancellation of Registration Pursuant to Section 80

Take notice that DENMAN & DISTRICT RETIREMENT CENTRE ASSOCIATION INC (Y1002133) became registered under the *Corporations Act 2001* as MERTON LIVING LIMITED (614 731 332), a company limited by guarantee, on the 9th day of September 2016, and accordingly its registration under the *Associations Incorporation Act 2009* is cancelled as of that date.

Dated: 1 November 2016

JODIE MATHESON Delegate of the Commissioner NSW Fair Trading

ASSOCIATIONS INCORPORATION ACT 2009

Cancellation of Registration Pursuant to Section 80

Take notice that FOOD SAFETY INFORMATION COUNCIL INCORPORATED (INC9876727) became registered under the *Corporations Act 2001* as FOOD SAFETY INFORMATION COUNCIL LIMITED (614 547 241), a company limited by guarantee, on the 21st day of September 2016, and accordingly its registration under the Associations Incorporation Act 2009 is cancelled as of that date.

Dated: 1 November 2016

JODIE MATHESON Delegate of the Commissioner **NSW** Fair Trading

ASSOCIATIONS INCORPORATION ACT 2009

Cancellation of Registration Pursuant to Section 80

Take notice that INASMUCH COMMUNITY INC Y0027018 became registered under the Corporations Act 2001 as INASMUCH COMMUNITY LIMITED ACN 615 319 590, a company limited by guarantee, on the 14th day of October 2016, and accordingly its registration under the Associations Incorporation Act 2009 is cancelled as of that date.

Dated: 2 November 2016

JODIE MATHESON Delegate of the Commissioner NSW Fair Trading

GEOGRAPHICAL NAMES ACT 1966

Notice of Proposal to Create a New Locality in the Bourke Local Government Area

Pursuant to the provisions of section 8 of the Geographical Names Act 1966, the Geographical Names Board hereby notifies that it proposes to amend the locality boundaries of Enngonia to allow for the creation of Barringun in the Bourke Local Government Area as shown on map GNB3632-3-A.

Copies of map GNB3632-3-A showing the proposed locality boundary amendments will be on display at the Bourke Shire Council Office located at 29 Mitchell Street, Bourke and the Bourke Public Library.

A copy of map GNB3632-3-A will also be on display at the office of the Geographical Names Board, NSW Spatial Services, 346 Panorama Avenue, Bathurst NSW 2795 during the above dates. Details of this proposal may also be viewed and submissions lodged on the Geographical Names Board's website at www.gnb.nsw.gov.au.

Any person wishing to make comment upon this proposal may, prior to Thursday 8 December 2016, write to the Secretary of the Board with that comment. In accordance with section 9 of the Geographical Names Act 1966 all submissions lodged may be subject to a freedom of information application and may be viewed by third party to assist the Board in considering this proposal.

NARELLE UNDERWOOD Chair Geographical Names Board

GEOGRAPHICAL NAMES ACT 1966

Pursuant to the provisions of section 8 of the Geographical Names Act 1966, the Geographical Names Board hereby notifies that it proposes to assign the name:

Nelson Bay Apex Park for a reserve bounded by Laman Street, Victoria Parade and Teramby Road in the locality of Nelson Bay.

The position and extent for this feature is recorded and shown within the Geographical Names Register of New South Wales. The proposal can also be viewed and submissions lodged on the Geographical Names Board website at www.gnb.nsw.gov.au from Thursday 3 November to Thursday 8 December 2016, alternatively written submissions may be lodged with the Secretary, Geographical Names Board, 346 Panorama Ave, Bathurst, NSW 2795.

In accordance with section 9 of the Geographical Names Act 1966 all submissions lodged may be subject to a freedom of information application and may be viewed by third party to assist the Board in considering this proposal.

NARELLE UNDERWOOD Chair Geographical Names Board

GEOGRAPHICAL NAMES ACT 1966

Pursuant to the provisions of section 8 of the Geographical Names Act 1966, the Geographical Names Board hereby notifies that it proposes to assign the name:

Paul Jones Reserve for a reserve located at Blackall Street in the locality of Bulli.

The position and extent for this feature is recorded and shown within the Geographical Names Register of New South Wales. The proposal can also be viewed and submissions lodged on the Geographical Names Board website at www.gnb.nsw.gov.au from Wednesday 2 November to Friday 2 December 2016, alternatively written submissions may be lodged with the Secretary, Geographical Names Board, 346 Panorama Ave, Bathurst, NSW 2795.

In accordance with section 9 of the Geographical Names Act 1966 all submissions lodged may be subject to a freedom of information application and may be viewed by third party to assist the Board in considering this proposal.

NARELLE UNDERWOOD Chair Geographical Names Board

PARENTS AND CITIZENS ASSOCIATIONS **INCORPORATION ACT 1976**

Section 13 (4)

Notice of Incorporation of Parents and Citizens Associations

The following associations are hereby incorporated under the Parents and Citizens Associations Incorporation Act 1976.

- 1. Glenreagh Public School
- 2. Tweed Heads Public School
- 3. Wombat Public School
- 4. Peakhurst West Public School
- 5. Spring Farm Public School

MICHAEL WATERHOUSE

General Counsel Department of Education

POISONS AND THERAPEUTIC GOODS REGULATION 2008

ORDER

Withdrawal of Drug Authority

In accordance with the provisions of clause 175 (1) of the *Poisons and Therapeutic Goods Regulation 2008* an Order has been made on Dr Peter Theodore MANOLLARAS (MED0000942066) of Wentworthville NSW 2145, prohibiting him, until further notice, as a medical practitioner from supplying, having possession of or issuing a prescription for a drug of addiction as authorised by clauses 101 and 77 of the Regulation.

This Order is to take effect on and from 3 November 2016.

Dated at Sydney, 1 November 2016

ELIZABETH KOFF Secretary of Health

POISONS AND THERAPEUTIC GOODS REGULATION 2008

ORDER

Withdrawal of Drug Authority

In accordance with the provisions of clause 175 (1) of the *Poisons and Therapeutic Goods Regulation 2008* an Order has been made on Dr Julian Selvam PIERRE (MED0001163585), of Eastwood NSW 2122, prohibiting him until further notice, as a medical practitioner, from supplying or having possession of drugs of addiction as authorised by clause 101 of the Regulation and issuing a prescription for a drug of addiction as authorised by clause 7 of the Regulation.

This Order is to take effect on and from 2 November 2016.

Dated at Sydney, 31 October 2016

ELIZABETH KOFF Secretary NSW Health

ROADS ACT 1993

Place Management NSW

Naming of Roads

Notice is hereby given that Place Management New South Wales, pursuant to section 162 of the *Roads Act 1993*, has officially named the roads as shown hereunder:

Tumbalong Boulevard Darling Harbour (south)

Previously unnamed road located on the south side of Daring Harbour, providing access from Hay Street to the south end of Darling Harbour.

Steam Mill Lane

Darling Harbour (south)

Previously unnamed road located on the west side of Darling Harbour, connecting Darling Drive with Tumbalong Boulevard, parallel and to the north of Hay Street

Moriarty Walk

Darling Harbour (south)

Previously unnamed road located on the west side of Darling Harbour, connecting Darling Drive with Tumbalong Boulevard, parallel and to the north of Steam Mill Lane.

Iron Wharf Place

Darling Harbour (south)

Previously unnamed road located on the west side of Darling Harbour, connecting Darling Drive with Tumbalong Boulevard, parallel and to the north of Moriarty Walk.

Zollner Circuit

Darling Harbour (south)

Previously unnamed road located on the southwest side of Darling Harbour, connecting with Darling Drive and looping under the Pier Street Overpass.

Nicolle Walk

Darling Harbour (south)

Previously unnamed road located on the south side of Darling Harbour; pedestrian-way running along the east side of Darling Square between Little Pier Street and Little Hay Street.

SAM ROMANIUK CEO Place Management NSW 66 Harrington Street The Rocks 2000

WORK HEALTH AND SAFETY REGULATION 2011

Exemption No 008/16

I, Peter Dunphy, Executive Director, SafeWork NSW, pursuant to clause 684 of the *Work Health and Safety Regulation 2011* (the Regulation) grant the following exemption.

Dated this 25th day of October 2016

PETER DUNPHY Executive Director SafeWork NSW

1. Name of Exemption

This Exemption is the *Work Health and Safety Regulation* 2011 Exemption No 008/16.

2. Commencement

This Exemption commences on the date of publication in the *NSW Government Gazette* and has effect until revoked.

3. Exemption

This Exemption is made by SafeWork NSW on its own initiative.

A company title corporation is exempt from compliance with the provisions of the Regulation applying to a person conducting a business or undertaking set out in Schedule 2, insofar as the company title corporation is responsible for any common areas used only for residential purposes and those provisions of the Regulation would otherwise apply to it, subject to the conditions in Schedule 1.

4. Exemption does not affect other requirements

Nothing in this Exemption affects any other applicable requirement imposed by law in relation to the matters this Exemption applies to.

In particular, nothing in this Exemption exempts a company title corporation from compliance with:

- Clause 10 of the Regulation (concerning the application of the Act to dangerous goods and high risk plant) or
- Any provision of the Regulation requiring a person to hold a high risk work licence.

5. Definitions

For the purposes of this Exemption:

Company title corporation means a company registered under the *Corporations Act 2001* of the Commonwealth that is the owner of land if ownership of a share or shares in that company entitles the owner of the share or shares to the exclusive use and occupation of residential premises on that land, but does not include an owners corporation within the meaning of the *Strata Schemes Management Act 1996* or an association within the meaning of the *Community Land Management Act 1989*.

Person conducting a business or undertaking has the same meaning as in the *Work Health and Safety Act 2011*.

Regulation means the Work Health and Safety Regulation 2011

Act means the Work Health and Safety Act 2011

Schedule 1

This Exemption is subject to the following conditions:

- a) it will not apply if a company title corporation engages any worker as an employee
- b) it does not extend to the requirements imposed by the Regulation on any contractors engaged by a company title corporation

Schedule 2

This Exemption applies to the following provisions of the Regulation:

- A) Chapter 2, Parts 2.1, 2.2, 2.3 and 2.4
- B) Chapter 3, Parts 3.1 and 3.2
- C) Chapter 4, Parts 4.1, 4.2, 4.3, 4.4, and 4.7 only
- D) Chapter 5, Parts 5.1, 5.2 and 5.3
- E) Chapter 6, Parts 6.1, 6.2, 6.3 and 6.5 only
- F) Chapter 7, Part 7.1 but not including clause 328(1A)
- G) Chapter 8, Parts 8.1, 8.2, 8.3, 8.4, 8.5, 8.6, 8.7, 8.8, 8.9 and 8.10

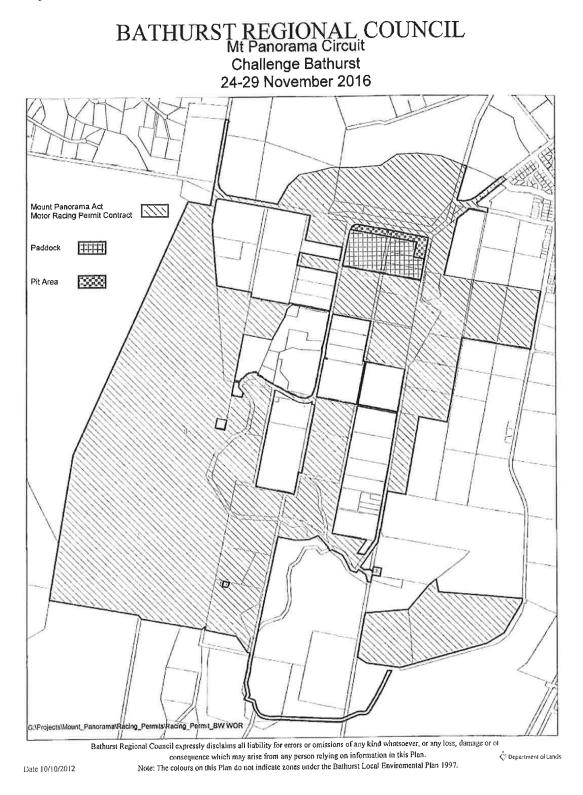
MOUNT PANORAMA MOTOR RACING ACT 1989

Conduct of Motor Racing and Associated Events

Mount Panorama

In pursuance of the provisions of section 4 of the *Mount Panorama Motor Racing Act 1989*, I declare that the lands, as shown by hatching on the diagram hereunder, shall constitute the Mount Panorama Circuit for the purpose of motor racing, practice and associated events during the period 24 November to 29 November 2016, both dates inclusive.

STUART AYRES, MP Minister for Trade, Tourism and Major Events Minister for Sport



State Insurance Regulatory Authority Workers Compensation Regulation Guideline for approval of treating allied health practitioners 2016 No 2

I, Carmel Donnelly, Executive Director, Workers and Home Building Compensation Regulation, State Insurance Regulatory Authority, authorised delegate, issue the following Guideline pursuant to section 60(2C) of the *Workers Compensation Act 1987* and section 376(1) of the *Workplace Injury Management* and Workers Compensation Act 1998.

Dated this thirty-first day of October 2016

CARMEL DONNELLY Executive Director Workers and Home Building Compensation Regulation State Insurance Regulatory Authority

1. Commencement

1.1 This Guideline commences from the date of Gazettal

2. Guideline making powers

2.1 This Guideline is made under section 60(2C)(e) of the Workers Compensation Act 1987 (1987 Act) and section 376(1)(c) of the Workplace Injury Management and Workers Compensation Act 1998 (1998 Act).

Explanatory Note:

This Guideline outlines the appropriate qualifications or experience, and requirements for approval of specified allied health practitioners by the State Insurance Regulatory Authority (SIRA) Workers Compensation Regulation, to provide treatment or service to a worker under section 60 (2C) (e) of the 1987 Act.

Under workers compensation legislation, workers are not liable for the cost of any reasonably necessary medical or related treatment. Employers are liable for the cost of this treatment. However, employers are not liable for treatment in certain instances, including where the treatment or service provider is not appropriately qualified.

An eligible allied health practitioner can only be "appropriately qualified" if they have been approved as such in accordance with this Guideline. This means employers will not be liable under section 60(2A) for any treatment or services provided by a practitioner who is not an approved allied health practitioner under this Guideline.

- 2.2 This Guideline applies only to the following "eligible allied health practitioners":
 - a) accredited exercise physiologists
 - b) chiropractors
 - c) counsellors
 - d) osteopaths
 - e) physiotherapists
 - f) psychologists.

- 2.3 An allied health practitioner who delivers services only in a NSW public hospital and does not work in a private capacity does not require approval as outlined in this Guideline to deliver treatment services in a NSW public hospital.
- 2.4 Allied health practitioners that practice exclusively outside of NSW and provide services in practices outside of NSW to workers in the NSW workers compensation system do not require approval as outlined in this Guideline.

However, in order to be regarded as an approved allied health practitioner for the purposes of section 60 of the 1987 Act, they must deliver their services in accordance with/under:

- NSW workers compensation legislation,
- SIRA procedures as described in the *NSW* workers compensation guide for allied health practitioners
- relevant SIRA workers compensation Fees Order/s and;
- insurances equivalent to those required for approval in NSW under this Guideline (set out in clause 4).

3. Appropriate qualifications

3.1 To be appropriately qualified for the purposes of section 60 of the 1987 Act to give or provide a treatment or service to a worker in NSW, the eligible allied health practitioner must:

3.1.1 be an exercise physiologist who is accredited with Exercise & Sports Science Australia (ESSA); or

3.1.2 be a chiropractor, osteopath, physiotherapist or psychologist with general registration under the *Health Practitioner Regulation National Law (NSW) No 86a* or equivalent *Health Practitioner Regulation National Law* in their jurisdiction with the Australian Health Practitioner Regulation Agency (AHPRA); or

- 3.1.3 be a counsellor who is a:
- a) full clinical member of The Psychotherapy and Counselling Federation of Australia; or
- b) mental health social worker accredited with the Australian Association of Social Workers; or
- c) Level 3 or 4 member of the Australian Counsellors Association.
- **AND** must obtain, and maintain, SIRA Workers Compensation Regulation approval in accordance with the requirements set out in clause 4 and clause 5.

4. To obtain SIRA Workers Compensation Regulation approval

- 4.1 To obtain SIRA approval to provide treatment or services in the NSW workers compensation system, an eligible allied health practitioner must:
 - a) complete the SIRA allied health practitioner online training program, to the standard required by SIRA, before applying for approval; and
 - apply in writing for approval using the form supplied by SIRA or available at <u>www.sira.nsw.gov.au</u>, ensuring each criteria is addressed to the standard required by SIRA; and
 - c) provide a signed undertaking ("the binding undertaking") confirming agreement to the following requirements:
 - i. deliver services in accordance with:
 - workers compensation legislation,
 - SIRA procedures as described in the NSW workers compensation guide for allied health practitioners
 - relevant SIRA workers compensation allied health practitioner Fees Order/s.
 - ii. use and submit the Allied Health Recovery Request (AHRR) form to obtain approval from the insurer for treatment/services beyond:

- eight (8) consultations if the injury was not previously treated and treatment starts within three (3) months of the date of injury.
- three (3) consultations if the injury was not previously treated and treatment starts over three (3) months after the date of injury.
- one(1) consultation if the practitioner previously treated the injury over three months ago. This is a new episode of care.
- one (1) consultation when a worker has attended for previous treatment of the injury with a different practitioner.

If further treatment is required beyond those approved in the initial AHRR, the practitioner is required to submit additional AHRR's and they must be approved by the insurer before treatment can be delivered in each such case. Where the same practitioner is continuing treatment within three (3) months of the date of injury and the practitioner sent an AHRR to the insurer, and the insurer did not respond within five working days of receiving the AHRR, it is automatically approved.

Note: Approval can only be given for up to eight (8) consultations per AHRR. For workers receiving complex treatment (as defined in the current Workers Compensation (Physiotherapy, Chiropractic, Osteopathy Fees) Order, more than eight (8) consultations may be requested per AHRR, where prior arrangements are made with the insurer.

Note: To complete the AHRR the service provider's signature is required. The AHRR form provides for the use of digital signatures. If electronically submitted, the approved allied health practitioner must be able to demonstrate, if the need arises, that they had:

- personally emailed the completed form from the email address already provided to SIRA; or
- authorised in writing the practice with which they are engaged, to email on the practitioner's behalf, forms which have been completed and signed by the practitioner.

The submission of the AHRR is optional for practitioners treating a worker with a Severe injury (as defined in the relevant workers compensation allied health practitioner Fees Order).

- iii. adhere to industry quality standards for all practice locations.
- iv. possess and provide evidence to SIRA of a current professional indemnity insurance policy and public liability insurance policy (ensuring the amount of cover is appropriate to the scope of practice, level of risk and is inclusive of run-off cover).
- v. submit all invoices within 30 calendar days of the service provided itemised in accordance with the relevant workers compensation allied health practitioner Fees Order and the SIRA, Workers Compensation Regulation's itemised invoicing requirements as outlined in *Medical Professionals Invoicing*.
- vi. provide and maintain an email address to be used for all written communication from SIRA Workers Compensation Regulation to the practitioner and comply with the notification requirements in clause 8.
- vii. have an active approval number listed on the SIRA Workers Compensation website.
- viii. complete any additional training, to the standard required by SIRA, within the prescribed timeframe and at the allied health practitioner's own expense.
- ix. participate in independent consultant reviews as required by SIRA, Workers Compensation Regulation.
- x. participate in SIRA initiated reviews as required by SIRA, Workers Compensation Regulation.

5. To maintain SIRA Workers Compensation approval:

An approved allied health practitioner must comply with the SIRA requirements specified in this Guideline including the binding undertaking, and acknowledge that a future breach of this undertaking may result in SIRA suspending or revoking approval. The binding undertaking is

included in the allied health practitioner application for SIRA Workers Compensation Regulation approval form.

6. Recognition of prior approval

- 6.1 All eligible allied health practitioners who possessed an active approval number listed on the SIRA Workers Compensation Regulation website on 1 January 2016 are taken to be approved allied health practitioners for the purposes of this Guideline and section 60 of the 1987 Act, with appropriate qualifications under clause 3 and approval under clause 4.
- 6.2 The approval shall be taken to have been made under this Guideline, which from 1 January 2016 applies to all allied health practitioners within the six categories listed in clause 2.2.
- 6.3 An eligible allied health practitioner who, by operation of clause 6.1, is taken to be an approved allied health practitioner, is required to comply with the requirements in the binding undertaking set out at clause 4.1(c). All other clauses of this Guideline that apply to approved allied health practitioners also apply to them.

7. Register of SIRA Workers Compensation Regulation approved allied health practitioners

- 7.1 If SIRA approves the eligible allied health practitioner, SIRA will provide an approval number.
- 7.2 By applying to SIRA for approval, the eligible allied health practitioner has consented to their name, contact details and approval number being included in the SIRA Workers Compensation Regulation register of approved allied health practitioners.
- 7.3 The SIRA Workers Compensation Regulation register of approved allied health practitioners is free and publicly available on the SIRA website at <u>www.sira.nsw.gov.au</u>. It is a public register as defined in section 3 of the *Privacy and Personal Information Protection Act 1998*.

8. Changes to practitioner contact details

- 8.1 An approved allied health practitioner must:
- 8.1.1 notify SIRA Workers Compensation Regulation in writing within 14 days of any change to their name or contact details (as these appear in the public register of SIRA Workers Compensation Regulation approved allied health practitioners).
- 8.1.2 notify SIRA Workers Compensation Regulation when their practitioner email address changes and provide an updated email address within 14 days (see clause 4.1 (c)).
- 8.2 To provide updated information an approved allied health practitioner should contact SIRA on 13 10 50, or advise the changes in writing to <u>contact@sira.nsw.gov.au</u>.

9. Suspension or revocation of SIRA Workers Compensation Regulation approval

- 9.1 SIRA will decline to approve, or will suspend or revoke its approval of an allied health practitioner if the practitioner's registration, accreditation or membership as a health practitioner under any relevant law is limited or subject to any condition imposed as a result of a disciplinary process, or the practitioner is suspended or disqualified from practice (section 60(2A)(d) of the 1987 Act).
- 9.2 SIRA may suspend or revoke its approval of an approved allied health practitioner if the practitioner fails to adhere to conditions of the binding undertaking.
- 10. Timing and notification of decision to decline to approve, or to suspend or revoke a SIRA Workers Compensation Regulation approval
- 10.1 SIRA will advise an approved allied health practitioner of any decision to decline to approve, or to suspend or revoke a SIRA Workers Compensation Regulation approval to the email address provided by the practitioner.
- 10.2 If the practitioner's registration, accreditation or membership as a health practitioner under any relevant law is limited or subject to any condition imposed as a result of a disciplinary

process, or the practitioner is suspended or disqualified from practice (section 60(2A)(d) of the 1987 Act) SIRA will suspend or revoke its approval from the date of limitation, condition, suspension or disqualification.

- 10.3 If a practitioner's approval is suspended or revoked for reasons other than those set out in clause 10.2, the suspension or revocation will take effect 28 days from when the practitioner is advised of SIRA's decision by email to the address provided by the practitioner. A suspension remains in effect until the date nominated that the suspension is to end, or the date SIRA approval is revoked, whichever is the earlier.
- 11. Review of SIRA decision to not approve, or to suspend or revoke approval
- 11.1 An eligible or approved allied health practitioner may request a review of SIRA's decision to decline to approve, or to suspend or revoke the practitioner's approval if the decision was not made as a result of the reasons listed in clause 10.2.
- 11.2 The request must be submitted in writing from the email address provided by the practitioner to SIRA, within 21 calendar days of being informed of SIRA's decision. It must outline the basis for the request to review, including any new material or supporting documentation. A request for review does not stay SIRAs decision to decline to approve, or to suspend or revoke approval.
- 11.3 SIRA may request additional information from the allied health practitioner.
- 11.4 The request will be reviewed in line with administrative law principles. The final decision and reasons for that decision will be issued to the allied health practitioner to the email address provided by the practitioner.

12. Severability

If any clause or subclause of this Guideline is found to be invalid or inapplicable, all other aspects of the Guideline remain in effect.

COUNCIL NOTICES

ARMIDALE REGIONAL COUNCIL

ROADS ACT 1993

Naming of Roads

Notice is hereby given that Armidale Regional Council, pursuant to section 162 of the *Roads Act 1993*, has officially named the road(s) as shown hereunder:

Name	Locality
MARTIN DRIVE	BLACK MOUNTAIN

Description

Road within Fairview Estate, Black Mountain, NSW. Off Hotston Road which is adjacent to the old Baptist Chapel (Lot1/DP915840)

RALF STOECKELER, Director of Engineering, Armidale Regional Council, 158 Bradley Street, Guyra NSW 2365 GNB Ref: 0285 [8872]

BEGA VALLEY SHIRE COUNCIL

ROADS ACT 1993

LAND ACQUISITION (JUST TERMS COMPENSATION) ACT 1991

Notice of Compulsory Acquisition of Land

Bega Valley Shire Council declares with the approval of His Excellency the Governor that the land described in the schedule below, excluding only those mines or deposits of minerals in the land expressly reserved to the Crown, is acquired by compulsory process in accordance with the *Land Acquisition (Just Terms Compensation) Act 1991* for public road.

Dated at Bega this 21st day of October 2016

LEANNE BARNES, General Manager

Schedule

Lot 1 DP 1208438

EUROBODALLA SHIRE COUNCIL

ROADS ACT 1993

LAND ACQUISITION (JUST TERMS COMPENSATION) ACT 1991

Notice of Compulsory Acquisition of Land

Eurobodalla Shire Council declares with the approval of His Excellency the Governor that the land described in the Schedule below, excluding any mines or deposits of minerals in the land, is acquired by compulsory process in accordance with the provisions of the *Land Acquisition (Just Terms Compensation) Act 1991* for the Brou Waste Management Facility.

Dated at Moruya this 2nd day of November 2016

Dr CATHERINE DALE, General Manager

Schedule

Lot 1 DP 1205476

[8874]

[8873]

EUROBODALLA SHIRE COUNCIL

ROADS ACT 1993

LAND ACQUISITION (JUST TERMS COMPENSATION) ACT 1991

Notice of Compulsory Acquisition of Land

Eurobodalla Shire Council declares with the approval of His Excellency the Governor that the land described in the Schedule below, excluding any mines or deposits of minerals in the land, is acquired by compulsory process in accordance with the provisions of the *Land Acquisition (Just Terms Compensation) Act 1991* for public road.

Dated at Moruya this 2nd day of November 2016

Dr CATHERINE DALE, General Manager

Schedule

Lot 2 DP 1205476	
Lot 3 DP 1205476	[8875]

PORT MACQUARIE-HASTINGS COUNCIL

LOCAL GOVERNMENT ACT 1993

LAND ACQUISITION (JUST TERMS COMPENSATION) ACT 1991

Notice of Compulsory Acquisition of Land

Port Macquarie-Hastings Council declares with the approval of His Excellency the Governor that the interests described in Schedule 1 below, excluding the interest described in Schedule 2 below and excluding any mines or deposits of minerals in the land, are acquired by compulsory process in accordance with the provisions of the *Land Acquisition (Just Terms Compensation) Act 1991* for electricity purposes and for the drainage of sewage for the Camden Haven Sewer Pumping Station Number 22.

Dated at Port Macquarie this 4th day of November 2016.

CRAIG SWIFT-MCNAIR, General Manager

Schedule 1

(A) Proposed easement for electricity purposes 2 wide as shown in DP 1216398 – Parts A, B and C Memorandum AG189384 14 April 2011

(B) Proposed easement for drainage of sewage variable width as shown in DP 1216398

Schedule 2

(D) Right of Carriageway 5 wide and variable width as shown in DP 1083704 [8876]

SNOWY MONARO REGIONAL COUNCIL

ROADS ACT 1993

Naming of Roads

Notice is hereby given that Snowy Monaro Regional Council, pursuant to section 162 of the *Roads Act 1993*, has officially named the road(s) as shown hereunder:

Name Locality

GREYSTONE ROAD Bunyan

Description

Starting from Murrells Road heading in a westerly/ south-westerly direction from Lot 1 DP 634881 to Lot 67 DP 750568 for approximately 1.4km

JOSEPH G VESCIO, General Manger, Snowy Monaro Regional Council, PO Box 714, Cooma NSW 2630 GNB Ref: 0283 [8877]

SUTHERLAND SHIRE COUNCIL

ROADS ACT 1993

Naming of Roads

Notice is hereby given that Sutherland Shire Council, pursuant to section 162 of the *Roads Act 1993*, has officially named the road(s) as shown hereunder:

Name	Locality
FORESHORE BOULEVARD	WOOLOOWARE

Description

A private road off Captain Cook Drive, Woolooware over the proposed development at 471 Captain Cook Drive.

Name

Locality WOOLOOWARE

DUNE WALK **Description**

Private road running south to north on the western side of 471 Captain Cook Drive parallel to Solander Fields

Name	Locality
STADIUM WALK	WOOLOOWARE

Description

Private road running south to north on the eastern side of 471 Captain Cook Drive parallel to the creek and Sharks Stadium

Name	Locality
BRISTOL LANE	SUTHERLAND

Description

Lane off Merton Street behind 720 Old Princes Highway. This lane was created in DP1179519.

SCOTT PHILLIPS, General Manager, Sutherland Shire Council, 4–20 Eton Street, Sutherland NSW 2232 GNB Ref: 0286 [8878]

THE HILLS SHIRE COUNCIL

ROADS ACT 1993

Naming of Roads

Notice is hereby given that The Hills Shire Council, pursuant to section 162 of the *Roads Act 1993*, has officially named the road(s) as shown hereunder:

Name

ALOHA PLACE

Sackville North

Description

Extending directly west from Sackville Ferry Road for approximately 92 meters before turning sharply left in a southern direction for approximately 87 meters ending at a cul-de-sac.

Locality

DAVE WALKER, General Manager, The Hills Shire Council, 3 Columbia Court, Baulkham Hills NSW 2153 GNB Ref: 0282 [8879]

TWEED SHIRE COUNCIL

ROADS ACT 1993

Naming of Public Bridge

Notice is hereby given that the Tweed Shire Council, in pursuance of section 162 of the *Roads Act 1993*, has named the bridge which crosses Tweed Valley Way, separating Lot 2 in DP 1171700 at Burringbar as,

Occupation Bridge

Authorised by resolution of the Council on 27 October 2016, General Manager, Tweed Shire Council, Civic Centre, Tumbulgum Road, Murwillumbah NSW 2484. [8880]

UPPER HUNTER SHIRE COUNCIL

ROADS ACT 1993

Naming of Roads

Notice is hereby given that Upper Hunter Shire Council, pursuant to section 162 of the *Roads Act 1993*, has officially named the road(s) as shown hereunder:

Name Locality

SOMERSET PLACE Scone

Description

From the intersection of Moobi Rd Scone to end of Subdivision

NameLocalityBAKEWELL CIRCUITScone

KEWELL CIRCUIT

Description

Road created within the subdivision DA 277/2011 Gundy Road Scone

Locality

Name

LAWRENCE LANE Scone

Description

Laneway extending North to South between Kingdon St and Liverpool St Scone.

WAID CROCKETT, General Manager, Upper Hunter Shire Council, 135 Liverpool Street, PO Box 208, Scone NSW 2337

GNB Ref: 0287

WOLLONDILLY SHIRE COUNCIL

ROADS ACT 1993

Naming of Roads

Notice is hereby given that Wollondilly Shire Council, pursuant to section 162 of the *Roads Act 1993*, has officially named the road(s) as shown hereunder:

WILD FLOWER PLACE Tahmoor

Description

New Road in subdivision of Lot 4 DP 262132, 38 Tahmoor Road Tahmoor

Name	Locality
RED GUM ROAD	Tahmoor

Description

New road coming off 42 Tahmoor Road Tahmoor Lot 222 DP 10669

Name	
------	--

TARINI PLACE

Tahmoor

Description

New road within subdivision of 42 Tahmoor Road Tahmoor Lot 222 DP 10669

Name	Locality
MALLEE CRESCENT	Tahmoor

Description

New road within subdivision of 30 & 36 Progress St Tahmoor Lot A DP 365411 and Lot 1 DP 623127

Name	Locality
JANICE DRIVE	Tahmoor

Description

Existing road extension of Janice Drive Tahmoor into subdivision of Lot 4 DP 262132 to the intersection of proposed new road Red Gum Road.

Name	Locality
BANGALAY ROAD	Tahmoor

Description

New road within subdivision of 42 Tahmoor Road Tahmoor Lot 222 DP 10669

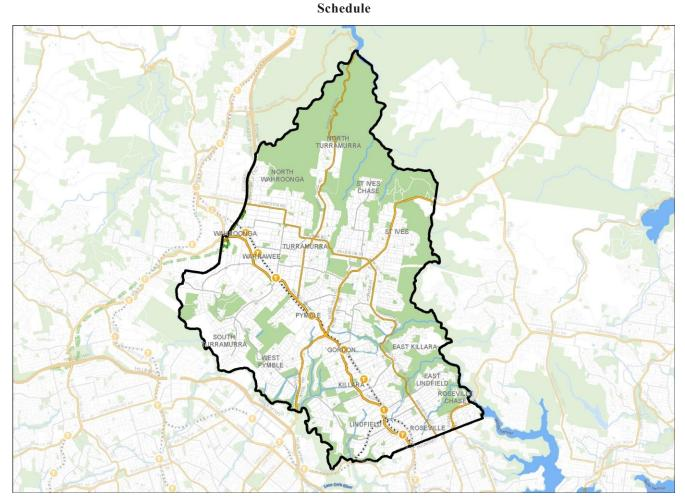
LUKE JOHNSON, General Manager, Wollondilly Shire Council, 62–64 Menangle Street, Picton NSW 2571 GNB Ref: 0284 [8882]

KU-RING-GAI COUNCIL

IMPOUNDING ACT 1993

Boat Trailer Impounding Areas Order

Ku-ring-gai Council, as an impounding authority under the *Impounding Act 1993*, hereby orders that from 1 February 2017 the whole of the Ku-ring-gai Local Government Area as described in the schedule below are declared areas for the purposes of section 15A (1) of that Act.



Dated this 4th day of November 2016 JOHN MCKEE, General Manager, Ku-ring-gai Council

[8883]

PRIVATE ADVERTISEMENTS

COMPANY NOTICES

DISSOLUTION OF PARTNERSHIP

Notice is hereby given pursuant to section 32 of the *Partnership Act 1892* (NSW) that the partnership subsisting between TC RHB Stage 6 Lessor Pty Ltd ACN 113 412 329 and Multiplex (RHB Stage 6 Lessor) Pty Ltd ACN 112 991 349 trading as RHB Stage 6 Lessor Partnership ('Partnership') operating through RHB Stage 6 Lessor Pty Ltd ACN 113 526 122 will be dissolved by mutual consent from the date of termination, 18 November 2016. All parties having any claims against the Partnership should hereby give notice of their claim no later than close of business of 18 November 2016 to the Company Secretary, RHB Stage 6 Lessor Pty Ltd, Level 8, 56 Pitt Street Sydney NSW 2000 telephone (02) 8405 8860. [8884]

DISSOLUTION OF PARTNERSHIP

Notice is hereby given pursuant to section 32 of the *Partnership Act 1892* (NSW) that the partnership subsisting between TC RHB Stage 6 Contractor Pty Ltd ACN 113 412 383 and Multiplex (RHB Stage 6 Contractor) Pty Ltd ACN 112 991 876 trading as RHB Stage 6 Contractor Partnership ('Partnership') operating through RHB Stage 6 Contractor Pty Ltd ACN 113 526 113 will be dissolved by mutual consent from the date of termination, 14 December 2016. All parties having any claims against the Partnership should hereby give notice of their claim no later than close of business of 14 December 2016 to the Company Secretary, RHB Stage 6 Contractor Pty Ltd, Level 8, 56 Pitt Street Sydney NSW 2000 telephone (02) 8405 8860. [8885]

DISSOLUTION OF PARTNERSHIP

Notice is hereby given pursuant to section 32 of the Partnership Act 1892 (NSW) that the partnership subsisting between TC RHB Stage 8 Lessor Pty Ltd ACN 113 412 221 and Multiplex (RHB Stage 8 Lessor) Pty Ltd ACN 112 991 367 trading as RHB Stage 8 Lessor Partnership ('Partnership') operating through RHB Stage 8 Lessor Pty Ltd ACN 113 526 168 will be dissolved by mutual consent from the date of termination, 18 November 2016. All parties having any claims against the Partnership should hereby give notice of their claim no later than close of business of 18 November 2016 to the Company Secretary, RHB Stage 8 Lessor Pty Ltd, Level 8, 56 Pitt Street Sydney NSW 2000 telephone (02) 8405 8860. [8886]

OTHER PRIVATE NOTICES

CHURCHES OF CHRIST IN NEW SOUTH WALES INCORPORATION ACT 1947

Registration Certificate No 166

In accordance with the provisions of Part V of the above Act, Sydney Crystal Church having complied with the requirements of the said Act and made application for registration under the said Act and such application having been duly approved by the Churches of Christ Property Trust is hereby certified that the said Church of Christ has been registered under the above Act as a church entitled to the benefits of the said Act.

Dated at Rhodes this 20th of October 2016.

JOHN A HOPPITT, Registrar

[8887]

CHURCHES OF CHRIST IN NEW SOUTH WALES INCORPORATION ACT 1947

Registration of Trustees Certificate No 186

In accordance with the provisions of Part V of the above Act, Sydney Crystal Church having made application for the registration of the Churches of Christ Property Trust as Church Trustee under section 27 of the said Act and having done all things necessary for such registration it is hereby certified that the Church Trustee of the said Church of Christ as from the date of this certificate is the Churches of Christ Property Trust.

Dated at Rhodes this 20th of October 2016.

JOHN A HOPPITT, Registrar

[8888]

By Authority Government Printer

2951