

**Government Gazette** 

## of the State of

New South Wales

## Number 103 Friday, 22 September 2017

The New South Wales Government Gazette is the permanent public record of official notices issued by the New South Wales Government. It also contains local council and other notices and private advertisements.

The Gazette is compiled by the Parliamentary Counsel's Office and published on the NSW legislation website (www.legislation.nsw.gov.au) under the authority of the NSW Government. The website contains a permanent archive of past Gazettes.

To submit a notice for gazettal – see Gazette Information.

ISSN 2201-7534

**By Authority** Government Printer

# **GOVERNMENT NOTICES**

## Appointments

## **CONSTITUTION ACT 1902**

MINISTERIAL ARRANGEMENTS FOR THE MINISTER FOR PLANNING, MINISTER FOR HOUSING, AND SPECIAL MINISTER OF STATE

Pursuant to section 36 of the *Constitution Act 1902*, His Excellency the Governor, with the advice of the Executive Council, has authorised the Honourable D F Perrottet MP to act for and on behalf of the Minister for Planning, Minister for Housing, and Special Minister of State on and from 22 September to 8 October 2017, inclusive.

GLADYS BEREJIKLIAN MP Premier 20 September 2017

## **CONSTITUTION ACT 1902**

MINISTERIAL ARRANGEMENTS FOR THE MINISTER FOR PRIMARY INDUSTRIES, MINISTER FOR REGIONAL WATER, AND MINISTER FOR TRADE AND INDUSTRY

Pursuant to section 36 of the *Constitution Act 1902*, His Excellency the Governor, with the advice of the Executive Council, has authorised The Honourable P L Toole MP, to act for and on behalf of the Minister for Primary Industries, Minister for Regional Water, and Minister for Trade and Industry on and from 23 September to 9 October 2017, inclusive.

GLADYS BEREJIKLIAN MP Premier 20 September 2017

## **CONSTITUTION ACT 1902**

MINISTERIAL ARRANGEMENTS FOR THE MINISTER FOR ROADS, MARITIME AND FREIGHT

Pursuant to section 36 of the *Constitution Act 1902*, His Excellency the Governor, with the advice of the Executive Council, has authorised the Honourable A J Constance MP to act for and on behalf of the Minister for Roads, Maritime and Freight on and from 23 September to 8 October 2017, inclusive.

GLADYS BEREJIKLIAN MP Premier 20 September 2017

## CONSTITUTION ACT 1902

#### MINISTERIAL ARRANGEMENTS FOR THE MINISTER FOR FINANCE, SERVICES AND PROPERTY

Pursuant to section 36 of the *Constitution Act 1902*, His Excellency the Governor, with the advice of the Executive Council, has authorised the Treasurer, the Honourable D F Perrottet MP to act for and on behalf of the Minister for Finance, Services and Property on and from 20 October to 7 November 2017, inclusive.

GLADYS BEREJIKLIAN MP Premier 20 September 2017

## **CONSTITUTION ACT 1902**

MINISTERIAL ARRANGEMENTS FOR THE MINISTER FOR FAMILY AND COMMUNITY SERVICES, MINISTER FOR SOCIAL HOUSING,

AND MINISTER FOR THE PREVENTION OF DOMESTIC VIOLENCE AND SEXUAL ASSAULT

Pursuant to section 36 of the *Constitution Act 1902*, His Excellency the Governor, with the advice of the Executive Council, has authorised the Honourable R C Williams MP to act for and on behalf of the Minister for Family and Community Services, Minister for Social Housing, and Minister for the Prevention of Domestic Violence and Sexual Assault on and from 23 October 2017 to 6 November 2017, inclusive.

GLADYS BEREJIKLIAN MP Premier 20 September 2017

## **Planning and Environment Notices**

## HERITAGE ACT 1977

## ERRATUM

The notice published in the Government Gazette No. 168 of 22 December 2000, relating to the direction pursuant to Section 34(1)(a) of the *Heritage Act 1977* to list the High Conservation Value Old Growth Forest, Upper North East Region on the State Heritage Register should have read:

## Schedule "B"

All those parts, pieces or parcels of land containing HCVOG forest within National Parks and Nature Reserves and State Forests (excluding easements and leases) in the Upper North East Region\* as described below:

- (i) depicted in the Geographic Information System theme in ESRI grid format called "hcovog1\_prtctd" in the sub-directory called "Protected\_HCVOG" on the CD-ROM, lodged with Department of Urban Affairs and Planning and having the volume label "991221\_1516 (21 December 1999)"; and
- (ii) further described in the corresponding metadata on the CD-ROM.

but excluding those pieces and parcels of land subject to the easements and leases described below:

- depicted in the Geographic Information System theme in ESRI ArcInfo coverage format called "easement and leases" in the sub-directory called "Heritage Office OG/Tenure" on CD-ROM lodged with the Heritage Office and having the volume label "001117 1805" (17 November 2000) and provided by State Forests of New South Wales; and
- (ii) further described in the corresponding metadata on the CD ROM.

\*The Upper North East Region is the area as described in section 1.4 of the Forest Agreement for the Upper North East Region, New South Wales Government, 5 March, 1999.

## HERITAGE ACT 1977

#### ERRATUM

The notice published in the Government Gazette No. 168 of 22 December 2000, relating to the order under Section 57(2) of the *Heritage Act 1977* for the item known as the High Conservation Value Old Growth Forest, Upper North East Region should have read:

#### Schedule "B"

All those parts, pieces or parcels of land containing HCVOG forest within National Parks and Nature Reserves and State Forests (excluding easements and leases) in the Upper North East Region\* as described below:

- (i) depicted in the Geographic Information System theme in ESRI grid format called "hcovog1\_prtctd" in the sub-directory called "Protected\_HCVOG" on the CD-ROM, lodged with Department of Urban Affairs and Planning and having the volume label "991221\_1516 (21 December 1999)"; and
- (ii) further described in the corresponding metadata on the CD-ROM.

but excluding those pieces and parcels of land subject to the easements and leases described below:

- depicted in the Geographic Information System theme in ESRI ArcInfo coverage format called "easement and leases" in the sub-directory called "Heritage Office OG/Tenure" on CD-ROM lodged with the Heritage Office and having the volume label "001117 1805" (17 November 2000) and provided by State Forests of New South Wales; and
- (ii) further described in the corresponding metadata on the CD ROM.

\*The Upper North East Region is the area as described in section 1.4 of the Forest Agreement for the Upper North East Region, New South Wales Government, 5 March, 1999.

## **Roads and Maritime Notices**

## MARINE SAFETY ACT 1998

MARINE NOTICE

Section 12(2)

REGULATION OF VESSELS - EXCLUSION ZONE

## Location

Manning River, between Martin Bridge and Dumaresq Island at Taree.

## Duration

8.00am to 5.00pm - 24 September 2017

8.00am to 5.00pm - 9 and 10 December 2017

8.00am to 5.00pm - 18 February 2018

8.00am to 5.00pm-26 and 27 May 2018

8:00am to 5:00pm - 12 August 2018

## Detail

Competitive powerboat racing will be conducted on the waters of the Manning River, as specified above, involving the use of high speed power vessels which will be active in the area on both days during the above times.

There will also be support vessels present to manage the event, and competing vessels operating at speed presenting a significant potential hazard to other waterway users.

All vessel operators and persons using the waters of the Manning River in the vicinity of the event should keep a proper lookout, keep well clear of competing and support vessels, and exercise extreme caution.

An EXCLUSION ZONE is specified at the above location while the events are in progress.

Unauthorised vessels and persons are strictly prohibited from entering the exclusion zone which will be marked by control vessels stationed at the perimeter of the exclusion zone.

Penalties may apply (Section 12(5) – Marine Safety Act 1998)

## Transit lane

Provision has been made for vessels to transit the Exclusion Zone during breaks in the racing. Control vessels (via race control vessels and control points on shore) will, at times during the event, authorise local vessel traffic to cross.

For full details visit the Roads and Maritime Services website - www.rms.nsw.gov.au/maritime

Marine Notice NH1775

Date: 20/09/2017

Darren Hulm A/Manager Operations North Delegate

## **Mining and Petroleum Notices**

NOTICE is given that the following applications have been received:

## **EXPLORATION LICENCE APPLICATION**

## (T17-1163)

No. 5559, MINTO GLEN PASTORAL CO PTY LTD (ACN 068898886), area of 37 units, for Group 2, dated 15 September, 2017. (Broken Hill Mining Division).

## MINING LEASE APPLICATION

#### (V17-9801)

No. 28, THE AUSTRAL BRICK CO PTY LTD (ACN 000 005 550), area of about 12.94 hectares, to mine for clay/ shale, kaolin and structural clay, dated 12 September, 2017. (Sydney Mining Division).

The Honourable Don Harwin MLC Minister for Resources

NOTICE is given that the following applications have been granted:

## **EXPLORATION LICENCE APPLICATIONS**

#### (T16-1155)

No. 5383, now Exploration Licence No. 8643, COPETON DIAMOND MINES PTY LTD (ACN 601 157 475), Counties of Burnett and Nandewar, Map Sheet (8837, 8937), area of 22 units, for Group 1 and Group 6, dated 31 August, 2017, for a term until 31 August, 2019.

#### (T16-1155)

No. 5383, now Exploration Licence No. 8644, COPETON DIAMOND MINES PTY LTD (ACN 601 157 475), Counties of Burnett and Nandewar, Map Sheet (9038), area of 11 units, for Group 1 and Group 6, dated 31 August, 2017, for a term until 31 August, 2019.

## (T17-1087)

No. 5492, now Exploration Licence No. 8645, GFM EXPLORATION PTY LTD (ACN 150033042), County of Wallace, Map Sheet (8624), area of 19 units, for Group 1, dated 12 September, 2017, for a term until 12 September, 2023.

## (T17-1096)

No. 5500, now Exploration Licence No. 8646, MONZONITE METALS PTY LTD (ACN 165 629 818), County of Lincoln, Map Sheet (8633, 8733), area of 86 units, for Group 1, dated 12 September, 2017, for a term until 12 September, 2019.

## (T17-1101)

No. 5503, now Exploration Licence No. 8647, PANDA MINING PTY LTD (ACN 137548237), County of Yancowinna, Map Sheet (7133), area of 2 units, for Group 1 and Group 2, dated 12 September, 2017, for a term until 12 September, 2019.

The Honourable Don Harwin MLC Minister for Resources

NOTICE is given that the following application has been withdrawn:

## EXPLORATION LICENCE APPLICATION

## (T17-1162)

No. 5558, MINTO GLEN PASTORAL CO PTY LTD (ACN 068898886), County of Kilfera, Map Sheet (7529, 7530, 7630). Withdrawal took effect on 12 September, 2017.

The Honourable Don Harwin MLC Minister for Resources

NOTICE is given that the following applications for renewal have been received:

#### (V17-9793)

Exploration Licence No. 6127, PEAK GOLD MINES PTY LTD (ACN 001 533 777) AND LYDAIL PTY LTD (ACN 076 772 275), area of 98 units. Application for renewal received 14 September, 2017.

## (V17-9708)

Exploration Licence No. 8477, AUSTRALIAN MINES LIMITED (ACN 073914191), area of 7 units. Application for renewal received 12 September, 2017.

## (V17-9713)

Exploration Licence No. 8478, AUSTRALIAN MINES LIMITED (ACN 073914191), area of 18 units. Application for renewal received 12 September, 2017.

The Honourable Don Harwin MLC Minister for Resources

## **RENEWAL OF CERTAIN AUTHORITIES**

Notice is given that the following authorities have been renewed:

## (07-1229)

Exploration Licence No. 4458, NYMAGEE RESOURCES PTY LTD (ACN 154 131 138) AND AUSMINDEX PTY LIMITED (ACN 003 287 634), County of Mouramba, Map Sheet (8133), area of 4 units, for a further term until 26 November, 2018. Renewal effective on and from 13 September, 2017.

## (V17-4822)

Exploration Licence No. 5868, HILL END GOLD LIMITED (ACN 072 692 365), Counties of Bathurst, Roxburgh and Wellington, Map Sheet (8731, 8732), area of 16 units, for a further term until 18 June, 2019. Renewal effective on and from 15 September, 2017.

## (V17-4941)

Exploration Licence No. 6258, STANNUM PTY LTD (ACN 121 771 695), County of Cowper, Map Sheet (8137), area of 38 units, for a further term until 21 June, 2020. Renewal effective on and from 13 September, 2017.

## (V17-1833)

Exploration Licence No. 8358, WENDY RUTH YARNOLD, County of Hawes, Map Sheet (9234), area of 6 units, for a further term until 8 April, 2019. Renewal effective on and from 12 September, 2017.

The Honourable Don Harwin MLC Minister for Resources

## **TRANSFER APPLICATIONS**

(V17/9672)

Exploration Licence No. 6479, ROCKWELL RESOURCES PTY LIMITED (ACN 107 798 998) to MT BROWNE MINING GROUP PTY LTD (ACN 619 711 867), County of Yungnulgra, Map Sheet 7436, Area of 6 units. Application for transfer was received on 19 September 2017.

The Honourable Don Harwin MLC Minister for Resource

## MARKET INTEREST TEST

Coal Exploration Licence

Exploration Licence Application No. 5525 (Act 1992)

Coal & Allied Operations Pty Ltd (ACN 000 023 656) and HVO Resources Pty Ltd (ACN 608 108 952) have applied to the NSW Department of Planning and Environment, Division of Resources and Geoscience (Division) for a coal (Group 9) exploration licence for operational allocation purposes in accordance with Section 13C of the *Mining Act 1992* and Clause 20 of the *Mining Regulation 2016*.

Exploration Licence Application No. 5525 (Act 1992) is located about 8.26 kilometres west-southwest of Ravensworth and embraces an area of 932 hectares as shown in the diagram below.

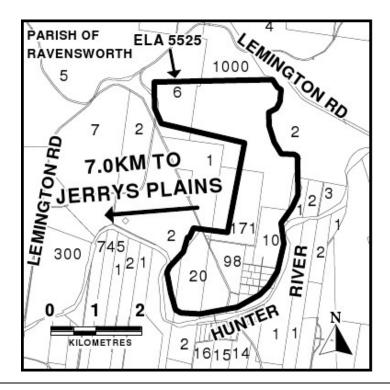
In order to assess the market interest, the Division invites submissions from qualified parties who have an interest in exploring for and developing any coal resources located within the application area. Your submission should include:

- Company background
- Experience in developing a coal resource
- Ability to access technical expertise to undertake coal exploration and rehabilitation
- Initial proposed work program
- Potential timeframe for development

Submissions should quote Market Interest Test for ELA 5525 (Act 1992) and may be made by email to titles.services@industry.nsw.gov.au by 11:59pm on 04 October 2017.

Any submissions received by the required date will be considered by the Minister when determining this exploration licence application.

The Honourable Don Harwin, MLC Minister for Resources



## MARKET INTEREST TEST

Coal Exploration Licence

Exploration Licence Application No. 5526 (Act 1992)

Coal & Allied Operations Pty Ltd (ACN 000 023 656) and HVO Resources Pty Ltd (ACN 608 108 952) have applied to the NSW Department of Planning and Environment, Division of Resources and Geoscience (Division) for a coal (Group 9) exploration licence for operational allocation purposes in accordance with Section 13C of the *Mining Act 1992* and Clause 20 of the *Mining Regulation 2016*.

Exploration Licence Application No. 5526 (Act 1992) is located about 7.12 kilometres west-southwest of Ravensworth and embraces an area of 128 hectares as shown in the diagram below.

In order to assess the market interest, the Division invites submissions from qualified parties who have an interest in exploring for and developing any coal resources located within the application area. Your submission should include:

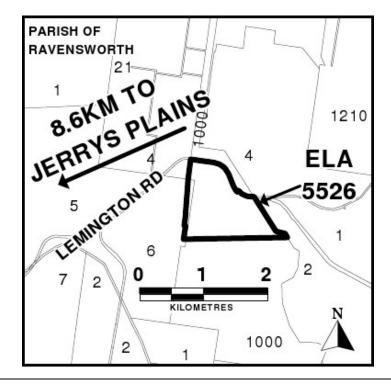
## Company background

- Experience in developing a coal resource
- Ability to access technical expertise to undertake coal exploration and rehabilitation
- Initial proposed work program
- Potential timeframe for development

Submissions should quote Market Interest Test for ELA 5526 (Act 1992) and may be made by email to titles.services@industry.nsw.gov.au by 11:59pm on 04 October 2017.

Any submissions received by the required date will be considered by the Minister when determining this exploration licence application.

The Honourable Don Harwin, MLC Minister for Resources



## MARKET INTEREST TEST

Coal Exploration Licence

Exploration Licence Application No. 5527 (Act 1992)

Coal & Allied Operations Pty Ltd (ACN 000 023 656) and HVO Resources Pty Ltd (ACN 608 108 952) have applied to the NSW Department of Planning and Environment, Division of Resources and Geoscience (Division) for a coal (Group 9) exploration licence for operational allocation purposes in accordance with Section 13C of the *Mining Act 1992* and Clause 20 of the *Mining Regulation 2016*.

Exploration Licence Application No. 5527 (Act 1992) is located about 7.96 kilometres north-northwest of Ravensworth and embraces an area of 152 hectares as shown in the diagram below.

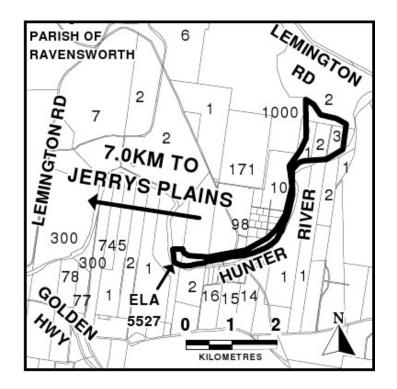
In order to assess the market interest, the Division invites submissions from qualified parties who have an interest in exploring for and developing any coal resources located within the application area. Your submission should include:

- Company background
- Experience in developing a coal resource
- Ability to access technical expertise to undertake coal exploration and rehabilitation
- Initial proposed work program
- Potential timeframe for development

Submissions should quote Market Interest Test for ELA 5527 (Act 1992) and may be made by email to titles.services@industry.nsw.gov.au by 11:59pm on 04 October 2017.

Any submissions received by the required date will be considered by the Minister when determining this exploration licence application.

The Honourable Don Harwin, MLC Minister for Resources



## **Primary Industries Notices**

## DRUG MISUSE AND TRAFFICKING ACT 1985

Instrument of Appointment to Give Certificate Evidence

I, SCOTT HANSEN, Director General of the Department of Primary Industries, pursuant to Section 43(5) of the *Drug Misuse and Trafficking Act 1985* ('the Act'), hereby appoint the persons named in the Schedule below, each of whom I consider to be suitably qualified persons to give a certificate in relation to the identification of cannabis plant or cannabis leaf for the purposes of Section 43 of the Act.

## SCHEDULE

Alan WEHR

Brenden TURNER

Melanie THRELFALL

Stuart THOMAS

Anthony MUREAU

Geoffrey MCDOUGALL

Jacqueline GREGORY

Michael FORTIER

David EDWARDS

Keith CRUMPTON

Jennifer CHOICE

Dated this 19th day of September 2017

SCOTT HANSEN Director General Department of Primary Industries (an office within the Department of Industry)

## **Crown Land Notices**

## 1300 886 235 www.crownland.nsw.gov.au

## FORESTRY ACT 2012

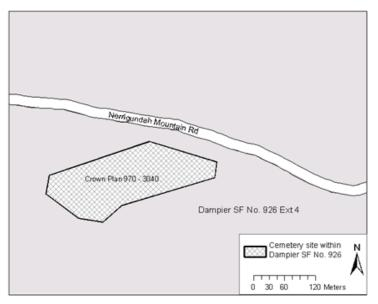
#### Revocation of Dedication

IN pursuance of section 32 of the *Forestry Act 2012*, I, PAUL TOOLE, Minister for Lands and Forestry, being the Minister of the Crown charged with the administration of the *Forestry Act 2012*, having considered a report from the Forestry Corporation of New South Wales and being of the opinion that the hereinafter described land should be made available for a cemetery which, pursuant to a declaration by the then Minister for Land and Water Conservation notified by gazettal on 23 August 1996, is a public purpose within the meaning of the *Crown Lands Act 1989*, DO HEREBY revoke the dedication of the hereinafter described lands.

## EASTERN DIVISION

## Land District of Moruya; Eurobodalla Council Area; Southern Forestry Region

All that piece or parcel of land situated in the Parish of Nerrigundah, County of Dampier, being Dampier State Forest No. 926 No. 4 Extension dedicated on 15 February 1980, comprising an area of approximately 2.83ha, as shown in Crown Plan 970-3040, being the area delineated in the diagram below.



#### PAUL TOOLE MP Minister for Lands and Forestry

## **RESERVATION OF CROWN LAND**

Pursuant to section 87 of the Crown Lands Act 1989, the Crown land specified in Column 1 of the schedule hereunder is reserved as specified opposite thereto in Column 2 of the Schedule.

Schedule	
Column 1	Column 2
Land District: Moruya Local Government Area: Eurobodalla Locality: Nerrigundah	Reserve No. 1039012 Public Purpose: cemetery and crematorium
Crown Plan 970-3040 Parish Nerrigundah County Dampier	
Area: about 2.83 hectares File Reference: 17/02075	

## **GOULBURN OFFICE**

## **APPOINTMENT OF TRUST BOARD MEMBERS**

Pursuant to section 93 of the *Crown Lands Act 1989*, the persons whose names are specified in Column 1 of the Schedule hereunder are appointed, for the terms of office specified in that Column, as members of the trust board for the reserve trust specified opposite thereto in Column 2, which has been established and appointed as trustee of the reserve referred to opposite thereto in Column 3 of the Schedule.

The Hon Paul Toole, MP Minister for Lands and Forestry

#### Schedule

Column 1	Column 2	Column 3
Richard Ernest Gawned (new member)	Moss Vale Recreation Ground	Reserve No. 1038108
Peter Sidney Emery (new member)	Reserve Trust	Public Purpose: public recreation Notified: 14 March 2014
For a term commencing the date of this notice and expiring 30 October 2019.		File Reference: 14/01982

## NOTICE OF PURPOSE OTHER THAN THE DECLARED PURPOSE PURSUANT TO SECTION 34A(2)(b) OF THE CROWN LANDS ACT 1989

Pursuant to section 34A(2)(b) of the *Crown Lands Act 1989*, the Crown reserve(s) specified in Column 2 of the Schedule is to be used or occupied under a relevant interest granted for the purpose(s) specified in Column 1 of the Schedule where such use or occupation is other than the declared purpose of the reserve

The Hon Paul Toole, MP Minister for Lands and Forestry

Schedule

Column 1	Column 2
	Reserve No. 130010 Public Purpose: public recreation Notified: 12 December 1986
	File Reference: 16/05323

#### **GRAFTON OFFICE**

## NOTIFICATION OF CLOSING OF A ROAD

In pursuance of the provisions of the *Roads Act 1993*, the road hereunder described is closed and the lands comprised therein cease to be public road and the rights of passage and access that previously existed in relation to the road is extinguished. Upon closing, title to the land, comprising the former public road, vests in the body specified in the Schedule hereunder.

The Hon Paul Toole, MP Minister for Lands and Forestry

## DESCRIPTION

Parish - Vicars; County - Burnett Land District - Warialda; LGA - Gwydir

Road Closed: Lot 17 DP 1234586 File No: 17/02885

## SCHEDULE

On closing, the land within Lot 17 DP 1234586 remains vested in the State of New South Wales as Crown land.

## NOTIFICATION OF CLOSING OF A ROAD

In pursuance of the provisions of the *Roads Act 1993*, the road hereunder described is closed and the lands comprised therein cease to be public road and the rights of passage and access that previously existed in relation to the road is extinguished. Upon closing, title to the land, comprising the former public road, vests in the body specified in the Schedule hereunder.

The Hon Paul Toole, MP Minister for Lands and Forestry

#### DESCRIPTION

Parishes - Dolondundale, Guinea, Undoo; Counties - Dampier, Beresford Land District - Cooma; LGA - Snowy Monaro Regional

Road Closed: Lot 1 DP 1234399

File No: GB07H409

## SCHEDULE

On closing, the land within Lot 1 DP 1234399 remains vested in the State of New South Wales as Crown land.

## NOTIFICATION OF CLOSING OF A ROAD

In pursuance of the provisions of the *Roads Act 1993*, the road hereunder described is closed and the lands comprised therein cease to be public road and the rights of passage and access that previously existed in relation to the road is extinguished. Upon closing, title to the land, comprising the former public road, vests in the body specified in the Schedule hereunder.

The Hon Paul Toole, MP Minister for Lands and Forestry

## DESCRIPTION

Parish - Minnaminane; County - Courallie

Land District - Moree; LGA - Moree Plains

Road Closed: Lot 1 DP 1233657

File No: 17/04699

## SCHEDULE

On closing, the land within Lot 1 DP 1233657 remains vested in the State of New South Wales as Crown land.

## NOTIFICATION OF CLOSING OF A ROAD

In pursuance of the provisions of the *Roads Act 1993*, the road hereunder described is closed and the lands comprised therein cease to be public road and the rights of passage and access that previously existed in relation to the road is extinguished. Upon closing, title to the land, comprising the former public road, vests in the body specified in the Schedule hereunder.

The Hon Paul Toole, MP Minister for Lands and Forestry

## DESCRIPTION

Parishes – Leitch, Pearson; County – Mitchell Land District – Wagga Wagga; LGA – Lockhart

Road Closed: Lot 1 DP 1230939

File No: 15/09665

## SCHEDULE

On closing, that part of the land within Lot 1 DP1230939 which was formerly Crown road remains vested in the State of New South Wales

On closing, that part of the land within Lot 1 DP1230939 which was formerly Council road becomes vested in the State of New South Wales as Crown land

## NOTIFICATION OF CLOSING OF A ROAD

In pursuance of the provisions of the *Roads Act 1993*, the road hereunder described is closed and the lands comprised therein cease to be public road and the rights of passage and access that previously existed in relation to the road is extinguished. Upon closing, title to the land, comprising the former public road, vests in the body specified in the Schedule hereunder.

The Hon Paul Toole, MP Minister for Lands and Forestry

## DESCRIPTION

Parishes – Goobarralong, Bungongo; County – Buccleuch Land District – Gundagai; LGA – Cootamundra-Gundagai Regional

Road Closed: Lot 1 DP 1234100

File No: 17/01596

## SCHEDULE

On closing, the land within Lot 1 DP 1234100 remains vested in the State of New South Wales as Crown land.

## NOTIFICATION OF CLOSING OF A ROAD

In pursuance of the provisions of the *Roads Act 1993*, the road hereunder described is closed and the lands comprised therein cease to be public road and the rights of passage and access that previously existed in relation to the road is extinguished. Upon closing, title to the land, comprising the former public road, vests in the body specified in the Schedule hereunder.

The Hon Paul Toole, MP Minister for Lands and Forestry

## DESCRIPTION

Parish - Tywong; County - Wynyard

Land District - Wagga Wagga; LGA - Wagga Wagga

Road Closed: Lot 1 DP 1234631

File No: 17/05210

## SCHEDULE

On closing, the land within Lot 1 DP 1234631 remains vested in the State of New South Wales as Crown land.

## NOTIFICATION OF CLOSING OF A ROAD

In pursuance of the provisions of the *Roads Act 1993*, the road hereunder described is closed and the lands comprised therein cease to be public road and the rights of passage and access that previously existed in relation to the road is extinguished. Upon closing, title to the land, comprising the former public road, vests in the body specified in the Schedule hereunder.

The Hon Paul Toole, MP Minister for Lands and Forestry

## DESCRIPTION

Parish - Talagandra; County - Murray Land District - Queanbeyan; LGA - Yass Valley

Road Closed: Lot 2 DP 1234864 File No: 17/06349

## SCHEDULE

On closing, the land within Lot 2 DP 1234864 remains vested in the State of New South Wales as Crown land.

## NOTIFICATION OF CLOSING OF A ROAD

In pursuance of the provisions of the *Roads Act 1993*, the road hereunder described is closed and the lands comprised therein cease to be public road and the rights of passage and access that previously existed in relation to the road is extinguished. Upon closing, title to the land, comprising the former public road, vests in the body specified in the Schedule hereunder.

The Hon Paul Toole, MP Minister for Lands and Forestry

### DESCRIPTION

Parish - Oural; County - Leichhardt

Land District - Coonamble; LGA - Coonamble

Road Closed: Lot 2 DP 1234048

File No: 17/05431

## SCHEDULE

On closing, that part of Lot 2 DP 1234048 formerly Crown road remains vested in the State of New South Wales as Crown Land and that part of Lot 2 DP 1234048 formerly Council road becomes vested in the State of New South Wales as Crown Land.

## NOTIFICATION OF CLOSING OF A ROAD

In pursuance of the provisions of the *Roads Act 1993*, the road hereunder described is closed and the lands comprised therein cease to be public road and the rights of passage and access that previously existed in relation to the road is extinguished. Upon closing, title to the land, comprising the former public road, vests in the body specified in the Schedule hereunder.

The Hon Paul Toole, MP Minister for Lands and Forestry

## DESCRIPTION

Parish - Babego; County - Flinders Land District - Nyngan; LGA - Bogan

Road Closed: Lot 1 DP 1233421 File No: 17/02430

## SCHEDULE

On closing, the land within Lot 1 DP 1233421 remains vested in the State of New South Wales as Crown land.

## NOTIFICATION OF CLOSING OF A ROAD

In pursuance of the provisions of the *Roads Act 1993*, the road hereunder described is closed and the lands comprised therein cease to be public road and the rights of passage and access that previously existed in relation to the road is extinguished. Upon closing, title to the land, comprising the former public road, vests in the body specified in the Schedule hereunder.

The Hon Paul Toole, MP Minister for Lands and Forestry

## DESCRIPTION

Parish - Conimbia; County - Leichhardt Land District - Coonamble; LGA - Coonamble

Road Closed: Lot 1 DP 1234347

File No: 17/05432

## SCHEDULE

On closing, the land within Lot 1 DP 1234347 remains vested in the State of New South Wales as Crown land.

## NOTIFICATION OF CLOSING OF A ROAD

In pursuance of the provisions of the *Roads Act 1993*, the road hereunder described is closed and the lands comprised therein cease to be public road and the rights of passage and access that previously existed in relation to the road is extinguished. Upon closing, title to the land, comprising the former public road, vests in the body specified in the Schedule hereunder.

The Hon Paul Toole, MP Minister for Lands and Forestry

### DESCRIPTION

Parish - Falconer; County - Sandon

Land District - Armidale; LGA - Armidale Regional

Road Closed: Lot 4 DP 1224355

File No: 16/05116

## SCHEDULE

On closing, the land within Lot 4 DP 1224355 remains vested in the State of New South Wales as Crown land.

## NOTIFICATION OF CLOSING OF A ROAD

In pursuance of the provisions of the *Roads Act 1993*, the road hereunder described is closed and the lands comprised therein cease to be public road and the rights of passage and access that previously existed in relation to the road is extinguished. Upon closing, title to the land, comprising the former public road, vests in the body specified in the Schedule hereunder.

The Hon Paul Toole, MP Minister for Lands and Forestry

#### DESCRIPTION

Parish - Rampsbeck; County - Clarke

Land District - Armidale; LGA - Armidale Regional

Road Closed: Lot 8 DP 1234397

File No: 17/02806

## SCHEDULE

On closing, the land within Lot 8 DP 1234397 remains vested in the State of New South Wales as Crown land.

## NOTIFICATION OF CLOSING OF A ROAD

In pursuance of the provisions of the *Roads Act 1993*, the road hereunder described is closed and the lands comprised therein cease to be public road and the rights of passage and access that previously existed in relation to the road is extinguished. Upon closing, title to the land, comprising the former public road, vests in the body specified in the Schedule hereunder.

The Hon Paul Toole, MP Minister for Lands and Forestry

## DESCRIPTION

Parish - Binalong; County - Harden Land District - Boorowa; LGA - Yass Valley

Road Closed: Lot 1 DP 1233069 File No: 17/01929

## SCHEDULE

On closing, the land within Lot 1 DP 1233069 remains vested in the State of New South Wales as Crown land.

## NOTIFICATION OF CLOSING OF A ROAD

In pursuance of the provisions of the *Roads Act 1993*, the road hereunder described is closed and the lands comprised therein cease to be public road and the rights of passage and access that previously existed in relation to the road is extinguished. Upon closing, title to the land, comprising the former public road, vests in the body specified in the Schedule hereunder.

The Hon Paul Toole, MP Minister for Lands and Forestry

### DESCRIPTION

Parish – Jindalee; County – Harden

Land District - Cootamundra; LGA - Cootamundra-Gundagai Regional

Road Closed: Lot 1 DP 1234353

File No: 17/05936

## SCHEDULE

On closing, the land within Lot 1 DP 1234353 remains vested in the State of New South Wales as Crown land.

## **APPOINTMENT OF TRUST BOARD MEMBERS**

Pursuant to section 93 of the *Crown Lands Act 1989*, the persons whose names are specified in Column 1 of the Schedule hereunder are appointed, for the terms of office specified in that Column, as members of the trust board for the reserve trust specified opposite thereto in Column 2, which has been established and appointed as trustee of the reserve referred to opposite thereto in Column 3 of the Schedule.

The Hon Paul Toole, MP Minister for Lands and Forestry

#### Schedule

Column 1	Column 2	Column 3
Claire Purvis (new member)	The Susan And Elizabeth Islands Recreation Trust	Dedication No. 540041 Public Purpose: public recreation
For a term commencing the date of this notice and expiring 27 February		Notified: 3 May 1957
2019.		Dedication No. 540107 Public Purpose: public recreation Notified: 3 May 1957
		File Reference: 09/08041

## NOTICE OF PURPOSE OTHER THAN THE DECLARED PURPOSE PURSUANT TO SECTION 34A(2)(b) OF THE CROWN LANDS ACT 1989

Pursuant to section 34A(2)(b) of the *Crown Lands Act 1989*, the Crown reserve(s) specified in Column 2 of the Schedule is to be used or occupied under a relevant interest granted for the purpose(s) specified in Column 1 of the Schedule where such use or occupation is other than the declared purpose of the reserve

Schedule	
Column 1	Column 2
tree planting effluent pipeline	Reserve No. 40907 Public Purpose: camping, travelling stock Notified: 3 January 1907 File Reference: 16/06276
	Schedule
Column 1	Column 2
environmental protection	Reserve No. 755695 Public Purpose: future public requirements

## NOTIFICATION OF CLOSING OF A ROAD

Notified: 29 June 2007 File Reference: 17/08214

In pursuance of the provisions of the *Roads Act 1993*, the road hereunder described is closed and the lands comprised therein cease to be public road and the rights of passage and access that previously existed in relation to the road is extinguished. Upon closing, title to the land, comprising the former public road, vests in the body specified in the Schedule hereunder.

The Hon Paul Toole, MP Minister for Lands and Forestry

## DESCRIPTION

Parish - Cathcart; County - Wellesley

Land District - Bombala; LGA - Snowy Monaro Regional

Road Closed: Lots 1-2 DP 1234348

File No: 17/01901

## SCHEDULE

On closing, the land within Lots 1-2 DP 1234348 remains vested in the State of New South Wales as Crown land.

## NOTIFICATION OF CLOSING OF A ROAD

In pursuance of the provisions of the *Roads Act 1993*, the road hereunder described is closed and the lands comprised therein cease to be public road and the rights of passage and access that previously existed in relation to the road is extinguished. Upon closing, title to the land, comprising the former public road, vests in the body specified in the Schedule hereunder.

The Hon Paul Toole, MP Minister for Lands and Forestry

## DESCRIPTION

Parish - Wilber; County - Gowen

Land District - Coonamble; LGA - Coonamble

Road Closed: Lot 1 DP 1234098 File No: 17/05343

## SCHEDULE

On closing, the land within Lot 1 DP 1234098 remains vested in the State of New South Wales as Crown land.

## **GRIFFITH OFFICE**

#### NOTICE OF PURPOSE OTHER THAN THE DECLARED PURPOSE PURSUANT TO SECTION 34A(2)(b) OF THE CROWN LANDS ACT 1989

Pursuant to section 34A(2)(b) of the *Crown Lands Act 1989*, the Crown reserve(s) specified in Column 2 of the Schedule is to be used or occupied under a relevant interest granted for the purpose(s) specified in Column 1 of the Schedule where such use or occupation is other than the declared purpose of the reserve

The Hon Paul Toole, MP Minister for Lands and Forestry

Schedule	
Column 1	Column 2
grazing	Reserve No. 57097 Public Purpose: access Notified: 23 May 1924 File Reference: 17/06059

#### MAITLAND OFFICE

## NOTICE OF PURPOSE OTHER THAN THE DECLARED PURPOSE PURSUANT TO SECTION 34A(2)(b) OF THE CROWN LANDS ACT 1989

Pursuant to section 34A(2)(b) of the *Crown Lands Act 1989*, the Crown reserve(s) specified in Column 2 of the Schedule is to be used or occupied under a relevant interest granted for the purpose(s) specified in Column 1 of the Schedule where such use or occupation is other than the declared purpose of the reserve

The Hon Paul Toole, MP Minister for Lands and Forestry

Schedule

Column 1	Column 2
environmental studies	Reserve No. 152 Public Purpose: public recreation Notified: 28 January 1884 File Reference: 17/08716
	Column 2
	Reserve No. 14353 Public Purpose: drainage, public recreation Notified: 22 August 1891 File Reference: 17/08716
	Column 2
	Reserve No. 14359 Public Purpose: drainage, public recreation Notified: 22 August 1891 File Reference: 17/08716
	Column 2
	Reserve No. 14363 Public Purpose: water Notified: 22 August 1891 File Reference: 17/08716
	Column 2
	Reserve No. 70494 Public Purpose: future public requirements Notified: 13 February 1942 File Reference: 17/08716

Column 1	Column 2
	Reserve No. 74585 Public Purpose: future public requirements Notified: 16 November 1951 File Reference: 17/08716
	Column 2
	Reserve No. 77906 Public Purpose: future public requirements Notified: 26 August 1955 File Reference: 17/08716
	Column 2
	Reserve No. 79347 Public Purpose: future public requirements Notified: 22 February 1957 File Reference: 17/08716
	Column 2
	Reserve No. 80946 Public Purpose: future public requirements Notified: 15 August 1958 File Reference: 17/08716
	Column 2
	Reserve No. 84997 Public Purpose: public recreation Notified: 4 September 1964 File Reference: 17/08716
	Column 2
	Reserve No. 86975 Public Purpose: plantation Notified: 29 November 1968 File Reference: 17/08716
	Column 2
	Reserve No. 86976 Public Purpose: rubbish depot Notified: 29 November 1968 File Reference: 17/08716
	Column 2
	Reserve No. 87515 Public Purpose: future public requirements Notified: 21 November 1969 File Reference: 17/08716
	Column 2
	Reserve No. 87672 Public Purpose: rubbish depot Notified: 20 February 1970 File Reference: 17/08716
	Column 2
	Reserve No. 96201 Public Purpose: public recreation Notified: 13 August 1982 File Reference: 17/08716

Column 1	Column 2
	Reserve No. 755245 Public Purpose: future public requirements Notified: 29 June 2007 File Reference: 17/08716
	Column 2
	Reserve No. 755266 Public Purpose: future public requirements Notified: 29 June 2007 File Reference: 17/08716

#### MOREE OFFICE

## NOTICE OF PURPOSE OTHER THAN THE DECLARED PURPOSE PURSUANT TO SECTION 34A(2)(b) OF THE CROWN LANDS ACT 1989

Pursuant to section 34A(2)(b) of the *Crown Lands Act 1989*, the Crown reserve(s) specified in Column 2 of the Schedule is to be used or occupied under a relevant interest granted for the purpose(s) specified in Column 1 of the Schedule where such use or occupation is other than the declared purpose of the reserve

## The Hon Paul Toole, MP Minister for Lands and Forestry

#### Schedule

Column 1	Column 2
dam	Reserve No. 160006
	Public Purpose: future public requirements
	Notified: 24 December 1986
	File Reference: 17/07306

#### Schedule

Column 1	Column 2
grazing	Reserve No. 160025 Public Purpose: access Notified: 22 July 1988 File Reference: 17/02684

## **ORDER - AUTHORISATION OF ADDITIONAL PURPOSE UNDER \$121A**

Pursuant to section 121A of the *Crown Lands Act 1989*, I authorise by this Order, the purpose specified in Column 1 to be an additional purpose to the declared purpose of the reserves specified opposite thereto in Column 2 of the Schedule.

#### The Hon Paul Toole, MP Minister for Lands and Forestry

## Schedule

Column 1	Column 2
environmental studies	Dedication No. 560019
	Public Purpose: public recreation
	Notified: 8 October 1937
	File Reference: 17/09555

## NEWCASTLE OFFICE

## NOTIFICATION OF CLOSING OF A ROAD

In pursuance of the provisions of the *Roads Act 1993*, the road hereunder described is closed and the lands comprised therein cease to be public road and the rights of passage and access that previously existed in relation to the road is extinguished. Upon closing, title to the land, comprising the former public road, vests in the body specified in the Schedule hereunder.

## DESCRIPTION

Parishes - Cargo, Barrajin; County - Ashburnham Land District - Molong; LGA - Cabonne

Road Closed: Lots 1-2 DP 1155666 File No: CL/00802

## SCHEDULE

On closing, the land within Lots 1-2 DP 1155666 remains vested in the State of New South Wales as Crown land.

## NOTIFICATION OF CLOSING OF A ROAD

In pursuance of the provisions of the *Roads Act 1993*, the road hereunder described is closed and the lands comprised therein cease to be public road and the rights of passage and access that previously existed in relation to the road is extinguished. Upon closing, title to the land, comprising the former public road, vests in the body specified in the Schedule hereunder.

The Hon Paul Toole, MP Minister for Lands and Forestry

## DESCRIPTION

Parishes - Neurea, Cardington, Eurimbula; County - Gordon Land District - Molong; LGA - Dubbo Regional, Cabonne Road Closed: Lot 1 DP 1234299, Lots 2-3 DP 1234300

File No: 15/09231

## SCHEDULE

On closing, the land within Lot 1 DP 1234299, Lots 2-3 DP 1234300 remains vested in the State of New South Wales as Crown land.

## NOTIFICATION OF CLOSING OF A ROAD

In pursuance of the provisions of the *Roads Act 1993*, the road hereunder described is closed and the lands comprised therein cease to be public road and the rights of passage and access that previously existed in relation to the road is extinguished. Upon closing, title to the land, comprising the former public road, vests in the body specified in the Schedule hereunder.

The Hon Paul Toole, MP Minister for Lands and Forestry

## DESCRIPTION

Parish - Clinton; County - Bathurst Land District - Orange; LGA - Cabonne

Road Closed: Lot 4 DP 1231380

File No: 15/08146

## SCHEDULE

On closing, the land within Lot 4 DP 1231380 remains vested in the State of New South Wales as Crown land.

## NOTIFICATION OF CLOSING OF A ROAD

In pursuance of the provisions of the *Roads Act 1993*, the road hereunder described is closed and the lands comprised therein cease to be public road and the rights of passage and access that previously existed in relation to the road is extinguished. Upon closing, title to the land, comprising the former public road, vests in the body specified in the Schedule hereunder.

## DESCRIPTION

Parish – Faithfull; County – Mitchell Land District – Narrandera; LGA – Narrandera

Road Closed: Lots 2-3 DP 1233653

File No: 17/05279

## SCHEDULE

On closing, the land within Lots 2-3 DP 1233653 becomes vested in the State of New South Wales as Crown Land. Council's reference: 17/00477

## NOTIFICATION OF CLOSING OF A ROAD

In pursuance of the provisions of the *Roads Act 1993*, the road hereunder described is closed and the lands comprised therein cease to be public road and the rights of passage and access that previously existed in relation to the road is extinguished. Upon closing, title to the land, comprising the former public road, vests in the body specified in the Schedule hereunder.

The Hon Paul Toole, MP Minister for Lands and Forestry

## DESCRIPTION

Parish - Buckinbong; County - Mitchell

Land District - Narrandera; LGA - Narrandera

Road Closed: Lot 5 DP 1233652

File No: 17/05281

## SCHEDULE

On closing, the land within Lot 5 DP 1233652 remains vested in the State of New South Wales as Crown land.

## NOTIFICATION OF CLOSING OF A ROAD

In pursuance of the provisions of the *Roads Act 1993*, the road hereunder described is closed and the lands comprised therein cease to be public road and the rights of passage and access that previously existed in relation to the road is extinguished. Upon closing, title to the land, comprising the former public road, vests in the body specified in the Schedule hereunder.

The Hon Paul Toole, MP Minister for Lands and Forestry

## DESCRIPTION

Parish - Norway; County - Westmoreland Land District - Lithgow; LGA - Oberon

Road Closed: Lot 8 DP 1234194

File No: 17/00030

## SCHEDULE

On closing, the land within Lot 8 DP 1234194 remains vested in the State of New South Wales as Crown land.

## NOTIFICATION OF CLOSING OF A ROAD

In pursuance of the provisions of the *Roads Act 1993*, the road hereunder described is closed and the lands comprised therein cease to be public road and the rights of passage and access that previously existed in relation to the road is extinguished. Upon closing, title to the land, comprising the former public road, vests in the body specified in the Schedule hereunder.

## DESCRIPTION

Parish - Gin Gin; County - Narromine Land District - Dubbo; LGA - Narromine

Road Closed: Lot 1 DP 1233013

File No: 16/08990

## SCHEDULE

On closing, the land within Lot 1 DP 1233013 remains vested in the State of New South Wales as Crown land.

## **NOWRA OFFICE**

## NOTICE OF PURPOSE OTHER THAN THE DECLARED PURPOSE PURSUANT TO SECTION 34A(2)(b) OF THE CROWN LANDS ACT 1989

Pursuant to section 34A(2)(b) of the *Crown Lands Act 1989*, the Crown reserve(s) specified in Column 2 of the Schedule is to be used or occupied under a relevant interest granted for the purpose(s) specified in Column 1 of the Schedule where such use or occupation is other than the declared purpose of the reserve

The Hon Paul Toole, MP Minister for Lands and Forestry

#### Schedule

Column 1	Column 2
environmental protection	Reserve No. 84430 Public Purpose: future public requirements Notified: 17 May 1963 File Reference: 17/09137 <b>Column 2</b>
	Reserve No. 755972 Public Purpose: future public requirements Notified: 29 June 2007 File Reference: 17/09137
	TAREF OFFICE

## **APPOINTMENT OF TRUST BOARD MEMBERS**

Pursuant to section 93 of the *Crown Lands Act 1989*, the persons whose names are specified in Column 1 of the Schedule hereunder are appointed, for the terms of office specified in that Column, as members of the trust board for the reserve trust specified opposite thereto in Column 2, which has been established and appointed as trustee of the reserve referred to opposite thereto in Column 3 of the Schedule.

#### The Hon Paul Toole, MP Minister for Lands and Forestry

Schould		
Column 1	Column 2	Column 3
Robert Ian Walsh (re-appointment) Grant Garry Coleman (new member)	Wingham Showground Trust	Dedication No. 610034 Public Purpose: showground
Peter William Fotheringham (new member)		Notified: 15 July 1884
Raelene Marshall (re-appointment)		File Reference: TE80R179-003
For a term commencing the date of this notice and expiring 23 May 2018.		

Schedule

## NOTICE OF PURPOSE OTHER THAN THE DECLARED PURPOSE PURSUANT TO SECTION 34A(2)(b) OF THE CROWN LANDS ACT 1989

Pursuant to section 34A(2)(b) of the *Crown Lands Act 1989*, the Crown reserve(s) specified in Column 2 of the Schedule is to be used or occupied under a relevant interest granted for the purpose(s) specified in Column 1 of the Schedule where such use or occupation is other than the declared purpose of the reserve

The Hon Paul Toole, MP Minister for Lands and Forestry

Schedule

Column 1	Column 2
footbridge landing/platform ramp sewerage pipeline	Reserve No. 35304 Public Purpose: harbour improvements Notified: 22 November 1902 File Reference: 17/02542
	Column 2 Reserve No. 1011708 Public Purpose: regional requirements Notified: 4 August 2006 File Reference: 17/02542

Notes: Existing reservations under the Crown Lands Act are not revoked.

Schedule

Column 1	Column 2
berthing area wharf	Reserve No. 1011970 Public Purpose: access and public requirements, tourism purposes and environmental and heritage conservation Notified: 28 July 2006 File Reference: 16/05728

Notes: Existing reservations under the Crown Lands Act are not revoked.

## WESTERN REGION OFFICE

## NOTICE OF PURPOSE OTHER THAN THE DECLARED PURPOSE PURSUANT TO SECTION 34A(2)(b) OF THE CROWN LANDS ACT 1989

Pursuant to section 34A(2)(b) of the *Crown Lands Act 1989*, the Crown reserve(s) specified in Column 2 of the Schedule is to be used or occupied under a relevant interest granted for the purpose(s) specified in Column 1 of the Schedule where such use or occupation is other than the declared purpose of the reserve

#### The Hon Paul Toole, MP Minister for Lands and Forestry

Schedule	
Column 1	Column 2
pipeline	Reserve No. 76141 Public Purpose: travelling stock Notified: 7 August 1953 File Reference: 13/00161

## Schedule

Column 1	Column 2
sporting event	Reserve No. 89180 Public Purpose: travelling stock Notified: 11 April 1974 File Reference: 16/05405

Column 1	Column 2
	Reserve No. 1013830
	Public Purpose: future public requirements
	Notified: 29 June 2007
	File Reference: 16/05405

## **Other Government Notices**

## **ASSOCIATIONS INCORPORATION ACT 2009**

Cancellation of Registration pursuant to Section 76

ERRATUM

THE NOTICE that appeared in the New South Wales Government Gazette No 101 of 15 September 2017, folio 5107-5110, cancelling the registration of DRUMMOYNE DISTRICT JUNIOR RUGBY UNION CLUB INCORPORATED, INC9892756, was published in error.

The above association remains an Incorporated Association under the Associations Incorporation Act 2009.

This notice corrects that error.

Dated this 20th day of September 2017.

Christine Gowland Delegate of the Commissioner NSW Fair Trading

## ASSOCIATIONS INCORPORATION ACT 2009

NOTICE UNDER SECTION 509(5) OF THE CORPORATIONS ACT 2001 AS APPLIED BY SECTION 64 OF THE ASSOCIATIONS INCORPORATION ACT 2009

Notice is hereby given that the Incorporated Association mentioned below will be deregistered when three months have passed after 25th August 2017.

PARKESBOURNE/MUMMEL LANDSCAPE GUARDIANS INCORPORATED INC9884970

Dated this 20th day of September 2017

C Gowland Delegate of the Secretary & Director Registry Services

## **ASSOCIATIONS INCORPORATION ACT 2009**

## NOTICE UNDER SECTION 509(5) OF THE CORPORATIONS ACT 2001 AS APPLIED BY SECTION 64 OF THE ASSOCIATIONS INCORPORATION ACT 2009

Notice is hereby given that the Incorporated Association mentioned below will be deregistered when three months have passed after 14th September 2017.

THE HUNTER INSTITUTE OF TECHNOLOGY ASSOCIATION INCORPORATED Y1621245

Dated this 20th day of September 2017

C Gowland Delegate of the Secretary & Director Registry Services

## **GEOGRAPHICAL NAMES ACT 1966**

PURSUANT to the provisions of Section 10 of the *Geographical Names Act 1966*, the Geographical Names Board has this day assigned the name listed hereunder as a geographical name.

Maybury Peace Park for a reserve located at Cessnock Road, Weston, in the Cessnock LGA.

The position and extent for this feature is recorded and shown within the Geographical Names Register of New South Wales. This information can be accessed through the Board's website at www.gnb.nsw.gov.au

NARELLE UNDERWOOD Chair Geographical Names Board PO Box 143 BATHURST NSW 2795

## **GEOGRAPHICAL NAMES ACT 1966**

PURSUANT to the provisions of Section 14 of the *Geographical Names Act 1966*, the Geographical Names Board hereby notifies that it has this day discontinued the name *Weston Peace Park* for a reserve located at Cessnock Road, Weston, in the Cessnock LGA.

The position and extent for this feature is recorded and shown within the Geographical Names Register of New South Wales. This information can be accessed through the Board's website at www.gnb.nsw.gov.au

NARELLE UNDERWOOD Chair Geographical Names Board PO Box 143 BATHURST NSW 2795

## HEALTH ADMINISTRATION ACT 1982 LAND ACQUISITION (JUST TERMS COMPENSATION) ACT 1991

## ERRATUM

Notice of Acquisition of Land by Compulsory Process pursuant to the *Land Acquisition (Just Terms Compensation) Act 1991* for the purposes of the *Health Administration Act 1982*, appearing the New South Wales Government Gazette No. 67 dated 23 June 2017 (Folio 3009 - 3010) is hereby amended by replacing "ALL THAT piece or parcel of land situated at Lidcombe in the Shire of Auburn, Parish of Liberty Plains and County of Cumberland, comprising Lot 100 in Deposited Plan 1232854, being the whole of the land in Folio Identifier 100/ 1232854" in the Schedule, Folio 3010, under the heading "Lidcombe" with "ALL THAT piece or parcel of land situated at Lidcombe of Liberty Plains and County of Cumberland, being Lot 100 in Deposited Plan 1232854, being the whole of the land in Folio Identifier 100/ 1232854" in the Schedule, Folio 3010, under the heading "Lidcombe" with "ALL THAT piece or parcel of land situated at Lidcombe in the Shire of Auburn, Parish of Liberty Plains and County of Cumberland, being Lot 100 in Plan of Acquisition Deposited Plan 1232854 and being part of the land comprised in Lot 2 Deposited Plan 850697, described as Folio Identifier 2/850697.

Signed at Sydney this 19th day of September 2017

BRYSON WILSON, Manager, Asset Services New South Wales Ministry of Health A duly authorised delegate of the Health Administration Corporation

## MENTAL HEALTH ACT 2007

Section 109

Declaration of mental health facility

I, SUSAN PEARCE, Acting Secretary of the NSW Ministry of Health, pursuant to section 109 of the *Mental Health Act 2007*, and section 43 of the *Interpretation Act 1987*, DO HEREBY:

(a) REVOKE the Order published in the NSW Government Gazette No. 45 of 24 April 2008, declaring certain premises of Concord Hospital to be a mental health facility in accordance with section 109 of the *Mental Health Act 2007*; and

(b) DECLARE the following premises to be a declared mental health facility for the purposes of the *Mental Health Act 2007*:

**Concord Centre for Mental Health**, situated at Concord Repatriation General Hospital Campus, Hospital Road, Concord NSW 2139, and comprising the following units:

- Unit 1 BROUGHTON, located at Buildings 101, 102, and 103
- Unit 2 KIRKBRIDE, located at Building 104
- Unit 3 WALKER, located at Building 105
- Unit 4 NORTON, located at Building 107
- Unit 5 McKAY, located at Building 108
- Unit 6 MANNING & MANNING EAST, located at Building 110
- Unit 7 JARA, located at Buildings 111 and 112
- Mental Health Admissions Office, located at Building 109
- **RIVERSIDE Patient Therapies Centre**, located at Building 106; and

(c) DECLARE this facility to be designated as a "mental health assessment and inpatient treatment" facility.

Signed, this 8th day of September 2017

Susan Pearce Acting Secretary

## **MENTAL HEALTH ACT 2007**

Section 109

Declaration of mental health facility

I, SUSAN PEARCE, Acting Secretary of the NSW Ministry of Health, pursuant to section 109 of the *Mental Health Act 2007*, and section 43 of the *Interpretation Act 1987*, DO HEREBY:

(a) REVOKE the Order published in the NSW Government Gazette No. 58 of 19 March 2004, declaring the Hall Ward of The Royal Alexandra Hospital for Children to be a hospital in accordance with section 208 of the *Mental Health Act 1990*; and

(b) DECLARE the following premises of the Children's Hospital Westmead to be a declared mental health facility in accordance with section 109 of the *Mental Health Act 2007*:

• Hall Ward, located on the Children's Hospital Westmead Campus at Level 1, Main Building, Corner of Hawkesbury Road and Hainsworth Street, Westmead, NSW 2145; and

(c) DECLARE this facility to be designated as a "mental health assessment and inpatient treatment" facility.

Signed, this 8th day of September 2017

Susan Pearce Acting Secretary

## MENTAL HEALTH ACT 2007

Section 109

Variation to the declaration of mental health facility

I, SUSAN PEARCE, Acting Secretary of the NSW Ministry of Health, pursuant to section 109 of the *Mental Health Act 2007*, and section 43 of the *Interpretation Act 1987*, DO HEREBY:

a) VARY the Order made pursuant to section 109 of the *Mental Health Act 2007*, published in the NSW Government Gazette No. 169 of 16 November 2007, page 8562, declaring certain premises to be declared mental health facilities, by removing the entry "Inner City Mental Health Service" and the corresponding address "Darlinghurst Community Health Centre, 299 Forbes Street, Darlinghurst NSW 2010"; and

b) DECLARE the **Inner City Mental Health Service**, situated at the O'Brien Centre, St Vincent's Hospital Campus, 390 Victoria Street, Darlinghurst NSW 2010, to be a declared mental health facility under section 109 of the *Mental Health Act 2007*; and

c) DECLARE this facility to be designated in the class of facilities known as "**community or health care agency class**" for the purposes of section 109 (2)(a); and

d) RESTRICT the facility to the provision of services and performance of functions necessary for, or associated with, the administration or management of community treatment orders under the following provisions of the *Mental Health Act 2007*:

i. Part 3 of Chapter 3 (except for sections 61, 61A, 62 and 63);

ii. Chapter 4; and

iii. Chapter 5 (except for sections 111 and 112 and Division 2 of Part 2).

Signed, this 8th day of September 2017

Susan Pearce Acting Secretary

## MENTAL HEALTH ACT 2007

Section 109

#### Declaration of mental health facility

I, SUSAN PEARCE, Acting Secretary of the NSW Ministry of Health, pursuant to section 109 of the *Mental Health Act 2007*, and section 43 of the *Interpretation Act 1987*, DO HEREBY:

(a) REVOKE the Order published in the NSW Government Gazette No. 132 of 30 September 1994, declaring certain premises of Albury Base Hospital to be a hospital in accordance with section 208 of the *Mental Health Act 1990*; and

(b) DECLARE the following premises of **Albury Base Hospital** to be a declared mental health facility in accordance with section 109 of the *Mental Health Act 2007*:

• Nolan House, located on Level 2 of Block D at Albury Base Hospital, 201 Borella Road, Albury, NSW 2640; and

(c) DECLARE this facility to be designated as a "mental health assessment and inpatient treatment" facility.

Signed, this 8th day of September 2017

Susan Pearce Acting Secretary

## MENTAL HEALTH ACT 2007

Section 109

Declaration of mental health facility

I, SUSAN PEARCE, Acting Secretary of the NSW Ministry of Health, pursuant to section 109 of the *Mental Health Act 2007* and section 43 of the *Interpretation Act 1987*, DO HEREBY:

(a) REVOKE the Order published in the NSW Government Gazette No. 105 of 14 November 2014, declaring certain premises of the Royal Prince Alfred Hospital to be a declared mental health facility in accordance with section 109 of the *Mental Health Act 2007*; and

(b) DECLARE the following premises to be a declared mental health facility for the purposes of the *Mental Health Act 2007*:

**Professor Marie Bashir Centre**, situated at Building 11, Royal Prince Alfred Hospital Campus, 67-73 Missenden Road, Camperdown NSW 2050, and comprising the following units:

- Missenden Assessment Unit, Ground Floor
- Missenden Short Stay Unit, Ground Floor
- Missenden Therapies Unit, Ground Floor
- Missenden Acute Unit, Third Floor
- Missenden High Dependency Unit, Fourth Floor
- **Peter Beumont Unit**, Fifth Floor

(c) DECLARE this facility to be designated as a "mental health assessment and inpatient treatment" facility.

Signed, this 8th day of September 2017

Susan Pearce Acting Secretary

## MENTAL HEALTH ACT 2007

Section 109

## Declaration of mental health facility

I, SUSAN PEARCE, Acting Secretary of the NSW Ministry of Health, pursuant to section 109 of the *Mental Health Act 2007*, and section 43 of the *Interpretation Act 1987*, DO HEREBY:

(a) REVOKE the Order published in the NSW Government Gazette No. 64 of 29 May 2013, declaring certain premises of Sydney Children's Hospital Randwick to be a mental health facility in accordance with section 109 of the *Mental Health Act 2007*; and

(b) DECLARE the following premises of **Sydney Children's Hospital Randwick** to be a declared mental health facility for the purposes of section 109 of the *Mental Health Act 2007*:

• Saunders Unit, located on the Sydney Children's Hospital Randwick Campus at Ward C3SW, Level 3, Ainsworth Building, Sydney Children's Hospital, High Street, Randwick, NSW 2031; and

(c) DECLARE this facility to be designated as a "mental health assessment and inpatient treatment" facility.

Signed, this 8th day of September 2017

Susan Pearce Actring Secretary

## MENTAL HEALTH ACT 2007

Section 109

## Declaration of mental health facility

I, SUSAN PEARCE, Acting Secretary of the NSW Ministry of Health, pursuant to section 109 of the *Mental Health Act 2007*, and section 43 of the *Interpretation Act 1987*, DO HEREBY:

(a) REVOKE the Order published in the NSW Government Gazette No. 91 of 24 July 1992, declaring certain premises of St Joseph's Hospital, Auburn to be a hospital for the purposes of section 208 of the *Mental Health Act 1990*; and

(b) DECLARE the following premises to be a declared mental health facility for the purposes of section 109 of the *Mental Health Act 2007*:

## St Joseph's Hospital Campus, 2a Normanby Road, Auburn NSW 2144, comprising the following units:

- **Psychogeriatric Unit**, located in Block D off Mona Street
- Neuropsychiatry Huntington's Unit, located in Block I off Normandy Road; and

(c) DECLARE this facility to be designated as a "mental health assessment and inpatient treatment" facility.

Signed, this 8th day of September 2017

Susan Pearce Acting Secretary

## MENTAL HEALTH ACT 2007

Section 109

## Declaration of mental health facility

I, SUSAN PEARCE, Acting Secretary of the NSW Ministry of Health, pursuant to section 109 of the *Mental Health Act 2007*, and section 43 of the *Interpretation Act 1987*, DO HEREBY:

(a) REVOKE the Order published in the NSW Government Gazette No. 13 of 27 January 2006, declaring certain premises of St Vincent's Hospital, Darlinghurst, to be a hospital for the purposes of section 208 of the *Mental Health Act 1990*; and

(b) DECLARE the following premises to be a declared mental health facility for the purposes of section 109 the *Mental Health Act 2007*:

## St Vincent's Hospital Campus, 390 Victoria Street, Darlinghurst NSW 2010, comprising the following units:

- Caritas Centre, located on Level 5 of the O'Brien Centre, off Burton Street; and
- St Vincent's Psychiatric Emergency Care Centre, located on the Ground Floor of the Public Hospital, off Victoria Street; and

(c) DECLARE this facility to be designated as a "mental health assessment and inpatient treatment" facility.

Signed, this 8th day of September 2017

Susan Pearce Acting Secretary

## PASSENGER TRANSPORT ACT 2014

Section 39

#### Transport for NSW

NSW Trains Coach Routes 771 and 772 Passengers Between Bemboka and Bega Passenger Service Contract Exemption Order

I, Timothy Reardon, Secretary of the Department of Transport, on behalf of Transport for NSW, under section 39(4) of the *Passenger Transport Act 2014* exempt a public passenger service satisfying the description below from the requirement to be operated under the authority of a passenger service contract.

## Description of public passenger service

The following public passenger service by bus conducted according to regular routes and timetables or according to regular routes and at regular intervals:

(i) Coach Route 771 from Canberra to Eden; and

(ii) Coach Route 772 from Eden to Canberra;

operated under contract with NSW Trains, subject to the following condition.

## Condition

The exemption only applies to the extent of enabling the carriage of passengers between Bemboka and Bega (in either direction).

## Publication

This Order is required to be published in the Gazette.

## **Date of Effect and Termination**

This Order takes effect on the date it is published in the Gazette and will continue in force until revoked.

This Order may be revoked at any time by Transport for NSW.

Timothy Reardon Secretary

Date: 11/9/2017

## SURVEYING AND SPATIAL INFORMATION ACT 2002

Restoration of Name to the Register of Surveyors

PURSUANT to the provisions of the *Surveying and Spatial Information Act 2002*, Section 10A (3), the undermentioned Land Surveyors has been restored to the Register of Surveyors.

Name	Date of Original Registration	Removal Date	Restoration Date
BOXALL Roger	20 March 1972	01 September 2017	15 Sep 2017
HOMANN Paul Anthony	14 September 1984	01 September 2017	20 Sep 2017
KEMP Alastair Douglas	25 September 1989	01 September 2017	01 Sep 2017
MORGAN Michael John	01 April 1980	01 September 2017	12 Sep 2017
TREASURE David John	15 November 2016	01 September 2017	19 Sep 2017

Narelle Underwood President

Michael Spiteri Registrar

## SURVEYING AND SPATIAL INFORMATION ACT 2002

Restoration of Name to the Register of Surveyors

PURSUANT to the provisions of the *Surveying and Spatial Information Act 2002*, Section 10A (3), the undermentioned Mining Surveyors (Unrestricted) has been restored to the Register of Surveyors.

Name	Date of Original Registration	Removal Date	Restoration Date
MCDONELL Shaun Anthony	25 September 2003	01 September 2017	14 Sep 2017
Narelle Underwood President			

Michael Spiteri Registrar

## SURVEYING AND SPATIAL INFORMATION ACT 2002

Restoration of Name to the Register of Surveyors

PURSUANT to the provisions of the *Surveying and Spatial Information Act 2002*, Section 10A (3), the undermentioned Land Surveyors has been restored to the Register of Surveyors.

Name	Date of Original	Removal	Restoration
	Registration	Date	Date
NAEBKHIL Ahmed Samim	18 November 2010	01 September 2017	20 September 2017

Narelle Underwood President

Michael Spiteri Registrar

## **TRANSPORT ADMINISTRATION ACT 1988**

## LAND ACQUISITION (JUST TERMS COMPENSATION) ACT 1991

Notice of Compulsory Acquisition of Land in the Local Government Area of Sydney

Transport for NSW by its delegate declares, with the approval of His Excellency the Governor, that the land described in the schedule below is acquired by compulsory process under the provisions of the *Land Acquisition* (Just Terms Compensation) Act 1991 as authorised by clause 11 of Schedule 1 of the Transport Administration Act 1988 for the purposes of the Transport Administration Act 1988.

TOM GELLIBRAND Deputy Program Director Metro Product and Integration | Sydney Metro Transport for NSW

### SCHEDULE

All that piece of land situated in the Local Government Area of Sydney, Parish of St James and County of Cumberland, comprising Lot 1 Deposited Plan 260232, being the whole of the land in Certificate of Title Folio Identifier 1/260232, said to be in the ownership of Transport for NSW ABN 18 804 239 602, **but excluding from the acquisition**:

- Dealing V75456 Right of way 1 metre wide affecting part of the land shown as proposed right of way 1 wide in DP 630767;
- Dealing V75456 Easement for electricity purposes affecting the part(s) of the land shown as proposed easement for electricity purposes over existing CO2 0.03 drain pipe in DP630767;
- Dealing V75456 Easement for electricity purposes variable width shown as proposed easement for electricity purposes variable width in DP630767; and

Dealing V75456 – Easement for electricity purposes affecting the part(s) of the land shown as proposed easement for electricity purposes over existing pit and line of ducts in DP630767.

(Transport for NSW Document Number: SM-17-00024762)

## **TRANSPORT ADMINISTRATION ACT 1988**

## LAND ACQUISITION (JUST TERMS COMPENSATION) ACT 1991

Notice of Compulsory Acquisition of Land in the Local Government Area of Sydney

Transport for NSW by its delegate declares, with the approval of His Excellency the Governor, that the interest in land described in the schedule below is acquired by compulsory process under the provisions of the *Land Acquisition (Just Terms Compensation) Act 1991* as authorised by clause 11 of Schedule 1 of the *Transport Administration Act 1988* for the purposes of the *Transport Administration Act 1988*.

TOM GELLIBRAND Deputy Program Director Metro Product and Integration | Sydney Metro Transport for NSW

## **SCHEDULE 1**

All that piece of land situated in the Local Government Area of Sydney, Parish of St James and County of Cumberland, comprising Lot 1 in DP1103195 and Lot 2 in DP1103195 being the whole of land in Auto-Consol 10684-174 said to be in the ownership of Transport for NSW ABN 18 804 239 602, but **excluding from the acquisition**:

- Covenant C594135 covenant affecting the land shown in DP110109.
- Easement F822764 easement for railway purposes affecting the parts of the undersurface of the land as shown in plan with and more fully described in Resumption F822764.
- DP1036292 Right of footway (A) affecting the part of Lot 1 in DP1103195 shown so burdened in DP1036292.
- DP1036292 Easement to permit encroaching structure to remain and easement for support appurtenant to DP110109 (B).
- DP1036292 Easement to permit encroaching structure to remain and right of access (C) appurtenant to DP110109.
- DP1036292 Right of footway (D) affecting the part of Lot 1 in DP1103195 shown so burdened in DP1036292.
- DP1036292 Right of footway (E) appurtenant to Lot 1 in DP1103195.
- Unregistered Sublease dated 31 March 2011 from Caglar Pty Ltd ACN 147 841 389 to Robert Reitano of Room 1, Level 15, 39 Martin Place, Sydney. Expires 30 July 2021.
- Unregistered Sublease dated 1 March 2014 from Caglar Pty Ltd ACN 147 841 389 to Peter Leigh Dodson of Room 2, Level 15, 39 Martin Place, Sydney. Expires 30 July 2021.
- Unregistered Sublease dated 5 May 2011 from Caglar Pty Ltd ACN 147 841 389 to Lachlan David Robison of Room 3, Level 15, 39 Martin Place, Sydney. Expires 30 July 2021.
- Unregistered Sublease dated 31 March 2011 from Caglar Pty Ltd ACN 147 841 389 to Peteris Ginters of Room 4, Level 15, 39 Martin Place, Sydney. Expires 30 July 2021.
- Unregistered Sublease dated 3 March 2015 from Caglar Pty Ltd ACN 147 841 389 to Geoffrey Robert Simpson of Room 5, Level 15, 39 Martin Place, Sydney. Expires 30 July 2021.
- Unregistered Sublease dated 26 July 2011 from Caglar Pty Ltd ACN 147 841 389 to Timothy Reilly of Room 6, Level 15, 39 Martin Place, Sydney. Expires 30 July 2021.
- Unregistered Sublease dated 26 July 2011 from Caglar Pty Ltd ACN 147 841 389 to Erik William Young of Room 7, Level 15, 39 Martin Place, Sydney. Expires 30 July 2021.
- Unregistered Sublease dated 1 March 2015 from Caglar Pty Ltd ACN 147 841 389 to Mark Fraser Fozzard and Lauren Rebecca Smith of Room 8, Level 15, 39 Martin Place, Sydney. Expires 30 July 2021.

- Unregistered Sublease dated 4 February 2014 from Caglar Pty Ltd ACN 147 841 389 to Gregory John Stanton of Room 9, Level 15, 39 Martin Place, Sydney. Expires 30 July 2021.
- Unregistered Sublease dated 26 July 2011 from Caglar Pty Ltd ACN 147 841 389 to Anthony John Joseph Renshaw of Room 10, Level 15, 39 Martin Place, Sydney. Expires 30 July 2021.
- Unregistered Sublease dated 11 March 2013 from Caglar Pty Ltd ACN 147 841 389 to Larissa Andelman of Room 11, Level 15, 39 Martin Place, Sydney. Expires 30 July 2021.
- Unregistered Sublease dated 8 November 2012 from Caglar Pty Ltd ACN 147 841 389 to Jennifer Ellen Stuckey-Clarke of Rooms 12 and 13, Level 15, 39 Martin Place, Sydney. Expires 30 July 2021.
- Unregistered and undated Sublease from Caglar Pty Ltd ACN 147 841 389 to Clive Andreas Evatt of Room 14, Level 15, 39 Martin Place, Sydney. Expires 30 July 2021.
- Unregistered Sublease dated 26 July 2011 from Caglar Pty Ltd ACN 147 841 389 to Dennis Isaac Epstein of Room 15, Level 15, 39 Martin Place, Sydney. Expires 30 July 2021.
- Unregistered and undated Sublease from Caglar Pty Ltd ACN 147 841 389 to Geoffrey Irvine Foster of Room 16, Level 15, 39 Martin Place, Sydney. Expires 30 July 2021.
- Unregistered Sublease dated 1 September 2014 from Caglar Pty Ltd ACN 147 841 389 to Gustavo & Co. Pty Ltd ACN 156 224 930 of Room 17, Level 15, 39 Martin Place, Sydney. Expires 30 July 2021.
- Unregistered and undated Sublease from Caglar Pty Ltd ACN 147 841 389 to Ross Gerard Hanrahan of Room 18, Level 15, 39 Martin Place, Sydney. Expires 30 July 2021.
- Unregistered Sublease dated 18 November 2011 from Caglar Pty Ltd ACN 147 841 389 to Bruce Robert Adam of Room 19, Level 15, 39 Martin Place, Sydney. Expires 30 July 2021.
- Unregistered Sublease dated 1 September 2014 from Caglar Pty Ltd ACN 147 841 389 to George Lucarelli of Room 20, Level 15, 39 Martin Place, Sydney. Expires 30 July 2021.
- Unregistered Sublease dated 26 July 2011 from Caglar Pty Ltd ACN 147 841 389 to Martin Joseph Claridge of Room 21, Level 15, 39 Martin Place, Sydney. Expires 30 July 2021.
- Unregistered Sublease dated 26 July 2011 from Caglar Pty Ltd ACN 147 841 389 to Andrew Phillip Joseph of Room 22, Level 15, 39 Martin Place, Sydney. Expires 30 July 2021.
- Unregistered Sublease dated 26 July 2011 from Caglar Pty Ltd ACN 147 841 389 to David Marks of Room 23 (also referred to as Room 25), Level 15, 39 Martin Place, Sydney. Expires 30 July 2021.
- Unregistered Sublease dated 26 July 2011 from Caglar Pty Ltd ACN 147 841 389 to Charles Warwick Robinson of Room 24, Level 15, 39 Martin Place, Sydney. Expires 30 July 2021.
- Unregistered Sublease dated 26 July 2011 from Caglar Pty Ltd ACN 147 841 389 to Paul Stanley Jones of Room 25, Level 15, 39 Martin Place, Sydney. Expires 30 July 2021.
- Licence Agreement dated 16 September 2016 from Caglar Pty Ltd ACN 147 841 389 to Michael Adamo of Reader's Room Number 6, Level 15, 39 Martin Place, Sydney.

(Transport for NSW Document Number: SM-17-00000724)



#### **PRACTICE NOTE SC EQ 6**

#### Supreme Court Equity Division – Cross-Border Insolvency: Cooperation with Foreign Courts or Foreign Representatives

The *Cross-Border Insolvency Act 2008* (Cth) (the Act) provides in s 6 that, subject to the Act, the *Model Law on Cross-Border Insolvency* of the United Nations Commission on International Trade Law (UNCITRAL) (the Model Law), with the modifications set out in Pt 2 of the Act, has the force of law in Australia. The English text of the Model Law is set out in Schedule 1 to the Act.

Chapter IV of the Model Law, comprising Articles 25–27, provides for cooperation with foreign courts and foreign representatives in the cross-border insolvency matters that are referred to in Article 1 of the Model Law.

Articles 25 and 27 of the Model Law, as modified by s 11 of the Act, and as presently relevant, provide:

#### Article 25

Cooperation and direct communication between [this Court] and foreign courts or foreign representatives

- 1. In matters referred to in article 1, **the court shall cooperate** to the maximum extent possible with foreign courts or foreign representatives, either directly or through a registered liquidator (within the meaning of s 5-5 of the Insolvency Practice Schedule (Corporations)).
- 2. The court is entitled to communicate directly with, or to request information or assistance directly from, foreign courts or foreign representatives.

#### Article 27

Forms of cooperation

Cooperation referred to in [Article 25] may be implemented by any appropriate means, including:

- (a) Appointment of a person or body to act at the direction of the court;
- (b) Communication of information by any means considered appropriate by the court;
- (c) Coordination of the administration and supervision of the debtor's assets and affairs;
- (d) Approval or implementation by courts of agreements concerning the coordination of proceedings;
- (e) Coordination of concurrent proceedings regarding the same debtor;
- (f) [The enacting State may wish to list additional forms or examples of cooperation].

[Section 18 of the Act provides that no additional forms or examples of cooperation are added.]

The form or forms of cooperation appropriate to each particular case will depend on the circumstances of that case.

Cooperation between the Court and a foreign court or foreign representative under Article 25 will generally occur within a framework or protocol that has previously been approved by the Court, and is known to the parties, in the particular proceeding. Ordinarily it will be the parties who will draft the framework or protocol. In doing so, the parties should have regard to:

- the Guidelines Applicable to Court-to-Court Communication in Cross-Border Cases published by The American Law Institute and The International Insolvency Association available at <a href="http://iiiglobal.org">http://iiiglobal.org</a>; and
- the UNCITRAL Practice Guide on Cross-Border Insolvency Cooperation available at <a href="http://www.uncitral.org">http://www.uncitral.org</a>.

The Court participated in the inaugural meeting of the Judicial Insolvency Network in Singapore (October 2016) which produced Guidelines for Communication and Cooperation between Courts in Cross-Border Insolvency Matters (JIN Guidelines) for consideration by the relevant jurisdictions. The JIN Guidelines are intended to facilitate communication and cooperation between Courts in cross-border insolvency matters and have since been adopted by several jurisdictions including Bermuda, the British Virgin Islands, Delaware (USA), England and Wales, Singapore and the Southern District of New York (USA). The Court adopts the JIN Guidelines (**attached** to this Practice Note) and (subject to applicable rules of substantive and procedural law and to hearing any interested party in a particular case) will be guided by them in cases involving cross-border insolvency or restructuring of one or more companies situated in different jurisdictions. This position is adopted on an interim basis and pending consideration by the Council of Chief Justices of any further amendments to the uniform Corporations Rules and this Practice Note in respect of the JIN Guidelines.

TFBATHURSTAC Chief Justice of New South Wales 15 September 2017

## **Related information**

Practice Note SC Gen 1 Supreme Court - Application of Practice Notes Practice Note SC Eq 1 Supreme Court Equity Division - Case management Practice Note SC Eq 4 Supreme Court Equity Division – Corporations List

## **Amendment history**

15 September 2017: This Practice Note replaces the previous version of SC Eq 6 that was issued on 11 March 2009.

11 March 2009: This Practice Note was issued and commenced on 11 March 2009.

## GUIDELINES FOR COMMUNICATION AND COOPERATION BETWEEN COURTS IN CROSS-BORDER INSOLVENCY MATTERS

#### INTRODUCTION

- A. The overarching objective of these Guidelines is to improve in the interests of all stakeholders the efficiency and effectiveness of cross-border proceedings relating to insolvency or adjustment of debt opened in more than one jurisdiction ("Parallel Proceedings") by enhancing coordination and cooperation amongst courts under whose supervision such proceedings are being conducted. These Guidelines represent best practice for dealing with Parallel Proceedings.
- B. In all Parallel Proceedings, these Guidelines should be considered at the earliest practicable opportunity.
- C. In particular, these Guidelines aim to promote:
  - (i) the efficient and timely coordination and administration of Parallel Proceedings;
  - (ii) the administration of Parallel Proceedings with a view to ensuring relevant stakeholders' interests are respected;
  - (iii) the identification, preservation, and maximisation of the value of the debtor's assets, including the debtor's business;
  - (iv) the management of the debtor's estate in ways that are proportionate to the amount of money involved, the nature of the case, the complexity of the issues, the number of creditors, and the number of jurisdictions involved in Parallel Proceedings;
  - (v) the sharing of information in order to reduce costs; and
  - (vi) the avoidance or minimisation of litigation, costs, and inconvenience to the parties<sup>1</sup> in Parallel Proceedings.
- D. These Guidelines should be implemented in each jurisdiction in such manner as the jurisdiction deems fit<sup>2</sup>.
- E. These Guidelines are not intended to be exhaustive and in each case consideration ought to be given to the special requirements in that case.
- F. Courts should consider in all cases involving Parallel Proceedings whether and how to implement these Guidelines. Courts should encourage and where necessary direct, if they have the power to do so, the parties to make the necessary applications to the court to facilitate such implementation by a protocol or order derived from these Guidelines, and encourage them to act so as to promote the objectives and aims of these Guidelines wherever possible.

<sup>&</sup>lt;sup>1</sup> The term "parties" when used in these Guidelines shall be interpreted broadly.

<sup>&</sup>lt;sup>2</sup> Possible modalities for the implementation of these Guidelines include practice directions and commercial guides.

#### ADOPTION & INTERPRETATION

<u>Guideline 1</u>: In furtherance of paragraph F above, the courts should encourage administrators in Parallel Proceedings to cooperate in all aspects of the case, including the necessity of notifying the courts at the earliest practicable opportunity of issues present and potential that may (a) affect those proceedings; and (b) benefit from communication and coordination between the courts. For the purpose of these Guidelines, "administrator" includes a liquidator, trustee, judicial manager, administrator in administration proceedings, debtor-in-possession in a reorganisation or scheme of arrangement, or any fiduciary of the estate or person appointed by the court.

<u>Guideline 2</u>: Where a court intends to apply these Guidelines (whether in whole or in part and with or without modification) in particular Parallel Proceedings, it will need to do so by a protocol or an order<sup>3</sup>, following an application by the parties or pursuant to a direction of the court if the court has the power to do so.

<u>Guideline 3</u>: Such protocol or order should promote the efficient and timely administration of Parallel Proceedings. It should address the coordination of requests for court approvals of related decisions and actions when required and communication with creditors and other parties. To the extent possible, it should also provide for timesaving procedures to avoid unnecessary and costly court hearings and other proceedings.

<u>Guideline 4</u>: These Guidelines when implemented are not intended to:

- (i) interfere with or derogate from the jurisdiction or the exercise of jurisdiction by a court in any proceedings including its authority or supervision over an administrator in those proceedings;
- (ii) interfere with or derogate from the rules or ethical principles by which an administrator is bound according to any applicable law and professional rules;
- (iii) prevent a court from refusing to take an action that would be manifestly contrary to the public policy of the jurisdiction; or
- (iv) confer or change jurisdiction, alter substantive rights, interfere with any function or duty arising out of any applicable law, or encroach upon any applicable law.

<u>Guideline 5</u>: For the avoidance of doubt, a protocol or order under these Guidelines is procedural in nature. It should not constitute a limitation on or waiver by the court of any powers, responsibilities, or authority or a substantive determination of any matter in controversy before the court or before the other court or a waiver by any of the parties of any of their substantive rights and claims.

<u>Guideline 6</u>: In the interpretation of these Guidelines or any protocol or order under these Guidelines, due regard shall be given to their international origin and to the need to promote good faith and uniformity in their application.

<sup>&</sup>lt;sup>3</sup> In the normal case, the parties will agree on a protocol derived from these Guidelines and obtain the approval of each court in which the protocol is to apply.

## COMMUNICATION BETWEEN COURTS

<u>Guideline 7</u>: A court may receive communications from a foreign court and may respond directly to them. Such communications may occur for the purpose of the orderly making of submissions and rendering of decisions by the courts, and to coordinate and resolve any procedural, administrative or preliminary matters relating to any joint hearing where Annexure A is applicable. Such communications may take place through the following methods or such other method as may be agreed by the two courts in a specific case:

- (i) Sending or transmitting copies of formal orders, judgments, opinions, reasons for decision, endorsements, transcripts of proceedings or other documents directly to the other court and providing advance notice to counsel for affected parties in such manner as the court considers appropriate.
- (ii) Directing counsel or other appropriate person to transmit or deliver copies of documents, pleadings, affidavits, briefs or other documents that are filed or to be filed with the court to the other court in such fashion as may be appropriate and providing advance notice to counsel for affected parties in such manner as the court considers appropriate.
- (iii) Participating in two-way communications with the other court, by telephone or video conference call or other electronic means, in which case Guideline 8 should be considered.

<u>Guideline 8</u>: In the event of communications between courts, other than on administrative matters, unless otherwise directed by any court involved in the communications whether on an *ex parte* basis or otherwise, or permitted by a protocol, the following shall apply:

- (i) In the normal case, parties may be present.
- (ii) If the parties are entitled to be present, advance notice of the communications shall be given to all parties in accordance with the rules of procedure applicable in each of the courts to be involved in the communications.
- (iii) The communications between the courts shall be recorded and may be transcribed. A written transcript may be prepared from a recording of the communications that, with the approval of each court involved in the communications, may be treated as the official transcript of the communications.
- (iv) Copies of any recording of the communications, of any transcript of the communications prepared pursuant to any direction of any court involved in the communications, and of any official transcript prepared from a recording may be filed as part of the record in the proceedings and made available to the parties and subject to such directions as to confidentiality as any court may consider appropriate.
- (v) The time and place for communications between the courts shall be as directed by the courts. Personnel other than judges in each court may communicate with each other to establish appropriate arrangements for the communications without the presence of the parties.

<u>Guideline 9</u>: A court may direct that notice of its proceedings be given to parties in proceedings in another jurisdiction. All notices, applications, motions, and other materials served for purposes of the proceedings before the court may be ordered to be provided to such other parties by making such materials available electronically in a publicly accessible system or by facsimile transmission, certified or registered mail or delivery by courier, or in such other manner as may be directed by the court in accordance with the procedures applicable in the court.

## APPEARANCE IN COURT

<u>Guideline 10</u>: A court may authorise a party, or an appropriate person, to appear before and be heard by a foreign court, subject to approval of the foreign court to such appearance.

<u>Guideline 11</u>: If permitted by its law and otherwise appropriate, a court may authorise a party to a foreign proceeding, or an appropriate person, to appear and be heard by it without thereby becoming subject to its jurisdiction.

## CONSEQUENTIAL PROVISIONS

<u>Guideline 12</u>: A court shall, except on proper objection on valid grounds and then only to the extent of such objection, recognise and accept as authentic the provisions of statutes, statutory or administrative regulations, and rules of court of general application applicable to the proceedings in other jurisdictions without further proof. For the avoidance of doubt, such recognition and acceptance does not constitute recognition or acceptance of their legal effect or implications.

<u>Guideline 13</u>: A court shall, except upon proper objection on valid grounds and then only to the extent of such objection, accept that orders made in the proceedings in other jurisdictions were duly and properly made or entered on their respective dates and accept that such orders require no further proof for purposes of the proceedings before it, subject to its law and all such proper reservations as in the opinion of the court are appropriate regarding proceedings by way of appeal or review that are actually pending in respect of any such orders. Notice of any amendments, modifications, extensions, or appellate decisions with respect to such orders shall be made to the other court(s) involved in Parallel Proceedings, as soon as it is practicable to do so.

<u>Guideline 14</u>: A protocol, order or directions made by a court under these Guidelines is subject to such amendments, modifications, and extensions as may be considered appropriate by the court, and to reflect the changes and developments from time to time in any Parallel Proceedings. Notice of such amendments, modifications, or extensions shall be made to the other court(s) involved in Parallel Proceedings, as soon as it is practicable to do so.

## ANNEXURE A (JOINT HEARINGS)

Annexure A to these Guidelines relates to guidelines on the conduct of joint hearings. Annexure A shall be applicable to, and shall form a part of these Guidelines, with respect to courts that may signify their assent to Annexure A from time to time. Parties are encouraged to address the matters set out in Annexure A in a protocol or order.

#### ANNEXURE A: JOINT HEARINGS

A court may conduct a joint hearing with another court. In connection with any such joint hearing, the following shall apply, or where relevant, be considered for inclusion in a protocol or order:

- (i) The implementation of this Annexure shall not divest nor diminish any court's respective independent jurisdiction over the subject matter of proceedings. By implementing this Annexure, neither a court nor any party shall be deemed to have approved or engaged in any infringement on the sovereignty of the other jurisdiction.
- (ii) Each court shall have sole and exclusive jurisdiction and power over the conduct of its own proceedings and the hearing and determination of matters arising in its proceedings.
- (iii) Each court should be able simultaneously to hear the proceedings in the other court. Consideration should be given as to how to provide the best audio-visual access possible.
- (iv) Consideration should be given to coordination of the process and format for submissions and evidence filed or to be filed in each court.
- (v) A court may make an order permitting foreign counsel or any party in another jurisdiction to appear and be heard by it. If such an order is made, consideration needs to be given as to whether foreign counsel or any party would be submitting to the jurisdiction of the relevant court and/or its professional regulations.
- (vi) A court should be entitled to communicate with the other court in advance of a joint hearing, with or without counsel being present, to establish the procedures for the orderly making of submissions and rendering of decisions by the courts, and to coordinate and resolve any procedural, administrative or preliminary matters relating to the joint hearing.
- (vii) A court, subsequent to the joint hearing, should be entitled to communicate with the other court, with or without counsel present, for the purpose of determining outstanding issues. Consideration should be given as to whether the issues include procedural and/or substantive matters. Consideration should also be given as to whether some or all of such communications should be recorded and preserved.

## **COUNCIL NOTICES**

## LIVERPOOL PLAINS SHIRE COUNCIL

ROADS ACT 1993

Notice of Dedication of Land as Public Road at Little Jacks Creek in the Liverpool Plains Shire Council Area

Liverpool Plains Shire Council, by its delegate, dedicates the land described in the schedule below as public road under section 10 of the *Roads Act 1993*.

G TORY

Director Engineering Services Liverpool Plains Shire Council

## Schedule

All those pieces or parcels of land situated in the Liverpool Plains Shire Council area, Parish of Yarramanbah and County of Buckland, shown as Lots 1, 2 and 3 Deposited Plan 1215623 which were formerly part of Lot 23 Deposited Plan 751038, parts of Lots 2 and 3 Deposited Plan 1107972 respectively.

[9329]

## MUSWELLBROOK SHIRE COUNCIL

ERRATUM

In the notice referring to the Naming of Public Roads in the Muswellbrook Local Government Area, Folio 6672, 20 August 1999, the road name Plashett Circuit was assigned with the incorrect road type. The correct road type for this road name is Plashett Close. This notice corrects that error.

[9330]

## **RYDE CITY COUNCIL**

ROADS ACT 1993

## Naming of Roads

Notice is hereby given that Ryde City Council, pursuant to section 162 of the *Roads Act 1993*, has officially named the road(s) as shown hereunder:

Name	Locality
KRAMER HALL LANE	Gladesville
Description	

New lane created between Meriton St and Wharf Rd, Gladesville as part of the subdivision of Lot A DP85916

Name	Locality
NETWORK PLACE	North Ryde

#### Description

As part of State Significant Development 6256, a new street has ben created adjacent to North Ryde Railway Station.

Name	Locality
RENNIE STREET	North Ryde
Description	
Street coming off Delhi Road, adjacent to the North Ryc	le Railway Station

NSW Government Gazette No 103 of 22 September 2017

#### **Council Notices**

Name	Locality
SCRIVENER ROAD	North Ryde

#### Description

As part of the development at 39 Delhi Rd (Lot 21 DP1003588), a new road is being created that runs off Julius Ave, North Ryde.

GEORGE DEDES, General Manager, Ryde City Council, 1 Pope Street, RYDE NSW 2112

GNB Ref: 0177

## **RYDE CITY COUNCIL**

## ROADS ACT 1993

## Naming of Roads

Notice is hereby given that Ryde City Council, pursuant to section 162 of the *Roads Act 1993*, has officially named the road(s) as shown hereunder:

Name	Locality
WEEMALA PLACE	Ryde
Decemintion	•

## Description

A private cul de sac in the Royal Rehabilitation development at the corner of CharlesSt and Morrison Rd, Ryde. Located within Lot 5 DP1129793

Name	Locality
BOWE LANE	Ryde
Decemintion	

## Description

land situated on Lot 2 and Lot 3 in DP 11297	93
--	----

GEORGE DEDES, General Manager, Ryde City Council, 1 Pope Street, RYDE NSW 2112

GNB Ref: 0175

## **TEMORA SHIRE COUNCIL**

## ROADS ACT 1993

## Naming of Roads

Notice is hereby given that Temora Shire Council, pursuant to section 162 of the *Roads Act 1993*, has officially named the road(s) as shown hereunder:

Name	Locality
MILVALE ROAD	Temora

## Description

Road previously named Waratah Street to be renamed as a continuation of Milvale Road, starting between Lot 2; DP 1165762 & Lot 12; DP 1045888 and ending at Burley Griffin Way intersection (between Lot 28; DP 1040973 & Lot 57; DP 1099248). Further section of Milvale Road starting at Loftus Street/Bundawarah Road intersection (between Lot 601; DP 750587 & Lot 1; DP 875793) and ending at Milvale Road intersection (between Lot 2; DP 1045888) to renamed as a continuation of Loftus Street.

GARY LAVELLE, General Manager, Temora Shire Council, PO Box 262, TEMORA NSW 2666

GNB Ref: 0174

5653

\_\_\_\_\_

[9332]

[9333]

[9331]

## **PRIVATE NOTICES**

## **Company Notices**

Take notice that S & K Green Investments Pty Ltd ACN 122 778 063 as trustee for the S & K Green Investments Trust ceased being a partner of Kensington Gardens Lifestyle Estates partnership on 30 June 2017. Please note that Kensington Gardens Lifestyle Estates continues to trade under a reconstituted partnership that does not involve Shaun Green or his related entities. Any enquiries can be directed to Peter Lollo on (07) 4131 9800.

[9334]

#### **Other Private Notices**

## ESSENTIAL ENERGY

#### ELECTRICITY SUPPLY ACT 1995 (NSW)

#### LAND ACQUISITION (JUST TERMS COMPENSATION) ACT 1991 (NSW)

#### NOTICE OF COMPULSORY ACQUISITION OF EASEMENT FOR ELECTRICITY PURPOSES AT EAST BALLINA

Essential Energy declares, with the approval of His Excellency the Governor, with the advice of the Executive Council, that the Interest in Land described in Schedule 1 to this notice the terms of which are described in Schedule 2 to this notice, is acquired by compulsory process in accordance with the provisions of the *Land Acquisition (Just Terms Compensation) Act 1991* (NSW), for the purposes of the *Electricity Supply Act 1995* (NSW).

Dated at Port Macquarie this 22nd day of September 2017

Shannon Dawson Deputy General Counsel Essential Energy PO Box 5730 PORT MACQUARIE NSW 2444

## SCHEDULE 1

No	Interest in Land	Locality	LGA	Parish	County
1	Easement for multi-purpose electrical installation 2 wide affecting Lot 4 DP1197191 shown as "(E) <i>Proposed</i> <i>easement for multi-purpose electrical</i> <i>installation 2 wide</i> " in DP1208486 excepting the:	East Ballina	Ballina	Ballina	Rous
	Easements for rising main 2 and 5 wide (Government Gazette dated 6/6/1980 Folio 2892)				

## **SCHEDULE 2**

The Easement described in Schedule 1 is on the terms set out in Part C of Memorandum No.AG189384 registered on the Register held under the *Real Property Act 1900* (NSW).

The acquisition of the Easement is a future act to which section 24MD(3) of the *Native Title Act 1993* (Cth) applies. In so far as any Native Title rights and interests may exist over the Crown Land affected by the Easement, the "non-extinguishment principle" applies.

[9335]

## **ESSENTIAL ENERGY**

## ELECTRICITY SUPPLY ACT 1995 (NSW)

## LAND ACQUISITION (JUST TERMS COMPENSATION) ACT 1991 (NSW)

## NOTICE OF COMPULSORY ACQUISITION OF EASEMENTS FOR ELECTRICITY PURPOSES BETWEEN TAMWORTH AND QUIRINDI

Essential Energy declares, with the approval of His Excellency the Governor, with the advice of the Executive Council, that the Interests in Land described in Schedule 1 to this notice the terms of which are described in

Schedule 2 to this notice, are acquired by compulsory process in accordance with the provisions of the Land Acquisition (Just Terms Compensation) Act 1991 (NSW), for the purposes of the Electricity Supply Act 1995 (NSW).

Dated at Port Macquarie this 22nd day of September 2017

Shannon Dawson Deputy General Counsel Essential Energy PO Box 5730 PORT MACQUARIE NSW 2444

## SCHEDULE 1

No	Interests in Land	Locality	LGA	Parish	County
1	Easement for overhead powerlines 30 wide affecting Lot 257 DP751017 shown as "(A) Proposed easement for overhead powerlines 30 wide" in DP1183832	Werris Creek	Liverpool Plains	Grenfell	Buckland
2	Easement for overhead powerlines 30 wide affecting the bed and banks of Currabubula Creek between Lot 7004 DP1059493 and Lot 7005 DP1059493 shown as "(A) Proposed easement for overhead powerlines 30 wide" in DP1183832	Currabubula	Liverpool Plains	Currabubula	Buckland
3	Easement for overhead powerlines 30 wide affecting Lot 7004 DP1059493 shown as "(A) Proposed easement for overhead powerlines 30 wide" in DP1183832	Currabubula	Liverpool Plains	Currabubula	Buckland
4	Easement for overhead powerlines 30 wide affecting the bed and banks of Currabubula Creek from the northern bank to middle thread between Lot 7004 DP1059493 and Lot C DP387606 shown as "(A) Proposed easement for overhead powerlines 30 wide" in DP1183832	Currabubula	Liverpool Plains	Currabubula	Buckland
5	Easement for overhead powerlines 30 wide affecting the bed and banks of Currabubula Creek from the northern bank to middle thread between Lot 7004 DP1059493 and Lot 1 DP79859 shown as "(A) Proposed easement for overhead powerlines 30 wide" in DP1183832	Currabubula	Liverpool Plains	Currabubula	Buckland
6	Easement for overhead powerlines 30 wide affecting Lot 7002 DP1057095 shown as "(A) Proposed easement for overhead powerlines 30 wide" in DP1183832	Quirindi	Liverpool Plains	Coeypolly	Buckland
7	Easement for overhead powerlines 30 wide affecting Lot 7001 DP94219 shown as "(A) Proposed easement for overhead powerlines 30 wide" in DP1183832	Quirindi	Liverpool Plains	Coeypolly	Buckland

## SCHEDULE 2

The Easements described in Schedule 1 are on the terms set out in Part A of Memorandum No.AG189384 registered on the Register held under the *Real Property Act 1900* (NSW).

The acquisition of the Easements is a future act to which section 24MD(3) of the *Native Title Act 1993* (Cth) applies. In so far as any Native Title rights and interests may exist over the Crown Lands and Crown Waterways affected by the Easements, the "non-extinguishment principle" applies.