

Government Gazette

of the State of

New South Wales

Number 18 Friday, 16 February 2018

The New South Wales Government Gazette is the permanent public record of official NSW Government notices. It also contains local council, private and other notices.

From 1 January 2018, each notice in the Government Gazette has a unique identifier that appears in square brackets at the end of the notice and that can be used as a reference for that notice (for example, [n2018-14]).

The Gazette is compiled by the Parliamentary Counsel's Office and published on the NSW legislation website (www.legislation.nsw.gov.au) under the authority of the NSW Government. The website contains a permanent archive of past Gazettes.

To submit a notice for gazettal – see Gazette Information.

By AuthorityGovernment Printer

ISSN 2201-7534

GOVERNMENT NOTICES

Rural Fire Service Notices

TOTAL FIRE BAN ORDER

Prohibition on the Lighting, Maintenance and Use of Fires in the Open Air

Being of the opinion that it is necessary or expedient in the interests of public safety to do so, I direct by this order that the following parts of the State for the periods specified the lighting, maintenance or use of any fire in the open air is prohibited (subject to the exemptions specifically listed hereunder and further set out in the *Schedule of standard exemptions to total fire bans* published in the NSW Government Gazette No 16 of 9 February 2018):

Fire Weather Area	Classes of Exemption
Greater Hunter	2, 3, 4, 5, 6, 7, 8, 9, 10, 11, 12, 13, 14, 15, 16, 17, 18
Central Ranges	
Northern Slopes	
North Western	

This direction shall apply for the periods specified hereunder:

00:01 hours to 23:59 hours on Sunday 11 February 2018.

SHANE FITZSIMMONS AFSM

Commissioner

By delegation from the Minister for Emergency Services

[n2018-480]

TOTAL FIRE BAN ORDER

Prohibition on the Lighting, Maintenance and Use of Fires in the Open Air

Being of the opinion that it is necessary or expedient in the interests of public safety to do so, I direct by this order that the following parts of the State for the periods specified the lighting, maintenance or use of any fire in the open air is prohibited (subject to the exemptions specifically listed hereunder and further set out in the *Schedule of standard exemptions to total fire bans* published in the NSW Government Gazette No 16 of 9 February 2018):

Fire Weather Area	Classes of Exemption
Central Ranges	2, 3, 4, 5, 6, 7, 8, 9, 10, 11, 12, 13, 14, 15, 16, 17, 18
North Western	

This direction shall apply for the periods specified hereunder:

00:01 hours to 23:59 hours on Monday 12 February 2018.

SHANE FITZSIMMONS AFSM

Commissioner

By delegation from the Minister for Emergency Services

[n2018-481]

TOTAL FIRE BAN ORDER

Prohibition on the Lighting, Maintenance and Use of Fires in the Open Air

Being of the opinion that it is necessary or expedient in the interests of public safety to do so, I direct by this order that the following parts of the State for the periods specified the lighting, maintenance or use of any fire in the open air is prohibited (subject to the exemptions specifically listed hereunder and further set out in the *Schedule of standard exemptions to total fire bans* published in the NSW Government Gazette No 16 of 9 February 2018):

Fire Weather Area	Classes of Exemption
Northern Slopes	2, 3, 4, 5, 6, 7, 8, 9, 10, 11, 12, 13, 14, 15, 16, 17, 18
North Western	

This direction shall apply for the periods specified hereunder:

00:01 hours to 23:59 hours on Tuesday 13 February 2018.

SHANE FITZSIMMONS AFSM

Commissioner

By delegation from the Minister for Emergency Services

[n2018-482]

TOTAL FIRE BAN ORDER

Prohibition on the Lighting, Maintenance and Use of Fires in the Open Air

Being of the opinion that it is necessary or expedient in the interests of public safety to do so, I direct by this order that the following parts of the State for the periods specified the lighting, maintenance or use of any fire in the open air is prohibited (subject to the exemptions specifically listed hereunder and further set out in the *Schedule of standard exemptions to total fire bans* published in the NSW Government Gazette No 16 of 9 February 2018):

Fire Weather Area	Classes of Exemption
Greater Hunter	2, 3, 4, 5, 6, 7, 8, 9, 10, 11, 12, 13, 14, 15, 16, 17, 18
Greater Sydney Region	
Illawarra/Shoalhaven	
Southern Ranges	
Central Ranges	
New England	
Northern Slopes	
North Western	
Southern Slopes	

This direction shall apply for the periods specified hereunder:

00:01 hours to 23:59 hours on Wednesday 14 February 2018.

SHANE FITZSIMMONS AFSM

Commissioner

By delegation from the Minister for Emergency Services

[n2018-483]

TOTAL FIRE BAN ORDER

Prohibition on the Lighting, Maintenance and Use of Fires in the Open Air

Being of the opinion that it is necessary or expedient in the interests of public safety to do so, I direct by this order that the following parts of the State for the periods specified the lighting, maintenance or use of any fire in the open air is prohibited (subject to the exemptions specifically listed hereunder and further set out in the *Schedule of standard exemptions to total fire bans* published in the NSW Government Gazette No 16 of 9 February 2018):

Fire Weather Area	Classes of Exemption
Illawarra/Shoalhaven	2, 3, 4, 5, 6, 7, 8, 9, 10, 11, 12, 13, 14, 15, 16, 17, 18
Southern Ranges	
Central Ranges	
Northern Slopes	
North Western	

This direction shall apply for the periods specified hereunder:

00:01 hours to 23:59 hours on Thursday 15 February 2018.

SHANE FITZSIMMONS AFSM

Commissioner

By delegation from the Minister for Emergency Services

[n2018-484]

Miscellaneous Instruments

AIR TRANSPORT (DEREGULATED ROUTES) ORDER 2018

I, Andrew Constance, the Minister for Transport and Infrastructure, in pursuance of section 4A (1) of the *Air Transport Act 1964*, make the following Order.

Dated, this 7th day of February 2018.

THE HON ANDREW CONSTANCE MP Minister for Transport and Infrastructure

Explanatory note

Under section 4A (1) of the *Air Transport Act 1964* (the Act), the Minister for Transport and Infrastructure may, by order published in the Gazette, declare specified routes to be deregulated routes for the purposes of the Act. Certain routes were declared to be deregulated routes by an Order made under section 4A (1) of the Act and published in the Gazette on 3 March 2017.

The object of this Order is to declare a further five routes to be deregulated routes, namely the routes linking Sydney (Kingsford-Smith) Airport with Bathurst, Broken Hill, Grafton, Narrandera and Parkes. As a consequence, the declaration in the Order published in the Gazette on 22 December 2017 is repealed and remade in this Order.

1 Name of Order

This Order is the Air Transport (Deregulated Routes) Order 2018.

2 Commencement

This Order commences on 29 March, 2018 and continues in force until revoked.

3 Definitions

In this Order:

the Act means the Air Transport Act 1964.

4 Declaration of deregulated routes

In pursuance of section 4A (1) of the Act, the following routes are declared to be deregulated routes for the purposes of the Act:

- (a) the routes between Sydney (Kingsford-Smith) Airport and each of the following localities, namely, Albury, Armidale, Ballina, Bathurst, Broken Hill, Cobar, Coffs Harbour, Cooma, Dubbo, Grafton, Griffith, Lismore, Merimbula, Moruya, Mudgee, Narrabri, Narrandera, Orange, Parkes, Port Macquarie, Tamworth, Taree, Wagga Wagga and Williamtown, and
- (b) any routes that do not begin or end at, or pass through, Sydney (Kingsford-Smith) Airport.

5 Repeal

The Order made in pursuance of section 4A (1) of the Act and published in the Gazette on 22 December 2017 is repealed.

[n2018-485]

LORD HOWE ISLAND ACT 1953

Lord Howe Island Board

2018 Election of Four (4) Members to the Board

Notice of Election Results

Pursuant to section 9A of the *Lord Howe Island Act 1953*, the Electoral Commissioner for New South Wales has conducted an election for the purpose of determining the Islanders to be appointed to the Lord Howe Island Board pursuant to section 4(3)(a) of the Act.

Pursuant to clause 34(b) of the *Lord Howe Island Regulation*, 2014 the following candidates have been elected to the Lord Howe Island Board, following the close of poll on Thursday, 8 February 2018.

WILSON, Craig
RETMOCK, Matthew
CROMBIE, Gary
TURNER, Therese
John Schmidt
NSW Electoral Commissioner

[n2018-486]

Appointments

CONSTITUTION ACT 1902

Ministerial arrangements for the Premier

Pursuant to section 36 of the *Constitution Act 1902*, His Excellency the Governor, with the advice of the Executive Council, has authorised the Hon (John) Giovanni Domenic Barilaro MP to act for and on behalf of the Premier on and from 21 February 2018 to 27 February 2018, inclusive.

Dated: 14 February 2018

GLADYS BEREJIKLIAN, MP

Premier

[n2018-487]

CONSTITUTION ACT 1902

Ministerial arrangements for the Minister for Primary Industries, Minister for Regional Water, and Minster for Trade and Industry

Pursuant to section 36 of the *Constitution Act 1902*, His Excellency the Governor, with the advice of the Executive Council, has authorised the Honourable (John) Giovanni Domenic Barilaro MP to act for and on behalf of the Minister for Primary Industries, Minister for Regional Water, and Minister for Trade and Industry on and from 18 February 2018 to 24 February 2018, inclusive.

Dated: 14 February 2018

GLADYS BEREJIKLIAN, MP

Premier

[n2018-488]

Planning and Environment Notices

NATIONAL PARKS AND WILDLIFE ACT 1974

Bobbiwaa Parks Draft Plan of Management on exhibition until 21 May 2018: comments sought

The Bobbiwaa Parks Draft Plan of Management is on exhibition until 21 May 2018. This draft plan covers Bobbiwaa State Conservation Area, Couradda National Park, Killarney State Conservation Area and Moema National Park.

The plan may be viewed at:

- National Parks and Wildlife Service (NPWS) Barwon Area Office (1/100 Maitland Street, Narrabri)
- Narrabri Shire Library (8 Doyle Street, Narrabri)
- Office of Environment and Heritage (OEH) Customer Centre (Level 14, 59–61 Goulburn St, Sydney)
- OEH 'Have your say' website at https://engage.environment.nsw.gov.au/consult.

Submissions on the plan must be received by 21 May 2018 by:

- email to npws.parkplanning@environment.nsw.gov.au; or
- mail to: Manager Planning Evaluation and Assessment, PO Box 95, Parramatta NSW 2124; or
- using the online form on the OEH 'Have your say' website.

Your comments on the draft plan may include 'personal information'. See www.environment.nsw.gov.au/help/privacy.htm for information on how we will treat any personal information you provide, and the 'Have your say' webpage for information on how we may use and publish comments provided in your submission. For more information, contact Andrew Growcock 02 9585 6595.

[n2018-489]

Roads and Maritime Notices

MARINE SAFETY ACT 1998

MARINE NOTICE

Section 12(2)

REGULATION OF VESSELS – EXCLUSION ZONE

Location

Wollongong Harbour – in the vicinity adjoining the Tasman Sea as follows:

All navigable waters bounded and marked by buoys between:

- the shoreline of Wollongong Harbour adjacent to the intersection of Harbour Street and Cliff Road, to
- the eastern side of the remnants of the stone structure adjacent to the former Wollongong Slipway, to
- the entrance into Wollongong Harbour from the Tasman Sea, to
- the shoreline of the Tasman Sea at the North Wollongong Beach, and directly in front of the Surf Lifesaving Club and Pavilion.

Duration

8:00am to 11.30am – Sunday 25 February 2018.

Detail

The swimming leg of a triathlon will be conducted on the waters of the Tasman Sea and Wollongong Harbour as specified above.

An **EXCLUSION ZONE** is specified during the event. The exclusion zone will follow the shape created by the course rounding buoys, as specified above, and will extend for 20 metres outside the buoys at the above times.

Unauthorised vessels and persons are strictly prohibited from entering the exclusion zone which will be patrolled by official vessels.

All vessel operators and persons in the vicinity should keep a proper lookout, keep well clear of competing swimmers and support vessels, and exercise caution.

Penalties may apply (section 12(5) – Marine Safety Act 1998).

For full details visit the Roads and Maritime Services website - www.rms.nsw.gov.au/maritime

Marine Notice: SO1821 Date: 9 February 2018

Deon Voyer

Manager Operations South

Delegate

[n2018-490]

MARINE SAFETY ACT 1998

MARINE NOTICE

Section 12(2)

REGULATION OF VESSELS – EXCLUSION ZONE

Location

Manning River, Taree – between Martin Bridge and Dumaresq Island

Duration

- 9.00am to 4.00pm Saturday 24 February 2018
- 9.00am to 12.00pm Sunday 25 February 2018

Detail

A number of jet powered vessel trials will be conducted on the waters of the Manning River, as specified above. The event will involve the use of powered vessels operating at speed – presenting a significant potential hazard to other waterway users.

An **EXCLUSION ZONE** is specified during the event at the above location which will be indicated by the presence of control vessels.

All vessel operators and persons using the waters in the vicinity of the event should keep a proper lookout, keep well clear of competing and support vessels, and exercise extreme caution.

Unauthorised vessels and persons are strictly prohibited from entering the exclusion zone which will be monitored and patrolled by control vessels.

A **TRANSIT** LANE will be established, within which control vessels may, at times during the event, authorise vessel traffic to pass through and within the confines of the transit lane.

Penalties may apply (Section 12(5) – Marine Safety Act 1998)

For full details visit the Roads and Maritime Services website – www.rms.nsw.gov.au/maritime

Marine Notice NH1821

Date: 12 February 2018

Mike Baldwin

Manager Boating Operations Hunter

Delegate

[n2018-491]

MARINE SAFETY ACT 1998

MARINE NOTICE

Section 12(2)

REGULATION OF VESSELS - EXCLUSION ZONE

Location

Jetty Beach, Coffs Harbour – extending 400 metres east from the shoreline of Jetty Beach

Duration

7.00am to 4.45pm - Saturday 3 March and Sunday 4 March 2018

Detail

The swimming leg of a triathlon event will be conducted on the navigable waters of Coffs Harbour at the location specified above.

An **EXCLUSION ZONE** is specified during the event which will be marked by buoys and patrolled by control vessels.

Unauthorised vessels and persons are strictly prohibited from entering the exclusion zone.

Vessel operators and persons in the vicinity must keep a proper lookout, exercise caution and keep well clear of competing swimmers and support vessels.

Penalties may apply (Section 12(5) – Marine Safety Act 1998)

For full details visit the Roads and Maritime Services website - www.rms.nsw.gov.au/maritime

Marine Notice NH17131

Date: 12 February 2018

Mike Baldwin

Manager Boating Operations Hunter

Delegate

[n2018-492]

MARINE SAFETY ACT 1998

MARINE NOTICE

Section 12(2)

REGULATION OF VESSELS - EXCLUSION ZONE

Location

Hunter River, Newcastle Harbour-between Queens Wharf and Honeysuckle Wharf.

Duration

6.00am to 12:00pm - Sunday 25 February 2018.

Detail

A number of swim events will be conducted on the waters of Newcastle Harbour as specified above.

An **EXCLUSION ZONE** is specified during the event, which will marked by buoys and patrolled by control vessels stationed around the swimmers.

Unauthorised vessels and persons are strictly prohibited from entering the exclusion zone.

Vessel operators and persons in the vicinity must keep a proper lookout, exercise caution and keep well clear of competitors, participating vessels and support vessels.

Penalties may apply (Section 12(5) – Marine Safety Act 1998)

For full details visit the Roads and Maritime Services website – www.rms.nsw.gov.au/maritime

Marine Notice NH1814

Date: 13 February 2018

Mike Baldwin

Manager Operations Hunter

Delegate

[n2018-493]

MARINE SAFETY ACT 1998

MARINE NOTICE

Section 12(2)

REGULATION OF VESSELS – EXCLUSION ZONE

Location

Lachlan River – Lake Forbes Aquatic Area

Duration

7.00am to 7.30pm – Wednesday 21 February to Sunday 25 February 2018.

Detail

Water-skiing events and aquatic displays will be conducted on the navigable waters of the Lake Forbes Aquatic Area on the above dates. High speed powered vessels will be active in the area during the events, presenting a significant potential hazard to other waterway users.

An **EXCLUSION ZONE** is specified during the event at the above location and will comprise the entirety of the Lake Forbes Aquatic Area. This will (in effect) close the Aquatic Area between the above times for this event. The zone will also be patrolled by control vessels.

Unauthorised vessels and persons are strictly prohibited from entering the exclusion zone.

Vessel operators and persons in the vicinity must keep a proper lookout, exercise caution and keep well clear of participating vessels and support vessels.

Penalties may apply (Section 12(5) – Marine Safety Act 1998)

For full details visit the Roads and Maritime Services website – www.rms.nsw.gov.au/maritime

Marine Notice NH1808

Date: 13 February 2018

Mike Baldwin Manager Operations Hunter Delegate

[n2018-494]

MARINE SAFETY ACT 1998

MARINE NOTICE

Section 12(2)

REGULATION OF VESSELS - EXCLUSION ZONE

Location

Throsby Basin, Newcastle Harbour –between Dyke Point and Throsby Berth 1.

Duration

8.30pm to 9.30pm – Saturday 24 February 2018.

Detail

A fireworks display will be conducted over the navigable waters of Throsby Basin. Fireworks will be launched from a firing barge moored at the above location. The area directly around this firing barge may be dangerous and hazardous while fireworks are being launched.

An **EXCLUSION ZONE** is specified during the event in a radius of 150 metres around the barge. This area will be indicated by the presence of control vessels.

Unauthorised vessels and persons are strictly prohibited from entering the exclusion zone which will be monitored and patrolled by control vessels.

All vessel operators and persons in the vicinity of the event must keep a proper lookout, exercise caution and keep well clear of the fireworks firing barge and support vessels.

Penalties may apply (Section 12(5) – Marine Safety Act 1998)

For full details visit the Roads and Maritime Services website – www.rms.nsw.gov.au/maritime

Marine Notice NH1820

Date: 13 February 2018

Mike Baldwin

Manager Operations Hunter

Delegate

[n2018-495]

MARINE SAFETY ACT 1998

MARINE NOTICE

Section 12(2)

REGULATION OF VESSELS - EXCLUSION ZONE

Location

Nelson Bay, Port Stephens – within 500 metres of the shoreline between Nelson Head and Red Patch Point.

Duration

7.00am to 9.00am - Friday 23 February 2018.

Detail

A powered boat event will be conducted on the navigable waters of Nelson Bay as specified above. A large number of game fishing vessels will be active in the area during the event, presenting a significant potential hazard to other waterway users.

An **EXCLUSION ZONE** is specified during the event at the above location, which will be patrolled by control vessels stationed on the boundary.

Unauthorised vessels and persons are strictly prohibited from entering the exclusion zone.

Vessel operators and persons in the vicinity must keep a proper lookout, exercise caution and keep well clear of participating vessels and support vessels.

Penalties may apply (Section 12(5) - Marine Safety Act 1998)

For full details visit the Roads and Maritime Services website – www.rms.nsw.gov.au/maritime

Marine Notice NH1818

Date: 13 February 2018

Mike Baldwin

Manager Operations Hunter

Delegate

[n2018-496]

MARINE SAFETY ACT 1998

MARINE NOTICE

Section 12(2)

REGULATION OF VESSELS - EXCLUSION ZONE

Location

Throsby Basin, Newcastle Harbour – between Dyke Point and Throsby Berth 1.

Duration

3.00pm to 9.00pm – Saturday 24 February 2018.

Detail

A number of aquatic events will be conducted on the waters of Throsby Basin as specified above. A variety of vessels will be active in the area during the event, presenting a potential hazard to other waterway users.

An **EXCLUSION ZONE** is specified during the event in the above location, which will be indicated by the presence of control vessels.

Unauthorised vessels and persons are strictly prohibited from entering the exclusion zone which will be monitored and patrolled by control vessels.

All vessel operators and persons in the vicinity must keep a proper lookout, exercise caution and keep well clear of participating vessels and support vessels.

Penalties may apply (Section 12(5) – Marine Safety Act 1998)

For full details visit the Roads and Maritime Services website - www.rms.nsw.gov.au/maritime

Marine Notice NH1819

Date: 13 February 2018

Mike Baldwin

Manager Operations Hunter

Delegate

[n2018-497]

ROADS ACT 1993

LAND ACQUISITION (JUST TERMS COMPENSATION) ACT 1991

Notice of Compulsory Acquisition of Land at Alexandria in the Sydney City Council Area and in the Bayside Council Area

Roads and Maritime Services by its delegate declares, with the approval of His Excellency the Governor, that the land described in the schedule below is acquired by compulsory process under the provisions of the *Land Acquisition (Just Terms Compensation) Act 1991* for the purposes of the *Roads Act 1993*.

K DURIE

Manager, Compulsory Acquisition & Road Dedication Roads and Maritime Services

Schedule

All that piece or parcel of land situated in the Sydney City and Bayside Council areas, Parishes of Alexandria and Botany and County of Cumberland, shown as Lot 501 Deposited Plan 1224849, being part of the land in Certificate of Title 1/91123; excluding any existing easements from the compulsory acquisition of the said Lot 501.

The land is said to be in the possession of The Trust Company Limited.

(RMS Papers: SF2016/197930; RO SF2015/108091)

[n2018-498]

ROADS ACT 1993

LAND ACQUISITION (JUST TERMS COMPENSATION) ACT 1991

Notice of Compulsory Acquisition of Land at Clyde in the Parramatta City Council Area

Roads and Maritime Services by its delegate declares, with the approval of His Excellency the Governor, that the interest in land described in schedule below is acquired by compulsory process under the provisions of the *Land Acquisition (Just Terms Compensation) Act 1991* for the purposes of the *Roads Act 1993*.

K DURIE

Manager, Compulsory Acquisition & Road Dedication Roads and Maritime Services

Schedule

Interest in Land

An easement in gross to drain water as provided by Schedule 4A of the *Conveyancing Act 1919*, over the land situated in the Parramatta City Council area, Parish of St John, County of Cumberland, described below:

Land Burdened

The site designated by the letter [E] on Deposited Plan 1225966 and described thereon as 'proposed easement to drain water 3 wide', being part of the land in Certificate of Title 4/1116474.

The land is said to be in the possession of the Lands Administration Ministerial Corporation (Reserve Trust Manager of Reserve 100217) and Sydney Speedway Pty Limited (reputed lessee).

(RMS Papers: SF2017/176570; RO SF2015/120511)

[n2018-499]

ROADS ACT 1993

LAND ACQUISITION (JUST TERMS COMPENSATION) ACT 1991

Notice of Compulsory Acquisition of Land at Croom in the Shellharbour City Council Area

Roads and Maritime Services by its delegate declares, with the approval of His Excellency the Governor, that the land described in the schedule below is acquired by compulsory process under the provisions of the *Land Acquisition (Just Terms Compensation) Act 1991* for the purposes of the *Roads Act 1993*.

K DURIE

Manager, Compulsory Acquisition & Road Dedication Roads and Maritime Services

Schedule

All that piece or parcel of land situated in the Shellharbour City Council area, Parish of Terragong and County of Camden, shown as Lot 323 Deposited Plan 1223037, being part of the land in Certificate of Title 100/1002605.

The land is said to be in the possession of Paul Borg and Margaret Borg (registered proprietors) and Bryce Wade and Kellie Stead (reputed tenants).

(RMS Papers: SF2017/129627; RO SF2015/036225)

[n2018-500]

Mining and Petroleum Notices

NOTICE is given that the following applications have been granted:

EXPLORATION LICENCE APPLICATION

(T17-1171)

No. 5566, now Exploration Licence No. 8694, KIRESOURCES PTY LTD (ACN 613974315), Counties of Evelyn, Poole and Tongowoko, Map Sheet (7238), area of 75 units, for Group 1, dated 2 February, 2018, for a term until 2 February, 2022.

MINING LEASE APPLICATIONS

(T12-1218)

Broken Hill No. 438, now Mining Lease No. 1767 (Act 1992), CRISTAL MINING AUSTRALIA LIMITED (ACN 009 247 858), Parish of Bidura, County of Kilfera; Parish of Magenta, County of Kilfera; Parish of Solferino, County of Kilfera; and Parish of Willilbah, County of Kilfera, Map Sheet (7530-2-N, 7530-2-S), area of 2333.2 hectares, to mine for ilmenite, rutile and zircon, dated 2 February, 2018, for a term until 30 June, 2034.

(T16-1082)

Lightning Ridge No. 532, now Mining Lease No. 1768 (Act 1992), EARTHMOVING & DEMOLITION SERVICES PTY LTD (ACN 079 521 494), Parish of Wallangulla, County of Finch, Map Sheet (8439-2-S), area of 4.614 hectares, for the purpose of dam, mining plant, opal puddling, stockpiling or depositing of overburden, ore or tailings and storing of fuel, machinery, tools, timber, equipment, dated 6 February, 2018, for a term until 6 February, 2023.

The Honourable Don Harwin MLC Minister for Resources

[n2018-501]

NOTICE is given that the following applications have been withdrawn:

EXPLORATION LICENCE APPLICATIONS

(T11-0080)

No. 4201, GOLD AND COPPER RESOURCES PTY LIMITED (ACN 124 534 863), County of Ashburnham and County of Bathurst, Map Sheet (8630, 8631, 8731). Withdrawal took effect on 13 February, 2018.

(T17-1200)

No. 5594, LINCOLN MCCLATCHIE, County of Mootwingee, Map Sheet (7336). Withdrawal took effect on 7 February, 2018.

The Honourable Don Harwin MLC Minister for Resources

[n2018-502]

NOTICE is given that the following applications for renewal have been received:

(T18-1003)

Exploration Licence No. 6178, MODELING RESOURCES PTY LTD (ACN 169 211 876), area of 39 units. Application for renewal received 12 January, 2018.

(V18-0451)

Exploration Licence No. 7081, FORGE MINERALS PTY LTD (ACN 121 258 713), area of 8 units. Application for renewal received 6 February, 2018.

(V18-0506)

Exploration Licence No. 7089, NIMROD RESOURCES LIMITED (ACN 130 842 063), area of 50 units. Application for renewal received 12 February, 2018.

(V18-0463)

Exploration Licence No. 7450, ILUKA RESOURCES LIMITED (ACN 008 675 018), area of 369 units. Application for renewal received 7 February, 2018.

(V18-0501)

Exploration Licence No. 7461, PEEL MINING LIMITED (ACN 119 343 734) AND CBH RESOURCES LIMITED (ACN 009423858), area of 27 units. Application for renewal received 8 February, 2018.

(V18-0503)

Exploration Licence No. 7703, PERILYA BROKEN HILL LIMITED (ACN 099 761 289), area of 4 units. Application for renewal received 13 February, 2018.

(V18-0498)

Exploration Licence No. 7711, PEEL MINING LIMITED (ACN 119 343 734), area of 5 units. Application for renewal received 8 February, 2018.

(V18-0495)

Exploration Licence No. 8345, PEEL (CSP) PTY LTD (ACN 600550141), area of 14 units. Application for renewal received 8 February, 2018.

The Honourable Don Harwin MLC Minister for Resources

[n2018-503]

RENEWAL OF CERTAIN AUTHORITIES

Notice is given that the following authorities have been renewed:

(V17-9095)

Exploration Licence No. 5977, CONRAD RESOURCES PTY LTD (ACN 614125521), County of Hardinge, Map Sheet (9138), area of 16 units, for a further term until 27 August, 2018. Renewal effective on and from 13 February, 2018.

(V17-1127)

Exploration Licence No. 6925, IRONBARK ZINC LIMITED (ACN 118 751 027), County of Beresford, Map Sheet (8725), area of 10 units, for a further term until 31 October, 2019. Renewal effective on and from 13 February, 2018.

(V17-1220)

Exploration Licence No. 7423, FORTIUS MINES PTY LTD (ACN 140 151 917), County of Roxburgh, Map Sheet (8831), area of 14 units, for a further term until 30 November, 2019. Renewal effective on and from 13 February, 2018.

The Honourable Don Harwin MLC Minister for Resources

[n2018-504]

REQUEST FOR CANCELLATION OF AUTHORITY

(T15-1046)

Exploration Licence No. 8380, PARADIGM RESOURCES PTY LTD, (ACN 602 694 155), County of Canbelego, area of 46 units.

Application for Cancellation was received on 7 February 2018

(V18/489)

Exploration Licence No. 8510, ILUKA RESOURCES LIMITED (ACN 008 675 018), County of Kilfera, area of 42 units.

Application for Cancellation was received on 7 February 2018

(V18/489)

Exploration Licence No. 8528, ILUKA RESOURCES LIMITED (ACN 008 675 018), County of Caira, area of 254 units.

Application for Cancellation was received on 7 February 2018

(T14-1134)

Exploration Licence No. 8431, ASHFORD COKING COAL PTY LTD, (ACN 148 813 852), Counties of Darling and Murchison, area of 9 units.

Application for Cancellation was received on 8 February 2018

The Honourable Don Harwin MLC Minister for Resources

[n2018-505]

TRANSFERS

(Z16-1016)

Gold Lease No. 3255 (Act 1906), formerly held by MT BOPPY RESOURCES PTY LTD (ACN 611963216) has been transferred to MT BOPPY RESOURCES PTY LTD (ACN 611963216). The transfer was registered on 22 June, 2017.

(Z16-1016)

Gold Lease No. 5836 (Act 1906), formerly held by MT BOPPY RESOURCES PTY LTD (ACN 611963216) has been transferred to MT BOPPY RESOURCES PTY LTD (ACN 611963216). The transfer was registered on 22 June, 2017.

(Z16-1016)

Gold Lease No. 5848 (Act 1906), formerly held by MT BOPPY RESOURCES PTY LTD (ACN 611963216) has been transferred to MT BOPPY RESOURCES PTY LTD (ACN 611963216). The transfer was registered on 22 June, 2017.

(Z16-1016)

Gold Lease No. 5898 (Act 1906), formerly held by MT BOPPY RESOURCES PTY LTD (ACN 611963216) has been transferred to MT BOPPY RESOURCES PTY LTD (ACN 611963216). The transfer was registered on 22 June, 2017.

(Z16-1016)

Mining Lease No. 311 (Act 1973), formerly held by MT BOPPY RESOURCES PTY LTD (ACN 611963216) has been transferred to MT BOPPY RESOURCES PTY LTD (ACN 611963216). The transfer was registered on 22 June, 2017.

(Z16-1016)

Mining Lease No. 1681 (Act 1992), formerly held by MT BOPPY RESOURCES PTY LTD (ACN 611963216) has been transferred to MT BOPPY RESOURCES PTY LTD (ACN 611963216). The transfer was registered on 22 June, 2017.

(Z16-1016)

Mining Purposes Lease No. 240 (Act 1973), formerly held by MT BOPPY RESOURCES PTY LTD (ACN 611963216) has been transferred to MT BOPPY RESOURCES PTY LTD (ACN 611963216). The transfer was registered on 22 June, 2017.

The Honourable Don Harwin MLC Minister for Resources

[n2018-506]

Primary Industries Notices

BIOSECURITY ACT 2015

Instrument of Appointment of Authorised Officers and Approval of Functions – Department of Primary Industries and Local Land Services officers

- I, Peter Day, Director Biosecurity & Food Safety Compliance, in exercise of delegated authority of the Secretary and of the Secretary as Accreditation Authority under the *Biosecurity Act 2015* (the Act) make the following appointments and approvals:
- 1) Pursuant to section 361 of the Act, I appoint the persons listed in Column 1 of the table set out in Schedule 1 as authorised officers for the purposes of the Act.
- 2) Pursuant to section 195 of the Act, I approve those authorised officers listed in Column 1 of the table set out in Schedule 1 to exercise the functions of a biosecurity certifier as specified in Column 2 of the table.

Duration of appointment and approval:

The appointment and approval of each person listed in Schedule 1 will end on the earliest of the following dates:

- A. the date that is five years from the date of this instrument; or
- B. the date of revocation of this instrument, or an instrument of revocation of appointment of a person listed in Schedule 1 as an authorised officer; or
- C. the date that the person ceases to be employed by either the Department of Industry or the Local Land Services.

Dated this 14th day of February 2018

PETER DAY

PETER DAY DIRECTOR

BIOSECURITY & FOOD SAFETY COMPLIANCE

(as delegate on behalf of the Secretary of the Department of Industry)

SCHEDULE 1

Column 1	Column 2
Name of person appointed as authorised officer	Approved functions of biosecurity certifier
Michael Thorman	NIL Conditions
Brooke Anderson	NIL Conditions

[n2018-507]

Crown Land Notices

1300 886 235 www.crownland.nsw.gov.au

NOTIFICATION OF CLOSING OF A ROAD

In pursuance of the provisions of the *Roads Act 1993*, the road hereunder described is closed and the lands comprised therein cease to be public road and the rights of passage and access that previously existed in relation to the road is extinguished. Upon closing, title to the land, comprising the former public road, vests in the body specified in the Schedule hereunder.

The Hon Paul Toole, MP Minister for Lands and Forestry

DESCRIPTION

Parish – Buckley; County – Sturt Land District – Hay; LGA – Carrathool

Road Closed: Lot 1 DP 1232458

File No: 17/02484

SCHEDULE

On closing, the land within Lot 1 DP 1232458 remains vested in the State of New South Wales as Crown land.

[n2018-508]

NOTIFICATION OF CLOSING OF A ROAD

In pursuance of the provisions of the *Roads Act 1993*, the road hereunder described is closed and the lands comprised therein cease to be public road and the rights of passage and access that previously existed in relation to the road is extinguished. Upon closing, title to the land, comprising the former public road, vests in the body specified in the Schedule hereunder.

The Hon Paul Toole, MP Minister for Lands and Forestry

DESCRIPTION

Parish – Buckley; County – Sturt Land District – Hay; LGA – Carrathool

Road Closed: Lot 2 DP 1232474

File No: 17/02481

SCHEDULE

On closing, the land within Lot 2 DP 1232474 remains vested in the State of New South Wales as Crown land.

[n2018-509]

NOTIFICATION OF CLOSING OF A ROAD

In pursuance of the provisions of the *Roads Act 1993*, the road hereunder described is closed and the lands comprised therein cease to be public road and the rights of passage and access that previously existed in relation to the road is extinguished. Upon closing, title to the land, comprising the former public road, vests in the body specified in the Schedule hereunder.

The Hon Paul Toole, MP Minister for Lands and Forestry

DESCRIPTION

Parishes – Burranbah, Windoondilla; County – Courallie Land District – Moree; LGA – Moree Plains

Road Closed: Lots 1-2 DP 1197675

File No: ME06H222

SCHEDULE

On closing, the land within Lots 1-2 DP 1197675 remains vested in the State of New South Wales as Crown land.

[n2018-510]

NOTIFICATION OF CLOSING OF A ROAD

In pursuance of the provisions of the *Roads Act 1993*, the road hereunder described is closed and the lands comprised therein cease to be public road and the rights of passage and access that previously existed in relation to the road is extinguished. Upon closing, title to the land, comprising the former public road, vests in the body specified in the Schedule hereunder.

The Hon Paul Toole, MP Minister for Lands and Forestry

DESCRIPTION

Parish – Norway; County – Westmoreland Land District – Lithgow; LGA – Oberon

Road Closed: Lot 1 DP 1085858, Lot 1 DP 1227662

File No: 13/13835

SCHEDULE

On closing, the land within Lot 1 DP 1085858, Lot 1 DP 1227662 remains vested in the State of New South Wales as Crown land.

[n2018-511]

NOTIFICATION OF CLOSING OF A ROAD

In pursuance of the provisions of the *Roads Act 1993*, the road hereunder described is closed and the lands comprised therein cease to be public road and the rights of passage and access that previously existed in relation to the road is extinguished. Upon closing, title to the land, comprising the former public road, vests in the body specified in the Schedule hereunder.

The Hon Paul Toole, MP Minister for Lands and Forestry

DESCRIPTION

Parish – King; County – Selwyn Land District – Tumbarumba; LGA – Snowy Valleys

Road Closed: Lot 1 DP 1237506

File No: 17/05278

SCHEDULE

On closing, the land within Lot 1 DP 1237506 remains vested in the State of New South Wales as Crown land.

[n2018-512]

NOTIFICATION OF CLOSING OF A ROAD

In pursuance of the provisions of the *Roads Act 1993*, the road hereunder described is closed and the lands comprised therein cease to be public road and the rights of passage and access that previously existed in relation to the road is extinguished. Upon closing, title to the land, comprising the former public road, vests in the body specified in the Schedule hereunder.

The Hon Paul Toole, MP Minister for Lands and Forestry

DESCRIPTION

Parish – Bherwerre; County – St Vincent Land District – Nowra; LGA – Shoalhaven

Road Closed: Lot 1 DP 1231236

File No: 16/04580

SCHEDULE

On closing, the land within Lot 1 DP 1231236 remains vested in Shoalhaven City Council as operational land for the purposes of the *Local Government Act 1993*.

Council Reference: 52176E (D17/35945)

[n2018-513]

NOTIFICATION OF CLOSING OF A ROAD

In pursuance of the provisions of the *Roads Act 1993*, the road hereunder described is closed and the lands comprised therein cease to be public road and the rights of passage and access that previously existed in relation to the road is extinguished. Upon closing, title to the land, comprising the former public road, vests in the body specified in the Schedule hereunder.

The Hon Paul Toole, MP Minister for Lands and Forestry

DESCRIPTION

Parish – Bungabah; County – Napier

Land District – Coonabarabran; LGA – Warrumbungle

Road Closed: Lot 1 DP 1238956

File No: 12/03848

SCHEDULE

On closing, the land within Lot 1 DP 1238956 remains vested in the State of New South Wales as Crown land.

[n2018-514]

NOTIFICATION OF CLOSING OF A ROAD

In pursuance of the provisions of the *Roads Act 1993*, the road hereunder described is closed and the lands comprised therein cease to be public road and the rights of passage and access that previously existed in relation to the road is extinguished. Upon closing, title to the land, comprising the former public road, vests in the body specified in the Schedule hereunder.

The Hon Paul Toole, MP Minister for Lands and Forestry

DESCRIPTION

Parish – Gillenbah; County – Mitchell

Land District – Narrandera; LGA – Narrandera

Road Closed: Lot 1 DP 1236755

File No: 09/01920

SCHEDULE

On closing, the land within Lot 1 DP 1236755 remains vested in the State of New South Wales as Crown land.

[n2018-515]

NOTIFICATION OF CLOSING OF A ROAD

In pursuance of the provisions of the *Roads Act 1993*, the road hereunder described is closed and the lands comprised therein cease to be public road and the rights of passage and access that previously existed in relation to the road is extinguished. Upon closing, title to the land, comprising the former public road, vests in the body specified in the Schedule hereunder.

The Hon Paul Toole, MP Minister for Lands and Forestry

DESCRIPTION

Parish – Forbes; County – Ashburnham Land District – Forbes; LGA – Forbes

Road Closed: Lots 1-4 DP 1228183

File No: 08/11247

SCHEDULE

On closing, the land within Lots 1-4 DP 1228183 remains vested in the State of New South Wales as Crown land.

[n2018-516]

NOTIFICATION OF CLOSING OF A ROAD

In pursuance of the provisions of the *Roads Act 1993*, the road hereunder described is closed and the lands comprised therein cease to be public road and the rights of passage and access that previously existed in relation to the road is extinguished. Upon closing, title to the land, comprising the former public road, vests in the body specified in the Schedule hereunder.

The Hon Paul Toole, MP Minister for Lands and Forestry

DESCRIPTION

Parish – Mittagong; County – Camden

Land District - Moss Vale; LGA - Wingecarribee

Road Closed: Lots 1-2 DP 1238484

File No: 17/07079

SCHEDULE

On closing, the land within Lot 1 DP 1238484 remains vested in the State of New South Wales as Crown land.

On closing, the land within Lot 2 DP 1238484 becomes vested in the State of New South Wales as Crown Land.

[n2018-517]

NOTIFICATION OF CLOSING OF A ROAD

In pursuance of the provisions of the *Roads Act 1993*, the road hereunder described is closed and the lands comprised therein cease to be public road and the rights of passage and access that previously existed in relation to the road is extinguished. Upon closing, title to the land, comprising the former public road, vests in the body specified in the Schedule hereunder.

The Hon Paul Toole, MP Minister for Lands and Forestry

DESCRIPTION

Parish – Lowe; County – Napier

Land District – Coonabarabran; LGA – Warrumbungle

Road Closed: Lot 1 DP 1233328

File No: 17/00302

SCHEDULE

On closing, the land within Lot 1 DP 1233328 remains vested in the State of New South Wales as Crown land.

[n2018-518]

In pursuance of the provisions of the *Roads Act 1993*, the road hereunder described is closed and the lands comprised therein cease to be public road and the rights of passage and access that previously existed in relation to the road is extinguished. Upon closing, title to the land, comprising the former public road, vests in the body specified in the Schedule hereunder.

The Hon Paul Toole, MP Minister for Lands and Forestry

DESCRIPTION

Parish – Lowe; County – Napier

Land District - Coonabarabran; LGA - Warrumbungle

Road Closed: Lot 1 DP 1236497

File No: 17/00302

SCHEDULE

On closing, the land within Lot 1 DP 1236497 remains vested in the State of New South Wales as Crown land.

[n2018-519]

NOTIFICATION OF CLOSING OF A ROAD

In pursuance of the provisions of the *Roads Act 1993*, the road hereunder described is closed and the lands comprised therein cease to be public road and the rights of passage and access that previously existed in relation to the road is extinguished. Upon closing, title to the land, comprising the former public road, vests in the body specified in the Schedule hereunder.

The Hon Paul Toole, MP Minister for Lands and Forestry

DESCRIPTION

Parish – Lowe; County – Napier

Land District – Coonabarabran; LGA – Warrumbungle

Road Closed: Lot 1 DP 1233086

File No: 17/00302

SCHEDULE

On closing, the land within Lot 1 DP 1233086 remains vested in the State of New South Wales as Crown land.

[n2018-520]

NOTIFICATION OF CLOSING OF A ROAD

In pursuance of the provisions of the *Roads Act 1993*, the road hereunder described is closed and the lands comprised therein cease to be public road and the rights of passage and access that previously existed in relation to the road is extinguished. Upon closing, title to the land, comprising the former public road, vests in the body specified in the Schedule hereunder.

The Hon Paul Toole, MP Minister for Lands and Forestry

DESCRIPTION

Parish – Babbinboon; County – Buckland Land District – Gunnedah; LGA – Gunnedah

Road Closed: Lot 2 DP 1236158

File No: 16/10872

SCHEDULE

On closing, the land within Lot 2 DP 1236158 remains vested in the State of New South Wales as Crown land.

[n2018-521]

In pursuance of the provisions of the *Roads Act 1993*, the road hereunder described is closed and the lands comprised therein cease to be public road and the rights of passage and access that previously existed in relation to the road is extinguished. Upon closing, title to the land, comprising the former public road, vests in the body specified in the Schedule hereunder.

The Hon Paul Toole, MP Minister for Lands and Forestry

DESCRIPTION

Parish – Arkell; County – Bathurst

Land District – Bathurst; LGA – Bathurst Regional

Road Closed: Lot 1 DP 1232731

File No: CL/00498

SCHEDULE

On closing, the land within Lot 1 DP1232731 becomes vested in the State of New South Wales as Crown Land.

Council's reference: DS:DR 22.14141

[n2018-522]

NOTIFICATION OF CLOSING OF A ROAD

In pursuance of the provisions of the *Roads Act 1993*, the road hereunder described is closed and the lands comprised therein cease to be public road and the rights of passage and access that previously existed in relation to the road is extinguished. Upon closing, title to the land, comprising the former public road, vests in the body specified in the Schedule hereunder.

The Hon Paul Toole, MP Minister for Lands and Forestry

DESCRIPTION

Parish – Arakoon; County – Macquarie Land District – Kempsey; LGA – Kempsey

Road Closed: Lot 1 DP 1237351

File No: TE06H120

SCHEDULE

On closing, the land within Lot 1 DP 1237351 remains vested in the State of New South Wales as Crown land.

[n2018-523]

NOTIFICATION OF CLOSING OF A ROAD

In pursuance of the provisions of the *Roads Act 1993*, the road hereunder described is closed and the lands comprised therein cease to be public road and the rights of passage and access that previously existed in relation to the road is extinguished. Upon closing, title to the land, comprising the former public road, vests in the body specified in the Schedule hereunder.

The Hon Paul Toole, MP Minister for Lands and Forestry

DESCRIPTION

Parish – Billyrambija; County – Argyle

Land District – Goulburn; LGA – Goulburn Mulwaree

Road Closed: Lot 2 DP 1238733

File No: 17/10080

SCHEDULE

On closing, the land within Lot 2 DP 1238733 remains vested in the State of New South Wales as Crown land.

[n2018-524]

In pursuance of the provisions of the *Roads Act 1993*, the road hereunder described is closed and the lands comprised therein cease to be public road and the rights of passage and access that previously existed in relation to the road is extinguished. Upon closing, title to the land, comprising the former public road, vests in the body specified in the Schedule hereunder.

The Hon Paul Toole, MP Minister for Lands and Forestry

DESCRIPTION

Parish - Cooma; County - Beresford

Land District - Cooma; LGA - Snowy Monaro Regional

Road Closed: Lot 1 DP 1238783

File No: 16/07839

SCHEDULE

On closing, the land within Lot 1 DP 1238783 remains vested in the State of New South Wales as Crown land.

n2018-5251

NOTIFICATION OF CLOSING OF A ROAD

In pursuance of the provisions of the *Roads Act 1993*, the road hereunder described is closed and the lands comprised therein cease to be public road and the rights of passage and access that previously existed in relation to the road is extinguished. Upon closing, title to the land, comprising the former public road, vests in the body specified in the Schedule hereunder.

The Hon Paul Toole, MP Minister for Lands and Forestry

DESCRIPTION

Parish – Buramilong; County – Ewenmar Land District – Coonamble; LGA – Gilgandra

Road Closed: Lot 2 DP 1232793

File No: 17/01230

SCHEDULE

On closing, the land within Lot 2 DP1232793 becomes vested in the State of New South Wales as Crown Land.

Council's reference: CO39329

[n2018-526]

NOTIFICATION OF CLOSING OF A ROAD

In pursuance of the provisions of the *Roads Act 1993*, the road hereunder described is closed and the lands comprised therein cease to be public road and the rights of passage and access that previously existed in relation to the road is extinguished. Upon closing, title to the land, comprising the former public road, vests in the body specified in the Schedule hereunder.

The Hon Paul Toole, MP Minister for Lands and Forestry

DESCRIPTION

Parish – Teven; County – Rous

Land District – Lismore; LGA – Ballina

Road Closed: Lot 1 DP 1236461

File No: 17/05259

SCHEDULE

On closing, the land within Lot 1 DP 1236461 remains vested in the State of New South Wales as Crown land.

[n2018-527]

In pursuance of the provisions of the *Roads Act 1993*, the road hereunder described is closed and the lands comprised therein cease to be public road and the rights of passage and access that previously existed in relation to the road is extinguished. Upon closing, title to the land, comprising the former public road, vests in the body specified in the Schedule hereunder.

The Hon Paul Toole, MP Minister for Lands and Forestry

DESCRIPTION

Parishes – Carroll, Corry; County – Buller Land District – Tenterfield; LGA – Tenterfield

Road Closed: Lot 2 DP 1238227

File No: 14/03344

SCHEDULE

On closing, the land within Lot 2 DP 1238227 remains vested in the State of New South Wales as Crown land.

[n2018-528]

NOTIFICATION OF CLOSING OF A ROAD

In pursuance of the provisions of the *Roads Act 1993*, the road hereunder described is closed and the lands comprised therein cease to be public road and the rights of passage and access that previously existed in relation to the road is extinguished. Upon closing, title to the land, comprising the former public road, vests in the body specified in the Schedule hereunder.

The Hon Paul Toole, MP Minister for Lands and Forestry

DESCRIPTION

Parish – Jedburgh; County – Roxburgh Land District – Bathurst; LGA – Bathurst Regional

Road Closed: Lot 1 DP 1237564

File No: 17/08777

SCHEDULE

On closing, the land within Lot 1 DP 1237564 remains vested in the State of New South Wales as Crown land.

[n2018-529]

WITHDRAWAL OF LANDS FROM WESTERN LANDS LEASES

IT is hereby notified that in pursuance of Section 35Q of the *Western Lands Act 1901*, the land particularised in Column 1 has been withdrawn from the Western Lands Leases identified in Column 2 for the purpose of being dedicated as public road.

The Hon. Paul Toole M.P. Minister for Lands and Forestry

Description

Parishes – Varies Counties – Varies

Land District – Varies

LGA – Wentworth

Column 1 Land Withdrawn	Column 2 Western Lands	Column 3 Folio ID affected by	Column 4 Area Withdrawn	Column 5 Area of Lease
from Western Lands Lease (Lot/DP)	Lease affected by Withdrawal	Withdrawal	from Lease (ha)	following Withdrawal (ha)
1/1197018	979	5635/768534	27.00	1007
2/1197018	1602	5710/768610	16.11	593.0
3/1197018	2179	1239/762797	49.81	10504
4/1197018	1834	1273/762798	127.1	48303
5/1197018	5321	3068/765293	49.78	5367
6/1197018	1419	2/1158414	34.47	11697
7/1197018	1536	6676/820414	14.97	8394
8/1197018	1034	6212/769064	72.99	21253
9/1197018	1470	121/760678	46.59	17108
10/1197018	7082	3805/763156	0.7097	23197
12/1197018	7082	3805/763156	47.97	23149
13/1197018	3547	2/1195524; 3/802730	34.74	32954
14/1197018	7082	3805/763156	70.10	23150
15/1197018	1470	121/760678	0.2523	17108
16/1197018	3141	1131/762466	51.84	12955
17/1197018	3122	1132/762467	48.53	13194
18/1197018	3123	1133/762468	32.90	13447
19/1197018	7083	6906/1004307	29.53	27860
20/1197018	3547	2/1195524; 3/802730	152.7	32802
21/1197018	7082	3805/763156	89.67	23060
22/1197018	7083	6906/1004307	82.76	27778
24/1197018	7083	6906/1004307	56.83	27721
25/1197018	2991	1034/762260	35.13	9886
26/1197018	5948	3530/765823	7.386	5962
28/1197018	5948	3530/765823	22.08	5940
29/1197018	5946	3527/765820	31.29	7554
30/1197018	5947	3528/765821	12.97	5520
31/1197018	5946	3527/765820	22.46	7531
32/1197018	5944	3526/765819	9.911	8549
33/1197018	5945	6119/48784	10.42	2886
34/1197018	1536	6676/820414	53.81	8393

File No.: 14/00517

[n2018-530]

ADDITION OF LANDS TO A WESTERN LANDS LEASE

IT is hereby notified that in pursuance of Section 35C of the *Western Lands Act 1901*, the land particularised in Column 3, being the road closed in Column 4, has been added to the Western Lands Leases identified in Column 1.

The Hon. Paul Toole M.P. Minister for Lands and Forestry

Description

Parishes – Varies Counties – Varies

Land District - Varies

LGA – Wentworth

Column 1 Western Lands Lease No.	Column 2 Folio ID	Column 3 Area Addition (ha)	Column 4 Former WDR No	Column 5 Total Area following Addition (ha)
979	5635/768534	37	96	1034
1419	2/1158414	31	96	11731
1536	6676/820414	19	96	8409
1602	5710/768610	17	96	609.1
1834	1273/762798	128	96	48430
2179	1239/762797	51	96	10554
5321	3068/765293	51	96	5417
1034	6212/769064	88.62	97	21326
1470	121/760678	47.75	97	17156
7082	3805/763156	49	97	23198
1536	6676/820414	53	146	8447
5944	3526/765819	10	146	8559
5945	6119/48784	10	146	2896
5946	3527/765820	12	146	7585
3122	1132/762467	50	147	13243
3123	1133/762468	36	147	13480
3141	1131/762466	50	147	13007
7082	3805/763156	71	147	23220
7083	6906/1004307	34	147	27890

File No.: 14/00517

[n2018-531]

NOTIFICATION OF CLOSING OF A ROAD

IN pursuance of the provisions of the *Roads Act 1993*, the roads described in Column 1 of the Schedule hereunder are closed and the lands comprised therein cease to be public road and the rights of passage and access that previously existed in relation to the roads are extinguished. Upon closing the roads described in Column 1 the lands defined in Column 5 of the Schedule being the re-defined roads will be dedicated as public road.

The Hon. Paul Toole M.P. Minister for Lands and Forestry

Description

Parishes & Counties – Varies

Land District – Varies

LGA – Wentworth

Column 1 Western Division	Column 2 Gazetted	Column 3 Road Name	Column 4 Within Lot/DP	Column 5 Legal Roads
Road (WDR) No. &	Public Road	Roda Ivame	Willin LOI/DI	Network Deposited
Deposited Plan (DP)				Plan (DP) No.
96 (DP97096)	8 August 1980	Top Hut Road	5635/768534	1197018

Column 1 Western Division Road (WDR) No. & Deposited Plan (DP)	Column 2 Gazetted Public Road	Column 3 Road Name	Column 4 Within Lot/DP	Column 5 Legal Roads Network Deposited Plan (DP) No.
96 (DP97096)	8 August 1980	Top Hut Road	2/1158414	1197018
96 (DP97096)	8 August 1980	Top Hut Road	6676/820414	1197018
96 (DP97096)	8 August 1980	Top Hut Road	5710/768610	1197018
96 (DP97096)	8 August 1980	Top Hut Road	1273/762798	1197018
96 (DP97096)	8 August 1980	Top Hut Road	1239/762797	1197018
96 (DP97096)	8 August 1980	Top Hut Road	3068/765293	1197018
97 (DP97097)	8 August 1980	Wamberra Road	6212/769064	1197018
97 (DP97097)	8 August 1980	Wamberra Road	121/760678	1197018
97 (DP97097)	8 August 1980	Wamberra Road	2/1195524	1197018
97 (DP97097)	8 August 1980	Wamberra Road	3805/763156	1197018
146 (DP97146)	17 December 1982	Arumpo Road	6676/820414	1197018
146 (DP97146)	17 December 1982	Arumpo Road	3526/765819	1197018
146 (DP97146)	17 December 1982	Arumpo Road	6119/48784	1197018
146 (DP97146)	17 December 1982	Arumpo Road	3527/765820	1197018
147 (DP97147)	17 December 1982	Petro Mail Road	1132/762467	1197018
147 (DP97147)	17 December 1982	Petro Mail Road	1133/762468	1197018
147 (DP97147)	17 December 1982	Petro Mail Road	1131/762466	1197018
147 (DP97147)	17 December 1982	Petro Mail Road	3805/763156	1197018
147 (DP97147)	17 December 1982	Petro Mail Road	6906/1004307	1197018

File No.: 14/00517

[n2018-532]

NOTIFICATION OF CLOSING OF A ROAD

In pursuance of the provisions of the *Roads Act 1993*, the road hereunder described is closed and the lands comprised therein cease to be public road and the rights of passage and access that previously existed in relation to the road is extinguished. Upon closing, title to the land, comprising the former public road, vests in the body specified in the Schedule hereunder.

The Hon Paul Toole, MP Minister for Lands and Forestry

DESCRIPTION

Parish – Biridoo; County – Narromine Land District – Dubbo; LGA – Narromine

Road Closed: Lot 1 DP 1239033

File No: 09/11572

SCHEDULE

On closing, the land within Lot 1 DP 1239033 remains vested in the State of New South Wales as Crown land.

[n2018-533]

NOTIFICATION OF CLOSING OF A ROAD

In pursuance of the provisions of the Roads Act 1993, the road hereunder described is closed and the lands comprised therein cease to be public road and the rights of passage and access that previously existed in relation to

the road is extinguished. Upon closing, title to the land, comprising the former public road, vests in the body specified in the Schedule hereunder.

The Hon Paul Toole, MP Minister for Lands and Forestry

DESCRIPTION

Parish – Mongarlowe; County – St Vincent

Land District – Braidwood; LGA – Queanbeyan-Palerang Regional

Road Closed: Lot 1 DP 1238623

File No: 17/10227

SCHEDULE

On closing, the land within Lot 1 DP 1238623 remains vested in the State of New South Wales as Crown land.

[n2018-534]

NOTIFICATION OF CLOSING OF A ROAD

In pursuance of the provisions of the *Roads Act 1993*, the road hereunder described is closed and the lands comprised therein cease to be public road and the rights of passage and access that previously existed in relation to the road is extinguished. Upon closing, title to the land, comprising the former public road, vests in the body specified in the Schedule hereunder.

The Hon Paul Toole, MP Minister for Lands and Forestry

DESCRIPTION

Parish – Petersham; County – Cumberland Land District – Metropolitan; LGA – Inner West

Road Closed: Lot 1 DP 1232407

File No: 17/00813

SCHEDULE

On closing, the land within Lot 1 DP 1232407 remains vested in Inner West Council as operational land for the purposes of the *Local Government Act 1993*.

Council Reference: DW3930701

[n2018-535]

NOTIFICATION OF CLOSING OF A ROAD

In pursuance of the provisions of the *Roads Act 1993*, the road hereunder described is closed and the lands comprised therein cease to be public road and the rights of passage and access that previously existed in relation to the road is extinguished. Upon closing, title to the land, comprising the former public road, vests in the body specified in the Schedule hereunder.

The Hon Paul Toole, MP Minister for Lands and Forestry

DESCRIPTION

Parish – Taloumbi; County – Clarence

Land District - Grafton; LGA - Clarence Valley

Road Closed: Lot 2 DP 1207681

File No: 14/09388

SCHEDULE

On closing, the land within Lot 2 DP 1207681 remains vested in the State of New South Wales as Crown land.

[n2018-536]

In pursuance of the provisions of the *Roads Act 1993*, the road hereunder described is closed and the lands comprised therein cease to be public road and the rights of passage and access that previously existed in relation to the road is extinguished. Upon closing, title to the land, comprising the former public road, vests in the body specified in the Schedule hereunder.

The Hon Paul Toole, MP Minister for Lands and Forestry

DESCRIPTION

Parish - Hyland; County - Fitzroy

Land District – Armidale; LGA – Clarence Valley

Road Closed: Lot 1 DP 1238877

File No: 17/09022

SCHEDULE

On closing, the land within Lot 1 DP 1238877 remains vested in the State of New South Wales as Crown land.

[n2018-537]

ROADS ACT 1993 - ORDER

TRANSFER OF A CROWN ROAD TO A COUNCIL

In pursuance of the provisions of section 151, *Roads Act 1993*, the Crown road specified in Schedule 1 is hereby transferred to the Roads Authority specified in Schedule 2 hereunder, and as from the date of publication of this notice, the road specified in schedule 1 ceases to be a Crown road.

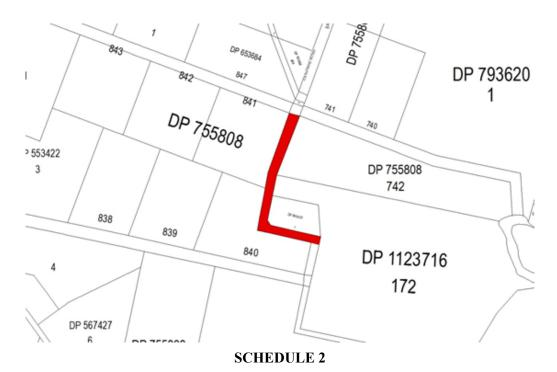
The Hon Paul Toole, MP Minister for Lands and Forestry

SCHEDULE 1

Parish – Armidale; County – Sandon

Land District – Armidale; LGA – Armidale Regional

Crown road shown coloured in red on diagram hereunder.



Roads Authority: Armidale Regional Council

Lands Reference: 18/00772

[n2018-538]

APPOINTMENT OF CORPORATION TO MANAGE RESERVE TRUST

Pursuant to section 95 of the Crown Lands Act 1989, the corporation specified in Column 1 of the Schedule hereunder is appointed to manage the affairs of the reserve trust specified opposite thereto in Column 2, which is trustee of the reserve referred to in Column 3 of the Schedule.

The Hon Paul Toole, MP Minister for Lands and Forestry

Schedule

Column 1	Column 2	Column 3
Local Lands Services	Edinglassie Travelling Stock (R1039049) Reserve Trust	Reserve No. 1039049 Public Purpose: rural services,
For a term commencing the date of this notice		travelling stock Notified: This Day
		File Reference: 09/00690

[n2018-539]

ESTABLISHMENT OF RESERVE TRUST

Pursuant to section 92(1) of the *Crown Lands Act 1989*, the reserve trust specified in Column 1 of the Schedule hereunder is established under the name stated in that Column and is appointed as trustee of the reserve specified opposite thereto in Column 2 of the Schedule.

The Hon Paul Toole, MP Minister for Lands and Forestry

Schedule

Column 1	Column 2
	Reserve No. 1039049 Public Purpose: rural services, travelling stock Notified: This Day File Reference: 09/00690

[n2018-540]

RESERVATION OF CROWN LAND

Pursuant to section 87 of the Crown Lands Act 1989, the Crown land specified in Column 1 of the schedule hereunder is reserved as specified opposite thereto in Column 2 of the Schedule.

The Hon Paul Toole, MP Minister for Lands and Forestry

Schedule

Column 1	Column 2
Land District: Muswellbrook Local Government Area: Muswellbrook Council Locality: Muswellbrool	Reserve No. 1039049 Public Purpose: travelling stock, rural services
Whole Lots: Lot 111 DP 1065962, Lot 114 DP 1078759 Parish Brougham County Durham	
Area: about 166.8 hectares File Reference: 09/00690	

[n2018-541]

DECLARATION OF LAND TO BE CROWN LAND

PURSUANT to section 138 of the *Crown Lands Act 1989*, the land described in the Schedule hereunder, is declared to be Crown land within the meaning of that Act.

The Hon Paul Toole, MP Minister for Lands and Forestry

SCHEDULE

Description

Land District – Muswellbrook

Location – Edinglassie

Council – Muswellbrook

Parish – Brougham

County – Durham

Lot 111 DP 1065962 Lot 114 DP 1078759 Area: 166.8 hectares

File Ref: 09/00690

[n2018-542]

ROADS ACT 1993

ORDER

Transfer of a Crown Road to Council

In pursuance of the provisions of Section 151, *Roads Act 1993*, the Crown public road specified in Schedule 1 is transferred to the Roads Authority specified in Schedule 2, as from the date of publication of this notice and from that date the road specified in Schedule 1 ceases to be a Crown public road.

THE HON PAUL TOOLE, MP Minister for Lands and Forestry

SCHEDULE 1

Land District – Metropolitan;

Local Government Area – Northern Beaches;

Parish – Manly Cove;

County - Cumberland;

That part of Crown public road located off Oxford Falls Road at Oxford Falls as shown by orange outline on the diagram hereunder.



SCHEDULE 2

Roads Authority: Northern Beaches Council

File No: 18/00686

SCHEDULE 1

Land District - Metropolitan;

Local Government Area – Blue Mountains;

Parish – Nepean;

County – Cook;

Crown public road located off Purvines Road known as Fogg Place at Yellow Rock as shown by orange outline on the diagram hereunder.



SCHEDULE 2

Roads Authority: Blue Mountains City Council

File No: 18/00530

SCHEDULE 1

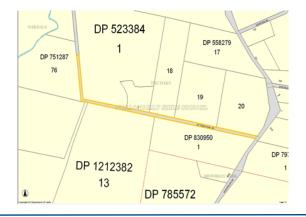
Land District – Picton;

Local Government Area – Wollondilly Shire Council;

Parish – Picton

County - Camden;

That part of Crown public road known as Victoria Park Road at The Oaks as shown by orange outline on the diagram hereunder.



SCHEDULE 2

Roads Authority: Wollondilly Shire Council

File No: 16/04630

[n2018-543]

NOTIFICATION OF CLOSING OF A ROAD

In pursuance of the provisions of the *Roads Act 1993*, the road hereunder described is closed and the lands comprised therein cease to be public road and the rights of passage and access that previously existed in relation to the road is extinguished. Upon closing, title to the land, comprising the former public road, vests in the body specified in the Schedule hereunder.

The Hon Paul Toole, MP Minister for Lands and Forestry

DESCRIPTION

Parishes – Ningear, Yoee; County – Leichhardt Land District – Coonamble; LGA – Coonamble

Road Closed: Lot 2 DP 1235275, Lot 1 DP 1235636

File No: 16/07267

SCHEDULE

On closing, the land within Lot 2 DP 1235275, Lot 1 DP 1235636 remains vested in the State of New South Wales as Crown land.

[n2018-544]

NOTIFICATION OF CLOSING OF A ROAD

In pursuance of the provisions of the *Roads Act 1993*, the road hereunder described is closed and the lands comprised therein cease to be public road and the rights of passage and access that previously existed in relation to the road is extinguished. Upon closing, title to the land, comprising the former public road, vests in the body specified in the Schedule hereunder.

The Hon Paul Toole, MP Minister for Lands and Forestry

DESCRIPTION

Parish – Jedburgh; County – Roxburgh

Land District – Bathurst; LGA – Bathurst Regional

Road Closed: Lots 1-3 DP 1216176

File No: 15/09168

SCHEDULE

On closing, the land within Lots 1-3 DP 1216176 remains vested in the State of New South Wales as Crown land.

[n2018-545]

NOTICE OF PURPOSE OTHER THAN THE DECLARED PURPOSE PURSUANT TO SECTION 34A(2)(b) OF THE CROWN LANDS ACT 1989

Pursuant to section 34A(2)(b) of the *Crown Lands Act 1989*, the Crown reserve(s) specified in Column 2 of the Schedule is to be used or occupied under a relevant interest granted for the purpose(s) specified in Column 1 of the Schedule where such use or occupation is other than the declared purpose of the reserve

The Hon Paul Toole, MP Minister for Lands and Forestry

Schedule

Column 1	Column 2
grazing	Reserve No. 751275
	Public Purpose: future public requirements
	Notified: 29 June 2007
	File Reference: 17/08517

Schedule

Column 1	Column 2
community event	Reserve No. 170136
	Public Purpose: future public requirements
	Notified: 27 April 1990
	File Reference: 17/08843

Schedule

Column 1	Column 2
earthworks	Reserve No. 145
	Public Purpose: public recreation
	Notified: 3 April 1886
	File Reference: 16/02247

Schedule

Column 1	Column 2
residence	Reserve No. 83535
accommodation house	Public Purpose: future public requirements
	Notified: 27 October 1961
	File Reference: 17/10021

Schedule

Column 1	Column 2
environmental rehabilitation	Reserve No. 180069
	Public Purpose: port facilities and services
	Notified: 28 June 1996
	File Reference: 17/10684

Schedule

Column 1	Column 2
pipeline	Dedication No. 590125
	Public Purpose: water supply
	Notified: 28 July 1900
	File Reference: 17/03476
	Dedication No. 590129
	Public Purpose: addition, water supply
	Notified: 20 May 1960
	File Reference: 17/03476

Schedule

Column 1	Column 2
sporting event	Reserve No. 72523
	Public Purpose: camping, travelling stock
	Notified: 21 November 1947
	File Reference: 18/00678

[n2018-546]

DISSOLUTION OF RESERVE TRUST

Pursuant to section 92(3) of the *Crown Lands Act 1989*, the reserve trust specified in Column 1 of the Schedule hereunder, which was established in respect of the reserve specified opposite thereto in Column 2 of the Schedule, is dissolved.

The Hon Paul Toole, MP Minister for Lands and Forestry

Schedule

Column 1	Column 2
Barellan Windbreak Trust	Reserve No. 78846 Public Purpose: preservation of trees, public recreation Notified: 24 August 1956
	File Reference: GH89R49

[n2018-547]

APPOINTMENT OF TRUST BOARD MEMBERS

Pursuant to section 93 of the *Crown Lands Act 1989*, the persons whose names are specified in Column 1 of the Schedule hereunder are appointed, for the terms of office specified in that Column, as members of the trust board for the reserve trust specified opposite thereto in Column 2, which has been established and appointed as trustee of the reserve referred to opposite thereto in Column 3 of the Schedule.

The Hon Paul Toole, MP Minister for Lands and Forestry

Schedule

Column 1	Column 2	Column 3
Rowan Thomas Volkofsky (new	Bearbong Recreation Reserve Trust	
member)		Public Purpose: public recreation
Gregory Maurice Semmler (new		Notified: 2 November 1928
member)		
		File Reference: 08/2845
For a term commencing the date of		
this notice and expiring 28 February		
2019.		

[n2018-548]

APPOINTMENT OF TRUST BOARD MEMBERS

Pursuant to section 93 of the *Crown Lands Act 1989*, the persons whose names are specified in Column 1 of the Schedule hereunder are appointed, for the terms of office specified in that Column, as members of the trust board for the reserve trust specified opposite thereto in Column 2, which has been established and appointed as trustee of the reserve referred to opposite thereto in Column 3 of the Schedule.

The Hon Paul Toole, MP Minister for Lands and Forestry

Schedule

Column 1	Column 2	Column 3
Douglas Phillip Green (new	Inverell Rifle Range (R67992)	Reserve No. 67992
member)	Reserve Trust	Public Purpose: rifle range
		Notified: 4 November 1938
For a term commencing the date of this notice and expiring 31 December 2021.		File Reference: AE91R1

Schedule

Column 1	Column 2	Column 3
Raymond Lindsay Gobbert (reappointment) Brian Charles Leader (reappointment)	Rob Roy Recreation Reserve Trust	Reserve No. 60599 Public Purpose: public recreation Notified: 20 July 1928
Brian Murray Page (re-appointment) For a term commencing the date of this notice and expiring 15 February 2023.		File Reference: AE83R48

[n2018-549]

Other Government Notices

ANTI-DISCRIMINATION ACT 1977

EXEMPTION ORDER

Under the provisions of section 126 of the *Anti-Discrimination Act 1977*, an exemption is given from sections 8 and 51 of the *Anti-Discrimination Act 1977* to **PHN MURRAY LIMITED** to designate and recruit four Aboriginal Access Advisor positions for Aboriginal and Torres Strait Islander persons only.

This exemption will remain in force for 5 years.

Dated this 7th day of February 2018

Elizabeth Wing Senior Manager, Operations Delegate of the President Anti-Discrimination Board of NSW

[n2018-550]

ASSOCIATIONS INCORPORATION ACT 2009

NOTICE UNDER SECTION 509(5) OF THE CORPORATIONS ACT 2001 AS APPLIED BY SECTION 64 OF THE ASSOCIATIONS INCORPORATION ACT 2009

Notice is hereby given that the Incorporated Association mentioned below will be deregistered when three months have passed after 08 February 2018.

LIFE EDUCATION NSW GREATER SOUTH WEST REGION INCORPORATED

INC9875850

Dated this 9th day of February 2018

C Gowland

Delegate of the Secretary

& Director Registry Services

[n2018-551]

ASSOCIATIONS INCORPORATION ACT 2009

NOTICE UNDER SECTION 509(5) OF THE CORPORATIONS ACT 2001 AS APPLIED BY SECTION 64 OF THE ASSOCIATIONS INCORPORATION ACT 2009

Notice is hereby given that the Incorporated Association mentioned below will be deregistered when three months have passed after 29 January 2018.

THE SCOTS SCHOOL ALBURY PARENTS & FRIENDS ASSOCIATION INCORPORATED

INC9895808

Dated this 7th day of February 2018

C Gowland

Delegate of the Secretary

& Director Registry Services

[n2018-552]

ASSOCIATIONS INCORPORATION ACT 2009

Cancellation of incorporation pursuant to section 74

TAKE NOTICE that the incorporation of the following associations is cancelled by this notice pursuant to section 74 of the *Associations Incorporation Act 2009*.

CLEAR SPOT CLUB INCORPORATED	INC1601251
GRADUATES GARDEN CLUB MARK II INCORPORATED	INC9877917
MUDGEE CHRISTIAN EDUCATION ASSOCIATION INCORPORATED	INC9890316

MURRINGO AND DISTRICT HISTORICAL AND HERITAGE ASSOCIATION INCORPORATED	INC1701231
MURRURUNDI WOMENS BOWLING CLUB INC	INC1701052
SCOTTISH HOUSE AUSTRALIAN SCOTTISH CULTURAL & INFORMATION CENTRE INCORPORATED	Y2125546

Cancellation is effective as at the date of gazettal.

Dated this 14 February 2018.

Robyne Lunney Delegate of the Commissioner NSW Fair Trading

[n2018-553]

ASSOCIATIONS INCORPORATION ACT 2009

Cancellation of registration pursuant to section 80

TAKE NOTICE that THE APOSTOLIC FAITH MISSION OF PORTLAND OREGON INCORPORATED INC9880709 became registered under the *Corporations Act 2001* as APOSTOLIC FAITH CHURCH OF POTRLAND OREGON LIMITED ACN 622 946 356, a company limited by guarantee, on 4 January 2018, and accordingly its registration under the *Associations Incorporation Act 2009* is cancelled as of that date.

Jodie Matheson Delegate of the Commissioner, NSW Fair Trading 14 January 2018

[n2018-554]

ASSOCIATIONS INCORPORATION ACT 2009

Cancellation of Registration pursuant to Section 76

TAKE NOTICE that the registration of the following associations is cancelled by this notice pursuant to section 76 of the *Associations Incorporation Act 2009*.

ACHACHE ST. GEORGE CHARITY ASSOCIATION INCORPORATED	INC1401631
ASSOCIATION OF FTHIOTES "THERMOPYLAE" INCORPORATED	Y2242003
AT THE VANISHING POINT – CONTEMPORARY ART INCORPORATED	INC9891704
AUSTRALIA – CHINA EXCHANGE ORGANIZATION INCORPORATED	INC9887809
AUSTRALIAN COMPACT SPEEDCAR ASSOC INCORPORATED	INC9885066
AUSTRALIAN INSTITUTE OF CULTURE & EDUCATION INCORPORATED	INC9896522
BIKERS ANON INCORPORATED	INC9878936
BULL AND BUSH SOCIAL CLUB INCORPORATED	INC9895133
CAMPBELLTOWN EAGLES RUGBY LEAGUE FOOTBALL CLUB	INC9888442
INCORPORATED	
CHINESE CHAMBER OF COMMERCE OF NSW INCORPORATED	INC9892078
CITY BUSINESS SWAP INCORPORATED	INC9891570
CITY OF ORANGE SWIM CLUB INCORPORATED	Y2813031
FOLK IN BROKE EVENTS INCORPORATED	INC9894411
FUTURE OF THE CHILDREN INCORPORATED	INC9895653
GENERATION FRESH INCORPORATED	INC9894603
GOONELLABAH SOFTBALL CLUB INCORPORATED	INC9876182
GRESFORD DISTRICT LANDCARE GROUP INCORPORATED	Y1863409
ITI SYDNEY INCORPORATED	INC9890624

LIFE NETWORK AUSTRALIA INCORPORATED	INC9891357
LIGHTNING RIDGE TIGERS JUNIOR RUGBY LEAGUE CLUB INCORPORATED	INC9880953
LITHGOW HOTEL COUGARS CRICKET CLUB INCORPORATED	INC9884577
LIVERPOOL SWIM CLUB INCORPORATED	INC9887092
LYNCHS CREEK COMMUNITY HALL INCORPORATED	INC9893575
NORTH COAST CAGE BIRD CLUB INCORPORATED	INC9885317
NORTHERN BEACHES PACIFIC AND MAORI WORK ON THE STREETS INCORPORATED	INC9895292
NORTHERN DISTRICTS DUCATI OWNERS CLUB (NSW) INCORPORATED	Y2442434
NOWRA PHYSICAL CULTURE CLUB INCORPORATED	Y2105603
ONESIE DONESIE INCORPORATED	INC1401101
PINE RIDGE LANDCARE GROUP INCORPORATED	INC9874879
ROBERTSON CHAMBER OF COMMERCE INCORPORATED	INC9874758
ROUND HILL HOTEL SOCIAL CLUB INCORPORATED	INC9894197
SCGA PARENTS & FRIENDS INCORPORATED	INC9891306
SEAGULLS SOCIAL BOWLS CLUB INCORPORATED	INC9887733
SYDNEY HARARI COMMUNITY ASSOCIATION INCORPORATED	INC9894646
SYDNEY NORTH WOMEN'S HOCKEY ASSOCIATION INC	Y1350006
THE CAPITAL COUNTRY MUSIC ASSOCIATION INCORPORATED	Y1836020
THE COMBINED GAELIC CLANS OF AUSTRALASIA INCORPORATED	INC9894187
TOMAREE MUSICAL THEATRE COMPANY INCORPORATED	Y0504647
TRUNGLEY HALL LANDCARE INCORPORATED	Y1928748
WORLD DANTA FEDERATION INCORPORATED	INC9894554

Cancellation is effective as at the date of gazettal.

Dated this 14th day of February 2018.

Christine Gowland Delegate of the Commissioner NSW Fair Trading

[n2018-555]

COMPANION ANIMALS REGULATION 2008

ORDER

Organisations approved by the Chief Executive, Local Government under clause 16(d) of the Companion Animals Regulation 2008

Pursuant to clause 16(d) of the *Companion Animals Regulation 2008*, the organisation listed in Schedule 1 is hereby approved, subject to the conditions contained in Schedule 2.

SCHEDULE 1

Name of organisation	Address of organisation
Wally's Dog Rescue	595 Bindogundra Road, Parkes NSW 2870

SCHEDULE 2

- 1. The exemption under clause 16(d) of the *Companion Animals Regulation 2008* from the requirements of section 9 of the *Companion Animals Act 1998* only applies to an animal in the custody of an organisation listed in Schedule 1:
 - a) if the organisation is holding that animal for the sole purpose of re-housing the animal with a new owner; and

- b) if the organisation maintains appropriate records that show compliance with the *Companion Animals Act 1998*, *Companion Animals Regulation 2008* and the Guidelines for Approval to be an Organisation Exempt from Companion Animal Registration under clause 16(d) of the *Companion Animals Regulation 2008*; and
- c) if the organisation maintains a register that is made available to the relevant local council and the Office of Local Government as requested. The Register must list the names of all carers involved in the rehoming of animals and the locations of all animals received under the exemption while in the custody of the organisation.
- 2. The exemption under clause 16(d) of the *Companion Animals Regulation 2008* from the requirements of section 9 of the *Companion Animals Act 1998* expires five years from the date of this order, unless revoked or varied at an earlier time.

Sonja Hammond Manager, Performance Office of Local Government

Date:

[n2018-556]

DISTRICT COURT ACT 1973

District Court of New South Wales

Direction

Pursuant to section 32 of the *District Court Act 1973*, I direct that the District Court shall sit in its civil jurisdiction at the place and time shown as follows:

Armidale	10.00am	19 March 2018 (1 week)
		Sittings Cancelled

Dated this 9th day of February 2018.

Justice D Price AM Chief Judge

[n2018-557]

DISTRICT COURT ACT 1973

District Court of New South Wales

Direction

Pursuant to section 173 of the *District Court Act 1973*, I direct that the District Court shall sit in its criminal jurisdiction at the place and time shown as follows:

Bathurst	10am	20 August 2018 (4 weeks)
		Special Fixture
Coffs Harbour	10am	19 November 2018 (1 week)
		Super Callover
Griffith	10am	13 August 2018 (2 weeks)
		Special Fixture
Nowra	10am	3 September 2018 (4 weeks)
		Special Fixture

Dated this 12th day of February 2018

Justice D Price AM Chief Judge

[n2018-558]

GEOGRAPHICAL NAMES ACT 1966

Notice to amend address locality boundaries in the Yass Valley Local Government Area

PURSUANT to the provisions of Section 10 of the *Geographical Names Act 1966*, the Geographical Names Board notifies that it has, on this day, amended the address locality boundaries between Nanima, Murrumbateman, Yass River, Bellmount Forest and Gundaroo in the Yass Valley Local Government Area as shown on map GNB3823-3.

The position and extent for these feature is recorded and shown within the Geographical Names Register of New South Wales. This information can be accessed through the Board's website at www.gnb.nsw.gov.au

NARELLE UNDERWOOD Chair Geographical Names Board PO Box 143 BATHURST NSW 2795

[n2018-559]

GEOGRAPHICAL NAMES ACT 1966

PURSUANT to the provisions of Section 10 of the *Geographical Names Act 1966*, the Geographical Names Board has this day assigned the name listed hereunder as a geographical name.

Shoalhaven Heads Reef for a reef within Shoalhaven Bight, approximately 3.7kms east of Shoalhaven Heads, 6km north-east of Crookhaven Heads and 8km south-west of Black Head.

The position and extent for this feature is recorded and shown within the Geographical Names Register of New South Wales. This information can be accessed through the Board's website at www.gnb.nsw.gov.au

NARELLE UNDERWOOD Chair Geographical Names Board PO Box 143 BATHURST NSW 2795

[n2018-560]

PASSENGER TRANSPORT ACT 2014

Section 39

Transport for NSW

NSW Trains Coach Services Carriage of Passengers Less Than 40 Kilometres Passenger Service Contract Exemption Order

I, Rodd Staples, Secretary of the Department of Transport, on behalf of Transport for NSW, under section 39(4) of the *Passenger Transport Act 2014* exempt a public passenger service satisfying the description below from the requirement to be operated under the authority of a passenger service contract.

Description of public passenger service

A NSW Trains coach service between two or more stops on the NSW trains regional coach network, where the distance between those locations is less than 40 kilometres, subject to the following condition:

Condition

The exemption only applies to the extent of enabling the carriage of passengers between NSW Trains coach stops that are less than 40 kilometres apart, by or on behalf of NSW Trains.

Revocation of previous order

The exemption order published in Gazette No 103 of 22 September 2017 at page 5641 is revoked.

Publication

This Order is required to be published in the Gazette.

Date of Effect and Termination

This Order takes effect on the date it is published in the Gazette and will continue in force until revoked.

This Order may be revoked at any time by Transport for NSW.

Rodd Staples Secretary

Date: 24/1/18

Note:

As at time of publication, this order enables customers to travel as passengers between these stops and another stop less than 40 kilometres distant by line of route:

North Region			
Allworth	Casino	Lismore	Smiths Lake turnoff
Alstonville	Chinderah	Lismore Town	Sth Tweed Heads
Ballina	Clunes	Macksville	Stratford
Ballina West	Cowper	Maclean	Stroud
Bangalow	Craven	Mooball	Stroud Road
Belbora	Eltham	Mount George	Suffolk Park
Bexhill	Forster	Mullumbimby	Taree
Billinudgel	Forster Keys	Murwillumbah	Tea Gardens
Binna Burra	Gloucester Town	Nambucca Heads	Tea Gardens turnoff
Bogangar	Goonellabah	Nerong	Tiona Park
Booral	Grafton	Newcastle	Tuncurry
Broadmeadow	Hallidays Point	Ocean Shores	Tweed Heads
Brunswick Heads	Hastings Point	Pacific Palms	Tyndale
Bulahdelah	Hawks Nest	Palm Beach	Ulmarra
Bungwahl	Karuah	Palmers Island	Wards River
Burleigh Heads	Kingscliff	Port Macquarie	Wauchope
Burrell Creek	Krambach	Pottsville	Wingham Town
Burringbar	Lennox Head	Raymond Terrace	Wollongbar
Byron Bay	Limeburners Creek	Robina	
South Region		<u>'</u>	
Bega	Canberra (Kingston)	Howlong	Nimmitabel
Bemboka	Cooma	Mathoura	Pambula
Bowral	Corowa	Merimbula	Queanbeyan
Bredbo	Deniliquin	Michelago	Robertson
Bundanoon	Echuca	Moama	Wolumla
Burrawang	Eden	Moss Vale	Yass Junction
Canberra (Civic)	Exeter	Murrumbateman	Yass Town
West Region	1	+	
Lithgow	Wallerawang		

[n2018-561]

WORKERS COMPENSATION COMMISSION RULES

Workplace Injury Management and Workers Compensation Act 1998

Order under section 364

I, Victor Dominello, Minister for Finance, Services and Property, pursuant to section 364 of the *Workplace Injury Management and Workers Compensation Act 1998,* do by this my Order amend the *Workers Compensation Commission Rules 2011* in the manner set out in the Schedule hereto.

These amendments take effect on and from 29 - 1 - 2018.

VICTOR DOMINELLO, MP
Minister for Finance, Services and Property

Schedule to Order under Section 364 2018 amendments to Workers Compensation Commission Rules 2011

Rule	Amendment
3.2(1)	Delete rule 3.2(1) and replace with the following:
	"(1) The Commission may by order extend or abridge any time fixed by these rules or under Part 9 of Chapter 7 of the 1998 Act, except the extension of time fixed under section 352(4) of the 1998 Act, which must be made under rule 16.2(12)."
8.2	Delete rule 8.2 and replace with the following:
	"(1) Where these rules require service on the Authority, that service is to be effected at the office of the Authority at:
	Executive Office - Workers & Home Building Compensation Regulation, State Insurance Regulatory Authority, 92-100 Donnison Street Gosford NSW 2250
	(2) Service of a document may be effected at the office of the Authority:
	(a) by hand, by delivering it to the address set out in subrule (1), or
	(b) by post, by sending it by prepaid post to:
	Executive Office - Workers & Home Building Compensation Regulation, State Insurance Regulatory Authority Locked Bag 2906 Lisarow NSW 2252."
10.3(1)	Delete rule 10.3(1)(b) and replace with the following:
	"(b) Where a party proposes to rely on the oral evidence of a witness, the party must lodge and serve a document containing:
	(i) the name of the witness, and
	(ii) a written statement of the evidence to be given by the witness and signed by the witness; and"
10.3(1)	Insert after rule 10.3(1)(b):
	"(c) where the proceedings include a claim for weekly payments of compensation, the employer must provide a schedule of all weekly payments of compensation paid including the amounts and periods."
16.2(3)	Delete rule 16.2(3) and replace with the following:
	"(3) If the Registrar is not satisfied that the requirements of section 352 of the 1998 Act,

Rule	Amendment
	or any applicable rules, regulations and Practice Directions as to the making of the appeal, have been complied with, he or she may particularise the non-compliance in a Direction to rectify procedural deficiencies, as an alternative to refusing to accept, seal, issue or register the document. The appeal will not proceed further until the Registrar is satisfied the appeal is procedurally compliant."
17.7	Delete rule 17.7 and replace with the following:
	"(1) Where a defendant has served notification in accordance with section 317(1) of the 1998 Act, either party may refer the dispute to the Registrar for determination in accordance with section 317(2) of the 1998 Act. The lodging party must lodge with the application the following:
	(a) a copy of the pre-filing statement, and
	(b) a copy of the defendant's notification issued under section 317(1) of the 1998 Act, and
	(c) submissions detailing the extent to which the pre-filing statement is disputed.
	(2) The party lodging an application referred to in subrule (1) must serve a sealed copy of the application, including any attachments, on:
	(a) all other parties to the proceedings, and
	(b) where any of those parties is an employer (but not a self-insurer), the employer's insurer,
	within 7 days after the Registrar registers the application.
	(3) The party lodging an application must lodge a certificate of service within 7 days of the date of service, certifying service of the sealed application on the other parties.
	(4) A party may lodge submissions in reply to an application, within 14 days of being served. Upon receipt of submissions in reply, or on expiry of the period of 14 days, whichever occurs first, the dispute will be referred to the Registrar.
	(5) Where a dispute is referred for determination in accordance with subrule (4), the Registrar may:
	(a) give a direction for the filing of submissions and supporting documents upon which a party relies,
	(b) give a direction to the claimant as to the action necessary to cure any defect in the pre-filing statement, within a prescribed time, or
	(c) determine that the pre-filing statement served by the claimant is not defective.
	(6) Where a defendant has given notification in accordance with section 317(1) of the 1998 Act and subsequently in respect of the same claim serves a pre-filing defence as

Rule	Amendment
	referred to in rule 17.5:
	(a) the pre-filing statement is taken to have been served, and
	(b) the defendant is taken to have waived any allegation in the notification that the pre-filing statement is defective."

[n2018-562]

WORKERS COMPENSATION COMMISSION RULES

Workplace Injury Management and Workers Compensation Act 1998

Order under section 364

I, Victor Dominello, Minister for Finance, Services and Property, pursuant to section 364 of the *Workplace Injury Management and Workers Compensation Act 1998,* do by this my Order amend the *Workers Compensation Commission Rules 2011* in the manner set out in the Schedule hereto.

These amendments take effect on and from 7 - 2 - 2018.

VICTOR DOMINELLO, MP
Minister for Finance, Services and Property

Schedule to Order under Section 364

Second tranche of January 2018 amendments to Workers Compensation Commission Rules 2011

Rule	Amendment
3.2	Delete rule 3.2 and replace with the following:
	"(1) The Commission may by order extend or abridge any time fixed by these rules or under Part 9 of Chapter 7 of the 1998 Act, except the extension of time fixed under section 352(4) of the 1998 Act, which must be made under rule 16.2(12).
	(2) For the avoidance of doubt, it is declared that the functions of the Commission under subrule (1) may be exercised by the Registrar.
	(3) The Commission constituted as it was when it made a decision or order that fixed a period of time may, on the application of a party or of its own motion, extend or abridge that period."

[n2018-563]

COUNCIL NOTICES

ALBURY CITY COUNCIL

ROADS ACT 1993

Naming of Roads

Notice is hereby given that Albury City Council, pursuant to section 162 of the *Roads Act 1993*, has officially named the road(s) as shown hereunder:

Name	Locality
BAROSSA WAY	Thurgoona
Description	

Description

Barossa Way will be located within the "Grange" Subdivision. The Grange Subdivision is located at Thurgoona. It is the primary access into the subdivision. Barossa Way will commence at Ava Avenue, it will run in a southwest direction for approximately 270 metres, it will conclude at the intersection of Clare Circuit and McLaren Boulevard.

Name	Locality
MCLAREN BOULEVARD	Thurgoona

Description

McLaren Boulevard will be located within the "Grange" Subdivision at Thurgoona. McLaren Boulevard will commence at the intersection of Barossa Way and Clare Circuit and conclude at Clare Circuit. McLaren Boulevard is approximately 420 metres long.

Name	Locality
CLARE CIRCUIT	Thurgoona
D	

Description

Clare Circuit will be located within the "Grange" Subdivision at Thurgoona. It will commence at the intersection of Barossa Way and McLaren Boulevard and conclude at the southern intersection of Barossa Way and McLaren Boulevard. Clare Circuit is approximately 220 metres in length.

Name	Locality
YARRA MEWS	Thurgoona
Description	

Yarra Mews will be located within the "Grange" Subdivision at Thurgoona. Yarra Mews will commence at McLaren Boulevard and extend in a south-west direction for approximately 35 metres.

FRANK ZAKNICH, GENERAL MANAGER, Albury City Council, PO Box 323, ALBURY NSW 2640

GNB Ref: 0021 [n2018-564]

CLARENCE VALLEY COUNCIL

Local Government Act 1993, Section 713

Sale of Land for Overdue Rates

NOTICE is hereby given to the persons named hereunder, that the CLARENCE VALLEY COUNCIL has resolved, in pursuance of Section 713 of the *Local Government Act 1993*, to sell the land described hereunder of which the person(s) named are known to the Council to be the owner(s) or to have an interest in the land on which the amount of rates stated in each case, as at 30 June 2017, is due:

Owner or person having interest in the land (a)	Description (b)	Rates overdue for more than 5 years (incl extra charges) (c)	Rates overdue and in arrears (incl extra charges) (d)	Total (e)
HAMILTON, Mary	LOT 14 SEC 1 DP 758409	\$3,241.40	\$3,905.70	\$7,147.10
THURGAR, Deborah Anne MORTGAGE: COMMONWEALTH BANK OF AUSTRALIA CAVEAT BY LEGAL AID COMMISSION OF NSW CAVEAT BY THE PROTHONOTARY OF THE SUPREME COURT OF NSW	LOT 1231 DP 786279	\$2,737.35	\$8,305.84	\$11,043.19
MCCLYMONT, George Alexander	LOTS 3 & 4 DP 111766	\$4,396.14	\$4,776.09	\$9,172.23
SMITH, Alan Douglas & SMITH, Judith Kay MORTGAGE TO SECURE FUNDING PTY LTD	LOT 1 DP 391385	\$14,786.79	\$18,974.03	\$33,760.82
HURST, Michael John & HURST, Rhonda Caroline MORTGAGE TO MEMBERS EQUITY BANK LIMITED	LOT 4 DP 11466	\$5,359.75	\$14,842.80	\$20,202.55
WALKER, Derek Neil CAVEAT BY DOROTHY HOLT	LOT 1 DP 715225	\$19,493.85	\$21,452.19	\$40,946.04
ARMSTRONG, Colin Jeffrey	LOT 1 DP 726501	\$4,954.50	\$5,685.12	\$10,639.62
FOSTER, Florence Ethel	LOT 1 DP 46077	\$4,148.11	\$4,706.72	\$8,854.83
FYRONU PTY. LIMITED	LOT 4 DP 728277	\$5,067.23	\$4,922.19	\$9,989.42
GRAHAM, William John	LOT 1 DP 128778	\$5,070.25	\$4,922.90	\$9,993.15
JEFFREY, Joseph Edward MORTGAGE: BANANACOAST COMMUNITY CREDIT UNION LTD CHARGE TO VICTIMS COMPENSATION TRIBUNAL PURSUANT TO SECTION 58A THE VICTIMS SUPPORT AND REHABILITATION ACT 1996	LOT 1 DP 800214	\$1,532.47	\$9,361.50	\$10,893.97
D. C. BLOMFIELD PTY LIMITED	LOT 1 DP 127107	\$5,964.54	\$5,097.94	\$11,062.48
FALLON, Eleanor Catherine	LOT 7 DP 115184	\$5,508.40	\$5,209.01	\$10,717.41
DUMPE, Alma Christina	LOTS 1 & 2 DP 240835	\$5,555.40	\$5,037.11	\$10,592.51

Owner or person having interest in the land (a)	Description (b)	Rates overdue for more than 5 years (incl extra charges) (c)	Rates overdue and in arrears (incl extra charges) (d)	Total (e)
KENILWORTH TIMBER COY PTY LIMITED	LOT 1 DP 113544	\$5,199.68	\$4,965.03	\$10,164.71
COTTON-CLARK, William Alfred	LOTS 1, 2 & 3 DP 113545	\$5,239.57	5,571.33	\$10,810.90
ROBERTS, Aubrey Ellis MORTGAGE: GREATER BANK LIMITED	LOT 2 DP 865271	\$351.72	\$4,196.55	\$4,548.27
PRIEST, Doris Kathleen	LOT 1 DP 127081	\$4,171.33	\$4,712.97	\$8,884.30
JOHNSTON, Leslie	LOT 1 DP 652114	\$4,161.67	\$5,189.77	\$9,351.44
YERKOVIC, Victour Damir MORTGAGE: COMMONWEALTH BANK OF AUSTRALIA	LOT 4 DP 793765	\$523.70	\$8,413.50	\$8,937.20
CARLTON, Daniel	LOT 13, 16 & 17 DP256426	\$3,928.15	\$4,816.15	\$8,744.30
DEVLIN, James	LOT 1 SEC 7 DP 758173	\$3,857.71	\$4,630.63	\$8,488.34
GODWIN, Sarra Jade	LOT 92 DP 752836	\$2,914.95	\$5,823.91	\$8,738.86
TURNBULL, Neville John	LOT 25 SEC 12 DP 758290	\$2,096.83	\$4,707.95	\$6,804.78
MCGRATH, John William	LOT 1 DP 1137539	\$1,553.42	\$3,875.82	\$5,429.24
JORDAN, James	LOT 2 & 3 SEC 8 DP 758015	\$1,553.42	\$3,875.82	\$5,429.24
HAWTHORNE, Timothy	LOT 421 DP 1149154	\$928.14	\$3,102.86	\$4,031.00
MACKENZIE, John Piper	LOT 331 DP 1150455	\$1,304.32	\$4,865.52	\$6,169.84
MACFARLANE, Helen Grace	LOT 1 DP 797242	\$960.35	\$3,275.59	\$4,235.94
BARNIER, Nicholas	LOT 1 DP 1161770	\$442.84	\$2,898.77	\$3,341.61
PARKINSON, John Dudley	LOT 11 DP 2114051	\$5,607.45	\$5,541.55	\$10,849.00

In default of payment to the Council of the amount stated in column (e) above and any other rates (including extra charges) becoming due and payable after publication of this notice, or an arrangement satisfactory to the Council for payment of all such rates and charges being entered into by the rateable person before the time fixed for the sale, the said land will be offered for sale by public auction by Elders Real Estate Grafton at the Council Chambers, 2 Prince Street, Grafton, on Wednesday 23 May 2018 commencing at 6.00 pm.

Ashley Lindsay, General Manager, Clarence Valley Council, Locked Bag 23 GRAFTON NSW 2460.

[n2018-565]

EUROBODALLA SHIRE COUNCIL

Roads Act 1993, Section 10

Dedication of Land as Public Road

(Ref No. 91.2750.D; 98.2173.D)

NOTICE is hereby given that pursuant to Section 10 of the *Roads Act 1993*, Eurobodalla Shire Council hereby dedicates the land described in the Schedule below as public road.

Schedule

Lot 1 DP 1230957 Parish of Narooma County of Dampier

Lot 2 DP 1230957 Parish of Narooma County of Dampier

Dr Catherine Dale General Manager Eurobodalla Shire Council PO Box 99, Moruya NSW 2537

[n2018-566]

EUROBODALLA SHIRE COUNCIL

Roads Act 1993, Section 10

Dedication of Land as Public Road

(Ref No. 90.0265.D)

NOTICE is hereby given that pursuant to Section 10 of the *Roads Act 1993*, Eurobodalla Shire Council hereby dedicates the land described in the Schedule below as public road.

Schedule

Lot 6 Section 6 DP 758762 Parish of East Nelligen County of St Vincent

Lot 7 Section 6 DP 758762 Parish of East Nelligen County of St Vincent

Dr Catherine Dale General Manager Eurobodalla Shire Council PO Box 99, Moruya NSW 2537

[n2018-567]

KEMPSEY SHIRE COUNCIL

ROADS ACT 1993

LAND ACQUISITION JUST TERMS COMPENSATION ACT 1991

NOTICE OF COMPULSORY ACQUISITION OF LAND

Kempsey Shire Council declares with the approval of His Excellency the Lieutenant Governor that the lands described in the Schedule 1 below, excluding the interest shown in Schedule 2 below and excluding any mines or deposits of minerals in the lands, are acquired by compulsory process in accordance with the provisions of the *Land Acquisition (Just Terms Compensation) Act 1991* for public road.

Dated at Kempsey this 8th day of February 2018.

CRAIG MILBURN, General Manager, Kempsey Shire Council, 22 Tozer Street, West Kempsey, NSW 2440.

Schedule 1

Lot 1 DP1222868

Lot 2 DP1222868

Lot 3 DP1222868

Schedule 2

Easement for pipeline 5 wide (DP792227) (Vide Gov. Gazette 22/6/1990 Folio 5312)

[n2018-568]

MID-COAST COUNCIL

ROADS ACT 1993

Naming of Roads

Notice is hereby given that Mid-Coast Council, pursuant to section 162 of the *Roads Act 1993*, has officially named the road(s) as shown hereunder:

Name	Locality		
Kokobakh Way	Bundook		
Description			
As shown in DP 646911 Kokobakh Way commences at the intersection of Callaghans Creek Road and ends at the boundary of Lot 1 DP 157481.			

STEVEN EMBRY, General Manager, Mid-Coast Council, 4 Breese Parade, Forster NSW 2428

[n2018-569]

NARRANDERA SHIRE COUNCIL

Local Government Act 1993

Sale of Land for Unpaid Rates and Charges

NOTICE is hereby given to the Person(s) and Companies named hereunder that the Narrandera Shire Council, at its meeting on 17 October 2017, has resolved in pursuance of section 713 2 (a) of the *Local Government Act 1993*, to sell the land described hereunder of which the Person(s) or the Companies named appear to the Council to be the Registered Owner(s) or to have an interest in the land on which the amount of rates and charges stated in each case, as at 3 January 2018, is due:

Registered Owner(s) and/or Person(s) to have an interest in the land	Description of subject land	Amount of rates and charges (including extra charges) overdue more than five (5) years	Amount of all other rates and charges (including extra charges) payable and unpaid	Total Due
(a)	(b)	(c)	(d)	(e)
Dallas Allen LYONS (Commonwealth Bank of Australia as Mortgagee)	Lot 5, Sec 10, DP 758757, Parish of Narrandera, 35 Hankinson Street, Narrandera NSW 2700	\$2,956.58	\$5,242.49	\$8,199.07
Graeme Richard GEPPERT (National Australia Bank Limited as Mortgagee)	Lot 2 DP 209730 Subject to TLE, Parish of Mimosa, Sturt Highway, Sandigo NSW 2700	\$5,183.89	\$19,422.26	\$24,606.15
Graeme Richard GEPPERT (National Australia Bank Limited as Mortgagee)	Lot 1 DP 43126 Lot 1, 31 (TLE) & 66-69 DP 754559 & Lot 2 DP 802754, Parish of Mimosa, 87 Mimosa Road, Boree Creek 2652	\$13,652.31	\$47,431.49	\$61,083.80

In default of payment to the Narrandera Shire Council of the amount stated in Column (e) and any other rates and charges (including extra charges and costs associated with the process of sale by public auction) becoming due and payable after 3 January 2018, or an arrangement satisfactory to the Council for the payment of such rates and charges including any other rates and charges (including extra charges and costs associated with the process of sale by public auction) becoming due and payable after 3 January 2018, being entered into by the Registered Owner(s), interested Person(s) or Companies before the time fixed for the sale, the said land will be offered for sale by public auction by QPL Rural Narrandera at the Narrandera Shire Council Chambers, 141 East Street, Narrandera NSW 2700, on Thursday, 17 May 2018, commencing at 10:00 a.m.

Payments made to Council must be by way of legal tender and made such that funds received are irrevocably cleared to the Narrandera Shire Council by the time and date set for the auction.

GEORGE COWAN General Manager Narrandera Shire Council 141 East Street Narrandera NSW 2700

[n2018-570]

NEWCASTLE CITY COUNCIL

Roads Act 1993, Section 16

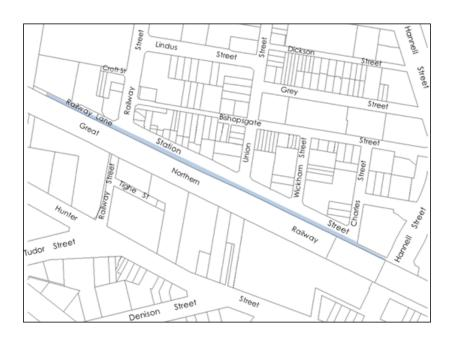
Dedication of Land as Public Road

NOTICE is hereby given that in accordance with the provisions of section 16 of the *Road Act 1993*, the land held by Council as described in the Schedule below is hereby dedicated as public road.

JEREMY BATH, Chief Executive Officer, Newcastle City Council, PO Box 489, Newcastle, NSW 2300.

SCHEDULE

The land comprising part of Railway Lane and Station Street, Wickham, in the Parish of Newcastle, County of Northumberland, shown as road on DP 37 and DP 979249, shown highlighted on the attached plan.



[n2018-571]

NEWCASTLE CITY COUNCIL

Roads Act 1993, Section 16

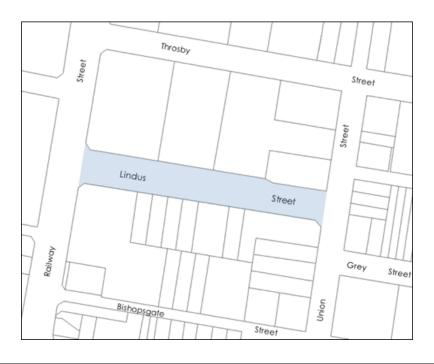
Dedication of Land as Public Road

NOTICE is hereby given that in accordance with the provisions of section 16 of the *Road Act 1993*, the land held by Council as described in the Schedule below is hereby dedicated as public road.

JEREMY BATH, Chief Executive Officer, Newcastle City Council, PO Box 489, Newcastle, NSW 2300.

SCHEDULE

The land comprising of a street known as Lindus Street, Wickham, in the Parish of Newcastle, County of Northumberland, shown as road on DP 1766 and DP 159840, shown highlighted on the attached plan.



[n2018-572]

NEWCASTLE CITY COUNCIL

Roads Act 1993, Section 16

Dedication of Land as Public Road

NOTICE is hereby given that in accordance with the provisions of section 16 of the *Road Act 1993*, the land held by Council as described in the Schedule below is hereby dedicated as public road.

JEREMY BATH, Chief Executive Officer, Newcastle City Council, PO Box 489, Newcastle, NSW 2300.

SCHEDULE

The land comprising of a street known as Croft Street, Wickham, in the Parish of Newcastle, County of Northumberland, shown as road on DP 37, shown highlighted on the attached plan.



[n2018-573]

NEWCASTLE CITY COUNCIL

Roads Act 1993, Section 16

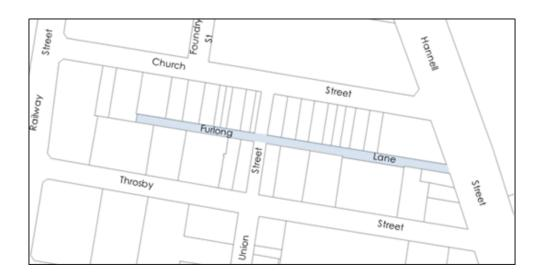
Dedication of Land as Public Road

NOTICE is hereby given that in accordance with the provisions of section 16 of the *Road Act 1993*, the land held by Council as described in the Schedule below is hereby dedicated as public road.

JEREMY BATH, Chief Executive Officer, Newcastle City Council, PO Box 489, Newcastle, NSW 2300.

SCHEDULE

The land comprising of a street known as Furlong Lane, Wickham, in the Parish of Newcastle, County of Northumberland, shown as road on DP 979249, shown highlighted on the attached plan.



[n2018-574]

TAMWORTH REGIONAL COUNCIL

Roads Act 1993 Section 10

Dedication of Land as Public Road

IN accordance with Section 10 of the *Roads Act 1993*, Tamworth Regional Council dedicates the land held by it and described in the Schedule below as Public Road. PAUL BENNETT, General Manager, Tamworth Regional Council, PO Box 555 Tamworth NSW 2340.

SCHEDULE

Lot 51 in Community Plan 270677 at Peak Drive.

Lot 59 in DP 1227482 at Wallamore Road.

[n2018-575]

TEMORA SHIRE COUNCIL

ROADS ACT 1993

Naming of Roads

Notice is hereby given that Temora Shire Council, pursuant to section 162 of the *Roads Act 1993*, has officially named the road(s) as shown hereunder:

Name	Locality	
VEARINGS ROAD	Ariah Park	
Description		
Road north of Lot 237; DP 1207307 and south of Lot 65; DP 750869.		

GARY LAVELLE, General Manager, Temora Shire Council, PO Box 262, TEMORA NSW 2666

GNB Ref: 0022 [n2018-576]