

Government Gazette

of the State of

New South Wales

Number 23 Friday, 23 February 2018

The New South Wales Government Gazette is the permanent public record of official NSW Government notices. It also contains local council, private and other notices.

From 1 January 2018, each notice in the Government Gazette has a unique identifier that appears in square brackets at the end of the notice and that can be used as a reference for that notice (for example, [n2018-14]).

The Gazette is compiled by the Parliamentary Counsel's Office and published on the NSW legislation website (www.legislation.nsw.gov.au) under the authority of the NSW Government. The website contains a permanent archive of past Gazettes.

To submit a notice for gazettal – see Gazette Information.

By Authority Government Printer

PARLIAMENT

ACTS OF PARLIAMENT ASSENTED TO

Legislative Assembly Office, Sydney 20 February 2018

It is hereby notified, for general information, that His Excellency the Governor, has, in the name and on behalf of Her Majesty, this day assented to the under mentioned Acts passed by the Legislative Assembly and Legislative Council of New South Wales in Parliament assembled, viz.:

Act No. 1 — An Act to amend the *Vexatious Proceedings Act 2008* to make further provision for the making, variation and setting aside of vexatious proceedings orders and the granting of leave to institute proceedings prohibited by such orders. **[Vexatious Proceedings Amendment (Statutory Review) Bill]**

Act No. 2 — An Act to make miscellaneous amendments to various Acts that relate to health and associated matters. [Health Legislation Amendment Bill]

Act No. 3 — An Act to amend the *Teaching Service Act 1980*, the *Education (School Administrative and Support Staff) Act 1987* and the *Teacher Accreditation Act 2004* to make further provision with respect to the employment of persons in the Teaching Service and the employment of school administrative and support staff in the Department of Education; to amend the *Education Act 1990*; and for other purposes. [Teaching and Education Legislation Amendment (Employment) Bill]

Leslie Gonye Deputy Clerk of the Legislative Assembly

[n2018-591]

GOVERNMENT NOTICES Rural Fire Service Notices

TOTAL FIRE BAN ORDER

Prohibition on the Lighting, Maintenance and Use of Fires in the Open Air

Being of the opinion that it is necessary or expedient in the interests of public safety to do so, I direct by this order that the following parts of the State for the periods specified the lighting, maintenance or use of any fire in the open air is prohibited (subject to the exemptions specifically listed hereunder and further set out in the *Schedule of standard exemptions to total fire bans* published in the NSW Government Gazette No 16 of 9 February 2018):

Fire Weather Area	Classes of Exemption
Greater Hunter	2, 3, 4, 5, 6, 7, 8, 9, 10, 11, 12, 13, 14, 15, 16, 17, 18
Central Ranges	
Northern Slopes	
North Western	

This direction shall apply for the periods specified hereunder:

00:01 hours to 23:59 hours on Friday 16 February 2018.

SHANE FITZSIMMONS AFSM Commissioner By delegation from the Minister for Emergency Services

[n2018-592]

RURAL FIRES ACT 1997

Appointment of Members Bush Fire Coordinating Committee

I, TROY WAYNE GRANT, Minister for Emergency Services, in pursuance of section 47 (1) (c)-(l) of the *Rural Fires Act 1997*, appoint the following persons as members of the Bush Fire Coordinating Committee:

Mr Simon OLIVER

Deputy Commissioner Catherine BURN APM

Ms Naomi STEPHENS

Councillor Keith RHOADES AFSM

Councillor Denise OSBORNE

Mr Ross DICKSON

Ms Sonya-Lee RAMKE

Mr Graham BROWN

Mr Gregory WARDLE

Mr Robert CONROY

Mr Robert PALLIN

for a five year period commencing on 2 March 2018 and expiring on 1 March 2023.

TROY GRANT, M.P., Minister for Emergency Services

[n2018-593]

Planning and Environment Notices

ENVIRONMENTAL PLANNING AND ASSESSMENT (LOCAL INFRASTRUCTURE CONTRIBUTIONS) AMENDMENT DIRECTION 2018

under the

Environmental Planning and Assessment Act 1979

I, the Minister for Planning, in pursuance of section 94E of the *Environmental Planning and Assessment Act 1979*, give the following Direction.

ANTHONY ROBERTS, MP Minister for Planning

Dated: 6/2/xviii

1 Name of Direction

This Direction is the Environmental Planning and Assessment (Local Infrastructure Contributions) Amendment Direction 2018.

2 When Direction takes effect

This Direction takes effect on and from its date of publication in the Gazette.

3 Consent authorities to which Direction is given

- (1) This Direction is given to the following councils:
 - (a) Blacktown City Council,
 - (b) Lake Macquarie City Council.
- (2) This Direction also applies to a Sydney planning panel, joint regional planning panel or local planning panel when exercising consent authority functions of one or more councils.
- 4 Amendment of *Environmental Planning and Assessment (Local Infrastructure Contributions) Direction* 2012

The Environmental Planning and Assessment (Local Infrastructure Contributions) Direction 2012 is amended as set out in Schedule 1.

Schedule 1 Amendments

[1] Clause 3

Omit "Sydney planning panel or joint regional planning panel" from clause 3 (2). Insert instead "Sydney planning panel, joint regional planning panel or local planning panel".

[2] Clause 6D

Insert after clause 6C:

6D Raising cap in Riverstone East, Blacktown LGA, after 2018 amendment direction

- (1) This clause applies (instead of clause 6) to a development consent to the extent that the consent relates to rezoned land in Riverstone East (within Blacktown local government area) and authorises one or more dwellings on the land or subdivision of the land into residential lots.
- (2) A council or planning panel must not grant development consent that is subject to a condition requiring the payment of a monetary contribution that exceeds:
 - (a) if the contributions plan that applies to the development is an IPART reviewed contributions plan when development consent is granted the amount specified in the table below for the relevant period, and
 - (b) in any other case \$30,000 for each dwelling or each residential lot.

(The relevant period is the period in which development consent is granted.)

	Relevant period	Maximum amount of contribution
1	1 January 2018 to 30 June 2018	\$35,000 for each dwelling or each residential lot

	Relevant period	Maximum amount of contribution
2	1 July 2018 to 30 June 2019	\$40,000 for each dwelling or each residential lot
3	1 July 2019 to 30 June 2020	\$45,000 for each dwelling or each residential lot
4	On and from 1 July 2020	An amount determined in accordance with the applicable contributions plan

(3) In this clause, *rezoned land in Riverstone East* means the land identified by pink hatching and the letter "F" within Riverstone East Precinct on the North West Growth Centre Land Application Map (as land to which Blacktown Growth Centres Precinct Plan 2013 applies), adopted by *State Environmental Planning Policy (Sydney Region Growth Centres) 2006* as at 22 August 2016.

Note. The relevant land application map sheets identifying the land within Riverstone East Precinct in the North West Growth Centre to which the above SEPP applies are LAP_004, LAP_008 and LAP_009.

[3] Clause 9

Insert at the end of clause 9 (1) (c):

(d) Environmental Planning and Assessment (Local Infrastructure Contributions) Amendment Direction 2018.

[4] Schedule 1

Omit item 9 (b) (relating to Lake Macquarie local government area) and insert instead:

(b) the Belmont Catchment in the Lake Macquarie Section 94 Contributions Plan No. 1 – Citywide – Belmont Catchment Residential (2004) as Amended (as at 1 December 2017), or

[5] Schedule 2

Omit item 6 (relating to Lake Macquarie local government area) and insert instead:

- (6) Land within Lake Macquarie Local Government Area identified as:
 - (a) North Wallarah in the Lake Macquarie Section 94 Contributions Plan No.5 North Wallarah Peninsula (2004), or
 - (b) any of the following areas identified in the Lake Macquarie City Council Development Contributions Plan – Glendale Contributions Catchment (as at 1 December 2017): Glendale Central Urban Release Area, Glendale East Urban Release Area, Glendale West Urban Release Area and Warners Bay Urban Release Area, or
 - (c) Arcadia Vale Urban Release Area in the Lake Macquarie City Council Development Contributions Plan Toronto Contributions Catchment (as at 1 December 2017).

[6] Schedule 2

Amend item 15 (relating to land within growth centres precincts) by inserting "(other than rezoned land within Riverstone East, as defined in clause 6D)" after "Riverstone East".

[n2018-594]

Roads and Maritime Notices

MARINE SAFETY ACT 1998

MARINE NOTICE

Section 12(2)

REGULATION OF VESSELS - EXCLUSION ZONE AND SPECIAL RESTRICTIONS

Location

Clarence River, Grafton – adjacent to Memorial Park to a position approximately 2.5km upstream north of Susan Island

Duration

7.00am to 5.00pm - Sunday 4 March 2018

Detail

A rowing regatta will be conducted on the navigable waters of Clarence River at the location specified above.

An **EXCLUSION ZONE** is specified during the event. The area will be marked by buoys and patrolled by control vessels.

Unauthorised vessels and persons are prohibited from entering the exclusion zone during the times specified above.

All vessel operators and persons in the vicinity of the event must keep a proper lookout, keep well clear of competing and support vessels, and exercise extreme caution.

A **TRANSIT LANE** will be established, within which control vessels may, at times during the event, authorise vessel traffic to pass through and within the confines of the transit lane.

SPECIAL RESTRICTIONS apply to vessels using the transit lane. Vessels navigating through the transit lane must do so at a safe speed, must produce minimal wash, and must comply with any directions given by control vessels.

Penalties may apply (section 12(5) – Marine Safety Act 1998)

For full details visit the Roads and Maritime Services website - www.rms.nsw.gov.au/maritime

Marine Notice: NH1822

Date: 15 February 2018

Marcus Cahill A/Manager Operations North Delegate

[n2018-595]

MARINE SAFETY ACT 1998

MARINE NOTICE

Section 12(2)

REGULATION OF VESSELS – EXCLUSION ZONE

Location

Hawkesbury River - between the township of Spencer and Rosevale Ski Park, Gunderman.

Duration

7:30am to 4:00pm - Sunday 25 February 2018

Detail

A high speed water ski event will be conducted on the navigable waters of the Hawkesbury River as specified above.

The event will involve the use of high speed power vessels, persons being towed at speed using tow-lines, and persons in the water from time to time – presenting a significant potential hazard to other waterway users.

An **EXCLUSION ZONE** is specified during the event. The zone will follow the shape created by course rounding buoys and will be patrolled by control vessels.

Unauthorised vessels and persons are strictly prohibited from entering the exclusion zone.

All vessel operators and persons in the vicinity of the event must keep a proper lookout, keep well clear of competing vessels and support vessels, and exercise extreme caution.

Penalties may apply (section 12(5) – Marine Safety Act 1998)

For full details visit the Roads and Maritime Services website - www.rms.nsw.gov.au/maritime

Marine Notice: SY1809

Date: 19 February 2018

Rod McDonagh Manager Operations Hawkesbury River/ Broken Bay Delegate

[n2018-596]

MARINE SAFETY ACT 1998

MARINE NOTICE

Section 12(2)

REGULATION OF VESSELS – EXCLUSION ZONE

Location

Farm Cove, Sydney Harbour.

Duration

Monday 26 February 2018 to Saturday 5 May 2018

Detail

The Handa Opera event will be taking place on Sydney Harbour between the above specified dates, which will involve a construction period, a performance period including small fireworks displays, and then a period during which the infrastructure will be removed. For the Duration – in order to safeguard the works and performances and to assist navigation – Roads and Maritime has specified an Exclusion Zone is to surround the area.

The **EXCLUSION ZONE** will be marked by lit yellow buoys and patrolled by control and security vessels. The zone will be in force:

- 24 hours per day during the construction period from Monday 26 February to Wednesday 21 March 2018;
- 5.30pm to 11.30pm during performances from Wednesday 21 March to Sunday 22 April 2018; and
- 24 hours per day during the deconstruction period from Monday 23 April to Saturday 5 May 2018

NO UNAUTHORISED VESSELS OR PERSONS are to enter the Exclusion Zone under any circumstances.

Vessel operators should also keep clear of two lit yellow buoys placed approximately 100 metres to the south-west and north-west of the stage to allow fireworks barges to be moored each evening during performances.

All vessel operators and persons using the vicinity must keep a proper lookout, keep well clear of the works, and exercise extreme caution when navigating near the exclusion zone.

Penalties may apply (section 12(5) – Marine Safety Act 1998).

For full details visit the Roads and Maritime Services website - www.rms.nsw.gov.au/maritime

Marine Notice: SE1803

Date: 21 February 2018

Drew Jones Senior Special Aquatic Events Officer Delegate

[n2018-597]

ROAD TRANSPORT (DRIVER LICENSING) REGULATION 2017

EXEMPTION ORDER

Clause 79(1)

I, Julie Morgan, Director Insights and Education, a delegate of Roads and Maritime Services (RMS), pursuant to clause 79(1) of the *Road Transport (Driver Licensing) Regulation 2017* (the Regulation), hereby EXEMPT applicants wishing to participate in authorised rider training courses from compliance with clause 77(1) of the Regulation to the extent that applicants are:

- (a) Required to apply to RMS in order to undertake the course, in an approved form; and
- (b) Required to pay RMS the applicable fee for the course.

Pursuant to clause 79(2) of the Regulation, this Exemption Order is conditional on an application to undertake an authorised rider training course and payment of the applicable fee being made directly to the rider training operator in accordance with business rules established by RMS, and as set out on the RMS website.

This Exemption does not apply in any individual case where RMS has expressed in writing that it does not apply with respect to a particular applicant.

Object

The Object of this Exemption Order is to facilitate the transition of authorised rider training courses to a competency based assessment scheme under clause 59 of the Regulation by allowing applications and fees to be paid directly to rider training operators in accordance with business rules established by RMS, and to streamline processes by reducing points of contact for scheme participants.

Definitions:

For the purposes of this Exemption Order, "*authorised rider training course*" and "*rider training operator*" are as defined in clause 72 of the Regulation.

Publication

This Order is published in the NSW Government Gazette.

This Order takes effect on 1 March 2018 and will continue in force until revoked, or until the repeal of Part 10 of the Regulation – whichever occurs first.

Date: 19 February 2018

Julie Morgan Delegate

[n2018-598]

ROADS ACT 1993

Notice of Dedication of Land as Public Road at Penrith in the Penrith City Council Area

Roads and Maritime Services, by its delegate, dedicates the land described in the schedule below as public road under section 10 of the *Roads Act 1993*.

K DURIE

Manager, Compulsory Acquisition & Road Dedication Roads and Maritime Services

Schedule

All that piece or parcel of land situated in the Penrith City Council area, Parish of Castlereagh and County of Cumberland, shown as Lot 2 Deposited Plan 1224462.

(RMS Papers: SF2014/025906; RO SF2015/202397)

[n2018-599]

ROADS ACT 1993

Notice of Dedication of Land as Public Road at Berry in the Shoalhaven City Council Area

Roads and Maritime Services, by its delegate, dedicates the land described in the schedule below as public road under section 10 of the *Roads Act 1993*.

K DURIE

Manager, Compulsory Acquisition & Road Dedication Roads and Maritime Services

Schedule

All those pieces or parcels of land situated in the Shoalhaven City Council area, Parish of Coolangatta and County of Camden, shown as Lots 53, 54 and 55 Deposited Plan 1232230.

(RMS Papers: SF2017/020011; RO SF2012/015399)

[n2018-600]

ROADS ACT 1993

LAND ACQUISITION (JUST TERMS COMPENSATION) ACT 1991

Notice of Compulsory Acquisition of Land at Leichhardt in the Inner West Council Area

Roads and Maritime Services by its delegate declares, with the approval of His Excellency the Governor, that the interests in land described in the schedule below are acquired by compulsory process under the provisions of the Land Acquisition (Just Terms Compensation) Act 1991 for the purposes of the *Roads Act 1993*.

K DURIE

Manager, Compulsory Acquisition & Road Dedication Roads and Maritime Services

Schedule

All those interests in land situated in the Inner West Council area, Parish of Petersham and County of Cumberland, being;

The interests of Tdrahhciel Pty Limited (lessee vide dealings L850036 and AK297038), Woolworths Limited (sublessee vide dealing AJ272633 and mortgagee of lease vide dealing AJ476637) and Woolworths Properties Pty Limited (caveator vide dealing AJ476627) in Lot 1 Deposited Plan 1184308 and Lot 1 Deposited Plan 540008, being the whole of the land in Certificates of Title 1/1184308 and 1/540008 respectively.

(RMS Papers: SF2017/216924; RO SF2016/221525)

[n2018-601]

ROADS ACT 1993

LAND ACQUISITION (JUST TERMS COMPENSATION) ACT 1991

Notice of Compulsory Acquisition of Land at Bringelly and Luddenham in the Liverpool City Council Area

Roads and Maritime Services by its delegate declares, with the approval of His Excellency the Governor, that the land described in Schedule 1 and the interest described in Schedule 2 below are acquired by compulsory process under the provisions of the *Land Acquisition (Just Terms Compensation) Act 1991* for the purposes of the *Roads Act 1993*.

K DURIE Manager, Compulsory Acquisition & Road Dedication Roads and Maritime Services

Schedule 1

All those pieces or parcels of land situated in the Liverpool City Council area, Parish of Bringelly and County of Cumberland, shown as:

Lot 7 Deposited Plan 1232438, being part of the land in Certificate of Title 97/27550 and said to be in the possession of Souad Sukkar (registered proprietor) and Kenn Gulaj (mortgagee);

Lot 9 Deposited Plan 1232438, being part of the land in Certificate of Title 95/27550 and said to be in the possession of David Joseph Vella (registered proprietor), Commonwealth Bank of Australia (mortgagee) and Kathryn Vella (caveator);

Lot 12 Deposited Plan 1232438 and Lots 109 and 110 Deposited Plan 1236319, being part of the land in Certificates of Title 92/27550, 11/1092165 and 102/812653 respectively and said to be in the possession of Leppington Pastoral Company Pty Limited (registered proprietor) and Westpac Banking Corporation (mortgagee);

Lot 111 Deposited Plan 1236319, being part of the land in Certificate of Title 28/259698 and said to be in the possession of John Carpani and Irma Carpani;

Lot 16 Deposited Plan 1233751, being part of the land in Certificate of Title 20/258581 and said to be in the possession of Michael Vella and Sharon Lee Vella (registered proprietor) and Australia and New Zealand Banking Group Limited (mortgagee);

Lot 17 Deposited Plan 1233751 and Lot 7 Deposited Plan 1234822, being part of the land in Certificates of Title 2/851626 and 2/623457 respectively and said to be in the possession of Naro Pty Limited;

Lot 6 Deposited Plan 1234822, being part of the land in Certificate of Title 21/614481 and said to be in the possession of Vincenza De Leo and Giuseppe De Leo; and

Lot 5 Deposited Plan 1234822, being part of the land in Certificate of Title 1/90157 and said to be in the possession of Nancy Eileen Sales, Gail Elizabeth Roots and Paul Howard Roots;

excluding any existing easements from the compulsory acquisition of the land listed above.

Schedule 2

Interest in Land

A lease for a specified period of two years, as described in Memorandum AE293511 recorded at Land Registry Services, of all those pieces or parcels of land situated in the Liverpool City Council area, Parish of Bringelly and County of Cumberland, shown as:

Lot A in RMS sketch SR4522-CA, being part of the land in Certificate of Title 92/27550, Lot B in RMS sketch SR4523-CA, being part of the land in Certificate of Title 11/1092165 and Lots C and D in RMS sketch SR4539-CA, being part of the land in Certificate of Title 102/812653 and said to be in the possession of Leppington Pastoral Company Pty Limited (registered proprietor) and Westpac Banking Corporation (mortgagee);

Lot A in RMS sketch SR4525-CA, being part of the land in Certificate of Title 28/259698 and said to be in the possession of John Carpani and Irma Carpani; and

Lot A in RMS sketch SR4528-CA, being part of the land in Certificate of Title 20/258581 and said to be in the possession of Michael Vella and Sharon Lee Vella (registered proprietor) and Australia and New Zealand Banking Group Limited (mortgagee).

(RMS Papers: SF2017/036095)

[n2018-602]

Mining and Petroleum Notices

Persuant to section 136 of the Mining Act 1992 and section 16 of the Petroleum (Onshore) Act 1991

NOTICE is given that the following applications have been received:

EXPLORATION LICENCE APPLICATIONS

(T18-1025)

No. 5643, SOLINDO PTY LTD (ACN 158 170 506), area of 33 units, for Group 1, Group 2 and Group 5, dated 14 February, 2018. (Orange Mining Division).

(T18-1027)

No. 5644, NEW AGE RESOURCES PTY LTD (ACN 622 780 072), area of 100 units, for Group 1, dated 20 February, 2018. (Cobar Mining Division).

NOTICE is given that the following applications have been granted:

EXPLORATION LICENCE APPLICATIONS

(T17-1085)

No. 5491, now Exploration Licence No. 8693, FUA RESOURCES PTY LTD (ACN 613 591 012), Counties of Bland and Monteagle, Map Sheet (8529), area of 11 units, for Group 1, dated 2 February, 2018, for a term until 2 February, 2023.

(T17-1121)

No. 5521, now Exploration Licence No. 8692, PTR RESOURCES PTY LTD (ACN 153 851 702), Counties of Hawes and Parry, Map Sheet (9134, 9135), area of 89 units, for Group 1, dated 2 February, 2018, for a term until 2 February, 2020.

(T17-1177)

No. 5572, now Exploration Licence No. 8686, FORBEX PTY LTD (ACN 603 765 555), County of Monteagle, Map Sheet (8530), area of 38 units, for Group 1, dated 23 January, 2018, for a term until 23 January, 2022.

(T17-1180)

No. 5576, now Exploration Licence No. 8688, AWATI RESOURCES PTY LTD (ACN 106 020 419), County of Evelyn, Map Sheet (7237, 7238), area of 37 units, for Group 1, dated 2 February, 2018, for a term until 2 February, 2021.

(T17-1181)

No. 5577, now Exploration Licence No. 8689, AWATI RESOURCES PTY LTD (ACN 106 020 419), County of Evelyn, Map Sheet (7237, 7337), area of 27 units, for Group 1, dated 2 February, 2018, for a term until 2 February, 2021.

(T17-1182)

No. 5578, now Exploration Licence No. 8690, AWATI RESOURCES PTY LTD (ACN 106 020 419), Counties of Evelyn and Yantara, Map Sheet (7337), area of 39 units, for Group 1, dated 2 February, 2018, for a term until 2 February, 2021.

(T17-1202)

No. 5596, now Exploration Licence No. 8691, AWATI RESOURCES PTY LTD (ACN 106 020 419), Counties of Evelyn and Tongowoko, Map Sheet (7238, 7338), area of 46 units, for Group 1, dated 2 February, 2018, for a term until 2 February, 2021.

The Honourable Don Harwin MLC Minister for Resources

[n2018-603]

NOTICE is given that the following application has been withdrawn:

EXPLORATION LICENCE APPLICATION

(T13-1178)

No. 4916, GOLD AND COPPER RESOURCES PTY LIMITED (ACN 124 534 863), County of Ashburnham, Map Sheet (8531). Withdrawal took effect on 16 February, 2018.

NOTICE is given that the following applications for renewal have been received:

(V18-0586)

Exploration Licence No. 2378, CLIMAX AUSTRALIA PTY LIMITED (ACN 002 164 598), area of 38 units. Application for renewal received 20 February, 2018.

(T12-1069)

Exploration Licence No. 8060, PEAK GOLD MINES PTY LTD (ACN 001 533 777), area of 13 units. Application for renewal received 15 February, 2018.

(V18-0548)

Exploration Licence No. 8421, ROMARDO COPPER (NSW) PTY LTD (ACN 605976565), area of 100 units. Application for renewal received 16 February, 2018.

(V18-0550)

Exploration Licence No. 8422, ROMARDO COPPER (NSW) PTY LTD (ACN 605976565), area of 86 units. Application for renewal received 16 February, 2018.

RENEWAL OF CERTAIN AUTHORITIES

Notice is given that the following authorities have been renewed:

(Z14-2698)

Assessment Lease No. 19, MUSWELLBROOK COAL COMPANY LTD (ACN 000 009 521), Parish of Brogheda, County of Brisbane; Parish of Clanricard, County of Brisbane; Parish of Ellis, County of Brisbane; Parish of Halscot, County of Brisbane; Parish of Strathearn, County of Brisbane; and Parish of Wybong, County of Brisbane, Map Sheet (9033-1-3, 9033-1-S, 9033-2-4, 9033-2-N, 9033-3-1, 9033-3-N, 9033-4-2, 9033-4-S), area of 8100 hectares, for a further term until 9 September, 2019. Renewal effective on and from 31 January, 2018.

(V17-1214)

Exploration Licence No. 7437, AWATI RESOURCES PTY LTD (ACN 106 020 419), County of Evelyn, Map Sheet (7238), area of 11 units, for a further term until 23 December, 2020. Renewal effective on and from 15 February, 2018.

(T17-1233)

Exploration Licence No. 7440, MODELING RESOURCES PTY LTD (ACN 169 211 876), Counties of Bligh and Lincoln, Map Sheet (8633, 8733), area of 6 units, for a further term until 8 January, 2021. Renewal effective on and from 15 February, 2018.

(V17-1132)

Exploration Licence No. 8011, THOMSON RESOURCES LTD (ACN 138 358 728), Counties of Robinson and Yanda, Map Sheet (8035, 8036), area of 13 units, for a further term until 21 November, 2023. Renewal effective on and from 13 February, 2018.

(T17-1217)

Exploration Licence No. 8325, TARAGO EXPLORATION PTY LTD (ACN 115 529 112), Counties of Argyle and Murray, Map Sheet (8728, 8827, 8828), area of 64 units, for a further term until 2 December, 2023. Renewal effective on and from 13 February, 2018.

(V17-1231)

Exploration Licence No. 8326, PEEL MINING LIMITED (ACN 119 343 734), County of Inglis, Map Sheet (9036), area of 27 units, for a further term until 2 December, 2020. Renewal effective on and from 13 February, 2018.

(V17-1230)

Exploration Licence No. 8327, RIGENT PTY. LIMITED (ACN 008 606 200), County of Cumberland, Map Sheet (9030), area of 4 units, for a further term until 2 December, 2023. Renewal effective on and from 15 February, 2018.

(T98-1669)

Mining Lease No. 772 (Act 1973), HILLGROVE MINES PTY LTD (ACN 102 660 506), Parish of Metz, County of Sandon, Map Sheet (9236-1-N), area of 1.617 hectares, for a further term until 11 February, 2020. Renewal effective on and from 6 February, 2018.

(T02-0264)

Mining Lease No. 1417 (Act 1992), GUSTAVUS AIRD MURRAY, Parish of Boorooma, County of Finch, Map Sheet (8337-1-N, 8338-2-S), area of 10.5 hectares, for a further term until 2 April, 2020. Renewal effective on and from 2 February, 2018.

(T02-0265)

Mining Lease No. 1418 (Act 1992), GUSTAVUS AIRD MURRAY, Parish of Boorooma, County of Finch, Map Sheet (8338-2-S), area of 15 hectares, for a further term until 2 April, 2020. Renewal effective on and from 2 February, 2018.

(T02-0542)

Mining Purposes Lease No. 331 (Act 1973), BRIAN GREGORY MARSHALL AND CHRISTINE FIONA MARSHALL, Parish of Imbergee, County of Finch, Map Sheet (8439-3-N), area of 3.64 hectares, for a further term until 1 September, 2022. Renewal effective on and from 7 February, 2018.

The Honourable Don Harwin MLC Minister for Resources

[n2018-604]

TRANSFERS

(V17-1168)

Exploration Licence No. 8484, formerly held by PROTON GEOSCIENCE PTY LTD (ACN 125 500 398) has been transferred to ALTIUS AUSTRALIA PTY LTD (ACN 621 852 944). The transfer was registered on 20 February, 2018.

(V17-1168)

Exploration Licence No. 8485, formerly held by PROTON GEOSCIENCE PTY LTD (ACN 125 500 398) has been transferred to ALTIUS AUSTRALIA PTY LTD (ACN 621 852 944). The transfer was registered on 20 February, 2018.

(V17-1168)

Exploration Licence No. 8569, formerly held by PROTON GEOSCIENCE PTY LTD (ACN 125 500 398) has been transferred to ALTIUS AUSTRALIA PTY LTD (ACN 621 852 944). The transfer was registered on 20 February, 2018.

The Honourable Don Harwin MLC Minister for Resources

[n2018-605]

APPLICATIONS TO PART TRANSFER RECEIVED

Notice is given that the following applications to part transfer have been received:

(Z15-2669)

HV COKING COAL PTY LIMITED, (ACN 605 492 804) has applied for approval to part transfer Coal Lease No. 382 to ASHTON COAL MINES LIMITED, (ACN 000 106 972). Application received 20 January, 2016.

REQUESTED CANCELLATIONS

Notice is given that the following authorities have been cancelled:

(T11-0238)

Exploration Licence No. 7891, LASSITER RESOURCES PTY LTD (ACN 152 049 717), County of Dowling, Map Sheet (8131), area of 17 units. Cancellation took effect on 15 February, 2018.

(V18-0468)

Exploration Licence No. 8380, PARADIGM RESOURCES PTY LTD (ACN 602694155), County of Canbelego, Map Sheet (8235), area of 46 units. Cancellation took effect on 15 February, 2018.

(T14-1134)

Exploration Licence No. 8431, ASHFORD COKING COAL PTY LTD (ACN 148 813 852), County of Darling and County of Murchison, Map Sheet (9037), area of 9 units. Cancellation took effect on 20 February, 2018.

(V18-0489)

Exploration Licence No. 8510, ILUKA RESOURCES LIMITED (ACN 008 675 018), County of Kilfera, Map Sheet (7629, 7630), area of 42 units. Cancellation took effect on 15 February, 2018.

(V18-0489)

Exploration Licence No. 8528, ILUKA RESOURCES LIMITED (ACN 008 675 018), County of Caira, Map Sheet (7628, 7629, 7728, 7729), area of 254 units. Cancellation took effect on 15 February, 2018.

The Honourable Don Harwin MLC Minister for Resources

[n2018-606]

WORK HEALTH AND SAFETY (MINES AND PETROLEUM SITES) REGULATION 2014

ORDER No. 4

Recognition of existing qualifications and other related matters

I, Melanie Brown, Director Mine Safety Performance, with the delegated authority of the Secretary, Department of Planning and Environment, pursuant to Clause 20 (2) and Clause 21 (1) of Schedule 12 to the *Work Health and Safety (Mines and Petroleum Sites) Regulation 2014* declare that:

1. a former certificate listed in Column 1 of Schedule 1 of this declaration is equivalent to the practising certificate(s) listed opposite in Column 3 of Schedule 1;

2. a certificate of competence listed in Column 2 of Schedule 1 of this declaration is equivalent to the practising certificate(s) listed opposite in Column 3 of Schedule 1;

3. pursuant to clause 20(5) of Schedule 12 to the *Work Health and Safety (Mines and Petroleum Sites) Regulation 2014*, this Order applies to a former certificate in Column 1 that is granted by virtue of clause 23 of Schedule 12, even if the former certificate was awarded after the commencement of this Regulation; and

4. pursuant to clause 20(6) of Schedule 12 to the *Work Health and Safety (Mines and Petroleum Sites) Regulation* 2014, a certificate of competence or practising certificate specified in Schedule 2 remains subject to any condition or limitation to which the former certificate was subject.

In this Order, 'former certificate' has the same meaning as in clause 20(1) of Schedule 12 of the *Work Health and* Safety (Mines and Petroleum Sites) Regulation 2014.

This Order replaces the recognition of existing qualifications and other related matters by the Order published in the NSW Government Gazette No 8 of 30 January 2015 but only in respect of recognising ventilation auditor of underground coal mines, ventilation officer of underground coal mines and dust explosion control measures auditor of underground coal mines as detailed in Schedule 10 of the *Work Health and Safety (Mines and Petroleum Sites) Regulation 2014*.

Dated this twenty-first day of February 2018.

MELANIE BROWN Director Mine Safety Performance Department of Planning and Environment

	Schedule 1	
Certificate of competence, recognised qualification or licence granted under the <i>Coal Mine</i> <i>Health and Safety Act 2002</i> and Regulation	Certificate of competence and recognised qualification granted under Division 4 of Part 8 of the Work Health and Safety (Mines and Petroleum Sites) Regulation 2014 in respect of the statutory function listed below	Practising certificate granted under Division 3 of Part 8 of the Work Health and Safety (Mines and Petroleum Sites) Regulation 2014 in respect of the statutory functions listed below
Licence to audit ventilation arrangements under Part 5 of the Regulation (within the meaning of clause 149 (1) (h))		Ventilation auditor as detailed in clause 7 of Schedule 10
 Graduate Diploma in Mine Ventilation from the University of New South Wales; and Exemplar Global certified OH & AU Occupational Health and Safety Management Systems certificate of attainment; or Exemplar Global certified OH, AU, TL Occupational Health and Safety Management Systems Lead Auditor certificate of attainment; or Equivalent certificate of attainment certified by Exemplar Global. 		Ventilation auditor as detailed in clause 7 of Schedule 10
 Statutory Coal Mine Ventilation Officer's Qualification from the University of New South Wales; or Graduate Diploma in Mine Ventilation from the University of New South Wales 		Ventilation officer as detailed in clause 8 of Schedule 10
Licence to audit dust explosion management plans under Part 5 of the Regulation (within the meaning of clause 149 (1) (c)) including where the licence was granted under that Part as continued in force by clause 24 of Schedule 12, <i>Work</i> <i>Health and Safety (Mines and</i> <i>Petroleum Sites) Regulation 2014).</i>		Dust explosion control measures auditor as detailed in Clause 9 of Schedule 10

Schedule 1

Certificate of competence, recognised qualification or licence granted under the <i>Coal Mine</i> <i>Health and Safety Act 2002</i> and Regulation	Certificate of competence and recognised qualification granted under Division 4 of Part 8 of the Work Health and Safety (Mines and Petroleum Sites) Regulation 2014 in respect of the statutory function listed below	Practising certificate granted under Division 3 of Part 8 of the Work Health and Safety (Mines and Petroleum Sites) Regulation 2014 in respect of the statutory functions listed below
 Certificate of competence to be a manager of a mine; or Certificate of competence to be an under manager of a mine; or Certificate of competence to be a deputy; and Exemplar Global certified OH & AU Occupational Health and Safety Management Systems certificate of attainment; or Exemplar Global certified OH, AU, TL Occupational Health and Safety Management Systems Lead Auditor certificate of attainment; or Equivalent certificate of attainment certified by Exemplar Global. 	 Mining engineering manager of underground coal mines as detailed in clause 3 of Schedule 10; or Undermanager of underground coal mines as detailed in clause 6 of Schedule 10; or Deputy of underground coal mines as detailed in clause 10 in Schedule 10 and Exemplar Global certified OH & AU Occupational Health and Safety Management Systems certificate of attainment; or Exemplar Global certified OH, AU, TL Occupational Health and Safety Management Systems Lead Auditor certificate of attainment; or Equivalent certificate of attainment certified by Exemplar Global. 	Dust explosion control measures auditor as detailed in Clause 9 of Schedule 10

[n2018-607]

Primary Industries Notices

FISHERIES MANAGEMENT ACT 1994

Sections 8 and 11 Notification – Fishing Closure

Restrictions On Catch Of Certain Dogfishes (deep-water sharks)

I, GEOFF ALLAN, Deputy Director General DPI Fisheries, with the delegated authority of the Minister for Primary Industries and the Director General pursuant to sections 227 and 228 of the *Fisheries Management Act 1994* ("the Act"), do by this notification:

- pursuant to section 11 of the Act, revoke the fishing closure entitled "Restrictions On Catch Of Certain Dogfishes (deep-water sharks)" and published in NSW Government Gazette No. 27 on 19 February 2013 at pages 425 – 428; and
- 2. pursuant to section 8 of the Act, prohibit the taking of the shark species specified in Schedule 1 to this notification from ocean waters by any method of fishing by:
 - (a) endorsement holders in the Ocean Trap and Line Fishery and the Ocean Trawl Fishery; and
 - (b) recreational fishers; and
- 3. pursuant to section 8 of the Act, prohibit the taking of the shark species specified in Column 1 of Schedule 2, from ocean waters by any of the methods of fishing specified in Column 2 to Schedule 2, by endorsement holders in the Ocean Trap and Line Fishery and the Ocean Trawl Fishery, except when those shark species are taken in accordance with the conditions specified in Column 3 of Schedule 2; and
- 4. pursuant to section 8 of the Act, prohibit the taking of the shark species specified in Column 1 of Schedule 3 from all waters by recreational fishers, except when those shark species are taken in accordance with the conditions specified in Column 2 of Schedule 3.

SCHEDULE 1

Common name	Scientific name
Harrisson's Dogfish	Centrophorus harrissoni
Southern Dogfish	Centrophorus zeehaani

Column 1	Column 2	Column 3
Common and	Methods	Conditions
scientific name		
Endeavour Dogfish	Otter trawl net	Endorsement holders must not take
(Centrophorus	(prawns),	or be in possession on board the
moluccensis)	Otter trawl net (fish),	fishing boat each day or from the
Greeneye Spurdog	Danish seine trawl net	time of departure to the time of
(Squalus chloroculus)	(fish),	return to port (if longer than a day)
	line fishing (including	of more than 15 kg whole weight or
	use of a handline, rod	10 kg if headed, gutted, or headed
	(or pole) and line, set	and gutted, of any, or any
	line, or drift line), and	combination of, the shark species
	fish trap.	

SCHEDULE 2

		specified in Column 1 of this Schedule.
--	--	---

SCHEDULE 3

Column 1	Column 2
Shark species	Conditions
All species of Dogfish belonging to the	In any one day, recreational fishers must not
families Centrophoridae, Dalatiidae,	take or be in possession of more than 2 of
Etmopteridae, Squalidae and Somniosidae	any of the shark species specified in
other than Harrisson's Dogfish	Column 1 of this Schedule comprised of any
(Centrophorus harrissoni) and Southern	single species or a combination of species.
Dogfish (Centrophorus zeehaani).	

In this notification:

"gutted" means fish from which the gut and internal organs have been removed.

"*headed*" means fish from which the head and gills have been removed by a cut in front of the last gill slit and pectoral fin with the cut being perpendicular to the long axis of the fish.

"Ocean Trap and Line Fishery" means the share management fishery of that name, as described in Schedule 1 to the Act.

"Ocean Trawl Fishery" means the share management fishery of that name, as described in Schedule 1 to the Act.

"recreational fisher" means a fisher who takes fish by any method, otherwise than for sale.

"*whole weight*" means the weight of fish prior to any processing or removal of any part of the fish.

This fishing closure is effective for a period of five (5) years commencing on publication of this notification, unless sooner amended or revoked.

Dated this 16th day of February 2018

Dr GEOFF ALLAN Deputy Director General DPI Fisheries Department of Primary Industries (an office within the Department of Industry, Skills and Regional Development) (by delegation)

FISHERIES MANAGEMENT ACT 1994

Sections 8 and 11 Notification – Fishing Closure

Dogfish Area Closures

I, GEOFF ALLAN, Deputy Director General, DPI Fisheries, with the delegated authority of the Minister for Primary Industries and the Director General pursuant to sections 227 and 228 of the *Fisheries Management Act 1994* ("the Act"), do by this notification:

- 1. pursuant to section 11 of the Act, revoke the fishing closure entitled "Dogfish Area Closures" published in NSW Government Gazette No. 77 on 24 June 2013 at pages 3051- 3053; and
- 2. pursuant to section 8 of the Act, prohibit the taking of fish by the methods of fishing specified in Column 1 of Schedule 1 to this notification, from the waters described opposite in Column 2 of Schedule 1, by endorsement holders in the Ocean Trap and Line Fishery; and
- 3. pursuant to section 8 of the Act, prohibit the taking of fish by the methods of fishing specified in Column 1 of Schedule 2 to this notification, from the waters described opposite in Column 2 of Schedule 2, by endorsement holders in the Ocean Trawl Fishery.

C 1 1	$C \rightarrow D$
Column 1	Column 2
Methods	Waters
All methods of line fishing other	All waters bounded by a line commencing at the point
than the use of:	of latitude 33° 10' 48" south, longitude 152° 18' 0"
(a) a drift line,	east (Point 1). Thence generally south-easterly along
(b) a hand held line, or	the geodesic to the point of latitude 33° 15' 36" south,
(c) minor line fishing but only in	longitude 152° 22' 36" east (Point 2). Thence generally
the following circumstances:	south-westerly along the 1000 metre depth contour to
(i) when the line used	34° 21' 59.4" south, longitude 151° 31' 28.8" east
is attended; and	(Point 3). Thence generally north-westerly along the
(ii) when no more	geodesic to the point of latitude 34° 15' 18.6" south,
than one weight is used;	longitude 151° 22' 57" east (Point 4). Thence generally
and	north-easterly along the 200 metre depth contour to the
(iii) there is no more than 20	point of commencement.
hooks per line.	
-	

SCHEDULE 1

SCHEDULE 2

Column 1	Column 2
Methods	Waters
Otter trawl net	All waters bounded by a line commencing at the point of latitude 27° 54'
(prawns);	37.8" south, longitude 154 ° 07' 2.2" east (Point 1). Thence generally
	easterly along the NSW/Queensland border to the point of latitude 27° 57'

Otter trawl net	29.4" south, longitude 154° 0' 42.67" east (Point 2). Thence generally south-westerly sequentially connecting the following points:			
(fish); Danish seine	Depth and/or direction Point Latitude Longitude			
trawl net	Depin ana/or airection	Point	Latituae	Longituae
(fish)				
11311)	along the 650 metre	3	28° 30' 0" south	153° 55' 48.21" east
	depth contour to	5	20 50 0 50um	100 00 10.21 Cust
	thence directly	4	28° 30' 0" south	153° 54' 21.96" east
	westerly to	-		
	thence along the 250	5	29° 00' 0" south	153° 52' 12.72" east
	metre depth contour to			
	thence directly	6	29° 00' 0" south	153° 54' 05.40" east
	easterly to			
	thence along the 850	7	30° 00' 0" south	153° 39' 15.12" east
	metre depth contour to			
	thence directly	8	30° 00' 0" south	153° 33' 21.67" east
	westerly to			
	thence along the 250	9	30° 20' 0" south	153° 26' 04.11" east
	metre depth contour to			
	thence directly	10	30° 20' 0" south	153° 27' 48.91" east
	easterly to			
	thence along the 650	11	32° 00' 0" south	153° 08' 04.64" east
	metre depth contour to			
	thence directly	12	32° 00' 0" south	153° 08' 35.72" east
	easterly to			
	thence along the 850	13	32° 36' 0" south	153° 03' 22.54" east
	metre depth contour to			
	thence directly	14	32° 36' 0" south	153° 01' 16.10" east
	westerly to			
	thence along the 650	15	33° 13' 41.07"	152° 20' 30.90" east
	metre depth contour to	1.6	south	1 500 101 (101
	thence north-westerly	16	33° 11' 8.98"	152° 18' 6.12" east
	along the geodesic to	1.5	south	1.500.041.40.501
	thence along the 200	17	33° 23' 8.20"	152° 04' 48.53" east
	metre depth contour to	10	south 33° 24' 43.88"	152° 09' 0.29" east
	thence south-easterly	18		152° 09' 0.29" east
	along the geodesic to	10	south 33° 34' 48.60"	1520.012.20.112
	thence along the 650	19		152° 01' 29.11" east
	metre depth contour to	20	south	1500 072 07 102
	thence directly	20	33° 34' 48.60"	152° 07' 27.13" east
	easterly to		south	
	Thence generally northe	erly along	g the 1000 metre de	epin contour to the point
	of commencement.			

In this notification:

"Ocean Trap and Line Fishery" means the share management fishery of that name, as described in Schedule 1 to the Act.

"*Ocean Trawl Fishery*" means the share management fishery of that name, as described in Schedule 1 to the Act.

Latitude and longitude coordinates are in WGS84 datum.

This fishing closure is effective for a period of five (5) years commencing on publication of this notification, unless sooner amended or revoked.

Dated this 16th day of February 2018

Dr GEOFF ALLAN Deputy Director General DPI Fisheries Department of Primary Industries (an office within the Department of Industry, Skills and Regional Development) (by delegation)

Crown Land Notices

1300 886 235 www.crownland.nsw.gov.au

ROADS ACT 1993

ORDER

Transfer of Crown Roads to Council

IN pursuance of the provisions of Section 151, *Roads Act 1993*, the Crown public roads specified in Schedules 1 and 2 are transferred to the Roads Authority specified in Schedule 3, hereunder, as from the date of publication of this notice and as from that date, the roads specified in Schedules 1 and 2 cease to be Crown public roads.

The Hon Paul Toole, MP Minister for Lands and Forestry

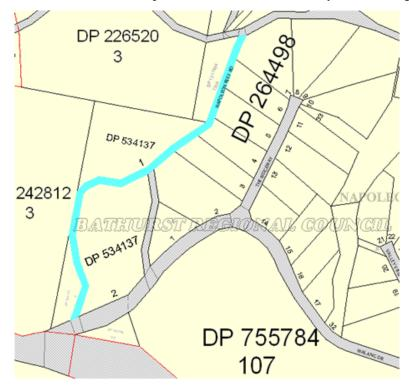
SCHEDULE 1

Parish – Melrose; County – Roxburgh

Land District –Bathurst

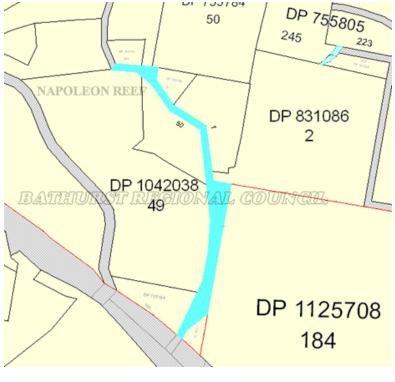
Local Government Area – Bathurst Regional Council

That part of the Crown Public road known as Napoleon Reef road as denoted by blue shading in the diagram below.



SCHEDULE 2

Parish – Melrose; County – Roxburgh Land District –Bathurst Local Government Area – Bathurst Regional Council That part of the Crown Public road known as Napoleon Reef road as denoted by blue shading in the diagram below.



SCHEDULE 3

Roads Authority: Bathurst Regional Council Council Ref: DS:DR 25.00273; File Ref: 18/00866; W593712

[n2018-610]

NOTIFICATION OF CLOSING OF A ROAD

In pursuance of the provisions of the *Roads Act 1993*, the road hereunder described is closed and the lands comprised therein cease to be public road and the rights of passage and access that previously existed in relation to the road is extinguished. Upon closing, title to the land, comprising the former public road, vests in the body specified in the Schedule hereunder.

The Hon Paul Toole, MP Minister for Lands and Forestry

DESCRIPTION

Parish – North Codrington; County – Rous Land District – Casino; LGA – Lismore

Road Closed: Lot 2 DP 1238962 File No: 17/09988

SCHEDULE

On closing, the land within Lot 2 DP 1238962 becomes vested in the State of New South Wales as Crown Land.

[n2018-611]

ROADS ACT 1993

ORDER

Transfer of a Crown Road to a Council

In pursuance of the provisions of Section 151, *Roads Act 1993*, the Crown road specified in Schedule 1 is transferred to the Roads Authority specified in Schedule 2, hereunder, as from the date of publication of this notice and as from that date, the road specified in Schedule 1 ceases to be a Crown road.

The Hon. Paul Toole, MP Minister for Lands and Forestry

SCHEDULE 1

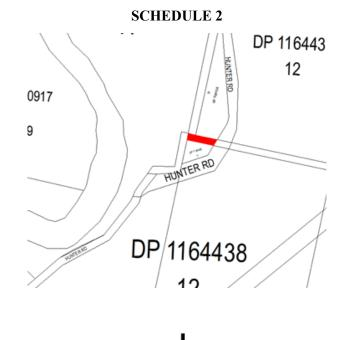
Parish – Omadale

County – Durham

Land District – Omadale

Local Government Area – Upper Hunter

Crown public road at Omadale, being part Hunter Road, as highlighted in the diagram below.



Roads Authority: Upper Hunter Council Councils Reference: Not Provided Lands File Reference: 18/00499

[n2018-612]

NOTIFICATION OF CLOSING OF A ROAD

In pursuance of the provisions of the *Roads Act 1993*, the road hereunder described is closed and the lands comprised therein cease to be public road and the rights of passage and access that previously existed in relation to the road is extinguished. Upon closing, title to the land, comprising the former public road, vests in the body specified in the Schedule hereunder.

The Hon Paul Toole, MP Minister for Lands and Forestry

DESCRIPTION

Parishes – Wialdra, Cope; Counties – Phillip, Bligh Land District – Mudgee; LGA – Mid-Western Regional

Road Closed: Lots 1-2 DP 1236305 File No: 17/05074

SCHEDULE

On closing, the land within Lots 1-2 DP 1236305 remains vested in the State of New South Wales as Crown land. [n2018-613]

NOTIFICATION OF CLOSING OF A ROAD

In pursuance of the provisions of the *Roads Act 1993*, the road hereunder described is closed and the lands comprised therein cease to be public road and the rights of passage and access that previously existed in relation to the road is extinguished. Upon closing, title to the land, comprising the former public road, vests in the body specified in the Schedule hereunder.

The Hon Paul Toole, MP Minister for Lands and Forestry

DESCRIPTION

Parish – Lake; County – Wallace

Land District – Cooma; LGA – Snowy Monaro Regional

Road Closed: Lot 2 DP 1236471

File No: 17/00682

SCHEDULE

On closing, the land within Lot 2 DP 1236471 remains vested in the State of New South Wales as Crown land.

[n2018-614]

NOTIFICATION OF CLOSING OF A ROAD

In pursuance of the provisions of the *Roads Act 1993*, the road hereunder described is closed and the lands comprised therein cease to be public road and the rights of passage and access that previously existed in relation to the road is extinguished. Upon closing, title to the land, comprising the former public road, vests in the body specified in the Schedule hereunder.

The Hon Paul Toole, MP Minister for Lands and Forestry

DESCRIPTION

Parish – Wauberrima; County – Mitchell

Land District – Wagga Wagga; LGA – Wagga Wagga

Road Closed: Lots 4-5 DP 1206942

File No: 14/07681

SCHEDULE

On closing, the land within Lots 4-5 DP 1206942 remains vested in the State of New South Wales as Crown land.

[n2018-615]

NOTIFICATION OF CLOSING OF A ROAD

In pursuance of the provisions of the *Roads Act 1993*, the road hereunder described is closed and the lands comprised therein cease to be public road and the rights of passage and access that previously existed in relation to the road is extinguished. Upon closing, title to the land, comprising the former public road, vests in the body specified in the Schedule hereunder.

The Hon Paul Toole, MP Minister for Lands and Forestry

DESCRIPTION

Parish – Camira; County – Richmond Land District – Casino; LGA – Richmond Valley

Road Closed: Lot 1 DP 1199928

File No: 13/13933

SCHEDULE

On closing, the land within Lot 1 DP 1199928 remains vested in the State of New South Wales as Crown land.

[n2018-616]

NOTIFICATION OF CLOSING OF A ROAD

In pursuance of the provisions of the *Roads Act 1993*, the road hereunder described is closed and the lands comprised therein cease to be public road and the rights of passage and access that previously existed in relation to the road is extinguished. Upon closing, title to the land, comprising the former public road, vests in the body specified in the Schedule hereunder.

The Hon Paul Toole, MP Minister for Lands and Forestry

DESCRIPTION

Parish – Kickerbell; County – Pottinger

Land District – Quirindi; LGA – Liverpool Plains

Road Closed: Lots 1-2 DP 1232905

File No: 09/15374

SCHEDULE

On closing, the land within Lots 1-2 DP 1232905 remains vested in the State of New South Wales as Crown land.

[n2018-617]

NOTIFICATION OF CLOSING OF A ROAD

In pursuance of the provisions of the *Roads Act 1993*, the road hereunder described is closed and the lands comprised therein cease to be public road and the rights of passage and access that previously existed in relation to the road is extinguished. Upon closing, title to the land, comprising the former public road, vests in the body specified in the Schedule hereunder.

The Hon Paul Toole, MP Minister for Lands and Forestry

DESCRIPTION

Parish – Kickerbell; County – Pottinger Land District – Quirindi; LGA – Liverpool Plains

Road Closed: Lots 3-4 DP 1233608

File No: 09/15374

SCHEDULE

On closing, the land within Lots 3-4 DP 1233608 remains vested in the State of New South Wales as Crown land.

[n2018-618]

NOTIFICATION OF CLOSING OF A ROAD

In pursuance of the provisions of the *Roads Act 1993*, the road hereunder described is closed and the lands comprised therein cease to be public road and the rights of passage and access that previously existed in relation to the road is extinguished. Upon closing, title to the land, comprising the former public road, vests in the body specified in the Schedule hereunder.

The Hon Paul Toole, MP Minister for Lands and Forestry

DESCRIPTION

Parish – Minto; County – Cumberland Land District – Metropolitan; LGA – Campbelltown

Road Closed: Lot 1 DP 1232873 File No: 17/00036

SCHEDULE

On closing, the land within Lot 1 DP 1232873 remains vested in Campbelltown City Council as operational land for the purposes of the *Local Government Act 1993*.

Council Reference: JM/AM/MACDONALD

[n2018-619]

NOTIFICATION OF CLOSING OF A ROAD

In pursuance of the provisions of the *Roads Act 1993*, the road hereunder described is closed and the lands comprised therein cease to be public road and the rights of passage and access that previously existed in relation to the road is extinguished. Upon closing, title to the land, comprising the former public road, vests in the body specified in the Schedule hereunder.

The Hon Paul Toole, MP Minister for Lands and Forestry

DESCRIPTION

Parish – Tuckombil; County – Rous Land District – Lismore; LGA – Ballina

Road Closed: Lot 1-4 DP 1222030 File No: 15/01190

SCHEDULE

On closing, the land within Lot 1-4 DP 1222030 remains vested in Ballina Shire Council as operational land for the purposes of the *Local Government Act 1993*.

Council Reference: Woolley

[n2018-620]

NOTIFICATION OF CLOSING OF A ROAD

In pursuance of the provisions of the *Roads Act 1993*, the road hereunder described is closed and the lands comprised therein cease to be public road and the rights of passage and access that previously existed in relation to the road is extinguished. Upon closing, title to the land, comprising the former public road, vests in the body specified in the Schedule hereunder.

The Hon Paul Toole, MP Minister for Lands and Forestry

DESCRIPTION

Parish – Mongarlowe; County – St Vincent

Land District – Braidwood; LGA – Queanbeyan-Palerang Regional

Road Closed: Lot 2 DP 1239309

File No: 17/10230

SCHEDULE

On closing, the land within Lot 2 DP 1239309 remains vested in the State of New South Wales as Crown land.

[n2018-621]

NOTIFICATION OF CLOSING OF A ROAD

In pursuance of the provisions of the *Roads Act 1993*, the road hereunder described is closed and the lands comprised therein cease to be public road and the rights of passage and access that previously existed in relation to the road is extinguished. Upon closing, title to the land, comprising the former public road, vests in the body specified in the Schedule hereunder.

The Hon Paul Toole, MP Minister for Lands and Forestry

DESCRIPTION

Parish – Tabratong; County – Oxley Land District – Warren; LGA – Warren

Road Closed: Lot 7 DP 1238226

File No: 17/06513

SCHEDULE

On closing, the land within Lot 7 DP 1238226 remains vested in the State of New South Wales as Crown land.

[n2018-622]

NOTIFICATION OF CLOSING OF A ROAD

In pursuance of the provisions of the *Roads Act 1993*, the road hereunder described is closed and the lands comprised therein cease to be public road and the rights of passage and access that previously existed in relation to the road is extinguished. Upon closing, title to the land, comprising the former public road, vests in the body specified in the Schedule hereunder.

The Hon Paul Toole, MP Minister for Lands and Forestry

DESCRIPTION

Parish – Seaham; County – Durham

Land District – Maitland; LGA – Port Stephens

Road Closed: Lots 1-2 DP 1236757

File No: 16/07082 RS

SCHEDULE

On closing, the land within Lots 1-2 DP 1236757 remains vested in the State of New South Wales as Crown land.

[n2018-623]

NOTIFICATION OF CLOSING OF A ROAD

In pursuance of the provisions of the *Roads Act 1993*, the road hereunder described is closed and the lands comprised therein cease to be public road and the rights of passage and access that previously existed in relation to the road is extinguished. Upon closing, title to the land, comprising the former public road, vests in the body specified in the Schedule hereunder.

The Hon Paul Toole, MP Minister for Lands and Forestry

DESCRIPTION

Parishes – Tollingo, Greenock; County – Cunningham

Land District – Condobolin; LGA – Lachlan

Road Closed: Lots 1-3 DP 1235804

File No: 17/01070

SCHEDULE

On closing, the land within Lots 1-3 DP 1235804 remains vested in the State of New South Wales as Crown land.

[n2018-624]

NOTIFICATION OF CLOSING OF A ROAD

In pursuance of the provisions of the *Roads Act 1993*, the road hereunder described is closed and the lands comprised therein cease to be public road and the rights of passage and access that previously existed in relation to the road is extinguished. Upon closing, title to the land, comprising the former public road, vests in the body specified in the Schedule hereunder.

The Hon Paul Toole, MP Minister for Lands and Forestry

DESCRIPTION

Parish – Fenwick; County – Vernon Land District – Walcha; LGA – Walcha

Road Closed: Lot 3 DP 1238969 File No: 17/09992

SCHEDULE

On closing, the land within Lot 3 DP 1238969 remains vested in the State of New South Wales as Crown land.

[n2018-625]

NOTIFICATION OF CLOSING OF A ROAD

In pursuance of the provisions of the *Roads Act 1993*, the road hereunder described is closed and the lands comprised therein cease to be public road and the rights of passage and access that previously existed in relation to the road is extinguished. Upon closing, title to the land, comprising the former public road, vests in the body specified in the Schedule hereunder.

The Hon Paul Toole, MP Minister for Lands and Forestry

DESCRIPTION

Parish – Humula; County – Wynyard

Land District – Tumbarumba North; LGA – Wagga Wagga

Road Closed: Lot 4 DP 1238479

File No: WA07H365

SCHEDULE

On closing, the land within Lot 4 DP 1238479 remains vested in the State of New South Wales as Crown land.

[n2018-626]

NOTIFICATION OF CLOSING OF A ROAD

In pursuance of the provisions of the *Roads Act 1993*, the road hereunder described is closed and the lands comprised therein cease to be public road and the rights of passage and access that previously existed in relation to the road is extinguished. Upon closing, title to the land, comprising the former public road, vests in the body specified in the Schedule hereunder.

The Hon Paul Toole, MP Minister for Lands and Forestry

DESCRIPTION

Parish – Humula; County – Wynyard

Land District – Tumbarumba North; LGA – Wagga Wagga

Road Closed: Lots 2-3, 5 DP 1238479

File No: 17/05199

SCHEDULE

On closing, the land within Lots 2-3, 5 DP 1238479 remains vested in the State of New South Wales as Crown land.

[n2018-627]

NOTIFICATION OF CLOSING OF A ROAD

In pursuance of the provisions of the *Roads Act 1993*, the road hereunder described is closed and the lands comprised therein cease to be public road and the rights of passage and access that previously existed in relation to the road is extinguished. Upon closing, title to the land, comprising the former public road, vests in the body specified in the Schedule hereunder.

The Hon Paul Toole, MP Minister for Lands and Forestry

DESCRIPTION

Parishes – Emu, Waterloo, Europambela, Walcha; County – Vernon Land District – Walcha; LGA – Walcha

Road Closed: Lots 1-2 DP 1238971 File No: 17/09991

SCHEDULE

On closing, the land within Lot 1 DP 1238971 remains vested in the State of New South Wales as Crown land.

On closing, the land within Lot 2 DP 1238971 becomes vested in the State of New South Wales as Crown Land.

[n2018-628]

NOTIFICATION OF CLOSING OF A ROAD

In pursuance of the provisions of the *Roads Act 1993*, the road hereunder described is closed and the lands comprised therein cease to be public road and the rights of passage and access that previously existed in relation to the road is extinguished. Upon closing, title to the land, comprising the former public road, vests in the body specified in the Schedule hereunder.

The Hon Paul Toole, MP Minister for Lands and Forestry

DESCRIPTION

Parish – Boggabri; County – Nandewar

Land District – Gunnedah; LGA – Narrabri

Road Closed: Lot 3 DP 1155056

File No: TH06H175

SCHEDULE

On closing, the land within Lot 3 DP 1155056 remains vested in the State of New South Wales as Crown land.

[n2018-629]

NOTIFICATION OF CLOSING OF A ROAD

In pursuance of the provisions of the *Roads Act 1993*, the road hereunder described is closed and the lands comprised therein cease to be public road and the rights of passage and access that previously existed in relation to the road is extinguished. Upon closing, title to the land, comprising the former public road, vests in the body specified in the Schedule hereunder.

The Hon Paul Toole, MP Minister for Lands and Forestry

DESCRIPTION

Parish – Boggabri; County – Nandewar Land District – Gunnedah; LGA – Narrabri

Road Closed: Lot 1 DP 1155056 File No: TH06H175

SCHEDULE

On closing, the land within Lot 1 DP 1155056 remains vested in the State of New South Wales as Crown land.

[n2018-630]

NOTIFICATION OF CLOSING OF A ROAD

In pursuance of the provisions of the *Roads Act 1993*, the road hereunder described is closed and the lands comprised therein cease to be public road and the rights of passage and access that previously existed in relation to the road is extinguished. Upon closing, title to the land, comprising the former public road, vests in the body specified in the Schedule hereunder.

The Hon Paul Toole, MP Minister for Lands and Forestry

DESCRIPTION

Parish – Young; County – Monteagle Land District – Young; LGA – Hilltops

Road Closed: Lot 1 DP 1238727

File No: 17/05677

SCHEDULE

On closing, the land within Lot 1 DP 1238727 remains vested in the State of New South Wales as Crown land.

[n2018-631]

NOTIFICATION OF CLOSING OF A ROAD

In pursuance of the provisions of the *Roads Act 1993*, the road hereunder described is closed and the lands comprised therein cease to be public road and the rights of passage and access that previously existed in relation to the road is extinguished. Upon closing, title to the land, comprising the former public road, vests in the body specified in the Schedule hereunder.

The Hon Paul Toole, MP Minister for Lands and Forestry

DESCRIPTION

Parish – Wilton; County – Monteagle Land District – Young; LGA – Hilltops

Road Closed: Lot 5 DP 1237651

File No: 17/08763

SCHEDULE

On closing, the land within Lot 5 DP 1237651 remains vested in the State of New South Wales as Crown land.

[n2018-632]

NOTIFICATION OF CLOSING OF A ROAD

In pursuance of the provisions of the *Roads Act 1993*, the road hereunder described is closed and the lands comprised therein cease to be public road and the rights of passage and access that previously existed in relation to the road is extinguished. Upon closing, title to the land, comprising the former public road, vests in the body specified in the Schedule hereunder.

The Hon Paul Toole, MP Minister for Lands and Forestry

DESCRIPTION

Parishes – Murray, Billabung; County – Goulburn Land District – Albury; LGA – Greater Hume

Road Closed: Lot 1 DP 1235914

File No: WA82H118

SCHEDULE

On closing, the land within Lot 1 DP 1235914 remains vested in the State of New South Wales as Crown land.

[n2018-633]

NOTIFICATION OF CLOSING OF A ROAD

In pursuance of the provisions of the *Roads Act 1993*, the road hereunder described is closed and the lands comprised therein cease to be public road and the rights of passage and access that previously existed in relation to the road is extinguished. Upon closing, title to the land, comprising the former public road, vests in the body specified in the Schedule hereunder.

The Hon Paul Toole, MP Minister for Lands and Forestry

DESCRIPTION

Parish – Bala; County – King Land District – Boorowa; LGA – Hilltops

Road Closed: Lot 4 DP 1239072

File No: 17/08631

SCHEDULE

On closing, the land within Lot 4 DP 1239072 remains vested in the State of New South Wales as Crown land.

[n2018-634]

NOTIFICATION OF CLOSING OF A ROAD

In pursuance of the provisions of the *Roads Act 1993*, the road hereunder described is closed and the lands comprised therein cease to be public road and the rights of passage and access that previously existed in relation to the road is extinguished. Upon closing, title to the land, comprising the former public road, vests in the body specified in the Schedule hereunder.

The Hon Paul Toole, MP Minister for Lands and Forestry

DESCRIPTION

Parish – Marlee; County – Macquarie Land District – Taree; LGA – Mid-Coast

Road Closed: Lots 1-2 DP 1236627

File No: 16/09130

SCHEDULE

On closing, the land within Lot 1 DP 1236627 remains vested in the State of New South Wales as Crown land.

On closing, the land within Lot 2 DP1236627 becomes vested in the State of New South Wales as Crown Land.

[n2018-635]

NOTIFICATION OF CLOSING OF A ROAD

In pursuance of the provisions of the *Roads Act 1993*, the road hereunder described is closed and the lands comprised therein cease to be public road and the rights of passage and access that previously existed in relation to the road is extinguished. Upon closing, title to the land, comprising the former public road, vests in the body specified in the Schedule hereunder.

The Hon Paul Toole, MP Minister for Lands and Forestry

DESCRIPTION

Parishes – Thara, Bullarora; County – Leichhardt Land District – Coonamble; LGA – Coonamble

Road Closed: Lots 11-12 DP 1234676

File No: 17/04436

SCHEDULE

On closing, the land within Lots 11-12 DP 1234676 remains vested in the State of New South Wales as Crown land. [n2018-636]

NOTIFICATION OF CLOSING OF A ROAD

In pursuance of the provisions of the *Roads Act 1993*, the road hereunder described is closed and the lands comprised therein cease to be public road and the rights of passage and access that previously existed in relation to

the road is extinguished. Upon closing, title to the land, comprising the former public road, vests in the body specified in the Schedule hereunder.

The Hon Paul Toole, MP Minister for Lands and Forestry

DESCRIPTION

Parishes – Bulgah, Bullarora, Thara; County – Leichhardt Land District – Coonamble; LGA – Coonamble

Road Closed: Lots 21-22 DP 1233962

File No: 17/04434

SCHEDULE

On closing, the land within Lots 21-22 DP 1233962 remains vested in the State of New South Wales as Crown land.

[n2018-637]

ADDITION TO RESERVED CROWN LAND

Pursuant to section 88 of the Crown Lands Act 1989, the Crown land specified in Column 1 of the Schedule hereunder is added to the reserved land specified opposite thereto in Column 2 of the Schedule.

The Hon Paul Toole, MP Minister for Lands and Forestry

Schedule

Column 1	Column 2
Land District: Muswellbrook	Reserve No. 1039049
Local Government Area: Muswellbrook Council	Public Purpose: travelling stock, rural services
Locality: Muswellbrook	Notified: 16 February 2018
Whole Lots: Lot 7300 DP 1130304 Parish Brougham	Whole Lots: Lot 111 DP 1065962, Lot 114 DP 1078759
County Durham	Parish Brougham County Durham
Area: about 9502 square metres	
	New Area: about 167.7 hectares
File Reference: 09/00690	
	[n2018-638

NOTIFICATION OF CLOSING OF A ROAD

In pursuance of the provisions of the *Roads Act 1993*, the road hereunder described is closed and the lands comprised therein cease to be public road and the rights of passage and access that previously existed in relation to the road is extinguished. Upon closing, title to the land, comprising the former public road, vests in the body specified in the Schedule hereunder.

The Hon Paul Toole, MP Minister for Lands and Forestry

DESCRIPTION

Parish – Willeroo; County – Argyle

Land District – Goulburn; LGA – Goulburn Mulwaree

Road Closed: Lot 1 DP 1239634

File No: 11/00219

SCHEDULE

On closing, the land within Lot 1 DP 1239634 remains vested in the State of New South Wales as Crown land.

[n2018-639]

NOTIFICATION OF CLOSING OF A ROAD

In pursuance of the provisions of the *Roads Act 1993*, the road hereunder described is closed and the lands comprised therein cease to be public road and the rights of passage and access that previously existed in relation to the road is extinguished. Upon closing, title to the land, comprising the former public road, vests in the body specified in the Schedule hereunder.

The Hon Paul Toole, MP Minister for Lands and Forestry

DESCRIPTION

Parish – Wagonga; County – Dampier

Land District – Moruya; LGA – Eurobodalla

Road Closed: Lot 1 DP 1238365

File No: 17/05775

SCHEDULE

On closing, the land within Lot 1 DP 1238365 remains vested in Eurobodalla Shire Council as operational land for the purposes of the *Local Government Act 1993*.

In accordance with Section 44 of the *Roads Act 1993*, the Crown consents to the land in Lot 1 DP 1238365 being vested in Eurobodalla Shire Council as operational land, to be given by the Council as compensation for other land acquired by the Council for the purpose of the Roads Act.

Council Reference: 05.9665

[n2018-640]

NOTIFICATION OF CLOSING OF A ROAD

In pursuance of the provisions of the *Roads Act 1993*, the road hereunder described is closed and the lands comprised therein cease to be public road and the rights of passage and access that previously existed in relation to the road is extinguished. Upon closing, title to the land, comprising the former public road, vests in the body specified in the Schedule hereunder.

The Hon Paul Toole, MP Minister for Lands and Forestry

DESCRIPTION

Parishes – Good Good, Rose Valley; County – Beresford Land District – Cooma; LGA – Snowy Monaro Regional

Road Closed: Lots 1-9 DP 1239341

File No: 15/09112

SCHEDULE

On closing, the land within Lots 1-9 DP 1239341 remains vested in the State of New South Wales as Crown land.

[n2018-641]

NOTIFICATION OF CLOSING OF A ROAD

In pursuance of the provisions of the *Roads Act 1993*, the road hereunder described is closed and the lands comprised therein cease to be public road and the rights of passage and access that previously existed in relation to the road is extinguished. Upon closing, title to the land, comprising the former public road, vests in the body specified in the Schedule hereunder.

The Hon Paul Toole, MP Minister for Lands and Forestry

DESCRIPTION

Parish – Cadjangarry; County – Dampier Land District – Bega; LGA – Bega Valley

Road Closed: Lot 1 DP 1235192

File No: 16/04498

SCHEDULE

On closing, the land within Lot 1 DP 1235192 remains vested in the State of New South Wales as Crown land.

[n2018-642]

ROADS ACT 1993

Section 257

ORDER

Correction of Defective Instrument

As per the "Notification of Closing of a Road" 16/10114 which appeared in Government Gazette No 125 dated 17 November 2017, folio 7089, part of the description is hereby amended. Under heading of "description" the words "Three Brothers"; are deleted and replaced with "Carrawa".

[n2018-643]

NOTIFICATION OF CLOSING OF A ROAD

IN pursuance of the provisions of the *Roads Act 1993*, the roads described in Column 1 of the Schedule hereunder are closed and the lands comprised therein cease to be public road and the rights of passage and access that previously existed in relation to the roads are extinguished. Upon closing the roads described in Column 1 the lands defined in Column 5 of the Schedule being the re-defined roads will be dedicated as public road.

The Hon. Paul Toole M.P. Minister for Lands and Forestry

Description

Parishes & Counties – Varies

Land District – Varies

LGA – *Wentworth*

Column 1	Column 2	Column 3	Column 4	Column 5
Western Division Road (WDR) No. & Deposited Plan (DP)	Gazetted Public Road	Road Name	Within Lot/DP	Legal Roads Network Deposited Plan (DP) No.
(D1) 142 (DP97142)	17 December 1982	Tarawi Road	1/756199	1204804
142 (DP97142)	17 December 1982	Tarawi Road	164/760675	1204804
143 (DP97143)	19 November 1982	Nulla Road	1907/763791	1204804
143 (DP97143)	19 November 1982	Nulla Road	1940/763792	1204804
143 (DP97143)	19 November 1982	Nulla Road	4069/766544	1204804
143 (DP97143)	19 November 1982	Nulla Road	4070/766545	1204804
151 (DP97151)	22 April 1983	Pine Camp Road	5496/768405	1204804
151 (DP97151)	22 April 1983	Pine Camp Road	5497/768406	1204804
151 (DP97151)	22 April 1983	Pine Camp Road	5480/768390	1204804
151 (DP97151)	22 April 1983	Pine Camp Road	3/756149	1204804
151 (DP97151)	22 April 1983	Pine Camp Road	5482/768392	1204804
151 (DP97151)	22 April 1983	Springwood Road	4281/766969	1204804
151 (DP97151)	22 April 1983	Springwood Road	99/760497	1204804
151 (DP97151)	22 April 1983	Pine Camp Road	4/756149	1204804
151 (DP97151)	22 April 1983	Springwood Road	4282/766969	1204804
151 (DP97151)	22 April 1983	Pine Camp Road	1/756199	1204804

Column 1 Western Division Road (WDR) No. & Deposited Plan (DP)	Column 2 Gazetted Public Road	Column 3 Road Name	Column 4 Within Lot/DP	Column 5 Legal Roads Network Deposited Plan (DP) No.
151 (DP97151)	22 April 1983	Springwood Road	5298/768213	1204804
151 (DP97151)	22 April 1983	Pine Camp & Springwood Roads	1907/763791	1204804
151 (DP97151)	22 April 1983	Springwood Road	1905/763789	1204804
171 (DP97171)	15 July 1983	Pine Camp Road	5496/768405	1204804
171 (DP97171)	15 July 1983	Pine Camp Road	6321/769209	1204804
171 (DP97171)	15 July 1983	Pine Camp Road	5486/768395	1204804
171 (DP97171)	15 July 1983	Pine Camp Road	52/760418; 5491/ 768400	1204804

File No.: 14/07882

[n2018-644]

ADDITION OF LANDS TO A WESTERN LANDS LEASE

IT is hereby notified that in pursuance of Section 35C of the *Western Lands Act 1901*, the land particularised in Column 3, being the road closed in Column 4, has been added to the Western Lands Leases identified in Column 1.

The Hon. Paul Toole M.P. Minister for Lands and Forestry

Description

Parishes – Varies Counties – Varies

Land District – Varies

LGA – Wentworth

Column 1	Column 2	Column 3	Column 4	Column 5
Western Lands Lease	Folio ID	Area Addition	Former WDR No	Total Area following
No.		(ha)		Addition (ha)
159	5496/768405	24	151	1929
289	5497/768406	14	151	4144
788	5480/768390	29	151	4144
987	5482/768392	49	151	4144
1029	4281/766969	79	151	8890
1224	4282/766969; 100/760498	32	151	6374
1434	5298/768213	14	151	4144
5038	1905/763789	56	151	6110
159	5496/768405	13	171	1942
217	6321/769209	9	171	3108

File No.: 14/07882

[n2018-645]

WITHDRAWAL OF LANDS FROM WESTERN LANDS LEASES

IT is hereby notified that in pursuance of Section 35Q of the *Western Lands Act 1901*, the land particularised in Column 1 has been withdrawn from the Western Lands Leases identified in Column 2 for the purpose of being dedicated as public road.

The Hon. Paul Toole M.P. Minister for Lands and Forestry

Description

Parishes – Varies Counties – Varies

Land District – Varies

LGA – Wentworth

Column 1 Land Withdrawn from Western Lands	Column 2 Western Lands Lease affected by Withdrawal	Column 3 Folio ID affected by Withdrawal	Column 4 Area Withdrawn from Lease (ha)	Column 5 Area of Lease following Withdrawal (ha)
Lease (Lot/DP) 1/1204804	1927	5299/768214; 5300/768215	6.851	2246
2/1204804	530	5303/768218	37.95	4106
3/1204804	1029	4281/766969	47.86	8842
5/1204804	1029	4281/766969	30.51	8812
6/1204804	1434	5298/768213	12.72	4131
7/1204804	1224	4282/766969; 100/760498	31.45	6343
8/1204804	1064	99/760497	104.1	24072
10/1204804	5038	1905/763789	56.27	6054
11/1204804	4065	1907/763791	19.94	3550
12/1204804	4065	1907/763791	4.599	3545
13/1204804	1286	1/756199	24.95	8232
14/1204804	906	3/756149	29.64	5358
15/1204804	1188	4/756149	5.763	3016
16/1204804	987	5482/768392	48.66	4095
17/1204804	289	5497/768406	14.92	4129
18/1204804	788	5480/768390	29.93	4114
19/1204804	159	5496/768405	26.1	1903
20/1204804	159	5496/768405	0.3528	1903
21/1204804	159	5496/768405	10.07	1892
22/1204804	217	6321/769209	8.883	3099
24/1204804	652	5491/768400; 52/760418	6.58	6654
25/1204804	652	5491/768400; 52/760418	16.05	6638
26/1204804	652	5491/768400; 52/760418	10.8	6628
27/1204804	330	5486/768395; 5499/768408	30.85	3203
28/1204804	1064	99/760497	63.65	24008
29/1204804	1064	99/760497	31.78	23976

Column 1	Column 2	Column 3	Column 4	Column 5
Land Withdrawn	Western Lands Lease	Folio ID affected by	Area Withdrawn	Area of Lease
from Western Lands	affected by	Withdrawal	from Lease (ha)	following
Lease (Lot/DP)	Withdrawal			Withdrawal (ha)
30/1204804	1224	4282/766969;	13.68	6329
		100/760498		
31/1204804	1285	5293/768208	52.81	4091
32/1204804	1098	5297/768212;	22.09	3266
		3/756165		
33/1204804	496	5296/768211;	26.7	4077
		5295/768210		
34/1204804	659	5302/768217	4.763	3800
35/1204804	659	5302/768217	11.32	3789
36/1204804	671	5304/768219	25.34	4159
37/1204804	1286	1/756199	26.98	8205
38/1204804	1647	164/760675	52.78	16383
40/1204804	4065	1907/763791	59.44	3486
41/1204804	4066	1940/763792	58.85	7276
42/1204804	7967	4069/766544	96.97	22865
43/1204804	7968	4070/766545	80.15	24921

File No.: 14/07882

[n2018-646]

DEDICATION OF CROWN LAND AS PUBLIC ROAD

IT is hereby notified that in pursuance of Section 12 of the *Roads Act 1993*, the crown land particularised below is, from the date of publication of this notice, dedicated as public road. The public road hereby dedicated is declared not to be crown road within the meaning of the *Roads Act 1993*.

The Hon. Paul Toole M.P. Minister for Lands and Forestry

Description

Parishes – Varies Counties – Varies

Land District – Varies

LGA – Wentworth

Lot/DP	Lot/DP	Lot/DP
12/1204804	23/1204804	34/1204804
13/1204804	24/1204804	35/1204804
14/1204804	25/1204804	36/1204804
15/1204804	26/1204804	37/1204804
16/1204804	27/1204804	38/1204804
17/1204804	28/1204804	39/1204804
18/1204804	29/1204804	40/1204804
19/1204804	30/1204804	41/1204804
20/1204804	31/1204804	42/1204804
21/1204804	32/1204804	43/1204804
22/1204804	33/1204804	
	12/1204804 13/1204804 13/1204804 14/1204804 15/1204804 16/1204804 17/1204804 18/1204804 19/1204804 20/1204804 21/1204804	12/1204804 23/1204804 13/1204804 24/1204804 13/1204804 25/1204804 14/1204804 25/1204804 15/1204804 26/1204804 16/1204804 27/1204804 17/1204804 28/1204804 18/1204804 29/1204804 19/1204804 30/1204804 20/1204804 31/1204804 21/1204804 32/1204804

Note: Affected parts of Crown Reserve 90882 are hereby revoked by this dedication.

File No.: 14/07882

[n2018-647]

NOTIFICATION OF CLOSING OF A ROAD

In pursuance of the provisions of the *Roads Act 1993*, the road hereunder described is closed and the lands comprised therein cease to be public road and the rights of passage and access that previously existed in relation to the road is extinguished. Upon closing, title to the land, comprising the former public road, vests in the body specified in the Schedule hereunder.

The Hon Paul Toole, MP Minister for Lands and Forestry

DESCRIPTION

Parish – North Colah; County – Cumberland Land District – Metropolitan; LGA – Hornsby

Road Closed: Lot 2 DP 1233187

File No: 17/05126

SCHEDULE

On closing, the land within Lot 2 DP 1233187 remains vested in the State of New South Wales as Crown land.

[n2018-648]

NOTIFICATION OF CLOSING OF A ROAD

In pursuance of the provisions of the *Roads Act 1993*, the road hereunder described is closed and the lands comprised therein cease to be public road and the rights of passage and access that previously existed in relation to the road is extinguished. Upon closing, title to the land, comprising the former public road, vests in the body specified in the Schedule hereunder.

The Hon Paul Toole, MP Minister for Lands and Forestry

DESCRIPTION

Parish – *Byron; County* – *Rous*

Land District – Lismore; LGA – Byron

Road Closed: Lot 2 DP 1237582

File No: 17/07915

SCHEDULE

On closing, the land within Lot 2 DP 1237582 remains vested in the State of New South Wales as Crown land.

[n2018-649]

NOTIFICATION OF CLOSING OF A ROAD

In pursuance of the provisions of the *Roads Act 1993*, the road hereunder described is closed and the lands comprised therein cease to be public road and the rights of passage and access that previously existed in relation to the road is extinguished. Upon closing, title to the land, comprising the former public road, vests in the body specified in the Schedule hereunder.

The Hon Paul Toole, MP Minister for Lands and Forestry

DESCRIPTION

Parish – Byron; County – Rous

Land District – Lismore; LGA – Byron

Road Closed: Lot 1 DP 1237582

File No: 17/07914

SCHEDULE

On closing, the land within Lot 1 DP 1237582 remains vested in the State of New South Wales as Crown land.

[n2018-650]

ORDER – AUTHORISATION OF ADDITIONAL PURPOSE UNDER S121A

Pursuant to section 121A of the *Crown Lands Act 1989*, I authorise by this Order, the purpose specified in Column 1 to be an additional purpose to the declared purpose of the reserves specified opposite thereto in Column 2 of the Schedule.

The Hon Paul Toole, MP Minister for Lands and Forestry

Column 1 Column 2 community purposes Dedication No. 540012 Public Purpose: racecourse Notified: 9 July 1895 File Reference: 11/13483 File Reference: 11/13483

Schedule

[n2018-651]

APPOINTMENT OF TRUST BOARD MEMBERS

Pursuant to section 93 of the *Crown Lands Act 1989*, the persons whose names are specified in Column 1 of the Schedule hereunder are appointed, for the terms of office specified in that Column, as members of the trust board for the reserve trust specified opposite thereto in Column 2, which has been established and appointed as trustee of the reserve referred to opposite thereto in Column 3 of the Schedule.

The Hon Paul Toole, MP Minister for Lands and Forestry

Schedule

Column 1	Column 2	Column 3
Alexander Mark Brennan (new member) Anna Denise Brennan (new member) Neil John Clydsdale (re- appointment) Geoffrey Glenn Hall (new member) Caitlin Margaret Hall (new member)	Upper Rouchel Hall Reserve Trust	Reserve No. 1034348 Public Purpose: community purposes Notified: 5 April 2012 File Reference: MD88R132
For a term commencing the date of this notice and expiring 22 February 2023.		

[n2018-652]

NOTICE OF PURPOSE OTHER THAN THE DECLARED PURPOSE PURSUANT TO SECTION 34A(2)(b) OF THE CROWN LANDS ACT 1989

Pursuant to section 34A(2)(b) of the *Crown Lands Act 1989*, the Crown reserve(s) specified in Column 2 of the Schedule is to be used or occupied under a relevant interest granted for the purpose(s) specified in Column 1 of the Schedule where such use or occupation is other than the declared purpose of the reserve

The Hon Paul Toole, MP Minister for Lands and Forestry

Schedule		
Column 1	Column 2	
grazing	Reserve No. 5352 Public Purpose: public pound Notified: 11 February 1888 File Reference: 17/06995	
	Schedule	
Column 1	Column 2	
dam	Reserve No. 755901 Public Purpose: future public requirements Notified: 29 June 2007 File Reference: 17/06995	
	Schedule	
Column 1	Column 2	
grazing	Reserve No. 86221 Public Purpose: quarantine Notified: 23 March 1967 File Reference: 17/09138	
	Schedule	
Column 1	Column 2	
pontoon site investigation	Reserve No. 140101 Public Purpose: port facilities and services Notified: 28 June 1996 File Reference: 17/09144	
	Schedule	
Column 1	Column 2	
filming event	Reserve No. 755740 Public Purpose: future public requirements Notified: 29 June 2007 File Reference: 18/00833	
	Schedule	
Column 1	Column 2	
pipeline septic tank transpiration pit	Reserve No. 90911 Public Purpose: sanitary purposes Notified: 30 September 1977 File Reference: 16/09085	
	Schedule	
Column 1	Column 2	
pipeline grazing	Reserve No. 752025 Public Purpose: future public requirements Notified: 29 June 2007 File Reference: 17/09776	

Schedule		
Column 1	Column 2	
mooring poles pontoon walkway wharf	Reserve No. 1012109 Public Purpose: access and public requirements, tourism purposes and environmental and heritage conservation Notified: 11 August 2006 File Reference: 17/06570	

Notes: Existing reservations under the Crown Lands Act are not revoked.

[n2018-653]

APPOINTMENT OF TRUST BOARD MEMBERS

Pursuant to section 93 of the *Crown Lands Act 1989*, the persons whose names are specified in Column 1 of the Schedule hereunder are appointed, for the terms of office specified in that Column, as members of the trust board for the reserve trust specified opposite thereto in Column 2, which has been established and appointed as trustee of the reserve referred to opposite thereto in Column 3 of the Schedule.

The Hon Paul Toole, MP Minister for Lands and Forestry

Schedule

Column 1	Column 2	Column 3
Giordano Mark Paron (re-appointment) Gary David Marshall (re-appointment) Shaun Michael Priest (re-appointment) Patrick Joseph O'Connor (re- appointment) Christopher Harry Wetherall (re-	Burringbar Public Recreation Reserve Trust	Reserve No. 67652 Public Purpose: public recreation Notified: 3 June 1938 File Reference: 07/4393
appointment) Stephen Birney (re-appointment)		
For a term commencing 14 March 2018 and expiring 13 March 2023.		

[n2018-654]

NOTIFICATION OF CLOSING OF A ROAD

In pursuance of the provisions of the *Roads Act 1993*, the road hereunder described is closed and the lands comprised therein cease to be public road and the rights of passage and access that previously existed in relation to the road is extinguished. Upon closing, title to the land, comprising the former public road, vests in the body specified in the Schedule hereunder.

The Hon Paul Toole, MP Minister for Lands and Forestry

DESCRIPTION

Parish – North Codrington; County – Rous Land District – Casino; LGA – Lismore

Road Closed: Lot 3 DP 1238960 File No: 17/09989

SCHEDULE

On closing, the land within Lot 3 DP 1238960 remains vested in the State of New South Wales as Crown land.

[n2018-655]

NOTIFICATION OF CLOSING OF A ROAD

In pursuance of the provisions of the *Roads Act 1993*, the road hereunder described is closed and the lands comprised therein cease to be public road and the rights of passage and access that previously existed in relation to the road is extinguished. Upon closing, title to the land, comprising the former public road, vests in the body specified in the Schedule hereunder.

The Hon Paul Toole, MP Minister for Lands and Forestry

DESCRIPTION

Parish – Werriwa; County – Murray

Land District – Queanbeyan; LGA – Queanbeyan-Palerang Regional

Road Closed: Lot 1 DP 1238955

File No: 17/08628

SCHEDULE

On closing, the land within Lot 1 DP 1238955 remains vested in the State of New South Wales as Crown land.

[n2018-656]

NOTIFICATION OF CLOSING OF A ROAD

In pursuance of the provisions of the *Roads Act 1993*, the road hereunder described is closed and the lands comprised therein cease to be public road and the rights of passage and access that previously existed in relation to the road is extinguished. Upon closing, title to the land, comprising the former public road, vests in the body specified in the Schedule hereunder.

The Hon Paul Toole, MP Minister for Lands and Forestry

DESCRIPTION

Parish – Teven; County – Rous

Land District – Lismore; LGA – Byron

Road Closed: Lot 1 DP 1237887

File No: 16/08920

SCHEDULE

On closing, the land within Lot 1 DP 1237887 remains vested in Byron Shire Council as operational land for the purposes of the *Local Government Act 1993*.

Council Reference: F2887

[n2018-657]

Water Notices

TEMPORARY WATER RESTRICTIONS ORDER FOR THE BOTANY SANDS GROUNDWATER SOURCE 2018

under the

Water Management Act 2000

I, Frank Garofalow, having delegated authority from the Minister for Regional Water, in pursuance of section 324(1) of the *Water Management Act 2000*, on being satisfied that it is necessary to do so in the public interest to cope with a threat to public health and safety, make the following Order.

Dated this 21 day of February, 2018.

Frank Garofalow Director Water Regulation Crown Land and Water Division – Department of Industry Signed for the Minister for Regional Water (by delegation)

Explanatory note

This Order is made under section 324(1) of the *Water Management Act 2000*. The object of this Order is to impose temporary water restrictions for the Botany Sands Groundwater Source.

TEMPORARY WATER RESTRICTIONS ORDER FOR THE BOTANY SANDS GROUNDWATER SOURCE 2018

under the

Water Management Act 2000

1 Name of Order

This Order is the Temporary Water Restrictions Order for the Botany Sands Groundwater Source 2018.

2 Commencement

This Order commences on the day on which notice of the Order is first published in accordance with section 324 (3) of the *Water Management Act 2000* and will remain in force until 30th June 2024, unless it is repealed or modified by further order before that date.

3 Repeal of previous order

This Order repeals the order made under the former section 323 of the *Water Management Act 2000* dated 24 August 2006 and published in the NSW Government Gazette on 1 September 2006 at page 7774.

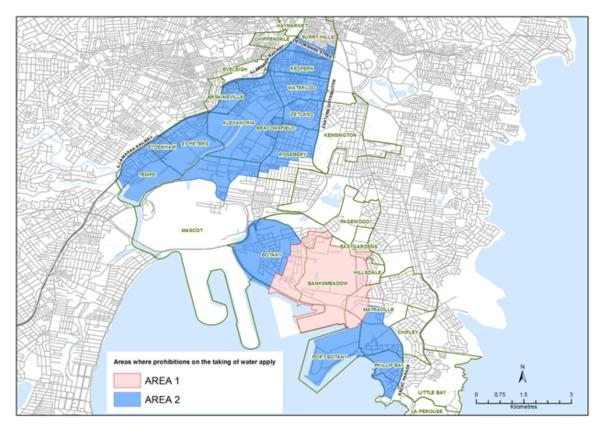
4 Temporary water restrictions

The taking of water from the water source specified in Schedule 1 is prohibited as specified in Schedules 2 and 3.

Schedule 1 Water Source

This Order applies to those parts of the Botany Sands Groundwater Source identified within Area 1 and Area 2 on Map A to this Schedule. The Botany Sands Groundwater Source is identified in the *Water Sharing Plan for the Greater Metropolitan Region Groundwater Sources 2011.*

Map A to Schedule 1



Schedule 2 Prohibitions in Area 1

- 1. The taking of water from those parts of the Botany Sands Groundwater Source within Area 1 on Map A is prohibited.
- 2. The prohibition in paragraph (1) does not apply to:
 - a. the taking of water for remediation, temporary construction dewatering, testing or monitoring purposes; or
 - b. the taking of water using a water supply work nominated by water access licence 24611, 24613, 24566, 24600, 24564, 24583, 24545, or 24588, provided that the water is *fit for purpose*.
- 3. A person taking water under paragraph (2)(b) must:
 - a. keep records of all testing of water undertaken for the duration of this order; and
 - b. provide to an authorised officer, within 7 days of a request, written details of the results of any testing of water undertaken as requested by that officer.
- 4. In this Schedule:
 - a. *Fit for purpose* means:
 - i. There is a site testing plan certified by a site auditor accredited under the *Contaminated Land Management Act 1997* as being appropriate to determine if the groundwater is safe and suitable for its intended use. This site testing plan must be certified and in place prior to water being used, and
 - ii. The site testing plan includes for each proposed use of water the method of sampling, method of testing, frequency of testing, the analytes to be tested and the prescribed threshold level for each analyte above which water must not be taken, and
 - iii. Once sampled in accordance with the site testing plan, a consultant certified under a NSW Environment Protection Authority (NSW EPA) recognised contaminated land consultant certification scheme ('the consultant') must assess the results and provide a written record as to whether the groundwater is safe and suitable for its intended use as defined in the site testing plan, and

- iv. All works in relation to the preparation and implementation of the site testing plan must be carried out consistent with guidelines made or approved by the EPA under section 105 of the *Contaminated Land Management Act 1997*.
- b. *Authorised officer* has the same meaning it has under the *Water Management Act 2000*.

Schedule 3 Prohibitions in Area 2

- 1. The taking of water from those parts of the Botany Sands Groundwater Source within Area 2 on Map A is prohibited for any of the following purposes:
 - a. human consumption;
 - b. consumption by animals;
 - c. domestic purposes;
 - d. any other purpose.
- 2. The prohibition in paragraph (1) (d) does not apply:
 - a. if the water is *fit for purpose*; or
 - b. to the taking of water for remediation, temporary construction dewatering, testing or monitoring purposes.
- 3. A person taking water under paragraph (2)(a) must:
 - a. keep records of all testing of water undertaken for the duration of this order; and
 - b. provide to an authorised officer, within 7 days of a request, written details of the results of any testing of water undertaken as requested by that officer.
- 4. In this Schedule, *fit for purpose* and *authorised officer* have the same meanings as in Schedule 2.

[n2018-658]

Other Government Notices

ANTI-DISCRIMINATION ACT 1977

EXEMPTION ORDER

Under the provisions of section 126 of the *Anti-Discrimination Act 1977*, an exemption is given from sections 25 and 51 of the *Anti-Discrimination Act 1977* to **H2 VENTURES PTY LTD** to designate and recruit a female-only internship position for women only.

This exemption will remain in force for 5 years.

Dated this 15th day of February 2018

Elizabeth Wing Senior Manager, Operations Delegate of the President Anti-Discrimination Board of NSW

[n2018-659]

ASSOCIATIONS INCORPORATION ACT 2009

Cancellation of registration pursuant to section 80

TAKE NOTICE that AUSTRALIAN INDIGENOUS OZTAG ASSOCIATION INCORPORATED (INC1400404) became registered under the *Corporations (Aboriginal and Torres Strait Islander) Act 2006* (of the Commonwealth) as AUSTRALIAN INDIGENOUS OZTAG ABORIGINAL AND TORRES STRAIT ISLANDER CORPORATION (ICN8763), on 1 FEBRUARY 2018, and accordingly its registration under the *Associations Incorporation Act 2009* is cancelled as of that date.

Robyne Lunney Delegate of the Commissioner, NSW Fair Trading

21 February 2018

[n2018-660]

ASSOCIATIONS INCORPORATION ACT 2009

Cancellation of registration pursuant to section 80

TAKE NOTICE that AUSTRALIAN REGIONAL TOURISM NETWORK INCORPORATED (INC9888417) became registered under the *Corporations Act 2001* as AUSTRALIAN REGIONAL TOURISM LTD (ACN 622 815 230), a company limited by guarantee on 13 November 2017, and accordingly its registration under the *Associations Incorporation Act 2009* is cancelled as of that date.

Robyne Lunney Delegate of the Commissioner, NSW Fair Trading

21 February 2018

[n2018-661]

ASSOCIATIONS INCORPORATION ACT 2009

Cancellation of registration pursuant to section 80

TAKE NOTICE that DAPTO AGRICULTURAL & HORTICULTURAL SOCIETY INC (Y0294724) became registered under the *Corporations Act 2001* as DAPTO AGRICULTURAL AND HORTICULTURAL SOCIETY LIMITED (ACN 623 093 827), a company limited by guarantee on 15 January 2018, and accordingly its registration under the *Associations Incorporation Act 2009* is cancelled as of that date.

Robyne Lunney Delegate of the Commissioner, NSW Fair Trading

21 February 2018

[n2018-662]

ASSOCIATIONS INCORPORATION ACT 2009

Cancellation of incorporation pursuant to section 74

TAKE NOTICE that the incorporation of the following associations is cancelled by this notice pursuant to section 74 of the *Associations Incorporation Act 2009*.

ABORIGINAL ARCHAEOLOGICAL SERVICE INCORPORATED	INC1400988
THE BOOROWA GARDEN CLUB INCORPORATED	INC9882938
EAST WAGGA KOORINGAL JUNIOR FOOTBALL CLUB INC – Y0135603	Y0135603
EASTERN SYDNEY MALAYALEE ASSOCIATION INCORPORATED	INC1400342
LACHLAN LEGACY CLUB INC.	Y0526731
NEWCASTLE CONFLICT RESOLUTION INCORPORATED	INC9888971
NSW SCHOOLS STEEL BAND ASSOCIATION INCORPORATED	INC9878420
ORANA VETERANS CYCLING CLUB INCORPORATED	INC9876424
SYDNEY RABBIT HOPPING SOCIETY INCORPORATED	INC1501707

Cancellation is effective as at the date of gazettal.

Dated this 21 February 2018.

Robyne Lunney Delegate of the Commissioner NSW Fair Trading

[n2018-663]

ASSOCIATIONS INCORPORATION ACT 2009

NOTICE UNDER SECTION 509(5) OF THE CORPORATIONS ACT 2001 AS APPLIED BY SECTION 64 OF THE ASSOCIATIONS INCORPORATION ACT 2009

Notice is hereby given that the Incorporated Association mentioned below will be deregistered when three months have passed after 07 February 2018.

ENMORE SPIRITUALIST CHURCH INCORPORATED INC9884071

Dated this 21st day of February 2018

C Gowland Delegate of the Secretary & Director Registry Services

[n2018-664]

LOCAL GOVERNMENT ACT 1993

Cancellation of Registration of Party

It is hereby notified that pursuant to section 320 of the *Local Government Act 1993* the registration of the following party is cancelled.

Community Service "Environment" Save Campbelltown Koalas

John Schmidt NSW Electoral Commissioner NSW Electoral Commission Level 25, 201 Kent Street Sydney NSW 2000

[n2018-665]

POISONS AND THERAPEUTIC GOODS REGULATION 2008

ORDER

Restoration of Drug Authority

In accordance with the provisions of clause 175(1) of the *Poisons and Therapeutic Goods Regulation 2008* a direction has been issued that the Order that took effect on and from 24 September 1999, on **Dr Christopher James ROBERTS (MED0001973219)** of Lilyfield, NSW 2040, prohibiting him as a medical practitioner from supplying or having possession of drugs of addiction as authorised by clause 103 of the *Poisons and Therapeutic Goods Regulation 1994*, and issuing a prescription for a drug of addiction as authorised by clause 79 of the *Poisons and Therapeutic Goods Regulation 1994*, shall cease to operate on and from 21 February 2018.

Dated at Sydney, 16 February 2018

SUSAN PEARCE Acting Secretary NSW Health

[n2018-666]

POISONS AND THERAPEUTIC GOODS REGULATION 2008

ORDER

Withdrawal of Drug Authority

In accordance with the provisions of clause 175(1) of the *Poisons and Therapeutic Goods Regulation 2008* an Order has been made on **Dr Charles Louis BELLING (MED0001861099)**, of Pennant Hills NSW 2120, prohibiting him until further notice, as a medical practitioner, from supplying or having possession of drugs of addiction as authorised by clause 101 of the Regulation and issuing a prescription for a drug of addiction as authorised by clause 77 of the Regulation.

This Order is to take effect on and from 23 February 2018.

Dated at Sydney, 21 February 2018

SUSAN PEARCE Acting Secretary NSW Health

[n2018-667]

SUSPICIOUS DEATH

FIVE HUNDRED THOUSAND DOLLARS (\$500,000) REWARD

On the 16 January 1988, Mark Anthony HAINES, aged 17 years, was found lying deceased on railway tracks north of Tamworth, New South Wales. A Coronial Inquest determined that he had died from massive head injuries as a result of being struck by a train.

Notice is hereby given that a reward of up to five hundred thousand dollars (\$500,000) will be paid by the Government of New South Wales for information leading to the arrest and conviction of the person or persons responsible for the suspicious death of Mark HAINES.

The allocation of this reward will be at the sole discretion of the Commissioner of Police.

The urgent assistance and co-operation of the public is especially sought in the matter. Any information, which will be treated as confidential, may be given at any time of the day or night at any Police Station or by telephone -

Police Headquarters telephone (02) 9281 0000 or Crime Stoppers on 1800 333 000

THE HON. TROY GRANT, MP Minister for Police

10 January 2018

[n2018-668]

COUNCIL NOTICES

CENTRAL COAST COUNCIL

ROADS ACT 1993

Naming of Roads

Notice is hereby given that Central Coast Council, pursuant to section 162 of the *Roads Act 1993*, has officially named the road(s) as shown hereunder:

Name	Locality
CASSINIA CLOSE	Lisarow

Description

Subdivision of Lot 1 DP382583, road commences at Chamberlain Road Lisarow, then travels in a westerly direction, then south westerly direction, westerly direction then southerly direction.

BRIAN GLENDENNING, Acting Chief Executive Officer, Central Coast Council, P.O. Box 21, GOSFORD NSW 2250

GNB Ref: 0028

[n2018-669]

CENTRAL COAST COUNCIL

ROADS ACT 1993

Naming of Roads

Notice is hereby given that Central Coast Council, pursuant to section 162 of the *Roads Act 1993*, has officially named the road(s) as shown hereunder:

Name	Locality
KEMP CLOSE	Springfield

Description

Road travels in a westerly direction from Noorumba Road approximately 90 metres from the corner of Wells Street Springfield.

BRIAN GLENDENNING, Acting Chief Executive Officer, Central Coast Council, P.O. Box 21, GOSFORD NSW 2250

GNB Ref: 0029

[n2018-670]

CENTRAL COAST COUNCIL

ROADS ACT 1993

Naming of Roads

Notice is hereby given that Central Coast Council, pursuant to section 162 of the *Roads Act 1993*, has officially named the road(s) as shown hereunder:

Name	Locality
ALLEGRA LANE	Narara
Description	

Commences at Deane Street Narara and travels in a southerly direction.

BRIAN GLENDENNING, Acting Chief Executive Officer, Central Coast Council, P.O. Box 21, GOSFORD NSW 2250

GNB Ref: 0030

[n2018-671]

CENTRAL COAST COUNCIL

ROADS ACT 1993

Naming of Roads

Notice is hereby given that Central Coast Council, pursuant to section 162 of the *Roads Act 1993*, has officially named the road(s) as shown hereunder:

Name	Locality	
ISABELLA CLOSE	Narara	
Description		

Commences at Fountains Road Narara and travels in a southerly direction

BRIAN GLENDENNING, Acting Chief Executive Officer, Central Coast Council, P.O. Box 21, GOSFORD NSW 2250

GNB Ref: 0031

[n2018-672]

CENTRAL COAST COUNCIL

ROADS ACT 1993

Naming of Roads

Notice is hereby given that Central Coast Council, pursuant to section 162 of the *Roads Act 1993*, has officially named the road(s) as shown hereunder:

Name	Locality
BELAR AVENUE	Terrigal

Description

The extension of Belar Avenue in a south south west direction ceasing where it joins into Sonny Crescent.

Name	Locality
SONNY CRESCENT	Terrigal

Description

Commences from Belar Avenue proceeding westerly then south south westerly the finally south east where it adjoins back into Belar Avenue.

Name	Locality
REGINALD DRIVE	Terrigal

Description

Commences from the existing Kings Avenue proceeding generally in a southerly direction, then easterly, then in a northerly direction where it joins back into the existing Kings Avenue.

Name	Locality
BRIDGET WAY	Terrigal

Description

Commencing approximately two thirds down the western section of Reginald Drive and proceeding in an easterly direction through the intersection of Timber Cutter Avenue where it connects to the eastern section of Reginald Drive.

Name	Locality
SUMNER CIRCUIT	Terrigal

Description

Commences approximately a quarter of the distance along the westerly end of Bridget Way in a northerly direction, then easterly and finally southerly where it joins back into Bridget Way.

Name	Locality
TIMBER CUTTER AVENUE	Terrigal

Description

Commencing halfway along the southern section of Reginald Drive extending northerly through the intersection of Bridget Way where it joins into Sumner Circuit.

BRIAN GLENDENNING, Acting Chief Executive Officer, Central Coast Council, P.O. Box 21, GOSFORD NSW 2250

GNB Ref: 0033

[n2018-673]

FAIRFIELD CITY COUNCIL

ROADS ACT 1993

Naming of Roads

Notice is hereby given that Fairfield City Council, pursuant to section 162 of the *Roads Act 1993*, has officially named the road(s) as shown hereunder:

Name	Locality
JOHNSTON CRESCENT	Horsley Park

Description

Johnston Crescent starts at the intersection of Burley Road and Old Wallgrove Rd and runs in a southerly, westerly & northerly direction.

ALAN YOUNG, City Manager, Fairfield City Council,

GNB Ref: 0024

[n2018-674]

GOULBURN MULWAREE COUNCIL

ROADS ACT 1993

Naming of Roads

Notice is hereby given that Goulburn Mulwaree Council, pursuant to section 162 of the *Roads Act 1993*, has officially named the road(s) as shown hereunder:

Name	Locality
Lockyer Street	Goulburn
Description	
Existing Road located in Goulburn LOT 1 DP 1070674	

KEN WHEELDON, Manager Land &Property Services, Goulburn Mulwaree Council, 184-194 Bourke Street, GOULBURN NSW 2580

[n2018-675]

GOULBURN MULWAREE COUNCIL ROADS ACT 1993

Naming of Roads

Notice is hereby given that Goulburn Mulwaree Council, pursuant to section 162 of the *Roads Act 1993*, has officially named the road(s) as shown hereunder:

Name	Locality
Sowerby Street	Goulburn
Description	

Existing Road located in Goulburn LOT 1 DP 856419

KEN WHEELDON, Manager Land & Property Services, Goulburn Mulwaree Council, 184-194 Bourke Street, GOULBURN NSW 2580

LAKE MACQUARIE CITY COUNCIL

ROADS ACT 1993

Naming of Roads

Notice is hereby given that Lake Macquarie City Council, pursuant to section 162 of the *Roads Act 1993*, has officially named the road(s) as shown hereunder:

Name	Locality		
PATRICK DRIVE	Cooranbong		
Description			
Lot 212 DP 1037011, 615 Freemans Drive COORANBONG, Lot 1 DP 348173, 615C Freemans Drive COORANBONG and Lot 11 DP 1158508, 617C Freemans Drive COORANBONG			
Name	Locality		
MARTHA ROAD	Edgeworth		
Description	·		
Subdivision of Lots 4, 5, 6 and 7 DP 202567 at 81, 83, 8	85 and 85A Minmi Road EDGEWORTH		
Name	Locality		
ABIGAIL WAY	Edgeworth		
Description			
Subdivision of Lots 4, 5, 6 & 7 DP 202567, at 81, 83, 85 and 85A Minmi Road EDGEWORTH			
Name	Locality		
VENTURE CLOSE	Morisset		
Description			
Subdivision of Lots 70 and 71 DP 1112050, Lot 174 DI and 32 Wyee Road MORISSET	P 755242, Lots 543 and 544 DP 727762, 18, 20, 24, 28		
Name	Locality		
STAINER STREET	Morisset		
Description			
Subdivision of Lot 60 DP 755242 at 7 Stockton Street N	MORISSET		
Name	Locality		
PROSPERITY CLOSE	Morisset		
Description	Description		
Subdivision of Lots 70 and 71 DP 1112050, Lot 174 DP 755242, Lots 543 and 544 DP 727762, 18, 20, 24, 28 and 32 Wyee Road MORISSET			
Name	Locality		
PEPPERMINT ROAD	Morisset		
Description			
Lots 11 to 18 Sec 24 DP 758707, 3 Skye Street MORIS MORISSET. Peppermint Road is replacing Plummer Av	SET and Lot 488 DP 755242, 3A Scarborough Street venue, named by Government Gazette 5 September 2008		

Folio 9187

Name	Locality
LEATHERWOOD GROVE	Morisset

Description

Lots 11 to 18 Sec 24 DP 758707, 3 Skye Street MORISSET and Lot 488 DP 755242, 3A Scarborough Street MORISSET. Leatherwood Grove is replacing Jemarca Crescent, named by Government Gazette 11 January 2008 Folio 60

Name	Locality
CULLA STREET	Morisset

Description

Subdivision of Lot 60 DP 755242 at 7 Stockton Street MORISSET

Name	Locality
CINNAMON WAY	Morisset

Description

Lots 11 to 18 Sec 24 DP 758707, 3 Skye Street MORISSET and Lot 488 DP 755242, 3A Scarborough Street MORISSET. Cinnamon Way is replacing Auburn Avenue, named by Government Gazette 5 September 2008 Folio 9187

Name	Locality
YOLANDA STREET	Nords Wharf

Description

Subdivision of Lots 1 and 2 DP 1180292, 2 and 12 Branter Road NORDS WHARF

Name	Locality
WINNIE CRESCENT	Nords Wharf

Description

Subdivision of Lots 1 and 2 DP 1180292, 2 and 12 Branter Road NORDS WHARF

Name	Locality
VANGAL WAY	Nords Wharf

Description

Subdivision of Lots 1 and 2 DP 1180292, 2 and 12 Branter Road NORDS WHARF

Name	Locality
HAVANA WAY	Nords Wharf

Description

Subdivision of Lots 1 and 2 DP 1180292, 2 and 12 Branter Road NORDS WHARF

Name	Locality
BLAGA WAY	Nords Wharf
Description	

Subdivision of Lots 1 and 2 DP 1180292, 2 and 12 Branter Road NORDS WHARF

Name	Locality
ALLORA CIRCUIT	Nords Wharf

Description

Subdivision of Lots 1 and 2 DP 1180292, 2 and 12 Branter Road NORDS WHARF

MORVEN CAMERON, Chief Executive Officer, Lake Macquarie City Council, PO Box 1906, WARABROOK NSW 2310

GNB Ref: 0025

[n2018-677]

LIVERPOOL CITY COUNCIL

ERRATUM

In the notice referring to the Naming of Public Roads in the Liverpool Local Government Area, Folio 3397 and 3398, 2 July 2010, the following road names were gazetted incorrectly. The road names Chowne Road, Norris Road, and McKenchnie Road in the locality of Edmondson Park should be spelled Chownes Road, Norbis Road, and McKechnie Road respectively. This notice corrects these errors.

K FISHBURN, Chief Executive Officer, Liverpool City Council, Locked Bag 7064, Liverpool BC NSW 1871.

[n2018-678]

NEWCASTLE CITY COUNCIL

Roads Act 1993, Section 16

Dedication of Land as Public Road

NOTICE is hereby given that in accordance with the provisions of section 16 of the *Road Act 1993*, the land held by Council as described in the Schedule below is hereby dedicated as public road.

JEREMY BATH, Chief Executive Officer, Newcastle City Council, PO Box 489, Newcastle, NSW 2300.

SCHEDULE

The land comprising part of streets in the Parish of Newcastle, County of Northumberland, shown as road on DP 193105, shown highlighted on the attached plan.



[n2018-679]

NEWCASTLE CITY COUNCIL

Roads Act 1993, Section 16

Dedication of Land as Public Road

NOTICE is hereby given that in accordance with the provisions of section 16 of the *Road Act 1993*, the land held by Council as described in the Schedule below is hereby dedicated as public road.

JEREMY BATH, Chief Executive Officer, Newcastle City Council, PO Box 489, Newcastle, NSW 2300.

SCHEDULE

The land comprising part of streets, known as Fern Street and Ivy Street, Islington, in the Parish of Newcastle, County of Northumberland, shown as road on DP 192801, shown highlighted on the attached plan.



[n2018-680]

NEWCASTLE CITY COUNCIL

Roads Act 1993, Section 16

Dedication of Land as Public Road

NOTICE is hereby given that in accordance with the provisions of section 16 of the *Road Act 1993*, the land held by Council as described in the Schedule below is hereby dedicated as public road.

JEREMY BATH, Chief Executive Officer, Newcastle City Council, PO Box 489, Newcastle, NSW 2300.

SCHEDULE

The land comprising of a street known as Arthur Street, Wickham, in the Parish of Newcastle, County of Northumberland, shown as road on DP 192926, shown highlighted on the attached plan.



[n2018-681]

NEWCASTLE CITY COUNCIL

Roads Act 1993, Section 16

Dedication of Land as Public Road

NOTICE is hereby given that in accordance with the provisions of section 16 of the *Road Act 1993*, the land held by Council as described in the Schedule below is hereby dedicated as public road.

JEREMY BATH, Chief Executive Officer, Newcastle City Council, PO Box 489, Newcastle, NSW 2300.

SCHEDULE

The land comprising of the unnamed lane adjoining Ivy Street, Islington, in the Parish of Newcastle, County of Northumberland as shown in DP 977933 and diagram below.



[n2018-682]

NEWCASTLE CITY COUNCIL

Roads Act 1993, Section 16

Dedication of Land as Public Road

NOTICE is hereby given that in accordance with the provisions of section 16 of the *Road Act 1993*, the land held by Council as described in the Schedule below is hereby dedicated as public road.

JEREMY BATH, Chief Executive Officer, Newcastle City Council, PO Box 489, Newcastle, NSW 2300.

SCHEDULE

The land comprising part of Brooks Street, Bar Beach, in the Parish of Newcastle, County of Northumberland, shown as road on DP 978941, shown highlighted on the attached plan.



[n2018-683]

NEWCASTLE CITY COUNCIL

Roads Act 1993, Section 16

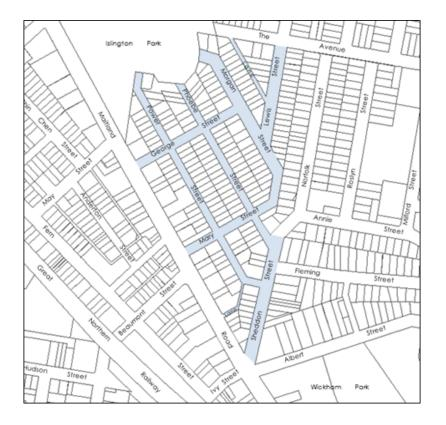
Dedication of Land as Public Road

NOTICE is hereby given that in accordance with the provisions of section 16 of the *Road Act 1993*, the land held by Council as described in the Schedule below is hereby dedicated as public road.

JEREMY BATH, Chief Executive Officer, Newcastle City Council, PO Box 489, Newcastle, NSW 2300.

SCHEDULE

The land comprising part of streets in the Parish of Newcastle, County of Northumberland, shown as road on DP 2331, shown highlighted on the attached plan.



[n2018-684]

NORTHERN BEACHES COUNCIL

Roads Act 1993

Notice of Dedication of Land as Public Road

In accordance with the provisions of Section 10 of the *Roads Act 1993*, Northern Beaches Council hereby declares that the land described in Schedule A below is dedicated as public road.

Dated at Dee Why, this 23 February 2018.

Mark Ferguson, Chief Executive Officer, Northern Beaches Council, 725 Pittwater Road, Dee Why NSW 2099.

SCHEDULE A

Lot 101 DP 1238255 Palm Beach Road, Palm Beach, Parish of Narrabeen, County of Cumberland.

[n2018-685]

SNOWY MONARO REGIONAL COUNCIL

ROADS ACT 1993

Naming of Roads

Notice is hereby given that Snowy Monaro Regional Council, pursuant to section 162 of the Roads Act 1993, has officially named the road(s) as shown hereunder:

Name	Locality		
BENDEMEER LANE	Michelago		
Description			
Right-of-way coming off proposed right-of-way Horseshoe Lane, which comes off Micalago Road			
Name	Locality		
HORSESHOE LANE	Michelago		
Description			
Right-of-way commencing off Micalag	o Road North of boundary at Lot 2 DP 785476.		
IOSEPH G. VESCIO, General Manager	Snowy Monaro Regional Council PO Box 714 COOMA NSW 2630		

JOSEPH G. VESCIO, General Manager, Snowy Monaro Regional Council, PO Box 714, COOMA NSW 2630

GNB Ref: 0023

COUNCIL OF THE CITY OF SYDNEY

Proposed Sale of Land for Unpaid Rates and Charges

Notice Pursuant to Section 715 of the Local Government Act 1993

Notice is given to the person(s)/ entities named below that pursuant to of Section 713 of the Local Government Act 1993 the Council of the City of Sydney ("Council") has resolved to sell the land described below (of which the persons named appear to be the owner(s) or to have interest in the land) because the amount of rates and charges stated as at 31 January 2018 remain due and payable:

Owner and person having an interest in the land	Description of Land	Amount of rates and charges overdue for five (5) years	Amount of other rates and charges due and payable	Total amount of rates and charges due and payable
Charles Singer National Australian Bank Limited (Mortgagee)	Lot 2&3 DP 612954 480 & 482 Botany Road Beaconsfield NSW 2015 Parish of Alexandria in the County of Cumberland	\$23,976.15	\$21,727.56	\$45,703.71
Sydney Harbour Foreshore Authority Chadhope Pty Limited (Lessee) Garbett Pty Limited (Lessee)	Lot 440 SP 49259 Storage 440/50 Murray Street Sydney NSW 2000 Parish of Alexandria in the County of Cumberland	\$3,721.40	\$17,782.22	\$21,503.62
Nathaniel Jones Westpac Banking Corporation (Mortgagee)	Lot 1 DP 908882 922 Bourke Street Zetland NSW 2017 Parish of Alexandria in the County of Cumberland	\$5,601.99	\$7,142.93	\$12,744.92
Tan Chian Khai and Loh Tiew Kwee Citicorp Australia Limited (Mortgagee)	Lot 20 SP 30102 107/5-15 Orwell Street Potts Point NSW 2011 Parish of Alexandria in the County of Cumberland	\$4,956.14	\$10,534.32	\$15,480.46

[n2018-686]

Owner and person having an interest in the land	Description of Land	Amount of rates and charges overdue for five (5) years	Amount of other rates and charges due and payable	Total amount of rates and charges due and payable
Justyn Robert Conti Perpetual Trustees Victoria Limited (Mortgagee)	Lot 16 SP 7391, Lot 73 SP 7391 Unit 27/49-51 Cook Road Centennial Park NSW 2021 Parish of Alexandria in the County of Cumberland	\$4,629.64	\$6,787.82	\$11,417.46
Zaven Vahaken Margarian Westpac Banking Corporation (Mortgagee) Owners Corporation SP46528 (Caveator)	Lot 44 SP 46528 Suite 515/155-159 King Street Sydney NSW 2000 Parish of Alexandria in the County of Cumberland	\$2,884.05	\$5,429.11	\$8,313.16
James Jariv St George Bank Limited (Mortgagee) Biron Capital Limited (Caveator) Li Hua Ma (Caveator) Her Majesty Queen Elizabeth II (Caveator)	Lot 68 SP 57988 Car Space 68/74-80 Reservoir Street Surry Hills NSW 2010 Parish of Alexandria in the County of Cumberland	\$6,640.53	\$5,013.22	\$11,653.79
Peter Lynden McMullen Bendigo and Adelaide Bank Limited (Mortgagee)	Lot 94 SP 62976 1304/174-186 Goulburn St Surry Hills NSW 2010 Parish of Alexandria in the County of Cumberland	\$5,556.10	\$1,923.61	\$7,479.71
Retisso Pty Limited Roderick Sutherland & Jirsch Sutherland (Caveator)	Lot 31 SP 47116 Storage 31/27-29 King Street Sydney NSW 2000 Parish of Alexandria in the County of Cumberland	\$5,389.86	\$17,774.51	\$23,164.37
Romulus Holdings Pty Ltd Southern Finance & Investment Pty Ltd (Mortgagee)	Lot 42 SP 51778 Storage 42/368 Sussex Street, SYDNEY NSW 2000	\$3,789.68	\$12,025.96	\$15,815.64

If all rates and charges payable (including overdue rates and charges becoming payable after the date of this publication) are not paid to the Council, or an arrangement satisfactory to Council is not entered into by the rateable person before the date fixed for sale, the Council will proceed with the sale of the above land by public auction with the assistance of Knight Frank Australia Pty Ltd.

Auction Details

Auctioneer: Cooleys Auctions (Damien Cooley) Venue: Knight Frank Auction Room, Level 22/123 Pitt Street, Sydney (Enquiries: (02) 9036 6698) Date: Wednesday 23 May 2018 Time: 10.30 am.

Any person(s) with interest in any of the above land who wishes to make an enquiry or make payment of the outstanding rates and charges should contact Council on (02) 9246 7533 or email council@cityofsydney.nsw.gov.au

The Council of the City of Sydney gives express notice that subject to applicable legislation, it makes no warranty, representation or guarantee with respect to any of the land above including, but not limited to, their location, condition, accessibility to services and whether or not vacant possession will be obtained by the purchaser of same.

The Council of the City of Sydney 456 Kent Street SYDNEY NSW 2000

[n2018-687]

TENTERFIELD SHIRE COUNCIL

Local Government Act 1993, Section 553

Extension of Sewer mains

In accordance with Section 553 of the *Local Government Act 1993*, notice is hereby given by Tenterfield Shire Council that sewer mains have been extended as described below. Properties located within the prescribed distance of 75 metres and which are capable of being connected to the new sewer mains will be liable for the annual sewerage charge. Land which is not connected to these mains shall become liable for the sewerage rate sixty (60) days from the date of this notice. Land connected before the expiration of the sixty (60) days shall be liable for the sewerage rate from the date of connection. A separate notice will be issued to affected property owners within sixty (60) days of this notice.

TRAILL LANE AND DERBY STREET, TENTERFIELD

From the existing sewer manhole located to the east of Lot 15 Sec 77 DP 758959 for a distance of 117m in an easterly direction into the Traill Lane road reserve adjacent to Lot 4 Sec 76 DP 758959. At this point, the sewer main extends in a northerly direction to the northern corner of Lot 4 Sec 76 DP 758959.

Terry Dodds Chief Executive Tenterfield Shire Council PO Box 214 TENTERFIELD NSW 2372

[n2018-688]

TENTERFIELD SHIRE COUNCIL

Local Government Act 1993, Section 553

Extension of Sewer mains

In accordance with Section 553 of the *Local Government Act 1993*, notice is hereby given by Tenterfield Shire Council that sewer mains have been extended as described below. Properties located within the prescribed distance of 75 metres and which are capable of being connected to the new sewer mains will be liable for the annual sewerage charge. Land which is not connected to these mains shall become liable for the sewerage rate sixty (60) days from the date of this notice. Land connected before the expiration of the sixty (60) days shall be liable for the sewerage rate from the date of connection. A separate notice will be issued to affected property owners within sixty (60) days of this notice.

TRAILL LANE AND DERBY STREET, TENTERFIELD

From the existing sewer manhole located on Lot 532 DP 751540 for a distance of 180m in an easterly direction along Simpson Street, until the intersection of Simpson and Logan Streets. At this point, the sewer main extends 60m in a southerly direction along Logan Street, terminating at Lot 540 DP 751540.

Terry Dodds Chief Executive Tenterfield Shire Council PO Box 214 TENTERFIELD NSW 2372

[n2018-689]

PRIVATE NOTICES

Company Notices

H, J AND J ROBERTS- PARTNERSHIP ACT NSW.

Please note that on 30 November 2017 there was a change in the partnership H, J and J Roberts. Hugh Roberts and Jennifer Roberts ceased to be partners on that date and the business is now conducted by their son Justin Roberts and his wife Kylie Roberts under the name of J & K Roberts.

Please forward future correspondence to Justin Roberts and Kylie Roberts at PO BOX 721 Cootamundra.

[n2018-690]