

Government Gazette

of the State of

New South Wales

Number 54 Friday, 1 June 2018

The New South Wales Government Gazette is the permanent public record of official NSW Government notices. It also contains local council, private and other notices.

From 1 January 2018, each notice in the Government Gazette has a unique identifier that appears in square brackets at the end of the notice and that can be used as a reference for that notice (for example, [n2018-14]).

The Gazette is compiled by the Parliamentary Counsel's Office and published on the NSW legislation website (www.legislation.nsw.gov.au) under the authority of the NSW Government. The website contains a permanent archive of past Gazettes.

To submit a notice for gazettal – see Gazette Information.

By Authority Government Printer

PARLIAMENT

ACTS OF PARLIAMENT ASSENTED TO

Legislative Assembly Office, Sydney 23 May 2018

It is hereby notified, for general information, that His Excellency the Governor, has, in the name and on behalf of Her Majesty, this day assented to the under mentioned Acts passed by the Legislative Assembly and Legislative Council of New South Wales in Parliament assembled, viz.:

Act No. 17 — An Act to refer certain matters relating to the National Redress Scheme for Institutional Child Sexual Abuse to the Parliament of the Commonwealth for the purposes of section 51 (xxxvii) of the Constitution of the Commonwealth; and for other purposes. [National Redress Scheme for Institutional Child Sexual Abuse (Commonwealth Powers) Bill]

Act No. 18 — An Act to amend the Transport Administration Act 1988 and other legislation to establish Sydney Metro and to facilitate the development, implementation and operation of a metro in Sydney; and for related purposes. **[Transport Administration Amendment (Sydney Metro) Bill]**

Helen Minnican Clerk of the Legislative Assembly

[n2018-1823]

ACT OF PARLIAMENT ASSENTED TO

Legislative Council Office Sydney 23 May 2018

IT is hereby notified, for general information, that His Excellency the Governor has, in the name and on behalf of Her Majesty, this day assented to the undermentioned Act passed by the Legislative Council and Legislative Assembly of New South Wales in Parliament assembled, viz.:

Act No. 19, 2018 – An Act to amend the *Coal Industry Act 2001* to extend the application of the Act with respect to workers compensation to all workers employed in or about a coal mine; and to make consequential amendments to certain other legislation. **[Coal Industry Amendment Bill 2018]**

David Blunt Clerk of the Parliaments

[n2018-1824]

GOVERNMENT NOTICES Planning and Environment Notices

ENVIRONMENTAL PLANNING AND ASSESSMENT ACT 1979

Order under clause 6 of Schedule 2 to the Environmental Planning and Assessment (Savings, Transitional and Other Provisions) Regulation 2017

Under delegation from the Minister for Planning, I declare the development specified in column 1 of the table in Schedule 1 to this Order on the land specified in the corresponding row in column 2 of the table in Schedule 1 to this Order to be State significant development under clause 6 of Schedule 2 to the *Environmental Planning and Assessment (Savings, Transitional and Other Provisions) Regulation 2017*, for the purposes of the *Environmental Planning and Planning and Assessment Act 1979* (the Act).

This Order takes effect upon publication in the New South Wales Government Gazette.

Dated: 29.05.18

Howard Reed Director Resource Assessments

SCHEDULE 1

Column 1	Column 2
Development	Land (as modified)
Development known as the 'Russell Vale Colliery Preliminary Works Project (MP 10-0046), approved by the Planning and Assessment Commission as delegate of the Minister under section 75J of the Act on 13 October 2011 as subsequently modified under 75W of the Act.	All land identified in Appendix 1 of the approval to carry out the development known as the 'Russell Vale Colliery Preliminary Works Project' (MP 10-0046) as in force on the date of this Order.
Development known as the 'Blakebrook Quarry Project' (MP 07_0020), approved by the Director General as delegate of the Minister under section 75J of the Act on 24 November 2009 as subsequently modified under 75W of the Act.	All land identified in Appendix 1 of the approval to carry out the development known as the 'Blakebrook Quarry Project' (MP 07_0020) as in force on the date of this Order.

[n2018-1825]

ENVIRONMENTAL PLANNING AND ASSESSMENT ACT 1979

Order under clause 6 of Schedule 2 to the Environmental Planning and Assessment (Savings, Transitional and Other Provisions) Regulation 2017

Under delegation from the Minister for Planning, I declare the development specified in column 1 of the table in Schedule 1 to this Order on the land specified in the corresponding row in column 2 of the table in Schedule 1 to this Order to be State significant development under clause 6 of Schedule 2 to the *Environmental Planning and Assessment (Savings, Transitional and Other Provisions) Regulation 2017*, for the purposes of the *Environmental Planning and Planning and Assessment Act 1979* (the Act).

This Order takes effect upon publication in the New South Wales Government Gazette.

Dated: 29.5.18

Howard Reed Director Resource Assessments

SCHEDULE 1 Column 1 Column 2 Development Land (as modified) Development known as the 'Champions Quarry Project' All land identified in Schedule 1 of the approval to carry (MP 09 0080), approved by the Planning and out the development known as the 'Champions Quarry Assessment Commission as delegate of the Minister Project (MP 09-0080)' as in force on the date of this under section 75J of the Act on 30 August 2012 as Order. subsequently modified under 75W of the Act. Development known as the 'Rix's Creek North Open All land identified in Appendix 1 of the approval to Cut Project' (MP 08 0102), approved by the Minister carry out the development known as the 'Rix's Creek under section 75J of the Act on 26 November 2010 as North Open Cut Project' (MP 08 0102) as in force on subsequently modified under 75W of the Act. the date of this Order.

[n2018-1826]

NATIONAL PARKS AND WILDLIFE ACT 1974 LAND ACQUISITION (JUST TERMS COMPENSATION) ACT 1991

Notice of Compulsory Acquisition

The Minister for the Environment, with the approval of His Excellency the Governor, declares that the easements described in the Schedule below, are acquired by compulsory process under the provisions of the *Land Acquisition* (Just Terms Compensation) Act 1991 for services.

GABRIELLE UPTON Minister for the Environment

Schedule

Proposed easement for sewer services 2 wide & variable within Lot 7006 DP1117451 and road shown in R.1477-1603 as shown marked AA in DP1229774

Proposed easement for services 2 wide & variable within Lots 7005 & 7006 DP1117451, Lot 7003 DP1117444, road shown in R.1477-1603 and road identified as Lot 7008 DP1117440 as shown marked BB in DP1229774

Proposed easement for telecommunications services 2 wide & variable within Lots 7005 DP1117451 as shown marked CC in DP1229774

(OEH:EF14/10262)

[n2018-1827]

NATIONAL PARKS AND WILDLIFE ACT 1974

NOTICE TO ALTER THE NAME OF A NATIONAL PARK

I, General The Honourable David Hurley AC DSC (Ret'd), Governor of the State of New South Wales, with the advice of the Executive Council, hereby alter the name of a National Park, as set out in the Schedule below, under the provisions of section 30A(2) of the *National Parks and Wildlife Act 1974*.

SIGNED and SEALED at Sydney this 7th day of March , 2018.

DAVID HURLEY Governor, By His Excellency's Command,

GABRIELLE UPTON Minister for the Environment

GOD SAVE THE QUEEN

Schedule

Current Name	New Name
Botany Bay National Park	Kamay Botany Bay National Park

Papers OEH/EF14/7427

[n2018-1828]

Order conferring biodiversity certification – El Caballo Blanco, Gledswood and Camden Lakeside residential estate.

Under section 126H of the Threatened Species Conservation Act 1995

Under section 126H of the *Threatened Species Conservation Act 1995* (**the Act**), I Anthony Lean Chief Executive as delegate for Minister administering that Act, confer biodiversity certification on the specified land.

Under section 126P of the Act, I have determined on the basis of a biodiversity certification assessment that the overall effect of biodiversity certification is to improve or maintain biodiversity values.

Under section 126Y of the Act, I specify the measures listed in Schedule 3 as approved measures under this biodiversity certification.

Under section 126Z of the Act, I identify the parties to the biodiversity certification in Schedule 4.

Under section 126ZA of the Act, biodiversity certification of the specified land takes effect from the date of publication of this order in the NSW Government Gazette and remains in force indefinitely.

Note: This order is made in relation to an application for biodiversity certification made under Part 7AA of the Act (**Application**) which had not been determined on the repeal of the Act. For the purposes of clause 36(2) of the Biodiversity Conservation (Savings and Transitional) Regulation 2017, I am satisfied that the Application substantially complies with Part 7AA of the Act. In accordance with clause 36 of the Biodiversity Conservation (Savings and Transitional) Regulation 2017, the biodiversity certification is taken to be biodiversity certification conferred on the specified land under Part 8 of the Biodiversity Certification Act 2016 (NSW).

Definition

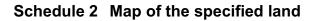
In this order "**specified land**" means the land described in Schedule 1 to this order that is also marked as "Land to be Certified" shown in pink on the map in Schedule 2.

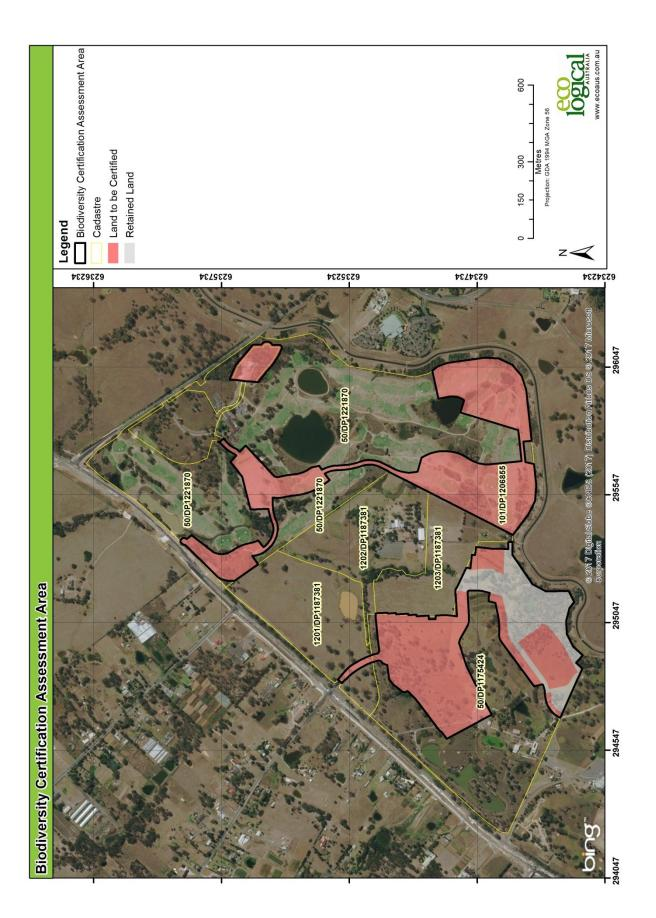
ANTHONY LEAN CHIEF EXECUTIVE OEH AS DELEGATE FOR: GABRIELLE UPTON MP Minister for the Environment

Signed at Sydney, this 28 day of May 2018

Schedule 1 Description of the specified land

Lots within deposited plans	
DP Number	Part of Lot
1187381	1201
1187381	1203
1175424	50
DP1221870	50
1206855	101





Schedule 3 Approved measures

The approved measures under this order are as follows:

Conservation measures

- 1. The entering into of a biodiversity certification agreement under Part 7AA of the Act between:
 - (a) the Minister administering the Threatened Species Conservation Act 1995 (NSW);
 - (b) SH Camden Valley Pty Ltd as trustee for the SH Camden Valley Unit Trust;
 - (c) SH Camden Lakeside Pty Ltd as trustee for the SH Camden Lakeside Unit Trust; and
 - (d) Sekisui House Australia Holdings Pty Ltd.

(the Biocertification Agreement).

2. The retirement of 296 HN528 (Grey Box - Forest Red Gum grassy woodland on flats of the Cumberland Plain, Sydney Basin Bioregion) biodiversity credits in accordance with the terms of the Biocertification Agreement.

Note: the retirement of 50 HN528 biodiversity credits in satisfaction of this order occurred on 30 June 2017

3. The retirement of 18 Cumberland Plain Land Snail (CPLS) biodiversity credits.

Note: the retirement of the 18 CPLS biodiversity credits in satisfaction of this order occurred on 6 November 2017

Timing of the implementation of conservation measures

- 4. The Biocertification Agreement must be entered into on the same day that this order takes effect.
- 5. All parties to the Biocertification Agreement must comply with their obligations under that agreement by the times required by the agreement.

Schedule 4 Parties to the biodiversity certification

SH Camden Valley Pty Ltd ACN 137 331 376 SH Camden Lakeside Pty Ltd ACN 137 331 394 Sekisui House Australia Holdings Pty Ltd ACN 134 688 510

[n2018-1829]

Environment Protection Authority

Declaration of significantly contaminated land

(Section 11 of the Contaminated Land Management Act 1997)

Declaration Number 20181105; Area Number 3417

The Environment Protection Authority (EPA) declares the following land to be significantly contaminated land under the *Contaminated Land Management Act* 1997 ("the Act"):

1. Land to which this declaration applies ("the site")

This declaration applies to 321 Gardeners Road, Rosebery (described as Lot 100 in DP1088772) in the local government area of Bayside Council. A map of the site is attached.

2. Nature of contamination affecting the site:

The EPA has found that the site is contaminated with the following substances ("the contaminants"):

• Petroleum hydrocarbons including total recoverable hydrocarbons (TRH) and benzene, toluene, ethylbenzene and xylenes (BTEX).

3. Nature of harm that the contaminants have caused:

The EPA has considered the matters in section 12 of the Act and for the following reasons has determined that the land is contaminated and that the contamination is significant enough to warrant regulation under the Act:

- Groundwater was found to be impacted with petroleum hydrocarbons (benzene, toluene, ethylbenzene and xylenes) at concentrations exceeding the groundwater investigation levels for protection of drinking water;
- Groundwater impact has not been delineated off-site to the south or south-west of the site. Migration of the contamination is likely to have occurred given the site overlies the Botany Sand Beds Aquifer which has a high hydraulic conductivity; and
- Potentially complete exposure pathways have been identified for off-site receptors, including users of groundwater for domestic purposes.

4. Further action under the Act

The making of this declaration does not prevent the carrying out of voluntary management of the site and any person may submit a voluntary management proposal for the site to the EPA.

5. Submissions invited

The public may make written submissions to the EPA on:

- Whether the EPA should issue a management order in relation to the site; or
- Any other matter concerning the site.

Submissions should be made in writing to:

Director Contaminated Land Management Environment Protection Authority PO Box A290 SYDNEY SOUTH NSW 1232

or faxed to 02 9995 6603

or emailed to contaminated.sites@epa.nsw.gov.au

by not later than 21 June 2018.

24 May 2018

ARMINDA RYAN Director Contaminated Land Management Environment Protection Authority

NOTE:

Management order may follow

If management of the site or part of the site is required, the EPA may issue a management order under s.14 of the Act.

Amendment/Repeal

This declaration may be amended or repealed. It remains in force until it is otherwise amended or repealed. The subsequent declaration must state the reasons for the amendment or repeal (s.44 of the Act).

Information recorded by the EPA

Section 58 of the Act requires the EPA to maintain a public record. A copy of this significantly contaminated land declaration will be included in the public record.

Information recorded by councils

Section 59 of the Act requires the EPA to give a copy of this declaration to the relevant local council. The council is then required to note on its planning certificate issued pursuant to s10.7 of the *Environmental Planning and Assessment Act 1979* that the land is declared significantly contaminated land. The EPA is required to notify council as soon as practicable when the declaration is no longer in force and the notation on the s10.7 certificate is no longer required.

Relationship to other regulatory instrument

This declaration does not affect the provisions of any relevant environmental planning instruments which apply to the land or provisions of any other environmental protection legislation administered by the EPA.



Roads and Maritime Notices

MARINE SAFETY ACT 1998

MARINE NOTICE

Section 12(2)

REGULATION OF VESSELS – EXCLUSION ZONE

Location

The waters of north east Pittwater - adjacent 'The Boathouse', Governor Phillip Park, Palm Beach

Duration

7:30pm to 8:30pm - Friday 8 June 2018

Detail

A fireworks display will be conducted at the specified time over navigable waters, from a barge anchored in a position 200 metres off the jetty of 'The Boathouse', Governor Phillip Park, Palm Beach. The areas directly surrounding this firing position may be dangerous and hazardous while fireworks are being launched.

An **EXCLUSION ZONE** is specified during the event, and will be created within a radius of 200 metres around the firing barge. This area will be indicated by the presence of control vessels patrolling the boundary.

Vessel operators and persons in the vicinity must keep a proper lookout, exercise caution and keep well clear of the barge and support vessels.

Unauthorised vessels and persons are strictly prohibited from entering the Exclusion Zone.

Penalties may apply (section 12(5) – Marine Safety Act 1998)

For full details visit the Roads and Maritime Services website - www.rms.nsw.gov.au/maritime

Marine Notice: SY1818

Date: 24th May 2018

Andy Robertson A/Manager Operations Delegate

[n2018-1831]

MARINE SAFETY ACT 1998

MARINE NOTICE

Section 12(2)

REGULATION OF VESSELS - EXCLUSION ZONE

Location

Lake Macquarie – Warners Bay, in an area marked by buoys extending from Rocky Point (Eleebana) to Speers Point.

Duration

8.00am to 6.00pm – Friday 8 June 2018

8.00am to 6.00pm - Saturday 9 June 2018

8.00am to 6.00pm – Sunday 10 June 2018

Detail

A number of competitive personal water craft races will be conducted on Lake Macquarie as specified above.

An **EXCLUSION ZONE** is specified during the events between the specified times, which will be patrolled by control vessels. Unauthorised vessels and persons are strictly prohibited from entering the Exclusion Zone at the specified times.

All vessel operators and persons in the vicinity of the Exclusion Zone should keep a proper lookout, keep well clear of competing personal water craft and support vessels, and exercise extreme caution.

Penalties may apply (Section 12(5) – Marine Safety Act 1998)

For full details visit the Roads and Maritime Services website - www.rms.nsw.gov.au/maritime

Marine Notice NH1841 Date: 29 May 2018

Paul Hearfield A/Manager Operations Hunter (Operations and Compliance) Delegate

[n2018-1832]

ROADS ACT 1993

Order

Section 31

Fixing or Varying of Levels of part of Bungonia Road and Forbes Street, Goulburn in the Local Government Area of Goulburn Mulwaree Council

Roads and Maritime Services by this Order under Section 31 of the *Roads Act 1993*, fixes or varies the levels of Bungonia Road and Forbes Street, Goulburn, as shown on Roads and Maritime Services Plan No DS2016/002021.

MATTHEW BURNS Project/Contract Manager Roads and Maritime Services Level 4/90 Crown Street Wollongong NSW 2500

(RMS Papers SF2013/144815)

[n2018-1833]

ROADS ACT 1993

Order

Section 31

Fixing or Varying of Levels of Part of Nerriga Road, Marlowe/Tomboye in the Local Government Area of Queanbeyan Palerang Regional Council

Roads and Maritime Services by this Order under Section 31 of the *Roads Act 1993*, fixes or varies the levels of Nerriga Road, as shown on Roads and Maritime Services Plan No DS2017/002146.

CRAIG BEAR Project Manager/Engineer Roads and Maritime Services Level 4/90 Crown Street Wollongong NSW 2500

(RMS Papers SF2015/008713)

[n2018-1834]

Mining and Petroleum Notices

Pursuant to section 136 of the Mining Act 1992 and section 16 of the Petroleum (Onshore) Act 1991

NOTICE is given that the following applications have been received:

EXPLORATION LICENCE APPLICATION (ELA)

ELA5684, ALKANE RESOURCES LTD, area of 17 units, for Group 1, dated 22 May 2018

MINING LEASE APPLICATION (MLA)

MLA557, WAMBO COAL PTY LIMITED, area of about 130.1 hectares, for Group 9, dated 14 May 2018

[n2018-1835]

NOTICE is given that the following applications have been granted:

EXPLORATION LICENCE APPLICATIONS (ELA)

ELA5537, now Exploration Licence 8744, AUSTRALIAN CONSOLIDATED GOLD HOLDINGS PTY LTD, area of 104 units, for Group 1 and Group 2, dated 15 May 2018

ELA5637, now Exploration Licence 8745, NEW BASE METALS PTY LTD, area of 45 units, for Group 1, dated 15 May 2018

ELA5638, now Exploration Licence 8746, NEW BASE METALS PTY LTD, area of 6 units, for Group 1, dated 15 May 2018

[n2018-1836]

NOTICE is given that the following application for renewal has been received:

EXPLORATION LICENCE (EL) RENEWAL

EL5574, ANGLO AMERICAN EXPLORATION (AUSTRALIA) PTY LTD, area of 23 units. Application for renewal received 22 May 2018.

[n2018-1837]

Notice is given that the following requests for cancellation have been received+:

EXPLORATION LICENCE (EL) REQUEST FOR CANCELLATION

EL8439, SECRETARY OF THE DEPARTMENT OF PLANNING AND ENVIRONMENT, area of 500 units. Cancellation request received 24 May 2018.

EL8441, SECRETARY OF THE DEPARTMENT OF PLANNING AND ENVIRONMENT, area of 960 units. Cancellation request received 24 May 2018.

EL8443, SECRETARY OF THE DEPARTMENT OF PLANNING AND ENVIRONMENT, area of 750 units. Cancellation request received 24 May 2018.

EL8444, SECRETARY OF THE DEPARTMENT OF PLANNING AND ENVIRONMENT, area of 153 units. Cancellation request received 24 May 2018.

[n2018-1838]

Primary Industries Notices

FISHERIES MANAGEMENT ACT 1994

Section 8 Notification - Fishing Closure

Murray crayfish (Euastacus armatus)

I, GEOFF ALLAN, Deputy Director General DPI Fisheries, with the delegated authority of the Minister for Primary Industries and the Director General, NSW Department of Primary Industries pursuant to sections 227 and 228 of the *Fisheries Management Act 1994* ("the Act") and pursuant to section 8 of the Act, do by this notification prohibit the taking of Murray crayfish (*Euastacus armatus*) from all waters except the waters described in Column 1 of the Schedule to this notification and when taken in accordance with the conditions specified in Column 2 of the Schedule.

SCHEDULE

Column 1	Column 2
Waters	Conditions
 The waters of the Murrumbidgee River between the Hume Highway road bridge at Gundagai downstream to a line 100m upstream of the weir face at Berembed Weir near Ganmain; and The waters of the Murray River between a line 130m below the weir face at Hume Weir near Albury downstream to the Newell Highway road bridge at Tocumwal. In this Schedule: <i>waters</i> includes all tributaries, lakes, lagoons, dams, reservoirs, ponds, canals, channels or waterways of the main channel of the rivers, except Old Man Creek which is a tributary of the Murrumbidgee River. 	 Murray crayfish may only be taken between 1 June and 31 August (inclusive) in each year; Any Murray crayfish taken must have a minimum occipital carapace length measurement (OCL) of 100mm and a maximum OCL of 120mm; and In any one day, a person must not: (a) take more than 2 Murray crayfish; and (b) be in possession of more than 4 Murray crayfish.

This fishing closure is effective for a period of three (3) years commencing on publication of this notification, unless sooner amended or revoked.

Dated this 9th day of May 2018.

DR GEOFF ALLAN Deputy Director General, DPI Fisheries Department of Primary Industries (an office within the Department of Industry)

[n2018-1839]

Crown Land Notices

1300 886 235 www.crownland.nsw.gov.au

NOTIFICATION OF CLOSING OF A ROAD

In pursuance of the provisions of the *Roads Act 1993*, the road hereunder described is closed and the lands comprised therein cease to be public road and the rights of passage and access that previously existed in relation to the road is extinguished. Upon closing, title to the land, comprising the former public road, vests in the body specified in the Schedule hereunder.

The Hon Paul Toole, MP Minister for Lands and Forestry

DESCRIPTION

Parishes – Newstead, Anderson; County – Gough Land District – Inverell; LGA – Inverell

Road Closed: Lots 31-32 DP 1225857

File No: 14/11244

SCHEDULE

On closing, the land within Lots 31-32 DP 1225857 remains vested in the State of New South Wales as Crown land.

[n2018-1840]

NOTIFICATION OF CLOSING OF A ROAD

In pursuance of the provisions of the *Roads Act 1993*, the road hereunder described is closed and the lands comprised therein cease to be public road and the rights of passage and access that previously existed in relation to the road is extinguished. Upon closing, title to the land, comprising the former public road, vests in the body specified in the Schedule hereunder.

The Hon Paul Toole, MP Minister for Lands and Forestry

DESCRIPTION

Parish – Newstead; County – Gough

Land District – Inverell; LGA – Inverell

Road Closed: Lot 33 DP 1225856

File No: 15/06563

SCHEDULE

On closing, the land within Lot 33 DP 1225856 remains vested in the State of New South Wales as Crown land.

[n2018-1841]

NOTIFICATION OF CLOSING OF A ROAD

In pursuance of the provisions of the *Roads Act 1993*, the road hereunder described is closed and the lands comprised therein cease to be public road and the rights of passage and access that previously existed in relation to the road is extinguished. Upon closing, title to the land, comprising the former public road, vests in the body specified in the Schedule hereunder.

The Hon Paul Toole, MP Minister for Lands and Forestry

DESCRIPTION

Parish - Brogo & Mumbulla; County - Auckland Land District - Bega; LGA - Bega Valley

Road Closed: Lot 1, 3, 6, 8, 11, 13, 14 & 16 DP 1211012 File No: 17/02069

On closing, the land within Lot 1, 3, 6, 8, 11, 13, 14 & 16 DP 1211012 remains vested in Bega Valley Shire Council as operational land for the purposes of the Local Government Act 1993.

In accordance with Section 44 of the *Roads Act 1993*, the Crown consents to the land in Lot 1, 3, 6, 8, 11, 13, 14 & 16 DP 1211012 being vested in Bega Valley Shire Council as operational land, to be given by the Council as compensation for other land acquired by the Council for the purpose of the Roads Act.

Council Reference: Double Creek

[n2018-1842]

NOTIFICATION OF CLOSING OF A ROAD

In pursuance of the provisions of the *Roads Act 1993*, the road hereunder described is closed and the lands comprised therein cease to be public road and the rights of passage and access that previously existed in relation to the road is extinguished. Upon closing, title to the land, comprising the former public road, vests in the body specified in the Schedule hereunder.

The Hon Paul Toole, MP Minister for Lands and Forestry

DESCRIPTION

Parish - Coonhoonbula; County - Wallace

Land District - Cooma; LGA - Snowy Monaro Regional

Road Closed: Lot 2 DP 1222406

File No: 16/02769

SCHEDULE

On closing, the land within Lot 2 DP 1222406 remains vested in the State of New South Wales as Crown land.

[n2018-1843]

NOTIFICATION OF CLOSING OF A ROAD

In pursuance of the provisions of the *Roads Act 1993*, the road hereunder described is closed and the lands comprised therein cease to be public road and the rights of passage and access that previously existed in relation to the road is extinguished. Upon closing, title to the land, comprising the former public road, vests in the body specified in the Schedule hereunder.

The Hon Paul Toole, MP Minister for Lands and Forestry

DESCRIPTION

Parishes - Jimenbuen, Coonhoonbula; County - Wallace Land District - Cooma; LGA - Snowy Monaro Regional

Road Closed: Lot 1 DP 1224790

File No: 16/04890

SCHEDULE

On closing, the land within Lot 1 DP 1224790 remains vested in the State of New South Wales as Crown land.

[n2018-1844]

NOTIFICATION OF CLOSING OF A ROAD

In pursuance of the provisions of the *Roads Act 1993*, the road hereunder described is closed and the lands comprised therein cease to be public road and the rights of passage and access that previously existed in relation to the road is extinguished. Upon closing, title to the land, comprising the former public road, vests in the body specified in the Schedule hereunder.

Parish - Dickson; County - Clive Land District - Tenterfield; LGA - Tenterfield

Road Closed: Lot 1 DP 1240731

File No: 17/10820

SCHEDULE

On closing, the land within Lot 1 DP 1240731 remains vested in the State of New South Wales as Crown land.

[n2018-1845]

NOTIFICATION OF CLOSING OF A ROAD

In pursuance of the provisions of the *Roads Act 1993*, the road hereunder described is closed and the lands comprised therein cease to be public road and the rights of passage and access that previously existed in relation to the road is extinguished. Upon closing, title to the land, comprising the former public road, vests in the body specified in the Schedule hereunder.

The Hon Paul Toole, MP Minister for Lands and Forestry

DESCRIPTION

Parishes - Ross, Newstead; County - Gough Land District - Inverell; LGA - Inverell

Road Closed: Lot 34 DP 1231681

File No: 14/08916

SCHEDULE

On closing, the land within Lot 34 DP 1231681 remains vested in the State of New South Wales as Crown land.

[n2018-1846]

NOTIFICATION OF CLOSING OF A ROAD

In pursuance of the provisions of the *Roads Act 1993*, the road hereunder described is closed and the lands comprised therein cease to be public road and the rights of passage and access that previously existed in relation to the road is extinguished. Upon closing, title to the land, comprising the former public road, vests in the body specified in the Schedule hereunder.

The Hon Paul Toole, MP Minister for Lands and Forestry

DESCRIPTION

Parish - Citgathen; County - Townsend

Land District - Deniliquin; LGA - Murray River

Road Closed: Lots 1-10 DP 1236000

File No: 08/0551

SCHEDULE

On closing, the land within Lots 5-10 DP 1236000 remains vested in the State of New South Wales as Crown land. On closing, the land within Lots 1-4 DP1236000 becomes vested in the State of New South Wales as Crown Land. Council's reference: 08/0551

[n2018-1847]

NOTIFICATION OF CLOSING OF A ROAD

In pursuance of the provisions of the *Roads Act 1993*, the road hereunder described is closed and the lands comprised therein cease to be public road and the rights of passage and access that previously existed in relation to

the road is extinguished. Upon closing, title to the land, comprising the former public road, vests in the body specified in the Schedule hereunder.

The Hon Paul Toole, MP Minister for Lands and Forestry

DESCRIPTION

Parish – Jeir; County – Murray Land District – Yass; LGA – Yass Valley

Road Closed: Lot 2 DP 1241957 File No: 17/08824

SCHEDULE

On closing, the land within Lot 2 DP 1241957 remains vested in the State of New South Wales as Crown land.

[n2018-1848]

NOTIFICATION OF CLOSING OF A ROAD

In pursuance of the provisions of the *Roads Act 1993*, the road hereunder described is closed and the lands comprised therein cease to be public road and the rights of passage and access that previously existed in relation to the road is extinguished. Upon closing, title to the land, comprising the former public road, vests in the body specified in the Schedule hereunder.

The Hon Paul Toole, MP Minister for Lands and Forestry

DESCRIPTION

Parish – Brogo & Mumbulla; County – Auckland

Land District – Bega; LGA – Bega Valley

Road Closed: Lot 1, 3, 6, 8, 11, 13, 14 & 16 DP 1211012

File No: 17/02069

SCHEDULE

On closing, the land within Lot 1, 3, 6, 8, 11, 13, 14 & 16 DP 1211012 remains vested in Bega Valley Shire Council as operational land for the purposes of the *Local Government Act 1993*.

In accordance with Section 44 of the *Roads Act 1993*, the Crown consents to the land in Lot 1, 3, 6, 8, 11, 13, 14 & 16 DP 1211012 being vested in Bega Valley Shire Council as operational land, to be given by the Council as compensation for other land acquired by the Council for the purpose of the Roads Act.

Council Reference: Double Creek

[n2018-1849]

NOTIFICATION OF CLOSING OF A ROAD

In pursuance of the provisions of the *Roads Act 1993*, the road hereunder described is closed and the lands comprised therein cease to be public road and the rights of passage and access that previously existed in relation to the road is extinguished. Upon closing, title to the land, comprising the former public road, vests in the body specified in the Schedule hereunder.

The Hon Paul Toole, MP Minister for Lands and Forestry

DESCRIPTION

Parish – Moorwatha; County – Hume Land District – Albury; LGA – Greater Hume

Road Closed: Lots 1-2 DP 1241442 File No: 17/11635

On closing, the land within Lots 1-2 DP 1241442 remains vested in the State of New South Wales as Crown land. [n2018-1850]

NOTIFICATION OF CLOSING OF A ROAD

In pursuance of the provisions of the *Roads Act 1993*, the road hereunder described is closed and the lands comprised therein cease to be public road and the rights of passage and access that previously existed in relation to the road is extinguished. Upon closing, title to the land, comprising the former public road, vests in the body specified in the Schedule hereunder.

The Hon Paul Toole, MP Minister for Lands and Forestry

DESCRIPTION

Parish – Gowang; County – Gowen

Land District – Coonabarabran; LGA – Warrumbungle

Road Closed: Lots 1-3 DP 1240118

File No: 10/13482

SCHEDULE

On closing, the land within Lots 1-3 DP 1240118 remains vested in the State of New South Wales as Crown land.

[n2018-1851]

NOTIFICATION OF CLOSING OF A ROAD

In pursuance of the provisions of the *Roads Act 1993*, the road hereunder described is closed and the lands comprised therein cease to be public road and the rights of passage and access that previously existed in relation to the road is extinguished. Upon closing, title to the land, comprising the former public road, vests in the body specified in the Schedule hereunder.

The Hon Paul Toole, MP Minister for Lands and Forestry

DESCRIPTION

Parish – Westby; County – Mitchell

Land District – Wagga Wagga; LGA – Wagga Wagga

Road Closed: Lot 1 DP 1241726

File No: 17/02905

SCHEDULE

On closing, the land within Lot 1 DP 1241726 remains vested in the State of New South Wales as Crown land.

[n2018-1852]

NOTIFICATION OF CLOSING OF A ROAD

In pursuance of the provisions of the *Roads Act 1993*, the road hereunder described is closed and the lands comprised therein cease to be public road and the rights of passage and access that previously existed in relation to the road is extinguished. Upon closing, title to the land, comprising the former public road, vests in the body specified in the Schedule hereunder.

The Hon Paul Toole, MP Minister for Lands and Forestry

DESCRIPTION

Parish – Mead; County – Roxburgh

Land District – Rylstone; LGA – Mid-Western Regional

Road Closed: Lot 3 DP 1241828

File No: 17/00379

On closing, the land within Lot 3 DP 1241828 remains vested in the State of New South Wales as Crown land.

[n2018-1853]

NOTIFICATION OF CLOSING OF A ROAD

In pursuance of the provisions of the *Roads Act 1993*, the road hereunder described is closed and the lands comprised therein cease to be public road and the rights of passage and access that previously existed in relation to the road is extinguished. Upon closing, title to the land, comprising the former public road, vests in the body specified in the Schedule hereunder.

The Hon Paul Toole, MP Minister for Lands and Forestry

DESCRIPTION

Parish – Ukerbarley; County – Baradine

Land District – Coonabarabran; LGA – Warrumbungle

Road Closed: Lot 2 DP 1241056

File No: 10/04499

SCHEDULE

On closing, the land within Lot 2 DP 1241056 remains vested in the State of New South Wales as Crown land.

[n2018-1854]

DISSOLUTION OF RESERVE TRUST

Pursuant to section 92(3) of the *Crown Lands Act 1989*, the reserve trust specified in Column 1 of the Schedule hereunder, which was established in respect of the reserve specified opposite thereto in Column 2 of the Schedule, is dissolved.

The Hon Paul Toole, MP Minister for Lands and Forestry

Schedule

Column 1	Column 2
Gunnedah Public School Site Reserve Trust	Dedication No. 1001282 Public Purpose: public school site Notified: 12 April 1893
	File Reference: TH82R5

[n2018-1855]

NOTIFICATION OF CLOSING OF A ROAD

In pursuance of the provisions of the *Roads Act 1993*, the road hereunder described is closed and the lands comprised therein cease to be public road and the rights of passage and access that previously existed in relation to the road is extinguished. Upon closing, title to the land, comprising the former public road, vests in the body specified in the Schedule hereunder.

The Hon Paul Toole, MP Minister for Lands and Forestry

DESCRIPTION

Parish – Wamboin; County – Murray

Land District – Queanbeyan; LGA – Queanbeyan-Palerang Regional

Road Closed: Lot 3 DP 1240962

File No: 17/10880

On closing, the land within Lot 3 DP 1240962 remains vested in the State of New South Wales as Crown land.

[n2018-1856]

NOTIFICATION OF CLOSING OF A ROAD

In pursuance of the provisions of the *Roads Act 1993*, the road hereunder described is closed and the lands comprised therein cease to be public road and the rights of passage and access that previously existed in relation to the road is extinguished. Upon closing, title to the land, comprising the former public road, vests in the body specified in the Schedule hereunder.

The Hon Paul Toole, MP Minister for Lands and Forestry

DESCRIPTION

Parishes – Quonmoona, Budgeon, Worinjerong; County – Leichhardt Land District – Coonamble; LGA – Coonamble

Road Closed: Lot 2 DP 1237509, Lot 4 DP 1237512

File No: 16/06702

SCHEDULE

On closing, the land within Lot 2 DP 1237509, Lot 4 DP 1237512 remains vested in the State of New South Wales as Crown land.

[n2018-1857]

NOTIFICATION OF CLOSING OF A ROAD

In pursuance of the provisions of the *Roads Act 1993*, the road hereunder described is closed and the lands comprised therein cease to be public road and the rights of passage and access that previously existed in relation to the road is extinguished. Upon closing, title to the land, comprising the former public road, vests in the body specified in the Schedule hereunder.

The Hon Paul Toole, MP Minister for Lands and Forestry

DESCRIPTION

Parish – Eumungerie; County – Ewenmar Land District – Dubbo; LGA – Gilgandra

Road Closed: Lot 1 DP 1240333

File No: 15/07344

SCHEDULE

On closing, the land within Lot 1 DP 1240333 remains vested in the State of New South Wales as Crown land.

[n2018-1858]

NOTIFICATION OF CLOSING OF A ROAD

In pursuance of the provisions of the *Roads Act 1993*, the road hereunder described is closed and the lands comprised therein cease to be public road and the rights of passage and access that previously existed in relation to the road is extinguished. Upon closing, title to the land, comprising the former public road, vests in the body specified in the Schedule hereunder.

Parish – Seaham; County – Durham Land District – Maitland; LGA – Port Stephens

Road Closed: Lot 1 DP 1242033

File No: 12/03581

SCHEDULE

On closing, the land within Lot 1 DP 1242033 remains vested in the State of New South Wales as Crown land.

[n2018-1859]

NOTIFICATION OF CLOSING OF A ROAD

In pursuance of the provisions of the *Roads Act 1993*, the road hereunder described is closed and the lands comprised therein cease to be public road and the rights of passage and access that previously existed in relation to the road is extinguished. Upon closing, title to the land, comprising the former public road, vests in the body specified in the Schedule hereunder.

The Hon Paul Toole, MP Minister for Lands and Forestry

DESCRIPTION

Parish – Nullum; County – Rous

Land District – Murwillumbah; LGA – Byron

Road Closed: Lot 1 DP 1241381

File No: 12/03457

SCHEDULE

On closing, the land within Lot 1 DP 1241381 remains vested in the State of New South Wales as Crown land.

[n2018-1860]

NOTIFICATION OF CLOSING OF A ROAD

In pursuance of the provisions of the *Roads Act 1993*, the road hereunder described is closed and the lands comprised therein cease to be public road and the rights of passage and access that previously existed in relation to the road is extinguished. Upon closing, title to the land, comprising the former public road, vests in the body specified in the Schedule hereunder.

The Hon Paul Toole, MP Minister for Lands and Forestry

DESCRIPTION

Parish – Lismore; County – Rous

Land District – Lismore; LGA – Lismore

Road Closed: Lot 1 DP 1241383

File No: 17/06702

SCHEDULE

On closing, the land within Lot 1 DP 1241383 remains vested in the State of New South Wales as Crown land.

[n2018-1861]

NOTIFICATION OF CLOSING OF A ROAD

In pursuance of the provisions of the *Roads Act 1993*, the road hereunder described is closed and the lands comprised therein cease to be public road and the rights of passage and access that previously existed in relation to the road is extinguished. Upon closing, title to the land, comprising the former public road, vests in the body specified in the Schedule hereunder.

Parish – Bungey; County – Ewenmar Land District – Dubbo; LGA – Gilgandra

Road Closed: Lot 1 DP 1236899 File No: 09/11879

SCHEDULE

On closing, the land within Lot 1 DP 1236899 remains vested in the State of New South Wales as Crown land.

[n2018-1862]

NOTIFICATION OF CLOSING OF A ROAD

In pursuance of the provisions of the *Roads Act 1993*, the road hereunder described is closed and the lands comprised therein cease to be public road and the rights of passage and access that previously existed in relation to the road is extinguished. Upon closing, title to the land, comprising the former public road, vests in the body specified in the Schedule hereunder.

The Hon Paul Toole, MP Minister for Lands and Forestry

DESCRIPTION

Parish – Condong; County – Rous

Land District – Murwillumbah; LGA – Tweed

Road Closed: Lots 1, 3 DP 1235647

File No: 17/00591

SCHEDULE

On closing, the land within Lots 1, 3 DP 1235647 remains vested in the State of New South Wales as Crown land.

[n2018-1863]

NOTIFICATION OF CLOSING OF A ROAD

In pursuance of the provisions of the *Roads Act 1993*, the road hereunder described is closed and the lands comprised therein cease to be public road and the rights of passage and access that previously existed in relation to the road is extinguished. Upon closing, title to the land, comprising the former public road, vests in the body specified in the Schedule hereunder.

The Hon Paul Toole, MP Minister for Lands and Forestry

DESCRIPTION

Parishes – Talpee, Wilpee; County – Caira

Land District – Balranald South; LGA – Murray River

Road Closed: Lot 2 DP 1168201

File No: 08/6314

SCHEDULE

On closing, the land within Lot 2 DP 1168201 remains vested in the State of New South Wales as Crown land.

[n2018-1864]

NOTIFICATION OF CLOSING OF A ROAD

In pursuance of the provisions of the *Roads Act 1993*, the road hereunder described is closed and the lands comprised therein cease to be public road and the rights of passage and access that previously existed in relation to the road is extinguished. Upon closing, title to the land, comprising the former public road, vests in the body specified in the Schedule hereunder.

Parishes – Wombah; County – Caira Land District – Balranald South; LGA – Murray River

Road Closed: Lots 1-2 DP 1168239

File No: 08/6314

SCHEDULE

On closing, the land within Lots 1-2 DP 1168239 remains vested in the State of New South Wales as Crown land.

[n2018-1865]

NOTIFICATION OF CLOSING OF A ROAD

In pursuance of the provisions of the *Roads Act 1993*, the road hereunder described is closed and the lands comprised therein cease to be public road and the rights of passage and access that previously existed in relation to the road is extinguished. Upon closing, title to the land, comprising the former public road, vests in the body specified in the Schedule hereunder.

The Hon Paul Toole, MP Minister for Lands and Forestry

DESCRIPTION

Parish – Byron; County – Rous

Land District – Lismore; LGA – Byron

Road Closed: Lot 1 DP 1241871

File No: 17/04633

SCHEDULE

On closing, the land within Lot 1 DP 1241871 remains vested in the State of New South Wales as Crown land.

[n2018-1866]

NOTIFICATION OF CLOSING OF A ROAD

In pursuance of the provisions of the *Roads Act 1993*, the road hereunder described is closed and the lands comprised therein cease to be public road and the rights of passage and access that previously existed in relation to the road is extinguished. Upon closing, title to the land, comprising the former public road, vests in the body specified in the Schedule hereunder.

The Hon Paul Toole, MP Minister for Lands and Forestry

DESCRIPTION

Parish – Thugga; County – Hume

Land District – Albury; LGA – Greater Hume

Road Closed: Lot 2 DP 1211609

File No: 15/01440

SCHEDULE

On closing, the land within Lot 2 DP 1211609 remains vested in the State of New South Wales as Crown land.

[n2018-1867]

NOTIFICATION OF CLOSING OF A ROAD

In pursuance of the provisions of the *Roads Act 1993*, the road hereunder described is closed and the lands comprised therein cease to be public road and the rights of passage and access that previously existed in relation to the road is extinguished. Upon closing, title to the land, comprising the former public road, vests in the body specified in the Schedule hereunder.

Parish – Taloumbi; County – Clarence Land District – Grafton; LGA – Clarence Valley

Road Closed: Lot 3 DP 1239305

File No: 17/09926

SCHEDULE

On closing, the land within Lot 3 DP 1239305 remains vested in the State of New South Wales as Crown land.

[n2018-1868]

NOTIFICATION OF CLOSING OF A ROAD

In pursuance of the provisions of the *Roads Act 1993*, the road hereunder described is closed and the lands comprised therein cease to be public road and the rights of passage and access that previously existed in relation to the road is extinguished. Upon closing, title to the land, comprising the former public road, vests in the body specified in the Schedule hereunder.

The Hon Paul Toole, MP Minister for Lands and Forestry

DESCRIPTION

Parish – Wantabadgery; County – Clarendon Land District – Wagga Wagga; LGA – Junee

Road Closed: Lot 1 DP 1242182

File No: 14/05429

SCHEDULE

On closing, the land within Lot 1 DP 1242182 remains vested in the State of New South Wales as Crown land.

[n2018-1869]

NOTIFICATION OF CLOSING OF A ROAD

In pursuance of the provisions of the *Roads Act 1993*, the road hereunder described is closed and the lands comprised therein cease to be public road and the rights of passage and access that previously existed in relation to the road is extinguished. Upon closing, title to the land, comprising the former public road, vests in the body specified in the Schedule hereunder.

The Hon Paul Toole, MP Minister for Lands and Forestry

DESCRIPTION

Parish – Taloumbi; County – Clarence

Land District – Grafton; LGA – Clarence Valley

Road Closed: Lot 1 DP 1239307

File No: 17/09925

SCHEDULE

On closing, the land within Lot 1 DP 1239307 remains vested in the State of New South Wales as Crown land.

[n2018-1870]

NOTIFICATION OF CLOSING OF A ROAD

In pursuance of the provisions of the *Roads Act 1993*, the road hereunder described is closed and the lands comprised therein cease to be public road and the rights of passage and access that previously existed in relation to the road is extinguished. Upon closing, title to the land, comprising the former public road, vests in the body specified in the Schedule hereunder.

Parish – Inverary; County – Argyle Land District – Goulburn; LGA – Goulburn Mulwaree

Road Closed: Lot 1 DP 1238221

File No: 17/08982

SCHEDULE

On closing, the land within Lot 1 DP 1238221 remains vested in the State of New South Wales as Crown land.

[n2018-1871]

NOTIFICATION OF CLOSING OF A ROAD

In pursuance of the provisions of the *Roads Act 1993*, the road hereunder described is closed and the lands comprised therein cease to be public road and the rights of passage and access that previously existed in relation to the road is extinguished. Upon closing, title to the land, comprising the former public road, vests in the body specified in the Schedule hereunder.

The Hon Paul Toole, MP Minister for Lands and Forestry

DESCRIPTION

Parish – Buckenbowra; County – St Vincent Land District – Moruya; LGA – Eurobodalla

Road Closed: Lots 1-2 DP 1241958

File No: 17/11433

SCHEDULE

On closing, the land within Lots 1-2 DP 1241958 remains vested in the State of New South Wales as Crown land.

[n2018-1872]

ROADS ACT 1993

ORDER

Transfer of a Crown Road to a Council

In pursuance of the provisions of Section 151, *Roads Act 1993*, the Crown road specified in Schedule 1 is transferred to the Roads Authority specified in Schedule 2, hereunder, as from the date of publication of this notice and as from that date, the road specified in Schedule 1 ceases to be a Crown road.

The Hon. Paul Toole, MP Minister for Lands and Forestry

SCHEDULE 1

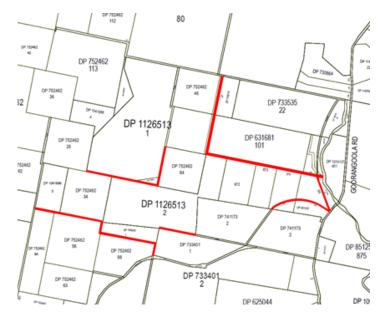
Parish – Goorangoola

County – Durham

Land District – Greenlands

Local Government Area – Singleton

Crown public road at Greenlands, as highlighted in the diagram below.



Roads Authority:Singleton Council

Councils Reference:18/00167

Lands File Reference:18/01057

[n2018-1873]

NOTIFICATION OF CLOSING OF A ROAD

In pursuance of the provisions of the *Roads Act 1993*, the road hereunder described is closed and the lands comprised therein cease to be public road and the rights of passage and access that previously existed in relation to the road is extinguished. Upon closing, title to the land, comprising the former public road, vests in the body specified in the Schedule hereunder.

The Hon Paul Toole, MP Minister for Lands and Forestry

DESCRIPTION

Parish – Scone; County – Brisbane

Land District – Scone; LGA – Upper Hunter

Road Closed: Lot 1 DP 1242555

File No: 17/07310

SCHEDULE

On closing, the land within Lot 1 DP 1242555 remains vested in Upper Hunter Shire Council as operational land for the purposes of the *Local Government Act 1993*.

Council Reference: OUT-5419/18

[n2018-1874]

NOTIFICATION OF CLOSING OF A ROAD

In pursuance of the provisions of the *Roads Act 1993*, the road hereunder described is closed and the lands comprised therein cease to be public road and the rights of passage and access that previously existed in relation to the road is extinguished. Upon closing, title to the land, comprising the former public road, vests in the body specified in the Schedule hereunder.

Parish – Finlay; County – Urana Land District – Urana; LGA – Lockhart

Road Closed: Lot 1 DP 1241737

File No: 17/10783

SCHEDULE

On closing, the land within Lot 1 DP 1241737 remains vested in the State of New South Wales as Crown land.

[n2018-1875]

NOTIFICATION OF CLOSING OF A ROAD

In pursuance of the provisions of the *Roads Act 1993*, the road hereunder described is closed and the lands comprised therein cease to be public road and the rights of passage and access that previously existed in relation to the road is extinguished. Upon closing, title to the land, comprising the former public road, vests in the body specified in the Schedule hereunder.

The Hon Paul Toole, MP Minister for Lands and Forestry

DESCRIPTION

Parish – North Creek; County – Raleigh

Land District – Bellingen; LGA – Nambucca

Road Closed: Lot 1 DP 1240544

File No: 17/09599

SCHEDULE

On closing, the land within Lot 1 DP 1240544 remains vested in the State of New South Wales as Crown land.

[n2018-1876]

NOTIFICATION OF CLOSING OF A ROAD

In pursuance of the provisions of the *Roads Act 1993*, the road hereunder described is closed and the lands comprised therein cease to be public road and the rights of passage and access that previously existed in relation to the road is extinguished. Upon closing, title to the land, comprising the former public road, vests in the body specified in the Schedule hereunder.

The Hon Paul Toole, MP Minister for Lands and Forestry

DESCRIPTION

Parish – Mundowy; County – Mitchell

Land District – Wagga Wagga; LGA – Wagga Wagga

Road Closed: Lot 1 DP 1241736

File No : 17/10787

SCHEDULE

On closing, the land within Lot 1 DP 1241736 remains vested in the State of New South Wales as Crown land.

[n2018-1877]

APPOINTMENT OF TRUST BOARD MEMBERS

Pursuant to section 93 of the *Crown Lands Act 1989*, the persons whose names are specified in Column 1 of the Schedule hereunder are appointed, for the terms of office specified in that Column, as members of the trust board for the reserve trust specified opposite thereto in Column 2, which has been established and appointed as trustee of the reserve referred to opposite thereto in Column 3 of the Schedule.

Schedule

Column 1	Column 2	Column 3
Elaine Ann Klowss (new member)	Emmaville Community Centre	Reserve No. 93456
	(R93456) Reserve Trust	Public Purpose: community centre,
For a term commencing the date of		homes for the aged
this notice and expiring 31		Notified: 29 August 1980
December 2019.		C C
		File Reference: 10/05635

[n2018-1878]

NOTICE OF PURPOSE OTHER THAN THE DECLARED PURPOSE PURSUANT TO SECTION 34A(2)(b) OF THE CROWN LANDS ACT 1989

Pursuant to section 34A(2)(b) of the *Crown Lands Act 1989*, the Crown reserve(s) specified in Column 2 of the Schedule is to be used or occupied under a relevant interest granted for the purpose(s) specified in Column 1 of the Schedule where such use or occupation is other than the declared purpose of the reserve

Schedule

Column 1	Column 2
pony club activities	Reserve No. 753
recreation	Public Purpose: future extension of village and
	suburban lands to village of brocklehurst
	Notified: 27 August 1877
	File Reference: 16/06493
	Reserve No. 1045
	Public Purpose: travelling stock
	Notified: 17 November 1879
	File Reference: 16/06493
	Reserve No. 43341
	Public Purpose: camping, travelling stock
	Notified: 16 December 1908
	File Reference: 16/06493
	Schedule
Column 1	Column 2

Column 1	Column 2
access	Reserve No. 756676 Public Purpose: future public requirements Notified: 29 June 2007 File Reference: 08/6163
	Schedule
Column 1 Column 2	
pipeline	Reserve No. 756041 Public Purpose: future public requirements Notified: 29 June 2007 File Reference: 17/10336

Schedule		
Column 1	Column 2	
environmental rehabilitation	Reserve No. 755695 Public Purpose: future public requirements Notified: 29 June 2007 File Reference: 18/00533	
	Schedule	
Column 1	Column 2	
tower site	Reserve No. 88941 Public Purpose: preservation of native flora, public recreation Notified: 29 June 1973 File Reference: 16/01879	
	Reserve No. 1012189 Public Purpose: access and public requirements, tourism purposes and environmental and heritage conservation Notified: 18 August 2006 File Reference: 16/01879	
	Schedule	
Column 1	Column 2	
access ramp	Reserve No. 67366 Public Purpose: public recreation Notified: 18 February 1938 File Reference: 18/00632	
	Reserve No. 56146 Public Purpose: generally Notified: 11 May 1923 File Reference: 18/00632	
	Reserve No. 1011268 Public Purpose: future public requirements Notified: 3 February 2006 File Reference 18/00632	
	Schedule	
Column 1	Column 2	
channel	Reserve No. 358 Public Purpose: travelling stock Notified: 5 January 1875 File Reference: 17/09527	
	Schedule	
Column 1	Column 2	
swimming pool pipeline	Reserve No. 1012628 Public Purpose: access and public requirements, rural services, tourism purposes and environmental and heritage conservation Notified: 3 November 2006 File Reference: 16/07687	

Schedule		
Column 1	Column 2	
pipeline pump	Reserve No. 210030 Public Purpose: access Notified: 14 August 1987 File Reference: 17/09167	
	Schedule	
Column 1	Column 2	
footbridge	Reserve No. 1012028 Public Purpose: access and public requirements, tourism purposes and environmental and heritage conservation Notified: 4 August 2006 File Reference: 16/05120	
	Schedule	
Column 1	Column 2	
rock armouring	Reserve No. 1012048 Public Purpose: access and public requirements, tourism purposes and environmental and heritage conservation Notified: 4 August 2006 File Reference: 18/00328	
	Schedule	
Column 1	Column 2	
drainage	Reserve No. 1036788 Public Purpose: environmental protection, future public requirements, public recreation, rural services, tourist facilities and services Notified: 16 November 2012 File Reference: 16/07487	
	Schedule	
Column 1	Column 2	
environmental studies	Reserve No. 17669 Public Purpose: trigonometrical purposes Notified: 6 May 1893 File Reference: 18/03412	
	Reserve No. 53855 Public Purpose: camping, travelling stock Notified: 26 March 1920 File Reference: 18/03412	
	Reserve No. 220026 Public Purpose: public recreation Notified: 30 December 1988 File Reference: 18/03412	
	Reserve No. 753351 Public Purpose: future public requirements Notified: 29 June 2007 File Reference: 18/03412	

Column 1	Column 2
	Reserve No. 1011568 Public Purpose: environmental protection, future public requirements, public recreation, rural services, tourist facilities and services Notified: 12 May 2006 File Reference: 18/03412
	Dedication No. 1015348 Public Purpose: access, environmental protection, public recreation Notified: 26 June 2009 File Reference: 18/03412
	Reserve No. 1034188 Public Purpose: environmental protection, public recreation Notified: 24 February 2012 File Reference: 18/03412
	Reserve No. 1011268 Public Purpose: future public requirements Notified: 3 February 2006 File Reference 18/03417
	Reserve No. 1012608 Public Purpose: access and public requirements, rural services, tourism purposes and environmental and heritage conservation Notified: 3 November 2006 File Reference: 18/03417
	Reserve No. 56146 Public Purpose: generally Notified: 11 May 1923 File Reference: 18/03417
	Reserve No. 1036788 Public Purpose: environmental protection, future public requirements, public recreation, rural services, tourist facilities and services Notified: 16 November 2012 File Reference: 18/03412

Schedule

Column 1	Column 2
weir	Reserve No. 84334 Public Purpose: generally Notified: 22 March 1963 File Reference: 18/00630
	[n2018-1879]

[n2018-1879]

APPOINTMENT OF TRUST BOARD MEMBERS

Pursuant to section 93 of the Crown Lands Act 1989, the persons whose names are specified in Column 1 of the Schedule hereunder are appointed, for the terms of office specified in that Column, as members of the trust board for the reserve trust specified opposite thereto in Column 2, which has been established and appointed as trustee of the reserve referred to opposite thereto in Column 3 of the Schedule.

Schedule			
Column 1	Column 2	Column 3	
Gordon Richard Gates (re- appointment) Neville David Bofinger (re- appointment) Ronald Leslie Doyle (re- appointment) George Andrew Henderson (re- appointment) For a term commencing 09 August 2018 and expiring 08 August 2023.	Dirawong Reserve Trust	Reserve No. 140012 Public Purpose: conservation of aboriginal heritage, preservation of fauna, preservation of native flora, public recreation Notified: 9 January 1987 File Reference: 08/0981-02	

[n2018-1880]

CROWN LANDS ACT 1989

Section 88

Addition to Reserved Crown Land

ERRATUM

In the notice published in NSW Government Gazette No 52 of 25 May 2018, page 3089, the figure "93908" is replaced with "93098". This notice corrects that error.

The gazettal date remains 25 May 2018.

The Hon Paul Toole, MP Minister for Lands and Forestry

[n2018-1881]

APPOINTMENT OF TRUST BOARD MEMBERS

Pursuant to section 93 of the *Crown Lands Act 1989*, the persons whose names are specified in Column 1 of the Schedule hereunder are appointed, for the terms of office specified in that Column, as members of the trust board for the reserve trust specified opposite thereto in Column 2, which has been established and appointed as trustee of the reserve referred to opposite thereto in Column 3 of the Schedule.

The Hon Paul Toole, MP Minister for Lands and Forestry

Schedule

Column 1	Column 2	Column 3
Gillean Anne Shaw (new member) Luke David Kellett (re-appointment) Stephen James McLean (new member) Catherine Joan Croll (re- appointment) John Richard Carr (re-appointment) Annette Jane Morrissey (new member) Mark Howland (new member) For a term commencing 14 June 2018 and expiring 13 June 2023.	Newcastle Historic (R98160) Reserve Trust	Reserve No. 98160 Public Purpose: preservation of historical sites and buildings Notified: 9 May 1986 File Reference: MD92R17-004

[n2018-1882]

APPOINTMENT OF TRUST BOARD MEMBERS

Pursuant to section 93 of the Crown Lands Act 1989, the persons whose names are specified in Column 1 of the Schedule hereunder are appointed, for the terms of office specified in that Column, as members of the trust board

for the reserve trust specified opposite thereto in Column 2, which has been established and appointed as trustee of the reserve referred to opposite thereto in Column 3 of the Schedule.

The Hon Paul Toole, MP Minister for Lands and Forestry

Schedule

Column 1	Column 2	Column 3
Helen Marcia Palmer (new member) Michael Lee McNamara (new member)	Moree Homes For The Aged Reserve Trust	Reserve No. 80710 Public Purpose: homes for the aged Notified: 30 May 1958
For a term commencing the date of this notice and expiring 11 September 2019.		File Reference: ME81R74

[n2018-1883]

ASSIGNMENT OF CORPORATE NAMES TO RESERVE TRUSTS

Pursuant to Clause 4(3) of Schedule 8 of the *Crown Lands Act 1989* the corporate name in Column C is assigned to the reserve trust constituted for the reserve or dedication specified opposite thereto in Columns A and B.

ERRATUM

In the notice published in NSW Government Gazette No 152 of 23 November 1990, Folio 10211, under the heading "Assignment of Corporate Names to Reserve Trusts" against Reserve 95529

The words "Maules Creek" should replace "Mungindi" under Column B.

The words "Maules Creek Rubbish Depot (R95529) Reserve Trust" should replace "Mungindi Rubbish Depot (R95529) Reserve Trust" under Column C.

The words "Narrabri Shire Council" should replace "Moree Plains Shire Council" under Column D.

This notice corrects that error.

The gazettal date remains 23 November 1990.

File No: ME79R14

The Hon Paul Toole, MP Minister for Lands and Forestry

[n2018-1884]

APPOINTMENT OF ADMINISTRATOR TO MANAGE A COMMON TRUST

Pursuant to Section 48, *Commons Management Act 1989*, the administrator specified in Column 1 of the Schedule hereunder is appointed for the term also specified in Column 1, of the trust specified opposite thereto in Column 2, which is trustee of the commons referred to in Column 3 of the Schedule.

Schedule		
Column 1	Column 2	Column 3
Lands Administration Ministerial Corporation	Silverton Common Trust	Reserve No. 58865 Public Purpose: temporary common Notified: 7 May 1926
For a term commencing the date of this notice and expiring 31 May 2019.		Reserve No. 64409 Public Purpose: addition, commonage Notified: 16 February 1934
		Reserve No. 84503 Public Purpose: addition, commonage Notified: 30 August 1963
		File Reference: WL86R44-1

[n2018-1885]

Water Notices

WATER ACT 1912

An application under Part 8 of the *Water Act 1912*, being within a proclaimed (declared) local area under section 5(4) of the *Water Act 1912*.

An application for approval of controlled works under section 167 of the *Water Act 1912* within the proclaimed local area described hereunder has been received as follows:

Lower Namoi Floodplain

Dale SMITH and Helen SMITH for existing controlled works consisting of an above ground supply channel on the Lower Namoi Floodplain on Lot 7 DP 1080075, Lots 7006 & 7007 DP 1030173, Lot 33 & 52 DP 753918, and Lot 7301 DP 1164366, Parish Coolga, County Jamison, on the property known as "Millie View" for irrigation and drainage development, prevention of inundation and conservation of water. No new works. (Reference 90CW811079).

Written objections to the application specifying the grounds thereof must be lodged with the Department's Grafton Office within 28 days of the date of publication.

Bart Kellett, Natural Resources Access Regulator Locked Bag 10 GRAFTON NSW 2460

[n2018-1886]

WATER ACT 1912

LOWER NAMOI VALLEY FLOOD PLAIN

An application for approval of controlled works under Part 8 of the *Water Act 1912* within the designated local area has been received as follows:

Drildool Pty Ltd for a protection levee. On Lot 34 DP 662625 and Lots 49 and 54 DP 753918, Parish Coolga, County Jamison, on the property "Drildool" for protection from inundation. Reference 90CW811059.

Written objections from any local occupier or statutory authority to the application specifying the grounds and how their interests are affected, must be lodged with the Department's Tamworth Office within 28 days of the date of publication.

Chris Binks, Water Regulation Officer Natural Resource Access Regulator Dept.of Industry 4 Marsden Park Road Tamworth NSW 2340 (02) 67631465

[n2018-1887]

Other Government Notices

ASSOCIATIONS INCORPORATION ACT 2009

Cancellation of registration pursuant to section 80

TAKE NOTICE that AL-AYN SOCIAL CARE ASSOCIATION INCORPORATED (INC1600694) became registered under the *Corporations Act 2001* as AL-AYN SOCIAL CARE FOUNDATION (AUSTRALIA) LIMITED (ACN 619 599 567), a company limited by guarantee, on 7 June 2017, and accordingly its registration under the *Associations Incorporation Act 2009* is cancelled as of that date.

Christine Gowland Delegate of the Commissioner, NSW Fair Trading 24 May 2018

[n2018-1888]

ASSOCIATIONS INCORPORATION ACT 2009

Cancellation of registration pursuant to section 80

TAKE NOTICE that AUSTRALASIAN ASSOCIATION OF COLLEGE AND UNIVERSITY HOUSING OFFICERS INC (Y1080401) became registered under the *Corporations Act 2001* as AUSTRALASIAN ASSOCIATION OF COLLEGE AND UNIVERSITY HOUSING OFFICERS LTD (ACN 622 108 196), a company limited by guarantee, on 6 October 2017, and accordingly its registration under the *Associations Incorporation Act 2009* is cancelled as of that date.

Christine Gowland Delegate of the Commissioner, NSW Fair Trading 24 May 2018

[n2018-1889]

ASSOCIATIONS INCORPORATION ACT 2009

Cancellation of registration pursuant to section 80

TAKE NOTICE that AUSTRALIAN INSTITUTE OF TRAFFIC PLANNING AND MANAGEMENT INCORPORATED (Y1825027) became registered under the *Corporations Act 2001* as AUSTRALIAN INSTITUTE OF TRAFFIC PLANNING AND MANAGEMENT LTD (ACN 062 495 452), a company limited by guarantee, on 2 May 2018, and accordingly its registration under the *Associations Incorporation Act 2009* is cancelled as of that date.

Christine Gowland Delegate of the Commissioner, NSW Fair Trading 24 May 2018

[n2018-1890]

ASSOCIATIONS INCORPORATION ACT 2009

Cancellation of registration pursuant to section 80

TAKE NOTICE that AUSTRALIAN SEWING GUILD INCORPORATED (Y2497448) became registered under the *Corporations Act 2001* as AUSTRALIAN SEWING GUILD LIMITED (ACN 153 114 928), a company limited by guarantee, on 14 November 2016, and accordingly its registration under the *Associations Incorporation Act 2009* is cancelled as of that date.

Christine Gowland Delegate of the Commissioner, NSW Fair Trading 24 May 2018

[n2018-1891]

ASSOCIATIONS INCORPORATION ACT 2009

Cancellation of registration pursuant to section 80

TAKE NOTICE that BANAL NA PAG – AARAL AUSTRALIA ASSOCIATION INC (Y1522835) became registered under the *Corporations Act 2001* as BANAL NA PAGAARAL AUSTRALIA LIMITED (ACN 624 833 101), a company limited by guarantee, on 8 March 2018, and accordingly its registration under the *Associations Incorporation Act 2009* is cancelled as of that date.

Christine Gowland Delegate of the Commissioner, NSW Fair Trading 24 May 2018

[n2018-1892]

ASSOCIATIONS INCORPORATION ACT 2009

Cancellation of registration pursuant to section 80

TAKE NOTICE that THE COMMUNITY TRANSPORT ORGANISATION INC (Y0445143) became registered under the *Corporations Act 2001* as COMMUNITY TRANSPORT ORGANISATION LTD (ACN 623 136 809), a company limited by guarantee, on 20 December 2017, and accordingly its registration under the *Associations Incorporation Act 2009* is cancelled as of that date.

Christine Gowland Delegate of the Commissioner, NSW Fair Trading 24 May 2018

[n2018-1893]

ASSOCIATIONS INCORPORATION ACT 2009

Cancellation of registration pursuant to section 80

TAKE NOTICE that IDEAS-INFORMATION ON DISABILITY EDUCATION AND AWARENESS SERVICES INCORPORATED (INC9887035) became registered under the *Corporations Act 2001* as IDEAS-INFORMATION ON DISABILITY EDUCATION AND AWARENESS SERVICES LIMITED (ACN 614 420 594), a company limited by guarantee, on 7 February 2017, and accordingly its registration under the *Associations Incorporation Act 2009* is cancelled as of that date.

Christine Gowland Delegate of the Commissioner, NSW Fair Trading 24 May 2018

[n2018-1894]

ASSOCIATIONS INCORPORATION ACT 2009

Cancellation of registration pursuant to section 80

TAKE NOTICE that PATHOLOGY AUSTRALIA INCORPORATED (Y0823431) became registered under the *Corporations Act 2001* as PATHOLOGY AUSTRALIA LIMITED (ACN 052 527 634), a company limited by guarantee, on 26 March 2018, and accordingly its registration under the *Associations Incorporation Act 2009* is cancelled as of that date.

Christine Gowland Delegate of the Commissioner, NSW Fair Trading 24 May 2018

[n2018-1895]

ASSOCIATIONS INCORPORATION ACT 2009

Cancellation of registration pursuant to section 80

TAKE NOTICE that PEOPLE WITH DISABILITY AUSTRALIA INCORPORATED (Y0015028) became registered under the *Corporations Act 2001* as PEOPLE WITH DISABILITY AUSTRALIA LTD. (ACN 621 720

143), a company limited by guarantee, on 15 September 2017, and accordingly its registration under the *Associations Incorporation Act 2009* is cancelled as of that date.

Christine Gowland Delegate of the Commissioner, NSW Fair Trading 24 May 2018

[n2018-1896]

ASSOCIATIONS INCORPORATION ACT 2009

Cancellation of registration pursuant to section 80

TAKE NOTICE that SHALOM MEDIA AUSTRALIA INCORPORATED (INC1400473) became registered under the *Corporations Act 2001* as SHALOM MEDIA AUSTRALIA LTD. (ACN 620 637 845), a company limited by guarantee, on 10 August 2017, and accordingly its registration under the *Associations Incorporation Act 2009* is cancelled as of that date.

Christine Gowland Delegate of the Commissioner, NSW Fair Trading 24 May 2018

[n2018-1897]

ASSOCIATIONS INCORPORATION ACT 2009

Cancellation of registration pursuant to section 80

TAKE NOTICE that ST GEORGE COMMUNITY TRANSPORT PROJECT INC (Y0152947) became registered under the *Corporations Act 2001* as ST GEORGE COMMUNITY TRANSPORT LIMITED (ACN 625 683 712), a company limited by guarantee, on 10 May 2018, and accordingly its registration under the *Associations Incorporation Act 2009* is cancelled as of that date.

Christine Gowland Delegate of the Commissioner, NSW Fair Trading 24 May 2018

[n2018-1898]

ASSOCIATIONS INCORPORATION ACT 2009

Cancellation of registration pursuant to section 80

TAKE NOTICE that YERIN ABORIGINAL HEALTH SERVICES INCORPORATED (Y2322104) became registered under the *Corporations Act 2001* as YERIN ABORIGINAL HEALTH SERVICES LIMITED (ACN 623 947 811), a company limited by guarantee, on 16 February 2018, and accordingly its registration under the *Associations Incorporation Act 2009* is cancelled as of that date.

Christine Gowland Delegate of the Commissioner, NSW Fair Trading 24 May 2018

[n2018-1899]

ASSOCIATIONS INCORPORATION ACT 2009

Cancellation of registration pursuant to section 80

TAKE NOTICE that BANKSTOWN KOORI ELDERS GROUP INCORPORATED (INC9889439) became registered under the *Corporations (Aboriginal and Torres Strait Islander) Act 2006* (of the Commonwealth) as BANKSTOWN KOORI ELDERS GROUP ABORIGINAL CORPORATION (ICN 8691), on 14 August, 2017, and accordingly its registration under the *Associations Incorporation Act 2009* is cancelled as of that date.

Christine Gowland Delegate of the Commissioner, NSW Fair Trading 24 May, 2018

[n2018-1900]

ASSOCIATIONS INCORPORATION ACT 2009

NOTICE UNDER SECTION 509(5) OF THE CORPORATIONS ACT 2001 AS APPLIED BY SECTION 64 OF THE ASSOCIATIONS INCORPORATION ACT 2009

Notice is hereby given that the Incorporated Association mentioned below will be deregistered when three months have passed after date of gazettal.

BOB HUGHES CHRISTIAN SCHOOL INCORPORATED

INC9877812

Dated this 28th day of May 2018

C Gowland Delegate of the Secretary & Director Registry Services

[n2018-1901]

ASSOCIATIONS INCORPORATION ACT 2009

Cancellation of incorporation pursuant to section 74

TAKE NOTICE that the incorporation of the following associations is cancelled by this notice pursuant to section 74 of the *Associations Incorporation Act 2009*.

APEX CLUB OF ALSTONVILLE INC	Y0323015
BLOC 1706 INCORPORATED	INC9886949
CENTRAL COAST REGAL CHINESE DANCE GROUP INCORPORATED	INC1200384
DEBTOR AND INVOICE FINANCE ASSOCIATION OF AUSTRALIA AND NEW ZEALAND INCORPORATED	Y1932517
DIRECTIONS PLUS INCORPORATED	INC9895897
ERJHS ALUMNI CLUB OF AUSTRALIA INC	INC1500546
FRIENDS OF SANGER STREET INC	INC1400339
HOWLONG COMMUNITY COMMITTEE INC	INC1601548
UPPER LANSDOWNE GARDEN & SOCIAL CLUB INCORPORATED	INC9885704

Cancellation is effective as at the date of gazettal.

Dated this 30 May 2018.

Jodie Matheson Delegate of the Commissioner NSW Fair Trading

[n2018-1902]

CO-OPERATIVES NATIONAL LAW (NSW)

Section 601AA(4) of the Corporations Act 2001 as applied by section 453 of the Co-operatives National Law (NSW)

NOTICE OF PROPOSED DEREGISTRATION – Voluntary

CO-OPERATIVE DETAILS

Co-operative: The Green Box Regional Food Co-operative Limited

Co-operative Number: NSWC28451

NOTICE

The Registrar has received an application to deregister the Co-operative under section 601AA of the *Corporations Act 2001* as applied by section 453 of the *Co-Operatives National Law (NSW)*

The Registrar may deregister the Co-operative when two months have passed since publication of this Notice in the NSW Government Gazette

Dated this 28th day of May 2018 at Bathurst.

Christine Gowland Director, Registry Services DELEGATE OF THE REGISTRAR OF CO-OPERATIVES

[n2018-1903]

GAS AND ELECTRICITY (CONSUMER SAFETY) REGULATION 2018

Notice is given in accordance with section 5 of the Subordinate Legislation Act 1989 of the intention to make a Regulation under the Gas and Electricity (Consumer Safety) Act 2017.

The Gas and Electricity (Consumer Safety) Regulation 2018 is planned to replace the Electricity (Consumer Safety) Regulation 2015 and captures some of the provisions of the Gas Supply (Consumer Safety) Regulation 2012.

The object of the proposed Regulation is to support the operation of the *Gas and Electricity (Consumer Safety) Act 2017*. The proposed Regulation includes:

- the specifications and requirements for the sale of electrical articles and gas appliances, including disposal
- the standards for electrical installation, gasfitting and autogas work
- testing, inspection and compliance following electrical installation, gasfitting and autogas work
- maintenance of electrical and gas installations
- notifications of serious electrical and gas accidents and circumstances where interference with accident sites is permitted
- the forms, fees and penalty notice offences and penalty amounts for the purposes of the Act.

A Regulatory Impact Statement (RIS) has been prepared in relation to the proposed Regulation. Copies of both the RIS and the proposed Regulation are available online at www.fairtrading.nsw.gov.au.

Details on how to make a submission are contained in the RIS.

Submissions close at 5pm on Friday 4 July 2018.

[n2018-1904]

GEOGRAPHICAL NAMES ACT 1966

PURSUANT to the provisions of Section 10 of the *Geographical Names Act 1966*, the Geographical Names Board has this day assigned the name listed hereunder as a geographical name.

House Gully for a gully located approximately 1.5kms south west of Mount Enmore, flowing westerly for approximately 3kms where it joins Grose Creek, in the locality of Enmore.

The position and extent for this feature is recorded and shown within the Geographical Names Register of New South Wales. This information can be accessed through the Board's website at www.gnb.nsw.gov.au

NARELLE UNDERWOOD Chair Geographical Names Board PO Box 143 BATHURST NSW 2795

[n2018-1905]

MOTOR DEALERS AND REPAIRERS (DECLARATION OF APPROVED TRADE SHOW) ORDER 2018

under the

Motor Dealers and Repairers Regulation 2014

I, Matthew Kean, Minister for Innovation and Better Regulation, in pursuance of clause 5A of the *Motor Dealers* and *Repairers Regulation 2014*, make the following Order.

Dated, this 25th day of May 2018

Matthew Kean Minister for Innovation and Better Regulation

Explanatory note

Under clause 5A of the *Motor Dealers and Repairers Regulation 2014*, the Minister for Innovation and Better Regulation may, by order published in the Gazette, declare that a specified event, held at a place where a number of motor dealers, motor vehicle manufacturers or other industry participants display motor vehicles, is an approved trade show.

The object of this Order is to declare the Outdoor Leisure Show to be held at the Lismore Showground, Alexandra Parade, Lismore (Lismore Show) to be an approved trade show for the period of 12 July to 15 July 2018 (inclusive). The effect of the Order is to exempt motor dealers whose ordinary place of business is outside NSW from the need to hold a NSW motor dealer's licence in order to offer or display a motor vehicle for sale at the Lismore Show. To receive the benefit of the exemption, eligible persons will need to satisfy the conditions of this Order and the Regulation.

The exemption will have effect only for the duration of the show and applies to participation in a trade show only to the extent that it involves advising persons with respect to the quality, performance and characteristics of motor vehicles and making offers to, or receiving offers from, persons to enter into agreements for the sale of motor vehicles (other than second-hand motor vehicles).

1 Name of Order

This Order is the Motor Dealers and Repairers (Declaration of Approved Trade Show) Order 2018.

2 Commencement

This Order commences on the day on which it is published in the NSW Government Gazette.

3 Definitions

In this Order:

Eligible person has the same meaning given to it in the Regulation 2014.

Lismore Show means the Outdoor Leisure Show held at the Lismore Showground, Alexandra Parade, Lismore.

Second-hand motor vehicles has the same meaning given to it in the Regulation.

The Act means the Motor Dealers and Repairers Act 2013.

The Regulation means the *Motor Dealers and Repairers Regulation 2014*.

4 Declaration of approved trade show

The Lismore Show is declared to be an approved trade show for the period beginning at 12:01am on 12 July 2018 and ending at 11:59pm on 15 July 2018.

5 Conditions

An eligible person must comply with the following conditions and the Regulation in order to receive the benefit of the exemption conferred by this Order:

- a) when making offers to, or receiving offers from, persons to enter into agreements for the sale of motor vehicles (other than second-hand motor vehicles) an eligible person must advise those persons in writing:
 - i. that the sale will be effected in the jurisdiction where the eligible person's ordinary place of business is;
 - ii. that the sale will not be subject to the dealer obligations or consumer protections provided under the Act or the Regulation;
 - iii. that the sale will be subject to the relevant dealer obligations, if any, or consumer protections that apply in the jurisdiction where the eligible person's ordinary place of business is;
 - iv. consumer protection under the Australian Consumer Law extends across all state and territory boundaries;
 - v. where the pick-up location would be for the vehicle if a sale is effected; and
 - vi. where the location would be for servicing and repair work for the vehicle if a sale is effected.

- b) display a sign at the stall or other place of business operated by the eligible person at the approved trade show that:
 - i. uses language and a format, and is in a position, that makes the sign easy to read by any person approaching the stall or place, and
 - ii. includes the registered business name, or company name, address and inter-State or Territory licence name or number (if applicable) of the business ordinarily operated by the eligible person.

[n2018-1906]

SWIMMING POOLS REGULATION 2018

Invitation to comment

Help us improve the laws that regulate swimming pools in NSW.

The NSW Government is remaking the *Swimming Pools Regulation 2008* as it is scheduled for automatic repeal on 1 September 2018 under the *Subordinate Legislation Act 1989*. The Government has released a proposed *Swimming Pools Regulation 2018* and a Regulatory Impact Statement about the proposed Regulation for public consultation.

The proposed Regulation contains many of the same provisions as the 2008 Regulation. It also makes some updates that include:

- enabling local authorities to charge fees for third and subsequent pool inspections, and increasing the maximum fees that local authorities may charge for exemption applications
- imposing a new obligation to display a warning notice while a swimming pool is being constructed, and making it an offence for failing to comply with that obligation
- changes to warning notices that are already required to be displayed under the Act
- improving public access to applicable Australian Standards, not just AS 1926.1 2007
- requiring certificates of non-compliance to be entered into the Swimming Pools Register
- greater flexibility for the way in which spa pools can be secured
- clarifying compliance with the Building Code of Australia performance requirements and other minor changes to improve the clarity and intent of the Regulation.

Members of the public and stakeholders are invited to make comments and submissions on the proposed Regulation.

Visit www.fairtrading.nsw.gov.au to view the proposed Regulation and accompanying Regulatory Impact Statement, or by calling 13 32 20.

The NSW Fair Trading website contains information about how to lodge submissions on the proposed Regulation, which must be received by **5pm**, **29 June 2018**.

[n2018-1907]

MURDER

ONE MILLION DOLLARS (\$1,000,000) REWARD

On the 22nd April 1974, Maria Ellen SMITH, aged 20 years, was located deceased inside her apartment in Randwick, NSW. She had been bound, gagged and sexually assaulted before being strangled by person/s unknown.

Notice is hereby given that a reward of up to one million dollars (\$1,000,000) will be paid by the Government of New South Wales for information leading to the arrest and conviction of the person or persons responsible for the murder of Maria Ellen SMITH.

The allocation of this reward will be at the sole discretion of the Commissioner of Police.

The urgent assistance and co-operation of the public is especially sought in the matter. Any information, which will be treated as confidential, may be given at any time of the day or night at any Police Station or by telephone -

Police Headquarters telephone (02) 9281 0000

or Crime Stoppers on 1800 333 000

THE HON. TROY GRANT, MP Minister for Police

[n2018-1908]

COUNCIL NOTICES

CUMBERLAND COUNCIL

ROADS ACT 1993

Naming of Roads

Notice is hereby given that Cumberland Council, pursuant to section 162 of the *Roads Act 1993*, has officially named the road(s) as shown hereunder:

Name	Locality	
PIPEHEAD CRESCENT	Guildford West	
Description		

Description

new road within residential subdivision. intersects with Palmer Street to the west and Parkes Street to the south.

KAREN HUGHES, Strategic Planner, Cumberland Council, 16 Memorial Avenue, MERRYLANDS NSW 2160 [n2018-1909]

GOULBURN MULWAREE COUNCIL

NOTICE

Roads Act 1993, Section 10

NOTICE is hereby given that Goulburn Mulwaree Council dedicates the land described in the schedule below as public road pursuant to the provisions of Section 10 of the *Roads Act 1993*.

Warwick Bennett General Manager Goulburn Mulwaree Council Locked Bag 22, Goulburn NSW 2580

SCHEDULE

Lot 90 in Deposited Plan 1122878 at Goulburn in the Local Government Area of Goulburn Mulwaree, Parish of Goulburn and County of Argyle and being the land comprised in Certificate of Title Folio Identifier 90/1122878.

[n2018-1910]

GOULBURN MULWAREE COUNCIL

ROADS ACT 1993

Naming of Roads

ERRATUM

In the notice published in NSW Government Gazette No 126 of 24 November 2017, page 7318, the words "Ibis Parade" are replaced with "Ibis Road". This notice corrects that error.

The gazettal date remains 24 November 2017.

Warwick L Bennett General Manager Goulburn Mulwaree Council

[n2018-1911]

LACHLAN SHIRE COUNCIL

In the notice referring to the Naming of Public Roads in the Lachlan Local Government Area, NSW Government Gazette No 84 of 25 June 2010, the road name Cinnati Lane was incorrectly listed. The correct spelling for this road name is Cincinnati Lane. This notice corrects that error.

[n2018-1912]

ROADS ACT 1993

Naming of Roads

Notice is hereby given that Lachlan Shire Council, pursuant to section 162 of the *Roads Act 1993*, has officially named the road(s) as shown hereunder:

Name	Locality
ADAMS ROAD	Tottenham

Description

Adams Road connects Millridge and Moira Vale Roads in Tottenham locality (its intersection with Millridge is at a point roughly 7.7 kilometres from Bobadah Road). It extends for approximately 5.5 kilometres generally heading east-southeast from Millridge (with a short 90 degree kink roughly in its middle).

ROBERT HUNT, General Manager, Lachlan Shire Council

[n2018-1913]

LACHLAN SHIRE COUNCIL

ROADS ACT 1993

Naming of Roads

Notice is hereby given that Lachlan Shire Council, pursuant to section 162 of the *Roads Act 1993*, has officially named the road(s) as shown hereunder:

Name	Locality
BARBERS ROAD	Condobolin

Description

Barbers Road is a short segment of road, commencing at The Gipps Way, just over 3 kilometres south of the latter's intersection with Lachlan Valley Way, just out of Condobolin township. It is roughly 430 metres in length and heads slightly west-northwest.

ROBERT HUNT, General Manager, Lachlan Shire Council

[n2018-1914]

LACHLAN SHIRE COUNCIL

ROADS ACT 1993

Naming of Roads

Notice is hereby given that Lachlan Shire Council, pursuant to section 162 of the *Roads Act 1993*, has officially named the road(s) as shown hereunder:

Name	Locality
BLOOMFIELD ROAD	Fifield

Description

Bloomfield Road extends for over 6.7 kilometres and connects The Troffs Road and Carlisle – Trundle Road within Fifield locality. It runs roughly parallel to and east of Fifield Road and is generally a north-northeast to south-southwest road except for a short 90 kink roughly 2.4 kilometres north of Carlisle – Trundle Road.

ROBERT HUNT, General Manager, Lachlan Shire Council

[n2018-1915]

ROADS ACT 1993

Naming of Roads

Notice is hereby given that Lachlan Shire Council, pursuant to section 162 of the *Roads Act 1993*, has officially named the road(s) as shown hereunder:

Name	Locality
BOONA ROAD	Condobolin

Description

Boona Road commences in Condobolin township on the corner of Boona and Maitland Streets and heads in a generally north-northeast direction for approximately 44.3 kilometres until its intersection with Melrose Plains Road.

ROBERT HUNT, General Manager, Lachlan Shire Council

[n2018-1916]

LACHLAN SHIRE COUNCIL

ROADS ACT 1993

Naming of Roads

Notice is hereby given that Lachlan Shire Council, pursuant to section 162 of the *Roads Act 1993*, has officially named the road(s) as shown hereunder:

Name	Locality
FOSTERS LANE	Burcher

Description

Fosters Lane commences from The Gipps Way (at a point roughly 4 kilometres north of the Bland Shire boundary) and continues east-southeast for approximately 13.5 kilometres until the intersection of Wamboyne Road and Buttenshaws Lane in Burcher locality.

ROBERT HUNT, General Manager, Lachlan Shire Council

[n2018-1917]

LACHLAN SHIRE COUNCIL

ROADS ACT 1993

Naming of Roads

Notice is hereby given that Lachlan Shire Council, pursuant to section 162 of the *Roads Act 1993*, has officially named the road(s) as shown hereunder:

Name	Locality
FYFES ROAD	Lake Cargelligo, Tullibigeal

Description

At a point along Lake Cargelligo Road, roughly 27 kilometres east of Lake Cargelligo township, Fyfes Road heads generally north-northeast, along the border between Lake Cargelligo and Tullibigeal localities for just over 12 kilometres. There is then a sharp turn to the west, and after roughly 500 metres it terminates at Brotherony Road.

ROBERT HUNT, General Manager, Lachlan Shire Council

[n2018-1918]

ROADS ACT 1993

Naming of Roads

Notice is hereby given that Lachlan Shire Council, pursuant to section 162 of the *Roads Act 1993*, has officially named the road(s) as shown hereunder:

Name	Locality
HALLS ROAD	Lake Cargelligo, Tullibigeal

Description

Halls Road extends from Thomas Lane in Lake Cargelligo locality (at a point roughly 6.4 kilometres north of the Bland Shire boundary), and heads east-southeast for approximately 10.4 kilometres crossing into the locality of Tullibigeal along the way.

ROBERT HUNT, General Manager, Lachlan Shire Council

[n2018-1919]

LACHLAN SHIRE COUNCIL

ROADS ACT 1993

Naming of Roads

Notice is hereby given that Lachlan Shire Council, pursuant to section 162 of the *Roads Act 1993*, has officially named the road(s) as shown hereunder:

Name	Locality
MARSDEN ROAD	Fairholme, Burcher

Description

Marsden Road extends from a point along the Lachlan Valley way roughly 26 kilometres from Condobolin (if heading towards Forbes) and extends for approximately 34.5 kilometres in a generally southerly direction, until its intersection with Burcher Road in Burcher locality.

ROBERT HUNT, General Manager, Lachlan Shire Council

[n2018-1920]

LACHLAN SHIRE COUNCIL

ROADS ACT 1993

Naming of Roads

Notice is hereby given that Lachlan Shire Council, pursuant to section 162 of the *Roads Act 1993*, has officially named the road(s) as shown hereunder:

Name	Locality
MINES ROAD	Condobolin
Description	

Mines Road extends for just over 1.5 kilometres from its intersection with Fifield Road roughly 26 kilometres from Condobolin township. It is generally a north-south oriented road.

ROBERT HUNT, General Manager, Lachlan Shire Council

[n2018-1921]

ROADS ACT 1993

Naming of Roads

Notice is hereby given that Lachlan Shire Council, pursuant to section 162 of the *Roads Act 1993*, has officially named the road(s) as shown hereunder:

Name	Locality
STEWARTS LANE	Condobolin

Description

Stewarts Lane commences at a point along Henry Parkes Way roughly 45 kilometres north of Condobolin township. It extends for approximately 4.6 kilometres in a generally east-southeast direction from this origin point.

ROBERT HUNT, General Manager, Lachlan Shire Council

[n2018-1922]

LACHLAN SHIRE COUNCIL

ROADS ACT 1993

Naming of Roads

Notice is hereby given that Lachlan Shire Council, pursuant to section 162 of the *Roads Act 1993*, has officially named the road(s) as shown hereunder:

Name	Locality
YAPOONA LANE	Tullibigeal

Description

Yapoona Lane commences from a point along Lake Cargelligo Road in Tullibigeal locality approximately 4.7 kilometres west of the intersection of Lake Cargelligo Road and Weja Road. It heads approximately 2.7 kilometres north-northeast before turning sharply to head east-southeast for a further 640 metres or so.

ROBERT HUNT, General Manager, Lachlan Shire Council

[n2018-1923]

LACHLAN SHIRE COUNCIL

ROADS ACT 1993

Naming of Roads

Notice is hereby given that Lachlan Shire Council, pursuant to section 162 of the *Roads Act 1993*, has officially named the road(s) as shown hereunder:

Name	Locality
YELKIN ROAD	Lake Cargelligo

Description

From a point almost 4 kilometres from Lake Cargelligo township along Wyalong Road, Yelkin Road twists and turns but generally maintains a southerly direction for approximately 24.7 kilometres until it reaches the Bland Shire boundary at Begargo Road

ROBERT HUNT, General Manager, Lachlan Shire Council

[n2018-1924]

ROADS ACT 1993

Naming of Roads

Notice is hereby given that Lachlan Shire Council, pursuant to section 162 of the *Roads Act 1993*, has officially named the road(s) as shown hereunder:

Name	Locality
BERRYS ROAD	Ootha

Description

The stretch of road to be gazetted as Berrys Road runs along the boundary of Forbes and Lachlan Shires, generally in a (west)northwest to (east)southeast direction between Burando and Ootha Roads for a distance of approximately 5 kilometres.

ROBERT HUNT, General Manager, Lachlan Shire Council,

GNB Ref: 0112

[n2018-1925]

MAITLAND CITY COUNCIL

ROADS ACT 1993

Naming of Roads

Notice is hereby given that Maitland City Council, pursuant to section 162 of the *Roads Act 1993*, has officially named the road(s) as shown hereunder:

Name	Locality
ANGELICA ROAD	Chisholm

Description

From the intersection of Arrowtail Street and Harvest Boulevard, travel north on Arrowtail Street and take the third left turn into Angelica Road

Name	Locality
THYME STREET	Chisholm

Description

From the intersection of Arrowtail Street and Harvest Boulevard, travel north along Arrowtail Street and take the second turn left into Thyme Street

Name	Locality
PARSLEY ROAD	Chisholm

Description

From the intersection of Arrowtail Street and Harvest Boulevard, travel north along Arrowtail Street and take the first turn left into Parsley Road

DAVID EVANS, General Manager, Maitland City Council, 285-287 High Street, MAITLAND NSW 2320 GNB Ref: 0105

[n2018-1926]

MAITLAND CITY COUNCIL

ROADS ACT 1993

Naming of Roads

Notice is hereby given that Maitland City Council, pursuant to section 162 of the *Roads Act 1993*, has officially named the road(s) as shown hereunder:

Name	Locality
COLLAROY PARADE	Louth Park

Description

From the intersection of Louth Park Road and Dagworth Road, travel west along Dagworth Road and take the first turn left into Collaroy Parade

Name	Locality
ELDON DRIVE	Louth Park

Description

From the intersection of Louth Park Road and Dagworth Road, travel west along Dagworth Road, take the first turn to the left along Collaroy Parade and the first turn left into Eldon Drive.

Name	Locality
CORDEAUX STREET	Louth Park

Description

From the intersection of Louth Park Road and Dagworth Road, travel west along Dagworth Road, take the first turn left into Collaroy Parade, the first turn left into Eldon Drive and the first turn right into Cordeaux Street

Name	Locality
LOMOND STREET	Louth Park

Description

From the intersection of Louth Park Road and Dagworth Road, travel west along Dagworth Road, take first turn left into Stirling Parade, the first turn left into Percy Drive and the second turn right into Lomond Street.

Name	Locality
FRANKLIN WAY	Louth Park

Description

From the intersection of Louth Park Road and Dagworth Road, travel west along Dagworth Road and take the first turn left into Collaroy Parade, the first turn left into Eldon Drive, the first turn right into Cordeaux Street and the first turn left into Franklin Way

Name	Locality
STELLA AVENUE	Louth Park

Description

From the intersection of Louth Park Road and Dagworth Road, travel west along Dagworth Road and take the first turn left into Stirling Parade, the first turn left into Percy Drive, the first turn right into Shaw Street and the second turn left into Stella Avenue.

Name	Locality
OSSA STREET	Louth Park

Description

From the intersection of Louth Park Road and Dagworth Road, travel west along Dagworth Road, take the first turn to the left into Stirling Parade and the first turn right into Ossa Street.

Name	Locality
PEATE WAY	Louth Park

Description

From the intersection of Louth Park Road and Dagworth Road, travel west along Dagworth Road, take the first turn left into Stirling Parade, take the third turn left into Carey Street and the first turn right into Peate Way.

Name	Locality
CAREY CLOSE	Louth Park

Description

From the intersection of Louth Park Road and Dagworth Road, travel west along Dagworth Road, take the first turn left into Stirling Parade, and the third turn left into Carey Close.

DAVID EVANS, General Manager, Maitland City Council, 285-287 High Street, MAITLAND NSW 2320
[n2018-1927]

MAITLAND CITY COUNCIL

ROADS ACT 1993

Section 16

Dedication of Land as Public Road

Notice is hereby given that Maitland City Council, in pursuance of section 16 of the *Roads Act 1993*, the land described in the Schedule below is hereby dedicated as Public Road.

DAVID EVANS, General Manager, Maitland City Council, PO Box 220, Maitland NSW 2320.

Schedule

Part of the land shown as reserved road 50 links wide in DP901134 comprised in Certificate of Title Vol 1 Fol 34 being land bounded by Lot 1 DP22550, Lot 1 DP329996 and Lots 1 & 2 DP435608.

[n2018-1928]

NEWCASTLE CITY COUNCIL

ROADS ACT 1993

Naming of Roads

Notice is hereby given that Newcastle City Council, pursuant to section 162 of the *Roads Act 1993*, has officially named the road(s) as shown hereunder:

Name	Locality	
WONNAI STREET	Fletcher	
Description		
Extends South-west from Kurrabung Drive to the boundary of the Sanctuary Estate, also joining to Kumba Street		
ame Locality		
TUMPOA STREET	Fletcher	
Description		
Extends from and returns to Meya Crescent, also intersecting Kittung Street		
Name	Locality	
NIKKIN STREET	KKIN STREET Fletcher	
Description		
Extends West from Meya Crescent to Kitte	ung Street	
Name	Locality	
MEYA CRESCENT	Fletcher	
Description		
Extends from Kumba Street around the proximity of the subdivision to rejoin Kurrabung Drive		
Name	Locality	
KUTTAL CRESCENT	Fletcher	
Description		
Extends from and returns to Kurrabung Drive		

Name	Locality
KURRABUNG DRIVE	Fletcher
Description	
Extends North-east from Kurraka Driv	ve, Fletcher to Meya Crescent
Name	Locality
KUMBA STREET	Fletcher
Description	
Extends North-east from Wonnai Stree	et to Kauwal Way
Name	Locality
KITTUNG STREET	Fletcher
Description	
Extends South from Meya Crescent to	Tumpoa Street
Name	Locality
KAUWAL WAY	Fletcher
Description	
Short street which extends from and re	eturns to Kurrabung Drive, also intersecting with Kumba Street
Name	Locality
BIYUNG STREET	Fletcher
Description	
Extends from and returns to Meya Cre	escent
KEN LIDDELL, Director of Infrastruc	ture, Newcastle City Council, 282 King Street, NEWCASTLE NSW 2300
GNB Ref: 0110	[n2018-1929

ROADS ACT 1993

Naming of Roads

Notice is hereby given that Queanbeyan-Palerang Regional Council, pursuant to section 162 of the *Roads Act 1993*, has officially named the road(s) as shown hereunder:

Name	Locality	
ANNLOUISE LANE	GOOGONG	
Description		

Description

Street name in new Googong township.

PETER TEGART, General Manager, Queanbeyan-Palerang Regional Council, 10 Majara Street, BUNGENDORE NSW 2621

GNB Ref: 0007

[n2018-1930]

THE HILLS SHIRE COUNCIL

ROADS ACT 1993

Naming of Roads

Notice is hereby given that The Hills Shire Council, pursuant to section 162 of the *Roads Act 1993*, has officially named the road(s) as shown hereunder:

Name	Locality
NEWEL CIRCUIT	Box Hill

Description		
Extending from Valetta Drive		
Name	Locality	
LUNETTE STREET	Box Hill	
Description		
Extending from Valetta Drive		
Name	Locality	
ANNEAR STREET	Box Hill	
Description		
Extending from Valetta Drive		
Name	Locality	
LACUNAR STREET	Box Hill	
Description		
Extending from Valetta Drive		
Name	Locality	
KEYSTONE WAY	Box Hill	
Description	1	
Extending from Cataract Road		

MICHAEL EDGAR, General Manager, The Hills Shire Council, 3 Columbia Court, BAULKHAM HILLS NSW 2153

GNB Ref: 0107

[n2018-1931]

THE HILLS SHIRE COUNCIL

ROADS ACT 1993

Naming of Roads

Notice is hereby given that The Hills Shire Council, pursuant to section 162 of the *Roads Act 1993*, has officially named the road(s) as shown hereunder:

Name	Locality	
AGAPANTHUS AVENUE	Kellyville	
Description		
Extending in a northerly direction from Rocks Street ending at Rutherford Avenue (Private Road)		
Name	Locality	
ST MARYS PLACE	Maraylya	

Description

Extending in an easterly direction from Boundary Road before turning in a northerly direction ending in a cul-desac

MICHAEL EDGAR, General Manager, The Hills Shire Council, 3 Columbia Court, BAULKHAM HILLS NSW 2153

GNB Ref: 0108

[n2018-1932]

WOLLONDILLY SHIRE COUNCIL

ROADS ACT 1993

Naming of Roads

Notice is hereby given that Wollondilly Shire Council, pursuant to section 162 of the *Roads Act 1993*, has officially named the road(s) as shown hereunder:

Name	Locality	
HIGHLAND CRESCENT	Thirlmere	
Description		
A new road coming off Marion Street in Thirlmere		
Name	Locality	
ALFRED PLACE	Thirlmere	
Description		
A new road coming off Marion Street Thirlmere		

LUKE JOHNSON, General Manager, Wollondilly Shire Council, 62-64 Menangle Street, PICTON NSW 2571 GNB Ref: 0111 [n2018-1933]

YASS VALLEY COUNCIL

ERRATUM

Correction Notice under Section 162 of the Roads Act 1993

In the notice referring to the Naming of Public Roads in the Yass Valley Council Area, Folio 4885, Number 68, 13th June 2008, the road naming of Hardwick Lane Yass was assigned with the incorrect spelling. The correct spelling is Hardwicke Lane. This notice corrects that error.

Hardwicke Lane Yass in the Locality of Yass

David Rowe, General Manager, Yass Valley Council PO Box 6, Yass NSW 2582

[n2018-1934]

PRIVATE NOTICES

ANGLICAN DIOCESE OF NEWCASTLE

NOTICE

The Right Reverend Charles Murry was commissioned as an Assistant Bishop of Newcastle on 10 May 2018 and was appointed a member of the Trustees of Church Property for the Diocese of Newcastle.

By Mrs Linda Wilson, Secretary to the Trustees of Church Property for the Diocese of Newcastle, Anglican Diocese of Newcastle, Diocesan Office, 134 King Street, Newcastle NSW 2300.

[n2018-1935]