

Government Gazette

of the State of

New South Wales

Number 130 Friday, 1 November 2019

The New South Wales Government Gazette is the permanent public record of official NSW Government notices. It also contains local council, private and other notices.

From 1 January 2019, each notice in the Government Gazette has a unique identifier that appears in round brackets at the end of the notice and that can be used as a reference for that notice (for example, (n2019-14)).

The Gazette is compiled by the Parliamentary Counsel's Office and published on the NSW legislation website (www.legislation.nsw.gov.au) under the authority of the NSW Government. The website contains a permanent archive of past Gazettes.

To submit a notice for gazettal – see Gazette Information.

By Authority
Government Printer

ISSN 2201-7534

GOVERNMENT NOTICES

Rural Fire Service Notices

TOTAL FIRE BAN ORDER

Prohibition on the Lighting, Maintenance and Use of Fires in the Open Air

Being of the opinion that it is necessary or expedient in the interests of public safety to do so, I direct by this order that the following parts of the State for the periods specified the lighting, maintenance or use of any fire in the open air is prohibited (subject to the exemptions specifically listed hereunder and further set out in the *Schedule of standard exemptions to total fire bans* published in the NSW Government Gazette No 16 of 9 February 2018):

Fire Weather Area	Classes of Exemption
Greater Hunter	2, 3, 4, 5, 6, 6A, 7, 8, 9, 10, 11, 12, 13, 14, 15, 16, 17, 18
Far South Coast	
Central Ranges	
North Western	

This direction shall apply for the periods specified hereunder:

00:01 hours to 23:59 hours on 25/10/2019.

SHANE FITZSIMMONS AFSM

Commissioner

By delegation from the Minister for Emergency Services

(n2019-3291)

TOTAL FIRE BAN ORDER

Prohibition on the Lighting, Maintenance and Use of Fires in the Open Air

Being of the opinion that it is necessary or expedient in the interests of public safety to do so, I direct by this order that the following parts of the State for the periods specified the lighting, maintenance or use of any fire in the open air is prohibited (subject to the exemptions specifically listed hereunder and further set out in the *Schedule of standard exemptions to total fire bans* published in the NSW Government Gazette No 16 of 9 February 2018):

Fire Weather Area	Classes of Exemption
North Coast	2, 3, 4, 5, 6, 7, 8, 9, 10, 11, 12, 13, 14, 15, 16, 17, 18
Greater Hunter	
Greater Sydney Region	
Central Ranges	
New England	
Northern Slopes	
North Western	

This direction shall apply for the periods specified hereunder:

00:01 hours to 23:59 hours on 26/10/2019.

SHANE FITZSIMMONS AFSM

Commissioner

By delegation from the Minister for Emergency Services

(n2019-3292)

TOTAL FIRE BAN ORDER

Prohibition on the Lighting, Maintenance and Use of Fires in the Open Air

Being of the opinion that it is necessary or expedient in the interests of public safety to do so, I direct by this order that the following parts of the State for the periods specified the lighting, maintenance or use of any fire in the open

air is prohibited (subject to the exemptions specifically listed hereunder and further set out in the *Schedule of standard exemptions to total fire bans* published in the NSW Government Gazette No 16 of 9 February 2018):

Fire Weather Area	Classes of Exemption		
Greater Hunter	2, 3, 4, 5, 6, 7, 8, 9, 10, 11, 12, 13, 14, 15, 16, 17, 18		
New England			
Northern Slopes			

This direction shall apply for the periods specified hereunder:

00:01 hours to 23:59 hours on 27 October 2019.

SHANE FITZSIMMONS AFSM

Commissioner

By delegation from the Minister for Emergency Services

(n2019-3293)

Planning and Environment Notices

ENVIRONMENTAL PLANNING AND ASSESSMENT (SAVINGS, TRANSITIONAL AND OTHER PROVISIONS) REGULATION 2017

This is an Order under the Environmental Planning and Assessment (Savings, Transitional and Other Provisions) Regulation 2017

Pursuant to Environmental Planning and Assessment Amendment (Integrated Development and Concurrences) Regulation 2018

I, Jim Betts, the Planning Secretary of the Department of Planning and Environment, in pursuance of clause 24(2) of the *Environmental Planning and Assessment (Savings, Transitional and Other Provisions) Regulation 2017*, do, by this Order:

- 1. exempt the following consent authorities from the application of clause 24(1) of the Environmental Planning and Assessment (Savings, Transitional and Other Provisions) Regulation 2017:
 - i. Coffs Harbour City Council
 - ii. Cumberland Council
 - iii. Hunters Hill Council
 - iv. Kyogle Council
 - v. Narromine Shire Council
 - vi. Northern Beaches Council
 - vii. Richmond Valley Council
 - viii. Shellharbour City Council
 - ix. Wollongong City Council
 - x. Bathurst Regional Council
 - xi. Bega Valley Shire Council
 - xii. Parkes Shire Council
 - xiii. Blacktown City Council
 - xiv. Oberon Council

This Order applies from 25 October 2019.

Dated 18 October 2019

Jim Betts Planning Secretary Department of Planning and Environment

(n2019-3294)

PROTECTION OF THE ENVIRONMENT OPERATIONS (WASTE) REGULATION 2014

Notice to vary notice under Clause 21A: Variation of notice of approved scheduled waste facilities and other requirements for levy exempt mixed waste organic outputs

I, Tracy Mackey, Chief Executive Officer of the Environment Protection Authority (EPA), on behalf of the EPA, by this notice vary the notice under clause 21A of the *Protection of the Environment Operations (Waste) Regulation 2014* (Waste Regulation) on page 8048 of Government Gazette No 114 of 2 November 2018 (as varied by the notice on page 4131 of Government Gazette No 109 of 20 September 2019) by deleting the table on page 8048 and replacing it with the following table:

Entity operating approved scheduled waste facility	Approved scheduled waste facility	Limit on the amount of Mixed Waste Organic Outputs processed by the approved scheduled waste facility that is exempt from the calculation of contributions payable under s 88 of the Protection of the Environment Operations Act 1997
Biomass Solutions (Coffs Harbour) Pty Ltd (ACN: 101 675 165)	Englands Road Coffs Harbour NSW 2450 (Lot 31 DP1090175)	22,026
Suez Recycling and Recovery Pty Ltd (ACN: 002 902 650)	1725 Elizabeth Drive Kemps Creek NSW 2178 (Part Lot 740 DP810111)	32,000
Suez Recycling and Recovery (Port Stephens) Group Pty Ltd (ACN: 071 096 421)	330 Newline Road Raymond Terrace NSW 2324 (Lot 31 DP1090175)	20,000
Veolia Environmental Services (Australia) Pty Ltd (ACN: 051 316 584)	619 Collector Road Tarago NSW 2580 (Lot 69 DP754919)	46,666
Eastern Creek Operations Pty Ltd (ACN: 105 104 087)	Wallgrove Road Eastern Creek NSW 2766 (Lot 10 DP1048435)	119,333

Dated 29 October 2019

Tracy Mackey Chief Executive Officer Environment Protection Authority

(n2019-3295)

Roads and Maritime Notices

MARINE SAFETY ACT 1998

MARINE NOTICE

Section 12 (2)

REGULATION OF VESSELS – EXCLUSION ZONE

Location

Tweed River, Tweed Heads – within a 200m buoyed course inside Jack Evans Boat Harbour.

Duration

8:00 am to 4:00 pm — Sunday, 3 November 2019

Detail

A Dragon Boat race will be conducted on the waters of the Tweed River at the location specified above. There will be support vessels on the water to manage the event.

An **EXCLUSION ZONE** is specified during the event, which will be marked by buoys at the location above.

No unauthorised vessels may enter the exclusion zone between the specified times.

Penalties may apply (section 12 (5) – Marine Safety Act 1998)

For full details visit the Roads and Maritime Services website – www.rms.nsw.gov.au/maritime

Marine Notice NH1998

Date: 24 October 2019

Rod McDonagh

Manager Operations North

Delegate

(n2019-3296)

MARINE SAFETY ACT 1998

MARINE NOTICE

Section 12(2)

REGULATION OF VESSELS – EXCLUSION ZONE

Location

Hawkesbury River, Windsor Reach – the entire width of the river between Windsor Bridge and the furthest downstream end of Windsor Reach.

Duration

9:00am to 5:00pm on the following days:

- Sunday, 10 November 2019
- Sunday, 8 December 2019
- Sunday, 9 February 2020
- Sunday, 8 March 2020
- Sunday, 5 April 2020
- Sunday, 5 July 2020, and
- Sunday, 9 August 2020.

Detail

Competitive power boat races will be conducted on the navigable waters of the Hawkesbury River at the location specified above, involving the use of high speed power vessels which will be active in the area during the above times, presenting a significant potential hazard to other waterway users.

An **EXCLUSION ZONE** is specified during the event which will be marked by the presence of control vessels on the perimeter.

Unauthorised vessels and persons are strictly prohibited from entering the exclusion zone.

Penalties may apply (section 12(5) – Marine Safety Act 1998)

For full details visit the Roads and Maritime Services website - www.rms.nsw.gov.au/maritime

Marine Notice: SY1930 Date: 14 October 2019

Damian Logue A/Principal Manager

Delegate

(n2019-3297)

MARINE SAFETY ACT 1998

MARINE NOTICE

Section 12(2)

REGULATION OF VESSELS - EXCLUSION ZONE

Location

Tuggerah Lake, The Entrance – adjacent to Memorial Park.

Duration

8:45pm to 9:45pm on the following dates:

- Saturday 9 November 2019;
- Tuesday 24 December 2019;
- Tuesday 31 December 2019; and
- Sunday 26 January 2020.

Detail

Fireworks displays will be conducted over the navigable waters of Tuggerah Lake, at the location specified above. Fireworks will be launched from a fireworks barge anchored at the above location. The area directly around this firing position may be dangerous and hazardous while fireworks are being launched.

An **EXCLUSION ZONE** is specified during the event. The zone will be indicated by the presence of control vessels which will be stationed on the perimeter forming a 150 metre zone around the firing barge. Unauthorised vessels and persons are strictly prohibited from entering the exclusion zone.

Penalties may apply (section 12(5) – Marine Safety Act 1998)

For full details visit the Roads and Maritime Services website – www.rms.nsw.gov.au/maritime

Marine Notices: SY1915, SY1916, SY1917, SY2001

Date: 25 October 2019

Nick Dinham

Manager Operations

Delegate

(n2019-3298)

MARINE SAFETY ACT 1998

MARINE NOTICE

Section 12(2)

REGULATION OF VESSELS – EXCLUSION ZONE

Location

Cockle Bay, Lake Macquarie – adjacent to Teralba Sailing Club, Booragul.

Duration

9.00am to 4.00pm - Sunday 3 November 2019.

Detail

Competitive inflatable boat races will be conducted on the navigable waters of Cockle Bay, Lake Macquarie at the location specified above.

An **EXCLUSION ZONE** is specified during the event, which will be marked by buoys and patrolled by control vessels on the perimeter.

Unauthorised vessels and persons are strictly prohibited from entering the exclusion zone.

Penalties may apply (Section 12(5) – Marine Safety Act 1998)

For full details visit the Roads and Maritime Services website – www.rms.nsw.gov.au/maritime

Marine Notice NH19120

Date: 28 October 2019

Mike Baldwin

Manager Operations Hunter

Delegate

(n2019-3299)

MARINE SAFETY ACT 1998

MARINE NOTICE

Section 12(2)

REGULATION OF VESSELS – EXCLUSION ZONE AND SPECIAL RESTRICTIONS

Location

Murray River and Darling River – the entire width of the river between the townships of Mildura (Victoria) and Wentworth (NSW) at the following locations:

- 8.00am to 2.00pm Saturday, 2 November 2019 the Murray River between the 884km river marker (downstream of the Mildura Lock) downstream to the Wentworth Weir, and junction of the Murray and Darling Rivers, and upstream on the Darling River to the 4km river marker
- 2.00pm to 7.00pm Saturday, 2 November 2019 on the Murray River between the 856km river marker (1km upstream of the Coomealla boat ramp) downstream to the Wentworth Weir, and junction of the Murray and Darling Rivers, and upstream on the Darling River to the 4km river marker
- 8.00am to 7.00pm Sunday, 3 November 2019 the Murray River between the 884km river marker (downstream of the Mildura Lock) downstream to the Wentworth Weir, and junction of the Murray and Darling Rivers, and upstream on the Darling River to the 4km river marker.

Duration

8.00am to 7.00pm Saturday, 2 November 2019 and Sunday, 3 November 2019.

Detail

Competitive ski racing will be conducted on the navigable waters of the Murray River as specified above.

The event will involve the use of high speed power vessels, persons being towed at speed using tow-lines and persons in the water from time to time – presenting a significant potential hazard to other waterway users.

An **EXCLUSION ZONE** is specified during the event and will comprise the full width of the Murray River between the locations detailed on the respective days above. The area will be marked by buoys and patrolled by control vessels. Unauthorised vessels and persons are prohibited from entering the exclusion zone during the times specified above.

Special Restrictions

Pursuant to section 12(3) of the *Marine Safety Act 1998*, for the duration of the event, special restrictions are imposed on all vessels moored or anchored within the exclusion zone whilst it is in force. The special restrictions are as follows:

- Vessels moored or secured to the riverbank within the area must remain at their position and MUST NOT be operated during the event.
- All vessels moored or secured to the river bank within the area are required to be moored in a safe location well away from river bends and corners.

 All vessels that are not moored or secured to the riverbank (e.g. merely anchored) are to be moored or secured in accordance with the directions of an authorised officer or event official for the duration of the event.

Penalties may apply (section 12(5) – Marine Safety Act 1998)

For full details visit the Roads and Maritime Services website - www.rms.nsw.gov.au/maritime

Marine Notice: SO1952 Date: 29 October 2019

Andy Robertson

A/Manager Operations South

Delegate

(n2019-3300)

MARINE SAFETY ACT 1998

MARINE NOTICE

Section 12(2)

REGULATION OF VESSELS - EXCLUSION ZONE

Location

Nepean River – entire width of the river from the M4 Motorway Bridge, Regentville to the Penrith Weir, Penrith.

Duration

From 12.00am (midnight) Friday, 1 November 2019 to 12.00am (midnight) Saturday, 2 November 2019

Detail

A community Festival will be conducted on the navigable waters of the Nepean River at the location specified above. It will involve dragon boating, stand up boards, canoeing and kayaking events with people in the water from time to time, presenting a significant hazard to other waterway users.

An **EXCLUSION ZONE** is specified during the event at the above location, which will be marked by the presence of control vessels stationed on the boundaries.

Unauthorised vessels and persons are strictly prohibited from entering the exclusion zone, which will be patrolled by safety vessels.

Penalties may apply (section 12(5) – Marine Safety Act 1998)

For full details visit the Roads and Maritime Services website - www.rms.nsw.gov.au/maritime

Marine Notice: SY1936 Date: 30 October 2019

Nick Dinham Manager Operations

Delegate

(n2019-3301)

MARINE SAFETY ACT 1998

MARINE NOTICE

Section 12(2)

REGULATION OF VESSELS – EXCLUSION ZONE

Location

Lake Mulwala - Lake Mulwala Lagoon, adjacent to the Lake Mulwala Ski Club and Lake Mulwala Holiday Park.

Duration

12.00pm to 8.30pm on the following days:

• November 2019: Friday 1, Friday 8, Sunday 10, Friday 15, Sunday 17, Friday 22, Sunday 24, Friday 29

- December 2019: Sunday 1, Friday 6, Sunday 8, Friday 13, Sunday 15, Monday 16, Tuesday 17, Wednesday 18, Thursday 19, Friday 20, Saturday 22, Friday 27, Saturday 28, Monday 30
- January 2020: Thursday 2, Tuesday 7, Friday 10, Saturday 11, Tuesday 14, Friday 17, Saturday 18, Tuesday 21, Friday 24, Saturday 25
- March 2020: Tuesday 3, Thursday 5, Friday 6, Saturday 7, Wednesday 18 and Thursday 19

Detail

Waterski training and events will be conducted on the waters of Lake Mulwala at the location specified above.

The events will involve the use of powered vessels, persons being towed at speed using tow lines and the possibility of persons in the water from time to time, presenting a potential hazard to other waterway users.

An EXCLUSION ZONE is specified during the event. The zone will comprise waters within the lagoon and will be indicated by the presence of safety craft and control vessels which will be stationed at the entrance to the lagoon.

Unauthorised vessels and persons are strictly prohibited from entering the exclusion zone.

Penalties may apply (section 12(5) – Marine Safety Act 1998)

For full details visit the Roads and Maritime Services website – www.rms.nsw.gov.au/maritime

Marine Notice: SO1954 Date: 29 October 2019

Andy Robertson

A/Manager Operations South

Delegate

(n2019-3302)

ROAD TRANSPORT ACT 2013

ROADS AND MARTIME SERVICES ORDER - RANDWICK SPECIAL TOW-AWAY AREA

Section 143

Road Transport Act 2013

By this Order, pursuant to section 143 of the Road Transport Act 2013, I, Paul McNeill, Acting Director Network Integration SE Precinct, a delegate of Roads and Maritime Services, establish a special tow-away area:

- As depicted in the diagram in Part 1 of Schedule 1 to this Order and bounded by the roads listed in Part 2 of Schedule 1 to this Order; and
- From 1 December 2019 until revoked; and (ii)
- Which does not apply to a vehicle standing lawfully in the area.

This special tow-away area may be referred to as the 'Randwick special tow-away area'.

Dated this 4th day of October 2019.

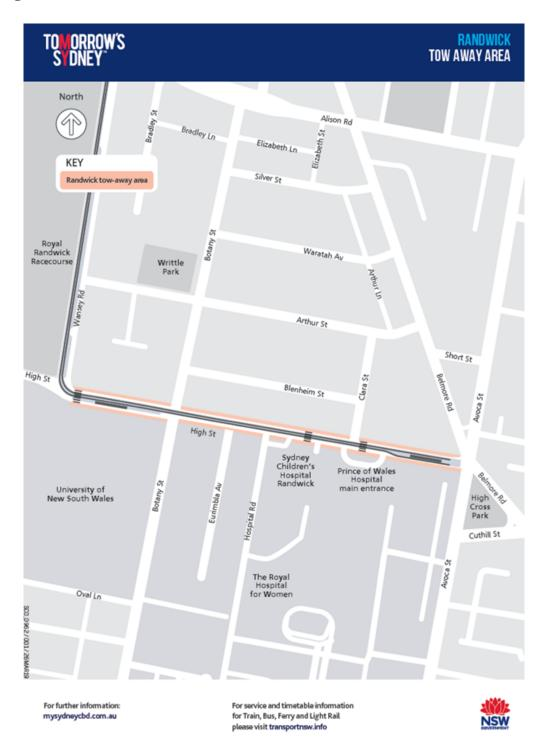
P McNeill

Acting Director Network Integration SE Precinct

Roads and Maritime Services

SCHEDULE 1

Part 1 – diagram



Part 2 – list of roads bounding the Randwick special tow-away area

The **Randwick special tow-away area** is the area bounded by the roads or lines listed below. Except as indicated, each road forms part of the area.

List of roads:

High Street from Wansey Road to the intersection Avoca Street and Belmore Road

(n2019-3303)

ROAD TRANSPORT ACT 2013

ROADS AND MARITIME SERVICES

ORDER - SYDNEY CBD SPECIAL TOW-AWAY AREA

Section 143

Road Transport Act 2013

By this Order, pursuant to section 143 of the *Road Transport Act 2013*, I, Paul McNeill, Acting Director Network Integration SE Precinct, a delegate of Roads and Maritime Services, establish a special tow-away area:

- (i) As depicted in the diagram in Part 1 of Schedule 1 to this Order and bounded by the roads listed in Part 2 of Schedule 1 to this Order; and
- (ii) From 1 December 2019 until revoked; and
- (iii) Which does not apply to a vehicle standing lawfully in the area.

This special tow-away area may be referred to as the 'Sydney CBD special tow-away area'.

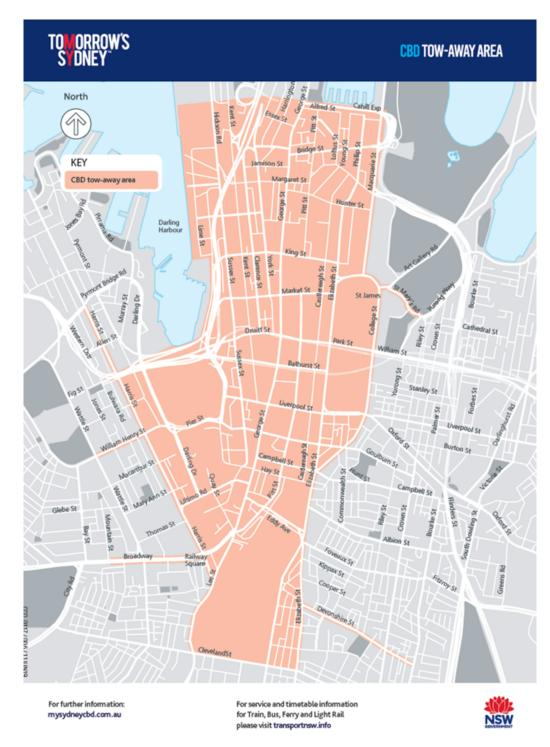
Revocation

This Order revokes and replaces the Order made on 2 October 2015 for the Sydney CBD special tow-away area. Dated this 4th day of October 2019.

P McNeill Acting Director Network Integration SE Precinct Roads and Maritime Services

SCHEDULE 1

Part 1 – diagram depicting Sydney CBD special tow-away area



Part 2 – list of roads bounding the Sydney CBD special tow-away area

The **Sydney CBD special tow-away area** is the area bounded by the roads or lines listed below. Except as indicated, each road forms part of the area.

List of roads:

- Cleveland St from Elizabeth St to Abercrombie St forms part of the boundary but is not part of the area
- Regent Street St from Cleveland St to Lee St
- Regent Street from Lee Street to Broadway
- Broadway along its length from Regent St to Mountain St as a projection from the remainder of the area

- Harris Street from Broadway to Fig St, William Henry Street from Wattle St to Pier St as a projection from the remainder of the area
- Harris St along its length from Fig St to Pyrmont Bridge Rd as a projection from the remainder of the area
- Fig St from Harris St to the point of its intersection with the Western Distributor Freeway forms part of the boundary but is not part of the area
- The Western Distributor Freeway from its intersection with Fig St to the point where it crosses above Wheat Rd forms part of the boundary but is not part of the area
- Wheat Rd from the point where the Western Distributor Freeway crosses above it to Shelley Rd
- Shelley Rd from Wheat Rd to King St
- King St from Shelley Rd, across Lime St and along a line to the Promenade on Darling Harbour
- The Promenade on Darling Harbour northwards from King St to a point level with High St along its East-West reach where it meets the base of the Agar Steps at the intersection with Kent St
- The line drawn from the Promenade on Darling Harbour to a point level with High St and along its East-West reach where it meets the base of the Agar Steps at the intersection with Kent St
- The Agar Steps from Kent St to Upper Fort St
- The line from the Agar Steps at the intersection with Upper Fort St to the Cahill Expressway where it crosses above Harrington St forms part of the boundary but is not part of the area
- The Cahill Expressway from Harrington St to the point where it crosses above Macquarie St part of the boundary but not the area
- Macquarie St from the point where the Cahill Expressway crosses above it to Prince Albert Rd
- Prince Albert Rd from Macquarie St to College St
- St Marys Road along its length from College Street to Yurong Parkway
- College St from Prince Albert Rd to Liverpool St
- Wentworth Avenue from Liverpool St to Elizabeth St
- Elizabeth St from Wentworth St to Cleveland St
- Devonshire Street from Elizabeth St to Bourke St as a projection from the remainder of the area

(n2019-3304)

ROADS AND MARITIME SERVICES

NSW LIGHT VEHICLE AGRICULTURAL AND LOAD EXEMPTION ORDER 2019

I, Roger Weeks, Director Compliance, Delegate of Roads and Maritime Services, pursuant to clause 50M of the *Road Transport (General) Regulation 2013 (NSW)* and clause 11E of Schedule 2 of the *Road Transport (Vehicle Registration) Regulation 2017 (NSW)*, make the following Order.

Roger Weeks Director Compliance

Dated, this Wednesday 30th day of October 2019

PART 1 - PRELIMINARY

Explanatory note:

The object of this Order is to exempt light vehicles and light combinations (and persons driving them) used for agricultural and load carrying purposes (including carrying a sailing boat or yacht) from the application of particular provisions of the *Road Transport (General) Regulation 2013* (NSW) and Schedule 2 of the *Road Transport (Vehicle Registration) Regulation 2017* (NSW).

This Order is made under clause 50M of the *Road Transport (General) Regulation* 2013 (NSW) and clause 11E of Schedule 2 of the *Road Transport (Vehicle Registration) Regulation 2017 (NSW)*.

1 Name of Order

This Order is the *Light Vehicle Agricultural and Load Exemption Order* 2019

2 Commencement

This Order has effect on and from publication in the NSW Government Gazette.

3 Effect

This Order remains in force up to and including 30 October 2024 unless it is revoked earlier.

4 Interpretation

Words and expressions used in this Order have the same meaning as in the *Road Transport Act 2013* (NSW) unless otherwise stated.

1

5 Definitions

In this Order:

agricultural combination means a combination consisting of at least 1 agricultural vehicle.

agricultural implement means a vehicle without its own automotive power, built to perform agricultural tasks.

agricultural machine means a machine with its own automotive power, built to perform agricultural tasks.

agricultural vehicle means an agricultural implement or agricultural machine.

Forward Projection means:

- a) in relation to all vehicles and combinations to which this Order applies, except vehicles and combinations carrying an indivisible item which is a sailing boat or yacht, means projection in front of the headlights of the vehicle; and
- b) in relation to vehicles and combinations carrying an indivisible item which is a sailing boat or yacht, means projection of the sailing boat or yacht beyond the front of the trailer.

indivisible item means an item that cannot be divided without extreme effort, expense or risk of damage to it and which cannot be carried on a vehicle without exceeding a width limit applying to the vehicle; and in the case of a sailing boat or yacht includes its equipment.

Limited Access Location means a road, area or zone where travel by a vehicle is not permitted unless the vehicle complies with the conditions specified for that particular road, area or zone.

major road means any of the following:

- (a) a main road,
- (b) a highway,
- (c) a freeway,
- (d) a controlled access road,
- (e) a secondary road,
- (f) a tourist road,
- (g) a tollway,
- (h) a transit way,
- (i) a State work.

NSW Urban Zone means the routes and zones which Roads and Maritime Services has identified as the NSW Urban Zone in the notice titled 'Notice of Suitable Routes and Areas - Travel Times, Zones and Travel Conditions – Load Carrying Vehicles' and the 'notice of suitable routes and areas – Travel Times, Zones and Travel Conditions – Agricultural Vehicles as published on its website.

NSW Eastern Zone means the routes and zones which Roads and Maritime Services has identified as the NSW Eastern Zone in the notice titled 'Notice of

Suitable Routes and Areas - Travel Times, Zones and Travel Conditions – Agricultural Vehicles' as published on its website.

NSW Western Zone means the routes and zones which Roads and Maritime Services has identified as the NSW Western Zone in the notice titled 'Notice of Suitable Routes and Areas - Travel Times, Zones and Travel Conditions – Agricultural Vehicles' as published on its website.

NSW Regional Zone means the routes and zones which Roads and Maritime Services has identified as the NSW Regional Zone in the notice titled 'Notice of Suitable Routes and Areas - Travel Times, Zones and Travel Conditions – Load Carrying Vehicles' as published on its website.

pilot vehicle means a motor vehicle that accompanies an oversize vehicle to warn other road users of the oversize vehicle's presence.

rear marking plate means a plate that:

- (a) warns other road users that the vehicle to which the plate is attached is an oversize vehicle: and
- (b) complies with 'Vehicle Standards Bulletin VSB12— *National Code of Practice Rear Marking Plates*' published by the National Heavy Vehicle Regulator.

Rear Overhang has the definition provided in the Road Transport (Vehicle Registration) Regulation 2017 (NSW).

Rear Overhang Load means the distance between the rear overhang line (as that term is defined in the *Road Transport (Vehicle Registration)* Regulation 2017 (NSW)) and the extreme rear of the sailing boat or yacht including any of its equipment.

Safe parking area means an area at which vehicles to which this Order applies may be parked lawfully and safely.

PART 2 – APPLICATION of ORDER

6 Vehicles to which this Order applies

- 6.1 This Order applies to a light vehicle or a light combination which is or includes:
 - a) an agricultural vehicle, or
 - b) a vehicle designed to carry and carrying an indivisible item;

that alone or together with any load exceeds a dimension limit described in the Road Transport (General) Regulation 2013 (NSW) or Schedule 2 of the Road Transport (Vehicle Registration) Regulation 2017 (NSW).

Note 6.1(a): references to "a vehicle or combination" within this Order, means a vehicle or combination to which this Order applies unless otherwise specified.

Note 6.1(b): the total mass of all the vehicles constituting a light combination may exceed 4.5 tonnes provided that none of the individual vehicles in the light combination has a Gross Vehicle Mass (GVM) that exceeds 4.5 tonnes.

Note 6.1(c): this Order contains requirements for pilot vehicles.

7 Vehicles to which this Order does not apply

7.1 This Order does not apply to heavy vehicles as defined in the *Heavy Vehicle National Law* (NSW).

Note: heavy vehicle means a vehicle with a GVM or an Aggregate Trailer Mass (ATM) of more than 4.5 tonnes, including a combination consisting of at least one vehicle with a GVM or ATM of more than 4.5 tonnes.

PART 3 – DECLARATION

8 Declaration

- 8.1 The following dimension limits are declared not to apply to a vehicle or combination (or person driving any such vehicle or combination) that complies with the operating conditions of this Order:
 - (a) the requirements of clauses 61, 63, 64 and 66 of Schedule 2 of the *Road Transport (Vehicle Registration) Regulation 2017*; and
 - (b) clause 50L(1) of the Road Transport (General) Regulation 2013.

9 Routes and zones of operation

9.1 A vehicle or combination operating under this Order may only use the routes and travel in the zones, including the Limited Access Zones, that Roads and Maritime Services has identified, by notice titled 'notice of suitable routes and areas' published on its website as suitable for use at the times specified and in the manner of travel specified for the type of vehicle or combination concerned.

PART 4 – DIMENSION LIMITS

10 Dimension limits

10.1 A vehicle that complies with the operating conditions of this Order must comply with the dimension limits stated in Table 1.

Note: Other than as specified in this Order, a vehicle or combination must comply with the provisions of the *Road Transport (General) Regulation 2013* (NSW) and the *Road Transport (Vehicle Registration) Regulation 2017* (NSW).

Table 1: Maximum Overall Dimension Limits

	Table 1: Maximum Overall Dimension Limits					
Item	Vehicle	Height (metres)	Width (metres)	Length (metres)	Rear Overhang Limit (metres)	Forward Projection (metres)
1	Agricultural machine (single vehicle) travelling in the NSW Eastern or NSW Urban Zone	4.3	5.0	12.5	4.5	Nil
2	Agricultural machine (single vehicle) travelling in the NSW Western Zone	4.3	6.0	12.5	4.5	Nil
3	Agricultural combination travelling in the NSW Eastern or NSW Urban Zone	4.3	5.0	25.0	4.5	Nil
4	Agricultural combination travelling in the NSW Western Zone	4.3	6.0	25.0	4.5	Nil
5	Agricultural combination consisting of a grain auger – travelling in the NSW Urban zone	4.3	3.0	23.0	The lesser of; 5.5 or 53% of the auger length or	Nil
6	Agricultural combination consisting of a grain auger – travelling in the NSW Eastern Zone	4.3	3.5	25.0	The lesser of; 9.0 or 53% of the auger length	Nil
7	Agricultural combination consisting of a grain auger – travelling in the NSW Western	4.3	3.5	25.0	The lesser of; 10.0 or 53% of the auger length	Nil

	Zone					
8	Single light vehicle carrying an indivisible item (non- agricultural)	4.3	3.5	12.5	The lesser of; 3.7 or 60% of the distance between the centre of the front axle and the rear overhang line	Nil
9	Light vehicle combination carrying an indivisible item (non- agricultural)	4.3	3.5	19.0	The lesser of; 3.7 or 60% of the distance between the centre of the front axle and the rear overhang line	Nil
10	Light vehicle or combination carrying an indivisible item that is a sailing boat or yacht	4.3	For any part of the load projecting beyond the rear of the trailer of a combination, 2 Otherwise, 3.5	19.0 for a combinati on or 12.5 for a vehicle	When carrying a sailing boat or yacht, the Rear Overhang Load, 5. Otherwise, 3.7	1.2

PART 5 – OPERATING CONDITIONS

11 Making a vehicle smaller

- 11.1 A vehicle or combination without a load must be reduced to its smallest practicable dimensions, with any booms fully retracted.
- 11.2 The projection from the rear of a vehicle or combination must be minimised as far as practicable.

12 Warning devices for oversize vehicles

- 12.1 Clause 12 does not apply to a vehicle or combination carrying an indivisible item that is a sailing boat or yacht.
- 12.2 A vehicle or combination, alone or together with any load, that is wider than 2.5m must have:
 - (a) one warning sign attached to the front of the vehicle, and
 - (b) one warning sign attached to the rear of the vehicle or, if it is carrying a rear-projecting load, to the rear of the load; and
 - (c) 4 brightly coloured red, red and yellow, or yellow flags, each at least 450mm by 450mm, fixed as follows:

- (i) a flag must be attached at each side of the front of the vehicle or, if a load projects from the front of the vehicle, at each side of the front of the load;
- (ii) a flag must be fixed at each side of the rear of the vehicle or, if a load projects from the rear of the vehicle, at each side of the rear of the load.
- 12.3 A light vehicle or light combination, together with its load, is not wider than 2.5m, and whose length is more than 22m, must have a warning sign attached to the rear of the vehicle or, if a load projects from the rear of the vehicle, to the rear of the load.
- 12.4 After sunrise and before sunset, a vehicle or combination must display a warning light if the vehicle, together with any load, is wider than 3.0m.
- 12.5 A warning sign must be displayed on the left and right sides of any rigid projection extending more than 1.2m in front of the body of a vehicle or combination.
- 12.6 The warning lights and signs must comply with the requirements set out in Part 3 of Schedule 8 of the *Heavy Vehicle (Mass, Dimension and Loading) National Regulation* (NSW).

13 Additional warning devices for agricultural vehicles or combinations

- 13.1 An agricultural vehicle or agricultural combination wider than 2.5m, or an agricultural combination longer than 22m, must have a warning light attached to its highest practicable point when it is on a major road.
- 13.2 A warning sign must be attached to the rear of an agricultural implement being towed by a tractor.

14 Travelling at night or in low visibility

- 14.1 A vehicle or combination which is or includes an agricultural vehicle may not travel between sunset and sunrise.
- 14.2 A vehicle or combination wider than 2.5m which is carrying an indivisible item or any load, and which is not or does not include an agricultural vehicle:
 - (a) Is not permitted to travel between sunset and midnight; and
 - (b) Is only permitted to travel between midnight and sunrise in the NSW Urban Zone and the NSW Regional Zone:
 - (i) on routes and areas determined by Roads and Maritime Services to be suitable and published in the relevant notice on its website;
 - (ii) if the vehicle or combination does not exceed 2.7m in width; and
 - (iii) if the vehicle or combination exceeds 2.7m in width but does not exceed 3.5m in width, it must be accompanied by at least one pilot vehicle.
- 14.3 Despite clauses 14.1 and 14.2, where travel commenced before sunset and sunset occurs during the journey, the operator is permitted to continue to travel for a distance not exceeding 10 kilometres for the sole purpose of stopping at a safe parking area.
- 14.4 A vehicle to which this Order applies may not travel if, due to circumstances such as fog, heavy rain, smoke or other conditions visibility is less than 250m.
- 14.5 If a vehicle or combination is already travelling when visibility is reduced to the level described in clause 14.4, the driver must drive the vehicle into the nearest

safe parking area, and wait until visibility improves beyond that level before continuing to travel.

15 Additional warning devices at night

- 15.1 Clause 15 does not apply to:
 - (a) a vehicle or combination carrying an indivisible item that is a sailing boat or yacht; or
 - (b) an agricultural vehicle or combination.
- 15.2 Between sunset and sunrise, an oversize vehicle or combination must display:
 - (a) lights showing yellow to the front and red to the rear (known as **side markers**) no more than 2.0m apart along both sides of the vehicle and along any front or rear projection, and
 - (b) two red lights (known as *rear markers*) fixed to the rear of any rearprojecting load, within 400mm of each side of the load, and at least 1 metre but not more than 2.1m above the ground, and
 - (c) a warning light if the vehicle or combination, together with any load, is wider than 2.5m.

16 Headlights

- 16.1 A vehicle or the towing vehicle in a combination must have its low-beam headlights on while travelling between sunrise and sunset.
- 16.2 A vehicle or combination that has fitted to it daytime running lights may use the daytime running lights instead of headlights during the day time.

17 Allowing other vehicles to overtake

- 17.1 This clause applies if there is no separate lane for overtaking traffic.
- 17.2 If traffic banks up behind a vehicle or combination to which this Order applies, its operator must move it to the side of the road, and if necessary, stop as soon as it is safe to do so to allow following vehicles to overtake.

18 Assessing Routes

- 18.1 A vehicle or combination must not be driven along a route if to do so would be likely to cause:
 - (a) disruption to telecommunication, electricity, rail, gas, water or sewage services (relevant services);
 - (b) damage to a road (including a bridge), structure, rail crossing or tree (relevant property).
- 18.2 Clause 18.1 does not apply if the entity responsible for the relevant services or relevant property has given permission for the vehicle or combination to travel along the route and the vehicle or combination is driven in accordance with the permission.

19 Carrying goods in addition to an indivisible item

- 19.1 A vehicle or combination must not carry more than 1 indivisible item unless:
 - (a) the vehicle together with its load complies with this Order and the Gross Combination Mass (GCM) does not exceed 4.5 tonnes; and
 - (b) the vehicle carrying more than 1 indivisible item does not cause the vehicle together with its load to exceed a dimension requirement that

- would not be exceeded if the vehicle carried only 1 of the indivisible items.
- 19.2 A load-carrying vehicle carrying 1 or more indivisible items must not carry any other goods unless:
 - (a) the vehicle together with its load complies with this Order and the GCM does not exceed 4.5 tonnes; and
 - (b) the other goods are contained within the limits set by this order and the road transport legislation.
- 19.3 Despite clause 19.2 above, a vehicle or combination may also carry equipment, tools, substances or detached parts to be used in conjunction with the vehicle being carried.
- 19.4 A vehicle or combination carrying a sailing boat or yacht must not carry more than one indivisible item of that kind during any one journey.

20 Agricultural vehicles not to use freeways

20.1 An oversize agricultural vehicle or combination must not be driven on a freeway.

21 Agricultural implements not to carry loads

21.1 An agricultural implement must not carry a load or passengers.

22 Speed limits for agricultural implements without brakes

- 22.1 An agricultural implement without brakes must not be towed at a speed greater than the lesser of:
 - (a) 20 km/h less than the speed limit applying to the section of road on which the implement is travelling, and
 - (b) 50 km/h.

23 Restriction on towing other vehicles

23.1 An agricultural implement, agricultural machine or a vehicle carrying an indivisible item must not tow another vehicle.

24 Use of pilot vehicle

- 24.1 Subject to any additional travel conditions published in accordance with clause 9 of this Order, an agricultural vehicle and agricultural combination of a width described in Table 2 must be accompanied by a pilot vehicle as stated in Table 2
- 24.2 An agricultural vehicle or agricultural combination that is travelling less than 500m is not required to comply with Table 2 or Table 3.
- 24.3 Subject to any additional travel conditions published in accordance with clause 9 of this Order, a grain auger combination of a width and/or rear overhang described in Table 3 must be accompanied by a pilot vehicle as stated in Table 3.

Table 2: requirements for pilot vehicles for agricultural vehicles and combinations

Area of operation	Wider than 3.7m but not wider than 4.5m	Wider than 4.5m but not wider than 6m
-------------------	---	---

If the terrain limits a clear view of approaching traffic to less than 500 m	1 pilot vehicle	2 pilot vehicles
A major road	1 pilot vehicle	2 pilot vehicles
If there is a clear view of approaching traffic for at least 500 m, but not on a major road	nil	1 pilot vehicle

Table 3: requirements for pilot vehicles for grain auger combinations

Area of operation	Rear overhang exceeds 5.5m	Rear overhang exceeds 7 and/or width exceeds 3m	Rear overhang exceeds 9m
NSW Urban Zone	1 pilot vehicle	N/A	N/A
NSW Eastern Zone	nil	1 pilot vehicle	N/A
NSW Western Zone	nil	nil	1 pilot vehicle

25 Operating conditions for pilot vehicles

- 25.1 This clause 25 applies if:
 - (a) an agricultural vehicle or agricultural combination must be accompanied by a pilot vehicle as set out in Table 2 or 3 above; or
 - (b) a vehicle or combination is required to be accompanied by a pilot vehicle for travel on a route or zone specified in a notice titled 'notice of suitable routes and areas' published on the Roads and Maritime Services website as per clause 9.1,.
- 25.2 A pilot vehicle must be a light vehicle with at least 4 wheels.
- 25.3 A pilot vehicle must have a warning sign attached to its roof.
- 25.4 Both faces of a warning sign on a pilot vehicle must show:
 - (a) the word 'OVERSIZE', in black capital letters at least 200mm high, and complying with AS 1744 'Forms of Letters and Numerals for Road Signs', in typeface Series C(N); and
 - (b) the words 'LOAD AHEAD', in black capital letters at least 100mm high, and complying with AS 1744 'Forms of Letters and Numerals for Road Signs', in typeface Series D(N).

Note: AS 1744 'Forms of Letters and Numerals for Road Signs' may be purchased from Standards Australia.

- 25.5 The bottom of the letters of the word 'OVERSIZE' must be at least 300mm from the bottom of the warning sign and the bottom of the letters of the words 'LOAD AHEAD' must be at least 100mm from the bottom of the warning sign.
- 25.6 A pilot vehicle must only have a warning light attached:
 - (a) above or below the warning sign; or
 - (b) at each side of the warning sign.
- 25.7 A warning light attached to a pilot vehicle, when switched on, must:
 - (a) be a yellow coloured light of rotating and flashing effect; and
 - (b) flash between 120 and 200 times a minute; and

10

- (c) have a power of at least:
 - (i) if LED technology is used; 25W; or
 - (ii) if another technology is used; 55W; and
- (d) not be a strobe light.
- 25.8 The low-beam headlights on a pilot vehicle must be switched on when it is accompanying a vehicle during the daytime.
- 25.9 A pilot vehicle must not tow a trailer or carry goods, but it may carry equipment or substances for use in connection with the vehicle or combination that it is accompanying or for restraining a load on that vehicle or combination.
- 25.10If 1 pilot vehicle accompanies a vehicle or combination, the pilot vehicle must travel:
 - (a) behind the vehicle or combination if they are on a divided road; or
 - (b) in front of the vehicle or combination if they are on a road that is not divided.
- 25.11 If 2 pilot vehicles accompany a vehicle or combination, 1 pilot vehicle must travel in front of the vehicle or combination, and the other behind it.
- 25.12A pilot vehicle must travel far enough away from the vehicle or combination it is accompanying to give adequate warning to other road users of the presence of the vehicle or combination, taking into account traffic speed, weather, visibility and other driving conditions.

26 Additional conditions for indivisible items – sailing boats and yachts

- 26.1 A combination carrying an indivisible item that is a sailing boat or yacht:
 - (a) Must have brake and tail lights on its trailer, direction indicators, number plate lights, reflectors and a number plate. These items must be clearly visible and not obscured.
 - (b) To ensure that the items are not obscured, the brake and tail lights, indicators, reflectors and number plate and any number plate lights may be attached to:
 - (iv) A removable panel or panels constructed of wood, metal or other suitable material that can be fitted to the trailer or at the rear of the load when a sailing boat or yacht is not being carried; or
 - (v) A retractable panel or panels constructed of wood, metal or other suitable material that can be fitted to the sailing boat or yacht when it is being carried.
- 26.2 Where a vehicle or combination is carrying a sailing boat or yacht and the length of the Rear Overhang Load exceeds the Rear Overhang:
 - (a) A warning signal, such as a red flag or other suitable object, not less than 300mm square must be fitted at the extreme rear of the load.
 - (b) The warning signal, such as a flag, must be clearly visible at all times.
 - (c) At night or during adverse weather conditions, the warning signal must be a red light that can be seen for 200 meters.
- 26.3 A vehicle or combination towing a sailing boat or yacht must not travel above 90km/hr.
- 26.4 The forward projection of a sailing boat or yacht may not extend beyond the rear axle of the towing vehicle in a combination.

27 Carrying a copy of the Order and notice

- 27.1 A copy of this Order must be carried in the driving compartment of a vehicle or combination operating under this Order and must be produced in response to a request by a police officer or an authorised officer.
- 27.2 A copy of the relevant 'notice of suitable routes and areas' must be carried if the vehicle is required by this Order or in the notice to be accompanied by a pilot vehicle.

Note: This obligation may be satisfied by producing a legible electronic version of this Order and the relevant notice of suitable routes and areas.

END OF ORDER

Mining and Petroleum Notices

Pursuant to section 136 of the Mining Act 1992 and section 16 of the Petroleum (Onshore) Act 1991

NOTICE is given that the following applications have been received:

EXPLORATION LICENCE APPLICATIONS

(T19-1144)

No. 5878, PAUL SMITH AND YUMI SMITH, area of 6 units, for Group 1, dated 27 October 2019. (Coffs Harbour Mining Division).

(T19-1145)

No. 5879, OXLEY EXPLORATION PTY LTD (ACN 137 511 141), area of 12 units, for Group 1, dated 28 October 2019. (Cobar Mining Division).

(T19-1146)

No. 5880, RIMFIRE PACIFIC MINING N.L. (ACN 006 911 744), area of 40 units, for Group 1, dated 28 October 2019. (Orange Mining Division).

(T19-1147)

No. 5881, FREEPORT-MCMORAN EXPLORATION AUSTRALIA PTY LTD (ACN 626 423 845), area of 248 units, for Group 1, dated 29 October 2019. (Orange Mining Division).

(n2019-3306)

NOTICE is given that the following applications have been granted:

EXPLORATION LICENCE APPLICATIONS

(T18-1084)

No. 5692, now Exploration Licence No. 8902, TINONE RESOURCES CORP (ACN 633 332 886), Counties of Clive and Gough, Map Sheet (9238, 9239, 9338, 9339), area of 382 units, for Group 1, dated 21 October 2019, for a term until 21 October 2023.

(T18-1090)

No. 5698, now Exploration Licence No. 8903, TINONE RESOURCES CORP (ACN 633 332 886), Counties of Arrawatta, Clive and Gough, Map Sheet (9139, 9239), area of 204 units, for Group 1, dated 21 October 2019, for a term until 21 October 2023.

(T19-1062)

No. 5812, now Exploration Licence No. 8901, ARDEA EXPLORATION PTY LTD (ACN 137 889 279), County of Wellington, Map Sheet (8632, 8731, 8732), area of 120 units, for Group 1, dated 21 October 2019, for a term until 21 October 2024.

(T19-1071)

No. 5818, now Exploration Licence No. 8904, TSC EXPLORATION PTY LTD (ACN 622 780 027), County of Yancowinna, Map Sheet (7234), area of 2 units, for Group 1 and Group 2, dated 21 October 2019, for a term until 21 October 2025.

(n2019-3307)

NOTICE is given that the following applications for renewal have been received:

(EF19/28458)

Exploration Licence No. 8662, ALLOY MINERALS PTY LTD (ACN 611 918 846), area of 10 units. Application for renewal received 23 October 2019.

(EF19/28443)

Exploration Licence No. 8671, PANDA MINING PTY LTD (ACN 137 548 237), area of 106 units. Application for renewal received 23 October 2019.

(EF19/28630)

Exploration Licence No. 8675, PANDA MINING PTY LTD (ACN 137 548 237), area of 27 units. Application for renewal received 25 October 2019.

(EF19/28693)

Mining Lease No. 1457 (Act 1992), HARTLEY VALLEY COAL COMPANY PTY LTD (ACN 000 185 697), area of 185.1 hectares. Application for renewal received 28 October 2019.

(n2019-3308)

RENEWAL OF CERTAIN AUTHORITIES

Notice is given that the following authorities have been renewed:

(EF19/21704)

Exploration Licence No. 6593, EVOLUTION MINING (COWAL) PTY LIMITED (ACN 007 857 598), County of Gipps, Map Sheet (8430), area of 4 units, for a further term until 6 July 2025. Renewal effective on and from 21 October 2019.

(T19-1067)

Exploration Licence No. 6803, LASSETER GOLD PTY LTD (ACN 139 612 427), County of Yungnulgra, Map Sheet (7436), area of 53 units, for a further term until 6 June 2022. Renewal effective on and from 24 September 2019.

(EF19/20990)

Exploration Licence No. 8117, PEEL (CSP) PTY LTD (ACN 600 550 141), County of Blaxland, Map Sheet (8132), area of 25 units, for a further term until 26 June 2022. Renewal effective on and from 21 October 2019.

(EF19/20991)

Exploration Licence No. 8125, PEEL (CSP) PTY LTD (ACN 600 550 141), County of Robinson, Map Sheet (8034), area of 15 units, for a further term until 26 June 2022. Renewal effective on and from 21 October 2019.

(EF19/22581)

Exploration Licence No. 8450, PEEL MINING LIMITED (ACN 119 343 734), County of Robinson, Map Sheet (8035, 8135), area of 35 units, for a further term until 15 July 2022. Renewal effective on and from 21 October 2019.

(EF19/18069)

Mineral Lease No. 5991 (Act 1906), OMYA AUSTRALIA PTY LIMITED (ACN 001 682 533), County of Bathurst, Map Sheet (8830), area of 26.3 hectares, for a further term until 24 June 2041. Renewal effective on and from 25 June 2020.

(EF19/18075)

Private Lands Lease No. 1085 (Act 1924), OMYA AUSTRALIA PTY LIMITED (ACN 001 682 533), County of Bathurst, Map Sheet (8830), area of 3.179 hectares, for a further term until 24 June 2041. Renewal effective on and from 25 June 2020.

(EF19/18085)

Private Lands Lease No. 1157 (Act 1924), OMYA AUSTRALIA PTY LIMITED (ACN 001 682 533), County of Bathurst, Map Sheet (8830), area of 14.22 hectares, for a further term until 24 June 2041. Renewal effective on and from 25 June 2020.

(n2019-3309)

APPLICATIONS TO TRANSFER RECEIVED

Notice is given that the following applications to transfer have been received:

(EF19/28543)

LOCKSLEY HOLDINGS PTY LTD (ACN 083 912 092) has applied for approval to transfer Exploration Licence No. 8153 to KRAKATOA AUSTRALIA PTY LTD (ACN 636 907 027). Application received 24 October 2019.

(n2019-3310)

REQUESTED CANCELLATION

Notice is given that the following authorities have requested to be cancelled:

(Z16-0475)

Exploration Licence No. 7115 (Act 1992), PHOENIX VISION COAL PTY LTD (ACN 143 652 895), County of Lincoln, Map Sheet (8633), area of 500 hectares. Request for cancellation was received on 21 December 2018.

(n2019-3311)

REQUESTED CANCELLATIONS

Notice is given that the following authorities have been cancelled:

(Z16-0475)

Exploration Licence No. 7115, PHOENIX VISION COAL PTY LTD (ACN 143 652 895), County of Lincoln, Map Sheet (8633), area of 500 hectares. Cancellation took effect on 29 October 2019.

(EF19/23769)

Exploration Licence No. 8780, EVOLUTION MINING (COWAL) PTY LIMITED (ACN 007 857 598), County of Bland and County of Gipps, Map Sheet (8429, 8430), area of 79 units. Cancellation took effect on 30 October 2019.

(n2019-3312)

Crown Land Notices

1300 886 235 www.crownland.nsw.gov.au

NOTIFICATION OF DISPOSAL OF A CROWN ROAD

Section 152B Roads Act 1993

The road hereunder described has been disposed of under section 152B of the *Roads Act 1993*. In accordance with section 152H of that Act, the road comprised therein has ceased to be a Crown road and the rights of passage and access that previously existed in relation to the road are extinguished. Upon disposal, title to the land, comprising the former Crown road, is transferred to freehold.

The Hon Melinda Pavey, MP Minister for Water, Property & Housing

DESCRIPTION

Parish – Nullamanna; County – Arrawatta Land District – Inverell; LGA – Inverell

Road Disposed: Lot 56 DP 750113, Lot 1 DP 1255811

File No: 18/05938

(n2019-3313)

NOTIFICATION OF DISPOSAL OF A CROWN ROAD

Section 152B Roads Act 1993

The road hereunder described has been disposed of under section 152B of the *Roads Act 1993*. In accordance with section 152H of that Act, the road comprised therein has ceased to be a Crown road and the rights of passage and access that previously existed in relation to the road are extinguished. Upon disposal, title to the land, comprising the former Crown road, is transferred to freehold.

The Hon Melinda Pavey, MP Minister for Water, Property & Housing

DESCRIPTION

Parish – Eumur; County – Darling

Land District - Tamworth; LGA - Tamworth Regional

Road Disposed: Lot 1 DP 1256187

File No: 19/06448

(n2019-3314)

ROADS ACT 1993

ORDER

Transfer of Crown Road to a Council

In pursuance of the provisions of Section 152I of the *Roads Act 1993*, the Crown road specified in Schedule 1 is transferred to the roads authority specified in Schedule 2 hereunder as from the date of publication of this notice and as from that date the road specified in Schedule 1 ceases to be a Crown road.

The Hon Melinda Pavey, MP Minister for Water, Property and Housing

SCHEDULE 1

Parish: Kioloa
County: St Vincent
Land District: Nowra

LGA: Shoalhaven City Council

DESCRIPTION:

Crown roads known as Durras Road (pt), Mawson Street and Flinders Road (pt) in the locality of Durras North as shown by red edge on the diagram below.



SCHEDULE 2

Roads Authority: Shoalhaven City Council Council's Ref: 2921E (D18/40008)

DoI-Lands & Water Ref: 19/09404

(n2019-3315)

ROADS ACT 1993

ORDER

Transfer of Crown Road to a Council

In pursuance of the provisions of Section 152I of the *Roads Act 1993*, the Crown road specified in Schedule 1 is transferred to the roads authority specified in Schedule 2 hereunder as from the date of publication of this notice and as from that date the road specified in Schedule 1 ceases to be a Crown road.

The Hon Melinda Pavey, MP Minister for Water, Property and Housing

SCHEDULE 1

Parish: Tomerong
County: St Vincent
Land District: Nowra

LGA: Shoalhaven City Council

DESCRIPTION: Crown roads known as Watt Road, Peterson Road and Mortimer Road (pt) in the locality of

Falls Creek Bay as shown by red colour on the diagram below.



SCHEDULE 2

Roads Authority: Shoalhaven City Council Council's Ref: 2921E (D18/40008) DoI-Lands & Water Ref: 19/09600

(n2019-3316)

NOTIFICATION OF DISPOSAL OF A CROWN ROAD

Section 152B Roads Act 1993

The road hereunder described has been disposed of under section 152B of the *Roads Act 1993*. In accordance with section 152H of that Act, the road comprised therein has ceased to be a Crown road and the rights of passage and access that previously existed in relation to the road are extinguished. Upon disposal, title to the land, comprising the former Crown road, is transferred to freehold.

The Hon Melinda Pavey, MP Minister for Water, Property & Housing

DESCRIPTION

Parish – Mandolong; County – Northumberland Land District – Gosford; LGA – Lake Macquarie

Road Disposed: Lot 1 DP 1252386

File No: 17/09699

(n2019-3317)

ROADS ACT 1993

ORDER

Transfer of Crown Roads to Council

IN pursuance of the provisions of Section 152I, *Roads Act 1993*, the Crown public road specified in Schedule 1 is transferred to the Roads Authority specified in Schedule 2 hereunder, and as from the date of publication of this notice, the road specified in Schedule 1 ceases to be Crown public road.

The Hon. Melinda Jane Pavey MP Minister for Water, Property and Housing

SCHEDULE 1

Parish – Bathurst; County – Bathurst Land District – Bathurst; Locality – Bathurst Local Government Area – Bathurst Regional Council

Description: The Crown Public road known as Leena Street between Panorama Avenue and Havannah Street

SCHEDULE 2

Roads Authority: Bathurst Regional Council Council Ref: David Luck; DL:DR:25.00012 File Ref: 19/07298; W611071

(n2019-3318)

NOTIFICATION OF DISPOSAL OF A CROWN ROAD

Section 152B Roads Act 1993

The road hereunder described has been disposed of under section 152B of the *Roads Act 1993*. In accordance with section 152H of that Act, the road comprised therein has ceased to be a Crown road and the rights of passage and access that previously existed in relation to the road are extinguished. Upon disposal, title to the land, comprising the former Crown road, is transferred to freehold.

The Hon Melinda Pavey, MP Minister for Water, Property & Housing

DESCRIPTION

Parishes – Rangira, Mihi; County – Nandewar Land District – Narrabri; LGA – Narrabri

Road Disposed: Lots 1-4 DP 1249799

File No: 18/06766

(n2019-3319)

NOTIFICATION OF DISPOSAL OF A CROWN ROAD

Section 152B Roads Act 1993

The road hereunder described has been disposed of under section 152B of the *Roads Act 1993*. In accordance with section 152H of that Act, the road comprised therein has ceased to be a Crown road and the rights of passage and access that previously existed in relation to the road are extinguished. Upon disposal, title to the land, comprising the former Crown road, is transferred to freehold.

The Hon Melinda Pavey, MP Minister for Water, Property & Housing

DESCRIPTION

Parish – Waugoola; County – Bathurst Land District – Cowra; LGA – Cowra

Road Disposed: Lot 1 DP 1250414

File No: 17/00223

(n2019-3320)

NOTIFICATION OF DISPOSAL OF A CROWN ROAD

Section 152B Roads Act 1993

The road hereunder described has been disposed of under section 152B of the *Roads Act 1993*. In accordance with section 152H of that Act, the road comprised therein has ceased to be a Crown road and the rights of passage and access that previously existed in relation to the road are extinguished. Upon disposal, title to the land, comprising the former Crown road, is transferred to freehold.

The Hon Melinda Pavey, MP Minister for Water, Property & Housing

DESCRIPTION

Parish – Frazer; County – Arrawatta Land District – Inverell; LGA – Inverell

Road Disposed: Lot 1 DP 1201063

File No: AE07H59

(n2019-3321)

NOTIFICATION OF DISPOSAL OF A CROWN ROAD

Section 152B Roads Act 1993

The road hereunder described has been disposed of under section 152B of the *Roads Act 1993*. In accordance with section 152H of that Act, the road comprised therein has ceased to be a Crown road and the rights of passage and access that previously existed in relation to the road are extinguished. Upon disposal, title to the land, comprising the former Crown road, is transferred to freehold.

The Hon Melinda Pavey, MP Minister for Water, Property & Housing

DESCRIPTION

Parish – Bango; County – King Land District – Yass; LGA – Yass Valley

Road Disposed: Lot 1 DP 1255202

File No: 10/14994

(n2019-3322)

NOTIFICATION OF DISPOSAL OF A CROWN ROAD

Section 152B Roads Act 1993

The road hereunder described has been disposed of under section 152B of the *Roads Act 1993*. In accordance with section 152H of that Act, the road comprised therein has ceased to be a Crown road and the rights of passage and access that previously existed in relation to the road are extinguished. Upon disposal, title to the land, comprising the former Crown road, is transferred to freehold.

The Hon Melinda Pavey, MP Minister for Water, Property & Housing

DESCRIPTION

Parishes – Butler, St Clair; Counties – Sandon, Vernon Land District – Armidale; LGA – Armidale Regional

Road Disposed: Lot 2 DP 1208939, Lot 1 DP 1209369

File No: AE07H94

(n2019-3323)

NOTIFICATION OF DISPOSAL OF A CROWN ROAD

Section 152B Roads Act 1993

The road hereunder described has been disposed of under section 152B of the *Roads Act 1993*. In accordance with section 152H of that Act, the road comprised therein has ceased to be a Crown road and the rights of passage and access that previously existed in relation to the road are extinguished. Upon disposal, title to the land, comprising the former Crown road, is transferred to freehold.

The Hon Melinda Pavey, MP Minister for Water, Property & Housing

DESCRIPTION

Parishes - Pulganbar, Hassan, Pucka; County - Drake Land District - Grafton; LGA - Clarence Valley Road Disposed: Lot 11 DP 1242620, Lot 10 DP 1243202

File No: 17/06027

(n2019-3324)

NOTIFICATION OF DISPOSAL OF A CROWN ROAD

Section 152B Roads Act 1993

The road hereunder described has been disposed of under section 152B of the *Roads Act 1993*. In accordance with section 152H of that Act, the road comprised therein has ceased to be a Crown road and the rights of passage and access that previously existed in relation to the road are extinguished. Upon disposal, title to the land, comprising the former Crown road, is transferred to freehold.

The Hon Melinda Pavey, MP Minister for Water, Property & Housing

DESCRIPTION

Parish - Dubbleda; County - Pottinger Land District - Gunnedah; LGA - Gunnedah

Road Disposed: Lots 1-3 DP 1252346

File No: 18/05781

(n2019-3325)

NOTIFICATION OF DISPOSAL OF A CROWN ROAD

Section 152B Roads Act 1993

The road hereunder described has been disposed of under section 152B of the *Roads Act 1993*. In accordance with section 152H of that Act, the road comprised therein has ceased to be a Crown road and the rights of passage and access that previously existed in relation to the road are extinguished. Upon disposal, title to the land, comprising the former Crown road, is transferred to freehold.

The Hon Melinda Pavey, MP Minister for Water, Property & Housing

DESCRIPTION

Parish - Rowland; County - Beresford

Land District - Cooma; LGA - Snowy Monaro Regional

Road Disposed: Lots 1-2 DP 1251832

File No: 10/15213

(n2019-3326)

ROADS ACT 1993

ORDER

Transfer of Crown Road to a Council

In pursuance of the provisions of Section 152I of the *Roads Act 1993*, the Crown road specified in Schedule 1 is transferred to the roads authority specified in Schedule 2 hereunder as from the date of publication of this notice and as from that date the road specified in Schedule 1 ceases to be a Crown road.

The Hon. Melinda Pavey, MP Minister for Water, Property and Housing

SCHEDULE 1

Parish: Brunswick

County: Rous

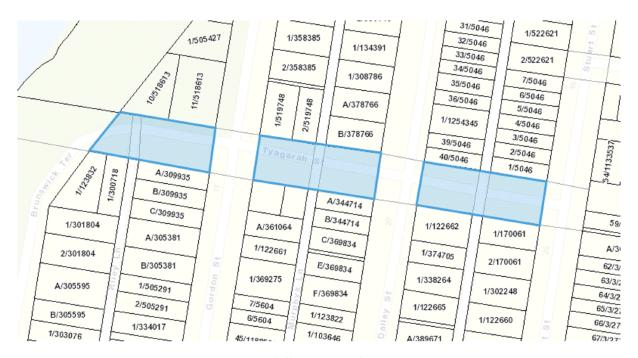
Land District: Murwillumbah

LGA: Byron Shire Council

DESCRIPTION: Crown Road known as Tyagarah Street, north of Lot 1 DP123832, Lot 1 DP300718, Lot A

DP309935, Lots 1 and 2 DP362866, Lot A DP344714, Lot 1 DP122662 and Lot 1

DP170061, shown by blue outline



SCHEDULE 2

Roads Authority: Byron Shire Council

Council's Ref: #E2019/20637

DPIE - Lands & Water Ref: 19/08798 - W612830

(n2019-3327)

ADDITION OF LANDS TO A WESTERN LANDS LEASE

IT is hereby notified that in pursuance of Section 7.15 of the *Crown Land Management Act 2016*, the land particularised in Column 3, being the road closed in Column 4, has been added to the Western Lands Leases identified in Column 1.

The Hon. Melinda Pavey, M.P. Minister for Water, Property and Housing

Description

Parishes – Varies Counties – Blaxland/Finch Land District – Hillston North/Walgett North

LGA-Cobar/Walgett

Column 1 Western Lands Lease No.	Column 2 Folio ID	Column 3 Area Addition (ha)	Column 4 Former WDR No	Column 5 Total Area following Addition (ha)
8235	4045/766518	53.82	47	15265
1091	6215/769067	33.19	105	4137
5458	2567/764594	18.62	105	1044

Column 1 Western Lands Lease No.	Column 2 Folio ID	Column 3 Area Addition (ha)	Column 4 Former WDR No	Column 5 Total Area following Addition (ha)
8321	3968/766441	70.01	42	5858
8321	3968/766441	8.094	105	5866
9621	6216/769068 6217/769069	23.47	105	3123

File No.: 08/2056

(n2019-3328)

ROADS ACT 1993

ORDER

Transfer of a Crown Road to a Council

In pursuance of the provisions of Section 152I, *Roads Act 1993*, the Crown road specified in Schedule 1 is transferred to the Roads Authority specified in Schedule 2, hereunder, as from the date of publication of this notice and as from that date, the road specified in Schedule 1 ceases to be a Crown road.

The Hon. Melinda Pavey, MP Minister for Water, Property and Housing

SCHEDULE 1

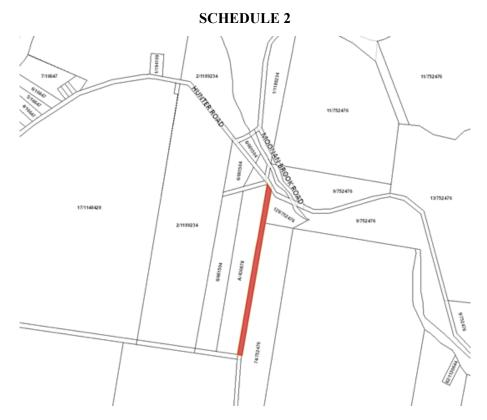
Parish – Moonan

County - Durham

Land District - Scone

Local Government Area – Upper Hunter

Crown public road at Moonan Flat located adjacent to the east of Lot A DP 430878, as highlighted in the diagram below.



Roads Authority: Upper Hunter Council

Councils Reference: OUT-7160/19 Lands File Reference: 19/09001

(n2019-3329)

NOTIFICATION OF DISPOSAL OF A CROWN ROAD

Section 152B Roads Act 1993

The road hereunder described has been disposed of under section 152B of the *Roads Act 1993*. In accordance with section 152H of that Act, the road comprised therein has ceased to be a Crown road and the rights of passage and access that previously existed in relation to the road are extinguished. Upon disposal, title to the land, comprising the former Crown road, is transferred to freehold.

The Hon Melinda Pavey, MP Minister for Water, Property & Housing

DESCRIPTION

Parish - Coolah; County - Napier

Land District - Dunedoo Central; LGA - Warrumbungle

Road Disposed: Lot 2 DP 1253639

File No: 19/01536

(n2019-3330)

NOTIFICATION OF DISPOSAL OF A CROWN ROAD

Section 152B Roads Act 1993

The road hereunder described has been disposed of under section 152B of the *Roads Act 1993*. In accordance with section 152H of that Act, the road comprised therein has ceased to be a Crown road and the rights of passage and access that previously existed in relation to the road are extinguished. Upon disposal, title to the land, comprising the former Crown road, is transferred to freehold.

The Hon Melinda Pavey, MP Minister for Water, Property & Housing

DESCRIPTION

Parish - Purrorumba; County - Murray Land District - Queanbeyan; LGA - Yass Valley

Road Disposed: Lot 1 DP 1248119

File No: 13/14257

(n2019-3331)

ROADS ACT 1993

ORDER

Transfer of Crown Road to a Council

In pursuance of the provisions of Section 152I of the *Roads Act 1993*, the Crown road specified in Schedule 1 is transferred to the roads authority specified in Schedule 2 hereunder as from the date of publication of this notice and as from that date the road specified in Schedule 1 ceases to be a Crown road.

The Hon. Melinda Pavey, MP Minister for Water, Property and Housing

SCHEDULE 1

Parish: Congarinni
County: Raleigh

Land District: Kempsey

LGA: Nambucca Shire Council

DESCRIPTION: Crown Road east of Lots 184, 48 and 49 DP755539 and Lot 26 DP248485 shown by blue

in diagram below.



SCHEDULE 2

Roads Authority: Nambucca Shire Council

Council's Ref: RF418

DPIE - Lands & Water Ref: 19/08618 - W612699

(n2019-3332)

CROWN LAND MANAGEMENT ACT 2016

APPOINTMENT OF STATUTORY LAND MANAGER BOARD MEMBERS

Pursuant to clause 4(1) of Schedule 5 to the *Crown Land Management Act 2016*, the persons specified in Column 1 of the Schedule hereunder are appointed, for the terms of office specified in that Column, as board members for the statutory land manager specified opposite in Column 2, which has been appointed as Crown land manager of the land referred to in Column 3 of the Schedule.

It is a condition of the appointment that the board member must comply with the Department of Industry *Crown reserve code of conduct: For non-council Crown land managers and commons trusts* (as may be amended or replaced from time to time).

The Hon Melinda Pavey, MP Minister for Water, Property & Housing

Schedule

Column 3 Column 1 Column 2

Robert John Crouch (new member) Uralla Showground Land Dedication No. 510041

Manager Public Purpose: addition, showground

Notified: 21 December 1910 Dedication No. 510040 For a term commencing the date of this notice and expiring 14th June Public Purpose: showground Notified: 26 August 1884 2023.

File Reference: AE81R23-002

Schedule

Column 2 Column 3 Column 1

Bald Blair Recreation Reserve Reserve No. 79572 Marjorie Dorothy Lockyer (reappointment) Land Manager

Public Purpose: public recreation Notified: 3 May 1957

Samuel Richard White (re-File Reference: AE81R87-002 appointment)

Malcolm Russell Moffatt (reappointment)

For a term commencing 16th January 2020 and expiring 15th

January 2025.

(n2019-3333)

CROWN LAND MANAGEMENT ACT 2016

APPOINTMENT OF STATUTORY LAND MANAGER BOARD MEMBERS

Pursuant to clause 4(1) of Schedule 5 to the Crown Land Management Act 2016, the persons specified in Column 1 of the Schedule hereunder are appointed, for the terms of office specified in that Column, as board members for the statutory land manager specified opposite in Column 2, which has been appointed as Crown land manager of the land referred to in Column 3 of the Schedule.

It is a condition of the appointment that the board member must comply with the Department of Industry Crown reserve code of conduct: For non-council Crown land managers and commons trusts (as may be amended or replaced from time to time).

The Hon Melinda Pavey, MP Minister for Water, Property & Housing

Schedule

Column 3 Column 1 Column 2

Goulburn Rifle Range Reserve Land Reserve No. 42683 Anthony Peter Weston (new member)

Public Purpose: rifle range Manager Notified: 29 April 1908

For a term commencing the date of File Reference: GB86R11-02 this notice and expiring 21st March

2023.

APPOINTMENT OF STATUTORY LAND MANAGER BOARD MEMBERS

Pursuant to clause 4(1) of Schedule 5 to the *Crown Land Management Act 2016*, the persons specified in Column 1 of the Schedule hereunder are appointed, for the terms of office specified in that Column, as board members for the statutory land manager specified opposite in Column 2, which has been appointed as Crown land manager of the land referred to in Column 3 of the Schedule.

It is a condition of the appointment that the board member must comply with the Department of Industry Crown reserve code of conduct: For non-council Crown land managers and commons trusts (as may be amended or replaced from time to time).

The Hon Melinda Pavey, MP Minister for Water, Property & Housing

Schedule

Column 1 Column 2 Column 3

Peter John Wallace (new member) Kundabung Public Recreation Reserve No. 63576

Reserve Land Manager Public Purpose: public recreation Notified: 21 October 1932

Harry Victor Sheldrick (new member)

Margaret Ellen Ratcliffe (new member)

Rosalind Grace Bush (new member)

For a term commencing the date of this notice and expiring 19th February 2023.

(n2019-3335)

File Reference: TE80R184-003

CROWN LAND MANAGEMENT ACT 2016

APPOINTMENT OF STATUTORY LAND MANAGER BOARD MEMBERS

Pursuant to clause 4(1) of Schedule 5 to the *Crown Land Management Act 2016*, the persons specified in Column 1 of the Schedule hereunder are appointed, for the terms of office specified in that Column, as board members for the statutory land manager specified opposite in Column 2, which has been appointed as Crown land manager of the land referred to in Column 3 of the Schedule.

It is a condition of the appointment that the board member must comply with the Department of Industry Crown reserve code of conduct: For non-council Crown land managers and commons trusts (as may be amended or replaced from time to time).

The Hon Melinda Pavey, MP Minister for Water, Property & Housing

For a term commencing the date of this

notice and expiring 30th September

Schedule

Column 1 Column 2 Column 3

Leon William Cross (re-appointment) Warialda Racecourse Land Manager Dedication No. 560036
Public Purpose: racecourse

Notified: 14 June 1895

Dedication No. 1000331

Public Purpose: racecourse

Notified: 29 December 1933

File Reference: 14/03295

(n2019-3336)

2024.

APPOINTMENT OF STATUTORY LAND MANAGER BOARD MEMBERS

Pursuant to clause 4(1) of Schedule 5 to the *Crown Land Management Act 2016*, the persons specified in Column 1 of the Schedule hereunder are appointed, for the terms of office specified in that Column, as board members for the statutory land manager specified opposite in Column 2, which has been appointed as Crown land manager of the land referred to in Column 3 of the Schedule.

It is a condition of the appointment that the board member must comply with the Department of Industry Crown reserve code of conduct: For non-council Crown land managers and commons trusts (as may be amended or replaced from time to time).

The Hon Melinda Pavey, MP Minister for Water, Property & Housing

Schedule

Column 1 Column 2 Column 3

Robert Lindsay Belling (new member) Illabo Showground Land Manager Dedication No. 620025

Public Purpose: showground Notified: 5 November 1926 File Reference: WA80R121-03

For a term commencing the date of this notice and expiring 12th September 2024.

(n2019-3337)

CROWN LAND MANAGEMENT ACT 2016

APPOINTMENT OF STATUTORY LAND MANAGER BOARD MEMBERS

Pursuant to clause 4(1) of Schedule 5 to the *Crown Land Management Act 2016*, the persons specified in Column 1 of the Schedule hereunder are appointed, for the terms of office specified in that Column, as board members for the statutory land manager specified opposite in Column 2, which has been appointed as Crown land manager of the land referred to in Column 3 of the Schedule.

It is a condition of the appointment that the board member must comply with the Department of Industry Crown reserve code of conduct: For non-council Crown land managers and commons trusts (as may be amended or replaced from time to time).

The Hon Melinda Pavey, MP Minister for Water, Property & Housing

Schedule

Column 1 Column 2 Column 3

Susan Alison Pridmore (re-appointment) Ferntree Gully Reserve Land Reserve No. 190113

Manager Public Purpose: environmental

protection

Notified: 19 August 1994

Malcolm Paul Stokes (re-appointment) File Reference: OE94R7-002

John Michael Pridmore (reappointment)

Hessel Gordon Saunders (reappointment)

Robert John Bleach (new member)

For a term commencing the date of this notice and expiring 31st October 2024.

(n2019-3338)

APPOINTMENT OF STATUTORY LAND MANAGER BOARD MEMBERS

Pursuant to clause 4(1) of Schedule 5 to the *Crown Land Management Act 2016*, the persons specified in Column 1 of the Schedule hereunder are appointed, for the terms of office specified in that Column, as board members for the statutory land manager specified opposite in Column 2, which has been appointed as Crown land manager of the land referred to in Column 3 of the Schedule.

It is a condition of the appointment that the board member must comply with the Department of Industry *Crown reserve code of conduct: For non-council Crown land managers and commons trusts* (as may be amended or replaced from time to time).

The Hon Melinda Pavey, MP Minister for Water, Property & Housing

Schedule

Column 1 Column 2

Steven Neville Waters (re-appointment) Majors Creek Recreation Reserve Land Manager

Alexandra Patricia Rofe (new member) Rudolph Stachow (re-appointment) Brian McDonald Oam (re-appointment) Craig Peter Willoughby (reappointment) Anthony Robert Moore (new member) Gordon Russell Waters (re-appointment) For a term commencing the date of this

notice and expiring 31st October 2024.

Column 3

Dedication No. 530066 Public Purpose: public recreation

Notified: 27 June 1893

File Reference: GB80R163-003

(n2019-3339)

CROWN LAND MANAGEMENT ACT 2016

APPOINTMENT OF STATUTORY LAND MANAGER BOARD MEMBERS

Pursuant to clause 4(1) of Schedule 5 to the *Crown Land Management Act 2016*, the persons specified in Column 1 of the Schedule hereunder are appointed, for the terms of office specified in that Column, as board members for the statutory land manager specified opposite in Column 2, which has been appointed as Crown land manager of the land referred to in Column 3 of the Schedule.

It is a condition of the appointment that the board member must comply with the Department of Industry *Crown reserve code of conduct: For non-council Crown land managers and commons trusts* (as may be amended or replaced from time to time).

The Hon Melinda Pavey, MP Minister for Water, Property & Housing

2019 and expiring 30th November

Schedule

Column 1 Column 2

Brett Aitken (re-appointment)

Bilbul Recreation Reserve Land

Manager

Reserve No. 55678

Public Purpose: public recreation

Notified: 22 September 1922

Wendy Piva (re-appointment)

Reserve No. 69351

Public Purpose: addition, public

recreation

Notified: 9 August 1940

Dallas John Piva (re-appointment)

Jamie Scott Piva (re-appointment)

For a term commencing 1st December

(n2019-3340)

2024.

Column 3

APPOINTMENT OF STATUTORY LAND MANAGER BOARD MEMBERS

Pursuant to clause 4(1) of Schedule 5 to the *Crown Land Management Act 2016*, the persons specified in Column 1 of the Schedule hereunder are appointed, for the terms of office specified in that Column, as board members for the statutory land manager specified opposite in Column 2, which has been appointed as Crown land manager of the land referred to in Column 3 of the Schedule.

It is a condition of the appointment that the board member must comply with the Department of Industry *Crown reserve code of conduct: For non-council Crown land managers and commons trusts* (as may be amended or replaced from time to time).

The Hon Melinda Pavey, MP Minister for Water, Property & Housing

For a term commencing the date of this notice and expiring 31st October 2024.

Schedule

Column 1 Column 2 Column 3 Graham William Cowled (re-Triangle Public Hall And Recreation Reserve No. 65729 appointment) Reserve Land Manager Public Purpose: public hall, public recreation Notified: 10 January 1936 Graham James McDonald (re-File Reference: OE80R332-003 appointment) Alexander Ivor Sanderson (reappointment) For a term commencing the date of this notice and expiring 31st October 2024.

Schedule

Column 2 Column 3 Column 1 Marilyn Pauline Lech (re-appointment) Billimari Public Hall And Reserve No. 50139 Recreation Reserve Land Manager Public Purpose: public recreation Notified: 26 August 1914 Catherine Mary Smith (re-appointment) Reserve No. 51431 Public Purpose: public hall Notified: 14 April 1916 File Reference: OE81R98-004 Kylie Marie McNamara (reappointment) Kim Maree Amos (re-appointment) Garry James Amos (re-appointment) Roger Ian Smith (re-appointment) Teina Nixon Noble (re-appointment)

Schedule

Column 1 Column 2 Column 3

George William Whalan (re- The Reefs Recreation Reserve Land Reserve No. 90827

appointment) Manager Public Purpose: public recreation
Notified: 15 July 1977

David Edward Whitley (new member) File Reference: OE80R311

Carolyn Jane Armstrong (new member)

Emma Maree Whalan (re-appointment)

For a term commencing the date of this notice and expiring 31st October 2024.

(n2019-3341)

APPOINTMENT OF CROWN LAND MANAGER

Pursuant to clause 3.3 of Part 3 to the *Crown Land Management Act 2016*, the persons specified in Column 1 of the Schedule hereunder are appointed, for the terms of office specified in that Column, as Crown land manager of the land referred to in Column 2 of the Schedule.

It is a condition of the appointment that the employees, contractors, volunteers and board members of the appointed organisation specified in Column 1 must comply with the Department of Industry *Crown reserve code of conduct:* for non-council Crown land managers and commons trusts (as may be amended or replaced from time to time) when performing duties as Crown land manager.

The Hon Melinda Pavey, MP Minister for Water, Property and Housing

Schedule

Column 1	Column 2
Barkandji Native Title Group Aboriginal Corporation RNTBC ICN 4740	Dedication No. 1012008 Public Purpose: use of aborigines Notified: 13 December 1985
For a term commencing the date of this notice	File Reference: WL04R53-1

(n2019-3342)

BC - DUBBO

CROWN LAND MANAGEMENT ACT 2016

NOTICE - CROWN LAND TO BE USED OR OCCUPIED FOR OTHER PURPOSE UNDER S 2.18(2)(b)

Pursuant to section 2.18(2)(b) of the Crown Land Management Act 2016, the Crown land specified in Column 2 of the following Schedule is proposed to be used or occupied under a relevant interest granted for the purpose(s) specified in Column 1 of the following Schedule.

The Hon. Robert Stokes, MP Minister for Planning and Public Spaces

Column 1

sporting facilities (relevant interest - Licence 605914) environmental protection (relevant interest - Licence 605914)

Column 1

environmental protection (relevant interest - Licence 605914) sporting facilities (relevant interest - Licence 605914)

Column 1

sliprails (relevant interest - Metro Licence 569480) seawall

(relevant interest - Metro Licence 569480) reclamation

(relevant interest - Metro Licence 569480) ramp

(relevant interest - Metro Licence 569480) pontoon

(relevant interest - Metro Licence 569480) jetty

(relevant interest - Metro Licence 569480)

sliprails (relevant interest - Metro Licence 585827) jetty

(relevant interest - Metro Licence 585827) reclamation

(relevant interest - Metro Licence 591109)

pontoon (relevant interest - Metro Licence 591109)

ramp (relevant interest - Metro Licence 591109)

jetty (relevant interest - Metro Licence 591109) berthing area

(relevant interest - Metro Licence 591109)

Schedule

Column 2

Reserve No. 68222

Public Purpose: public recreation Notified: 24 March 1939 File Reference: 19/03057

Schedule

Column 2

Reserve No. 74029

Public Purpose: access, public recreation

Notified: 16 February 1951 File Reference: 19/03057

Schedule

Column 2

Reserve No. 56146 Public Purpose: generally Notified: 11 May 1923 File Reference: 17/02842

Schedule

Column 2

Reserve No. 1011268 Public Purpose: future public requirements Notified: 3 February 2006

File Reference: 17/11497

Column 1 reclamation

(relevant interest - Metro Licence 591109) pontoon

(relevant interest - Metro Licence 591109) ramp

(relevant interest - Metro Licence 591109) jetty

(relevant interest - Metro Licence 591109) berthing area

(relevant interest - Metro Licence 591109) sliprails

(relevant interest - Metro Licence 585827)
jetty
(relevant interest - Metro Licence 585827)
sliprails
(relevant interest - Metro Licence 569480)
seawall
(relevant interest - Metro Licence 569480)
reclamation
(relevant interest - Metro Licence 569480)
pontoon
(relevant interest - Metro Licence 569480)
ramp
(relevant interest - Metro Licence 569480)
jetty
(relevant interest - Metro Licence 569480)

(n2019-3343)

BC - DUBBO

CROWN LAND MANAGEMENT ACT 2016

NOTICE - CROWN LAND TO BE USED OR OCCUPIED FOR OTHER PURPOSE UNDER S 2.18(2)(b)

Pursuant to section 2.18(2)(b) of the Crown Land Management Act 2016, the Crown land specified in Column 2 of the following Schedule is proposed to be used or occupied under a relevant interest granted for the purpose(s) specified in Column 1 of the following Schedule.

The Hon Melinda Pavey, MP Minister for Water, Property & Housing

Column 1

amenities building (relevant interest - Licence 594203)

jetty

(relevant interest - Licence 594203)

pontoon

(relevant interest - Licence 594203)

Column 1

communication facilities

(relevant interest - Licence 613928)

access

(relevant interest - Licence 613928)

communication facilities

(relevant interest - Licence 613929)

access

(relevant interest - Licence 613929)

Column 1

jetty

(relevant interest - Licence 594203)

pontoon

(relevant interest - Licence 594203)

Column 1

environmental protection

(relevant interest - Licence 598300)

Column 1

water supply

(relevant interest - Licence 600657)

Column 1

power/transmission line

(relevant interest - Licence 606166)

access

(relevant interest - Licence 606166)

Column 1

Schedule

Column 2

Reserve No. 82627

Public Purpose: boatshed, dock site

Notified: 17 June 1960 File Reference: 18/01269

Schedule

Column 2

Reserve No. 754412

Public Purpose: future public requirements

Notified: 29 June 2007 File Reference: 08/6163

Schedule

Column 2

Reserve No. 1012188

Public Purpose: access and public requirements, tourism purposes and

environmental and heritage conservation

Notified: 18 August 2006 File Reference: 18/01269

Schedule

Column 2

Reserve No. 97679 Public Purpose: access Notified: 15 February 1985

File Reference: 18/05770

Schedule

Column 2

Reserve No. 750179

Public Purpose: future public requirements

Notified: 29 June 2007 File Reference: 18/07815

Schedule

Column 2

Reserve No. 1002883

Public Purpose: travelling stock Notified: 3 December 1999 File Reference: 19/03194

Schedule

Column 2

water supply (relevant interest - Licence 600657) Reserve No. 1032548

Public Purpose: environmental protection, public recreation

Notified: 20 May 2011 File Reference: 18/07815

Column 1

pump site

(relevant interest - Licence 597593)

pipeline

(relevant interest - Licence 597593)

grazing

(relevant interest - Licence 597593)

Schedule

Column 2

Reserve No. 1013799

Public Purpose: future public requirements

Public Purpose: access, public recreation

File Reference: WL91H0260-1

Column 1 occupation

(relevant interest - Licence 605171)

Column 1

sliprails

(relevant interest - Licence 612273)

jetty

(relevant interest - Licence 612273)

concrete ramp

(relevant interest - Licence 612273)

jetty

(relevant interest - Licence 596810)

concrete ramp

(relevant interest - Licence 596810)

(relevant interest - Licence 613170)

pontoon

(relevant interest - Licence 613170)

jetty

(relevant interest - Licence 613170)

berthing area

(relevant interest - Licence 613170)

berthing area

(relevant interest - Licence 613170) ramp

(relevant interest - Licence 589396)

pontoon (relevant interest - Licence 589396)

(relevant interest - Licence 589396)

berthing area

(relevant interest - Licence 589396)

berthing area (relevant interest - Licence 589396)

jetty

(relevant interest - Licence 600366) slipway

(relevant interest - Licence 605484) jetty

(relevant interest - Licence 605484)

grazing (relevant interest - Licence 597593)

pump site (relevant interest - Licence 597593)

pipeline

(relevant interest - Licence 597593) water supply

(relevant interest - Licence 600657)

jetty (relevant interest - Licence 594203)

Schedule

Column 2

Reserve No. 41472

Notified: 13 March 1907

File Reference: 18/04975

Notified: 29 June 2007

Schedule

Column 2

Reserve No. 56146 Public Purpose: generally Notified: 11 May 1923 File Reference: 17/02842

(relevant interest - Licence 594203)

power/transmission line

(relevant interest - Licence 606166)

Column 1

slipway

(relevant interest - Licence 605484)

(relevant interest - Licence 605484)

jetty

(relevant interest - Licence 600366)

ramp

(relevant interest - Licence 589396)

pontoon

(relevant interest - Licence 589396)

jetty

(relevant interest - Licence 589396)

berthing area

(relevant interest - Licence 589396)

berthing area

(relevant interest - Licence 589396)

ramp

(relevant interest - Licence 613170)

pontoon

(relevant interest - Licence 613170)

jetty

(relevant interest - Licence 613170)

berthing area

(relevant interest - Licence 613170)

berthing area

(relevant interest - Licence 613170)

jetty

(relevant interest - Licence 596810)

concrete ramp

(relevant interest - Licence 596810)

sliprails

(relevant interest - Licence 612273) jetty

(relevant interest - Licence 612273)

concrete ramp

(relevant interest - Licence 612273)

pump site

(relevant interest - Licence 597593) pipeline

(relevant interest - Licence 597593)

water supply (relevant interest - Licence 600657)

(relevant interest - Licence 594203)

pontoon

(relevant interest - Licence 594203)

power/transmission line

(relevant interest - Licence 606166)

Schedule

Column 2

Reserve No. 1011268

Public Purpose: future public requirements

Notified: 3 February 2006 File Reference: 17/10608

(n2019-3344)

Water Notices

WATER MANAGEMENT ACT 2000

Order under section 130 (2)

Inclusion of land into Murray Irrigation Limited's Area of Operations

PURSUANT to section 130 (2) of the *Water Management Act 2000*, I, Graeme White, having delegated authority from the Minister for Regional Water, do, by this Order, include the land listed in Schedule 1 into the area of operations of Murray Irrigation Limited.

This Order takes effect on the date that the Order is published in the NSW Government Gazette.

Graeme White Director Regional Water Regulation (West—Murray–Darling) Natural Resources Access Regulator Department of Planning, Industry and Environment (by delegation)

SCHEDULE 1

Lot 70 DP 756310, Parish of North Deniliquin, County of Townsend Lot 75 DP756310, Parish of North Deniliquin, County of Townsend

(n2019-3345)

WATER NSW ACT 2014

Notification of Compulsory Acquisition of Land

Notice is hereby given, under the provisions of the *Land Acquisition (Just Terms Compensation) Act 1991*, that the land described in the Schedule below is acquired by compulsory process for the purposes of the Water NSW Act 2014.

Dated 29 October 2019

DAVID HARRIS Chief Executive Officer WaterNSW

Schedule

1. All that piece or parcel of land in the Parish of Appin, County of Cumberland, Local Government area of Wollondilly and State of New South Wales shown as Lot 1 in Deposited Plan 732571 and having an area of 6.905 hectares.

(n2019-3346)

Other Government Notices

CONSTITUTION ACT 1902

Ministerial arrangements for the Deputy Premier, Minister for Regional New South Wales, Industry and Trade

Pursuant to section 36 of the *Constitution Act 1902*, Her Excellency the Governor, with the advice of the Executive Council, has authorised the Honourable Paul Toole MP to act for and on behalf of the Deputy Premier, Minister for Regional New South Wales, Industry and Trade on and from 2 November 2019 to 10 November 2019, inclusive.

Dated: 30 October 2019

GLADYS BEREJIKLIAN, MP

Premier

(n2019-3347)

DISTRICT COURT ACT 1973

District Court of New South Wales

Direction

Pursuant to section 173 of the *District Court Act 1973*, I direct that the District Court shall sit in its criminal jurisdiction at the place and time shown as follows:

Albury	10.00am	10 February 2020 (2 weeks)
Dubbo	10.00am	29 June 2020 (5 weeks)
		Special Fixture
Griffith	10.00am	3 February 2020 (3 weeks)
		Sittings Cancelled
Lismore	10.00am	13 July 2020 (3 weeks)
		Special Fixture

Dated this 24th day of October 2019 Justice D M Price AM Chief Judge

(n2019-3348)

GEOGRAPHICAL NAMES ACT 1966

PURSUANT to the provisions of Section 8 of the *Geographical Names Act 1966*, the Geographical Names Board hereby notifies that it proposes to assign the name:

Boyds Orchard Park for a reserve on the corner of Duff Street, Allan Avenue, and Holmes Street in the locality of Turramurra.

The position and extent for this feature is recorded and shown within the Geographical Names Register of New South Wales. The proposal can be viewed and submissions lodged on the Geographical Names Board website at www.gnb.nsw.gov.au from 31 October to 30 November 2019. Alternatively, email submissions may be lodged with the Secretary, Geographical Names Board, at ss-gnb@finance.nsw.gov.au or written submissions mailed to 346 Panorama Ave, Bathurst, NSW 2795.

In accordance with Section 9 of the *Geographical Names Act 1966*, all submissions lodged may be subject to a Government Information (Public Access) application and may be viewed by a third party to assist the Board in considering this proposal.

NARELLE UNDERWOOD Chair Geographical Names Board PO Box 143 BATHURST NSW 2795

(n2019-3349)

PARENTS AND CITIZENS ASSOCIATIONS INCORPORATION ACT 1976

Section 21 (1) (d)

NOTICE OF CANCELLATION OF INCORPORATION OF PARENTS AND CITIZENS ASSOCIATION

The incorporation under the *Parents and Citizens Associations Incorporation Act 1976* of the following association is hereby cancelled:

1. Newcastle Junior School

Sarah Mitchell

Minister for Education and Early Childhood Learning

(n2019-3350)

PARTNERSHIP ACT 1892

SECTION 73A

CANCELLATION OF INCORPORATION PURSUANT TO SCHEDULE 1 OF THE PARTNERSHIP ACT 1892

Notice is hereby given that the following Incorporated Limited Partnership has voluntarily wound up pursuant to Schedule 1 Clause (2) and its incorporation is cancelled by this notice pursuant to Schedule 1 Clause (9) of the *Partnership Act 1892*.

COLINTON CAPITAL PARTNERS FUND 1 VCMP LP INCORPORATED LIMITED PARTNERSHIP ILP1700036

Cancellation is effective as at the date of gazettal.

Dated this 30 October 2019

Christine Gowland
Delegate of the Commissioner
NSW Fair Trading
Department of Customer Service

(n2019-3351)

PARTNERSHIP ACT 1892

SECTION 73A

CANCELLATION OF INCORPORATION PURSUANT TO SCHEDULE 1 OF THE PARTNERSHIP ACT 1892

Notice is hereby given that the following Incorporated Limited Partnership has voluntarily wound up pursuant to Schedule 1 Clause (2) and its incorporation is cancelled by this notice pursuant to Schedule 1 Clause (9) of the *Partnership Act 1892*.

COLINTON CAPITAL PARTNERS FUND 1 (INBOUND) LP INCORPORATED LIMITED PARTNERSHIP ILP1700037

Cancellation is effective as at the date of gazettal.

Dated this 30 October 2019

Christine Gowland
Delegate of the Commissioner
NSW Fair Trading
Department of Customer Service

(n2019-3352)

PARTNERSHIP ACT 1892

SECTION 73A

CANCELLATION OF INCORPORATION PURSUANT TO SCHEDULE 1 OF THE PARTNERSHIP ACT 1892

Notice is hereby given that the following Incorporated Limited Partnership has voluntarily wound up pursuant to Schedule 1 Clause (2) and its incorporation is cancelled by this notice pursuant to Schedule 1 Clause (9) of the *Partnership Act 1892*.

COLINTON CAPITAL PARTNERS FUND 1 (INBOUND) VCMP LP INCORPORATED LIMITED PARTNERSHIP ILP1700038

Cancellation is effective as at the date of gazettal.

Dated this 30 October 2019

Christine Gowland Delegate of the Commissioner NSW Fair Trading Department of Customer Service

(n2019-3353)

PARTNERSHIP ACT 1892

SECTION 73A

CANCELLATION OF INCORPORATION PURSUANT TO SCHEDULE 1 OF THE PARTNERSHIP ACT 1892

Notice is hereby given that the following Incorporated Limited Partnership has voluntarily wound up pursuant to Schedule 1 Clause (2) and its incorporation is cancelled by this notice pursuant to Schedule 1 Clause (9) of the *Partnership Act 1892*.

COLINTON CAPITAL PARTNERS FUND 1 LP INCORPORATED LIMITED PARTNERSHIP ILP1700039

Cancellation is effective as at the date of gazettal.

Dated this 30 October 2019

Christine Gowland
Delegate of the Commissioner
NSW Fair Trading
Department of Customer Service

(n2019-3354)

RETENTION OF TITLE

Her Excellency the Governor has been pleased to approve retention of the title "The Honourable" by Mr Robert Leslie Brown. Mr Brown served as a member of the NSW Legislative Council between 3 May 2006 and 1 March 2019.

(n2019-3355)

VEXATIOUS PROCEEDINGS ACT 2008

Notification of Orders Concerning Vexatious Litigant

Kathryn Seidler

On 17 October 2019, Justice Sackar made the following Order(s) in case 2018/00230259 M v Monash IVF Pty Ltd:

- 1. Pursuant to s 8(7) of the *Vexatious Proceeding Act 2008* (NSW) (the Act) the proceedings, to the extent they have not already been dismissed, be stayed.
- 2. Pursuant to s 8(7) of the Act, the Plaintiff, Ms Kathryn Seidler, is prohibited from initiating proceedings in New South Wales against the following persons without leave of the Court as required by s 14 of the Act:
 - a. the First Defendant Monash IVF Pty Ltd;
 - b. the Second Defendant Monash IVF Group Ltd;

- c. any employee, director or officer of Monash IVF Pty Ltd and Monash Group Ltd;
- d. the legal representatives of the First and Second Defendants, being Colin Biggers & Paisley (and any of its partners, directors, employees and solicitors) and Mr Callan O'Neill of Counsel.
- 3. The Plaintiff pay the First and Second Defendants' costs of the proceedings including the costs of the Motion filed 14 September 2018.
- 4. The Notice of Motion filed by the First and Second Defendant on 14 September 2018 be otherwise dismissed.
- 5. These orders be entered forthwith.

(n2019-3356)

COUNCIL NOTICES

BYRON SHIRE COUNCIL

ROADS ACT 1993

Naming of Roads

Notice is hereby given that Byron Shire Council, pursuant to section 162 of the *Roads Act 1993*, has officially named the road(s) as shown hereunder:

Name Locality

HARBOUR WAY Brunswick Heads

Description

Name

Rename Old Pacific Hwy (North) from the Brunswick Valley Way round about (Lot 50 DP 1067785) to where it meets Tweed Street (Lot 10 DP 805193).

MARK ARNOLD, General Manager, Byron Shire Council, PO Box 219, MULLUMBIMBY NSW 2482

GNB Ref: 0219 (n2019-3357)

DUBBO REGIONAL COUNCIL

ROADS ACT 1993

Naming of Roads

Notice is hereby given that Dubbo Regional Council, pursuant to section 162 of the *Roads Act 1993*, has officially named the road(s) as shown hereunder:

Locality

Name	Locality
RAPIDS PARADE	Dubbo
STRAIT AVENUE	Dubbo
CANAL AVENUE	Dubbo
RESERVOIR AVENUE	Dubbo
PENINSULAR CIRCUIT	Dubbo
BILLABONG CRESCENT	Dubbo
REEF AVENUE	Dubbo
GLACIER AVENUE	Dubbo
WETLAND AVENUE	Dubbo
ALBINA WAY	Dubbo
ESTUARY WAY	Dubbo
CHANNEL AVENUE	Dubbo
MENINDEE AVENUE	Dubbo
PEDDER AVENUE	Dubbo
TINAROO AVENUE	Dubbo
TYRRELL DRIVE	Dubbo
BARRINE AVENUE	Dubbo
MULWALA AVENUE	Dubbo
CARDINIA AVENUE	Dubbo
GAIRDNER PLACE	Dubbo
CAREY COURT	Dubbo

Name	Locality
BARLEE CIRCUIT	Dubbo
TORRENS WAY	Dubbo
GEYSER CRESCENT	Dubbo
RAIN COURT	Dubbo
MIST COURT	Dubbo

Description

Southlakes Estate - Stages CC33 and CC34 - Lot 407 DP1248682 and Lot 2400 DP1253121 - keeping with the open space and lake theme using prominent Australian and international lakes and descriptive water feature names.

MICHAEL McMAHON, Chief Executive Officer, Dubbo Regional Council, PO Box 81, DUBBO NSW 2830

GNB Ref: 0210 (n2019-3358)

DUBBO REGIONAL COUNCIL

Roads Act 1993

Notification of Road Closure

Notice is hereby given, under the provisions of the *Roads Act 1993*, that the road as set out in the Schedule below is closed and the lands comprised therein cease to be public road and the rights of passage and access that previously existed in relation to the road is extinguished. Upon closing, title to the land, comprising the former public road, will vest in Dubbo Regional Council, and is classified as operational land for the purposes of the *Local Government Act 1993*:

Michael McMahon Chief Executive Officer Dubbo Regional Council

Schedule

Lot 1 DP 1257721 Goonoo St WONGARBON

Dated: 25 October 2019

(n2019-3359)

EUROBODALLA SHIRE COUNCIL

Roads Act 1993

Notification of Road Closure

(Ref No. E98.2474)

NOTICE is hereby given under the provisions of the *Roads Act 1993*, that the road hereunder described is closed road and the land comprised therein ceases to be a public road and the rights of passage and access that previously existed in relation to the road is extinguished. Upon closing, title of the land, comprising the former public road, vests in the body specified in the Schedule hereunder.

Description

Parish – Mogendoura County – St Vincent Land District – Moruya LGA – Eurobodalla

Road closed: Lot 1 DP 1253042 Lot 4, 5 & 6 DP 1253044 Lot 7 & 8 DP 1253046

Schedule

On closing, the land within Lot 1 DP 1253042, Lot 4, 5 & 6 DP 1253044, Lot 7 & 8 DP 1253046 remains vested in Eurobodalla Shire Council as operational land for the purposes of the *Local Government Act 1993*.

In accordance with Section 44 of the *Roads Act 1993* the land in Lot 1 DP 1253042, Lot 4, 5 & 6 DP 1253044, Lot 7 & 8 DP 1253046 being vested in Eurobodalla Shire Council as operational land, to be given by Council as compensation for other land acquired by Council for the purposes of the Roads Act.

Dr Catherine Dale General Manager Eurobodalla Shire Council PO Box 99, Moruya NSW 2537

(n2019-3360)

GOULBURN MULWAREE COUNCIL

HERITAGE ACT 1977

Interim Heritage Order No. 1

Under Section 25 of the Heritage Act 1977, Goulburn Mulwaree Council does by this order:

- 1. make an Interim Heritage order to cover the item of environmental heritage specified or described in Schedule "A", and
- 2. declare that the Interim Heritage order shall apply to the curtilage or site of such item, being the land described in Schedule "B".

The Interim Heritage order will lapse after six months from the date it is made unless the local Council has passed a resolution before that date; and

- i. in the case of an item which, in the Council's opinion, is of local significance, the resolution seeks to place the item on the heritage schedule of a local environmental plan with appropriate provisions for protecting and managing the item; or
- ii. in the case of an item which, in the Council's opinion, is of State heritage significance, the resolution requests the Heritage Council to make a recommendation to the Minister for Heritage under section 32(2) of the Heritage Act to include the item on the State Heritage Register.

Dated at Goulburn, 30 October, 2019

Mr Warwick Bennett, General Manager, Goulburn Mulwaree Council

Schedule "A" The property known as "Wingello Park Dwelling and Barn Complex" at 14597 Hume

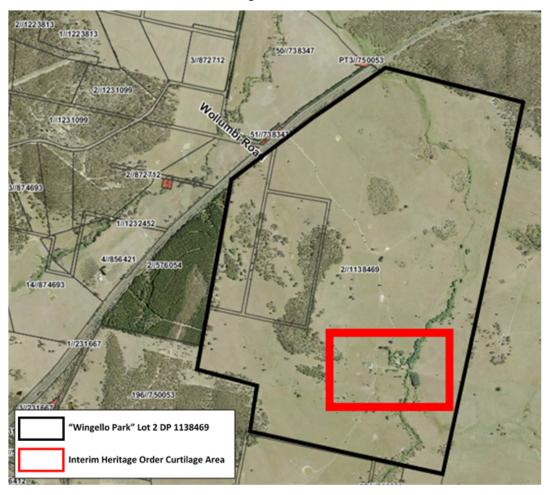
Highway, Marulan

Schedule "B" That part of the land known as Lot 2 DP 1138469 which is shown edged heavy red on

the plan catalogued Interim Heritage Order Curtilage Map – Wingello Park Dwelling and

Barn Complex, as shown on the attached map.

Land referred to in Schedule B under Interim Heritage Order No. 1:



Interim Heritage Order Curtilage Map - Wingello Park Dwelling and Barn Complex

(n2019-3361)

HILLTOPS COUNCIL

ROADS ACT 1993

Naming of Roads

Notice is hereby given that Hilltops Council, pursuant to section 162 of the Roads Act 1993, has officially named the road(s) as shown hereunder

Locality Name

CHERRY TREE CLOSE

Bendick Murrell

Description

Approved 14 lot subdivision of 52 Bendick Murrell Road, Bendick Murrell. Extends North West along Bendick Murrell Road

LARISSA HACKETT, Manager Building and Compliance, Hilltops Council, 189 Boorowa Street, YOUNG NSW 2594

GNB Ref: 0212 (n2019-3362)

LAKE MACQUARIE CITY COUNCIL

Roads Act 1993, Section 16

Dedication of Land as Public Road

NOTICE is hereby given pursuant to section 16 of the *Roads Act 1993*, that the land described in the Schedule below is dedicated to the public as road. MORVEN CAMERON, General Manager, Lake Macquarie City Council, Administration Building, Main Road, Speers Point NSW 2284.

SCHEDULE

All Roads identified under DP 3603 made on 11 May 1899, being First Street, Second Street, Third Street (now forming part of George Booth Drive), Fourth Street, Fifth Street, Sixth Street, Seventh Street and the un-named laneway, in Seahampton.

(n2019-3363)

LISMORE CITY COUNCIL

NOTIFICATION OF CLOSING OF A ROAD

In pursuance of section 38D of the *Roads Act 1993*, the road hereunder described is closed. The lands comprised therein cease to be a public road and the rights of passage and access that previously existed in relation to the road are extinguished. Upon closing, title to the land, comprising the former public road, vests in the body specified in the Schedule hereunder.

Dated at Goonellabah this 23rd day of October 2019.

Shelley Oldham General Manager Lismore City Council

PO Box 23A, Lismore NSW 2480

DESCRIPTION

Parish - North Codrington; County - Rous Local Government Area - Lismore

Road Closed: Lot 1 in DP 1257242

SCHEDULE

On closing, the land within Lot 1 in DP 1257242 will remain vested in Lismore City Council as operational land for purposes of the *Local Government Act 1993*.

Council's reference: CDR18/456

(n2019-3364)

LIVERPOOL CITY COUNCIL

ROADS ACT 1993

Naming of Roads

Notice is hereby given that Liverpool City Council, pursuant to section 162 of the *Roads Act 1993*, has officially named the road(s) as shown hereunder:

Name Locality

ATWOOD MEWS Edmondson Park

Description

Proposed North-South mews off proposed Farrell Street, between proposed Carnegie Street and Soldiers Parade

Name Locality

FARRELL STREET Edmondson Park

Description

Proposed loop road off Soldiers Parade, north of Campbelltown Road

Name Locality

CARNEGIE STREET Edmondson Park

Description

Proposed North-South road off proposed Farrell Street, between proposed Atwood Mews and proposed Alliot Mews

Name Locality

ALLIOT MEWS Edmondson Park

Description

Proposed north-south mews from the southern to northern extents of proposed Farrell Street, between proposed Carnegie Street and proposed Gratwick Mews.

Name Locality

OXLEY STREET Edmondson Park

Description

Proposed east-west street from proposed Farrell Street to Soldiers Parade, between proposed the northern and southern extents of Farrell Street

KIERSTEN FISHBURN, Chief Executive Officer, Liverpool City Council, LOCKED BAG 7064, LIVERPOOL BC NSW 1871

GNB Ref: 0211 (n2019-3365)

STRATHFIELD MUNICIPAL COUNCIL

ROADS ACT 1993, Section 38A

NOTIFICATION OF CLOSING A ROAD

Notice is hereby given, under section 38D of the *Roads Act 1993*, that the land held by Council as described in the Schedule below is hereby closed as a public road.

29 October 2019

HENRY T WONG

Chief Executive Officer

Strathfield Municipal Council, PO Box 120, Strathfield NSW 2135

Schedule

The land comprising of 9 Bridge Street and 2 Crane Street, in the municipality of Strathfield, County of Cumberland shown in pink in the diagram below

.



(n2019-3366)

THE HILLS SHIRE COUNCIL

ROADS ACT 1993

Naming of Roads

Notice is hereby given that The Hills Shire Council, pursuant to section 162 of the *Roads Act 1993*, has officially named the road(s) as shown hereunder:

NameLocalityTABLELANDS STREETBox Hill

Description

Road beginning at Longmeadow Parkway extending east ending in a cul-de-sac head

NameLocalityPLOUGH ROADBox Hill

Description

Beginning at proposed road (Tablelands Street) extending south to proposed road (Outback Street)

MICHAEL EDGAR, General Manager, The Hills Shire Council, 3 Columbia Court, BAULKHAM HILLS NSW 2153

GNB Ref: 0216 (n2019-3367)

WILLOUGHBY CITY COUNCIL

Local Government Act 1993, section 50

ERRATUM

In the notice published in NSW Government Gazette No 105 of 13 September 2019, references to *Local Government Act 1919* s.340B and s.340C are replaced with references to *Local Government Act 1993*, section 50. This notice corrects that error.

The gazettal date remains 13 September 2019.

Debra Just Chief Executive Officer Willoughby City Council

(n2019-3368)