

Government Gazette

of the State of

New South Wales

Number 55 Friday, 31 May 2019

The New South Wales Government Gazette is the permanent public record of official NSW Government notices. It also contains local council, private and other notices.

From 1 January 2019, each notice in the Government Gazette has a unique identifier that appears in round brackets at the end of the notice and that can be used as a reference for that notice (for example, (n2019-14)).

The Gazette is compiled by the Parliamentary Counsel's Office and published on the NSW legislation website (www.legislation.nsw.gov.au) under the authority of the NSW Government. The website contains a permanent archive of past Gazettes.

To submit a notice for gazettal – see Gazette Information.

By Authority
Government Printer

ISSN 2201-7534

GOVERNMENT NOTICES

Planning and Environment Notices

ENVIRONMENTAL PLANNING AND ASSESSMENT ACT 1979

Order under clause 6 of Schedule 2 to the Environmental Planning and Assessment (Savings, Transitional and Other Provisions) Regulation 2017

Under delegation from the Minister for Planning, I declare the development specified in column 1 of the table in Schedule 1 to this Order on the land specified in the corresponding row in column 2 of the table in Schedule 1 to this Order to be State significant development under clause 6 of Schedule 2 to the *Environmental Planning and Assessment (Savings, Transitional and Other Provisions) Regulation 2017*, for the purposes of the *Environmental Planning and Assessment Act 1979* (the Act).

This Order takes effect upon publication in the New South Wales Government Gazette.

Dated: 24 May 2019

ANTHONY WITHERDIN Director, Regional Assessments

SCHEDULE 1

Column 1 Development	Column 2 Land
Development known as the 'Kings	Kings Forest Estate
Forest Residential Subdivision (MP 08 0194)', approved by the	Lot 76, 272, 323 and 326 of DP 755701;
Planning Assessment Commission	Lot 6 DP 875446;
under section 75J of the Act on 11 August 2013 as subsequently	Lot 2 DP 819015;
modified under section 75W of the	Lot 1 DP 706497;
Act.	Lot 40 DP 7482;
	Lot 38A DP 13727;
	Lot 38B DP 13727;
	Lot 1 DP 129737;
	Lot 1 DP 781633;
	Lot 7 DP 875447;
	Lot 37A DP 13727,
	Lot 2 DP 1159231 (closed road)
	Lot 1 DP 1178256 (closed road); and,
	Lot 1, 2 & 3 DP 11757616 (closed roads).
	The above list includes all land identified in Schedule 1 of the approval to carry out the development known as the 'Kings Forest Residential Subdivision (MP 08_0194)' as in force on the date of this Order.

(n2019-1387)

ENVIRONMENTAL PLANNING AND ASSESSMENT ACT 1979

Order under clause 5 of Schedule 2 to the Environmental Planning and Assessment (Savings, Transitional and Other Provisions) Regulation 2017

Under delegation from the Minister for Planning, I declare the development specified in column 1 of the table in Schedule 1 to this Order on the land specified in the corresponding row in column 2 of the table in Schedule 1 to this Order to be State significant infrastructure under clause 5 of Schedule 2 to the *Environmental Planning and*

Assessment (Savings, Transitional and Other Provisions) Regulation 2017, for the purposes of the Environmental Planning and Assessment Act 1979 (the Act).

This Order takes effect upon publication in the New South Wales Government Gazette.

Dated: 27 May 2019

Glenn Snow

Director, Transport Assessments

SCHEDULE 1

Column 1	Column 2
Development	Land
Terminal (MP 10_0069) approved by the Minister for Planning under Section 75J of the Act on 2 February 2011 and as subsequently modified under Section 75W of the Act (MP 10_0069 Mod 1, MP 10_0069 Mod 2,	All land identified in Lot 1 DP 875201, Lot 4 DP875201, Lot 10 DP1008507, Lot 3 DP 879549, Lot 1 DP 1063454, Lot 1 DP 1035872, Lot 1 DP 542648, Lot 12 DP 603148, Lot 8 DP 1001928, Lot 100 DP1017367, Lot 10 DP 1065973 and the RTA road corridor (The Crescent) as described in the approval to carry out the development known as the White Bay Cruise Passenger Terminal (MP 10_0069) as in force on the date of this Order.

(n2019-1388)

ENVIRONMENTAL PLANNING AND ASSESSMENT ACT 1979

Order under clause 6 of Schedule 2 to the Environmental Planning and Assessment (Savings, Transitional and Other Provisions) Regulation 2017

Under delegation from the Minister for Planning, I declare the development specified in column 1 of the table in Schedule 1 to this Order on the land specified in the corresponding row in column 2 of the table in Schedule 1 to this Order to be State significant development under clause 6 of Schedule 2 to the *Environmental Planning and Assessment (Savings, Transitional and Other Provisions) Regulation 2017*, for the purposes of the *Environmental Planning and Assessment Act 1979* (the Act).

This Order takes effect upon publication in the New South Wales Government Gazette.

Dated: 28 May 2019 David McNamara Director Key Sites Assessments

SCHEDULE 1

Column 1 Development	Column 2 Land
Development known as 26 Storey Mixed Use Development at 45-47 Macquarie Street and 134-140 Marsden Street, Parramatta (MP 09_0167), comprising 367 residential apartments, 2,952m ² of commercial floor space, 316m ² of Archaeological interpretation area and six levels of basement parking. The development was approved by the Minister for Planning pursuant to Section 75J of the Act on 28 October 2011 and as subsequently modified under section 75W of the Act.	All land in Schedule 1 of the approval to carry out the development known as '26 Storey Mixed Use Development' at 45-47 Macquarie Street and 134-140 Marsden Street, Parramatta (MP 09_0167) as in force on the date of this Order. The application has been modified six times under Part 3A.

(n2019-1389)

ENVIRONMENTAL PLANNING AND ASSESSMENT (SAVINGS, TRANSITIONAL AND OTHER PROVISIONS) REGULATION 2017

This is an Order under the Environmental Planning and Assessment (Savings, Transitional and Other Provisions) Regulation 2017

Pursuant to Environmental Planning and Assessment Amendment (Integrated Development and Concurrences) Regulation 2018

- I, Jim Betts, the Planning Secretary of the Department of Planning and Environment, in pursuance of clause 24(2) of the *Environmental Planning and Assessment (Savings, Transitional and Other Provisions) Regulation 2017*, do, by this Order:
 - 1. exempt the following consent authorities from the application of clause 24(1) of the *Environmental Planning and Assessment (Savings, Transitional and Other Provisions) Regulation 2017*:
 - i. Bellingen Shire Council
 - ii. City of Ryde Council
 - iii. Cowra Shire Council
 - iv. Hawkesbury City Council
 - v. Hay Shire Council
 - vi. Lithgow City Council
 - vii. Liverpool Plains Shire Council
 - viii. Moree Plains Shire Council
 - ix. Mosman Council
 - x. Shoalhaven City Council
 - xi. The Hills Shire Council
 - xii. Tweed Shire Council
 - xiii. Wollondilly Shire Council

This Order applies from 31 May 2019.

Dated 23 May 2019

Jim Betts

Planning Secretary

Department of Planning and Environment

(n2019-1390)

Roads and Maritime Notices

MARINE SAFETY ACT 1998

MARINE NOTICE

Section 12(2)

REGULATION OF VESSELS - EXCLUSION ZONE

Location

Hawkesbury River - Cambridge Reach, Lower Portland

Duration

8:00am to 5:00pm - Saturday 8 June 2019

8:00am to 5:00pm - Sunday 9 June 2019

8:00am to 5:00pm - Monday 10 June 2019

Detail

A ski racing event will be conducted on the waters of the Hawkesbury River, involving the use of high speed power vessels, persons being towed at speed using towlines, and persons in the water from time to time, which may present a significant potential hazard to other waterway users.

An **EXCLUSION ZONE** is specified during the event, which will be marked by buoys and by control vessels stationed on the perimeters of the zone.

Unauthorised vessels and persons are strictly prohibited from entering the exclusion zone, which will be monitored by control vessels.

Penalties may apply (section 12(5) – Marine Safety Act 1998)

For full details visit the Roads and Maritime Services website – www.rms.nsw.gov.au/maritime

Marine Notice: SY1920

Date: 24 May 2019
Daniel Duemmer
Manager Operations

Delegate

(n2019-1391)

ROAD TRANSPORT ACT 2013

NOTICE

Waiver or Revocation of Fee

I, FIONA TRUSSELL, Acting Chief Executive of Roads and Maritime Services, pursuant to section 271(1) of the *Road Transport Act 2013* and clause 124 of the *Road Transport (Vehicle Registration) Regulation 2017*, waive or revoke the fee set out in Schedule 1 of this Notice in respect of the service shown adjacent to it – in each case where the fee would otherwise be payable or has been paid by an eligible person as specified in Schedule 2 of this Notice.

By this Notice, the fee in Schedule 1 is:

- revoked, in each case where an eligible person has obtained an inspection report applicable to an unregistered vehicle, and the eligible person has re-established registration of the vehicle; or
- waived, in each case where an eligible person has obtained an inspection report applicable to a unregistered vehicle, and the eligible person seeks to re-establish registration of the vehicle.

This Notice takes effect on and from the date of publication and expires on 1 August 2019

29 May 2019

FIONA TRUSSELL, Acting Chief Executive, Roads and Maritime Services

Schedule 1 - Service and fee

Registration Fee for the registration or renewal of registrable vehicle	\$ 66

Schedule 2 – Eligible persons

- (a) Registered operators of vehicles where the NSW registration of those vehicles carried an expiry date between 20 August 2018 and 31 March 2019 inclusive; and
- (b) where the registration of any such vehicle lapsed following expiry and was subsequently cancelled;
- (c) the registered operator was not sent notification by Roads and Maritime Services or Service NSW that the registration had lapsed; and
- (d) the registered operator has applied to re-establish or has re-established registration for the vehicle.

(n2019-1392)

ROADS ACT 1993

LAND ACQUISITION (JUST TERMS COMPENSATION) ACT 1991

Notice of Compulsory Acquisition of Land at Leppington in the Liverpool City Council Area

Roads and Maritime Services by its delegate declares, with the approval of the Governor, that the land described in schedule below is acquired by compulsory process under the provisions of the *Land Acquisition (Just Terms Compensation) Act 1991* for the purposes of the *Roads Act 1993*.

K DURIE

Manager, Compulsory Acquisition & Road Dedication Roads and Maritime Services

Schedule

A right of access in gross as provided by Schedule 4A of the *Conveyancing Act 1919*, over the land situated in the Liverpool City Council area, Parish of Minto and County of Cumberland, described below:

Land Burdened

The site designated [A] on Deposited Plan 1215583 and described thereon as "proposed right of access variable width", being part of the land in Certificate of Title 111/1193016.

The land is said to be in the possession of Invocare Australia Pty Limited.

(RMS Papers: SF2019/011828; RO SF2015/131384)

(n2019-1393)

ROADS ACT 1993

Notice of Dedication of Land as Public Road at Ourimbah and Lisarow in the Central Coast Council Area

Roads and Maritime Services, by its delegate, dedicates the land described in the schedule below as public road under section 10 of the *Roads Act 1993*.

K DURIE

Manager, Compulsory Acquisition & Road Dedication Roads and Maritime Services

Schedule

All those pieces or parcels of land situated in the Central Coast Council area, Parish of Gosford and County of Northumberland, shown as:

Lots 77 to 83 inclusive Deposited Plan 1189448;

Lots 32 and 33 Deposited Plan 1185177;

Lots 54 to 57 inclusive Deposited Plan 1185933;

Lot A Deposited Plan 350453;

Lot 29 Deposited Plan 3868;

Lots 23 to 25 inclusive Deposited Plan 1188257;

Lot 1 Deposited Plan 366120;

Lot 1 Deposited Plan 543250;

Lot C Deposited Plan 414879;

Lot 2 Deposited Plan 1143802; and

Lot 11 Deposited Plan 1181283.

(RMS Papers: SF2014/080501; RO SF2013/027345)

(n2019-1394)

ROADS ACT 1993

Notice of Dedication of Land as Public Road at Newcastle in the Newcastle City Council Area

Roads and Maritime Services, by its delegate, dedicates the land described in the schedule below as public road under section 10 of the *Roads Act 1993*.

K DURIE

Manager, Compulsory Acquisition & Road Dedication Roads and Maritime Services

Schedule

All those pieces or parcels of land situated in the Newcastle City Council area, Parish of Newcastle and County of Northumberland, shown as:

Description of Land	Title Particulars
The area of 5 ^{1/4} perches as described in Conveyance Book 3139 Number 995, being part of Lot 23 Section A in the Australian Agricultural Company Newcastle Estate.	Deed of Conveyance Book 3139 No 995
The area of 130.2 square metres as described in Conveyance Book 3103 Number 567, being parts of Lots 1 to 4 inclusive Deposited Plan 979403.	Deed of Conveyance Book 3103 No 567
The area of 1 perch shown on Deposited Plan 445992, being the whole of the land in Memorandum of Transfer N145590, being part of Lot 181 Deposited Plan 551868.	Certificate of Title Volume 11890 Folio 31
The area of $2^{1/2}$ perches as described in Conveyance Book 3085 Number 96, being part of Lot 1 Deposited Plan 507040.	Deed of Conveyance Book 3085 No 96
The area of 1 ^{1/2} perches as described in Conveyance Book 3132 Number 319, being part of Lot 2 Deposited Plan 507040.	Deed of Conveyance Book 3132 No 319
The area of 4 perches as described in Conveyance Book 2196 Number 29, being part of Lots 38 and 39 Deposited Plan 32520.	Deed of Conveyance Book 2196 No 29
The area of 62.9 square metres as described in Conveyance Book 3103 Number 571, being part of Lot 37 Deposited Plan 32520.	Deed of Conveyance Book 3103 No 571
The area of $2^{3/4}$ perches as described in Conveyance Book 3160 Number 803, being part of Lot 36 Deposited Plan 32520.	Dead of Community Deals 2160 No. 902
The area of 3 perches as described in Conveyance Book 3160 Number 803, being part of Lot 35 Deposited Plan 32520.	Deed of Conveyance Book 3160 No 803

The area of 3 ^{1/4} perches as described in Conveyance Book 3202 Number 701, being part of Lot 34 Deposited Plan 32520.	Deed of Conveyance Book 3202 No 701
--	-------------------------------------

Note: The Memorandum of Transfer Dealing, Deposited Plans and Title Particulars referred to above are available at New South Wales Land and Registry Services.

(RMS Papers: SF2018/374951; RO SF2015/006341)

(n2019-1395)

Mining and Petroleum Notices

Pursuant to section 136 of the Mining Act 1992 and section 16 of the Petroleum (Onshore) Act 1991

NOTICE is given that the following applications have been received:

EXPLORATION LICENCE APPLICATIONS

(T19-1058)

No. 5808, OCHRE RESOURCES PTY LTD (ACN 112 833 351), area of 57 units, for Group 1, dated 22 May 2019. (Sydney Mining Division).

(T19-1059)

No. 5809, ARDEA EXPLORATION PTY LTD (ACN 137 889 279), area of 32 units, for Group 1, dated 24 May 2019. (Wagga Wagga Mining Division).

(T19-1061)

No. 5811, OCHRE RESOURCES PTY LTD (ACN 112 833 351), area of 57 units, for Group 1, dated 24 May 2019. (Sydney Mining Division).

(T19-1062)

No. 5812, ARDEA EXPLORATION PTY LTD (ACN 137 889 279), area of 120 units, for Group 1, dated 25 May 2019. (Orange Mining Division).

(n2019-1396)

NOTICE is given that the following application has been granted:

EXPLORATION LICENCE APPLICATION

(T19-1018)

No. 5778, now Exploration Licence No. 8850, FORGE MINERALS PTY LTD (ACN 121 258 713), Counties of Courallie, Jamison and Murchison, Map Sheet (8937), area of 41 units, for Group 1, dated 23 May 2019, for a term until 23 May 2022.

(n2019-1397)

NOTICE is given that the following application has been withdrawn:

EXPLORATION LICENCE APPLICATION

(T19-1058)

No. 5808, OCHRE RESOURCES PTY LTD (ACN 112 833 351), County of Argyle and County of Murray, Map Sheet (8827). Withdrawal took effect on 27 May 2019.

(n2019-1398)

NOTICE is given that the following applications for renewal have been received:

AUTHORISATION

(EF19/18332)

Authorisation No. 359, IVANHOE COAL PTY LIMITED (ACN 064 237 154), area of 464 hectares. Application for renewal received 24 May 2019.

EXPLORATION LICENCE

(EF19/18185)

Exploration Licence No. 8447, PEEL MINING LIMITED (ACN 119 343 734), area of 100 units. Application for renewal received 22 May 2019.

(EF19/18247)

Exploration Licence No. 8622, TRK RESOURCES PTY LTD (ACN 116 543 081), area of 100 units. Application for renewal received 23 May 2019.

MINERAL LEASE

(EF19/18069)

Mineral Lease No. 5991 (Act 1906), OMYA AUSTRALIA PTY LIMITED (ACN 001 682 533), area of 26.3 hectares. Application for renewal received 21 May 2019.

PRIVATE LANDS LEASE

(EF19/18075)

Private Lands Lease No. 1085 (Act 1924), OMYA AUSTRALIA PTY LIMITED (ACN 001 682 533), area of 3.179 hectares. Application for renewal received 21 May 2019.

(EF19/18085)

Private Lands Lease No. 1157 (Act 1924), OMYA AUSTRALIA PTY LIMITED (ACN 001 682 533), area of 14.22 hectares. Application for renewal received 21 May 2019.

(n2019-1399)

RENEWAL OF CERTAIN AUTHORITIES

Notice is given that the following authority has been renewed:

(EF18/31504)

Gold Lease No. 3694 (Act 1906), M.N.I. MINING PTY LIMITED (ACN 073 694 710), County of Ashburnham, Map Sheet (8631), area of 7689 square metres, for a further term until 13 August 2040. Renewal effective on and from 13 August 2019.

(n2019-1400)

REQUESTED CANCELLATIONS

(EF19/18030)

Exploration Licence No. 8749 (Act 1992), JODAMA PTY LTD (ACN 095 440 547), County of Kennedy, Map Sheet (8332, 8333), area of 32 units. Request for cancellation was received on 21 May 2019.

REQUESTED CANCELLATIONS

Notice is given that the following authorities have been cancelled:

(EF19/12666)

Exploration Licence No. 6224, THOMSON RESOURCES LTD (ACN 138 358 728), County of Killara, Map Sheet (7736), area of 10 units. Cancellation took effect on 27 May 2019.

(EF19/13173)

Exploration Licence No. 8427, OXLEY RESOURCES LIMITED (ACN 129 777 260), County of Nicholson, Map Sheet (8031), area of 16 units. Cancellation took effect on 23 May 2019.

(EF19/3963)

Exploration Licence No. 8591, LADY ALICE MINES PTY LTD (ACN 605 297 363), County of Bathurst, County of Forbes, County of King and County of Monteagle, Map Sheet (8629, 8630), area of 100 units. Cancellation took effect on 23 May 2019.

(EF19/13297)

Exploration Licence No. 8759, EASTERN COBALT PTY LTD (ACN 625 745 600), County of Murray, Map Sheet (8727), area of 33 units. Cancellation took effect on 23 May 2019.

(EF19/13298)

Exploration Licence No. 8760, EASTERN COBALT PTY LTD (ACN 625 745 600), County of Argyle, Map Sheet (8828), area of 19 units. Cancellation took effect on 23 May 2019.

(n2019-1401)

Crown Land Notices

1300 886 235 www.crownland.nsw.gov.au

NOTIFICATION OF DISPOSAL OF A CROWN ROAD

Section 152B Roads Act 1993

The road hereunder described has been disposed of under section 152B of the *Roads Act 1993*. In accordance with section 152H of that Act, the road comprised therein has ceased to be a Crown road and the rights of passage and access that previously existed in relation to the road are extinguished. Upon disposal, title to the land, comprising the former Crown road, is transferred to freehold.

The Hon Melinda Pavey, MP Minister for Water, Property and Housing

DESCRIPTION

Parish - Belmore; County - Darling

Land District - Tamworth; LGA - Tamworth Regional

Road Disposed: Lot 116 DP 752171, Lot 1 DP 1249388

File No: 12/06061

(n2019-1402)

NOTIFICATION OF DISPOSAL OF A CROWN ROAD

Section 152B Roads Act 1993

The road hereunder described has been disposed of under section 152B of the *Roads Act 1993*. In accordance with section 152H of that Act, the road comprised therein has ceased to be a Crown road and the rights of passage and access that previously existed in relation to the road are extinguished. Upon disposal, title to the land, comprising the former Crown road, is transferred to freehold.

The Hon Melinda Pavey, MP Minister for Water, Property and Housing

DESCRIPTION

 $Parishes-Belime bung,\ The rarbung,\ Burrabijong,\ Waarbilla;\ County-Bland$

Land District - Wyalong; LGA - Bland

Road Disposed: Lots 1-2 DP 1249800, Lots 3-4 DP 1249801

File No: 18/01239

(n2019-1403)

NOTIFICATION OF DISPOSAL OF A CROWN ROAD

Section 152B Roads Act 1993

The road hereunder described has been disposed of under section 152B of the *Roads Act 1993*. In accordance with section 152H of that Act, the road comprised therein has ceased to be a Crown road and the rights of passage and access that previously existed in relation to the road are extinguished. Upon disposal, title to the land, comprising the former Crown road, is transferred to freehold.

The Hon Melinda Pavey, MP Minister for Water, Property and Housing

DESCRIPTION

Parish – Turon; County – Roxburgh

Land District – Bathurst; LGA – Lithgow City

Road Disposed: Lot 2 DP 1250716

File No: 18/06830

(n2019-1404)

Section 152B Roads Act 1993

The road hereunder described has been disposed of under section 152B of the *Roads Act 1993*. In accordance with section 152H of that Act, the road comprised therein has ceased to be a Crown road and the rights of passage and access that previously existed in relation to the road are extinguished. Upon disposal, title to the land, comprising the former Crown road, is transferred to freehold.

The Hon Melinda Pavey, MP Minister for Water, Property and Housing

DESCRIPTION

Parish – Wilton; County – Monteagle Land District – Young; LGA – Hilltops

Road Disposed: Lots 1-3 DP 1243325

File No: 17/02733

(n2019-1405)

NOTIFICATION OF DISPOSAL OF A CROWN ROAD

Section 152B Roads Act 1993

The road hereunder described has been disposed of under section 152B of the *Roads Act 1993*. In accordance with section 152H of that Act, the road comprised therein has ceased to be a Crown road and the rights of passage and access that previously existed in relation to the road are extinguished. Upon disposal, title to the land, comprising the former Crown road, is transferred to freehold.

The Hon Melinda Pavey, MP Minister for Water, Property and Housing

DESCRIPTION

Parish – Wilton; County – Monteagle Land District – Young; LGA – Hilltops

Road Disposed: Lot 4 DP 1243324

File No: 17/02730

(n2019-1406)

NOTIFICATION OF DISPOSAL OF A CROWN ROAD

Section 152B Roads Act 1993

The road hereunder described has been disposed of under section 152B of the *Roads Act 1993*. In accordance with section 152H of that Act, the road comprised therein has ceased to be a Crown road and the rights of passage and access that previously existed in relation to the road are extinguished. Upon disposal, title to the land, comprising the former Crown road, is transferred to freehold.

The Hon Melinda Pavey, MP Minister for Water, Property and Housing

DESCRIPTION

Parish – Ulmarra; County – Clarence

Land District – Grafton; LGA – Clarence Valley

Road Disposed: Lot 1 DP 1233148

File No: 17/04735

(n2019-1407)

Section 152B Roads Act 1993

The road hereunder described has been disposed of under section 152B of the *Roads Act 1993*. In accordance with section 152H of that Act, the road comprised therein has ceased to be a Crown road and the rights of passage and access that previously existed in relation to the road are extinguished. Upon disposal, title to the land, comprising the former Crown road, is transferred to freehold.

The Hon Melinda Pavey, MP Minister for Water, Property and Housing

DESCRIPTION

Parish – Adelong; County – Wynyard Land District – Tumut; LGA – Snowy Valleys

Road Disposed: Lot 1 DP 1245743

File No: 17/06215

(n2019-1408)

NOTIFICATION OF DISPOSAL OF A CROWN ROAD

Section 152B Roads Act 1993

The road hereunder described has been disposed of under section 152B of the *Roads Act 1993*. In accordance with section 152H of that Act, the road comprised therein has ceased to be a Crown road and the rights of passage and access that previously existed in relation to the road are extinguished. Upon disposal, title to the land, comprising the former Crown road, is transferred to freehold.

The Hon Melinda Pavey, MP Minister for Water, Property and Housing

DESCRIPTION

Parish - Numeralla; County - Beresford

Land District - Cooma; LGA - Snowy Monaro Regional

Road Disposed: Lots 1-3 DP 1250830

File No: 09/00830

(n2019-1409)

NOTIFICATION OF DISPOSAL OF A CROWN ROAD

Section 152B Roads Act 1993

The road hereunder described has been disposed of under section 152B of the *Roads Act 1993*. In accordance with section 152H of that Act, the road comprised therein has ceased to be a Crown road and the rights of passage and access that previously existed in relation to the road are extinguished. Upon disposal, title to the land, comprising the former Crown road, is transferred to freehold.

The Hon Melinda Pavey, MP Minister for Water, Property and Housing

DESCRIPTION

Parish - Moira; County - Cadell

Land District – Deniliquin; LGA – Murray River

Road Disposed: Lot 1 DP 1247958

File No: HY85H47

(n2019-1410)

Section 152B Roads Act 1993

The road hereunder described has been disposed of under section 152B of the *Roads Act 1993*. In accordance with section 152H of that Act, the road comprised therein has ceased to be a Crown road and the rights of passage and access that previously existed in relation to the road are extinguished. Upon disposal, title to the land, comprising the former Crown road, is transferred to freehold.

The Hon Melinda Pavey, MP Minister for Water, Property and Housing

DESCRIPTION

Parish – Ulmarra; County – Clarence Land District – Grafton; LGA – Clarence Valley

Road Disposed: Lot 1 DP 1251499

File No: 15/09634

(n2019-1411)

NOTIFICATION OF DISPOSAL OF A CROWN ROAD

Section 152B Roads Act 1993

The road hereunder described has been disposed of under section 152B of the *Roads Act 1993*. In accordance with section 152H of that Act, the road comprised therein has ceased to be a Crown road and the rights of passage and access that previously existed in relation to the road are extinguished. Upon disposal, title to the land, comprising the former Crown road, is transferred to freehold.

The Hon Melinda Pavey, MP Minister for Water, Property and Housing

DESCRIPTION

Parish – Gunambill; County – Urana Land District – Urana; LGA – Federation

Road Disposed: Lot 3 DP 1247741

File No: 18/00330

(n2019-1412)

NOTIFICATION OF DISPOSAL OF A CROWN ROAD

Section 152B Roads Act 1993

The road hereunder described has been disposed of under section 152B of the *Roads Act 1993*. In accordance with section 152H of that Act, the road comprised therein has ceased to be a Crown road and the rights of passage and access that previously existed in relation to the road are extinguished. Upon disposal, title to the land, comprising the former Crown road, is transferred to freehold.

The Hon Melinda Pavey, MP Minister for Water, Property and Housing

DESCRIPTION

Parishes – Burrumbuttock, Hovell; County – Hume Land District – Albury; LGA – Greater Hume Shire

Road Disposed: Lots 11-15 DP 1248061

File No: 18/05648

(n2019-1413)

Section 152B Roads Act 1993

The road hereunder described has been disposed of under section 152B of the *Roads Act 1993*. In accordance with section 152H of that Act, the road comprised therein has ceased to be a Crown road and the rights of passage and access that previously existed in relation to the road are extinguished. Upon disposal, title to the land, comprising the former Crown road, is transferred to freehold.

The Hon Melinda Pavey, MP Minister for Water, Property and Housing

DESCRIPTION

Parish – Narragal; County – Gordon Land District – Molong; LGA – Dubbo Regional

Road Disposed: Lot 1 DP 1240121

•

File No: CL/00469

(n2019-1414)

NOTIFICATION OF DISPOSAL OF A CROWN ROAD

Section 152B Roads Act 1993

The road hereunder described has been disposed of under section 152B of the *Roads Act 1993*. In accordance with section 152H of that Act, the road comprised therein has ceased to be a Crown road and the rights of passage and access that previously existed in relation to the road are extinguished. Upon disposal, title to the land, comprising the former Crown road, is transferred to freehold.

The Hon Melinda Pavey, MP Minister for Water, Property and Housing

DESCRIPTION

Parish – Gil Gil; County – Stapylton

Land District – Moree; LGA – Moree Plains

Road Disposed: Lot 2 DP 1243313

File No: 14/05208

(n2019-1415)

NOTIFICATION OF DISPOSAL OF A CROWN ROAD

Section 152B Roads Act 1993

The road hereunder described has been disposed of under section 152B of the *Roads Act 1993*. In accordance with section 152H of that Act, the road comprised therein has ceased to be a Crown road and the rights of passage and access that previously existed in relation to the road are extinguished. Upon disposal, title to the land, comprising the former Crown road, is transferred to freehold.

The Hon Melinda Pavey, MP Minister for Water, Property and Housing

DESCRIPTION

Parish – Blackman; County – Georgiana

Land District - Crookwell; LGA - Upper Lachlan Shire

Road Disposed: Lots 1-2 DP 1247104 subject to easement created by Deposited Plan 1247104

File No: 11/10512

(n2019-1416)

Section 152B Roads Act 1993

The road hereunder described has been disposed of under section 152B of the *Roads Act 1993*. In accordance with section 152H of that Act, the road comprised therein has ceased to be a Crown road and the rights of passage and access that previously existed in relation to the road are extinguished. Upon disposal, title to the land, comprising the former Crown road, is transferred to freehold.

The Hon Melinda Pavey, MP Minister for Water, Property and Housing

DESCRIPTION

Parish – Merrigal; County – Ewenmar Land District – Warren; LGA – Warren

Road Disposed: Lots 5-9 DP 1249386

File No: 18/05716

(n2019-1417)

NOTIFICATION OF DISPOSAL OF A CROWN ROAD

Section 152B Roads Act 1993

The road hereunder described has been disposed of under section 152B of the *Roads Act 1993*. In accordance with section 152H of that Act, the road comprised therein has ceased to be a Crown road and the rights of passage and access that previously existed in relation to the road are extinguished. Upon disposal, title to the land, comprising the former Crown road, is transferred to freehold.

The Hon Melinda Pavey, MP Minister for Water, Property and Housing

DESCRIPTION

Parish – East Waradgery; County – Waradgery Land District – Hay; LGA – Hay

Road Disposed: Lot 1 DP 1250416

File No: 07/6126

(n2019-1418)

NOTIFICATION OF DISPOSAL OF A CROWN ROAD

Section 152B Roads Act 1993

The road hereunder described has been disposed of under section 152B of the *Roads Act 1993*. In accordance with section 152H of that Act, the road comprised therein has ceased to be a Crown road and the rights of passage and access that previously existed in relation to the road are extinguished. Upon disposal, title to the land, comprising the former Crown road, is transferred to freehold.

The Hon Melinda Pavey, MP Minister for Water, Property and Housing

DESCRIPTION

Parishes – Three Brothers, Bringellet; County – Bathurst Land District – Bathurst; LGA – Blayney

Road Disposed: Lots 1-2 DP 1250717

File No: 18/03629

(n2019-1419)

Section 152B Roads Act 1993

The road hereunder described has been disposed of under section 152B of the *Roads Act 1993*. In accordance with section 152H of that Act, the road comprised therein has ceased to be a Crown road and the rights of passage and access that previously existed in relation to the road are extinguished. Upon disposal, title to the land, comprising the former Crown road, is transferred to freehold.

The Hon Melinda Pavey, MP Minister for Water, Property and Housing

DESCRIPTION

Parish – Clermiston; County – Bourke Land District – Wyalong; LGA – Bland

Road Disposed: Lot 1 DP 1243600

File No: 18/02703

(n2019-1420)

NOTIFICATION OF DISPOSAL OF A CROWN ROAD

Section 152B Roads Act 1993

The road hereunder described has been disposed of under section 152B of the *Roads Act 1993*. In accordance with section 152H of that Act, the road comprised therein has ceased to be a Crown road and the rights of passage and access that previously existed in relation to the road are extinguished. Upon disposal, title to the land, comprising the former Crown road, is transferred to freehold.

The Hon Melinda Pavey, MP Minister for Water, Property and Housing

DESCRIPTION

Parish – Rushforth; County – Clarence Land District – Grafton; LGA – Clarence Valley

Road Disposed: Lot 1 DP 1247178

File No: 18/04238

(n2019-1421)

NOTIFICATION OF DISPOSAL OF A CROWN ROAD

Section 152B Roads Act 1993

The road hereunder described has been disposed of under section 152B of the *Roads Act 1993*. In accordance with section 152H of that Act, the road comprised therein has ceased to be a Crown road and the rights of passage and access that previously existed in relation to the road are extinguished. Upon disposal, title to the land, comprising the former Crown road, is transferred to freehold.

The Hon Melinda Pavey, MP Minister for Water, Property and Housing

DESCRIPTION

Parish – Wamboin; County – Murray

Land District – Queanbeyan; LGA – Queanbeyan-Palerang Regional

Road Disposed: Lot 2 DP 1249966

File No: 18/07925

(n2019-1422)

Section 152B Roads Act 1993

The road hereunder described has been disposed of under section 152B of the *Roads Act 1993*. In accordance with section 152H of that Act, the road comprised therein has ceased to be a Crown road and the rights of passage and access that previously existed in relation to the road are extinguished. Upon disposal, title to the land, comprising the former Crown road, is transferred to freehold.

The Hon Melinda Pavey, MP Minister for Water, Property and Housing

DESCRIPTION

Parish – Nelgowrie; County – Leichhardt Land District – Coonamble; LGA – Coonamble

Road Disposed: Lot 61 DP 1238622

File No: 17/08769

(n2019-1423)

NOTIFICATION OF DISPOSAL OF A CROWN ROAD

Section 152B Roads Act 1993

The road hereunder described has been disposed of under section 152B of the *Roads Act 1993*. In accordance with section 152H of that Act, the road comprised therein has ceased to be a Crown road and the rights of passage and access that previously existed in relation to the road are extinguished. Upon disposal, title to the land, comprising the former Crown road, is transferred to freehold.

The Hon Melinda Pavey, MP Minister for Water, Property and Housing

DESCRIPTION

Parish – Ginninderra; County – Murray Land District – Queanbeyan; LGA – Yass Valley

Road Disposed: Lot 2 DP 1246061

File No: 18/04488

(n2019-1424)

NOTIFICATION OF DISPOSAL OF A CROWN ROAD

Section 152B Roads Act 1993

The road hereunder described has been disposed of under section 152B of the *Roads Act 1993*. In accordance with section 152H of that Act, the road comprised therein has ceased to be a Crown road and the rights of passage and access that previously existed in relation to the road are extinguished. Upon disposal, title to the land, comprising the former Crown road, is transferred to freehold.

The Hon Melinda Pavey, MP Minister for Water, Property and Housing

DESCRIPTION

Parish - Grabben Gullen; County - King

Land District - Crookwell; LGA - Upper Lachlan Shire

Road Disposed: Lot 2 DP 1247510

File No: 18/05599

(n2019-1425)

NOTIFICATION OF CLOSING OF A ROAD

In pursuance of section 37 of the *Roads Act 1993* the road hereunder described is closed. The lands comprised therein cease to be public road and the rights of passage and access that previously existed in relation to the road are extinguished. Upon closing, title to the land, comprising the former public road, vests in the body specified in the Schedule hereunder.

The Hon Melinda Pavey, MP Minister for Water, Property and Housing

DESCRIPTION

Parish – Warrazambil; County – Rous Land District – Casino; LGA – Kyogle

Road Closed: 1/1240442

File No: 16/00895

SCHEDULE

On closing, the land within Lot/s 1/1240442 will remain vested in The State of New South Wales as Crown land.

(n2019-1426)

NOTIFICATION OF DISPOSAL OF A CROWN ROAD

Section 152B Roads Act 1993

The road hereunder described has been disposed of under section 152B of the *Roads Act 1993*. In accordance with section 152H of that Act, the road comprised therein has ceased to be a Crown road and the rights of passage and access that previously existed in relation to the road are extinguished. Upon disposal, title to the land, comprising the former Crown road, is transferred to freehold.

The Hon Melinda Pavey, MP Minister for Water, Property and Housing

DESCRIPTION

Parish – Billinudgel; County – Rous Land District – Murwillumbah; LGA – Byron

Road Disposed: Lot 1 DP 1236204

File No: 14/05031

(n2019-1427)

NOTIFICATION OF DISPOSAL OF A CROWN ROAD

Section 152B Roads Act 1993

The road hereunder described has been disposed of under section 152B of the *Roads Act 1993*. In accordance with section 152H of that Act, the road comprised therein has ceased to be a Crown road and the rights of passage and access that previously existed in relation to the road are extinguished. Upon disposal, title to the land, comprising the former Crown road, is transferred to freehold.

The Hon Melinda Pavey, MP Minister for Water, Property and Housing

DESCRIPTION

Parishes – Bundarra, Mckinnon; Counties – Darling, Murchison Land District – Bingara; LGA – Gwydir

Road Disposed: Lot 1 DP 1234050

File No: 14/10672

(n2019-1428)

Section 152B Roads Act 1993

The road hereunder described has been disposed of under section 152B of the *Roads Act 1993*. In accordance with section 152H of that Act, the road comprised therein has ceased to be a Crown road and the rights of passage and access that previously existed in relation to the road are extinguished. Upon disposal, title to the land, comprising the former Crown road, is transferred to freehold.

The Hon Melinda Pavey, MP

Minister for Water, Property and Housing

DESCRIPTION

Parish – Terania; County – Rous Land District – Lismore; LGA – Lismore

Road Disposed: Lot 2 DP 1225268

File No: 16/04587

(n2019-1429)

ROADS ACT 1993

ORDER

Transfer of Crown Road to a Council

In pursuance of the provisions of Section 152I of the *Roads Act 1993*, the Crown road specified in Schedule 1 is transferred to the roads authority specified in Schedule 2 hereunder as from the date of publication of this notice and as from that date the road specified in Schedule 1 ceases to be a Crown road.

The Hon Melinda Pavey, MP

Minister for Water, Property and Housing

SCHEDULE 1

Parish: Peters

County: Wellington
Land District: Mudgee

LGA: Mid-Western Regional

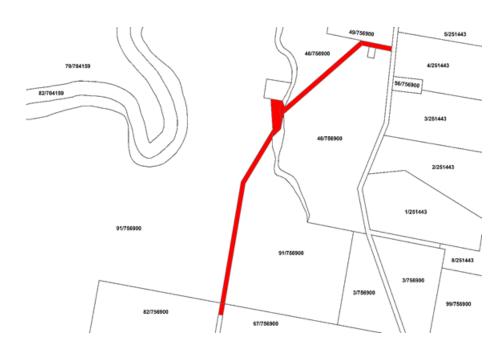
DESCRIPTION: Crown road through Lot 46 DP756900, Sweepys Creek, Lot 91 DP756900 and

extending 50 meters between Lots 82 & 67 DP756900, as shown on diagram below.

SCHEDULE 2

Roads Authority: MID-WESTERN REGIONAL COUNCIL

DoI Ref: 17/10241



(n2019-1430)

ROADS ACT 1993

ORDER

Transfer of Crown Road to a Council

In pursuance of the provisions of Section 152I of the *Roads Act 1993*, the Crown road specified in Schedule 1 is transferred to the roads authority specified in Schedule 2 hereunder as from the date of publication of this notice and as from that date the road specified in Schedule 1 ceases to be a Crown road.

The Hon Melinda Pavey, MP Minister for Water, Property and Housing

SCHEDULE 1

Parish: Illaroo
County: Camden
Land District: Nowra
LGA: Shoalhaven

DESCRIPTION: Crown road south of Lot 5 DP 609294 as shown on diagram below.



SCHEDULE 2

Roads Authority: Shoalhaven City Council

Council's Ref: SF10555

DoI-Lands & Water Ref: 19/01690#01

(n2019-1431)

ROADS ACT 1993

ORDER

Transfer of Crown Road to a Council

In pursuance of the provisions of Section 152I of the *Roads Act 1993*, the Crown road specified in Schedule 1 is transferred to the roads authority specified in Schedule 2 hereunder as from the date of publication of this notice and as from that date the road specified in Schedule 1 ceases to be a Crown road.

The Hon Melinda Pavey, MP Minister for Water, Property and Housing

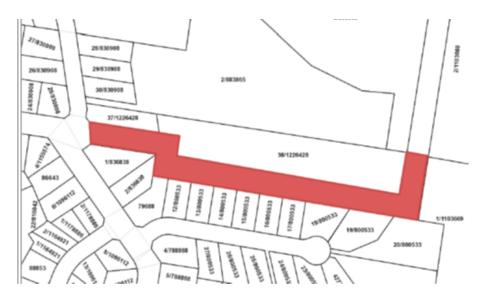
SCHEDULE 1

Parish: Lismore County: Rous

Land District: Lismore LGA: Lismore

DESCRIPTION: Crown public road south and west of Lots 37 & 38 DP 1226428 as shown on diagram

below.



SCHEDULE 2

Roads Authority: Lismore City Council

Council's Ref: 5.2015.165.3

DoI-Lands & Water Ref: W608454 & 19/01997

(n2019-1432)

NOTIFICATION OF CLOSING OF A ROAD

In pursuance of the provisions of the *Roads Act 1993* and the savings and transitional provisions set out in clause 19A and 44 of Schedule 7 to the *Crown Land Management Act 2016*, which provide the Minister responsible for administering the *Crown Land Management Act 2016* with the power to close council roads under the provisions of the *Roads Act 1993* as in force immediately before the amendments had effect the road hereunder described is closed and the lands comprised therein cease to be public road and the rights of passage and access that previously existed in relation to the road is extinguished. Upon closing, title to the land, comprising the former public road, vests in the body specified in the Schedule hereunder.

The Hon Melinda Pavey, MP Minister for Water, Property and Housing

DESCRIPTION

Parish – South Codrington; County – Richmond Land District – Casino; LGA – Richmond Valley

Road Closed: Lot 2, 3 DP 1242569

File No: 17/09963

SCHEDULE

On closing, the land within Lot 2 DP1242569 will remain vested in the State of New South Wales as Crown land. On closing, the land within Lot 3 DP1242569 will become vested in the State of New South Wales as Crown land.

(n2019-1433)

Section 152B Roads Act 1993

The road hereunder described has been disposed of under section 152B of the *Roads Act 1993*. In accordance with section 152H of that Act, the road comprised therein has ceased to be a Crown road and the rights of passage and access that previously existed in relation to the road are extinguished. Upon disposal, title to the land, comprising the former Crown road, is transferred to freehold.

The Hon Melinda Pavey, MP Minister for Water, Property and Housing

DESCRIPTION

Parish – Terrergee; County – Courallie Land District – Moree; LGA – Moree Plains

Road Disposed: Lot 1 DP 1248830

File No: 07/5439

(n2019-1434)

NOTIFICATION OF DISPOSAL OF A CROWN ROAD

Section 152B Roads Act 1993

The road hereunder described has been disposed of under section 152B of the *Roads Act 1993*. In accordance with section 152H of that Act, the road comprised therein has ceased to be a Crown road and the rights of passage and access that previously existed in relation to the road are extinguished. Upon disposal, title to the land, comprising the former Crown road, is transferred to freehold.

The Hon Melinda Pavey, MP Minister for Water, Property and Housing

DESCRIPTION

Parish – Boo Boo; County – Courallie Land District – Moree; LGA – Moree Plains

Road Disposed: Lot 1 DP 1248469

File No: 09/08268

(n2019-1435)

NOTIFICATION OF DISPOSAL OF A CROWN ROAD

Section 152B Roads Act 1993

The road hereunder described has been disposed of under section 152B of the *Roads Act 1993*. In accordance with section 152H of that Act, the road comprised therein has ceased to be a Crown road and the rights of passage and access that previously existed in relation to the road are extinguished. Upon disposal, title to the land, comprising the former Crown road, is transferred to freehold.

The Hon Melinda Pavey, MP Minister for Water, Property and Housing

DESCRIPTION

Parish – Newrybar; County – Rous Land District – Lismore; LGA – Ballina

Road Disposed: Lot 1 DP 1245519

File No: 18/03030

(n2019-1436)

Section 152B Roads Act 1993

The road hereunder described has been disposed of under section 152B of the *Roads Act 1993*. In accordance with section 152H of that Act, the road comprised therein has ceased to be a Crown road and the rights of passage and access that previously existed in relation to the road are extinguished. Upon disposal, title to the land, comprising the former Crown road, is transferred to freehold.

The Hon Melinda Pavey, MP Minister for Water, Property and Housing

DESCRIPTION

Parish – Boo Boo; County – Courallie Land District – Moree; LGA – Moree Plains

Road Disposed: Lots 2-3 DP 1248986

File No: 18/06622

(n2019-1437)

NOTIFICATION OF DISPOSAL OF A CROWN ROAD

Section 152B Roads Act 1993

The road hereunder described has been disposed of under section 152B of the *Roads Act 1993*. In accordance with section 152H of that Act, the road comprised therein has ceased to be a Crown road and the rights of passage and access that previously existed in relation to the road are extinguished. Upon disposal, title to the land, comprising the former Crown road, is transferred to freehold.

The Hon Melinda Pavey, MP Minister for Water, Property and Housing

DESCRIPTION

Parish – Murrabrine; County – Dampier Land District – Bega; LGA – Bega Valley

Road Disposed: Lot 1 DP 1240608

File No: 17/10627

(n2019-1438)

NOTIFICATION OF DISPOSAL OF A CROWN ROAD

Section 152B Roads Act 1993

The road hereunder described has been disposed of under section 152B of the *Roads Act 1993*. In accordance with section 152H of that Act, the road comprised therein has ceased to be a Crown road and the rights of passage and access that previously existed in relation to the road are extinguished. Upon disposal, title to the land, comprising the former Crown road, is transferred to freehold.

The Hon Melinda Pavey, MP Minister for Water, Property and Housing

DESCRIPTION

Parish - Bexhill; County - Rous Land District - Lismore; LGA - Byron

Road Disposed: Lot 1 DP 1247453

File No: 18/06054

(n2019-1439)

Section 152B Roads Act 1993

The road hereunder described has been disposed of under section 152B of the *Roads Act 1993*. In accordance with section 152H of that Act, the road comprised therein has ceased to be a Crown road and the rights of passage and access that previously existed in relation to the road are extinguished. Upon disposal, title to the land, comprising the former Crown road, is transferred to freehold.

The Hon Melinda Pavey, MP Minister for Water, Property and Housing

DESCRIPTION

Parish - Robertson; County - Buller Land District - Casino; LGA - Kyogle

Road Disposed: Lot 1 DP 1247956

File No: 17/10626

(n2019-1440)

NOTIFICATION OF DISPOSAL OF A CROWN ROAD

Section 152B Roads Act 1993

The road hereunder described has been disposed of under section 152B of the *Roads Act 1993*. In accordance with section 152H of that Act, the road comprised therein has ceased to be a Crown road and the rights of passage and access that previously existed in relation to the road are extinguished. Upon disposal, title to the land, comprising the former Crown road, is transferred to freehold.

The Hon Melinda Pavey, MP Minister for Water, Property and Housing

DESCRIPTION

Parish - Kameruka; County - Auckland Land District - Bega; LGA - Bega Valley

Road Disposed: Lot 2 DP 252585, Lot 2 DP 1248472

File No: 18/06745

(n2019-1441)

NOTIFICATION OF DISPOSAL OF A CROWN ROAD

Section 152B Roads Act 1993

The road hereunder described has been disposed of under section 152B of the *Roads Act 1993*. In accordance with section 152H of that Act, the road comprised therein has ceased to be a Crown road and the rights of passage and access that previously existed in relation to the road are extinguished. Upon disposal, title to the land, comprising the former Crown road, is transferred to freehold.

The Hon Melinda Pavey, MP Minister for Water, Property and Housing

DESCRIPTION

Parish - Auburn Vale; County - Hardinge Land District - Inverell; LGA - Inverell

Road Disposed: Lot 1 DP 1244891

File No: 18/03035

(n2019-1442)

Section 152B Roads Act 1993

The road hereunder described has been disposed of under section 152B of the *Roads Act 1993*. In accordance with section 152H of that Act, the road comprised therein has ceased to be a Crown road and the rights of passage and access that previously existed in relation to the road are extinguished. Upon disposal, title to the land, comprising the former Crown road, is transferred to freehold.

The Hon Melinda Pavey, MP Minister for Water, Property and Housing

DESCRIPTION

Parish - Boo Boo; County - Courallie Land District - Moree; LGA - Moree Plains

Road Disposed: Lot 2 DP 589068, Lot 1 DP 1248471

File No: 14/08054

(n2019-1443)

NOTIFICATION OF CLOSING OF A ROAD

In pursuance of the provisions of the *Roads Act 1993* and the savings and transitional provisions set out in clause 19A of Schedule 7 to the *Crown Land Management Act 2016*, which provide the Minister responsible for administering the *Crown Land Management Act 2016* with the power to close council roads under the provisions of the *Roads Act 1993* as in force immediately before the amendments had effect the road hereunder described is closed and the lands comprised therein cease to be public road and the rights of passage and access that previously existed in relation to the road is extinguished. Upon closing, title to the land, comprising the former public road, vests in the body specified in the Schedule hereunder.

The Hon Melinda Pavey, MP Minister for Water, Property and Housing

DESCRIPTION

Parish - Bulgary; County - Mitchell

Land District - Wagga Wagga; LGA - Wagga Wagga

Road Closed: Lot 1 DP 1253018

File No: 11/08337

SCHEDULE

On closing, the land within Lot 1 will become vested in the State of New South Wales as Crown land.

(n2019-1444)

NOTIFICATION OF CLOSING OF A ROAD

In pursuance of the provisions of the *Roads Act 1993* and the savings and transitional provisions set out in clause 19A and 44 of Schedule 7 to the *Crown Land Management Act 2016*, which provide the Minister responsible for administering the *Crown Land Management Act 2016* with the power to close council roads under the provisions of the *Roads Act 1993* as in force immediately before the amendments had effect the road hereunder described is closed and the lands comprised therein cease to be public road and the rights of passage and access that previously existed in relation to the road is extinguished. Upon closing, title to the land, comprising the former public road, vests in the body specified in the Schedule hereunder.

The Hon Melinda Pavey, MP Minister for Water, Property and Housing

DESCRIPTION

Parish – Gooramma; County – Harden Land District – Boorowa; LGA – Hilltops

Road Closed: Lot 1 & 2 DP1238621

File No: 17/06394

SCHEDULE

On closing, the land within Lot 1 DP1238621 will remain vested in the State of New South Wales as Crown land. On closing, the land within Lot 2 DP1238621 will become vested in the State of New South Wales as Crown land.

(n2019-1445)

NOTIFICATION OF CLOSING OF A ROAD

In pursuance of the provisions of the *Roads Act 1993* and the savings and transitional provisions set out in clause 19A and 44 of Schedule 7 to the *Crown Land Management Act 2016*, which provide the Minister responsible for administering the *Crown Land Management Act 2016* with the power to close council roads under the provisions of the *Roads Act 1993* as in force immediately before the amendments had effect the road hereunder described is closed and the lands comprised therein cease to be public road and the rights of passage and access that previously existed in relation to the road is extinguished. Upon closing, title to the land, comprising the former public road, vests in the body specified in the Schedule hereunder.

The Hon Melinda Pavey, MP Minister for Water, Property and Housing

DESCRIPTION

Parish – Omadale, Moonan; County – Durham Land District – Scone; LGA – Upper Hunter

Road Closed: Lots 3, 5-6 DP 1188238

File No: 08/2718

SCHEDULE

On closing, the land within Lot/s 3 & 5 will remain vested in the State of New South Wales as Crown land.

On closing, the land within Lot/s 6 will remain and become vested in the State of New South Wales as Crown land.

Council Ref: OUT 14815/11

(n2019-1446)

NOTIFICATION OF DISPOSAL OF A CROWN ROAD

Section 152B Roads Act 1993

The road hereunder described has been disposed of under section 152B of the *Roads Act 1993*. In accordance with section 152H of that Act, the road comprised therein has ceased to be a Crown road and the rights of passage and access that previously existed in relation to the road are extinguished. Upon disposal, title to the land, comprising the former Crown road, is transferred to freehold.

The Hon Melinda Pavey, MP Minister for Water, Property and Housing

DESCRIPTION

Parish - Colo; County - Camden Land District - Moss Vale; LGA - Wingecarribee

Road Disposed: Lot 6 DP 1241106

File No: 17/04899

(n2019-1447)

NOTIFICATION OF CLOSING OF A ROAD

In pursuance of the provisions of the *Roads Act 1993* and the savings and transitional provisions set out in clause 19A and 44 of Schedule 7 to the *Crown Land Management Act 2016*, which provide the Minister responsible for administering the *Crown Land Management Act 2016* with the power to close council roads under the provisions of the *Roads Act 1993* as in force immediately before the amendments had effect the road hereunder described is closed and the lands comprised therein cease to be public road and the rights of passage and access that previously existed in relation to the road is extinguished. Upon closing, title to the land, comprising the former public road, vests in the body specified in the Schedule hereunder.

The Hon Melinda Pavey, MP Minister for Water, Property and Housing

DESCRIPTION

Parishes - Carual & Warren; County - Oxley
Land District - Warren; LGA - Warren

Road Closed: Lots 41 & 42 DP1252742:

File No: 11/03930:JT

SCHEDULE

On closing, the land within Lots 41 & 42 DP1252742 will remain vested or will become vested in the State of New South Wales as Crown land.

(n2019-1448)

NOTIFICATION OF DISPOSAL OF A CROWN ROAD

Section 152B Roads Act 1993

The road hereunder described has been disposed of under section 152B of the *Roads Act 1993*. In accordance with section 152H of that Act, the road comprised therein has ceased to be a Crown road and the rights of passage and access that previously existed in relation to the road are extinguished. Upon disposal, title to the land, comprising the former Crown road, is transferred to freehold.

The Hon Melinda Pavey, MP Minister for Water, Property and Housing

DESCRIPTION

Parish - Lismore; County - Rous Land District - Lismore; LGA - Lismore

Road Disposed: Lot 1 DP 1248423

File No: 18/05453

(n2019-1449)

NOTIFICATION OF DISPOSAL OF A CROWN ROAD

Section 152B Roads Act 1993

The road hereunder described has been disposed of under section 152B of the *Roads Act 1993*. In accordance with section 152H of that Act, the road comprised therein has ceased to be a Crown road and the rights of passage and access that previously existed in relation to the road are extinguished. Upon disposal, title to the land, comprising the former Crown road, is transferred to freehold.

The Hon Melinda Pavey, MP Minister for Water, Property and Housing

DESCRIPTION

Parish - Humula; County - Wynyard

Land District - Tumbarumba North; LGA - Wagga Wagga

Road Disposed: Lot 2 DP 1238284

File No: 17/09052

(n2019-1450)

NOTIFICATION OF DISPOSAL OF A CROWN ROAD

Section 152B Roads Act 1993

The road hereunder described has been disposed of under section 152B of the *Roads Act 1993*. In accordance with section 152H of that Act, the road comprised therein has ceased to be a Crown road and the rights of passage and access that previously existed in relation to the road are extinguished. Upon disposal, title to the land, comprising the former Crown road, is transferred to freehold.

The Hon Melinda Pavey, MP Minister for Water, Property and Housing

DESCRIPTION

Parish - Rose Valley; County - Beresford

Land District - Cooma; LGA - Snowy Monaro Regional

Road Disposed: Lot 2 DP 1243989

File No: 18/03020

(n2019-1451)

NOTIFICATION OF DISPOSAL OF A CROWN ROAD

Section 152B Roads Act 1993

The road hereunder described has been disposed of under section 152B of the *Roads Act 1993*. In accordance with section 152H of that Act, the road comprised therein has ceased to be a Crown road and the rights of passage and access that previously existed in relation to the road are extinguished. Upon disposal, title to the land, comprising the former Crown road, is transferred to freehold.

The Hon Melinda Pavey, MP Minister for Water, Property and Housing

DESCRIPTION

Parish - Graham; County - Jamison Land District - Narrabri; LGA - Walgett

Road Disposed: Lots 1-4 DP 1244479

File No: 18/03280

(n2019-1452)

NOTIFICATION OF DISPOSAL OF A CROWN ROAD

Section 152B Roads Act 1993

The road hereunder described has been disposed of under section 152B of the *Roads Act 1993*. In accordance with section 152H of that Act, the road comprised therein has ceased to be a Crown road and the rights of passage and access that previously existed in relation to the road are extinguished. Upon disposal, title to the land, comprising the former Crown road, is transferred to freehold.

The Hon Melinda Pavey, MP Minister for Water, Property and Housing

DESCRIPTION

Parish - Coutts; County - Buller Land District - Casino; LGA - Tenterfield

Road Disposed: Lot 1 DP 1244477

File No: 18/03024

(n2019-1453)

NOTIFICATION OF DISPOSAL OF A CROWN ROAD

Section 152B Roads Act 1993

The road hereunder described has been disposed of under section 152B of the *Roads Act 1993*. In accordance with section 152H of that Act, the road comprised therein has ceased to be a Crown road and the rights of passage and access that previously existed in relation to the road are extinguished. Upon disposal, title to the land, comprising the former Crown road, is transferred to freehold.

The Hon Melinda Pavey, MP Minister for Water, Property and Housing

DESCRIPTION

Parish - Carlton; County - Bathurst Land District - Blayney; LGA - Blayney Road Disposed: Lot 4 DP 1248939

File No: 18/06669

(n2019-1454)

NOTIFICATION OF DISPOSAL OF A CROWN ROAD

Section 152B Roads Act 1993

The road hereunder described has been disposed of under section 152B of the *Roads Act 1993*. In accordance with section 152H of that Act, the road comprised therein has ceased to be a Crown road and the rights of passage and access that previously existed in relation to the road are extinguished. Upon disposal, title to the land, comprising the former Crown road, is transferred to freehold.

The Hon Melinda Pavey, MP Minister for Water, Property and Housing

DESCRIPTION

Parish - Coutts; County - Buller Land District - Casino; LGA - Tenterfield

Road Disposed: Lot 2 DP 1245742

File No: 18/03027

(n2019-1455)

NOTIFICATION OF DISPOSAL OF A CROWN ROAD

Section 152B Roads Act 1993

The road hereunder described has been disposed of under section 152B of the *Roads Act 1993*. In accordance with section 152H of that Act, the road comprised therein has ceased to be a Crown road and the rights of passage and access that previously existed in relation to the road are extinguished. Upon disposal, title to the land, comprising the former Crown road, is transferred to freehold.

The Hon Melinda Pavey, MP Minister for Water, Property and Housing

DESCRIPTION

Parish - Wongawanga; County - Fitzroy Land District - Bellingen; LGA - Coffs Harbour

Road Disposed: Lot 1 DP 1245741

File No: 18/01578

(n2019-1456)

NOTIFICATION OF DISPOSAL OF A CROWN ROAD

Section 152B Roads Act 1993

The road hereunder described has been disposed of under section 152B of the *Roads Act 1993*. In accordance with section 152H of that Act, the road comprised therein has ceased to be a Crown road and the rights of passage and access that previously existed in relation to the road are extinguished. Upon disposal, title to the land, comprising the former Crown road, is transferred to freehold.

The Hon Melinda Pavey, MP Minister for Water, Property and Housing

DESCRIPTION

Parish - Lismore; County - Rous Land District - Lismore; LGA - Lismore

Road Disposed: Lot 2 DP 1248424

File No: 18/05455

(n2019-1457)

ROADS ACT 1993

ORDER

Transfer of Crown Road to a Council

In pursuance of the provisions of Section 152I of the *Roads Act 1993*, the Crown road specified in Schedule 1 is transferred to the roads authority specified in Schedule 2 hereunder as from the date of publication of this notice and as from that date the road specified in Schedule 1 ceases to be a Crown road.

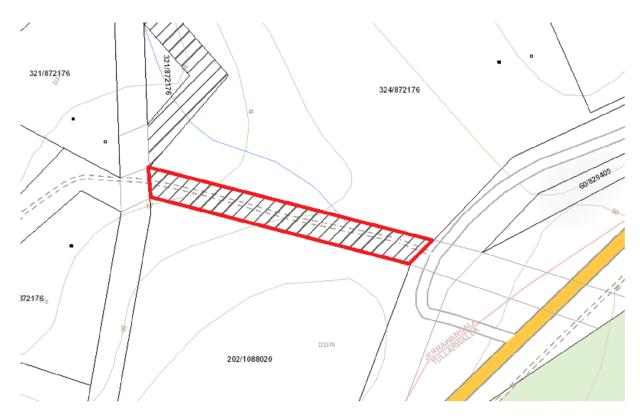
The Hon Melinda Pavey, MP Minister for Water, Property and Housing

SCHEDULE 1

Parish: Farnham
County: St Vincent
Land District: Nowra
LGA: Shoalhaven

DESCRIPTION: Crown road between Lot 324 DP 872176 and Lot 202 DP 1088020

as shown outlined in red on diagram below.



SCHEDULE 2

Roads Authority: Shoalhaven City Council Council's Ref: 43271E (D19/152317)

DoI-Lands & Water Ref: 19/01690#02

(n2019-1458)

CROWN LAND MANAGEMENT ACT 2016

AUTHORISATION OF USE FOR ADDITIONAL PURPOSE UNDER S 2.14

Pursuant to section 2.14 of the *Crown Land Management Act 2016*, the Crown land specified in Column 2 of the following Schedule is authorised to be used for the additional purpose(s) specified opposite in Column 1 of the Schedule.

The Hon Melinda Pavey, MP Minister for Water, Property and Housing

Schedule

Column 1	Column 2
community purposes	Reserve No. 1571
	Public Purpose: public recreation
	Notified: 10 March 1884
	File Reference: AE79R3#02

(n2019-1459)

APPOINTMENT OF CROWN LAND MANAGER

Pursuant to clause 3.3 of Part 3 to the *Crown Land Management Act 2016*, the persons specified in Column 1 of the Schedule hereunder are appointed, for the terms of office specified in that Column, as Crown land manager of the land referred to in Column2 of the Schedule.

It is a condition of the appointment that the performance of duties as Crown land manager must be in compliance with the code of conduct adopted under section 440 of the *Local Government Act 1993*.

The Hon Melinda Pavey, MP Minister for Water, Property and Housing

Schedule

Column 1	Column 2
Wingecarribee Shire Council	Reserve No. 252
ABN: 49 546 344 354	Public Purpose: public recreation
	Notified: 3 August 1885
For a term commencing the date of this notice	
	File Reference: GB91R22

(n2019-1460)

REVOCATION OF RESERVATION OF CROWN LAND

Pursuant to section 2.11 of the *Crown Lands Management Act 2016*, the reservation of Crown land specified in Column 1 of the Schedule hereunder is revoked to the extent specified opposite thereto in Column 2 of the Schedule.

The Hon Melinda Pavey, MP Minister for Water, Property and Housing

SCHEDULE

Column 1	Column 2
Parish: Keirangunyah, Derrina, Dunlop, Louth, Buckwaroon, Kaloogleguy, Kiantharillany, Winbar, Toy, Cookadini, Wittagoona, Yandagulla, Booroondara,	The part of reserve 1055 running along the Western side of Lot 598 DP 761562 being an area of approximately 1750 ha
County: Yanda, Robinson	
Land District: Bourke, Cobar	This part co-exists with Western Lands Lease 2589
Local Government Area: Cobar, Bourke	

Locality: Kerrigundi, Cobar, Louth

Reserve No: 1055

Public Purpose: Travelling Stock

Notified: 11 August 1884

File Reference WLL980-1#01

Column 1	Column 2
Parish: Derrina, Louth, Dunlop	The part of reserve 1061 overlaying an area in the South Western corner of Lot 598 DP 761562 being an area of approximately 541.53 ha
County: Yanda	
Land District: Bourke	
Local Government Area: Cobar, Bourke	
Locality: Louth, Kerrigundi	
Reserve No: 1061	This part co-exists with Western Lands
Public Purpose: Camping and Water	Lease 2589
Notified: 11 August 1884	
File Reference WLL980-1#01	

Column 1	Column 2
Parish: Bourke, Moodana, Buckinbe, Darling, Winbar, Manwanga, Redbank, Warrego, Woolla, Banga, Weelong, Canpadore, Cumbedore, Jandra, Miendetta, Tuppulmummi, Weelongbar, Albert, Greenough, Wallandra, Rankin, Salisbury, Tatiara, Yandagulla	The part of reserve 29031 running through the northern end of Lot 6195 DP 769047 being an area of approximately 226.8 ha
County: Cowper, Rankin, Yanda	The part of reserve 29031 running
Land District: Bourke	through the northern end of Lot 6196
Local Government Area: Bourke, Cobar	DP 769048 being an area of
Locality: Bourke, Gunderbooka, Louth, Tilpa	approximately 323.4 ha
Reserve No: 29031	
Public Purpose: Travelling Stock	These parts co-exists with Western
Notified: 4 March 1899	Lands Lease 980
File Reference WLL980-1#01	

Column 1	Column 2
Parish: Bourke, Moodana, Buckinbe, Darling, Winbar, Manwanga, Redbank, Warrego, Woolla, Banga, Weelong, Canpadore, Cumbedore, Jandra, Miendetta, Tuppulmummi, Weelongbar, Albert, Greenough, Wallandra, Rankin, Salisbury, Tatiara, Yandagulla	The part of reserve 29031 running through the northern section of Lot 6193 DP 769043 being an area of approximately 2023 ha
County: Cowper, Rankin, Yanda	This part co-exists with Western Lands
Land District: Bourke	Lease 1601
Local Government Area: Bourke, Cobar	
Locality: Bourke, Gunderbooka, Louth, Tilpa	
Reserve No: 29031	

Public Purpose: Travelling Stock

Notified: 4 March 1899

File Reference WLL980-1#01

Column 1	Column 2
Parish: Cliffs	The part of reserve 76143 wholly within Lot 1 DP 1197180 being an area of approximately 32.69 ha
County: Wentworth	
Land District: Wentworth	
Local Government Area: Wentworth	
Locality: Trentham Cliffs	This part co-exists with Western Lands
Reserve No: 76143	Lease 9568
Public Purpose: Camping & Travelling Stock	
Notified: 7 August 1953	
File Reference 08/9992#01	

Column 1	Column 2
Parish: Hyandra, Back Whoey, Ulalu, Ulambong	The part of reserve 12068 within Lot 1 DP 1041337 being an area of approximately 22.73 ha in the South Eastern corner of the lot
County: Blaxland	
Land District: Hillston North	
Local Government Area: Cobar	
Locality: Euabalong	
Reserve No: 12068	This part co-exists with Western Lands
Public Purpose: Travelling Stock	Lease 13525
Notified: 10 January 1891	
File Reference WLL13525-2#01	

Column 1	Column 2
Parish: Jundrie, Uranaway, North Hyandra, West Uabba, Buckley, Back Whoey, Ulalu, Ulambong, Euabalong	The part of reserve 618 within Lot 1 DP 1041337 being an area of approximately 159.36 ha crossing the Southern Area of the lot
County: Blaxland	
Land District: Hillston North	
Local Government Area: Carrathool, Cobar	
Locality: Wallanthery, Euabalong	This part co-exists with Western Lands
Reserve No: 618	Lease 13525
Public Purpose: Travelling Stock	
Notified: 17 August 1875	
File Reference WLL13525-2#01	

Column 1	Column 2
Parish: Tiltao	The whole of reserve 293 being the part of Lot 1443 DP 763160 overlaying the northern section, either side of Pooncarie Road being an area of approximately 24.701 ha
County: Wentworth	
Land District: Wentworth	
Local Government Area: Wentworth	
Locality: Wentworth	
Reserve No: 293	
Public Purpose: Camping and Water	This part co-exists with Western Lands
Notified: 20 July 1877	Lease 3553
File Reference WLL1028-2#01	

Column 1	Column 2
Parish: Tiltao	The whole of reserve 563 being the part of Lot 1443 DP 763160 overlaying the western edge being an area of approximately 34.47 ha
County: Wentworth	
Land District: Wentworth	
Local Government Area: Wentworth	
Locality: Wentworth	
Reserve No: 563	This part co-exists with Western Lands
Public Purpose: Camping and Travelling Stock	Lease 3553
Notified: 24 March 1884	
File Reference WLL1028-2#01	

(n2019-1461)

CROWN LAND MANAGEMENT ACT 2016

ADDITION TO RESERVED CROWN LAND

Pursuant to section 2.9 of the *Crown Land Management Act 2016*, the Crown land specified in Column 1 of the following Schedule is added to the reserved land specified opposite in Column 2 of the Schedule.

The Hon Melinda Pavey, MP

Minister for Water, Property and Housing

Schedule

Column 1	Column 2
Land District: Narrabri	Reserve No. 80703
Local Government Area: Narrabri Shire Council	Public Purpose: irrigation
Locality: Gommel	Notified: 23 May 1958
Whole Lots: Lots 3-4 DP 236238 Parish Gommel County Jamison Area: about 165.6 hectares	New Area: about 269 hectares
File Reference: 17/11251	

(n2019-1462)

CROWN LAND MANAGEMENT ACT 2016

AUTHORISATION OF USE FOR ADDITIONAL PURPOSE UNDER S 2.14

Pursuant to section 2.14 of the *Crown Land Management Act 2016*, the Crown land specified in Column 2 of the following Schedule is authorised to be used for the additional purpose(s) specified opposite in Column 1 of the Schedule.

The Hon Melinda Pavey, MP Minister for Water, Property and Housing

Schedule

Column 1	Column 2
government purposes	Reserve No. 80703
accommodation	Public Purpose: irrigation
	Notified: 23 May 1958
	File Reference: 17/11251

(n2019-1463)

APPOINTMENT OF CROWN LAND MANAGER

Pursuant to clause 3.3 of Part 3 to the *Crown Land Management Act 2016*, the persons specified in Column 1 of the Schedule hereunder are appointed, for the terms of office specified in that Column, as Crown land manager of the land referred to in Column 2 of the Schedule.

It is a condition of the appointment that the employees, contractors, volunteers and board members of the appointed organisation specified in Column 1 must comply with the Department of Industry *Crown reserve code of conduct:* for non-council Crown land managers and commons trusts (as may be amended or replaced from time to time) when performing duties as Crown land manager.

The Hon Melinda Pavey, MP Minister for Water, Property and Housing

Schedule

Column 1	Column 2
NSW Secretary for the Department of Industry (Department of Primary Industries)	Reserve No. 80703
	Public Purpose: irrigation, government purposes, accommodation
For a term commencing the date of this notice.	Notified: 23 May 1958
	File Reference: 17/11251

(n2019-1464)

NOTIFICATION OF DISPOSAL OF A CROWN ROAD Section 152B Roads Act 1993

The road hereunder described has been disposed of under section 152B of the *Roads Act 1993*. In accordance with section 152H of that Act, the road comprised therein has ceased to be a Crown road and the rights of passage and access that previously existed in relation to the road are extinguished. Upon disposal, title to the land, comprising the former Crown road, is transferred to freehold.

The Hon Melinda Pavey, MP Minister for Water, Property and Housing

DESCRIPTION

Parish - Leigh; County - Fitzroy
Land District - Bellingen; LGA - Bellingen

Road Disposed: Lot 1 DP 1247368

File No: 18/05620

DESCRIPTION

Parish - North Lismore; County - Rous Land District - Lismore: LGA - Lismore

Road Disposed: Lot 3 DP 1243036

File No: 17/10664

DESCRIPTION

Parish - Wiagdon; County - Roxburgh
Land District - Bathurst; LGA - Bathurst Regional

Road Disposed: Lot 2 DP 1249053

File No: 18/06638

DESCRIPTION

Parish - Childowla; County - Buccleuch

Land District - Gundagai; LGA - Cootamundra-Gundagai Regional

Road Disposed: Lots 1-2 DP 1248412

File No: 14/02120

DESCRIPTION

Parish - East Casino; County - Richmond Land District - Casino; LGA - Richmond Valley

Road Disposed: Lot 2 DP 1249051

DSGAZB01

File No: 18/06296

DESCRIPTION

Parish - Dumaresq; County - Sandon
Land District - Armidale; LGA - Armidale Regional

Road Disposed: Lot 1 DP 1222282

File No: 07/2552

DESCRIPTION

Parish - Dumaresq; County - Sandon

Land District - Armidale; LGA - Armidale Regional

Road Disposed: Lot 3 DP 1222281

File No: 07/2552

DESCRIPTION

Parish - Mount Pleasant; County - Bathurst Land District - Bathurst; LGA - Bathurst Regional

Road Disposed: Lot 1 DP 1247366

File No: 18/06242

DESCRIPTION

Parish - Cole; County - Bathurst Land District - Bathurst; LGA - Bathurst Regional

Road Disposed: Lots 1-2 DP 1247364

File No: 18/06097

DESCRIPTION

Parish - Goorooyarroo; County - Murray Land District - Queanbeyan; LGA - Yass Valley

Road Disposed: Lots 3-4 DP 1243259

File No: 17/02871

DESCRIPTION

Parish - Tyringham; County - Fitzroy Land District - Bellingen; LGA - Clarence Valley Road Disposed: Lots 1-2 DP 1241968

File No: 17/06254

DESCRIPTION

Parish - Barney Downs; County - Clive Land District - Tenterfield; LGA - Tenterfield

Road Disposed: Lots 1-2 DP 1226380

File No: 15/05101

DESCRIPTION

Parish - Falconer; County - Sandon
Land District - Armidale; LGA - Armidale Regional

Road Disposed: Lot 2 DP 1243038

File No: 17/10806

DESCRIPTION

Parish - Mundongo; County - Buccleuch Land District - Tumut; LGA - Snowy Valleys

Road Disposed: Lots 1-2 DP 1245319

File No: 18/03005

DESCRIPTION

Parish - Willawong; County - Monteagle Land District - Young; LGA - Hilltops

Road Disposed: Lot 10 DP 1245317

File No: 17/09866

DESCRIPTION

Parish - Carrawa; County - Georgiana Land District - Blayney; LGA - Bathurst Regional

Road Disposed: Lot 3 DP 1245315

File No: 18/03952

DESCRIPTION

Parish - Rusden; County - Gough Land District - Glen Innes; LGA - Glen Innes Severn Road Disposed: Lots 1-2 DP 1245552

File No: 17/11435

DESCRIPTION

Parish - Woomahrigong; County - Wynyard Land District - Wagga Wagga; LGA - Wagga Wagga

Road Disposed: Lot 1 DP 1247560

File No: 18/04119

DESCRIPTION

Parish - Jindalee; County - Harden

Land District - Cootamundra; LGA - Cootamundra-Gundagai Regional

Road Disposed: Lots 1-2 DP 1247362

File No: 18/02671

DESCRIPTION

Parish - Wiagdon; County - Roxburgh
Land District - Bathurst; LGA - Bathurst Regional

Road Disposed: Lot 3 DP 1250981

File No: 16/10585

DESCRIPTION

Parish - Gill; County - Clarke
Land District - Armidale; LGA - Armidale Regional

Road Disposed: Lot 32 DP 1236912

File No: 17/06324

(n2019-1465)

BC - DUBBO

CROWN LAND MANAGEMENT ACT 2016

NOTICE - CROWN LAND TO BE USED OR OCCUPIED FOR OTHER PURPOSE UNDER S 2.18(2)(b)

Pursuant to section 2.18(2)(b) of the Crown Land Management Act 2016, the Crown land specified in Column 2 of the following Schedule is proposed to be used or occupied under a relevant interest granted for the purpose(s) specified in Column 1 of the following Schedule.

The Hon Melinda Pavey, MP

Minister for Water, Property and Housing

Column 1

bore site

(relevant interest - Licence 607724)

water supply

(relevant interest - Licence 607724)

Column 1

site investigation

(relevant interest - Licence 595517)

Column 1

access

(relevant interest - Licence 607759)

Column 1

access

(relevant interest - Licence 607759)

Column 1

communication facilities

(relevant interest - Licence 607754)

Column 1

access

(relevant interest - Licence 607759)

communication facilities

(relevant interest - Licence 607759)

Column 1

site investigation

(relevant interest - Licence 595517)

Column 1

communication facilities

Schedule

Column 2

Reserve No. 45312 Public Purpose: camping Notified: 1 June 1910 File Reference: 19/04675

Schedule

Column 2

Reserve No. 61866 Public Purpose: resting place

Notified: 16 May 1930 File Reference: 18/02561

Schedule

Column 2

Reserve No. 83469

Public Purpose: travelling stock Notified: 29 September 1961 File Reference: 19/00281

Schedule

Column 2

Reserve No. 85336 Public Purpose: plantation Notified: 29 October 1965

File Reference: 19/00281

Schedule

Column 2

Reserve No. 86151 Public Purpose: reservoir Notified: 20 January 1967 File Reference: 08/6163

Schedule

Column 2

Reserve No. 750535

Public Purpose: future public requirements

Notified: 29 June 2007 File Reference: 08/6163

Schedule

Column 2

Reserve No. 755933

Public Purpose: future public requirements

Notified: 29 June 2007 File Reference: 18/02561

Schedule

Column 2

Reserve No. 756676

(relevant interest - Licence 607766)

access

(relevant interest - Licence 607766)

Public Purpose: future public requirements

Notified: 29 June 2007 File Reference: 19/00281

Column 1

access

(relevant interest - Licence 607754)

(relevant interest - Licence 598129)

(relevant interest - Licence 598129)

Schedule

Column 2

Reserve No. 756677

Public Purpose: future public requirements

Notified: 29 June 2007 File Reference: 08/6163

Schedule

Column 2

Reserve No. 140096

Public Purpose: port facilities and services

Notified: 28 June 1996 File Reference: 17/10929

Column 1

Column 1

building

storage shed

access

(relevant interest - Licence 608672) communication facilities

(relevant interest - Licence 608672)

(relevant interest - Licence 608673) communication facilities

(relevant interest - Licence 608673)

Schedule

Column 2

Reserve No. 751384

Public Purpose: future public requirements

Notified: 29 June 2007 File Reference: 08/6163

Column 1

pontoon

(relevant interest - Licence 587277)

Schedule

Column 2

Reserve No. 1011748

Public Purpose: access and public requirements, rural services, tourism purposes and environmental and heritage conservation

Notified: 18 August 2006 File Reference: GF05H640

Column 1

bank stabilisation works

(relevant interest - Licence 602034)

Schedule

Column 2

Reserve No. 1011748

Public Purpose: access and public requirements, rural services, tourism purposes and environmental and heritage conservation

Notified: 18 August 2006 File Reference: 18/09572

Column 1

channel

(relevant interest - Licence 558569)

grazing

(relevant interest - Licence 558569)

agriculture

(relevant interest - Licence 558569)

access to water

(relevant interest - Licence 558569)

Schedule

Column 2

Reserve No. 92341

Public Purpose: future public requirements

Notified: 16 May 1980 File Reference: 15/08892

Column 1

access to water

(relevant interest - Licence 558569)

agriculture

(relevant interest - Licence 558569)

channel

Schedule

Column 2

Reserve No. 92342

Public Purpose: future public requirements

Notified: 16 May 1980 File Reference: 15/08892

(relevant interest - Licence 558569) pipeline

(relevant interest - Licence 558569)

shed

(relevant interest - Licence 558569)

(relevant interest - Licence 558569)

(relevant interest - Licence 558569)

Column 1

channel

(relevant interest - Licence 558569)

grazing

(relevant interest - Licence 558569)

access to water

(relevant interest - Licence 558569)

Column 1

access to water

(relevant interest - Licence 558569)

agriculture

(relevant interest - Licence 558569)

pipeline

(relevant interest - Licence 558569)

Column 1

access to water

(relevant interest - Licence 558569)

pipeline

(relevant interest - Licence 558569) channel

(relevant interest - Licence 558569)

grazing

(relevant interest - Licence 558569)

Column 1

channel

(relevant interest - Licence 558569)

access to water

(relevant interest - Licence 558569)

grazing

(relevant interest - Licence 558569)

Column 1

grazing

(relevant interest - Licence 592763)

Column 1

grazing

(relevant interest - Licence 592763)

Column 1

grazing

Schedule

Column 2

Reserve No. 92499

Public Purpose: future public requirements

Notified: 6 June 1980 File Reference: 15/08892

Schedule

Column 2

Reserve No. 92500

Public Purpose: future public requirements

Notified: 6 June 1980 File Reference: 18/08892

Schedule

Column 2

Reserve No. 756576

Public Purpose: future public requirements

Notified: 29 June 2007 File Reference: 15/08892

Schedule

Column 2

Reserve No. 3024

Public Purpose: travelling stock Notified: 12 February 1883 File Reference: 15/08892

Schedule

Column 2

Reserve No. 41899

Public Purpose: night soil depot Notified: 7 August 1907 File Reference: 17/10399

Schedule

Column 2

Reserve No. 48357

Public Purpose: rubbish depot Notified: 27 November 1912 File Reference: 17/10399

Schedule

Column 2

Reserve No. 48359

(relevant interest - Licence 592763)

Public Purpose: night soil depot Notified: 27 November 1912 File Reference: 17/10399

Column 1

rock armouring (relevant interest - Licence 602059) pipeline (relevant interest - Licence 602059) pump station

(relevant interest - Licence 602059)

Column 1

bank stabilisation works (relevant interest - Licence 597467)

Column 1

rock armouring (relevant interest - Licence 602059) pipeline (relevant interest - Licence 602059)

Column 1

bush fire brigade station (relevant interest - Licence 599286)

Column 1

communication facilities (relevant interest - Licence number 608296)

Schedule

Column 2

Reserve No. 752054

Public Purpose: future public requirements

Notified: 29 June 2007 File Reference: 18/09588

Schedule

Column 2

Reserve No. 1011528

Public Purpose: access and public requirements, tourism purposes and

environmental and heritage conservation

Notified: 9 June 2006 File Reference: 18/04790

Schedule

Column 2

Reserve No. 1011949

Public Purpose: access and public requirements, rural services, tourism purposes and environmental and heritage conservation

Notified: 25 August 2006 File Reference: 18/09588

Schedule

Column 2

Reserve No. 43477 Public Purpose: camping Notified: 17 January 1909 File Reference: 18/06780

Schedule

Column 2

Reserve No. 89000

Public Purpose: college of advanced education

Notified: 14 September 1973 File Reference: MN02H115

Column 1

walkway

(relevant interest - Licence 588602) slipway

(relevant interest - Licence 588602) jetty

(relevant interest - Licence 588602) swimming enclosure

(relevant interest - Licence 596355)

steps

(relevant interest - Licence 596355)

slipway

(relevant interest - Licence 596355)

Schedule

Column 2

Reserve No. 56146 Public Purpose: generally Notified: 11 May 1923 File Reference: 17/08643 seawall (relevant interest - Licence 596355) reclamation (relevant interest - Licence 596355) ramp (relevant interest - Licence 596355) pontoon (relevant interest - Licence 596355) piles (relevant interest - Licence 596355) jetty (relevant interest - Licence 596355) boatshed (relevant interest - Licence 596355) berthing area (relevant interest - Licence 596355) steps (relevant interest - Licence 584868) seawall (relevant interest - Licence 584868) (relevant interest - Licence 584868) pontoon (relevant interest - Licence 584868) piles (relevant interest - Licence 584868) landing/platform (relevant interest - Licence 584868) (relevant interest - Licence 584868) berthing area (relevant interest - Licence 584868) seawall (relevant interest - Licence 579491) reclamation (relevant interest - Licence 579491) ramp (relevant interest - Licence 579491) jetty (relevant interest - Licence 579491) seawall (relevant interest - Licence 577328) reclamation (relevant interest - Licence 577328) jetty (relevant interest - Licence 577328) jetty (relevant interest - Licence 569557) ramp (relevant interest - Licence 570664) pontoon (relevant interest - Licence 570664) deck (relevant interest - Licence 570664) pump site (relevant interest - Licence 558569) bank stabilisation works (relevant interest - Licence 597467) site investigation (relevant interest - Licence 595517) pontoon (relevant interest - Licence 587277)

Column 1

ramp

(relevant interest - Licence 570664) pontoon

(relevant interest - Licence 570664)

(relevant interest - Licence 570664)

Schedule

Column 2

Reserve No. 1011268 Public Purpose: future public requirements Notified: 3 February 2006

File Reference: 16/06592

jetty (relevant interest - Licence 569557) seawall (relevant interest - Licence 577328) reclamation (relevant interest - Licence 577328) jetty (relevant interest - Licence 577328) seawall (relevant interest - Licence 579491) reclamation (relevant interest - Licence 579491) (relevant interest - Licence 579491) (relevant interest - Licence 579491) (relevant interest - Licence 584868) seawall (relevant interest - Licence 584868) (relevant interest - Licence 584868) pontoon (relevant interest - Licence 584868) piles (relevant interest - Licence 584868) landing/platform (relevant interest - Licence 584868) (relevant interest - Licence 584868) berthing area (relevant interest - Licence 584868) swimming enclosure (relevant interest - Licence 596355) steps (relevant interest - Licence 596355) slipway (relevant interest - Licence 596355) seawall (relevant interest - Licence 596355) reclamation (relevant interest - Licence 596355) (relevant interest - Licence 596355) pontoon (relevant interest - Licence 596355) piles (relevant interest - Licence 596355) jetty (relevant interest - Licence 596355) boatshed (relevant interest - Licence 596355) berthing area (relevant interest - Licence 596355) walkway (relevant interest - Licence 588602) slipway (relevant interest - Licence 588602) (relevant interest - Licence 588602) rock armouring (relevant interest - Licence 602059) pipeline (relevant interest - Licence 602059) pump site (relevant interest - Licence 558569) bank stabilisation works (relevant interest - Licence 597467) site investigation (relevant interest - Licence 595517) (relevant interest - Licence 587277)

(n2019-1466)

Water Notices

SYDNEY WATER ACT 1994 (NSW) SYDNEY WATER REGULATION 2017 (NSW)

Notice of Water Restrictions

Having regard to the effects of drought, and it being in the public interest for the purpose of maintaining water supply, I give NOTICE in accordance with clause 24 of the *Sydney Water Regulation 2017* of the following water restrictions, to take effect at 12.01am on 1 June 2019.

The water restrictions listed below remain in force until further notice; apply in the whole of the area of operations of Sydney Water Corporation; and apply to all users of water supplied by Sydney Water Corporation.

Subject to the exclusions below, the following uses of water supplied by Sydney Water Corporation within its area of operations are not permitted at any time:

- the use of sprinklers, watering systems or hoses for the watering of lawns, gardens or other vegetation;
- the hosing of hard surfaces;
- the unattended running of hoses or taps; and
- the filling of new or renovated pools greater than 10,000L capacity without a permit issued by Sydney Water and in accordance with any conditions attached to that permit.

The following uses are excluded from the restrictions:

- watering of lawns and gardens before 10am and after 4pm on any day using a hand-held hose fitted with an instant on-off mechanism such as a trigger nozzle;
- watering of newly laid turf according to the watering instructions provided by the turf supplier for a period of 7 days from the date of the delivery docket, or in accordance with a permit issued by Sydney Water and any conditions attached to that permit. This exclusion only applies to the newly laid turf and not to surrounding areas;
- the use of drip irrigation systems;
- the use of irrigation systems incorporating controllers that automatically adjust to weather or soil moisture conditions;
- the use of fire hoses for firefighting purposes, hazard reduction purposes or fi re service testing;
- use of water for cooling people at water parks and water play areas that are accessible for public use;
- the use of water for dust suppression. Where a dust incident involves hazardous dust (eg asbestos), use of water must comply with the applicable incident response guidelines for the specific hazardous substance involved;
- spot cleaning with a hose of paths, driveways, concrete and other hard surfaces when cleaning with water is necessary for reasons (readily identifiable to an authorised person) of a safety, health, or emergency incident. For any use of water under this category of exclusion the hose used must be fitted with a trigger nozzle unless it is used to supply high pressure water cleaning equipment;
- non-commercial washing of vehicles, boats or personal water craft using a hose fitted with a trigger nozzle, high pressure water cleaning equipment, or a bucket and sponge (or similar arrangement);
- use of water for flushing inboard or outboard boat engines by means of a hose fitted with an appropriate flushing device;
- use of water by means of a hose fitted with a trigger nozzle or high-pressure water cleaning equipment for cleaning bilges or essential safety components on boat trailers, including wheels and brakes;
- non-commercial washing of building structures, including windows, walls, gutters and roofing using high pressure water cleaning equipment or hose fitted with a trigger nozzle;
- topping up water in pools to replace water lost through normal use conditions including evaporation;
- the use of bore water; recycled water or rainwater except when the tank used for storage has also been supplied from Sydney Water's potable supply unless Sydney Water has issued an exemption for that specific purpose;

- the use of water for the maintenance of public health, firefighting, hazard reduction or any other essential purpose approved in writing by Sydney Water;
- any use of water in accordance with the conditions of an exemption permit granted by Sydney Water.

The penalty prescribed for non-compliance with these restrictions is \$220 for an individual and \$550 for a corporation.

The Notice of Water Restriction of 22 June 2009 is revoked.

NOTE:

Sydney Water Corporation may determine definitions of words used in this Notice (such as equipment referred to) and make those definitions available publicly via the Sydney Water website.

MELINDA JANE PAVEY, M.P., Minister for Water, Property and Housing

(n2019-1467)

Other Government Notices

ANTI-DISCRIMINATION ACT 1977

EXEMPTION ORDER

Under the provisions of section 126 of the *Anti-Discrimination Act 1977* (NSW), an exemption is given from sections 8, 25 and 51 of the *Anti-Discrimination Act 1977* (NSW), to the **University of Newcastle**, to conduct targeted recruitment programs for Aboriginal and Torres Strait Islander people and for women.

This exemption will remain in force for 3 months.

Dated this 27th day of May 2019

Elizabeth Wing Senior Manager, Operations Anti-Discrimination Board of NSW

(n2019-1468)

ANTI-DISCRIMINATION ACT 1977

EXEMPTION ORDER

Under the provisions of section 126 of the *Anti-Discrimination Act 1977* (NSW), an exemption is given from sections 25 and 51 of the *Anti-Discrimination Act 1977* (NSW) to **Strathfield Council** to designate and recruit up to 40 operational "outdoor" roles for women only

This exemption will remain in force for 4 years.

Dated this 27th day of May 2019

Elizabeth Wing Senior Manager, Operations Anti-Discrimination Board of NSW

(n2019-1469)

DEFAMATION ACT 2005

ORDER

I, MARK SPEAKMAN, Attorney General, in pursuance of section 35(3) of the *Defamation Act 2005*, by this order, declare the amount that is to apply for the purposes of section 35(1) of the *Defamation Act 2005* to be \$407,500 from 1 July 2019.

Signed at Sydney, this 27th day of May 2019.

Mark Speakman Attorney General

(n2019-1470)

GEOGRAPHICAL NAMES ACT 1966

PURSUANT to the provisions of Section 8 of the *Geographical Names Act 1966*, the Geographical Names Board hereby notifies that it proposes to assign the name:

Maiyingu Marragu, currently named Blackfellows Hand Rock, for a rock located approximately 1.7km north east of the intersection of Wolgan Road and Baal Bone Trail in the locality of Lidsdale.

The position and extent for this feature is recorded and shown within the Geographical Names Register of New South Wales. The proposal can be viewed and submissions lodged on the Geographical Names Board website at www.gnb.nsw.gov.au from Friday 31 May to Sunday 30 June 2019. Alternatively, email submissions may be lodged with the Secretary, Geographical Names Board, at ss-gnb@finance.nsw.gov.au or written submissions mailed to 346 Panorama Ave, Bathurst, NSW 2795.

In accordance with Section 9 of the *Geographical Names Act 1966*, all submissions lodged may be subject to a Government Information (Public Access) application and may be viewed by a third party to assist the Board in considering this proposal.

NARELLE UNDERWOOD Chair Geographical Names Board PO Box 143 BATHURST NSW 2795

(n2019-1471)

GEOGRAPHICAL NAMES ACT 1966

PURSUANT to the provisions of Section 10 of the *Geographical Names Act 1966*, the Geographical Names Board has this day assigned the name listed hereunder as a geographical name.

Bankbook Park for a reserve located on Bankbook Drive, Wongawilli.

The position and extent for this feature is recorded and shown within the Geographical Names Register of New South Wales. This information can be accessed through the Board's website at www.gnb.nsw.gov.au

NARELLE UNDERWOOD Chair Geographical Names Board PO Box 143 BATHURST NSW 2795

(n2019-1472)

POINT TO POINT TRANSPORT (TAXIS AND HIRE VEHICLES) REGULATION 2017

EXEMPTIONS

By the authority vested in me under clause 92 of the Point to Point Transport (Taxis and Hire Vehicles) Regulation 2017 (the Regulation), I hereby make the following exemptions:

Authorisation and driver exemption

Persons who are providing a booking service where the transport of a passenger occurs between NSW and Victoria as a result of a booking taken by a person who would otherwise be required to be authorised as a booking service provider under Part 3 of the *Point to Point Transport (Taxis and Hire Vehicles) Act 2016* (the Act) are exempted from being authorised in the following circumstances:

- 1. Where the person providing the booking service is registered as a booking service provider under the *Commercial Passenger Vehicle Industry Act 2017* (Victoria) (CPVI Act) and the following also apply:
 - a. The vehicle being used to provide the related booked service is a vehicle that is registered as a commercial passenger vehicle under the CPVI Act; and
 - b. The vehicle being used to provide the related booked service is not a bus as defined by the Act; and
 - c. The driver of the vehicle being used to provide the related booked service is accredited under the CPVI Act and complies with the clauses of the Regulation set out in the Schedule below.

Licensing and driver exemption

Persons who are providing a taxi service where the journey begins in Victoria and ends in New South Wales who would otherwise be required to be the holder of a taxi licence issued under Part 4 of the Act are exempted from being licensed in the following circumstances:

- 1. Where the vehicle being used to provide the taxi service is providing an unbooked commercial passenger vehicle service (as defined in the CPVI Act), the vehicle is registered as a commercial passenger vehicle under the CPVI Act; and
- 2. The vehicle being used to provide the taxi service is not a bus as defined by the Act; and
- 3. The driver of the vehicle being used to provide the taxi service is accredited under the CPVI Act and complies with the clauses of the Regulation as set out in the Schedule below.

Schedule

- cl. 59 (Driver not to smoke in vehicle)
- cl. 60 (Offensive behaviour by drivers)
- cl. 63 (Additional passengers)
- cl. 64 (Assistance animals)

- cl. 66 (No touting or soliciting for passengers)
- cl. 70 (Driver to supply information on hirings)
- cl. 71 (Driver to hand over driver licence for inspection)
- cl. 73 (Use of taxi outside area of operation ply and stand for hire only) -
- cl. 74 (Interference with safety devices)
- cl. 75 (Standing otherwise than in a taxi zone)
- cl. 76 (Use of taxi zones)
- cl. 81 (Operation of fare calculation device)

These exemptions are conditional upon the Passenger Service Levy as established by Schedule 4 of the Act being paid if the transport commences in NSW.

This notice supersedes the notice that provided exemptions for persons or vehicles accredited or licenced under the *Transport (Compliance and Miscellaneous) Act 1983* (Vic) published in the NSW Government Gazette No 122 of 3 November 2017 at page 6711.

Barbara Wise, Point to Point Transport Commissioner 28 May 2019

(n2019-1473)

TRANSPORT ADMINISTRATION ACT 1988 LAND ACQUISITION (JUST TERMS COMPENSATION) ACT 1991

Notice of Compulsory Acquisition of Land in the Local Government Area of Sydney

Sydney Metro by its delegate declares, with the approval of Her Excellency the Governor, that the land described in Schedule 1, affecting the land described in Schedules 2 to 3 below, is acquired by compulsory process under the provisions of the *Land Acquisition (Just Terms Compensation) Act 1991* as authorised by section 38C of the *Transport Administration Act 1988*.

Jon Lamonte Chief Executive Sydney Metro

SCHEDULE 1

All those pieces of land described in the table below:

All that piece of land situated in the Local Government Area of Sydney, Parish of St James and County of Cumberland, comprising Lot 143 in DP1249835

All that piece of land situated in the Local Government Area of Sydney, Parish of St James and County of Cumberland, comprising Lot 144 in DP1249835

SCHEDULE 2

All those pieces of land situated in the Local Government Area of Sydney, Parish of St James, County of Cumberland comprising:

Common Property in SP 21574 – Property: 67-71 Castlereagh Street, Sydney Affected by Plan of Acquisition Lot 143 in DP1249835

Lot 1 in DP 78062 - Property: 153 King Street, Sydney Affected by Plan of Acquisition Lot 143 in DP1249835

Lot 1 in DP 75550 - Property: 73-75 Castlereagh Street, Sydney Affected by Plan of Acquisition Lot 143 in DP1249835

Lot 1 in DP 1182754 - Property: 188 Pitt Street, Sydney Affected by Plan of Acquisition Lot 144 in DP1249835

SCHEDULE 3

The land described in Schedule 1 above is to be excluded from any road, including the roads listed below.

ROAD	CONTROL	FEE SIMPLE
Castlereagh Street	City of Sydney Council	SYDNEY CORPORATION ACT 1932 GOVT GAZ 31-12-1834 FOL 920
King Street	City of Sydney Council	SYDNEY CORPORATION ACT 1932 GOVT GAZ 31-12-1834 FOL 920

(Sydney Metro Document Number: SM-19-000072, SM-19-00033767)

(n2019-1474)

RETENTION OF TITLE

Her Excellency the Governor has been pleased to approve retention of the title "The Honourable" by Mr Thomas George. Mr George served as Deputy Speaker of the Legislative Assembly between 3 May 2011 and 1 March 2019.

(n2019-1475)

TRANSPORT ADMINISTRATION ACT 1988

LAND ACQUISITION (JUST TERMS COMPENSATION) ACT 1991

Notice of Compulsory Acquisition of Land in the Local Government Area of Sydney

Sydney Metro by its delegate declares, with the approval of Her Excellency the Governor, that the easement described in Schedule 1 below is acquired by compulsory process under the provisions of the Land Acquisition (Just Terms Compensation) Act 1991 as authorised by section 38C of the Transport Administration Act 1988 for the purposes of the Transport Administration Act 1988.

JON LAMONTE Chief Executive Sydney Metro

SCHEDULE 1

An easement for rock anchors on the terms set out in Schedule 2, and over that part of that piece or parcel of land situated at Sydney, in the Local Government Area of Sydney, Parish of St Lawrence and County of Cumberland being that part of the Common Property in Strata Plan 74745, shown marked "(V)" in DP1253350, a copy of which is set out in Schedule 3.

SCHEDULE 2

Terms of easement for rock anchors

1. EASEMENT FOR ROCK ANCHORS

1.1 Easement summary

This Easement provides the Authority Benefited with:

- (a) access to the Easement Site for the purpose of installing Rock Anchors; and
- (b) subject to clause 1.3(f), the right to have the Rock Anchors remain on the Easement Site at all times until the expiry of the Easement under clause 1.4.

1.2 Terms of the easement

- (a) The Owner of the Lot Burdened grants to the Authority Benefited full, free and unimpeded right for the Authority Benefited to:
 - (i) enter on, pass and repass over the Easement Site at all times with or without Equipment for the Permitted Purpose and do anything reasonably necessary for that purpose including:
 - (A) entering the Easement Site; and
 - (B) taking anything on to the Easement Site; and
 - (ii) subject to clause 1.3(f), have the Rock Anchors remain on the Easement Site at all times until the expiry of the Easement under clause 1.4, where the Rock Anchors were installed on the Easement Site by the Authority Benefited or its Authorised Users:
 - (iii) pursuant to this Easement; or
 - (iv) prior to the acquisition of this Easement.
- (b) In exercising its rights under this Easement, the Authority Benefited must:
 - (i) make good any damage to the Easement Site, Lot Burdened and the Building to the extent caused by the Authority Benefited;
 - (ii) carry out all activities so as to cause as little inconvenience as is reasonably practicable to the Owner of the Lot Burdened or any Occupier;

- (iii) take all necessary steps to minimise any adverse interference caused by the Authority Benefited to the Owner of the Lot Burdened or any Occupier; and
- (iv) comply with all relevant laws relating to the exercise of those rights.
- (c) On written request from the Owner of the Lot Burdened, the Authority Benefited will provide to the Owner of the Lot Burdened as-built drawings showing the location of the Rock Anchors within the Easement Site.

1.3 **De-stressing Rock Anchors**

- (a) If the Owner of the Lot Burdened proposes to carry out Redevelopment Works, the Owner of the Lot Burdened may give the Authority Benefited notice of:
 - the proposed Redevelopment Works (including details of the extent of demolition of any part of the Building and the extent of any excavation of the Lot Burdened); and
 - (ii) the proposed date on which the Owner of the Lot Burdened anticipates that it will commence the Redevelopment Works.
- (b) Following receipt of the notice referred to in paragraph (a) (along with any additional information regarding the proposed Redevelopment Works reasonably requested by the Authority Benefited), the Authority Benefited will promptly notify the Owner of the Lot Burdened of the Rock Anchors (if any) within the Easement Site that will be rendered redundant as a result of the carrying out of the Redevelopment Works including any stressed Rock Anchors that may be de-stressed as a result of the carrying out of the Redevelopment Works.
- (c) If the Owner of the Lot Burdened makes any changes to the proposed Redevelopment Works which may impact on the Rock Anchors after the date of the notice referred to in paragraph (b), the Owner of the Lot Burdened must promptly give the Authority Benefited notice of those changes, and the Authority Benefited will promptly notify the Owner of the Lot Burdened of any changes to the notice referred to in paragraph (b) as a consequence of the changes to the proposed Redevelopment Works.
- (d) If the Owner of the Lot Burdened changes the proposed date on which the Owner of the Lot Burdened anticipates that it will commence the Redevelopment Works, the Owner of the Lot Burdened must promptly give the Authority Benefited notice of the proposed change in date.

- (e) Subject to paragraph (g) and granting of any required access rights over the Lot Burdened, the Authority Benefited must at its cost, destress the stressed Rock Anchors set out in the notice provided by the Authority Benefited under paragraph (b) (as amended under paragraph (c)) following receipt of a written direction from the Owner of the Lot Burdened to do so provided that, at the relevant time, the stressed Rock Anchors have in fact been made redundant by the Redevelopment Works. The Authority Benefited has no obligation to remove the Rock Anchors from the Easement Site once de-stressed.
- (f) The Owner of the Lot Burdened may cut any redundant or destressed Rock Anchors at any location within the Easement Site and otherwise deal with any part of any redundant or de-stressed Rock Anchors within the Easement Site as the Owner of the Lot Burdened sees fit.
- (g) The earliest date on which the Authority Benefited is required to destress any Rock Anchors installed on the Easement Site by the Authority Benefited or its Authorised Users is 30 June 2022.

1.4 Expiry of the Easement

- (a) This Easement will expire on the date on which the Authority Benefited gives the Owner of the Lot Burdened notice that it has destressed all stressed Rock Anchors installed on the Easement Site by the Authority Benefited or its Authorised Users and that all other Rock Anchors installed on the Easement Site are redundant and may be cut through by the Owner of the Lot Burdened as the Owner of the Lot Burdened sees fit.
- (b) If this Easement has expired under paragraph (a), the Owner of the Lot Burdened and the Authority Benefited (if requested by the Owner of the Lot Burdened) must take all reasonable steps to remove this Easement from the title of the Lot Burdened as soon as practicable, including preparing and executing all necessary documents and producing the relevant certificates of title at Land Registry Services NSW.

1.5 Incorporation of definitions and interpretation clauses

The provisions of clause 2 apply to this Easement to the extent relevant.

The name of the persons empowered to release, vary or modify this easement:

The Authority Benefited.

4

AUSTRALIA\MAGRAN\254988449.01

GENERAL

2.1 Exercise of the benefit of the Easement

The Authority Benefited may, in its discretion, permit any of its Authorised Users to exercise its rights and perform its obligations under any Easement from time to time.

2.2 Conditions

Each of the Conditions constitute and are covenants and agreements by and between the Authority Benefited and the Owner of the Lot Burdened for themselves and their respective successors, assigns and transferees with the intention and agreement that the benefit and burden of such covenants and agreements must pass with the benefit and burden of the Easement.

2.3 **Definitions**

Acquisition Notice means the acquisition notice effecting the acquisition of this Easement published in the Government Gazette.

Authorised Users means the agents, employees, contractors (and each of their subcontractors at any level) and consultants of the Authority Benefited and any other person authorised by the Authority Benefited to exercise the rights and perform the obligations of an Authorised User under this Easement.

Authority Benefited means Sydney Metro (ABN 12 354 063 515), a New South Wales Government agency constituted by section 3C of the *Transport Administration Act 1988* (NSW).

Building means the building and other structures (or any part of the building or other structures) on the Lot Burdened from time to time.

Conditions means the conditions contained in each Easement, excluding the section entitled "Easement summary" and including the general provisions set out in this clause 2.

Government Gazette means the official journal published by the NSW Government containing proclamations and notifications, including land acquisition notices.

Easement means each easement in this instrument and includes the Conditions in relation to that easement.

Easement Site means the easement site described in Schedule 1 of the Acquisition Notice.

Equipment means all necessary tools, implements, materials, machinery and vehicles.

Lot Burdened means the Lot described in Schedule 1 of the Acquisition Notice.

Occupier means any person who is legally entitled and authorised to occupy any part of Lot Burdened from time to time.

Owner of the Lot Burdened means every person who is at any time entitled to an estate or interest in the Lot Burdened, including without limitation any freehold or leasehold estate or interest in possession in the Lot Burdened and each part of the Lot Burdened and any Owners Corporation in relation to the Lot Burdened.

Owners Corporation means an owners corporation constituted under the *Strata Schemes Management Act 2015* (NSW) or community association constituted under the *Community Land Development Act 1989* (NSW) and any similar body corporate serving the same functions and purposes as an owners corporation or a community association.

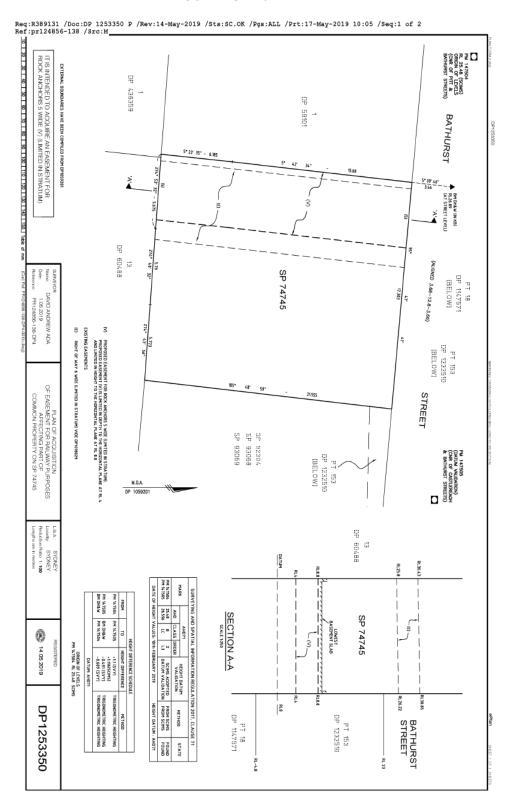
Permitted Purpose means installing Rock Anchors within the Easement Site and all works and activities associated with such installation, including maintenance, replacement, de-stressing and/or removal of the Rock Anchors.

Project means the design, construction (including any demolition required to enable construction to proceed or as a necessary part of any construction), operation and maintenance of the Sydney Metro City & Southwest project on land adjoining or in the vicinity of the Lot Burdened.

Redevelopment Works means any works on the Lot Burdened which include demolition of any part of the Building and/or excavation of any part of the Lot Burdened.

Rock Anchors means ground anchors, rock anchors, rock bolts, rock pinning, soil nails, rock dowels and other structures or equipment for the purpose of supporting or protecting the works on land owned by the Authority Benefited or underpinning and supporting improvements erected on the Lot Burdened.

SCHEDULE 3



Req:R389131 /Doc:DP 1253350 P /Rev:14-May-2019 /Sts:SC.OK /Pgs:ALL /Prt:17-May-2019 10:05 /Seq:2 of 2 Ref:pr124856-138 /Sro:M

PLAN FORM 6 (2018)	DEPOSITED PLAN AL	MINISTRATION SHEET	Sheet 1 of 1 sheet(s)
Registered: 14.0	Office Use Only 5.2019	DP12	Office Use Only
PLAN OF ACQUISITION RAILWAY PURPOSES A COMMON PROPERTY O	FFECTING PART OF	LGA: SYDNEY Locality: SYDNEY Parish: ST. LAWREI County: CUMBERLAI	
Survey Cel I, DAVID ANDREW ADA of RPS AUST, EAST PTY LTD	pring and Spatial information Act arveyed in accordance with the Regulation 2017, is accurate the spatial point of the spatial part surveyed in accordance with the Regulation, or compiled in accordance with the Regulation 2017. Dated: 1,05,2019 Act 2002	L approving this plan certify that all ne allocation of the land shown herein I Signature: Date: Date: Subdivision L Subdivision L Watherised Person/"General Mana; the provisions of section 6.15 Envir Act 1979 have been satisfied in relative to the service of reserve set out herein. Signature: Accreditation number: Consent Authority: Date of endorsement: Subdivision Certificate number: File number: "Strike through Il Inapplicable.	cessary approvals in regard to the have been given. Certificate peri *Accredited Certifies* Certify that announced Planning and Assessment from to the proposed subdivision, public roads, create public reserves are tend. RE AN EASEMENT FOR
Surveyor's Reference: PR1248	56-138-DP4	Signatures, Seets and Section 8	8B Statements should appear on

(Sydney Metro Document Number: SM19/0000052)

8

AUSTRALIA\MAGRAN\254988449.01

(n2019-1476)

TRANSPORT ADMINISTRATION ACT 1988

LAND ACQUISITION (JUST TERMS COMPENSATION) ACT 1991

Notice of Compulsory Acquisition of Land in the Local Government Area of Sydney

Sydney Metro by its delegate declares, with the approval of Her Excellency the Governor, that the easement described in Schedule 1 below is acquired by compulsory process under the provisions of the Land Acquisition (Just Terms Compensation) Act 1991 as authorised by section 38C of the Transport Administration Act 1988 for the purposes of the Transport Administration Act 1988.

JON LAMONTE Chief Executive Sydney Metro

SCHEDULE 1

An easement for rock anchors on the terms set out in Schedule 2, and over that part of that piece or parcel of land situated at Sydney, in the Local Government Area of Sydney, Parish of St Lawrence and County of Cumberland being that part of the Common Property in Strata Plan 51077, shown marked "(X)" in DP1253351, a copy of which is set out in Schedule 3, **but excluding from the acquisition**:

- AN852878 Easement for safety structure shown as "A" in DP1248511 acquired under the Land Acquisition (Just Terms Compensation) Act 1991 vide Gov. Gaz. 9.11.2018 Fols. 8517-852; and
- AN852878 Easement for safety structure shown in diagrams accompanying this gazette notification acquired under the *Land Acquisition (Just Terms Compensation)* Act 1991 vide Gov. Gaz. 9.11.2018 Fols. 8528-8535.

SCHEDULE 2

Terms of easement for rock anchors

1. EASEMENT FOR ROCK ANCHORS

1.1 Easement summary

This Easement provides the Authority Benefited with:

- (a) access to the Easement Site for the purpose of installing Rock Anchors; and
- (b) subject to clause 1.3(f), the right to have the Rock Anchors remain on the Easement Site at all times until the expiry of the Easement under clause 1.4.

1.2 Terms of the easement

- (a) The Owner of the Lot Burdened grants to the Authority Benefited full, free and unimpeded right for the Authority Benefited to:
 - (i) enter on, pass and repass over the Easement Site at all times with or without Equipment for the Permitted Purpose and do anything reasonably necessary for that purpose including:
 - (A) entering the Easement Site; and
 - (B) taking anything on to the Easement Site; and
 - (ii) subject to clause 1.3(f), have the Rock Anchors remain on the Easement Site at all times until the expiry of the Easement under clause 1.4, where the Rock Anchors were installed on the Easement Site by the Authority Benefited or its Authorised Users:
 - (iii) pursuant to this Easement; or
 - (iv) prior to the acquisition of this Easement.
- (b) In exercising its rights under this Easement, the Authority Benefited must:
 - (i) make good any damage to the Easement Site, Lot Burdened and the Building to the extent caused by the Authority Benefited;
 - (ii) carry out all activities so as to cause as little inconvenience as is reasonably practicable to the Owner of the Lot Burdened or any Occupier;

- (iii) take all necessary steps to minimise any adverse interference caused by the Authority Benefited to the Owner of the Lot Burdened or any Occupier; and
- (iv) comply with all relevant laws relating to the exercise of those rights.
- (c) On written request from the Owner of the Lot Burdened, the Authority Benefited will provide to the Owner of the Lot Burdened as-built drawings showing the location of the Rock Anchors within the Easement Site.

1.3 **De-stressing Rock Anchors**

- (a) If the Owner of the Lot Burdened proposes to carry out Redevelopment Works, the Owner of the Lot Burdened may give the Authority Benefited notice of:
 - the proposed Redevelopment Works (including details of the extent of demolition of any part of the Building and the extent of any excavation of the Lot Burdened); and
 - (ii) the proposed date on which the Owner of the Lot Burdened anticipates that it will commence the Redevelopment Works.
- (b) Following receipt of the notice referred to in paragraph (a) (along with any additional information regarding the proposed Redevelopment Works reasonably requested by the Authority Benefited), the Authority Benefited will promptly notify the Owner of the Lot Burdened of the Rock Anchors (if any) within the Easement Site that will be rendered redundant as a result of the carrying out of the Redevelopment Works including any stressed Rock Anchors that may be de-stressed as a result of the carrying out of the Redevelopment Works.
- (c) If the Owner of the Lot Burdened makes any changes to the proposed Redevelopment Works which may impact on the Rock Anchors after the date of the notice referred to in paragraph (b), the Owner of the Lot Burdened must promptly give the Authority Benefited notice of those changes, and the Authority Benefited will promptly notify the Owner of the Lot Burdened of any changes to the notice referred to in paragraph (b) as a consequence of the changes to the proposed Redevelopment Works.
- (d) If the Owner of the Lot Burdened changes the proposed date on which the Owner of the Lot Burdened anticipates that it will commence the Redevelopment Works, the Owner of the Lot Burdened must promptly give the Authority Benefited notice of the proposed change in date.

- (e) Subject to paragraph (g) and granting of any required access rights over the Lot Burdened, the Authority Benefited must at its cost, destress the stressed Rock Anchors set out in the notice provided by the Authority Benefited under paragraph (b) (as amended under paragraph (c)) following receipt of a written direction from the Owner of the Lot Burdened to do so provided that, at the relevant time, the stressed Rock Anchors have in fact been made redundant by the Redevelopment Works. The Authority Benefited has no obligation to remove the Rock Anchors from the Easement Site once de-stressed.
- (f) The Owner of the Lot Burdened may cut any redundant or destressed Rock Anchors at any location within the Easement Site and otherwise deal with any part of any redundant or de-stressed Rock Anchors within the Easement Site as the Owner of the Lot Burdened sees fit.
- (g) The earliest date on which the Authority Benefited is required to destress any Rock Anchors installed on the Easement Site by the Authority Benefited or its Authorised Users is 30 June 2022.

1.4 Expiry of the Easement

- (a) This Easement will expire on the date on which the Authority Benefited gives the Owner of the Lot Burdened notice that it has destressed all stressed Rock Anchors installed on the Easement Site by the Authority Benefited or its Authorised Users and that all other Rock Anchors installed on the Easement Site are redundant and may be cut through by the Owner of the Lot Burdened as the Owner of the Lot Burdened sees fit.
- (b) If this Easement has expired under paragraph (a), the Owner of the Lot Burdened and the Authority Benefited (if requested by the Owner of the Lot Burdened) must take all reasonable steps to remove this Easement from the title of the Lot Burdened as soon as practicable, including preparing and executing all necessary documents and producing the relevant certificates of title at Land Registry Services NSW.

1.5 Incorporation of definitions and interpretation clauses

The provisions of clause 2 apply to this Easement to the extent relevant.

The name of the persons empowered to release, vary or modify this easement:

The Authority Benefited.

4

AUSTRALIA\ABANKS\254988831.01

GENERAL

2.1 Exercise of the benefit of the Easement

The Authority Benefited may, in its discretion, permit any of its Authorised Users to exercise its rights and perform its obligations under any Easement from time to time.

2.2 Conditions

Each of the Conditions constitute and are covenants and agreements by and between the Authority Benefited and the Owner of the Lot Burdened for themselves and their respective successors, assigns and transferees with the intention and agreement that the benefit and burden of such covenants and agreements must pass with the benefit and burden of the Easement.

2.3 **Definitions**

Acquisition Notice means the acquisition notice effecting the acquisition of this Easement published in the Government Gazette.

Authorised Users means the agents, employees, contractors (and each of their subcontractors at any level) and consultants of the Authority Benefited and any other person authorised by the Authority Benefited to exercise the rights and perform the obligations of an Authorised User under this Easement.

Authority Benefited means Sydney Metro (ABN 12 354 063 515), a New South Wales Government agency constituted by section 3C of the *Transport Administration Act 1988* (NSW).

Building means the building and other structures (or any part of the building or other structures) on the Lot Burdened from time to time.

Conditions means the conditions contained in each Easement, excluding the section entitled "Easement summary" and including the general provisions set out in this clause 2.

Government Gazette means the official journal published by the NSW Government containing proclamations and notifications, including land acquisition notices.

Easement means each easement in this instrument and includes the Conditions in relation to that easement.

Easement Site means the easement site described in Schedule 1 of the Acquisition Notice.

Equipment means all necessary tools, implements, materials, machinery and vehicles.

Lot Burdened means the Lot described in Schedule 1 of the Acquisition Notice.

Occupier means any person who is legally entitled and authorised to occupy any part of Lot Burdened from time to time.

Owner of the Lot Burdened means every person who is at any time entitled to an estate or interest in the Lot Burdened, including without limitation any freehold or leasehold estate or interest in possession in the Lot Burdened and each part of the Lot Burdened and any Owners Corporation in relation to the Lot Burdened.

Owners Corporation means an owners corporation constituted under the *Strata Schemes Management Act 2015* (NSW) or community association constituted under the *Community Land Development Act 1989* (NSW) and any similar body corporate serving the same functions and purposes as an owners corporation or a community association.

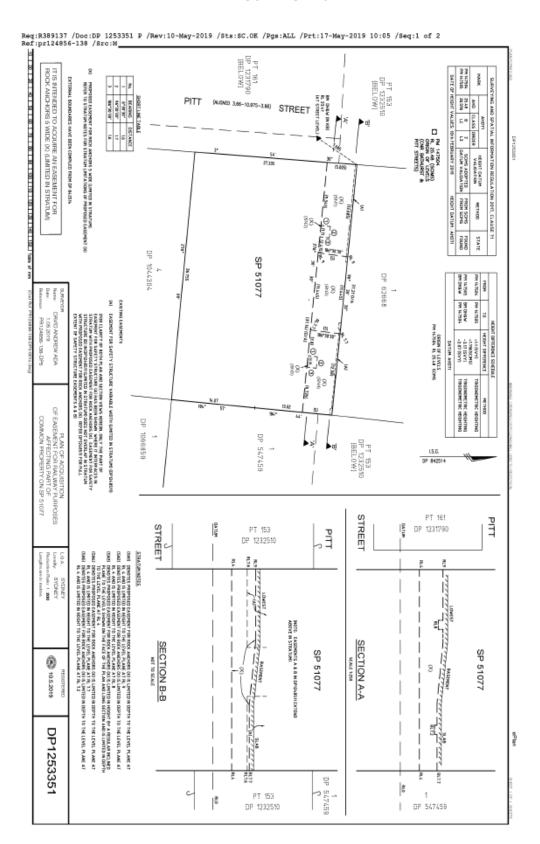
Permitted Purpose means installing Rock Anchors within the Easement Site and all works and activities associated with such installation, including maintenance, replacement, de-stressing and/or removal of the Rock Anchors.

Project means the design, construction (including any demolition required to enable construction to proceed or as a necessary part of any construction), operation and maintenance of the Sydney Metro City & Southwest project on land adjoining or in the vicinity of the Lot Burdened.

Redevelopment Works means any works on the Lot Burdened which include demolition of any part of the Building and/or excavation of any part of the Lot Burdened.

Rock Anchors means ground anchors, rock anchors, rock bolts, rock pinning, soil nails, rock dowels and other structures or equipment for the purpose of supporting or protecting the works on land owned by the Authority Benefited or underpinning and supporting improvements erected on the Lot Burdened.

SCHEDULE 3



ePlan

PLAN FORM 6 (2018)	DEPOSITED PLAN AL	OMINISTRATION SHEET	Sheet 1 of 1 sheet(s)
Registered: 10.5	Office Use Only 5.2019	DP12	Office Use Only
PLAN OF ACQUISITION RAILWAY PURPOSES A COMMON PROPERTY O	FFECTING PART OF	LGA: SYDNEY Locality: SYDNEY Parish: ST. LAWREN County: CUMBERLAN	ND
Survey Cet I, DAVID ANDREW ADA of RPS AUST. EAST PTY LTD a surveyor registered under the Survey 2002, certify that: "(a) The land shown in the plan was as Surveying and Spatial Information and the survey was completed on "(b) The part of the land shown in the vas surveyed in accordance with information Regulation 2017, the survey was completed on, compiled in accordance with information Regulation 2017, the surveying and Spatial Information Datum Lines Type: "Urbani" Fural The terrain is "Leyel-Undulation of Starveyor Identification No: 9131. Surveyor Identification No: 9131. Surveyor Identification No: 9131. Surveyor gelstered under the Surveying and Spatial Information "Strike out inappropriate words. "Specify the land actually surveyed or spi is not the subject of the survey. Plans used in the preparation of curve DP 842514 DP 1232510	ying and Spatial Information Act proyed in accordance with the Regulation 2017, is accurate the Regulation 2017, is accurate the Surveying and Spatial part surveyed is accurate and the The part not surveyed was Regulation, or compiled in accordance with the Regulation 2017. Dated: 1.05.2019 Act 2002	Office: Subdivision 1, *Authorised Person*General Manage	(Authorised Officer) in cossary approvals in regard to the have been given. Certificate per Accredited Certifier certify that namental Planning and Assessment ition to the proposed subdivision, public roads, create public reserves are land. RE AN EASEMENT FOR
Surveyor's Reference: PR12486	56-138-DP5	Signatures, Seals and Section 8	BB Statements should appear on

(Sydney Metro Document Number: SM19/000051)

8

AUSTRALIA\ABANKS\254988831.01

(n2019-1477)

COUNCIL NOTICES

BATHURST REGIONAL COUNCIL

ROADS ACT 1993

Naming of Roads

Notice is hereby given that Bathurst Regional Council, pursuant to section 162 of the Roads Act 1993, has officially named the road(s) as shown hereunder:

Name	Locality	
MEAGHER STREET	Llanarth	
Description		
For the new road created by the subdivision of Lot 1, DP 1234553, Westbourne Drive, Llanarth		
Name	Locality	
HYACINTH WAY	Llanarth	
Description		
For the new road created by the subdivision of Lot 1, DP 1234553, Westbourne Drive, Llanarth		

Name	Locality
BOLTON STREET	Kelso
Description	

For the new road created by the subdivision of Lot 3, DP 833295 and Lot 5, DP 847225, off Limekilns Road and Marsden Lane, Kelso

DAVID SHERLEY, General Manager, Bathurst Regional Council, Private Mail Bag 17, BATHURST NSW 2795 GNB Ref: 0080 (n2019-1478)

BELLINGEN SHIRE COUNCIL

ROADS ACT 1993

Naming of Roads

Notice is hereby given that Bellingen Shire Council, pursuant to section 162 of the Roads Act 1993, has officially named the road(s) as shown hereunder:

Name	Locality	
URUNGA HEIGHTS DRIVE	Urunga	
Description		
From Giinagay Way to Lomandra Circuit		
Name	Locality	
ANGOPHORA CRESCENT	Urunga	
Description		
From Urunga Heights Drive to Urunga Heights Drive		
Name	Locality	
TEAK CRESCENT	Urunga	
Description		
From Urunga Heights Drive to Urunga Heights Drive		

Name	Locality	
HAKEA STREET	Urunga	
Description		
From Urunga Heights Drive to Teak Crescent		
Name	Locality	
DIANELLA DRIVE	Urunga	
Description		
From Urunga Heights Drive to Lomandra Circuit		
Name	Locality	
EUCALYPTUS DRIVE	Urunga	
Description		
From Dianella Drive, heading South West for approxim	ately 400m	
Name	Locality	
PENDA CIRCUIT	Urunga	
Description		
From Eucalyptus Drive to Dianella Drive		
Name	Locality	
CORYMBIA CRESCENT	Urunga	
Description		
From Eucalyptus Drive to Eucalyptus Drive		
Name	Locality	
LOMANDRA CIRCUIT	Urunga	
Description		
From Urunga Heights Drive to Urunga Heights Drive		
Name	Locality	
BACKHOUSIA STREET	Urunga	
Description		
From Quandong Court to Urunga Heights Drive		
Name	Locality	
TEATREE STREET	Urunga	
Description		
From Quandong Court to Urunga Heights Drive		
Name	Locality	
FEATHERWOOD STREET	Urunga	
Description		
From Quandong Court to Urunga Heights Drive		

Name	Locality
SAMPHIRE STREET	Urunga
Description	
From Lomandra Circuit to Quandong Court	

Name	Locality
SHEOAK STREET	Urunga
Description	
From Quandong Court to Lomandra Circuit	

LIZ JEREMY, General Manager, Bellingen Shire Council, PO Box 117, BELLINGEN NSW 2454

GNB Ref: 0079 (n2019-1479)

HAWKESBURY CITY COUNCIL

ROADS ACT 1993

Naming of Roads

Notice is hereby given that Hawkesbury City Council, pursuant to section 162 of the *Roads Act 1993*, has officially named the road(s) as shown hereunder:

Name	Locality	
KEYLINE ROAD	North Richmond	
Description		
Keyline Road is bounded by Yobarnie Avenue North Richmond, Lot 538 DP 1233056, Lot 548 DP 1233056 and		

Keyline Road is bounded by Yobarnie Avenue North Richmond, Lot 538 DP 1233056, Lot 548 DP 1233056 and Lots 512 to 514 DP 1233056.

Name	Locality	
HARVEST STREET	North Richmond	
Description		
Harvest Street is bounded by Lot 789 to 790 DP 1233055, Lot 654 DP 1233376 and Yobarnie Avenue North Richmond.		

The attached diagram shows the extent of the road(s):



PETER CONROY, General Manager, Hawkesbury City Council, PO Box 146, WINDSOR NSW 2756

GNB Ref: 0081 (n2019-1480)

HAWKESBURY CITY COUNCIL

ROADS ACT 1993

Naming of Roads

Notice is hereby given that Hawkesbury City Council, pursuant to section 162 of the Roads Act 1993, has officially named the road(s) as shown hereunder:

Name	Locality
PATHFINDER WAY	North Richmond
D	

Description

Pathfinder Way (Private Road) – Is contained within Lot 1 DP 270758 and is bounded by Lots 81 to 96, 111, 129 DP 270758, Lot 173 DP 1199658, Collins Street, Catalina Way, De Havilland Way and Iroquois Drive North Richmond.

Name	Locality
IROQUOIS DRIVE	North Richmond
Description	

Iroquois Drive (Private Road) – Is contained within Lot 1 DP 270758 and is bounded by Lots 97 to 125 DP 270758, Pathfinder Way, Caribou Avenue and De Havilland Way North Richmond.

Name	Locality
DE HAVILLAND WAY	North Richmond
Description	

De Havilland Way (Private Road) – Is contained within Lot 1 DP 270758 and is bounded by Lots 9 to 22, Lots 131 to 163 DP 270758, Pathfinder Way, Caribou Avenue and Southern Cross Drive North Richmond.

Name	Locality
CATALINA WAY	North Richmond
Description	

Catalina Way (Private Road) – Is contained within Lot 1 DP 270758 and is bounded by Lots 4 to 74, 76, 129 DP 270758, Lot 73 DP 1229293, Spitfire Way, Caribou Avenue and Pathfinder Way North Richmond.

Name	Locality
CARIBOU AVENUE	North Richmond

Description

Caribou Avenue (Private Road) – Is contained within Lot 1 DP 270758 and is bounded by Lots 16,17, 54, 112, 129, 131, 163 DP 270758, Catalina Way, De Havilland Way, Iroquois Drive, Pathfinder Way and Southern Cross Drive North Richmond.

Name	Locality
WIRRAWAY CLOSE	North Richmond
Description	

Wirraway Close (Private Road) – Is contained within Lot 73 DP 1229293 and is bounded by Lot 101 DP 1199664, Altitude Street and Runway Street North Richmond.

Name	Locality
SPITFIRE WAY	North Richmond
Description	

Spitfire Way (Private Road) – Is contained within Lot 1 DP 270758 and is bounded by Lots 39, 40, 74, 75 DP 270758, Southern Cross Drive and Catalina Way North Richmond.

Name	Locality
SOUTHERN CROSS DRIVE	North Richmond
Description	

Southern Cross Drive (Private Road) – Is contained within Lot 1 DP 270758 and is bounded by Lots 5 to 9, 22 to 29, 34 to 39, 75, 76 DP 270758, Runway Street, Spitfire Way, De Havilland Way, Caribou Avenue, Iroquois Drive and Pathfinder Way North Richmond.

Name	Locality
RUNWAY STREET	North Richmond
Description	

Runway Street (Private Road) – Is contained within Lot 73 DP 1229293 and is bounded by Lot 546 DP 1233056, Lot 274 DP 1156792, Lot 1 DP 270758, Arthur Phillip Drive, Southern Cross Drive and Wirraway Close North Richmond.

The attached diagram shows the extent of the road(s):



PETER CONROY, General Manager, Hawkesbury City Council, PO Box 146, WINDSOR NSW 2756

GNB Ref: 0082 (n2019-1481)

MAITLAND CITY COUNCIL

ROADS ACT 1993

Naming of Roads

Notice is hereby given that Maitland City Council, pursuant to section 162 of the *Roads Act 1993*, has officially named the road(s) as shown hereunder:

Description	
CORA WAY	Chisholm
Name	Locality

From the intersection of Raymond Terrace Road and Settlers Boulevard, travel north and take the first turn right into Cora Way.

Name	Locality
SILVERWISP ROAD	Chisholm
Description	<u> </u>

From the intersection of Raymond Terrace Road and Settlers Boulevard, travel north along Settlers Boulevard and take the first turn to the right and then the first turn to the left into Silverwisp Road.

DAVID EVANS, General Manager, Maitland City Council, 285-287 High Street, MAITLAND NSW 2320

GNB Ref: 0083 (n2019-1482)

MAITLAND CITY COUNCIL

ROADS ACT 1993

Naming of Roads

Notice is hereby given that Maitland City Council, pursuant to section 162 of the *Roads Act 1993*, has officially named the road(s) as shown hereunder:

Name	Locality
RED BARON ROAD	Chisholm
Description	

From the intersection of Dragonfly Drive and Settlers Boulevard, travel north along Settlers Boulevard and take the sixth turn to the left in Meadowhawk Street and then the first turn to the left into Red Baron Road.

Name	Locality
MEADOWHAWK STREET	Chisholm
Description	'

Description

From the intersection of Dragonfly Drive and Settlers Boulevard, travel north along Settlers Boulevard and take the sixth turn to the left into Meadowhawk Street.

Name	Locality
RELICT STREET	Chisholm
Description	

From the intersection of Dragonfly Drive and Settlers Boulevard, travel north along Settlers Boulevard and take the sixth turn to the left into Meadowhawk Street and the second turn to the right into Relict Street.

Name	Locality
STILLWATER PARADE	Chisholm

Description

From the intersection of Dragonfly Drive and Settlers Boulevard, travel north along Settlers Boulevard and take the six turn to the left into Meadowhawk Street and the third turn to the left into Stillwater Parade.

Name	Locality
GOLDRING STREET	Chisholm

Description

From the intersection of Dragonfly Drive and Settlers Boulevard, travel north along Settlers Boulevard and take the sixth turn to the left into Meadowhawk Street and then the second turn to the left into Goldring Street.

Name	Locality
MALACHITE STREET	Chisholm
Description	

From the intersection of Dragonfly Drive and Settlers Boulevard, travel north along Settlers Boulevard and take the six turn left into Meadowhawk Street and the first turn left into Malachite Street.

Name	Locality
FONTANA STREET	Chisholm
Description	

From the intersection of Dragonfly Drive and Settlers Boulevard, travel north along Settlers Boulevard and take the fifth turn to the left into Fontana Street.

DAVID EVANS, General Manager, Maitland City Council, 285-287 High Street, MAITLAND NSW 2320

GNB Ref: 0084 (n2019-1483)

MID-COAST COUNCIL

ROADS ACT 1993

LAND ACQUISITION (JUST TERMS COMPENSATION) ACT 1991 NOTICE OF COMPULSORY ACQUISITION OF LAND

Mid-Coast Council declares with the approval of His Excellency the Governor that the land described in the Schedule below is acquired by compulsory process in accordance with the provisions of the *Land Acquisition (Just Terms Compensation) Act 1991* for a Public Road.

Dated at Taree this 29th day of May 2019

Adrian Panuccio General Manager

Schedule 1

Lot 305 DP1240455 being part of the land comprised in Certificate of Title Folio 304/1099114

(n2019-1484)

MID-COAST COUNCIL

ROADS ACT 1993

LAND ACQUISITION (JUST TERMS COMPENSATION) ACT 1991 NOTICE OF COMPULSORY ACQUISITION OF LAND

Mid-Coast Council declares with the approval of His Excellency the Governor that the lands described in Schedule 1 below, excluding the interest described in Schedule 2 below, are acquired by compulsory process in accordance with the provisions of the *Land Acquisition (Just Terms Compensation) Act 1991* for a drainage reserve.

Dated at Taree this 29th day of May 2019

Adrian Panuccio General Manager

Schedule 1

Lot 306 DP1240455 being part of the land comprised in Certificate of Title Folio 304/1099114

Lot 308 DP1240455 being part of the land comprised in Certificate of Title Folio 304/1099114

Schedule 2

DP1010465 – Easement to drain sewage 6 metres wide designated (E) affecting the parts of the land above described shown so burdened in the title diagram being part of the land comprised in Certificate of Title Folio 304/1099114

(n2019-1485)

ORANGE CITY COUNCIL

ROADS ACT 1993

Naming of Roads

Notice is hereby given that Orange City Council, pursuant to section 162 of the *Roads Act 1993*, has officially named the road(s) as shown hereunder:

Name	Locality
CORELLA RISE	Orange
Description	
Proposed new road within Southcrest Estate – 124 – 148 Shiralee Road Orange	

Name	Locality
BALMORAL DRIVE	Orange
Description	
New roads within new subdivision – Southcrest Estate – to the south of Orange – 124 – 148 Shiralee Road	

Name	Locality
LAPPIN STREET	Orange
Description	
New proposed road names in Southcrest Estate – 124 – 148 Shiralee Road Orange	

Name	Locality
ROSETEAGUE WAY	Orange
Description	
Proposed new road names in Southcrest Estate – 124 – 148 Shiralee Road, Orange	

JUDY FARRELL, Business Systems – Property and GIS, Orange City Council, 135 Byng Street, ORANGE NSW 2800

GNB Ref: 0086 (n2019-1486)

WOLLONDILLY SHIRE COUNCIL

ROADS ACT 1993

Naming of Roads

Notice is hereby given that Wollondilly Shire Council, pursuant to section 162 of the *Roads Act 1993*, has officially named the road(s) as shown hereunder:

Name	Locality
TEA TREE PLACE	Tahmoor
Description	
A new road coming off 65 Tahmoor Road Tahmoor within Lot 211 DP 10669.	

Name	Locality	
GREY BOX CIRCUIT	Tahmoor	
Description		
A new road within subdivision of 65 Tahmoor Road Tahmoor – Lot 211 DP 10669, coming off Tea Tree Place.		

MICHAEL MALONE, Acting CEO, Wollondilly Shire Council, 62-64 Menangle Street, PICTON NSW 2571

GNB Ref: 0085 (n2019-1487)

YASS VALLEY COUNCIL

ROADS ACT 1993

Naming of Roads

Notice is hereby given that Yass Valley Council, pursuant to section 162 of the Roads Act 1993, has officially named the road(s) as shown hereunder:

Name	Locality
STOCK CLOSE	Murrumbateman
Description	
As per Engineering Construction Certificate 5.2003.530.9, Lot:94, DP:270586, Jiparu Drive Murrumbateman,	

145 Lot Rural Residential Subdivision (Staged) and new public roads, partial stage 3 & 4 – Internal Roadworks.

Name	Locality
AIRFIELD AVENUE	Murrumbateman
Description	

As per Engineering Construction Certificate 5.2003.530.9, Lot:94, DP:270586, Jiparu Drive Murrumbateman, 145 Lot Rural Residential Subdivision (Staged) and new public roads, partial stage 3 & 4 – Internal Roadworks.

Name	Locality
GROSVENOR CLOSE	Murrumbateman
Description	

As per Engineering Construction Certificate 5.2003.530.9, Lot:94, DP:270586, Jiparu Drive Murrumbateman, 145 Lot Rural Residential Subdivision (Staged) and new public roads, partial stage 3 & 4 – Internal Roadworks.

Name	Locality
KANANGRA CLOSE	Murrumbateman
Description	

As per Engineering Construction Certificate 5.2003.530.9, Lot:94, DP:270586, Jiparu Drive Murrumbateman, 145 Lot Rural Residential Subdivision (Staged) and new public roads, partial stage 3 & 4 – Internal Roadworks.

ROSS LUFF, Rates Officer, Yass Valley Council, PO Box 6, YASS NSW 2582

GNB Ref: 0078 (n2019-1488)

PRIVATE NOTICES

OFFICE OF THE SHERIFF NSW

Notice of Sale

UNLESS the Property Seizure Order issued from Commissioner of Fines Administration, Property Seizure Order no: 1103268924, is previously satisfied, the Sheriff's Office Intends to sell by Public Auction the following real property of Anourack Bounpraseuth, located at 8 Lynesta Avenue Fairfield West NSW 2165, being the whole of land in Certificate of Title Folio Identifier 59/224265.

The Sale will be held on site at 8 Lynesta Avenue Fairfield West NSW 2165 at 11:00AM, Saturday 15th June 2019.

Please address all enquiries to Roy Teng from Richardson and Wrench Fairfield Tel 97236188

Inspector Eddie Temurcuoglu Office of the Sheriff NSW

(n2019-1489)