

Government Gazette

of the State of

New South Wales

Number 105 Friday, 13 September 2019

The New South Wales Government Gazette is the permanent public record of official NSW Government notices. It also contains local council, private and other notices.

From 1 January 2019, each notice in the Government Gazette has a unique identifier that appears in round brackets at the end of the notice and that can be used as a reference for that notice (for example, (n2019-14)).

The Gazette is compiled by the Parliamentary Counsel's Office and published on the NSW legislation website (www.legislation.nsw.gov.au) under the authority of the NSW Government. The website contains a permanent archive of past Gazettes.

To submit a notice for gazettal – see Gazette Information.

By Authority Government Printer

GOVERNMENT NOTICES Rural Fire Service Notices

TOTAL FIRE BAN ORDER

Prohibition on the Lighting, Maintenance and Use of Fires in the Open Air

Being of the opinion that it is necessary or expedient in the interests of public safety to do so, I direct by this order that the following parts of the State for the periods specified the lighting, maintenance or use of any fire in the open air is prohibited (subject to the exemptions specifically listed hereunder and further set out in the *Schedule of standard exemptions to total fire bans* published in the NSW Government Gazette No 16 of 9 February 2018):

Fire Weather Area	Classes of Exemption
Central Ranges, Far North Coast, North Coast, Greater	2, 3, 4, 5, 6, 7, 8, 9, 10, 11, 12, 13, 14, 15, 16, 17, 18
Hunter, New England, Northern Slopes, North Western	

This direction shall apply for the periods specified hereunder:

00:01 hours to 23:59 hours on 6th September, 2019.

SHANE FITZSIMMONS AFSM Commissioner By delegation from the Minister for Emergency Services

(n2019-2731)

TOTAL FIRE BAN ORDER

Prohibition on the Lighting, Maintenance and Use of Fires in the Open Air

Being of the opinion that it is necessary or expedient in the interests of public safety to do so, I direct by this order that the following parts of the State for the periods specified the lighting, maintenance or use of any fire in the open air is prohibited (subject to the exemptions specifically listed hereunder and further set out in the *Schedule of standard exemptions to total fire bans* published in the NSW Government Gazette No 16 of 9 February 2018):

Fire Weather Area	Classes of Exemption
Greater Sydney Region	2, 3, 4, 5, 6, 6A, 7, 8, 9, 10, 11, 12, 13, 14, 15, 16, 17, 18

This direction shall apply for the periods specified hereunder:

06:30 hours to 23:59 hours on 06/09/2019.

SHANE FITZSIMMONS AFSM

Commissioner

By delegation from the Minister for Emergency Services

(n2019-2732)

Planning and Environment Notices

ENVIRONMENTAL PLANNING AND ASSESSMENT (SAVINGS, TRANSITIONAL AND OTHER PROVISIONS) REGULATION 2017

This is an Order under the Environmental Planning and Assessment (Savings, Transitional and Other Provisions) Regulation 2017

Pursuant to Environmental Planning and Assessment Amendment (Integrated Development and Concurrences) Regulation 2018

I, Jim Betts, the Planning Secretary of the Department of Planning and Environment, in pursuance of clause 24(2) of the *Environmental Planning and Assessment (Savings, Transitional and Other Provisions) Regulation 2017*, do, by this Order:

- 1. exempt the following consent authorities from the application of clause 24(1) of the *Environmental Planning and Assessment (Savings, Transitional and Other Provisions) Regulation 2017*:
 - i. Burwood Council
 - ii. Camden Council
 - iii. Canterbury-Bankstown Council
 - iv. Dubbo Regional Council
 - v. Eurobodalla Shire Council
 - vi. Georges River Council
 - vii. Port Stephens Council
 - viii. Murrumbidgee Council
 - ix. Muswellbrook Shire Council
 - x. Wentworth Shire Council
 - xi. Willoughby City Council

This Order applies from 13 September 2019.

Dated 6 September 2019

Jim Betts Planning Secretary Department of Planning and Environment

(n2019-2733)

NATIONAL PARKS AND WILDLIFE ACT 1974

NOTICE OF RESERVATION OF A NATURE RESERVE

I, the Honourable Margaret Beazley AO QC, Governor of the State of New South Wales, with the advice of the Executive Council, reserve the lands described in the Schedule below as part of **Egan Peaks Nature Reserve**, under the provisions of Section 30A(1)(f) of the *National Parks and Wildlife Act 1974*.

SIGNED and SEALED at Sydney this 11th day of September 2019.

MARGARET BEAZLEY Governor, By Her Excellency's Command,

MATTHEW KEAN Minister for Energy and Environment.

GOD SAVE THE QUEEN

Schedule

Land District – Bega LGA – Bega Valley

County of Auckland, Parish of Burragate, 31.35 hectares, being Lot 1 DP1167133.

Papers NPWS/EF15/15696

(n2019-2734)

NATIONAL PARKS AND WILDLIFE ACT 1974

NOTICE OF RESERVATION OF A NATIONAL PARK

I, the Honourable Margaret Beazley AO QC, Governor of the State of New South Wales, with the advice of the Executive Council, reserve the lands described in the Schedule below as part of **Wollemi National Park**, under the provisions of Section 30A(1)(a) of the *National Parks and Wildlife Act 1974*.

SIGNED and SEALED at Sydney this 11th day of September 2019.

MARGARET BEAZLEY Governor, By Her Excellency's Command,

MATTHEW KEAN Minister for Energy and Environment.

GOD SAVE THE QUEEN

Schedule

Land District – Muswellbrook LGA – Singleton

County of Hunter, Parishes of Coonbaralba & Wambo, 582.7 hectares, being Lots 9, 75, 76, 77, 102 & 207 DP753817, Lots 10, 13 & 14 DP753776; exclusive of a strip 20 m wide over the formation of Commission Road through Lot 13.

Papers NPWS/EF16/10118, EF16/14007 & EF16/1172

(n2019-2735)

NATIONAL PARKS AND WILDLIFE ACT 1974

NOTICE OF RESERVATION OF A STATE CONSERVATION AREA

I, the Honourable Margaret Beazley AO QC, Governor of the State of New South Wales, with the advice of the Executive Council, reserve the lands described in the Schedule below as part of **Yango State Conservation Area**, under the provisions of Section 30A(1)(c) of the *National Parks and Wildlife Act 1974*.

SIGNED and SEALED at Sydney this 11th day of September 2019.

MARGARET BEAZLEY Governor, By Her Excellency's Command,

MATTHEW KEAN Minister for Energy and Environment.

GOD SAVE THE QUEEN

Schedule

Land District – Windsor LGA – Cessnock

County of Northumberland, Parish of Burragurra, 82.86 hectares, being Lot 64 DP755213.

Papers NPWS/EF14/31102

(n2019-2736)

NATIONAL PARKS AND WILDLIFE ACT 1974

NOTICE OF RESERVATION OF A NATIONAL PARK

I, the Honourable Margaret Beazley AO QC, Governor of the State of New South Wales, with the advice of the Executive Council, reserve the lands described in the Schedule below as part of **Jervis Bay National Park**, under the provisions of Section 30A(1)(a) of the *National Parks and Wildlife Act 1974*.

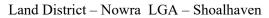
SIGNED and SEALED at Sydney this 11th day of September 2019.

MARGARET BEAZLEY Governor,

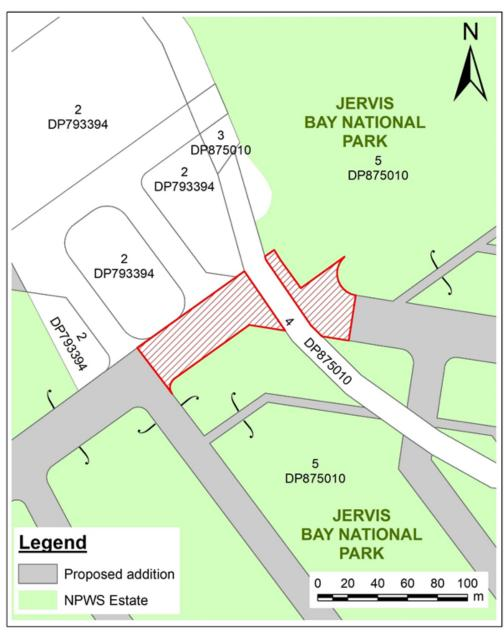
By Her Excellency's Command,

MATTHEW KEAN Minister for Energy and Environment.

GOD SAVE THE QUEEN



County of St Vincent, Parish of Bherwerre, about 11.56 hectares, being the roads within Lot 5 DP875010; exclusive of the area shown red hatched in the diagram below.



DIAGRAM

Papers NPWS/EF17/10843

(n2019-2737)

NATIONAL PARKS AND WILDLIFE ACT 1974

NOTICE OF RESERVATION OF A NATIONAL PARK

I, the Honourable Margaret Beazley AO QC, Governor of the State of New South Wales, with the advice of the Executive Council, reserve the lands described in the Schedule below as part of **Hunter Wetlands National Park**, under the provisions of Section 30A(1)(a) of the *National Parks and Wildlife Act 1974*.

SIGNED and SEALED at Sydney this 11th day of September 2019.

MARGARET BEAZLEY Governor, By Her Excellency's Command,

MATTHEW KEAN Minister for Energy and Environment.

GOD SAVE THE QUEEN

Schedule

Land District - Newcastle LGA - Newcastle

County of Northumberland, Parish of Hexham, 41.34 hectares, being Lot 4222 DP1238665.

Papers NPWS/EF15/1970

(n2019-2738)

NATIONAL PARKS AND WILDLIFE ACT 1974

NOTICE OF RESERVATION OF A STATE CONSERVATION AREA

I, the Honourable Margaret Beazley AO QC, Governor of the State of New South Wales, with the advice of the Executive Council, reserve the lands described in Schedules 1 and 2 below under the provisions of Section 30A(1)(c) of the *National Parks and Wildlife Act 1974* and under Section 30A(2) assign the name **Wollemi State Conservation Area**.

SIGNED and SEALED at Sydney this 11th day of September 2019. MARGARET BEAZLEY Governor, By Her Excellency's Command,

MATTHEW KEAN Minister for Energy and Environment.

> GOD SAVE THE QUEEN An area totalling about 2,352.6 hectares Land District and LGA – Singleton

Schedule 1

County of Hunter, Parish of Poppong, 2,310 hectares, being the Lots and DPs listed below

Lot	DP	Lot	DP	Lot	DP
4	753809	28	753809	53	753809
5	753809	30	753809	54	753809
9	753809	31	753809	56	753809
10	753809	33	753809	57	753809
11	753809	34	753809	58	753809
12	753809	35	753809	59	753809
13	753809	36	753809	64	753809
19	753809	37	753809	65	753809
20	753809	39	753809	71	753809
21	753809	40	753809	74	753809
22	753809	41	753809	75	753809

Lot	DP	Lot	DP	Lot	DP
23	753809	42	753809	82	753809
26	753809	51	753809	95	753809
27	753809	52	753809	105	753809

Schedule 2

County of Hunter, Parish of Poppong, about 42.64 hectares, being the land shown hatched in the two diagrams below

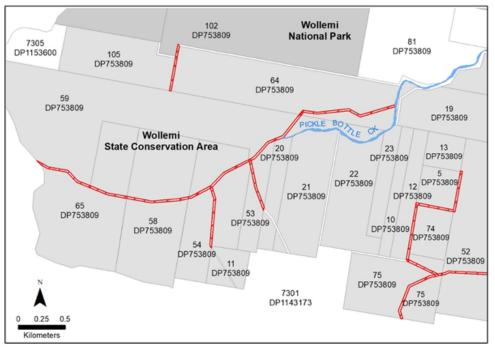
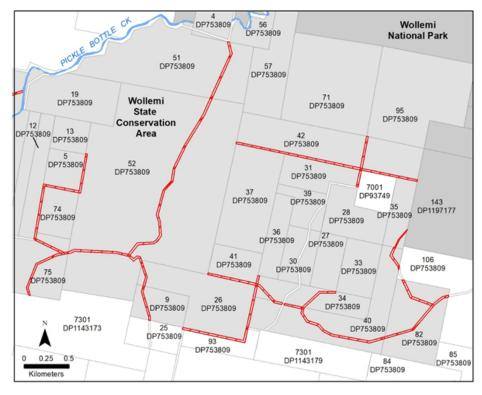


Diagram 1



Papers NPWS/EF15/12556

Diagram 2

(n2019-2739)

NATIONAL PARKS AND WILDLIFE ACT 1974

NOTICE OF RESERVATION OF A NATIONAL PARK

I, the Honourable Margaret Beazley AO QC, Governor of the State of New South Wales, with the advice of the Executive Council, reserve the lands described in Schedules 1 to 3 below as part of **Yengo National Park**, under the provisions of Section 30A(1)(a) of the *National Parks and Wildlife Act 1974*.

SIGNED and SEALED at Sydney this 11th day of September 2019.

MARGARET BEAZLEY Governor, By Her Excellency's Command,

MATTHEW KEAN Minister for Energy and Environment.

GOD SAVE THE QUEEN

An area totalling 402.74 hectares

Schedule 1

Land District – Singleton LGA – Singleton

County of Northumberland, Parish of Burton, 24.28 hectares, being Lot 60 DP755214.

Schedule 2

Land District - Maitland LGA - Cessnock

County of Northumberland, Parish of Yango, 252.51 hectares, being Lots 67, 91, 126, 140, 179, 180, 193, 194, 207 and 208 DP755272.

Schedule 3

 $Land\ District-Windsor\ LGA-Cessnock$

County of Northumberland, Parish of Burragurra, 125.95 hectares, being Lots 19, 24, 32, 43 and 46 DP755213.

Papers NPWS/EF14/29951, EF14/30018, EF17/6447, EF14/30019, EF19/24125 & EF15/8013

(n2019-2740)

NATIONAL PARKS AND WILDLIFE ACT 1974

PROCLAMATION

I, the Honourable Margaret Beazley AO QC, Governor of the State of New South Wales, with the advice of the Executive Council, and in pursuance of section 71BC of the *National Parks and Wildlife Act 1974*, by this my proclamation reserve the land specified in the Schedule below as **Mutawintji State Conservation Area** and as part of the area leased from Mutawintji Local Aboriginal Land Council under Part 4A of that Act.

SIGNED and SEALED at Sydney this 11th day of September 2019.

MARGARET BEAZLEY Governor, By Her Excellency's Command,

MATTHEW KEAN Minister for Energy and Environment.

GOD SAVE THE QUEEN

Schedule

Land District – Wilcannia LGA – Central Darling

Counties of Mootawingee & Yungnulgra, Parishes of Kandie, Kara, Nulla Nulla, Wertago, Williams & Woraro, 56,954 hectares, being the Lots listed below; inclusive of the Crown roads within Lot 1 DP757495, Lot 2 DP754627 and Lot 2 DP757506.

Lot	DP	Lot	DP
1	754627	2	757495
2	754627	2	757506
3	754627	4	757506
1	757485	1047	762219
1	757495	4481	767528

Papers NPWS/EF14/7063

Note: This proclamation revokes that part of T.S.R.11335 notified 3rd May 1890 within Lot 4481 DP767528.

(n2019-2741)

PUBLIC WORKS AND PROCUREMENT ACT 1912 LAND ACQUISITION (JUST TERMS COMPENSATION) ACT 1991

ERRATUM

In the notice published in NSW Government Gazette No 20 of 28 February 2019, page 677, the words "DP 11246471" are replaced with "DP1124647". This notice corrects that error.

The gazettal date remains 28 February 2019.

Sam Romaniuk Acting Chief Executive Officer Property NSW

(n2019-2742)

Roads and Maritime Notices

MARINE SAFETY ACT 1998

MARINE NOTICE

Section 12(2)

REGULATION OF VESSELS – EXCLUSION ZONE

Location

Clarence River, Grafton - adjacent to Corcoran Park

Duration

•

- 12.30pm to 5.00pm Saturday, 14 September 2019; and
 - 8.00am to 2.00pm Sunday, 15 September 2019.

Detail

Competitive water ski races will be conducted on the navigable waters of Clarence River, at the location above. This will involve the use of high speed power vessels, persons being towed at speed using towlines and persons in the water from time to time, presenting a significant potential hazard to other waterway users.

An **EXCLUSION ZONE** is specified during the event which will be marked by the presence of buoys at the location specified above. The zone will also be indicated by the presence of support vessels managing the event and Roads and Maritime patrol vessels.

Unauthorised vessels and persons are strictly prohibited from entering the exclusion zone.

Penalties may apply (section 12(5) – Marine Safety Act 1998)

For full details visit the Roads and Maritime Services website - www.rms.nsw.gov.au/maritime

Marine Notice: NH19101

Date: 9 September 2019

Bret Ryan Acting-Manager Operations North Delegate

(n2019-2743)

ROADS ACT 1993

LAND ACQUISITION (JUST TERMS COMPENSATION) ACT 1991

Notice of Compulsory Acquisition of Land at Wahroonga in the Ku-ring-gai Council Area

Roads and Maritime Services by its delegate declares, with the approval of Her Excellency the Governor, that the land described in the schedule below is acquired by compulsory process under the provisions of the *Land Acquisition (Just Terms Compensation) Act 1991* for the purposes of the *Roads Act 1993*.

K DURIE

Manager, Compulsory Acquisition & Road Dedication Roads and Maritime Services

Schedule

All that piece or parcel of land situated in the Ku-ring-gai Council area, Parish of Gordon and County of Cumberland, shown as Lot 15 Deposited Plan 1253216, being part of the land in Certificate of Title 14/810712.

The land is said to be in the possession of Ku-ring-gai Council.

(RMS Papers: SF2018/342356)

(n2019-2744)

ROADS ACT 1993

LAND ACQUISITION (JUST TERMS COMPENSATION) ACT 1991

Notice of Compulsory Acquisition of Land at Wiley Park in the Canterbury-Bankstown Council Area

Roads and Maritime Services by its delegate declares, with the approval of Her Excellency the Governor, that the land described in the schedule below is acquired by compulsory process under the provisions of the *Land Acquisition (Just Terms Compensation) Act 1991* for the purposes of the *Roads Act 1993*.

K DURIE Manager, Compulsory Acquisition & Road Dedication Roads and Maritime Services

Schedule

All that piece or parcel of land situated in the Canterbury-Bankstown Council area, Parish of St George and County of Cumberland, shown as Lot 101 Deposited Plan 1251456, being part of the land in Certificate of Title 1/1126546.

The land is said to be in the possession of Canterbury-Bankstown Council.

(RMS Papers: SF2018/284344; RO SF2018/155991)

(n2019-2745)

ROADS ACT 1993

Notice of Dedication of Land as Public Road at Penrith in the Penrith City Council Area

Roads and Maritime Services, by its delegate, dedicates the land described in the schedule below as public road under section 10 of the *Roads Act 1993*.

K DURIE

Manager, Compulsory Acquisition & Road Dedication Roads and Maritime Services

Schedule

All that piece or parcel of land situated in the Penrith City Council area, Parish of Castlereagh and County of Cumberland, shown as Lot 7 Deposited Plan 1230453.

(RMS Papers: SF2014/025906; RO SF2015/202397)

(n2019-2746)

ROADS ACT 1993

Notice of Dedication of Land as Public Road at Urunga in the Bellingen Shire Council Area

Roads and Maritime Services, by its delegate, dedicates the land described in the schedule below as public road under section 10 of the *Roads Act 1993*.

K DURIE Manager, Compulsory Acquisition & Road Dedication Roads and Maritime Services

Schedule

All those pieces or parcels of land situated in the Bellingen Shire Council area, Parish of Newry and County of Raleigh, shown as Lots 19, 20, 21 and 22 Deposited Plan 1235896.

(RMS Papers: SF2019/188332; RO SF2012/011252)

(n2019-2747)

Mining and Petroleum Notices

Pursuant to section 136 of the Mining Act 1992 and section 16 of the Petroleum (Onshore) Act 1991

NOTICE is given that the following applications have been received:

EXPLORATION LICENCE APPLICATIONS

(T19-1112)

No. 5849, FINDER NO 6 PTY LIMITED (ACN 146 922 394), area of 9 units, for Group 1, dated 5 September 2019. (Broken Hill Mining Division).

(T19-1113)

No. 5850, SYNDICATE MINERALS PTY LTD (ACN 635 864 587), area of 50 units, for Group 1, dated 6 September 2019. (Broken Hill Mining Division).

(T19-1114)

No. 5851, WAYNE LAWSON PERRY, area of 2 units, for Group 1, dated 6 September 2019. (Sydney Mining Division).

(T19-1115)

No. 5852, SYNDICATE MINERALS PTY LTD (ACN 635 864 587), area of 71 units, for Group 1, dated 9 September 2019. (Orange Mining Division).

(T19-1116)

No. 5853, SYNDICATE MINERALS PTY LTD (ACN 635 864 587), area of 16 units, for Group 1, dated 9 September 2019. (Inverell Mining Division).

(T19-1117)

No. 5854, ADRIAN PAUL BYASS, area of 15 units, for Group 1, dated 9 September 2019. (Orange Mining Division).

(T19-1118)

No. 5855, TOOLOOM CREEK PTY LTD (ACN 609 601 612) AND TOOLOOM GOLD PTY LIMITED (ACN 064 952 469), area of 8 units, for Group 1, dated 10 September 2019. (Coffs Harbour Mining Division).

(T19-1119)

No. 5856, SYNDICATE MINERALS PTY LTD (ACN 635 864 587), area of 35 units, for Group 1, dated 10 September 2019. (Wagga Wagga Mining Division).

(T19-1120)

No. 5857, MONZONITE METALS PTY LTD (ACN 165 629 818), area of 27 units, for Group 1, dated 10 September 2019. (Orange Mining Division).

(n2019-2748)

NOTICE is given that the following applications have been granted:

EXPLORATION LICENCE APPLICATIONS

(T19-1040)

No. 5797, now Exploration Licence No. 8893, PANDA MINING PTY LTD (ACN 137 548 237), County of Yancowinna, Map Sheet (7134), area of 11 units, for Group 1 and Group 2, dated 3 September 2019, for a term until 3 September 2021.

(T19-1054)

No. 5805, now Exploration Licence No. 8891, COBALT BLUE HOLDINGS LIMITED (ACN 614 466 607), County of Yancowinna, Map Sheet (7133), area of 11 units, for Group 1, dated 3 September 2019, for a term until 3 September 2022.

(n2019-2749)

NOTICE is given that the following application for renewal has been received:

(EF19/26148)

Assessment Lease No. 19 (Act 1992), MUSWELLBROOK COAL COMPANY LTD (ACN 000 009 521), area of 8100 hectares. Application for renewal received 5 September 2019.

(n2019-2750)

RENEWAL OF CERTAIN AUTHORITIES

Notice is given that the following authorities have been renewed:

(T19-1053)

Exploration Licence No. 6413, AUSMON RESOURCES LIMITED (ACN 134 358 964), County of Canbelego, Map Sheet (8135), area of 3 units, for a further term until 17 May 2021. Renewal effective on and from 19 August 2019.

(EF19/17697)

Exploration Licence No. 8574, PTR RESOURCES PTY LTD (ACN 153 851 702), County of Murchison, Map Sheet (9037, 9038), area of 100 units, for a further term until 23 May 2024. Renewal effective on and from 14 August 2019.

(EF19/20954)

Exploration Licence No. 8620, PANDA MINING PTY LTD (ACN 137 548 237), County of Yancowinna, Map Sheet (7133), area of 8 units, for a further term until 17 July 2023. Renewal effective on and from 3 September 2019.

(EF19/17339)

Private Lands Lease No. 975 (Act 1924), JANDEW PTY LTD (ACN 003 474 557), County of Ashburnham, Map Sheet (8532), area of 7.2 hectares, for a further term until 31 July 2041. Renewal effective on and from 1 August 2020.

(n2019-2751)

CANCELLATION

Notice is given that the following authorities have been cancelled:

(MT97/0220)

Mining Lease No. 613 (Act 1973), NOEL CHARLES MASEN, County of Fitzroy, Map Sheet (9438), area of 25.3 hectares. Cancellation took effect on 25 January 2018.

(n2019-2752)

Crown Land Notices

1300 886 235 www.crownland.nsw.gov.au

NOTIFICATION OF DISPOSAL OF A CROWN ROAD

Section 152B Roads Act 1993

The road hereunder described has been disposed of under section 152B of the *Roads Act 1993*. In accordance with section 152H of that Act, the road comprised therein has ceased to be a Crown road and the rights of passage and access that previously existed in relation to the road are extinguished. Upon disposal, title to the land, comprising the former Crown road, is transferred to freehold.

The Hon Melinda Pavey, MP Minister for Water, Property & Housing

DESCRIPTION

Parish – March; County – Wellington

Land District – Orange; LGA – Orange

Road Disposed: Lot 1 DP 1251250

File No: 16/00864

(n2019-2753)

NOTIFICATION OF DISPOSAL OF A CROWN ROAD

Section 152B Roads Act 1993

The road hereunder described has been disposed of under section 152B of the *Roads Act 1993*. In accordance with section 152H of that Act, the road comprised therein has ceased to be a Crown road and the rights of passage and access that previously existed in relation to the road are extinguished. Upon disposal, title to the land, comprising the former Crown road, is transferred to freehold.

The Hon Melinda Pavey, MP Minister for Water, Property & Housing

DESCRIPTION

Parish – Thornshope; County – Westmoreland

Land District – Lithgow; LGA – Lithgow City

Road Disposed: Lots 1-2 DP 1249521 Subject to Easement for Transmission Line 20 wide, Easement for Access 30.115 wide and Easement for Pipeline variable width.

File No: 16/00992

(n2019-2754)

NOTIFICATION OF DISPOSAL OF A CROWN ROAD

Section 152B Roads Act 1993

The road hereunder described has been disposed of under section 152B of the *Roads Act 1993*. In accordance with section 152H of that Act, the road comprised therein has ceased to be a Crown road and the rights of passage and access that previously existed in relation to the road are extinguished. Upon disposal, title to the land, comprising the former Crown road, is transferred to freehold.

The Hon Melinda Pavey, MP Minister for Water, Property & Housing

DESCRIPTION

Parish – Eumungerie; County – Ewenmar Land District – Dubbo; LGA – Gilgandra

Road Disposed: Lot 2 DP 1240333

File No: 09/11559

(n2019-2755)

ROADS ACT 1993

ORDER

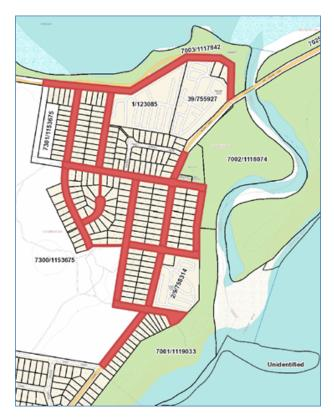
Transfer of Crown Road to a Council

In pursuance of the provisions of Section 152I of the *Roads Act 1993*, the Crown road specified in Schedule 1 is transferred to the roads authority specified in Schedule 2 hereunder as from the date of publication of this notice and as from that date the road specified in Schedule 1 ceases to be a Crown road.

The Hon Melinda Pavey, MP Minister for Water, Property and Housing

SCHEDULE 1

Parish:	Cudmirrah
County:	St Vincent
Land District:	Nowra
LGA:	Shoalhaven City Council
DESCRIPTION:	Crown roads at Cudmirrah known as Collier St (pt), Cudmirrah Ave, Cygnet Cl, First Ave, Goonawarra Dr, Koolyn Dr, Second Ave, Swan Ave, Third Ave and Waratah Ave and as shown by red colour on diagram below.



SCHEDULE 2

Roads Authority:Shoalhaven City CouncilCouncil's Ref:2921E (D18/40008)DoI-Lands & Water Ref:19/04713

(n2019-2756)

Section 152B Roads Act 1993

The road hereunder described has been disposed of under section 152B of the *Roads Act 1993*. In accordance with section 152H of that Act, the road comprised therein has ceased to be a Crown road and the rights of passage and access that previously existed in relation to the road are extinguished. Upon disposal, title to the land, comprising the former Crown road, is transferred to freehold.

The Hon Melinda Pavey, MP Minister for Water, Property & Housing

DESCRIPTION

Parish – Condobolin; County – Cunningham Land District – Condobolin; LGA – Lachlan

Road Disposed: Lot 1 DP 1254493

File No: 16/06598

(n2019-2757)

NOTIFICATION OF DISPOSAL OF A CROWN ROAD

Section 152B Roads Act 1993

The road hereunder described has been disposed of under section 152B of the *Roads Act 1993*. In accordance with section 152H of that Act, the road comprised therein has ceased to be a Crown road and the rights of passage and access that previously existed in relation to the road are extinguished. Upon disposal, title to the land, comprising the former Crown road, is transferred to freehold.

The Hon Melinda Pavey, MP Minister for Water, Property & Housing

DESCRIPTION

Parish – Oxley; County – Waradgery

Land District – Hay; LGA – Hay

Road Disposed: Lot 1 DP 1253609 File No: HY97H68

(n2019-2758)

NOTIFICATION OF DISPOSAL OF A CROWN ROAD

Section 152B Roads Act 1993

The road hereunder described has been disposed of under section 152B of the *Roads Act 1993*. In accordance with section 152H of that Act, the road comprised therein has ceased to be a Crown road and the rights of passage and access that previously existed in relation to the road are extinguished. Upon disposal, title to the land, comprising the former Crown road, is transferred to freehold.

The Hon Melinda Pavey, MP Minister for Water, Property & Housing

DESCRIPTION

Parish – Grattai; County – Wellington

Land District – Mudgee; LGA – Mid-Western Regional

Road Disposed: Lot 1 DP 1254178 File No: 12/01247

(n2019-2759)

Section 152B Roads Act 1993

The road hereunder described has been disposed of under section 152B of the *Roads Act 1993*. In accordance with section 152H of that Act, the road comprised therein has ceased to be a Crown road and the rights of passage and access that previously existed in relation to the road are extinguished. Upon disposal, title to the land, comprising the former Crown road, is transferred to freehold.

The Hon Melinda Pavey, MP Minister for Water, Property & Housing

DESCRIPTION

Parish – Grattai; County – Wellington

Land District – Mudgee; LGA – Mid-Western Regional

Road Disposed: Lot 1 DP 1253788

File No: 19/02367

(n2019-2760)

NOTIFICATION OF DISPOSAL OF A CROWN ROAD

Section 152B Roads Act 1993

The road hereunder described has been disposed of under section 152B of the *Roads Act 1993*. In accordance with section 152H of that Act, the road comprised therein has ceased to be a Crown road and the rights of passage and access that previously existed in relation to the road are extinguished. Upon disposal, title to the land, comprising the former Crown road, is transferred to freehold.

The Hon Melinda Pavey, MP Minister for Water, Property & Housing

DESCRIPTION

Parish – Curragurra; County – Wellington

Land District – Wellington; LGA – Dubbo Regional

Road Disposed: Lot 1 DP 1254183

File No: 10/15197

(n2019-2761)

NOTIFICATION OF DISPOSAL OF A CROWN ROAD

Section 152B Roads Act 1993

The road hereunder described has been disposed of under section 152B of the *Roads Act 1993*. In accordance with section 152H of that Act, the road comprised therein has ceased to be a Crown road and the rights of passage and access that previously existed in relation to the road are extinguished. Upon disposal, title to the land, comprising the former Crown road, is transferred to freehold.

The Hon Melinda Pavey, MP Minister for Water, Property & Housing

DESCRIPTION

Parish – Ferrier; County – Buckland Land District – Gunnedah; LGA – Gunnedah

Road Disposed: Lot 2 DP 1254277 File No: 19/01466

(n2019-2762)

Section 152B Roads Act 1993

The road hereunder described has been disposed of under section 152B of the *Roads Act 1993*. In accordance with section 152H of that Act, the road comprised therein has ceased to be a Crown road and the rights of passage and access that previously existed in relation to the road are extinguished. Upon disposal, title to the land, comprising the former Crown road, is transferred to freehold.

The Hon Melinda Pavey, MP Minister for Water, Property & Housing

DESCRIPTION

Parish – Huon; County – Goulburn

Land District – Albury; LGA – Greater Hume Shire

Road Disposed: Lot 1 DP 1252930

File No: 18/07682

(n2019-2763)

NOTIFICATION OF DISPOSAL OF A CROWN ROAD

Section 152B Roads Act 1993

The road hereunder described has been disposed of under section 152B of the *Roads Act 1993*. In accordance with section 152H of that Act, the road comprised therein has ceased to be a Crown road and the rights of passage and access that previously existed in relation to the road are extinguished. Upon disposal, title to the land, comprising the former Crown road, is transferred to freehold.

The Hon Melinda Pavey, MP Minister for Water, Property & Housing

DESCRIPTION

Parishes – Baw Baw, Wayo; County – Argyle

Land District – Goulburn; LGA – Goulburn Mulwaree

Road Disposed: Lot 3 DP 1246451

File No: 18/04130

(n2019-2764)

NOTIFICATION OF DISPOSAL OF A CROWN ROAD

Section 152B Roads Act 1993

The road hereunder described has been disposed of under section 152B of the *Roads Act 1993*. In accordance with section 152H of that Act, the road comprised therein has ceased to be a Crown road and the rights of passage and access that previously existed in relation to the road are extinguished. Upon disposal, title to the land, comprising the former Crown road, is transferred to freehold.

The Hon Melinda Pavey, MP Minister for Water, Property & Housing

DESCRIPTION

Parish – Cunjegong; County – Harden

Land District – Cootamundra; LGA – Cootamundra-Gundagai Regional

Road Disposed: Lots 11-14 DP 1254053

File No: 19/00065

(n2019-2765)

Section 152B Roads Act 1993

The road hereunder described has been disposed of under section 152B of the *Roads Act 1993*. In accordance with section 152H of that Act, the road comprised therein has ceased to be a Crown road and the rights of passage and access that previously existed in relation to the road are extinguished. Upon disposal, title to the land, comprising the former Crown road, is transferred to freehold.

The Hon Melinda Pavey, MP Minister for Water, Property & Housing

DESCRIPTION

Parish – Moonbi; County – Inglis

Land District – Tamworth; LGA – Tamworth Regional

Road Disposed: Lot 53 DP 237123, Lot 1 DP 1254429

File No: 18/04249

(n2019-2766)

NOTIFICATION OF DISPOSAL OF A CROWN ROAD

Section 152B Roads Act 1993

The road hereunder described has been disposed of under section 152B of the *Roads Act 1993*. In accordance with section 152H of that Act, the road comprised therein has ceased to be a Crown road and the rights of passage and access that previously existed in relation to the road are extinguished. Upon disposal, title to the land, comprising the former Crown road, is transferred to freehold.

The Hon Melinda Pavey, MP Minister for Water, Property & Housing

DESCRIPTION

Parish – Cunjegong; County – Harden

Land District - Cootamundra; LGA - Cootamundra-Gundagai Regional

Road Disposed: Lot 3 DP 1253303

File No: 19/00061

(n2019-2767)

NOTIFICATION OF DISPOSAL OF A CROWN ROAD

Section 152B Roads Act 1993

The road hereunder described has been disposed of under section 152B of the *Roads Act 1993*. In accordance with section 152H of that Act, the road comprised therein has ceased to be a Crown road and the rights of passage and access that previously existed in relation to the road are extinguished. Upon disposal, title to the land, comprising the former Crown road, is transferred to freehold.

The Hon Melinda Pavey, MP Minister for Water, Property & Housing

DESCRIPTION

Parish – Cunjegong; County – Harden

Land District - Cootamundra; LGA - Cootamundra-Gundagai Regional

Road Disposed: Lot 2 DP 1253683

File No: 19/00063

(n2019-2768)

Section 152B Roads Act 1993

The road hereunder described has been disposed of under section 152B of the *Roads Act 1993*. In accordance with section 152H of that Act, the road comprised therein has ceased to be a Crown road and the rights of passage and access that previously existed in relation to the road are extinguished. Upon disposal, title to the land, comprising the former Crown road, is transferred to freehold.

The Hon Melinda Pavey, MP Minister for Water, Property & Housing

DESCRIPTION

Parish – Throsby; County – Beresford

Land District - Cooma; LGA - Snowy Monaro Regional

Road Disposed: Lot 1 DP 1250579

File No: 16/01849

(n2019-2769)

NOTIFICATION OF DISPOSAL OF A CROWN ROAD

Section 152B Roads Act 1993

The road hereunder described has been disposed of under section 152B of the *Roads Act 1993*. In accordance with section 152H of that Act, the road comprised therein has ceased to be a Crown road and the rights of passage and access that previously existed in relation to the road are extinguished. Upon disposal, title to the land, comprising the former Crown road, is transferred to freehold.

The Hon Melinda Pavey, MP Minister for Water, Property & Housing

DESCRIPTION

Parishes – Gulargambone, Warrie; County – Ewenmar Land District – Coonamble; LGA – Coonamble

Road Disposed: Lot 3 DP 1252191

File No: 09/11508

(n2019-2770)

ERRATUM

In Government Gazette No 102 of 6 September 2019, n2019-2682, the notice under the heading 'Erratum' should have read:

IN the Government Gazette of 4 May 2018, folio 2800 under the heading "Withdrawal of lands from Western Lands Leases", the areas in Column 4 and in Column 5 for the land withdrawn (53/1228796) from Western Lands Lease 3825 should have read 0.09379 and 204.9 respectively.

File Reference: 15/01008

This notice corrects that error. The gazettal date remains 6 September 2019.

(n2019-2771)

NOTIFICATION OF DISPOSAL OF A CROWN ROAD

Section 152B Roads Act 1993

The road hereunder described has been disposed of under section 152B of the *Roads Act 1993*. In accordance with section 152H of that Act, the road comprised therein has ceased to be a Crown road and the rights of passage and access that previously existed in relation to the road are extinguished. Upon disposal, title to the land, comprising the former Crown road, is transferred to freehold.

DESCRIPTION

Parishes - Strathmore, Bullala; County - Burnett Land District - Warialda; LGA - Gwydir

Road Disposed: Lots 1-5 DP 1243842

File No: 17/08042

(n2019-2772)

NOTIFICATION OF DISPOSAL OF A CROWN ROAD

Section 152B Roads Act 1993

The road hereunder described has been disposed of under section 152B of the *Roads Act 1993*. In accordance with section 152H of that Act, the road comprised therein has ceased to be a Crown road and the rights of passage and access that previously existed in relation to the road are extinguished. Upon disposal, title to the land, comprising the former Crown road, is transferred to freehold.

The Hon Melinda Pavey, MP Minister for Water, Property & Housing

DESCRIPTION

Parish - Tenandra; County - Bathurst

Land District - Cowra; LGA - Cowra

Road Disposed: Lots 1-2 DP 1254790 File No: 17/08746

(n2019-2773)

ROADS ACT 1993

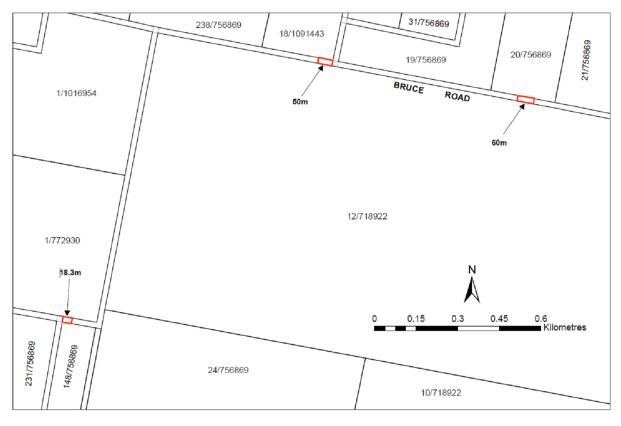
ORDER

Transfer of Crown Road to a Council

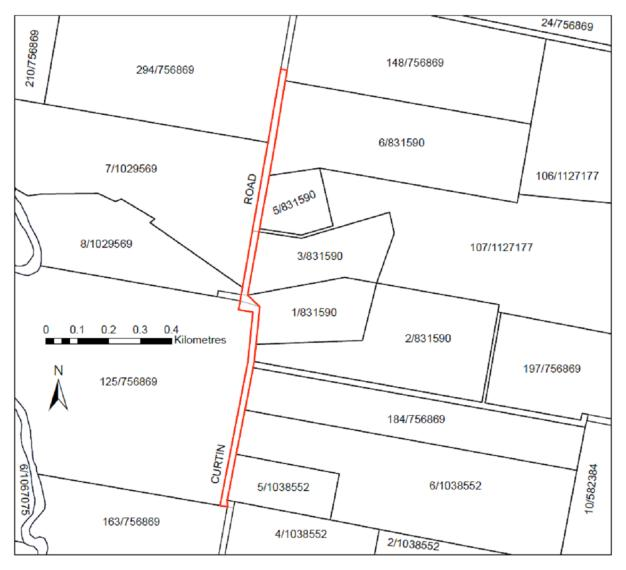
In pursuance of the provisions of Section 152I of the *Roads Act 1993*, the Crown roads specified in Schedules 1 and 2 are transferred to the roads authority specified in Schedule 3 hereunder as from the date of publication of this notice and as from that date the roads specified in Schedules 1 and 2 cease to be Crown road.

The Hon Melinda Pavey, MP Minister for Water, Property and Housing

Parish:	Borenore
County:	Wellington
Land District:	Orange
LGA:	Cabonne Shire Council
DESCRIPTION:	Two sections of Crown road known as Bruce Road, and one section of unnamed road as shown by red edging in the diagram below.



Parish:	Borenore
County:	Wellington
Land District:	Orange
LGA:	Cabonne Shire Council
DESCRIPTION:	The section of Crown road known as Curtin Road as shown by red edging in the diagram below.



SCHEDULE 3

Roads Authority: Council's Ref: DPIE - Crown Lands Ref: Cabonne Shire Council HJ Nicholls 08/5801#06; W612102

(n2019-2774)

ROADS ACT 1993

ORDER

Transfer of Crown Road to a Council

In pursuance of the provisions of Section 152I of the *Roads Act 1993*, the Crown road specified in Schedule 1 is transferred to the roads authority specified in Schedule 2 hereunder as from the date of publication of this notice and as from that date the road specified in Schedule 1 ceases to be a Crown road.

The Hon Melinda Pavey, MP Minister for Water, Property & Housing

Parish:	Brunswick
County:	Rous
Land District:	Murwillumbah

Byron

DESCRIPTION:

LGA:

Crown public road separating Lot 10 DP 878735 from Lot 7 DP 598107 and Lot 1 DP 1138652 being part Myocum Road as shown by red outline on diagram below.

SCHEDULE 2

Roads Authority:
Council's Ref:
DoI-Lands & Water Ref:

Byron Shire Council #2019/63619 19/08355 - W612417



(n2019-2775)

ROADS ACT 1993

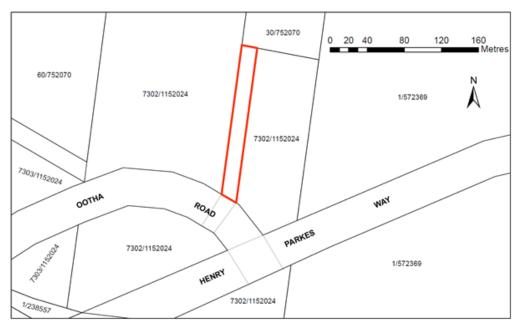
ORDER

Transfer of Crown Road to a Council

In pursuance of the provisions of Section 152I of the *Roads Act 1993*, the Crown road specified in Schedule 1 is transferred to the roads authority specified in Schedule 2 hereunder as from the date of publication of this notice and as from that date the road specified in Schedule 1 ceases to be Crown road.

The Hon Melinda Pavey, MP Minister for Water, Property and Housing

Parish:	Berewombenia
County:	Cunningham
Land District:	Condobolin
LGA:	Forbes Shire Council
DESCRIPTION:	The Crown road that is bounded to the east and west by Lot 7302 in DP 1152024 as shown by red edging in the diagram below.



SCHEDULE 2

Roads Authority: Council's Ref: DPIE – Crown Lands Ref: Forbes Shire Council Melissa Rowe 19/08352; W612470

(n2019-2776)

ROADS ACT 1993

ORDER

Transfer of Crown Road to a Council

In pursuance of the provisions of Section 152I of the *Roads Act 1993*, the Crown road specified in Schedule 1 is transferred to the roads authority specified in Schedule 2 hereunder as from the date of publication of this notice and as from that date the road specified in Schedule 1 ceases to be a Crown road.

The Hon Melinda Pavey, MP Minister for Water, Property and Housing

SCHEDULE 1

Parish:ByronCounty:RousLand District:LismoreLGA:Byron

DESCRIPTION:

The Crown public road adjoining Lot 53 DP 860353 at Byron Bay as shown by red outline

Roads Authority:	Byron Shire Council
Council's Ref:	#E2019/52912 R Fegent
DPIE – Crown Lands Ref:	19/08394 - W612464



(n2019-2777)

ROADS ACT 1993

ORDER

Transfer of Crown Road to a Council

In pursuance of the provisions of Section 152I of the *Roads Act 1993*, the Crown road specified in Schedule 1 is transferred to the roads authority specified in Schedule 2 hereunder as from the date of publication of this notice and as from that date the road specified in Schedule 1 ceases to be a Crown road.

The Hon. Melinda Pavey, MP Minister for Water, Property and Housing

Parish:	Kynnumboon
County:	Rous
Land District:	Tweed
LGA:	Tweed Shire Council
DESCRIPTION:	Crown public road separating Lot 301 DP 133729 from Lot 1 DP 1241753, within Lot 121 DP 1111869 and separating Lot 1 DP 799355 from Lot 1 DP 1241753 as shown by red colour



SCHEDULE 2

Roads Authority: Council's Ref: DPIE - Lands & Water Ref: Tweed Shire Council Roads Appleby/Rosehill Est PN:104128 19/07228/W610923

(n2019-2778)

NOTIFICATION OF DISPOSAL OF A CROWN ROAD

Section 152B Roads Act 1993

The road hereunder described has been disposed of under section 152B of the *Roads Act 1993*. In accordance with section 152H of that Act, the road comprised therein has ceased to be a Crown road and the rights of passage and access that previously existed in relation to the road are extinguished. Upon disposal, title to the land, comprising the former Crown road, is transferred to freehold.

The Hon Melinda Pavey, MP Minister for Water, Property & Housing

DESCRIPTION

Parish - Murrumbogie; County - Cunningham

Land District - Condobolin; LGA - Lachlan

Road Disposed: Lot 1 DP 1252674

File No: 09/10394

(n2019-2779)

NOTIFICATION OF DISPOSAL OF A CROWN ROAD

Section 152B Roads Act 1993

The road hereunder described has been disposed of under section 152B of the *Roads Act 1993*. In accordance with section 152H of that Act, the road comprised therein has ceased to be a Crown road and the rights of passage and access that previously existed in relation to the road are extinguished. Upon disposal, title to the land, comprising the former Crown road, is transferred to freehold.

The Hon Melinda Pavey, MP Minister for Water, Property & Housing

DESCRIPTION

Parish - Covan; County - Argyle

Land District – Goulburn; LGA – Goulburn Mulwaree

Road Disposed: Lot 1 DP 1252061

File No: 16/04790

(n2019-2780)

NOTIFICATION OF DISPOSAL OF A CROWN ROAD

Section 152B Roads Act 1993

The road hereunder described has been disposed of under section 152B of the *Roads Act 1993*. In accordance with section 152H of that Act, the road comprised therein has ceased to be a Crown road and the rights of passage and access that previously existed in relation to the road are extinguished. Upon disposal, title to the land, comprising the former Crown road, is transferred to freehold.

The Hon Melinda Pavey, MP Minister for Water, Property & Housing

DESCRIPTION

Parish – Coreinbob; County – Wynyard

Land District – Wagga Wagga; LGA – Wagga Wagga

Road Disposed: Lot 1 DP 1254670

File No: 14/05197

(n2019-2781)

NOTIFICATION OF DISPOSAL OF A CROWN ROAD

Section 152B Roads Act 1993

The road hereunder described has been disposed of under section 152B of the *Roads Act 1993*. In accordance with section 152H of that Act, the road comprised therein has ceased to be a Crown road and the rights of passage and access that previously existed in relation to the road are extinguished. Upon disposal, title to the land, comprising the former Crown road, is transferred to freehold.

The Hon Melinda Pavey, MP Minister for Water, Property & Housing

DESCRIPTION

Parishes – Yathong, Carnerney; County – Urana Land District – Deniliquin; LGA – Murrumbidgee

Road Disposed: Lots 1-3 DP 1253159

File No: 16/07524

(n2019-2782)

NOTIFICATION OF DISPOSAL OF A CROWN ROAD

Section 152B Roads Act 1993

The road hereunder described has been disposed of under section 152B of the *Roads Act 1993*. In accordance with section 152H of that Act, the road comprised therein has ceased to be a Crown road and the rights of passage and access that previously existed in relation to the road are extinguished. Upon disposal, title to the land, comprising the former Crown road, is transferred to freehold.

The Hon Melinda Pavey, MP Minister for Water, Property & Housing

DESCRIPTION

Parishes – Stanley, Wood; County – Urana

Land District – Deniliquin; LGA – Murrumbidgee

Road Disposed: Lots 1-2 DP 1252675

File No: 18/07580

(n2019-2783)

NOTIFICATION OF CLOSING OF A ROAD

IN pursuance of the provisions of the *Roads Act 1993*, the roads described in Column 1 of the Schedule hereunder are closed and the lands comprised therein cease to be public road and the rights of passage and access that previously existed in relation to the roads are extinguished. Upon closing the roads described in Column 1 the lands defined in Column 5 of the Schedule being the re-defined roads will be dedicated as public road.

The Hon. Melinda Pavey, M.P. Minister for Water, Property and Housing

Description

Parishes & Counties – Varies Land District – Varies LGA – Cobar

Column 1	Column 2	Column 3	Column 4	Column 5
Western Division Road (WDR) No. & Deposited Plan (DP)	Gazetted Public Road	Road Name	Within Lot/DP	Legal Roads Network Deposited Plan (DP) No.
47 (DP97047)	4 February 1966	Tallebung Road	1344/762957	1201119
47 (DP97047)	4 February 1966	Tallebung Road	3104/765329	1201119
47 (DP97047)	4 February 1966	Tallebung Road	3105/765454	1201119
47 (DP97047)	4 February 1966	Tallebung Road	4045/766518	1201119
47 (DP97047)	4 February 1966	Tallebung Road	4044/766517	1201119
47 (DP97047)	4 February 1966	Tallebung Road	4692/767856	1201119
83 (DP97083)	31 May 1968	Grain Road	6351/769245	1201119
83 (DP97083)	31 May 1968	Grain Road	6352/769245	1201119
83 (DP97083)	31 May 1968	Grain Road	897/762065	1201119
83 (DP97083)	31 May 1968	Grain Road	1343/762956	1201119
83 (DP97083)	31 May 1968	Grain Road	1344/762957	1201119
83 (DP97083)	31 May 1968	Grain Road	1341/762954	1201119
83 (DP97083)	31 May 1968	Grain Road	1342/762955	1201119
83 (DP97083)	31 May 1968	Grain Road	1564/764502	1201119
83 (DP97083)	31 May 1968	Grain Road	1769/763622	1201119
83 (DP97083)	31 May 1968	Grain Road	1768/763621	1201119
83 (DP97083)	31 May 1968	Grain Road	1770/763623	1201119
83 (DP97083)	31 May 1968	Grain Road	3123/765472	1201119
83 (DP97083)	31 May 1968	Grain Road	3126/765331	1201119
83 (DP97083)	31 May 1968	Grain Road	3648/766030	1201119
83 (DP97083)	31 May 1968	Grain Road	6628/766237	1201119
83 (DP97083)	31 May 1968	Grain Road	4046/766519	1201119
83 (DP97083)	31 May 1968	Grain Road	3124/765473	1201119
83 (DP97083)	31 May 1968	Grain Road	3125/765330	1201119
83 (DP97083)	31 May 1968	Grain Road	1/764058	1201119
116 (DP97116)	8 August 1980	Palesthan Road	3110/765459	1201119
116 (DP97116)	8 August 1980	Palesthan Road	3113/765462	1201119
116 (DP97116)	8 August 1980	Palesthan Road	3107/765456	1201119
116 (DP97116)	8 August 1980	Palesthan Road	7300/1175803	1201119
116 (DP97116)	8 August 1980	Palesthan Road	3119/765468	1201119
116 (DP97116)	8 August 1980	Palesthan Road	3120/765469	1201119
116 (DP97116)	8 August 1980	Palesthan Road	4364/767201	1201119
116 (DP97116)	8 August 1980	Palesthan Road	7300/1178924	1201119
116 (DP97116)	8 August 1980	Palesthan Road	6138/769375	1201119
116 (DP97116)	8 August 1980	Kiacatoo Road	6138/769375	1196845

File No.: 13/13852

(n2019-2784)

ADDITION OF LANDS TO A WESTERN LANDS LEASE

IT is hereby notified that in pursuance of Section 7.15 of the *Crown Land Management Act 2016*, the land particularised in Column 3, being the road closed in Column 4, has been added to the Western Lands Leases identified in Column 1.

The Hon. Melinda Pavey, M.P. Minister for Water, Property and Housing

Description

Parishes – Varies Counties – Varies

Land District – Varies

LGA-Cobar

Column 1	Column 2	Column 3	Column 4	Column 5
Western Lands Lease No.	Folio ID	Area Addition (ha)	Former WDR No	Total Area following Addition (ha)
3453	1344/762957	46.53	47	7717
5391	3104/765329	4.85	47	3172
5395	3105/765454	26.7	47	2901
12014	4692/767856	2.428	47	1614
1077	6351/769245	13.76	83	2372
2498	6352/769245	16.18	83	598.9
3287	897/762065	53.41	83	7251
3452	1343/762956	49.37	83	7805
3453	1344/762957	72.84	83	7790
3458	1341/762954	54.63	83	8029
3459	1342/762955	59	83	7611
3854	1564/764502	9.3	83	2859
3868	1769/763622	18.61	83	2326
3869	1768/763621	16.59	83	2093
3870	1770/763623	11.33	83	1302
5385	3123/765472	15.78	83	1814
5388	3126/765331	25.9	83	3002
6131	3648/766030	39.66	83	3148
7585	6628/766237	4.04	83	362.0
8302	4046/766519	59	83	8986
13220	2103/764039 3124/765473 3125/765330	7.284	83	5782
13220	2103/764039 3124/765473 3125/765330	27.11	83	5809
5393	3110/765459	19	116	2034
5394	3113/765462	19	116	2108
5396	3107/765456	40	116	1883
5402	3120/765469	5	116	1289

File No.: 13/13852

(n2019-2785)

WITHDRAWAL OF LANDS FROM WESTERN LANDS LEASES

IT is hereby notified that in pursuance of Clause 52(2) in Schedule 3 of the *Crown Land Management Act 2016*, the land particularised in Column 1 has been withdrawn from the Western Lands Leases identified in Column 2 for the purpose of being dedicated as public road.

The Hon. Melinda Pavey, M.P. Minister for Water, Property and Housing

Description

Parishes – Varies Counties – Varies

Land District – Varies

LGA – Cobar

Column 1	Column 2	Column 3	Column 4	Column 5
Land Withdrawn from Western Lands Lease (Lot/ DP)	Western Lands Lease affected by Withdrawal	Folio ID affected by Withdrawal	Area Withdrawn from Lease (ha)	Area of Lease following Withdrawal (ha)
1/1201119	7585	6628/766237	2.783	359.3
2/1201119	3458	1341/762954	54.51	7974
3/1201119	3459	1342/762955	58.29	7553
4/1201119	3452	1343/762956	48.51	7757
5/1201119	3453	1344/762957	72.24	7718
6/1201119	8302	4046/766519	57.35	8929
7/1201119	3869	1768/763621	16.04	2077
8/1201119	3868	1769/763622	18.24	2307
9/1201119	3870	1770/763623	11.22	1291
10/1201119	3287	897/762065	52.3	7199
11/1201119	6131	3648/766030	38.91	3109
12/1201119	5385	3123/765472	15.34	1798
13/1201119	13220	2103/7640393124/765473 3125/765330	6.783	5802
15/1201119	13220	2103/7640393124/765473 3125/765330	26.24	5776
16/1201119	5388	3126/765331	25.42	2976
17/1201119	2498	6352/769245	15.22	583.7
18/1201119	1077	6351/769245	13.54	2358
19/1201119	3453	1344/762957	46.21	7671
20/1201119	8379	4044/766517	102.4	10448
21/1201119	8235	4045/766518	53.5	15211
22/1201119	5391	3104/765329	4.433	3167
23/1201119	5395	3105/765454	41.4	2859
24/1201119	5405	3106/765455	15.13	1287
25/1201119	5396	3107/765456	17.42	1866
26/1201119	5396	3107/765456	13.56	1852
28/1201119	5396	3107/765456	14.8	1837
29/1201119	5393	3110/765459	18.64	2015

30/1201119	5394	3113/765462	18.56	2089
31/1201119	5402	3120/765469	4.877	1284
32/1201119	5401	3119/765468	23.61	1486
35/1201119	13860	6138/769375	68.22	9737

File No.: 13/13852

(n2019-2786)

DEDICATION OF CROWN LAND AS PUBLIC ROAD

IT is hereby notified that in pursuance of Section 12 of the *Roads Act 1993*, the crown land particularised below is, from the date of publication of this notice, dedicated as public road. The public road hereby dedicated is declared not to be crown road within the meaning of the *Roads Act 1993*.

The Hon. Melinda Pavey, M.P. Minister for Water, Property and Housing

Description

Parishes – Varies Counties – Varies

Land District – Varies

LGA – Cobar

Lot/DP	Lot/DP	Lot/DP	Lot/DP
1/1201119	10/1201119	20/1201119	29/1201119
2/1201119	11/1201119	21/1201119	30/1201119
3/1201119	12/1201119	22/1201119	31/1201119
4/1201119	13/1201119	23/1201119	32/1201119
5/1201119	15/1201119	24/1201119	33/1201119
6/1201119	16/1201119	25/1201119	35/1201119
7/1201119	17/1201119	26/1201119	59/1201119
8/1201119	18/1201119	27/1201119	
9/1201119	19/1201119	28/1201119	

Note: Affected parts of Crown Reserves 15, 2361, 2448, 39809, 70962, 75636, 84562, 84973, 86790 and 1013789 are hereby revoked by this dedication.

File No.: 13/13852

(n2019-2787)

CROWN LAND MANAGEMENT ACT 2016

APPOINTMENT OF STATUTORY LAND MANAGER BOARD MEMBERS

Pursuant to clause 4(1) of Schedule 5 to the *Crown Land Management Act 2016*, the persons specified in Column 1 of the Schedule hereunder are appointed, for the terms of office specified in that Column, as board members for the statutory land manager specified opposite in Column 2, which has been appointed as Crown land manager of the land referred to in Column 3 of the Schedule.

It is a condition of the appointment that the board member must comply with the Department of Industry *Crown reserve code of conduct: For non-council Crown land managers and commons trusts* (as may be amended or replaced from time to time).

Column 1	Column 2	Column 3
Maxwell James Fitzgerald (new member) Stephen Allen Groth (new member) Spencer Brian Hall (new member)	Bundarra Showground Land Manager	Dedication No. 510031 Public Purpose: public recreation, showground
Geoffrey Mervyn Beard (re-appointment) Richard Maxwell Goodall (new member)		Notified: 5 September 1909
Marina Raylee Eckert (re-appointment)		File Reference: AE81R8-003
For a term commencing 19th September 2019 and expiring 18th September 2024.		

(n2019-2788)

CROWN LAND MANAGEMENT ACT 2016

APPOINTMENT OF STATUTORY LAND MANAGER BOARD MEMBERS

Pursuant to clause 4(1) of Schedule 5 to the *Crown Land Management Act 2016*, the persons specified in Column 1 of the Schedule hereunder are appointed, for the terms of office specified in that Column, as board members for the statutory land manager specified opposite in Column 2, which has been appointed as Crown land manager of the land referred to in Column 3 of the Schedule.

It is a condition of the appointment that the board member must comply with the Department of Industry *Crown* reserve code of conduct: For non-council Crown land managers and commons trusts (as may be amended or replaced from time to time).

The Hon Melinda Pavey, MP Minister for Water, Property & Housing

Schedule

Column 1	Column 2	Column 3
Craig Jon Chapman (re-appointment) James Duncan Lewis (new member) Justin Anthony Rose (new member) Ji Robert Waldron (new member)	Newcastle Velodrome Land Manager	Reserve No. 87430 Public Purpose: public recreation Notified: 3 October 1969
Sherrie Louise Prossalentis (new member) Paul Steven Nelson (new member)		File Reference: MD89R102-002

For a term commencing 17th October 2019 and expiring 16th October 2024.

(n2019-2789)

CROWN LAND MANAGEMENT ACT 2016

RESERVATION OF CROWN LAND

Pursuant to section 2.8 of the *Crown Land Management Act 2016*, the Crown land specified in Column 1 of the following Schedule is reserved for the purpose(s) as specified opposite in Column 2 of the Schedule.

Column 1

Land District: Nowra Local Government Area: Shoalhaven City Council Locality: Bomaderry

Whole Lot: Lot 7313 DP 1153421 Parish Bunberra County Camden

Area: about 11.35 hectares File Reference: 19/08078

Column 2

Reserve No. 1039331 Public Purpose: electricity generation and supply, community purposes

(n2019-2790)

APPOINTMENT OF CROWN LAND MANAGER

Pursuant to clause 3.3 of Part 3 to the *Crown Land Management Act 2016*, the persons specified in Column 1 of the Schedule hereunder are appointed, for the terms of office specified in that Column, as Crown land manager of the land referred to in Column2 of the Schedule.

It is a condition of the appointment that the performance of duties as Crown land manager must be in compliance with the code of conduct adopted under section 440 of the *Local Government Act 1993*.

The Hon Melinda Pavey, MP Minister for Water, Property and Housing

Schedule

Column 1	Column 2
Shoalhaven City Council ABN: 59 855 182 344	Reserve No. 1039331 Public Purpose: electricity generation and supply,
For a term commencing the date of this notice	community purposes Notified: 13 September 2019
	File Reference: 19/08078

CROWN LAND MANAGEMENT ACT 2016

APPOINTMENT OF STATUTORY LAND MANAGER BOARD MEMBERS

Pursuant to clause 4(1) of Schedule 5 to the *Crown Land Management Act 2016*, the persons specified in Column 1 of the Schedule hereunder are appointed, for the terms of office specified in that Column, as board members for the statutory land manager specified opposite in Column 2, which has been appointed as Crown land manager of the land referred to in Column 3 of the Schedule.

It is a condition of the appointment that the board member must comply with the Department of Industry *Crown reserve code of conduct: For non-council Crown land managers and commons trusts* (as may be amended or replaced from time to time).

Column 1

David Maxwell Carter (re-appointment) Malcolm John Hillam (re-appointment) Robert Nicholls Truelove (re-appointment) Gerard Paul Ryan (re-appointment) John Milton Pratt (re-appointment)

For a term commencing the date of this notice and expiring 12th September 2024.

Column 2

Column 3

Manager

Illabo Showground Land Dedication No. 620025 Public Purpose: showground Notified: 5 November 1926

File Reference: WA80R121-03

(n2019-2792)

CROWN LAND MANAGEMENT ACT 2016

APPOINTMENT OF STATUTORY LAND MANAGER BOARD MEMBERS

Pursuant to clause 4(1) of Schedule 5 to the Crown Land Management Act 2016, the persons specified in Column 1 of the Schedule hereunder are appointed, for the terms of office specified in that Column, as board members for the statutory land manager specified opposite in Column 2, which has been appointed as Crown land manager of the land referred to in Column 3 of the Schedule.

It is a condition of the appointment that the board member must comply with the Department of Industry Crown reserve code of conduct: For non-council Crown land managers and commons trusts (as may be amended or replaced from time to time).

The Hon Melinda Pavey, MP Minister for Water, Property & Housing

Schedule

Column 1	Column 2	Column 3
Clarence Leslie Brown (re-appointment)	Bungendore Rodeo And Equestrian Sports And Recreation Ground Land Manager	Reserve No. 91204 Public Purpose: public recreation Notified: 28 July 1978
For a term commencing the date of this notice and expiring 11 September 2024.		File Reference: GB82R13-002

(n2019-2793)

CROWN LAND MANAGEMENT ACT 2016

APPOINTMENT OF STATUTORY LAND MANAGER BOARD MEMBERS

Pursuant to clause 4(1) of Schedule 5 to the Crown Land Management Act 2016, the persons specified in Column 1 of the Schedule hereunder are appointed, for the terms of office specified in that Column, as board members for the statutory land manager specified opposite in Column 2, which has been appointed as Crown land manager of the land referred to in Column 3 of the Schedule.

It is a condition of the appointment that the board member must comply with the Department of Industry Crown reserve code of conduct: For non-council Crown land managers and commons trusts (as may be amended or replaced from time to time).

Column 1

Elizabeth Anne Rindfleish (new member) John Michael Oates (re-appointment) Joanna Margaret Weier (new member) John Darvall Hickson (new member) David John Officer (re-appointment)

For a term commencing 26th September 2019 and expiring 25th September 2024.

Column 2

Column 3

Boomi Sports Ground Manager

Reserve No. 160033 (R.160033) Reserve Land Public Purpose: recreation Notified: 25 October 1991

File Reference: ME91R10

(n2019-2794)

CROWN LAND MANAGEMENT ACT 2016

REVOCATION OF RESERVATION OF CROWN LAND

Pursuant to section 2.11 of the Crown Land Management Act 2016, the reservation of Crown land specified in Column 1 of the following Schedule is revoked to the extent specified opposite in Column 2 of the Schedule.

The Hon Melinda Pavey, MP Minister for Water, Property and Housing

Schedule

Column 1

Column 2

Area: about 5885m²

Part Reserve 58617 over the public road north-east of Lot 182 DP 44782 as shown on the diagram below

Parish: Yamba County: Clarence Land District: Grafton Local Government Area: Clarence Valley Locality: Yamba Reserve No. 58617 Public Purpose: public recreation Notified: 26 February 1926

File Reference: 12/06961



(n2019-2795)

CROWN LAND MANAGEMENT ACT 2016

APPOINTMENT OF STATUTORY LAND MANAGER BOARD MEMBERS

Pursuant to clause 4(1) of Schedule 5 to the *Crown Land Management Act 2016*, the persons specified in Column 1 of the Schedule hereunder are appointed, for the terms of office specified in that Column, as board members for the statutory land manager specified opposite in Column 2, which has been appointed as Crown land manager of the land referred to in Column 3 of the Schedule.

It is a condition of the appointment that the board member must comply with the Department of Industry Crown reserve code of conduct: For non-council Crown land managers and commons trusts (as may be amended or replaced from time to time).

The Hon Melinda Pavey, MP Minister for Water, Property & Housing

Schedule

Column 1

Column 2

Raymond John Longfellow (re-appointment) Brian Gaffney Thomas (re-appointment) Clive Maxwell Linnett (re-appointment)

For a term commencing 26th September 2019 and expiring 25th September 2024.

Ivanhoe Racecourse Reserve Land Manager Column 3

Reserve No. 82098 Public Purpose: racecourse Notified: 23 October 1959

File Reference: 09/10852

(n2019-2796)

NOTIFICATION OF DISPOSAL OF A CROWN ROAD

Section 152B Roads Act 1993

The road hereunder described has been disposed of under section 152B of the *Roads Act 1993*. In accordance with section 152H of that Act, the road comprised therein has ceased to be a Crown road and the rights of passage and access that previously existed in relation to the road are extinguished. Upon disposal, title to the land, comprising the former Crown road, is transferred to freehold.

The Hon Melinda Pavey, MP Minister for Water, Property & Housing

DESCRIPTION

Parishes – Bulgarra, Belmore; County – White

Land District – Narrabri; LGA – Narrabri

Road Disposed: Lot 1 DP 1253714

File No: 18/02668

(n2019-2797)

NOTIFICATION OF DISPOSAL OF A CROWN ROAD

Section 152B Roads Act 1993

The road hereunder described has been disposed of under section 152B of the *Roads Act 1993*. In accordance with section 152H of that Act, the road comprised therein has ceased to be a Crown road and the rights of passage and access that previously existed in relation to the road are extinguished. Upon disposal, title to the land, comprising the former Crown road, is transferred to freehold.

The Hon Melinda Pavey, MP Minister for Water, Property & Housing

DESCRIPTION

Parish – Good Good; County – Beresford Land District – Cowra; LGA – Snowy Monaro Regional

Road Disposed: Lot 1 DP 1254054 File No: 18/07206

(n2019-2798)

BC - DUBBO CROWN LAND MANAGEMENT ACT 2016 NOTICE - CROWN LAND TO BE USED OR OCCUPIED FOR OTHER PURPOSE UNDER S 2.18(2)(b)

Pursuant to section 2.18(2)(b) of the Crown Land Management Act 2016, the Crown land specified in Column 2 of the following Schedule is proposed to be used or occupied under a relevant interest granted for the purpose(s) specified in Column 1 of the following Schedule.

The Hon Melinda Pavey, MP Minister for Water, Property & Housing

Column 1 communication facilities

(relevant interest – Licence 609962)

Column 1 communication facilities (relevant interest - Licence 609962)

Column 1 access (relevant interest - Licence 610475)

Column 1 grazing (relevant interest - Licence 601306)

Column 1 retaining wall (relevant interest - Licence 598375)

Column 1 retaining wall (relevant interest - Licence 598375)

Schedule

Column 2 Reserve No. 21673 Public Purpose: trigonometrical purposes Notified: 27 October 1894 File Reference: 12/06653

Schedule

Column 2 Reserve No. 91741 Public Purpose: future public requirements Notified: 29 February 1980 File Reference: 12/06653

Schedule

Column 2 Reserve No. 41539 Public Purpose: trigonometrical purposes Notified: 27 March 1907 File Reference: 19/06760

Schedule

Column 2 Reserve No. 1146 Public Purpose: water Notified: 20 January 1877 File Reference: 18/08805

Schedule

Column 2 Reserve No. 1001008 Public Purpose: public recreation and coastal environmental protection Notified: 31 October 1997 File Reference: 18/05744

Schedule

Column 2 Reserve No. 1012191 Public Purpose: access and public requirements, tourism purposes and environmental and heritage conservation, rural services Notified: 25 August 2006 File Reference: 18/05744

Column 1

pipeline (relevant interest - Licence 591757) access (relevant interest - Licence 591757)

Schedule

Column 2 Reserve No. 1632 Public Purpose: public traffic, travelling stock Notified: 16 September 1876 File Reference: 17/11151

Column 1 agriculture

(relevant interest - Licence 604258)

Column 1

jetty (relevant interest - Licence 599026) access (relevant interest - Licence 599026)

Column 1

access (relevant interest - Licence 599026) jetty (relevant interest - Licence 599026)

Column 1

access (relevant interest - Licence 593827)

Column 1

storage area (relevant interest - Licence 610187)

Column 1

access (relevant interest - Licence 607785)

Column 1

grazing (relevant interest - Licence 603140)

Column 1

bore site (relevant interest - Licence 611239) pipeline (relevant interest - Licence 611239) power/transmission line (relevant interest - Licence 611239) pump site (relevant interest - Licence 611239) electricity supply (relevant interest - Licence 611239) water supply (relevant interest - Licence 611239) Schedule

Column 2

Reserve No. 751690 Public Purpose: future public requirements Notified: 29 June 2007 File Reference: 18/07111

Schedule

Column 2 Reserve No. 115 Public Purpose: access to wallis lake Notified: 13 September 1882 File Reference: 18/06454

Schedule

Column 2 Reserve No. 1011970 Public Purpose: access and public requirements, tourism purposes and environmental and heritage conservation Notified: 28 July 2006 File Reference: 18/06454

Schedule

Column 2 Reserve No. 31046 Public Purpose: camping, travelling stock Notified: 30 May 1900 File Reference: 18/01010

Schedule

Column 2 Reserve No. 31104 Public Purpose: travelling stock Notified: 30 June 1900 File Reference: 19/06556

Schedule

Column 2 Reserve No. 94757 Public Purpose: future public requirements Notified: 15 May 1981 File Reference: 19/04986

Schedule

Column 2 Reserve No. 190027 Public Purpose: public recreation Notified: 30 January 1987 File Reference: 19/00972

Schedule

Column 2 Reserve No. 35986 Public Purpose: access to water Notified: 4 April 1903 File Reference: 19/07477

Column 1

pump site (relevant interest - Licence 582511) pipeline (relevant interest - Licence 582511)

Column 1

water storage (relevant interest - Licence 601895)

Column 1

pipeline (relevant interest - Licence 582511) pump site (relevant interest - Licence 582511)

Column 1

ramp (relevant interest - Licence 583970) jetty (relevant interest - Licence 583970) sliprails (relevant interest - Licence 583970) sliprails (relevant interest - Licence 555499) retaining wall (relevant interest - Licence 555499) reclamation (relevant interest - Licence 555499) ramp (relevant interest - Licence 555499) piles (relevant interest - Licence 555499) jetty (relevant interest - Licence 555499) boatshed (relevant interest - Licence 555499) berthing area (relevant interest - Licence 555499) steps (relevant interest - Licence 602996) ramp (relevant interest - Licence 602996) pontoon (relevant interest - Licence 602996) jetty (relevant interest - Licence 602996) slipway (relevant interest - Licence 592232) jetty (relevant interest - Licence 592232) wet area (relevant interest - Licence 608848) mooring piles (relevant interest - Licence 608848) jetty (relevant interest - Licence 608848) grazing (relevant interest - Licence 598633) jetty (relevant interest - Licence 599026)

Schedule

Column 2 Reserve No. 84334 Public Purpose: generally Notified: 22 March 1963 File Reference: 11/07008

Schedule

Column 2 Reserve No. 567 Public Purpose: travelling stock Notified: 22 August 1883 File Reference: 18/09547

Schedule

Column 2 Reserve No. 1013808 Public Purpose: future public requirements Notified: 29 June 2007 File Reference: 11/07008

Schedule

Column 2 Reserve No. 56146 Public Purpose: generally Notified: 11 May 1923 File Reference: 17/05575 bridge (relevant interest - Licence 610187) retaining wall (relevant interest - Licence 598375)

Column 1

wet area (relevant interest - Licence 608848) mooring piles (relevant interest - Licence 608848) jetty (relevant interest - Licence 608848) slipway (relevant interest - Licence 592232) jetty (relevant interest - Licence 592232) steps (relevant interest - Licence 602996) ramp (relevant interest - Licence 602996) pontoon (relevant interest - Licence 602996) jetty (relevant interest - Licence 602996) sliprails (relevant interest - Licence 555499) retaining wall (relevant interest - Licence 555499) reclamation (relevant interest - Licence 555499) ramp (relevant interest - Licence 555499) piles (relevant interest - Licence 555499) jetty (relevant interest - Licence 555499) boatshed (relevant interest - Licence 555499) berthing area (relevant interest - Licence 555499) sliprails (relevant interest - Licence 583970) ramp (relevant interest - Licence 583970) jetty (relevant interest - Licence 583970) grazing (relevant interest - Licence 598633) jetty (relevant interest - Licence 599026) bridge (relevant interest - Licence 610187) retaining wall (relevant interest - Licence 598375) pipeline (relevant interest - Licence 582511) pump site (relevant interest - Licence 582511)

Schedule

Column 2 Reserve No. 1011268 Public Purpose: future public requirements Notified: 3 February 2006 File Reference: 17/02501

Other Government Notices

ANGLICAN CHURCH OF AUSTRALIA CONSTITUTION ACT 1961

ANGLICAN CHURCH OF AUSTRALIA

ALTERATION OF THE CONSTITUTION

NOTICE is hereby given under section 67(2) of the Constitution of the Anglican Church of Australia that

WHEREAS on 8 September 2017 the General Synod of the Anglican Church of Australia duly made Canon No. 2 of 2017 being the Constitution (Appellate Tribunal) Amendment Canon 2017 to alter the Constitution of the Anglican Church of Australia to allow the introduction of legislation relating to the eligibility of a member to serve on the tribunal and the appointment of reserve members when it is necessary to replace a member of the tribunal who is unable to participate in the disposition of an appeal in section 57(1) and 57(2) therein

AND WHEREAS on 27 August 2019 the President of the General Synod, the Most Rev'd Dr Philip Freier, Archbishop of Melbourne and Metropolitan of the Province of Victoria, determined that there is no condition remaining to which the coming of the Canon into effect is subject

THE SAID PRESIDENT determined that the said Canon shall come into effect on 1 December 2019.

DATED: 28 August 2019

Anne Hywood General Secretary General Synod Anglican Church of Australia

(n2019-2800)

ASSOCIATIONS INCORPORATION ACT 2009

Cancellation of Registration pursuant to Section 76

TAKE NOTICE that the registration of the following associations is cancelled by this notice pursuant to section 76 of the *Associations Incorporation Act 2009*.

LYRIC OPERA CENTRAL COAST INCORPORATED	INC1700499
MUSIC ON THE STREETS INCORPORATED	INC1700983
THE MIGHTY OOSH INCORPORATED	INC1701098
WOLLONGONG CHINESE ALUMNI ASSOCIATION INCORPORATED	INC1700618

Cancellation is effective as at the date of gazettal.

Dated this 4th day of September 2019.

Diane Duggan Delegate of the Commissioner NSW Fair Trading

(n2019-2801)

CONSTITUTION ACT 1902

Ministerial arrangements for the Minister for Transport and Roads

Pursuant to section 36 of the *Constitution Act 1902*, Her Excellency the Governor, with the advice of the Executive Council, has authorised the Honourable Paul Toole MP to act for and on behalf of the Minister for Transport and Roads on and from 15 September 2019 until 7:00am on 16 September 2019.

Dated: 11 September 2019

GLADYS BEREJIKLIAN, MP Premier

(n2019-2802)

DISTRICT COURT ACT 1973

District Court of New South Wales

Direction

Pursuant to section 173 of the *District Court Act 1973*, I direct that the District Court shall sit in its criminal jurisdiction at the place and time shown as follows:-

Dubbo

10am

Nowra

10am

17 August 2020 (4 weeks)Special Fixture25 May 2020 (3 weeks)Special Fixture

Dated this 11th day of September 2019

Justice D M Price AM Chief Judge

(n2019-2803)

POISONS AND THERAPEUTIC GOODS REGULATION 2008

ORDER

Withdrawal of Drug Authority

In accordance with the provisions of clause 175(1) of the *Poisons and Therapeutic Goods Regulation 2008* an Order has been made on **Dr Kyle Andrew Mervin (DEN0001338517)**, of WEST GOSFORD NSW 2250, prohibiting him until further notice, as a dental practitioner, from supplying or having possession of drugs of addiction as authorised by clause 101 of the Regulation and issuing a prescription for a drug of addiction as authorised by clause 77 of the Regulation.

This Order is to take effect on and from 11 September 2019.

Dated at Sydney, 5 September 2019.

ELIZABETH KOFF Secretary, NSW Health

(n2019-2804)

POISONS AND THERAPEUTIC GOODS REGULATION 2008

ORDER

Withdrawal of Drug Authority

In accordance with the provisions of clause 175(1) of the *Poisons and Therapeutic Goods Regulation 2008* an Order has been made on **Dr Robert SCRAGG (MED0001067447)**, of Granville NSW 2142, prohibiting him until further notice, as a medical practitioner, from supplying or having possession of drugs of addiction as authorised by clause 101 of the Regulation and issuing a prescription for a drug of addiction as authorised by clause 77 of the Regulation.

This Order is to take effect on and from 10 September 2019.

Dated at Sydney, 9 September 2019.

SUSAN PEARCE Acting Secretary, NSW Health

(n2019-2805)

POISONS AND THERAPEUTIC GOODS REGULATION 2008

ORDER

Withdrawal of Drug Authority

In accordance with the provisions of clause 175(1) of the *Poisons and Therapeutic Goods Regulation 2008* an Order has been made on **Dr Frank Xiang ZHU (MED0001195568)**, of Sydney NSW 2000, prohibiting him until further notice, as a medical practitioner, from supplying or having possession of drugs of addiction as authorised by clause 101 of the Regulation and issuing a prescription for a drug of addiction as authorised by clause 77 of the Regulation.

This Order is to take effect on and from 16 September 2019.

Dated at Sydney, 11 September 2019.

SUSAN PEARCE Acting Secretary, NSW Health

(n2019-2806)

SURVEYING AND SPATIAL INFORMATION ACT 2002

Restoration of Name to the Register of Surveyors

PURSUANT to the provisions of the *Surveying and Spatial Information Act 2002*, Section 10A (3), the undermentioned Land Surveyor has been restored to the Register of Surveyors.

Name	Date of Original Registration	Removal Date	Restoration Date
DICKFOS Rowan Kirk	27 May 2013	01 September 2019	04 September 2019
FAIRLIE David Wallace	18 March 1977	01 September 2019	04 September 2019
VANDERGRAAF Peter William John	23 March 1984	01 September 2019	04 September 2019
Narelle Underwood President Shane Oates			

(n2019-2807)

SURVEYING AND SPATIAL INFORMATION ACT 2002

Restoration of Name to the Register of Surveyors

PURSUANT to the provisions of the *Surveying and Spatial Information Act 2002*, Section 10A (3), the undermentioned Mining Surveyor Unrestricted has been restored to the Register of Surveyors.

Name	Date of Original Registration	Removal Date	Restoration Date
RUNDLE Ronald Mark	23 October 2003	01 September 2019	02 September 2019
Narelle Underwood President Shane Oates Registrar			

(n2019-2808)

Registrar

SURVEYING AND SPATIAL INFORMATION REGULATION 2017

Removal of Name from the Register of Surveyors

PURSUANT to the provisions of the *Surveying and Spatial Information Regulation 2017*, Clause 82), the undermentioned Land Surveyors have been removed from the Register of Surveyors

Name	Date of Removal	Date of Registration
SKOW Gary John	01 September 2019	22 March 1991
Narelle Underwood President Shane Oates Registrar		
		(n2019-2809)

SURVEYING AND SPATIAL INFORMATION ACT 2002

Restoration of Name to the Register of Surveyors

PURSUANT to the provisions of the *Surveying and Spatial Information Act 2002*, Section 10A (3), the undermentioned Land Surveyor has been restored to the Register of Surveyors.

Name	Date of Original Registration	Removal Date	Restoration Date
SKOW Gary John	22 March 1991	01 September 2019	05 September 2019
Narelle Underwood			

Narelle Underwood President Shane Oates Registrar

(n2019-2810)

SURVEYING AND SPATIAL INFORMATION ACT 2002

Restoration of Name to the Register of Surveyors

PURSUANT to the provisions of the *Surveying and Spatial Information Act 2002*, Section 10A (3), the undermentioned Land Surveyor has been restored to the Register of Surveyors.

Name	Date of Original Registration	Removal Date	Restoration Date
PRESTON Dane Joseph	10 November 2011	01 September 2019	01 September 2019
Narelle Underwood President Shane Oates Registrar			

(n2019-2811)

SURVEYING AND SPATIAL INFORMATION ACT 2002

Restoration of Name to the Register of Surveyors

PURSUANT to the provisions of the *Surveying and Spatial Information Act 2002*, Section 10A (3), the undermentioned Land Surveyor has been restored to the Register of Surveyors.

Name	Date of Original Registration	Removal Date	Restoration Date
LAWRENCE Shane Michael	16 April 2002	01 September 2019	05 September 2019
Narelle Underwood President Shane Oates Registrar			

(n2019-2812)

COUNCIL NOTICES

CANTERBURY-BANKSTOWN COUNCIL

ROADS ACT 1993

Naming of Roads

Notice is hereby given that Canterbury-Bankstown Council, pursuant to section 162 of the Roads Act 1993, has officially named the road(s) as shown hereunder:

Name

PITHERS STREET

Locality

Belmore, Lakemba

Description

From section of Chapel Street, between Chalmers Street and Leylands Parade, Lakemba

MICHAEL CZUCZMAN, Team Leader Land Information Management, Canterbury-Bankstown Council, PO Box 8, Bankstown NSW 1885

GNB Ref: 0170

(n2019-2813)

CLARENCE VALLEY COUNCIL

ROADS ACT 1993

Naming of Roads

Notice is hereby given that Clarence Valley Council, pursuant to section 162 of the Roads Act 1993, has officially named the road(s) as shown hereunder:

Name

ALANS CLOSE

Description

Road to be constructed in the subdivision of lot 1 DP 1248516, as approved under SUB2014/0014 (as modified by MOD2015/0050 and MOD2017/0047), off Carrs Drive, Yamba.

Name

FFLOYD COURT

Description

Road to be constructed in the subdivision of lot 1 DP 1248516, as approved under DA1973/0092, off Witonga Drive, Yamba

Name

AMAROO PLACE

Description

Road to be constructed in the subdivision of lot 1 DP 1248516, as approved under DA1973/0092, off Witonga Drive, Yamba

Locality Name WITONGA DRIVE Yamba

Locality Yamba

Locality

Yamba

Locality

Yamba

Description

Road to be constructed in the subdivision of lot 1 DP 1248516, as approved under DA1973/0092, off Witonga Drive, Yamba

JAMES HAMILTON, Development Planner, Clarence Valley Council, Locked Bag 23, GRAFTON NSW 2460 GNB Ref: 0178 (n2019-2814)

COBAR SHIRE COUNCIL

Change of Date

Local Government Act 1993 Section 713

Sale of Land for Overdue Rates and Charges

The above sale by public auction has been postponed to Friday 10am 25th October 2019, at the Cobar Shire Council Chambers, 36 Linsley Street, COBAR NSW 2835.

Further information can be found on www.cobar.nsw.gov.au or by contacting council on

02 6836 5888 or mail@cobar.nsw.gov.au.

Peter Vlatko GENERAL MANAGER

(n2019-2815)

LAKE MACQUARIE CITY COUNCIL

ROADS ACT 1993

Naming of Roads

Notice is hereby given that Lake Macquarie City Council, pursuant to section 162 of the *Roads Act 1993*, has officially named the road(s) as shown hereunder:

Locality

Edgeworth

NameLocalityWATALONG WAYEdgeworthDescriptionSubdivision of Lot 1 DP 921545 at 93 Transfield Avenue EDGEWORTH

Name	Locality
PAMERI STREET	Edgeworth

Description

Subdivision of Lot 1 DP 921545 at 93 Transfield Avenue EDGEWORTH

Name KOKANG STREET

Description Subdivision of Lot 1 DP 921545 at 93 Transfield Avenue EDGEWORTH

Name		Locality
KENAKAN STREET		Edgeworth
Description		
~	~	

Subdivision of Lot 1 DP 921545 at 93 Transfield Avenue EDGEWORTH

Name	Locality
KARANGALI STREET	Edgeworth
Description	
Subdivision of Lot 1 DP 921545 at 93 Transfield Aver	nue EDGEWORTH
Name	Locality
BOOTARING BOULEVARD	Edgeworth
Description	
Subdivision of Lot 1 DP 921545 at 93 Transfield Aver	nue EDGEWORTH
Nama	Locality

Name	Locality
WHISTLING KITE CIRCUIT	Murrays Beach

Description

Subdivision of Lot 477 DP 270485, 15 Freetail Drive MURRAYS BEACH and Lot 478 DP 270485, 390 Pacific Highway MURRAYS BEACH

Name

TAWNY CLOSE

Description

Subdivision of Lot 477 DP 270485, 15 Freetail Drive MURRAYS BEACH and Lot 478 DP 270485, 390 Pacific Highway MURRAYS BEACH

Name

HIBBERTIA WAY

Description

Subdivision of Lot 477 DP 270485, 15 Freetail Drive MURRAYS BEACH and Lot 478 DP 270485, 390 Pacific Highway MURRAYS BEACH

MORVEN CAMERON, Chief Executive Officer, Lake Macquarie City Council, PO Box 1906, WARABROOK NSW 2310

GNB Ref: 0172

MID-WESTERN REGIONAL COUNCIL

ROADS ACT 1993

Naming of Roads

Notice is hereby given that Mid-Western Regional Council, pursuant to section 162 of the *Roads Act 1993*, has officially named the road(s) as shown hereunder:

Name

MULHOLLAND COURT

Locality Mudgee

Description

New cul-de-sac running east off Kilkenny Avenue in a subdivision over Lot 7 DP 842243 & Lot 7 DP 1096571.

Murrays Beach

Locality

Locality

Murrays Beach

(n2019-2816)

BRAD CAM, General Manager, Mid-Western Regional Council, PO Box 156, 86 Market Street, MUDGEE NSW 2850

GNB Ref: 0173

MID-WESTERN REGIONAL COUNCIL

ROADS ACT 1993

Naming of Roads

Notice is hereby given that Mid-Western Regional Council, pursuant to section 162 of the Roads Act 1993, has officially named the road(s) as shown hereunder:

Locality

Gulgong

Name

DOUGAN LANE

Description

Lane running west off Bulga Street to Wynella Street between Queen and Lynne Streets.

BRAD CAM, General Manager, Mid-Western Regional Council, PO Box 156, 86 Market Street, MUDGEE NSW 2850

GNB Ref: 0175

MID-WESTERN REGIONAL COUNCIL

ROADS ACT 1993

Naming of Roads

Notice is hereby given that Mid-Western Regional Council, pursuant to section 162 of the Roads Act 1993, has officially named the road(s) as shown hereunder:

Name

MERRENDEE ROAD

Description

Road running south off Burrendong Dam Road over road reserve through Lot 34 DP 756872 east of Lot 351 DP 776208 Lot 66 DP 42197 Lots 29 5 37 38 DP 756872 & Lot 17 DP 756903

BRAD CAM, General Manager, Mid-Western Regional Council, PO Box 156, 86 Market Street, MUDGEE NSW 2850

GNB Ref: 0177

ORANGE CITY COUNCIL

NOTIFICATION OF CLOSING OF A ROAD

In pursuance of the provisions of the Roads Act 1993, the road hereunder described is closed and the lands comprised therein cease to be public road and the rights of passage and access that previously existed in relation to the road is extinguished. Upon closing, title to the land, comprising the former public road, vests in the body specified in the Schedule hereunder.

DESCRIPTION

Parish – Orange: County – Bathurst Land District – Orange – LGA – Orange Road Closed: Lot 500 DP 1256038

(n2019-2818)

(n2019-2819)

(n2019-2817)

Locality

Yarrabin

SCHEDULE

On closing, the land within Lot 500 DP 1256038 remains vested in Orange City Council as operational land for the purposes of the *Local Government Act 1993*

David Waddell Acting General Manager Orange City Council Council Reference: PR10127

(n2019-2820)

COUNCIL OF THE CITY OF SHELLHARBOUR

Roads Act 1993, Section 10

Dedication of Land as Public Road

NOTICE is hereby given by the Council of the City of Shellharbour, pursuant to section 10 of the *Roads Act 1993*, that the land described in the Schedule below is hereby dedicated as public road. Dated 5 September 2019 at Shellharbour, Carey McIntyre, General Manager, Council of the City of Shellharbour, Shellharbour Civic Centre, 76 Cygnet Avenue NSW 2529.

SCHEDULE

Lot 101 in Deposited Plan 1174964

(n2019-2821)

SHOALHAVEN CITY COUNCIL

ROADS ACT 1993

Naming of Roads

Notice is hereby given that Shoalhaven City Council, pursuant to section 162 of the *Roads Act 1993*, has officially named the road(s) as shown hereunder:

Name

EMERALD LANE

Locality Jerrawangala

Description

Unnamed road off the Princes Hwy, Jerrawangala, in a westerly /south westerly direction for approximately 450m.

STEPHEN DUNSHEA, Chief Executive Officer, Shoalhaven City Council, PO Box 42, NOWRA NSW 2541 GNB Ref: 0174 (n2019-2822)

TAMWORTH REGIONAL COUNCIL

Roads Act 1993, Section 162,

Roads Regulation 2008, Part 2, Division 2

Naming of Public Roads

NOTICE is hereby given that Tamworth Regional Council, in pursuance of Section 162 of the *Roads Act 1993*, has named the roads created within subdivision of Lot 172 DP 753851 and Lot 180 DP 753851, Locality of Moore Creek be known as:

'Baileyana' Close, 'Dianella' Close, 'Decora' Road, 'Spur Wing' Close

PAUL BENNETT, General Manager, Tamworth Regional Council,437 Peel Street, Tamworth NSW 2340.

(n2019-2823)

WILLOUGHBY CITY COUNCIL

NOTICE

Local Government Act 1919, Sections 340B & 340C

NOTICE is hereby given that the land described in the schedule below is vested in Willoughby City Council as drainage reserve pursuant to the provisions of Sections 340B *Local Government Act 1919* and in accordance with the requirements to gazette the notice of vesting pursuant to provision 340C of the *Local Government Act 1919*.

Debra Just General Manager Willoughby City Council

SCHEDULE

- Lot 1 in Deposited Plan 1148039 at Northbridge in the Local Government Area of Willoughby, Parish of Willoughby and County of Cumberland and being the land comprised in Certificate of Title Folio Identifier 1/1143089.
- Lot 2 in Deposited Plan 1148039 at Northbridge in the Local Government Area of Willoughby, Parish of Willoughby and County of Cumberland and being the land comprised in Certificate of Title Folio Identifier 2/1143089.

(n2019-2824)