

Government Gazette

of the State of

New South Wales

Number 85 Friday, 24 April 2020

The New South Wales Government Gazette is the permanent public record of official NSW Government notices. It also contains local council, non-government and other notices.

Each notice in the Government Gazette has a unique reference number that appears in parentheses at the end of the notice and can be used as a reference for that notice (for example, (n2019-14)).

The Gazette is compiled by the Parliamentary Counsel's Office and published on the NSW legislation website (www.legislation.nsw.gov.au) under the authority of the NSW Government. The website contains a permanent archive of past Gazettes.

To submit a notice for gazettal, see Gazette Information.

By Authority Government Printer

GOVERNMENT NOTICES Planning and Environment Notices

NATIONAL PARKS AND WILDLIFE ACT 1974

Mount Dispersion Massacre Site Aboriginal Place

Pursuant to section 84 of the *National Parks and Wildlife Act 1974*, I, the Special Minister of State, Minister for the Public Service and Employee Relations, Aboriginal Affairs, and the Arts, Vice-President of the Executive Council, being of the opinion that the place known as Mount Dispersion Massacre Site is, and was, of special significance to Aboriginal culture, declare the lands described in schedule "A" as an Aboriginal Place.

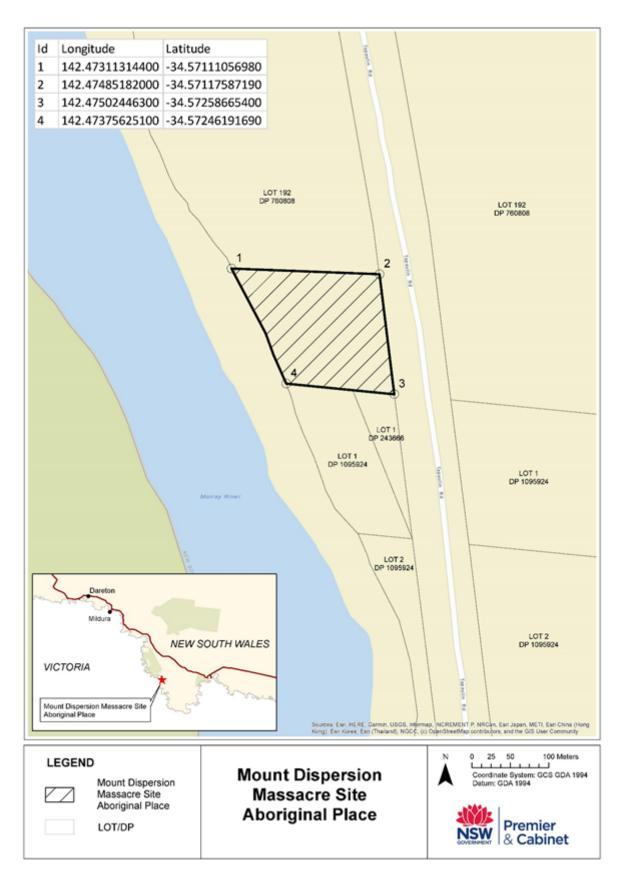
The values for which Mount Dispersion Massacre Site Aboriginal Place has been assessed as being significant to Aboriginal culture include, but are not limited to, the site of a colonial massacre during which at least seven Aboriginal people were killed by Major Thomas Mitchell and his men on 27th May 1836, and the sacred association with the Great Warrior (or Hunter) and the Cod creation story concerning the creation of the Murray River.

The Hon. Don Harwin MLC Leader of the Government in the Legislative Council Special Minister of State Minister for the Public Service and Employee Relations, Aboriginal Affairs, and the Arts Vice-President of the Executive Council

Signed at Sydney this 12th day of March 2020

SCHEDULE "A"

Part of Lot 192 DP 760808, County of Taila, Parish of Matalong, Shire of Wentworth, being the hatched area shown in the following diagram of approximately 2.05 hectares.



Reference number:(n2020-1063)

NATIONAL PARKS AND WILDLIFE ACT 1974

Emu Cave Aboriginal Place

Pursuant to section 84 of the *National Parks and Wildlife Act 1974*, I, the Special Minister of State, Minister for the Public Service and Employee Relations, Aboriginal Affairs, and the Arts Vice-President of the Executive Council being of the opinion that the place known as Emu Cave is, and was, of special significance to Aboriginal culture, declare the lands described in schedule "A" as an Aboriginal Place.

The values for which the Emu Cave Aboriginal Place has been assessed as being significant to Aboriginal culture include, but are not limited to, a significant marker on a Dreaming track which passes through an inter-tribal boundary. This area connects Aboriginal people with the Dreaming, the landscape and each other. The cave contains 172 engraved figures, mostly of emu tracks, which have been dated using radiocarbon dating to be at least 1900 years old (1900 \pm 220 BP). The cave also features red stencils and paintings, and contains an ochre pit (red and yellow, with several possible exhausted pits) which explains its rich rock art. It is widely recognised as the oldest dated example of rock art in the Greater Blue Mountains World Heritage Area (GBMWHA).


The Hon Don Harwin MLC Leader of the Government in the Legislative Council Special Minister of State Minister for the Public Service and Employee Relations, Aboriginal Affairs, and the Arts Vice-President of the Executive Council

Sydney this 16th day of December 2019

SCHEDULE "A"

All those pieces or parcels of land known as County of Cook, Parish of Blackheath, about one hectare, being within the road reserve of Bells Line of Road, and the area shown in the diagram hereunder.



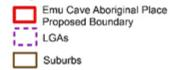


Emu Cave Bells line of Road, Mount Tomah

25 50 n 75 metres Scale: 1:1,500 @A4 Datum/Projection: GCS GDA 1994

Date: 21/08/2019

Legend



Reference number:(n2020-1064)

PESTICIDES ACT 1999

Order issued by the Environment Protection Authority under section 115 of the Pesticides Act 1999

Background

- A. The *Pesticides Regulation 2017* (Regulation) and pesticide control orders made under s 38 of the *Pesticides Act 1999* (Act'), place training requirements on occupational pesticide users, specify training requirements needed to obtain licences for prescribed pesticide work and specify training requirements for persons using certain high risk vertebrate bait products.
- B. The COVID-19 pandemic is a public health emergency which has the potential to significantly impact the ability for those persons to access training courses to comply with the requisite training requirements under the Act and Regulation.
- C. Complying with the *Public Health (COVID-19 Restrictions on Gathering and Movement) Order 2020* and current advice from NSW Health in relation to social distancing is likely to prevent training facilities operating the necessary training courses for those persons.
- D. The Authority seeks to provide temporary relief from specific training requirements, in specific circumstances, while the COVID-19 pandemic is being managed.
- E. The Authority is satisfied that the current COVID-19 pandemic is an emergency, and therefore that it may grant an exemption under s 115 of the Act.

Exemption

By this Order, the Authority, in circumstances of an emergency, being the COVID-19 pandemic in New South Wales, grants the following classes of persons an exemption from specific provisions of the Act and the Regulation as specified below.

Terms used in this order have the same meaning as they have in the Act, the Regulation, or where they are used in this order in relation to a pesticide control order made under section 38 of the Act, the same meaning as they have in that pesticide control order.

Classes of persons to which this exemption applies

- 1. The classes of persons to which this exemption applies are persons who:
 - a. obtained a trainee permit for fumigation or pest management technician work from the Authority on or after 1 March 2020;
 - b. hold a recognised qualification that was issued on or after 1 March 2015 which qualified the person to use a pesticide under clause 31(1)(b) of the Regulation;
 - c. fall, as at 1 March 2020, within the definition of an Authorised Control Officer under the *Pesticide Control (1080 Bait Products) Order 2019, Pesticide Control (PAPP) Order 2016, Pesticide Control (Pindone Products) Order 2010* or *Pesticide Control (Rabbit Haemorrhagic Disease Virus) Order 2017;*
 - d. are authorised, as at 1 March 2020, to use a restricted chemical product to control vertebrates under a pesticide control order;
 - e. are unqualified persons using pesticides in connection with agricultural or forestry operations in accordance with clause 32(2)(e) of the Regulation;
 - f. unqualified persons required to use restricted chemical products to control vertebrates and who are unable to complete the Vertebrate Pesticide training course delivered by the Local Land Services by any mode that training is delivered.

Provisions the subject of this exemption

- 2. The EPA hereby exempts:
 - a. the class of persons described in paragraph 1(a) of this Order from clause 13(1)(b) of the Regulation;
 - b. the class of persons described in paragraph 1(b) of this Order from clause 31(1)(b) of the Regulation;
 - c. the class of persons described in paragraph 1(c) of this Order from section 39(4) of the Act in so far as a pesticide control order requires those persons to maintain the currency of their Australian Qualifications Framework level 3 Chemical Accreditation by completing refresher training every 5 years and to hold a current certificate of completion or statement of attainment for completion of the Vertebrate Pesticide accreditation course;
 - d. the class of persons described in paragraph 1(d) of this Order from section 39(4) of the Act in so far as a pesticide control order requires those persons to maintain the currency of their Australian

Qualifications Framework level 3 Chemical Accreditation or Vertebrate Pesticide training course delivered by Local Land Services;

- e. the class of persons described in paragraph 1(e) of this Order from clause 32(2)(e)(ii) of the Regulation;
- f. the class of persons described in paragraph 1(f) of this Order from section 39(4) of the Act in so far as a pesticide control order requires those persons to complete the Vertebrate Pesticide training course delivered by the Local Land Services.

Conditions of this exemption

3. The exemption in paragraph 2(f) of this Order is subject to the condition that the person uses the restricted chemical product under the direct supervision of a person qualified to use that restricted chemical product under the relevant pesticide control order.

Time Exemption is in force

4. This Order takes effect immediately upon the signing of this Order and has effect until 21 October 2020. The Order may be varied, revoked or renewed by further order made and published in accordance with s 115 of the Act.

RICHARD BEAN Chief Executive Officer NSW Environment Protection Authority

Date: 20 April 2020

Reference number:(n2020-1065)

WORK HEALTH AND SAFETY (MINES AND PETROLEUM SITES) REGULATION 2014

Registration of Design of Plant Used to Determine or Monitor the Presence of Gas (No.3) Order 2020

I, Garvin Burns, Chief Inspector, with the delegated authority of the Secretary of Department of Planning Industry and Environment, under subclause 177(5) of the *Work Health and Safety (Mines and Petroleum Sites) Regulation 2014* ("the Regulation") make the following Order.

Dated this 21st day of April 2020.

Garvin Burns Chief Inspector of Mines NSW Resources Regulator

1 Name of Order

This Order is the Registration of Design of Plant Used to Determine or Monitor the Presence of Gas (No.3) Order 2020

2 Commencement

This Order commences on the day it is published in the NSW Government Gazette.

3 Interpretation

In this Order:

AS/NZS is a reference to Australian/New Zealand Standards.

Equipment with integral monitor means equipment that provides meter indication, alarm functions and/or output contacts using a monitor which is within or directly mounted to the equipment housing.

Equipment with remote monitor(s) means a remote monitor control unit, the remote monitor and the interconnecting communications medium.

Note: The interconnecting communications may be via copper cable, fibre optic link or some other form such as a radio link.

Equipment with integral sensor(s) as defined in clause 3.2.14 in AS/NZS 60079.29.1:2017.

Equipment with remote sensor(s) means a gas detection control unit, the remote sensor and the interconnecting communications medium.

Note: The interconnecting communications may be via copper cable, fibre optic link or some other form such as a radio link.

Flammable gas as defined in clause 3.1.3 in AS/NZS 60079.29.1:2017.

Gas detection control unit as defined in clause 3.2.12 in AS/NZS 60079.29.1:2017.

Integral monitor means monitor which is within or directly mounted to the equipment housing.

Integral sensor as defined in clause 3.3.3 in AS/NZS 60079.29.1:2017.

Monitor as defined in clause 1.3.3.1 in AS/NZS 4641:2018.

Plant means electrically powered hand-held plant, fixed installations and installations on mobile plant used to determine or monitor the presence of gas if they are used at an underground coal mine (but does not include tube bundle systems where the analyser is installed at the surface).

Regulation means the Work Health and Safety (Mines and Petroleum Sites) Regulation 2014.

Remote monitor as defined in clause 1.3.3.2 in AS/NZS 4641:2018.

Remote monitor control unit means equipment intended to provide display indication, alarm functions, output contacts and/or alarm signal outputs or any combinations when operated with remote monitor(s).

Remote sensor as defined in clause 3.3.4 in AS/NZS 60079.29.1:2017.

Sensing element as defined in clause 3.3.1 in AS/NZS 60079.29.1:2017.

Sensor as defined in clause 3.3.2 in AS/NZS 60079.29.1:2017.

Toxic gas as defined in clause 1.3.1.11 in AS/NZS 4641:2018.

4 Revocation

The Registration of Design of Plant Used to Determine or Monitor the Presence of Gas (No.2) Order 2020 published in the NSW Government Gazette No 173 of 13 December 2019 at pages 5643-5646, is revoked on the day this Order commences.

5 Design and performance requirements

5.1 Gas detection

- (1) Plant must be designed to comply with the design and performance requirements of the relevant parts of the following standards:
 - (a) AS/NZS 60079.29.1:2017 Explosive atmospheres Gas detectors Performance requirements of detectors for flammable gases;
 - (b) AS/NZS 4641:2018 Electrical equipment for detection of oxygen and other gases and vapours at toxic levels General requirements and test methods.
- (2) Plant must be designed to provide a conditioned electronic signal or output indication that can be used by the mine operator to determine the level of a gas.
- (3) For plant designed for flammable gases:
 - (a) the plant must be designed as:
 - i. equipment with integral sensor(s), or
 - ii. equipment with remote sensor(s), or
 - iii. equipment with combinations of integral and remote sensor(s).
 - (b) sensor(s) must include the protective housings and any filters associated with protecting the sensing element.
- (4) For plant designed for oxygen and toxic gases:
 - (a) the plant must be designed as:
 - i. equipment with integral monitor(s), or
 - ii. equipment with remote monitor(s), or
 - iii. equipment with combinations of integral and remote monitor(s).
 - (b) monitor(s) must include the protective housings and any filters associated with protecting the sensing element.

5.2 Electrical explosion protection

All plant must comply with the relevant parts of clause 78 'Use of plant in hazardous zone (explosion-protection required)'–subclause (2), of the Regulation.

6 Test requirements

- (1) The test facility used for testing the performance of plant must be a test facility which is unrelated to the designer, manufacturer or supplier.
- (2) The test facility must either be:
 - (a) a facility in Australia that is accredited by the National Association of Testing Authorities (NATA) for performing the specific tests described in the standards referred to in this Order; or
 - (b) where a NATA-accredited facility is not available, a suitably qualified and experienced independent testing facility with regard to test equipment, equipment calibration (traceable to the International System of Units (SI) by reference to national measurement standards or through accreditation by an organisation that is a signatory to the ILAC MRA (International Laboratory Accreditation Cooperation Mutual Recognition Arrangement)), quality processes, work methods, past test experience and independent technical verification.
- (3) Plant must be tested as per the relevant clauses of:
 - (a) AS/NZS 60079.29.1:2017 Explosive atmospheres Gas detectors Performance requirements of detectors for flammable gases;
 - (b) AS/NZS 4641:2018 Electrical equipment for detection of oxygen and other gases and vapours at toxic levels General requirements and test methods.
- (4) Plant to be tested must include all component parts, including cables, that enables a conditioned electronic signal or output indication to be provided so that a mine operator can determine the level of a gas that the sensor, or monitor, is exposed to. Where digital output signals are provided, this includes any software drivers and the communications protocols necessary for the testing facility to verify the performance of the plant.
- (5) Plant that is designed to detect:
 - (a) methane up to and including 5% using catalytic combustion sensors must also be tested by exposure to a volume fraction of 2.0 ± 0.2 % methane in air mixture containing a volume fraction of 50ppm hydrogen sulphide for 20 minutes and a reading taken. The difference between the plant indication and the test gas methane concentration must not exceed ± 0.2 % methane.
 - (b) nitrogen dioxide or nitric oxide are exempt from requirements of clauses 4.6 'Pressure variation,' 4.7 'Pressure recovery' and 4.9 'Air velocity' as detailed in AS/NZS 4641:2018.

7 Determination of applications for registration of design of the plant made before commencement of this order

If an application for registration of design of the plant made in accordance with clause 250 of the *Work Health and Safety Regulation 2017* to which the standards specified in the *Registration of Design of Plant Used to Determine or Monitor the Presence of Gas (No.2) Order 2020* applies is made before the commencement of this Order, and the application has not been finally determined before that commencement, the application is to be determined as if this Order had not commenced.

Reference number:(n2020-1066)

WORK HEALTH AND SAFETY (MINES AND PETROLEUM SITES) REGULATION 2014

NOTICE

Provision of mine survey plans to the regulator 2020

I, GARVIN BURNS, Chief Inspector, with the delegated authority of the Secretary, of the Department of Planning Industry and Environment, pursuant to clause 127(1)(a) of the *Work Health and Safety (Mines and Petroleum Sites) Regulation 2014*, make the following notice.

Dated this 21st day of April 2020.

Garvin Burns Chief Inspector of Mines NSW Resources Regulator

1. Name of Notice

This notice is the Provision of mine survey plans to the regulator 2020.

2. Commencement

This notice commences on 1 July 2020 and has effect until revoked.

3. Interpretation

In this notice:

regulator means the head of the Department.

the Regulation means the Work Health and Safety (Mines and Petroleum Sites) Regulation 2014.

specified date means within three months from 30 June each year.

Terms used in this Exemption have the same meaning as in the Work Health and Safety Act 2011, Work Health and Safety Regulation 2017, Work Health and Safety (Mines and Petroleum Sites) Act 2013 and the Regulation.

4. Revocation

The Order *Provision of mine survey plans to the regulator* dated 27 March 2017 and published in the NSW Government Gazette No 49 of 13 April 2017 is revoked on the date of commencement of this notice.

5. Requirement

- a. Operators of the classes of mines, referred to in column 1 of the Schedule, that meet the criteria in column 2 of the schedule, must provide a copy of the mine survey plan to the regulator by the specified date.
- b. All mine survey plans required to be provided to the regulator under this order must be prepared in accordance with clause 122 of the Regulation, the *Surveying and Spatial Information Regulation 2017*, and the requirements of the *Survey Drafting Directions for Mine Surveyors 2020 (NSW Mines)*.
- c. The mine survey plans must be provided to the regulator using the Regulator Portal online form available at: https://nswresourcesregulator.service-now.com/regulator

Class of mine	Criteria
All coal mines	Where extraction has taken place during the 12 months prior to the specified date.
All underground mines other than coal mines	Where extraction has taken place during the 12 months prior to the specified date and workers (including employees of the mine operator and contractors) have worked more than 10,000 hours at the mine during the 12-month period.

Schedule

Reference number:(n2020-1067)

Declaration of significantly contaminated land



Section 11 of the Contaminated Land Management Act 1997

Declaration Number 20201104; Area Number 3456

The Environment Protection Authority (EPA) declares the following land to be significantly contaminated land under s 11 of the *Contaminated Land Management Act* 1997 (Act).

1. Land to which this Declaration applies

This declaration applies to significantly contaminated land located within the local government area of Parkes Shire Council (the Land). The Land includes the following:

- land within the rail corridor (parts of Lots 317 & 318 DP916239 and parts of Lot 6407 DP1257399); and
- 129 Woodward Street, Parkes NSW 2870 (Lot 871 DP750152)

The land to which this declaration applies is shown on the attached map and is shaded blue.

2. Substances affecting the Land

The EPA has reason to believe that the Land is contaminated with the following substances (Substances) in such a way as to warrant regulation as significantly contaminated land under the Act:

- coal tar
- Total Polycyclic Aromatic Hydrocarbons (PAHs)
- carcinogenic PAHs (as BaP TEQ)
- F2 fraction total recoverable hydrocarbons (TRH)
- copper
- zinc
- benzene
- total Xylene
- naphthalene

The EPA has considered the matters in s 12 of the Act before making this declaration. The EPA has reason to believe harm has been, or may be, caused by the Substances, including:

- coal tar-like contamination has been found to surface soils at 129 Woodward Street, Parkes (Lot 871/DP750152) and parts of the adjacent rail corridor land (part of Lot 6407 DP1257399, Lot 318 DP 916239 and part of Lot 317 DP916239)
- contaminants of concern (including Total Polycyclic Aromatic Hydrocarbons (PAHs), carcinogenic PAHs (as BaP TEQ), F2 fraction total recoverable hydrocarbons (TRH), copper, zinc, benzene, total Xylene and naphthalene) have been found in soil within land at 129 Woodward Street at concentrations exceeding national guideline values for the protection of human health and the environment.
- total PAHs and carcinogenic PAHs (as BaP TEQ) also exceeded national guideline values for the protection of humans within parts of the adjacent rail corridor land; and
- there are potentially complete exposure pathways to the contaminants of concern for human and ecological receptors at 129 Woodward Street and parts of the adjacent rail corridor

4. Further action to carry out voluntary management under the Act

The making of this declaration does not prevent the carrying out of voluntary management of the Land by any person. Any person may submit a voluntary management proposal for the Land to the EPA.

5. Submissions invited

Any person may make a written submission to the EPA on:

- whether the EPA should issue a management order in relation to the Land; or
- any other matter concerning the Land.

Submissions should be made in writing and sent to:

Contaminated Land Management Regulatory Operations – Metro North NSW Environment Protection Authority Locked Bag 5022 PARRAMATTA NSW 2124

or emailed to contaminated.sites@epa.nsw.gov.au

By not later than 8 May 2020

GARY WHYTCROSS Director Regulatory Operations - Regional West Environment Protection Authority (By delegation)

Date: 9 April 2020

Further Information about this Declaration

Management Order may follow

If management of the Land or part of the Land is required, the EPA may issue a Management Order under s 14 of the Act.

Amendment or Repeal of Declaration

This declaration may be amended or repealed. It remains in force until it is otherwise amended or repealed. The subsequent declaration must state the reasons for the amendment or repeal (s 44 of the Act).

Information recorded by the EPA

Section 58 of the Act requires the EPA to maintain a public record. A copy of this significantly contaminated land declaration will be included in the public record and is available for access at the principal office of the EPA and on the EPA's website.

Information recorded by Councils

Section 59(a) of the Act requires the EPA to inform the relevant local Council as soon as practicable of this declaration. Pursuant to s 59(2)(a) of the Act, land being declared to be significantly contaminated land is a prescribed matter to be specified in a planning certificate issued pursuant to s 10.7 of the *Environmental Planning and Assessment Act 1979*. The EPA is also required to inform the relevant Council as soon as practicable when the declaration is no longer in force. Pursuant to s 59(3) of the *Contaminated Land Management Act 1997*, if a Council includes advice in a planning certificate regarding a declaration of significantly contaminated land that is no longer in force, the Council is to make it clear on the planning certificate that the declaration no longer applies.

Relationship to other regulatory instrument

This declaration does not affect the provisions of any relevant environmental planning instruments which apply to the land or provisions of any other environmental protection legislation administered by the EPA.

Declaration of significantly contaminated land



Section 11 of the Contaminated Land Management Act 1997



Image: Area of proposed declaration is coloured and highlighted blue. The proposed area of declaration covers land located within the rail corridor (parts of Lots 317 & 318 DP916239 parts of Lot 6407 DP1257399) and offsite land at 129 Woodward Street, Parkes NSW 2870 (Lot 871 DP750152).

The original image was taken from <u>https://maps.six.nsw.gov.au/</u> on 10 February 2020 and adapted by the NSW EPA.

Reference number:(n2020-1068)

Roads and Maritime Notices

PASSENGER TRANSPORT (GENERAL) REGULATION 2017

Clause 76 (1) (c) Designation of Routes

Order

Bus public passenger services

Transport for NSW, pursuant to clause 76 of the *Passenger Transport (General) Regulation 2017*, does by this Order designate the route of each public passenger service by bus, other than the exempted routes, operated by the following operator as a route for which a smartcard (including an approved payment device) may be used:

- 1. Busways Blacktown Pty Limited
- 2. Busways Gosford Pty Limited
- 3. Blue Mountains Transit operated by ComfortDelGro Australia Pty Ltd
- 4. Coastal Liner operated by ComfortDelGro Australia Pty Ltd
- 5. Dion's Bus Service Pty Ltd
- 6. Forest Coach Lines Pty Ltd
- 7. Hillsbus operated by ComfortDelGro Australia Pty Ltd
- 8. Hunter Valley Buses operated by ComfortDelGro Australia Pty Ltd
- 9. Ingleburn Bus Services Pty Ltd operating as Interline Bus Services
- 10. Keolis Downer Hunter operated by Keolis Downer Pty Ltd
- 11. Neville's Bus Service Pty Ltd operating as Busabout
- 12. Port Stephens Buses Pty Ltd
- 13. Premier Charters Pty Ltd
- 14. Premier Illawarra operated by Premier Motor Service Pty Ltd
- 15. Punchbowl Bus Co Pty Ltd
- 16. Red Bus Services Pty Ltd
- 17. Rover Motors Pty Limited
- 18. State Transit Authority of NSW
- 19. Transdev NSW Pty Ltd
- 20. Transdev NSW South Pty Ltd
- 21. Transit (NSW) Liverpool Pty Ltd
- 22. Transit Systems West Pty Ltd

Exempted Routes

This order does not apply to the route of a public passenger service by bus for a special or major event for which the smartcard readers of the bus are not activated.

Revocation of previous Orders

All previous Orders designating a bus route under clause 76(1)(c) are revoked.

Date of effect

This Order takes effect on and from 25 April 2020.

Lewis Clark Executive Director Customer Payment Services (A delegate of Transport for NSW) Date: 22 April 2020

Reference number:(n2020-1069)

PASSENGER TRANSPORT (GENERAL) REGULATION 2017

Clause 76(1)(c) Designation of Railway Line

ORDER

Rail Passenger Services

Transport for NSW, pursuant to clause 76 of the *Passenger Transport (General) Regulation 2017*, does by this Order designate each of the following railway lines as a railway line for which a smartcard (including an approved payment device) may be used:

- The Dulwich Hill Light Rail Line from Central to Dulwich Hill; and
- The Newcastle Light Rail Line from Newcastle Interchange to Newcastle Beach.
- The CBD and South East Light Rail Line from Circular Quay to Randwick (L2 Line).
- The CBD and South East Light Rail Line from Circular Quay to Kingsford (L3 Line).

Revocation of previous Orders

The following Orders are revoked by this Order:

- The Designation of Railway Line Order published in the New South Wales Government Gazette No 111 of 21 November 2014 at page 3900; and
- The Designation of Railway Line Order published in the NSW Government Gazette No 29 of 12 March 2018 at page 1551.

Date of effect

This Order has effect on and from 25 April 2020.

Lewis Clark Executive Director Customer Payment Services (a Delegate of Transport for NSW) Date: 22 April 2020

Reference number:(n2020-1070)

Mining and Petroleum Notices

Pursuant to section 136 of the Mining Act 1992 and section 16 of the Petroleum (Onshore) Act 1991

NOTICE is given that the following applications have been received:

EXPLORATION LICENCE APPLICATIONS

(TMS2020-62)

No. 5953, QUARTZ RESOURCES PTY LTD, area of 16 units, for Group 2 and Group 5, dated 14 April 2020. (Orange Mining Division).

(TMS2020-66)

No. 5954, BELRES PTY LTD (ACN 137 420 878), area of 58 units, for Group 1, dated 20 April 2020. (Orange Mining Division).

(TMS2020-74)

No. 5955, AUGUSTUS MINING PTY LTD, area of 16 units, for Group 1, dated 22 April 2020. (Sydney Mining Division).

Reference number:(n2020-1071)

NOTICE is given that the following applications have been granted:

EXPLORATION LICENCE APPLICATIONS

(T18-1118)

No. 5721, now Exploration Licence No. 8949, LASSETER GOLD PTY LTD (ACN 139 612 427), County of Yungnulgra, area of 8 units, for Group 1, dated 4 March 2020, for a term until 4 March 2023.

(T18-1118)

No. 5721, now Exploration Licence No. 8950, LASSETER GOLD PTY LTD (ACN 139 612 427), County of Yungnulgra, Map Sheet (7436), area of 11 units, for Group 1, dated 4 March 2020, for a term until 4 March 2023.

(T19-1037)

No. 5794, now Exploration Licence No. 8966, GODOLPHIN TENEMENTS PTY LTD (ACN 634 219 999), County of Bathurst, Map Sheet (8731), area of 4 units, for Group 1, dated 9 April 2020, for a term until 9 April 2025.

(T19-1114)

No. 5851, now Exploration Licence No. 8969, WAYNE LAWSON PERRY, County of St Vincent, Map Sheet (8926), area of 2 units, for Group 1, dated 17 April 2020, for a term until 17 April 2023.

(T19-1117)

No. 5854, now Exploration Licence No. 8952, ADRIAN PAUL BYASS, County of Wellington, Map Sheet (8732), area of 15 units, for Group 1, dated 4 March 2020, for a term until 4 March 2022.

(T19-1138)

No. 5872, now Exploration Licence No. 8958, MINING AND ENERGY GROUP PTY LTD (ACN 149 790 161), Counties of Goulburn, Selwyn and Wynyard, Map Sheet (8426), area of 98 units, for Group 1, dated 3 March 2020, for a term until 3 March 2022.

(T19-1151)

No. 5883, now Exploration Licence No. 8967, KRIS HETHERINGTON, County of Wellington, Map Sheet (8732), area of 12 units, for Group 1, dated 9 April 2020, for a term until 9 April 2026.

(T19-1166)

No. 5898, now Exploration Licence No. 8957, NIMROD RESOURCES LIMITED (ACN 130 842 063), Counties of Gunderbooka and Irrara, Map Sheet (8038, 8039, 8138), area of 139 units, for Group 1, dated 31 March 2020, for a term until 31 March 2023.

(TMS2019-32)

No. 5902, now Exploration Licence No. 8959, NEW SOUTH RESOURCES PTY LTD (ACN 119 557 416), Counties of Argyle, Georgiana and King, Map Sheet (8728, 8729, 8828, 8829), area of 136 units, for Group 1, dated 25 March 2020, for a term until 25 March 2026.

(TMS-APP14)

No. 5908, now Exploration Licence No. 8959, NEW SOUTH RESOURCES PTY LTD (ACN 119 557 416), Counties of Argyle, Georgiana and King, Map Sheet (8728, 8729, 8828, 8829), area of 136 units, for Group 1, dated 25 March 2020, for a term until 25 March 2026.

Reference number:(n2020-1072)

NOTICE is given that the following applications have been withdrawn:

EXPLORATION LICENCE APPLICATIONS

(T17-1157)

No. 5553, WILLIAM JOHN PRESS (ACN 98762430251), County of Clive and County of Parry, Map Sheet (9134, 9135, 9339). Withdrawal took effect on 8 October 2019.

(TMS2020-53)

No. 5943, SULTAN RESOURCES LTD (ACN 623 652 522), County of Gordon and County of Wellington, Map Sheet (8632). Withdrawal took effect on 14 April 2020.

Reference number:(n2020-1073)

NOTICE is given that the following applications for renewal have been received:

(TMS-REN116)

Exploration Licence No. 4912, KORES AUSTRALIA PTY LIMITED (ACN 063 786 087), area of 5468 hectares. Application for renewal received 14 April 2020.

(TMS-REN118)

Exploration Licence No. 5292, COAL & ALLIED OPERATIONS PTY LTD (ACN 000 023 656) AND ANOTERO PTY LIMITED (ACN 618 503 674), area of 550 hectares. Application for renewal received 15 April 2020.

(TMS-REN117)

Exploration Licence No. 5903, KORES AUSTRALIA PTY LIMITED (ACN 063 786 087), area of 427 hectares. Application for renewal received 14 April 2020.

Reference number:(n2020-1074)

RENEWAL OF CERTAIN AUTHORITIES

Notice is given that the following authorities have been renewed:

(EF18/31956)

Exploration Licence No. 6007, SHOALHAVEN COAL PTY LTD (ACN 070 863 893), County of Roxburgh, Map Sheet (8931), area of 140 hectares, for a further term until 8 October 2024. Renewal effective on and from 15 April 2020.

(EF19/28218)

Exploration Licence No. 6140, OXLEY EXPLORATION PTY LTD (ACN 137 511 141) AND ISOKIND PTY LIMITED (ACN 081 732 498), Counties of Mouramba and Robinson, Map Sheet (8134), area of 24 units, for a further term until 22 October 2023. Renewal effective on and from 4 March 2020.

(EF19/27839)

Exploration Licence No. 6907, ACTWAY PTY LIMITED (ACN 090 165 174), County of Blaxland, Map Sheet (8032), area of 11 units, for a further term until 11 October 2021. Renewal effective on and from 6 January 2020.

(EF19/28297)

Exploration Licence No. 6918, TEANGI D Z PTY LTD (ACN 001 178 605), County of Sandon, Map Sheet (9136, 9236), area of 6 units, for a further term until 22 October 2022. Renewal effective on and from 4 March 2020.

(EF19/30399)

Exploration Licence No. 7423, FORTIUS MINES PTY LTD (ACN 140 151 917), County of Roxburgh, Map Sheet (8831), area of 14 units, for a further term until 30 November 2021. Renewal effective on and from 14 April 2020.

(EF19/29169)

Exploration Licence No. 8201, PEEL (CSP) PTY LTD (ACN 600550141), County of Blaxland, Map Sheet (8132), area of 59 units, for a further term until 6 November 2022. Renewal effective on and from 2 March 2020.

(T19-1159)

Exploration Licence No. 8212, ENDEAVOUR MINERALS PTY LTD (ACN 063 725 708), Counties of Bligh and Wellington, Map Sheet (8632, 8732), area of 20 units, for a further term until 12 December 2025. Renewal effective on and from 25 February 2020.

(EF19/30860)

Exploration Licence No. 8213, ARGENT (KEMPFIELD) PTY LTD (ACN 155 759 550), County of Georgiana, Map Sheet (8730), area of 18 units, for a further term until 12 December 2022. Renewal effective on and from 9 April 2020.

(EF19/27540)

Exploration Licence No. 8307, PEEL (CSP) PTY LTD (ACN 600 550 141), County of Mouramba, Map Sheet (8133), area of 49 units, for a further term until 8 October 2022. Renewal effective on and from 6 January 2020.

(T19-1097)

Exploration Licence No. 8388, TELLURIC EXPLORATIONS 2 PTY LTD (ACN 614 781 261), County of Clarence, Map Sheet (9439), area of 2 units, for a further term until 19 August 2021. Renewal effective on and from 4 March 2020.

(EF19/27532)

Exploration Licence No. 8394, BUNDARRA RESOURCES PTY LTD (ACN 147 466 966), County of Arrawatta, Map Sheet (9139), area of 50 units, for a further term until 6 October 2024. Renewal effective on and from 6 January 2020.

(EF19/28443)

Exploration Licence No. 8671, PANDA MINING PTY LTD (ACN 137548237), Counties of Farnell and Yancowinna, Map Sheet (7134), area of 106 units, for a further term until 13 November 2023. Renewal effective on and from 17 April 2020.

Reference number:(n2020-1075)

TRANSFER OF PART OF AN AUTHORITY

(Z16-1406)

Consolidated Coal Lease No. 708 (Act 1973), held by LIDDELL TENEMENTS PTY LIMITED (ACN 051 529 876) has been transferred in part to HV COKING COAL PTY LIMITED (ACN 605 492 804). The transfer was registered on 6 April 2020.

Pursuant to Section 123 of the Mining Act 1992:

- (1) Consolidated Coal Lease No. 708 (Act 1973) has been cancelled as to the area transferred; and
- (2) Mining Lease No. 1740 (Act 1992) has been granted to HV COKING COAL PTY LIMITED (ACN 605 492 804) over the area transferred for a period until 30 December 2023.

Description of area part transferred

An area of about 25.2 hectares. For further information contact Resource Operations.

(Z16-1501)

Mining Lease No. 1694 (Act 1992), held by MT OWEN PTY LIMITED (ACN 003 827 361) has been transferred in part to HV COKING COAL PTY LIMITED (ACN 605 492 804). The transfer was registered on 6 April 2020.

Pursuant to Section 123 of the Mining Act 1992:

(3) Mining Lease No. 1694 (Act 1992) has been cancelled as to the area transferred; and

Mining Lease No. 1742 (Act 1992) has been granted to HV COKING COAL PTY LIMITED (ACN 605 492 804) over the area transferred for a period until 22 October 2034.

Description of area part transferred

An area of about 10.18 hectares. For further information contact Resource Operations.

Reference number:(n2020-1076)

REQUESTED CANCELLATIONS

(TMS-CAN12)

Exploration Licence No. 8285 (Act 1992), ALPINE MEADOWS CLEAN-FILL PTY LTD (ACN 148 993 426), County of Canbelego and County of Flinders, Map Sheet (8234), area of 4 units. Request for cancellation was received on 6 April 2020.

(TMS-CAN13)

Exploration Licence No. 8715 (Act 1992), LACHLAN RESOURCES PTY LTD (ACN 610 889 882), County of Kennedy and County of Oxley, Map Sheet (8333, 8334, 8433, 8434), area of 334 units. Request for cancellation was received on 8 April 2020.

Reference number:(n2020-1077)

Crown Land Notices

1300 886 235 www.crownland.nsw.gov.au

NOTIFICATION OF DISPOSAL OF A CROWN ROAD

Section 152B Roads Act 1993

The road hereunder described has been disposed of under section 152B of the *Roads Act 1993*. In accordance with section 152H of that Act, the road comprised therein has ceased to be a Crown road and the rights of passage and access that previously existed in relation to the road are extinguished. Upon disposal, title to the land, comprising the former Crown road, is transferred to freehold.

The Hon Melinda Pavey, MP Minister for Water, Property & Housing

DESCRIPTION

Parish - Beggan Beggan; County - Harden Land District - Boorowa; LGA - Hilltops

Road Disposed: Lot 1 DP 1258525

File No : 16/04818

Reference number:(n2020-1078)

NOTIFICATION OF DISPOSAL OF A CROWN ROAD

Section 152B Roads Act 1993

The road hereunder described has been disposed of under section 152B of the *Roads Act 1993*. In accordance with section 152H of that Act, the road comprised therein has ceased to be a Crown road and the rights of passage and access that previously existed in relation to the road are extinguished. Upon disposal, title to the land, comprising the former Crown road, is transferred to freehold.

The Hon Melinda Pavey, MP Minister for Water, Property & Housing

DESCRIPTION

Parish - Tubbo; County - Boyd

Land District - Coleambally; LGA - Murrumbidgee

Road Disposed: Lot 2 DP 1259205

File No : 19/08189

Reference number:(n2020-1079)

NOTIFICATION OF DISPOSAL OF A CROWN ROAD

Section 152B Roads Act 1993

The road hereunder described has been disposed of under section 152B of the *Roads Act 1993*. In accordance with section 152H of that Act, the road comprised therein has ceased to be a Crown road and the rights of passage and access that previously existed in relation to the road are extinguished. Upon disposal, title to the land, comprising the former Crown road, is transferred to freehold.

The Hon Melinda Pavey, MP Minister for Water, Property & Housing

DESCRIPTION

Parish - Tubbo; County - Boyd

Land District - Narrandera; LGA - Murrumbidgee

Road Disposed: Lot 6 DP 1259211

File No : 19/08199

Reference number:(n2020-1080)

NOTIFICATION OF DISPOSAL OF A CROWN ROAD

Section 152B Roads Act 1993

The road hereunder described has been disposed of under section 152B of the *Roads Act 1993*. In accordance with section 152H of that Act, the road comprised therein has ceased to be a Crown road and the rights of passage and access that previously existed in relation to the road are extinguished. Upon disposal, title to the land, comprising the former Crown road, is transferred to freehold.

The Hon Melinda Pavey, MP Minister for Water, Property & Housing

DESCRIPTION

Parish – Inverary; County – Argyle

Land District – Goulburn; LGA – Goulburn Mulwaree

Road Disposed: Lot 1 DP 1256023

File No: 17/08981

Reference number:(n2020-1081)

NOTIFICATION OF DISPOSAL OF A CROWN ROAD

Section 152B Roads Act 1993

The road hereunder described has been disposed of under section 152B of the *Roads Act 1993*. In accordance with section 152H of that Act, the road comprised therein has ceased to be a Crown road and the rights of passage and access that previously existed in relation to the road are extinguished. Upon disposal, title to the land, comprising the former Crown road, is transferred to freehold.

The Hon Melinda Pavey, MP Minister for Water, Property & Housing

DESCRIPTION

Parish – Wellington; County – Gough

Land District – Glen Innes; LGA – Glen Innes Severn

Road Disposed: Lot 1 DP 1247417, Lot 1 DP 1250451

File No: 11/09351

Reference number:(n2020-1082)

NOTIFICATION OF DISPOSAL OF A CROWN ROAD

Section 152B Roads Act 1993

The road hereunder described has been disposed of under section 152B of the *Roads Act 1993*. In accordance with section 152H of that Act, the road comprised therein has ceased to be a Crown road and the rights of passage and access that previously existed in relation to the road are extinguished. Upon disposal, title to the land, comprising the former Crown road, is transferred to freehold.

The Hon Melinda Pavey, MP Minister for Water, Property & Housing

DESCRIPTION

Parishes – Currawong, Nirranda; County – Canbelego Land District – Nyngan; LGA – Bogan

Road Disposed: Lot 1 DP 1256889 File No: 13/03784

Reference number:(n2020-1083)

NOTIFICATION OF DISPOSAL OF A CROWN ROAD

Section 152B Roads Act 1993

The road hereunder described has been disposed of under section 152B of the *Roads Act 1993*. In accordance with section 152H of that Act, the road comprised therein has ceased to be a Crown road and the rights of passage and access that previously existed in relation to the road are extinguished. Upon disposal, title to the land, comprising the former Crown road, is transferred to freehold.

The Hon Melinda Pavey, MP Minister for Water, Property & Housing

DESCRIPTION

Parish – Tenandra; County – Lincoln

Land District – Dubbo; LGA – Dubbo Regional

Road Disposed: Lot 1 DP 1255400

File No: 19/02561: BT

Reference number:(n2020-1084)

NOTIFICATION OF DISPOSAL OF A CROWN ROAD

Section 152B Roads Act 1993

The road hereunder described has been disposed of under section 152B of the *Roads Act 1993*. In accordance with section 152H of that Act, the road comprised therein has ceased to be a Crown road and the rights of passage and access that previously existed in relation to the road are extinguished. Upon disposal, title to the land, comprising the former Crown road, is transferred to freehold.

The Hon Melinda Pavey, MP Minister for Water, Property & Housing

DESCRIPTION

Parishes – Wooloondool, Benduck North, Cluny; County – Waradgery

Land District – Hay; LGA – Hay

Road Disposed: Lot 1 DP 1260262

File No: HY88H260

Reference number:(n2020-1085)

NOTIFICATION OF DISPOSAL OF A CROWN ROAD

Section 152B Roads Act 1993

The road hereunder described has been disposed of under section 152B of the *Roads Act 1993*. In accordance with section 152H of that Act, the road comprised therein has ceased to be a Crown road and the rights of passage and access that previously existed in relation to the road are extinguished. Upon disposal, title to the land, comprising the former Crown road, is transferred to freehold.

The Hon Melinda Pavey, MP Minister for Water, Property & Housing

DESCRIPTION

Parish – Burragong; County – Dudley Land District – Kempsey; LGA – Kempsey

Road Disposed: Lot 1 DP 1260318 File No: 16/09647 LC

Reference number:(n2020-1086)

NOTIFICATION OF DISPOSAL OF A CROWN ROAD

Section 152B Roads Act 1993

The road hereunder described has been disposed of under section 152B of the *Roads Act 1993*. In accordance with section 152H of that Act, the road comprised therein has ceased to be a Crown road and the rights of passage and access that previously existed in relation to the road are extinguished. Upon disposal, title to the land, comprising the former Crown road, is transferred to freehold.

The Hon Melinda Pavey, MP Minister for Water, Property & Housing

DESCRIPTION

Parish – Laggan; County – Georgiana

Land District – Crookwell; LGA – Upper Lachlan Shire

Road Disposed: Lot 1 DP 1258752

File No: 19/02130

Reference number: (n2020-1087)

NOTIFICATION OF DISPOSAL OF A CROWN ROAD

Section 152B Roads Act 1993

The road hereunder described has been disposed of under section 152B of the *Roads Act 1993*. In accordance with section 152H of that Act, the road comprised therein has ceased to be a Crown road and the rights of passage and access that previously existed in relation to the road are extinguished. Upon disposal, title to the land, comprising the former Crown road, is transferred to freehold.

The Hon Melinda Pavey, MP Minister for Water, Property & Housing

DESCRIPTION

Parish – Kamandra; County – Ashburnham

Land District – Parkes; LGA – Parkes

Road Disposed: Lot 2 DP 1260712

File No: 17/05434

Reference number:(n2020-1088)

APPOINTMENT OF CROWN LAND MANAGER

Pursuant to clause 3.3 of Part 3 to the *Crown Land Management Act 2016*, the persons specified in Column 1 of the Schedule hereunder are appointed, for the terms of office specified in that Column, as Crown land manager of the land referred to in Column 2 of the Schedule.

It is a condition of the appointment that the performance of duties as Crown land manager must be in compliance with the code of conduct adopted under section 440 of the *Local Government Act 1993*.

The Hon Melinda Pavey, MP Minister for Water, Property and Housing

Schedule

Column 1	Column 2
Snowy Valleys Council ABN: 53 558 891 887 For a term commencing the date of this notice	Reserve No. 89755 Public Purpose: access Notified: 19 Mar 1976
	File Reference: 18/09778

Reference number:(n2020-1089)

ERRATUM

In the Government Gazette of 3 April 2020, Folio 1200, under the heading "ADDITION TO RESERVED CROWN LAND" in relation to Reserve No. 11705, Column 2 should have read:

Public Purpose: public buildings, public recreation

This notice corrects that error. The gazettal date remains 3 April 2020.

The Hon Melinda Pavey, MP Minister for Water, Property and Housing

Reference number:(n2020-1090)

ERRATUM

In the Government Gazette of 3 April 2020, Folio 1202, under the heading "ALLOCATION OF RESPONSIBILITIES BETWEEN MULTIPLE CROWN LAND MANAGERS" in relation to Reserve No. 11705, Column 3 should have read:

Public Purpose: public buildings, public recreation

This notice corrects that error. The gazettal date remains 3 April 2020.

The Hon Melinda Pavey, MP Minister for Water, Property and Housing

Reference number:(n2020-1091)

CREATION OF STATUTORY LAND MANAGER

Pursuant to clause 2(1) of Schedule 5 to the *Crown Land Management Act 2016*, the statutory land manager specified in Column 1 of the Schedule hereunder is to be constituted by this Act under the name stated in that Column.

The Hon Melinda Pavey, MP Minister for Water, Property & Housing

Schedule

Column 1

Edgeroi Public Recreation Land Manager

Reference number:(n2020-1092)

APPOINTMENT OF CROWN LAND MANAGER

Pursuant to clause 3.3 of Part 3 to the *Crown Land Management Act 2016*, the persons specified in Column 1 of the Schedule hereunder are appointed, for the terms of office specified in that Column, as Crown land manager of the land referred to in Column 2 of the Schedule.

It is a condition of the appointment that the performance of duties as Crown land manager must be in compliance with the code of conduct adopted under section 440 of the *Local Government Act 1993*.

The Hon Melinda Pavey, MP Minister for Water, Property and Housing

Schedule

Column 1	Column 2
Lake Macquarie City Council ABN: 81 065 027 868 For a term commencing the date this notice.	Reserve No. 88797 Public Purpose: public recreation Notified: 15 Dec 1972
	File Reference: MD79R138

Reference number:(n2020-1093)

ERRATUM

In the Government Gazette of 20 September 2013, Folio 4154, under the heading "ERRATUM", the notice should have read: 'THE notice which appeared in the New South Wales Government Gazette No. 158 of the 19 December 2008, Folios 12594 and 12595 under the heading "RESERVATION OF CROWN LAND" notifying R1016788 for rural services. The notice indicated the whole of Lot 189, DP 753192 was notified as being part of the reserve, however at that time the land was not Crown land so should not have been included in the reservation notification'.

This notice corrects that error.

The Hon Melinda Pavey, MP Minister for Water, Property and Housing

Reference number:(n2020-1094)

APPOINTMENT OF CROWN LAND MANAGER

Pursuant to clause 3.3 of Part 3 to the *Crown Land Management Act 2016*, the persons specified in Column 1 of the Schedule hereunder are appointed, for the terms of office specified in that Column, as Crown land manager of the land referred to in Column 2 of the Schedule.

It is a condition of the appointment that the performance of duties as Crown land manager must be in compliance with the code of conduct adopted under section 440 of the *Local Government Act 1993*.

The Hon Melinda Pavey, MP Minister for Water, Property and Housing

Schedule

Column 1	Column 2	
Hay Shire Council ABN: 84 075 604 155 For a term commencing the date this notice	Reserve No. 150036 Public Purpose: water supply Notified: 20 Apr 1990	
	File Reference: 20/02275	

Reference number:(n2020-1095)

AUTHORISATION OF USE FOR ADDITIONAL PURPOSE UNDER S 2.14

Pursuant to section 2.14 of the *Crown Land Management Act 2016*, the Crown land specified in Column 2 of the following Schedule is authorised to be used for the additional purpose(s) specified opposite in Column 1 of the Schedule.

Schedule

The Hon Melinda Pavey, MP Minister for Water, Property & Housing

Column 1

rural services

Column 2

Part Reserve No. 21566 being the whole of Lot 47 DP 751719 Public Purpose: travelling stock Notified: 29 September 1894 File Reference: 20/01075

Notes: The existing reserve purpose of 'travelling stock' remains over the whole of Reserve 21566.

Reference number:(n2020-1096)

CROWN LAND MANAGEMENT ACT 2016

APPOINTMENT OF STATUTORY LAND MANAGER BOARD MEMBERS

Pursuant to clause 4(1) of Schedule 5 to the *Crown Land Management Act 2016*, the persons specified in Column 1 of the Schedule hereunder are appointed, for the terms of office specified in that Column, as board members for the statutory land manager specified opposite in Column 2, which has been appointed as Crown land manager of the land referred to in Column 3 of the Schedule.

It is a condition of the appointment that the board member must comply with the Department of Industry *Crown* reserve code of conduct: For non-council Crown land managers and commons trusts (as may be amended or replaced from time to time).

The Hon Melinda Pavey, MP Minister for Water, Property & Housing

Schedule

Column 1

Column 2

Column 3

Kim Marie Hill (new member)Murrumburrah Showground Land
ManagerDedication No. 530014
Public Purpose: showground
Notified: 25 August 1909Dale John Ashton (new member)Dedication No. 530014
Public Purpose: showground
Notified: 25 August 1909

File Reference: GB80R180-004

For a term commencing 24th April 2020 and expiring 9th October 2024.

Reference number:(n2020-1097)

BC - DUBBO CROWN LAND MANAGEMENT ACT 2016 NOTICE - CROWN LAND TO BE USED OR OCCUPIED FOR OTHER PURPOSE UNDER S 2.18(2)(b)

Pursuant to section 2.18(2)(b) of the Crown Land Management Act 2016, the Crown land specified in Column 2 of the following Schedule is proposed to be used or occupied under a relevant interest granted for the purpose(s) specified in Column 1 of the following Schedule.

The Hon Melinda Pavey, MP Minister for Water, Property & Housing

Column 1 dam

(relevant interest - Licence 613348)

Column 1 access (relevant interest - Licence 612444)

Column 1

irrigation channel (relevant interest - Licence 609466) agriculture (relevant interest - Licence 609466) storage purposes (relevant interest - Licence 609466)

Column 1 pipeline (relevant interest - Licence 602890)

Column 1

irrigation channel (relevant interest - Licence 611494) pipeline (relevant interest - Licence 611494)

Column 1

cultivation (relevant interest - Licence 612052) channel (relevant interest - Licence 612052)

Column 1

irrigation channel (relevant interest - Licence 615584) water storage (relevant interest - Licence 615584) access (relevant interest - Licence 615584)

Schedule

Column 2 Reserve No. 91008 Public Purpose: future public requirements Notified: 30 December 1977 File Reference: 19/09277

Schedule

Column 2 Reserve No. 56746 Public Purpose: trigonometrical purposes Notified: 25 January 1924 File Reference: 19/08376

Schedule

Column 2 Reserve No. 3399 Public Purpose: road Notified: 23 April 1887 File Reference: 19/06066

Schedule

Column 2 Reserve No. 86489 Public Purpose: travelling stock Notified: 27 October 1967 File Reference: 19/00501

Schedule

Column 2 Reserve No. 160020 Public Purpose: access Notified: 30 October 1987 File Reference: 19/07678

Schedule

Column 2 Reserve No. 750476 Public Purpose: future public requirements Notified: 29 June 2007 File Reference: 19/08089

Schedule

Column 2 Reserve No. 750482 Public Purpose: future public requirements Notified: 29 June 2007 File Reference: 19/11006

Column 1

pontoon (relevant interest - Licence 603895) walkway (relevant interest - Licence 603895) mooring site (relevant interest - Licence 603895)

Column 1

grazing (relevant interest - Licence 604846)

Column 1

pontoon (relevant interest - Licence 603895) walkway (relevant interest - Licence 603895) mooring site (relevant interest - Licence 603895)

Schedule

Column 2 Reserve No. 84334 Public Purpose: generally Notified: 22 March 1963 File Reference: 19/02018

Schedule

Column 2 Reserve No. 56146 Public Purpose: generally Notified: 11 May 1923 File Reference: 17/09486

Schedule

Column 2 Reserve No. 1011268 Public Purpose: future public requirements Notified: 3 February 2006 File Reference: 17/09648

Reference number:(n2020-1098)

Other Government Notices

APPOINTMENT

The Legislature

Her Excellency the Governor, with the advice of the Executive Council, has approved the following appointment to the position of Serjeant-at-Arms of the Legislative Assembly on and from 27 April 2020:

SIMON JOHNSTON

Serjeant-at-Arms of the Legislative Assembly

GLADYS BEREJIKLIAN MP Premier

Reference number:(n2020-1099)

ANTI-DISCRIMINATION ACT 1977

EXEMPTION ORDER

Under the provisions of section 126 of the *Anti-Discrimination Act 1977* (NSW), an exemption is given from sections 25 and 51 of the *Anti-Discrimination Act 1977* (NSW) to the University of Wollongong to advertise, designate and recruit academic positions for women only applicants, to designate 50% of postgraduate scholarships for women and to run career development activities and programs for women only, in pursuance of its goal to increase the number of women in academic positions to 40%.

This exemption will remain in force for 5 years.

Dated this 16 day of April 2020

Jackie Lyne Manager, Governance and Advice Delegate of the President Anti-Discrimination NSW

Reference number:(n2020-1100)

ANTI-DISCRIMINATION ACT 1977

EXEMPTION ORDER

Under the provisions of section 126 of the *Anti-Discrimination Act 1977* (NSW), an exemption is given from sections 8, 25 and 51 of the *Anti-Discrimination Act 1977* (NSW) to each of Protech Personnel Pty Ltd and Dreampath Recruitment Pty Ltd to advertise, designate and recruit for a maximum of 100 Aboriginal and/or Torres Strait Islander (ATSI) persons only and 50 positions for women only in each business

This exemption will remain in force for 5 years.

Dated this 16 day of April 2020

Jackie Lyne Manager, Governance and Advice Delegate of the President Anti-Discrimination NSW

Reference number:(n2020-1101)

ASSOCIATIONS INCORPORATION ACT 2009

Cancellation of incorporation pursuant to section 74

TAKE NOTICE that the incorporation of the following associations is cancelled by this notice pursuant to section 74 of the *Associations Incorporation Act 2009*.

ART AND CRAFT BY THE SEA INCORPORATED	INC9879986
BARRINGTON HEIGHTS CONCERNED RESIDENTS ASSOCIATION INCORPORATED	INC1900001
FRIENDS OF THE BANGALOW CLASSICAL MUSIC FESTIVAL INCORPORATED	INC1700853
LIONS CLUB OF HOWLONG INC.	Y1289315
SYDNEY A RADIO YACHTING INCORPORATED	Y2720531
TOURISM NEW ENGLAND NORTH WEST INCORPORATED	Y2292816
UNIVERSITY OF WOLLONGONG SCUBA DIVING CLUB INCORPORATED	Y3022505

Cancellation is effective as at the date of gazettal.

Dated this 22 day of April 2020.

Bernadette Denman Delegate of the Commissioner NSW Fair Trading

Reference number:(n2020-1102)

GEOGRAPHICAL NAMES ACT 1966

PURSUANT to the provisions of Section 10 of the *Geographical Names Act 1966*, the Geographical Names Board has this day assigned the names listed hereunder as geographical names in the suburb of Lidcombe.

- *Osprey Park* for a reserve located on the south-western side of Edwin Flack Avenue.
- *Little Eagle Green* for a reserve located on the eastern side of Uhrig Road.

The position and extent for these features is recorded and shown within the Geographical Names Register of New South Wales. This information can be accessed through the Board's website at www.gnb.nsw.gov.au

NARELLE UNDERWOOD Chair Geographical Names Board PO Box 143 BATHURST NSW 2795

Reference number:(n2020-1103)

HOUSING ACT 2001

Notification of Compulsory Acquisition of Land

The New South Wales Land and Housing Corporation by its delegate declares, with the approval of Her Excellency the Governor, that the land described in the schedule below is acquired by compulsory process under the provisions of the *Land Acquisition (Just Terms Compensation) Act 1991* for the purposes of the *Housing Act 2001*.

Dated this 22nd day of April 2020

MICHAEL CASSEL Chief Executive New South Wales Land and Housing Corporation

Schedule

All those pieces or parcels of land situated in the City of Campbelltown Local Government Area, Parish of St Peter and County of Cumberland, shown as:

Lot 202 in DP 1043192, being in the possession of Campbelltown City Council (registered proprietor);

Lot 22 in DP 1180338, being in the possession of Campbelltown City Council (registered proprietor);

Lot 20 in DP 1180338, being in the possession of Campbelltown City Council (registered proprietor);

Lot 650 in DP 1110645, being in the possession of Campbelltown City Council (registered proprietor);

Lot 8080 in DP 1063276, being in the possession of Campbelltown City Council (registered proprietor);

Lot 381 in DP 1056580, being in the possession of Campbelltown City Council (registered proprietor);

Lot 1 in DP 1252939, being in the possession of Campbelltown City Council (registered proprietor); Lot 2 in DP 1252939, being in the possession of Campbelltown City Council (registered proprietor); Lot 3 in DP 1252939, being in the possession of Campbelltown City Council (registered proprietor); Lot 4 in DP 1252939, being in the possession of Campbelltown City Council (registered proprietor); Lot 5 in DP 1252939, being in the possession of Campbelltown City Council (registered proprietor); Lot 6 in DP 1252939, being in the possession of Campbelltown City Council (registered proprietor); Lot 7 in DP 1252939, being in the possession of Campbelltown City Council (registered proprietor); Lot 8 in DP 1252939, being in the possession of Campbelltown City Council (registered proprietor); Lot 9 in DP 1252939, being in the possession of Campbelltown City Council (registered proprietor); Lot 10 in DP 1252939, being in the possession of Campbelltown City Council (registered proprietor); Lot 11 in DP 1252939, being in the possession of Campbelltown City Council (registered proprietor); Lot 12 in DP 1252939, being in the possession of Campbelltown City Council (registered proprietor); Lot 13 in DP 1252939, being in the possession of Campbelltown City Council (registered proprietor); Lot 14 in DP 1252939, being in the possession of Campbelltown City Council (registered proprietor); Lot 15 in DP 1252939, being in the possession of Campbelltown City Council (registered proprietor); Lot 129 in DP 253937, being vested in Campbelltown City Council by notice published in the Government Gazette No. 1 dated 26 January 1979;

Lot 69 in DP 255809, being vested in Campbelltown City Council by notice published in the Government Gazette No. 124 dated 5 September 1980;

Lot 72 in DP 255809, being vested in Campbelltown City Council by notice published in the Government Gazette No. 124 dated 5 September 1980;

Lot 61 in DP 261258, being in the possession of Campbelltown City Council (registered proprietor); and

Lot 2 in DP 1055886, being in the possession of Campbelltown City Council (registered proprietor).

Reference number:(n2020-1104)

POISONS AND THERAPEUTIC GOODS REGULATION 2008

ORDER

Withdrawal of Drug Authority

In accordance with the provisions of clause 175(1) of the *Poisons and Therapeutic Goods Regulation 2008* an Order has been made on **Dr Jon Constantine Taratoris (DEN0001225383)**, of NEUTRAL BAY NSW 2089, prohibiting him until further notice, as a dental practitioner, from supplying or having possession of drugs of addiction as authorised by clause 101 of the Regulation and issuing a prescription for a drug of addiction as authorised by clause 77 of the Regulation.

This Order is to take effect on and from 28 April 2020.

Dated at Sydney, 22 April 2020.

ELIZABETH KOFF Secretary, NSW Health

Reference number:(n2020-1105)

POISONS AND THERAPEUTIC GOODS REGULATION 2008

ORDER

Withdrawal of Drug Authority

In accordance with the provisions of clause 175(1) of the *Poisons and Therapeutic Goods Regulation 2008* an Order has been made on **Dr Gerrit Joris Joannes Reimers (MED0002288337)**, of JINDERA NSW 2642, prohibiting him until further notice, as a medical practitioner, from supplying or having possession of drugs of

addiction as authorised by clause 101 of the Regulation and issuing a prescription for a drug of addiction as authorised by clause 77 of the Regulation.

This Order is to take effect on and from 28 April 2020.

Dated at Sydney, 22 April 2020.

ELIZABETH KOFF Secretary, NSW Health

Reference number:(n2020-1106)

RAIL SAFETY NATIONAL LAW (NSW)

TAKE notice that, pursuant to section 203 of the *Rail Safety National Law* (NSW) as adopted by the *Rail Safety* (*Adoption of National Law*) *Act 2012* (NSW) I the Hon Andrew Constance MP, Minister for Transport and Roads (the Responsible Minister) in New South Wales, do hereby:

Exempt the rail transport operators prescribed below from the requirement to comply with section 114 of the *Rail Safety National Law* (as it applies in this jurisdiction) and Regulation 27 of the *Rail Safety National Law National Regulations* (as it applies in this jurisdiction).

Take further notice that this exemption is subject to the following conditions:

- (1) This exemption only applies to periodic health assessments only. It does not include triggered health assessments, pre-placement or change of risk category health assessments.
- (2) Rail transport operators must comply with the provisions of section 114 so far as is reasonably practicable to do so. The exemption only applies where the rail transport operator has:
 - a. Identified that there are issues accessing authorised health professions as a result of impacts from the global pandemic COVID-19 (as declared by the World Health Organisation in March 2020), and completed a risk assessment for the affected rail safety workers which determines, based on their most recent health assessment, that it is low risk to postpone the periodic health assessment and allow workers to continue undertaking rail safety work until such time as the assessment can be scheduled;
 - b. fully documented any change management and consultation processes in relation to operating under this exemption, and communicated this within its organisation;
- (3) Rail transport operators cannot transfer or assign the exemption conferred by this Notice.

Take further notice that these rail transport operators are prescribed for the purposes of this exemption, and pursuant to this Gazette:

- i. 3801 Ltd
- ii. Altrac Light Rail 1 PTY Ltd & Altrac Light Rail 2 Pty Ltd & Altrac Light Rail 3 Pty Ltd
- iii. Arenco (NSW) Pty Ltd
- iv. Aurizon Operations Ltd
- v. Australian Western Railroad Pty Ltd
- vi. Australian Rail Track Corporation Limited (ARTC)
- vii. BlueScope Steel (AIS) Pty Ltd
- viii. Boral Cement Ltd
- ix. Bowmans Rail Pty Ltd
- x. Bradken Resources Pty Ltd
- xi. Broadspectrum (Australia) Pty Ltd
- xii. Byron Bay Railroad Company Ltd
- xiii. Canberra Metro Operations Pty Ltd
- xiv. Cement Australia Pty Ltd
- xv. CF Asia Pacific Group Pty Ltd
- xvi. Coleman Rail Pty Ltd
- xvii. CPB Contractors Pty Ltd
- xviii. Crawfords Freightlines Pty Ltd
- xix. Dorrigo Steam Railway & Museum Ltd
- xx. Downer EDI Rail Pty Ltd

- xxi. Downer EDI Works Pty Ltd
- xxii. DP World Sydney Ltd
- xxiii. Ettamogah Rail Hub Pty Ltd
- xxiv. Fluor Australia Pty Ltd
- xxv. Freightliner Australia Pty Ltd
- xxvi. Gemco Rail Pty Ltd
- xxvii. One Rail Asutralia Pty Ltd (formerly Genesee & Wyoming Australia Pty Ltd)
- xxviii.G H Varley Pty Ltd
- xxix. Glenreagh Mountain Railway Inc
- xxx. Goulburn Crookwell Heritage Railway Inc
- xxxi. Goulburn Loco Roundhouse Preservation Society Inc
- xxxii. Graincorp Operations Ltd
- xxxiii.Great Southern Rail Ltd
- xxxiv.Guyra & District Historical Society Inc
- xxxv. Holdco Holdings Pty Ltd
- xxxvi.Hyundai Rotem Company
- xxxvii.Illawarra Light Railway Museum Society Ltd
- xxxviii.Interrail Australia Pty Ltd
- xxxix.John Holland Pty Ltd
- xl. John Holland Rail Pty Ltd
- xli. Junee Railway Workshop Pty Ltd
- xlii. Keolis Downer Hunter Pty Ltd
- xliii. Ladysmith Tourist Railway Inc
- xliv. Lachlan Valley Railway Society Co-operative Ltd
- xlv. Laing O'Rourke Australia Constructions Pty Ltd
- xlvi. Lendlease Engineering Pty Ltd
- xlvii. Linx Portlink Pty Ltd
- xlviii. Lycopodium Infrastructure Pty Ltd
- xlix. Loram Pty Ltd
- l. Manildra Flour Mills Pty Ltd
- li. Martinus Rail Pty Ltd
- lii. McConnel Dowel Constructors (Aust) Pty Ltd
- liii. Metro Trains Melbourne Pty Ltd
- liv. Metro Trains Sydney Pty Ltd
- lv. New England Railway Inc
- lvi. New South Wales Steam Preservation Co-op Society Ltd
- lvii. NSW Trains
- lviii. Oberon Tarana Heritage Railway Inc
- lix. OneSteel Manufacturing Pty Ltd (Newcastle)
- lx. Pacific National Pty Ltd
- lxi. Perilya Broken Hill Ltd
- lxii. Perisher Blue Pty Ltd
- lxiii. Progress Rail Australia Pty Ltd
- lxiv. Qube Logistics (Rail) Pty Ltd
- lxv. R C Sadleir Pty Ltd
- lxvi. Rhomberg Rail Australia Pty Ltd
- lxvii. Rice Growers Ltd
- lxviii. Richmond Vale Preservation Co-op Society Ltd
- lxix. SADA Services Pty Ltd

South Maitland Railways Pty Ltd lxx. lxxi. South Pacific Electric Railway Co-operative Society Ltd lxxii. Specialised Bulk Rail Pty Ltd lxxiii. Speno Rail Maintenance Australia Pty Ltd lxxiv. Steam Train & Rail Preservation lxxv. Co-op Society Ltd lxxvi. Swanson, Grahame David lxxvii.Swietelsky Rail (Australia) Pty Ltd lxxviii.Sydney International Container Terminal Pty Ltd lxxix. Sydney Metro lxxx. Sydney Olympic Park Authority lxxxi. Sydney Rail Services Pty Ltd lxxxii.Sydney Trains lxxxiii.Taylor Rail Australia Pty Ltd lxxxiv.The Rail Motor Society Inc lxxxv.Toll Transport Pty Ltd lxxxvi.Transport for NSW lxxxvii.Transport Heritage NSW Ltd lxxxviii.Transvolution Operations Pty Ltd lxxxix.Twentieth Super Pace Nominees Pty Ltd UGL Rail Services Pty Ltd xc. xci. V/Line Corporation

- xcii. Veolia Environmental Services (Australia) Pty Ltd
- xciii. Zig Zag Railway Co-op Ltd

In accordance with section 203(2)(b), this exemption will automatically cease to operate three calendar months following the publication date of this Gazette.

This exemption can be varied or cancelled at any time by further notice in the Gazette.

Reference number:(n2020-1107)

TRANSPORT ADMINISTRATION ACT 1988

TRANSPORT FOR NSW

Proposed closure of public accommodation level crossing at Charles Street, Wellington at 410.580km location on the Orange Junction to Dubbo Railway line.

NOTICE is hereby given in accordance with Section 99B of the *Transport Administration Act 1988* No 109 that the public accommodation level crossing at Charles Street, Wellington at 410.580km location on the Orange Junction to Dubbo Railway line will be closed on and from 15 April 2020 and all rights, easements and privileges will be extinguished from that date.

TERRY BRADY Associate Director

Associate Director Transport for NSW, Country Rail Contracts Dated 22 April 2020

Reference number:(n2020-1108)

VEXATIOUS PROCEEDINGS ACT 2008

Notification of Orders Concerning Vexatious Litigant Peter James Batterham

On 19 March 2020, Justice Hammerschlag made the following Order(s) in case 2020/00071906 Marcel Andre Nauer v Peter James Batterham:

Order under s 8(7) of the *Vexatious Proceedings Act 2008* (NSW) that Peter James Batterham be prohibited from instituting proceedings in New South Wales against Marcel Andre Nauer

Reference number:(n2020-1109)

WATER MANAGEMENT ACT 2000

Order under section 130 (2)

Inclusion of land into Murray Irrigation Limited's Area of Operations

PURSUANT to section 130 (2) of the *Water Management Act 2000*, I, Graeme White, having delegated authority from the Minister for Regional Water, do, by this Order, include the land listed in Schedule 1 into the area of operations of Murray Irrigation Limited.

This Order takes effect on the date that the Order is published in the NSW Government Gazette.

Graeme White Director Regional Water Regulation (West—Murray Darling) Natural Resources Access Regulator Department of Planning, Industry and Environment (by delegation)

SCHEDULE 1

Lot 32 DP 756587, Parish of Towweruk, County of Wakool

Reference number:(n2020-1110)

MURDER

ONE MILLION DOLLARS (\$100,0000) REWARD

On the 7th June 2010, Gary ALLIBON, a Chubb security guard aged 59 years, was shot by an unknown person during a 'cash-in-transit' armed robbery at the Darling Plaza building in Sussex Street, Sydney, New South Wales.

Notice is hereby given that a reward of up to one million dollars (\$100,0000) will be paid by the Government of New South Wales for information leading to the arrest and conviction of the person or persons responsible for the murder of Gary ALLIBON.

The allocation of this reward will be at the sole discretion of the Commissioner of Police.

The urgent assistance and co-operation of the public is especially sought in the matter. Any information, which will be treated as confidential, may be given at any time of the day or night at any Police Station or by telephone -

Police Headquarters telephone (02) 9281 0000 or Crime Stoppers on 1800 333 000

17 April 2020

THE HON. DAVID ELLIOTT Minister for Police and Emergency Services

Reference number:(n2020-1111)

COUNCIL NOTICES

EUROBODALLA SHIRE COUNCIL

Roads Act 1993, Section 16

Dedication of Land as Public Road


(Ref No. S023-T00023)

NOTICE is hereby given that pursuant to Section 16 of the *Roads Act 1993*, Eurobodalla Shire Council hereby dedicates the land described in the Schedule below as public road.

Schedule

Parish - Moruya County - Dampier

The undedicated Road 30.48m wide known as Caswell Street, off South Head Road, Moruya shown in Deposited Plan 193084 being surrounded by Lot 6-7 DP 1231007, Lots 8, 17- 24 Section 3 DP 193084, Lot 5 DP 790917, Lots 1,4,16-21 Section 4 DP 193084 and Lots 9-16 DP 248776 (as outlined in red on the diagram).



Dr Catherine Dale General Manager Eurobodalla Shire Council PO Box 99, Moruya NSW 2537

Reference number:(n2020-1112)

HORNSBY SHIRE COUNCIL

LOCAL GOVERNMENT ACT 1993

LAND ACQUISITION (JUST TERMS COMPENSATION) ACT 1991

NOTICE OF COMPULSORY ACQUISITION OF LAND

Hornsby Shire Council declares with the approval of Her Excellency the Governor that the land described in Schedule 1 below, excluding the interests described in Schedule 2 below is acquired by compulsory process in

accordance with the provisions of the Land Acquisition (Just Terms Compensation) Act 1991 for Open Space RE 1 Public Recreation under the Hornsby Local Environmental Plan 2013.

Dated at Hornsby this 27th day of March 2020

General Manager

Schedule 1

Lot 2 DP1262259 being part of the land

comprised in Certificate of Title Folio 205/752053

Schedule 2

A619707- Easement for Water and Sewage affecting part of the land shown as easement in DP168524 and marked (A) in DP1262259

C647675 - Easement affecting part of the land shown in DP188514 and marked (B) in DP1262259

J429942 - Easement for electricity purposes affecting part of the land shown so burdened in the plan with J429942 and marked (C) in DP1262259

Reference number:(n2020-1113)

NAMBUCCA SHIRE COUNCIL ROADS ACT 1993

Naming of Roads

Notice is hereby given that Nambucca Shire Council, pursuant to section 162 of the *Roads Act 1993*, has officially named the road(s) as shown hereunder:

Locality

VALLA

Name

Highfield Road

Description

Proposed new road for new subdivision off Sullivans Road. This is 390m long and intersects with Sullivans Road - 3.9kms from the end of East West Road

Michael Coulter General Manager, Nambucca Valley Council PO Box 177 MACKSVILLE NSW 2447

Reference number:(n2020-1114)

NAMBUCCA SHIRE COUNCIL ROADS ACT 1993

Naming of Roads

Notice is hereby given that Nambucca Shire Council, pursuant to section 162 of the *Roads Act 1993*, has officially named the road(s) as shown hereunder:

Locality

NAMBUCCA HEADS

Name

Shelly Beach Road

Description

The start of Shelly Beach Road is approximately 170 metres east of the intersection of Parkes Street and Pilot Street and is approximately 515 metres in length.

Michael Coulter General Manager, Nambucca Valley Council PO Box 177 MACKSVILLE NSW 2447

Reference number:(n2020-1115)

WOLLONGONG CITY COUNCIL

Roads Act 1993

Section 10

Notice of Dedication of Land as Public Road

Notice is hereby given, that pursuant to section 10 of the *Roads Act 1993*, the land described hereunder in the Schedule below is hereby dedicated as public road.

GREG DOYLE General Manager Wollongong City Council

SCHEDULE

Parish - Calderwood and Kembla; County - Camden Land District - Cleveland, Horsley and Dapto; LGA - Wollongong

Lot 3 DP 1254103 Lot 5 DP 1254103 Lot 6 DP 1254103 Lot 2 DP 873119 Lot 4 DP 873119 Lot 6 DP 873119 Lots 101 - 103 DP 1126107

Reference number:(n2020-1116)