

Government Gazette

of the State of
New South Wales

Number 69
Friday, 3 April 2020

The New South Wales Government Gazette is the permanent public record of official NSW Government notices. It also contains local council, non-government and other notices.

Each notice in the Government Gazette has a unique reference number that appears in parentheses at the end of the notice and can be used as a reference for that notice (for example, (n2019-14)).

The Gazette is compiled by the Parliamentary Counsel's Office and published on the NSW legislation website (www.legislation.nsw.gov.au) under the authority of the NSW Government. The website contains a permanent archive of past Gazettes.

To submit a notice for gazettal, see Gazette Information.

GOVERNMENT NOTICES

Planning and Environment Notices

NATIONAL PARKS AND WILDLIFE ACT 1974

LAND ACQUISITION (JUST TERMS COMPENSATION) ACT 1991

Notice of Compulsory Acquisition

The Minister for Energy and Environment, with the approval of Her Excellency the Governor, declares that the land described in the schedule below is acquired by compulsory process under the provisions of the *Land Acquisition (Just Terms Compensation) Act 1991* for the purposes of the *National Parks & Wildlife Act 1974*.

The land is, on publication of this notice, vested in the Minister administering the *National Parks & Wildlife Act 1974*.

The Hon. Matthew Kean MP
Minister for Energy and Environment

SCHEDULE

Land District – Pottsville LGA – Tweed

County Cudgen, Parish Rous, 120.06 hectares being Lots 1, 2, 3, 4, 5, 6 & 7 DP1255758; exclusive of easement for access over track in use designated (A) in plan with AP642376; exclusive of the easements below as designated on DP1255758:

- (W) Easement for drainage 5 wide (DP644397)
- (Z) Easement for electricity purposes var. width (DP1078584)
- (U) Easement for electricity purposes 3 wide (DP1078584)

Papers OEH EF17/5519

Reference number:(n2020-871)

PROTECTION OF THE ENVIRONMENT OPERATIONS (WASTE) REGULATION 2014

Notice of Facility under clause 12(9)(b): Notification of specified waste facilities

I, Jacquelyn Miles, Acting Director Regulatory Advice and Policy, Environment Protection Authority as delegate of the Environment Protection Authority:

- (a) revoke the notice made under clause 12(9)(b) of the *Protection of the Environment Operations (Waste) Regulation 2014* published on page 4163 of NSW Government Gazette No 110 of 27 September 2019; and
- (b) specify each waste facility meeting all criteria within a single row of the following table for the purpose of clause 12(9)(b) of the *Protection of the Environment Operations (Waste) Regulation 2014*:

In force environment protection licence with the following number that applies to the facility	Holder of that environment protection licence	Premises	Street Address
6934	SIMS GROUP AUSTRALIA HOLDINGS LIMITED ACN 008 634 526	LOT 103 DP 31912, LOT 1 DP 586640, LOT 1 DP 1077263	76–100 Christie Street, St Marys, NSW
11555	SELL & PARKER PTY LTD ACN 000 101 315	LOT 5 DP 7086, LOT 2 DP 550522	23-43 and 45 Tattersall Road, Kings Park, NSW
5345	ONESTEEL RECYCLING PTY LIMITED ACN 002 707 262	Lot 1 DP 1176316	14 Sparke Street, Hexham, NSW

In force environment protection licence with the following number that applies to the facility	Holder of that environment protection licence	Premises	Street Address
6423	WESTON ALUMINIUM PTY LIMITED ACN 075 245 108	Lot 61 DP 1237125	129 Mitchell Avenue Kurri Kurri NSW

This notice commences on its publication in the NSW Government Gazette.

Jacquelyn Miles
Acting Director Regulatory Reform and Advice
Environment Protection Authority

Reference number:(n2020-872)

Mining and Petroleum Notices

Pursuant to section 136 of the *Mining Act 1992* and section 16 of the *Petroleum (Onshore) Act 1991*

NOTICE is given that the following applications have been granted:

EXPLORATION LICENCE APPLICATIONS

(T19-1129)

No. 5863, now Exploration Licence No. 8956, CEAL LIMITED (ACN 101 930 714), County of Argyle, Map Sheet (8828), area of 4 units, for Group 2 and Group 5, dated 26 March 2020, for a term until 26 March 2023.

MINING LEASE APPLICATION

(T17-1215)

Orange No. 551, now Mining Lease No. 1801 (Act 1992), METROMIX PTY LIMITED (ACN 002 886 839), Parish of Lidsdale, County of Cook, Map Sheet (8931-3-S), area of 1.438 hectares, for the purpose of ancillary mining activity, dated 9 March 2020, for a term until 9 March 2041.

Reference number:(n2020-873)

NOTICE is given that the following applications have been withdrawn:

EXPLORATION LICENCE APPLICATION

(TMS-APP43)

No. 5934, JARVIS MINERALS PTY LIMITED (ACN 611 252 307), County of Beresford, Map Sheet (8725). Withdrawal took effect on 26 March 2020.

MINING LEASE APPLICATION

(T10-2511)

Sydney No. 350, KORES AUSTRALIA PTY LIMITED (ACN 063 786 087), Parish of Munmorah, County of Northumberland, (9131-1-S). Withdrawal took effect on 30 March 2020.

Reference number:(n2020-874)

NOTICE is given that the following application for renewal has been received:

(TMS-REN103)

Exploration Licence No. 6223, AURICULA MINES PTY LIMITED (ACN 108 362 027), area of 13 units. Application for renewal received 31 March 2020.

Reference number:(n2020-875)

RENEWAL OF CERTAIN AUTHORITIES

Notice is given that the following authority has been renewed:

(TMS – REN34)

Exploration Licence No. 8487, NEWTECH EXPLORATION PTY LTD (ACN 613 705 221), County of Drake, Map Sheet (9339, 9439), area of 33 units, for a further term until 15 December 2022. Renewal effective on and from 24 March 2020.

Reference number:(n2020-876)

REQUESTED CANCELLATIONS

Notice is given that the following authority has been cancelled:

(EF19/15319)

Exploration Licence No. 8483, SAMMY RESOURCES PTY LTD (ACN 177 304 006), County of Argyle, Map Sheet (8827, 8828, 8928), area of 86 units. Cancellation took effect on 30 May 2019.

Reference number:(n2020-877)

Primary Industries Notices

FISHERIES MANAGEMENT ACT 1994

FISHERIES MANAGEMENT (AQUACULTURE) REGULATION 2017

Clause 39 (4) – Notice of Aquaculture Lease Renewal

The Minister has renewed the following class 1 Aquaculture Leases:-

OL89/002 within the estuary of the Manning River, having an area of 2.2823 hectares to Ian & Rosanne Crisp of Coopersnook, NSW, for a term of 15 years expiring on 21 January 2035.

OL75/020 within the estuary of the Manning River, having an area of 0.992 hectares to M.S. Verdich & Sons Pty Ltd of Forster, NSW, for a term of 15 years expiring on 2 February 2035.

AL04/001 within the estuary of the Wagonga Inlet, having an area of 6.8457 hectares to Bodalla Local Aboriginal Land Council of Bodalla, NSW, for a term of 15 years expiring on 26 August 2034.

AL04/002 within the estuary of the Wagonga Inlet, having an area of 0.8287 hectares to Bodalla Local Aboriginal Land Council of Bodalla, NSW, for a term of 15 years expiring on 26 August 2034.

AL04/018 within the estuary of the Wagonga Inlet, having an area of 1.577 hectares to Bodalla Local Aboriginal Land Council of Bodalla, NSW, for a term of 15 years expiring on 26 August 2034.

OL60/140 within the estuary of Wallis Lake, having an area of 0.4362 hectares to Colin Wren of Tuncurry, NSW, for a term of 15 years expiring on 16 November 2034.

OL59/103 within the estuary of the Moruya River, having an area of 1.1079 hectares to Michael Taylor of Tuross Heads, NSW, for a term of 15 years expiring on 11 December 2034.

OL96/068 within the estuary of the Hastings River, having an area of 1.7222 hectares to Pastoralize Pty Ltd of Lane Cove, NSW, for a term of 15 years expiring on 15 February 2035.

OL74/174 within the estuary of the Pambula River, having an area of 2.4703 hectares to Philip Whatman of Pambula, NSW, for a term of 15 years expiring on 13 January 2035.

OL76/072 within the estuary of the Clyde River, having an area of 0.7221 hectares to McAsh Oysters Pty Ltd of Moruya, NSW, for a term of 15 years expiring on 15 November 2034.

OL96/069 within the estuary of the Hastings River, having an area of 0.8352 hectares to Holiday Coast Oysters Pty Ltd of Riverside NSW, for a term of 15 years expiring on 15 February 2035.

OL60/014 within the estuary of the Pambula River, having an area of 0.5463 hectares to Blossom Pye Pty Ltd of Tura Beach, NSW, for a term of 15 years expiring on 23 January 2035.

OL74/161 within the estuary of the Pambula River, having an area of 1.2022 hectares to Blossom Pye Pty Ltd of Tura Beach, NSW, for a term of 15 years expiring on 23 January 2035.

OL89/010 within the estuary of the Moruya River, having an area of 0.6375 hectares to Stefanos Paschalidis of Surfside, NSW, for a term of 15 years expiring on 22 January 2035.

AL03/038 within the estuary of the Manning River, having an area of 0.5545 hectares to Robert Baines of Mitchell's Island, NSW, for a term of 15 years expiring on 20 January 2035.

AL02/027 within the estuary of the Merimbula Lake, having an area of 1.631 hectares to Stirling and Kerry Cullenward of Nethercote, NSW, for a term of 15 years expiring on 23 January 2035.

AL02/029 within the estuary of the Merimbula Lake, having an area of 1.2057 hectares to Amanda Fulton of Pambula, NSW, for a term of 15 years expiring on 23 January 2035.

AL02/030 within the estuary of the Merimbula Lake, having an area of 1.2051 hectares to Mervyn Hansen, Judith Hansen, Kellie Knight and Nicole Corone of Pambula, NSW, for a term of 15 years expiring on 23 January 2035.

AL02/030 within the estuary of the Merimbula Lake, having an area of 1.2051 hectares to Mervyn Hansen, Judith Hansen, Kellie Knight and Nicole Corone of Pambula, NSW, for a term of 15 years expiring on 23 January 2035.

OL89/012 within the estuary of the Moruya River, having an area of 0.394 hectares to Wayne Davies of Bodalla, NSW, for a term of 15 years expiring on 22 January 2035.

OL96/056 within the estuary of the Manning River, having an area of 0.6896 hectares to M.S. Verdich & Sons Pty Ltd of Forster, NSW, for a term of 15 years expiring on 5 April 2035.

OL88/101 within the estuary of Brisbane Water, having an area of 0.6099 hectares to Robin Adams of Leppington, NSW, for a term of 15 years expiring on 16 July 2034.

AL11/001 within the estuary of Wallis Lake, having an area of 0.6615 hectares to Anthony Elkins of Forster, NSW, for a term of 15 years expiring on 13 January 2035.

AL04/039 within the estuary of Wallis Lake, having an area of 0.5030 hectares to Anthony Elkins of Forster, NSW, for a term of 15 years expiring on 29 November 2034.

OL90/014 within the estuary of the Pambula River, having an area of 0.7557 hectares to Philip Whatman of Pambula, NSW, for a term of 15 years expiring on 01 March 2035.

DARREN REYNOLDS
A/Group Director Commercial Fisheries & Aquaculture
Fisheries Division
NSW Department of Primary Industries

Reference number:(n2020-878)

FISHERIES MANAGEMENT ACT 1994

FISHERIES MANAGEMENT (AQUACULTURE) REGULATION 2017

Clause 37 (3) – Notice of Granting of Class 1 Aquaculture Lease

The Minister has granted the following Class 1 Aquaculture Lease:

OL80/248 within the estuary of the Hastings River, having an area of 0.3931 hectares to Dean MacLeod of Port Macquarie, NSW, for a term of 15 years expiring on 30 January 2035.

OL68/387 within the estuary of Brisbane Water, having an area of 1.0885 hectares to Michael South of Empire Bay, NSW, for a term of 15 years expiring on 15 January 2035.

OL86/053 within the estuary of Brisbane Water, having an area of 0.2673 hectares to Michael South of Empire Bay, NSW, for a term of 15 years expiring on 15 January 2035.

Darren Reynolds
A/Group Director Commercial Fisheries & Aquaculture
Fisheries Division
NSW Department of Primary Industries

Reference number:(n2020-879)

Crown Land Notices

1300 886 235 www.crownland.nsw.gov.au

ERRATUM

IN the Government Gazette No. 94 of 21 September 2012, folio 4021 under the heading “Withdrawal of Lands from Western Lands Leases”, the reference in Column 3 to the titles affected for Western Lands Lease 14580 should have read as 4357/767194 and 4358/767194.

File Reference: 11/11332

Reference number:(n2020-880)

ROADS ACT 1993

ORDER

Transfer of Crown Road to a Council

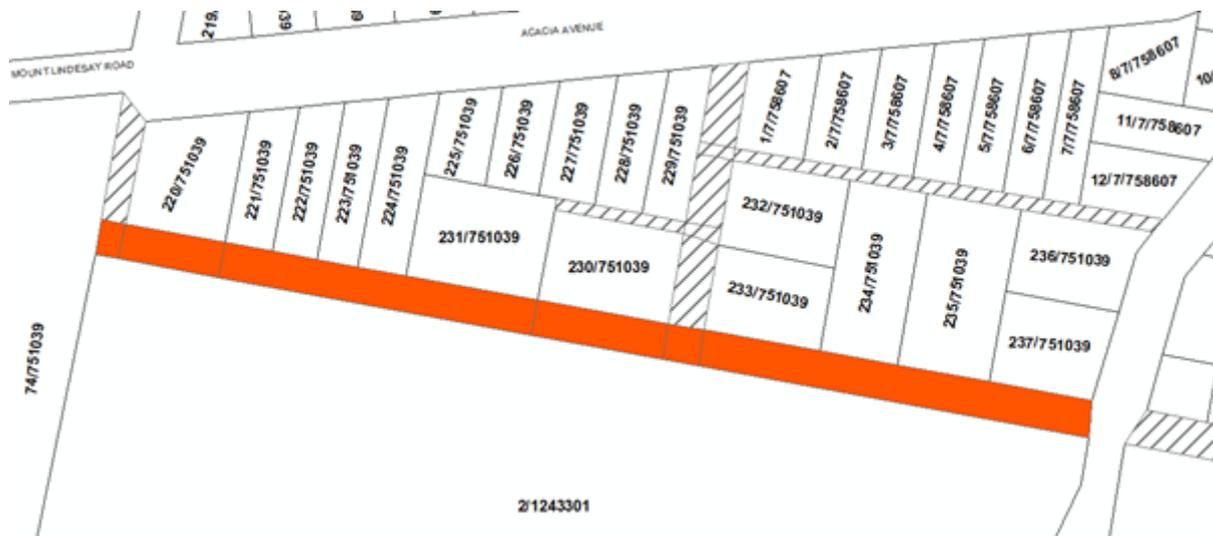
In pursuance of the provisions of Section 152I of the *Roads Act 1993*, the Crown road specified in Schedule 1 is transferred to the roads authority specified in Schedule 2 hereunder as from the date of publication of this notice and as from that date the road specified in Schedule 1 ceases to be a Crown road.

The Hon Melinda Pavey, MP
Minister for Water, Property and Housing

SCHEDULE 1

- Parish: Acacia
 County: Buller
 Land District: Tenterfield
 LGA: Tenterfield
 DESCRIPTION: Transfer Crown Road from Lot 220 DP 751039 through to Lot 237 DP 751039 in the Parish of Acacia and the Locality of Legume to Tenterfield Shire Council.

as shown in Red on the diagram below.



SCHEDULE 2

- Roads Authority: Tenterfield Shire Council
 Council’s Ref: RB/1 OWS2020675
 DoI-Lands & Water Ref: 20/01222

Reference number:(n2020-881)

NOTIFICATION OF DISPOSAL OF A CROWN ROAD

Section 152B Roads Act 1993

The road hereunder described has been disposed of under section 152B of the *Roads Act 1993*. In accordance with section 152H of that Act, the road comprised therein has ceased to be a Crown road and the rights of passage and access that previously existed in relation to the road are extinguished. Upon disposal, title to the land, comprising the former Crown road, is transferred to freehold.

The Hon Melinda Pavey, MP
Minister for Water, Property & Housing

DESCRIPTION

Parish - Binalong; County - Harden
Land District - Boorowa; LGA - Yass Valley

Road Disposed: Lot 5 DP 1259746

File No : 19/08978

Reference number:(n2020-882)

NOTIFICATION OF DISPOSAL OF A CROWN ROAD

Section 152B Roads Act 1993

The road hereunder described has been disposed of under section 152B of the *Roads Act 1993*. In accordance with section 152H of that Act, the road comprised therein has ceased to be a Crown road and the rights of passage and access that previously existed in relation to the road are extinguished. Upon disposal, title to the land, comprising the former Crown road, is transferred to freehold.

The Hon Melinda Pavey, MP
Minister for Water, Property & Housing

DESCRIPTION

Parish - Tiabundie; County - Darling
Land District - Tamworth; LGA - Tamworth Regional

Road Disposed: Lots 1-3 DP 1260066

File No : 10/18302

Reference number:(n2020-883)

NOTIFICATION OF DISPOSAL OF A CROWN ROAD

Section 152B Roads Act 1993

The road hereunder described has been disposed of under section 152B of the *Roads Act 1993*. In accordance with section 152H of that Act, the road comprised therein has ceased to be a Crown road and the rights of passage and access that previously existed in relation to the road are extinguished. Upon disposal, title to the land, comprising the former Crown road, is transferred to freehold.

The Hon Melinda Pavey, MP
Minister for Water, Property & Housing

DESCRIPTION

Parish - Congo; County - Dampier
Land District - Moruya; LGA - Eurobodalla

Road Disposed: Lot 1 DP 1259831

File No: 18/05985

Reference number:(n2020-884)

ROADS ACT 1993

ORDER

Transfer of Crown Roads to Council

IN pursuance of the provisions of Section 152I, *Roads Act 1993*, the Crown public roads specified in Schedules 1-6 are transferred to the Roads Authority specified in Schedule 7 hereunder, and as from the date of publication of this notice, the roads specified in Schedules 1 – 6 cease to be Crown public roads.

The Hon Melinda Pavey, MP
Minister for Water, Property & Housing

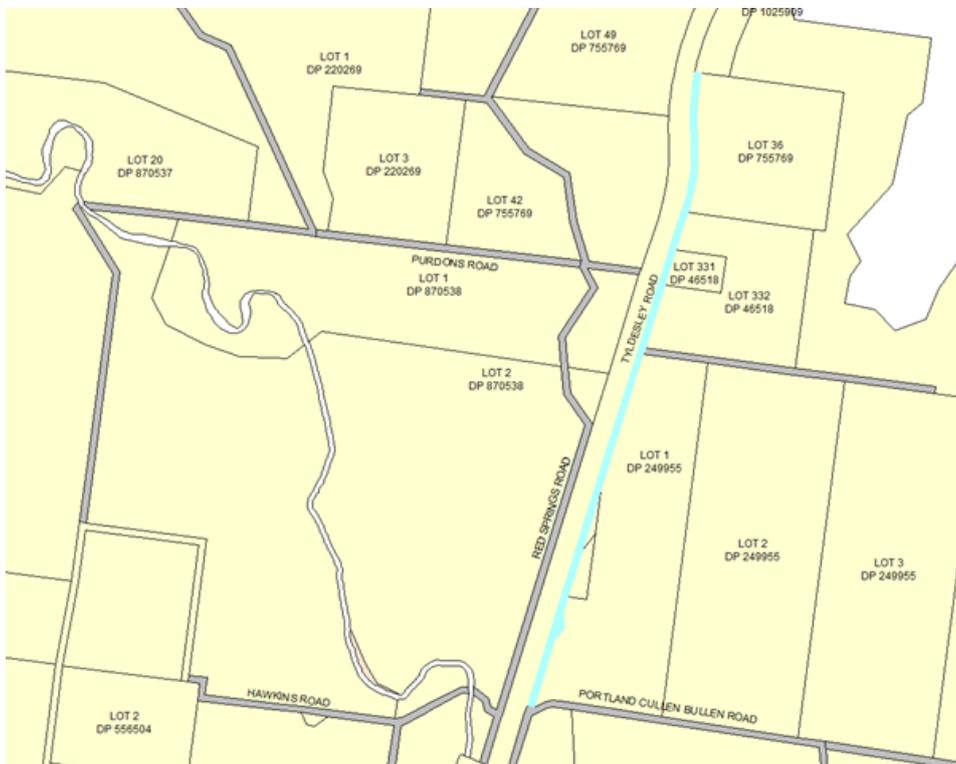
SCHEDULE 1

Parish – Cullen Bullen; County – Roxburgh

Land District – Lithgow; Village of Cullen Bullen

Local Government Area – Lithgow City Council

That part of the Crown Public road known as Tyldesley Road as denoted by blue shading in the diagram below.



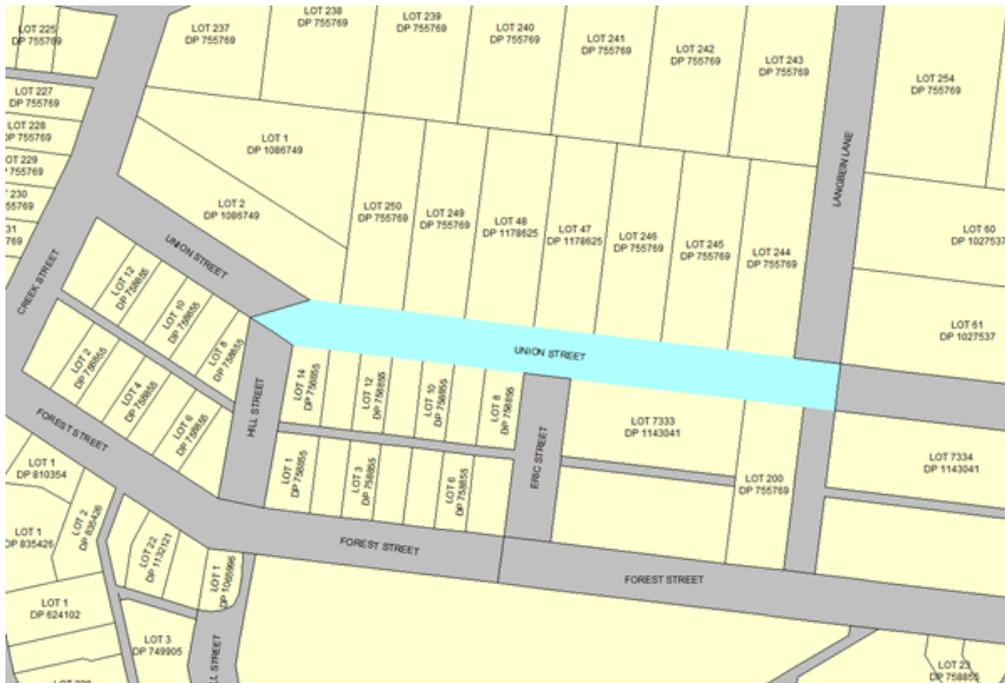
SCHEDULE 2

Parish – Cullen Bullen; County – Roxburgh

Land District – Lithgow; Town of Portland

Local Government Area – Lithgow City Council

That part of the Crown Public road known as Union Street as denoted by blue shading in the diagram below.



SCHEDULE 3

Parish – Bandamora; County – Roxburgh

Land District – Lithgow; Village of Capertee

Local Government Area – Lithgow City Council

That part of the Crown Public road known as Upper Turon Road as denoted by blue shading in the diagram below.



SCHEDULE 4

Parish – Bandamora; County – Roxburgh
Land District – Lithgow; Village of Capertee
Local Government Area – Lithgow City Council

That part of the Crown Public road known as Vincent/Goulburn Lane as denoted by blue shading in the diagram below.



SCHEDULE 5

Parish – Bandamora; County – Roxburgh
Land District – Lithgow; Village of Capertee
Local Government Area – Lithgow City Council

That part of the Crown Public road known as Vincent Street as denoted by blue shading in the diagram below.



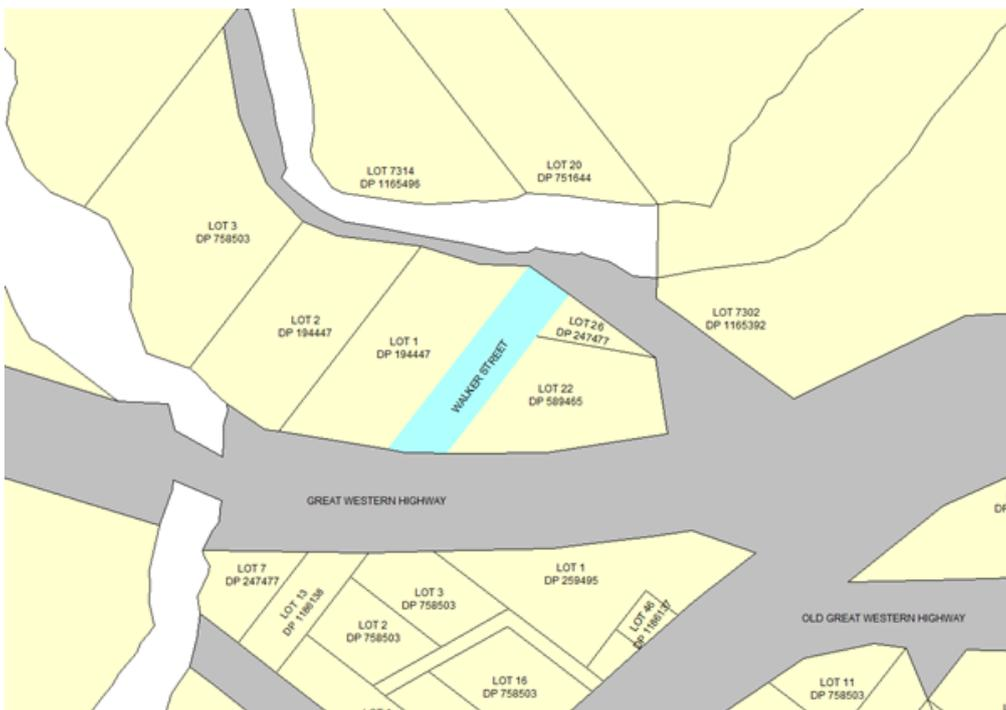
SCHEDULE 6

Parish – Hartley; County – Cook

Land District – Lithgow; Village of Hartley

Local Government Area – Lithgow City Council

That part of the Crown Public road known as Walker Street as denoted by blue shading in the diagram below.



SCHEDULE 7

Roads Authority: Lithgow City Council

Council Ref: Leanne Kearney

File Ref: 18/04318#15; W618094

Reference number:(n2020-885)

ROADS ACT 1993

ORDER

Transfer of Crown Roads to Council

IN pursuance of the provisions of Section 152I, *Roads Act 1993*, the Crown public roads specified in Schedules 1-5 are transferred to the Roads Authority specified in Schedule 6 hereunder, and as from the date of publication of this notice, the roads specified in Schedules 1 – 5 cease to be Crown public roads.

The Hon Melinda Pavey, MP
Minister for Water, Property & Housing

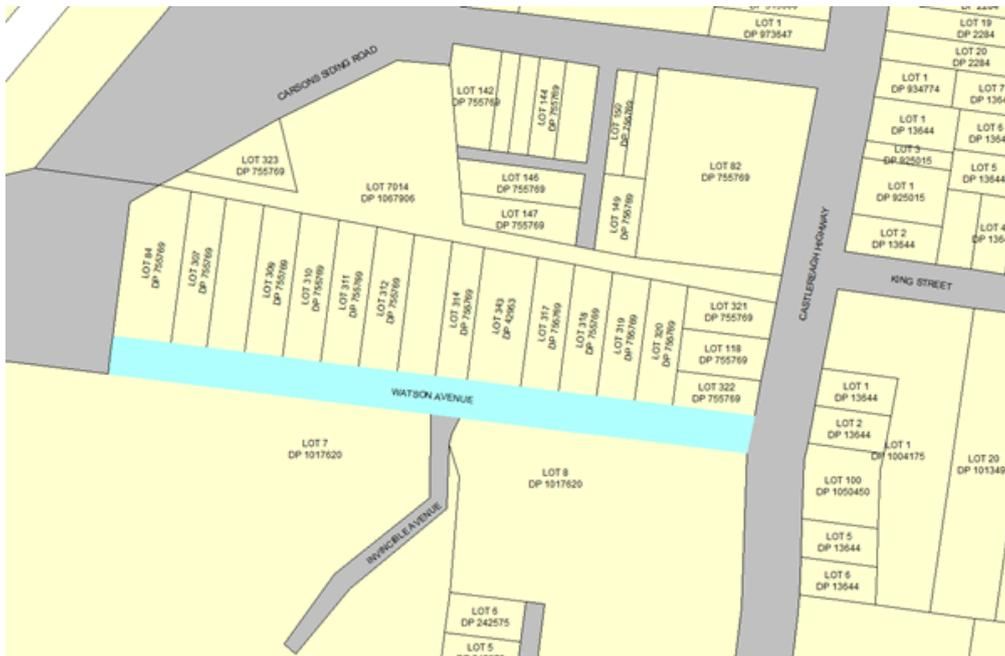
SCHEDULE 1

Parish – Cullen Bullen; County – Roxburgh

Land District – Lithgow; Village of Cullen Bullen

Local Government Area – Lithgow City Council

That part of the Crown Public road known as Watson Avenue as denoted by blue shading in the diagram below.



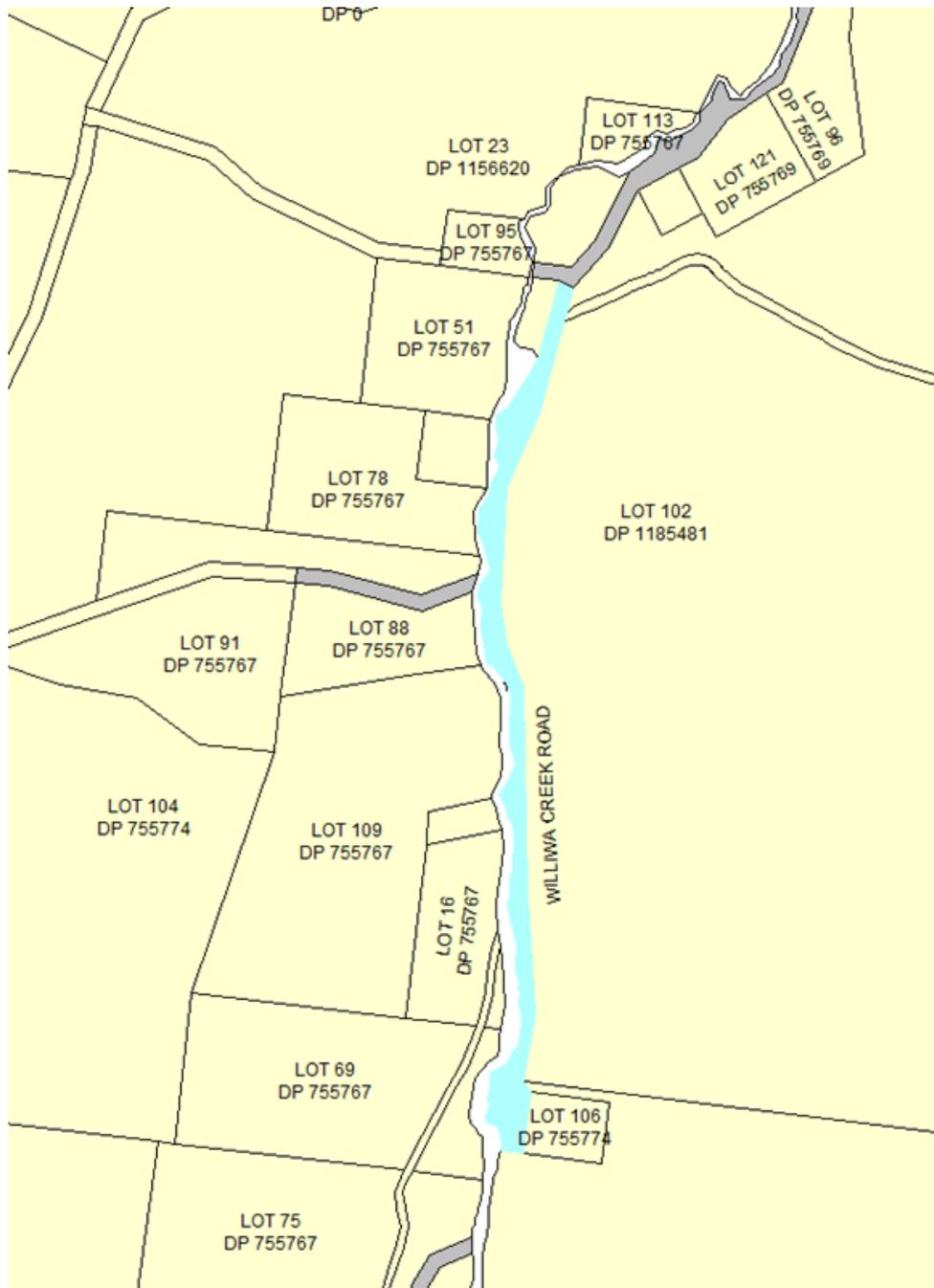
SCHEDULE 2

Parish – Cullen Bullen; County – Roxburgh

Land District – Lithgow; Town of Portland

Local Government Area – Lithgow City Council

That part of the Crown Public road known as Williwa Creek Road as denoted by blue shading in the diagram below.



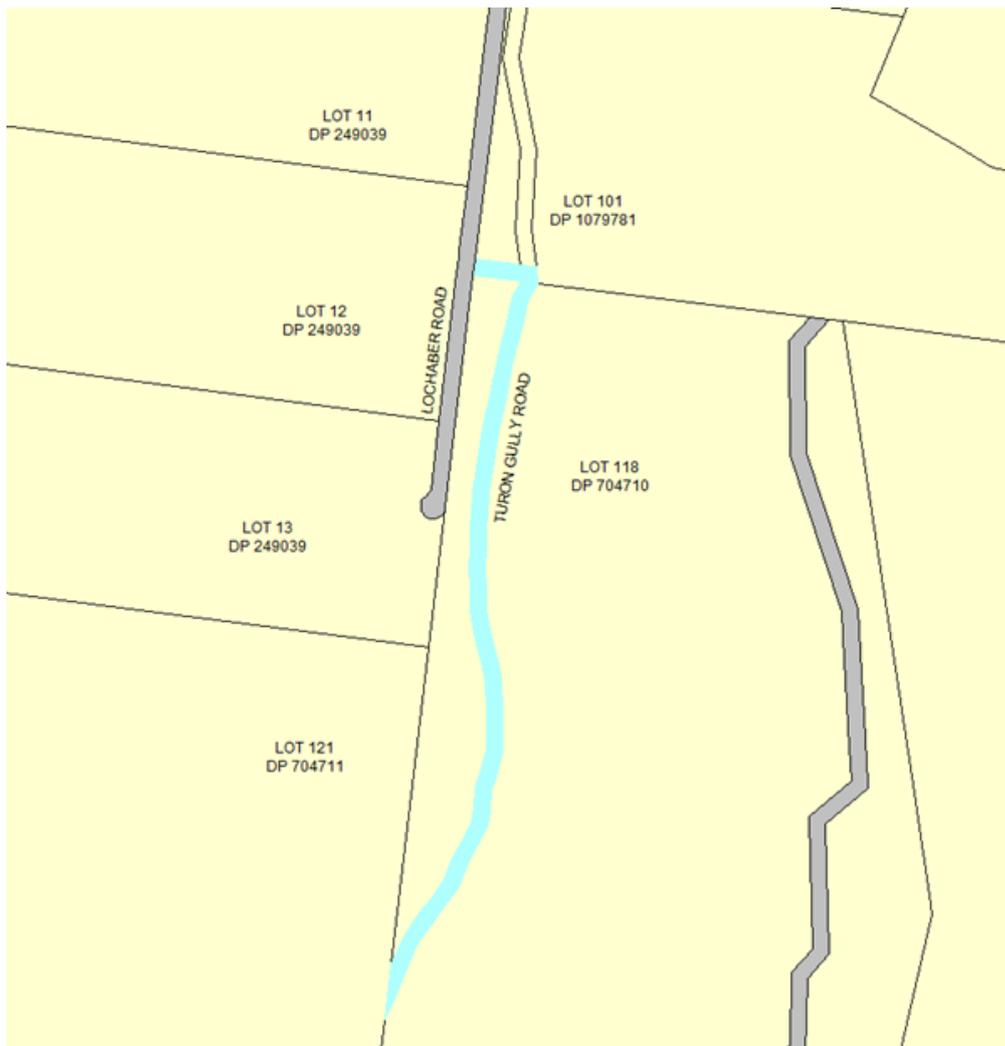
SCHEDULE 3

Parish – Cullen Bullen; County – Roxburgh

Land District – Lithgow; Town of Portland

Local Government Area – Lithgow City Council

That part of the Crown Public road known as Quarry Road as denoted by blue shading in the diagram below.



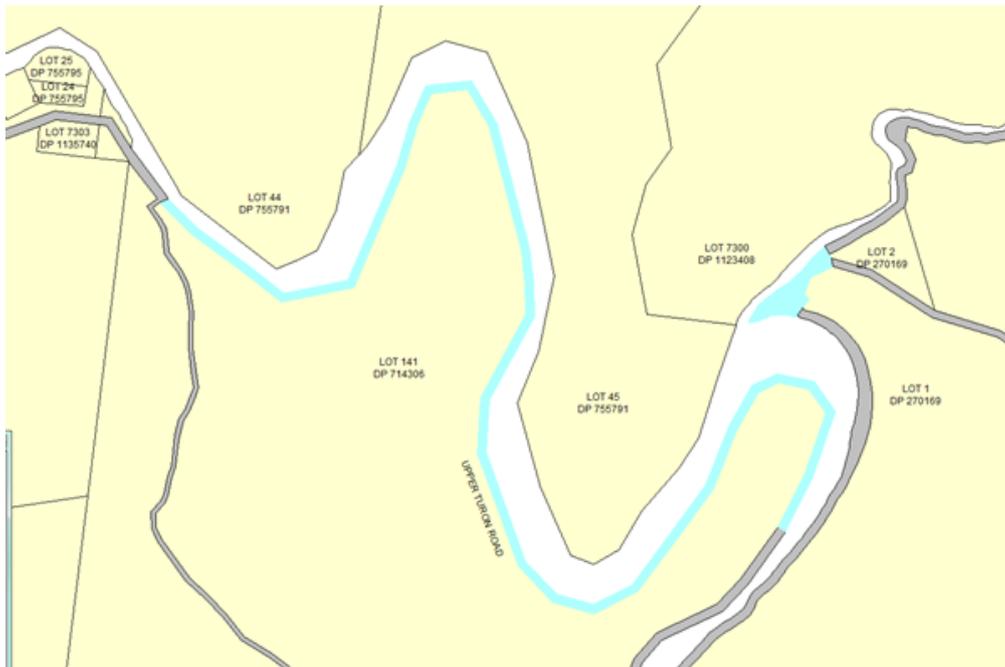
SCHEDULE 5

Parish – Turon; County – Roxburgh

Land District – Lithgow; Village of Palmers Oaky

Local Government Area – Lithgow City Council

That part of the Crown Public road known as Upper Turon Road as denoted by blue shading in the diagram below.



SCHEDULE 6

Roads Authority: Lithgow City Council

Council Ref: Leanne Kearney

File Ref: 18/04318#16; W618111

Reference number:(n2020-886)

NOTIFICATION OF DISPOSAL OF A CROWN ROAD

Section 152B Roads Act 1993

The road hereunder described has been disposed of under section 152B of the *Roads Act 1993*. In accordance with section 152H of that Act, the road comprised therein has ceased to be a Crown road and the rights of passage and access that previously existed in relation to the road are extinguished. Upon disposal, title to the land, comprising the former Crown road, is transferred to freehold.

The Hon Melinda Pavey, MP
Minister for Water, Property & Housing

DESCRIPTION

Parishes – Wangamong, Narrow Plains; County – Denison

Land District – Corowa; LGA – Federation

Road Disposed: Lots 1-4 DP 1259559

File No: 19/08016

DESCRIPTION

Parish – Nowra; County – St Vincent

Land District – Nowra; LGA – Shoalhaven

Road Disposed: Lot 1 DP 1257545

File No: 18/07260

Reference number:(n2020-887)

ERRATUM

IN the Government Gazette No. 117 of 16 December 2016, folios 3696 – 3699 inclusive under the heading “Addition to a Western Lands Lease”, the reference in Column 2 to the following folio ID in Column 2 of the

Schedule below for the Western Lands Leases in Column 1 of the Schedule below should have read as shown in Column 3 of the Schedule below.

Schedule

Column 1 Western Lands Lease	Column 2 Folio ID	Column 3 Folio ID
2549	700/761206	700/761206 5014/769188
2558	577/761585	577/761585 6373/761929
2911	6460/761931	6460/761931 6459/763936
2930	976/762175	976/762175 3796/766209
3165	1079/762383	1079/762383 4305/764154
4214	2028/763937	2028/763937 2135/764024
4418	2247/764506	2247/764506 3788/766201
7907	3889/766362	3889/766362 243/767601
13652	5159/720987	5159/720987 4914/40034 5154/720985 5155/720985

File Reference: 08/2056

Reference number:(n2020-888)

ROADS ACT 1993

ORDER

Transfer of Crown Road to a Council

In pursuance of the provisions of Section 152I of the *Roads Act 1993*, the Crown road specified in Schedule 1 is transferred to the roads authority specified in Schedule 2 hereunder as from the date of publication of this notice and as from that date the road specified in Schedule 1 ceases to be a Crown road.

The Hon Melinda Pavey, MP
Minister for Water, Property and Housing

SCHEDULE 1

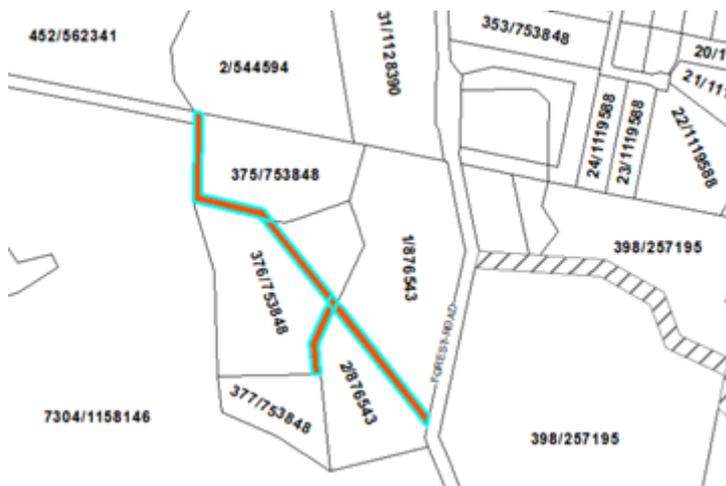
Parish: Tamworth

County: Inglis

Land District: Tamworth

LGA: Tamworth Regional Council

DESCRIPTION: Transfer of road to Tamworth Regional Council located wholly within Councils landfill site located at 123 Forest Road North Tamworth being Lots 375, 376, 388 in DP 753848 and Lot 1 in DP 876543 and Lot 2 in DP 544594.
as shown on diagram below in red.



SCHEDULE 2

Roads Authority: Tamworth Regional Council
 Council’s Ref: ml/KR/LF32023
 DoI-Lands & Water Ref: 20/01830

Reference number:(n2020-889)

CROWN LAND MANAGEMENT ACT 2016

APPOINTMENT OF STATUTORY LAND MANAGER BOARD MEMBERS

Pursuant to clause 4(1) of Schedule 5 to the *Crown Land Management Act 2016*, the persons specified in Column 1 of the Schedule hereunder are appointed, for the terms of office specified in that Column, as board members for the statutory land manager specified opposite in Column 2, which has been appointed as Crown land manager of the land referred to in Column 3 of the Schedule.

It is a condition of the appointment that the board member must comply with the Department of Industry *Crown reserve code of conduct: For non-council Crown land managers and commons trusts* (as may be amended or replaced from time to time).

The Hon Melinda Pavey, MP
 Minister for Water, Property & Housing

Schedule

Column 1	Column 2	Column 3
Keith Charles Smith (re-appointment) Theresa Ann Dennis (new member) Maurice Wayne Olsen (re-appointment)	Walgett Pistol Club Reserve Land Manager	Reserve No. 120034 Public Purpose: non-profit making organisations Notified: 31 July 1987 File Reference: DB87R114

For a term commencing the date of this notice and expiring 2nd April 2025.

Reference number:(n2020-890)

CROWN LAND MANAGEMENT ACT 2016

APPOINTMENT OF STATUTORY LAND MANAGER BOARD MEMBERS

Pursuant to clause 4(1) of Schedule 5 to the *Crown Land Management Act 2016*, the persons specified in Column 1 of the Schedule hereunder are appointed, for the terms of office specified in that Column, as board members for the statutory land manager specified opposite in Column 2, which has been appointed as Crown land manager of the land referred to in Column 3 of the Schedule.

It is a condition of the appointment that the board member must comply with the Department of Industry *Crown reserve code of conduct: For non-council Crown land managers and commons trusts* (as may be amended or replaced from time to time).

The Hon Melinda Pavey, MP
Minister for Water, Property & Housing

Schedule

Column 1	Column 2	Column 3
Brett Faulder (re-appointment)	Tumorrana Recreation Reserve And Public Hall Land Manager	Reserve No. 86686 Public Purpose: public hall, public recreation Notified: 11 April 1968
Anna Therese Worldon (re-appointment)		
Jason Dwayne Dunkerton (new member)		File Reference: WA81R16-02
Grant William Dunkerton (re-appointment)		

For a term commencing the date of this notice and expiring 2nd April 2025.

Reference number:(n2020-891)

NOTIFICATION OF CLOSING OF A ROAD

In pursuance of section 37 of the *Roads Act 1993* the road hereunder described is closed. The lands comprised therein cease to be public road and the rights of passage and access that previously existed in relation to the road are extinguished. Upon closing, title to the land, comprising the former public road, vests in the body specified in the Schedule hereunder.

The Hon Melinda Pavey, MP
Minister for Water, Property & Housing

DESCRIPTION

*Parish – Sofala; County - Roxburgh
Land District - Bathurst; LGA – Bathurst Regional*

Road Closed: Lot 1 DP 1261395

File No: 19/06070

SCHEDULE

On closing, the land within Lot 1 will remain vested in The State of New South Wales as Crown land.

Reference number:(n2020-892)

CROWN LAND MANAGEMENT ACT 2016

ADDITION TO RESERVED CROWN LAND

Pursuant to section 2.9 of the *Crown Land Management Act 2016*, the Crown land specified in Column 1 of the following Schedule is added to the reserved land specified opposite in Column 2 of the Schedule.

The Hon Melinda Pavey, MP
Minister for Water, Property & Housing

Schedule

Column 1	Column 2
Land District: Bathurst	Reserve No. 11705
Local Government Area: Bathurst Regional Council	Public Purpose: public buildings
Locality: Wattle Flat	Notified: 28 June 1890

Column 1

Lot 1 DP 1261395 Parish Sofala County Roxburgh

Area: about 4999 square metres

File Reference: 16/06476

Note: Part reserve managed by Wattle Flat Heritage Lands Land Manager

Column 2

Part Lot: Lot 2 DP 1107301 Parish Sofala County Roxburgh

New Area: about 7678 square metres

Reference number:(n2020-893)

CROWN LAND MANAGEMENT ACT 2016

APPOINTMENT OF STATUTORY LAND MANAGER BOARD MEMBERS

Pursuant to clause 4(1) of Schedule 5 to the *Crown Land Management Act 2016*, the persons specified in Column 1 of the Schedule hereunder are appointed, for the terms of office specified in that Column, as board members for the statutory land manager specified opposite in Column 2, which has been appointed as Crown land manager of the land referred to in Column 3 of the Schedule.

It is a condition of the appointment that the board member must comply with the Department of Industry *Crown reserve code of conduct: For non-council Crown land managers and commons trusts* (as may be amended or replaced from time to time).

The Hon Melinda Pavey, MP
Minister for Water, Property & Housing

Schedule

Column 1

Timothy Alexander Wright (re-appointment)

Emma Marr (new member)

Wayne John Hughes (re-appointment)

Kylie Anne Reeves (re-appointment)

Barry David Cox (re-appointment)

Column 2

Gooloogong Memorial Hall Land Manager

Column 3

Dedication No. 590022
Public Purpose: war memorial (hall site)
Notified: 1 October 1954

File Reference: OE79R34-002

For a term commencing the date of this notice and expiring 2nd April 2025.

Schedule

Column 1

Matthew Robert McDonald (re-appointment)

Glenn Raymond Campbell (re-appointment)

Reginald Edgar Boyd (re-appointment)

Rodney Wayne Campbell (re-appointment)

Frederick Guy Hoolihan (new member)

Column 2

Hampton Park Reserve Land Manager

Column 3

Public Park No. 590012
Public Purpose: park
Notified: 16 July 1904

File Reference: OE81R14-005

Column 1

For a term commencing the date of this notice and expiring 2nd April 2025.

Column 2

Column 3

Reference number:(n2020-894)

CROWN LAND MANAGEMENT ACT 2016

ALLOCATION OF RESPONSIBILITIES BETWEEN MULTIPLE CROWN LAND MANAGERS

Pursuant to section 3.14 of the *Crown Land Management Act 2016*, the persons referred to in Column 1 of Schedule 1 are appointed as Crown land manager of the Crown land specified in Column 3 of the Schedule being part of the Crown land referred to in Column 2 of the Schedule.

The Hon Melinda Pavey, MP
Minister for Water, Property & Housing

Schedule

Column 1

Wattle Flat Heritage Lands Land Manager

Column 2

Land District: Bathurst
Local Government Area: Bathurst Regional Council
Locality: Wattle Flat

Column 3

Part Reserve No. 11705
Public Purpose: public buildings
Notified: 28 June 1890

Whole Lot: Lot 1 DP 1261395
Parish Sofala County Roxburgh

File Reference: 16/06476

Reference number:(n2020-895)

APPOINTMENT OF CROWN LAND MANAGER

Pursuant to clause 3.3 of Part 3 to the *Crown Land Management Act 2016*, the persons specified in Column 1 of the Schedule hereunder are appointed, for the terms of office specified in that Column, as Crown land manager of the land referred to in Column 2 of the Schedule.

It is a condition of the appointment that the performance of duties as Crown land manager must be in compliance with the code of conduct adopted under section 440 of the *Local Government Act 1993*.

The Hon. Robert Stokes, MP
Minister for Planning and Public Spaces

Schedule

Column 1	Column 2
<p>The Council of the City of Sydney ABN 22 636 550 790</p> <p>For a term commencing the date of this notice</p>	<p>Reserve No. 96178 Public Purpose: public recreation Notified: 30 Jul 1982</p> <p>Reserve No. 88997 Public Purpose: public recreation Notified: 31 Aug 1973</p> <p>Reserve No. 100039 Public Purpose: public recreation Notified: 20 Feb 1987</p> <p>File Reference: 20/01209</p>

Reference number:(n2020-896)

DISSOLUTION OF STATUTORY LAND MANAGERS

Pursuant to clause 34(1) of Schedule 5 of the *Crown Land Management Act 2016*, the statutory land manager specified in Column 1 of the Schedule hereunder, which was established in respect of the reserve specified opposite thereto in Column 2 of the Schedule, is dissolved.

The Hon Melinda Pavey, MP
Minister for Lands and Forestry

Schedule

Column 1	Column 2
Bulga Scouts (R91290) Reserve Land Manager	Reserve No. 91290 Public Purpose: boy scouts Notified: 26 January 1979
Note: All assets, rights and liabilities of this statutory land manager are transferred to the Bulga Milbrodale Progress Association Incorporated on dissolution.	File Reference: MD80R22

Reference number:(n2020-897)

APPOINTMENT OF CROWN LAND MANAGER

Pursuant to clause 3.3 of Part 3 to the *Crown Land Management Act 2016*, the persons specified in Column 1 of the Schedule hereunder are appointed, for the terms of office specified in that Column, as Crown land manager of the land referred to in Column 2 of the Schedule.

It is a condition of the appointment that the employees, contractors, volunteers and board members of the appointed organisation specified in Column 1 must comply with the Department of Industry *Crown reserve code of conduct: for non-council Crown land managers and commons trusts* (as may be amended or replaced from time to time) when performing duties as Crown land manager.

The Hon Melinda Pavey, MP
Minister for Water, Property and Housing

Schedule

Column 1	Column 2
Bulga Milbrodale Progress Association Incorporated Incorporation registration number Y1939006	Reserve No. 91290 Public Purpose: boy scouts Notified: 26 January 1979
For a term commencing the date of this notice.	File Reference: MD80R22

Reference number:(n2020-898)

CROWN LAND MANAGEMENT ACT 2016

APPOINTMENT OF STATUTORY LAND MANAGER BOARD MEMBERS

Pursuant to clause 4(1) of Schedule 5 to the *Crown Land Management Act 2016*, the persons specified in Column 1 of the Schedule hereunder are appointed, for the terms of office specified in that Column, as board members for the statutory land manager specified opposite in Column 2, which has been appointed as Crown land manager of the land referred to in Column 3 of the Schedule.

It is a condition of the appointment that the board member must comply with the Department of Industry *Crown reserve code of conduct: For non-council Crown land managers and commons trusts* (as may be amended or replaced from time to time).

The Hon Melinda Pavey, MP
Minister for Water, Property & Housing

Schedule

Column 1	Column 2	Column 3
John Edward Powell (new member)	Wyrallah Flood Refuge Reserve Land Manager	Reserve No. 53248 Public Purpose: refuge in time of flood Notified: 4 April 1919
For a term commencing the date of this notice and expiring 12th March 2025.		File Reference: GF80R232-002

Reference number:(n2020-899)

CROWN LAND MANAGEMENT ACT 2016

APPOINTMENT OF STATUTORY LAND MANAGER BOARD MEMBERS

Pursuant to clause 4(1) of Schedule 5 to the *Crown Land Management Act 2016*, the persons specified in Column 1 of the Schedule hereunder are appointed, for the terms of office specified in that Column, as board members for the statutory land manager specified opposite in Column 2, which has been appointed as Crown land manager of the land referred to in Column 3 of the Schedule.

It is a condition of the appointment that the board member must comply with the Department of Industry *Crown reserve code of conduct: For non-council Crown land managers and commons trusts* (as may be amended or replaced from time to time).

The Hon Melinda Pavey, MP
Minister for Water, Property & Housing

Schedule

Column 1	Column 2	Column 3
Leslie Ross Hyde (re-appointment) David Allan Knox (re-appointment) Robert Charles Trengove (re- appointment) Albert Henry Houghton (re- appointment)	Koorawatha Showground Land Manager	Reserve No. 30102 Public Purpose: public recreation Notified: 28 October 1899
		File Reference: GB80R209-002

For a term commencing the date of
this notice and expiring 2nd April
2025.

Reference number:(n2020-900)

CROWN LAND MANAGEMENT ACT 2016

APPOINTMENT OF STATUTORY LAND MANAGER BOARD MEMBERS

Pursuant to clause 4(1) of Schedule 5 to the *Crown Land Management Act 2016*, the persons specified in Column 1 of the Schedule hereunder are appointed, for the terms of office specified in that Column, as board members for the statutory land manager specified opposite in Column 2, which has been appointed as Crown land manager of the land referred to in Column 3 of the Schedule.

It is a condition of the appointment that the board member must comply with the Department of Industry *Crown reserve code of conduct: For non-council Crown land managers and commons trusts* (as may be amended or replaced from time to time).

The Hon Melinda Pavey, MP
Minister for Water, Property & Housing

Schedule

Column 1	Column 2	Column 3
Jennifer Rae Halden (new member)	Cooyal Park (R120102) Reserve	Reserve No. 120102
Robert John Hollow (re-appointment)	Land Manager	Public Purpose: community purposes, public recreation
Karen Maree Wilkinson (re-appointment)		Notified: 17 November 1995
Jason Mark Kurtz (new member)		File Reference: 13/11004
Joyce Mildred Purtle (re-appointment)		
The person for the time being holding the office of President, Cooyal Hall Association (ex-officio member)		
Ian Christopher Kurtz (re-appointment)		

For a term commencing the date of this notice expiring 2nd April 2025.

Reference number:(n2020-901)

APPOINTMENT OF ADMINISTRATOR TO MANAGE A COMMON TRUST

Pursuant to section 48, *Commons Management Act 1989*, the person specified in Column 1 of the Schedule hereunder, is appointed as administrator for the term also specified in Column 1, of the trust specified opposite hereto in Column 2, which is trustee of the common referred to in Column 3 of the Schedule.

The Hon Melinda Pavey, MP
Minister for Water, Property & Housing

Schedule

Column 1	Column 2	Column 3
Leasa Hutchins	Stuart Town Common Trust	Reserve: 16849
		Public Purpose: temporary common
		Notified: 10 December 1892
		File Reference: DB00R34-002

For a term commencing the day of this notice and expiring 3 September 2020.

Reference number:(n2020-902)

DISSOLUTION OF STATUTORY LAND MANAGERS

Pursuant to clause 34(1) of Schedule 5 of the *Crown Land Management Act 2016*, the statutory land manager specified in Column 1 of the Schedule hereunder, which was established in respect of the reserve specified opposite thereto in Column 2 of the Schedule, is dissolved.

The Hon Melinda Pavey, MP
Minister for Water, Property and Housing

Schedule

Column 1	Column 2
Inverell Pioneer Village Reserve Land Manager Note: All assets, rights and liabilities of this statutory land manager are transferred to the Inverell Pioneer Village Incorporated on dissolution.	Reserve No. 87505 Public Purpose: museum Notified: 14 November 1969 File Reference: AE81R91

Reference number:(n2020-903)

APPOINTMENT OF CROWN LAND MANAGER

Pursuant to clause 3.3 of Part 3 to the *Crown Land Management Act 2016*, the persons specified in Column 1 of the Schedule hereunder are appointed, for the terms of office specified in that Column, as Crown land manager of the land referred to in Column 2 of the Schedule.

It is a condition of the appointment that the employees, contractors, volunteers and board members of the appointed organisation specified in Column 1 must comply with the Department of Industry *Crown reserve code of conduct: for non-council Crown land managers and commons trusts* (as may be amended or replaced from time to time) when performing duties as Crown land manager.

The Hon Melinda Pavey, MP
Minister for Water, Property and Housing

Schedule

Column 1	Column 2
Inverell Pioneer Village Incorporated For a term commencing the date of this notice.	Reserve No. 87505 Public Purpose: museum Notified: 14 November 1969 File Reference: AE81R91

Reference number:(n2020-904)

BC - DUBBO

CROWN LAND MANAGEMENT ACT 2016

NOTICE - CROWN LAND TO BE USED OR OCCUPIED FOR OTHER PURPOSE UNDER S 2.18(2)(b)

Pursuant to section 2.18(2)(b) of the Crown Land Management Act 2016, the Crown land specified in Column 2 of the following Schedule is proposed to be used or occupied under a relevant interest granted for the purpose(s) specified in Column 1 of the following Schedule.

The Hon Melinda Pavey, MP
Minister for Water, Property & Housing

Column 1	Column 2
access (relevant interest - Licence 614434)	Reserve No. 751122 Public Purpose: future public requirements Notified: 29 June 2007 File Reference: 19/10101
access (relevant interest - Licence 613162) communication facilities (relevant interest - Licence 613162)	Reserve No. 83108 Public Purpose: horticultural research station (additional) Notified: 30 March 1961 File Reference: 08/6163
pipeline (relevant interest - Licence 610857) tank (relevant interest - Licence 610857) grazing (relevant interest - Licence 610857)	Reserve No. 24160 Public Purpose: quarry Notified: 16 May 1896 File Reference: 19/07467
communication facilities (relevant interest - Licence 617530) access (relevant interest - Licence 617530)	Reserve No. 8628 Public Purpose: trigonometrical purposes Notified: 23 February 1889 File Reference: MN04H213
jetty (relevant interest - Licence 613836)	Reserve No. 1011748 Public Purpose: access and public requirements, rural services, tourism purposes and environmental and heritage conservation Notified: 18 August 2006 File Reference: 10/05456
walkway (relevant interest - Licence 616479) jetty (relevant interest - Licence 616479) seawall (relevant interest - Licence 605124) reclamation (relevant interest - Licence 605124) jetty (relevant interest - Licence 605124) jetty (relevant interest - Licence 613836) site investigation	Reserve No. 56146 Public Purpose: generally Notified: 11 May 1923 File Reference: 13/09291

(relevant interest - Licence 608411)
reclamation
(relevant interest - Licence 613251)
seawall
(relevant interest - Licence 613251)
ramp
(relevant interest - Licence 613251)
pontoon
(relevant interest - Licence 613251)
concrete ramp
(relevant interest - Licence 613251)
jetty
(relevant interest - Licence 613251)
berthing area
(relevant interest - Licence 613251)

Column 1

walkway
(relevant interest - Licence 616479)
jetty
(relevant interest - Licence 616479)
seawall
(relevant interest - Licence 605124)
reclamation
(relevant interest - Licence 605124)
jetty
(relevant interest - Licence 613836)
jetty
(relevant interest - Licence 605124)
site investigation
(relevant interest - Licence 608411)
seawall
(relevant interest - Licence 613251)
reclamation
(relevant interest - Licence 613251)
ramp
(relevant interest - Licence 613251)
pontoon
(relevant interest - Licence 613251)
jetty
(relevant interest - Licence 613251)
concrete ramp
(relevant interest - Licence 613251)
berthing area
(relevant interest - Licence 613251)

Schedule

Column 2

Reserve No. 1011268
Public Purpose: future public requirements
Notified: 3 February 2006
File Reference: 13/09290

Reference number:(n2020-905)

BC - DUBBO

CROWN LAND MANAGEMENT ACT 2016

NOTICE - CROWN LAND TO BE USED OR OCCUPIED FOR OTHER PURPOSE UNDER S 2.18(2)(b)

Pursuant to section 2.18(2)(b) of the Crown Land Management Act 2016, the Crown land specified in Column 2 of the following Schedule is proposed to be used or occupied under a relevant interest granted for the purpose(s) specified in Column 1 of the following Schedule.

The Hon Melinda Pavey, MP
Minister for Water, Property & Housing

Column 1

coastal protection works
(relevant interest - Licence 613478)
dredging
(relevant interest - Licence 613478)
environmental rehabilitation
(relevant interest - Licence 613478)
extraction of sand
(relevant interest - Licence 613478)

Schedule**Column 2**

Reserve No. 1011788
Public Purpose: access and public requirements, tourism purposes
and environmental and heritage conservation
Notified: 7 July 2006
File Reference: 19/09344

Column 1

tree planting
(relevant interest - Licence 601259)

Schedule**Column 2**

Reserve No. 66711
Public Purpose: shelter
Notified: 30 April 1937
File Reference: WL95H0161-1

Column 1

tree planting
(relevant interest - Licence 601259)

Schedule**Column 2**

Reserve No. 8
Public Purpose: forest
Notified: 18 November 1885
File Reference: WL95H0161-1

Column 1

bore site
(relevant interest - Licence 612545)
dam
(relevant interest - Licence 612545)
pipeline
(relevant interest - Licence 612545)

Schedule**Column 2**

Reserve No. 1013830
Public Purpose: future public requirements
Notified: 29 June 2007
File Reference: 19/08473

Column 1

dugout
(relevant interest - Licence 605527)

Schedule**Column 2**

Reserve No. 1013834
Public Purpose: future public requirements
Notified: 29 June 2007
File Reference: 19/02903

Column 1

water supply
(relevant interest - Licence 608248)
access
(relevant interest - Licence 608248)

Schedule**Column 2**

Reserve No. 1517
Public Purpose: camping, water
Notified: 9 January 1882
File Reference: 19/05101

Column 1

water supply

Schedule**Column 2**

Reserve No. 2050

(relevant interest - Licence 608248)
access
(relevant interest - Licence 608248)

Public Purpose: travelling stock
Notified: 26 May 1884
File Reference: 19/05101

Column 1
water supply
(relevant interest - Licence 608248)
access
(relevant interest - Licence 608248)

Schedule
Column 2
Reserve No. 2156
Public Purpose: camping, crossing place
Notified: 25 October 1880
File Reference: 19/05101

Column 1
water supply
(relevant interest - Licence 608248)
access
(relevant interest - Licence 608248)

Schedule
Column 2
Reserve No. 8107
Public Purpose: camping
Notified: 22 December 1888
File Reference: 19/05101

Column 1
water supply
(relevant interest - Licence 608248)
access
(relevant interest - Licence 608248)

Schedule
Column 2
Reserve No. 8112
Public Purpose: camping
Notified: 22 December 1888
File Reference: 19/05101

Column 1
water supply
(relevant interest - Licence 608248)
access
(relevant interest - Licence 608248)

Schedule
Column 2
Reserve No. 8113
Public Purpose: camping
Notified: 22 December 1888
File Reference: 19/05101

Column 1
access
(relevant interest - Licence 608248)
water supply
(relevant interest - Licence 608248)

Schedule
Column 2
Reserve No. 8868
Public Purpose: camping
Notified: 12 October 1889
File Reference: 19/05101

Column 1
water supply
(relevant interest - Licence 608248)
access
(relevant interest - Licence 608248)

Schedule
Column 2
Reserve No. 37355
Public Purpose: travelling stock
Notified: 12 March 1904
File Reference: 19/05101

Column 1
water supply
(relevant interest - Licence 608248)
access
(relevant interest - Licence 608248)

Schedule
Column 2
Reserve No. 39225
Public Purpose: camping, travelling stock
Notified: 27 May 1905
File Reference: 19/05101

Column 1
access
(relevant interest - Licence 608248)
water supply
(relevant interest - Licence 608248)

Schedule
Column 2
Reserve No. 54826
Public Purpose: travelling stock
Notified: 9 September 1921
File Reference: 19/05101

Column 1

Schedule
Column 2

water supply
(relevant interest - Licence 608248)
access
(relevant interest - Licence 608248)

Reserve No. 57195
Public Purpose: camping, travelling stock, water
Notified: 4 July 1924
File Reference: 19/05101

Column 1
water supply
(relevant interest - Licence 608248)
access
(relevant interest - Licence 608248)

Schedule
Column 2
Reserve No. 57596
Public Purpose: camping, travelling stock
Notified: 14 November 1924
File Reference: 19/05101

Column 1
water supply
(relevant interest - Licence 608248)
access
(relevant interest - Licence 608248)

Schedule
Column 2
Reserve No. 60886
Public Purpose: access
Notified: 18 January 1929
File Reference: 19/05101

Column 1
water supply
(relevant interest - Licence 608248)
access
(relevant interest - Licence 608248)

Schedule
Column 2
Reserve No. 94529
Public Purpose: access
Notified: 6 April 1981
File Reference: 19/05101

Column 1
dam
(relevant interest - Licence 610334)

Schedule
Column 2
Reserve No. 95236
Public Purpose: future public requirements
Notified: 12 June 1981
File Reference: 19/06670

Column 1
water supply
(relevant interest - Licence 608248)
access
(relevant interest - Licence 608248)

Schedule
Column 2
Reserve No. 96179
Public Purpose: public recreation, travelling stock
Notified: 30 July 1982
File Reference: 19/05101

Column 1
water supply
(relevant interest - Licence 608248)
access
(relevant interest - Licence 608248)

Schedule
Column 2
Reserve No. 96935
Public Purpose: access
Notified: 2 September 1983
File Reference: 19/05101

Column 1
dam
(relevant interest - Licence 610334)

Schedule
Column 2
Reserve No. 750418
Public Purpose: future public requirements
Notified: 29 June 2007
File Reference: 19/06670

Column 1
water supply
(relevant interest - Licence 608248)
access
(relevant interest - 608248)

Schedule
Column 2
Reserve No. 752093
Public Purpose: future public requirements
Notified: 29 June 2007
File Reference: 19/05101

Column 1

pipeline
(relevant interest - Licence 547232)
pump site
(relevant interest - Licence 547232)

Schedule

Column 2

Reserve No. 80205
Public Purpose: rifle range
Notified: 6 December 1957
File Reference: 15/01648

Column 1

pipeline
(relevant interest - Licence 547232)

Schedule

Column 2

Reserve No. 90662
Public Purpose: future public requirements
Notified: 18 April 1975
File Reference: 15/01648

Column 1

pipeline
(relevant interest - Licence 547232)

Schedule

Column 2

Reserve No. 751252
Public Purpose: future public requirements
Notified: 29 June 2007
File Reference: 15/01648

Column 1

pipeline
(relevant interest - Licence 547232)

Schedule

Column 2

Reserve No. 1038108
Public Purpose: public recreation
Notified: 14 March 2014
File Reference: 15/01648

Column 1

grazing
(relevant interest - Licence 611223)

Schedule

Column 2

Reserve No. 69800
Public Purpose: quarantine
Notified: 10 January 1941
File Reference: 19/07470

Column 1

jetty
(relevant interest - Licence 608404)
water supply
(relevant interest – Licence 608248)
access
(relevant interest – Licence 608248)
coastal protection works
(relevant interest – Licence 613478)
dredging
(relevant interest – Licence 613478)
environmental rehabilitation
(relevant interest – Licence 613478)
extraction of sand
(relevant interest – Licence 613478)
pipeline
(relevant interest – Licence 547232)

Schedule

Column 2

Reserve No. 56146
Public Purpose: generally
Notified: 11 May 1923
File Reference: 17/02581

Column 1

jetty
(relevant interest - Licence 608404)
water supply
(relevant interest – Licence 608248)
access
(relevant interest – Licence 608248)
coastal protection works
(relevant interest – Licence 613478)

Schedule

Column 2

Reserve No. 1011268
Public Purpose: future public requirements
Notified: 3 February 2006
File Reference: 19/01258

dredging

(relevant interest – Licence 613478)

environmental rehabilitation

(relevant interest – Licence 613478)

extraction of sand

(relevant interest – Licence 613478)

pipeline

(relevant interest – Licence 547232)

Reference number:(n2020-906)

BC - DUBBO

CROWN LAND MANAGEMENT ACT 2016

NOTICE - CROWN LAND TO BE USED OR OCCUPIED FOR OTHER PURPOSE UNDER S 2.18(2)(b)

Pursuant to section 2.18(2)(b) of the Crown Land Management Act 2016, the Crown land specified in Column 2 of the following Schedule is proposed to be used or occupied under a relevant interest granted for the purpose(s) specified in Column 1 of the following Schedule.

The Hon. Robert Stokes, MP
Minister for Planning and Public Spaces

Schedule

Column 1	Column 2
walkway (relevant interest - Metro Licence 610076)	Reserve No. 56146
ramp (relevant interest - Metro Licence 610076)	Public Purpose: generally
ramp (relevant interest - Metro Licence 610076)	Notified: 11 May 1923
swimming enclosure (relevant interest - Metro Licence 610076)	File Reference: 17/02842
pontoon (relevant interest - Metro Licence 610076)	
jetty (relevant interest - Metro Licence 610076)	
jetty (relevant interest - Metro Licence 610076)	
boatshed (relevant interest - Metro Licence 610076)	
berthing area (relevant interest - Metro Licence 610076)	

Schedule

Column 1	Column 2
walkway (relevant interest - Metro Licence 610076)	Reserve No. 1011268
ramp (relevant interest - Metro Licence 610076)	Public Purpose: future public requirements
ramp (relevant interest - Metro Licence 610076)	Notified: 3 February 2006
swimming enclosure (relevant interest - Metro Licence 610076)	File Reference: 17/11497
pontoon (relevant interest - Metro Licence 610076)	
jetty (relevant interest - Metro Licence 610076)	
jetty (relevant interest - Metro Licence 610076)	
boatshed (relevant interest - Metro Licence 610076)	
berthing area (relevant interest - Metro Licence 610076)	

Reference number:(n2020-907)

Other Government Notices

ASSOCIATIONS INCORPORATION ACT 2009

Cancellation of registration pursuant to section 80

TAKE NOTICE that **TUGGERAH LAKES COMMUNITY COLLEGE INCORPORATED (Y0102624)** became registered under the *Corporations Act 2001* as **TUGGERAH LAKES COMMUNITY COLLEGE LIMITED (ACN 638 920 948)**, a company limited by guarantee on 3 March 2020, and accordingly its registration under the *Associations Incorporation Act 2009* is cancelled as of that date.

Robyne Lunney
Delegate of the Commissioner,
NSW Fair Trading
27 March 2020

Reference number:(n2020-908)

ASSOCIATIONS INCORPORATION ACT 2009

Cancellation of registration pursuant to section 80

TAKE NOTICE that **MAITLAND BAPTIST CHURCH CHILD CARE INC (Y1098814)** became registered under the *Corporations Act 2001* as **MAITLAND BAPTIST CHURCH CHILD CARE LIMITED (ACN 639 579 785)**, a company limited by guarantee on 5 March 2020, and accordingly its registration under the *Associations Incorporation Act 2009* is cancelled as of that date.

Megan Green
Delegate of the Commissioner,
NSW Fair Trading
27 March 2020

Reference number:(n2020-909)

ASSOCIATIONS INCORPORATION ACT 2009

Cancellation of registration pursuant to section 80

TAKE NOTICE that **INVERELL DISABILITY SERVICES INCORPORATED (Y0999625)** became registered under the *Corporations Act 2001* as **BRIGHTER ACCESS LTD (ACN 638 432 292)**, a company limited by guarantee, on 20 February 2020, and accordingly its registration under the *Associations Incorporation Act 2009* is cancelled as of that date.

Robyne Lunney
Delegate of the Commissioner,
NSW Fair Trading
31 March 2020

Reference number:(n2020-910)

DISTRICT COURT ACT 1973

District Court of New South Wales

Direction

Pursuant to section 173 of the *District Court Act 1973*, I direct that the District Court shall sit in its criminal jurisdiction at the place and time shown as follows:

Armidale	10.00am	18 January 2021 (5 weeks) Special Fixture In lieu of 1 February 2020 (3 weeks)
----------	---------	--

Dated this 26th day of March 2020

Justice D M Price AM
Chief Judge

Reference number:(n2020-911)

DISTRICT COURT ACT 1973

District Court of New South Wales

Direction

Pursuant to section 32 of the *District Court Act 1973*, I direct that the District Court shall sit in its civil jurisdiction at the place and time shown as follows:-

Griffith 10.00am 6 April 2020 (1 week)
Sittings Cancelled

Dated this 26th day of March 2020.

Justice D Price AM
Chief Judge

Reference number:(n2020-912)

GAS AND ELECTRICITY (CONSUMER SAFETY) ACT 2017

Order under Section 8(3)

WHERE a model of household kitchen machine is compliant to *AS/NZS 60335.2.14:2013*, and is also compliant to *AS/NZS 60335.2.14:2017* except for clauses 10 and 11;

then a person who sells such a kitchen machine is, by this order, exempt from the operation of section 8(2)(b)(i) of the Act.

This Order expires 30 June 2021.

RON KEELTY
Director Testing Services
Signed this 1st day of April 2020

Reference number:(n2020-913)

GEOGRAPHICAL NAMES ACT 1966

Notice of proposal to create a new suburb
in the Blacktown City Council Area

PURSUANT to the provisions of section 8 of the *Geographical Names Act 1966*, the Geographical Names Board hereby notifies that it proposes to amend the suburb boundaries of Schofields and Quakers Hill to create a new suburb named Nirimba Fields.

Details of this proposal, including map GNB3725-6-A showing the proposed suburb boundary amendment, may be viewed and submissions lodged on the Geographical Names Board website at www.gnb.nsw.gov.au from 1 April 2020 to 1 May 2020. Alternatively email submissions may be lodged with the Secretary, Geographical Names Board, ss-gnb@customerservice.nsw.gov.au.

In accordance with section 9 of the *Geographical Names Act 1966* all submissions lodged may be subject to a Government Information (Public Access) application and may be viewed by a third party to assist the Board in considering this proposal.

Narelle Underwood
Chair
Geographical Names Board
PO Box 143
BATHURST NSW 2795

Reference number:(n2020-914)

GEOGRAPHICAL NAMES ACT 1966

PURSUANT to the provisions of Section 10 of the *Geographical Names Act 1966*, the Geographical Names Board has this day assigned the name listed hereunder as a geographical name.

Silverwater Reach for a section of Berowra Creek, south of Dusthole Bay, in the suburb of Berowra Waters, Hornsby Local Government Area.

The position and extent for this feature is recorded and shown within the Geographical Names Register of New South Wales. This information can be accessed through the Board's website at www.gnb.nsw.gov.au

NARELLE UNDERWOOD
Chair
Geographical Names Board
PO Box 143
BATHURST NSW 2795

Reference number:(n2020-915)

POISONS AND THERAPEUTIC GOODS REGULATION 2008

ORDER

Withdrawal of Drug Authority

In accordance with the provisions of clause 175(1) of the *Poisons and Therapeutic Goods Regulation 2008* an Order has been made on **Dr Adam Stewart Gordon N5235** of PAGEWOOD NSW 2035 prohibiting him, until further notice, as a veterinary practitioner, from supplying, having possession of or issuing a prescription for a drug of addiction as authorised by clauses 101 and 77 of the Regulation.

This Order is to take effect on and from 31 March 2020.

Dated at Sydney, 27 March 2020

Elizabeth Koff
Secretary, NSW Health

Reference number:(n2020-916)

TRANSPORT ADMINISTRATION ACT 1988

TRANSPORT FOR NSW

Proposed closure of private level crossing at 368.158km location on the Main Western Railway line.

NOTICE is hereby given in accordance with Section 998 of the *Transport Administration Act 1988* No 109 that the private level crossing at 368.158km location on the Main Western Railway line will be closed on and from 12 March 2020 and all rights, easements and privileges will be extinguished from that date.

TERRY BRADY
Associate Director
Transport for NSW, Country Rail Contracts
Dated 01 April 2020

Reference number:(n2020-917)

COUNCIL NOTICES

ALBURY CITY COUNCIL

ROADS ACT 1993

Naming of Roads

Notice is hereby given that Albury City Council, pursuant to section 162 of the *Roads Act 1993*, has officially named the road(s) as shown hereunder:

Name	Locality
Drover Place	THURGOONA

Description

Drover Place will be located within a subdivision of Lot 245, DP 1228226. This subdivision is located in the suburb of Thurgoona. Access to Drover Place will be off Woolshed Drive. It will run in a Eastern direction.

Frank Zaknich
CEO Albury City Council,
553 Kiewa Street
Albury NSW 2640

Reference number:(n2020-918)

ALBURY CITY COUNCIL

ROADS ACT 1993

Naming of Roads

Notice is hereby given that Albury City Council, pursuant to section 162 of the *Roads Act 1993*, has officially named the road(s) as shown hereunder:

Name	Locality
Rialto Lane	THURGOONA

Description

Rialto Lane will be located off Richmond Drive in Thurgoona. It will extend in a western direction. Access to Rialto Lane is via Richmond Lane.

Frank Zaknich
CEO Albury City Council
553 Kiewa Street
Albury NSW 2640

Reference number:(n2020-919)

ALBURY CITY COUNCIL

ROADS ACT 1993

Naming of Roads

Notice is hereby given that Albury City Council, pursuant to section 162 of the *Roads Act 1993*, has officially named the road(s) as shown hereunder:

Name	Locality
Richmond Drive	THURGOONA

Description

Richmond Drive will be located off Table Top Road in Thurgoona. It will extend in a western and then northern direction. Access will be from Table Top Road.

Frank Zaknich
CEO Albury City Council
553 Kiewa Street
Albury NSW 2640

Reference number:(n2020-920)

ALBURY CITY COUNCIL

ROADS ACT 1993

Naming of Roads

Notice is hereby given that Albury City Council, pursuant to section 162 of the *Roads Act 1993*, has officially named the road(s) as shown hereunder:

Name	Locality
Ryde Court	THURGOONA

Description

Ryde Court will be located off Richmond Drive in Thurgoona. It will extend in a northern direction. Access is via Richmond Drive.

Frank Zaknich
CEO Albury City Council
553 Kiewa Street
Albury NSW 2640

Reference number:(n2020-921)

ALBURY CITY COUNCIL

ROADS ACT 1993

Naming of Roads

Notice is hereby given that Albury City Council, pursuant to section 162 of the *Roads Act 1993*, has officially named the road(s) as shown hereunder:

Name	Locality
Yulumbang Road	WIRLINGA

Description

Yulumbang Road will be located off Gulumba St in Wirlinga.

Frank Zaknich
CEO Albury City Council,
553 Kiewa Street
Albury NSW 2640

Reference number:(n2020-922)

ALBURY CITY COUNCIL

ROADS ACT 1993

Naming of Roads

Notice is hereby given that Albury City Council, pursuant to section 162 of the *Roads Act 1993*, has officially named the road(s) as shown hereunder:

Name	Locality
Yurana Street	WIRLINGA

Description

Yurana Street will be located off Yulumbang Road in Wirlinga.

Frank Zaknich
CEO Albury City Council,
553 Kiewa Street
Albury NSW 2640

Reference number:(n2020-923)

ALBURY CITY COUNCIL

ROADS ACT 1993

Naming of Roads

Notice is hereby given that Albury City Council, pursuant to section 162 of the *Roads Act 1993*, has officially named the road(s) as shown hereunder:

Name	Locality
Bond Place	SPRINGDALE HEIGHTS

Description

Bond Street will be located within the "Ettamogah Rise" subdivision. The Ettamogah Rise subdivision is located across the suburbs of Springdale Heights and Ettamogah. It is proposed to locate Bond Street on the western side of this subdivision. Access to Bond Street will be from Fenchurch Drive. Bond Street will run in a western direction.

Frank Zaknich, CEO, Albury City Council,
553 Kiewa Street, Albury NSW
2640

Reference number:(n2020-924)

ALBURY CITY COUNCIL

ROADS ACT 1993

Naming of Roads

Notice is hereby given that Albury City Council, pursuant to section 162 of the *Roads Act 1993*, has officially named the road(s) as shown hereunder:

Name	Locality
Euston Street	SPRINGDALE HEIGHTS

Description

Euston Street will be located within the "Ettamogah Rise" subdivision. The Ettamogah Rise subdivision is located across the suburbs of Springdale Heights and Ettamogah. It is proposed to locate Euston Street on the eastern side of this subdivision. Access to Euston Street will be from either Fenchurch Drive or Whitehall Avenue. Euston Street will run in an east - west direction.

Frank Zaknich, CEO, Albury City Council,
553 Kiewa Street, Albury NSW
2640

Reference number:(n2020-925)

ALBURY CITY COUNCIL

ROADS ACT 1993

Naming of Roads

Notice is hereby given that Albury City Council, pursuant to section 162 of the *Roads Act 1993*, has officially named the road(s) as shown hereunder:

Name	Locality
Strand Terrace	ETTAMOGAH

Description

Strand Terrace will be located within the "Ettamogah Rise" subdivision. The Ettamogah Rise subdivision is located across the suburbs of Springdale Heights and Ettamogah. It is proposed to locate Strand Terrace on the eastern side of this subdivision. Access to both entries to Strand Terrace will be from Fenchurch Drive.

Frank Zaknich, CEO, Albury City Council,
553 Kiewa Street, Albury NSW
2640

Reference number:(n2020-926)

BLACKTOWN CITY COUNCIL
LAND ACQUISITION (JUST TERMS COMPENSATION) ACT 1991
NOTICE OF COMPULSORY ACQUISITION OF LAND

Blacktown City Council declares with the approval of Her Excellency the Governor that the lands described in the Schedule below are acquired by compulsory process in accordance with the provisions of the *Land Acquisition (Just Terms Compensation) Act 1991* for road widening.

Dated at Blacktown this 25th day of March 2020

General Manager

Schedule

Lots 3 and 4 DP1232418 being part of the land comprised in Certificate of Title Folio A/389563

Reference number:(n2020-927)

INVERELL SHIRE COUNCIL
FIXING OF LEVELS

Notice is hereby given that levels of:

COUNTY LANE INVERELL – HENDERSON STREET TO CAMPBELL STREET

As shown on plans exhibited at Council's Office and as advertised in the Inverell Times and on Council's website on Friday, 28 February 2020 have been duly approved and fixed by the authority delegated to me under Section 378 of the *Local Government Act, 1993*, as amended, in accordance with such plans, on 30 March 2020.

P J Henry
General Manager
Administrative Centre
144 Otho Street
INVERELL NSW 2360

Reference number:(n2020-928)

LISMORE CITY COUNCIL
NOTIFICATION OF CLOSING OF A ROAD

In pursuance of section 38D of the *Roads Act 1993*, the road hereunder described is closed. The lands comprised therein cease to be a public road and the rights of passage and access that previously existed in relation to the road are extinguished. Upon closing, title to the land, comprising the former public road, vests in the body specified in the Schedule hereunder.

Dated at Goonellabah this 30th day of March 2020.

Shelley Oldham
General Manager
Lismore City Council
PO Box 23A, Lismore NSW 2480

DESCRIPTION

Parish – Lismore; County – Rous

Local Government Area – Lismore

Road Closed: Lot 1 in DP1262129

SCHEDULE

On closing, the land within Lot 1 in DP1262129 will remain vested in Lismore City Council as operational land for purposes of the *Local Government Act 1993*.

Council's reference: CDR19/1201

Reference number:(n2020-929)

LIVERPOOL CITY COUNCIL

ROADS ACT 1993

Naming of Roads

Notice is hereby given that Liverpool City Council, pursuant to section 162 of the *Roads Act 1993*, has officially named the road(s) as shown hereunder:

Name	Locality
Angler Avenue	MOOREBANK

Description

Proposed east-west road as part of the subdivision of Lot 7 DP 1065574 from proposed Spinnaker Drive to proposed Mainstay Street

Kiersten Fishburn, Chief Executive Officer - Liverpool City Council,
33 Moore Street, Liverpool NSW
2170

Reference number:(n2020-930)

LIVERPOOL CITY COUNCIL

ROADS ACT 1993

Naming of Roads

Notice is hereby given that Liverpool City Council, pursuant to section 162 of the *Roads Act 1993*, has officially named the road(s) as shown hereunder:

Name	Locality
Halyard Walk	MOOREBANK

Description

Proposed north-south pedestrian path as part of the subdivision of Lot 7 DP 1065574 from proposed Mainstay Street to proposed Shoreline Road

Kiersten Fishburn, Chief Executive Officer - Liverpool City Council,
33 Moore Street, Liverpool NSW
2170

Reference number:(n2020-931)

LIVERPOOL CITY COUNCIL

ROADS ACT 1993

Naming of Roads

Notice is hereby given that Liverpool City Council, pursuant to section 162 of the *Roads Act 1993*, has officially named the road(s) as shown hereunder:

Name	Locality
Spinnaker Drive	MOOREBANK

Description

Proposed north-south road as part of the subdivision of Lot 7 DP 1065574 running north from Shoreline Road

Kiersten Fishburn, Chief Executive Officer – Liverpool City Council,
33 Moore Street, Liverpool NSW
2170

Reference number:(n2020-932)

LIVERPOOL CITY COUNCIL

ROADS ACT 1993

Naming of Roads

Notice is hereby given that Liverpool City Council, pursuant to section 162 of the *Roads Act 1993*, has officially named the road(s) as shown hereunder:

Name	Locality
Ketch Lane	MOOREBANK

Description

Proposed north-south lane as part of the subdivision of Lot 7 DP 1065574 from proposed Angler Avenue to proposed Mast Place

Kiersten Fishburn, Chief Executive Officer - Liverpool City Council
33 Moore Street, Liverpool NSW 2170

Reference number:(n2020-933)

LIVERPOOL CITY COUNCIL

ROADS ACT 1993

Naming of Roads

Notice is hereby given that Liverpool City Council, pursuant to section 162 of the *Roads Act 1993*, has officially named the road(s) as shown hereunder:

Name	Locality
Mainstay Street	MOOREBANK

Description

Proposed loop road as part of the subdivision of Lot 7 DP 1065574 starting and ending at proposed Shoreline Road

Kiersten Fishburn, Chief Executive Officer - Liverpool City Council
33 Moore Street, Liverpool NSW 2170

Reference number:(n2020-934)

LIVERPOOL CITY COUNCIL

ROADS ACT 1993

Naming of Roads

Notice is hereby given that Liverpool City Council, pursuant to section 162 of the *Roads Act 1993*, has officially named the road(s) as shown hereunder:

Name	Locality
Mast Place	MOOREBANK

Description

Proposed east-west lane as part of the subdivision of Lot 7 DP 1065574 running west from proposed Mainstay Street

Kiersten Fishburn, Chief Executive Officer – Liverpool City Council
33 Moore Street, Liverpool NSW 2170

Reference number:(n2020-935)

LIVERPOOL CITY COUNCIL

ROADS ACT 1993

Naming of Roads

Notice is hereby given that Liverpool City Council, pursuant to section 162 of the *Roads Act 1993*, has officially named the road(s) as shown hereunder:

Name	Locality
Mulloy Lane	MOOREBANK

Description

Proposed lane as part of the subdivision of Lot 7 DP 1065574 from proposed Angler Avenue to proposed Mainstay Street

Kiersten Fishburn, Chief Executive Officer – Liverpool City Council
33 Moore Street, Liverpool NSW 2170

Reference number:(n2020-936)

LIVERPOOL CITY COUNCIL

ROADS ACT 1993

Naming of Roads

Notice is hereby given that Liverpool City Council, pursuant to section 162 of the *Roads Act 1993*, has officially named the road(s) as shown hereunder:

Name	Locality
Promontory Way	MOOREBANK

Description

Proposed east-west road as part of the subdivision of Lot 7 DP 1065574 running west from proposed Spinnaker Drive

Kiersten Fishburn, Chief Executive Officer - Liverpool City Council
33 Moore Street, Liverpool NSW 2170

Reference number:(n2020-937)

LIVERPOOL CITY COUNCIL

ROADS ACT 1993

Naming of Roads

Notice is hereby given that Liverpool City Council, pursuant to section 162 of the *Roads Act 1993*, has officially named the road(s) as shown hereunder:

Name	Locality
Shoreline Road	MOOREBANK

Description

Proposed north-south road as part of the subdivision of Lot 7 DP 1065574 from proposed Spinnaker Drive to proposed Mainstay Street

Kiersten Fishburn, Chief Executive Officer – Liverpool City Council
33 Moore Street, Liverpool NSW 2170

Reference number:(n2020-938)

MID-COAST COUNCIL

ROADS ACT 1993

Naming of Roads

Notice is hereby given that Mid-Coast Council, pursuant to section 162 of the *Roads Act 1993* has officially named the road(s) as shown hereunder:

Name	Locality
Iluka Boulevard	FORSTER

Description

New road part of new subdivision at Lot 303 DP 1099114 (Road 3).

Adrian Panuccio, General Manager,
Mid-Coast Council,
PO Box 450, Forster NSW
2428

Reference number:(n2020-939)

QUEANBEYAN-PALERANG REGIONAL COUNCIL

ROADS ACT 1993

Naming of Roads

Notice is hereby given that Queanbeyan-Palerang Regional Council, pursuant to section 162 of the *Roads Act 1993*, has officially named the road(s) as shown hereunder:

Name	Locality
Kingfisher Lane	BURRA

Description

The proposed road runs in a northerly direction off MacDiarmid Road and extents for approximately 250m to end in a cul-de-sac

Peter Tegart, Chief Executive Officer, Queanbeyan-Palerang Regional Council
10 Majara Street, BUNGENDORE NSW 2621

Reference number:(n2020-940)

QUEANBEYAN-PALERANG REGIONAL COUNCIL

ROADS ACT 1993

Naming of Roads

Notice is hereby given that Queanbeyan-Palerang Regional Council, pursuant to section 162 of the *Roads Act 1993*, has officially named the road(s) as shown hereunder:

Name	Locality
Silver Top Lane	KRAWARREE

Description

This proposed road extents in a westerly direction off Cooma Road. It is a short cul-de-sac which goes for approximately 50m

Peter Tegart, Chief Executive Officer, Queanbeyan-Palerang Regional Council
10 Majara Street, BUNGENDORE NSW 2621

Reference number:(n2020-941)

WOLLONDILLY SHIRE COUNCIL

ROADS ACT 1993

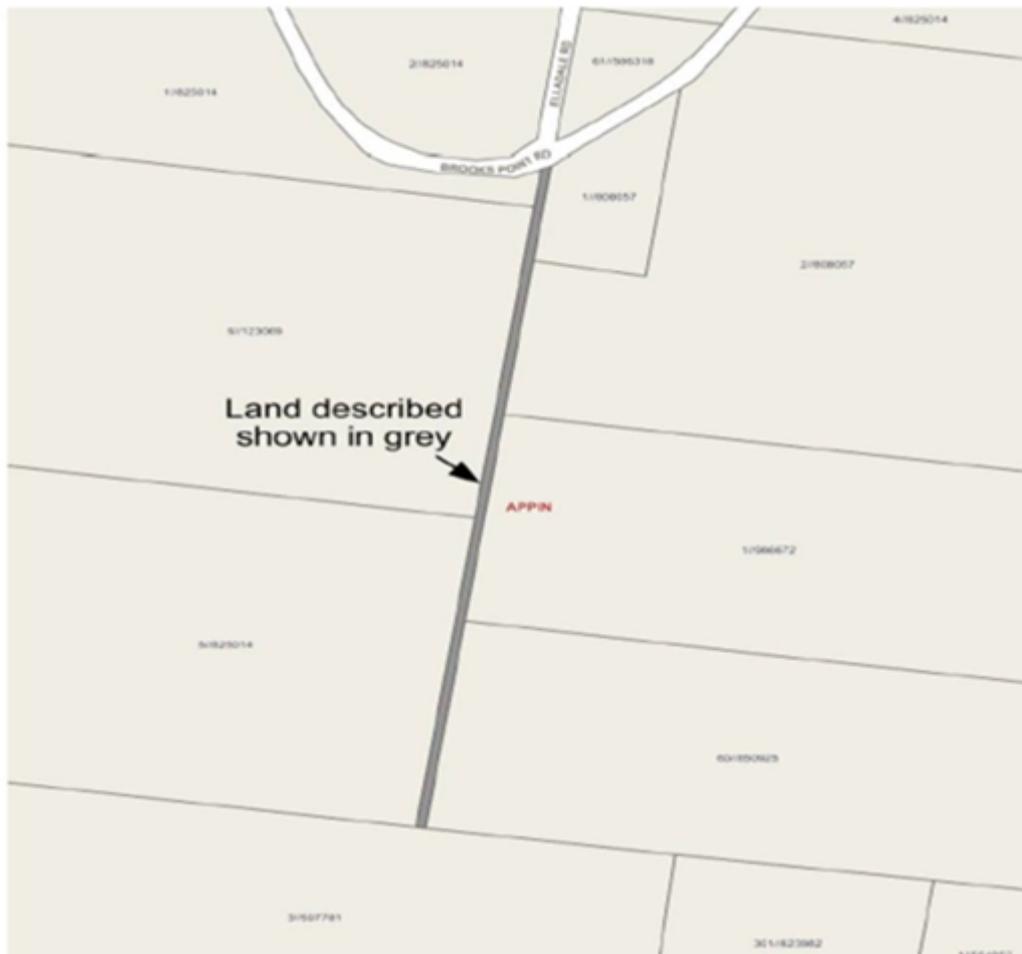
SECTION 16 – DEDICATION OF LAND AS PUBLIC ROAD

NOTICE is hereby given by Wollondilly Shire Council pursuant to Section 16 of the *Roads Act 1993* that the land as described in the Schedule below is hereby dedicated as public road.

Ben Taylor
Chief Executive Officer
Wollondilly Shire Council
62-64 Menangle Street, Picton NSW 2571

SCHEDULE

That land being approximately 10.06 metres wide that was set aside for the purpose of a road in a subdivision of the Lachlan Vale Estate Portion 27 Parish of Appin, County of Cumberland before 1 January 1907 and which commences on the southern side of Brooks Point Road at the north west corner of Lot 1 DP 808057, and which is bounded on the east by the western boundaries of Lots 1 and 2 DP 808057, Lot 1 DP 986672, and Lot 60 DP 850925, and bounded then on the south by the northern boundary of Lot 3 DP 597781, and bounded then on the west by the eastern boundaries of Lot 5 DP 825014, Lot 9 DP 123069 and Lot 1 DP 825014 to the southern side of Brooks Point Road and bounded then on the north by the southern side of Brooks Point Road easterly to the point of commencement.



Reference number:(n2020-942)

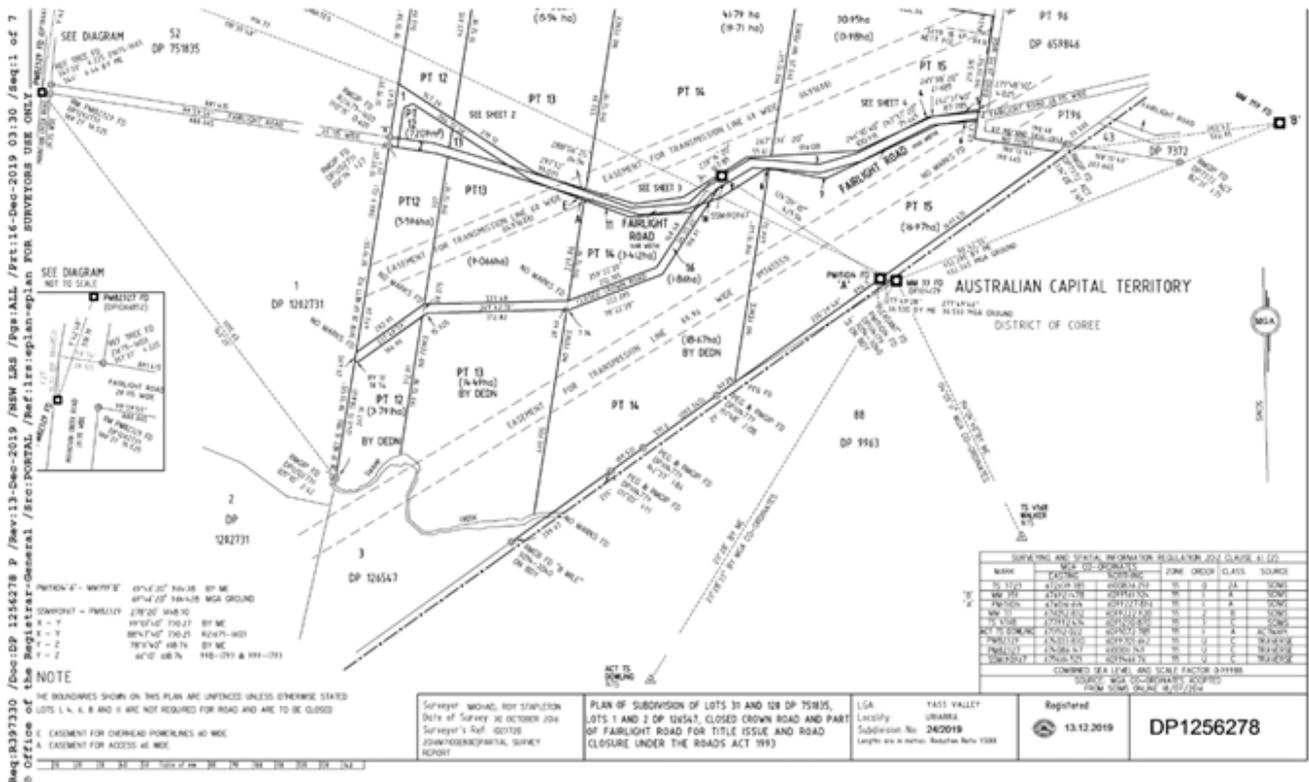
YASS VALLEY COUNCIL

Roads Act 1993 Part 4 Division 3

NOTIFICATION OF CLOSING OF A ROAD

In pursuance of the provisions of the *Roads Act 1993*, the road hereunder described is closed and the lands comprised therein cease to be public road and the rights of passage and access that previously existed in relation to the road is extinguished. Upon closing, the land, DP 1256278 Lots 1, 4, 6, 8 and 11 will remain vested in Council as per schedule below.

Chris Berry
 General Manager
 Yass Valley Council
 PO Box 6, Yass, NSW 2582



Schedule

Parcel of land situated in Yass Valley Council LGA: Yass Valley Council, Locality: Uriarra, Parish: Urayarra, County: Cowley, Lots 1,4,6,8 and 11 Deposited Plan 1256278.

Reference number:(n2020-943)