

# Government Gazette

of the State of

New South Wales

Number 107 Friday, 29 May 2020

The New South Wales Government Gazette is the permanent public record of official NSW Government notices. It also contains local council, non-government and other notices.

Each notice in the Government Gazette has a unique reference number that appears in parentheses at the end of the notice and can be used as a reference for that notice (for example, (n2019-14)).

The Gazette is compiled by the Parliamentary Counsel's Office and published on the NSW legislation website (www.legislation.nsw.gov.au) under the authority of the NSW Government. The website contains a permanent archive of past Gazettes.

To submit a notice for gazettal, see Gazette Information.

**By Authority**Government Printer

ISSN 2201-7534

# **GOVERNMENT NOTICES**

# **Planning and Environment Notices**

#### PROTECTION OF THE ENVIRONMENT OPERATIONS ACT 1997

Order granting exemption under section 284

#### **Background**

- On 7 September 2019, the Office of Emergency Management approved Natural Disaster Declaration AGRN 871 for NSW bushfires that began on 31 August 2019. To date, a total of 49 local government areas ("LGAs") have been declared natural disasters.
- b) Waste arising from a natural disaster that is approved by the Environment Protection Authority ("EPA") in writing for the purposes of clause 21(1)(b) of the *Protection of the Environment Operations (Waste) Regulation 2014* is exempt from the calculation of the waste levy payable under section 88 of the *Protection of the Environment Operations Act 1997* ("POEO Act").
- c) The EPA has approved in writing an exemption from the calculation of the waste levy for waste arising from bushfires in those LGAs that have been declared natural disasters by Natural Disaster Declaration AGRN 871 ("Natural Disaster Exemption").
- d) The Natural Disaster Exemption does not apply to landfill cover material used for the disposal of waste arising from the bushfires.
- e) The EPA has considered an exemption under section 284 of the POEO Act from the provision of section 88 of the POEO Act for occupiers of scheduled waste disposal facilities in respect of virgin excavated natural material and recovered fines used as landfill cover for waste arising from bushfires in LGAs that have been declared natural disasters by Natural Disaster Declaration AGRN 871.
- f) The purpose of this Order is to:
  - (i) revoke and replace the exemption published in NSW Government Gazette No. 82 of 17 April 2020 at page 1363 (Reference number: (n2020-984)); and
  - (ii) exempt the occupiers of scheduled waste disposal facilities from the requirement to pay the waste levy in respect of virgin excavated natural material and recovered fines used as landfill cover for waste arising from bushfires in those LGAs listed in Natural Disaster Declaration AGRN 871.

#### **Revocation of Previous Order**

This Order revokes the exemption published in NSW Government Gazette No. 82 of 17 April 2020 at page 1363 (Reference number: (n2020-984)).

#### Order

By this Order, the EPA, in circumstances of an emergency, being the 2019/2020 bushfires in New South Wales, grants an exemption from complying with section 88 of the POEO Act to occupiers of scheduled waste disposal facilities, in respect of the following:

- (a) virgin excavated natural material (as defined in Schedule 1 to the POEO Act) used as:
  - (i) immediate or initial cover for asbestos waste arising from bushfires in those LGAs listed in Natural Disaster Declaration AGRN 871, or
  - (ii) daily cover for waste arising from bushfires in those LGAs listed in Natural Disaster Declaration AGRN 871; and
- (b) recovered fines (being recovered fines meeting the requirements of Recovered Fines Alternative Daily Cover Specifications published by the EPA in the Gazette and as amended or replaced from time to time ("Recovered Fines Specifications")) used as daily cover for waste arising from bushfires in those LGAs listed in Natural Disaster Declaration AGRN 871.

#### Conditions

This exemption is granted under section 284 of the POEO Act subject to the following conditions:

- 1. An occupier of a scheduled waste disposal facility is not eligible for the exemption unless the Natural Disaster Exemption has been activated in respect of the facility by a local council which has been issued with an exemption certificate and natural disaster exemption number by the EPA.
- 2. An occupier of a scheduled waste disposal facility is not eligible for the exemption in respect of recovered fines unless the scheduled waste disposal facility:

- a. is authorised (in the environment protection licence for the facility) to receive the recovered fines and to apply the recovered fines to land as daily cover; and
- b. has obtained, from the scheduled waste facility that supplied the recovered fines, a statement in the approved form that certifies that the fines have been sampled and tested in accordance with the Recovered Fines Specifications and that the fines comply with the Recovered Fines Specifications.
- 3. An occupier of a scheduled waste disposal facility is not eligible for the exemption unless the occupier complies with any requirements under Division 1 of Part 3 of the *Protection of the Environment Operations* (Waste) Regulation 2014 with respect to the virgin excavated natural material and recovered fines
- 4. This exemption ceases to have effect on 30 November 2020.

#### **Duration of Exemption**

This Order takes effect immediately upon the signing of this Order unless otherwise varied or revoked. The Order may be varied or revoked under section 284 of the POEO Act.

Tracy Mackey Chief Executive Officer Environment Protection Authority (by delegation) 25.05.20

Reference number: (n2020-1486)

# **Roads and Maritime Notices**

#### **ROADS ACT 1993**

#### LAND ACQUISITION (JUST TERMS COMPENSATION) ACT 1991

Notice of Compulsory Acquisition of Land at Pheasants Nest in the Wollondilly Council Area

Transport for NSW by its delegate declares, with the approval of Her Excellency the Governor, that the land described in the schedule below is acquired by compulsory process under the provisions of the *Land Acquisition* (Just Terms Compensation) Act 1991 for the purposes of the Roads Act 1993.

#### K DURIE

Manager, Compulsory Acquisition & Road Dedication Transport for NSW

#### **Schedule**

All that piece or parcel of land situated in the Wollondilly Council area, Parish of Bargo and County of Camden, shown as Lot 2 Deposited Plan 1147096, being the whole of the land in Certificate of Title 2/1147096; excluding any existing rights of the lessee of Lot 1 Deposited Plan 1147096 and Lots 12 and 14 Deposited Plan 773041, and any existing easements, from the compulsory acquisition of the land.

The land is said to be in the possession of Transport for NSW.

(TfNSW Papers: SF2020/047305)

Reference number: (n2020-1487)

#### **ROADS ACT 1993**

Notice of Dedication of Land as Public Road at Woolgoolga in the Coffs Harbour City Council Area

Transport for NSW, by its delegate, dedicates the land described in the schedule below as public road under section 10 of the *Roads Act 1993*.

#### K DURIE

Manager, Compulsory Acquisition & Road Dedication Transport for NSW

#### **Schedule**

All those pieces or parcels of land situated in the Coffs Harbour City Council area, Parish of Woolgoolga and County of Fitzroy, shown as Lots 4, 5, 6 and 7 Deposited Plan 1228360.

(TfNSW Papers: SF2017/008563; RO SF2012/017776)

Reference number: (n2020-1488)

# **Mining and Petroleum Notices**

Pursuant to section 136 of the Mining Act 1992 and section 16 of the Petroleum (Onshore) Act 1991

NOTICE is given that the following applications have been received:

#### **EXPLORATION LICENCE APPLICATIONS**

(TMS2020-98)

No. 5974, FMG RESOURCES PTY LTD (ACN 095 546 428), area of 334 units, for Group 1, dated 20 May 2020. (Orange Mining Division).

(TMS2020103)

No. 5975, BELRES PTY LTD (ACN 137 420 878), area of 70 units, for Group 1, dated 21 May 2020. (Wagga Wagga Mining Division).

(TMS2020-99)

No. 5976, BULLA PARK METALS PTY LTD (ACN 619 198 024), area of 39 units, for Group 1, dated 24 May 2020. (Cobar Mining Division).

(TMS2020104)

No. 5977, SIOUVILLE PTY LTD (ACN 009 263 987), area of 14 units, for Group 1, dated 21 May 2020. (Broken Hill Mining Division).

(TMS2020105)

No. 5978, SIOUVILLE PTY LTD (ACN 009 263 987), area of 20 units, for Group 1, dated 21 May 2020. (Broken Hill Mining Division).

(TMS-APP92)

No. 5979, P S & G F FORWOOD PTY LTD (ACN 006 109 780), area of 11 units, for Group 1, dated 24 May 2020. (Cobar Mining Division).

Reference number: (n2020-1489)

NOTICE is given that the following applications have been granted:

## **EXPLORATION LICENCE APPLICATIONS**

(T19-1091)

No. 5833, now Exploration Licence No. 8982, BACCHUS RESOURCES PTY LTD (ACN 606340872), Counties of Cunningham and Kennedy, Map Sheet (8332), area of 24 units, for Group 2, dated 7 May 2020, for a term until 7 May 2026.

(T19-1161)

No. 5892, now Exploration Licence No. 8976, ST BARNABAS INVESTMENTS PTY LTD (ACN 088 998 387), County of Roxburgh, Map Sheet (8831), area of 7 units, for Group 1, dated 14 April 2020, for a term until 14 April 2023.

(TMS)

No. 5897, now Exploration Licence No. 8981, THE AUSTRAL BRICK CO PTY LTD (ACN 000 005 550), County of Cumberland, Map Sheet (9030), area of 3 units, for Group 5, dated 14 May 2020, for a term until 14 May 2023.

(TMS-APP13)

No. 5907, now Exploration Licence No. 8980, LODE RESOURCES PTY LTD (ACN 637 512 415), Counties of Hardinge and Sandon, Map Sheet (9136, 9137, 9236, 9237), area of 80 units, for Group 1, dated 14 May 2020, for a term until 14 May 2023.

Reference number: (n2020-1490)

NOTICE is given that the following applications for renewal have been received:

(TMS-REN147)

Exploration Licence No. 6563, GLOUCESTER RESOURCES LIMITED (ACN 114 162 597), area of 813 hectares. Application for renewal received 11 May 2020.

(TMS)

Exploration Licence No. 7748, RAREX LIMITED (ACN 105 578 756), area of 15 units. Application for renewal received 25 May 2020.

(TMS-REN143)

Exploration Licence No. 8373, BIG ISLAND MINING PTY LTD (ACN 112 787 470), area of 4 units. Application for renewal received 19 May 2020.

(TMS-REN142)

Exploration Licence No. 8566, UNION GOLD AU PTY LTD (ACN 616 486 036), area of 52 units. Application for renewal received 19 May 2020.

(TMS-REN145)

Exploration Licence No. 8572, QLD COMMODITIES PTY LTD (ACN 161 066 922), area of 19 units. Application for renewal received 20 May 2020.

(TMS)

Exploration Licence No. 8579, SILVER CITY MINERALS LIMITED (ACN 130 933 309), area of 47 units. Application for renewal received 26 May 2020.

(TMS-REN146)

Mining Lease No. 739 (Act 1973), TRIAUSMIN PTY LTD (ACN 062 002 475), area of 53.41 hectares. Application for renewal received 20 May 2020.

(TMS-REN144)

Mining Lease No. 1529 (Act 1992), WHITE MINING (NSW) PTY LIMITED (ACN 089 414 595), area of 128.7 hectares. Application for renewal received 19 May 2020.

Reference number:(n2020-1491)

#### RENEWAL OF CERTAIN AUTHORITIES

Notice is given that the following authorities have been renewed:

(TMS-REN38)

Exploration Licence No. 6996, PURE ALUMINA LIMITED (ACN 072 692 365), area of 6 units, for a further term until 21 December 2021. Renewal effective on and from 11 May 2020.

(TMS-REN78)

Exploration Licence No. 8700, PANDA MINING PTY LTD (ACN 137 548 237), Counties of Farnell and Yancowinna, Map Sheet (7134), area of 28 units, for a further term until 5 March 2024. Renewal effective on and from 15 May 2020.

(EF19/30681)

Gold Lease No. 5478 (Act 1906), WHITE ROCK (MTC) PTY LTD (ACN 132 461 575), Parish of West Fairfield, County of Drake, Map Sheet (9340-2-S), area of 3996 square metres, for a further term until 8 December 2030. Renewal effective on and from 14 May 2020.

(EF19/30697)

Mining Lease No. 1147 (Act 1973), WHITE ROCK (MTC) PTY LTD (ACN 132 461 575), Parish of Girard, County of Buller; and Parish of West Fairfield, County of Drake, Map Sheet (9340-2-S), area of 356.4 hectares, for a further term until 8 December 2030. Renewal effective on and from 14 May 2020.

#### (EF19/30706)

Mining Lease No. 1148 (Act 1973), WHITE ROCK (MTC) PTY LTD (ACN 132 461 575), Parish of West Fairfield, County of Drake, Map Sheet (9340-2-S), area of 3.15 hectares, for a further term until 8 December 2030. Renewal effective on and from 14 May 2020.

#### (EF19/30713)

Mining Lease No. 1149 (Act 1973), WHITE ROCK (MTC) PTY LTD (ACN 132 461 575), Parish of West Fairfield, County of Drake, Map Sheet (9340-2-S), area of 51.19 hectares, for a further term until 8 December 2030. Renewal effective on and from 14 May 2020.

#### (EF19/30715)

Mining Lease No. 1150 (Act 1973), WHITE ROCK (MTC) PTY LTD (ACN 132 461 575), Parish of West Fairfield, County of Drake, Map Sheet (9340-2-S), area of 30 hectares, for a further term until 8 December 2030. Renewal effective on and from 14 May 2020.

#### (EF19/30682)

Mineral Lease No. 5444 (Act 1906), WHITE ROCK (MTC) PTY LTD (ACN 132 461 575), Parish of West Fairfield, County of Drake, Map Sheet (9340-2-S), area of 2.68 hectares, for a further term until 8 December 2030. Renewal effective on and from 14 May 2020.

#### (EF19/30683)

Mineral Lease No. 5883 (Act 1906), WHITE ROCK (MTC) PTY LTD (ACN 132 461 575), Parish of West Fairfield, County of Drake, Map Sheet (9340-2-S), area of 11.3312 hectares, for a further term until 8 December 2030. Renewal effective on and from 14 May 2020.

#### (EF19/30685)

Mineral Lease No. 6004 (Act 1906), WHITE ROCK (MTC) PTY LTD (ACN 132 461 575), Parish of West Fairfield, County of Drake, Map Sheet (9340-2-S), area of 16.16 hectares, for a further term until 8 December 2030. Renewal effective on and from 14 May 2020.

#### (EF19/30688)

Mineral Lease No. 6006 (Act 1906), WHITE ROCK (MTC) PTY LTD (ACN 132 461 575), Parish of West Fairfield, County of Drake, Map Sheet (9340-2-S), area of 8.094 hectares, for a further term until 8 December 2030. Renewal effective on and from 14 May 2020.

#### (EF19/30689)

Mineral Lease No. 6242 (Act 1906), WHITE ROCK (MTC) PTY LTD (ACN 132 461 575), Parish of Boorook, County of Buller; and Parish of Callanyn, County of Buller, Map Sheet (9340-2-N), area of 16.19 hectares, for a further term until 8 December 2030. Renewal effective on and from 14 May 2020.

#### (EF19/30691)

Mineral Lease No. 6291 (Act 1906), WHITE ROCK (MTC) PTY LTD (ACN 132 461 575), Parish of Drake, County of Drake, Map Sheet (9340-2-S), area of 25.9 hectares, for a further term until 8 December 2030. Renewal effective on and from 14 May 2020.

## (EF19/30693)

Mineral Lease No. 6295 (Act 1906), WHITE ROCK (MTC) PTY LTD (ACN 132 461 575), Parish of Callanyn, County of Buller, Map Sheet (9340-2-N), area of 23.88 hectares, for a further term until 8 December 2030. Renewal effective on and from 14 May 2020.

#### (EF19/30703)

Mineral Lease No. 6335 (Act 1906), WHITE ROCK (MTC) PTY LTD (ACN 132 461 575), Parish of Boorook, County of Buller; and Parish of Callanyn, County of Buller, Map Sheet (9340-2-N), area of 19.51 hectares, for a further term until 8 December 2030. Renewal effective on and from 14 May 2020.

#### (EF19/30726)

Mining Purposes Lease No. 24 (Act 1973), WHITE ROCK (MTC) PTY LTD (ACN 132 461 575), Parish of West Fairfield, County of Drake, Map Sheet (9340-2-S), area of 51.19 hectares, for a further term until 8 December 2030. Renewal effective on and from 14 May 2020.

#### (EF19/30729)

Mining Purposes Lease No. 256 (Act 1973), WHITE ROCK (MTC) PTY LTD (ACN 132 461 575), Parish of West Fairfield, County of Drake, Map Sheet (9340-2-S), area of 54.73 hectares, for a further term until 8 December 2030. Renewal effective on and from 14 May 2020.

(EF19/30720)

Mining Purposes Lease No. 1345 (Act 1906), WHITE ROCK (MTC) PTY LTD (ACN 132 461 575), Parish of Callanyn, County of Buller, Map Sheet (9340-2-N), area of 8094 square metres, for a further term until 8 December 2030. Renewal effective on and from 14 May 2020.

(EF19/30733)

Special Lease No. 409 (Act 1906), WHITE ROCK (MTC) PTY LTD (ACN 132 461 575), Parish of West Fairfield, County of Drake, Map Sheet (9340-2-S), area of 47.45 hectares, for a further term until 8 December 2030. Renewal effective on and from 14 May 2020.

(EF19/30737)

Special Lease No. 471 (Act 1906), WHITE ROCK (MTC) PTY LTD (ACN 132 461 575), Parish of Girard, County of Buller; and Parish of West Fairfield, County of Drake, Map Sheet (9340-2-S), area of 56.66 hectares, for a further term until 8 December 2030. Renewal effective on and from 14 May 2020.

Reference number: (n2020-1492)

#### APPLICATIONS TO TRANSFER RECEIVED

Notice is given that the following applications to transfer have been received:

(TMS-TRF51)

GRAHAM MURRAY RICHARDSON has applied for approval to transfer Mining Lease No. 1644 to MALLEE QUARRIES PTY LTD (ACN 621 826 971). Application received 19 May 2020.

Reference number:(n2020-1493)

#### REQUESTED CANCELLATIONS

Notice is given that the following authority has been cancelled:

(EF19/18839)

Consolidated Mining Lease No. 20 (Act 1992), SIBELCO AUSTRALIA LIMITED (ACN 000 971 844), Parish of Bouverie, County of Westmoreland, Map Sheet (8829-2-N), area of 75.92 hectares. Cancellation took effect on 22 May 2020.

Reference number: (n2020-1494)

# **Crown Land Notices**

1300 886 235 www.crownland.nsw.gov.au

#### NOTIFICATION OF DISPOSAL OF A CROWN ROAD

Section 152B Roads Act 1993

The road hereunder described has been disposed of under section 152B of the *Roads Act 1993*. In accordance with section 152H of that Act, the road comprised therein has ceased to be a Crown road and the rights of passage and access that previously existed in relation to the road are extinguished. Upon disposal, title to the land, comprising the former Crown road, is transferred to freehold.

The Hon Melinda Pavey, MP Minister for Water, Property & Housing

#### **DESCRIPTION**

Parish - Gamba; County - Lincoln
Land District - Dubbo; LGA - Warrumbungle

Road Disposed: Lot 1 DP1261559

File No: 18/01209

Reference number: (n2020-1495)

#### ALTERATION OF PURPOSE/CONDITIONS OF A WESTERN LANDS LEASE

It is hereby notified that in pursuance of the provisions of Schedule 3, Clause 17 (6) of the *Crown Land Management Act 2016*, the purpose and conditions of the undermentioned Western Lands Lease have been altered as shown.

The Hon. Melinda Pavey, M.P. Minister for Water, Property and Housing

Administrative District - Wentworth

Shire - Wentworth, County - Tara

The purpose of Western Lands Lease 15301 being the land contained within Folio Identifiers 8/1255309 has been altered from "Grazing & Recreation" to "Grazing" effective from 17 April 2020.

As a consequence of the alteration of purpose/conditions, rent will be assessed annually in line with the *Crown Land Management Act 2016* and Regulations.

File No: 12/02540

Reference number: (n2020-1496)

#### NOTIFICATION OF DISPOSAL OF A CROWN ROAD

Section 152B Roads Act 1993

The road hereunder described has been disposed of under section 152B of the *Roads Act 1993*. In accordance with section 152H of that Act, the road comprised therein has ceased to be a Crown road and the rights of passage and access that previously existed in relation to the road are extinguished. Upon disposal, title to the land, comprising the former Crown road, is transferred to freehold.

The Hon Melinda Pavey, MP Minister for Water, Property & Housing

#### DESCRIPTION

Parish - Woonox; County - Townsend
Land District - Deniliquin; LGA - Edward River

Road Disposed: Lot 2 DP 1261568

File No: 19/09621

Reference number: (n2020-1497)

#### NOTICE - CROWN LAND TO BE USED OR OCCUPIED FOR OTHER PURPOSE UNDER S 2.18(2)(b)

Pursuant to section 2.18(2)(b) of the *Crown Land Management Act 2016*, the Crown land specified in Column 2 of the following Schedule is proposed to be used or occupied under a relevant interest granted for the purpose(s) specified in Column 1 of the following Schedule.

The Hon Melinda Pavey, MP Minister for Water, Property & Housing

#### **Schedule**

Column 1 Column 2

Access (relevant interest - Licence 619573) Communication Facilities (relevant interest - Licence 619573)

Public Purpose: Public Recreation, Future Public Requirements, Tourist Facilities And Services, Rural

Services, Environmental Protection

Notified: 16-Nov-2012

Reserve No. 1036788

File Reference: R1036788/PURP002/001

Reference number:(n2020-1498)

#### **CROWN LAND MANAGEMENT ACT 2016**

### NOTICE - CROWN LAND TO BE USED OR OCCUPIED FOR OTHER PURPOSE UNDER S 2.18(2)(b)

Pursuant to section 2.18(2)(b) of the *Crown Land Management Act 2016*, the Crown land specified in Column 2 of the following Schedule is proposed to be used or occupied under a relevant interest granted for the purpose(s) specified in Column 1 of the following Schedule.

The Hon Melinda Pavey, MP Minister for Water, Property & Housing

#### **Schedule**

Column 1 Column 2

Access (relevant interest - Licence 616233) Communication Facilities (relevant interest - Licence 616233) Reserve No. 88701

Public Purpose: Public Recreation, Urban Services,

Government Purposes Notified: 1-Sep-1972

File Reference: R88701/PURP001/001

Reference number: (n2020-1499)

#### **CROWN LAND MANAGEMENT ACT 2016**

#### NOTICE - CROWN LAND TO BE USED OR OCCUPIED FOR OTHER PURPOSE UNDER S 2.18(2)(b)

Pursuant to section 2.18(2)(b) of the *Crown Land Management Act 2016*, the Crown land specified in Column 2 of the following Schedule is proposed to be used or occupied under a relevant interest granted for the purpose(s) specified in Column 1 of the following Schedule.

The Hon Melinda Pavey, MP Minister for Water, Property & Housing

#### **Schedule**

Column 1 Column 2

Access (relevant interest - Licence 619573) Communication Facilities (relevant interest - Licence 619573) Reserve No. 3118

Public Purpose: Trigonometrical Purposes, Quarry

Notified: 24-Sep-1883

File Reference: R3118 (1002778)/PURP002/001

Reference number: (n2020-1500)

#### NOTICE - CROWN LAND TO BE USED OR OCCUPIED FOR OTHER PURPOSE UNDER S 2.18(2)(b)

Pursuant to section 2.18(2)(b) of the *Crown Land Management Act 2016*, the Crown land specified in Column 2 of the following Schedule is proposed to be used or occupied under a relevant interest granted for the purpose(s) specified in Column 1 of the following Schedule.

The Hon Melinda Pavey, MP Minister for Water, Property & Housing

#### **Schedule**

Column 1 Column 2

Access (relevant interest - Licence 619573) Reserve No. 98044

Public Purpose: Environmental Protection

Notified: 10-Jan-1986

File Reference: R98044/PURP002/001

Reference number: (n2020-1501)

#### **CROWN LAND MANAGEMENT ACT 2016**

#### NOTICE - CROWN LAND TO BE USED OR OCCUPIED FOR OTHER PURPOSE UNDER S 2.18(2)(b)

Pursuant to section 2.18(2)(b) of the *Crown Land Management Act 2016*, the Crown land specified in Column 2 of the following Schedule is proposed to be used or occupied under a relevant interest granted for the purpose(s) specified in Column 1 of the following Schedule.

The Hon Melinda Pavey, MP Minister for Water, Property & Housing

#### **Schedule**

Column 1 Column 2

Access (relevant interest - Licence 619573) Communication Facilities (relevant interest - Licence

619573)

Reserve No. 1011568 Public Purpose: Tourist Facilities And Services, Public

Recreation, Future Public Requirements, Environmental Protection, Rural Services

Notified: 12-May-2006

File Reference: R1011568/PURP002/001

Reference number:(n2020-1502)

#### **CROWN LAND MANAGEMENT ACT 2016**

#### NOTICE - CROWN LAND TO BE USED OR OCCUPIED FOR OTHER PURPOSE UNDER S 2.18(2)(b)

Pursuant to section 2.18(2)(b) of the *Crown Land Management Act 2016*, the Crown land specified in Column 2 of the following Schedule is proposed to be used or occupied under a relevant interest granted for the purpose(s) specified in Column 1 of the following Schedule.

The Hon Melinda Pavey, MP Minister for Water, Property & Housing

#### **Schedule**

Column 1 Column 2

Communication Facilities (relevant interest - Licence 619575)

Access (relevant interest - Licence 619575)

Reserve No. 52017

Public Purpose: Public Recreation

Notified: 9-Mar-1917

File Reference: R52017/PURP001/001

Reference number:(n2020-1503)

#### NOTICE - CROWN LAND TO BE USED OR OCCUPIED FOR OTHER PURPOSE UNDER S 2.18(2)(b)

Pursuant to section 2.18(2)(b) of the *Crown Land Management Act 2016*, the Crown land specified in Column 2 of the following Schedule is proposed to be used or occupied under a relevant interest granted for the purpose(s) specified in Column 1 of the following Schedule.

The Hon Melinda Pavey, MP Minister for Water, Property & Housing

#### **Schedule**

Column 1 Column 2

Communication Facilities (relevant interest - Licence 619253)

Access (relevant interest - Licence 619253)

Reserve No. 93612

Public Purpose: Future Public Requirements Notified: 12-Sep-1980

File Reference: R93612/PURP001/001

Reference number:(n2020-1504)

#### **CROWN LAND MANAGEMENT ACT 2016**

#### NOTICE - CROWN LAND TO BE USED OR OCCUPIED FOR OTHER PURPOSE UNDER S 2.18(2)(b)

Pursuant to section 2.18(2)(b) of the *Crown Land Management Act 2016*, the Crown land specified in Column 2 of the following Schedule is proposed to be used or occupied under a relevant interest granted for the purpose(s) specified in Column 1 of the following Schedule.

The Hon Melinda Pavey, MP Minister for Water, Property & Housing

#### **Schedule**

Column 1 Column 2

Jetty (relevant interest - Licence 576146)

Landing/Platform (relevant interest - Licence 576146) Landing/Platform (relevant interest - Licence 576146)

Piles (relevant interest - Licence 576146)

Reclamation (relevant interest - Licence 576146)

Seawall (relevant interest - Licence 576146) Slipway (relevant interest - Licence 576146) Reserve No. 56146 Public Purpose: Generally Notified: 11-May-1923

File Reference: R56146/PURP036/001

Reference number:(n2020-1505)

#### **CROWN LAND MANAGEMENT ACT 2016**

#### NOTICE - CROWN LAND TO BE USED OR OCCUPIED FOR OTHER PURPOSE UNDER S 2.18(2)(b)

Pursuant to section 2.18(2)(b) of the *Crown Land Management Act 2016*, the Crown land specified in Column 2 of the following Schedule is proposed to be used or occupied under a relevant interest granted for the purpose(s) specified in Column 1 of the following Schedule.

The Hon Melinda Pavey, MP Minister for Water, Property & Housing

#### Schedule

Column 1 Column 2

Jetty (relevant interest – Licence 607916)

Reserve No. 56146 Public Purpose: Generally Notified: 11-May-1923

File Reference: R56146/PURP037/001

Reference number: (n2020-1506)

#### NOTICE - CROWN LAND TO BE USED OR OCCUPIED FOR OTHER PURPOSE UNDER S 2.18(2)(b)

Pursuant to section 2.18(2)(b) of the Crown Land Management Act 2016, the Crown land specified in Column 2 of the following Schedule is proposed to be used or occupied under a relevant interest granted for the purpose(s) specified in Column 1 of the following Schedule.

The Hon Melinda Pavey, MP Minister for Water, Property & Housing

#### **Schedule**

Column 1 Column 2

Jetty (relevant interest – Licence 598671) Reserve No. 56146

> Public Purpose: Generally Notified: 11-May-1923

File Reference: R56146/PURP038/001

Reference number: (n2020-1507)

#### **CROWN LAND MANAGEMENT ACT 2016**

#### NOTICE – CROWN LAND TO BE USED OR OCCUPIED FOR OTHER PURPOSE UNDER S 2.18(2)(b)

Pursuant to section 2.18(2)(b) of the Crown Land Management Act 2016, the Crown land specified in Column 2 of the following Schedule is proposed to be used or occupied under a relevant interest granted for the purpose(s) specified in Column 1 of the following Schedule.

The Hon Melinda Pavev, MP Minister for Water, Property & Housing

#### **Schedule**

Column 1 Column 2

Jetty (relevant interest – Licence 576146)

Landing/Platform (relevant interest – Licence 576146)

Landing/Platform (relevant interest – Licence 576146)

Piles (relevant interest – Licence 576146)

Reclamation (relevant interest – Licence 576146) Seawall (relevant interest – Licence 576146)

Slipway (relevant interest – Licence 576146)

Reserve No. 1011268

Public Purpose: Future Public Requirements

Notified: 3-Feb-2006

File Reference: R1011268/PURP031/001

Reference number: (n2020-1508)

#### **CROWN LAND MANAGEMENT ACT 2016**

#### NOTICE – CROWN LAND TO BE USED OR OCCUPIED FOR OTHER PURPOSE UNDER S 2.18(2)(b)

Pursuant to section 2.18(2)(b) of the Crown Land Management Act 2016, the Crown land specified in Column 2 of the following Schedule is proposed to be used or occupied under a relevant interest granted for the purpose(s) specified in Column 1 of the following Schedule.

The Hon Melinda Pavey, MP Minister for Water, Property & Housing

#### Schedule

Column 2 Column 1

Jetty (relevant interest – Licence 607916) Reserve No. 1011268

Public Purpose: Future Public Requirements

Notified: 3-Feb-2006

File Reference: R1011268/PURP032/001

Reference number: (n2020-1509)

#### NOTICE - CROWN LAND TO BE USED OR OCCUPIED FOR OTHER PURPOSE UNDER S 2.18(2)(b)

Pursuant to section 2.18(2)(b) of the *Crown Land Management Act 2016*, the Crown land specified in Column 2 of the following Schedule is proposed to be used or occupied under a relevant interest granted for the purpose(s) specified in Column 1 of the following Schedule.

The Hon Melinda Pavey, MP Minister for Water, Property & Housing

#### **Schedule**

Column 1 Column 2

Jetty (relevant interest – Licence 598671) Reserve No. 1011268

Public Purpose: Future Public Requirements

Notified: 3-Feb-2006

File Reference: R1011268/PURP033/001

Reference number: (n2020-1510)

#### NOTIFICATION OF DISPOSAL OF A CROWN ROAD

Section 152B Roads Act 1993

The road hereunder described has been disposed of under section 152B of the *Roads Act 1993*. In accordance with section 152H of that Act, the road comprised therein has ceased to be a Crown road and the rights of passage and access that previously existed in relation to the road are extinguished. Upon disposal, title to the land, comprising the former Crown road, is transferred to freehold.

The Hon Melinda Pavey, MP Minister for Water, Property & Housing

#### DESCRIPTION

Parishes – Toora, Conimbia; County – Leichhardt Land District – Coonamble; LGA – Coonamble

Road Disposed: Lot 1 DP 1243838

File No: 09/15071

Reference number:(n2020-1511)

#### **CROWN LAND MANAGEMENT ACT 2016**

#### NOTICE – CROWN LAND TO BE USED OR OCCUPIED FOR OTHER PURPOSE UNDER S 2.18(2)(b)

Pursuant to section 2.18(2)(b) of the *Crown Land Management Act 2016*, the Crown land specified in Column 2 of the following Schedule is proposed to be used or occupied under a relevant interest granted for the purpose(s) specified in Column 1 of the following Schedule.

The Hon Melinda Pavey, MP Minister for Water, Property & Housing

#### **Schedule**

Column 1
Pipeline (relevant interest – Licence 616460)

Column 2

Reserve No. 56146 Public Purpose: Generally Notified: 11-May-1923

File Reference: R56146/PURP043/001

Reference number:(n2020-1512)

#### NOTICE - CROWN LAND TO BE USED OR OCCUPIED FOR OTHER PURPOSE UNDER S 2.18(2)(b)

Pursuant to section 2.18(2)(b) of the Crown Land Management Act 2016, the Crown land specified in Column 2 of the following Schedule is proposed to be used or occupied under a relevant interest granted for the purpose(s) specified in Column 1 of the following Schedule.

The Hon Melinda Pavey, MP Minister for Water, Property & Housing

#### **Schedule**

Column 1 Column 2

Pipeline (relevant interest – Licence 616460) Reserve No. 1011268

Public Purpose: Future Public Requirements

Notified: 3-Feb-2006

File Reference: R1011268/PURP038/001

Reference number: (n2020-1513)

#### **CROWN LAND MANAGEMENT ACT 2016**

#### NOTICE – CROWN LAND TO BE USED OR OCCUPIED FOR OTHER PURPOSE UNDER S 2.18(2)(b)

Pursuant to section 2.18(2)(b) of the Crown Land Management Act 2016, the Crown land specified in Column 2 of the following Schedule is proposed to be used or occupied under a relevant interest granted for the purpose(s) specified in Column 1 of the following Schedule.

The Hon Melinda Pavev, MP Minister for Water, Property & Housing

#### **Schedule**

Column 1 Column 2

Air Strip (relevant interest – Licence 612073) Reserve No. 1013791 Cultivation (relevant interest – Licence 612073) Public Purpose: Future Public Requirements

Notified: 29-Jun-2007

File Reference: R1013791/PURP001/001

Reference number: (n2020-1514)

#### **CROWN LAND MANAGEMENT ACT 2016**

#### NOTICE - CROWN LAND TO BE USED OR OCCUPIED FOR OTHER PURPOSE UNDER S 2.18(2)(b)

Pursuant to section 2.18(2)(b) of the Crown Land Management Act 2016, the Crown land specified in Column 2 of the following Schedule is proposed to be used or occupied under a relevant interest granted for the purpose(s) specified in Column 1 of the following Schedule.

The Hon Melinda Pavey, MP Minister for Water, Property & Housing

#### Schedule

Column 1 Column 2

Pump Site (relevant interest – Licence 590294) Pipeline (relevant interest – Licence 590294)

Reserve No. 56146 Public Purpose: Generally Notified: 11-May-1923

File Reference: R56146/PURP039/001

Reference number:(n2020-1515)

#### NOTICE - CROWN LAND TO BE USED OR OCCUPIED FOR OTHER PURPOSE UNDER S 2.18(2)(b)

Pursuant to section 2.18(2)(b) of the *Crown Land Management Act 2016*, the Crown land specified in Column 2 of the following Schedule is proposed to be used or occupied under a relevant interest granted for the purpose(s) specified in Column 1 of the following Schedule.

The Hon Melinda Pavey, MP Minister for Water, Property & Housing

#### **Schedule**

Column 1

Pipeline (relevant interest – Licence 590294) Pump Site (relevant interest – Licence 590294) Column 2

Reserve No. 1011268

Public Purpose: Future Public Requirements

Notified: 3-Feb-2006

File Reference: R1011268/PURP039/001

Reference number: (n2020-1516)

#### **CROWN LAND MANAGEMENT ACT 2016**

#### NOTICE – CROWN LAND TO BE USED OR OCCUPIED FOR OTHER PURPOSE UNDER S 2.18(2)(b)

Pursuant to section 2.18(2)(b) of the *Crown Land Management Act 2016*, the Crown land specified in Column 2 of the following Schedule is proposed to be used or occupied under a relevant interest granted for the purpose(s) specified in Column 1 of the following Schedule.

The Hon Melinda Pavey, MP Minister for Water, Property & Housing

#### **Schedule**

Column 1

Education (relevant interest – Licence 612226) Aboriginal Cultural Activities (relevant interest – Licence 612226)

Community Purposes (relevant interest – Licence 612226)

Environmental Protection (relevant interest – Licence 612226)

Column 2

Reserve No. 1296

Public Purpose: Travelling Stock

Notified: 8-May-1882

File Reference: R1296/PURP001/001

Reference number:(n2020-1517)

#### **CROWN LAND MANAGEMENT ACT 2016**

#### NOTICE – CROWN LAND TO BE USED OR OCCUPIED FOR OTHER PURPOSE UNDER S 2.18(2)(b)

Pursuant to section 2.18(2)(b) of the *Crown Land Management Act 2016*, the Crown land specified in Column 2 of the following Schedule is proposed to be used or occupied under a relevant interest granted for the purpose(s) specified in Column 1 of the following Schedule.

The Hon Melinda Pavey, MP Minister for Water, Property & Housing

#### **Schedule**

Column 1

Education (relevant interest – Licence 612226) Aboriginal Cultural Activities (relevant interest – Licence 612226)

Community Purposes (relevant interest – Licence 612226)

Environmental Protection (relevant interest – Licence 612226)

Column 2

Reserve No. 97029

Public Purpose: Future Public Requirements

Notified: 28-Oct-1983

File Reference: R97029/PURP001/001

Reference number:(n2020-1518)

#### NOTICE - CROWN LAND TO BE USED OR OCCUPIED FOR OTHER PURPOSE UNDER S 2.18(2)(b)

Pursuant to section 2.18(2)(b) of the *Crown Land Management Act 2016*, the Crown land specified in Column 2 of the following Schedule is proposed to be used or occupied under a relevant interest granted for the purpose(s) specified in Column 1 of the following Schedule.

The Hon Melinda Pavey, MP Minister for Water, Property & Housing

#### **Schedule**

Column 1

Education (relevant interest – Licence 612226) Aboriginal Cultural Activities (relevant interest – Licence 612226)

Community Purposes (relevant interest – Licence 612226)

Environmental Protection (relevant interest – Licence 612226)

Column 2

Reserve No. 753271

Public Purpose: Future Public Requirements

Notified: 29-Jun-2007

File Reference: R753271/PURP001/001

Reference number: (n2020-1519)

#### **CROWN LAND MANAGEMENT ACT 2016**

#### NOTICE - CROWN LAND TO BE USED OR OCCUPIED FOR OTHER PURPOSE UNDER S 2.18(2)(b)

Pursuant to section 2.18(2)(b) of the *Crown Land Management Act 2016*, the Crown land specified in Column 2 of the following Schedule is proposed to be used or occupied under a relevant interest granted for the purpose(s) specified in Column 1 of the following Schedule.

The Hon Melinda Pavey, MP Minister for Water, Property & Housing

#### Schedule

Column 1

Pipeline (relevant interest – Licence 614074) Pump (relevant interest – Licence 614074) Column 2

Reserve No. 84334 Public Purpose: Generally Notified: 22-Mar-1963

File Reference: R84334/PURP005/001

Reference number:(n2020-1520)

#### **CROWN LAND MANAGEMENT ACT 2016**

#### NOTICE – CROWN LAND TO BE USED OR OCCUPIED FOR OTHER PURPOSE UNDER S 2.18(2)(b)

Pursuant to section 2.18(2)(b) of the *Crown Land Management Act 2016*, the Crown land specified in Column 2 of the following Schedule is proposed to be used or occupied under a relevant interest granted for the purpose(s) specified in Column 1 of the following Schedule.

The Hon Melinda Pavey, MP Minister for Water, Property & Housing

Pipeline (relevant interest – Licence 611695)

#### **Schedule**

Column 2

Column 1

Reserve No. 1011549

Public Purpose: Tourist Facilities And Services,

Community Purposes, Environmental Protection, Rural

Services, Public Recreation Notified: 5-May-2006

File Reference: R1011549/PURP002/001

Reference number:(n2020-1521)

#### NOTICE - CROWN LAND TO BE USED OR OCCUPIED FOR OTHER PURPOSE UNDER S 2.18(2)(b)

Pursuant to section 2.18(2)(b) of the *Crown Land Management Act 2016*, the Crown land specified in Column 2 of the following Schedule is proposed to be used or occupied under a relevant interest granted for the purpose(s) specified in Column 1 of the following Schedule.

The Hon Melinda Pavey, MP Minister for Water, Property & Housing

#### **Schedule**

Column 1 Column 2

Pipeline (relevant interest – Licence 611695) Reserve No. 3980 Pump Site (relevant interest – Licence 611695) Public Purpose: O

Public Purpose: Other Public Purposes, Recreation

Notified: 24-Sep-1887

File Reference: R3980/PURP001/001

Reference number: (n2020-1522)

#### **CROWN LAND MANAGEMENT ACT 2016**

#### NOTICE – CROWN LAND TO BE USED OR OCCUPIED FOR OTHER PURPOSE UNDER S 2.18(2)(b)

Pursuant to section 2.18(2)(b) of the *Crown Land Management Act 2016*, the Crown land specified in Column 2 of the following Schedule is proposed to be used or occupied under a relevant interest granted for the purpose(s) specified in Column 1 of the following Schedule.

The Hon Melinda Pavey, MP Minister for Water, Property & Housing

#### **Schedule**

#### Column 1 Column 2

Pipeline (relevant interest – Licence 611695) Pump Site (relevant interest – Licence 611695) Reserve No. 56146 Public Purpose: Generally Notified: 11-May-1923

File Reference: R56146/PURP032/001

Reference number:(n2020-1523)

#### **CROWN LAND MANAGEMENT ACT 2016**

#### NOTICE – CROWN LAND TO BE USED OR OCCUPIED FOR OTHER PURPOSE UNDER S 2.18(2)(b)

Pursuant to section 2.18(2)(b) of the *Crown Land Management Act 2016*, the Crown land specified in Column 2 of the following Schedule is proposed to be used or occupied under a relevant interest granted for the purpose(s) specified in Column 1 of the following Schedule.

The Hon Melinda Pavey, MP Minister for Water, Property & Housing

#### Schedule

## Column 1 Column 2

Pipeline (relevant interest – Licence 611695) Pump Site (relevant interest – Licence 611695) Reserve No. 1011268 Public Purpose: Future Public Requirements

Notified: 3-Feb-2006

File Reference: R1011268/PURP027/001

Reference number:(n2020-1524)

#### NOTICE - CROWN LAND TO BE USED OR OCCUPIED FOR OTHER PURPOSE UNDER S 2.18(2)(b)

Pursuant to section 2.18(2)(b) of the *Crown Land Management Act 2016*, the Crown land specified in Column 2 of the following Schedule is proposed to be used or occupied under a relevant interest granted for the purpose(s) specified in Column 1 of the following Schedule.

The Hon Melinda Pavey, MP Minister for Water, Property & Housing

#### **Schedule**

Column 1 Column 2

Pipeline (relevant interest – Licence 611695)

Reserve No. 395

Pump Site (relevant interest – Licence 611695)

Public Purpose: Y

Public Purpose: Water Supply, Access

Notified: 5-Dec-1983

File Reference: R395/PURP001/001

Reference number: (n2020-1525)

#### **CROWN LAND MANAGEMENT ACT 2016**

#### NOTICE – CROWN LAND TO BE USED OR OCCUPIED FOR OTHER PURPOSE UNDER S 2.18(2)(b)

Pursuant to section 2.18(2)(b) of the *Crown Land Management Act 2016*, the Crown land specified in Column 2 of the following Schedule is proposed to be used or occupied under a relevant interest granted for the purpose(s) specified in Column 1 of the following Schedule.

The Hon Melinda Pavey, MP Minister for Water, Property & Housing

#### **Schedule**

Column 1 Column 2

Pipeline (relevant interest – Licence 611695)

Pump Site (relevant interest – Licence 611695)

Reserve No. 2419

Public Purpose: Water
Notified: 25-Jul-1881

File Reference: R2419/PURP001/001

Reference number:(n2020-1526)

#### **CROWN LAND MANAGEMENT ACT 2016**

#### NOTICE – CROWN LAND TO BE USED OR OCCUPIED FOR OTHER PURPOSE UNDER S 2.18(2)(b)

Pursuant to section 2.18(2)(b) of the *Crown Land Management Act 2016*, the Crown land specified in Column 2 of the following Schedule is proposed to be used or occupied under a relevant interest granted for the purpose(s) specified in Column 1 of the following Schedule.

The Hon Melinda Pavey, MP Minister for Water, Property & Housing

#### Schedule

Column 1 Column 2

Access (relevant interest – Licence 601752) Reserve No. 40060

Public Purpose: Trigonometrical Purposes

Notified: 23-Dec-1905

File Reference: R40060/PURP001/001

Reference number:(n2020-1527)

#### NOTICE - CROWN LAND TO BE USED OR OCCUPIED FOR OTHER PURPOSE UNDER S 2.18(2)(b)

Pursuant to section 2.18(2)(b) of the *Crown Land Management Act 2016*, the Crown land specified in Column 2 of the following Schedule is proposed to be used or occupied under a relevant interest granted for the purpose(s) specified in Column 1 of the following Schedule.

The Hon Melinda Pavey, MP Minister for Water, Property & Housing

#### **Schedule**

#### Column 1

Building (relevant interest – Licence 612181) Amenities Building (relevant interest – Licence 612181)

#### Column 2

Reserve No. 140096

Public Purpose: Port Facilities And Services

Notified: 28-Jun-1996

File Reference: R140096/PURP002/001

Reference number: (n2020-1528)

#### **CROWN LAND MANAGEMENT ACT 2016**

#### NOTICE – CROWN LAND TO BE USED OR OCCUPIED FOR OTHER PURPOSE UNDER S 2.18(2)(b)

Pursuant to section 2.18(2)(b) of the *Crown Land Management Act 2016*, the Crown land specified in Column 2 of the following Schedule is proposed to be used or occupied under a relevant interest granted for the purpose(s) specified in Column 1 of the following Schedule.

The Hon Melinda Pavey, MP Minister for Water, Property & Housing

#### **Schedule**

#### Column 1

Building (relevant interest – Licence 612181) Amenities Building (relevant interest – Licence 612181)

#### Column 2

Reserve No. 1012196

Public Purpose: Access And Public Requirements, Rural Services, Tourism Purposes And Environmental

And Heritage Conservation Notified: 1-Sep-2006

File Reference: R1012196/PURP001/001

Reference number:(n2020-1529)

#### **CROWN LAND MANAGEMENT ACT 2016**

#### NOTICE - CROWN LAND TO BE USED OR OCCUPIED FOR OTHER PURPOSE UNDER S 2.18(2)(b)

Pursuant to section 2.18(2)(b) of the *Crown Land Management Act 2016*, the Crown land specified in Column 2 of the following Schedule is proposed to be used or occupied under a relevant interest granted for the purpose(s) specified in Column 1 of the following Schedule.

The Hon Melinda Pavey, MP Minister for Water, Property & Housing

#### Schedule

#### Column 1

Pipeline (relevant interest – Licence 610190)

#### Column 2

Reserve No. 61413

Public Purpose: Travelling Stock

Notified: 27-Sep-1929

File Reference: R61413/PURP001/001

Reference number:(n2020-1530)

#### NOTICE - CROWN LAND TO BE USED OR OCCUPIED FOR OTHER PURPOSE UNDER S 2.18(2)(b)

Pursuant to section 2.18(2)(b) of the *Crown Land Management Act 2016*, the Crown land specified in Column 2 of the following Schedule is proposed to be used or occupied under a relevant interest granted for the purpose(s) specified in Column 1 of the following Schedule.

The Hon Melinda Pavey, MP Minister for Water, Property & Housing

#### **Schedule**

Column 1 Column 2

Pipeline (relevant interest – Licence 610190) Reserve No. 48232

Public Purpose: Travelling Stock, Camping

Notified: 16-Oct-1912

File Reference: R48232/PURP001/001

Reference number: (n2020-1531)

#### **CROWN LAND MANAGEMENT ACT 2016**

#### NOTICE – CROWN LAND TO BE USED OR OCCUPIED FOR OTHER PURPOSE UNDER S 2.18(2)(b)

Pursuant to section 2.18(2)(b) of the *Crown Land Management Act 2016*, the Crown land specified in Column 2 of the following Schedule is proposed to be used or occupied under a relevant interest granted for the purpose(s) specified in Column 1 of the following Schedule.

The Hon Melinda Pavey, MP Minister for Water, Property & Housing

#### **Schedule**

Column 1 Column 2

Pipeline (relevant interest – Licence 610190)

Reserve No. 56146

Public Purpose: Generally

Notified: 11-May-1923

File Reference: R56146/PURP033/001

Reference number:(n2020-1532)

#### **CROWN LAND MANAGEMENT ACT 2016**

#### NOTICE - CROWN LAND TO BE USED OR OCCUPIED FOR OTHER PURPOSE UNDER S 2.18(2)(b)

Pursuant to section 2.18(2)(b) of the *Crown Land Management Act 2016*, the Crown land specified in Column 2 of the following Schedule is proposed to be used or occupied under a relevant interest granted for the purpose(s) specified in Column 1 of the following Schedule.

The Hon Melinda Pavey, MP Minister for Water, Property & Housing

#### Schedule

Column 1 Column 2

Pipeline (relevant interest - Licence 610190) Reserve No. 1011268

Public Purpose: Future Public Requirements

Notified: 3-Feb-2006

File Reference: R1011268/PURP028/001

Reference number:(n2020-1533)

#### NOTICE - CROWN LAND TO BE USED OR OCCUPIED FOR OTHER PURPOSE UNDER S 2.18(2)(b)

Pursuant to section 2.18(2)(b) of the *Crown Land Management Act 2016*, the Crown land specified in Column 2 of the following Schedule is proposed to be used or occupied under a relevant interest granted for the purpose(s) specified in Column 1 of the following Schedule.

The Hon Melinda Pavey, MP Minister for Water, Property & Housing

#### **Schedule**

Column 1 Column 2

Pipeline (relevant interest – Licence 610190) Reserve No. 53122

Public Purpose: Travelling Stock

Notified: 20-Dec-1918

File Reference: R53122/PURP001/001

Reference number: (n2020-1534)

#### **CROWN LAND MANAGEMENT ACT 2016**

#### NOTICE – CROWN LAND TO BE USED OR OCCUPIED FOR OTHER PURPOSE UNDER S 2.18(2)(b)

Pursuant to section 2.18(2)(b) of the *Crown Land Management Act 2016*, the Crown land specified in Column 2 of the following Schedule is proposed to be used or occupied under a relevant interest granted for the purpose(s) specified in Column 1 of the following Schedule.

The Hon Melinda Pavey, MP Minister for Water, Property & Housing

#### **Schedule**

Column 1 Column 2

Grazing (relevant interest – Licence 607533) Reserve No. 61413

Public Purpose: Travelling Stock

Notified: 27-Sep-1929

File Reference: R61413/PURP002/001

Reference number: (n2020-1535)

#### **CROWN LAND MANAGEMENT ACT 2016**

#### NOTICE – CROWN LAND TO BE USED OR OCCUPIED FOR OTHER PURPOSE UNDER S 2.18(2)(b)

Pursuant to section 2.18(2)(b) of the *Crown Land Management Act 2016*, the Crown land specified in Column 2 of the following Schedule is proposed to be used or occupied under a relevant interest granted for the purpose(s) specified in Column 1 of the following Schedule.

The Hon Melinda Pavey, MP Minister for Water, Property & Housing

#### Schedule

Column 1 Column 2

Irrigation Channel (relevant interest – Licence 612133) Reserve No. 38287

Access (relevant interest – Licence 612133) Public Purpose: Travelling Stock

Drainage (relevant interest – Licence 612133) Notified: 24-Sep-1904

File Reference: R38287/PURP001/001

Reference number:(n2020-1536)

#### NOTICE – CROWN LAND TO BE USED OR OCCUPIED FOR OTHER PURPOSE UNDER S 2.18(2)(b)

Pursuant to section 2.18(2)(b) of the *Crown Land Management Act 2016*, the Crown land specified in Column 2 of the following Schedule is proposed to be used or occupied under a relevant interest granted for the purpose(s) specified in Column 1 of the following Schedule.

The Hon Melinda Pavey, MP Minister for Water, Property & Housing

#### **Schedule**

Column 1 Column 2

Jetty (relevant interest – Licence 609804) Reclamation (relevant interest – Licence 609804) Seawall (relevant interest – Licence 609804) Steps (relevant interest – Licence 609804)

Public Purpose: Future Public Requirements

Notified: 3-Feb-2006

Reserve No. 1011268

File Reference: R1011268/PURP029/001

Reference number: (n2020-1537)

#### **CROWN LAND MANAGEMENT ACT 2016**

#### NOTICE – CROWN LAND TO BE USED OR OCCUPIED FOR OTHER PURPOSE UNDER S 2.18(2)(b)

Pursuant to section 2.18(2)(b) of the *Crown Land Management Act 2016*, the Crown land specified in Column 2 of the following Schedule is proposed to be used or occupied under a relevant interest granted for the purpose(s) specified in Column 1 of the following Schedule.

The Hon Melinda Pavey, MP Minister for Water, Property & Housing

#### **Schedule**

#### Column 1 Column 2

Pump Site (relevant interest – Licence 610961) Pipeline (relevant interest – Licence 610961) Reserve No. 56146 Public Purpose: Generally Notified: 11-May-1923

File Reference: R56146/PURP035/001

Reference number: (n2020-1538)

#### **CROWN LAND MANAGEMENT ACT 2016**

#### NOTICE - CROWN LAND TO BE USED OR OCCUPIED FOR OTHER PURPOSE UNDER S 2.18(2)(b)

Pursuant to section 2.18(2)(b) of the *Crown Land Management Act 2016*, the Crown land specified in Column 2 of the following Schedule is proposed to be used or occupied under a relevant interest granted for the purpose(s) specified in Column 1 of the following Schedule.

The Hon Melinda Pavey, MP Minister for Water, Property & Housing

#### Schedule

#### Column 1 Column 2

Pump Site (relevant interest – Licence 610961) Pipeline (relevant interest – Licence 610961) Reserve No. 1011268

Public Purpose: Future Public Requirements

Notified: 3-Feb-2006

File Reference: R1011268/PURP030/001

Reference number:(n2020-1539)

#### NOTICE - CROWN LAND TO BE USED OR OCCUPIED FOR OTHER PURPOSE UNDER S 2.18(2)(b)

Pursuant to section 2.18(2)(b) of the Crown Land Management Act 2016, the Crown land specified in Column 2 of the following Schedule is proposed to be used or occupied under a relevant interest granted for the purpose(s) specified in Column 1 of the following Schedule.

The Hon Melinda Pavey, MP Minister for Water, Property & Housing

#### **Schedule**

Column 1 Column 2

Pipeline (relevant interest – Licence 610961) Reserve No. 2050

Pump Site (relevant interest – Licence 610961) Public Purpose: Travelling Stock

Notified: 26-May-1884

File Reference: R2050/PURP001/001

Reference number: (n2020-1540)

#### **CROWN LAND MANAGEMENT ACT 2016**

#### NOTICE – CROWN LAND TO BE USED OR OCCUPIED FOR OTHER PURPOSE UNDER S 2.18(2)(b)

Pursuant to section 2.18(2)(b) of the Crown Land Management Act 2016, the Crown land specified in Column 2 of the following Schedule is proposed to be used or occupied under a relevant interest granted for the purpose(s) specified in Column 1 of the following Schedule.

The Hon Melinda Pavev, MP Minister for Water, Property & Housing

#### **Schedule**

Column 1 Column 2

Building (relevant interest – Licence 615145) Reserve No. 180072

Erection Of Buildings (relevant interest – Licence

615145)

Car Park (relevant interest – Licence 615145)

Port Facilities And Services (relevant interest – Licence 615145)

Public Purpose: Port Facilities And Services

Notified: 28-Jun-1996

File Reference: R180072/PURP001/001

Reference number: (n2020-1541)

#### **CROWN LAND MANAGEMENT ACT 2016**

#### NOTICE - CROWN LAND TO BE USED OR OCCUPIED FOR OTHER PURPOSE UNDER S 2.18(2)(b)

Pursuant to section 2.18(2)(b) of the Crown Land Management Act 2016, the Crown land specified in Column 2 of the following Schedule is proposed to be used or occupied under a relevant interest granted for the purpose(s) specified in Column 1 of the following Schedule.

The Hon Melinda Pavey, MP Minister for Water, Property & Housing

#### **Schedule**

Column 2 Column 1

Building (relevant interest – Licence 615145) Reserve No. 1012388

Erection Of Buildings (relevant interest – Licence

615145)

Car Park (relevant interest – Licence 615145)

Port Facilities And Services (relevant interest – Licence

615145)

Public Purpose: Access And Public Requirements,

Rural Services, Tourism Purposes And Environmental

And Heritage Conservation

Notified: 15-Sep-2006

File Reference: R1012388/PURP001/001

Reference number:(n2020-1542)

#### NOTICE - CROWN LAND TO BE USED OR OCCUPIED FOR OTHER PURPOSE UNDER S 2.18(2)(b)

Pursuant to section 2.18(2)(b) of the *Crown Land Management Act 2016*, the Crown land specified in Column 2 of the following Schedule is proposed to be used or occupied under a relevant interest granted for the purpose(s) specified in Column 1 of the following Schedule.

The Hon Melinda Pavey, MP Minister for Water, Property & Housing

#### **Schedule**

Column 1 Column 2

Shed (relevant interest – Licence 612839) Reserve No. 180071

Environmental Protection (relevant interest – Licence Public Purpose: Port Facilities And Services

612839) Notified: 28-Jun-1996

Storage Area (relevant interest – Licence 612839) File Reference: R180071/PURP001/001

Reference number: (n2020-1543)

#### **CROWN LAND MANAGEMENT ACT 2016**

#### NOTICE – CROWN LAND TO BE USED OR OCCUPIED FOR OTHER PURPOSE UNDER S 2.18(2)(b)

Pursuant to section 2.18(2)(b) of the *Crown Land Management Act 2016*, the Crown land specified in Column 2 of the following Schedule is proposed to be used or occupied under a relevant interest granted for the purpose(s) specified in Column 1 of the following Schedule.

The Hon Melinda Pavey, MP Minister for Water, Property & Housing

#### **Schedule**

Column 1 Column 2

Pipeline (relevant interest – Licence 616461)

Reserve No. 56146

Public Purpose: Generally

Notified: 11-May-1923

File Reference: R56146/PURP040/001

Reference number: (n2020-1544)

#### **CROWN LAND MANAGEMENT ACT 2016**

#### NOTICE - CROWN LAND TO BE USED OR OCCUPIED FOR OTHER PURPOSE UNDER S 2.18(2)(b)

Pursuant to section 2.18(2)(b) of the *Crown Land Management Act 2016*, the Crown land specified in Column 2 of the following Schedule is proposed to be used or occupied under a relevant interest granted for the purpose(s) specified in Column 1 of the following Schedule.

The Hon Melinda Pavey, MP Minister for Water, Property & Housing

#### Schedule

Column 1 Column 2

Pipeline (relevant interest – Licence 616461) Reserve No. 1011268

Public Purpose: Future Public Requirements

Notified: 3-Feb-2006

File Reference: R1011268/PURP034/001

Reference number:(n2020-1545)

#### NOTICE - CROWN LAND TO BE USED OR OCCUPIED FOR OTHER PURPOSE UNDER S 2.18(2)(b)

Pursuant to section 2.18(2)(b) of the *Crown Land Management Act 2016*, the Crown land specified in Column 2 of the following Schedule is proposed to be used or occupied under a relevant interest granted for the purpose(s) specified in Column 1 of the following Schedule.

The Hon Melinda Pavey, MP Minister for Water, Property & Housing

#### **Schedule**

Column 1 Column 2

Pipeline (relevant interest – Licence 617143) Reserve No. 56146

Public Purpose: Generally Notified: 11-May-1923

File Reference: R56146/PURP041/001

Reference number: (n2020-1546)

#### **CROWN LAND MANAGEMENT ACT 2016**

#### NOTICE – CROWN LAND TO BE USED OR OCCUPIED FOR OTHER PURPOSE UNDER S 2.18(2)(b)

Pursuant to section 2.18(2)(b) of the *Crown Land Management Act 2016*, the Crown land specified in Column 2 of the following Schedule is proposed to be used or occupied under a relevant interest granted for the purpose(s) specified in Column 1 of the following Schedule.

The Hon Melinda Pavey, MP Minister for Water, Property & Housing

#### **Schedule**

#### Column 1 Column 2

Pipeline (relevant interest – Licence 617143) Reserve No. 1011268

Public Purpose: Future Public Requirements

Notified: 3-Feb-2006

File Reference: R1011268/PURP035/001

Reference number: (n2020-1547)

#### **CROWN LAND MANAGEMENT ACT 2016**

#### NOTICE – CROWN LAND TO BE USED OR OCCUPIED FOR OTHER PURPOSE UNDER S 2.18(2)(b)

Pursuant to section 2.18(2)(b) of the *Crown Land Management Act 2016*, the Crown land specified in Column 2 of the following Schedule is proposed to be used or occupied under a relevant interest granted for the purpose(s) specified in Column 1 of the following Schedule.

The Hon Melinda Pavey, MP Minister for Water, Property & Housing

#### Schedule

#### Column 1 Column 2

Pipeline (relevant interest – Licence 614074) Pump (relevant interest – Licence 614074) Reserve No. 1011268

Public Purpose: Future Public Requirements

Notified: 3-Feb-2006

File Reference: R1011268/PURP036/001

Reference number:(n2020-1548)

#### NOTICE - CROWN LAND TO BE USED OR OCCUPIED FOR OTHER PURPOSE UNDER S 2.18(2)(b)

Pursuant to section 2.18(2)(b) of the *Crown Land Management Act 2016*, the Crown land specified in Column 2 of the following Schedule is proposed to be used or occupied under a relevant interest granted for the purpose(s) specified in Column 1 of the following Schedule.

The Hon Melinda Pavey, MP Minister for Water, Property & Housing

#### **Schedule**

Column 1 Column 2

Boardwalk (relevant interest – Licence 610846) Reserve No. 56146

Public Purpose: Generally Notified: 11-May-1923

File Reference: R56146/PURP042/001

Reference number: (n2020-1549)

#### **CROWN LAND MANAGEMENT ACT 2016**

#### NOTICE – CROWN LAND TO BE USED OR OCCUPIED FOR OTHER PURPOSE UNDER S 2.18(2)(b)

Pursuant to section 2.18(2)(b) of the *Crown Land Management Act 2016*, the Crown land specified in Column 2 of the following Schedule is proposed to be used or occupied under a relevant interest granted for the purpose(s) specified in Column 1 of the following Schedule.

The Hon Melinda Pavey, MP Minister for Water, Property & Housing

#### **Schedule**

Column 1 Column 2

Boardwalk (relevant interest – Licence 610846) Reserve No. 1011268

Public Purpose: Future Public Requirements

Notified: 3-Feb-2006

File Reference: R1011268/PURP037/001

Reference number:(n2020-1550)

#### **CROWN LAND MANAGEMENT ACT 2016**

#### APPOINTMENT OF CROWN LAND MANAGER

Pursuant to clause 3.3 of Part 3 to the *Crown Land Management Act 2016*, the persons specified in Schedule 1 hereunder are appointed, for the terms of office specified in that Schedule, as Crown land manager of the land referred to in Schedule 2.

It is a condition of the appointment that the performance of duties as Crown land manager must be in compliance with the code of conduct adopted under section 440 of the *Local Government Act 1993*.

The Hon Melinda Pavey, MP Minister for Water, Property & Housing

#### Schedule 1

Cootamundra-Gundagai Regional Council (ABN: 46 211 642 339)

For a term commencing the day of this notice

#### Schedule 2

Part Reserve No. 84801

Reserve Purpose: Sewage Farm

Notified: 13-Mar-1964

Notes: That part of R 84801 shown by red edge and blue tint being Lots 441/751421, 7030/1026429, 7013/

1028155, part of 562/751421 and part of 6/1154913

File Reference: R84801/MGT001/002



Reference number:(n2020-1551)

# **Water Notices**



New South Wales

# Controlled Allocation Order (Various Groundwater Sources) 2020

under the

# Water Management Act 2000

I, Graham Attenborough, Executive Director Programs and Services – Water, having delegated authority from the Minister for Water, Property and Housing, in pursuance of section 65 of the *Water Management Act 2000*, declare that the right to apply for an access licence for specified water sources is to be acquired by tender as set out in the following Order.

Dated 23 May 2020.

#### **GRAHAM ATTENBOROUGH**

Executive Director Programs and Services – Water Department of Planning, Industry & Environment (by delegation)

#### **Explanatory note**

This Order is made under section 65 of the *Water Management Act 2000*. The object of this Order is to declare that the right to apply for an aquifer access licence in respect of the water sources specified in Schedule 1 is to be acquired by way of tender. The tender is to be conducted through a Registration of Interest Process according to the Terms and Conditions at Schedule 2. For each water source specified in Schedule 1, persons may register their interest in obtaining the right to apply for an aquifer access licence up to the quantity of units of access licence share component specified for that water source.

# **Controlled Allocation Order (Various Groundwater Sources) 2020**

under the

Water Management Act 2000

#### 1 Name of Order

This Order is the Controlled Allocation Order (Various Groundwater Sources) 2020.

#### 2 Commencement

This Order commences on the day on which it is published in the NSW Government Gazette.

#### 3 Duration

This Order will remain in force until 28 May 2021, unless that date is extended by order before that date or this Order is repealed before that date.

## 4 Water sources to which this Order applies

1) Subject to clause 4(2), this Order applies to each water source specified in Column 2 of Schedule 1 to this Order as described in the water sharing plan specified in Column 1 of Schedule 1 for that water source.

**Note**: Some of the water sharing plans specified in Column 1 of Schedule 1 to this Order may be repealed and remade while this Order is in force. The repeal, replacement or amendment of a water sharing plan specified in Column 1 of Schedule 1 does not affect the application of this Order to the water source as described in that water sharing plan.

2) Where a management zone is specified in Column 5 of Schedule 1, this Order only applies to the part of the water source specified in Column 2 of Schedule 1 that is within the management zone specified in Column 5 of Schedule 1.

#### 5 Controlled allocation of aquifer access licences

- 1) The right to apply for an access licence in respect of the water sources to which this Order applies is limited to the category aquifer access licence.
- 2) The right to apply for an aquifer access licence in respect of the water sources to which this Order applies:
  - a) cannot exceed the quantity of units of access licence share component (unit shares) specified in Column 3 of Schedule 1 for the water source specified in Column 2 of Schedule 1, and
  - b) is to be acquired by tender for a price not less than the amount specified in Column 4 of Schedule 1 for a unit share in that water source.

**Note:** The right to apply for an aquifer access licence does not include the right to apply for an aquifer (general security) access licence or an aquifer (high security) access licence which are different categories of access licence.

# 6 Subcategories of aquifer access licence

The right to apply for an aquifer access licence under this Order does not include the right to apply for a subcategory of aquifer access licence.

# 7 Controlled allocation process

The tender is to be carried out in the form of a Registration of Interest process in accordance with the Terms and Conditions set out at Schedule 2 to this Order.

# **SCHEDULE 1**

Column 1	Column 2	Column 3	Column 4	Column 5
Water Sharing Plan	Water source	Quantity of unit shares per water source	Minimum bid price per unit share \$	Management zone in the water source specified in Column 2
Water Sharing Plan for the NSW Murray Darling Basin Fractured Rock Groundwater Sources 2011	Adelaide Fold Belt MDB Groundwater Source	78	500	
	Kanmantoo Fold Belt MDB Groundwater Source	349	500	
	Lachlan Fold Belt MDB Groundwater Source	3618	650	Lachlan Fold Belt MDB (Other) Management Zone
	New England Fold Belt MDB Groundwater Source	579	750	
Water Sharing Plan for the NSW Murray Darling Basin Porous Rock Groundwater Sources 2011	Sydney Basin MDB Groundwater Source	346	650	
	Gunnedah-Oxley Basin MDB Groundwater Source	4043	650	Gunnedah-Oxley Basin MDB (Other) Management Zone
	Western Murray Porous Rock Groundwater Source	6652	500	
Water Sharing Plan for the North Western Unregulated and Fractured Rock Water Sources 2011	Adelaide Fold Belt North Western Groundwater Source	1171	500	
	Kanmantoo Fold Belt North Western Groundwater Source	1077	500	
Water Sharing Plan for the	GAB Surat Shallow Groundwater Source	377	500	
NSW Great Artesian Basin Shallow Groundwater Sources 2011	GAB Warrego Shallow Groundwater Source	1387	500	
Water Sharing Plan for the Greater Metropolitan Region Groundwater Sources 2011	Coxs River Fractured Rock Groundwater Source	282	650	
	Goulburn Fractured Rock Groundwater Source	1868	650	
	Hawkesbury Alluvium Groundwater Source	49	500	
	Metropolitan Coastal Sands Groundwater Source	1071	500	
	Sydney Basin Central Groundwater Source	1102	500	
	Sydney Basin North Groundwater Source	750	750	
	Sydney Basin South Groundwater Source	2731	650	

Column 1	Column 2	Column 3	Column 4	Column 5
Water Sharing Plan	Water source	Quantity of unit shares per water source	Minimum bid price per unit share \$	Management zone in the water source specified in Column 2
Water Sharing Plan for the North Coast Coastal Sands Groundwater Sources 2016	Bellinger-Nambucca Coastal Sands Groundwater Source	43	500	
	Clarence Coastal Sands Groundwater Source	184	500	
	Coffs Harbour Coastal Sands Groundwater Source	137	500	
	Great Lakes Coastal Sands Groundwater Source	611	500	
	Hastings Coastal Sands Groundwater Source	305	500	
	Hawkesbury to Hunter Coastal Sands Groundwater Source	813	500	
	Macleay Coastal Sands Groundwater Source	282	500	
	Manning-Camden Haven Coastal Sands Groundwater Source	143	500	
	Richmond Coastal Sands Groundwater Source	769	500	
	Stockton Groundwater Source	635	500	
	Tweed-Brunswick Coastal Sands Groundwater Source	793	500	
Water Sharing Plan for the	Bulahdelah Sandstone Groundwater Source	6	500	
North Coast Fractured and Porous Rock Groundwater Sources 2016	Clarence Moreton Basin Groundwater Source	13267	500	
	Comboyne Basalt Groundwater Source	82	500	
	Dorrigo Basalt Groundwater Source	183	500	
	Liverpool Ranges Basalt Coast Groundwater Source	386	500	
	Lorne Basin Groundwater Source	409	500	
	New England Fold Belt Coast Groundwater Source	1529	500	
	North Coast Volcanics Groundwater Source	265	500	
Water Sharing Plan for the South Coast Groundwater Sources 2016	Lachlan Fold Belt Coast Groundwater Source	704	500	
	South East Coastal Sands Groundwater Source	212	500	
	Sydney Basin-South Coast Groundwater Source	936	500	

Column 1	Column 2	Column 3	Column 4	Column 5
Water Sharing Plan	Water source	Quantity of unit shares per water source	Minimum bid price per unit share \$	Management zone in the water source specified in Column 2
Water Sharing Plan for the Brunswick Unregulated and Alluvial Water Sources 2016	Brunswick River Coastal Floodplain Alluvial Groundwater Source	35	500	
Water Sharing Plan for the Macleay Unregulated and Alluvial Water Sources 2016	Coastal Macleay Floodplain Alluvial Groundwater Source	70	500	
Water Sharing Plan for the Nambucca Unregulated and Alluvial Water Sources 2016	Coastal Nambucca Floodplain Alluvial Groundwater Source	40	500	

#### Notes:

- 1. Where a management zone is specified in Column 5 of Schedule 1, applications can only be made in the controlled allocation process under this Order for unit shares in that management zone.
- 2. If the water source nominated by a participant in the controlled allocation process under this Order is no longer available during the Registration of Interest (**Rol**) period, the relevant application fee paid will be refunded. A water source may be removed from Column 2 of Schedule 1 of this Order, or the number of unit shares in Column 3 of Schedule 1 may be decreased, in order to meet critical water needs as a result of the NSW drought during the Rol period.

#### **SCHEDULE 2**

#### **Terms and Conditions for the Controlled Allocation Process**

#### Introduction

The Crown in right of the State of New South Wales acting through the Department of Planning, Industry & Environment (the **Department**) is conducting a tender process which calls for persons to register their interest in obtaining the right to apply for an access licence (category aquifer access licence) in a number of groundwater sources that have unassigned water.

Unassigned water exists in groundwater sources where current water requirements are less than the limits specified in water sharing plans. Current water requirements include licensed volumes plus volumes required to meet basic landholder rights.<sup>1</sup>

For water sources that are managed under the Commonwealth's *Basin Plan 2012* (**Basin Plan**), the unassigned water volume is calculated by subtracting current water requirements from the sustainable diversion limit that applies under the Basin Plan.

For water sources outside the Murray-Darling Basin, the unassigned water volume is calculated by subtracting current water requirements from the long term average extraction limit specified in the water sharing plans.

Long term average extraction limits in water sharing plans and sustainable diversion limits in the Basin Plan have been set to ensure that water is reserved for the environment.

This document sets out the Terms and Conditions (**Terms and Conditions**) under which the process for the controlled allocation of aquifer access licenses (**Controlled Allocation Process**) is to be conducted and sets out the rights and obligations of participants in the Controlled Allocation Process.

An outcomes report for this Order will be published at the end of the term of this Order, on the Department's website. Details of the quantity of share units granted under aquifer access licenses (access licenses) and price paid per unit share will be available in this report.

# Important note

The right that is the subject of the Controlled Allocation Process is the right to apply for an access licence. Should a participant be successful in gaining the right to apply for an access licence, this does not necessarily mean that an access licence will be granted when it is applied for. If successful in gaining the right to apply for an access licence, the participant will need to lodge an access licence application which will be determined in accordance with the requirements of the relevant water sharing plan and the *Water Management Act 2000* (**Act**).

The Water Sharing Plan for the NSW Murray Darling Basin Fractured Rock Groundwater Sources 2011, the Water Sharing Plan for the NSW Murray Darling Basin Porous Rock Groundwater Sources 2011 and the Water Sharing Plan for the NSW Great Artesian Basin

-

<sup>&</sup>lt;sup>1</sup> In groundwater sources a basic landholder right includes water taken from the groundwater source f or domestic consumption and stock watering and water taken from the groundwater source in the exercise of native title rights.

Shallow Groundwater Sources 2011 may be repealed and remade while this Order is in force. A consequence of the repeal and remake is that when a successful participant in the Controlled Allocation Process applies for an access licence, the application will be subject to the rules in the replacement water sharing plan.

There are restrictions on granting access licences in certain water sources due to management zone rules in relevant water sharing plans specified in Schedule 1 to this Order. The Registration of Interest (**Rol**) form makes provision for a management zone to be specified in relation to a water source.

A successful participant's licence application will also be conditional upon the participant complying with the Terms and Conditions.

The successful participant may also need to, and bears the risk of, obtaining further approvals to take and/or use the water. These may include, for example, a water supply work approval and/or a water use approval under the Act or an approval/consent under the *Environmental Planning and Assessment Act 1979* (**EP&A Act**). Prior to taking water the participant will also need to ensure that a water supply work or extraction point is nominated on the access licence. There may be restrictions on nominating a work in certain water sources due to management zone rules. Participants should check with the Natural Resources Access Regulator (**NRAR**) or WaterNSW <sup>2</sup> to confirm whether there are any restrictions which may prevent them obtaining and using the necessary licences and approvals to take water in their desired manner.

Purchasing a right to apply for an access licence through the Controlled Allocation Process does not guarantee that groundwater of a particular yield or quality will be able to be accessed by the successful participant. This is because groundwater yield and quality can vary throughout a groundwater source. If successful participants are unable to access suitable groundwater they may be able to sell their access licence on the water market.

The NRAR is responsible for water licences and approvals required by or for:

- Government agencies, including other NSW government agencies, local councils and the Commonwealth
- State owned corporations
- Major water utilities, water supply authorities and local water utilities
- Licensed network operators under the Water Industry Competition Act 2006
- Major developments (state significant developments and state significant infrastructure)
- Mining companies
- Irrigation corporations
- Schools and hospitals
- · Aboriginal communities and businesses
- Floodplain harvesting
- Controlled activities carried out in, on or beside rivers, lakes and estuaries

WaterNSW is responsible for water licences and approvals required by:

- Rural landholders
- Rural industries
- Developments which are not state significant development or state significant infrastructure, as defined under the EP& A Act

**WaterNSW** is also responsible for processing of water access licence dealings, and managing information relating to licence shares and water allocations.

<sup>&</sup>lt;sup>2</sup> Responsibilities for granting and managing water licences and approvals are shared between NRAR and WaterNSW.

#### Part 1 – Overview

- 1.1 The Department will conduct the Controlled Allocation Process under the Controlled Allocation Order (Various Groundwater Sources) 2020 (Order) in accordance with the Terms and Conditions.
- 1.2 The Controlled Allocation Process will involve one Rol period during which the water specified in Schedule 1 to this Order will be made available.
- 1.3 The minimum price per unit of access licence share component (**unit share**) in each water source is specified in Schedule 1 to this Order.
- 1.4 Participants must nominate:
  - a) The water source specified in Column 2 of Schedule 1 to this Order (and the management zone within the water source if specified in Column 5 of Schedule 1),
  - b) The price per unit share at or above the amount specified in Column 4 of Schedule 1 that they are willing to pay for the right to apply for an access licence in the relevant water source. The price must be a full dollar amount, and
  - c) The number of whole unit shares they wish to purchase.

#### Notes:

- 1. An Rol application nominating a management zone that is not specified in Column 5 of Schedule 1 will be invalid.
- 2. An application nominating a price per unit share lower than the amount specified in Column 4 of Schedule 1 will be invalid.
- 1.5 Successful notices will be issued to participants offering the highest price (above the minimum price) per unit share for a water source, until the available unit shares have been exhausted or an Executive Director of the Department (Executive Director) decides to hold over remaining unit shares to a subsequent Controlled Allocation Process.
- 1.6 Participants who receive successful notices must, within 30 days, complete payment or withdraw from the Controlled Allocation Process, unless an extension for payment or application for late withdrawal is granted.
- 1.7 Participants who receive successful notices and complete payment of the total purchase price must apply for an access licence within 30 days of payment.
- 1.8 If an access licence application arising from the Controlled Allocation Process is refused, or an application for late withdrawal is granted after the total purchase price has been paid, the Department will refund the total purchase price paid by the participant.

1.9 A participant who commits a default under this Order may be precluded from participating in this current and future Controlled Allocation Processes.

#### Part 2 – The Registration of Interest (RoI) process

- 2.1 The Rol process will consist of a 30 day Rol period which will commence on 30 June 2020 (**Commencement Date**). On the Commencement Date, a notice will be published on the Department website (https://www.dpie.nsw.gov.au) notifying of the right to register interest within 30 days.
- 2.2 To register interest in the Rol period, a participant must within the 30 day Rol period:
  - a) Complete the Rol form available on the Department website as at the date of the application, and
  - b) Submit both the completed Rol form and an application fee of \$150 (**Rol Application**) to the Department in the manner specified on the form.

#### Notes:

- 1. Rol Applications not submitted to the Department within the 30 day Rol period will not be accepted. Applicants should carefully follow the instructions on the Rol form. The Department may request more information about an application.
- 2. A person may, or may not, be successful in their Rol Application within the Rol period.
- 3. The application fee will not be refunded unless the water source nominated by a person in the Controlled Allocation Process is no longer available during the Rol period. A water source may be removed from Column 2 of Schedule 1 of this Order, or the number of unit shares in Column 3 of Schedule 1 may be decreased, in order to meet critical water needs as a result of drought or other issues affecting the ability to meet critical water needs during the Rol period.
- 4. Rol forms will only be available on the Department website during the 30 day Rol period.
- 2.3 A right to apply for an access licence that is gained through the Controlled Allocation Process is not transferable.

#### Notes:

- The only person who can apply for an access licence arising from the Controlled Allocation Process is the person who submits a successful Rol Application. If the access licence is to be held by more than one person, each person must be identified in the Rol Application.
- 2. 'Person' has the same meaning as defined in section 21 of the Interpretation Act 1987.
- 2.4 If a participant is seeking to acquire a right to apply for access licences in more than one water source, they must lodge a separate Rol Application for each water source.
- 2.5 A participant may make multiple bids at different price points for unit shares within the same water source during the Rol period by submitting a separate Rol Application for each bid. In these circumstances:

- a) Each bid will be processed separately, and
- b) The Terms and Conditions apply in relation to each successful bid.

Note: A person who is successful in more than one bid must, unless they withdraw the bid within the initial 30 day period, pay the total purchase price and lodge a valid access licence application for each successful bid – see Part 4 of this Schedule.

- 2.6 Participants in the Controlled Allocation Process must:
  - a) Not engage in unethical or collusive behaviour or seek to obtain an unfair advantage, and
  - b) Comply with standards of behaviour in Sections 1 & 2 of the Supplier Code of Conduct as applicable.

#### Notes:

- A copy of the Supplier Code of Conduct is available at <a href="https://buy.nsw.gov.au/policy-library/policies/supplier-code-of-conduct">https://buy.nsw.gov.au/policy-library/policies/supplier-code-of-conduct</a> and Sections 1 & 2 of the Support Code of Conduct is extracted at Annexure A.
- 2) Under Part 5 of this Schedule, this behaviour may preclude a participant from participating in this current and future controlled allocation processes.

#### Part 3 – Selection of successful Rol Applications

- 3.1 Subject to clauses 3.2 to 3.4, the right to apply for an access licence in each water source will be offered to the participant who has submitted an Rol Application with the highest price for that right in the Rol period, provided that the price is at or above the minimum price per unit share set out in Column 4 of Schedule 1.
- 3.2 If, within the Rol period, the unit shares available in a water source are not fully exhausted by the highest offered price per unit share, then a right to apply for an access licence may continue to be awarded to participants who have submitted Rol Applications in the order of the next highest price per unit share until:
  - a) The unit shares available for that water source have been fully allocated,
  - b) There are no further bids at or above the minimum price, or
  - c) An Executive Director decides to hold over any remaining unit shares to a future controlled allocation order made under section 65 of the Act.
- 3.3 If two or more Rol Applications in the Rol period include:
  - a) Bids at the same highest price per unit share in the same water source, or
  - b) Bids at the same next highest price per unit share in the same water source (as described in clause 3.2), and
  - c) The sum of the unit shares applied for is greater than the unit shares available for the RoI period, then rights to apply for access licences will be distributed proportionally between the participants who submitted those RoI Applications according to the number of unit shares of each bid, to the extent they can be apportioned as full unit shares.

Note: This means a participant may only successfully obtain the right to apply for an access licence for some (but not all) of the unit shares applied for in an Rol Application.

- 3.4 An Executive Director may refuse (including by refusing to consider) an Rol Application at their discretion for any reason, including but not limited to circumstances where the Executive Director:
  - a) Reasonably believes that the participant has engaged in collusive behaviour, or
  - b) Is not satisfied that the Rol Application was submitted within a Rol period.

# Part 4 – Rights and obligations of participants

- 4.1 Upon the expiration of the Rol period, an Executive Director will:
  - a) Determine the successful Rol Applications based on the criteria set out in Part 3,
  - b) Issue successful participants with written notice (Successful Notice) that sets out:
    - i. the price at which the participant has, subject to full payment of the total purchase price for all unit shares specified in the Successful Notice (Total Purchase Price), been offered the right to apply for an access licence, and
    - ii. the number of unit shares, the water source, and, if applicable, the management zone to which the access licence application may relate, and
  - c) Issue non-successful participants with written notice (Unsuccessful Notice) that they were not successful in the Rol period. Participants may withdraw from the Controlled Allocation Process by notice in writing to the Executive Director specified in the Unsuccessful Notice or maintain the option of being issued a subsequent Successful Notice (see clause 4.2).
- 4.2 After the end of the Rol period and prior to the repeal or expiry of this Order, an Executive Director may issue a Successful Notice to any continuing participant who had previously been issued an Unsuccessful Notice.
- 4.3 A successful participant must either:
  - a) **Complete payment:** Pay the Total Purchase Price in the manner set out in the Successful Notice within 30 days of issue of a Successful Notice, or
  - b) Withdraw: Withdraw from the Controlled Allocation Process within 30 days of issue of a Successful Notice by written notice to the Executive Director specified on the Successful Notice.
- 4.4 A participant acquires the right to apply for an access licence under section 65 of the Act when the Total Purchase Price has been paid.
- 4.5 Upon receipt of the Total Purchase Price, the Department will generate a reference number for the access licence application (**Reference Number**) and provide it to the participant.
- 4.6 A participant must apply for an access licence for the total unit shares specified in the Successful Notice within 30 days of the issue of a Reference Number.

#### Note:

1. The access licence application form and fee details will be provided to the participant by the Department when the Reference Number is issued. WaterNSW and NRAR process access

- licence applications (see "Important note").
- 2. The access licence application should be made pursuant to section 61(1)(c) of the Act.
- 4.7 Where an access licence application arising from the Controlled Allocation Process is refused, the Department will refund the Total Purchase Price paid by the participant. The access licence application fees will not be refunded and the Reference Number will be cancelled.

#### Late withdrawal from the Controlled Allocation Process

- 4.8 If a successful participant wishes to withdraw from the Controlled Allocation Process more than 30 days after issue of a Successful Notice the participant may, by written notice to the Executive Director specified on the Successful Notice, apply to withdraw from the Controlled Allocation Process. The notice must set out the reasons for the request and the delay in deciding to withdraw and may be made any time prior to determination of an access licence application arising from the Controlled Allocation Process.
- 4.9 An Executive Director may:
  - a) Not allow the withdrawal, or
  - b) Allow the withdrawal. In these circumstances, the Department will refund the Total Purchase Price paid and any access licence application arising from the Controlled Allocation Process will be withdrawn.

Note: Access licence application fees will not be refunded if withdrawal is permitted under this clause.

#### Part 5 - Default

- 5.1 In the event of a Default:
  - a) A participant may, at the discretion of an Executive Director, lose any right to apply for an access licence under section 65 of the Act, and
  - b) A participant and any related parties may, at the discretion of an Executive Director, be precluded from participating in future controlled allocation processes under section 65 of the Act.

#### Notes:

- Rol and access licence application fees will not be refunded and the Reference Number will be cancelled.
- 2. A person or company is taken to be related to another person or company if the relevant entities would be "related parties" under section 228 of the *Corporations Act 2001* (Cth).
- 3. In making any decision, the Executive Director may invite submissions from the participant, including to demonstrate any exceptional circumstances or financial hardship.
- 5.2 For the purposes of this Part 5, **Default** includes:
  - a) Failure to complete payment or withdraw from the Controlled Allocation Process within the time period specified in clause 4.3, and, where an application for late withdrawal has been made under clause 4.8, that

- application has not been allowed in accordance with clause 4.9(a),
- b) Failure to comply with sections 1 & 2 of the Supplier Code of Conduct,
- c) Failure to submit a valid access licence application within 30 days of a Reference Number being issued to a participant in accordance with clause 4.6,
- d) Provision of false or misleading information to the Department, NRAR or WaterNSW in the Controlled Allocation Process or application for an access licence, and
- e) Circumstances where the Executive Director is satisfied that a participant has engaged in collusive behaviour, unethical behaviour, or has sought to obtain an unfair advantage in the Controlled Allocation Process.

# Part 6 – Acknowledgements

- 6.1 Submission of an Rol Application in accordance with clause 2.2 is acknowledgement and representation by the participant that:
  - a) The participant accepts and agrees to the Terms and Conditions (including not to engage in unethical or collusive behaviour, or to seek to obtain an unfair advantage in the Controlled Allocation Process),
  - b) The participant bears the risk for the decision to make the Rol Application and has read the "Important note" in the Terms and Conditions,
  - c) The participant has read the requirements in Part 4 of the Supplier Code of Conduct and has and will comply with those requirements in the Controlled Allocation Process, and agrees to provide, on request, access to all relevant information to demonstrate compliance with those requirements,
  - d) The participant is aware that lodgment of an Rol Application does not necessarily mean that an access licence will be granted when it is applied for and that if successful in gaining the right to apply for an access licence, the participant will need to lodge a licence application which will be determined consistent with the requirements of the relevant water sharing plan and the Act,
  - e) The Controlled Allocation Process will be determined in accordance with the Act, any associated regulations or guidelines as in force from time to time and the Terms and Conditions,
  - f) The Order and Terms and Conditions do not constitute a contract between the Department and the participant in any respect,
  - g) The Crown in right of the State of New South W ales, including the Department and its officers, employees and agents (**State**), accepts no liability in relation to any action, proceeding, claim, demand, cost, loss, damage or expense (including reasonable legal costs or expenses) arising directly or indirectly as a result of or in connection with this Controlled Allocation Process or any act or omission of the State in connection with this Controlled Allocation Process.
  - h) In the event that, notwithstanding clauses 6.1(f) and 6.1(g), the State is found to be liable in any way, the State's liability shall be limited to the participant's reasonable costs of participation in the Controlled Allocation Process, and does not include liability for any lost profit, lost opportunity or other losses of the participant,
  - i) All information contained in the Rol Application is accurate, true and complete and that the State will rely on such information, and
  - j) The participant is responsible for obtaining any legal, financial or technical advice in connection with the Controlled Allocation Process.

#### Annexure A

# Sections 1 & 2 of the Supplier Code of Conduct

A minimum set of expectations and behaviours for doing business with NSW Government. This Supplier Code of Conduct outlines the ethical standards and behaviours for the Department and Participants.

# 1. We are committed to the highest ethical standards

When conducting business with NSW Government you can expect that we will:

- Comply with applicable laws, regulations, policies and procedures
- Act with integrity and openness
- Demonstrate fairness and transparency in our dealings with individuals and organisations
- Disclose any perceived or real conflicts of interest
- Encourage fair and open competition while seeking value for money and innovative solutions
- Adopt procurement processes to make it easy to do business
- Publish details of contracts awarded as required by legislation
- Protect and prevent the release of commercial-in-confidence information
- Not seek, or accept, any financial or non-financial benefits from potential, current or past suppliers
- Respond to reasonable requests for advice and information, including tender debriefings
- Investigate complaints.

# 2. We expect our suppliers and their supply chains to commit to the highest ethical standards

When conducting business with NSW Government we expect that you will:

- Comply with applicable laws, regulations, policies, procedures and good business practices
- Ensure third parties acting on your behalf comply with this code
- Act with integrity and openness
- Conduct business in an ethical and safe manner
- Disclose any perceived or real conflicts of interest
- Not discuss or disclose dealings with NSW Government to the media without approval
- Pay your suppliers / contractors on time
- Protect and prevent the release of commercial-in-confidence information
- Ensure the security and proper use of government information, assets and materials
- Not offer NSW Government employees/contractors any financial or non-financial benefits
- Respond to reasonable requests for advice and information
- Report breaches of this code to NSW Government.

The Supplier Code of Conduct was last updated on 14 February 2020

Website: https://buy.nsw.gov.au/policy-library/policies/supplier-code-of-conduct

Reference number:(n2020-1552)

# **Other Government Notices**

#### **ANTI-DISCRIMINATION ACT 1977**

#### **EXEMPTION ORDER**

Under the provisions of section 126 of the *Anti-Discrimination Act 1977* (NSW), an exemption is given from sections 8, 25 and 51 of the *Anti-Discrimination Act 1977* (NSW) to University of Technology Sydney to advertise, designate and recruit targeted roles for Aboriginal and Torres Islander persons only as part of the strategic target of reaching 3% ATSI staff by 2023 and targeted senior roles for women only with an emphasis on STEMM disciplines, as part of a target of 40% women academic staff.

This exemption will remain in force for 10 years.

Dated this 20 day of May 2020

Jackie Lyne Manager, Governance and Advice Delegate of the President Anti-Discrimination NSW

Reference number: (n2020-1553)

#### ASSOCIATIONS INCORPORATION ACT 2009

Cancellation of registration pursuant to section 80

TAKE NOTICE that CULLUNGHUTTI ABORIGINAL CHILD & FAMILY CENTRE INCORPORATED (INC1400645) became registered under the *Corporations (Aboriginal and Torres Strait Islander) Act 2006* (of the Commonwealth) as CULLUNGHUTTI ABORIGINAL CHILD AND FAMILY ABORIGINAL CORPORATION – (ICN 8900), on 6 September 2018, and accordingly its registration under the *Associations Incorporation Act 2009* is cancelled as of that date.

Robyne Lunney Delegate of the Commissioner, NSW Fair Trading 22 May 2020

Reference number:(n2020-1554)

# **ASSOCIATIONS INCORPORATION ACT 2009**

Cancellation of registration pursuant to section 80

TAKE NOTICE that THE NEW SOUTH WALES CHAMBER OF FRUIT AND VEGETABLE INDUSTRIES INC (Y0936021) became registered under the *Corporations Act 2001* as NSW CHAMBER OF FRESH PRODUCE LIM ITED

(ACN 640 555 808), a company limited by guarantee on 28 April 2020, and accordingly its registration under the *Associations Incorporation Act 2009* is cancelled as of that date.

Robyne Lunney Delegate of the Commissioner, NSW Fair Trading 27 May 2020

Reference number:(n2020-1555)

# **ASSOCIATIONS INCORPORATION ACT 2009**

Cancellation of incorporation pursuant to section 74

TAKE NOTICE that the incorporation of the following associations is cancelled by this notice pursuant to section 74 of the *Associations Incorporation Act 2009*.

AUSTRALIAN ARACHNOIDITIS SUFFERERS ASSOCIATION NSW INCORPORATED	INC9883945
AUSTRALIAN AVIATION MUSEUM BANKSTOWN INCORPORATED	Y1903232
BOREE CREEK LANDCARE GROUP INCORPORATED	INC1301475
BRADFORDVILLE COMMUNITY CENTRE INCORPORATED	Y2131309

GIRLS EDUCATION ACADEMY INCORPORATED	INC1600230
HILL TOP PRESCHOOL DAY CARE PARENT ASSOCIATION INCORPORATED	INC1500696
NORTH COAST RIDING CLUB INCORPORATED	INC9890148
ROTARY CLUB OF MYALL COAST INCORPORATED	INC9880543
THE FURNITURE HISTORY SOCIETY (AUSTRALASIA) INCORPORATED	Y2451433
THRIVE COMMUNITY CHURCH INCORPORATED	INC9886738

Cancellation is effective as at the date of gazettal.

Dated this 27th day of May 2020.

Diane Duggan Delegate of the Commissioner NSW Fair Trading

Reference number: (n2020-1556)

#### **CHARITABLE TRUSTS ACT 1993**

#### **ORDER UNDER SECTION 12**

# ADMINISTRATIVE SCHEME RELATING TO

#### THE ARCHIBALD PRIZE AND THE SULMAN PRIZE

Section 12(1) of the *Charitable Trusts Act 1993* permits the Attorney General to establish an administrative scheme to vary the powers of trustees of a charitable trust where it is expedient to do so in the interests of the administration of the charitable trust.

The Art Gallery of New South Wales ('AGNSW') is trustee of the Archibald Prize and the Sulman Prize ('the Trusts'). The Trusts were established, respectively, by way of a bequest in the will of the late J F Archibald and by way of a deed by Lady Sulman and others, in memory of the late Sir John Sulman. The Trusts were established, respectively, for the purposes of establishing prizes for the best portrait painting and the best subject painting, genre painting or mural project, with the prizes being awarded annually by the trustees of AGNSW.

The prizes for the art works which were awarded by AGNSW are postponed in light of the restrictions placed on public gathering and social distancing requirements imposed by the NSW Government in response to COVID-19 and, as a result, the purposes of the Trusts cannot be met at this time.

The Trusts are considered to be charitable trusts, with the object of the Trusts being the advancement of education, or in the alternative, other purposes beneficial to the community, encouraging as it does participation in a fine art. The value of the Trusts, including the Wynne Prize, is approximately \$358,000.

It is proposed that the terms of the Trusts be varied to empower the trustee to extend the deadline for the acceptance of submissions and the eligibility period, and to make such other changes to the administrative terms of the bequests for the purpose of allowing an equitable approach which will ensure the preservation of the eligibility of submitted or planned entries. The deadline will be revised to provide for the continuing eligibility of the works and the artists who had completed the online entry form, or intended to do so, by 3 April 2020. The eligibility period will be extended to allow for this year's entrants to be eligible for entry in 2021, should the competition be postponed or cancelled in light of the ongoing impact of COVID-19 or other such events in the future.

The proposed scheme does not alter the original purposes of the trusts and the scheme should be established as a matter of urgency (under section 15(3) of the *Charitable Trusts Act 1993*), given the date fixed for the acceptance of entries has already passed. The trustees have not been able to progress the prizes, and publicity of the proposed scheme will cause further delay. As such, this is an appropriate matter in which the Attorney General should approve an administrative scheme under section 12(1)(b) of the *Charitable Trusts Act 1993*.

I have previously approved a recommendation that the Attorney General establish an administrative scheme which would permit the trustee to extend the deadline and the eligibility period, allowing these charitable prizes to be awarded in a manner that does not alter the original purposes of the Trusts.

Pursuant to section 12 of the *Charitable Trusts Act 1993*, I hereby order that the terms of the Trusts be varied to empower the trustees of a charitable trust to establish an administrative scheme as outlined above in relation to the deadline and eligibility period of the Archibald Prize and the Sulman Prize.

The order will take effect on its publication in the Government Gazette, in accordance with section 16(3) of the *Charitable Trusts Act 1993*.

Date of Order: 25 May 2020

**SIGNED** 

M G SEXTON SC

Solicitor General (Under delegation from the

Attorney General)

Reference number:(n2020-1557)

#### **CHARITABLE TRUSTS ACT 1993**

#### NOTICE UNDER SECTION 15

#### ADMINISTRATIVE SCHEME RELATING TO

# THE ESTATE OF THE LATE JUDITH CHRISTINE WALSH

Section 12(1)(b) of the *Charitable Trusts Act 1993* ('the Act') permits the Attorney General to establish an administrative scheme to prescribe or vary the manner or mode of administration of a charitable trust. Such a scheme may be established where it is expedient to the interests of the administration of the charitable trust.

Under the Will of the late Judith Christine Walsh, dated 15 March 2006, Ms Walsh directed that 75% of her residual estate is to be divided in equal parts and held on trust for three nominated charities. One of the charities, the 'Dr John Holt Cancer Research Unit' ('the Cancer Research Unit') is non-existent. The gift in respect of the Cancer Research Unit is to be applied instead to the Cancer Centre for Children at the Children's Hospital at Westmead, by way of cy pres scheme. The other two nominated charities are the Burns Unit at the Children's Hospital at Westmead and Project Orbis International Inc. The value of a capital distribution of each 25% share is approximately \$100,000 to each charity.

Under the Will, Ms Walsh directed that the gifts be paid to the charities in monthly instalments. Further, Ms Walsh nominated three trustees to manage the gifts to the nominated charities. One of the nominated trustees cannot be located and one has disclaimed his appointment. The remaining nominated trustee is also a co-executor and trustee of the estate.

The remaining trustee and co-executors of the estate request that the Attorney General establish an administrative scheme permitting a one-off distribution of the capital sum of the gifts to each charity, to avoid the need to establish and manage three separate trusts.

An administrative scheme is expedient to avoid the costs of potential court proceedings to resolve the issue of appointment of additional trustees. Further, even if additional trustees were appointed and the trusts set up without further judicial intervention, the amount of funds each charity would receive on a monthly basis would be nominal and the ongoing costs of administering the trusts would erode the capital and any ongoing interest payments. This would defeat the charitable purposes of the trusts.

The proposed administrative scheme is appropriate and does not alter the purpose or object of the trusts, but seeks to vary the means through which the trust purposes are to be achieved. Although Ms Walsh intended to preserve the capital to extend the benefit of the trusts for as long as possible, doing so would be inexpedient as it would frustrate the charitable purposes of the trusts.

In these circumstances, the Solicitor General, as the Attorney General's delegate, has approved the establishment of an administrative scheme which would allow the executors to distribute the capital sum of the gifts to each charity to avoid the need to set up and manage separate trusts.

Take note that within one month after the publication of this notice any person may make representations or suggestions to the Attorney General in respect of the proposed scheme.

Signed Lida Kaban General Counsel, Department of Communities & Justice DATE: 26 May 2020

Reference number:(n2020-1558)

#### **FORESTRY ACT 2012**

#### NOTICE UNDER SECTION 20 REVOKING SPECIAL MANAGEMENT ZONES

I, the Honourable Margaret Beazley AC QC, Governor of the State of New South Wales, in pursuance of Section 20 of the *Forestry Act 2012*, and with the advice of the Executive Council, do, by this notice, revoke the declaration of special management zone within that part of the State forest described in the Schedule below and set apart that land as part of a flora reserve, being Yuraarla Flora Reserve No. 210.

Dated this 1515th day of April 2020.

Governor By Her Excellency's Command, JOHN BARILARO MP Deputy Premier

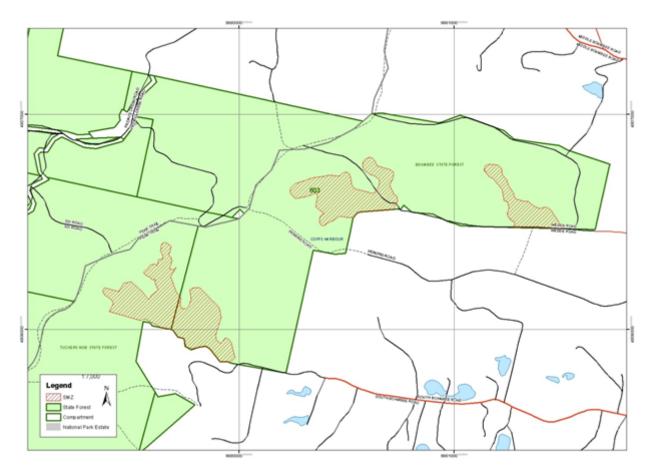
#### Schedule 1

#### **Eastern Division**

Land District of Coffs Harbour LGA Coffs Harbour

Special Management Zones having an area of about 24.2 hectares in the Parish of Bonville, County of Raleigh, being parts of Boambee State Forest No 611 dedicated 7 December 1917 and Tuckers Nob State Forest No 612 dedicated 7 December 1917, and shown by red hatching on the diagram below.

[F2019/00073]



Reference number:(n2020-1559)

# **FORESTRY ACT 2012**

#### NOTICE UNDER SECTION 16 SETTING APART STATE FOREST AS FLORA RESERVE

I, the Honourable Margaret Beazley AC QC, Governor of the State of New South Wales, in pursuance of Section 16 of the *Forestry Act 2012*, and with the advice of the Executive Council, do, by this notice, set apart the part of the State forest described in the Schedule below as a flora reserve for the preservation of native flora.

Dated this 15th day of April 2020.

Governor By Her Excellency's Command, JOHN BARILARO MP Deputy Premier

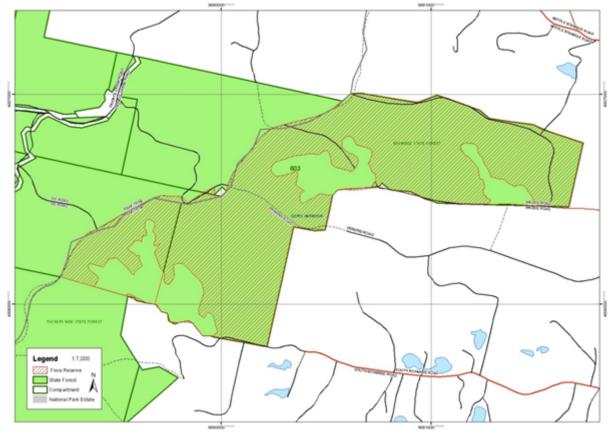
#### Schedule 1

# **Eastern Division**

Land District of Macquarie LGA Coffs Harbour

Yuraarla Flora Reserve No 210 (part) having an area of about 100.3 hectares in the Parish of Bonville and Coff, Counties of Raleigh and Fitzroy, being parts of Boambee State Forest No 611 dedicated 7 December 1917 and Tuckers Nob State Forest No 612 dedicated 7 December 1917 and shown by red hatching on the diagram below.

[F2019/00073]



Reference number:(n2020-1560)

# **FORESTRY ACT 2012**

# NOTICE UNDER SECTION 14 OF THE ACT

I, the Honourable Margaret Beazley AC QC, Governor of the State of New South Wales in pursuance of the provisions of the *Forestry Act 2012*, and with the advice of the Executive Council, do, by this notice, declare that the land described in the Schedule hereto is dedicated as a State Forest.

Dated this 15th day of April 2020.

Governor By Her Excellency's Command, JOHN BARILARO MP Deputy Premier

# **SCHEDULE**

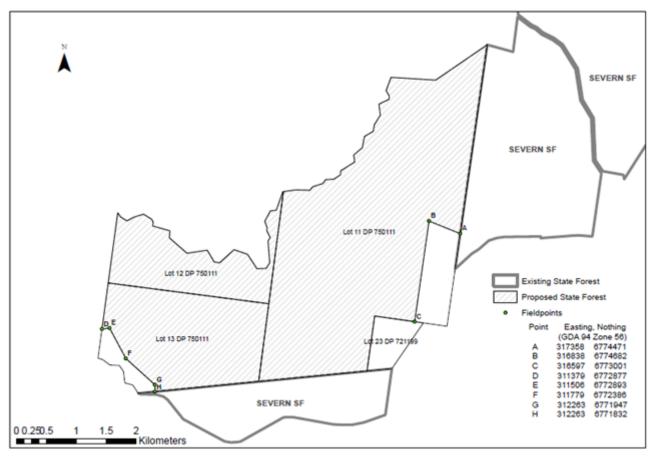
#### **EASTERN DIVISION**

# LAND DISTRICT OF INVERELL; INVERELL SHIRE COUNCIL AREA;

# WESTERN FORESTRY REGION

Severn State Forest No.1002 Extension 8. An area of about 1720 hectares in the Parish of Myall, County of Arrawatta, being Lot 12, part Lot 13 and part Lot 11 DP750111 shown by hatching on the diagram hereunder. The above described land comprises part of the land in Lease Account 81475 which is held as Prickly Pear Lease 1941/3 - Inverell.

[F2015/00153]



Reference number:(n2020-1561)

# **FORESTRY ACT 2012**

#### NOTICE UNDER SECTION 14 OF THE ACT

I, the Honourable Margaret Beazley AC QC, Governor of the State of New South Wales, in pursuance of Section 14 of the *Forestry Act 2012*, and with the advice of the Executive Council, do, by this my notice, declare that the land described in the Schedule hereto is dedicated as a State Forest.

Dated this 29th day of April 2020.

Governor
By Her Excellency's Command,
JOHN BARILARO MP
Deputy Premier

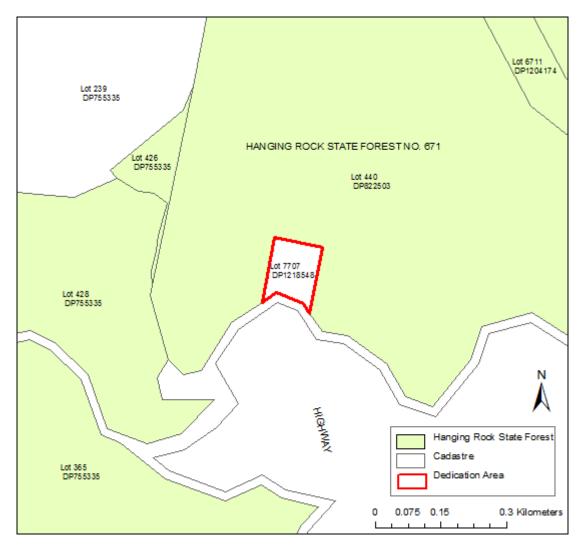
#### Schedule 1

#### **Eastern Division**

#### Land District of Tamworth LGA Tamworth Regional Council

Hanging Rock State Forest No. 671, Number 11 Extension. An area of approximately 1.478 hectares of Crown Land in the Parish of Nundle, County of Parry, being Lot 7707 in DP1218548 and delineated by red outline on the diagram below.

[F2012/00606]



Reference number: (n2020-1562)

#### **GEOGRAPHICAL NAMES ACT 1966**

PURSUANT to the provisions of Section 10 of the *Geographical Names Act 1966*, the Geographical Names Board has this day assigned the name listed hereunder as a geographical name.

Col Brown Rotary Park for a reserve located on the corner of Hampden Street and Barton Street in the suburb of Kurri Kurri.

The position and extent for this feature is recorded and shown within the Geographical Names Register of New South Wales. This information can be accessed through the Board's website at www.gnb.nsw.gov.au

NARELLE UNDERWOOD Chair Geographical Names Board PO Box 143 BATHURST NSW 2795

Reference number:(n2020-1563)

# PARENTS AND CITIZENS ASSOCIATIONS INCORPORATION ACT 1976

Section 13 (4)

# NOTICE OF INCORPORATION OF PARENTS AND CITIZENS ASSOCIATIONS

The following associations are hereby incorporated under the *Parents and Citizens Associations Incorporation Act* 1976.

- 1. Kingsgrove North High School
- 2. Warwick Farm Public School

Michael Waterhouse General Counsel Department of Education 25 May 2020

Reference number:(n2020-1564)

#### **NOTICE**

# TRANS-TASMAN MUTUAL RECOGNITION ACT 1997 (COMMONWEALTH)

I, The Honourable Margaret Beazley AC QC, Governor of New South Wales, with the advice of the Executive Council, as a designated person for the State of New South Wales under section 4(1) of the *Trans-Tasman Mutual Recognition Act 1997* of the Commonwealth ("the Commonwealth Act") and for the purposes of section 43(1) and Part 4 of the Commonwealth Act, endorse the terms of the regulation set out in the Schedule to this Notice.

Dated, this 27th day of May 2020.

The Hon. Margaret Beazley AC QC Governor of New South Wales By Her Excellency's Command Schedule



# Trans-Tasman Mutual Recognition Amendment (WA Container Deposit Scheme) Regulations 2020

	avid Hurley AC DSC (Retd), Governor-General of the cting with the advice of the Federal Executive Council,
Dated	2020
	David Hurley
	Governor-General
By His Excellency's Command	
Karen Andrews	
Minister for Industry, Science a	nd Technology

Conte	nts		
	1	Name	1
	2	Commencement	1
	3	Authority	1
	4	Schedules	1
Schedule	1—Ame	endments	2
7	rans-Tasm	nan Mutual Recognition Act 1997	2

#### 1 Name

This instrument is the *Trans-Tasman Mutual Recognition Amendment (WA Container Deposit Scheme) Regulations 2020.* 

#### 2 Commencement

(1) Each provision of this instrument specified in column 1 of the table commences, or is taken to have commenced, in accordance with column 2 of the table. Any other statement in column 2 has effect according to its terms.

Commencement information		
Column 1	Column 2	Column 3
Provisions	Commencement	Date/Details
1. The whole of this instrument	The day after this instrument is registered.	

Note: This table relates only to the provisions of this instrument as originally made. It will not be amended to deal with any later amendments of this instrument.

(2) Any information in column 3 of the table is not part of this instrument. Information may be inserted in this column, or information in it may be edited, in any published version of this instrument.

#### 3 Authority

This instrument is made under section 45 of the *Trans-Tasman Mutual Recognition Act 1997*.

#### 4 Schedules

Legislation that is specified in a Schedule to this instrument is amended or repealed as set out in the applicable items in the Schedule concerned, and any other item in a Schedule to this instrument has effect according to its terms.

2158

Schedule 1 Amendments

# **Schedule 1—Amendments**

# Trans-Tasman Mutual Recognition Act 1997

# 1 Clause 7 of Schedule 2

Before "Firearms and other prohibited or offensive weapons", insert:

# Container deposit scheme

The following laws:

- (a) Part 5A of the Waste Avoidance and Resource Recovery Act 2007;
- (b) all other provisions of that Act, to the extent that they relate to the container deposit scheme established by that Part;
- (c) regulations or other instruments made under that Act, to the extent that they relate to that scheme

Reference number:(n2020-1565)

#### **NOTICE**

# **MUTUAL RECOGNITION ACT 1992 (COMMONWEALTH)**

I, The Honourable Margaret Beazley AC QC, Governor of New South Wales, with the advice of the Executive Council, as the designated person for the State of New South Wales under section 47(3) of the *Mutual Recognition Act 1992* of the Commonwealth ("the Commonwealth Act") and for the purposes of section 47(2) of the Commonwealth Act, set out the terms of the regulation in the Schedule to this Notice and request that the regulation be made.

Dated, this 27th day of May 2020.

The Hon. Margaret Beazley AC QC Governor of New South Wales By Her Excellency's Command Schedule



# **Mutual Recognition Amendment (WA Container Deposit Scheme) Regulations 2020**

I, General the Honourable David Hurley AC DSC (Retd), Governor-General of the Commonwealth of Australia, acting with the advice of the Federal Executive Council, make the following regulations.

mane are reme wing	rogulations.	
Dated	2020	
		David Hurley Governor-General
By His Excellency'	s Command	
Karen Andrews Minister for Industi	ry, Science and Technology	

Contents			
	1	Name	
	2	Commencement	
	3	Authority	1
	4	Schedules	
Schedule 1—	-Ame	ndments	2
Mutu	al Reco	ognition Act 1992	4

2162

#### 1 Name

This instrument is the Mutual Recognition Amendment (WA Container Deposit Scheme) Regulations 2020.

#### 2 Commencement

(1) Each provision of this instrument specified in column 1 of the table commences, or is taken to have commenced, in accordance with column 2 of the table. Any other statement in column 2 has effect according to its terms.

Commencement information		
Column 1	Column 2	Column 3
Provisions	Commencement	Date/Details
1. The whole of this instrument	The day after this instrument is registered.	

Note: This table relates only to the provisions of this instrument as originally made. It will not be amended to deal with any later amendments of this instrument.

(2) Any information in column 3 of the table is not part of this instrument. Information may be inserted in this column, or information in it may be edited, in any published version of this instrument.

#### 3 Authority

This instrument is made under section 47 of the Mutual Recognition Act 1992.

# 4 Schedules

Legislation that is specified in a Schedule to this instrument is amended or repealed as set out in the applicable items in the Schedule concerned, and any other item in a Schedule to this instrument has effect according to its terms.

2163

Schedule 1 Amendments

# **Schedule 1—Amendments**

# Mutual Recognition Act 1992

# 1 At the end of Schedule 2

Add:

- 37 Each of the following:
  - (a) Part 5A of the Waste Avoidance and Resource Recovery Act 2007 (WA);
  - (b) all other provisions of that Act, to the extent that they relate to the container deposit scheme established by that Part;
  - (c) regulations or other instruments made under that Act, to the extent that they relate to that scheme.

Reference number:(n2020-1566)

<sup>2</sup> Mutual Recognition Amendment (WA Container Deposit Scheme) Regulations 2020 OPC64441 - B

# **COUNCIL NOTICES**

#### **CLARENCE VALLEY COUNCIL**

#### **ROADS ACT 1993**

Naming of Roads

Notice is hereby given that Clarence Valley Council, pursuant to section 162 of the *Roads Act 1993*, has officially named the road(s) as shown hereunder:

Name Locality

Big River Way BOM BOM, CLARENZA, COWPER, GLENUGIE,

GULMARRAD, MACLEAN, SOUTH GRAFTON, SWAN CREEK, TOWALLUM, TOWNSEND,

TYNDALE, ULMARRA

# **Description**

Renaming of existing Highway from Glenugie to Maclean due to highway upgrade

Ashley Lindsay, General Manager, Clarence Valley Council, 2 Prince Street, Grafton NSW

2460

Reference number: (n2020-1567)

#### **CLARENCE VALLEY COUNCIL**

#### **ROADS ACT 1993**

Naming of Roads

Notice is hereby given that Clarence Valley Council, pursuant to section 162 of the *Roads Act 1993*, has officially named the road(s) as shown hereunder:

Name Locality
Ulgundahi View HARWOOD

#### **Description**

The existing Pacific Highway between Yamba Road Roundabout and Andersons Lane, including the existing Harwood Bridge

Ashley Lindsay, General Manager, Clarence Valley Council, 2 Prince Street, Grafton NSW 2460

Reference number: (n2020-1568)

#### **CLARENCE VALLEY COUNCIL**

# ROADS ACT 1993

Naming of Roads

Notice is hereby given that Clarence Valley Council, pursuant to section 162 of the *Roads Act 1993*, has officially named the road(s) as shown hereunder:

Name Locality
Darhi Milgirr Road HARWOOD

# **Description**

The new link road between the existing Pacific Highway at Harwood and Harwood Mill Road

Ashley Lindsay, General Manager, Clarence Valley Council, 2 Prince Street, Grafton NSW

2460

Reference number: (n2020-1569)

#### **CLARENCE VALLEY COUNCIL**

#### **ROADS ACT 1993**

Naming of Roads

Notice is hereby given that Clarence Valley Council, pursuant to section 162 of the *Roads Act 1993*, has officially named the road(s) as shown hereunder:

Name Locality
Wuyman Way MORORO

# **Description**

The existing Pacific Highway between Chatsworth Road and Iluka Road roundabout, including the existing Mororo Bridge

Ashley Lindsay, General Manager, Clarence Valley Council, 2 Prince Street, Grafton NSW 2460

Reference number: (n2020-1570)

#### UPPER LACHLAN SHIRE COUNCIL

Roads Act 1993

#### Notification of Road Closure

Notice is hereby given, under the provisions of the Roads Act 1993, that the road as set out in the Schedule below is closed and the lands comprised therein cease to be public road and the rights of passage and access that previously existed in relation to the road is extinguished. Upon closing, title to the land, comprising the former public road, will vest in Upper Lachlan Shire Council and is classified as operational land for the purposes of the Local Government Act 1993.

Colleen Worthy General Manager Upper Lachlan Shire Council

**Description** 

Lot 2 to 5 inclusive DP1262868

Reference number: (n2020-1571)