

Government Gazette

of the State of

New South Wales

Number 166 Friday, 31 July 2020

The New South Wales Government Gazette is the permanent public record of official NSW Government notices. It also contains local council, non-government and other notices.

Each notice in the Government Gazette has a unique reference number that appears in parentheses at the end of the notice and can be used as a reference for that notice (for example, (n2019-14)).

The Gazette is compiled by the Parliamentary Counsel's Office and published on the NSW legislation website (www.legislation.nsw.gov.au) under the authority of the NSW Government. The website contains a permanent archive of past Gazettes.

To submit a notice for gazettal, see Gazette Information.

By AuthorityGovernment Printer

ISSN 2201-7534

Planning and Environment Notices

ENVIRONMENTAL PLANNING AND ASSESSMENT ACT 1979

Order under clause 6 of Schedule 2 to the Environmental Planning and Assessment (Savings, Transitional and Other Provisions) Regulation 2017

Under delegation from the Minister for Planning and Public Spaces, I declare the development specified in column 1 of the table in Schedule 1 to this Order on the land specified in the corresponding row in column 2 of the table in Schedule 1 to this Order to be State significant development under clause 6 of Schedule 2 to the *Environmental Planning and Assessment (Savings, Transitional and Other Provisions) Regulation 2017*, for the purposes of the *Environmental Planning and Assessment Act 1979* (the Act).

This Order takes effect upon publication in the New South Wales Government Gazette.

Dated: 23 July 2020

Chris Ritchie

Director, Industry Assessments

SCHEDULE 1

Column 1	Column 2
Development	Land
Facility Project' (07_0048), approved by a delegate of the Minister under section 75J of the Act on 1 August	All land identified in Schedule 1 of the approval to carry out the development known as the 'Enviroking Liquid Waste Facility Project (07_0048)' as in force on the date of this Order.

Reference number: (n2020-3380)

PROTECTION OF THE ENVIRONMENT OPERATIONS (WASTE) REGULATION 2014

Notice of amendment to postal address in Asbestos and Waste Tyres Guidelines

I, Samantha Gray, Director, Environment Protection Authority (**EPA**), on behalf of the EPA, hereby give notice of the following amendment to the Asbestos and Waste Tyres Guidelines:

All references to the postal address of "PO Box A290, Sydney South, NSW 1232" are replaced with "Locked Bag 5022, Parramatta NSW 2150".

Definitions:

Asbestos and Waste Tyres Guidelines - the document of that name, published by the EPA in the Gazette (as amended or replaced, from time to time, by notice published in the Gazette) referred to in clauses 76 and 79 of the Protection of the Environment Operations (Waste) Regulation 2014.

Note: A copy of the Asbestos and Waste Tyres Guidelines is available on the EPA's website (www.epa.nsw.gov.au).

Dated 29 July 2020

Approved

SAMANTHA GRAY Director Regulatory Practice Environment Protection Authority (by delegation)

Reference number: (n2020-3381)

Mining and Petroleum Notices

Pursuant to section 136 of the Mining Act 1992 and section 16 of the Petroleum (Onshore) Act 1991

NOTICE is given that the following applications have been received:

EXPLORATION LICENCE APPLICATIONS

(TMS-APP153)

No. 6034, BULLA PARK METALS PTY LTD (ACN 619 198 024), area of 34 units, for Group 1, dated 22 July 2020. (Broken Hill Mining Division).

(TMS-2020-243)

No. 6035, SYNDICATE MINERALS PTY LTD (ACN 635 864 587), area of 107 units, for Group 1, dated 23 July 2020. (Inverell Mining Division).

(TMS-2020-238)

No. 6036, AWATI RESOURCES LIMITED (ACN 106 020 419), area of 194 units, for Group 1, dated 23 July 2020. (Broken Hill Mining Division).

(TMS-2020-242)

No. 6037, BULLSEYE GOLD PTY LTD (ACN 640 740 576), area of 72 units, for Group 1, dated 24 July 2020. (Orange Mining Division).

(TMS-2020-244)

No. 6038, NEW SOUTH RESOURCES PTY LTD (ACN 119 557 416), area of 7 units, for Group 1, dated 24 July 2020. (Sydney Mining Division).

(TMS-2020-247)

No. 6039, NEW SOUTH RESOURCES PTY LTD (ACN 119 557 416), area of 7 units, for Group 1, dated 25 July 2020. (Sydney Mining Division).

(TMS-2020-249)

No. 6040, FMG RESOURCES PTY LTD (ACN 095 546 428), area of 9 units, for Group 1, dated 27 July 2020. (Orange Mining Division).

(TMS-APP157)

No. 6041, NEW BENDIGO GOLD MINES PTY LTD (ACN 642 172 496), area of 222 units, for Group 1, dated 27 July 2020. (Broken Hill Mining Division).

(TMS-2020-253)

No. 6042, MINING AND ENERGY GROUP PTY LTD (ACN 149 790 161) AND WAYNE ROSSITER, area of 130 units, for Group 1, dated 28 July 2020. (Cobar Mining Division).

(TMS-2020-246)

No. 6043, BLACK DRAGON ENERGY (AUS) PTY LTD (ACN 160 804 062), area of 11 units, for Group 1, dated 29 July 2020. (Coffs Harbour Mining Division).

Reference number:(n2020-3382)

NOTICE is given that the following applications have been granted:

EXPLORATION LICENCE APPLICATIONS

(T19-1119)

No. 5856, now Exploration Licence No. 8988, SYNDICATE MINERALS PTY LTD (ACN 635 864 587), County of Nicholson, Map Sheet (8031), area of 35 units, for Group 1, dated 17 June 2020, for a term until 17 June 2026.

(T19-1121)

No. 5858, now Exploration Licence No. 8989, SYNDICATE MINERALS PTY LTD (ACN 635 864 587), Counties of Dampier and St Vincent, Map Sheet (8926), area of 39 units, for Group 1, dated 25 June 2020, for a term until 25 June 2026.

(TMS2020-46)

No. 5938, now Exploration Licence No. 8991, FMG RESOURCES PTY LTD (ACN 095 546 428), County of Cunningham, Map Sheet (8431, 8432), area of 33 units, for Group 1, dated 25 June 2020, for a term until 25 June 2026.

Reference number: (n2020-3383)

NOTICE is given that the following applications have been withdrawn:

EXPLORATION LICENCE APPLICATIONS

(TMS-APP122)

No. 6006, KRAKATOA AUSTRALIA PTY LTD (ACN 636 907 027), County of Ashburnham and County of Forbes, Map Sheet (8530, 8531). Withdrawal took effect on 24 July 2020.

(TMS-2020-244)

No. 6038, NEW SOUTH RESOURCES PTY LTD (ACN 119 557 416), County of Harden, Map Sheet (8528). Withdrawal took effect on 28 July 2020.

(TMS-2020-247)

No. 6039, NEW SOUTH RESOURCES PTY LTD (ACN 119 557 416), County of Harden, Map Sheet (8528). Withdrawal took effect on 28 July 2020.

Reference number: (n2020-3384)

NOTICE is given that the following applications for renewal have been received:

(TMS-2020-229)

Exploration Licence No. 5748, ARGENT (KEMPFIELD) PTY LTD (ACN 155 759 550), area of 21 units. Application for renewal received 24 July 2020.

(TMS-REN203)

Exploration Licence No. 6281, MINERALS AUSTRALIA PTY LTD (ACN 124 475 538), area of 8 units. Application for renewal received 22 July 2020.

(TMS-2020-245)

Exploration Licence No. 8143, BROKEN HILL COBALT PROJECT PTY LTD (ACN 638 134 095), area of 4 units. Application for renewal received 24 July 2020.

(TMS-2020-235)

Exploration Licence No. 8281, PERILYA BROKEN HILL LIMITED (ACN 099 761 289), area of 2 units. Application for renewal received 22 July 2020.

(TMS-2020-234)

Exploration Licence No. 8376, GOLD AND COPPER RESOURCES PTY LIMITED (ACN 124 534 863), area of 7 units. Application for renewal received 27 July 2020.

(TMS-2020-240)

Exploration Licence No. 8384, MINCOR COPPER PTY LTD (ACN 120 024 777), area of 12 units. Application for renewal received 27 July 2020.

(TMS-2020-237)

Exploration Licence No. 8632, DRUMMOND WEST PTY LTD (ACN 112 104 668), area of 52 units. Application for renewal received 24 July 2020.

Reference number:(n2020-3385)

RENEWAL OF CERTAIN AUTHORITIES

Notice is given that the following authorities have been renewed:

(EF19/29217)

Exploration Licence No. 5793, GOLDEN REEF ENTERPRISES PTY LTD (ACN 008 138 136) AND TRIAKO RESOURCES PTY LTD (ACN 008 498 119), County of Mouramba, Map Sheet (8133), area of 4 units, for a further term until 14 November 2021. Renewal effective on and from 25 June 2020.

(EF19/28227)

Exploration Licence No. 7429, SPUR HILL NO2 PTY LIMITED (ACN 139 147 667) AND SPUR HILL U.T. PTY LTD (ACN 139 090 814), County of Durham, Map Sheet (9033), area of 3344 hectares, for a further term until 18 December 2024. Renewal effective on and from 9 July 2020.

(TMS-REN130)

Exploration Licence No. 8554, GODOLPHIN TENEMENTS PTY LTD (ACN 634 219 999), County of Westmoreland, Map Sheet (8830), area of 79 units, for a further term until 4 May 2023. Renewal effective on and from 21 July 2020.

(TMS-REN129)

Exploration Licence No. 8555, GODOLPHIN TENEMENTS PTY LTD (ACN 634 219 999), County of Ashburnham, Map Sheet (8431, 8531), area of 35 units, for a further term until 5 May 2023. Renewal effective on and from 21 July 2020.

Reference number:(n2020-3386)

TRANSFERS

(TMS-TRF35)

Exploration Licence No. 6622, formerly held by AMERICAN RARE EARTHS LIMITED (ACN 003 453 503) has been transferred to BROKEN HILL COBALT PROJECT PTY LTD (ACN 638 134 095). The transfer was registered on 16 July 2020.

(TMS-TRF35)

Exploration Licence No. 8143, formerly held by AMERICAN RARE EARTHS LIMITED (ACN 003 453 503) has been transferred to BROKEN HILL COBALT PROJECT PTY LTD (ACN 638 134 095). The transfer was registered on 16 July 2020.

(TMS-TRF36)

Mining Lease No. 86 (Act 1973), formerly held by AMERICAN RARE EARTHS LIMITED (ACN 003 453 503) has been transferred to BROKEN HILL COBALT PROJECT PTY LTD (ACN 638 134 095). The transfer was registered on 16 July 2020.

(TMS-TRF36)

Mining Lease No. 87 (Act 1973), formerly held by AMERICAN RARE EARTHS LIMITED (ACN 003 453 503) has been transferred to BROKEN HILL COBALT PROJECT PTY LTD (ACN 638 134 095). The transfer was registered on 16 July 2020.

Reference number: (n2020-3387)

CANCELLATIONS

Notice is given that the following authority has been cancelled:

(TMS-CAN24)

Exploration Licence No. 8589, MT GILMORE RESOURCES PTY LTD (ACN 614766157), County of Clarence, County of Drake, County of Fitzroy and County of Gresham, Map Sheet (9438, 9439), area of 36 units. Cancellation took effect on 22 July 2020.

Reference number:(n2020-3388)

WORK HEALTH AND SAFETY (MINES AND PETROLEUM SITES) REGULATION 2014

NOTICE

Provision of mine survey plans to the regulator 2020 (No. 3)

I, **GARVIN BURNS**, Chief Inspector, with the delegated authority of the Secretary, Regional NSW, pursuant to clause 127(1)(a) of the *Work Health and Safety (Mines and Petroleum Sites) Regulation 2014*, make the following notice.

Dated this 28th day of July 2020.

Garvin Burns Chief Inspector of Mines NSW Resources Regulator

1. Name of Notice

This notice is the *Provision of mine survey plans to the regulator 2020 (No. 3)*.

2. Commencement

This notice commences on the date it is published in the NSW Government Gazette and has effect until revoked.

3. Interpretation

In this notice:

regulator means the head of the Department.

reporting period means the period covered by the last submission as stated in the administration sheet included with the last submission of the mine survey plan to the regulator in accordance with the order *Provision of mine survey plans to the regulator* published in the NSW Government Gazette No. 49 of 13 April 2017.

the Regulation means the Work Health and Safety (Mines and Petroleum Sites) Regulation 2014.

specified date means:

- within three months from 30 June each year for a mine where the mine operator, at the commencement of this notice, last provided a mine survey plan to the regulator with a reporting period ending before 1 January 2020; or
- within three months from 31 December each year for a mine where the mine operator, at the commencement of this notice, last provided a mine survey plan to the regulator with a reporting period ending after 1 January 2020; or
- within three months from 30 June each year for a mine where the mine operator, at the commencement of this notice, had not previously provided a mine survey plan to the regulator for the mine.

Terms used in this Exemption have the same meaning as in the Work Health and Safety Act 2011, Work Health and Safety Regulation 2017, Work Health and Safety (Mines and Petroleum Sites) Act 2013 and the Regulation.

4. Revocation

The notice *Provision of mine survey plans to the regulator 2020 (No. 2)* dated 10 June 2020 and published in the NSW Government Gazette No 125 of 19 June 2020 is revoked on the date of commencement of this notice.

5. Requirement

- a. Operators of the classes of mines, referred to in column 1 of the Schedule, that meet the criteria in column 2 of the schedule, must provide a copy of the mine survey plan to the regulator by the specified date.
- b. All mine survey plans required to be provided to the regulator under this notice must be prepared in accordance with clause 122 of the Regulation, the *Surveying and Spatial Information Regulation 2017*, and the requirements of the *Survey and Drafting Directions for Mining Surveyors 2020 (NSW Mines)*.
- c. The mine survey plans must be provided to the regulator using the Regulator Portal online form available at: https://nswresourcesregulator.service-now.com/regulator.

Schedule

Column 1 Class of mine	Column 2 Criteria
All coal mines	Where extraction has taken place during the 12 months prior to the specified date.
All underground mines other than coal mines	Where extraction has taken place during the 12 months prior to the specified date and workers (including employees of the mine operator and contractors) have worked more than 10,000 hours at the mine during the 12-month period.

Reference number:(n2020-3389)

Primary Industries Notices

Fisheries Management (Recreational Fishing Crab Gear – Port Stephens) Notification 2020

under the

Fisheries Management Act 1994

I, SEAN SLOAN, Deputy Director General, Department of Primary Industries Fisheries, with the delegated authority of the Minister for Agriculture and Western New South Wales and the Secretary of the Department of Regional NSW with delegated authority under sections 227 and 228 of the *Fisheries Management Act 1994* ("the Act") and pursuant to sections 8 and 11 of the Act give notice of the following fishing closure for recreational fishers.

Dated this 23rd day of July 2020

SEAN SLOAN

Deputy Director General, Department of Primary Industries Fisheries
Department of Primary Industries
(within Regional NSW)

Part 1 Preliminary

1. Name of Notification

This notification is the Fisheries Management (Recreational Fishing Crab Gear – Port Stephens) Notification 2020.

2. Commencement and duration

This notification commences on the date of publication and will remain in force for five (5) years).

3. Revocation

Pursuant to section 11 of the Act, Section 8 Notification – Fishing Closure Recreational Fishing Crab Gear in Port Stephens published in NSW Government Gazette No 66 of 7 August 2015 at page 2388 and any notification revived as a result of this revocation is revoked.

4. Definitions

In this notification:

hoop or lift net has the same meaning as in clause 30 of the Fisheries Management (General) Regulation 2019.

recreational crab trap has the same meaning as in clause 39 of the *Fisheries Management (General) Regulation 2019*.

recreational fisher means a fisher who takes fish by any method, otherwise than for sale.

the Act means the Fisheries Management Act 1994.

waters of Port Stephens means the whole of the waters of Port Stephens and its tributaries, from a line drawn between the southern extremity of Yacaaba Headland to the northern extremity of Tomaree Headland up to the tidal limits of the tributaries, including that part of the waters of the Myall River to the downstream side of the Myall Street Bridge at the town of Hawks Nest, as shown on the Map in Schedule 1 to this notification.

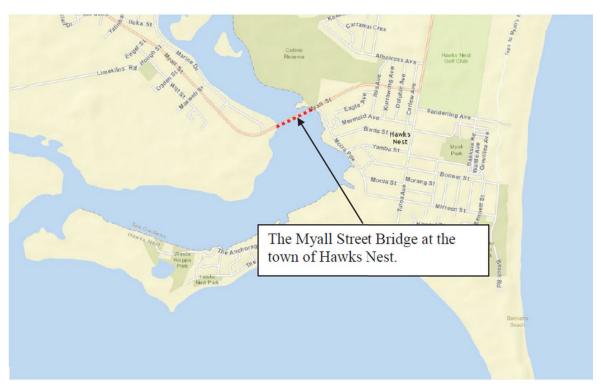
Part 2 Fishing closure

5. Fishing closure

Pursuant to section 8 of the Act, all recreational fishers are prohibited from using a hoop or lift net or a recreational crab trap to take fish from the waters of Port Stephens, unless:

- (a) the hoop or lift net is used or set only between sunrise to sunset,
- (b) crabs are taken using the hoop or lift net only during the hours of sunrise to sunset,
- (c) when using the hoop or lift net, no part of the net is suspended above the hoop(s) after the net has been set,
- (d) when using the recreational crab trap, all entrances to the trap do not exceed a maximum internal diameter of 320mm.

Schedule 1 Map



Map of upper limit of section 8 closure extending to the Myall River to a point immediately to the downstream from the Myall Street Bridge at the town of Hawks Nest.

Reference number:(n2020-3390)

Crown Land Notices

1300 886 235 www.crownland.nsw.gov.au

ROADS ACT 1993

ORDER

Transfer of Crown Road to a Council

In pursuance of the provisions of Section 152I of the *Roads Act 1993*, the Crown road specified in Schedule 1 is transferred to the roads authority specified in Schedule 2 hereunder as from the date of publication of this notice and as from that date the road specified in Schedule 1 ceases to be a Crown road.

The Hon. Melinda Pavey, MP Minister for Water, Property and Housing

SCHEDULE 1

Parish: Chillingham

County: Rous

Land District: Murwillumbah

LGA: Tweed

DESCRIPTION: Crown public road west of lot 102 DP 727788 designated by [R] on sheet 2 of DP

727788 (substitute sheet)

SCHEDULE 2

Roads Authority: Tweed Shire Council 1
Council's Ref: L09B25 & 102/727788

DPIE – Crown Lands Ref: W620874, 07/2165

Reference number: (n2020-3391)

NOTIFICATION OF DISPOSAL OF A CROWN ROAD

Section 152B Roads Act 1993

The road hereunder described has been disposed of under section 152B of the *Roads Act 1993*. In accordance with section 152H of that Act, the road comprised therein has ceased to be a Crown road and the rights of passage and access that previously existed in relation to the road are extinguished. Upon disposal, title to the land, comprising the former Crown road, is transferred to freehold.

The Hon Melinda Pavey, MP Minister for Water, Property & Housing

DESCRIPTION

 $Parish-Millah\ Murrah;\ County-Roxburgh$

Land District – Bathurst; LGA – Bathurst Regional

Road Disposed: Lot 1 DP 1262581

File No: 19/09814

Reference number:(n2020-3392)

NOTIFICATION OF DISPOSAL OF A CROWN ROAD

Section 152B Roads Act 1993

The road hereunder described has been disposed of under section 152B of the *Roads Act 1993*. In accordance with section 152H of that Act, the road comprised therein has ceased to be a Crown road and the rights of passage and access that previously existed in relation to the road are extinguished. Upon disposal, title to the land, comprising the former Crown road, is transferred to freehold.

The Hon Melinda Pavey, MP Minister for Water, Property & Housing

DESCRIPTION

Parish – Narrandera; County – Cooper Land District – Narrandera; LGA – Narrandera

Road Disposed: Lots 1-2 DP 1262355

File No: 10/08344

Reference number: (n2020-3393)

NOTIFICATION OF DISPOSAL OF A CROWN ROAD

Section 152B Roads Act 1993

The road hereunder described has been disposed of under section 152B of the *Roads Act 1993*. In accordance with section 152H of that Act, the road comprised therein has ceased to be a Crown road and the rights of passage and access that previously existed in relation to the road are extinguished. Upon disposal, title to the land, comprising the former Crown road, is transferred to freehold.

The Hon Melinda Pavey, MP Minister for Water, Property & Housing

DESCRIPTION

Parish – Young; County – Monteagle Land District – Young; LGA – Hilltops

Road Disposed: Lot 2 DP 1261311

File No: 19/06024

Reference number:(n2020-3394)

NOTIFICATION OF DISPOSAL OF A CROWN ROAD

Section 152B Roads Act 1993

The road hereunder described has been disposed of under section 152B of the *Roads Act 1993*. In accordance with section 152H of that Act, the road comprised therein has ceased to be a Crown road and the rights of passage and access that previously existed in relation to the road are extinguished. Upon disposal, title to the land, comprising the former Crown road, is transferred to freehold.

The Hon Melinda Pavey, MP Minister for Water, Property & Housing

DESCRIPTION

Parish – Ourimbah; County – Northumberland Land District – Gosford; LGA – Central Coast

Road Disposed: Lot 3 DP 1250113

File No: 17/00771

Reference number: (n2020-3395)

NOTIFICATION OF DISPOSAL OF A CROWN ROAD

Section 152B Roads Act 1993

The road hereunder described has been disposed of under section 152B of the *Roads Act 1993*. In accordance with section 152H of that Act, the road comprised therein has ceased to be a Crown road and the rights of passage and access that previously existed in relation to the road are extinguished. Upon disposal, title to the land, comprising the former Crown road, is transferred to freehold.

The Hon Melinda Pavey, MP Minister for Water, Property & Housing

DESCRIPTION

Parish – Bedulluck; County – Murray Land District – Yass; LGA – Yass Valley Road Disposed: Lots 1-2 DP 1259621

File No: 17/05793

Reference number:(n2020-3396)

ROADS ACT 1993

ORDER

Transfer of Crown Road to a Council

In pursuance of the provisions of Section 152I of the *Roads Act 1993*, the Crown road specified in Schedule 1 is transferred to the roads authority specified in Schedule 2 hereunder as from the date of publication of this notice and as from that date the road specified in Schedule 1 ceases to be a Crown road.

The Hon Melinda Pavey, MP Minister for Water, Property and Housing

SCHEDULE 1

Parish: Bulgandramine
County: Narromine
Land District: Dubbo

LGA: Narromine Shire Council

DESCRIPTION: Crown road known as McNivens Lane dissecting Lot 42 DP 755093, continuing north

east to the Newell Highway for the full width of the road, as shown by red edge on the

diagram below.

SCHEDULE 2

Roads Authority: Narromine Shire Council

DPIE Ref: 20/05132



Reference number:(n2020-3397)

NOTIFICATION OF DISPOSAL OF A CROWN ROAD

Section 152B Roads Act 1993

The road hereunder described has been disposed of under section 152B of the *Roads Act 1993*. In accordance with section 152H of that Act, the road comprised therein has ceased to be a Crown road and the rights of passage and access that previously existed in relation to the road are extinguished. Upon disposal, title to the land, comprising the former Crown road, is transferred to freehold.

The Hon Melinda Pavey, MP Minister for Water, Property & Housing

DESCRIPTION

Parish - Butmaroo; County - Murray

Land District - Queanbeyan; LGA - Queanbeyan-Palerang Regional

Road Disposed: Lots 1-2 DP 1262281

File No: 13/11920

Reference number: (n2020-3398)

NOTIFICATION OF DISPOSAL OF A CROWN ROAD

Section 152B Roads Act 1993

The road hereunder described has been disposed of under section 152B of the *Roads Act 1993*. In accordance with section 152H of that Act, the road comprised therein has ceased to be a Crown road and the rights of passage and access that previously existed in relation to the road are extinguished. Upon disposal, title to the land, comprising the former Crown road, is transferred to freehold.

The Hon Melinda Pavey, MP Minister for Water, Property & Housing

DESCRIPTION

Parish - Gibraltar; County - Clive

Land District - Tenterfield; LGA - Tenterfield

Road Disposed: Lots 1-2 DP 1225858

File No: 14/08825

Reference number: (n2020-3399)

NOTIFICATION OF DISPOSAL OF A CROWN ROAD

Section 152B Roads Act 1993

The road hereunder described has been disposed of under section 152B of the *Roads Act 1993*. In accordance with section 152H of that Act, the road comprised therein has ceased to be a Crown road and the rights of passage and access that previously existed in relation to the road are extinguished. Upon disposal, title to the land, comprising the former Crown road, is transferred to freehold.

The Hon Melinda Pavey, MP Minister for Water, Property & Housing

DESCRIPTION

Parish - Millenbong; County - Wellington

Land District - Mudgee; LGA - Mid-Western Regional

Road Disposed: Lots 1-2 DP 1262150

File No: 19/06672

Reference number: (n2020-3400)

NOTIFICATION OF DISPOSAL OF A CROWN ROAD

Section 152B Roads Act 1993

The road hereunder described has been disposed of under section 152B of the *Roads Act 1993*. In accordance with section 152H of that Act, the road comprised therein has ceased to be a Crown road and the rights of passage and access that previously existed in relation to the road are extinguished. Upon disposal, title to the land, comprising the former Crown road, is transferred to freehold.

The Hon Melinda Pavey, MP Minister for Water, Property & Housing

DESCRIPTION

Parishes - Kerr, Millenbong; County - Wellington Land District - Wellington; LGA - Mid-Western Regional Road Disposed: Lots 1-5 DP 1261107

File No: 10/08272

Reference number:(n2020-3401)

NOTIFICATION OF DISPOSAL OF A CROWN ROAD

Section 152B Roads Act 1993

The road hereunder described has been disposed of under section 152B of the *Roads Act 1993*. In accordance with section 152H of that Act, the road comprised therein has ceased to be a Crown road and the rights of passage and access that previously existed in relation to the road are extinguished. Upon disposal, title to the land, comprising the former Crown road, is transferred to freehold.

The Hon Melinda Pavey, MP Minister for Water, Property & Housing

DESCRIPTION

Parish – Jinero; County – Murray

Land District - Braidwood; LGA - Queanbeyan-Palerang Regional

Road Disposed: Lot 1 DP 1263794

File No: 19/07943

Reference number:(n2020-3402)

NOTIFICATION OF DISPOSAL OF A CROWN ROAD

Section 152B Roads Act 1993

The road hereunder described has been disposed of under section 152B of the *Roads Act 1993*. In accordance with section 152H of that Act, the road comprised therein has ceased to be a Crown road and the rights of passage and access that previously existed in relation to the road are extinguished. Upon disposal, title to the land, comprising the former Crown road, is transferred to freehold.

The Hon Melinda Pavey, MP Minister for Water, Property & Housing

DESCRIPTION

Parish – Inverary; County – Argyle

Land District – Goulburn; LGA – Goulburn Mulwaree

Road Disposed: Lot 2 DP 1262244

File No: 20/00078

Reference number: (n2020-3403)

CROWN LAND MANAGEMENT ACT 2016

NOTICE - CROWN LAND TO BE USED OR OCCUPIED FOR OTHER PURPOSE UNDER S 2.18(2)(b)

Pursuant to section 2.18(2)(b) of the *Crown Land Management Act 2016*, the Crown land specified in Column 2 of the following Schedule is proposed to be used or occupied under a relevant interest granted for the purpose(s) specified in Column 1 of the following Schedule.

The Hon Melinda Pavey, MP

Minister for Water, Property & Housing

Schedule

Column 1

Column 2

Access (relevant interest – Licence 620322)

Reserve No. 95846

Public Purpose: Future Public Requirements

Notified: 12-Mar-1982

File Reference: R95846/PURP001/001

Reference number:(n2020-3404)

CROWN LAND MANAGEMENT ACT 2016

NOTICE - CROWN LAND TO BE USED OR OCCUPIED FOR OTHER PURPOSE UNDER S 2.18(2)(b)

Pursuant to section 2.18(2)(b) of the *Crown Land Management Act 2016*, the Crown land specified in Column 2 of the following Schedule is proposed to be used or occupied under a relevant interest granted for the purpose(s) specified in Column 1 of the following Schedule.

The Hon Melinda Pavey, MP Minister for Water, Property & Housing

Schedule

Column 1 Column 2

Communication Facilities (relevant interest – Licence

Reserve No. 48040

620322)

Access (relevant interest – Licence 620322)

Public Purpose: Trigonometrical Purposes

Notified: 28-Aug-1912

File Reference: R48040/PURP001/001

Reference number: (n2020-3405)

CROWN LAND MANAGEMENT ACT 2016

NOTICE – CROWN LAND TO BE USED OR OCCUPIED FOR OTHER PURPOSE UNDER S 2.18(2)(b)

Pursuant to section 2.18(2)(b) of the *Crown Land Management Act 2016*, the Crown land specified in Column 2 of the following Schedule is proposed to be used or occupied under a relevant interest granted for the purpose(s) specified in Column 1 of the following Schedule.

The Hon Melinda Pavey, MP

Minister for Water, Property & Housing

Schedule

Column 1 Column 2

Access (relevant interest – Licence 620322) Reserve No. 88169

Public Purpose: Quarry Notified: 12-Mar-1971

File Reference: R88169/PURP001/001

Reference number:(n2020-3406)

CROWN LAND MANAGEMENT ACT 2016

NOTICE – CROWN LAND TO BE USED OR OCCUPIED FOR OTHER PURPOSE UNDER S 2.18(2)(b)

Pursuant to section 2.18(2)(b) of the *Crown Land Management Act 2016*, the Crown land specified in Column 2 of the following Schedule is proposed to be used or occupied under a relevant interest granted for the purpose(s) specified in Column 1 of the following Schedule.

The Hon Melinda Pavey, MP

Minister for Water, Property & Housing

Schedule

Column 1 Column 2

Jetty (relevant interest – Licence 613972) Reserve No. 1011268

Slipway (relevant interest – Licence 613972) Public Purpose: Future Public Requirements

Notified: 3-Feb-2006

File Reference: R1011268/PURP088/001

Reference number:(n2020-3407)

CROWN LAND MANAGEMENT ACT 2016

NOTICE - CROWN LAND TO BE USED OR OCCUPIED FOR OTHER PURPOSE UNDER S 2.18(2)(b)

Pursuant to section 2.18(2)(b) of the Crown Land Management Act 2016, the Crown land specified in Column 2 of the following Schedule is proposed to be used or occupied under a relevant interest granted for the purpose(s) specified in Column 1 of the following Schedule.

The Hon Melinda Pavey, MP Minister for Water, Property & Housing

Schedule

Column 1 Column 2

Berthing Area (relevant interest – Licence 604286) Reserve No. 56146

Jetty (relevant interest – Licence 604286) Public Purpose: Generally Notified: 11-May-1923

File Reference: R56146/PURP092/001

Reference number:(n2020-3408)

CROWN LAND MANAGEMENT ACT 2016

NOTICE - CROWN LAND TO BE USED OR OCCUPIED FOR OTHER PURPOSE UNDER S 2.18(2)(b)

Pursuant to section 2.18(2)(b) of the Crown Land Management Act 2016, the Crown land specified in Column 2 of the following Schedule is proposed to be used or occupied under a relevant interest granted for the purpose(s) specified in Column 1 of the following Schedule.

The Hon Melinda Pavey, MP Minister for Water, Property & Housing

Schedule

Column 1 Column 2

Berthing Area (relevant interest – Licence 604286) Reserve No. 1011268

Jetty (relevant interest – Licence 604286) Public Purpose: Future Public Requirements

Notified: 3-Feb-2006

File Reference: R1011268/PURP089/001

Reference number:(n2020-3409)

CROWN LAND MANAGEMENT ACT 2016

NOTICE – CROWN LAND TO BE USED OR OCCUPIED FOR OTHER PURPOSE UNDER S 2.18(2)(b)

Pursuant to section 2.18(2)(b) of the Crown Land Management Act 2016, the Crown land specified in Column 2 of the following Schedule is proposed to be used or occupied under a relevant interest granted for the purpose(s) specified in Column 1 of the following Schedule.

The Hon Melinda Pavey, MP Minister for Water, Property & Housing

Schedule

Column 1 Column 2

Jetty (relevant interest – Licence 613972) Reserve No. 56146

Slipway (relevant interest – Licence 613972) Public Purpose: Generally

Notified: 11-May-1923

File Reference: R56146/PURP091/001

Reference number:(n2020-3410)

NOTIFICATION OF DISPOSAL OF A CROWN ROAD

Section 152B Roads Act 1993

The road hereunder described has been disposed of under section 152B of the *Roads Act 1993*. In accordance with section 152H of that Act, the road comprised therein has ceased to be a Crown road and the rights of passage and access that previously existed in relation to the road are extinguished. Upon disposal, title to the land, comprising the former Crown road, is transferred to freehold.

The Hon Melinda Pavey, MP Minister for Water, Property & Housing

DESCRIPTION

Parish - Binalong; County - Harden Land District - Boorowa; LGA - Yass Valley

Road Disposed: Lot 1 DP 1263241

File No: 10/14474

Reference number: (n2020-3411)

CROWN LAND MANAGEMENT ACT 2016

NOTICE - CROWN LAND TO BE USED OR OCCUPIED FOR OTHER PURPOSE UNDER S 2.18(2)(b)

Pursuant to section 2.18(2)(b) of the *Crown Land Management Act 2016*, the Crown land specified in Column 2 of the following Schedule is proposed to be used or occupied under a relevant interest granted for the purpose(s) specified in Column 1 of the following Schedule.

The Hon Melinda Pavey, MP Minister for Water, Property & Housing

Schedule

Column 1

Pump Site (relevant interest - Licence 593349) Pipeline (relevant interest - Licence 593349)

Column 2

Reserve No. 56146 Public Purpose: Generally Notified: 11-May-1923

File Reference: R56146/PURP088/001

Reference number: (n2020-3412)

CROWN LAND MANAGEMENT ACT 2016

NOTICE - CROWN LAND TO BE USED OR OCCUPIED FOR OTHER PURPOSE UNDER S 2.18(2)(b)

Pursuant to section 2.18(2)(b) of the Crown Land Management Act 2016, the Crown land specified in Column 2 of the following Schedule is proposed to be used or occupied under a relevant interest granted for the purpose(s) specified in Column 1 of the following Schedule.

The Hon Melinda Pavey, MP Minister for Water, Property & Housing

Schedule

Column 1

Pump Site (relevant interest - Licence 593349) Pipeline (relevant interest - Licence 593349)

Column 2

Reserve No. 1011268

Public Purpose: Future Public Requirements

Notified: 3-Feb-2006

File Reference: R1011268/PURP084/001

Reference number: (n2020-3413)

CROWN LAND MANAGEMENT ACT 2016

NOTICE - CROWN LAND TO BE USED OR OCCUPIED FOR OTHER PURPOSE UNDER S 2.18(2)(b)

Pursuant to section 2.18(2)(b) of the Crown Land Management Act 2016, the Crown land specified in Column 2 of the following Schedule is proposed to be used or occupied under a relevant interest granted for the purpose(s) specified in Column 1 of the following Schedule.

The Hon Melinda Pavey, MP Minister for Water, Property & Housing

Schedule

Column 1 Column 2

Environmental Rehabilitation (relevant interest -

Licence 620549)

Reserve No. 1011268 Public Purpose: Future Public Requirements

Notified: 3-Feb-2006

File Reference: R1011268/PURP085/001

Reference number: (n2020-3414)

CROWN LAND MANAGEMENT ACT 2016

NOTICE - CROWN LAND TO BE USED OR OCCUPIED FOR OTHER PURPOSE UNDER S 2.18(2)(b)

Pursuant to section 2.18(2)(b) of the Crown Land Management Act 2016, the Crown land specified in Column 2 of the following Schedule is proposed to be used or occupied under a relevant interest granted for the purpose(s) specified in Column 1 of the following Schedule.

The Hon Melinda Pavev, MP Minister for Water, Property & Housing

Schedule

Column 1 Column 2

Environmental Rehabilitation (relevant interest -Licence 620549)

Reserve No. 1012109

Public Purpose: Access And Public Requirements, Tourism Purposes And Environmental And Heritage

Conservation

Notified: 11-Aug-2006

File Reference: R1012109/PURP001/001

Reference number: (n2020-3415)

CROWN LAND MANAGEMENT ACT 2016

NOTICE - CROWN LAND TO BE USED OR OCCUPIED FOR OTHER PURPOSE UNDER S 2.18(2)(b)

Pursuant to section 2.18(2)(b) of the Crown Land Management Act 2016, the Crown land specified in Column 2 of the following Schedule is proposed to be used or occupied under a relevant interest granted for the purpose(s) specified in Column 1 of the following Schedule.

The Hon Melinda Pavey, MP Minister for Water, Property & Housing

Schedule

Column 1 Column 2

Pipeline (relevant interest - Licence 613997) Reserve No. 56146

Public Purpose: Generally Notified: 11-May-1923

File Reference: R56146/PURP089/001

Reference number: (n2020-3416)

CROWN LAND MANAGEMENT ACT 2016

NOTICE - CROWN LAND TO BE USED OR OCCUPIED FOR OTHER PURPOSE UNDER S 2.18(2)(b)

Pursuant to section 2.18(2)(b) of the *Crown Land Management Act 2016*, the Crown land specified in Column 2 of the following Schedule is proposed to be used or occupied under a relevant interest granted for the purpose(s) specified in Column 1 of the following Schedule.

The Hon Melinda Pavey, MP Minister for Water, Property & Housing

Schedule

Column 1 Column 2

Pipeline (relevant interest - Licence 613997) Reserve No. 1011268

Public Purpose: Future Public Requirements

Notified: 3-Feb-2006

File Reference: R1011268/PURP086/00

Reference number: (n2020-3417)

CROWN LAND MANAGEMENT ACT 2016

NOTICE - CROWN LAND TO BE USED OR OCCUPIED FOR OTHER PURPOSE UNDER S 2.18(2)(b)

Pursuant to section 2.18(2)(b) of the *Crown Land Management Act 2016*, the Crown land specified in Column 2 of the following Schedule is proposed to be used or occupied under a relevant interest granted for the purpose(s) specified in Column 1 of the following Schedule.

The Hon Melinda Pavey, MP Minister for Water, Property & Housing

Schedule

Column 1 Column 2

Pipeline (relevant interest - Licence 593349) Reserve No. 752497

Public Purpose: Future Public Requirements

Notified: 29-Jun-2007

File Reference: R752497/PURP001/001

Reference number:(n2020-3418)

ROADS ACT 1993

ORDER

Transfer of a Crown Road to a Council

In pursuance of the provisions of Section 152I, *Roads Act 1993*, the Crown road specified in Schedule 1 is transferred to the Roads Authority specified in Schedule 2, hereunder, as from the date of publication of this notice and as from that date, the road specified in Schedule 1 ceases to be a Crown road.

The Hon. Melinda Pavey, MP Minister for Water, Property and Housing

SCHEDULE 1

Parish - Patonga

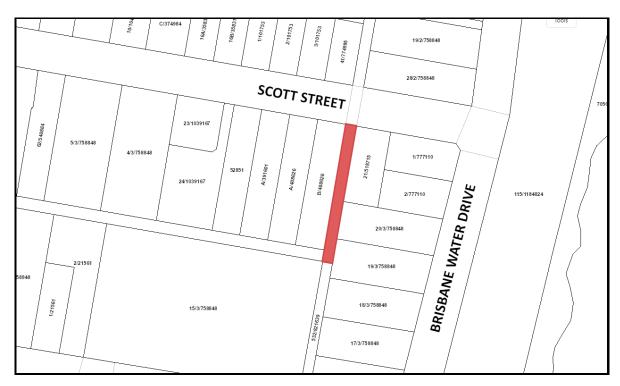
County - Northumberland

Land District - Gosford

Local Government Area - Central Coast

Crown public road at Point Clare being unnamed laneway adjacent to Lot B DP 408626, as highlighted in the diagram below.

SCHEDULE 2



Roads Authority: Central Coast Council

Councils Reference: Unknown Lands File Reference: 20/00432

Reference number:(n2020-3419)

NOTIFICATION OF DISPOSAL OF A CROWN ROAD

Section 152B Roads Act 1993

The road hereunder described has been disposed of under section 152B of the *Roads Act 1993*. In accordance with section 152H of that Act, the road comprised therein has ceased to be a Crown road and the rights of passage and access that previously existed in relation to the road are extinguished. Upon disposal, title to the land, comprising the former Crown road, is transferred to freehold.

The Hon Melinda Pavey, MP Minister for Water, Property & Housing

DESCRIPTION

Parish - Gulmarrad; County - Clarence

Land District - Grafton; LGA - Clarence Valley

Road Disposed: Lots 1-4 DP 1261831

File No: 19/04778

Reference number:(n2020-3420)

NOTIFICATION OF DISPOSAL OF A CROWN ROAD

Section 152B Roads Act 1993

The road hereunder described has been disposed of under section 152B of the *Roads Act 1993*. In accordance with section 152H of that Act, the road comprised therein has ceased to be a Crown road and the rights of passage and access that previously existed in relation to the road are extinguished. Upon disposal, title to the land, comprising the former Crown road, is transferred to freehold.

The Hon Melinda Pavey, MP Minister for Water, Property & Housing

DESCRIPTION

Parish - Mullumbimby; County - Rous Land District - Murwillumbah; LGA - Byron

Road Disposed: Lot 1 DP 1261663

File No: 13/15883

Reference number: (n2020-3421)

CROWN LAND MANAGEMENT ACT 2016

APPOINTMENT OF STATUTORY LAND MANAGER BOARD MEMBERS

Pursuant to clause 4(1) of Schedule 5 to the *Crown Land Management Act 2016*, the persons specified in Column 1 of the Schedule hereunder are appointed, for the terms of office specified in that Column, as board members for the statutory land manager specified opposite in Column 2, which has been appointed as Crown land manager of the land referred to in Column 3 of the Schedule. It is a condition of the appointment that the board member must comply with the Department of Planning, Industry & Environment – Crown Lands *Crown reserve code of conduct:* For non-council Crown land managers and commons trusts (as may be amended or replaced from time to time).

The Hon Melinda Pavey, MP Minister for Water, Property & Housing

Schedule

Column 1	Column 2	Column 3
Ms Barbara Lynn Beemer Moritz	Lightning Ridge Historical Society Land Manager	Reserve No. 96499 Public Purpose: Preservation Of
Ms Jenny Molyneux (reappointment)		Historical Sites And Buildings Notified: 10-Dec-1982
Ms Jennifer Rene Brammall (reappointment)		Reserve No. 95663 Public Purpose: Preservation Of
Mr Graeme Albert Anderson (reappointment)		Historical Sites And Buildings Notified: 6-Nov-1981
Mr Michael Lance Taylor (reappointment)		File Reference: SLM/APP239/002
Mrs Christine Mary Taylor		
For a term commencing 18-Sep-2020 and expiring 17-Sep-2025		
		D (

Reference number:(n2020-3422)

CROWN LAND MANAGEMENT ACT 2016

APPOINTMENT OF STATUTORY LAND MANAGER BOARD MEMBERS

Pursuant to clause 4(1) of Schedule 5 to the *Crown Land Management Act 2016*, the persons specified in Column 1 of the Schedule hereunder are appointed, for the terms of office specified in that Column, as board members for the statutory land manager specified opposite in Column 2, which has been appointed as Crown land manager of the land referred to in Column 3 of the Schedule. It is a condition of the appointment that the board member must comply with the Department of Planning, Industry & Environment - Crown Lands *Crown reserve code of conduct:* For non-council Crown land managers and commons trusts (as may be amended or replaced from time to time).

The Hon Melinda Pavey, MP Minister for Water, Property & Housing

Schedule

Column 1 Column 2 Column 3

Mr Hugh Francis Smith (re-

appointment)

Ms Christine Mary Gorman (re-

appointment)

appointment)

Mr Kenneth Robert Bruce (reappointment)

Ms Ann Evelyn Sloane (re-

Mrs Breanne Peta Farr

Savernake School of Arts Reserve Land Manager Reserve No. 1022268

Public Purpose: Community Purposes

Notified: 27-Nov-2009

File Reference: SLM/APP231/001

For a term commencing 4-Sep-2020 and expiring 03-Sep-2025

Reference number: (n2020-3423)

CROWN LAND MANAGEMENT ACT 2016

APPOINTMENT OF CROWN LAND MANAGER

Pursuant to clause 3.3 of Part 3 to the *Crown Land Management Act 2016*, the persons specified in Schedule 1 hereunder are appointed, for the terms of office specified in that Schedule, as Crown land manager of the land referred to in Schedule 2.

It is a condition of the appointment that the performance of duties as Crown land manager must be in compliance with the code of conduct adopted under section 440 of the *Local Government Act 1993*.

The Hon Melinda Pavey, MP Minister for Water, Property & Housing

Schedule 1

Shoalhaven City Council (ABN: 59 855 182 344)

For a term commencing the day of this notice

Schedule 2

Reserve No. 90666

Reserve Purpose: Public Recreation

Notified: 24-Apr-1975

File Reference: R90666/MGT001/001

Reference number:(n2020-3424)

CROWN LAND MANAGEMENT ACT 2016

APPOINTMENT OF CROWN LAND MANAGER

Pursuant to clause 3.3 of Part 3 to the *Crown Land Management Act 2016*, the persons specified in Schedule 1 hereunder are appointed, for the terms of office specified in that Schedule, as Crown land manager of the land referred to in Schedule 2.

It is a condition of the appointment that the performance of duties as Crown land manager must be in compliance with the code of conduct adopted under section 440 of the *Local Government Act 1993*.

The Hon Rob Stokes, MP

Minister for Planning and Public Spaces

Schedule 1

North Sydney Council (ABN: 32 353 260 317) For a term commencing the day of this notice

Schedule 2

Reserve No. 96693

Reserve Purpose: Public Recreation

Notified: 8-Apr-1983

File Reference: R96693/MGT001/002

Reference number: (n2020-3425)

CROWN LAND MANAGEMENT ACT 2016

APPOINTMENT OF CROWN LAND MANAGER

Pursuant to clause 3.3 of Part 3 to the *Crown Land Management Act 2016*, the persons specified in Schedule 1 hereunder are appointed, for the terms of office specified in that Schedule, as Crown land manager of the land referred to in Schedule 2.

It is a condition of the appointment that the performance of duties as Crown land manager must be in compliance with the code of conduct adopted under section 440 of the *Local Government Act 1993*.

The Hon Rob Stokes, MP

Minister for Planning and Public Spaces

Schedule 1

North Sydney Council (ABN: 32 353 260 317) For a term commencing the day of this notice

Schedule 2

Reserve No. 500349

Reserve Purpose: Public Recreation

Notified: 4-Nov-1908

File Reference: R500349/MGT001/002

Reference number: (n2020-3426)

CROWN LAND MANAGEMENT ACT 2016

APPOINTMENT OF CROWN LAND MANAGER

Pursuant to clause 3.3 of Part 3 to the *Crown Land Management Act 2016*, the persons specified in Schedule 1 hereunder are appointed, for the terms of office specified in that Schedule, as Crown land manager of the land referred to in Schedule 2.

It is a condition of the appointment that the performance of duties as Crown land manager must be in compliance with the code of conduct adopted under section 440 of the *Local Government Act 1993*.

The Hon Rob Stokes, MP

Minister for Planning and Public Spaces

Schedule 1

North Sydney Council (ABN: 32 353 260 317) For a term commencing the day of this notice

Schedule 2

Reserve No. 100021

Reserve Purpose: Public Recreation

Notified: 20-Feb-1987

File Reference: R100021/MGT001/004

Reference number: (n2020-3427)

NOTIFICATION OF DISPOSAL OF A CROWN ROAD

Section 152B Roads Act 1993

The road hereunder described has been disposed of under section 152B of the *Roads Act 1993*. In accordance with section 152H of that Act, the road comprised therein has ceased to be a Crown road and the rights of passage and access that previously existed in relation to the road are extinguished. Upon disposal, title to the land, comprising the former Crown road, is transferred to freehold.

The Hon Melinda Pavey, MP Minister for Water, Property & Housing

DESCRIPTION

Parish – Terramungamine; County – Lincoln Land District – Dubbo; LGA – Dubbo Regional

Road Disposed: Lot 1 DP 1262950

File No: 10/14184

Reference number: (n2020-3428)

NOTIFICATION OF DISPOSAL OF A CROWN ROAD

Section 152B Roads Act 1993

The road hereunder described has been disposed of under section 152B of the *Roads Act 1993*. In accordance with section 152H of that Act, the road comprised therein has ceased to be a Crown road and the rights of passage and access that previously existed in relation to the road are extinguished. Upon disposal, title to the land, comprising the former Crown road, is transferred to freehold.

The Hon Melinda Pavey, MP Minister for Water, Property & Housing

DESCRIPTION

Parish - Millenbong; County - Wellington

Land District - Mudgee; LGA - Mid-Western Regional

Road Disposed: Lot 1 DP 1261110

File No: 19/06669

Reference number:(n2020-3429)

Other Government Notices

ASSOCIATIONS INCORPORATION ACT 2009

Cancellation of registration pursuant to section 80

TAKE NOTICE that **DEADLY CONNECTIONS COMMUNITY AND JUSTICE SERVICES INCORPORATED INC1801263** became registered under the *Corporations Act 2001*/ Co-operatives National Law (NSW) as **DEADLY CONNECTIONS COMMUNITY AND JUSTICE SERVICES LIMITED ACN 640 879 910**, a company limited by guarantee on 8 July 2020, and accordingly its registration under the *Associations Incorporation Act 2009* is cancelled as of that date.

Diane Duggan Delegate of the Commissioner, NSW Fair Trading 23 July 2020

Reference number:(n2020-3430)

BUILDING AND DEVELOPMENT CERTIFIERS REGULATION 2020

NOTICE

- 1. Under clause 65 of the *Building and Development Certifiers Regulation 2020* (the Regulation) the Commissioner for Fair Trading, Department of Customer Service, is satisfied that there is no person reasonably available who holds an accreditation to perform the following regulated work under the *Environmental Planning and Assessment Regulation 2000* (EP&A Regulation):
 - a. the assessment of essential fire safety measures and critical fire safety measures for the purposes of an annual fire safety statement or supplementary fire safety statement that are not:
 - i. statutory fire safety measures as listed in clause 166;
 - ii. a non-statutory fire safety measure:
 - A relating to emergency planning; or
 - B relating to fire alarm system monitoring;
 - iii performance solutions for statutory fire safety measures listed in clause 166 and the non-statutory fire safety measures under item 1.a. ii.

Under clause 65(3)(b)(ii) of the Regulation the Commissioner for Fair Trading, Department of Customer Service, authorises owners of buildings that contain essential fire safety measures or critical fire safety measures described in 1(a) above to appoint an appropriate person to carry out such regulated work if the relevant building owner certifies in writing that in the reasonable opinion of the owner the person is competent to carry out the regulated work.

Dated:28/07/20

Rose Webb Commissioner for Fair Trading Department of Customer Service

Reference number:(n2020-3431)

BUILDING AND DEVELOPMENT CERTIFIERS REGULATION 2020

NOTICE

- 1. Under clause 65 of the *Building and Development Certifiers Regulation 2020* (the Regulation) the Commissioner for Fair Trading, Department of Customer Service, is satisfied that there is no person reasonably available who holds an accreditation to perform the following regulated work under the *Environmental Planning and Assessment Regulation 2000* (EP&A Regulation):
 - a. the preparation of a performance solution report in respect to a fire safety requirement under clauses 130 and 144A;
 - b. the endorsement of plans and specifications for a relevant fire safety system, being a ducted smoke control system only, under clauses 136AA and 146B; and
 - c. the endorsement of a non-compliance with specified provisions of the Building Code of Australia (BCA) relating to the operational performance of a relevant fire safety system under clause 164B.

Under clause 65(3)(b)(ii) of the Regulation the Commissioner for Fair Trading, Department of Customer Service, authorises the following class of registered certifiers and principal certifiers to appoint an appropriate person to carry out the regulated work of that kind if the relevant registered certifier or principal certifier certifies in writing that in the reasonable opinion of the certifier the person is competent to carry out the regulated work:

- a. a registered certifier authorised to issue a complying development certificate for building work that requires a performance solution report under clause 130 of the EP&A Regulation;
- b. a registered certifier that is authorised to issue a construction certificate for building work that requires a performance solution report under clause 144A of the EP&A Regulation;
- c. a registered certifier authorised to issue a complying development certificate for building work or the appointed principal certifier for building work that is subject to a condition required by 136AA of the EP&A Regulation, in relation to plans and specifications of a relevant fire safety system, being a ducted smoke control system only;
- d. a registered certifier authorised to issue a construction certificate for building work or the appointed principal certifier for building work that is subject to a condition required by 146B of the EP&A Regulation, in relation to plans and specifications of a relevant fire safety system, being a ducted smoke control system only;
- e. a registered certifier authorised to issue a complying development certificate for building work for which an objection has been lodged with the certifier under clause 164B of the EP&A Regulation; and
- f. a registered certifier authorised to issue a construction certificate for building work for which an objection has been lodged with the certifier under clause 164B of the EP&A Regulation.

Dated:28/07/20

Rose Webb Commissioner for Fair Trading Department of Customer Service

Reference number:(n2020-3432)

CONSTITUTION ACT 1902

Ministerial arrangements for the Deputy Premier,

Minister for Regional New South Wales, Industry and Trade

Pursuant to section 36 of the Constitution Act 1902, Her Excellency the Governor, with the advice of the Executive Council, has authorised the Honourable Paul Toole MP to act for and on behalf of the Deputy Premier, Minister for Regional New South Wales, Industry and Trade, on and from

29 July to 9 August 2020, inclusive.

Dated: 29 July 2020

GLADYS BEREJIKLIAN, MP

Premier

Reference number: (n2020-3433)

POISONS AND THERAPEUTIC GOODS REGULATION 2008

ORDER

Withdrawal of Drug Authority

In accordance with the provisions of clause 175(1) of the *Poisons and Therapeutic Goods Regulation 2008* an Order has been made on **Rymon Wassef PHA0001025694** of Roselands NSW 2196 prohibiting him, until further notice, as a pharmacist, from supplying or having possession of, or manufacturing any preparation, admixture or extract of a drug of addiction as authorised by Clauses 101(1) and 102 of the Regulation.

This Order is to take effect on and from 5 June 2020.

Dated at Sydney, 3 June 2020

Elizabeth Koff Secretary, NSW Health

Reference number:(n2020-3434)

POISONS AND THERAPEUTIC GOODS REGULATION 2008

ORDER

Withdrawal of Drug Authority

In accordance with the provisions of clause 175(1) of the *Poisons and Therapeutic Goods Regulation 2008* an Order has been made on **Dr Aleksandar Andric MED0001400073** of The Rocks NSW 2000, prohibiting him until further notice, as a medical practitioner, from supplying or having possession of drugs of addiction as authorised by clause 101 of the Regulation and issuing a prescription for a drug of addiction as authorised by clause 77 of the Regulation.

This Order is to take effect on and from 31 July 2020.

Dated at Sydney, 29 July 2020.

ELIZABETH KOFF Secretary, NSW Health

Reference number: (n2020-3435)

POISONS AND THERAPEUTIC GOODS REGULATION 2008

ORDER

Withdrawal of Drug Authority

In accordance with the provisions of clause 175(1) of the *Poisons and Therapeutic Goods Regulation 2008* an Order has been made on **Dr Mirjana Andric MED0001405918** of The Rocks NSW 2000, prohibiting her until further notice, as a medical practitioner, from supplying or having possession of drugs of addiction as authorised by clause 101 of the Regulation and issuing a prescription for a drug of addiction as authorised by clause 77 of the Regulation.

This Order is to take effect on and from 31 July 2020.

Dated at Sydney, 29 July 2020.

ELIZABETH KOFF Secretary, NSW Health

Reference number: (n2020-3436)

SUBORDINATE LEGISLATION ACT 1989

Proposed Charitable Fundraising Regulation 2020

Notice is given in accordance with section 5 of the *Subordinate Legislation Act 1989* of the intention to make the proposed *Charitable Fundraising Regulation 2020*, under the *Charitable Fundraising Act 1991*.

The objects of the proposed Regulation are to:

- introduces requirements to assess applications for authorities;
- introduces fit and proper test to minimise the risk of charitable funds being mismanaged;
- establishes procedures for proposed suspension or cancellation of an authority;
- prescribes traceability measures to identify payments of fundraising appeals;
- introduces record-keeping requirements;
- prescribes particulars that must be included as part of financial reporting, including annual return and audit requirements;
- clarifies the matters that must be contained written agreements between traders and authority holders;
- outlines new notification requirements;
- incorporates the current Charitable Fundraising Authority Conditions that are fit for purpose.

It is intended that the proposed Charitable Fundraising Regulation will replace the *Charitable Fundraising Regulation 2015*. The *Charitable Fundraising Amendment Act 1991* and the proposed Regulation will commence by proclamation on a date yet to be determined.

A Regulatory Impact Statement (RIS) has been prepared in relation to the proposed Regulation. The RIS and the proposed Regulation are available online at the 'Have Your Say' portal of the NSW Fair Trading website: www.fairtrading.nsw.gov.au. Details on how to make a submission are in the RIS and on the website.

Submissions and their contents may be shared with other parties on request and/or relevantly referenced in public reports and statements. If you want your submission to be kept confidential, please indicate this on your submission or when making verbal comments to officers. Any submission marked "confidential" will be determined in accordance with the *Government Information (Public Access) Act 2009*.

If you do not have internet access or would prefer to receive a paper copy of the RIS and proposed Regulation, please call 02 82768374 to arrange for paper versions of the documents to be posted to you.

Deadline for comments and submissions: 2 September 2020.

Reference number:(n2020-3437)



POISONS AND THERAPEUTIC GOODS REGULATION 2008

ORDER

Authorisation to supply a restricted substance - metformin

I, Bruce Battye, Deputy Chief Pharmacist, a duly appointed delegate of the Secretary, NSW Health, make this instrument pursuant to clause 42A(1)(a) of the *Poisons and Therapeutic Goods Regulation 2008* (NSW) [the Regulation]. Pursuant to clause 42A(2) of the Regulation, the authorisation is granted subject to conditions.

BRUCE BATTYE
Deputy Chief Pharmacist
(Delegation Number PH626)

Date: 29 July 2020

Authorisation to supply a form of the restricted substance metformin instead of the form prescribed that is a medicine in short supply (short supply medicine)

1 Authorisation

This order authorises a pharmacist to supply the corresponding listed form of metformin on the prescription of an authorised practitioner where the form of metformin prescribed is in short supply (Short Supply Medicine), as notified by the Therapeutic Goods Administration's Serious Shortage Medicine Substitution Notice, Reference Number SSSN 20-02:

1 of 3 | Page

Reference Number: H20/49702-2

Daily dose of metformin modified release 500mg tablets	Medicine to be supplied
1500 mg (3 tablets) daily	One metformin modified release 1000 mg tablet plus one metformin immediate release 500 mg tablet daily in separate doses
1000 mg (2 tablets) daily	One metformin modified release 1000 mg tablet daily
500 mg (1 tablet) daily	One metformin immediate release 500 mg tablet daily

2 Conditions

- a. The Short Supply Medicine remains on a current notice that is published by the Therapeutic Goods Administration as a medicine that is in short supply and that may be substituted for the other form of the Short Supply Medicine.
- b. The patient must present with a valid prescription for the medicine to be substituted for.
- c. It is not practicable for the patient to obtain a prescription for the substitute form/s of the medicine from a prescriber before the patient needs the supply of the prescribed medicine
- d. The patient or his/her agent or carer must consent to receiving the medicine/s supplied pursuant to the notice.
- e. The pharmacist must be satisfied that in his/her professional judgement, after taking all reasonable steps to obtain all relevant information including discussing the matter with the prescriber if possible, that the patient is suitable to receive the different form of the medicine under the notice, considering factors such as known previous hypersensitivity or severe adverse reaction to excipients.
- f. The pharmacist must make a reasonable attempt to inform the prescriber of the change to the prescribed medicine, if possible before supplying the medicine.
- g. The total quantity of active drug supplied and the total number of days' treatment supplied must be the same as those specified (explicitly or implicitly) in the prescription.

- h. The pharmacist must label the medicine/s with directions for the same daily dosage of active drug (totalled where two forms are supplied) that was specified in the prescription.
- i. The pharmacist must record full details of the supply in the pharmacy's dispensing record system, including the medicine form prescribed and the medicine form/s which was/were supplied in its place.
- j. The pharmacist must annotate the prescription with details of the form/s of the medicine supplied.
- k. The medicine form/s supplied must be currently registered on the Australian Register of Therapeutic Goods and as supplied by the licensed manufacturer/sponsor. However in order to comply with condition (g), the pharmacist may break or combine ARTG pack/s to make a quantity of tablets of the medicine which differs from the pack size/s specified in the Register.

3 Duration

This authority commences on the day it is signed and dated, and expires on the date that the prescribed medicine ceases to be on a current Serious Shortage Medicine Substitution Notice that is published by the Therapeutic Goods Administration as a medicine that is in short supply and that may be substituted for the other form of the Short Supply Medicine; or otherwise on a date that this authority is revoked.

Reference number:(n2020-3438)

COUNCIL NOTICES

BEGA VALLEY SHIRE COUNCIL

ERRATUM

In the notice published in NSW Government Gazette No 102 of 6 September 2019, n2019-2714, the words "Barrumbarra Place" are replaced with "Barrumbarra Circuit". This notice corrects that error.

The gazettal date remains 6 September 2019.

LEANNE BARNES General Manager Bega Valley Shire Council

Reference number: (n2020-3439)

BEGA VALLEY SHIRE COUNCIL

Roads Act 1993

Section 10

Dedication of Land as Public Road

BEGA VALLEY SHIRE COUNCIL hereby dedicates the land in the Schedule below as public road.

Dated at BEGA this 2nd day of July 2020

LEANNE BARNES General Manager, BEGA VALLEY SHIRE COUNCIL, PO Box 492, Bega, NSW 2550

SCHEDULE

Lot 1082 DP1247620 Lot 1083 DP1247620 Lot 752 DP1247622

Reference number:(n2020-3440)

BLAYNEY SHIRE COUNCIL

SALE OF LAND FOR OVERDUE RATES

NOTICE is hereby given to the persons named hereunder that the Blayney Shire Council has resolved, in pursuance of s.713 of the *Local Government Act 1993*, to sell the land described hereunder, of which the persons named appear to be the owners or in which they appear to have an interest, and on which the rates in each case, as at 30 June 2020 are due.

Assess. Number	Owner or persons having an interest in the land	Description of Land	Amount of Rates (including extra charges) overdue for more than 5 years	Amount of all other Rates (including extra charges) due and in arrears	Total
A334849	POLLARD Elizabeth Anne POLLARD Michael John	Lot 20 Section 9 DP 978887 Lot 1 DP 197207 13 Peach St, Mandurama	\$1,086.43	\$4,787.05	\$5,873.48

Assess. Number	Owner or persons having an interest in the land	Description of Land	Amount of Rates (including extra charges) overdue for more than 5 years	Amount of all other Rates (including extra charges) due and in arrears	Total
A335471	GORDON Hugh Charles & The Official trustee in Bankruptcy	Lot 7 DP 3159, Lots 1 to 5 DP 132088, Lots 125 to 128,134,140,141 DP 750398, Lot 1 DP 999206, Lots 131 to 133 DP 1080934, Lot A DP 315785 945 Village Road, Blayney	\$5,724.27	\$46,909.74	\$52,634.01
A344991	COLOURTONE PTY LTD	Lots 9 and 10 DP 1138533 Danvers Street, Carcoar	\$1,766.46	\$3,798.68	\$5,565.14
A345890	GLASSON Richard	Lot 65 DP 1147347 Village Road, Blayney	\$881.34	\$3,428.37	\$4,309.71
A348636	EARL Edward James	Lot 12 DP 1173235 6370 Midwestern Highway, Lyndhurst	\$703.33	\$3,310.96	\$4,014.29
A341113	HOOD William	Lot 10 DP 112647 888 Moorilda Road, Moorilda	\$3,515.34	\$2,523.42	\$6,038.76
A344006	AKEHURST Deborah Margaret AKEHURST Christopher John	Lot 8 DP 525642 3145 Midwestern Highway, Blayney	\$1475.77	\$2,364.92	\$3,840.69
A323115	MADDEN Paul Wayne	Lot 6 DP 798289 15 Campbell Street, Newbridge	\$3456.34	\$2,707.55	\$6,163.89
A325913	CHENEY Doris Maud	Lot 1 DP 572821 31 Church St Millthorpe	\$260.81	\$6,637.54	\$6,898.35

In default of payment to Council of the amount stated in the total column above and any other rates (including extra charges) becoming due and payable after the publication of this notice, or any arrangements satisfactory to Council for payment of all such rates being entered into by the rateable person, before the time fixed for sale, the said land will be offered for sale by public auction at the Blayney Shire Community Centre, Blayney by Ray White Emms Mooney on Tuesday 10 November 2020 commencing 10am.

Rebecca Ryan GENERAL MANAGER P O Box 62 BLAYNEY NSW 2799

Reference number:(n2020-3441)

DUNGOG SHIRE COUNCIL

ROADS ACT 1993, SECTION 10

DEDICATION OF LAND AS PUBLIC ROAD

Notice is given pursuant to Section 10 of the *Roads Act 1993* that the land in the schedule below is hereby dedicated as public road.

GARETH CURTIS, General Manager, Dungog Shire Council, Administration Building, 198 Dowling Street, Dungog NSW 2420.

Schedule

Lot 1 in DP 1265003

Reference number: (n2020-3442)

GUNNEDAH SHIRE COUNCIL

ROADS ACT 1993

LAND ACQUISITION (JUST TERMS COMPENSATION) ACT 1991

NOTICE OF COMPULSORY ACQUISITION OF LAND

Gunnedah Shire Council declares with the approval of Her Excellency the Governor that the land described in the Schedule below, is acquired by compulsory process in accordance with the provisions of the *Land Acquisition (Just Terms Compensation) Act 1991* for a public road.

Dated at 63 Elgin St, Gunnedah this 29th day of July 2020

Eric Groth General Manager

Schedule

Lot 1 DP1230382 being part of the land comprised in 7010/1074926

Reference number: (n2020-3443)

LISMORE CITY COUNCIL

ROADS ACT 1993

Naming of Roads

Notice is hereby given that Lismore City Council, pursuant to section 162 of the *Roads Act 1993*, has officially named the road(s) as shown hereunder:

Name Locality

Bowerbird Court GOONELLABAH

Description

The new road will be created in the subdivision of Lot 67 DP 1253840 also known as 53 Just Street, GOONELLABAH. The road will extend off proposed Wedgetail Way in a northerly direction approximately 80 metres from Just Street.

Name Locality

Corella Court GOONELLABAH

Description

The road extends in a south westerly direction off Dudley Drive approximately 100 metres southeast of the intersection of Just Street and Dudley Drive. The road is constructed and has signage as 'Corella Court'.

Name Locality

Currawong Court GOONELLABAH

Description

The new road will be created in the subdivision of Lot 67 DP 1253840 also known as 53 Just Street, GOONELLABAH. The road extends in a northerly direction off an unformed section of Apo Street, approximately 70 metres from Just Street.

Name Locality

Kestrel Court GOONELLABAH

Description

The new road will be created in the subdivision of Lot 67 DP 1253840 also known as 53 Just Street, GOONELLABAH. The road extends in a westerly direction off Just Street, approximately 200 metres north of the intersection with Dudley Drive.

Name Locality

Wedgetail Court GOONELLABAH

Description

The new road will be created in the subdivision of Lot 67 DP 1253840 also known as 53 Just Street, GOONELLABAH. The road will extend off the southern end of Just Street approximately 70 metres north of Dudley Drive. The road extends in a south-easterly direction from Just Street and provides a link between Just Street and proposed Bowerbird Court.

Shelley Oldham, General Manager, Lismore City Council, 43 Oliver Avenue, Goonellabah NSW 2480

Reference number: (n2020-3444)

MAITLAND CITY COUNCIL

ROADS ACT 1993

Naming of Roads

Notice is hereby given that Maitland City Council, pursuant to section 162 of the *Roads Act 1993*, has officially named the road(s) as shown hereunder:

Name Locality

Chiswick Way THORNTON

Description

From the intersection of Hillgate Drive and Lancaster Street, Thornton, travel west along Hillgate Drive. Continue past the two right hand turns and the road will become Chiswick Way.

Name Locality
Croydon Close THORNTON

Description

From the intersection of Hillgate Drive and Lancaster Street, Thornton, travel west along Hillgate Drive and take the second turn right to continue on Hillgate Drive. Travel north along Hillgate Drive and take the first turn to the left into Romford Street and the first turn right into Croydon Close.

Name Locality

Romford Street THORNTON

Description

From the intersection of Hillgate Drive and Lancaster Street, Thornton, travel west along Hillgate Drive and take the second turn right to continue along Hillgate Drive. Travel north along Hillgate Drive and take the first turn left into Romford Street.

Name Locality
Stratford Avenue THORNTON

Description

From the intersection of Hillgate Drive and Lancaster Street, Thornton, travel west along Hillgate Drive and take the first turn right into Stratford Avenue.

David Evans, General Manager Maitland City Council, 285-287 High Street, Maitland NSW 2320

Reference number: (n2020-3445)

MAITLAND CITY COUNCIL

ROADS ACT 1993

Naming of Roads

Notice is hereby given that Maitland City Council, pursuant to section 162 of the *Roads Act 1993*, has officially named the road(s) as shown hereunder:

Name Locality

Sutton Lane THORNTON

Description

From the intersection of Hillgate Drive and Lancaster Street, Thornton, travel west along Hillgate Drive. Take the first turn right into Stratford Avenue and the first turn left into Sutton Lane.

David Evans, General Manager Maitland City Council, 285-287 High Street, Maitland NSW 2320

Reference number:(n2020-3446)

MAITLAND CITY COUNCIL

ROADS ACT 1993

Naming of Roads

Notice is hereby given that Maitland City Council, pursuant to section 162 of the *Roads Act 1993*, has officially named the road(s) as shown hereunder:

Name Locality

Boomi Circuit EAST MAITLAND

Description

From the intersection of George Street and Wallis Street, East Maitland, travel north west along Wallis Street and take the first left turn into Boomi Circuit.

David Evans, General Manager Maitland City Council 285-287 High Street, Maitland NSW 2320

Reference number:(n2020-3447)

ROADS ACT 1993

Naming of Roads

Notice is hereby given that Maitland City Council, pursuant to section 162 of the *Roads Act 1993*, has officially named the road(s) as shown hereunder:

Name Locality

Loquat Street LOCHINVAR

Description

From the intersection of Station Lane and Christopher Road, Lochinvar, travel south along Station Lane and take the first turn left into Springfield Drive and the first turn left into Loquat Street.

David Evans, General Manager Maitland City Council 285-287 High Street, Maitland NSW 2320

Reference number: (n2020-3448)

MAITLAND CITY COUNCIL

ROADS ACT 1993

Naming of Roads

Notice is hereby given that Maitland City Council, pursuant to section 162 of the *Roads Act 1993*, has officially named the road(s) as shown hereunder:

Name Locality

Livistona Drive LOCHINVAR

Description

From the intersection of Station Lane and Christopher Road, Lochinvar, travel south along Station Lane and take the first turn left into Springfield Drive and the second turn right into Livistona Drive.

David Evans, General Manager Maitland City Council 285-287 High Street, Maitland NSW 2320

Reference number: (n2020-3449)

MAITLAND CITY COUNCIL

ROADS ACT 1993

Naming of Roads

Notice is hereby given that Maitland City Council, pursuant to section 162 of the *Roads Act 1993*, has officially named the road(s) as shown hereunder:

Name Locality

Linden Street LOCHINVAR

Description

From the intersection of Station Lane and Christopher Road, Lochinvar, travel south along Station Lane and take the first turn left into Springfield Drive, take the first turn right into Robert Road and the first turn left into Linden Street.

David Evans, General Manager Maitland City Council 285-287 High Street, Maitland NSW 2320

Reference number:(n2020-3450)

ROADS ACT 1993

Naming of Roads

Notice is hereby given that Maitland City Council, pursuant to section 162 of the *Roads Act 1993*, has officially named the road(s) as shown hereunder:

Name Locality

Linaria Way LOCHINVAR

Description

From the intersection of Station Lane and Christopher Road, Lochinvar, travel east along Christopher Road and take the third turn into Linaria Way.

David Evans, General Manager Maitland City Council, 285-287 High Street, Maitland NSW 2320

Reference number: (n2020-3451)

MAITLAND CITY COUNCIL

ROADS ACT 1993

Naming of Roads

Notice is hereby given that Maitland City Council, pursuant to section 162 of the *Roads Act 1993*, has officially named the road(s) as shown hereunder:

Name Locality

Lilium Street LOCHINVAR

Description

From the intersection of Station Lane and Christopher Road, Lochinvar, travel south along Station Lane and take the first turn left into Springfield Drive, take the first turn right into Robert Road and the second turn left into Lilium Street.

David Evans, General Manager Maitland City Council 285-287 High Street, Maitland NSW 2320

Reference number: (n2020-3452)

MAITLAND CITY COUNCIL

ROADS ACT 1993

Naming of Roads

Notice is hereby given that Maitland City Council, pursuant to section 162 of the *Roads Act 1993*, has officially named the road(s) as shown hereunder:

Name Locality

Lilac Avenue LOCHINVAR

Description

From the intersection of Station Lane and Christopher Road, Lochinvar, travel south along Station Lane and take the first turn left into Springfield Drive, the first turn left into Loquat Street and the first turn right into Lilac Avenue.

David Evans, General Manager Maitland City Council 285-287 High Street, Maitland NSW 2320

Reference number:(n2020-3453)

ROADS ACT 1993

Naming of Roads

Notice is hereby given that Maitland City Council, pursuant to section 162 of the *Roads Act 1993*, has officially named the road(s) as shown hereunder:

Name Locality

Leumany Street LOCHINVAR

Description

From the intersection of Station Lane and Christopher Road, Lochinvar, travel south Station Lane and take the first turn left into Springfield Drive, the first turn right into Robert Road and the third turn left into Leumany Street.

David Evans, General Manager Maitland City Council, 285-287 High Street, Maitland NSW 2320

Reference number: (n2020-3454)

MAITLAND CITY COUNCIL

ROADS ACT 1993

Naming of Roads

Notice is hereby given that Maitland City Council, pursuant to section 162 of the *Roads Act 1993*, has officially named the road(s) as shown hereunder:

Name Locality

Leyland Circuit LOCHINVAR

Description

From the intersection of Station Lane and Christopher Road, Lochinvar, travel south along Station Lane and take the first turn to the left into Springfield Drive, take the first turn to the right into Robert Road and the first turn to the right into Leyland Circuit.

David Evans, General Manager Maitland City Council, 285-287 High Street, Maitland NSW 2320

Reference number:(n2020-3455)

MAITLAND CITY COUNCIL

ROADS ACT 1993

Naming of Roads

Notice is hereby given that Maitland City Council, pursuant to section 162 of the *Roads Act 1993*, has officially named the road(s) as shown hereunder:

Name Locality

Bushel Street LOCHINVAR

Description

From the intersection of New England Highway and Springfield Drive, Lochinvar, turn into Springfield Drive and take the fifth turn to the left into Bushel Street.

David Evans, General Manager Maitland City Council 285-287 High Street, Maitland NSW 2320

Reference number:(n2020-3456)

ROADS ACT 1993

Naming of Roads

Notice is hereby given that Maitland City Council, pursuant to section 162 of the *Roads Act 1993*, has officially named the road(s) as shown hereunder:

Name Locality
Daunt Street FARLEY

Description

From the intersection of Wollombi Road and McGillivray Street, Farley, travel north along McGillivray Street and take the first turn to the right into Emanuel Drive. Travel through the roundabout into Becher Road and take the second turn right into Daunt Street.

David Evans, General Manager Maitland City Council 285-287 High Street, Maitland NSW 2320

Reference number: (n2020-3457)

MAITLAND CITY COUNCIL

ROADS ACT 1993

Naming of Roads

Notice is hereby given that Maitland City Council, pursuant to section 162 of the *Roads Act 1993*, has officially named the road(s) as shown hereunder:

Name Locality
Brighton Street THORNTON

Description

From the intersection of Government Road and Darlaston Avenue, Thornton, travel east along Darlaston Avenue and take the first turn left into Brookland Promenade, the third turn left into Windsor Street ad the first turn right into Brighton Street.

David Evans, General Manager Maitland City Council 285-287 High Street, Maitland NSW 2320

Reference number:(n2020-3458)

MAITLAND CITY COUNCIL

ROADS ACT 1993

Naming of Roads

Notice is hereby given that Maitland City Council, pursuant to section 162 of the *Roads Act 1993*, has officially named the road(s) as shown hereunder:

Name Locality
Barnstable Street THORNTON

Description

From the intersection of Government Road and Darlaston Avenue, Thornton, travel east along Darlaston Avenue and take the first turn to the left into Brookland Promenade and the fourth turn left into Barnstable Street.

David Evans, General Manager Maitland City Council 285-287 High Street, Maitland NSW 2320

Reference number: (n2020-3459)

PARKES SHIRE COUNCIL

ROADS ACT 1993

ROAD CLOSURE

Notice is hereby given by Parkes Shire Council in pursuance of section 38D, Division 3 of Part 4 of the *Roads Act 1993*, that the road hereunder described is closed and lands comprising therein cease to be public road and the rights of passage and access that previously existed in relation to the road is extinguished. Upon closing, title to the land, comprising the former public road, will vest in Parkes Shire Council as operational land for the purposes of the *Local Government Act 1993*.

KENT BOYD General Manager Parkes Shire Council PO Box 337, PARKES NSW 2870

DESCRIPTION

Parish - Kamandra; County - Ashburnham Land District - Parkes, LGA - Parkes

Road Closed: Lot 1 DP 1262054

Reference number: (n2020-3460)

WENTWORTH SHIRE COUNCIL

LOCAL GOVERNMENT ACT 1993

LAND ACQUISITION (JUST TERMS COMPENSATION) ACT 1991

NOTICE OF COMPULSORY ACQUISITION OF LAND

Wentworth Shire Council declares with the approval of Her Excellency the Governor that the land and interest described in Schedule 1 below, excluding the interests shown in Schedule 2 below, are acquired by compulsory process in accordance with the provisions of the *Land Acquisition (Just Terms Compensation) Act 1991* for the Buronga Sewerage Scheme.

Dated at Wentworth this 29th day of July 2020

General Manager

Schedule 1

Lot 102 DP1232718 being part of the land comprised in Certificate of Title Folio 1/1032974

"(B) PROPOSED EASEMENT FOR ACCESS 6 wide" in Lot 101 DP1232718 being part of the land comprised in Certificate of Title Folio 1/1032974

Terms of Easement

FULL AND FREE right for the Body having the benefit of this easement (being a public or local authority) and every person authorised by it from time to time and at all times to go, pass and repass for all purposes with or without materials, tools, implements, plant, machinery, or vehicles upon and over the surface of the servient tenement TOGETHER WITH the right to enter upon the servient tenement from time to time and at all times with any materials, tools, implements, plant machinery, or vehicles and to remain there for any reasonable time for the purpose of laying upon the surface of the servient tenement, rock, stone, gravel, bitumen, concrete or other material, or for the purpose of removing the surface and undersurface of the servient tenement and substituting therefor either in whole or part, rock, stone, gravel, bitumen, concrete or other material and of forming and maintaining a road thereon to such standards as may from time to time be determined by the Body having the benefit of this easement.

Schedule 2

""F" RIGHT OF CARRIAGEWAY 6 WIDE" shown in Deposited Plan 1032974

""E" EASEMENT FOR ELECTRICITY PURPOSES, 10, 5 & 2 WIDE" shown in Deposited Plan 1032974

Reference number:(n2020-3461)

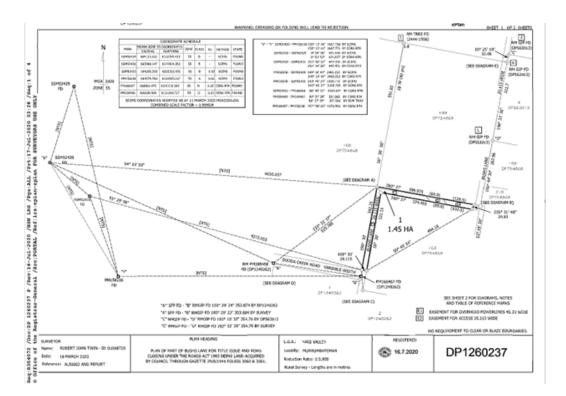
YASS VALLEY COUNCIL

Roads Act 1993 Part 4 Division 3

NOTIFICATION OF CLOSING OF A ROAD

In pursuance of the provisions of the *Roads Act 1993*, the road hereunder described is closed and the lands comprised therein cease to be public road and the rights of passage and access that previously existed in relation to the road is extinguished. Upon closing, the land, DP 1260237 Lots 1 will remain vested in Council as per schedule below.

Chris Berry General Manager Yass Valley Council PO Box 6, Yass, NSW 2582



Schedule

Parcel of land situated in Yass Valley Council LGA: Yass Valley Council, Locality: Murrumbateman Parish: Bedulluck, County: Murray, Lots 1 Deposited Plan 1260237.

Reference number: (n2020-3462)