

**Government Gazette** 

### of the State of

New South Wales

Number 410–Other Thursday, 26 August 2021

The New South Wales Government Gazette is the permanent public record of official NSW Government notices. It also contains local council, non-government and other notices.

Each notice in the Government Gazette has a unique reference number that appears in parentheses at the end of the notice and can be used as a reference for that notice (for example, (n2019-14)).

The Gazette is compiled by the Parliamentary Counsel's Office and published on the NSW legislation website (www.legislation.nsw.gov.au) under the authority of the NSW Government. The website contains a permanent archive of past Gazettes.

To submit a notice for gazettal, see the Gazette page.

By Authority Government Printer

### **ELECTORAL ACT 2017**

#### PROCLAMATION

Her Excellency the Honourable MARGARET BEAZLEY AC QC, Governor.

I, the Honourable Margaret Beazley AC QC, Governor of the State of New South Wales, with the advice of the Executive Council, and in pursuance of section 29 of the *Electoral Act 2017*, do, by this my Proclamation, declare that the names and boundaries of the 93 electoral districts determined by the Electoral Districts Redistribution Panel under the said Act are as set out in the Schedule hereto.

SIGNED and SEALED at Sydney, this 25<sup>th</sup> day of August 2021.

By Her Excellency's Command,

The Hon. Don Harwin MLC Special Minister of State, Minister for the Public Service and Employee Relations, Aboriginal Affairs, and the Arts

GOD SAVE THE QUEEN!

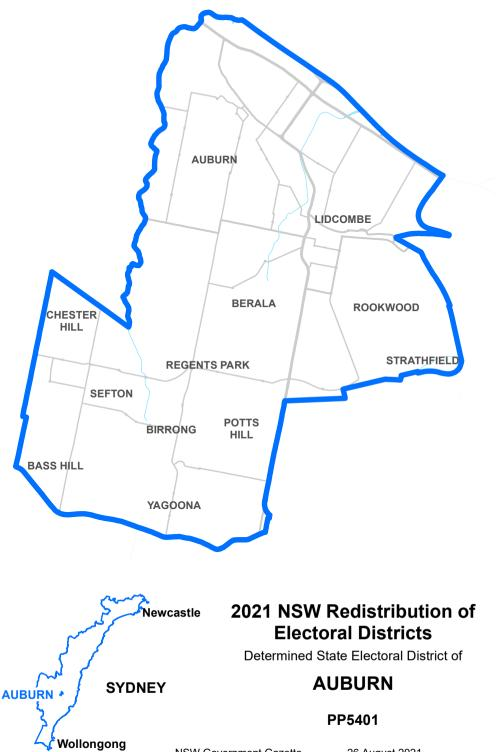
#### SCHEDULE

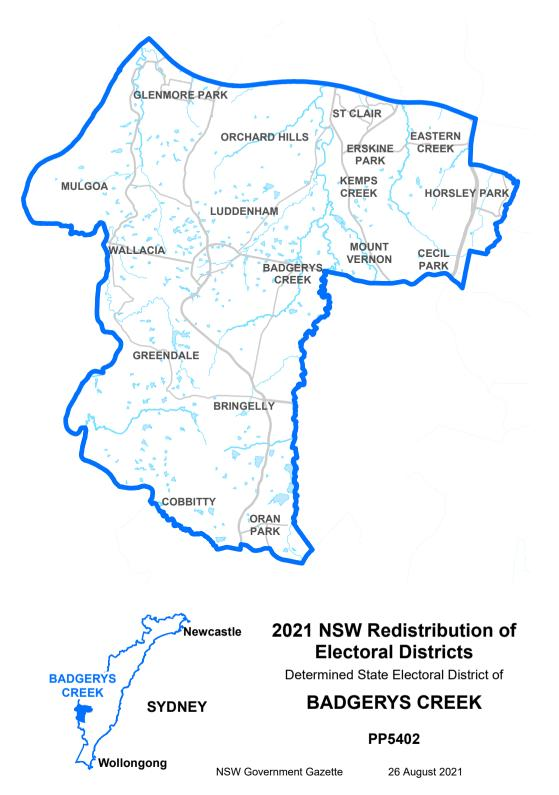
#### Names and Maps of Electoral Districts

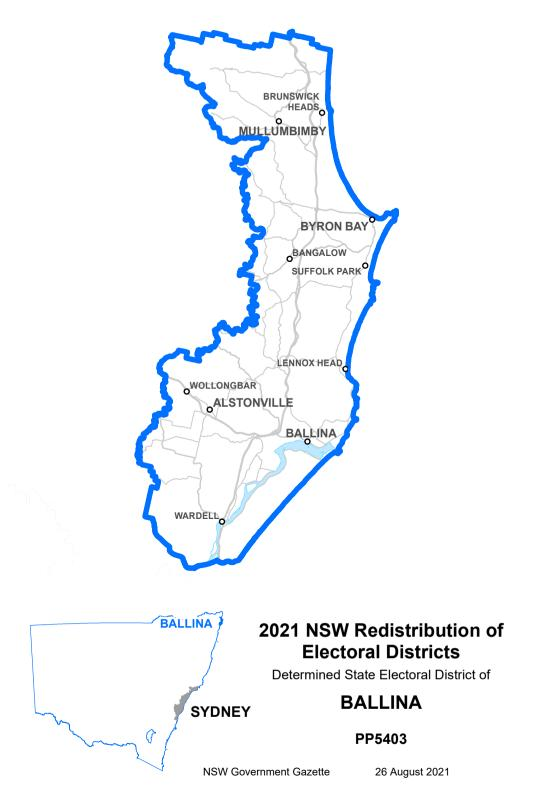
The following printed versions of the maps of the electoral districts are generated from the digital form of the records created under the authority of the Electoral Districts Redistribution Panel. To view the maps in greater detail visit <a href="https://www.elections.nsw.gov.au/redistribution/Final-boundaries-and-names">https://www.elections.nsw.gov.au/redistribution/Final-boundaries-and-names</a>

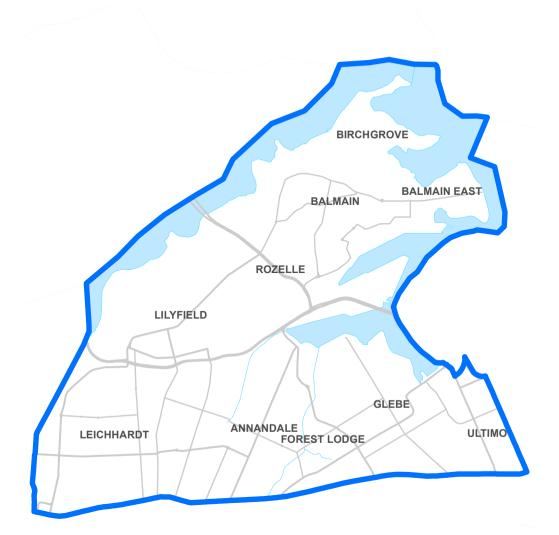












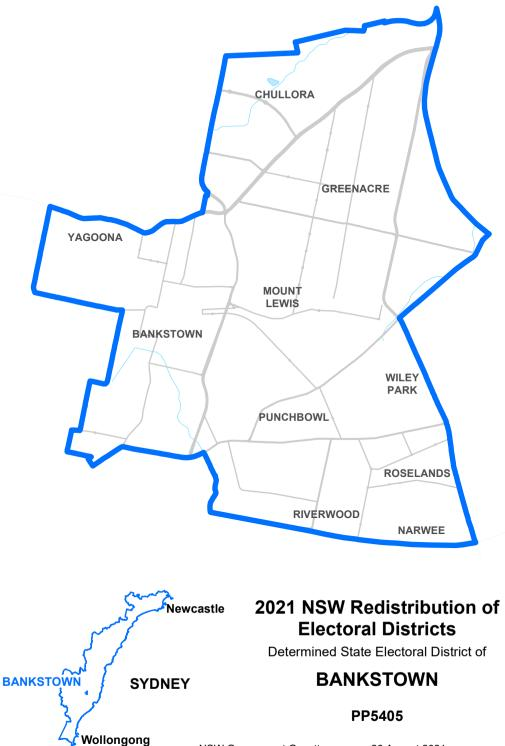


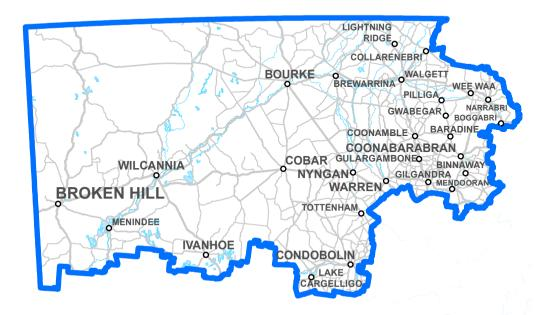
Determined State Electoral District of

### BALMAIN

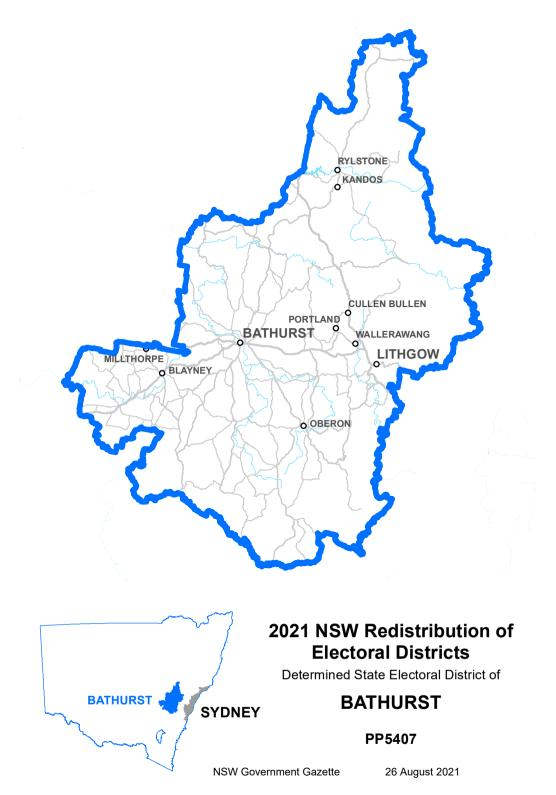
PP5404

NSW Government Gazette



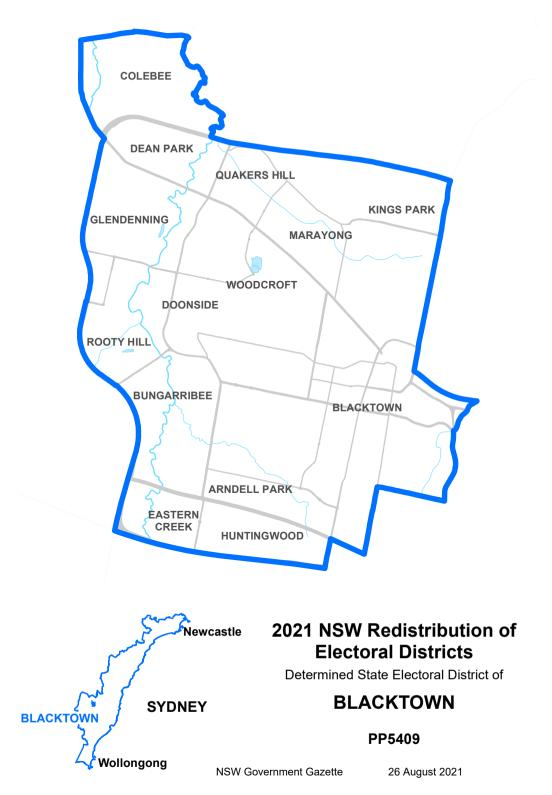


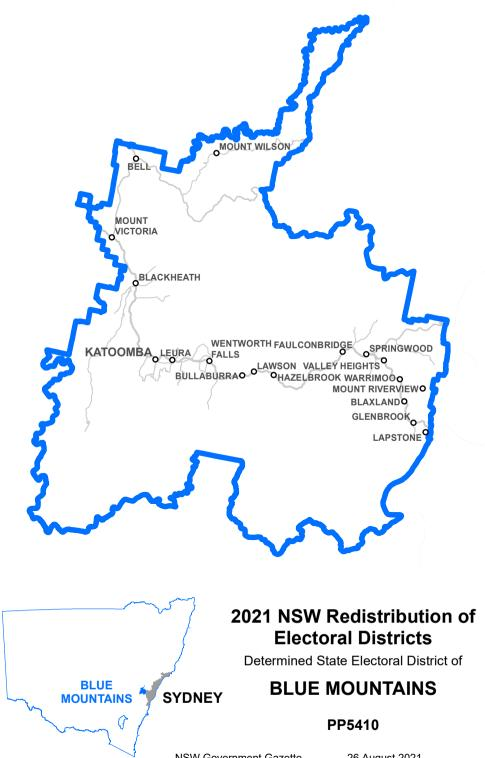


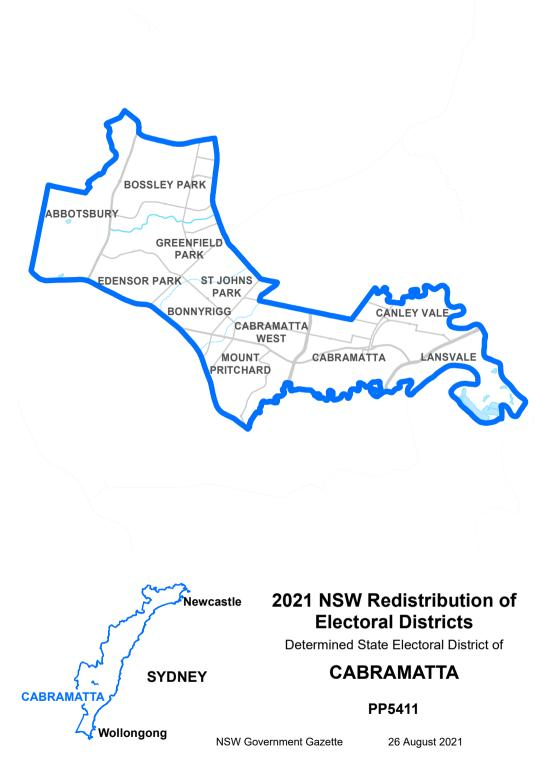


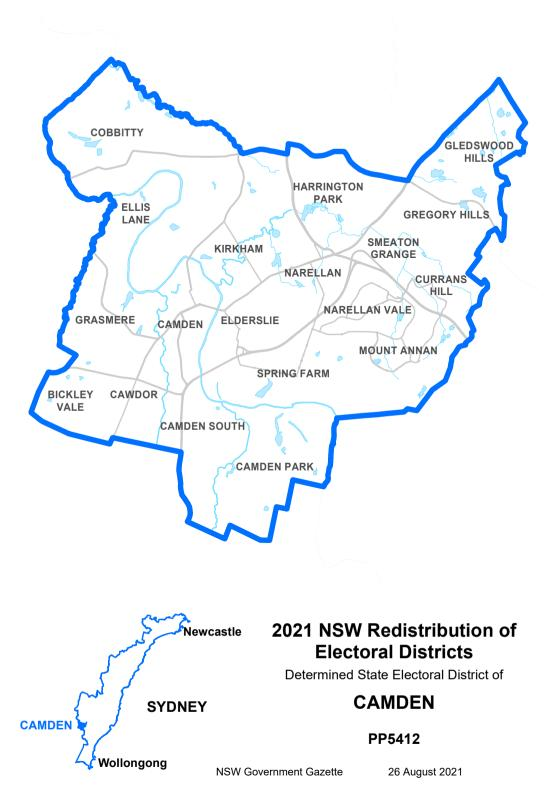


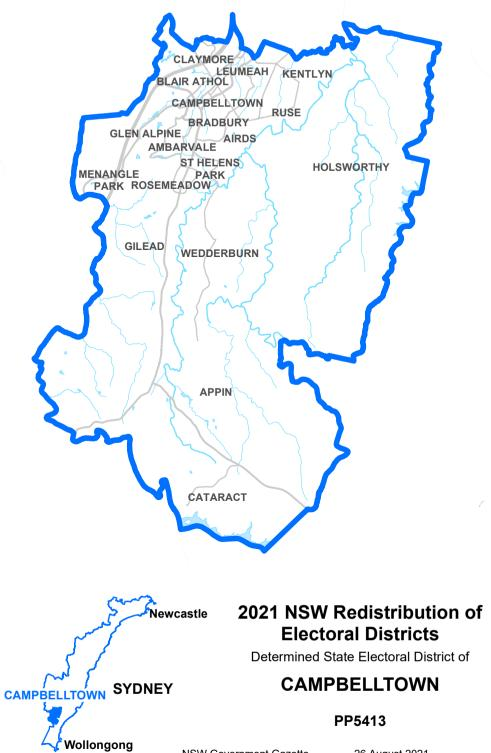














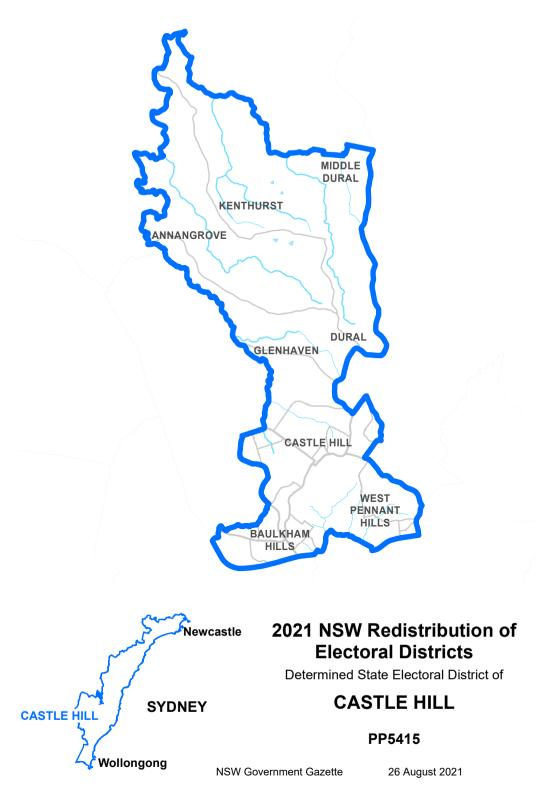


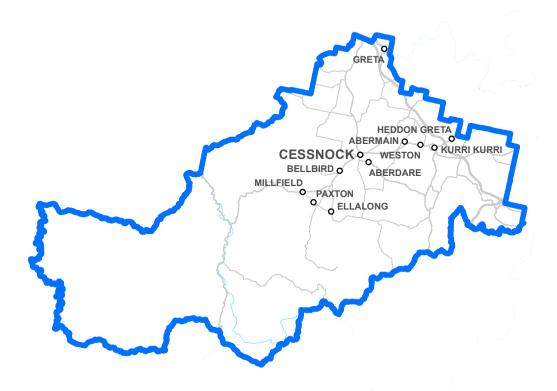
Determined State Electoral District of

### CANTERBURY

PP5414

NSW Government Gazette









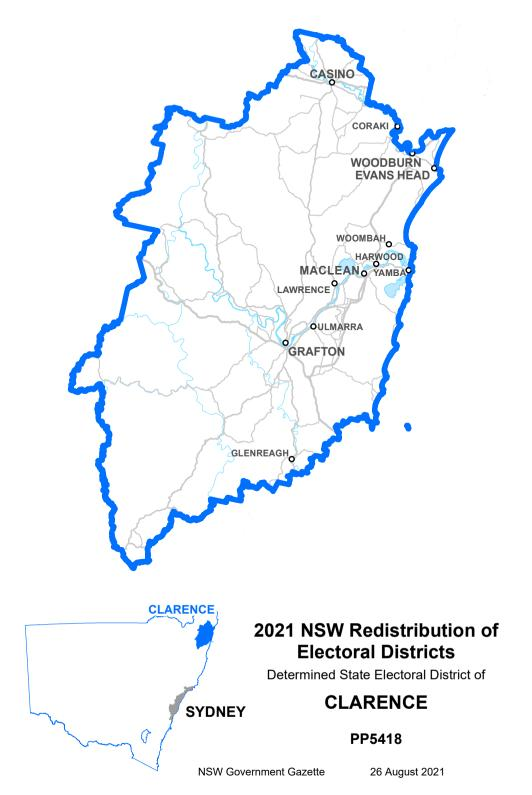


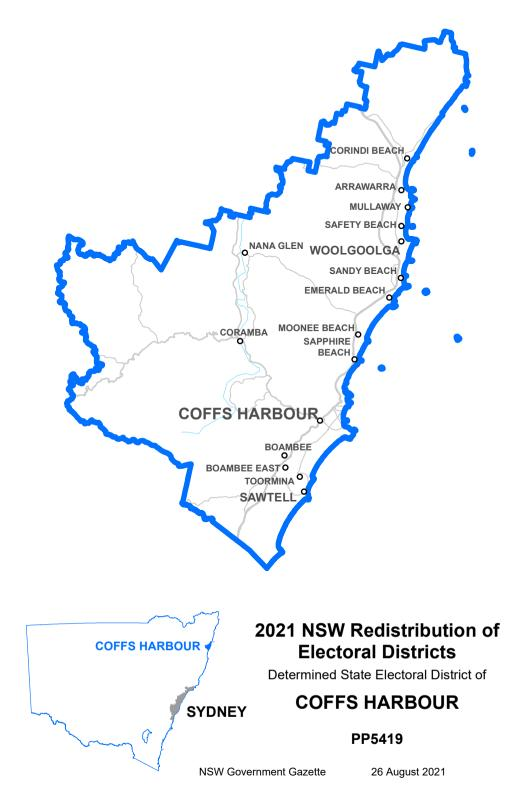
Determined State Electoral District of

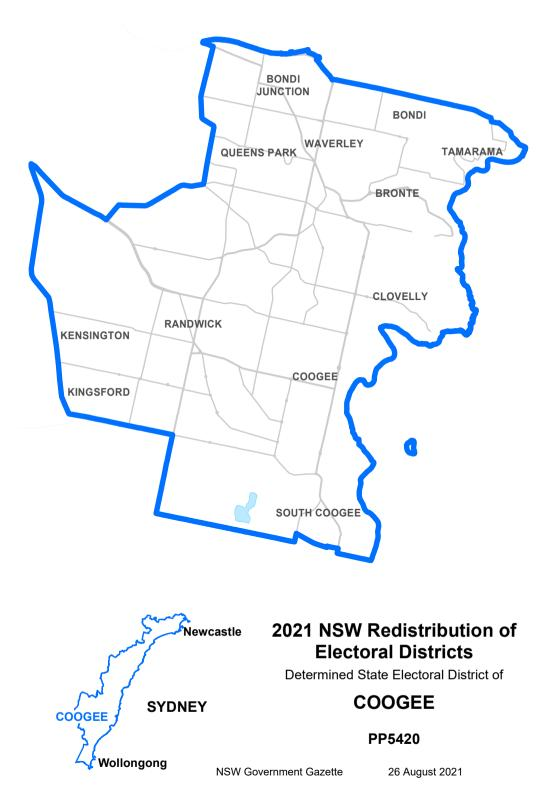
# CHARLESTOWN

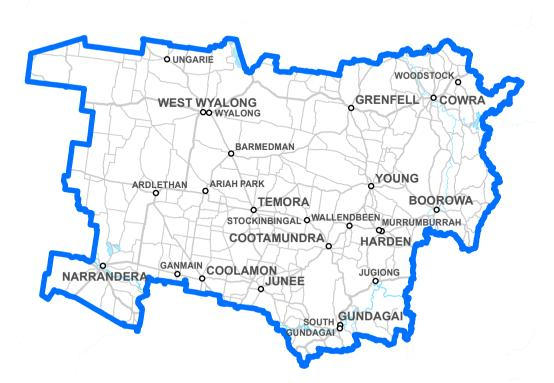
PP5417

NSW Government Gazette

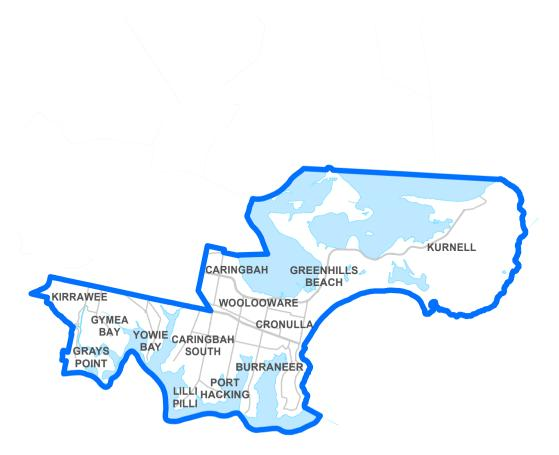












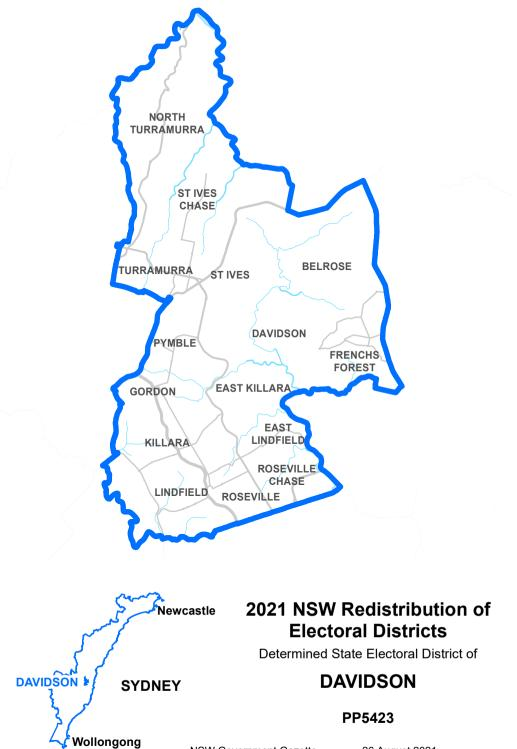


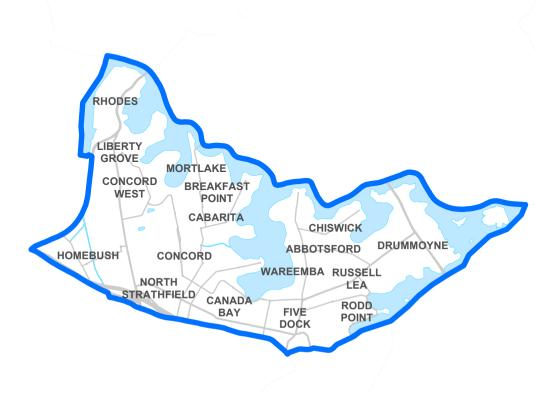
Determined State Electoral District of

# CRONULLA

PP5422

NSW Government Gazette





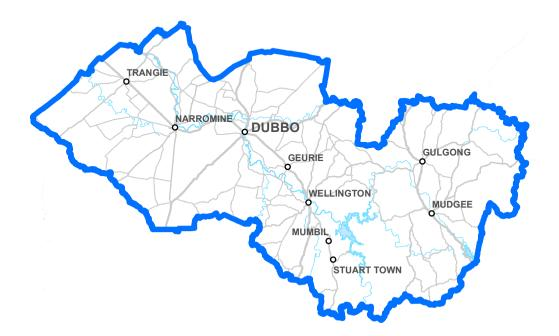


Determined State Electoral District of

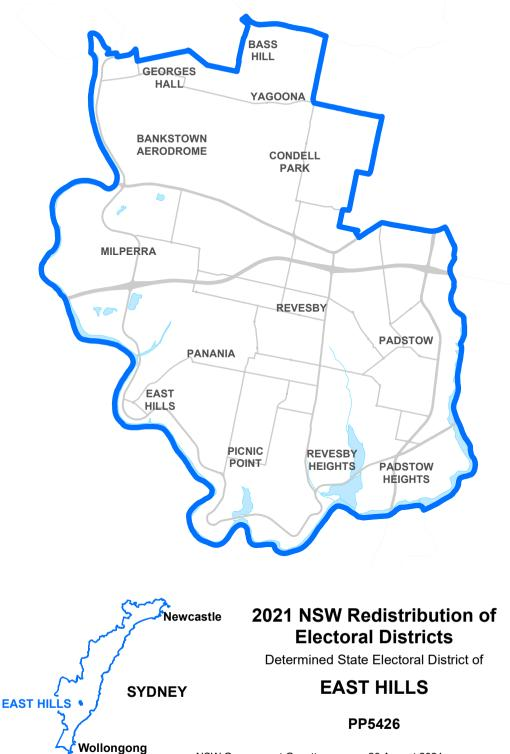
### DRUMMOYNE

PP5424

NSW Government Gazette









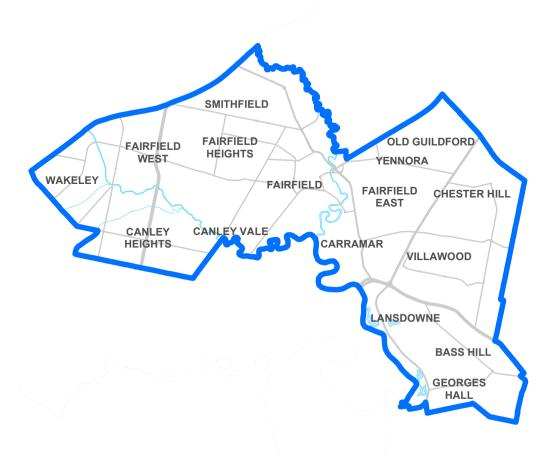


Determined State Electoral District of

# EPPING

PP5427

NSW Government Gazette



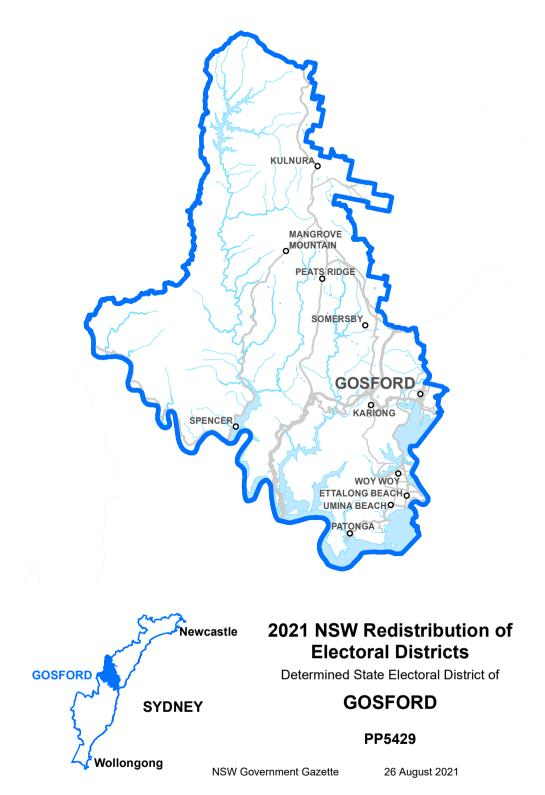


Determined State Electoral District of

### FAIRFIELD

PP5428

NSW Government Gazette





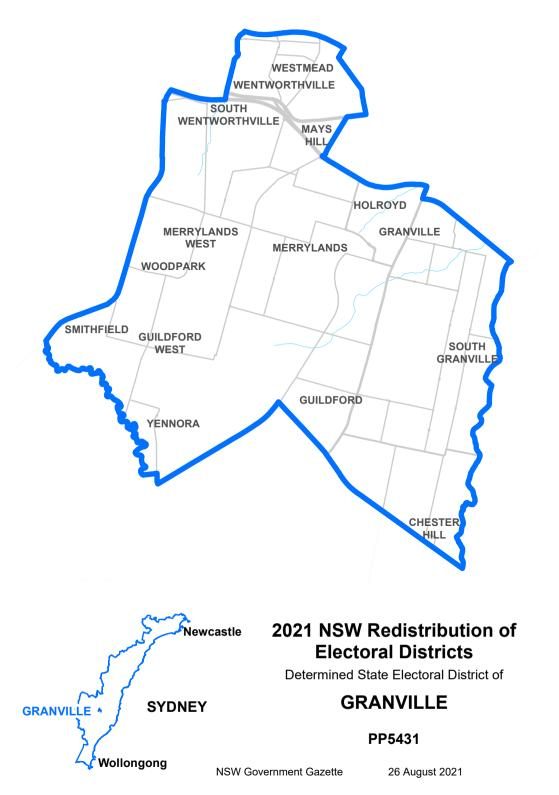


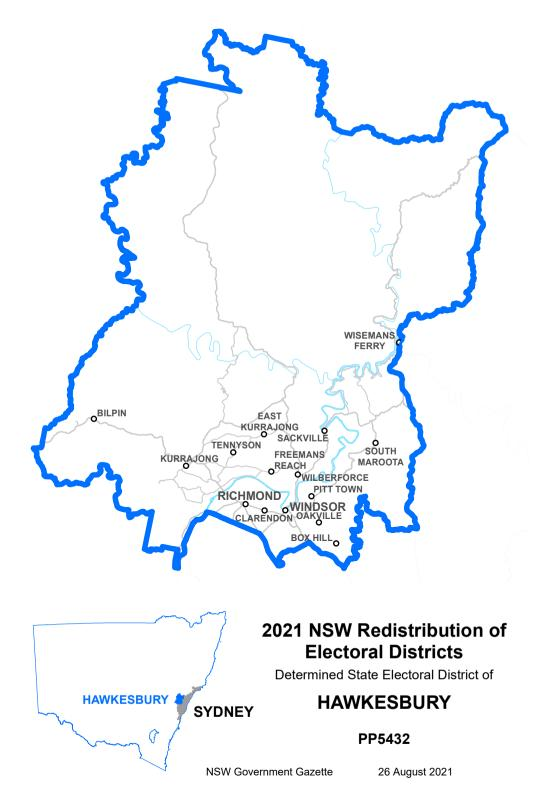
Determined State Electoral District of

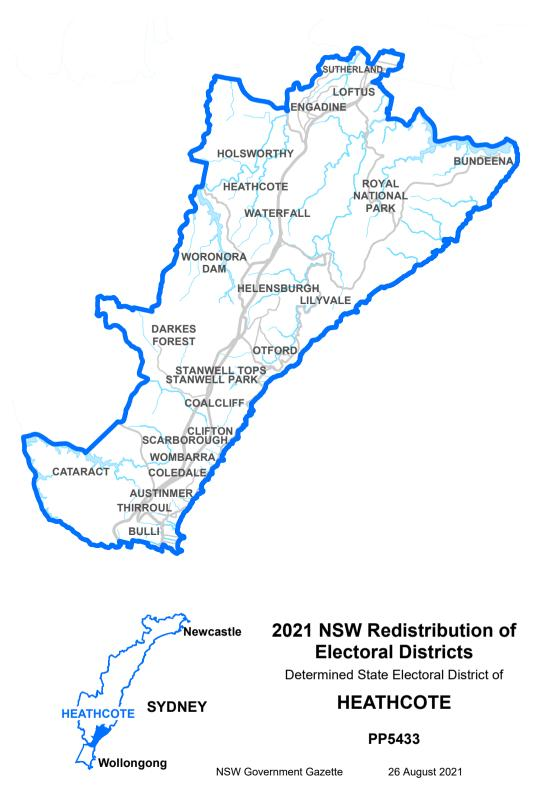
# GOULBURN

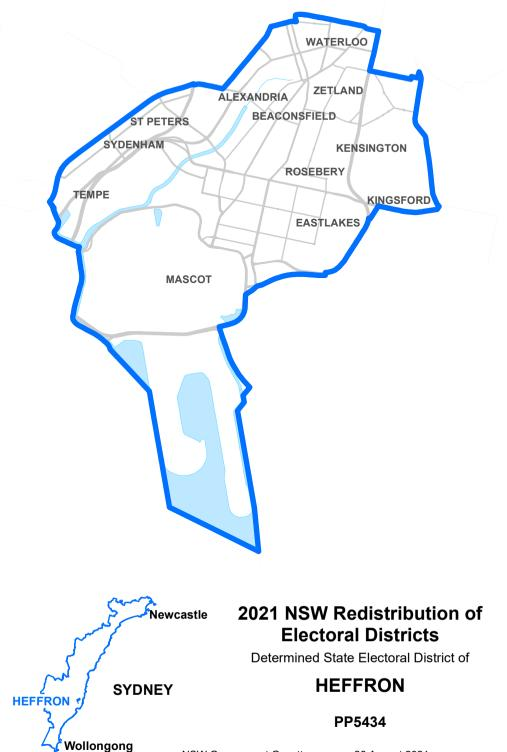
#### PP5430

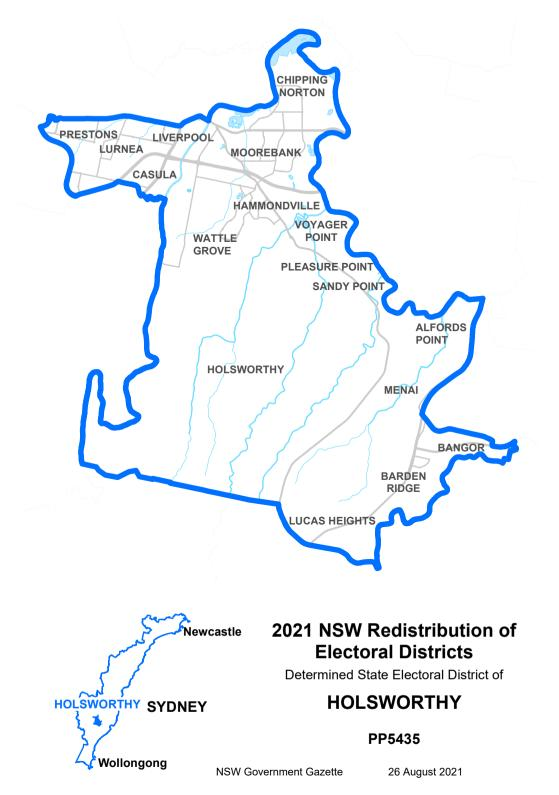
NSW Government Gazette

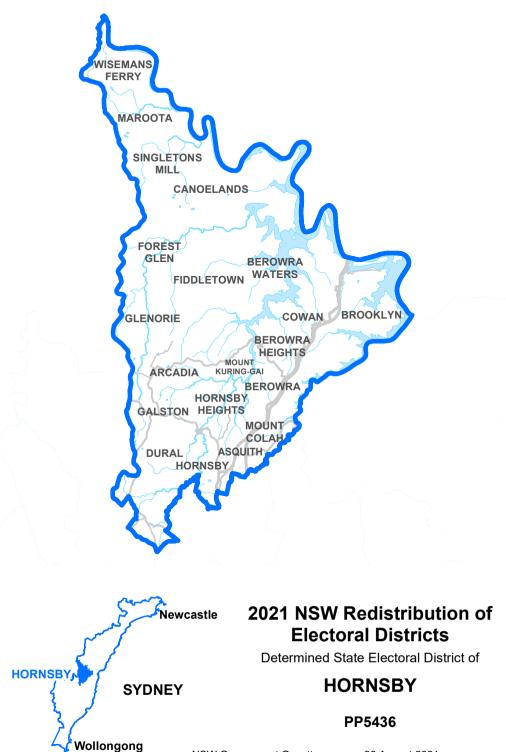


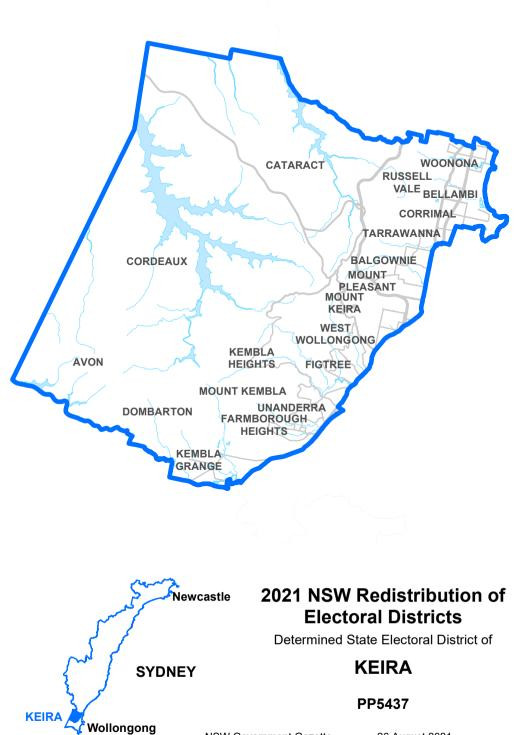


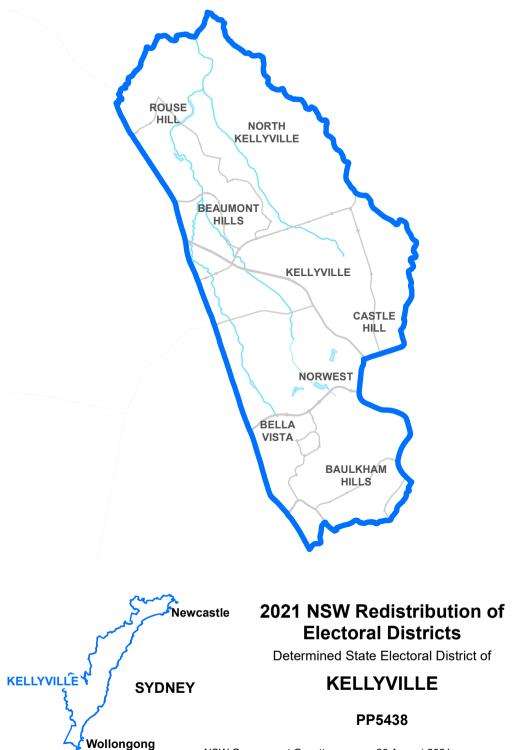


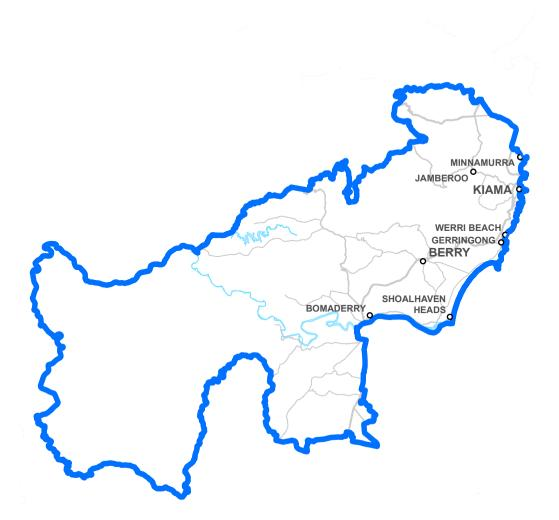




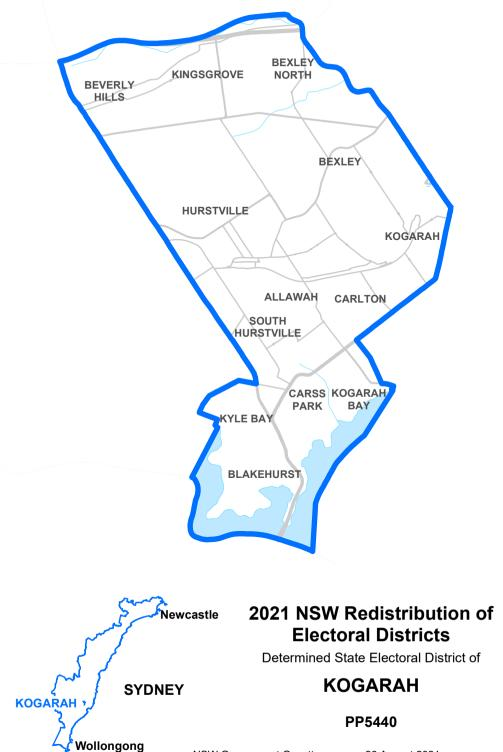
















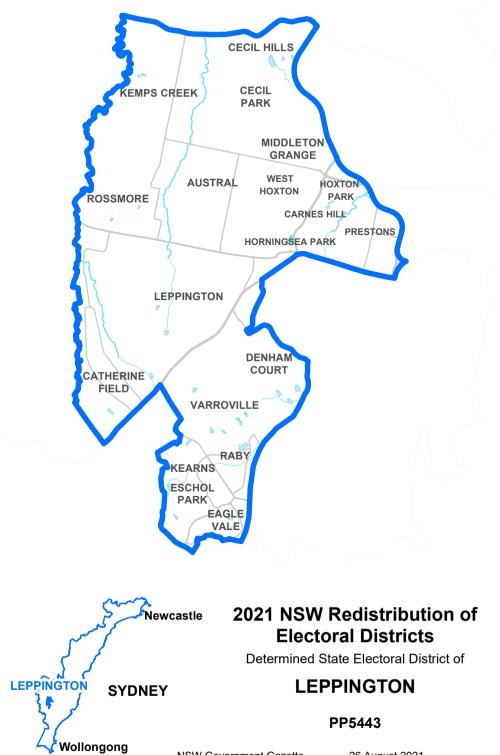


Determined State Electoral District of

# LANE COVE

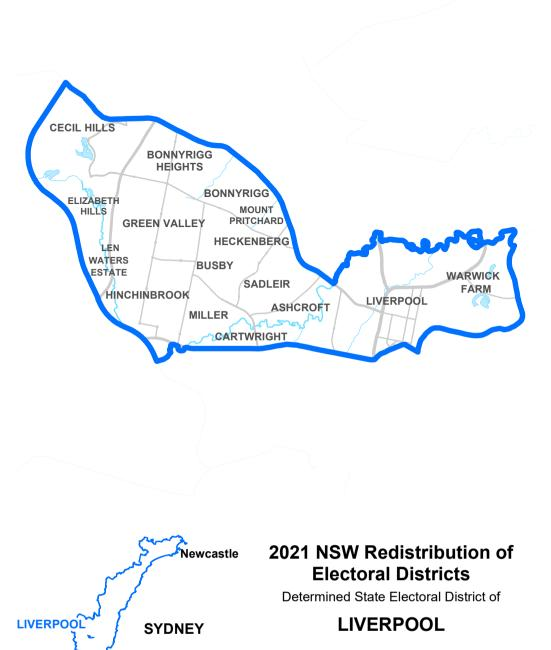
PP5442

NSW Government Gazette





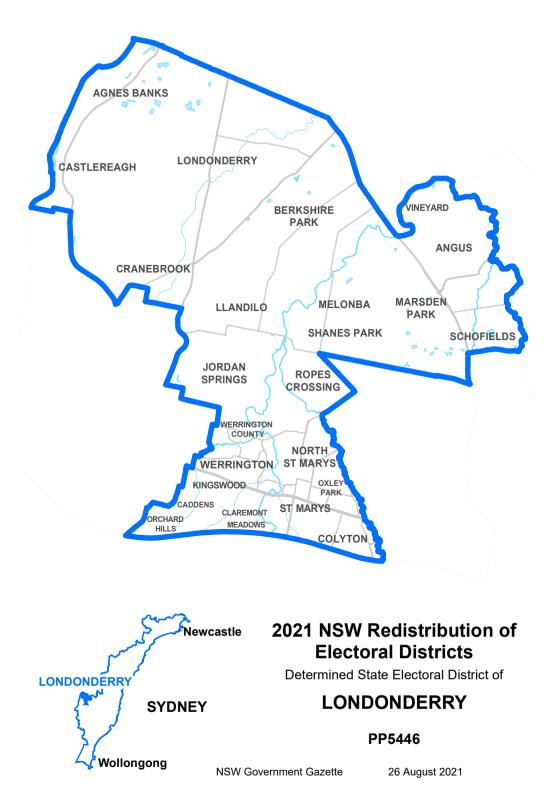


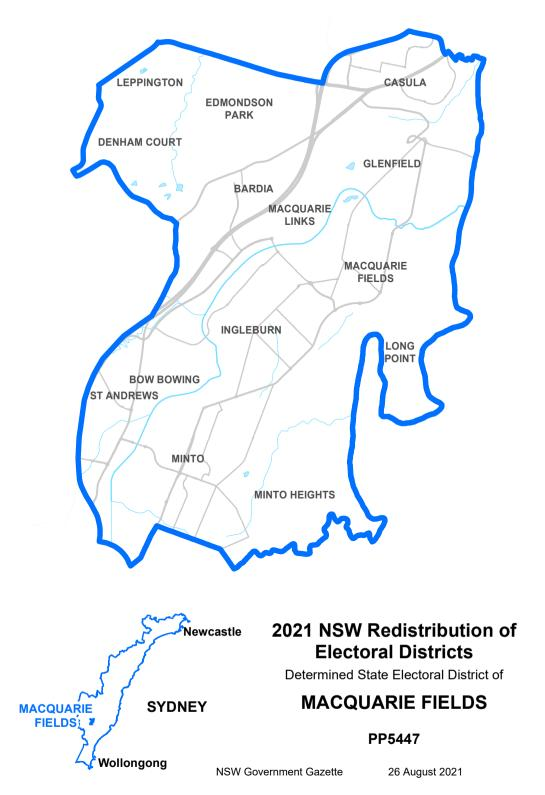


#### PP5445

NSW Government Gazette

Wollongong









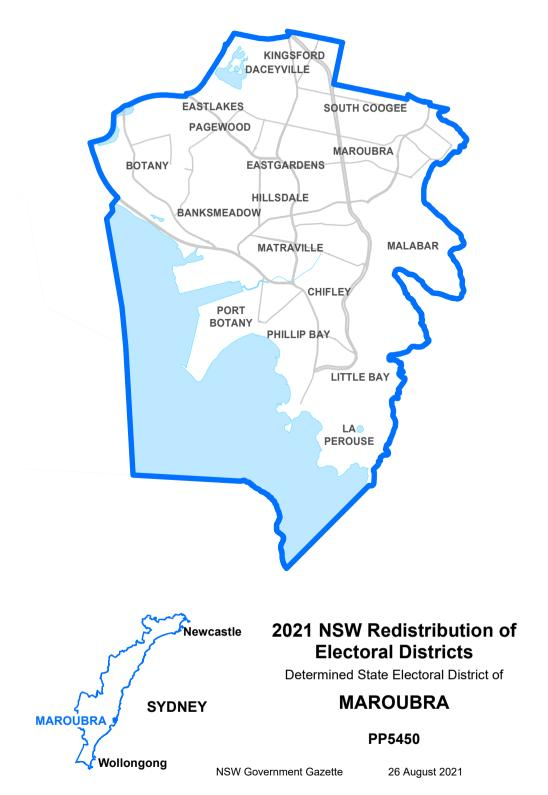
Determined State Electoral District of

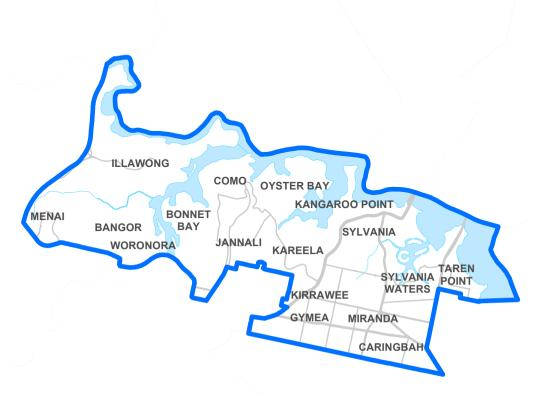
## MAITLAND

PP5448

NSW Government Gazette







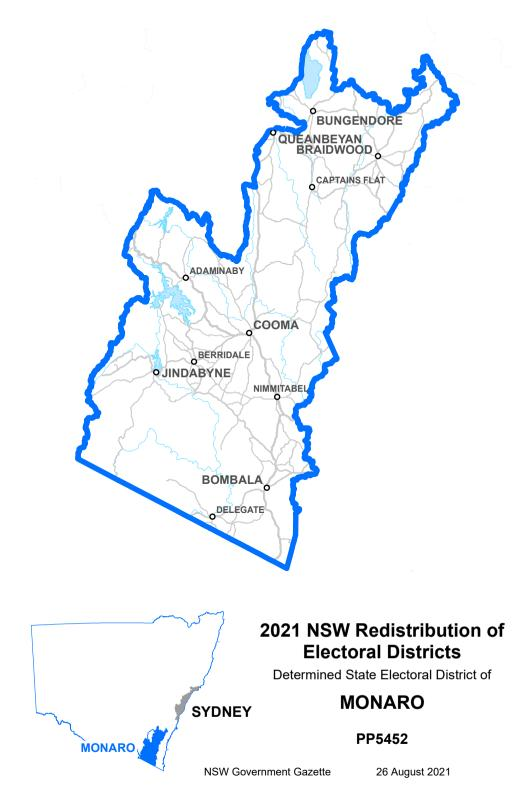


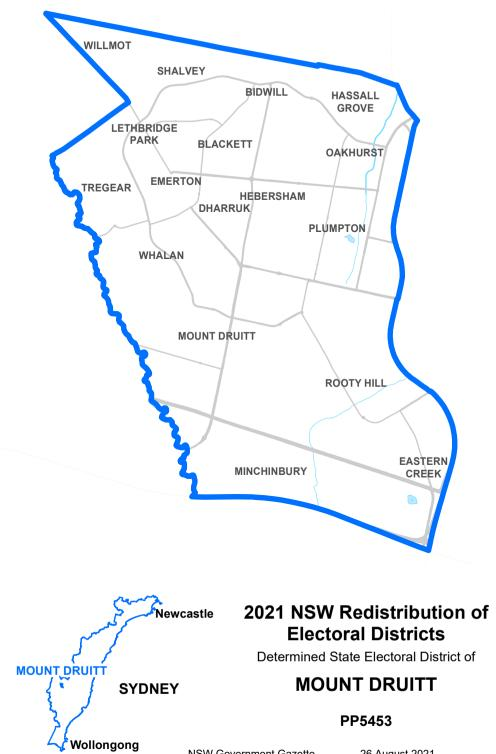
Determined State Electoral District of

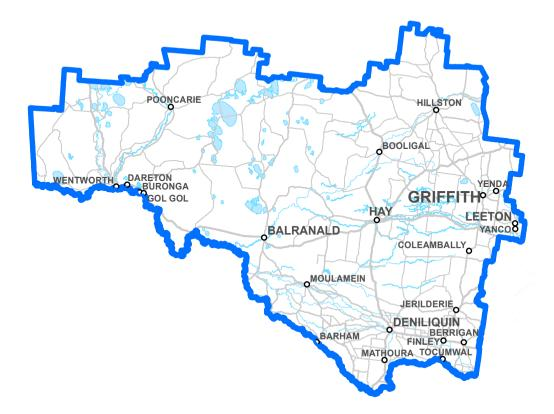
# MIRANDA

PP5451

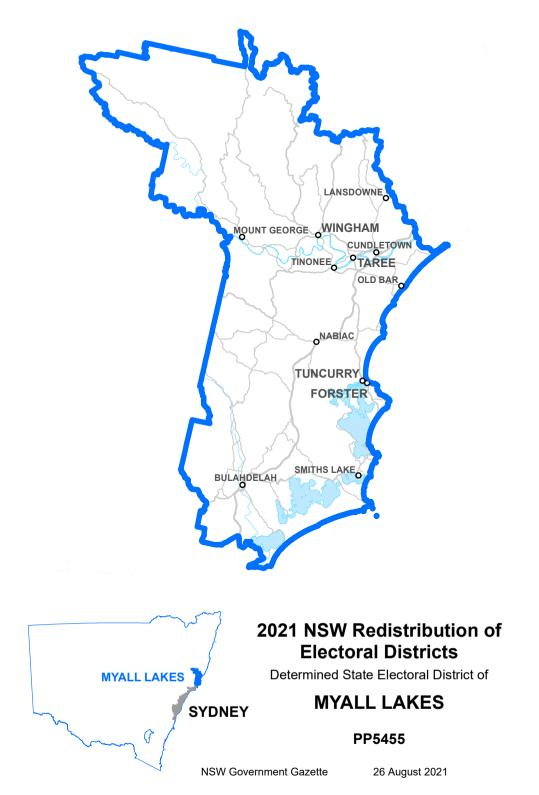
NSW Government Gazette

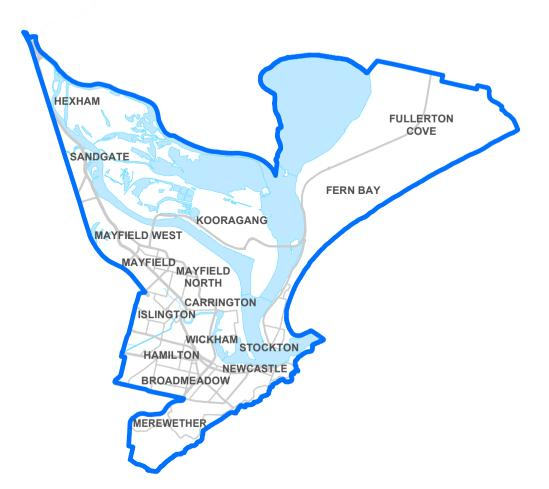














Determined State Electoral District of

# NEWCASTLE

PP5456

NSW Government Gazette



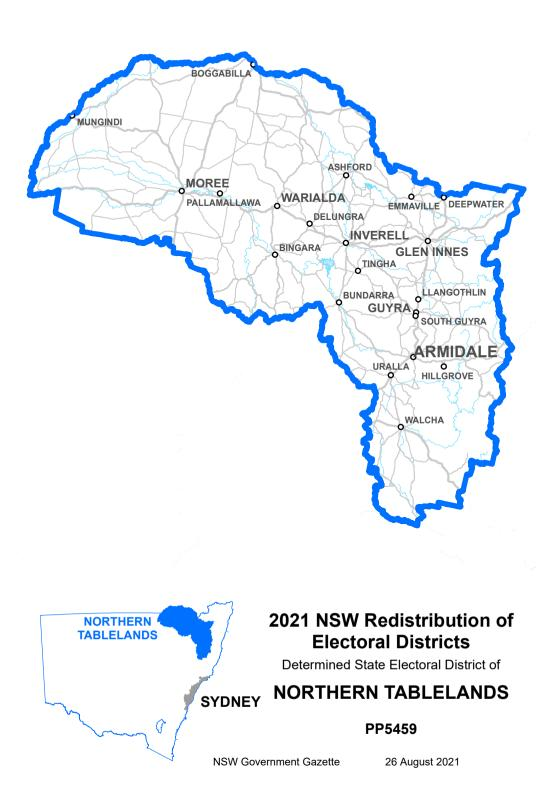


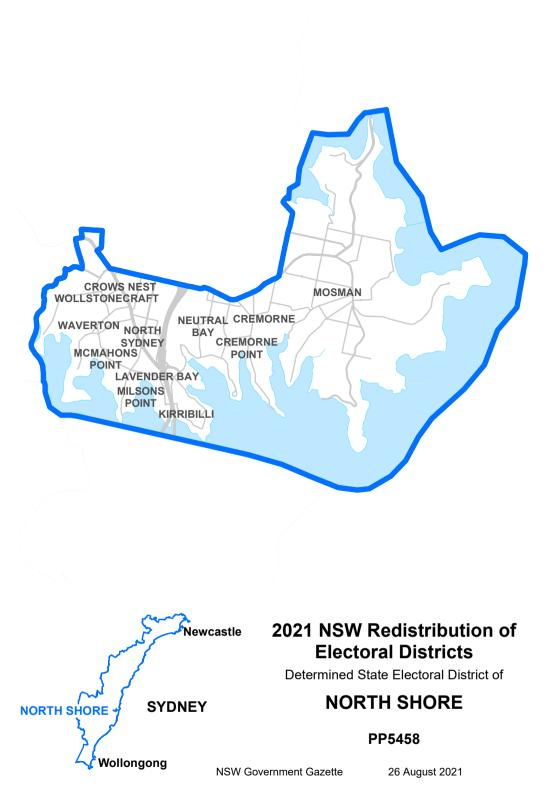
Determined State Electoral District of

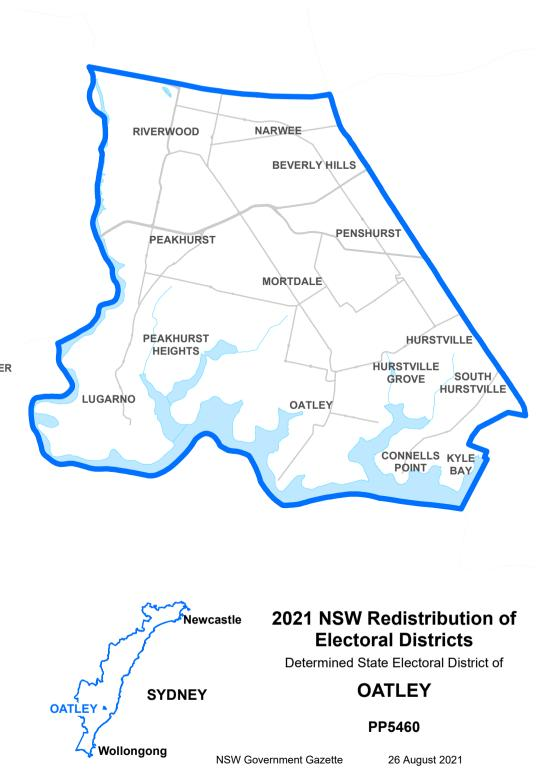
## NEWTOWN

PP5457

NSW Government Gazette

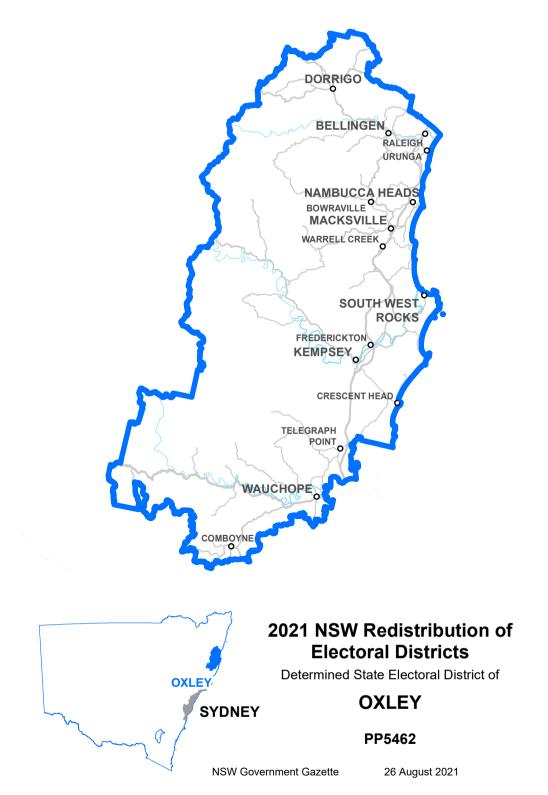


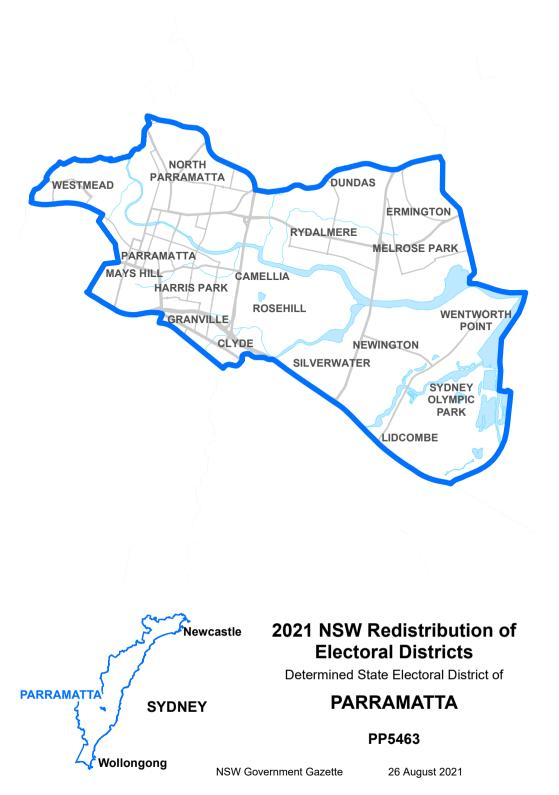


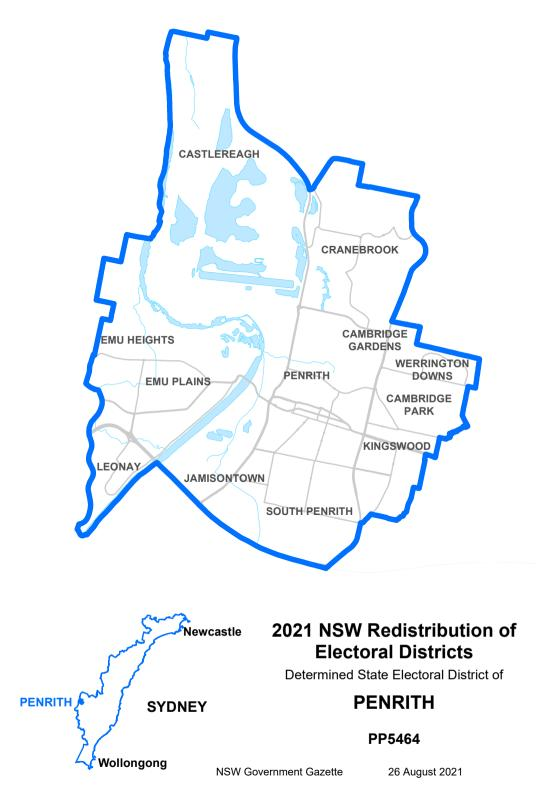


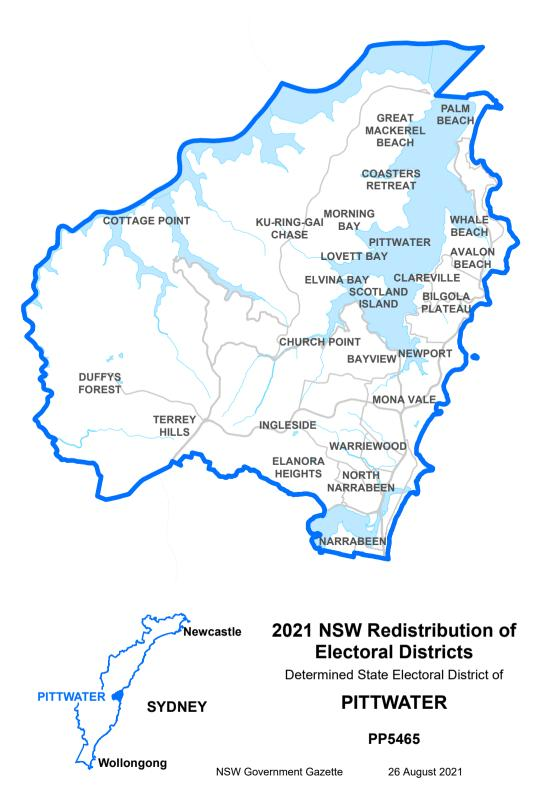


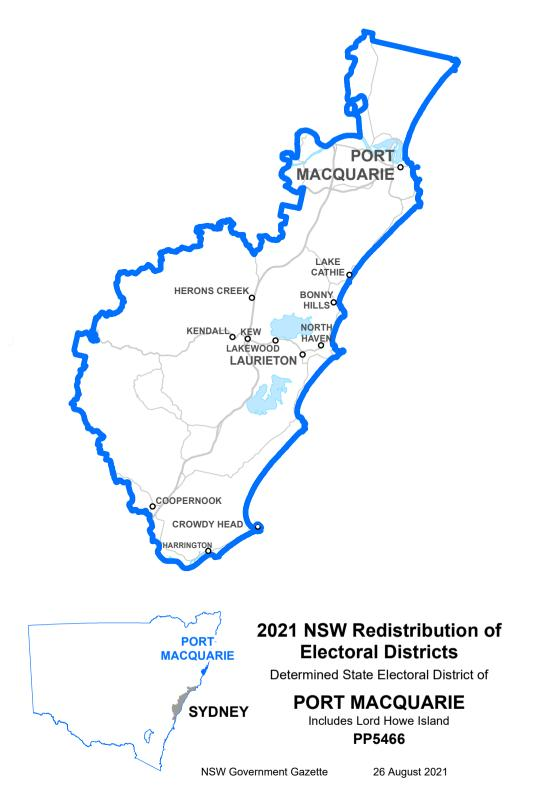






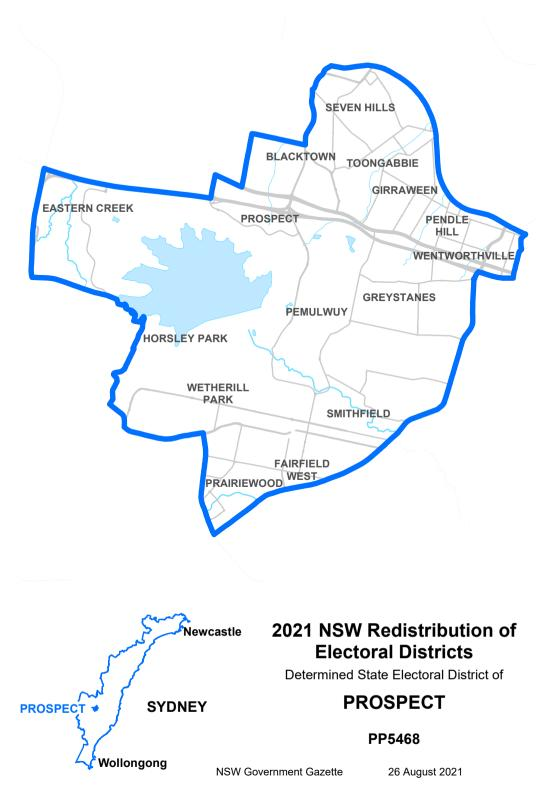


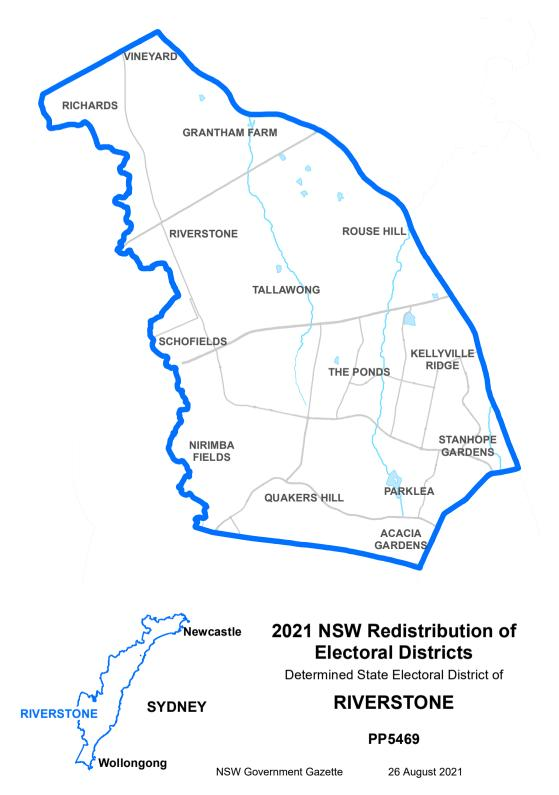


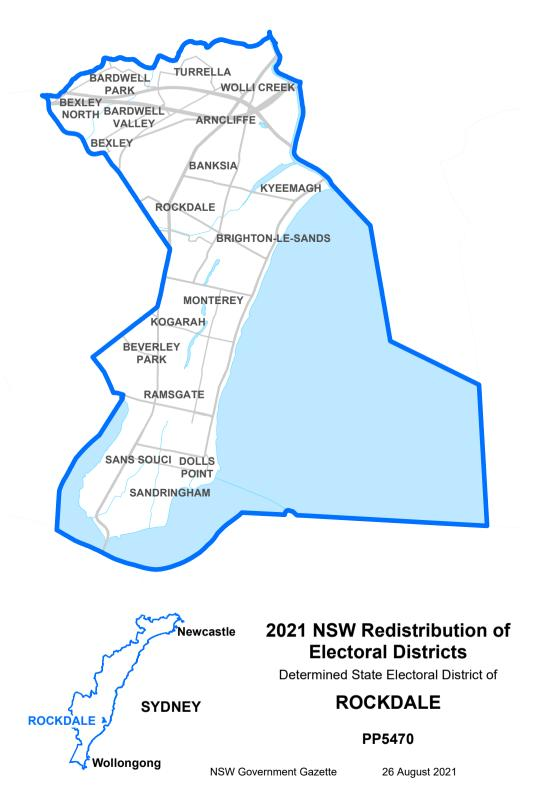


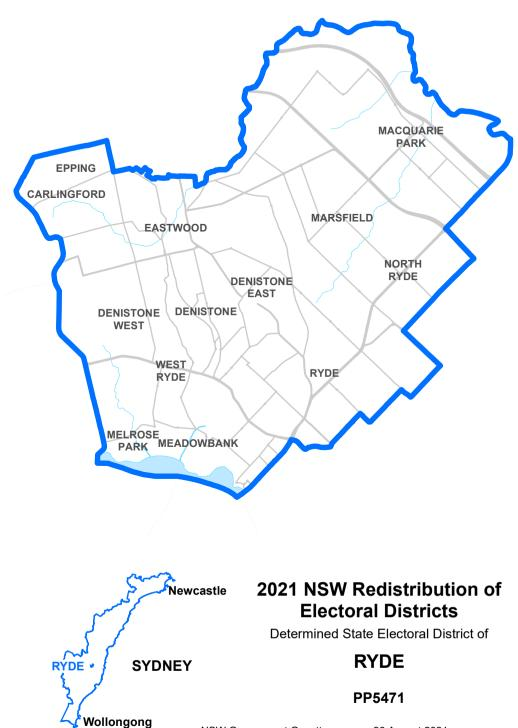


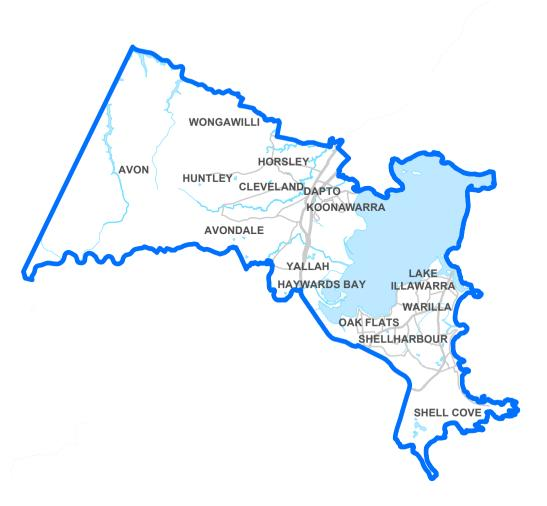














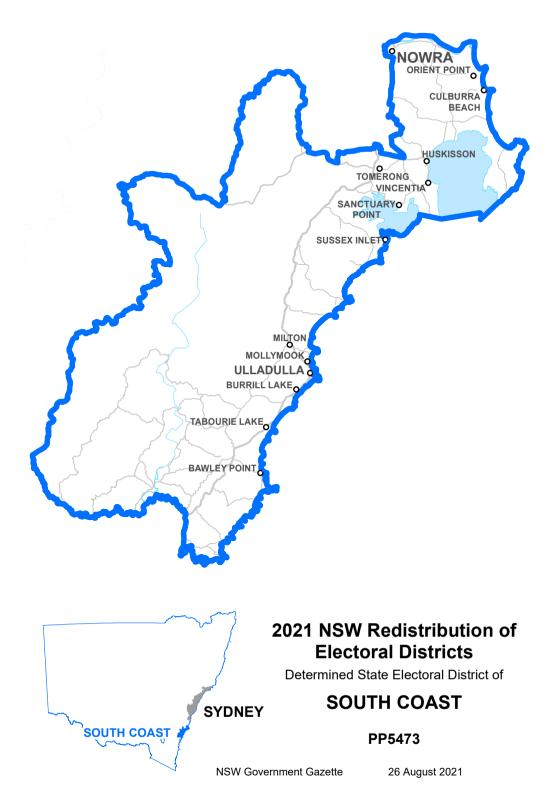
## 2021 NSW Redistribution of Electoral Districts

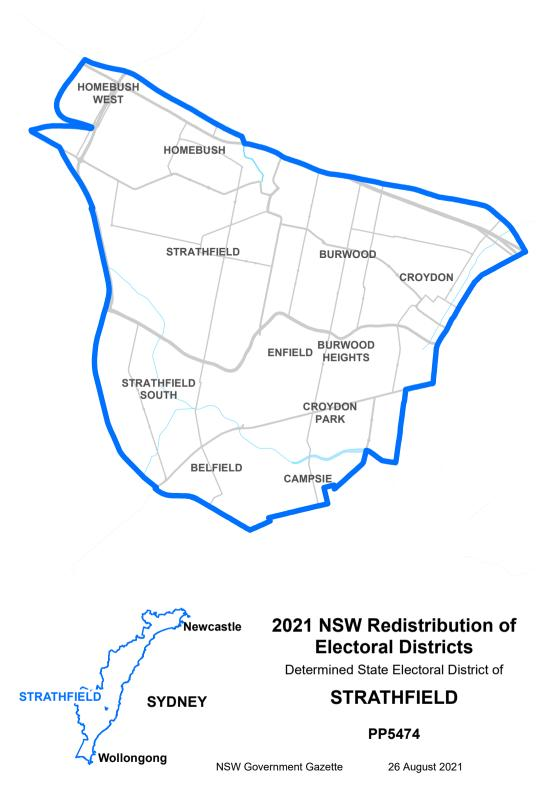
Determined State Electoral District of

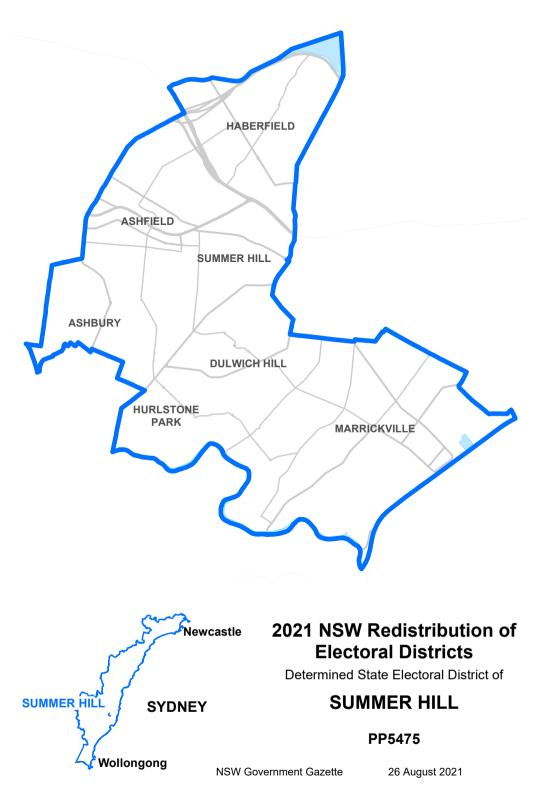
## SHELLHARBOUR

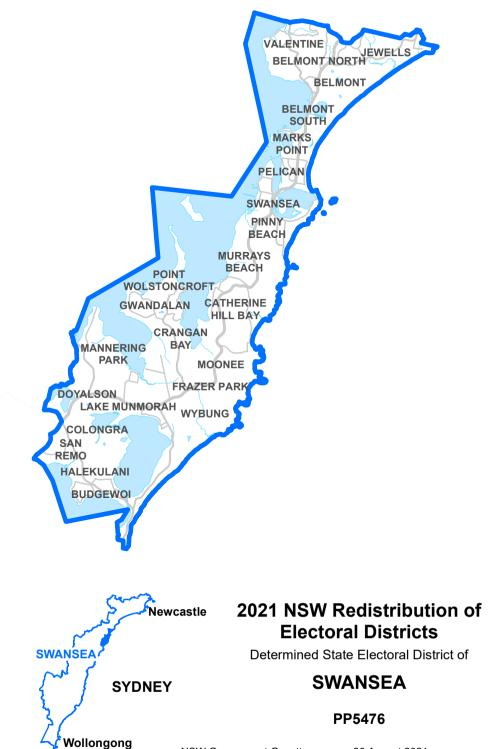
PP5472

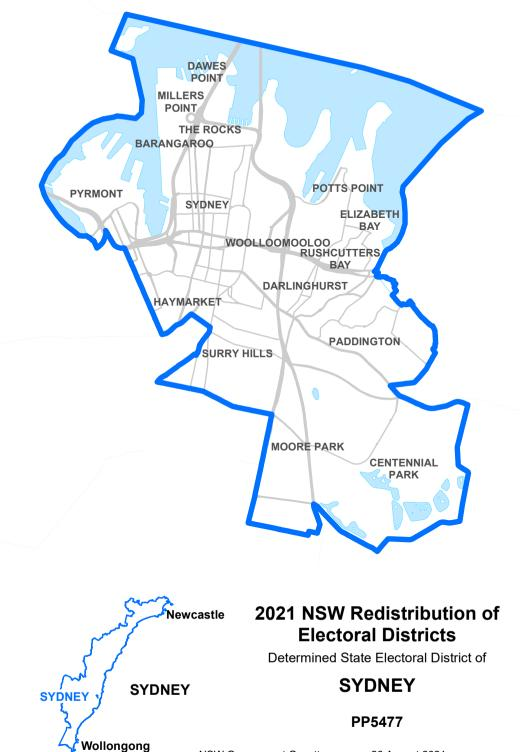
NSW Government Gazette

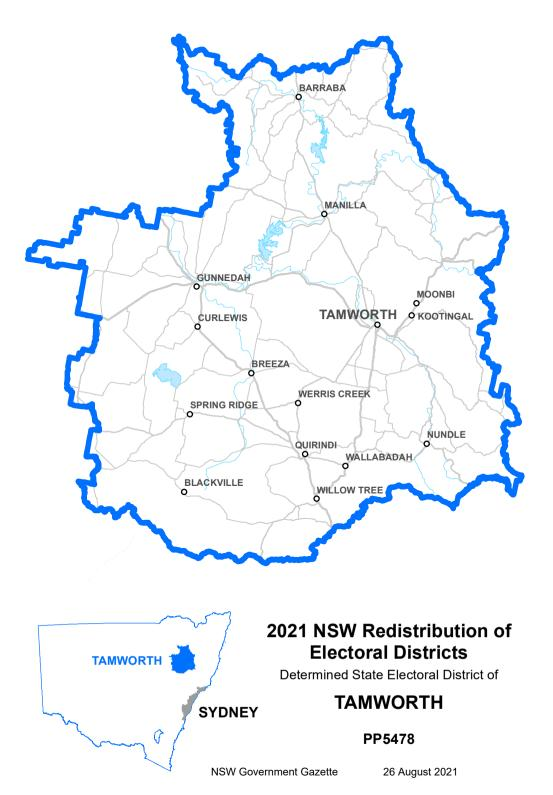


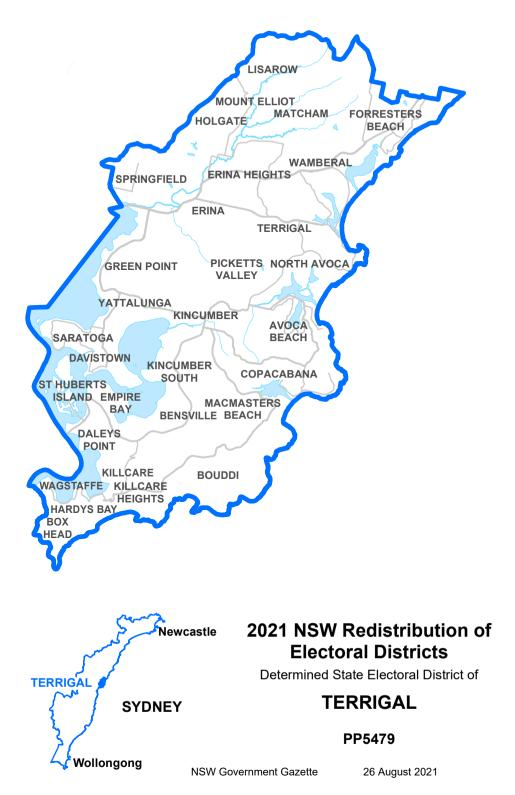


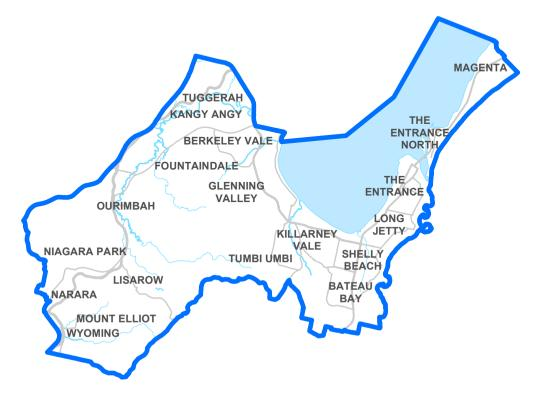














## 2021 NSW Redistribution of Electoral Districts

Determined State Electoral District of

## THE ENTRANCE

PP5480

NSW Government Gazette

