

# Government Gazette

of the State of

## New South Wales

Number 643—Electricity and Water Friday, 17 December 2021

The New South Wales Government Gazette is the permanent public record of official NSW Government notices. It also contains local council, non-government and other notices.

Each notice in the Government Gazette has a unique reference number that appears in parentheses at the end of the notice and can be used as a reference for that notice (for example, (n2019-14)).

The Gazette is compiled by the Parliamentary Counsel's Office and published on the NSW legislation website (www.legislation.nsw.gov.au) under the authority of the NSW Government. The website contains a permanent archive of past Gazettes.

To submit a notice for gazettal, see the Gazette page.

**By Authority**Government Printer

# **RENEWABLE ENERGY ZONE (NEW ENGLAND) ORDER 2021**

Under the

Electricity Infrastructure Investment Act 2020

I, Matthew Kean MP, Minister for Energy and Environment, make the following Order under section 19(1) of the Act.

Dated this Oday of Dec 2021

Matthew Kean MP

Minister for Energy and Environment

## RENEWABLE ENERGY ZONE (NEW ENGLAND) ORDER 2021

#### 1. Name of Order

This Order is the Renewable Energy Zone (New England) Order 2021.

#### 2. Commencement Date

This Order commences on the date that it is published in the Gazette.

#### 3. Definitions

Unless otherwise defined in this Order, words and phrases defined in the Act have the same meaning in this Order.

Act means the Electricity Infrastructure Investment Act 2020.

**specified geographical area** means the land identified as the 'New England Renewable Energy Zone Geographical Area' in Schedule 1 of this Order.

#### 4. Declaration of the New England renewable energy zone

The New England renewable energy zone is hereby declared and comprises:

- (a) the specified geographical area; and
- (b) the network infrastructure specified in Schedule 2 of this Order.

## 5. Intended network capacity for the network infrastructure in the renewable energy zone

The intended network capacity for network infrastructure in the New England renewable energy zone is 8 gigawatts.

#### 6. New England renewable energy zone infrastructure planner

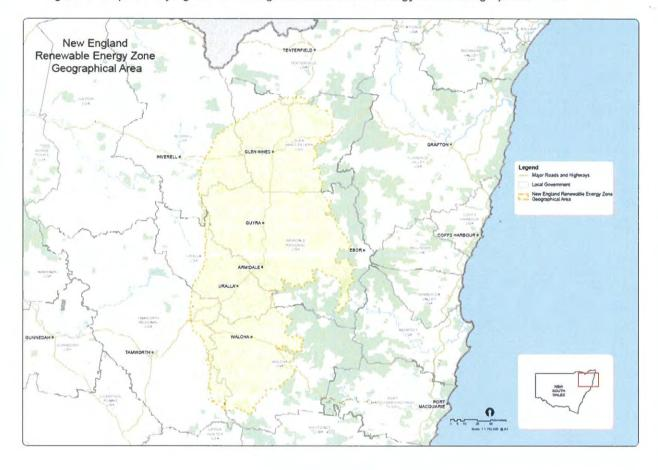
The Minister has appointed the Energy Corporation as infrastructure planner for the New England renewable energy zone.

## Schedule 1

## 1. Specified geographical area

The specified geographical area is the land identified as 'New England Renewable Energy Zone Geographical Area' in Figure 1.

Figure 1: Map identifying the 'New England Renewable Energy Zone Geographical Area'



## Schedule 2

## 1. Specified network infrastructure

The following network infrastructure is specified:

(a) Planned, new and existing network infrastructure in the specified geographical area.

## Notification Area Porters Creek Dam Amendment Order 2021

under the

Dams Safety Act 2015 and the Interpretation Act 1987

I, Chris Salkovic, by delegation under section 13 of the *Dams Safety Act 2015*, make the following Order pursuant to section 48(1) of the *Dams Safety Act 2015* and section 43 of the *Interpretation Act 1987*.

Dated 24 November 2021

Chris Salkovic

CEO Dams Safety NSW

Dams Safety NSW by delegation

BN21/6573

## **Explanatory note**

The object of this Order is to amend the *Porters Creek Dam* Notification Area as described in Schedule 1 of this Order.

#### Notification Area Porters Creek Dam Amendment Order 2021

under the

Dams Safety Act 2015 and the Interpretation Act 1987

#### 1 Name of Order

This Order is the Porters Creek Dam Amendment Order 2021.

#### 2 Commencement

This Order commences on the day it is published in the Gazette.

## 3 Duration

This Order will remain in force until it is revoked.

## 4 Amendment of Porters Creek Dam Notification Area

This Order amends the *Porters Creek Dam* Notification Area declared by the *Porters Creek Dam* Order 15 October 1999 as described in Schedule 1.

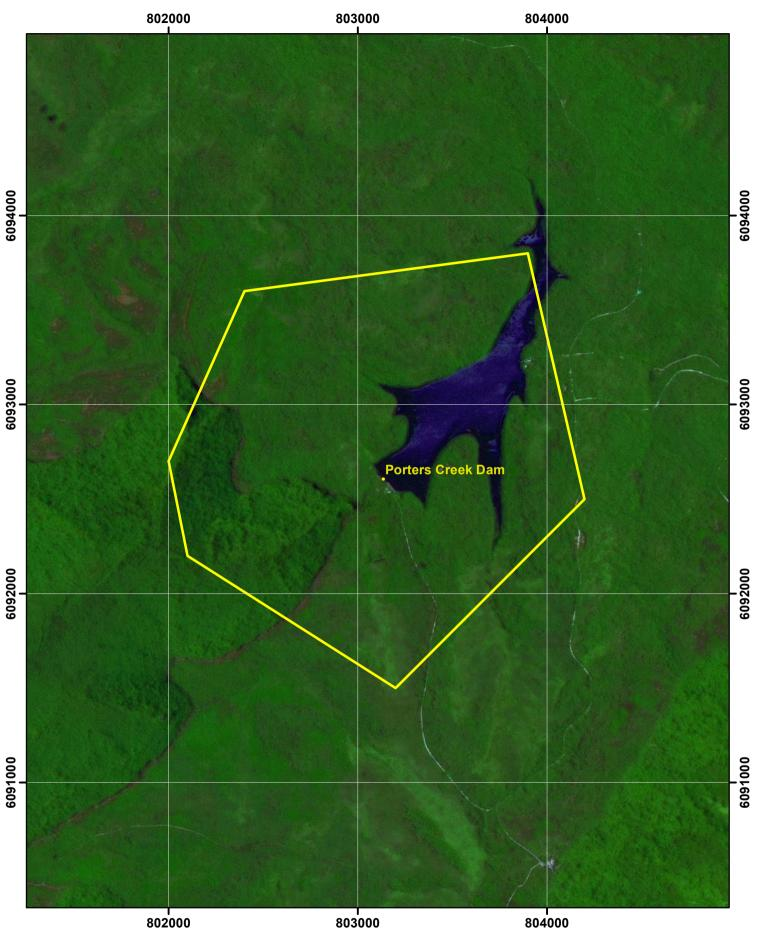
#### **SCHEDULE 1**

The amended *Porters Creek Dam* Notification Area is the area bounded by straight lines joining the following 6 ordered points on map *Milton 8927-2-N Second Edition 1:25 000 and Tianjara 8927-I-S Second Edition 1:25 000.* The ordered points are specified by Map Grid of Australia 1994 co-ordinates in Zone 55.

Point	MGAEast	MGANorth
1	802000	6092700
2	802400	6093600
3	803900	6093800
4	804200	6092500
5	803200	6091500
6	802100	6092200

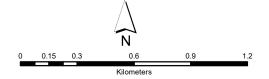
The above data points and *Porters Creek Dam* Notification Area Map showing the amended *Porters Creek Dam* Notification Area is available from Dams Safety NSW.

## **Porters Creek notification area**



Plan No : 555

NA Label : Porters Creek
Dam Name : Porters Creek dam



Datum: GDA 94 Grid: MGA Zone 55

17 December 2021

Date : 07/06/2021

# Notification Area Bamarang Dam Amendment Order 2021 under the Dams Safety Act 2015 and the Interpretation Act 1987 I, Chris Salkovic, by delegation under section 13 of the Dams Safety Act 2015, make the following Order pursuant to section 48(1) of the Dams Safety Act 2015 and section 43 of the Interpretation Act 1987. Dated 26 November 2021 Chris Salkovic CEO Dams Safety NSW Dams Safety NSW by delegation BN21/6642

## **Explanatory note**

The object of this Order is to amend the *Bamarang Dam* Notification Area as described in Schedule 1 of this Order.

[n2021-2773] NSW Government Gazette 17 December 2021

## Notification Area Bamarang Dam Amendment Order 2021

under the

Dams Safety Act 2015 and the Interpretation Act 1987

#### 1 Name of Order

This Order is the Bamarang Dam Amendment Order 2021.

#### 2 Commencement

This Order commences on the day it is published in the Gazette.

#### 3 Duration

This Order will remain in force until it is revoked.

## 4 Amendment of Bamarang Dam Notification Area

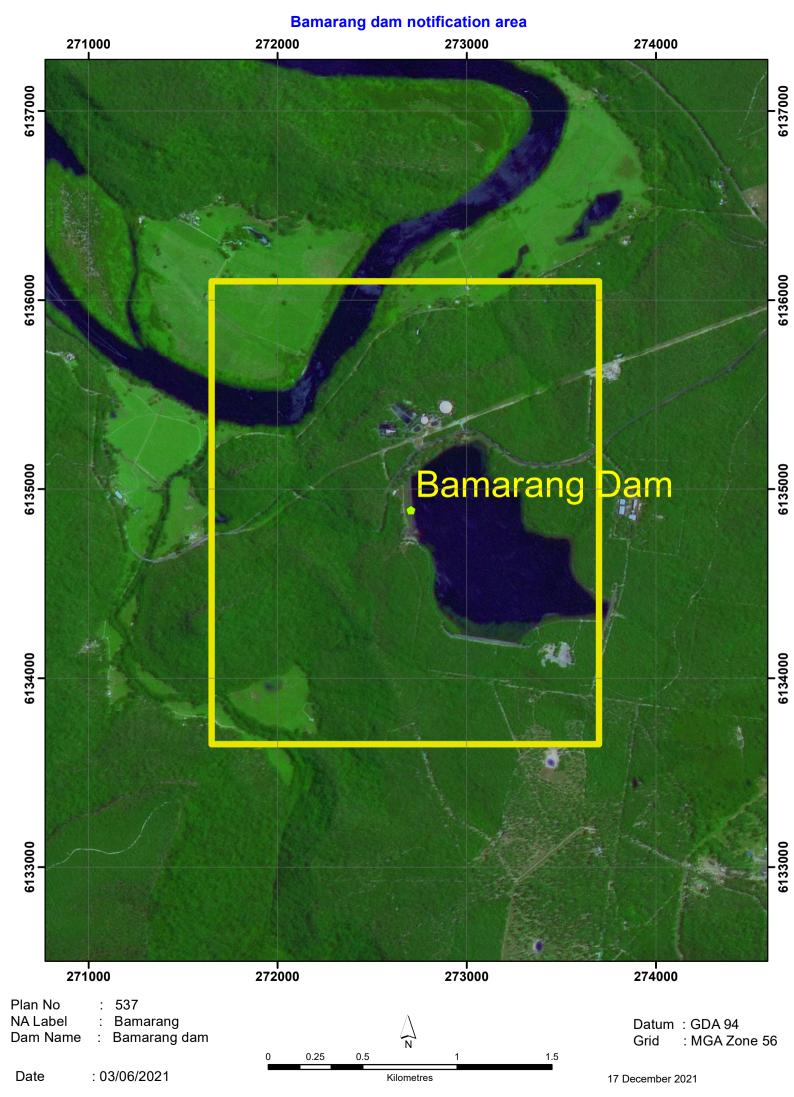
This Order amends the *Bamarang Dam* Notification Area declared by the *Bamarang Dam* Order 15 October 1999 as described in Schedule 1.

#### **SCHEDULE 1**

The amended *Bamarang Dam* Notification Area is the area bounded by straight lines joining the following 4 ordered points on map *Nowra 9028-3-S Second Edition 1:25 000 and Yalwal 8928-2-S Second Edition 1:25 000*. The ordered points are specified by Map Grid of Australia 1994 co-ordinates in Zone *56*.

Point	MGAEast	MGANorth
1	271650	6133650
2	271650	6136100
3	273700	6136100
4	273700	6133650

The above data points and *Bamarang Dam* Notification Area Map showing the amended *Bamarang Dam* Notification Area is available from Dams Safety NSW.



## Notification Area Tantangra Dam Amendment Order 2021

under the

Dams Safety Act 2015 and the Interpretation Act 1987

I, Chris Salkovic, by delegation under section 13 of the *Dams Safety Act 2015*, make the following Order pursuant to section 48(1) of the *Dams Safety Act 2015* and section 43 of the *Interpretation Act 1987*.

Dated 25 November 2021

Chris Salkovic

CEO Dams Safety NSW

Dams Safety NSW by delegation

BN21/6615

## **Explanatory note**

The object of this Order is to amend the *Tantangra Dam* Notification Area as described in Schedule 1 of this Order.

## Notification Area Tantangra Dam Amendment Order 2021

under the

Dams Safety Act 2015 and the Interpretation Act 1987

#### 1 Name of Order

This Order is the Tantangra Dam Amendment Order 2021.

#### 2 Commencement

This Order commences on the day it is published in the Gazette.

#### 3 Duration

This Order will remain in force until it is revoked.

## 4 Amendment of Tantangra Dam Notification Area


This Order amends the *Tantangra Dam* Notification Area declared by the *Tantangra Dam* Order 22 August 2008 as described in Schedule 1.

#### **SCHEDULE 1**

The amended *Tantangra Dam* Notification Area is the area bounded by straight lines joining the following 4 ordered points on map *Rules Point 8626-IV-S and Tantangra 8626-3N*. The ordered points are specified by Map Grid of Australia 1994 co-ordinates in Zone 55.

Point	MGAEast	MGANorth
1	649265	6036350
2	649265	6038650
3	651295	6038650
4	651295	6036350

The above data points and *Tantangra Dam* Notification Area Map showing the amended *Tantangra Dam* Notification Area is available from Dams Safety NSW.



# Notification Area *Jindabyne Dam* Amendment Order 2021 under the

Dams Safety Act 2015 and the Interpretation Act 1987

I, Chris Salkovic, by delegation under section 13 of the *Dams Safety Act 2015*, make the following Order pursuant to section 48(1) of the *Dams Safety Act 2015* and section 43 of the *Interpretation Act 1987*.

Dated 24 November 2021

Chris Salkovic

CEO Dams Safety NSW

Dams Safety NSW by delegation

BN21/6584

## **Explanatory note**

The object of this Order is to amend the *Jindabyne Dam* Notification Area as described in Schedule 1 of this Order.

## Notification Area Jindabyne Dam Amendment Order 2021

under the

Dams Safety Act 2015 and the Interpretation Act 1987

#### 1 Name of Order

This Order is the Jindabyne Dam Amendment Order 2021.

#### 2 Commencement

This Order commences on the day it is published in the Gazette.

#### 3 Duration

This Order will remain in force until it is revoked.

## 4 Amendment of Jindabyne Dam Notification Area


This Order amends the *Jindabyne Dam* Notification Area declared by the *Jindabyne Dam* Order 6 June 2008 as described in Schedule 1.

#### **SCHEDULE 1**

The amended *Jindabyne Dam* Notification Area is the area bounded by straight lines joining the following 4 ordered points on map *Berridale 8625*. The ordered points are specified by Map Grid of Australia 1994 co-ordinates in Zone 55.

Point	MGAEast	MGANorth
1	644930	5965545
2	644930	5967880
3	647444	5967880
4	647444	5965545

The above data points and *Jindabyne Dam* Notification Area Map showing the amended *Jindabyne Dam* Notification Area is available from Dams Safety NSW.



## Notification Area Tooma Dam Amendment Order 2021

under the

Dams Safety Act 2015 and the Interpretation Act 1987

I, Chris Salkovic, by delegation under section 13 of the *Dams Safety Act 2015*, make the following Order pursuant to section 48(1) of the *Dams Safety Act 2015* and section 43 of the *Interpretation Act 1987*.

Dated 25 November 2021

Chris Salkovic

CEO Dams Safety NSW

Dams Safety NSW by delegation

BN21/6625

## **Explanatory note**

The object of this Order is to amend the *Tooma Dam* Notification Area as described in Schedule 1 of this Order.

#### Notification Area Tooma Dam Amendment Order 2021

under the

Dams Safety Act 2015 and the Interpretation Act 1987

#### 1 Name of Order

This Order is the Tooma Dam Amendment Order 2021.

#### 2 Commencement

This Order commences on the day it is published in the Gazette.

#### 3 Duration

This Order will remain in force until it is revoked.

## 4 Amendment of *Tooma Dam* Notification Area


This Order amends the *Tooma Dam* Notification Area declared by the *Tooma Dam* Order 22 August 2008 as described in Schedule 1.

#### **SCHEDULE 1**

The amended *Tooma Dam* Notification Area is the area bounded by straight lines joining the following 4 ordered points on map *Khancoban 8525-I & IV*. The ordered points are specified by Map Grid of Australia 1994 co-ordinates in Zone 55.

Point	MGAEast	MGANorth
1	613710	6008580
2	613710	6010720
3	615970	6010720
4	615970	6008580

The above data points and *Tooma Dam* Notification Area Map showing the amended *Tooma Dam* Notification Area is available from Dams Safety NSW.



## Notification Area Khancoban Dam Amendment Order 2021

under the

Dams Safety Act 2015 and the Interpretation Act 1987

I, Chris Salkovic, by delegation under section 13 of the *Dams Safety Act 2015*, make the following Order pursuant to section 48(1) of the *Dams Safety Act 2015* and section 43 of the *Interpretation Act 1987*.

Dated 25 November 2021

Chris Salkovic

CEO Dams Safety NSW

Dams Safety NSW by delegation

BN21/6607

## **Explanatory note**

The object of this Order is to amend the *Khancoban Dam* Notification Area as described in Schedule 1 of this Order.

#### Notification Area Khancoban Dam Amendment Order 2021

under the

Dams Safety Act 2015 and the Interpretation Act 1987

#### 1 Name of Order

This Order is the Khancoban Dam Amendment Order 2021.

#### 2 Commencement

This Order commences on the day it is published in the Gazette.

#### 3 Duration

This Order will remain in force until it is revoked.

#### 4 Amendment of Khancoban Dam Notification Area


This Order amends the *Khancoban Dam* Notification Area declared by the *Khancoban Dam* Order 22 August 2008 as described in Schedule 1.

#### **SCHEDULE 1**

The amended *Khancoban Dam* Notification Area is the area bounded by straight lines joining the following 4 ordered points on map *Scammells Lookout 8525-3N and Swampy Plain 8525-4S*. The ordered points are specified by Map Grid of Australia 1994 co-ordinates in Zone 55.

Point	MGAEast	MGANorth
1	598600	5989975
2	598600	5992150
3	601490	5992150
4	601490	5989975

The above data points and *Khancoban Dam* Notification Area Map showing the amended *Khancoban Dam* Notification Area is available from Dams Safety NSW.



## Notification Area Suma Park Dam Amendment Order 2021

under the

Dams Safety Act 2015 and the Interpretation Act 1987

I, Chris Salkovic, by delegation under section 13 of the *Dams Safety Act 2015*, make the following Order pursuant to section 48(1) of the *Dams Safety Act 2015* and section 43 of the *Interpretation Act 1987*.

Dated 22 November 2021

Chris Salkovic

CEO Dams Safety NSW

Dams Safety NSW by delegation

BN21/6528

## **Explanatory note**

The object of this Order is to amend the *Suma Park Dam* Notification Area as described in Schedule 1 of this Order.

#### Notification Area Suma Park Dam Amendment Order 2021

under the

Dams Safety Act 2015 and the Interpretation Act 1987

#### 1 Name of Order

This Order is the Suma Park Dam Amendment Order 2021.

#### 2 Commencement

This Order commences on the day it is published in the Gazette.

#### 3 Duration

This Order will remain in force until it is revoked.

## 4 Amendment of Suma Park Dam Notification Area

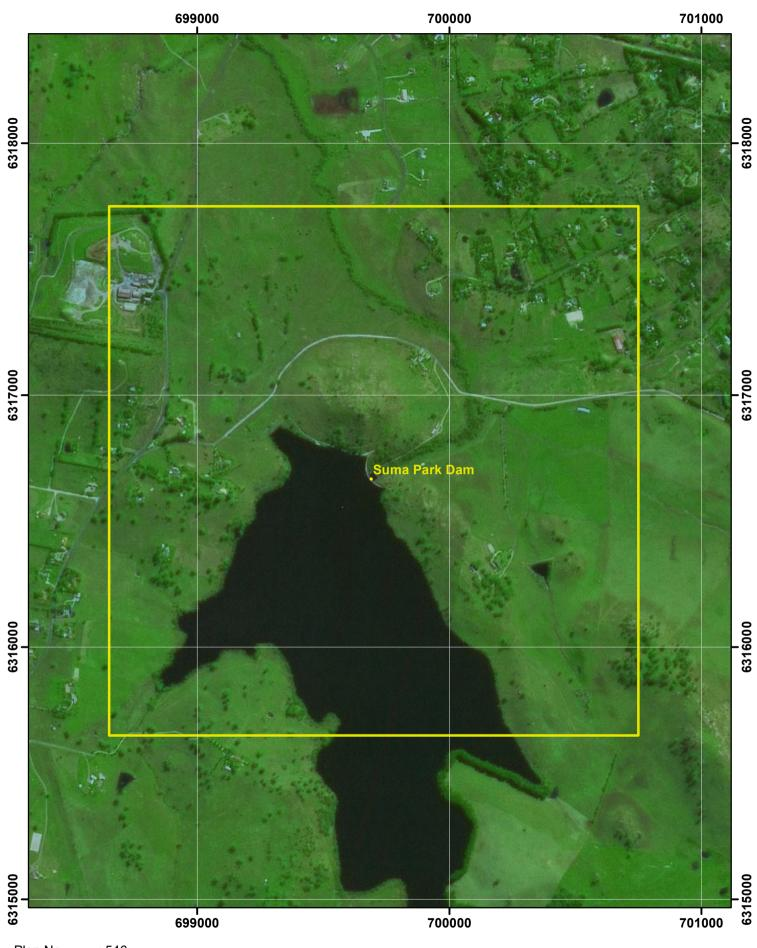
This Order amends the *Suma Park Dam* Notification Area declared by the *Suma Park Dam* Order 22 August 2008 as described in Schedule 1.

#### **SCHEDULE 1**

The amended *Suma Park Dam* Notification Area is the area bounded by straight lines joining the following 4 ordered points on map *Orange 8731-III-N*. The ordered points are specified by Map Grid of Australia 1994 co-ordinates in Zone 55.

Point	MGAEast	MGANorth
1	698650	6317750
2	700750	6317750
3	700750	6315650
4	698650	6315650

The above data points and *Suma Park Dam* Notification Area Map showing the amended *Suma Park Dam* Notification Area is available from Dams Safety NSW.



Plan No : 546

NA Label : Suma Park dam Dam Name : Suma Park dam



## Notification Area Lake Canobolas Dam Amendment Order 2021

under the

Dams Safety Act 2015 and the Interpretation Act 1987

I, Chris Salkovic, by delegation under section 13 of the *Dams Safety Act 2015*, make the following Order pursuant to section 48(1) of the *Dams Safety Act 2015* and section 43 of the *Interpretation Act 1987*.

Dated 22 November 2021

Chris Salkovic

CEO Dams Safety NSW

Dams Safety NSW by delegation

BN21/6520

## **Explanatory note**

The object of this Order is to amend the *Lake Canobolas Dam* Notification Area as described in Schedule 1 of this Order.

#### Notification Area Lake Canobolas Dam Amendment Order 2021

under the

Dams Safety Act 2015 and the Interpretation Act 1987

#### 1 Name of Order

This Order is the Lake Canobolas Dam Amendment Order 2021.

#### 2 Commencement

This Order commences on the day it is published in the Gazette.

#### 3 Duration

This Order will remain in force until it is revoked.

#### 4 Amendment of Lake Canobolas Dam Notification Area

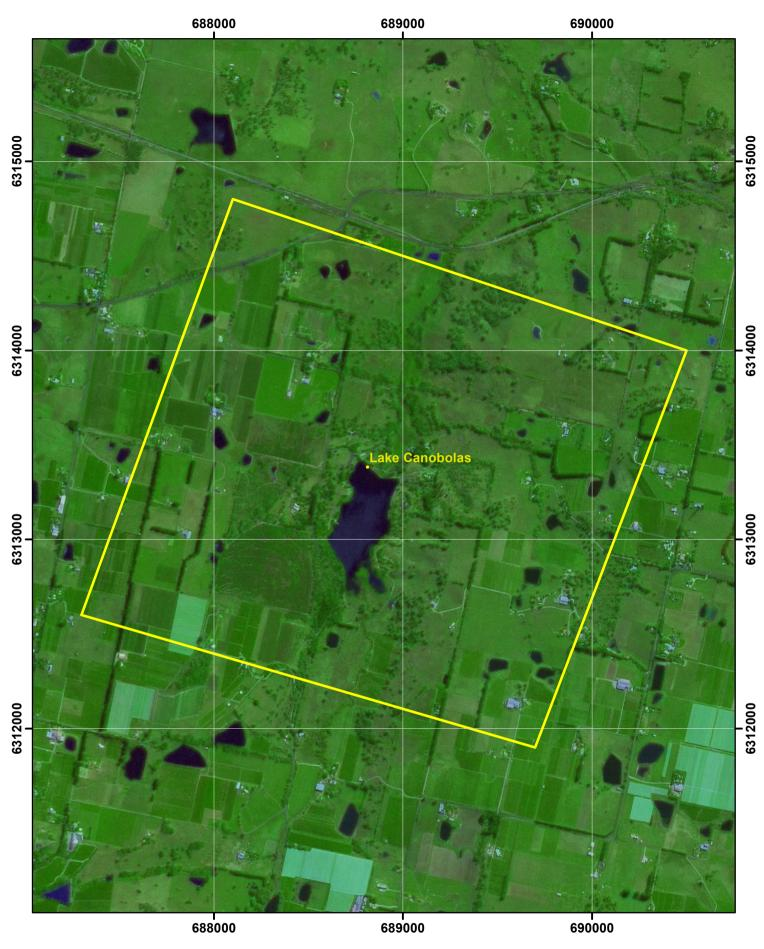
This Order amends the *Lake Canobolas Dam* Notification Area declared by the *Lake Canobolas Dam* Order 22 August 2008 as described in Schedule 1.

#### **SCHEDULE 1**

The amended *Lake Canobolas Dam* Notification Area is the area bounded by straight lines joining the following 4 ordered points on map *Orange 8731-III-N*. The ordered points are specified by Map Grid of Australia 1994 co-ordinates in Zone 55.

Point	MGAEast	MGANorth
1	687300	6312600
2	688100	6314800
3	690500	6314000
4	689700	6311900

The above data points and *Lake Canobolas Dam* Notification Area Map showing the amended *Lake Canobolas Dam* Notification Area is available from Dams Safety NSW.



Plan No : 556

NA Label : Lake Canobolas Dam Name : Lake Canobolas dam

0 0.15 0.3 0.6 0.9 1.2

Kilometers

Datum: GDA 94 Grid: MGA Zone 55

17 December 2021

Date : 07/06/2021

# Notification Area Gosling Creek Dam Amendment Order 2021

under the

Dams Safety Act 2015 and the Interpretation Act 1987

I, Chris Salkovic, by delegation under section 13 of the *Dams Safety Act 2015*, make the following Order pursuant to section 48(1) of the *Dams Safety Act 2015* and section 43 of the *Interpretation Act 1987*.

Dated 22 November 2021

Chris Salkovic

CEO Dams Safety NSW

Dams Safety NSW by delegation

BN21/6516

## **Explanatory note**

The object of this Order is to amend the *Gosling Creek Dam* Notification Area as described in Schedule 1 of this Order.

## Notification Area Gosling Creek Dam Amendment Order 2021

under the

Dams Safety Act 2015 and the Interpretation Act 1987

#### 1 Name of Order

This Order is the Gosling Creek Dam Amendment Order 2021.

#### 2 Commencement

This Order commences on the day it is published in the Gazette.

#### 3 Duration

This Order will remain in force until it is revoked.

## 4 Amendment of Gosling Creek Dam Notification Area

This Order amends the *Gosling Creek Dam* Notification Area declared by the *Gosling Creek Dam* Order 10 April 2015 as described in Schedule 1.

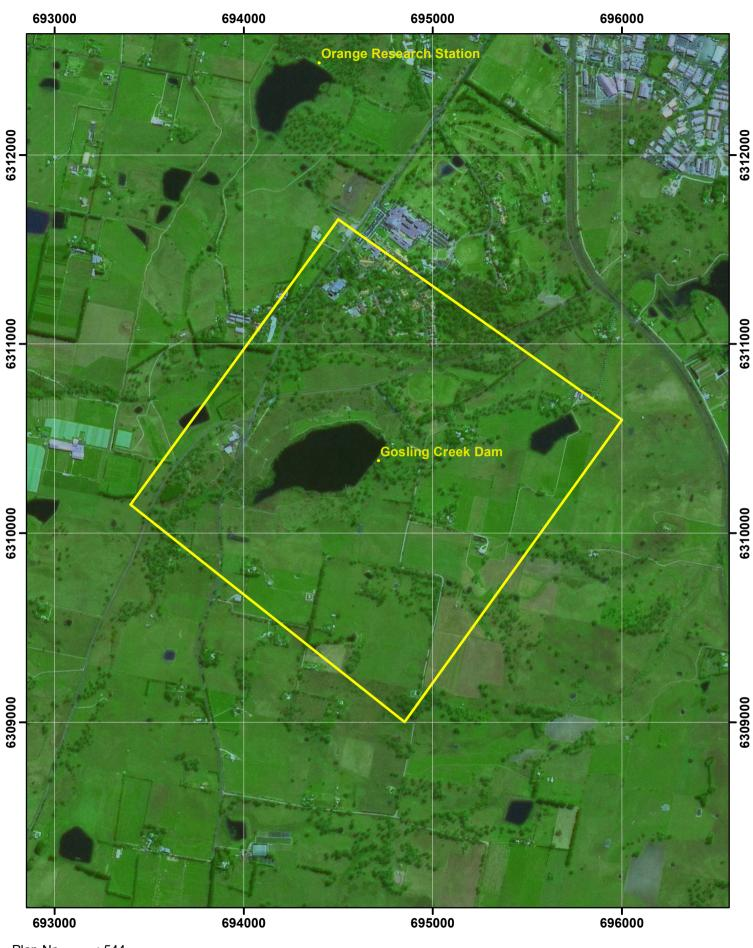
#### **SCHEDULE 1**

The amended *Gosling Creek Dam* Notification Area is the area bounded by straight lines joining the following 4 ordered points on map *ORANGE 8731-3-N 1:25000*. The ordered points are specified by Map Grid of Australia 1994 co-ordinates in Zone *55*.

Point	MGAEast	MGANorth
1	693400	6310150
2	694500	6311660
3	696000	6310600
4	694850	6309000

The above data points and *Gosling Creek Dam* Notification Area Map showing the amended *Gosling Creek Dam* Notification Area is available from Dams Safety NSW.

## **Gosling Creek Dam Notification Area**



Plan No : 544

Date

NA Label : Gosling Creek Dam Dam Name : Gosling Creek dam

: 29/10/2021

0 0.15 0.3 0.6 0.9 1.2

Kilometers

Datum: GDA 94 Grid: MGA Zone 55

17 December 2021

## Notification Area Spring Creek Dam Amendment Order 2021

under the

Dams Safety Act 2015 and the Interpretation Act 1987

I, Chris Salkovic, by delegation under section 13 of the *Dams Safety Act 2015*, make the following Order pursuant to section 48(1) of the *Dams Safety Act 2015* and section 43 of the *Interpretation Act 1987*.

Dated 22 November 2021

Chris Salkovic

CEO Dams Safety NSW

Dams Safety NSW by delegation

BN21/6524

## **Explanatory note**

The object of this Order is to amend the *Spring Creek Dam* Notification Area as described in Schedule 1 of this Order.

## Notification Area Spring Creek Dam Amendment Order 2021

under the

Dams Safety Act 2015 and the Interpretation Act 1987

#### 1 Name of Order

This Order is the Spring Creek Dam Amendment Order 2021.

#### 2 Commencement

This Order commences on the day it is published in the Gazette.

#### 3 Duration

This Order will remain in force until it is revoked.

## 4 Amendment of Spring Creek Dam Notification Area

This Order amends the *Spring Creek Dam* Notification Area declared by the *Spring Creek Dam* Order 22 August 2008 as described in Schedule 1.

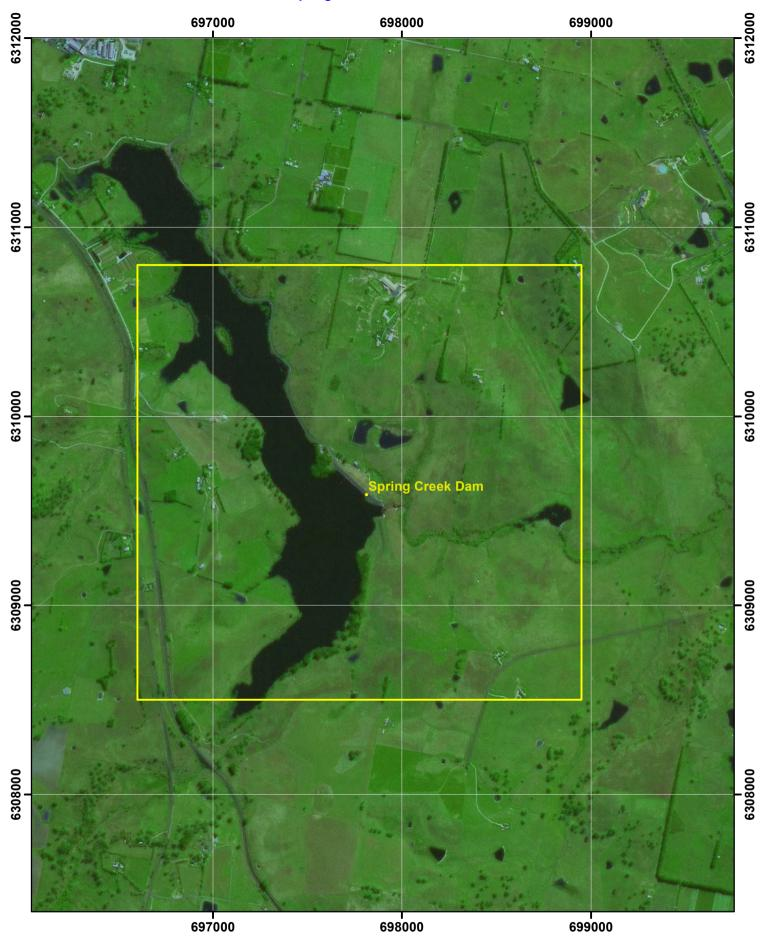
#### **SCHEDULE 1**

The amended *Spring Creek Dam* Notification Area is the area bounded by straight lines joining the following 4 ordered points on map *Orange 8731-III-N*. The ordered points are specified by Map Grid of Australia 1994 co-ordinates in Zone 55.

Point	MGAEast	MGANorth
1	696600	6308500
2	696600	6310800
3	698950	6310800
4	698950	6308500

The above data points and *Spring Creek Dam* Notification Area Map showing the amended *Spring Creek Dam* Notification Area is available from Dams Safety NSW.

## **Spring Creek notification area**



Plan No

: 545 : Spring Creek : Spring Creek dam NA Label Dam Name

Datum: GDA 94 Grid : MGA Zone 55

17 December 2021

Date : 07/06/2021

# Notification Area Rocky Creek Dam Amendment Order 2021 under the Dams Safety Act 2015 and the Interpretation Act 1987 I, Chris Salkovic, by delegation under section 13 of the Dams Safety Act 2015, make the following Order pursuant to section 48(1) of the Dams Safety Act 2015 and section 43 of the Interpretation Act 1987. Dated 23 November 2021 Chris Salkovic CEO Dams Safety NSW Dams Safety NSW by delegation

BN21/6548

## **Explanatory note**

The object of this Order is to amend the *Rocky Creek Dam* Notification Area as described in Schedule 1 of this Order.

## Notification Area Rocky Creek Dam Amendment Order 2021

under the

Dams Safety Act 2015 and the Interpretation Act 1987

#### 1 Name of Order

This Order is the Rocky Creek Dam Amendment Order 2021.

#### 2 Commencement

This Order commences on the day it is published in the Gazette.

#### 3 Duration

This Order will remain in force until it is revoked.

## 4 Amendment of Rocky Creek Dam Notification Area

This Order amends the *Rocky Creek Dam* Notification Area declared by the *Rocky Creek Dam* Order 4 July 2008 as described in Schedule 1.

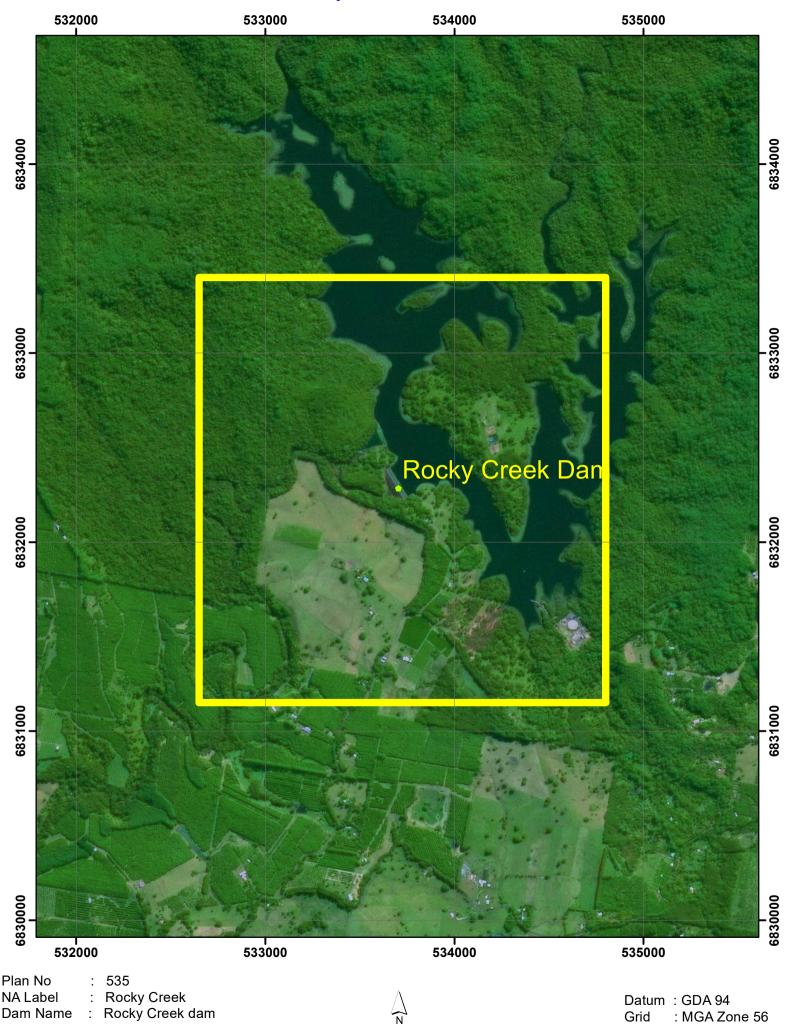
#### **SCHEDULE 1**

The amended *Rocky Creek Dam* Notification Area is the area bounded by straight lines joining the following 4 ordered points on map *Dunoon 9540-I-S and Huonbrook 9540-I-N*. The ordered points are specified by Map Grid of Australia 1994 co-ordinates in Zone *56*.

Point	MGAEast	MGANorth
1	532650	6831150
2	532650	6833400
3	534800	6833400
4	534800	6831150

The above data points and *Rocky Creek Dam* Notification Area Map showing the amended *Rocky Creek Dam* Notification Area is available from Dams Safety NSW.

## Rocky Creek dam notification area



Notification Areas defined under section 48 of the Dams Safety Act 2015

Kilometres

Grid

17 December 2021

: MGA Zone 56

Dam Name

Date

: 03/06/2021