

NORTHERN TERRITORY OF AUSTRALIA

Government Gazette

ISSN-0157-8324

No. G12 DARWIN 21 March 2012

GENERAL INFORMATION

General issues of the Gazette contain notices under the following headings: Proclamations; Legislative (Acts of Parliament assented to, Statutory Rules, By-laws, Regulations); Government departments administering particular legislation or functions; Notices under the Companies (Northern Territory) Code; Planning Act; Crown Lands Act; Private Notices; Tenders Invited; Contracts Awarded. Copies of each week's General Gazette are available for a cost of \$1.10 each (plus postage) and are published on a Wednesday. Copies of each week's Special Gazettes are available separately for a cost of \$1.10 each (plus postage). Special Gazettes are supplied with General Gazettes on a Wednesday and they are sold at \$1.10 per set (plus postage). Annual subscription rates apply from 1 July 2001. All current paid subscriptions will not be effected and will continue until their expiry dates.

NOTICES FOR PUBLICATION and related correspondence should be addressed to:

Gazette Office GPO Box 1447 Darwin NT 0801

Telephone: 08 8999 4005 Facsimile: 08 8999 4037 Email: ray.ellen@nt.gov.au

or hand-delivered to the reception desk

Government Printing Office 203 Stuart Highway, Parap.

Notices are accepted for publication in the next available issue, unless otherwise specified.

Two copies with a covering sheet stating contact name, telephone, facsimile and or e-mail details is also requested with all material submitted for publication.

CLOSING TIMES: Notices for publication should be lodged at the *Gazette* Office by the following time (except holiday periods for which special advice of earlier closing times will be given).

THE CLOSING TIME FOR ALL NOTICES IN THE GENERAL GAZETTE IS 4PM WEDNESDAY THE WEEK PRIOR TO PUBLICATION.

SUBSCRIPTIONS are payable in advance and are accepted for a maximum period of one calendar year. All subscriptions are on a firm basis and refunds for cancellations will not be given. Rates include surface postage in Australia and overseas. Other carriage rates are available on application.

AVAILABILITY: The *Gazette* may be purchased by mail from:

Retail Sales Government Printing Office GPO Box 1447 Darwin NT 0801 Telephone: 08 8999 4031

or purchased from

Retail Sales Government Printing Office 203 Stuart Highway, Parap Telephone: 08 8999 4031

Northern Territory Acts, Regulations and other Northern Territory Government legislation are only obtained from the Government Publications Office, Darwin.

The *Gazette* is available for perusal at the Government Printing Office.

ALL REMITTANCES should be made payable to: Receiver of Territory Monies, Government Printing Office and marked to the attention of the *Gazette* Office.

OTHER ISSUES OF THE GAZETTE

Special Gazettes are published on urgent matters as required. Officers responsible for arranging the insertion of urgent notices should refer to the *Gazette* Officer on this subject. They are supplied free of charge to subscribers to the General Gazettes or are available separately for purchase from Retail Sales.

Registration Gazettes which are published periodically are available for purchase from Retail Sales.



Control of Roads Act

PROPOSAL TO OPEN ROAD

- I, DAVID JAMES JEFFREY, Delegate of the Surveyor-General, under section 18 of the *Control of Roads Act*:
- (a) give notice of a proposal to open a road through Lots 6645, 5409, 6361 and 5629, Town of Darwin in accordance with Survey Plan No. S2010/164C and as shown on the map in the Schedule; and
- (b) advise the adjoining owner is as follows:
 - (i) Northern Territory Government Crown Land of the NT GPO Box 1680 DARWIN NT 0810

Dated 8th March, 2012.

D. J. JEFFREY Delegate of the Surveyor-General

Notes

Survey Plan No. S2010/164C may be inspected at the office of the Surveyor-General, National Australia Bank House,

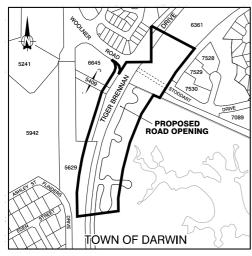
Under section 20 of the *Act*, a person may object to the proposal by serving notice on the Minister.

The notice must:

- (a) be served personally or by post within 28 days from the later of the publication of this notice in the *Gazette* or a local newspaper; and
- (b) state the grounds for objections.

Postal objections may be served on the Minister for Lands and Planning, GPO Box 1680, Darwin NT 0801.

SCHEDULE PROPOSED ROAD OPENING



1/12

Planning Act

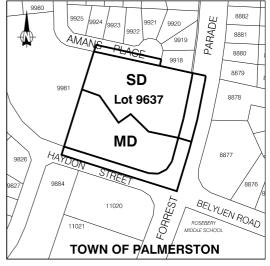
NOTICE OF MAKING OF AMENDMENT TO NT PLANNING SCHEME AMENDMENT №. 215

I, GERALD FRANCIS McCARTHY, the Minister for Lands and Planning, under section 28(1) of the *Planning Act*, give notice that -

- (a) I have, under section 25(2)(a) of the *Act*, amended the NT Planning Scheme by rezoning Lot 9637 Town of Palmerston from Zone CP (Community Purposes) to Zones SD (Single Dwelling Residential) and MD (Multiple Dwelling Residential); and
- (b) copies of the amendment, (Amendment No. 215), are available from the Offices of the Department of Lands and Planning, Ground Floor, 38 Cavenagh Street, Darwin.

Dated 4th March, 2012.

G. F. McCARTHY Minister for Lands and Planning



2/12

Cobourg Peninsula Aboriginal Land, Sanctuary and Marine Park Act

COBOURG PENINSULA SANCTUARY AND MARINE PARK BOARD APPOINTMENT OF MEMBER

I, KARL RIO HAMPTON, Minister for Parks and Wildlife, under section 19(1) of the *Cobourg Peninsula Aboriginal Land, Sanctuary and Marine Park Act*, appoint Greg Allan Williams to be a member of the Cobourg Peninsula Sanctuary and Marine Park Board.

Dated 6th March, 2012.

K. R. HAMPTON Minister for Parks and Wildlife

3/12

Planning Act

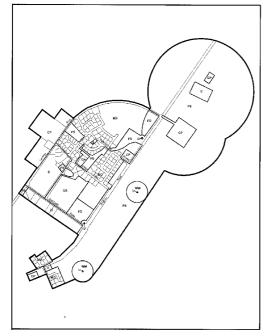
NOTICE OF MAKING OF AMENDMENT TO NT PLANNING SCHEME AMENDMENT No. 214 RAMINGINING LOCALITY

I, GERALD FRANCIS McCARTHY, the Minister for Lands and Planning, under section 28(1) of the *Planning Act*, give notice that -

(a) I have amended the NT Planning Scheme by including an Area Plan and Zoning Map for Raminging in Part 8 of the NT Planing Scheme; and (b) copies of the amendment are available from the Offices of the Department of Lands and Planning, Ground Floor, 38 Cavenagh Street, Darwin.

Dated 4th March, 2012.

G. F. McCARTHY Minister for Lands and Planning



4/12

Volatile Substance Abuse Prevention Act NOTICE OF DECLARATION OF MANAGEMENT AREA WALANGERI LOCALITY

- I, BARBARA ANN PATERSON, Executive Director Health Protection in the Department of Health, as the delegate of the Minister for Health, under section 48(1) of the *Volatile Substance Abuse Prevention Act*, give notice that:
- (a) I have declared the Walangeri locality, comprising the area of land described in Schedule 1 and shown on the map in Schedule 2, to be a management area; and
- (b) the management area is declared to enable a plan to be made for the management of the possession, supply and use of volatile substances in the area; and
- (c) the declaration takes effect on the latest date of publication of this notice in the Gazette.

Dated 10th March, 2012.

B. A. PATERSON Executive Director Health Protection

SCHEDULE 1

VOLATILE SUBSTANCE ABUSE MANAGEMENT AREA WALANGERI LOCALITY

All that parcel of land near Yarralin in the Northern Territory of Australia containing an area of 14950 hectares more or less being the whole of Northern Territory Portion 2719 and including all public roads within the outer boundary of

the said Portion, as more particularly delineated on Survey Plan S84/227 lodged with the Surveyor General, Darwin. **As shown in Map 1 in Schedule 2.**

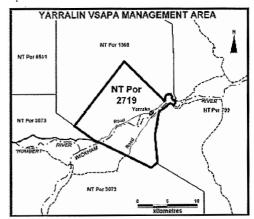
All that parcel of land near Lingara in the Northern Territory of Australia containing an area of 337.8 hectares more or less being the whole of Northern Territory Portion 3524 and including all public roads within the outer boundary of the said Portion, as more particularly delineated on Survey Plans S88/208A and B lodged with the Surveyor General, Darwin. As shown in Map 2 in Schedule 2.

All that parcel of land near Pigeon Hole in the Northern Territory of Australia containing an area of 3135 hectares more or less being the whole of Northern Territory Portion 3732 and including all public roads within the outer boundary of the said Portion, as more particularly delineated on Survey Plans S89/306A to C inclusive lodged with the Surveyor General, Darwin. As shown in Map 3 in Schedule 2.

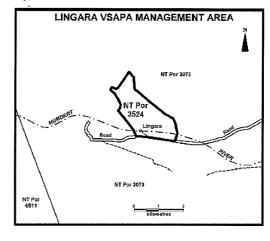
All those parcels of land near Yinguwunarri (Old Top Springs) in the Northern Territory of Australia containing firstly, an area of 202km² more or less being the whole of Northern Territory Portion 1789 and secondly, an area of 2160m² more or less being the whole of Northern Territory Portion 1788 and including all public roads within the outer boundary of the said Portions, as more particularly delineated on Survey Plan CP4366 lodged with the Surveyor General, Darwin. **As shown in Map 4 in Schedule 2.**

SCHEDULE 2

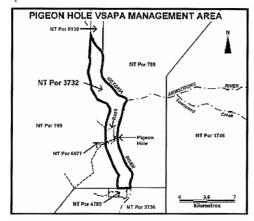
Map 1



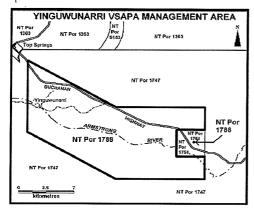
Map 2



Map 3



Map 4



5/12

Volatile Substance Abuse Prevention Act NOTICE OF DECLARATION OF

NOTICE OF DECLARATION OF MANAGEMENT AREA NUMBULWAR LOCALITY

- I, BARBARA ANN PATERSON, Executive Director Health Protection in the Department of Health, as the delegate of the Minister for Health, under section 48(1) of the *Volatile Substance Abuse Prevention Act*, give notice that:
- (a) I have declared the Numbulwar locality, comprising the area of land described in Schedule 1 and shown on the map in Schedule 2, to be a management area; and
- (b) the management area is declared to enable a plan to be made for the management of the possession, supply and use of volatile substances in the area; and
- (c) the declaration takes effect on the latest date of publication of this notice in the Gazette.

Dated 10th March, 2012.

B. A. PATERSON Executive Director Health Protection

SCHEDULE 1

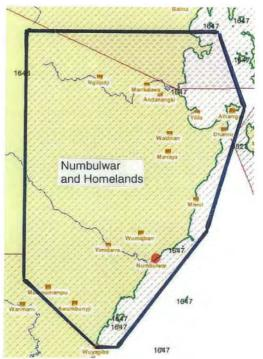
VOLATILE SUBSTANCE ABUSE MANAGEMENT AREA NUMBULWAR LOCALITY

All that parcel of land near Numbulwar in the Northern Territory of Australia being that Part of NT Portion of the Arnhem Land Aboriginal reserve bounded by lines described as follows:

Commencing at the intersection of the meridian of east longitude 135 degrees 14 minutes with the parallel of south latitude 13 degrees 21 minutes 40 seconds; thence easterly by the said latitude to its intersection with the meridian of east longitude 135 degrees 59 minutes 42 seconds; thence southeasterly by a line to the intersection of the meridian of east longitude 136 degrees 5 minutes 51 seconds and the parallel of the south latitude 13 degrees 39 minutes 41 seconds; thence south-westerly by a line to the intersection of the meridian of east longitude 135 degrees 57 minutes 30 seconds and the parallel of the south latitude 14 degrees 9 minutes 10 seconds; thence south-westerly by a line to the intersection of the meridian east longitude 135 degrees 36 minutes 10 seconds and the parallel of south latitude 14 degrees 37 minutes 23 seconds; thence westerly by the said latitude to its intersection with the meridian of east longitude 135 degrees 31 minutes 10 seconds; thence north-westerly by a line to the intersection of the meridian of east longitude 135 degrees 14 minutes and the parallel of the south latitude 14 degrees 21 minutes 1 second; thence northerly by the said longitude to the point of commencement.

As gazetted for the Alcohol Exclusion Zone on 12 October 1979.





6/12

Volatile Substance Abuse Prevention Act

NOTICE OF DECLARATION OF MANAGEMENT AREA MT LIEBIG LOCALITY

I, BARBARA ANN PATERSON, Executive Director Health Protection in the Department of Health, as the delegate of the Minister for Health, under section 48(1) of the *Volatile Substance Abuse Prevention Act*, give notice that:

- (a) I have declared the Mt Liebig locality, comprising the area of land described in Schedule 1 and shown on the map in Schedule 2, to be a management area; and
- (b) the management area is declared to enable a plan to be made for the management of the possession, supply and use of volatile substances in the area; and
- (c) the declaration takes effect on the latest date of publication of this notice in the *Gazette*.

Dated 10th March, 2012.

B. A. PATERSON Executive Director Health Protection

SCHEDULE 1

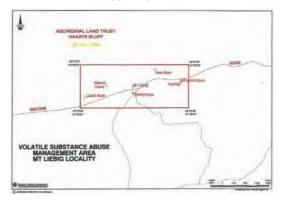
VOLATILE SUBSTANCE ABUSE MANAGEMENT AREA MT LIEBIG LOCALITY

All that parcel of land near Mt Liebig in the Northern Territory of Australia being that Part of NT Portion 1635 (Haasts Bluff Aboriginal Land Trust) bounded by lines described as follows:

Commencing at the intersection of Meridian of East Longitude 131 degrees 05 minutes 07 seconds with Parallel of South Latitude 23 degrees 12 minutes 29 seconds; thence east by the said Parallel to intersect Meridian of East Longitude 131 degrees 26 minutes 35 seconds; thence south by said Meridian to intersect the Parallel of South Latitude 23 degrees 19 minutes 49 seconds; thence west by the said Parallel to the intersection of Meridian of East Longitude 131 degrees 05 minutes 07 seconds; thence north by the said Meridian to the point of commencement, including all public roads within the above described area.

All coordinates quoted being on the Geocentric Datum of Australia 1994.

SCHEDULE 2



7/12

Volatile Substance Abuse Prevention Act

NOTICE OF DECLARATION OF MANAGEMENT AREA GAPUWIYAK LOCALITY

I, BARBARA ANN PATERSON, Executive Director Health Protection in the Department of Health, as the delegate of the Minister for Health, under section 48(1) of the *Volatile Substance Abuse Prevention Act*, give notice that:

- (a) I have declared the Gapuwiyak locality, comprising the area of land described in Schedule 1 and shown on the map in Schedule 2, to be a management area; and
- (b) the management area is declared to enable a plan to be made for the management of the possession, supply and use of volatile substances in the area; and
- (c) the declaration takes effect on the latest date of publication of this notice in the *Gazette*.

Dated 10th March, 2012.

B. A. PATERSON Executive Director Health Protection

SCHEDULE 1

VOLATILE SUBSTANCE ABUSE MANAGEMENT AREA GAPUWIYAK LOCALITY

All that parcel of land near Gapuwiyak in the Northern Territory of Australia bounded by lines described as follows:

Commencing at the intersection of the meridian of East Longitude 135 degrees 6 minutes 40 seconds with the Low Water Mark of the Arafura Sea; thence generally easterly, north-easterly, south-westerly, again north-easterly, southerly and again easterly by the said Low Water Mark and across the mouths of all creeks and rivers contiguous to the sea coast to intersect the meridian of East Longitude 136 degrees 15 minutes; thence south along the said meridian to intersect the Low Water Mark of Blue Mud Bay; thence generally south-westerly, north-westerly, again south-westerly, again northwesterly and again south-westerly by the said Low Water Mark and across the mouths of all creeks and rivers contiguous to the sea coast to intersect the parallel of South Latitude 13 degrees 21 minutes 40 seconds; thence west by the said parallel to a point due south of the intersection of the eastern bank of Annie Creek and the parallel of South Latitude 13 degrees 15 minutes; thence north to the said intersection point on Annie Creek; thence generally northeasterly by the eastern banks of Annie Creek and Goyder River to intersect the meridian of East Longitude 135 degrees 6 minutes 40 seconds; thence north by the said meridian to the point of commencement, all geographical coordinates quoted herein being on the Australian Geodetic Datum 1966 and the position of Low Water Mark described herein being as at Lowest Astronomical Tide.

DLP (Survey) ref L12010/18/12-15

SCHEDULE 2



8/12

Volatile Substance Abuse Prevention Act

NOTICE OF DECLARATION OF MANAGEMENT AREA GALIWINKU LOCALITY

- I, BARBARA ANN PATERSON, Executive Director Health Protection in the Department of Health, as the delegate of the Minister for Health, under section 48(1) of the *Volatile Substance Abuse Prevention Act*, give notice that:
- (a) I have declared the Galiwinku locality, comprising the area of land described in Schedule 1 and shown on the map in Schedule 2, to be a management area; and
- (b) the management area is declared to enable a plan to be made for the management of the possession, supply and use of volatile substances in the area; and
- (c) the declaration takes effect on the latest date of publication of this notice in the *Gazette*.

Dated 10th March, 2012.

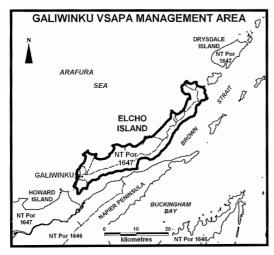
B. A. PATERSON Executive Director Health Protection

SCHEDULE 1

VOLATILE SUBSTANCE ABUSE MANAGEMENT AREA GALIWINKU LOCALITY

All that parcel of land near Galiwinku in the Northern Territory of Australia, being that part of NT Portion 1647 known as Elcho Island and extending to the Low Water Mark of that island.

SCHEDULE 2



9/12

Volatile Substance Abuse Prevention Act

NOTICE OF DECLARATION OF MANAGEMENT AREA YIRKALA LOCALITY

I, BARBARA ANN PATERSON, Executive Director Health Protection in the Department of Health, as the delegate of the Minister for Health, under section 48(1) of the *Volatile Substance Abuse Prevention Act*, give notice that:

- (a) I have declared the Yirrkala locality, comprising the area of land described in Schedule 1 and shown on the map in Schedule 2, to be a management area; and
- (b) the management area is declared to enable a plan to be made for the management of the possession, supply and use of volatile substances in the area; and
- (c) the declaration takes effect on the latest date of publication of this notice in the Gazette.

Dated 10th March, 2012.

B. A. PATERSON Executive Director Health Protection

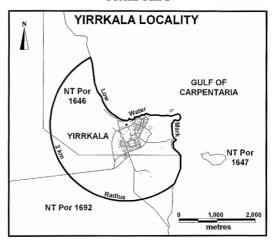
SCHEDULE 1

VOLATILE SUBSTANCE ABUSE MANAGEMENT AREA YIRRKALA LOCALITY

All that area landwards of Low Water Mark near Yirrkala in the Northern Territory of Australia contained within a circle of radius 2 kilometres centred at the intersection of parallel of South Latitude 12 degrees 15 minutes 1 second with the meridian of East Longitude 136 degrees 53 minutes 23 seconds (WGS84).

DPI (Survey) ref L12008/22/68

SCHEDULE 2



10/12

Volatile Substance Abuse Prevention Act

NOTICE OF DECLARATION OF MANAGEMENT AREA GUNBALANYA LOCALITY

- I, BARBARA ANN PATERSON, Executive Director Health Protection in the Department of Health, as the delegate of the Minister for Health, under section 48(1) of the *Volatile Substance Abuse Prevention Act*, give notice that:
- (a) I have declared the Gunbalanya locality, comprising the area of land described in Schedule 1 and shown on the map in Schedule 2, to be a management area; and
- (b) the management area is declared to enable a plan to be made for the management of the possession, supply and use of volatile substances in the area; and

(c) the declaration takes effect on the latest date of publication of this notice in the *Gazette*.

Dated 10th March, 2012.

B. A. PATERSON Executive Director Health Protection

SCHEDULE 1

VOLATILE SUBSTANCE ABUSE MANAGEMENT AREA GUNBALANYA LOCALITY

All that area of land near Gunbalanya (Oenpelli) in the Northern Territory of Australia bounded by lines described as follows:

Commencing at a point on the right bank of the East Alligator River situated at Map Grid of Australia co-ordinate 279780 metres East, 8624100 metres North; thence generally northerly and north-westerly by the said bank to Map Grid of Australia co-ordinate 259318 metres East, 8653153 metres North; thence north-easterly to a point on the Waidaboonar access road situated at Map Grid of Australia co-ordinate 282050 metres East, 8656180 metres North; thence easterly to a point on the centreline of the Murgenella access road situated at Map Grid of Australia co-ordinate 304305 metres East, 8656125 metres north; thence generally southerly by the said centreline to the centreline of the Gunbalanya to Maningrida access road; thence southeasterly to Map Grid of Australia co-ordinate 305276 metres East; 8641462 metres North; thence south-westerly to Map Grid of Australia coordinate 299425 metres East, 8630664 metres North; thence south-westerly to the point of commencement.

DIPE (Survey) ref L12006/10-3/97

SCHEDULE 2



11/12

Volatile Substance Abuse Prevention Act

NOTICE OF DECLARATION OF MANAGEMENT AREA MANINGRIDA LOCALITY

I, BARBARA ANN PATERSON, Executive Director Health Protection in the Department of Health, as the delegate of the Minister for Health, under section 48(1) of the *Volatile Substance Abuse Prevention Act*, give notice that:

- (a) I have declared the Maningrida locality, comprising the area of land described in Schedule 1 and shown on the map in Schedule 2, to be a management area; and
- (b) the management area is declared to enable a plan to be made for the management of the possession, supply and use of volatile substances in the area; and

(c) the declaration takes effect on the latest date of publication of this notice in the Gazette.

Dated 10th March, 2012.

B. A. PATERSON Executive Director Health Protection

SCHEDULE 1

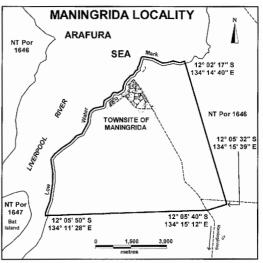
VOLATILE SUBSTANCE ABUSE MANAGEMENT AREA MANINGRIDA LOCALITY

All that area of land near Maningrida in the Northern Territory of Australia bounded by lines described as follows:

Commencing at a point situated at the intersection of parallel of south latitude 12 degrees 5 minutes 40 seconds with meridian of East Longitude 134 degrees 15 minutes 12 seconds being a point on or near the centreline of the main road to Maningrida; thence north-easterly to the intersection of parallel of south latitude 12 degrees 5 minutes 32 seconds with meridian of East Longitude 134 degrees 15 minutes 39 seconds; thence north-westerly by a straight line to a point near the High Water Mark of Arafura Sea at the intersection of parallel of South Latitude 12 degrees 2 minutes 17 seconds with meridian of East Longitude 134 degrees 14 minutes 40 seconds, and its prolongation north-westerly to Low Water Mark; thence generally westerly and south-westerly by the Low Water Marks of Arafura Sea and Liverpool River to the intersection of parallel of South Latitude 12 degrees 5 minutes 50 seconds with meridian of East Longitude 134 degrees 11 minutes 28 seconds; thence easterly to the point of commencement.

DIPE (Survey) ref L12008/22

SCHEDULE 2



12/12

Volatile Substance Abuse Prevention Act

NOTICE OF DECLARATION OF MANAGEMENT AREA IKUNTJI LOCALITY

I, BARBARA ANN PATERSON, Executive Director Health Protection in the Department of Health, as the delegate of the Minister for Health, under section 48(1) of the *Volatile Substance Abuse Prevention Act*, give notice that:

- (a) I have declared the Ikuntji locality, comprising the area of land described in Schedule 1 and shown on the map in Schedule 2, to be a management area; and
- (b) the management area is declared to enable a plan to be made for the management of the possession, supply and use of volatile substances in the area; and
- (c) the declaration takes effect on the latest date of publication of this notice in the *Gazette*.

Dated 10th March, 2012.

B. A. PATERSON Executive Director Health Protection

SCHEDULE 1

VOLATILE SUBSTANCE ABUSE MANAGEMENT AREA IKUNTJI LOCALITY

All that parcel of land near Haasts Bluff in the Northern Territory of Australia being that Part of NT Portion 1635 (Haasts Bluff Aboriginal Land Trust) bounded by lines described as follows:

Commencing at the intersection of Meridian of East Longitude 131 degrees 51 minutes 44.6575 seconds with Parallel of South Latitude 23 degrees 20 minutes 52.4966 seconds; thence east by the said Parallel to intersect Meridian of East Longitude 132 degrees 03 minutes 58.481 seconds the western boundary of NT Portion 719; thence south by the said Meridian to intersect Parallel of South Latitude 23 degrees 29 minutes 57.503 seconds; thence west by the said Parallel to the intersection of Meridian of East Longitude 131 degrees 51 minutes 44.6575 seconds; thence north by the said Meridian to the point of commencement, including all public roads within the above described area.

All coordinates quoted being on the Geocentric Datum of Australia 1994.

SCHEDULE 2



13/12

Volatile Substance Abuse Prevention Act

NOTICE OF DECLARATION OF MANAGEMENT AREA WADEYE LOCALITY

I, BARBARA ANN PATERSON, Executive Director Health Protection in the Department of Health, as the delegate of the Minister for Health, under section 48(1) of the *Volatile Substance Abuse Prevention Act*, give notice that:

- (a) I have declared the Wadeye locality, comprising the area of land described in Schedule 1 and shown on the map in Schedule 2, to be a management area; and
- (b) the management area is declared to enable a plan to be made for the management of the possession, supply and use of volatile substances in the area; and
- (c) the declaration takes effect on the latest date of publication of this notice in the *Gazette*.

Dated 10th March, 2012.

B. A. PATERSON Executive Director Health Protection

SCHEDULE 1

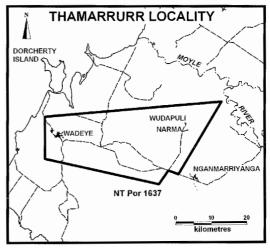
VOLATILE SUBSTANCE ABUSE MANAGEMENT AREA WADEYE LOCALITY

All that parcel of land near Wadeye in the Northern Territory of Australia being that Part of NT Portion 1637 bounded by lines described as follows:

All that area of land in the Thamarrurr Locality in the Northern Territory of Australia bounded by straight lines connecting in succession the WGS84 coordinates listed below:

Point	Degrees of South Latitude	Degrees of East Longitude
1	14°11'41"	129°29'13"
2	14°09'28"	129°56'47"
3	14°20'29"	129°50'03"
4	14°19'55"	129°48'28"
5	14°22'00"	129°46'59"
6	14°18'04"	129°29'13"
1	14°11'41"	120°20'13"

SCHEDULE 2



14/12

Volatile Substance Abuse Prevention Act

NOTICE OF DECLARATION OF MANAGEMENT AREA BESWICK LOCALITY

I, BARBARA ANN PATERSON, Executive Director Health Protection in the Department of Health, as the delegate of the Minister for Health, under section 48(1) of the *Volatile Substance Abuse Prevention Act*, give notice that:

- (a) I have declared the Beswick locality, comprising the area of land described in Schedule 1 and shown on the map in Schedule 2, to be a management area; and
- (b) the management area is declared to enable a plan to be made for the management of the possession, supply and use of volatile substances in the area; and
- (c) the declaration takes effect on the latest date of publication of this notice in the *Gazette*.

Dated 10th March, 2012.

B. A. PATERSON Executive Director Health Protection

SCHEDULE 1

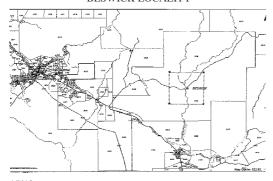
VOLATILE SUBSTANCE ABUSE MANAGEMENT AREA BESWICK LOCALITY

All that area of land near Beswick in the Northern Territory of Australia containing an area of 420 square kilometres more or less and bounded by straight lines connecting in succession the Zone 53 Australian Map Grid coordinates listed below.

Point	Easting (metres)	Northing (metres)
1	286 000	8 400 000
2	307 000	8 400 000
3	307 000	8 380 000
4	286 000	8 380 000
1	286 000	8 400 000

DPI (Survey) Ref: L12006/0010-02/150

SCHEDULE 2 BESWICK LOCALITY



15/12

Volatile Substance Abuse Prevention Act

NOTICE OF DECLARATION OF MANAGEMENT AREA NTARIA LOCALITY

- I, BARBARA ANN PATERSON, Executive Director Health Protection in the Department of Health, as the delegate of the Minister for Health, under section 48(1) of the *Volatile Substance Abuse Prevention Act*, give notice that:
- (a) I have declared the Ntaria locality, comprising the area of land described in Schedule 1 and shown on the map in Schedule 2, to be a management area; and

- (b) the management area is declared to enable a plan to be made for the management of the possession, supply and use of volatile substances in the area; and
- (c) the declaration takes effect on the latest date of publication of this notice in the *Gazette*.

Dated 10th March, 2012.

B. A. PATERSON Executive Director Health Protection

SCHEDULE 1

VOLATILE SUBSTANCE ABUSE MANAGEMENT AREA NTARIA LOCALITY

All that parcel of land near Ntaria in the Northern Territory of Australia being that Part of NT Portion 2079 (Ntaria Aboriginal Land Trust) bounded by lines described as follows:

Commencing at the intersection of Meridian of East Longitude 132 degrees 46 minutes 10 seconds with Parallel of South Latitude 23 degrees 55 minutes 50 seconds; thence east by the said Parallel to intersect Meridian of East Longitude 132 degrees 47 minutes 16 seconds, thence south by the said Meridian to intersect Parallel of South Latitude 23 degrees 56 minutes 51 seconds; thence west by the said Parallel to the intersection of Meridian of East Longitude 132 degrees 46 minutes 10 seconds; thence north by the said Meridian to the point of commencement, including all public roads within the above described area.

All coordinates quoted being on the Geocentric Datum of Australia 1994.

SCHEDULE 2



16/12

Volatile Substance Abuse Prevention Act

NOTICE OF DECLARATION OF MANAGEMENT AREA CENTRAL ARNHEM LOCALITY

- I, BARBARA ANN PATERSON, Executive Director Health Protection in the Department of Health, as the delegate of the Minister for Health, under section 48(1) of the Volatile Substance Abuse Prevention Act, give notice that
- (a) I have declared the Central Arnhem locality, comprising the area of land described in Schedule 1 and shown on the map in Schedule 2, to be a management area; and
- (b) the management area is declared to enable a plan to be made for the management of the possession, supply and use of volatile substances in the area; and

(c) the declaration takes effect on the latest date of publication of this notice in the *Gazette*.

Dated 10th March, 2012.

B. A. PATERSON Executive Director Health Protection

SCHEDULE 1

VOLATILE SUBSTANCE ABUSE MANAGEMENT AREA CENTRAL ARNHEM LOCALITY

All the areas of land near Bulman in the Northern Territory of Australia bounded by straight lines connecting in succession the WGS84 co-ordinates listed below:

Point	Degrees of Latitude	Degrees of Longitude
1	13.112217	133.891667
2	13.112217	134.866667
3	14.000000	134.866667
4	14.000000	134.261667
5	13.808333	134.261667
6	13.808333	133.891667
1	13.112217	133.891667

DIPE (Survey) ref L 12008/22/64

SCHEDULE 2



17/12

Volatile Substance Abuse Prevention Act

NOTICE OF DECLARATION OF MANAGEMENT AREA HOPPY'S CAMP LOCALITY

I, BARBARA ANN PATERSON, Executive Director Health Protection in the Department of Health, as the delegate of the Minister for Health, under section 48(1) of the *Volatile Substance Abuse Prevention Act*, give notice that:

- (a) I have declared the Hoppy's Camp locality, comprising the area of land described in Schedule 1 and shown on the map in Schedule 2, to be a management area; and
- (b) the management area is declared to enable a plan to be made for the management of the possession, supply and use of volatile substances in the area; and
- (c) the declaration takes effect on the latest date of publication of this notice in the Gazette.

Dated 10th March, 2012.

B. A. PATERSON Executive Director Health Protection

SCHEDULE 1

VOLATILE SUBSTANCE ABUSE MANAGEMENT AREA HOPPY'S CAMP LOCALITY

All that parcel of land in Alice Springs in the Northern Territory of Australia being that Part of Lot 1733 bounded by lines described as follows:

Commencing at the northern corner of lot 1733 bounded by lines: 147 degrees 11 minutes 77.195 metres; thence 168 degrees 25 minutes 462.42 meters; thence 184 degrees 42 minutes 40 seconds 152.89 metres; thence 127 degrees 05 minutes 30 seconds 135.29 metres along the eastern boundary of Lot 1733; thence 224 degrees 05 minutes 30 seconds 15.39 metres; thence 256 degrees 35 minutes 30 seconds 63.95 metres; thence 167 degrees 12 minutes 28.055 metres; thence 183 degrees 44 minutes 10 seconds 28.055 metres; thence 200 degrees 16 minutes 30 seconds 28.06 metres to intersect the south western boundary of lot 1733; thence 303 degrees 35 minutes 30 seconds 95.025 metres; thence 319 degrees 04 minutes 10 seconds 97 465 metres; thence 353 degrees 35 minutes 30 seconds 257.095 metres; thence 352 degrees 21 minutes 40 seconds 284.39 metres; thence 16 degrees 23 minutes 40 seconds 204.165 metres along the western boundary of lot 1733 to the point of commencement,

All coordinates quoted being on the Geocentric Datum of Australia 1994.

SCHEDULE 2



18/12

Volatile Substance Abuse Prevention Act

NOTICE OF DECLARATION OF MANAGEMENT AREA JILKMINGGAN LOCALITY

- I, BARBARA ANN PATERSON, Executive Director Health Protection in the Department of Health, as the delegate of the Minister for Health, under section 48(1) of the *Volatile Substance Abuse Prevention Act*, give notice that:
- (a) I have declared the Jilkminggan locality, comprising the area of land described in Schedule 1 and shown on the map in Schedule 2, to be a management area; and
- (b) the management area is declared to enable a plan to be made for the management of the possession, supply and use of volatile substances in the area; and
- (c) the declaration takes effect on the latest date of publication of this notice in the Gazette.

Dated 10th March, 2012.

B. A. PATERSON Executive Director Health Protection

SCHEDULE 1

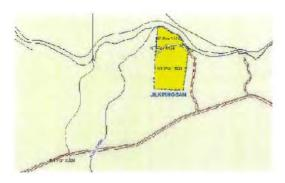
VOLATILE SUBSTANCE ABUSE MANAGEMENT AREA III.KMINGGAN LOCALITY

This Volatile Substance Management Plan relates to the area of land so described:

'Jilkminggan Community Area NT Portion 1508'

All those parcels of land near Elsey Station in the Northern Territory of Australia containing an area of 610.2 ha, more or less being Northern Territory Portion 1508 together with the closed road 100m wide which crosses the said portion, and being more particularly delineated on Survey Plan s74/134 lodged with the Surveyor-General, Darwin.

SCHEDULE 2



19/12

Volatile Substance Abuse Prevention Act

NOTICE OF DECLARATION OF MANAGEMENT AREA PAPUNYA LOCALITY

I, BARBARA ANN PATERSON, Executive Director Health Protection in the Department of Health, as the delegate of the Minister for Health, under section 48(1) of the *Volatile Substance Abuse Prevention Act*, give notice that:

- (a) I have declared the Papunya locality, comprising the area of land described in Schedule 1 and shown on the map in Schedule 2, to be a management area; and
- (b) the management area is declared to enable a plan to be made for the management of the possession, supply and use of volatile substances in the area; and
- (c) the declaration takes effect on the latest date of publication of this notice in the *Gazette*.

Dated 10th March, 2012.

B. A. PATERSON Executive Director Health Protection

SCHEDULE 1

VOLATILE SUBSTANCE ABUSE MANAGEMENT AREA PAPUNYA LOCALITY

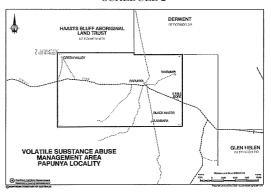
All that parcel of land near Papunya in the Northern Territory of Australia being that Part of NT Portion 1635 (Haasts Bluff Aboriginal Land Trust) bounded by lines described as follows:

Commencing at the intersection of Meridian of East Longitude 131 degrees 43 minutes 44.85 seconds with Parallel of South

Latitude 23 degrees 08 minutes 37.496 seconds; thence east by the said Parallel to intersect Meridian of East Longitude 131 degrees 53 minutes 25.011 seconds, the western boundary of NT Portion 241; thence south by said Meridian to intersect the Parallel of South Latitude 23 degrees 08 minutes 50.273 seconds at the south west corner of NT Portion 241; thence east by the said Parallel to the intersection of Meridian of East Longitude 131 degrees 59 minutes 29.985 seconds; thence south by the said Meridian to intersect Parallel of South Latitude 23 degrees 17 minutes 17.624 seconds; thence west by the said Parallel to the intersection of Meridian of East Longitude 131 degrees 43 minutes 44.85 seconds; thence north by the said Meridian to the point of commencement, including all public roads within the above described area.

All coordinates quoted being on the Geocentric Datum of Australia 1994.

SCHEDULE 2



20/12

Volatile Substance Abuse Prevention Act

NOTICE OF DECLARATION OF MANAGEMENT AREA KINTORE LOCALITY

I, BARBARA ANN PATERSON, Executive Director Health Protection in the Department of Health, as the delegate of the Minister for Health, under section 48(1) of the *Volatile Substance Abuse Prevention Act*, give notice that:

- (a) I have declared the Kintore locality, comprising the area of land described in Schedule 1 and shown on the map in Schedule 2, to be a management area; and
- (b) the management area is declared to enable a plan to be made for the management of the possession, supply and use of volatile substances in the area; and
- (c) the declaration takes effect on the latest date of publication of this notice in the *Gazette*.

Dated 10th March, 2012.

B. A. PATERSON Executive Director Health Protection

SCHEDULE 1

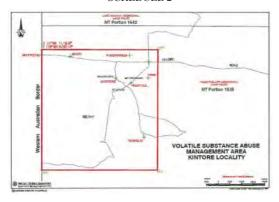
VOLATILE SUBSTANCE ABUSE MANAGEMENT AREA KINTORE LOCALITY

All that parcel of land near Kintore in the Northern Territory of Australia being that Part of NT Portion 1635 (Haasts Bluff Aboriginal Land Trust) bounded by lines described as follows:

Commencing at the intersection of the Western Australia and Northern Territory Border Meridian of East Longitude 129 degrees 00 minutes 02.0512 seconds with Parallel of South Latitude 23 degrees 08 minutes 11.1858 seconds; thence east by the said Parallel to intersect Meridian of East Longitude 129 degrees 36 minutes 34.235 seconds, thence south by the said Meridian to intersect Parallel of South Latitude 23 degrees 43 minutes 30.282 seconds; thence west by the said Parallel to the intersection of Meridian of East Longitude 129 degrees 00 minutes 02.0512 seconds, the Western Australian and Northern Territory Border; thence north by the said Meridian to the point of commencement, including all public roads within the above described area.

All coordinates quoted being on the Geocentric Datum of Australia 1994.

SCHEDULE 2



21/12

Volatile Substance Abuse Prevention Act

NOTICE OF DECLARATION OF MANAGEMENT AREA ALAWA LOCALITY

I, BARBARA ANN PATERSON, Executive Director Health Protection in the Department of Health, as the delegate of the Minister for Health, under section 48(1) of the *Volatile Substance Abuse Prevention Act*, give notice that:

- (a) I have declared the Alawa locality, comprising the area of land described in Schedule 1 and shown on the map in Schedule 2, to be a management area; and
- (b) the management area is declared to enable a plan to be made for the management of the possession, supply and use of volatile substances in the area; and
- (c) the declaration takes effect on the latest date of publication of this notice in the *Gazette*.

Dated 10th March, 2012.

B. A. PATERSON Executive Director Health Protection

SCHEDULE 1

VOLATILE SUBSTANCE ABUSE MANAGEMENT AREA ALAWA LOCALITY

The area of land bounded by straight lines connecting in succession the Geographic and GDA94 Grid Co-ordinates in NT Portion 671 listed below:

ď		۲	λ	J	
N	-	١	V	٧	

133d 51' 36.8" E Long	377 447 metres East
14d 58' 40.5" S Lat	8 343 801 metres North

S-W

133d 51' 35.8" E Long 377 671 metres East 15d 24' 58.3" S Lat 8 295 315 metres North

S-E

134d 28' 52.2" E Long 444 331 metres East 15d 24' 58.1" S Lat 8295 577 metres North

N-E

134d 28' 52.2" E Long 444 216 metres East 14d 58' 40.2" S Lat 8 344 058 metres North

SCHEDULE 2



22/12

Volatile Substance Abuse Prevention Act

NOTICE OF DECLARATION OF MANAGEMENT AREA ALPURRURULAM LOCALITY

I, BARBARA ANN PATERSON, Executive Director Health Protection in the Department of Health, as the delegate of the Minister for Health, under section 48(1) of the *Volatile Substance Abuse Prevention Act*, give notice that:

- (a) I have declared the Alpurrurulam locality, comprising the area of land described in Schedule 1 and shown on the map in Schedule 2, to be a management area; and
- (b) the management area is declared to enable a plan to be made for the management of the possession, supply and use of volatile substances in the area; and
- (c) the declaration takes effect on the latest date of publication of this notice in the *Gazette*.

Dated 10th March, 2012.

B. A. PATERSON Executive Director Health Protection

SCHEDULE 1

VOLATILE SUBSTANCE ABUSE MANAGEMENT AREA ALPURRURULAM (LAKE NASH) LOCALITY

All that parcel of land near Alpurrurulam (Lake Nash) in the Northern Territory of Australia containing an area of 999.9 hectares being designated as NT Portion 1949 (Alpurrurulam Land Aboriginal Corporation) more particularly delineated on Survey Plan S84/014 lodged with the Surveyor General, Darwin.

SCHEDULE 2



23/12

Volatile Substance Abuse Prevention Act

NOTICE OF DECLARATION OF MANAGEMENT AREA KALTUKATJARA LOCALITY

- I, BARBARA ANN PATERSON, Executive Director Health Protection in the Department of Health, as the delegate of the Minister for Health, under section 48(1) of the *Volatile Substance Abuse Prevention Act*, give notice that:
- (a) I have declared the Kaltukatjara locality, comprising the area of land described in Schedule 1 and shown on the map in Schedule 2, to be a management area; and
- (b) the management area is declared to enable a plan to be made for the management of the possession, supply and use of volatile substances in the area; and
- (c) the declaration takes effect on the latest date of publication of this notice in the *Gazette*.

Dated 10th March, 2012.

B. A. PATERSON Executive Director Health Protection

SCHEDULE 1

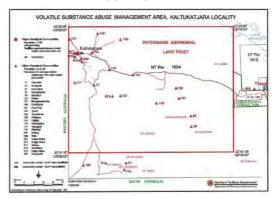
VOLATILE SUBSTANCE ABUSE MANAGEMENT AREA KALTUKATJARA LOCALITY

All that parcel of land near Kaltukatjara in the Northern Territory of Australia being that Part of NT Portion 1634 (Petermann Aboriginal Land Trust) bounded by lines described as follows:

Commencing at the intersection of the Western Australia and Northern Territory Border Meridian of East Longitude 129 degrees 00 minutes 02.0512 seconds with Parallel of South Latitude 24 degrees 39 minutes 26 seconds; thence east by the said Parallel to intersect Meridian of East Longitude 130 degrees 40 minutes 04.68 seconds, thence south by the said Meridian to intersect Parallel of South Latitude 25 degrees 44 minutes 10 seconds; thence west by the said Parallel to the intersection of Meridian of East Longitude 129 degrees 00 minutes 02.0512 seconds, the Western Australian and Northern Territory Border; thence north by the said Meridian to the point of commencement, including all public roads within the above described area.

All coordinates quoted being on the Geocentric Datum of Australia 1994.

SCHEDULE 2



24/12

Volatile Substance Abuse Prevention Act

NOTICE OF DECLARATION OF MANAGEMENT AREA RAMINGINING LOCALITY

I, BARBARA ANN PATERSON, Executive Director Health Protection in the Department of Health, as the delegate of the Minister for Health, under section 48(1) of the *Volatile Substance Abuse Prevention Act*, give notice that:

- (a) I have declared the Ramingining locality, comprising the area of land described in Schedule 1 and shown on the map in Schedule 2, to be a management area; and
- (b) the management area is declared to enable a plan to be made for the management of the possession, supply and use of volatile substances in the area; and
- (c) the declaration takes effect on the latest date of publication of this notice in the *Gazette*.

Dated 10th March, 2012.

B. A. PATERSON Executive Director Health Protection

SCHEDULE 1

VOLATILE SUBSTANCE ABUSE MANAGEMENT AREA RAMINGINING LOCALITY

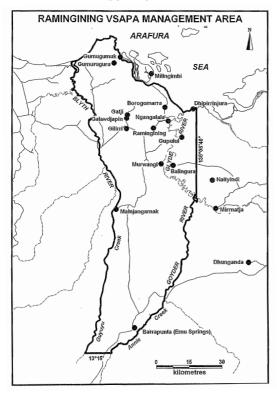
All that parcel of land near Ramingining in the Northern Territory of Australia bounded by lines described as follows:

Commencing at the intersection of the parallel of South Latitude 13 degrees 15 minutes with the western bank of Guyuyu Creek; thence generally northerly by the western banks of the Guyuyu Creek, Blyth River and Low Water Mark of that bank within its tidal reaches to low Water Mark of the Arafura Sea; thence generally north-easterly and south-easterly by the said Low Water Mark and across the mouths of all creeks and rivers contiguous to the sea coast, to intersect meridian of East Longitude 135 degrees 6 minutes 40 seconds; thence south by the said meridian to intersect the eastern bank of the Goyder River; thence generally south-westerly by the eastern banks of Goyder River and Annie Creek to intersect parallel of South Latitude 13 degrees 15

minutes; thence west by the said parallel to the point of commencement, all geographical co-ordinates specified in this schedule being on the Australian Geodetic Datum 1966 and the position of Low Water Mark described herein being as at Lowest Astronomical Tide.

LPE (Survey) ref L12008/22/128.

SCHEDULE 2



25/12

Volatile Substance Abuse Prevention Act

NOTICE OF DECLARATION OF MANAGEMENT AREA YARRENYTY ARLTERE (LARAPINTA VALLEY) LOCALITY

- I, BARBARA ANN PATERSON, Executive Director Health Protection in the Department of Health, as the delegate of the Minister for Health, under section 48(1) of the *Volatile Substance Abuse Prevention Act*, give notice that:
- (a) I have declared the Yarrenyty Arltere (also known as Larapinta Valley) locality, comprising the area of land described in Schedule 1 and shown on the map in Schedule 2, to be a management area; and
- (b) the management area is declared to enable a plan to be made for the management of the possession, supply and use of volatile substances in the area; and
- (c) the declaration takes effect on the latest date of publication of this notice in the *Gazette*.

Dated 10th March, 2012.

B. A. PATERSON Executive Director Health Protection

SCHEDULE 1

VOLATILE SUBSTANCE ABUSE MANAGEMENT AREA LOT 5195 TOWN OF ALICE SPRINGS

All that parcel of land in Alice Springs in the Northern Territory of Australia containing an area of 90.61 hectares being designated as Lot 5195 more particularly delineated on Survey Plan S79/98 lodged with the Surveyor General, Darwin.

SCHEDULE 2



26/12

Medical Services Act

DETERMINATION OF CHARGES FOR MEDICAL SERVICES

- I, KONSTANTINE VATSKALIS, Minister for Health:
- (a) under section 6(2)(b) of the Medical Services Act and with reference to section 43 of the Interpretation Act, revoke the determination of charges for medical services dated 20 September 2011 and published in Gazette No. G40 of 5 October 2011; and
- (b) under section 6(2)(b) of the *Medical Services Act*, determine that the charges to be made for medical services provided under the *Act* are specified in the Fees and Charges Manual published by the Department of Health and available for inspection:
 - (i) on the Department's website at the following address: http://www.health.nt.gov.aulPublications/index.aspx;
 - (ii) at the offices of the Department of Health at the following address:

Health House 87 Mitchell Street DARWIN NT 0800

Dated 13th March, 2012.

K. VATSKALIS Minister for Health

Note

This instrument must be used each time an amendment is made to the Fees and Charges Manual.

27/12

Marine (Examinations and Certificates) Regulations

APPOINTMENT OF EXAMINERS

I, GERALD FRANCIS McCARTHY, Minister for Transport, under regulation 12(1)(a) of the Marine (Examinations and Certificates) Regulations, appoint William Raymond Buckley and Paul Christopher Williams to be examiners.

Dated 6th March, 2012.

G. F. McCARTHY Minister for Transport

28/12

CONTRACTS AWARDED FOR VARIOUS DEPARTMENTS

Reference	Service or Material	Value	Contractor
		\$	
	DEPARTMENT OF BUSINESS AND	EMPLOYM	IENT
Q12-0021	Darwin - Provision of Senior Business Systems Analysis Services	30 000 Public Quotation	Marabou Enterprises Pty Ltd, PARAP, NT
	DEPARTMENT OF CHILDREN A	ND FAMILI	ES
Q12-0041	Darwin - Provision of Learning and Development 6 Months Core Training	193 534 Sole	Australian Childhood Foundation, RINGWOOD, VIC
	DEPARTMENT OF CONSTRUCTION ANI	D INFRAST	RUCTURE
SK5071/12 T11-2030	Katherine - Design and Construct Transportable at Mataranka Parks and Wildlife Depot	156 650 Public Quotation	Fleetwood Pty Ltd, BERRIMAH, NT
SD5288/12 T12-1074	Darwin - Museums and Art Galleries of the Northern Territory (MAGNT) - Cornucopia Museum Cafe - Veranda Repairs and Maintenance	106 712 Public Quotation	Vanguard Homes Pty Ltd, WINNELLIE, NT
SD5293/12 T11-1968	Wanguri School - New Covered Walkway to Early Childhood Building	208 712 Public	Scott Paley Hammet T/as Scott Hammet Building Carpentry, PALMERSTON, NT
T11-1488A	Darwin Region - Maintenance of Urban Road Network Bituminous Surfaces for a Period of 36 Months	758 081 Public (est.)	F and J Bitumen Services, HUMPTY DOO, NT
SD5291/12 T12-1116	Darwin - Construct Disabled Toilet Casuarina Bus Interchange	40 724 Public Quotation	ITN Joinery Cabinet Making and Construction, ALAWA, NT
ST5033/11 T11-1774A	Dripstone Middle School - Assembly Building - Replace Roof	98 478 Exempt	Roofclad Constructions (NT) Pty Ltd, T/as Roofclad Constructions, BERRIMAH, NT
SK5079/12 T11-2005	Katherine Hospital - Supply Delivery Installation and Commissioning of a Water Tank and Variable Speed Pumps	279 610 Public	Scatt's Plumbing Services Pty Ltd, KATHERINE, NT
ST5049/12 T11-1869	Tennant Creek - Maintenance Grading of Wollogorang Road and Various Roads in the Gulf Area for a Period of 36 Months	1 243 918 Public (est.)	Suffren Contracting and Plant Hire Pty Ltd, KATHERINE, NT
ST5048/12 T11-1284	Tennant Creek Region - Hatches Creek - Construct Stock Fence 35km	136 053 Public Quotation	Davrol Rural Management, T/as Hardy Fencing, ALICE SPRINGS, NT
SG5026/12 T11-2044	Gove District Hospital - Services and Ward Buildings - Replacement of Three (3) x Industrial Washing Machines and One (1) x Medical Equipment Sterilser - Includes Supply, Delivery, Installation and Commissioning.	318 183 Public	Morningside Electrical Contractors and Consultants Pty Ltd, NHULUNBUY, NT
T11-2065	Katherine - Giles Street - Full Internal Repaint to Parks and Wildlife Offices	54 648 Public Quotation	R and K Constructions Pty Ltd, CASUARINA, NT
	DEPARTMENT OF EDUCATION A	ND TRAIN	ING
SK5068/12 D12-0006	Consultancy - Registration of the Department of Education and Training as a Registered Training Organisation (RTO) in Accordance with ASQA	328 900 Public	John Price and Associates Pty Ltd, CAMP HILL, QLD

Reference	Service or Material	Value \$	Contractor
D12-0007	Darwin - Panel Contract for the Development of Online Material to Support ePathways Projects for a Period of 12 Months	750 000 Public (est.)	Colour Jungle, FRESHWATER, NSW Blackpixel Pty Ltd, MONA VALE, NSW
	DEPARTMENT OF HEA	LTH	
Q11-0628	Alice Springs Hospital - Supply Delivery and Installation of One (1) Giraffe Omnibed	68 192 Sole	Fusion Healthcare Pty Ltd, HENLEY BEACH, SA
A11-0093	Alice Springs, Darwin - Supply and Delivery of Consumables to Suit i-STAT and DCA Point of Care Pathology Analysers for a Period of 36 Months	1 024 147 Public (est.)	Siemens Ltd, BAYSWATER, VIC Abbott Point Care Australia,
			LANE COVE, NSW
12-0116	Alice Springs Hospital Operating Theatre ENT Department - Supply and Delivery of Four (4) Hopkins Telescopes and Sterilizing Containers	19 154 Quotation	Karl Storz Endoscopy Australia Pty Ltd, LANE COVE, NSW
12-0118	Alice Hospital Operating Theatre - ENT Department - Supply and Delivery of ENT Ear Surgery Instruments	16 960 Quotation	Karl Storz Endoscopy, LANE COVE, NSW
1	DEPARTMENT OF HOUSING, LOCAL GOVERNME	ENT AND RI	EGIONAL SERVICES
A11-0076	Alice Springs - Supply and Installation of Ceramic Floor Tiling to Territory Housing at Santa Teresa Community	697 152 Public	Ingkerreke Outstations Resource Services, T/as Ingerreke Commercial, ALICE SPRINGS, NT
	DEPARTMENT OF LANDS AND	PLANNING	\mathfrak{F}
Q12-0016	Katherine - Low Level Nature Park - Provision of Ground Maintenance Services for a Period of 36 Month	75 600 s Public Quotation (est.)	Compass Cleaning and Ground Maintenance Pty Ltd, KATHERINE, NT
D11-0373	Darwin - Consultancy - Middle Arm Industrial and Weddell - Jenkins Road Transmission Water Main Design and Documentation	305 784 Public	South Pacificsands Pty Ltd, T/as Flanagan Consulting Group, DARWIN, NT
12-0198	Darwin - Supply of Field Enclosures for GNSS Equipment and Scientific Devices	42 975 Quotation	B and R Enclosures Pty Ltd, HEATHWOOD, QLD
12-0199	Darwin - Supply of Batteries for GNSS Base Stations	19 668 Quotation	Battery Specialists, BERRIMAH, NT
D	DEPARTMENT OF NATURAL RESOURCES, ENVIRO	ONMENT, T	HE ARTS AND SPORT
12-0057	Darwin - Provision of Statistical Review of Darwin Harbour Water Quality Data	33 000 Quotation	CSIRO, CLEVELAND, QLD
11-0653	Darwin - Water Resources Technical Staff Competency Program	61 952 Quotation	Envirotech Monitoring, BERRIMAH, NT
Q12-0065	Darwin - Consultancy - Rapid Creek Flood Study	120 000 Sole	Sinclair Knight Merz, PARAP, NT
	NT ELECTORAL COMMI	ISSION	
Q11-0696	All Centres - Provision of Light Aircraft Charter Services	117 300 Public Quotation	Caper Pty Ltd, CASUARINA, NT
	POWER AND WATE	R	
PWC11-273	Northern Region - Galiwinku - Supply of Itron Smart Water Meters	85 368 Sole	Actaris Pty Ltd, REGENCY PARK, SA

Reference	Service or Material	Value	Contractor
		\$	
OED01756-015	Darwin - Weddell Power Station - Unit 2 - Installation of Generator PD Monitoring Equipment	18 579 Quotation	Machine Monitor Pty Ltd, BELMONT, NSW
OED01756-016	Darwin - Supply and Delivery of Ultratev Plus Kits	52 734 Quotation	EA Technology Pty Ltd, FORTITUDE VALLEY, QLD
OED01756-017	Channel Island Power Station - Supply and Delivery of Circuit Breaker Remote Racking Equipment	69 416 Quotation	Arc Flash Solutions, ORANGE, NSW
OED01756-029	Channel Island Power Station - Provision of Dresser Rand Field Service Representative	21 619 Quotation	Dresser-Rand Asia Pacific, OAKLEIGH, VIC
	TOURISM NT		
Q11-0355	International - SOUTH EAST ASIA, SINGAPORE AND MALAYSIA - Provision of Public Relations and/or Trade Marketing Representation Services for	120 000 Public Quotation	T/PR Singapore, SINGAPORE, SINGAPORE
	a Period of 12 Months	Quotation	Pacific Leisure Marketing Pte Ltd, SINGAPORE, SINGAPORE
29/12			

NORTHERN TERRITORY GOVERNMENT PRINTING OFFICE

GENERAL GAZETTE PUBLICATIONS FOR 2012

Gazette	Publication	Closing
Number	Date	Date
—G1	4 January	28 December
—G2	11 January	4 January
—G3	18 January	—11 January
—G4	25 January	18 January
—G5	1 February	— 25 January —
— G6 —	8 February	1 February
	15 February	8 February
— G8	22 February	15 February
	29 February	22 February
G10	7 March	29 February
G11	14 March 21 March	7 March 14 March
G12 G13	28 March	21 March
G13 G14	4 April	28 March
G14	11 April	4 April
G16	18 April	11 April
G17	25 April	18 April
G18	2 May	26 April
G19	9 May	2 May
G20	16 May	9 May
G21	23 May	16 May
G22	30 June	23 May
G23	6 June	30 June
G24	13 June	6 June
G25	20 June	13 June
G26	27 June	20 June
G27	4 July	27 June
G28 G29	11 July 18 July	4 July 11 July
G29 G30	25 July	18 July
G30	1 August	25 July
G32	8 August	1 August
G33	15 August	8 August
G34	22 August	15 August
G35	29 August	22 August
G36	5 September	29 August
G37	12 September	5 September
G38	19 September	12 September
G39	26 September	19 September
G40	3 October	26 September
G41	10 October	3 October
G42	17 October	10 October
G43 G44	24 October 31 October	17 October 24 October
G44 G45	7 November	31 October
G45 G46	14 November	7 November
G47	21 November	14 November
G48	28 November	21 November
G49	5 December	28 November
G50	12 December	5 December
G51	19 December	12 December

General *Gazette* publications for 2012 will be on **Wednesday's**, with the closing date for notices being the previous **Wednesday at 4.00pm.**

Notices not received by the closing time will be held over until the next issue.

All notices for publications must have a covering note with Telephone, Facsimile Number and any special requirements required.

Further information may be obtained from the *Gazette* Officer on:-

Telephone: **8999 4005** Facsimile: **8999 4037**

Email: ray.ellen@nt.gov.au

scott.sekulich@nt.gov.au

When Emailing notices they should be sent to the two above mail addresses also a faxed copy is needed for confirmation.

For all Subscription Enquiries:

Telephone: **8999 4031** Facsimile: **8999 4001**

NT PUBLIC HOLIDAYS 2012

2 January	New Years Day
26 January	Australia Day
6 April	Good Friday
7 April	Easter Saturday
9 April	Easter Monday
25 April	Anzac Day
7 May	May Day
11 June	Queen's Birthday
29 June	Borroloola Show Day
6 July	Alice Springs Show Day
13 July	Tennant Creek Show Day
20 July	Katherine Show Day
27 July	Darwin Show Day
6 August	Picnic Day
25 December	Christmas Day
26 December	Boxing Day