

# THE SOUTH AUSTRALIAN GOVERNMENT GAZETTE

## PUBLISHED BY AUTHORITY

ALL PUBLIC ACTS appearing in this GAZETTE are to be considered official, and obeyed as such

ADELAIDE, THURSDAY, 1 MAY 2003

## CONTENTS

	Page
Appointments	1828
Corporations and District Councils—Notices	
Development Act 1993—Notice	
Fisheries Act 1982—Notices	1831
Geographical Names Act 1991-Notices	1832
Harbors and Navigation Act 1993-Notices	
Housing Improvement Act 1940-Notices	
Land and Business (Sale and Conveyancing) Act 1994-	
Notice	1837
Liquor Licensing Act 1997—Notices	1837
Mining Act 1971—Notices	1842
National Electricity (South Australia) Act 1996-Notice	
Petroleum Act 2000—Notice	
PROCLAMATIONS	
National Parks and Wildlife Act 1972	1847
Youth Court Act 1993	
REGULATIONS	
Liquor Licensing Act 1997 (No. 44 of 2003)	1849
Public and Environmental Health Act 1987	
(No. 45 of 2003)	1850
Roads (Opening and Closing) Act 1991-Notice	
Transport, Department of-Notices to Mariners	1845
Unclaimed Moneys Act 1891-Notices	
Water Mains and Sewers-Mains Laid, Replaced, Etc	
Water Resources Act 1997—Notice	
Witness Protection Act 1996-Notice	1846

## **GOVERNMENT GAZETTE NOTICES**

ALL poundkeepers' and private advertisements forwarded for publication in the South Australian Government Gazette must be PAID FOR PRIOR TO INSERTION; and all notices, from whatever source, should be legibly written on one side of the paper only and sent to Government Publishing SA so as to be received no later than 4 p.m. on the Tuesday preceding the day of publication. Phone 8207 1045 or Fax 8207 1040. E-mail: governmentgazette@saugov.sa.gov.au. Send as attachments in Word format and please confirm your transmission with a faxed copy of your document, including the date the notice is to be published and to whom the notice will be charged.

Department of the Premier and Cabinet Adelaide, 1 May 2003

HER Excellency the Governor in Executive Council has been pleased to appoint Cathy Helen Deland, Clive William Kitchin and Paul Marvin Foley as Deputy State Coroners, pursuant to section 8 of the Coroners Act 1975.

By command,

J. W. WEATHERILL, for Premier

ATTG 0091/03CS

Department of the Premier and Cabinet Adelaide, 1 May 2003

HER Excellency the Governor in Executive Council has been pleased to authorise the Magistrates listed to issue recognition certificates, pursuant to section 7 of the Sexual Reasignment Act 1988:

Cathy Helen Deland (Stipendiary Magistrate) Clive William Kitchin (Stipendiary Magistrate) Paul Marvin Foley (Stipendiary Magistrate)

By command,

J. W. WEATHERILL, for Premier

ATTG 0090/03CS

Department of the Premier and Cabinet Adelaide, 1 May 2003

HER Excellency the Governor in Executive Council has been pleased to appoint the persons listed as Justices of the Peace for South Australia, pursuant to section 4 of the Justices of the Peace Act 1991:

Kerri Lee Bolt Roberto Bruno Denis Olley Crisp Heather Anne Gordon Lynne Harris Kylie Jane Heneker Michael James McKenzie Susan Robin Regan Janelle Kaye Tucker Ian Patrick Ward

By command,

J. W. WEATHERILL, for Premier

ATTG 0039/03CS

# DEVELOPMENT ACT 1993, SECTION 29 (2) (b) (ii): AMENDMENT TO CITY OF MOUNT GAMBIER DEVELOPMENT PLAN

Preamble

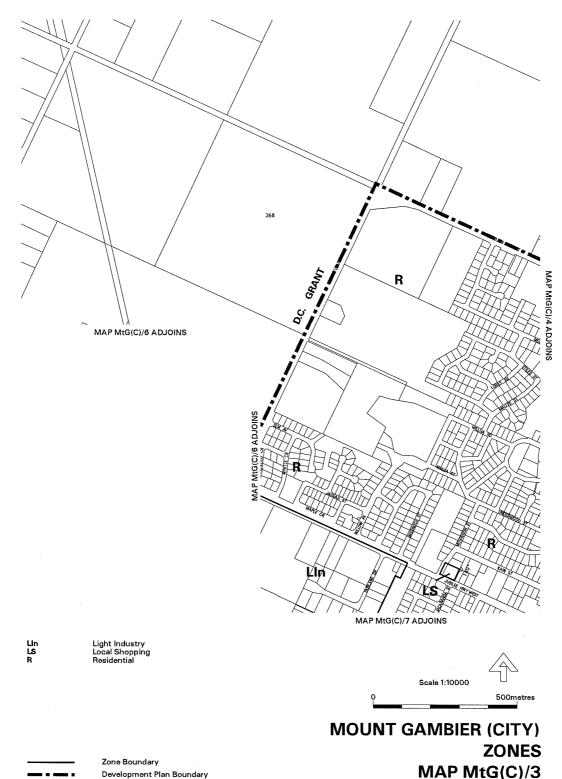
It is necessary to amend the Mount Gambier (City) Development Plan consolidated on 10 April 2003.

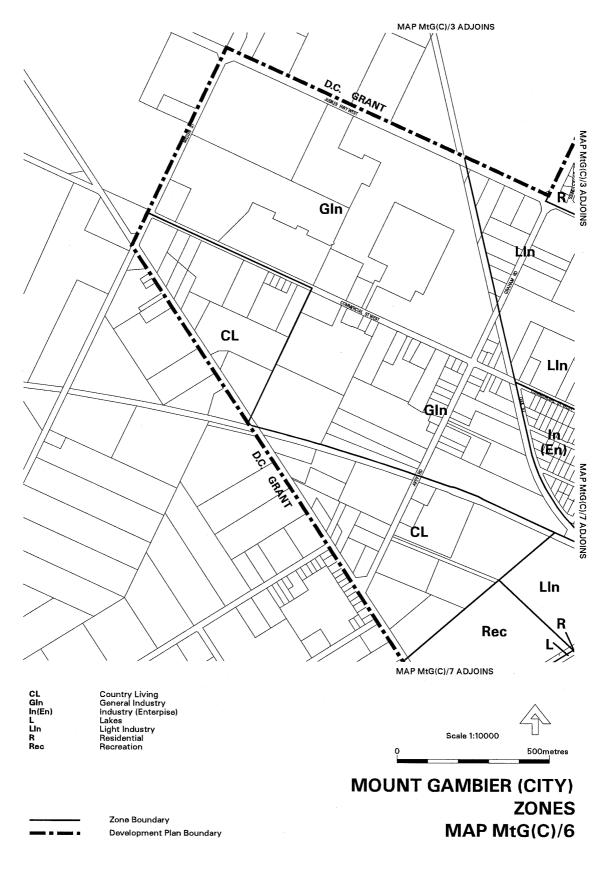
NOTICE

PURSUANT to section 29 (2) (*b*) (ii) of the Development Act 1993, I, Jay Weatherill, being the Minister administering the Act, amend the Mount Gambier (City) Development Plan consolidated on 10 April 2003 as follows:

Delete maps MtG(C)/3 and 6 dated 10 April 2003 and insert the contents of Attachment A.

ATTACHMENT A





Dated 1 May 2003.

J. WEATHERILL, Minister for Urban Development and Planning

PLN 99/0368

## FISHERIES ACT 1982: SECTION 59

TAKE notice that pursuant to section 59 of the Fisheries Act 1982, the Director of Fisheries is exempted from the provision of subregulations 6 (2) and 6 (3) and paragraph 5 (*a*) (iv) of the Scheme of Management (Miscellaneous Fishery) Regulations 2000 (the Scheme), insofar as the Director may grant a total of three additional licences in the fishery, to Russell Woodward, Bevan Mills and Stephen Rufus (as Chief Executive of the Kingston District Council) without making a call for applications in respect of the licences in accordance with the competitive tender procedure prescribed in the Scheme, subject to the conditions set out in the Schedule.

#### SCHEDULE

1. A licence may only be granted to allow the taking of beachcast seagrass and macroalgae wrack.

2. The Director must be satisfied that it would not be detrimental to the living resources of the waters of the fishery, as provided in paragraph 6 (2) (a) of the Scheme.

Dated 17 April 2003.

P. HOLLOWAY, Minister for Agriculture, Food and Fisheries

## FISHERIES ACT 1982: SECTION 59

TAKE notice that pursuant to section 59 of the Fisheries Act 1982, Anthony D. Sullivan (the 'exemption holder'), c/o P.O. Box 172, Kent Town, S.A. 5071, is exempt from the provisions of section 34 of the Fisheries Act 1982, but only insofar as the exemption holder may use a maximum of 100 fish traps to take western king prawn (*Penaeus latisulcatus*) for the purposes of trade or business from the waters described in Schedule 1 (the 'exempted activity'), subject to the conditions set out in Schedule 2, from the date of gazettal of this notice until 31 December 2003, unless this notice is varied or revoked earlier.

#### SCHEDULE 1

The waters east of longitude 137°E, excluding the waters of the Gulf St Vincent, Spencer Gulf and West Coast prawn fisheries.

#### SCHEDULE 2

1. All fish other than western king prawn (*Penaeus latisulcatus*) that are taken in the course of this exempted activity must be returned to the water immediately.

2. Each trap must be marked with a buoy that has a tag with the name and address of the exemption holder attached to the buoy.

3. The trap must not exceed the maximum dimension of 980 mm x 770 mm x 295 mm, with a mesh of not less than 45 mm x 45 mm and a maximum of 2 entrances and 2 escape gaps.

4. The exemption holder must allow an officer of PIRSA Fisheries or nominee to be present on board the vessel at any time during the exempted activity.

5. The exemption holder shall notify the PIRSA Fisheries Compliance Unit on 1800 065 522 at least 12 hours prior to conducting the exempted activity with the following information:

- details of the boat that will be used to engage in the exempted activity;
- the intended area of conducting the exempted activity; and
- the intended place and time of launching and retrieval of the nominated boat for that day.

6. The exemption holder must provide a report in writing detailing the daily catch of western king prawn taken pursuant to this notice and any other species taken in the traps to the Director of Fisheries, (Attention Roger Hill, P.O. Box 282, Port Adelaide, S.A. 5015) within 14 days of the end of each calendar month.

7. While engaged in the exempted activity the exemption holder must have in their possession a copy of this notice. Such notice must be produced to a PIRSA Fisheries Compliance Officer if such an officer requests that it be produced.

8. The exemption holder must not contravene or fail to comply with the Fisheries Act 1982, or any Regulation made under that Act, except where specifically exempted by this notice. Dated 24 April 2003.

W. ZACHARIN, Director of Fisheries

## FISHERIES ACT 1982: SECTION 43

TAKE note that the notice number P014/03 made under section 43 of the Fisheries Act 1982, and published in the *South Australian Government Gazette*, page 1351, dated 7 April 2003 being the fourth notice on that page, referring to the Spencer Gulf prawn fishery, is hereby revoked from 2359 hours on 29 April 2003.

Dated 30 April 2003.

R009-03

M. NOBES, Principal Fisheries Manager

## FISHERIES ACT 1982: SECTION 43

TAKE notice that it is hereby declared that it shall be unlawful for any person to engage in the class of fishing activity specified in Schedule 1 during the periods specified in Schedule 2.

#### SCHEDULE 1

The act of taking or the act preparatory to or involved in the taking of western king prawn (*Penaeus latisulcatus*) in waters of Spencer Gulf north of the line commencing at position latitude 33°34.00'S, longitude 137°15.00'E, then to position latitude 33°37.00'S, longitude 137°33.00'E, then to position latitude 33°37.00'S, longitude 137°43.00'E, then to position latitude 33°46.00'S, longitude 137°44.00'E.

#### SCHEDULE 2

2359 hours on 29 April 2003 to 0630 hours on 2 May 2003.

Dated 30 April 2003.

M. NOBES, Principal Fisheries Manager

M. NOBES, Principal Fisheries Manager

P018/03

#### FISHERIES ACT 1982: SECTION 43

TAKE notice that it is hereby declared that it shall be unlawful for any person to engage in the class of fishing activity specified in Schedule 1 during the periods specified in Schedule 2.

#### SCHEDULE 1

The act of taking or the act preparatory to or involved in the taking of western king prawn (*Penaeus latisulcatus*) in waters of Spencer Gulf north of the line commencing at position latitude 33°34.50'S, longitude 137°15.00'E, then to position latitude 33°37.00'S, longitude 137°33.00'E, then to position latitude 33°46.00'S, longitude 137°44.00'E.

#### SCHEDULE 2

1830 hours on 2 May 2003 to 0630 hours on 4 May 2003.

Dated 30 April 2003.

P019/03

## FISHERIES ACT 1982: SECTION 43

TAKE notice that it is hereby declared that it shall be unlawful for any person to engage in the class of fishing activity specified in Schedule 1 during the periods specified in Schedule 2

#### SCHEDULE 1

The act of taking or the act preparatory to or involved in the taking of western king prawn (*Penaeus latisulcatus*) in waters of Spencer Gulf within the area commencing at position latitude 33°41.00'S, longitude 137°08.00'E, then to position latitude longitude 137°18.00'E, then to position 33°51.00′S, latitude 137°09.00'E, then to position 137°12.00'E, then to position 33°55.00'S, longitude latitude 33°59.00'S, longitude latitude 34°15.00'S, longitude 136°56.00'E, then to position latitude 136°46.00'E, then to position latitude 34°15.00'S, longitude 136°46.00'E, then to position latitude 34°06.00'S, longitude 33°56.00'S, longitude 136°34.00'E.

#### SCHEDULE 2

2359 hours on 29 April 2003 to 0630 hours on 8 May 2003. Dated 30 April 2003.

M. NOBES, Principal Fisheries Manager

P020/03

#### FISHERIES ACT 1982: SECTION 43

TAKE notice that it is hereby declared that it shall be unlawful for any person to engage in the class of fishing activity specified in Schedule 1 during the periods specified in Schedule 2.

SCHEDULE 1

The act of taking or the act preparatory to or involved in the taking of western king prawn (Penaeus latisulcatus) in waters of Spencer Gulf within the area commencing at position latitude 34°19.00'S, longitude 137°30.00'E, then to position latitude 34°19.00'S, longitude 137°20.00'E, then to position latitude 34°23.00'S, longitude 137°15.00'E, then to position latitude 34°54.00'S, longitude 137°15.00'E.

#### SCHEDULE 2

2359 hours on 29 April 2003 to 0630 hours on 8 May 2003. Dated 30 April 2003.

M. NOBES, Principal Fisheries Manager

P021/03

## FISHERIES ACT 1982: SECTION 43

TAKE notice that it is hereby declared that it shall be unlawful for any person to engage in the class of fishing activity specified in Schedule 1 during the periods specified in Schedule 2.

#### SCHEDULE 1

The act of taking or the act preparatory to or involved in the taking of western king prawn (Penaeus latisulcatus) in all waters of Spencer Gulf.

## SCHEDULE 2

From 0630 hours to 1830 hours from 30 April 2003 to 7 May 2003

Dated 30 April 2003.

M. NOBES, Principal Fisheries Manager

## P022/03

## FISHERIES ACT 1982: SECTION 43

TAKE notice that it is hereby declared that it shall be unlawful for any person to engage in the class of fishing activity specified in Schedule 1 during the periods specified in Schedule 2.

SCHEDULE 1

The act of taking or the act preparatory to or involved in the taking of western king prawn (Penaeus latisulcatus) in all waters of Spencer Gulf.

## SCHEDULE 2

From 0630 hours on 8 May 2003 to 2359 hours on 31 December 2003.

Dated 30 April 2003.

M. NOBES, Principal Fisheries Manager

P023/03

## GEOGRAPHICAL NAMES ACT 1991

## Notice to Assign Boundaries and Names to Place

## CORRIGENDUM

IN the Government Gazette of 27 March 2003, page 1184 fifth notice appearing, the declared Rack Plan 844 should have been shown as Rack Plan 847.

Dated 24 April 2003.

P. M. KENTISH, Surveyor-General, Department for Administrative and Information Services

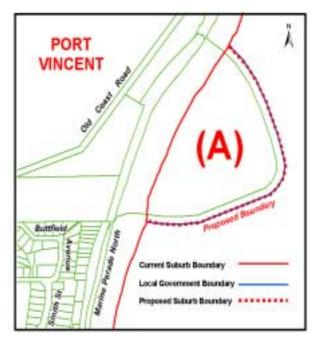
04/0201

## GEOGRAPHICAL NAMES ACT 1991

#### Notice to Alter the Boundary of a Suburb

NOTICE is hereby given pursuant to section 11B (4) of the Geographical Names Act 1991 that I, PETER MACLAREN KENTISH, Surveyor-General and Delegate appointed by Jay Weatherill, Minister for Administrative Services, Minister of the Crown to whom the administration of the Geographical Names Act 1991 is committed DO HEREBY extend the suburb boundary of PORT VINCENT to include the area marked (A) as shown on the plan below.

THE PLAN



Dated 24 April 2003.

P. M. KENTISH, Surveyor-General, Department for Administrative and Information Services

DAIS 22-413/03/0001

## HARBORS AND NAVIGATION ACT 1993

Determination of the State Crewing Committee

THE following determination made on 27 March 2003, by the State Crewing Committee is published pursuant to part 6, section 45 of the Harbors and Navigation Act 1993.

M. WRIGHT, Minister for Transport

TSA V20695

## HARBORS AND NAVIGATION ACT 1993

Determination of the State Crewing Committee in respect of the M.V. 'Destiny Lady'

THE following determination is made by the State Crewing Committee pursuant to part 6, section 45 of the Harbors and Navigation Act 1993 in respect of the *Destiny Lady* whilst operating within 30 nautical miles of the coast of South Australia. *Minimum Complement* 

Two persons-Master and GP (General Purpose Person).

#### Minimum Qualifications of Crew

Master—Certificate of Competency as Master Class 5.

GP—General purpose person, an able bodied person not less than 16 years of age with not less than 3 months experience and has successfully completed an approved Occupational Health and Safety at Sea course.

Note: Either the Master or GP must possess a Certificate of Competency as Marine Engine Driver Grade III.

CAPT. C. KAVINA, Presiding Member, State Crewing Committee

## HARBORS AND NAVIGATION ACT 1993

Determination of the State Crewing Committee

THE following determination made on 27 March 2003, by the State Crewing Committee is published pursuant to part 6, section 45 of the Harbors and Navigation Act 1993.

M. WRIGHT, Minister for Transport

TSA V11072

## HARBORS AND NAVIGATION ACT 1993

Determination of the State Crewing Committee in respect of the P.S. 'Murray Princess'

THE following determination is made by the State Crewing Committee pursuant to part 6, section 45 of the Harbors and Navigation Act 1993 in respect of the *Murray Princess* whilst operating within the River Murray of South Australia not below Wellington.

## Minimum Complement

Up to 50 Passengers

Five persons—Master, Mate, Engineer and 2 GPs (General Purpose Person)

From 51 to 100 Passengers

Six persons—Master, Mate, Engineer and 3 GPs (General Purpose Person)

From 101 to 128 Passengers

Seven persons—Master, Mate, Engineer and 4 GPs (General Purpose Person)

Minimum Qualifications of Crew

Master-Certificate of Competency as Master Class 4 RMIW.

Mate-Certificate of Competency as Master Class 5 RMIW.

Engineer—Certificate of Competency as Marine Engine Driver Grade 1.

GP—General purpose person, an able bodied person not less than 16 years of age with not less than 3 months experience and has successfully completed an approved Occupational Health and Safety at Sea course.

> CAPT. C. KAVINA, Presiding Member, State Crewing Committee

## HARBORS AND NAVIGATION ACT 1993

Determination of the State Crewing Committee

THE following determination made on 28 March 2003, by the State Crewing Committee is published pursuant to part 6, section 45 of the Harbors and Navigation Act 1993.

M. WRIGHT, Minister for Transport

TSA V28364

#### HARBORS AND NAVIGATION ACT 1993

Determination of the State Crewing Committee in respect of the M.V. 'Outlaw'

THE following determination is made by the State Crewing Committee pursuant to part 6, section 45 of the Harbors and Navigation Act 1993 in respect of the *Outlaw* whilst operating within the following limits:

#### **Operational Limits**

1. Within Partially Smooth Waters limits of South Australia as per Schedule 1 of the Harbors and Navigation Act 1993.

2. Within 15 nautical miles of the coast of South Australia.

Minimum Complement

One person-Master

#### Minimum Qualifications of Crew

Master—Certificate of Competency as Coxswain and has successfully completed approved Occupational Health and Safety at Sea and Restricted Radiotelephony courses.

> CAPT. C. KAVINA, Presiding Member, State Crewing Committee

## HARBORS AND NAVIGATION ACT 1993

Determination of the State Crewing Committee

THE following determination made on 27 March 2003, by the State Crewing Committee is published pursuant to part 6, section 45 of the Harbors and Navigation Act 1993.

M. WRIGHT, Minister for Transport

#### TSA V11037

## HARBORS AND NAVIGATION ACT 1993

Determination of the State Crewing Committee in respect of the P.S. 'Proud Mary'

THE following determination is made by the State Crewing Committee pursuant to part 6, section 45 of the Harbors and Navigation Act 1993 in respect of the *Proud Mary* whilst operating within the River Murray of South Australia not below Wellington.

## Minimum Complement

Up to 50 Passengers

Three persons-Master, Engineer and GP (General Purpose Person)

51 to 100 Passengers

Four persons-Master, Engineer and 2 GPs (General Purpose Person)

## Minimum Qualifications of Crew

Master-Certificate of Competency as Master 4 RMIW.

Engineer-Certificate of Competency as Marine Engine Driver Grade II.

GP--General purpose person, an able bodied person not less than 16 years of age with not less than 3 months experience and has successfully completed an approved Occupational Health and Safety at Sea course.

> CAPT. C. KAVINA, Presiding Member, State Crewing Committee

## HARBORS AND NAVIGATION ACT 1993

Determination of the State Crewing Committee

THE following determination made on 27 March 2003, by the State Crewing Committee is published pursuant to part 6, section 45 of the Harbors and Navigation Act 1993.

M. WRIGHT, Minister for Transport

TSA V11162

## HARBORS AND NAVIGATION ACT 1993

Determination of the State Crewing Committee in respect of the M.V. 'Sea Horse

THE following determination is made by the State Crewing Committee pursuant to part 6, section 45 of the Harbors and Navigation Act 1993 in respect of the Sea Horse whilst operating within the following limits:

#### **Operational Limits**

1. Within Partially Smooth Waters limits of South Australia as per Schedule 1 of the Harbors and Navigation Act 1993.

2. Within 15 nautical miles of the coast of South Australia.

3. Within 30 nautical miles of the coast of South Australia.

#### Minimum Complement

Limit 1, 2 and 3-Passenger and Fishing Charter Operations

2 Persons—Master and GP (General Purpose Person)

Limit 1, 2 and 3-Dive Charter Operations

2 Persons-Master and GP (General Purpose Person)

## Minimum Qualifications of Crew

Master-Certificate of Competency as Master Class 5

GP-General purpose person, an able bodied person not less than 16 years of age with not less than 3 months experience and has successfully completed an approved Occupational Health and Safety at Sea course.

Note: In all limits, either the Master or GP must possess a Certificate of Competency as Marine Engine Driver Grade III.

> CAPT. C. KAVINA, Presiding Member, State Crewing Committee

## HARBORS AND NAVIGATION ACT 1993

Determination of the State Crewing Committee

THE following determination made on 27 March 2003, by the State Crewing Committee is published pursuant to part 6, section 45 of the Harbors and Navigation Act 1993.

TSA V28386

#### HARBORS AND NAVIGATION ACT 1993

Determination of the State Crewing Committee in respect of the M.V. 'Sea Ranger

THE following determination is made by the State Crewing Committee pursuant to part 6, section 45 of the Harbors and Navigation Act 1993 in respect of the *Sea Ranger* whilst operating within 15 nautical miles of the coast of South Australia.

Minimum Complement

Passenger and Fishing Charter Operations

Less than 12 hours duration

One person-Master

Greater than 12 hours duration

Two persons—Master and GP (General Purpose Person)

Dive Charter Operations

Two persons-Master and GP (General Purpose Person)

Minimum Qualifications of Crew

Master-Certificate of Competency as Coxswain and has successfully completed approved Occupational Health and Safety at Sea and Restricted Radiotelephony courses.

GP-General purpose person, an able bodied person not less than 16 years of age with not less than 3 months experience and has successfully completed an approved Occupational Health & Safety at Sea course.

> CAPT. C. KAVINA, Presiding Member, State **Crewing Committee**

## HARBORS AND NAVIGATION ACT 1993

ERRATUM

Determination of State Crewing Committee in respect of the M.V. 'Protector

IN notice appearing in Government Gazette of 29 August 2002 at page 3216, in respect of the vessel *Protector*, delete all contents in Minimum complement and replace with the following:

Limit 1.—One person—Master.

Limit 2.-Two persons-Master and GP (General Purpose Person).

Limit 3.-Two persons-Master and GP (General Purpose Person).

Also, in Minimum Qualifications of Crew delete 1. Coxswainand has successfully completed Occupational Health and Safety and Restricted Radiotelephony Courses, 2. Coxswain and GP (General Purpose Person) and 3. Certificate of Competency as Master Class V and replace with:

Limit 1. and 2. Master-Certificate of Competency as Coxswain and has successfully completed Occupation Health and Safety at Sea and Restricted Radiotelephony courses

Limit 3. Master-Certificate of Competency as Master Class 5.

#### HARBORS AND NAVIGATION ACT 1993

#### ERRATUM

Determination of State Crewing Committee in respect of the S.Y. 'Temptation'

IN notice appearing in Government Gazette of 13 February 2003 at page 558, in respect of the vessel Temptation, delete Limit 1. Three persons—Master and 2 GPs (General Purpose Person) and replace with the following:

Limit 1. Two persons-Master and GP (General Purpose Person).

M. WRIGHT, Minister for Transport

## HOUSING IMPROVEMENT ACT 1940

WHEREAS by notice published in the *Government Gazette* on the dates mentioned in the following table the South Australian Housing Trust did declare the houses described in the said table to be substandard for the purposes of Part 7 of the Housing Improvement Act 1940, and whereas the South Australian Housing Trust is satisfied that each of the houses described hereunder has ceased to be substandard, notice is hereby given that, in exercise of the powers conferred by the said Part, the South Australian Housing Trust does hereby revoke the said declaration in respect of each house.

Address of House	Allotment, Section, etc.	<u>Certificate</u> Volume	e of Title Folio	Date and page of Government Gazette in which notice declaring house to be substandard published
35 Hurtle Square, Adelaide	Allotment 666 in Filed Plan 182318, Hundred of Adelaide	5856	49	17.6.71, page 2934
27 Sturt Road, Bedford Park	Allotment 137 in Deposited Plan 3608, Hundred of Adelaide	5664	777	29.1.98, page 342
27 Kentish Road, Elizabeth Downs	Allotment 52 in Deposited Plan 7078, Hundred of Munno Para	5264	980	24.10.02, page 3892
160 Mead Street, Largs Bay	Allotment 25 in Filed Plan 25221, Hundred of Port Adelaide	5399	214	7.11.74, page 3054
25 Bonney Street, Meningie	Allotment 168 in Filed Plan 207598, Hundred of Bonney	5692	63	24.7.97, page 198
Section 1154, Government Road (also known as North Terrace), Moonta Bay	Section 1154, Hundred of Wallaroo	5216	279	23.12.93, page 3049
Lot 1, Chapman Road, Port Lincoln	Allotment 1 in Filed Plan 131675, Hundred of Lincoln	5240	430	19.12.02, page 4771
1 Marlin Road, Port Noarlunga	Allotment 33 in Deposited Plan 4756, Hundred of Willunga	5650	840	7.7.94, page 21
Flat 1/12 Palm Avenue, Royal Park	Allotment 60 in Filed Plan 116672, Hundred of Yatala	5217	964	30.3.95, page 1141
Flat 2/12 Palm Avenue, Royal Park	Allotment 60 in Filed Plan 116672, Hundred of Yatala	5217	964	30.3.95, page 1141
Flat 3/12 Palm Avenue, Royal Park	Allotment 60 in Filed Plan 116672, Hundred of Yatala	5217	964	30.3.95, page 1141
66 Nelson Street, Stepney	Allotment 65 in Filed Plan 134916, Hundred of Adelaide	5799	117	14.11.89, page 1505
47 Ilford Street, Vale Park	Allotment 57 in Filed Plan 127691, Hundred of Yatala	5787	268	29.6.95, page 3061
Permanent Caravan and Annex located at Unit 2/Site 22, the Vines Caravan Park, Sir James Hardy Way, Woodcroft	Allotment comprising pieces 2, 3 and 4 in Deposited Plan 35834, Hundred of Noarlunga	5240	217	26.9.02, page 3466
Deted at Adalatida 1 Mars 2002		M Dou		

Dated at Adelaide, 1 May 2003.

M. DOWNIE, General Manager, Housing Trust

-

## HOUSING IMPROVEMENT ACT 1940

NOTICE is hereby given that the South Australian Housing Trust in the exercise of the powers conferred by the Housing Improvement Act 1940, does hereby declare the houses described in the table hereunder to be substandard for the purposes of Part 7 of the Housing Improvement Act 1940.

No. of House and Street	Locality	Allotment, Section, etc.	Certificate Volume	<u>of Title</u> Folio
188-190 Sturt Street	Adelaide	Allotment 2 in Filed Plan 14111, Hundred of Adelaide	5853	516
9 Lelant Street	Burra	Allotment 374 in Filed Plan 186886, Hundred of Kooringa	5819	217
2 Short Street	Gawler East	Allotment 6 in Filed Plan 143360, Hundred of Nuriootpa	5264	340
480 Seaview Road	Henley Beach	Allotment 207 in Filed Plan 13, Hundred of Yatala	5782	893
35 Holden Street	Hindmarsh	Allotment 6 in Filed Plan 121415, Hundred of Yatala	5218	556
9 Russell Street	Kadina	Allotment 15 in Filed Plan 102780, Hundred of Wallaroo	5124	364
116 Wandearah Road	Port Pirie South	Allotment 112 in Deposited Plan 4261, Hundred of Pirie	5706	838
Lot 9, Bentley Road	Uleybury (also known as Yattalunga)	Allotment 9 in Deposited Plan 15956, Hundred of Munno Para	5705	698
Dated at Adelaide, 1 May 2003.		M. DOWNIE, General	Manager, Ho	using Trust

## HOUSING IMPROVEMENT ACT 1940

WHEREAS by notice published in the *Government Gazette* on the dates mentioned in the following table the South Australian Housing Trust did declare the houses described in the said table to be substandard for the purposes of Part 7 of the Housing Improvement Act 1940, the South Australian Housing Trust in the exercise of the powers conferred by the said Part, does hereby fix as the maximum rental per week which shall be payable subject to section 55 of the Residential Tenancies Act 1995, in respect of each house described in the following table the amount shown in the said table opposite the description of such house and this notice shall come into force on the date of this publication in the *Gazette*.

Address of House	Allotment, Section, etc.	Certificate Volume	<u>of Title</u> Folio	Date and page of Government Gazette in which notice declaring house to be substandard published	Maximum rental per week payable in respect of each house \$
25 Worsnop Avenue, Adelaide	Lot 8, Primary Community Strata Plan 21566, Hundred	5889	818	30.5.91, page 1742	170.00
36 Gillerton Terrace, Edithburgh	of Adelaide Allotment 4 in Deposited Plan 853, Hundred of Melville	5347	963	27.2.03, page 793	110.00
32 Morris Street, Evandale	Allotment 35 in Filed Plan 135186, Hundred of Adelaide	5774	444	27.4.78, page 1515	90.00
78 Barker Avenue, Flinders Park	Allotment 721 in Deposited Plan 3961, Hundred of Yatala	5716	717	6.2.03, page 468	90.00
7 South Terrace (also known as 1 Whittaker Street) Kapunda	Allotment 87 in Deposited Plan 18978, Hundred of Kapunda	5449	422	6.2.03, page 468	137.00
19 White Street, Kapunda	Allotment 260 in Filed Plan 176332, Hundred of Kapunda	5824	168	30.7.81, page 347	130.00
59 Hopetoun Avenue, Kilburn	Allotment 130 in Deposited Plan 1515, Hundred of Yatala	5417	392	30.3.95, page 1141	130.00
Lot 32, Dalkeith Road, Kudla	Allotment 32 in Deposited Plan 4975, Hundred of Munno Para	5623	761	6.2.03, page 468	110.00
2 Keys Road, Lower Mitcham	Allotment 61 in Deposited Plan 3337, Hundred of Adelaide	5738	826	6.2.03, page 468	177.00
8 Ellis Street, Magill	Allotment 14 in Deposited Plan 1270, Hundred of Adelaide	5130	325	24.8.95, page 508	180.00
14 Noble Street, Ovingham	Allotment 39 in Filed Plan 122086, Hundred of Yatala	5327	895	29.10.92, page 1439	100.00
186 Grand Junction Road, Pennington	Allotment 98 in Deposited Plan 3310, Hundred of Yatala	5280	21	5.3.92, page 632	100.00
26 Wright Street, Peterborough	Allotment 450 in Deposited Plan 3873, Hundred of Yongala	5715	647	6.2.03, page 468	80.00
Section 538 (Mount Arden Station) Quorn	Allotments 114, 115, 116, 117, 118 and 119, Hundred of Pichi Richi	5650	919	6.2.03, page 468	40.00
83 Russell Street, Rosewater	Allotment 28 in Deposited Plan 961, Hundred of Yatala	5259	416	30.3.95, page 1141	160.00
26 Belvidere Road, Saddleworth	Allotment 10 in Deposited Plan 225, Hundred of Saddleworth	5397	7	6.2.03, page 468	87.00
42 Virginia Road, Salisbury North	Allotment 34 in Deposited Plan 7215, Hundred of Munno Para	5589	277	19.12.02, page 4771	104.00
52 Vincent Road, Smithfield Plains	Allotment 6 in Deposited Plan 50860, Hundred of Munno Para	5849	375	6.2.03, page 468	87.00
9 Hughes Street, Unley	Allotment 194 in Filed Plan 12870, Hundred of Adelaide	5230	890	27.2.03, page 793	160.00
26 Irwin Street, Wallaroo	Allotment 101 in Deposited Plan 79, Hundred of Wallaroo	5241	389	29.3.01, page 1477	120.00
Dated at Adelaide, 1 May 2003.				M. DOWNIE, General Mana	ger, Housing Trust

# LAND AND BUSINESS (SALE AND CONVEYANCING) ACT 1994

#### Exemption

TAKE notice that, pursuant to section 23 (3) of the Land and Business (Sale and Conveyancing) Act 1994, I, Michael John Atkinson, Minister for Consumer Affairs, do hereby exempt the persons named in Schedule 1 from the application of section 23 (2) of the Act in relation to the purchase of the land specified in Schedule 2.

#### SCHEDULE 1

Gaye Milchard and Murray John Story, officers/employees of Sexton & Glover Real Estate Pty Ltd.

#### SCHEDULE 2

The whole of the land described in certificate of title register book volume 5883, folio 330, situated at Lot 406, Waterford Avenue, Mount Barker, S.A. 5251.

Dated 1 May 2003.

Signed for and on behalf of the Minister for Consumer Affairs by the Commissioner for Consumer Affairs:

M. BODYCOAT, Commissioner

#### LIQUOR LICENSING ACT 1997

## Notice of Application

NOTICE is hereby given, pursuant to section 52 (2) (b) of the Liquor Licensing Act 1997, that Parndana Sports Club Inc. has applied to the Licensing Authority for an Extended Trading Authorisation in respect of premises situated at Parndana Oval, Parndana, S.A. 5220 and known as Parndana Sports Club.

The application has been set down for hearing on 23 May 2003 at 9 a.m.

#### Condition

The following licence condition is sought:

Saturday: Midnight to 2 a.m. the following day.

Any person may object to the application by lodging a notice of objection in the prescribed form with the Licensing Authority, and serving a copy of the notice on the applicant at the applicant's address given above, at least seven days before the hearing date.

Plans in respect of the premises the subject of the application are open to public inspection without fee at the Office of the Liquor and Gaming Commissioner, 9th Floor, East Wing, 50 Grenfell Street, Adelaide, S.A. 5000.

Dated 23 April 2003.

Applicant

## LIQUOR LICENSING ACT 1997

## Notice of Application

NOTICE is hereby given, pursuant to section 52 (2) (b) of the Liquor Licensing Act 1997, that Scaglione Holdings Pty Ltd, c/o Piper Alderman, 167 Flinders Street, Adelaide, S.A. 5000 has applied to the Liquor and Gaming Commissioner for the transfer of a Hotel Licence and Gaming Machine Licence in respect of premises situated at 244 Main North Road, Clare, S.A. 5453 and known as Clare Hotel.

The application has been set down for hearing on 23 May 2003 at 11 a.m.

Any person may object to the application by lodging a notice of objection in the prescribed form with the Licensing Authority, and serving a copy of the notice on the applicant at the applicant's address given above, at least seven days before the hearing date.

Plans in respect of the premises the subject of the application are open to public inspection without fee at the Office of the Liquor and Gaming Commissioner, 9th Floor, East Wing, 50 Grenfell Street, Adelaide, S.A. 5000.

Dated 22 April 2003.

Applicant

NOTICE is hereby given, pursuant to section 52 (2) (b) of the Liquor Licensing Act 1997, that Paul Robert Sommerville has applied to the Licensing Authority for the transfer of a Hotel Licence in respect of premises situated at 1 Bruce Street, Eudunda, S.A. 5374 and known as Light Hotel.

The application has been set down for hearing on 26 May 2003 at 11 a.m.

Any person may object to the application by lodging a notice of objection in the prescribed form with the Licensing Authority, and serving a copy of the notice on the applicant at the applicant's address given above, at least seven days before the hearing date.

Plans in respect of the premises the subject of the application are open to public inspection without fee at the Office of the Liquor and Gaming Commissioner, 9th Floor, East Wing, 50 Grenfell Street, Adelaide, S.A. 5000.

Dated 22 April 2003.

Applicant

## LIQUOR LICENSING ACT 1997

## Notice of Application

NOTICE is hereby given, pursuant to section 52 (2) (b) of the Liquor Licensing Act 1997, that The Greek Pty Ltd has applied to the Licensing Authority for the transfer of a Restaurant Licence in respect of premises situated at 27 Leigh Street, Adelaide, S.A. 5000 and known as Rigoni's Bistro Restaurant.

The application has been set down for hearing on 27 May 2003 at 9 a.m.

Any person may object to the application by lodging a notice of objection in the prescribed form with the Licensing Authority, and serving a copy of the notice on the applicant at the applicant's address given above, at least seven days before the hearing date.

Plans in respect of the premises the subject of the application are open to public inspection without fee at the Office of the Liquor and Gaming Commissioner, 9th Floor, East Wing, 50 Grenfell Street, Adelaide, S.A. 5000.

Dated 23 April 2003.

Applicant

## LIQUOR LICENSING ACT 1997

## Notice of Application

NOTICE is hereby given, pursuant to section 52 (2) (b) of the Liquor Licensing Act 1997, that Teng Bo Li and Li Zhang, c/o Claudia Cream of Claudia Cream and Co., Solicitors have applied to the Licensing Authority for the transfer of a Restaurant Licence in respect of premises situated at Lot 92, Main Street, Hahndorf, S.A. 5245 and known as Gourmet House Chinese Restaurant.

The application has been set down for hearing on 27 May 2003 at 11 a.m.

Any person may object to the application by lodging a notice of objection in the prescribed form with the Licensing Authority, and serving a copy of the notice on the applicants at the applicants' address given above, at least seven days before the hearing date.

Plans in respect of the premises the subject of the application are open to public inspection without fee at the Office of the Liquor and Gaming Commissioner, 9th Floor, East Wing, 50 Grenfell Street, Adelaide, S.A. 5000.

Dated 23 April 2003.

Applicants

## LIQUOR LICENSING ACT 1997

## Notice of Application

NOTICE is hereby given, pursuant to section 52 (2) (*b*) of the Liquor Licensing Act 1997, that Cesar Coelho has applied to the Licensing Authority for a Restaurant Licence in respect of premises situated at Hub Drive, Aberfoyle Park, S.A. 5159 and known as Hub Pizza Bar and Cafe.

The application has been set down for hearing on 30 May 2003 at 9 a.m.

#### **Conditions**

The following licence conditions are sought:

Extended Trading Authorisation:

Monday to Saturday: Midnight to 2 a.m. the following day. Sunday: 8 a.m. to 7 p.m. and 8 p.m. to midnight.

Approval pursuant to section 34 (1) (c) to serve liquor without a meal to a person seated at a table.

Any person may object to the application by lodging a notice of objection in the prescribed form with the Licensing Authority, and serving a copy of the notice on the applicant at the applicant's address given above, at least seven days before the hearing date.

Plans in respect of the premises the subject of the application are open to public inspection without fee at the Office of the Liquor and Gaming Commissioner, 9th Floor, East Wing, 50 Grenfell Street, Adelaide, S.A. 5000.

Dated 28 April 2003.

Applicant

## LIQUOR LICENSING ACT 1997

## Notice of Application

NOTICE is hereby given, pursuant to section 52 (2) (b) of the Liquor Licensing Act 1997, that Arista Markou has applied to the Licensing Authority for a Special Circumstances Licence in respect of premises situated at 4 Tarcowie Street, Kilkenny, S.A. 5009 and to be known as Gourmet Plus.

The application has been set down for hearing on 30 May 2003 at 9 a.m.

#### Condition

The following licence condition is sought:

To authorise the sale of liquor on the licensed premises at any time for consumption at a place other than the licensed premises, provided that such consumption is only by a person (other than a minor) with or ancillary to food provided by the licensee.

Any person may object to the application by lodging a notice of objection in the prescribed form with the Licensing Authority, and serving a copy of the notice on the applicant at the applicant's address given above, at least seven days before the hearing date.

Plans in respect of the premises the subject of the application are open to public inspection without fee at the Office of the Liquor and Gaming Commissioner, 9th Floor, East Wing, 50 Grenfell Street, Adelaide, S.A. 5000.

Dated 24 April 2003.

Applicant

## LIQUOR LICENSING ACT 1997

## Notice of Application

NOTICE is hereby given, pursuant to section 52 (2) (b) of the Liquor Licensing Act 1997, that Shirley Smith has applied to the Licensing Authority for a Producer's Licence in respect of premises situated at RSD 461, Braeside Road, Finniss, S.A. 5255 and to be known as Two Dragons Vineyard.

The application has been set down for hearing on 30 May 2003 at 9 a.m.

Any person may object to the application by lodging a notice of objection in the prescribed form with the Licensing Authority, and serving a copy of the notice on the applicant at the applicant's address given above, at least seven days before the hearing date.

Plans in respect of the premises the subject of the application are open to public inspection without fee at the Office of the Liquor and Gaming Commissioner, 9th Floor, East Wing, 50 Grenfell Street, Adelaide, S.A. 5000.

Dated 24 April 2003.

Applicant

#### LIQUOR LICENSING ACT 1997

## Notice of Application

NOTICE is hereby given, pursuant to section 52 (2) (b) of the Liquor Licensing Act 1997, that Doc It Pty Ltd, c/o Foreman Legal, has applied to the Licensing Authority for a Restaurant Licence in respect of the premises situated at corner Hindmarsh and Government Roads, Victor Harbor and known as Bayview Restaurant.

The application has been set down for hearing on 30 May 2003 at 9 a.m.

## Conditions

The following licence conditions are sought:

Authority for the licensee to sell liquor on any day except Good Friday and Christmas Day for consumption on the licensed premises by persons seated at a table or attending a function at which food is provided.

Any person may object to the application by lodging a notice of objection in the prescribed form with the Licensing Authority, and serving a copy of the notice on the applicant at the applicant's address given above, at least seven days before the hearing date.

Plans in respect of the premises the subject of the application are open to public inspection without fee at the Office of the Liquor and Gaming Commissioner, 9th Floor, East Wing, 50 Grenfell Street, Adelaide, S.A. 5000.

Dated 24 April 2003.

Applicant

## LIQUOR LICENSING ACT 1997

## Notice of Application

NOTICE is hereby given, pursuant to section 52 (2) (*b*) of the Liquor Licensing Act 1997, that Andrew and Jane Comas have applied to the Licensing Authority for a Restaurant Licence in respect of premises situated at 114 Main Road, McLaren Vale, S.A. 5171 and to be known as McLaren Vale Continental Deli & Cafe.

The application has been set down for hearing on 30 May 2003 at 9 a.m.

Any person may object to the application by lodging a notice of objection in the prescribed form with the Licensing Authority, and serving a copy of the notice on the applicants at the applicants' address given above, at least seven days before the hearing date.

Plans in respect of the premises the subject of the application are open to public inspection without fee at the Office of the Liquor and Gaming Commissioner, 9th Floor, East Wing, 50 Grenfell Street, Adelaide, S.A. 5000.

Dated 24 April 2003.

Applicants

uiu Lie t's

. ..

## LIQUOR LICENSING ACT 1997

#### Notice of Application

NOTICE is hereby given, pursuant to section 52 (2) (*b*) of the Liquor Licensing Act 1997, that Wong Ping Chinese Restaurants Pty Ltd has applied to the Licensing Authority for the removal of a Restaurant Licence from Shop 11-12 Hub Shopping Centre to Lot 147, Hub Drive, Aberfoyle Park and known as Double Dragon.

The application has been set down for hearing on 30 May 2003 at 9 a.m.

#### Conditions

The following licence conditions are sought:

The following hours are sought for the Extended Trading Authorisation:

Monday to Saturday: Midnight to 3 a.m. the following day. Sunday: 8 a.m. to 11 a.m. and 8 p.m. to 3 a.m. the following day.

The removal of conditions 2 and 3 from the licence:

- (2) Service of liquor to patrons in the restaurant will be by waiter or waitress service.
- (3) The licence does not authorise patrons to obtain or purchase their liquor from the servery bar.

#### Entertainment Consent is sought.

Any person may object to the application by lodging a notice of objection in the prescribed form with the Licensing Authority, and serving a copy of the notice on the applicant at the applicant's address given above, at least seven days before the hearing date.

Plans in respect of the premises the subject of the application are open to public inspection without fee at the Office of the Liquor and Gaming Commissioner, 9th Floor, East Wing, 50 Grenfell Street, Adelaide, S.A. 5000.

Dated 28 April 2003.

Applicant

## LIQUOR LICENSING ACT 1997

## Notice of Application

NOTICE is hereby given, pursuant to section 52 (2) (*b*) of the Liquor Licensing Act 1997, that Norma Nominees Pty Ltd has applied to the Licensing Authority for the variation of Conditions of the Entertainment Consent in respect of premises situated at Greenhill Road, Uraidla, S.A. 5142 and known as Uraidla Hotel.

The application has been set down for hearing on 30 May 2003 at 9 a.m.

## Conditions

The following licence conditions are sought:

It is intended to engage artists to provide low key folk and blues type music in the area shown on the plan held at the Liquor and Gaming Commission as area 3 (front bar). The licensee will not engage any heavy metal or disco style bands.

Any person may object to the application by lodging a notice of objection in the prescribed form with the Licensing Authority, and serving a copy of the notice on the applicant at the applicant's address given above, at least seven days before the hearing date. Plans in respect of the premises the subject of the application are open to public inspection without fee at the Office of the Liquor and Gaming Commissioner, 9th Floor, East Wing, 50 Grenfell Street, Adelaide, S.A. 5000.

Dated 24 April 2003.

Applicant

## LIQUOR LICENSING ACT 1997

#### Notice of Application

NOTICE is hereby given, pursuant to section 52 (2) (b) of the Liquor Licensing Act 1997, that the North Pines Redbacks Football and Sporting Club Inc. has applied to the Licensing Authority for a redefinition of the Entertainment Consent in accordance with plans lodged with the Licensing Authority and an Extended Trading Authorisation in respect of premises situated at Andrew Smith Drive Reserve, Parafield Gardens, S.A. 5107 and known as North Pines Redbacks Football & Sporting.

The application has been set down for hearing on 30 May 2003 at 9 a.m.

Any person may object to the application by lodging a notice of objection in the prescribed form with the Licensing Authority, and serving a copy of the notice on the applicant at the applicant's address given above, at least seven days before the hearing date.

Plans in respect of the premises the subject of the application are open to public inspection without fee at the Office of the Liquor and Gaming Commissioner, 9th Floor, East Wing, 50 Grenfell Street, Adelaide, S.A. 5000.

Dated 24 April 2003.

Applicant

## LIQUOR LICENSING ACT 1997

Notice of Application

NOTICE is hereby given, pursuant to section 52 (2) (b) of the Liquor Licensing Act 1997, that Rikichi Pty Ltd (ACN 104 393 320), Level 3, 97 Pirie Street, Adelaide, S.A. 5000 has applied to the Licensing Authority for the transfer of a Restaurant Licence in respect of premises situated at 562 Magill Road, Magill, S.A. 5072 and known as Zen Chinese Restaurant.

The application has been set down for hearing on 2 June 2003 at 9.30 a.m.

Any person may object to the application by lodging a notice of objection in the prescribed form with the Licensing Authority, and serving a copy of the notice on the applicant at the applicant's address given above, at least seven days before the hearing date.

Plans in respect of the premises the subject of the application are open to public inspection without fee at the Office of the Liquor and Gaming Commissioner, 9th Floor, East Wing, 50 Grenfell Street, Adelaide, S.A. 5000.

Dated 23 April 2003.

Applicant

## GOVERNMENT GAZETTE ADVERTISEMENT RATES

## To apply from 1 July 2002

## \$

Agents, Ceasing to Act as	34.10
Associations: Incorporation Intention of Incorporation Transfer of Properties	17.40 43.00 43.00
Attorney, Appointment of	34.10
Bailiff's Sale	43.00
Cemetery Curator Appointed	25.50
Companies:	
Alteration to Constitution Capital, Increase or Decrease of Ceasing to Carry on Business Declaration of Dividend Incorporation Lost Share Certificates:	34.10 43.00 25.50 25.50 34.10
First Name	25.50
Each Subsequent Name	8.75
Meeting Final Meeting Final Regarding Liquidator's Report on Conduct of Winding Up (equivalent to 'Final Meeting')	28.75
First Name	34.10
Each Subsequent Name	8.75
Notices: Call Change of Name Creditors Creditors Compromise of Arrangement Creditors (extraordinary resolution that 'the Com- pany be wound up voluntarily and that a liquidator	43.00 17.40 34.10 34.10
be appointed')	43.00
Release of Liquidator—Application—Large Ad —Release Granted	68.00 43.00
Receiver and Manager Appointed	39.75
Receiver and Manager Ceasing to Act	34.10
Restored Name	32.25
Petition to Supreme Court for Winding Up Summons in Action	59.50 51.00
Order of Supreme Court for Winding Up Action	34.10
Order of Supreme Court for Winding Up Action Register of Interests—Section 84 (1) Exempt	77.00
Removal of Office	17.40
Proof of Debts	34.10
Sales of Shares and Forfeiture	34.10
Estates: Assigned Deceased Persons—Notice to Creditors, etc Each Subsequent Name Deceased Persons—Closed Estates Each Subsequent Estate Probate, Selling of	25.50 43.00 8.75 25.50 1.10 34.10
Public Trustee, each Estate	8.75

	\$
Firms: Ceasing to Carry on Business (each insertion) Discontinuance Place of Business	22.70 22.70
Land—Real Property Act: Intention to Sell, Notice of Lost Certificate of Title Notices Cancellation, Notice of (Strata Plan)	
Mortgages: Caveat Lodgment Discharge of Foreclosures Transfer of Sublet.	17.40 18.30 17.40 17.40 8.75
Leases—Application for Transfer (2 insertions) each	8.75
Lost Treasury Receipts (3 insertions) each	25.50
Licensing	51.00
Municipal or District Councils: Annual Financial Statement—Forms 1 and 2 Electricity Supply—Forms 19 and 20 Default in Payment of Rates: First Name	341.00 68.00
Each Subsequent Name	8.75
Noxious Trade	25.50
Partnership, Dissolution of	
Petitions (small)	17.40
Registered Building Societies (from Registrar- General)	17.40
Register of Unclaimed Moneys—First Name Each Subsequent Name	25.50 8.75
Registers of Members—Three pages and over: Rate per page (in 8pt) Rate per page (in 6pt)	218.00 288.00
Sale of Land by Public Auction	43.50
Advertisements	2.40
Advertisements, other than those listed are charged at \$2 column line, tabular one-third extra.	2.40 per
Notices by Colleges, Universities, Corporations and Councils to be charged at \$2.40 per line.	District
Where the notice inserted varies significantly in lengt	th from

Where the notice inserted varies significantly in length from that which is usually published a charge of \$2.40 per column line will be applied in lieu of advertisement rates listed.

South Australian Government publications are sold on the condition that they will not be reproduced without prior permission from the Government Printer.

All the above prices include GST

## **GOVERNMENT GAZETTE NOTICES**

ALL private advertisements forwarded for publication in the *South Australian Government Gazette* must be PAID FOR PRIOR TO INSERTION; and all notices, from whatever source, should be legibly written on one side of the paper only and sent to **Government Publishing SA** so as to be *received no later than 4 p.m. Tuesday preceding the day of publication. Phone 8207 1045 or Fax 8207 1040. E-mail:* governmentgazette@saugov.sa.gov.au. Send as attachments in Word format and please confirm your transmission with a faxed copy of your document, including the date the notice is to be published and to whom the notice will be charged.

1841	
------	--

## MISCELLANEOUS LEGISLATION AND GOVERNMENT PUBLICATIONS PRICES AS FROM 1 JULY 2002

		, Bills, Rules, Parliame	intary rupers and Regul		
Pages	Main	Amends	Pages	Main	Amends
1-16	1.95	0.85	497-512	28.10	27.00
17-32	2.70	1.70	513-528	28.90	27.75
33-48	3.50	2.50	529-544	29.70	28.75
49-64	4.45	3.35	545-560	30.50	29.75
65-80	5.20	4.30	561-576	31.25	30.50
81-96	6.00	5.00	577-592	32.30	31.00
97-112	6.90	5.85	593-608	33.10	32.00
113-128	7.70	6.75	609-624	33.90	33.00
129-144	8.65	7.65	625-640	34.60	33.50
145-160	9.50	8.50	641-656	35.40	34.50
161-176	10.40	9.30	657-672	36.00	35.25
177-192	11.20	10.20	673-688	37.50	36.00
193-208	12.00	11.10	689-704	38.30	37.00
209-224	12.80	11.80	705-720	38.80	38.00
225-240	13.60	12.60	703-720	40.25	38.50
241-257	14.50	13.30	737-752	40.75	39.75
258-272	15.40	14.20	753-768	41.75	40.25
273-288	16.30	15.20	769-784	42.25	41.50
289-304	17.00	16.00	785-800	43.00	42.25
305-320	17.90	16.80	801-816	43.75	42.75
321-336	18.70	17.60	817-832	44.75	43.75
337-352	19.60	18.60	833-848	45.75	44.50
353-368	20.40	19.40	849-864	46.50	45.25
369-384	21.30	20.30	865-880	47.25	46.50
385-400	22.00	21.10	881-896	47.75	47.00
401-416	22.80	21.80	897-912	49.25	47.75
417-432	23.90	22.70	913-928	49.75	49.25
433-448	24.60	23.60	929-944	50.50	49.75
449-464	25.50	24.40	945-960	51.50	50.25
465-480	26.00	25.20	961-976	52.50	51.25
481-496	27.10	26.00	977-992	53.50	52.00
gislation—Acts, Regu	ilations, etc:				:
Index	••••••				
vernment Gazette					
Subsemption	••••••				
nsard					
Сору					
	ion (issued daily)		••••••		
gislation on Disk					
Whole Database					
Annual Subscription	for fortnightly und	ates			
Individual Act(s) inc	luding undates				P
	ruuning updates		••••••		г
mpendium					
Subscriptions:					
1 10 W Dubb					
Undates					
Updates					
Updates		(All the above pr	ices include GST)		

Counter Sales and Mail Orders:	Service SA, Government Information Centre Ground Floor, 77 Grenfell Street, Adelaide, S.A. 5000 Phone: 13 23 24 (local call cost), Fax: (08) 8204 1909
	TTY (Hearing Impaired): (08) 8204 1923
<b>Online Shop:</b>	www.info.sa.gov.au
Subscriptions and Standing Orders:	<b>Government Publishing SA</b> Box 9, Plaza Level, Riverside Centre, North Terrace, Adelaide, S.A. 5000 Phone: (08) 8207 0908, (08) 8207 0910, Fax: (08) 8207 1040

## MINING ACT 1971

NOTICE is hereby given in accordance with section 28 (5) of the Mining Act 1971, that the Minister for Mineral Resources Development proposes to grant an Exploration Licence over the undermentioned area:

Applicant: Minex (SA) Pty Ltd

Location: Glyde Hill area—Approximately 130 km north-east of Ceduna

Term: 1 year

Area in km<sup>2</sup>: 1 710

Ref: 158/2002

Plan and co-ordinates can be found on the PIRSA Sarig website: <u>http://www.minerals.pir.sa.gov.au/sarig</u> or by phoning Mineral Tenements on (08) 8463 3103.

H. TYRTEOS, Mining Registrar

#### MINING ACT 1971

NOTICE is hereby given in accordance with section 28 (5) of the Mining Act 1971, that the Minister for Mineral Resources Development proposes to grant an Exploration Licence over the undermentioned area:

Applicant: Minex (SA) Pty Ltd

Location: Chitanilga Hill area—Approximately 150 km west of Woomera

Term: 1 year

Area in  $\text{km}^2$ : 1 113

Ref: 157/2002

Plan and co-ordinates can be found on the PIRSA Sarig website: <u>http://www.minerals.pir.sa.gov.au/sarig</u> or by phoning Mineral Tenements on (08) 8463 3103.

H. TYRTEOS, Mining Registrar

## NATIONAL ELECTRICITY (SOUTH AUSTRALIA) ACT 1996 Notice Under Section 6 (2) of the National

ELECTRICITY LAW

#### Victoria derogations relating to transmission regulatory arrangements

NOTICE is hereby given pursuant to section 6 (2) of the National Electricity Law, which forms the Schedule to the National Electricity (South Australia) Act 1996, that Chapter 9, Part A ('Transitional Arrangements for Victoria') of the National Electricity Code approved under section 6 of the National Electricity Law is amended.

Amendments have been made to clauses 9.3.1, 9.3.2, 9.4.5, 9.6.1, 9.7.2, 9.7.5, 9.8.3, 9.8.4, 9.8.5, 9.9.10, 9.9A.2 and schedules 9A2 and 9A3; clauses 9.4.1, 9.5.1, 9.5.2, 9.5.3, 9.5.3, 9.5.4, 9.5.5, 9.5.6, 9.5.7, 9.7.1, 9.7.3, 9.8.2, 9.8.6, 9.9.2, 9.9.3, 9.9.6, 9.9.7, 9.9.8, 9.9A.4 and schedules 9A1.1, 9A1.2, and 9A1.3 have been deleted; and new clauses 9.8.4A, 9.8.4B, 9.8.4C, 9.8.4D, 9.8.4E, 9.8.4F and 9.8.4G have been inserted. These Code changes relate principally to the Victorian regulatory framework for transmission regulation from 1 January 2003 and the removal of redundant provisions.

These amendments have previously been the subject of an interim authorisation gazetted in South Australia and Victoria on 30 December 2002 with effect from the beginning of 1 January 2003.

A copy of the ACCC's letter dated 20 March 2003 to the National Electricity Code Administrator ('NECA') (ACN 073 942 775) providing authorisation for these amendments is set out below.

Both the amendments and a copy of the ACCC's letter dated 20 March 2003 can be viewed in full in the document entitled 'Victoria derogations relating to transmission regulatory arrangements' on the Internet website of NECA at <u>www.neca.com.au</u> under 'The Code'—'*Gazette* notices' section of that website.

The National Electricity Code can be viewed on the NECA Internet website at <u>www.neca.com.au</u> and at the offices of NECA and the National Electricity Market Management Company Limited (ACN 072 010 327). A list of addresses where the Code can be viewed is available on the NECA website.

Dated 1 May 2003.

ACCC Letter of Authorisation

20 March 2003 Stephen Kelly Managing Director National Electricity Code Administrator Level 4, 41 Currie Street ADELAIDE, S.A. 5000

Dear Stephen

Determination—Amendments to Chapter 9 derogations relating to Victorian transmission regulatory arrangements

On 15 October 2002, the Australian Competition and Consumer Commission (Commission) received applications for authorisation (Nos A90850, A90851 and A90852) of amendments to the National Electricity Code (code). The applications were lodged by the National Electricity Code Administrator (NECA) on behalf of the Victorian Government. The applications relate to the Victorian regulatory framework for transmission regulation from 1 January 2003.

The final determination outlines the Commission's decision to grant authorisation. Chapter 6 of the determination outlines the condition of authorisation. A copy of the final determination is enclosed.

A person dissatisfied with the final determination may apply to the Australian Competition Tribunal for its review.

If you have any queries or require further information please call Owen Seadon on (03) 9290 1856.

Yours sincerely,

SEBASTIAN ROBERTS, Acting General Manager, Regulatory Affairs—Electricity.

## PETROLEUM ACT 2000

## Grant of Petroleum Exploration Licence PEL 105

NOTICE is hereby given that the undermentioned Petroleum Exploration Licence has been granted under the provisions of the Petroleum Act 2000, pursuant to delegated powers dated 28 March 2002, *Gazetted* 11 April 2002, page 1573.

No. of Licence	Licensees	Locality	Date of Expiry	Area in km <sup>2</sup>	Reference
105	Amity Oil Limited Dan A. Hughes and Tri-C Resources Inc.	Cooper Basin of South Australia	23 April 2008	437	SR 27/2/185

Description of the Area

All that part of the State of South Australia, bounded as follows:

AREA 1

Commencing at a point being the intersection of latitude 27°25'00"S AGD66 and longitude 140°20'00"E AGD66, thence east Commencing at a point being the intersection of latitude 27°25′00″S AGD66 and longitude 140°20′00″E AGD66, thence east to longitude 140°25′00″E AGD66, south to latitude 27°31′20″S AGD66, east to longitude 140°25′00″E AGD66, south to latitude 27°31′20″S AGD66, west to longitude 140°29′30″E AGD66, north to latitude 27°31′00″S AGD66, west to longitude 140°29′10″E AGD66, north to latitude 27°31′00″S AGD66, west to longitude 140°29′30″E AGD66, north to latitude 27°30′30″S AGD66, west to longitude 140°29′10″E AGD66, north to latitude 27°30′40″S AGD66, west to longitude 140°27′50″E AGD66, north to latitude 27°30′40″S AGD66, west to longitude 140°27′50″E AGD66, north to latitude 27°30′40″S AGD66, west to longitude 140°27′50″E AGD66, north to latitude 27°30′40″S AGD66, west to longitude 140°26′10″E AGD66, south to latitude 27°30′30″S AGD66, west to longitude 140°25′50″E AGD66, south to latitude 27°30′40″S AGD66, west to longitude 140°25′40″E AGD66, south to latitude 27°31′10″S AGD66, east to longitude 140°25′40″E AGD66, south to latitude 27°31′20″S AGD66, east to longitude 140°25′40″E AGD66, south to latitude 27°31′20″S AGD66, east to longitude 140°26′10″E AGD66, south to latitude 27°31′20″S AGD66, east to longitude 140°26′10″E AGD66, south to latitude 27°31′20″S AGD66, east to longitude 140°26′10″E AGD66, south to latitude 27°31′20″S AGD66, east to longitude 140°26′10″E AGD66, south to latitude 27°31′20″S AGD66, east to longitude 140°26′10″E AGD66, south to latitude 27°31′20″S AGD66, east to longitude 140°26′10″E AGD66, south to latitude 27°31′20″S AGD66, east to longitude 140°26′30″E AGD66, south to latitude 27°31′30″S AGD66, east to longitude 140°26′30″E AGD66, south to latitude 27°31′20″S AGD66, east to longitude 140°26′30″E AGD66 east to longitude 140°26′30″E AGD66 east to longitude 140°26′30″E AGD66 east to longitude 27°31′20″S AGD66 east to AGD66, south to latitude 27°31'40"S AGD66, east to longitude 140°27'20"E AGD66, south to latitude 27°32'00"S AGD66, east to longitude 140°27'50"E AGD66, south to latitude 27°32'20"S AGD66, east to longitude 140°27'50"E AGD66, south to latitude 27°32'20"S AGD66, east to longitude 140°27'50"E AGD66, south to latitude 27°32'20"E AGD66, east to longitude 140°28'20"E AGD66, south to latitude 27°32'40"S AGD66, east to longitude 140°28'20"E AGD66, south to latitude 27°32'40"S AGD66, east to longitude 140°28'20"E AGD66, south to latitude 27°32'40"S AGD66, east to longitude 140°28'20"E AGD66, south to latitude 27°32'40"S AGD66, east to longitude 140°28'20"E AGD66, south to latitude 27°32'40"S AGD66, east to longitude 140°28'20"E AGD66, south to latitude 27°32'40"S AGD66, east to longitude 140°28'20"E AGD66, south to latitude 27°32'40"S AGD66, east to longitude 140°28'20"E AGD66, south to latitude 27°32'40"S AGD66, east to longitude 140°28'20"E AGD66, south to latitude 27°32'40"S AGD66, east to longitude 140°28'20"E AGD66, south to latitude 27°32'40"S AGD66, east to longitude 140°28'20"E AGD66, south to latitude 27°32'40"S AGD66, east to longitude 140°28'20"E AGD66, south to latitude 27°32'40"S AGD66, east to longitude 140°28'20"E AGD66, east to longitude 140 AGD66, south to latitude 27°32′50″S AGD66, east to longitude 140°28′40″E AGD66, south to latitude 27°33′00″S AGD66, west to longitude 140°28′20″E AGD66, south to latitude 27°33′20″S AGD66, west to longitude 140°28′10″E AGD66, south to latitude 27°33′40″S AGD66, east to longitude 140°28′20″E AGD66, south to latitude 27°33′50″S AGD66, east to longitude 140°28′20″E AGD66, south to latitude 27°33′50″S AGD66, east to longitude 140°28′20″E AGD66, south to latitude 27°33′50″S AGD66, east to longitude 140°28′20″E AGD66, south to latitude 27°33′50″S AGD66, east to longitude 140°28′20″E AGD66, south to latitude 27°33′50″S AGD66, east to longitude 140°28′20″E AGD66, south to latitude 27°33′55″S AGD66, east to longitude 140°28′20″E AGD66, north to latitude 27°33′55″S AGD66, east to longitude 140°28′20″E AGD66, north to latitude 27°33′55″S AGD66, east to longitude 140°28′20″E AGD66, north to latitude 27°33′55″S AGD66, east to longitude 140°28′20″E AGD66, north to latitude 27°33′55″S AGD66, east to longitude 140°28′20″E AGD66, north to latitude 27°33′55″S AGD66, east to longitude 140°28′20″E AGD66, north to latitude 27°33′55″S AGD66, east to longitude 140°28′20″E AGD66, north to latitude 27°33′55″S AGD66, east to longitude 140°28′20″E AGD66, north to latitude 27°33′55″S AGD66, east to longitude 140°28′20″E AGD66, north to latitude 27°33′55″S AGD66, east to longitude 140°28′20″E AGD66, north to latitude 27°33′55″S AGD66, east to longitude 140°28′20″E AGD66, north to latitude 27°33′55″S AGD66, east to longitude 140°28′20″E AGD66, north to latitude 27°33′55″S AGD66, east to longitude 140°28′20″E AGD66, longitude 140°28′20″E AGD66, longitude 140°28′20″E AGD66, longitude 27°33′55″S AGD66, east to longitude 140°28′20″E AGD66, longitude 140°28′20″E AGD66, longitude 140°28′20″E AGD66, longitude 140°28′20″E AGD66, longitude 27°33′55″S AGD66, longitude 27°33′55″S AGD66, longitude 27°33′55″S AGD66, longitude 27°33′50″E AGD66, longitude 27°33′50″E AGD66, longitude 27°33′55″S AGD66, longitude 2 longitude 140°30'00"E AGD66, south to latitude 27°36'30"S AGD66, west to longitude 140°23'50"E AGD66, south to latitude 27°38'00"S AGD66, west to longitude 140°22'20"E AGD66, south to latitude 27°39'10"S AGD66, west to longitude 140°20'50"E AGD66, north to latitude 27°38'20"S AGD66, east to longitude 140°21'20"E AGD66, north to latitude 27°38'00"S AGD66, east to longitude 140°21'50"E AGD66, north to latitude 27°37'30"S AGD66, east to longitude 140°22'20"E AGD66, north to latitude 27°37'20"S AGD66, east to longitude 140°23'10"E AGD66, north to latitude 27°36'20"S AGD66, west to longitude 140°22'40"E AGD66, south to latitude 27°36'30"S AGD66, west to longitude 140°22'30"E AGD66, south to latitude 27°36'40"S AGD66, west to longitude 140°22'30"E AGD66, south to latitude 27°36'40"S AGD66, west to longitude 140°22'30"E AGD66, south to latitude 27°36'40"S AGD66, west to longitude 140°22'30"E AGD66, south to latitude 27°36'40"S AGD66, west to longitude 140°22'30"E AGD66, south to latitude 27°36'40"S AGD66, west to longitude 140°22'30"E AGD66, south to latitude 27°36'40"S AGD66, west to longitude 140°22'30"E AGD66, south to latitude 27°36'40"S AGD66, west to longitude 140°22'30"E AGD66, south to latitude 27°36'40"S AGD66, west to longitude 140°22'30"E AGD66, south to latitude 27°36'40"S AGD66, west to longitude 140°22'30"E AGD66, south to latitude 27°36'40"S AGD66, west to longitude 140°22'30"E AGD66, south to latitude 27°36'40"S AGD66, west to longitude 140°22'30"E AGD66, south to latitude 27°36'40"S AGD66, west to longitude 140°22'30"E AGD66, south to latitude 27°36'40"S AGD66, west to longitude 140°22'30"E AGD66, south to latitude 27°36'40"S AGD66, west to longitude 140°22'30"E AGD66, south to latitude 27°36'40"S AGD66, west to longitude 140°22'30"E AGD66, south to latitude 27°36'40"S AGD66, west to longitude 140°22'30"E AGD66, south to latitude 27°36'40"S AGD66, west to longitude 140°22'30"E AGD66, south to latitude 27°36'40"S AGD66, south to latitud to longitude 140°22'20"E AGD66, south to latitude 27°36 50"S AGD66, west to longitude 140°20'50"E AGD66, south to latitude 27°37'00"S AGD66, west to longitude 140°20'40"E AGD66, south to latitude 27°37'10"S AGD66, west to longitude 140°20'20"E AGD66, south to latitude  $27^{\circ}37'20''$ S AGD66, west to longitude  $140^{\circ}20'00''$ E AGD66, south to latitude  $27^{\circ}37'40''$ S AGD66, west to longitude  $140^{\circ}19'50''$ E AGD66, south to latitude  $27^{\circ}38'00''$ S AGD66, west to longitude  $140^{\circ}19'40''$ E AGD66, south to latitude  $27^{\circ}38'20''$ S AGD66, west to longitude  $140^{\circ}19'40''$ E AGD66, south to latitude  $27^{\circ}38'20''$ S AGD66, west to longitude  $140^{\circ}19'10''$ E AGD66, south to latitude  $27^{\circ}38'20''$ S AGD66, west to longitude  $140^{\circ}19'10''$ E AGD66, south to latitude  $27^{\circ}38'20''$ S AGD66, west to longitude  $140^{\circ}19'10''$ E AGD66, south to latitude  $27^{\circ}38'20''$ S AGD66, west to longitude  $140^{\circ}19'10''$ E AGD66, south to latitude  $27^{\circ}38'20''$ S AGD66, west to longitude  $140^{\circ}19'10''$ E AGD66, south to latitude  $27^{\circ}38'20''$ S AGD66, west to longitude  $140^{\circ}19'10''$ E AGD66, south to latitude  $27^{\circ}38'20''$ S AGD66, west to longitude  $140^{\circ}19'10''$ E AGD66, south to latitude  $27^{\circ}38'20''$ S AGD66, west to longitude  $140^{\circ}19'10''$ E AGD66, south to latitude  $27^{\circ}38'20''$ S AGD66, west to longitude  $140^{\circ}19'10''$ E AGD66, south to latitude  $27^{\circ}38'20''$ S AGD66, west to longitude  $140^{\circ}19'10''$ E AGD66, south to latitude  $27^{\circ}38'20''$ S AGD66, west to longitude  $140^{\circ}19'10''$ E AGD66, south to latitude  $27^{\circ}38'20''$ S AGD66, west to longitude  $140^{\circ}19'10''$ E AGD66, south to latitude  $27^{\circ}38'20''$ S AGD66, west to longitude  $140^{\circ}19'10''$ E AGD66, south to latitude  $27^{\circ}38'20''$ S AGD66, west to longitude  $140^{\circ}19'10''$ E AGD66, south to latitude  $27^{\circ}38'20''$ S AGD66, west to longitude  $140^{\circ}19'10''$ E AGD66, south to latitude  $27^{\circ}38'20''$ S AGD66, west to longitude  $140^{\circ}19'10''$ E AGD66, south to latitude  $27^{\circ}38'20''$ S AGD66, west to longitude  $140^{\circ}19'10''$ E AGD66, south to latitude  $27^{\circ}38'20''$ S AGD66, west to longitude  $140^{\circ}19'10''$ E AGD66, south to latitude  $27^{\circ}38'20''$ S AGD66, west to longitude  $140^{\circ}19'10''$ E AGD66, south to latitude  $27^{\circ}38'20''$ S AGD66, west to longitude  $140^{\circ}19'10''$ E AGD66 AGD66, south to latitude 27°38'40"S AGD66, west to longitude 140°19'00"E AGD66, south to latitude 27°38'50"S AGD66, west to longitude 140°18′40″E AGD66, south to latitude 27°39′00″S AGD66, west to longitude 140°18′00″E AGD66, north to latitude 27°38′30″S AGD66, east to longitude 140°18′30″E AGD66, north to latitude 27°38′00″S AGD66, east to longitude 140°19′00″E AGD66, north to latitude 27°37′30″S AGD66, east to longitude 140°19′30″E AGD66, north to latitude 27°37′00″S Clarke1858, west to longitude 140°16′00″E Clarke1858, south to latitude 27°37′00″S AGD66, west to longitude 140°15′00″E Clarke1858, north to latitude 27°36′30″S AGD66, west to longitude 140°14′30″E AGD66, north to latitude 27°36′40″S AGD66, west to longitude 140°14′10″E AGD66, north to latitude 27°36′30″S AGD66, west to longitude 140°14′10″E AGD66, north to latitude 27°36′30″S AGD66, west to longitude 140°14′10″E AGD66, north to latitude 27°36′30″S AGD66, west to longitude 140°14′10″E AGD66, north to latitude 27°36′30″S AGD66, west to longitude 140°14′10″E AGD66, north to latitude 27°36′30″S AGD66, west to longitude 140°14′10″E AGD66, north to latitude 27°36′30″S AGD66, west to longitude 140°14′10″E AGD66, north to latitude 27°36′30″S AGD66, west to longitude 140°14′10″E AGD66, north to latitude 27°36′20″S AGD66, west to longitude 140°14′10″E AGD66, north to latitude 27°36′20″S AGD66, west to longitude 140°14′10″E AGD66, north to latitude 27°36′20″S AGD66, west to longitude 140°14′10″E AGD66, north to latitude 27°36′20″S AGD66, west to longitude 140°14′10″E AGD66, north to latitude 27°36′20″S AGD66, west to longitude 140°14′10″E AGD66, north to latitude 27°36′20″S AGD66, west to longitude 140°14′10″E AGD66, north to latitude 27°36′20″S AGD66, north to latitude 27°36′20″S AGD66, west to longitude 140°14′10″E AGD66, north to latitude 27°36′20″S AGD66, north to latitude 27°36′20°S AGD66, north to latitude 2 AGD66, west to longitude 140°13′40″E AGD66, north to latitude 27°36′00″S AGD66, west to longitude 140°13′40″E AGD66, north to latitude 27°35′30″S AGD66, west to longitude 140°12′40″E AGD66, north to latitude 27°35′20″S AGD66, west to longitude 140°12′40″E AGD66, north to latitude 27°35′20″S AGD66, west to longitude 140°12′40″E AGD66, north to latitude 27°35′20″S AGD66, west to longitude 140°12′40″E AGD66, north to latitude 27°35′20″S AGD66, west to longitude 140°12′40″E AGD66, north to latitude 27°35′20″S AGD66, west to longitude 140°12′20″E AGD66, north to latitude 27°33′50″S AGD66, west to longitude 140°12′40″E AGD66, north to latitude 27°33′50″S AGD66, west to longitude 140°12′20″E AGD66, north to latitude 27°33′50″S AGD66, west to longitude 140°12′20″E AGD66, north to latitude 27°33′50″S AGD66, west to longitude 140°12′20″E AGD66, north to latitude 27°33′50″S AGD66, west to longitude 140°12′20″E AGD66, north to latitude 27°33′50″S AGD66, west to longitude 140°12′20″E AGD66, north to latitude 27°33′50″S AGD66, west to longitude 140°12′20″E AGD66, north to latitude 27°33′50″S AGD66, west to longitude 140°11′30″E AGD66, north to latitude  $27^{\circ}33'30''$ S AGD66, west to longitude  $140^{\circ}11'10''$ E AGD66, north to latitude  $27^{\circ}33'20''$ S AGD66, west to longitude  $140^{\circ}10'50''$ E AGD66, north to latitude  $27^{\circ}33'10''$ S AGD66, west to longitude  $140^{\circ}10'00''$ E Clarke1858, north to latitude  $27^{\circ}33'20''$ S Clarke1858, west to longitude  $140^{\circ}07'00''$ E Clarke1858, south to latitude  $27^{\circ}33'00''$ S Clarke1858, west to longitude  $140^{\circ}07'00''$ E Clarke1858, south to latitude  $27^{\circ}33'00''$ S Clarke1858, west to longitude  $140^{\circ}07'00''$ E Clarke1858, south to latitude  $27^{\circ}33'00''$ S Clarke1858, west to longitude  $140^{\circ}07'00''$ E Clarke1858, south to latitude  $27^{\circ}33'00''$ S Clarke1858, west to longitude  $140^{\circ}07'00''$ E Clarke1858, south to latitude  $27^{\circ}33'00''$ S Clarke1858, west to longitude  $140^{\circ}07'00''$ E Clarke1858, south to latitude  $27^{\circ}33'00''$ S Clarke1858, west to longitude  $140^{\circ}07'00''$ E Clarke1858, south to latitude  $27^{\circ}33'00''$ S Clarke1858, west to longitude  $140^{\circ}07'00''$ E Clarke1858, south to latitude  $27^{\circ}33'00''$ S Clarke1858, west to longitude  $140^{\circ}07'00''$ E Clarke1858, south to latitude  $27^{\circ}33'00''$ S Clarke1858, west to longitude  $140^{\circ}07'00''$ E Clarke1858, south to latitude  $27^{\circ}33'00''$ S Clarke1858, west to longitude  $140^{\circ}07'00''$ E Clarke1858, south to latitude  $27^{\circ}33'00''$ S Clarke1858, south to latitude  $27^{\circ}33''$ S Clarke1858, south to latitude  $27^{\circ}33''00''$ S Clarke1858, south to latitude  $27^{$ longitude 140°06′00″E Clarke1858, south to latitude 27°33′50″S AGD66, west to longitude 140°05′00″E AGD66, north to latitude 27°30′00″S AGD66, east to longitude 140°18′20″E AGD66, south to latitude 27°30′40″S AGD66, east to longitude 140°20′00″E AGD66, north to latitude 27°30'20"S AGD66, east to longitude 140°21'00"E AGD66, north to latitude 27°29'40"S AGD66, east to longitude 140°21'50"E AGD66, north to latitude 27°26'10"S AGD66, west to longitude 140°20'00"E AGD66, and north to point of commencement but excluding the areas bounded as follows:

Commencing at a point being the intersection of latitude  $27^{\circ}32'15''S$  AGD66 and longitude  $140^{\circ}24'50''E$  AGD66, thence east to longitude  $140^{\circ}25'05''E$  AGD66, south to latitude  $27^{\circ}32'30''S$  AGD66, east to longitude  $140^{\circ}25'20''E$  AGD66, south to 32'40"S AGD66, east to longitude 140°25'40"E AGD66, south to latitude 27°33'20"S AGD66, west to longitude latitude 27 140°25'30"E AGD66, south to latitude 27°33'30"S AGD66, west to longitude 140°25'20"E AGD66, south to latitude  $27^{\circ}33'50''S$  AGD66, west to longitude  $140^{\circ}24'00''E$  AGD66, north to latitude  $27^{\circ}33'20''S$  AGD66, west to longitude  $140^{\circ}23'50''E$  AGD66, south to latitude  $27^{\circ}33'35''S$  AGD66, west to longitude  $140^{\circ}23'45''E$  AGD66, south to latitude  $27^{\circ}33'35''S$  AGD66, west to longitude  $140^{\circ}23'45''E$  AGD66, south to latitude  $27^{\circ}33'35''S$  AGD66, west to longitude  $140^{\circ}23'45''E$  AGD66, south to latitude  $27^{\circ}33'35''S$  AGD66, west to longitude  $140^{\circ}23'45''E$  AGD66, south to latitude  $27^{\circ}33'35''S$  AGD66, west to longitude  $140^{\circ}23'45''E$  AGD66, south to latitude  $27^{\circ}33'35''S$  AGD66, west to longitude  $140^{\circ}23'45''E$  AGD66, south to latitude  $27^{\circ}33'S$  AGD66, west to longitude  $140^{\circ}23'45''E$  AGD66, south to latitude  $27^{\circ}33'S$  AGD66, west to longitude  $140^{\circ}23'45''E$  AGD66, south to latitude  $27^{\circ}33'S$  AGD66, west to longitude  $140^{\circ}23'45''E$  AGD66, south to latitude  $27^{\circ}33'S$  AGD66, west to longitude  $140^{\circ}23'45''E$  AGD66, south to latitude  $27^{\circ}33'S$  AGD66, west to longitude  $140^{\circ}23'45''E$  AGD66, south to latitude  $27^{\circ}33'S$  AGD66, west to longitude  $140^{\circ}23'F$  AGD66, south to latitude  $140^{\circ}3'F$  AGD66, west to longitude  $140^{\circ}33'E$  AGD66, west to longitude  $140^{\circ}23'F$  AGD66, west to longitude  $140^{\circ}35'F$  AGD66, west 27°33'50"S AGD66, west to longitude 140°23'40"E AGD66, south to latitude 27°33'55"S AGD66, west to longitude  $140^{\circ}23'35''E$  AGD66, south to latitude  $27^{\circ}34'00''E$  AGD66, west to longitude  $140^{\circ}23'30''E$  AGD66, south to latitude  $27^{\circ}34'10''S$  AGD66, south to latitude  $27^{\circ}34'20''S$  AGD66, west to longitude  $140^{\circ}23'25''E$  AGD66, south to latitude  $27^{\circ}34'20''S$  AGD66, west to longitude  $140^{\circ}23'20''E$  AGD66, south to latitude  $27^{\circ}34'20''S$  AGD66, west to longitude  $27^{\circ}34'20''S$  AGD66, west to longitude  $27^{\circ}34'25''S$  AGD66, west to longitude  $140^{\circ}23'15''E$  AGD66, south to latitude  $27^{\circ}34'30''S$  AGD66, west to longitude  $140^{\circ}23'10''E$  AGD66, south to latitude  $27^{\circ}34'30''S$  AGD66, west to longitude  $140^{\circ}23'10''E$  AGD66, south to latitude  $27^{\circ}34'35''S$  AGD66, west to longitude  $140^{\circ}23'10''E$  AGD66, south to latitude  $27^{\circ}34'35''S$  AGD66, west to longitude  $140^{\circ}23'10''E$  AGD66, south to latitude  $27^{\circ}34'35''S$  AGD66, west to longitude  $140^{\circ}23'10''E$  AGD66, south to latitude  $27^{\circ}34'35''S$  AGD66, west to longitude  $140^{\circ}23'10''E$  AGD66, south to latitude  $27^{\circ}34'35''S$  AGD66, west to longitude  $140^{\circ}23'10''E$  AGD66, south to latitude  $27^{\circ}34'35''S$  AGD66, west to longitude  $140^{\circ}23'10''E$  AGD66, south to latitude  $27^{\circ}34'35''S$  AGD66, west to longitude  $140^{\circ}23'10''E$  AGD66, south to latitude  $27^{\circ}34'35''S$  AGD66, west to longitude  $140^{\circ}23'10''E$  AGD66, south to latitude  $27^{\circ}34'35''S$  AGD66, west to longitude  $140^{\circ}23'10''E$  AGD66, south to latitude  $27^{\circ}34'35''S$  AGD66, west to longitude  $140^{\circ}23'10''E$  AGD66, south to latitude  $27^{\circ}34'35''S$  AGD66, west to longitude  $140^{\circ}23'10''E$  AGD66, south to latitude  $27^{\circ}34'35''S$  AGD66, west to longitude  $27^{\circ}34'S$  AGD66, wes 140°23'05"E AGD66, south to latitude 27°34'40"S AGD66, west to longitude 140°23'00"E AGD66, south to latitude 27°34'50"S AGD66, west to longitude 140°22'50"E AGD66, south to latitude 27°34'55"S AGD66, west to longitude 140°22'35"E AGD66, south to latitude 27°35'00"S AGD66, west to longitude 140°22'30"E AGD66, south to latitude 27°35'05"S AGD66, west to longitude 140°22'25"E AGD66, south to latitude 27°35'10"S AGD66, west to longitude 140°22'15"E AGD66, north to latitude 27°34'50"S AGD66, east to longitude 140°22'20"E AGD66, north to latitude 27°34'45"S AGD66, east to longitude 140°22'25"E AGD66, north to latitude 27°34'40"S AGD66, east to longitude 140°22'30"E AGD66, north to latitude 27°34'10"S AGD66, west to longitude 140°22'20"E AGD66, south to latitude 27°34'30"S AGD66, west to longitude 140°22'10"E AGD66, south to latitude 27°34'40"S AGD66, west to longitude 140°22'00"E AGD66, south to latitude 27°34'55"S AGD66, west to longitude 140°21'50"E AGD66, south to latitude 27°35'05"S AGD66, west to longitude 140°21'40"E AGD66, south to latitude 27°35'25"S AGD66, west to longitude 140°21'20"E AGD66, south to latitude 27°35'40"S AGD66, west to longitude 140°19'35"E AGD66, north to latitude 140°19′20″E AGD66, west to longitude 140°19′25″E AGD66, north to latitude 27°35′15″S AGD66, west to longitude 140°19′25″E AGD66, east to longitude 140°19′40″E AGD66, north to latitude 27°34′30″S AGD66, east to longitude 140°19′40″E AGD66, north to latitude 27°34'20"S AGD66, east to longitude 140°20'00"E AGD66, north to latitude 27°34'10"S AGD66, east to longitude 140°21'00"E Clarke1858, north to latitude 27°34'00"S AGD66, east to longitude 140°21'30"E AGD66, north to latitude 140°21'00' E Clarke1858, north to latitude 27'34'00' S AGD66, east to longitude 140'21'50' E AGD66, north to latitude 27'33'20''S AGD66, east to longitude 140°22'40'' E AGD66, north to latitude 27'33'20''S AGD66, east to longitude 140°22'50'' E AGD66, north to latitude 27'33'20'' S AGD66, east to longitude 140°23'00'' E AGD66, north to latitude 27'32'45'' S AGD66, east to longitude 140°23'10'' E AGD66, north to latitude 27'32'45'' S AGD66, east to longitude 140°23'10'' E AGD66, north to latitude 27'32'45'' S AGD66, east to longitude 140°23'10'' E AGD66, north to latitude 27'32'45'' S AGD66, east to longitude 140°23'10'' E AGD66, north to latitude 27'32'45'' S AGD66, east to longitude 140°23'10'' E AGD66, north to latitude 27'32'45'' S AGD66, east to longitude 140°23'10'' E AGD66, north to latitude 27'32'45'' S AGD66, east to longitude 140°23'10'' E AGD66, north to latitude 27'32'45'' S AGD66, east to longitude 140°23'10'' E AGD66, north to latitude 27'32'45'' S AGD66, east to longitude 140°23'10'' E AGD66, north to latitude 27'32'45'' S AGD66, east to longitude 140°23'10'' E AGD66, north to latitude 27'32'45'' S AGD66, east to longitude 140°23'10'' E AGD66, north to latitude 27'32'45'' S AGD66, east to longitude 140°23'10'' E AGD66, north to latitude 27'32'45'' S AGD66, east to longitude 140'' E AGD66, north to latitude 27'32'45'' AGD66, east to longitude 140'' E AGD66, north to latitude 27'32'45'' AGD66, east to longitude 140'' E AGD66, north to latitude 27'32'45'' AGD66, east to longitude 140'' E AGD66, north to latitude 27'' AGD66, east to longitude 140'' E AGD66, north to latitude 27'' AGD66, east to longitude 140'' E AGD66, north to latitude 27''' AGD66, east to longitude 140''' E AGD66, east to longitude 140''' E AGD66, east to longitude 140''' E AGD66, east to longitude 140'''' E AGD66,  $27^{\circ}32'55''S$  AGD66, east to longitude 140'25'10 E AGD66, north to latitude 27'52'45''S AGD66, cast to longitude 140'23'20''E AGD66, north to latitude  $27^{\circ}32'40''S$  AGD66, east to longitude 140'23'40''E AGD66, south to latitude  $27^{\circ}32'45''S$  AGD66, east to longitude 140'24'10''E AGD66, north to latitude  $27^{\circ}32'45''S$  AGD66, east to longitude 140'24'10''E AGD66, north to latitude  $27^{\circ}32'45''S$  AGD66, north to latitude  $27^{\circ}32'45''S$  AGD66, east to longitude 140'24'10''E AGD66, north to latitude  $27^{\circ}32'45''S$  AGD66, north to latitude  $27^{\circ}32'45''S$  AGD66, east to longitude 140'24'10''E AGD66, north to latitude  $27^{\circ}32'45''S$  AGD66, north to latitude  $27^{\circ}32'45''S$  AGD66, north to latitude  $27^{\circ}32'45''S$  AGD66, east to longitude 140'24'10''E AGD66, north to latitude  $27^{\circ}32'45''S$  AGD66, north to latitude  $27^{\circ}32'45''S$  AGD66, east to longitude 140'24'10''E AGD66, north to latitude  $27^{\circ}32'45''S$  AGD66, north to latitude  $27^{\circ}32'45''S$  AGD66, east to longitude 140'24'10''' E AGD66, north to latitude  $27^{\circ}32'45''S$  AGD66, north to latitude  $27^{\circ}32'45''S$  AGD66, east to longitude 140'24'10''' E AGD66, north to latitude  $27^{\circ}32'45''S$  AGD66, east to longitude 140'24'10''' E AGD66, north to latitude  $27^{\circ}32'45''S$  AGD66, east to longitude 140''S AGD6 27°32'25"S AGD66, east to longitude 140°24'40"E AGD66, north to latitude 27°32'20"S AGD66, east to longitude 140°24'50"E AGD66, and north to point of commencement.

#### and

Commencing at a point being the intersection of latitude  $27^{\circ}33'00''S$  AGD66 and longitude  $140^{\circ}17'50''E$  AGD66, thence east to longitude  $140^{\circ}18'40''E$  AGD66, south to latitude  $27^{\circ}33'10''S$  AGD66, east to longitude  $140^{\circ}18'50''E$  AGD66, south to latitude  $27^{\circ}33'50''S$  AGD66, west to longitude  $140^{\circ}18'40''E$  AGD66, south to latitude  $27^{\circ}34'10''S$  AGD66, west to longitude  $140^{\circ}18'30''E$  AGD66, south to latitude  $27^{\circ}34'20''S$  AGD66, west to longitude  $140^{\circ}18'10''E$  AGD66, south to latitude  $27^{\circ}34'50''S$  AGD66, west to longitude  $140^{\circ}18'10''E$  AGD66, south to latitude  $27^{\circ}33'40''S$  AGD66, west to longitude  $140^{\circ}17'20''E$  AGD66, north to latitude  $27^{\circ}33'40''S$  AGD66, east to longitude  $140^{\circ}17'20''E$  AGD66, north to latitude  $27^{\circ}33'40''S$  AGD66, east to longitude  $140^{\circ}17'30''E$  AGD66, east to longitude  $140^{\circ}17'20''E$  AGD66, east to longitude  $140^{\circ}17'40''E$  AGD66, north to latitude  $27^{\circ}33'10''S$  AGD66, east to longitude  $140^{\circ}17'20''E$  AGD66, east to longitude  $140^{\circ}17'20''E$  AGD66, east to longitude  $140^{\circ}17'20''E$  AGD66, east to longitude  $140^{\circ}17'30''E$  AGD66, east to longitude  $140^{\circ}17'20''E$  AGD

#### and

Commencing at a point being the intersection of latitude 27°34′00″S AGD66 and longitude 140°26′30″E AGD66, thence east to longitude 140°27′30″E AGD66, south to latitude 27°35′10″S AGD66, west to longitude 140°27′20″E AGD66, south to latitude 27°35′20″S AGD66, west to longitude 140°27′10″E AGD66, south to latitude 27°35′40″S AGD66, west to longitude 140°25′50″E AGD66, north to latitude 27°34′30″S AGD66, east to longitude 140°26′10″E AGD66, north to latitude 27°34′20″S AGD66, east to longitude 140°26′30″E AGD66, east to longi

#### Area 2

Commencing at a point being the intersection of latitude 27°32′50″S AGD66 and longitude 140°29′10″E AGD66, thence east to longitude 140°30′00″E AGD66, south to latitude 27°33′35″S AGD66, west to longitude 140°29′35″E AGD66, north to latitude 27°33′30″S AGD66, west to longitude 140°29′25″E AGD66, north to latitude 27°33′30″S AGD66, west to longitude 140°29′25″E AGD66, north to latitude 27°33′25″S AGD66, west to longitude 140°29′25″E AGD66, north to latitude 27°33′25″S AGD66, north to latitude 27°33′25″S AGD66, north to latitude 27°32′57″S AGD66, west to longitude 140°29′20″E AGD66, north to latitude 27°32′55″S AGD66, west to longitude 140°29′20″E AGD66, north to latitude 27°32′55″S AGD66, west to longitude 140°29′20″E AGD66, north to latitude 27°32′55″S AGD66, west to longitude 140°29′20″E AGD66, and north to point of commencement.

#### AREA 3

Commencing at a point being the intersection of latitude  $27^{\circ}38'50''S$  AGD66 and longitude  $140^{\circ}17'00''E$  AGD66, thence east to longitude  $140^{\circ}17'30''E$  AGD66, south to latitude  $27^{\circ}40'00''S$  AGD66, east to longitude  $140^{\circ}20'00''E$  AGD66, north to latitude  $27^{\circ}39'40''S$  AGD66, east to longitude  $140^{\circ}20'30''E$  AGD66, south to latitude  $27^{\circ}41'00''S$  AGD66, west to longitude  $140^{\circ}17'00''E$  AGD66, and north to point of commencement.

Area: 437 km<sup>2</sup> approximately.

Dated: 24 April 2003.

B. A. GOLDSTEIN, Director Petroleum Minerals, Petroleum and Energy Primary Industries and Resources SA Delegate of the Minister for Mineral Resources Development

## ROADS (OPENING AND CLOSING) ACT 1991: SECTION 24

#### NOTICE OF CONFIRMATION OF ROAD PROCESS ORDER

Old Sturt Highway, Berri Deposited Plan 61393

BY Road Process Order made on 18 December 2002, The Berri Barmera Council ordered that:

1. Portion of the public road (Old Sturt Highway) adjoining section 946 in Berri Irrigation Area more particularly lettered 'A' in Preliminary Plan No. 02/0029 be closed.

2. The whole of the land subject to closure be transferred to the Panorama Park Stud Pty Ltd in accordance with agreement for transfer dated 16 May 2002 entered into between The Berri Barmera Council and Panorama Park Stud Pty Ltd.

3. The following easement is granted over portion of the land subject to that closure:

Grant to the Distribution Lessor Corporation an easement for overhead electricity supply purposes.

On 24 April 2003 that order was confirmed by the Minister for Administrative Services conditionally on approval and deposit of the survey plan by the Registrar-General. The condition has now been fulfilled.

Pursuant to section 24 (5) of the Roads (Opening and Closing) Act 1991, NOTICE of the order referred to above and its confirmation is hereby given.

Dated 1 May 2003.

P. M. KENTISH, Surveyor-General

## NOTICE TO MARINERS

No. 19 of 2003

Former Notice No. 9 of 2003 (Port Stanvac)

THE temporary buoy established for the floating hose has now been withdrawn.

Former Notice No. 10 of 2003 (Tumby Bay)

The position of the new port hand mark Fl.(R) 4s has been amended to WGS 84 co-ordinates as follows:

Latitude: 34°23.035'S

Longitude: 136°06.383'E.

Dated 10 April 2003.

M. WRIGHT, Minister for Transport

TSA 2003/00738

## NOTICE TO MARINERS

No. 20 of 2003

South Australia—Gulf of St Vincent—Normanville— Defence Trials

MARITIME Operations Division of Defence, Science and Technology are conducting a buoy based radio telemetry trial in waters approximately 5 nautical miles off Normanville in the week of 5-9 May 2003. The trials require a catamaran type surface buoy tethered to the sea floor in water depth of 40 m. The buoy will radiate RF signals to a shore based site at Normanville in the 2400 to 2463 MHz frequency band.

The buoy will be located at  $35^{\circ}21'S$ ,  $138^{\circ}16.5'E$  and will be fitted with twin cross style yellow marker/radar reflector and two non-synchronised night time neon yellow flashing lights at an individual flash rate of 3 seconds.

The vessel MV *Shellburne Bay* will be used as a buoy tender as well as a deployment and recovery vessel. It will remain in the vicinity (within 15 nautical miles) for the full trial period.

To prevent snagging of equipment laid on the sea floor all vessels are required to keep a 0.5 nautical mile radius from the designated position.

Navy chart affected: Aus 780.

Dated 17 April 2003.

M. WRIGHT, Minister for Transport

TSA 2003/00738

## NOTICE TO MARINERS

NO. 21 OF 2003

## South Australia—Gulf St Vincent—Port Adelaide River— M Berth—Depth Declared and Berth Widened

MARINERS are advised that the dredging operations of M Berth in the Inner Harbour of the Port Adelaide River have now been completed. A swath survey was carried out on 17 April 2003.

This technology provides total bottom coverage and indicated a minimum depth of 9.7 m referred to Lowest Astronomical Tide (LAT) over the full width of the new berth. The berth has been widened by 10 m and squared off at its southern end. The size of the new berth box is now 206 m long and 35 m wide.

Navy chart affected: Aus 137.

Local chart: Port Adelaide and Approaches

Publications affected: Australia Pilot, Volume 1 (7th Edition, 1992) page 128.

Adelaide, 23 April 2003.

M. WRIGHT, Minister for Transport

FP 2001/1439 TSA 2003/00738

#### NOTICE TO MARINERS

NO. 22 OF 2003

River Murray-Hogswash Bay-Gum tree fallen into river

MARINERS are advised that an 18 m gum tree has collapsed and fallen into the river at Hogswash Bay in WGS 84 co-ordinates 34°05.569′S, 139°51.578′E. The tree is presently resting on the river bed in about 2.5 m of water and is lying parallel to the river.

The tree is marked with two orange conical and two yellow spherical buoys and will shortly be fitted with flashing red lights. SA Water are making arrangements to remove the tree as soon as practicable. Hence please navigate with caution when navigating in the area.

Adelaide, 29 April 2003.

M. WRIGHT, Minister for Transport

## WATER MAINS AND SEWERS

Office of the South Australian Water Corporation Adelaide, 1 May 2003

## WATER MAINS LAID

Notice is hereby given that the following main pipes or parts of main pipes have been laid down by the South Australian Water Corporation in or near the undermentioned water districts and are now available for a constant supply of water to adjacent land.

## ADELAIDE WATER DISTRICT

THE DISTRICT COUNCIL OF MOUNT BARKER Elizabeth Street, Nairne. p1 Stephens Street, Mount Barker. p4

## PORT ELLIOT WATER DISTRICT

CITY OF VICTOR HARBOR David Street, McCracken. p2

## TANUNDA WATER DISTRICT

BAROSSA COUNCIL Menge Road, Tanunda. p14 and 15

## WATER MAINS ABANDONED

Notice is hereby given that the undermentioned water mains have been abandoned by the South Australian Water Corporation.

## ADELAIDE WATER DISTRICT

THE DISTRICT COUNCIL OF MOUNT BARKER Stephens Street, Mount Barker. p4

## TANUNDA WATER DISTRICT

BAROSSA COUNCIL Menge Road, Tanunda. p14 and 15

## SEWERS LAID

Notice is hereby given that the following sewers have been laid down by the South Australian Water Corporation in the undermentioned drainage areas and are now available for house connections.

## MURRAY BRIDGE COUNTRY DRAINAGE AREA

THE RURAL CITY OF MURRAY BRIDGE Jacaranda Street, Murray Bridge. FB 1112 p46 and 47 Easement in lot 29, Jacaranda Street, Murray Bridge. FB 1112 p46 and 48

## STIRLING COUNTRY DRAINAGE AREA

ADELAIDE HILLS COUNCIL Easement in lot 91 in LTRO FP 203679, Gould Road, Stirling. FB 1111 p48

## VICTOR HARBOR COUNTRY DRAINAGE AREA

CITY OF VICTOR HARBOR David Street, McCracken. FB 1111 p47

## **SEWERS ABANDONED**

Notice is hereby given that the undermentioned sewers have been abandoned by the South Australian Water Corporation.

## ADELAIDE DRAINAGE AREA

CAMPBELLTOWN CITY COUNCIL Easement in lot 256 in LTRO FP 5305, Coventry Drive, Athelstone—100 mm PVC pumping main. FB 1111 p41 Coventry Drive, Athelstone—100 mm PVC pumping main. FB 1111 p41

## MOUNT GAMBIER COUNTRY DRAINAGE AREA

CITY OF MOUNT GAMBIER

Mayfair Crescent, Mount Gambier—150 mm PVC pumping main. FB 1111 p49

A. HOWE, Chief Executive Officer, South Australian Water Corporation.

## WATER RESOURCES ACT 1997

Variation of the Notice of Prohibition of Water Use in the Bremer River Area

PURSUANT to section 16 (9) of the Water Resources Act 1997 (the Act), I, John David Hill, Minister for Environment and Conservation, hereby vary the notice dated 25 February 2003 published pursuant to section 16 (1) of the Act in the *Government Gazette* on 27 February 2003 at page 804 (the notice) in accordance with Schedule 1.

SCHEDULE 1

The notice is varied by extending the period of the notice from 16 May 2003 to 31 August 2003.

Dated 28 April 2003.

JOHN HILL, Minister for Environment and Conservation

## WITNESS PROTECTION ACT 1996

Complementary Witness Protection Law

I, PATRICK CONLON, M.P., Minister for Police and the Minister to whom the administration of the Witness Protection Act 1996 ('the Act') is committed, declare pursuant to section 3(3)(b) of the Act that the Witness Protection (Northern Territory) Act 2002, is a complementary witness protection law. Dated 15 April 2003.

P. CONLON, Minister for Police

# National Parks and Wildlife (Bookmark Biosphere Trust) Proclamation 2003

under section 45L of the National Parks and Wildlife Act 1972

## Preamble

**1.** By proclamation made under section 45B(1) of the *National Parks and Wildlife Act 1972* on 8 April 1993 (*Gazette* 8.4.1993 p 1255) a Development Trust was established and designated the *Murraylands Conservation Trust*.

**2.** By proclamation made under section 45B(3) of the Act on 28 November 1996 (*Gazette* 28.11.1996 p 1746) the Trust was varied and renamed as the *Bookmark Biosphere Trust*.

**3.** It is now intended that the Trust be dissolved.

## Short title

**1.** This proclamation may be cited as the *National Parks and Wildlife (Bookmark Biosphere Trust) Proclamation 2003.* 

## Commencement

2. This proclamation comes into operation on the day on which it is made.

## Interpretation

3. In this proclamation—

"Bookmark Biosphere Trust" means the Development Trust (as varied) referred to in the preamble;

"**the General Reserves Trust**" means the Development Trust of that name established by proclamation under section 45B of the *National Parks and Wildlife Act 1972* on 30 November 1978 (*Gazette* 30.11.1978 p 2096), as varied.

## **Dissolution of Bookmark Biosphere Trust**

4. The Bookmark Biosphere Trust is dissolved.

## Disposal of assets and liabilities of Trust

**5.** The assets and liabilities of the Bookmark Biosphere Trust are transferred to the General Reserves Trust.

Made by the Governor with the advice and consent of the Executive Council on 1 May 2003.

EC03/0036CS

## Youth Court (Designation of Magistrates) Proclamation 2003

under section 9 of the Youth Court Act 1993

## Short title

**1.** This proclamation may be cited as the *Youth Court (Designation of Magistrates) Proclamation 2003.* 

## Commencement

2. This proclamation comes into operation on the day on which it is made.

## **Designation of Magistrates**

3. The Magistrates named in the Schedule are—

- (a) designated as Magistrates of the Youth Court of South Australia; and
- (b) classified as members of that Court's ancillary judiciary.

## Schedule-Magistrates designated as Magistrates of Youth Court

Cathy Helen Deland, SM Paul Marvin Foley, SM Clive William Kitchin, SM

Made by the Governor with the advice and consent of the Executive Council on 1 May 2003.

AGO0089/03CS

## Liquor Licensing (Dry Areas—Long Term) Variation Regulations 2003

under the Liquor Licensing Act 1997

## Contents

Part 1—Preliminary

- 1. Short title
- 2. Commencement

3. Variation provisions

Part 2—Variation of Liquor Licensing (Dry Areas—Long Term) Regulations 1997 (Gazette 6.11.1997 p 1217) as varied

4. Variation of Schedule 1—Long term dry areas

## Part 1—Preliminary

## Short title

**1.** These regulations may be cited as the *Liquor Licensing (Dry Areas—Long Term) Variation Regulations 2003.* 

## Commencement

2. These regulations come into operation on the day on which they are made.

## Variation provisions

**3.** In these regulations, a provision under a heading referring to the variation of specified regulations varies the regulations so specified.

# Part 2—Variation of Liquor Licensing (Dry Areas—Long Term) Regulations 1997 (Gazette 6.11.1997 p 1217) as varied

## Variation of Schedule 1—Long term dry areas

**4.** Schedule 1, item headed "Ceduna and Thevenard—Area 1", column headed "*Period*"—delete "2003" and substitute:

2006

## Note—

As required by section 10AA(2) of the *Subordinate Legislation Act 1978*, the Minister has certified that, in the Minister's opinion, it is necessary or appropriate that these regulations come into operation as set out in these regulations.

## Made by the Governor

with the advice and consent of the Executive Council on 1 May 2003.

No. 44 of 2003 OLGC3/2003

## Public and Environmental Health (Notifiable Diseases) Variation Regulations 2003

under the Public and Environmental Health Act 1987

## Contents

Part 1—Preliminary

- 1. Short title
- 2. Commencement

3. Variation provisions

Part 2—Variation of Public and Environmental Health (Notifiable Diseases) Regulations 1989 (Gazette 7.12.1989 p 1705) as varied

4. Variation of regulation 5—Notifiable and controlled notifiable diseases

## Part 1—Preliminary

## Short title

**1.** These regulations may be cited as the *Public and Environmental Health (Notifiable Diseases) Variation Regulations 2003.* 

## Commencement

2. These regulations will come into operation on the day after the day on which they are made.

## Variation provisions

**3.** In these regulations, a provision under a heading referring to the variation of specified regulations varies the regulations so specified.

## Part 2—Variation of Public and Environmental Health (Notifiable Diseases) Regulations 1989 (Gazette 7.12.1989 p 1705) as varied

## Variation of regulation 5-Notifiable and controlled notifiable diseases

4. (1) Regulation 5(1)—after "Lyssavirus Infection" insert:

Severe Acute Respiratory Syndrome

(2) Regulation 5(2)—after "Lyssavirus Infection" insert:

Severe Acute Respiratory Syndrome

1 May 2003]

## Note—

As required by section 10AA(2) of the *Subordinate Legislation Act 1978*, the Minister has certified that, in the Minister's opinion, it is necessary or appropriate that these regulations come into operation as set out in these regulations.

Made by the Governor with the advice and consent of the Executive Council on 1 May 2003.

No. 45 of 2003. DHS CS 03/23

# FAXING COPY?

IF you fax copy to **Government Publishing SA** for inclusion in the *Government Gazette*, there is **no need** to send a Confirmation Copy to us as well.

This creates confusion and may well result in your notice being printed **twice.** 

Please use the following fax number:

Fax transmission:	(08) 8207 1040
Phone Inquiries:	(08) 8207 1045

Please include a contact person, phone number and order number so that we can phone back with any queries we may have regarding the fax copy.

# **NOTE:** Closing time for lodging new copy (either fax or hard copy) is 4 p.m. on Tuesday preceding the day of publication.

# **Government Gazette notices can be E-mailed.**

The address is:

governmentgazette@saugov.sa.gov.au

Documents should be sent as attachments in Word format.

When sending a document via E-mail, please confirm your transmission with a faxed copy of your document, including the date the notice is to be published.

Fax transmission:(08) 8207 1040Enquiries:(08) 8207 1045

## CITY OF PORT LINCOLN

#### BY-LAW MADE UNDER THE LOCAL GOVERNMENT ACT 1999

#### By-law No. 1—Permits and Penalties

TO provide for a permit system and continuing penalties in Council by-laws, to clarify the construction of such by-laws, and to repeal by-laws.

A. All previous by-laws made or adopted by the Council, prior to the date this by-law is made, are hereby repealed effective from the day on which this by-law comes into operation.

#### 1. Permits

- 1.1 In any by-law of the Council, unless the contrary intention is clearly indicated, the word 'permission' means the permission of the Council given in writing.
- 1.2 The Council may attach such conditions to a grant of permission as it thinks fit, and may vary or revoke such conditions or impose new conditions by notice in writing to the permit holder.
- 1.3 Any permit holder shall comply with every such condition.
- 1.4 The Council may revoke such grant of permission at any time by notice in writing to the permit holder.

## 2. Offences and Penalties

- 2.1 Any person who commits a breach of any by-law of the Council shall be guilty of an offence and shall be liable to a maximum penalty being the maximum penalty referred to in the Local Government Act 1999 that may be fixed by by-law for any breach of a by-law.
- 2.2 Any person who commits a breach of any by-law of the Council of a continuing nature shall be guilty of an offence and, in addition to any other penalty that may be imposed, shall be liable to a further penalty for every day on which the offence is continued, such penalty being the maximum amount referred to in the Local Government Act 1934 and/or the Local Government Act 1999 which may be prescribed by by-law for offences of a continuing nature.

#### 3. Construction

Every by-law of the Council shall be subject to any Act of Parliament and Regulations made thereunder.

The foregoing by-law was duly made and passed at a meeting of the City of Port Lincoln held on 22 April 2003 by an absolute majority of the members for the time being constituting the Council, there being at least two-thirds of the members present.

I. BURFITT, Chief Executive Officer

## CITY OF PORT LINCOLN

BY-LAW MADE UNDER THE LOCAL GOVERNMENT ACT 1999

## By-law No. 2—Moveable Signs

To set standards for moveable signs on streets and roads and to provide conditions for and the placement of such signs.

## 1. Definitions

In this by-law:

- 1.1 'footpath area' means that part of a street or road between the property boundary of the street or road and the edge of the carriageway on the same side as that boundary; and
- 1.2 'moveable sign' has the same meaning as in the Local Government Act 1999.

## 2. Construction

A moveable sign displayed on a public street or road shall:

- 2.1 be of a kind known as an 'A' Frame or Sandwich Board sign, an 'inverted "T"' sign, or a flat sign;
- 2.2 be well constructed and maintained in good condition so as not to present a hazard to any member of the public;

- 2.3 be of strong construction so as to be stable when in position and to be able to keep its position in adverse weather conditions with no sharp or jagged edges or corners;
- 2.4 not be unsightly or offensive in appearance or content;
- 2.5 not contain flashing parts;
- 2.6 be constructed of timber, metal, plastic or plastic coated cardboard, or a mixture of such materials;
- 2.7 not exceed 1 m in perpendicular height, or have a base with any side exceeding 900 mm in length;
- 2.8 not have a display area exceeding 1 m<sup>2</sup> in total or, if the sign is two-sided, 1 m<sup>2</sup> on each side;
- 2.9 be stable when in position;
- 2.10 in the case of an 'A' Frame or Sandwich Board sign:
  - 2.10.1 be hinged or joined at the top;
  - 2.10.2 be of such construction that its sides shall be securely fixed or locked in position when erected;
- 2.11 in the case of an 'inverted "T" sign, contain no struts or supports that run between the display area and the base of the sign.

3. Position

- 3.1 A moveable sign shall only be positioned on a public street or road on the footpath area subject to the following conditions. Where there is no kerb to define the footpath, a set back of 500 mm from the edge of the carriageway is required;
- 3.2 in the case of a flat sign, must be in line with and against the property boundary of the street or road;
- 3.3 must be no less than 2 m between the sign and any structure, fixed object, tree, bush or plant (including another moveable sign);
- 3.4 must not be placed on a sealed part of any footpath area, unless the sealed part is wide enough to contain the sign and still leave a clear thoroughfare at least 1.2 m wide;
- 3.5 not within 2 m of the corner of a street or road;
- 3.6 must be adjacent to the premises of the business to which it relates.

#### 4. Restrictions

A moveable sign shall:

- 4.1 display material which advertises a business being conducted on commercial premises adjacent to the sign, or the products available from that business;
- 4.2 be limited to one per business premises;
- 4.3 only be displayed when the business is open;
- 4.4 be securely fixed in position such that it cannot be blown over or swept away;
- 4.5 not be in such a position or in such circumstances that the safety of any user of the street or road is at risk;
- 4.6 not be displayed during the hours of darkness unless it is clearly visible;
- 4.7 not to be displayed on a median strip, traffic island or on a carriageway of a street or road.

5. Exceptions

- 5.1 Paragraph 3.5 and paragraph 4.1 do not apply to a moveable sign which is used:
  - 5.1.1 to advertise a garage sale taking place from residential premises;
  - 5.1.2 as a directional sign to an event run by an incorporated association or a charitable body;

5.1.3 with permission.

5.2 Paragraphs 4.1 and 4.2 do not apply to a flat sign, the message of which only contains newspaper headlines and the name of a newspaper.

## 6. Application

This by-law does not apply if:

- 6.1 the moveable sign is placed there pursuant to an authorisation under another Act; or
- 6.2 the moveable sign is designed to direct people to the open inspection of any land or building that is available for purchase or lease; or
- 6.3 the moveable sign is related to a State or Commonwealth election and is displayed during the period commencing on the issue of the writ or writs for the election and ending at the close of polls on polling days.

#### 7. Construction

This by-law is subject to any Act of Parliament and Regulations made thereunder.

The foregoing by-law was duly made and passed at a meeting of the City of Port Lincoln held on 22 April 2003 by an absolute majority of the members for the time being constituting the Council, there being at least two-thirds of the members present.

I. BURFITT, Chief Executive Officer

#### CITY OF PORT LINCOLN

BY-LAW MADE UNDER THE LOCAL GOVERNMENT ACT 1999

## By-law No. 3-Roads

FOR the management of roads vested in or under the control of the Council.

## 1. Definitions

In this by-law:

- 1.1 'authorised person' means a person appointed an authorised person pursuant to section 260 of the Local Government Act 1999;
- 1.2 'electoral matter' has the same meaning as in the Electoral Act 1995 provided that such electoral matter is not capable of causing physical damage or injury to any person within its immediate vicinity;
- 'Emergency Vehicle' has the same meaning as in the Australian Road Rules 1999 and the Road Traffic (Road Rules—Ancillary and Miscellaneous Provisions) Regulations 1999;
- 1.4 'road' has the same meaning as in the Local Government Act 1999.

## 2. Activities Requiring Permission

No person shall without permission on any road:

2.1 Repairs to Vehicles

perform the work of repairing, washing, painting, panelbeating or other work of any nature on or to any vehicle, provided that this paragraph shall not extend to running repairs in the case of breakdown;

2.2 Donations

ask for or receive or indicate that he or she desires a donation of money or any other thing;

2.3 Preaching

preach or harangue;

2.4 Amplification

use an amplifier or other device whether mechanical or electrical for the purpose of amplifying sound or broadcasting announcements or advertisements;

2.5 Horses, Cattle, Camels or Sheep

ride, lead or drive any horse, cattle, camel or sheep, on any street or road in those areas that the Council has designated by resolution;

2.6 Camping

camp or remain overnight.

## 3. Posting of Bills

No person shall, without the Council's permission, post any bills, advertisements or other papers or items on a building or structure on a road except for any electoral matter posted on a building or structure with the authority of a candidate during the course of a Federal, State or Local Government election or Referendum.

## 4. Public Exhibitions and Displays

No person shall, without the Council's permission, allow any public exhibition or display to occur on a road.

## 5. Removal of Animals and Persons

- 5.1 If any animal is found on part of a road in breach of a by-law any person in charge of the animal shall forthwith remove it from that part on the request of any authorised person; and
- 5.2 An authorised person may direct any person who is considered to be committing or has committed a breach of this by-law to leave that part of the road. Failure to comply with that direction forthwith is a breach of this by-law.

## 6. Exemptions

The restrictions in this by-law do not apply to any Police Officer, Council Officer or employee acting in the course and within the scope of that person's normal duties, or to a contractor while performing work for the Council and while acting under the supervision of a Council Officer, or an emergency worker when driving an Emergency Vehicle in an emergency situation.

## 7. Construction

This by-law is subject to any Act of Parliament and Regulations made thereunder.

## 8. Applications of Paragraphs

Paragraph 2.5 of this by-law shall apply only in such portion or portions of the area as the Council may by resolution direct in accordance with section 246 (3) (e) of the Local Government Act 1999.

The foregoing by-law was duly made and passed at a meeting of the City of Port Lincoln held on 22 April 2003 by an absolute majority of the members for the time being constituting the Council, there being at least two-thirds of the members present.

I. BURFITT, Chief Executive Officer

## CITY OF PORT LINCOLN

BY-LAW MADE UNDER THE LOCAL GOVERNMENT ACT 1999

## By-law No. 4-Local Government Land

FOR the management of all land vested in or under the control of the Council.

#### 1. Definitions

In this by-law:

- 1.1 'authorised person' means a person appointed an authorised person pursuant to section 260 of the Local Government Act 1999;
- 1.2 'electoral matter' has the same meaning as in the Electoral Act 1995 provided that such electoral matter is not capable of causing physical damage or injury to any person within its immediate vicinity;
- 1.3 'Emergency Vehicle' has the same meaning as in the Australian Road Rules 1999 and the Road Traffic (Road Rules) Ancillary and Miscellaneous Provisions Regulations 1999;
- 1.4 'Foreshore' means the area between the Low Water Mark on the seashore and the nearest boundary of:
  - 1.4.1 a road;
  - 1.4.2 a section;
  - 1.4.3 a public reserve; or

- 1.4.4 land comprised in a land grant, Crown Land or Crown Licence.
- 1.5 'local government land' means all land vested in or under the control of the Council (except streets and roads);
- 1.6 'Low Water Mark' means the lowest meteorological tide;
- 1.7 'vehicle' has the same meaning as in the Australian Road Rules 1999.

#### 2. Activities Requiring Permission

No person shall without permission on any local government land:

- 2.1 Vehicles Generally
  - 2.1.1 being the driver of a vehicle, fail to obey the indications given by any sign erected by or with the authority of the Council, for regulating traffic or indicating the direction or route to be followed by traffic on that land;
  - 2.1.2 drive or propel a vehicle on any part thereof where the Council has excluded vehicles generally (or of that class) pursuant to section 359 of the Local Government Act 1934;
- 2.2 Vehicles on Foreshore
  - 2.2.1 drive or propel a vehicle onto or from the Foreshore other than by a ramp or thoroughfare constructed or provided by the Council for that purpose;
  - 2.2.2 allow any vehicle to remain stationary on any boat ramp longer than is necessary to launch or retrieve a boat;
  - 2.2.3 drive or propel any vehicle on such a ramp or thoroughfare at a speed greater than 25 km/h;
- 2.3 Trading
  - 2.3.1 Carry on the business of selling or offering or exposing for sale any goods, merchandise, commodity, article or thing; or
  - 2.3.2 Set up a van or other vehicle or stall or other structure, tray, carpet or device for the purpose of buying or selling any goods, merchandise, commodity, article or thing;
- 2.4 Overhanging Articles

suspend or hang any article or thing from any building, verandah, pergola, post or other structure where it might present a nuisance or danger to any person using local government land;

2.5 Entertainers

sing, busk or play any recording or upon any musical instrument so as to appear to be for the purpose of entertaining other persons;

2.6 Donations

ask for or receive or indicate that he or she desires a donation of money or any other thing;

- 2.7 Preaching
  - preach or harangue;
- 2.8 Distribute

give out or distribute to any bystander or passer-by any handbill, book, notice, or other printed matter, provided that this restriction shall not apply to any handbill or leaflet given out or distributed by or with the authority of a candidate during the course of a Federal, State or Local Government Election or to a handbill or leaflet given out or distributed during the course and for the purpose of a Referendum;

2.9 Handbills on Cars

place or put on any vehicle any handbill, advertisement, notice or printed matter except for any electoral matter posted on a vehicle with the authority of a candidate during the course of a Federal, State or Local Government election or Referendum;

2.10 Amplification

use an amplifier or other device whether mechanical or electrical for the purpose of amplifying sound or broadcasting announcements;

2.11 Removing Soil etc.

carry away or remove any soil, clay, gravel, sand, timber, stones, pebbles or any part of the land;

2.12 Depositing Soil

Deposit any soil, clay, gravel, sand, timber, stones, pebbles or any other matter on the land;

2.13 Digging Soil

To which this subparagraph applies, in accordance with paragraph 8 of this by-law, dig the soil to collect worms, grubs or insects;

2.14 Picking Fruit etc.

pick fruit, nuts or berries from any trees or bushes thereon;

- 2.15 Games
  - 2.15.1 participate in any game, recreation or amusement which involves the use of a ball, missile or other object which by the use thereof may cause or be likely to cause injury or discomfort to any person being on or in the vicinity of that land or detract from or be likely to detract from another person's lawful use and enjoyment of that land;
  - 2.15.2 play any organised competition sport, as distinct from organised social play, in accordance with paragraph 8 of this by-law;
- 2.16 Athletic and Ball Sports
  - 2.16.1 to which this subparagraph applies, in accordance with paragraph 8 of this by-law, promote, organise or take part in any organised athletic sport;
  - 2.16.2 to which this subparagraph applies, in accordance with paragraph 8 of this by-law, play or practice the game of golf;
- 2.17 Smoking

smoke tobacco or any other substance in any building or part thereof;

2.18 Closed Lands

enter or remain on any part of local government land:

- 2.18.1 at any time during which the Council has declared that the part shall be closed to the public, and which is indicated by a sign adjacent to the entrance to that part;
- 2.18.2 where the land is enclosed with fences and/or walls, and gates have been closed and locked; or
- 2.18.3 where admission charges are payable, for that person to enter that part without paying those charges;
- 2.19 Tents

(except with the Council or other Government authority) erect any tent or other structure of calico, canvass, plastic or similar material as a place of habitation;

2.20 Camping

camp or remain overnight;

- 2.21 Fauna
  - 2.21.1 take, interfere with or disturb any animal or bird or the eggs or young of any animal or bird;
  - 2.21.2 disturb, interfere with or damage any burrow, nest or habitat of any animal or bird; or
  - 2.21.3 use, possess or have control of any device for the purpose of killing or capturing any animal or bird;

## 2.22 Flora

- 2.22.1 take, uproot or damage any plant;
- 2.22.2 remove, take or disturb any soil, stone, wood, tender or bark;
- 2.22.3 collect or take any dead wood or timber for the purpose of using the same to make or maintain a fire; or
- 2.22.4 ride or drive any vehicle or animal or run, stand or walk on any flowerbed or garden plot;

## 2.23 Animals

- 2.23.1 allow any stock to stray into or depasture therein;
- 2.23.2 allow any animal to damage any flower bed, garden plot, tree, lawn or other item or place;

## 2.24 Fires

light any fire except:

- 2.24.1 in a place provided by the Council for that purpose; or
- 2.24.2 in a portable barbeque, as long as the barbeque is used in an area that is clear of flammable material;
- 2.25 Fireworks

use, discharge or explode any fireworks;

2.26 Swimming

swim or bathe in any pond or lake to which this subparagraph 2.26 applies;

## 2.27 Bridge jumping

- jump or dive from any bridge;
- 2.28 Boat Ramps

launch or retrieve a boat to or from any pond or lake to which this subparagraph 2.28 applies;

- 2.29 Use of Boats
  - 2.29.1 hire out a boat or otherwise use it for commercial purposes in any pond or lake; or
  - 2.29.2 hire out a boat on or from any part of the Foreshore;
- 2.30 Toilets

in any public convenience on local government land:

- 2.30.1 urinate other than in a urinal or pan or defecate other than in a pan set apart for that purpose;
- 2.30.2 smoke tobacco or any other substance;
- 2.30.3 deposit anything in a pan, urinal or drain that is likely to cause a blockage;
- 2.30.4 use it for a purpose for which it was not designed or constructed;
- 2.30.5 enter any toilet that is set aside for use of the opposite sex except where—
  - (a) a child under the age of five years accompanied by an adult person; and/or
  - (b) to provide assistance to a disabled person;

## 2.31 Cemeteries

comprising a cemetery:

- 2.31.1 bury or inter any human or animal remains;
- 2.31.2 erect any memorial.

## 3. Posting of Bills

No person shall without the Council's permission post any bills, advertisements or other papers or items on a building or structure on local government land or other public place except for any electoral matter posted on a building or structure with the authority of a candidate during the course of a Federal, State or Local Government election or Referendum.

## 4. Prohibited Activities

No person shall on any local government land:

4.1 Use of Equipment

use any form of equipment or property belonging to the Council other than in the manner and for the purpose for which it was designed or set aside;

4.2 Repairs to Vehicles

perform the work of repairing, washing, painting, panelbeating or other work of any nature on or to any vehicle, provided that this paragraph shall not extend to running repairs in the case of breakdown;

4.3 Annoyances

annoy or unreasonably interfere with any other person's use of the land by making a noise or creating a disturbance that has not been authorised by the Council;

4.4 Directions

fail to comply with any reasonable direction or request from an authorised person of the Council relating to:

- 4.4.1 that person's use of the land;
- 4.4.2 that person's conduct and behaviour on the land;
- 4.4.3 that person's safety on the land; or
- 4.4.4 the safety and enjoyment of the land by other persons;
- 4.5 Missiles

throw, roll or discharge any stone, substance or missile to the danger of any person or animal;

4.6 Glass

wilfully break any glass, china or other brittle material;

4.7 Defacing Property

deface, paint, write, cut names or make marks on or fix bills or advertisements to any tree, rock, gate, fence, building, sign or other property of the Council therein except for any electoral matter posted on a building or structure with the authority of a candidate during the course of a Federal, State or Local Government election or Referendum;

- 4.8 Horses, Cattle, Camels or Sheep
  - 4.8.1 send, drive, lead, ride or take any horse, cattle, camel or sheep or permit any horse, cattle, camel or sheep to be sent, driven, led, ridden or taken on any land which the Council has, by resolution, declared to be prohibited for such purpose;
  - 4.8.2 allow any horse, cattle, camel or sheep to be let loose or left unattended on any land which the council has, by resolution, declared to be prohibited for such purpose.
- 5. Removal of Animals and Persons
  - 5.1 If any animal is found on any part of local government land in breach of a by-law:
    - 5.1.1 any person in charge of the animal shall forthwith remove it from that part on the request of an authorised person; and
    - 5.1.2 any authorised person may remove it therefrom if the person fails to comply with the request, or if no person is in charge of the animal.
  - 5.2 An authorised person may direct any person who is considered to be committing or has committed a breach of this by-law to leave that part of the local government land. Failure to comply with that direction forthwith is a breach of this by-law.
- 6. Sand Dunes, Coastal Slopes and Cliffs

No person shall:

6.1 destabilise sand on a sand dune, by any means so as to cause it to unnecessarily mass waste down slope;

- 6.2 destroy, remove or cause interference to live or dead vegetation within a sand dune, coastal slope or coastal cliff;
- 6.3 introduce non-indigenous flora or fauna or dump any material in a sand dune;
- 6.4 carry out any other activity that may damage or threaten the integrity of sand dunes, coastal slopes or cliffs.

## 7. Exemptions

The restrictions in this by-law do not apply to any Police Officer, Council Officer or employee acting in the course and within the scope of that person's normal duties, or to a contractor while performing work for the Council and while acting under the supervision of a Council Officer, or an emergency worker when driving an Emergency Vehicle in an emergency situation.

#### 8. Application of Paragraphs

Any of subparagraphs 2.13, 2.15.2, 2.16, 2.26 and 2.28, of this by-law shall apply only in such portion or portions of the area as the Council may by resolution direct in accordance with Section 246 (3) (e) of the Local Government Act 1999.

## 9. Construction

This by-law is subject to any Act of Parliament and Regulations made thereunder.

The foregoing by-law was duly made and passed at a meeting of the City of Port Lincoln held on 22 April 2003 by an absolute majority of the members for the time being constituting the Council, there being at least two-thirds of the members present.

I. BURFITT, Chief Executive Officer

#### CITY OF PORT LINCOLN

BY-LAW MADE UNDER THE DOG AND CAT MANAGEMENT ACT 1995 AND THE LOCAL GOVERNMENT ACT 1999

## By-law No. 5—Dogs

FOR the management and control of dogs within the Council's area.

#### 1. Definitions

In this by-law unless the context otherwise requires:

- 1.1 'Act' means the Dog and Cat Management Act 1995;
- 1.2 'approved kennel establishment' means a building, structure or area approved by the relevant authority, pursuant to the Development Act 1993 for the keeping of cats and/or dogs on a temporary or permanent basis;
- 1.3 'council land' means all parklands, reserves, ornamental grounds, streets, roads, jetties, bridges, foreshore, public places and other land vested in or under the control of the Council;
- 1.4 'dog' means an animal of the species *canis familiaris* but does not include a dingo or cross of a dingo;
- 1.5 'premises' means any domestic and non-domestic premises, except a kennel establishment in respect of which a development authorisation is in force under the Development Act 1993.

#### 2. Dog Free Areas

No person shall on any Council land to which this paragraph applies, in accordance with paragraph 6 of this by-law cause suffer or permit any dog under that person's control, charge or authority to be, or remain in that place.

#### 3. Dogs on Leash Areas

No person shall on any Council land to which this paragraph applies, in accordance with paragraph 6 of this by-law, cause, suffer or permit any dog under that person's control, charge or authority to be or remain in that public place unless such dog is restrained by a strong leash not exceeding 2 m in length and either tethered securely to a fixed object or held by a person capable of controlling the dog and preventing it from being a nuisance or a danger to other persons. 4. Dog Exercise Areas

- 4.1 Any person may enter upon any part of Council land to which this paragraph applies in accordance with paragraph 6 of this by-law, for the purpose of exercising a dog under his or her control;
- 4.2 Where a person enters upon such part of Council land for that purpose, he or she shall ensure that the dog or dogs under his or her control remain under effective control (within the meaning of the Dog and Cat Management Act 1995) while on the land;
- 4.3 Signs shall be erected to denote the land to which this paragraph applies, and information shall be provided to the public in a manner determined by the Council's Chief Executive Officer to inform the public about such land.

#### 5. Limit On Dog Numbers

- 5.1 The limit on the number of dogs kept in any dwelling within the City of Port Lincoln shall be two dogs;
- 5.2 No person shall, without obtaining the written permission of the Council, keep any dog on any premises where the number of dogs on those premises exceeds the limit unless the premises are an approved kennel establishment.

## 6. Application of Paragraphs

Any of paragraphs 2, 3 and subparagraph 4.1 of this by-law shall apply only in such portion or portions of Council land as the Council may by resolution direct in accordance with section 246 (3) (e) of the Local Government Act 1999.

## 7. Construction

This by-law is subject to any Act of Parliament and Regulations made thereunder.

The foregoing by-law was duly made and passed at a meeting of the City of Port Lincoln held on 22 April 2003 by an absolute majority of the members for the time being constituting the Council, there being at least two-thirds of the members present.

I. BURFITT, Chief Executive Officer

## CITY OF VICTOR HARBOR

#### Change of Meeting Dates

NOTICE is hereby given that, due to the close of voting for the 2003 council elections being held on Monday, 12 May 2003 at 12 noon, the Development Assessment Panel and Council Meetings scheduled for that date will now be held on:

Monday, 5 May 2003: Development Assessment Panel—5.30 p.m. Ordinary Council—7 p.m.

G. K. MAXWELL, City Manager

## CLARE AND GILBERT VALLEYS COUNCIL

ROADS (OPENING AND CLOSING) ACT 1991

Erratum

IN Government Gazette of 17 April 2003, page 1788, first notice appearing, for the heading Temporary Road Closure, read Road Closure.

[\*]

## DISTRICT COUNCIL OF MOUNT REMARKABLE

Appointment of Authorised Officer-Fallen Timber Collection

NOTICE is hereby given that Dianne Lyn Pech has been appointed as an authorised person, pursuant to section 260 of the Local Government Act 1999 for the purposes of policing the council's removal of fallen timber policy for the whole of the council area.

P. J. MOORE, Chief Executive Officer

## UNCLAIMED MONEYS ACT 1891

## Register of Unclaimed Moneys held by CGU Insurance for the Year 1995

Name and Address of Owner	Policy Number	Amount \$
Rural Merchandise Traders, 85 Balmoral Avenue, Warradale, S.A. 5046	15D 0887396 02	66.99
Halfway Hotel, c/o P.O. Box 796, Salisbury, S.A. 5108	15D 965921301	111.00
A. N. and K. M. Oliver, RMB 6175, Yea, Vic. 3717	06A 264897710	157.00
A. J. Hudson, c/o 150 Grenfell Street, Adelaide, S.A. 5000	06M 4368307 12	300.00
M Adamou, 1/25 Osborne Avenue, Salisbury Plains, S.A. 5109	06A 546957800	80.76
R. S. J. Fung Syng, 6 Heath Street, Whyalla, S.A. 5600	23A 5468457 00	70.67
W. L. and B. L. Lazarus, 85 Glen Ross Road, Sinnamon Park, Qld 4073	06U 9147921 01	66.16
Northern Suburbs Glass Service, c/o 7 St Peters Place, Salisbury, S.A. 5108	06C 9494542	75.00
Telecom, c/o G.P.O. Box 514, Adelaide, S.A. 5000	18A 636577801	429.00
Garibaldi Smallgoods Pty Ltd, c/o 16 Aberfeldy Avenue, Woodville, S.A. 5011	17M 0596641 13	148.50
C. P. Zhu and L. Ping, 8 Hopson Street, Torrensville, S.A. 5031	23A 636982002	97.00
Game Mania, (Unknown Address)	06A 187422802	90.00
T. Richards, c/o 40 Bacton Street, Evanston, S.A. 5116	06B 6366939	770.00
Nippon Fire & Marine Insurance, 90 Arthur Street, North Sydney, N.S.W. 2060	Balance Cheque	1 558.71
C. S. Collas, 418 Clapton Road, Marryatville, S.A. 5068	06U 378822202	275.80
D. D. Ford (Roof Rite), 9 Wilkins Street, Enfield, S.A. 5085	06A 718560901	390.00
Ridge Contracting, P.O. Box 37813, Winnellie, N.T. 0822	24C 062773102	138.00
A. M. Wall, 3/531 Anzac Highway, Glenelg North, S.A. 5045	06B 8372809	110.00
Electric Power Tool Service, c/o 38 Holden Avenue, Woodville West, S.A. 5011	06A 5478796	96.00
M. Minach and D. Roberts, 23 Argent Street, Broken Hill, N.S.W. 2880	06B 637118001	114.50
N. Millington & Associates, P.O. Box 21, Goodwood, S.A. 5034	10M 9420537	82.58
M. S. McLeod Holdings Pty Ltd, (Address Unknown)	24F 8136709 00	500.00
Strata Plan, 7255, c/o 6 West Street, Seacliff, S.A. 5049	06S 9416021	74.36
M. J. and T. A. Corbett, 1146 Lower North East Road, Highbury, S.A. 5089	06U 3784551 02	85.06
D. Patey Johns, 9 Narelle Court, Hope Valley, S.A. 5090	06A 813419900	124.50
Zuellig Insurance Brokers, c/o 84 Smith Street, Darwin, N.T. 0800	04V 963204466	112.84
A. M. Cosgrove, 19 Modler Road, Morphett Vale, S.A. 5162	06U 378786804	84.57
Heath Fielding Aust Pty Ltd, 13 King William Street, Unley, S.A. 5061	06A 965061666	399.62
Union Insurance Co., Sydney, N.S.W. 2000	24F 461716101	840.00
Bright Eyes Sunglasses, (Address Unknown)	06A 0623591 02	99.00
Ironstone Nominees, P.O. Box 47, Booborowie, S.A. 5417	35B 964762404	125.71
Telstra, Adelaide, S.A. 5000	15D 765669901	371.00
R. C. Pitt, (Unknown Address)	04D 718018502	112.50
P. F. Townsend, (Unknown Address)	06A 792880200	104.00
D. M. Oliver and L. A. Liddell, (Address Unknown)	06C 792420800	188.16
M. Fleming, c/o Post Office, Darwin, N.T. 0800	03C 307444709	1 000.00
Laubman & Pank, 7 Pirie Street, Port Pirie, S.A. 5540	06U 831717001	319.25
I. Davey, 18 Allington Street, Elizabeth Grove, S.A. 5112	06A 6370779	311.91
D. H. Bredberg, 30 Deslandes Street, Ethelton, S.A. 5015	06A 7928200	141.00
P. L. Jacobs and N. Goode, 3/92 Rudall Avenue, Whyalla, S.A. 5600	06B 5467674	50.15

## UNCLAIMED MONEYS ACT 1891

Register of Unclaimed Moneys held by CGU Insurance for the Year 1996

Name and Address of Owner	Policy Number	Amount \$
P. W. Mehuish and C. Manning, 18 Hindmarsh Boulevard, Evanston, S.A. 5116	23A 7923572	247.40
F. W. Davidson & Associates (Address Unknown)	24F 9412666	158.00
National Commercial Services, P.O. Box 13, North Adelaide, S.A. 5006	24C 0888146	104.40
Murray Maintenance, 38 Holden Avenue, Woodville West, S.A. 5012	06A 5478796	720.00
C. Merritt, 3/30 Tallack Street, Windsor Gardens, S.A. 5087	06A 7669126	71.00
Pirie Plants & Palms, c/o 24 Pelham Road, Port Pirie, S.A. 5540	06L 1736154	193.00
I. M. and J. A. Ottaway, c/o P.O. Box 375, Whyalla, S.A. 5600	06B 5466670	61.30
Commercial Union Insurance, 150 Grenfell Street, Adelaide, S.A. 5000	06C 3933912	85.00
I. M. and J. A. Ottaway, c/o P.O. Box 375, Whyalla, S.A. 5600	06B 5466670	107.30
Lock Bowling Club, Port Augusta, S.A. 5700	17M 2781597	678.17
Lock Bowling Club, Port Augusta, S.A. 5700	17M 2781597	677.67
Bridgelands, (Address Unknown)	06A 5468130	179.00
U. and M. Buckmann, 2/17 Gotham Street, Leanyer, N.T. 0810	06U 9143872	50.61
Strata Corp 11338 Inc., 66 Mary Street, Largs Bay, S.A. 5016	Unknown	50.00
J. K. Wells, 26 Tudor Avenue, Dulwich, S.A. 5065	06A 9964822	64.12
S. G. Alexander, 128 Perrybar Road, Hallett Cove, S.A. 5158	23B 7921851	161.53
D. G. Beaumont & A. L. Pick, 2 Hillview Street, Dulwich, S.A. 5065	06U 3784219	55.38
G. Rozenbilds, 36 Ethel Street, Forestville, S.A. 5035	06Z 3775590	113.13
Vines Furniture One, Pindara Downs, Tibooburra, N.S.W. 2880	35R 0011349	223.50
John Martins, 184 Diagonal Road, Warradale, S.A. 5046	06B 3113979	67.95
Birdwood Crash Repairs, 20 Pleasant Grove, Holden Hill, S.A. 5088	23A 7931916	100.00
Saunders Jewellers, 88 Mills Street, Whyalla Norrie, S.A. 5608	06M 3070964	190.00
Carpet Masters, 22 Phelps Court, Fulham, S.A. 5024	06L 5478414	114.00
OPŜM, (Address Unknown)	06A 7187588	322.90

Name and Address of Owner	Policy Number	Amount \$
P. Bryan, 7 Clyde Terrace, Mount Compass, S.A. 5210	06A 1996497	107.00
F. Valiyff, 2/43 Fairview Terrace, Clearview, S.A. 5085	06A 7925359	57.51
Mark Pascoe Builders, 89 Burke Street, Broken Hill, N.S.W. 2880	06B 965196	340.00
R. B. Bartholomaelis, 19 Hermitage Street, Morphett Vale, S.A. 5162	04D 9659159	500.00
I. J. Murnane, 35 Dalrymple Way, Greenwith, S.A. 5125	06A 8135821	400.00
Jones & White General Builders, 21 Millowick Street, Whyalla, S.A. 5600	06C 9497560	210.00
S. J. and D. E. Favill, 91A Partridge Street, Glenelg South, S.A. 5045	06U 9147661	54.82
Nippon Fire and Marine, c/o CGU Insurance, Sydney, N.S.W. 2000	Balance of account	219.58
Alexander Sails, c/o 65 The Esplanade, Henley Beach, S.A. 5022	Unknown	195.00
M. Griffiths, 5 Elder Court, Golden Grove, S.A. 5125	06A 7935009	127.08
D. M. Stephens, 11 Babilla Street, Fairview Park, S.A. 5126	06U 6978706	649.94
C. M. and J. A. Steele, 47 Laburnam Drive, Greenwith, S.A. 5125	23A 1997350	73.63
B. D. and F. E. Lane, 31 Florence Avenue, Blair Athol, S.A. 5084	06N 9425628	352.98
E. I. Thick, 2/38 Goodwin Circuit, Golden Grove, S.A. 5125	Unknown	79.33
S. Hunter, 53 Sportsmans Drive, West Lakes, S.A. 5021	Unknown	97.27
Hertz, c/o Currie Street, Adelaide, S.A. 5000	24F 7923715	1 500.00
S. G. and S. G. Davies, P.O. Box 599, Merbein, Vic. 3505	06F 1864994	651.76
Clarksons, c/o 66 Nicholls Crescent, Burton, S.A. 5110	06A 1998121	162.00
S. and C. Morgan, 4/7 Battarbee Street, Alice Springs, N.T. 0870	06A 2695117	245.42
P. J. Brown, 13 Mattingley Street, Smithfield Plains, S.A. 5114	06U 6977916	337.97
G. A. Tardivo, 5 Usk Court, Para Hills, S.A. 5096	06A 8143533	93.57
R. A. J. Pty Ltd, 54 Hyde Street, Adelaide, S.A. 5000	06B 0060515	195.00
A. Daniels, 561 Fisher Street, Broken Hill, N.S.W. 2880	06B 5467136	65.00
M. W. Roofing, 20 Elgin Way, Flagstaff Hill, S.A. 5159	06C 7645991	105.00
G. R. Stutley, P.O. Box 64, Kimba, S.A. 5641	06Z 3778852	100.00
T. Szejkowski, 8 Fetherstone Drive, Hackham West, S.A. 5163	06U 8314042	60.00
Strata Body 3789 Inc., 15A Barcelona Drive, Happy Valley, S.A. 5159	06S 6319823	400.00
I. and M. Trifu, 12 Ranger Street, Elizabeth Park, S.A. 5113	06A 8136265	143.00
T. Szejkowski, 8 Fetherstone Drive, Hackham West, S.A. 5163	06U 8314042	495.00
TIO Finance & Insurance, Post Office, Darwin, N.T. 0800	06C 3946384	200.00
Leadlight Creations, c/o 1 Rippon Road, Clarence Park, S.A. 5034	06C 8287410	62.00
E. H. and L. C. Sires, P.M.B. 7, Elliston, S.A. 5670	24B 1737435	2 300.00
A. G. Wark, 4/26 Myrtle Road, Seacliff, S.A. 5049	Unknown	86.22
D. and D. Toigo, P.O. Box 293, Broken Hill, N.S.W. 2880	Unknown	183.79
J. Larky and F. Right, 3 Susan Street, Hindmarsh, S.A. 5007	Unknown	200.00
T. A. Steele, 2 Robert Court, Salisbury, S.A. 5108	Unknown	50.00
AMP, P.O. Box 8220, Adelaide, S.A. 5000	Unknown	778.29
Super Elliotts, (Address Unknown)	Unknown	614.00
A1 Flooring, (Address Unknown)	Unknown	370.00

## UNCLAIMED MONEYS ACT 1891

## Register of Unclaimed Moneys held by Hills Industries Limited over \$10-1995 Dividend

Name of Owner on Books and Last Known Address	Amount Due to Owner \$
Angwin, William Jack, Box 98, Clarendon, S.A. 5157	46.00
Ashley, Eric Richard (deceased), P.O. Box 563, Revesby, N.S.W. 2212	43.45
Bell, Neil, 16 Dakota Place, Raby, N.S.W. 2566	11.50
Bismire (deceased), Norman, Adams and Garde, P.O. Box 107, Moorabbin, Vic. 3189	18.96
Byrne, David James, 10 Eton Street, Colonel Light Gardens, S.A. 5041	23.65
Cairo, Francesco Angelo Diego, 17 Albermarle Avenue, Trinity Gardens, S.A. 5068	18.00
Cullen, Allen (deceased), 13 Črown Street, Dover Gardens, S.A. 5048	36.80
Davis, Kerri Lee, 27 Desmond Road, Hackham East, S.A. 5163	16.50
Di Bernardino, Claude, 8 Fielding Way, Templestow, Vic. 3106	24.84
Dolley, Ida (deceased), P.O. Box 378, Melrose Park, S.A. 5039	14.72
El Hassan, Helen, 2 Illawong Street, Lugarno, N.S.W. 2210	16.50
Emberton, John Clarence, 44 Ackland Avenue, Christies Beach, S.A. 5165	47.61
Feagaiga, Soaga Constantina, 4 Maytime Street, Otara, N.Z.	11.50
Gordon, Lisa Louise, 16 Honeyeater Place, Carrum Downs, Vic. 3201	33.88
Harmer, Margaret Ann, 19 Devona Street, Aspley, Qld 4034	17.49
Haworth, Michael James, 52 Magenta Street, Wavell Heights, Qld 4012	117.00
Herd, Betty Maude, G.P.O. Box 471, Adelaide, S.A. 5000	72.93
Herd, Philip Esson, G.P.O. Box 471, Adelaide, S.A. 5000	515.13
Herd, Philip Esson and Betty, G.P.O. Box 471, Adelaide, S.A. 5000	203.39
Hughes, Barbara Josephine, 1/154 Esplanade, Paradise Point, Qld 4216	39.56
Ings, Gary Stephen, 30 Grandview Drive, Seacombe Heights, S.A. 5047	66.00
Jakubowski, Andrzej, 15/13 Epstein Drive, Morphett Vale, S.A. 5162	36.00
Jeffery, Robert, 17 Scott Road, Wanneroo, W.A. 6065	40.25
Kirkby, Glenda Kay, 7 Chester Street, Moree, N.S.W. 2400	16.56
Kirkby, Richard John, 7 Chester Street, Moree, N.S.W. 2400	32.89
L. H. D. Lane Nominees Pty Ltd, 19 Humphrey Street, Balaklava, S.A. 5461	240.00
MacMillan, Kathleen Mary, 21 Tocal Road, Bolwarra Heights, N.S.W. 2320	47.88

Name of Owner on Books and Last Known Address	Amount Due to Owner \$
Marcus, Josephus Willem, P.O. Box 378, Melrose Park, S.A. 5039	15.87
Martin, Robert John (deceased), 9 Kelly Street, Clare, S.A. 5453	41.47
Mitrevski, Lewis, 1/10 Dalcassia Street, Hurstville, N.S.W. 2220	11.50
Moreton, Donald Anthony, 8 Wallace Street, Burwood, N.S.W. 2134	232.21
Morland, Ian Edward, P.O. Box 15, Hughes, A.C.T. 2605	12.96
Opitz, Thomas Lindsay, P.O. Box 39898, Winnellie, N.T. 0820	12.42
Page, Michael Gilbert, 17 Gow Avenue, Lilli Pilli, N.S.W. 2229	91.31
Parkin, Patricia, 1 Brigid Street, Christie Downs, S.A. 5164	19.25
Pettingill, Hadyn and Dionne, RMB 2456, Portland, Vic. 3305	12.00
Prior, John Raymond, 14 Catalina Court, Karingal, Vic. 3199	36.80
Robinson, Simon, 26 Northumberland Road, Onkaparinga Hills, S.A. 5163	16.50
Rothe, Peter Robert, 198 Coromandel Parade, Coromandel Valley, S.A. 5051	82.44
Russell, Ronald Albert, P.O. Box 378, Melrose Park, S.A. 5039	95.45
Sefo, Tino, 4/8 Jack Browne Place, Otahuhu, Auckland, N.Z	48.99
Severich, Lourdes, Lot 21, Rothbury Street, Enensor, N.S.W. 2176	34.10
Silverstone, Warren, P.O. Box 378, Melrose Park, S.A. 5039	17.48
Snesby, Stephanie, P.O. Box 378, Melrose Park, S.A. 5039	47.61
Song, Je Ho, 5/28 Morwick Street, Strathfield, N.S.W. 2135	16.50
Staines, Jeffrey Colvin, P.O. Box 52H, Edge Hill, Qld 4870	23.65
Szillat, Mark Bruno, 25 John Street, Wandin North, Vic. 3139	21.00
Van Leuverden, Charles, Flat 7, 62 Potter Street, Dandenong, Vic. 3175	16.50
Walker, John P., P.O. Box 378, Melrose Park, S.A. 5039	90.85
West, Gail Denise, 36 Riverdale Road, Helena Valley, W.A. 6056	68.09
Wilson, Leslie John, P.O. Box 656, Strathalbyn, S.A. 5255	36.11
Zimmerman, Wendy Lee, P.O. Box 378, Melrose Park, S.A. 5039	36.11
_ Total	\$2 946.16

## UNCLAIMED MONEYS ACT 1891

Register of Unclaimed Moneys held by Hills Industries Limited over \$10-1996 Dividend

Name of Owner on Books and Last Known Address	Amount Due to Owner \$
Ainsworth, Donald Seymour, P.O. Box 114, Littlehampton, S.A. 5250	22.40
Anderson, Brenton, 2/19 Panmure Place, Woodville North, S.A. 5012	14.00
Angwin, William Jack, Box 98, Clarendon, S.A. 5157	72.00
Ayre, Eileen Elizabeth, 46 Birdwood Street, Parkdale, Vic. 3195	100.00
Bansemer, Allan R. (deceased), c/o 9 Gratwick Street, Gowrie, A.C.T. 2904	142.20
Bawden, Michael Anthony, 2 Hawker Road, Loganholme, Qld 4129	14.00
Bell, Neil, 16 Dakota Place, Raby, N.S.W. 2566	18.00
Blanch, Peter Edward, 9 Ryde Road, Hunters Hill, N.S.W. 2110	108.50
Blasdale, Glynis, 15 Burns Court, Morphett Vale, S.A. 5162	14.00
Boeck, Janet Ann, P.O. Box 231, Edwardstown, S.A. 5039	14.00
Brett, Matthew, 23 Atarua Gardens, Waiatarua, Auckland, N.T	14.00
Buckley, Geoffrey, Durack Gardens, Blunder Road, Inala, Qld 4077	10.64
Buersch, Alice, 4 Bombay Street, Oaklands Park, S.A. 5046	91.10
Chandler, Larissa Jayne, P.O. Box 419, Sutherland, N.S.W. 2232	11.88
Colvin, Kenneth, 84 Daly Street, South Plympton, S.A. 5038	14.00
Cullen, Allen (deceased), 13 Crown Street, Dover Gardens, S.A. 5048	57.60
Daher, Gabriel, 61 Wills Road, Long Point, N.S.W. 2564	14.00
Davies, Bradley Graeme, 3/41-45 Avenell Road, Bayswater, W.A. 6053	10.64
Di Bernardino, Claude, 8 Fielding Way, Templestow, Vic. 3106	38.88
Doig, Peter Hugo (deceased), 97 Dyson Road, Christies Beach, S.A. 5165	18.00
Dolley Ida (deceased), P.O. Box 378, Melrose Park, S.A. 5039	23.04
Emberton, John Clarence, 44 Ackland Avenue, Christies Beach, S.A. 5165	74.52
Feagaiga, Soaga Constantina, 4 Maytime Street, Otara, N.Z.	11.00
Forsyth, Annie Mason, P.O. Box 17, Croydon, N.S.W. 2132	43.40
Glidden, Margaret Ann, 2 Merley Road, Austins Ferry, Tas. 7011	26.00
Gooding, Wayne Edwin, 1 Geraldton Street, Port Noarlunga South, S.A. 5167	21.00
Green, Kevin Robert, 12 Canada Street, Dianella, W.A. 6062	10.80
Griffiths, Brian William, 12 Raffles Street, Mount Gravatt, Qld 4122	10.64
Head, Joan Frances, 14 Licola Road, Heyfield, Vic. 3858	16.00
Heymer, Jenny Marie, 69 Harlen Road, Salisbury, Qld 4107.	14.00
Hickman, Mark Gregory, 14 Rainwood Street, Bracken Ridge, Qld 4017	14.00
Hill, John Albert (deceased), 74 Koonga Avenue, Rostrevor, S.A. 5073	16.94
Hoban, Cameron James, 23/16-24 Chapman Street, Gymea, N.S.W. 2227	14.00
Hodgkinson, Airell K., 31 Lawler Street, North Perth, W.A. 6006	30.96
Howell, Lindsay, P.O. Box 462, Kempsie, N.S.W. 2440	74.52
Hughes, Barbara Josephine, 1/154 Esplanade, Paradise Point, Qld 4216	61.92
Hutton, Edna May, 32 Elmo Avenue, Westbourne Park, S.A. 5041	119.16
Iloilo, Pepe, 13 Harwell Place, Mangere, Auckland, N.Z.	14.00

1861

Name of Owner on Books and Last Known Address	Amount Due to Owner \$
The Insolvency & Trustee, Ser. Aust. < A. M. Thornton>, Level 10, 360 Elizabeth Street, Melbourne, Vic. 3000	14.00
Jacques, Peter Geoffrey, 33 Eucalypt Place, Heritage Park, Qld 4118	14.00
Jakubowski, Andrzej, 15/13 Epstein Drive, Morphett Vale, S.A. 5162 Jeckes, Aaron Elvis, 5 Yalgorup Gardens, Ballajura, W.A. 6066	$108.00 \\ 10.64$
Jillett, Katherine Anne, 98 Tanderra Way, Karana Downs, Qld 4306	24.40
Johnson, Andrew Paul, 11 Tarbolton Gardens, Kinross, W.A. 6028	13.00
Johnson, Robert Charles, 12 Carpenter Crescent, Warriewood, N.S.W. 2102 Jones, Donald Morris, 69 Lawrence Hargreave Road, Warwick Farm, N.S.W. 2170	$304.00 \\ 18.00$
Kingston, Christine Roberta, 9/121 Thompson Road, Panania, N.S.W. 2213	90.02
Kirkby, Glenda Kay, 7 Chester Street, Moree, N.S.W. 2400 Kirkby, Richard John, 7 Chester Street, Moree, N.S.W. 2400	25.92 51.48
Kirkby, Richard John, 7 Chester Street, Moree, N.S.W. 2400 Kleigrewe, Bernhard, 12 Melinda Road, Hackham East, S.A. 5163	51.48 14.00
Kyriazakos, Toula, 36 Greville Avenue, Flinders Park, S.A. 5025	14.00
Le Cornu, Mark Russell, 12 Russell Street, Glenelg North, S.A. 5045 Leu, Esekia, 16 Evelyn Street, Kingston, Qld 4114	$16.20 \\ 14.00$
Lihou, James Alvan, P.O. Box 57, Inman Valley, S.A. 5211	12.60
Lines, Christopher Matthew, 20 Renown Avenue, Tranmere, S.A. 5073	32.40
Ly, Van Thanh, 81 Serviceton Avenue, Inala, Qld 4077 Marcus, Josephus Willem, P.O. Box 378, Melrose Park, S.A. 5039	$14.00 \\ 24.84$
Marcus, Josephus whieli, P.O. Box 578, Menose Park, S.A. 5039 Matalene, Ulae, 14 Stewart Avenue, Panmure, Vic. 3265	40.30
Miljes, Michael, 13 Cameron Road, Aldinga Park, S.A. 5173	15.84
Mitrevski, Lewis, 1/10 Dalcassia Street, Hurstville, N.S.W. 2220	18.00
Mooney, Michael Alexander, 12 Roseville Street, Petrie, Qld 4502 Moore, Bruce, 36 Clancy Street, Padstow Heights, N.S.W. 2211	$10.64 \\ 14.00$
Morgan, Dennis George, 60 Caroline Street, South Yarra, Vic. 3141	132.88
Newbitt, Helen Mary, 457 Ellerslie Panmure Highway, Panmure, N.Z.	18.00
Opitz, Thomas Lindsay, P.O. Box 39898, Winnellie, N.T. 0820 Page, Michael Gilbert, 17 Gow Avenue, Lilli Pilli, N.S.W. 2229	19.44 142.92
Pearce, Ben, 1 Barlow Street, Keysborough, Vic. 3173	14.00
Petrie, Sharon Isabelle, Lot 2, Peterson Road, Officer, Vic. 3809	24.00
Petrou, Peter, 57 Angas Road, Hawthorn, S.A. 5062 Pimlott, Raymond George, 24 Gertrude Street, Morphett Vale, S.A. 5162	$\begin{array}{c} 14.00\\ 14.00 \end{array}$
Prior, John Raymond, 14 Catalina Court, Karingal, Vic. 3199	35.20
R. Allen & Co. Pty Limited, 98 Tuckwell Road, Castle Hill, N.S.W. 2154	270.00
Radosav, Michael, 70 Oaklands Road, Somerton Park, S.A. 5044	45.00
Rapacz, Stanisław, 13 Smugglers Drive, Seaford Rise, S.A. 5169 Read, Douglas George, Site 104, Silver Shores Car Park, Sandstone Point, Qld 4511	$14.00 \\ 14.00$
Ristic, Snezana, 74 English Avenue, Clovelly Park, S.A. 5042	14.00
Robertson, Alexander, 16 Winchester Road, Armadale, W.A. 6112	41.28
Robinson, Dean James, 29 Puriri Road, Whenuapai, Auckland, N.Z Russell, Ronald Albert, P.O. Box 378, Melrose Park, S.A. 5039	$14.00 \\ 149.40$
Savill, Tom Reynolds, 10A Manor Court, Morphett Vale, S.A. 5162	35.00
Schafer, Barbara May, 4 MacIntyre Crescent, Ruse, N.S.W. 2560	52.00
Schumacher, Graham Ronald, Chain Valley Bay Caravan Park, Chain Valley Bay, N.S.W. 2259 Scutchings, Eileen June (deceased), Langhorne Creek, S.A. 5255	23.40 160.00
Sefo, Tino, 4/8 Jack Browne Place, Otahuhu, Auckland, N.Z.	76.68
Sendy, Luzuisminda Salvdes, Unit 3, 531 Anzac Highway, Glenelg North, S.A. 5045	14.00
Severich, Lourdes, Lot 21, Rothbury Street, Enensor, N.S.W. 2176 Seymour, Donald James, 6 Forbes Road, Aldgate, S.A. 5154	$111.60 \\ 14.00$
Shaw, Robert Wayne, Unit 2, 10 Connor Street, Glanville, S.A. 5015	26.88
Silverstone, Warren, P.O. Box 378, Melrose Park, S.A. 5039	27.36
Smith, Gayle Patricia, Lot 4, Old Monbulk Road, Belgrave, Vic. 3160 Snesby, Stephanie, P.O. Box 378, Melrose Park, S.A. 5039	25.56 74.52
Stenning, Robert Authur, 327 Dandenong Road, Armadale, Vic. 3143	36.00
Stevenson, Julian, 9 Wakelin Terrace, O'Sullivan Beach, S.A. 5166	14.00
Szillat, Mark Bruno, 25 John Street, Wandin North, Vic. 3139 Tattersall, Glenn, 36 Marsden Avenue, Mount Eden, Auckland, N.Z.	63.00 10.64
Tofa, Maima, 14 Whitley Crescent, Otara, Auckland, N.Z.	$10.64 \\ 14.00$
Trengove, John Gilbert, 31 Cliff Avenue, Port Noarlunga, S.A. 5167	99.90
Vale, Mark, 16 Parham Crescent, Port Noarlunga, S.A. 5167	14.00
Von Sanden, Kay, 8 Anderson Avenue, Nowra, N.S.W. 2541 Walker, John P., P.O. Box 378, Melrose Park, S.A. 5039	80.60 142.20
Wang, Yok Yine, 23 Abbott Street, Klemzig, S.A. 5087	20.00
Ween, David Brenton, 10 Kearnes Road, Oaklands Park, S.A. 5046	10.64
Wells, Matthew Stephen, 21 Platinum Way, Forrestfield, W.A. 6058 Williams, Glynn Bernard, 678 Morphett Road, Seaview Downs, S.A. 5049	22.68 20.70
Wilson, Colin Roy, 27 Cook Street, Forrest Lake, Qld 4078	35.00
Wilson, Leslie John, P.O. Box 656, Strathalbyn, S.A. 5255	56.52
Wong, Ka Tung, 23 Abbott Street, Klemzig, S.A. 5087 Yang, Yoknhine, 23 Abbott Street, Klemzig, S.A. 5087	$15.00 \\ 15.00$
Yell, Andrew Malcolm, 64 Marlborough Road, Willoughby, N.S.W. 2068	12.70
Young, David Ross, 40 Omama Road, Murrumbeena, Vic. 3163	14.00
Zimmerman, Wendy Lee, P.O. Box 378, Melrose Park, S.A. 5039	56.52
Total	\$4 680.24

# ATTENTION

CUSTOMERS requiring a proof of their notice for inclusion in the *Government Gazette*, please note that the onus is on you to inform **Government Publishing SA** of any subsequent corrections by **10 a.m. on Thursday**, which is our publication deadline.

For any corrections to your notice please phone 8207 1045 or Fax 8207 1040 **before** 10 a.m. on Thursday.

If we do not receive any communication by 10 a.m. on Thursday (day of publication) we will presume the notice is correct and will print it as it is.

**Remember**—the onus is on you to inform us of any corrections necessary to your notice.

NOTE: Closing time for lodging new copy (electronically, fax or hard copy) is 4 p.m. on Tuesday preceding the day of publication. Phone 8207 1045—Fax 8207 1040. Email: governmentgazette@saugov.sa.gov.au