No. 83 5291

SUPPLEMENTARY GAZETTE



THE SOUTH AUSTRALIAN

GOVERNMENT GAZETTE

www.governmentgazette.sa.gov.au

PUBLISHED BY AUTHORITY

ALL PUBLIC ACTS appearing in this GAZETTE are to be considered official, and obeyed as such

ADELAIDE, FRIDAY, 27 NOVEMBER 2009

DEVELOPMENT REGULATIONS 2008

COMPLYING DEVELOPMENT—REGULATION 8A AND SCHEDULE 4

Areas Revoked and New Areas Determined by the Minister for the Purposes of Schedule 4— Complying Development, Clause 2B—New Dwellings

Preamble

For the purposes of section 35 of the Development Act 1993, the development of new dwellings that are located within areas determined by the Minister and that meet the requirements of Clause 2B of Schedule 4 of the Development Regulations will be complying development.

The Minister has decided to extend the areas within which the new dwelling complying development provisions apply and to produce Residential Code Maps showing the areas to which Clause 2B of Schedule 4 applies.

In order to give effect to this determination the Minister has decided to revoke all previous determinations and to include all areas to which Clause 2B, Schedule 4 now applies within the new determination.

NOTICE

PURSUANT to Schedule 4, Clause 2B (1) of the Development Regulations 2008, I, Paul Holloway, being the Minister administering the Development Act 1993, have revoked all the determined areas listed within the *Government Gazette* as published on the following dates:

- 18 June 2009 on pages 2819 to 2825;
- 2 July 2009 on page 3078;
- 13 August 2009 on pages 3614 to 3615.

This notice will not apply to the determined areas for the City of Burnside as published in the *Government Gazette* on 18 June 2009, pages 2819 and 2820.

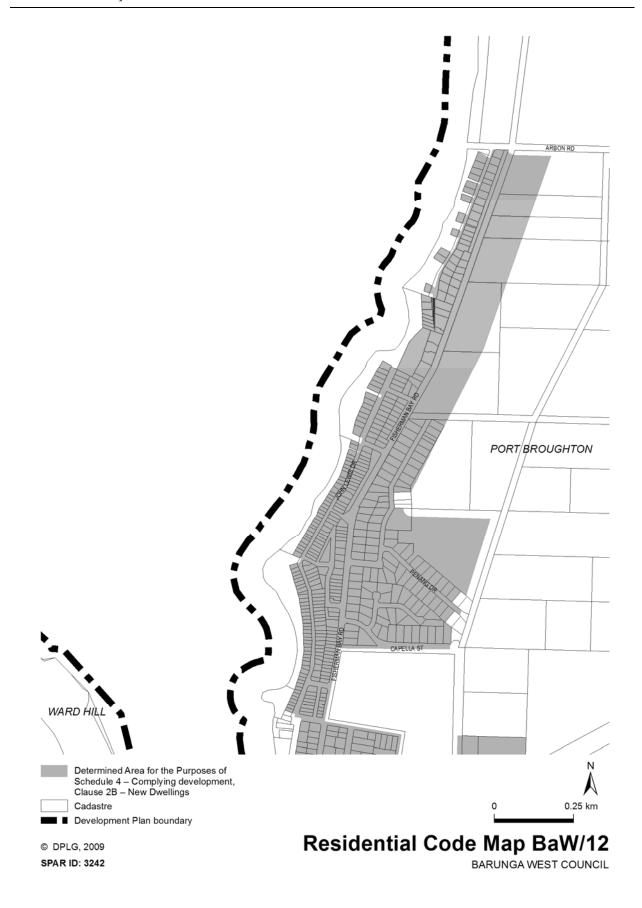
Further, I have determined that from 14 December 2009, Clause 2B of Schedule 4 will apply in relation to the shaded areas on the Residential Code Maps attached to this Notice marked 'Attachment A'.

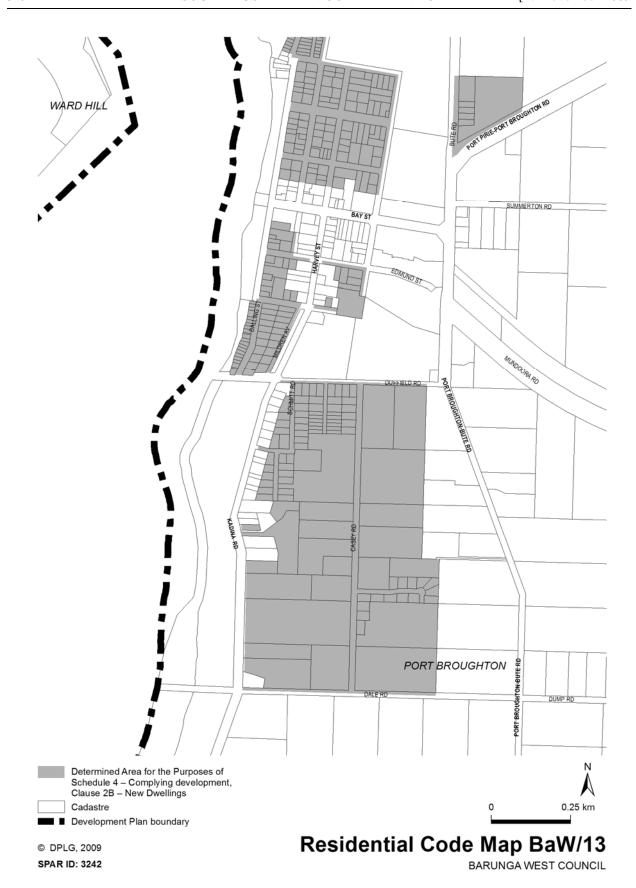
Dated 25 November 2009.

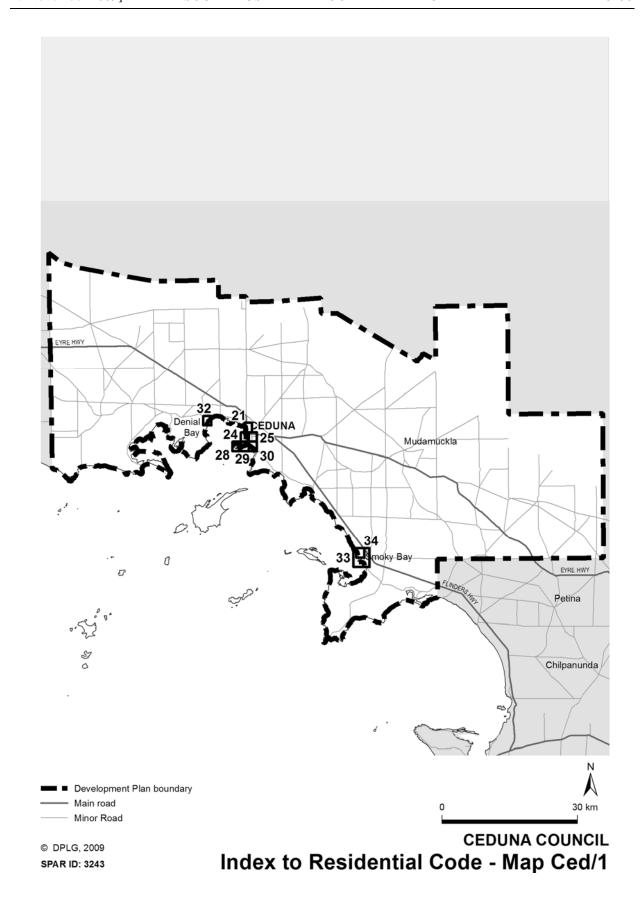
PAUL HOLLOWAY, Minister for	r Urban Development and Pla	ınning
-----------------------------	-----------------------------	--------

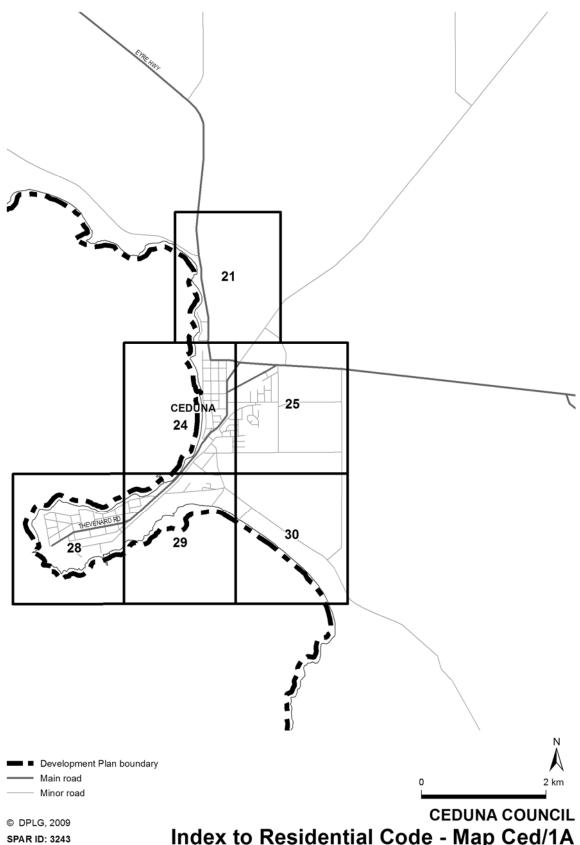
ATTACHMENT A Redhill Fisherman Ba Mundoora ORT BROUGHTON Snowtown Alford Lochiel KADINA Paskeville Kulpara Development Plan boundary Main road Minor Road © DPLG, 2009

BARUNGA WEST COUNCIL Index to Residential Code - Map BaW/2

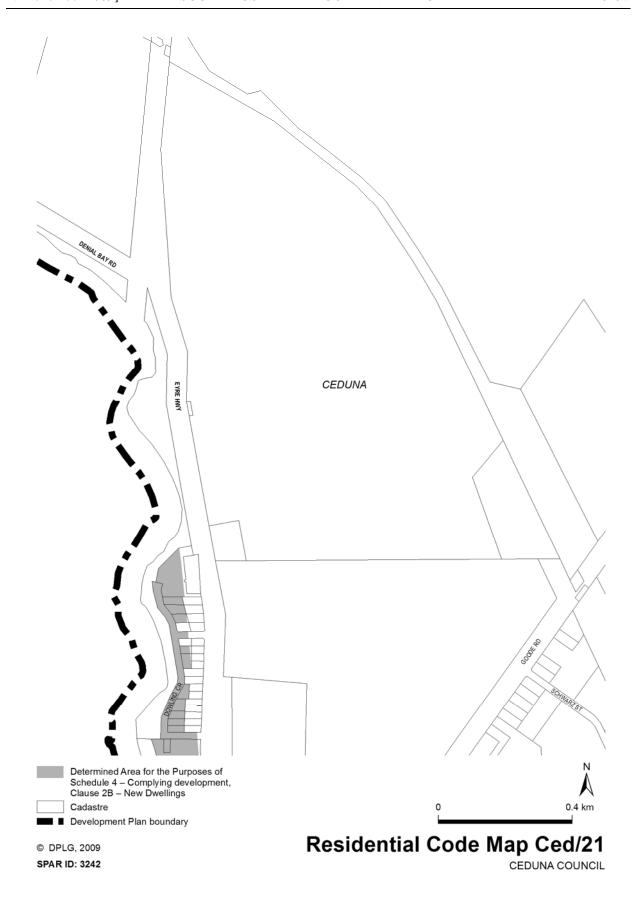


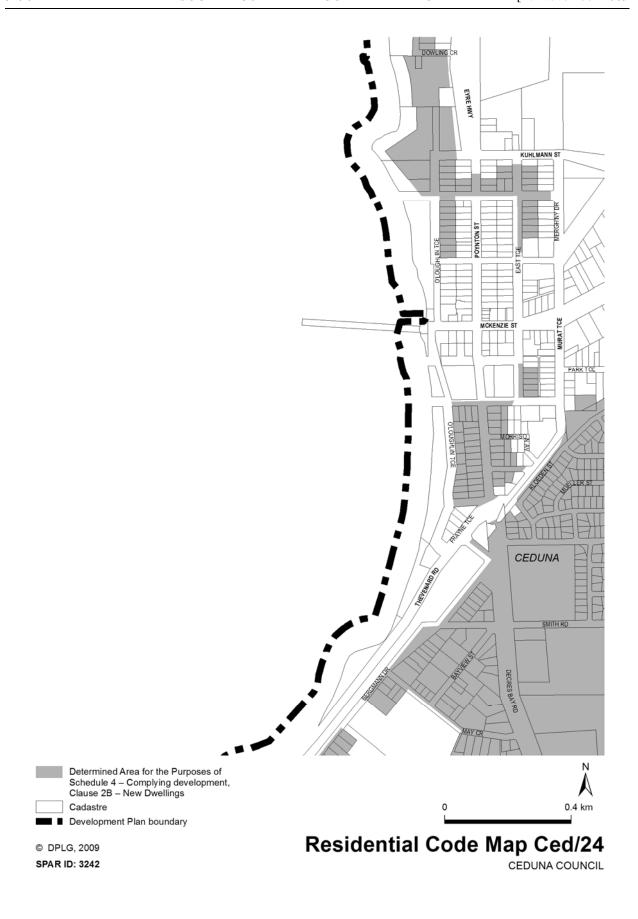




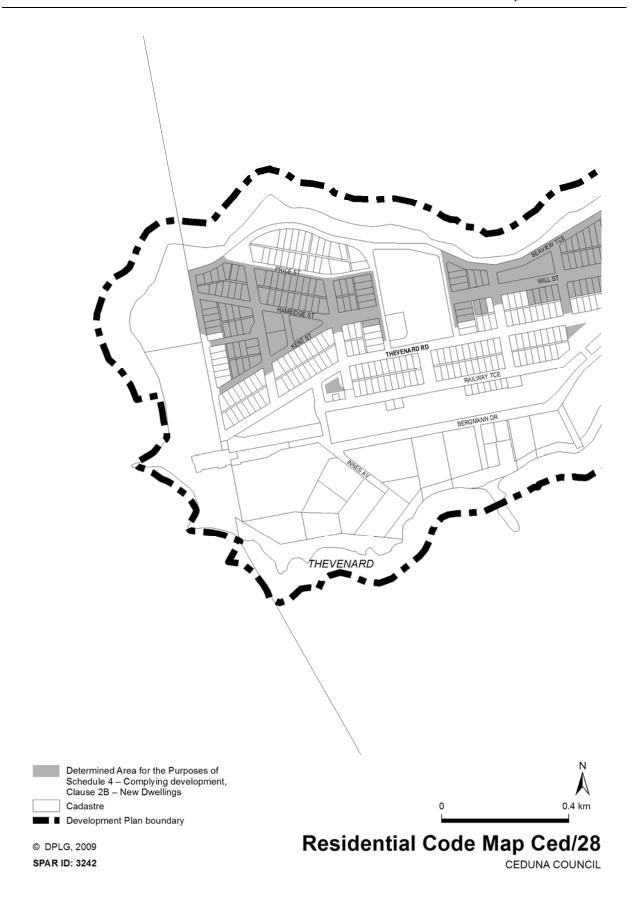


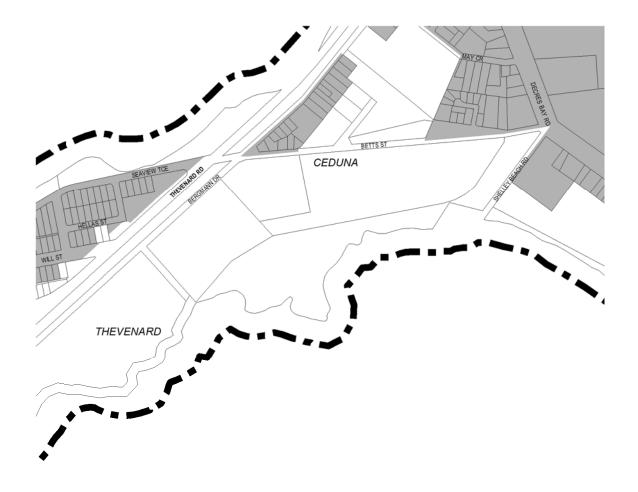
Index to Residential Code - Map Ced/1A

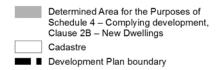








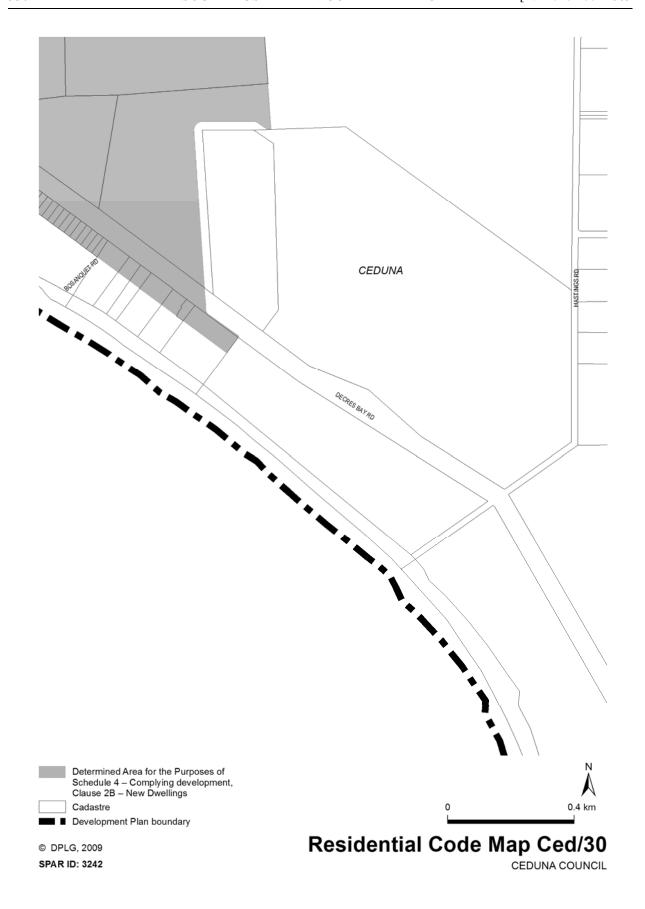


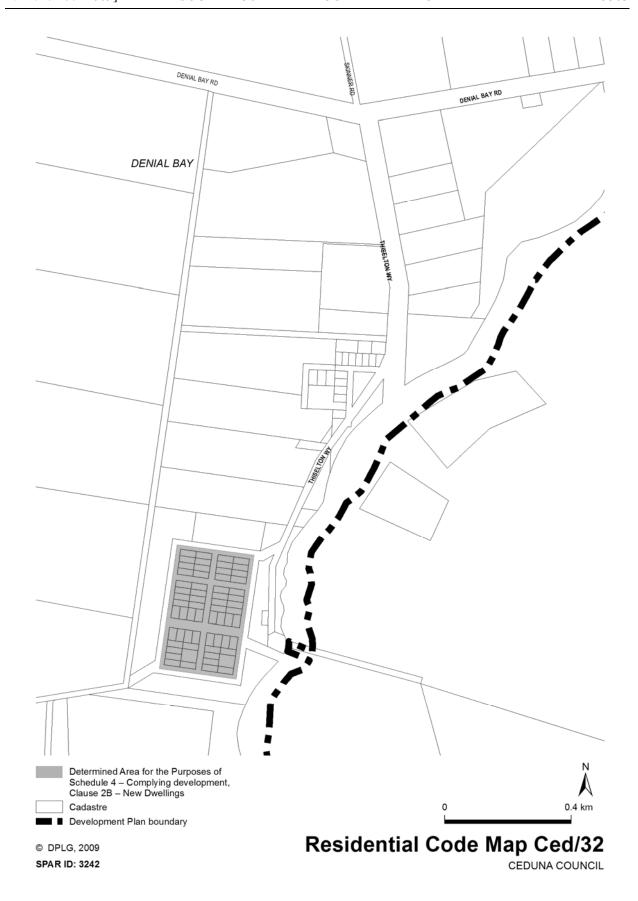


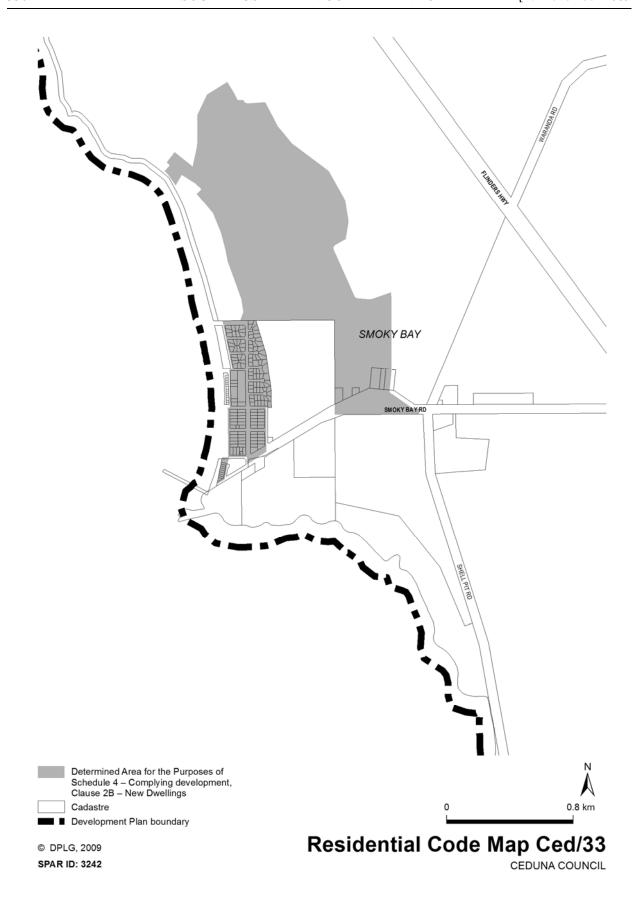
© DPLG, 2009 SPAR ID: 3242

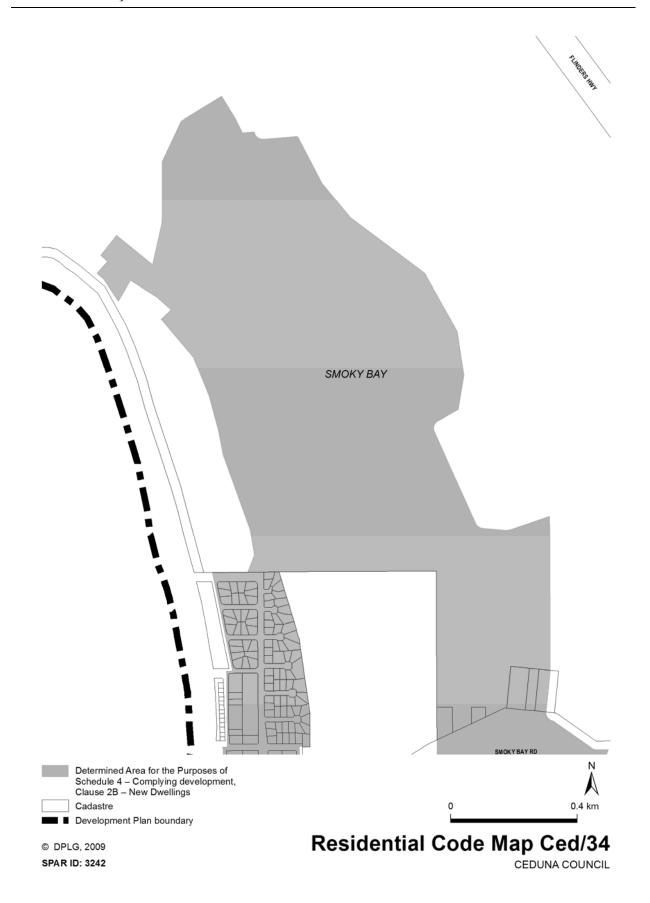


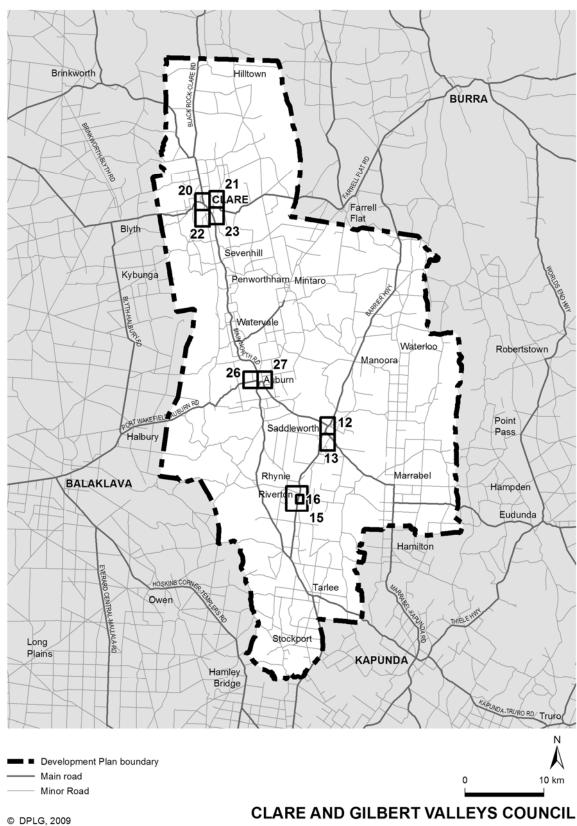
Residential Code Map Ced/29
CEDUNA COUNCIL











CLARE AND GILBERT VALLEYS COUNCIL Index to Residential Code - Map CGV/1











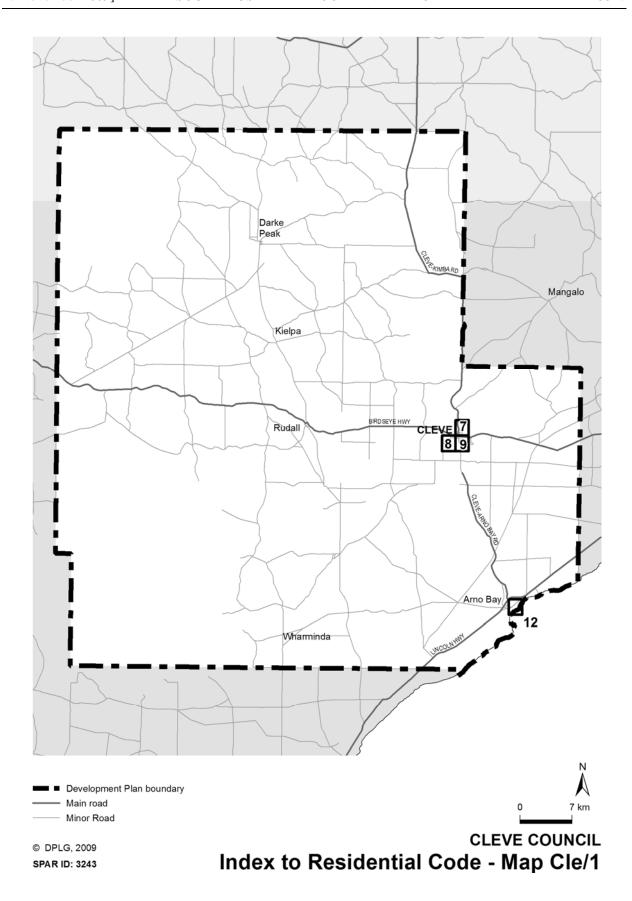








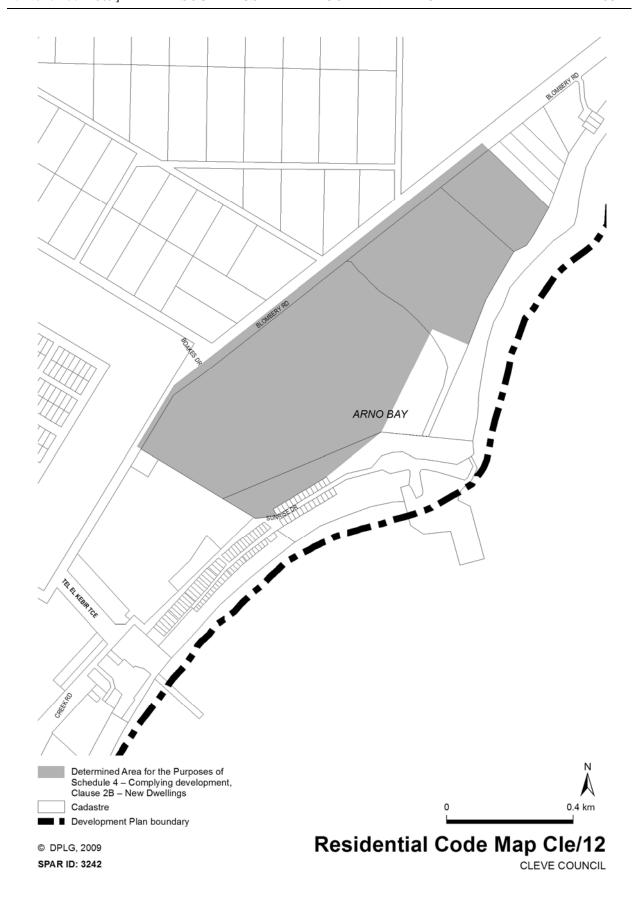


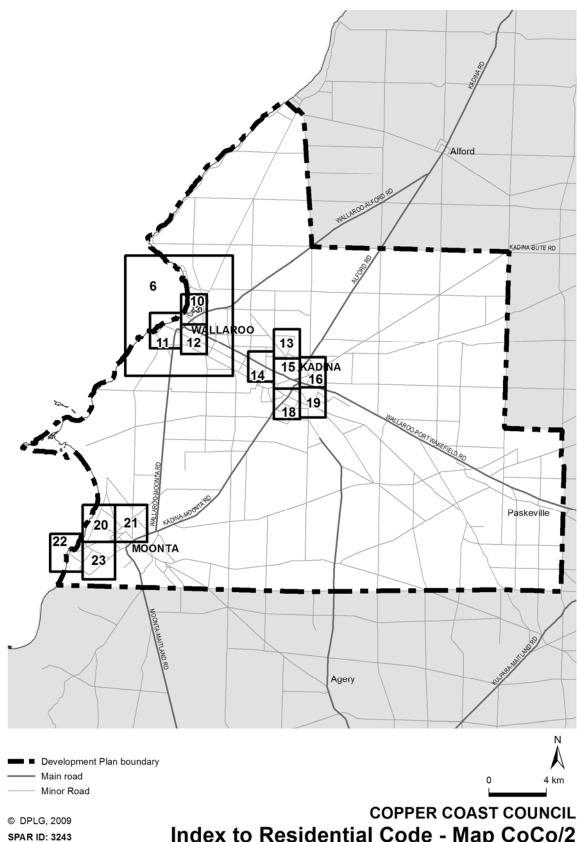






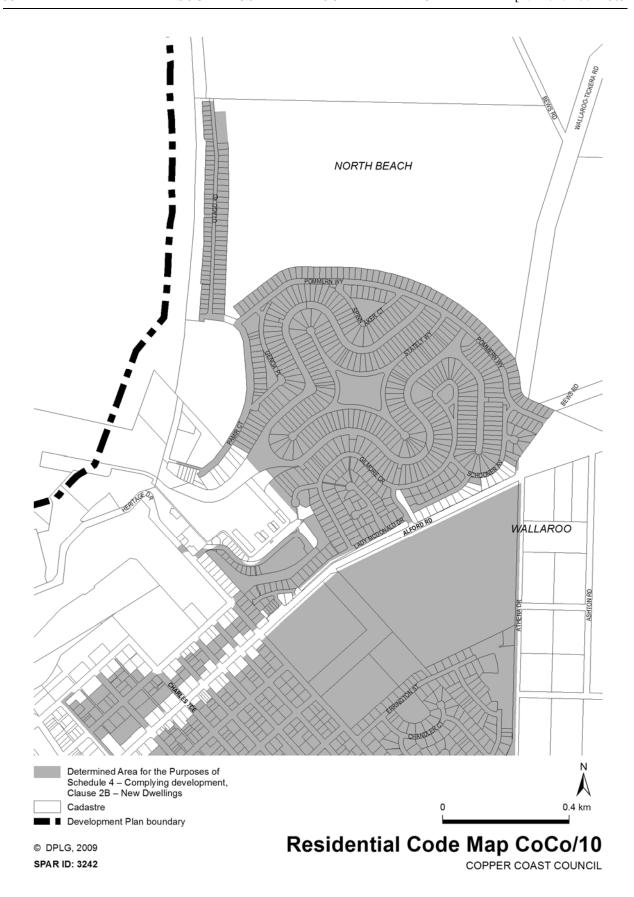


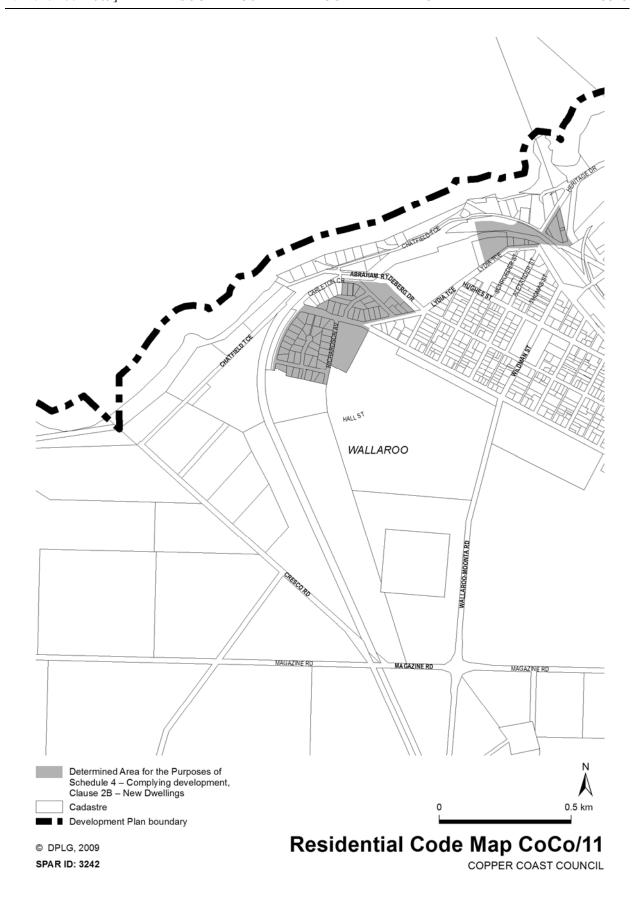




Index to Residential Code - Map CoCo/2









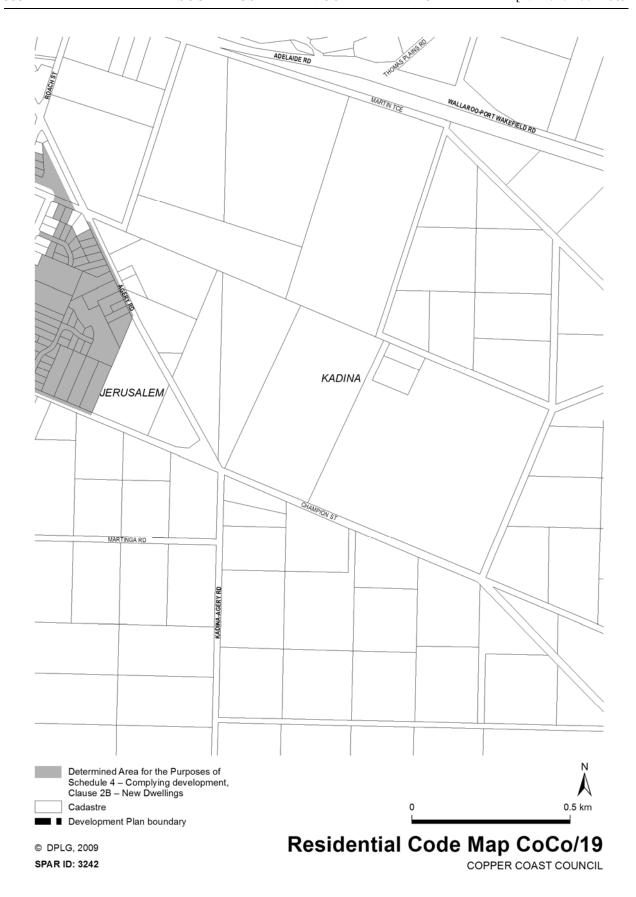






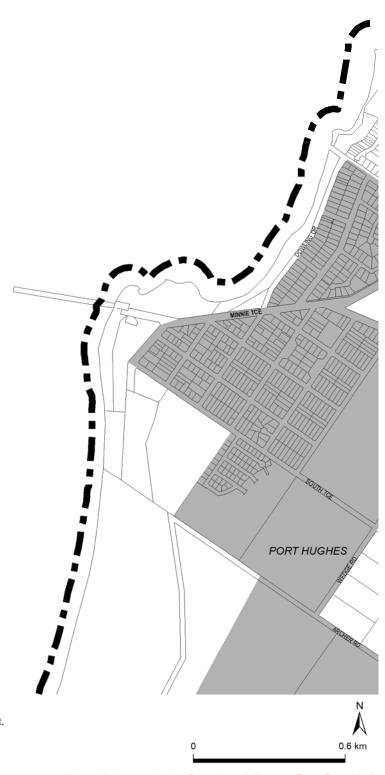












Determined Area for the Purposes of Schedule 4 – Complying development, Clause 2B – New Dwellings

Cadastre

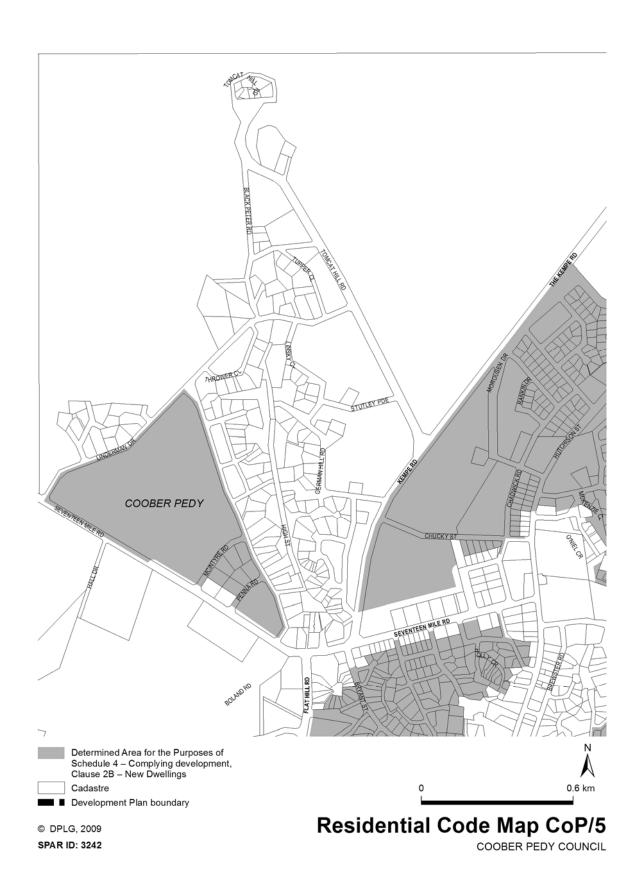
Development Plan boundary

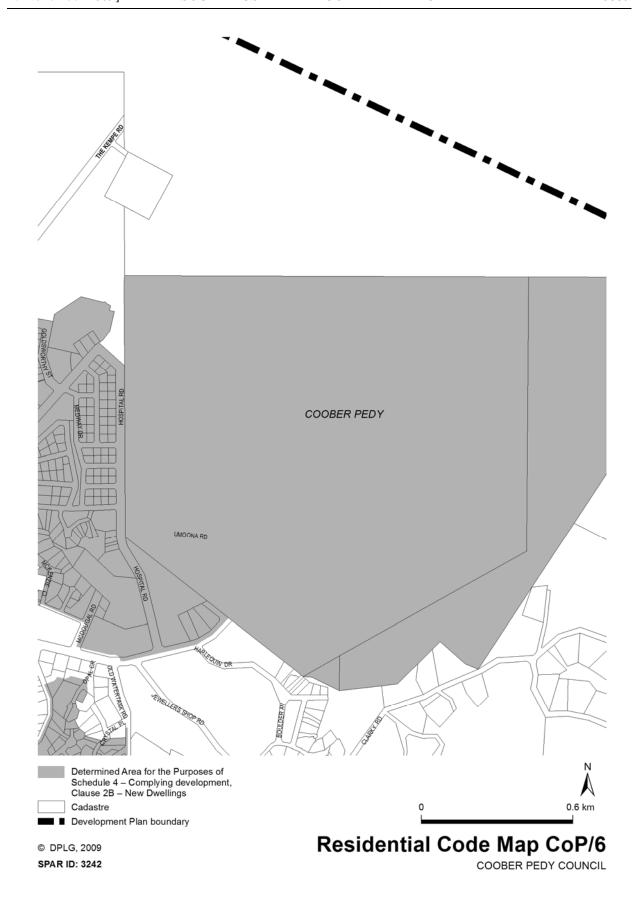
© DPLG, 2009 SPAR ID: 3242 Residential Code Map CoCo/22

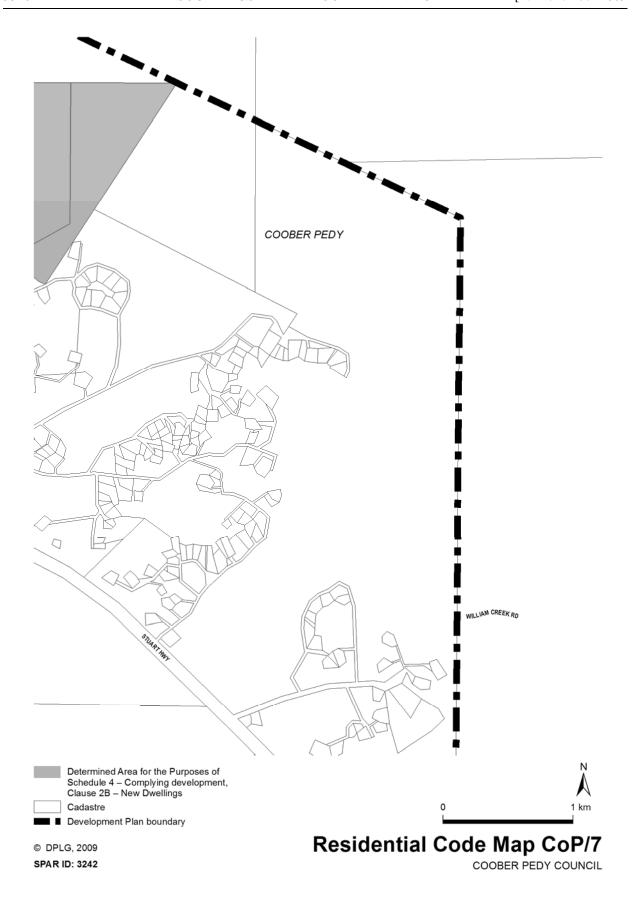
COPPER COAST COUNCIL















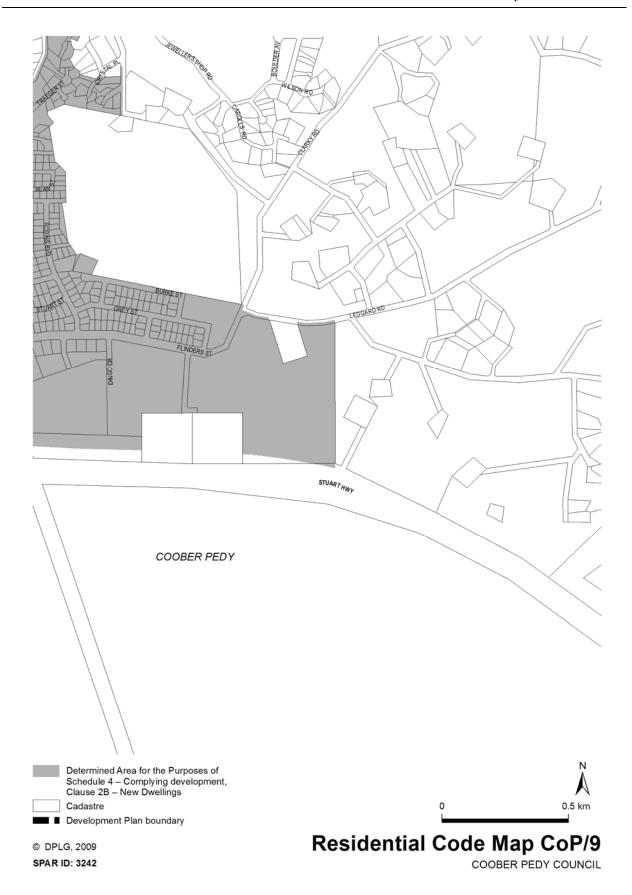
■ ■ Development Plan boundary

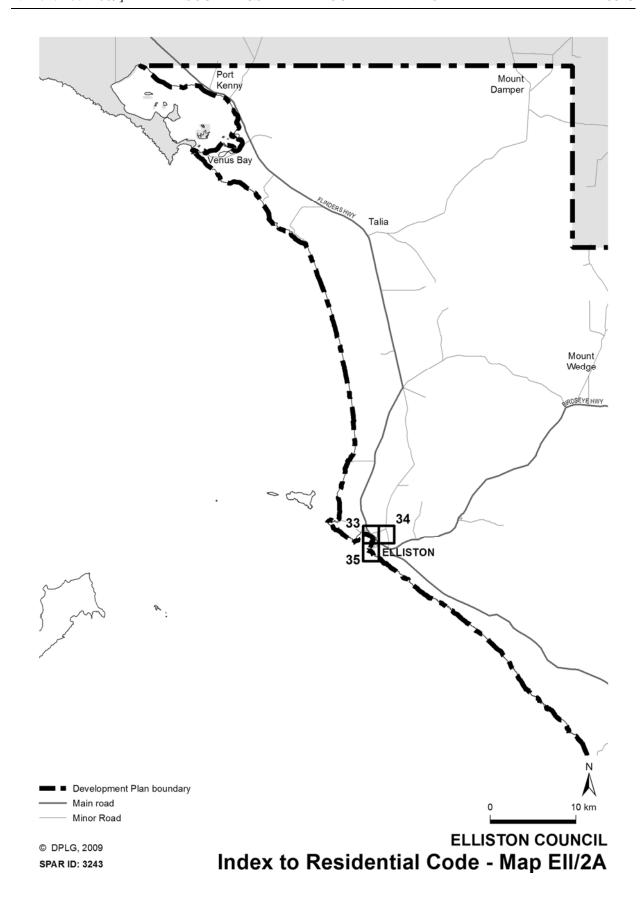
© DPLG, 2009 SPAR ID: 3242

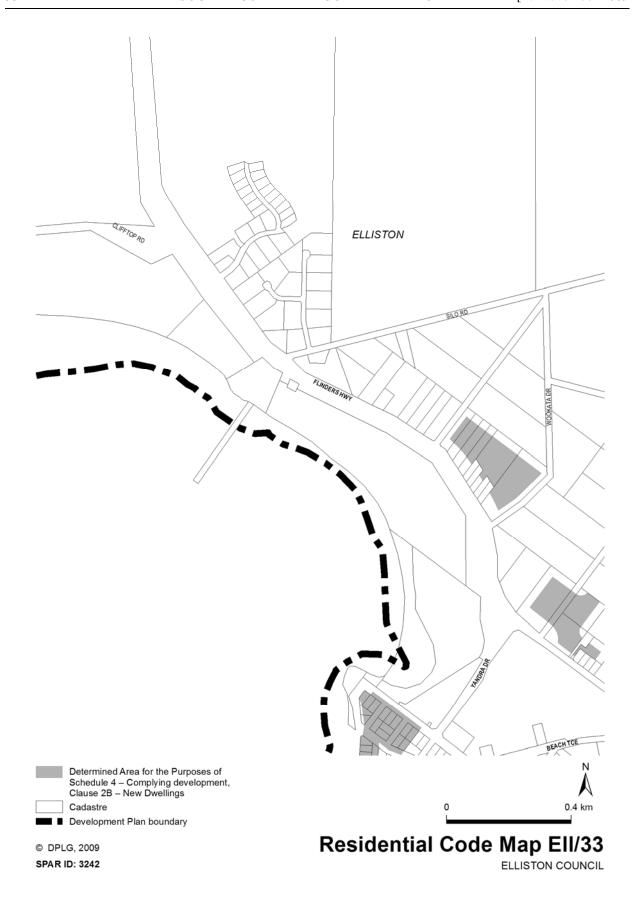


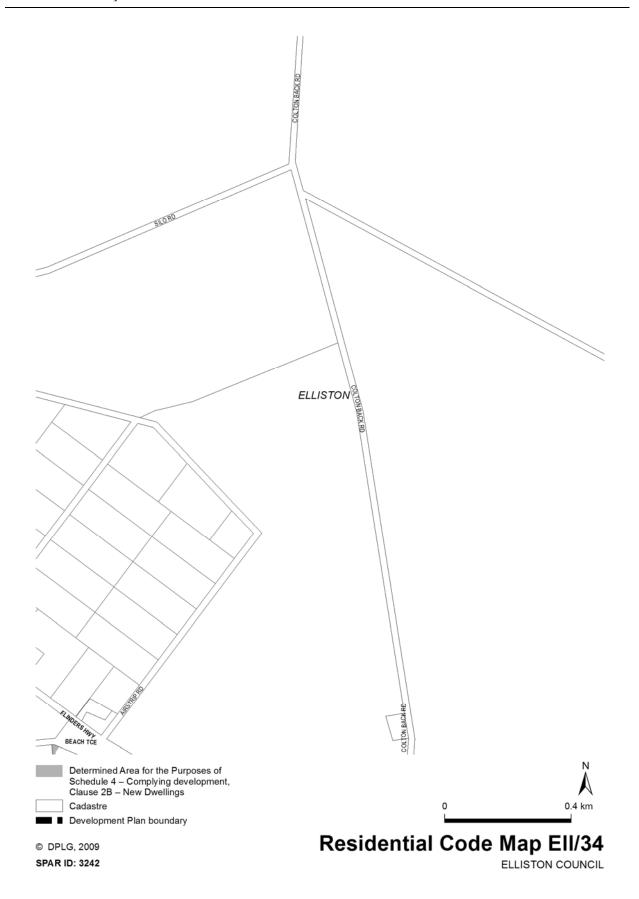
Residential Code Map CoP/8

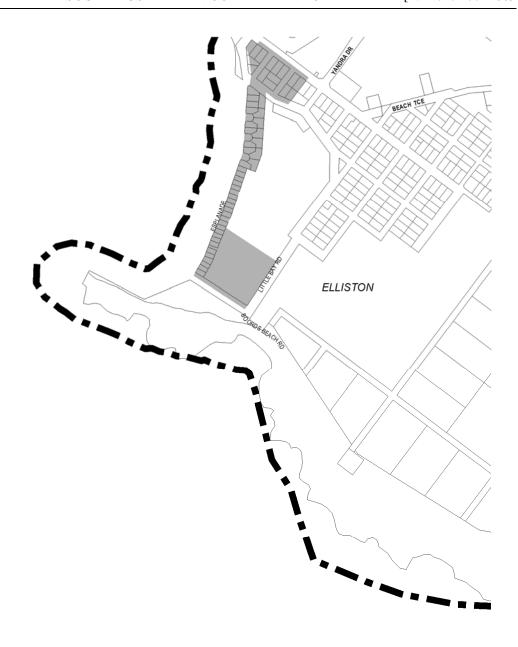
COOBER PEDY COUNCIL

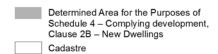










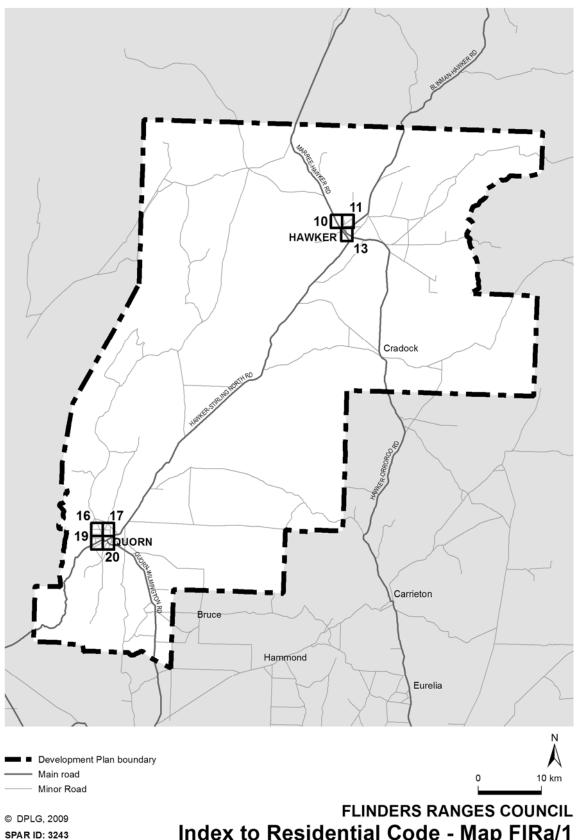


■ ■ Development Plan boundary

© DPLG, 2009 SPAR ID: 3242



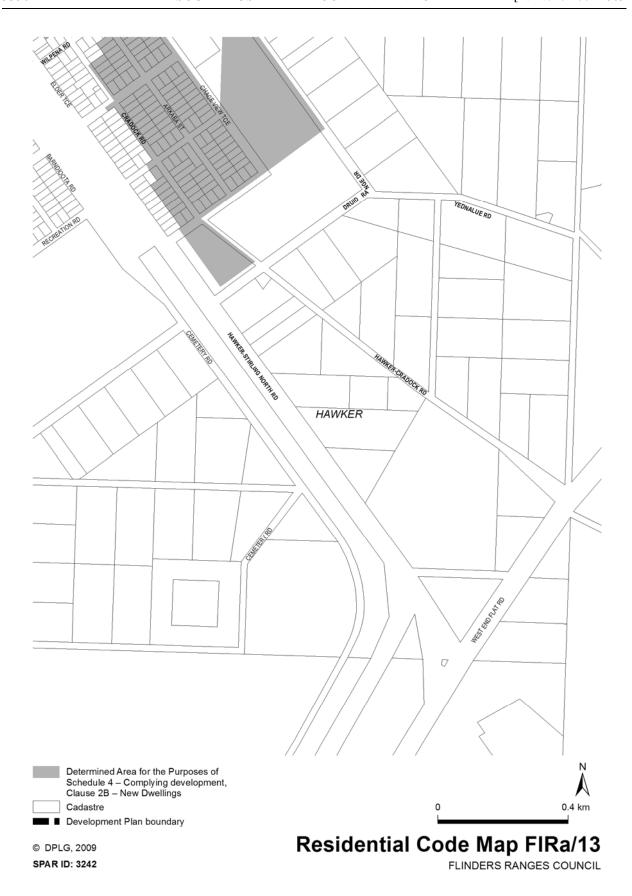
Residential Code Map EII/35
ELLISTON COUNCIL



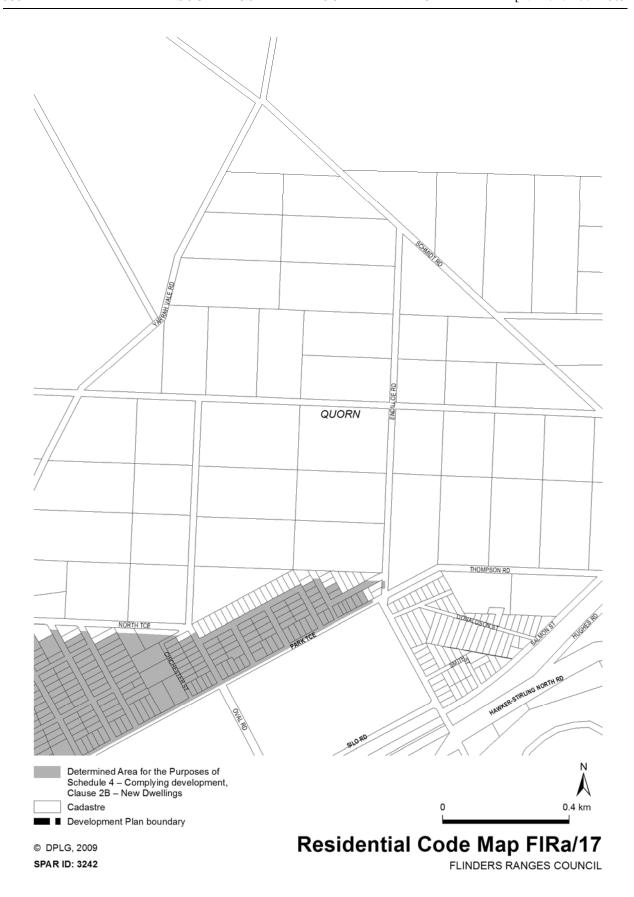
Index to Residential Code - Map FIRa/1

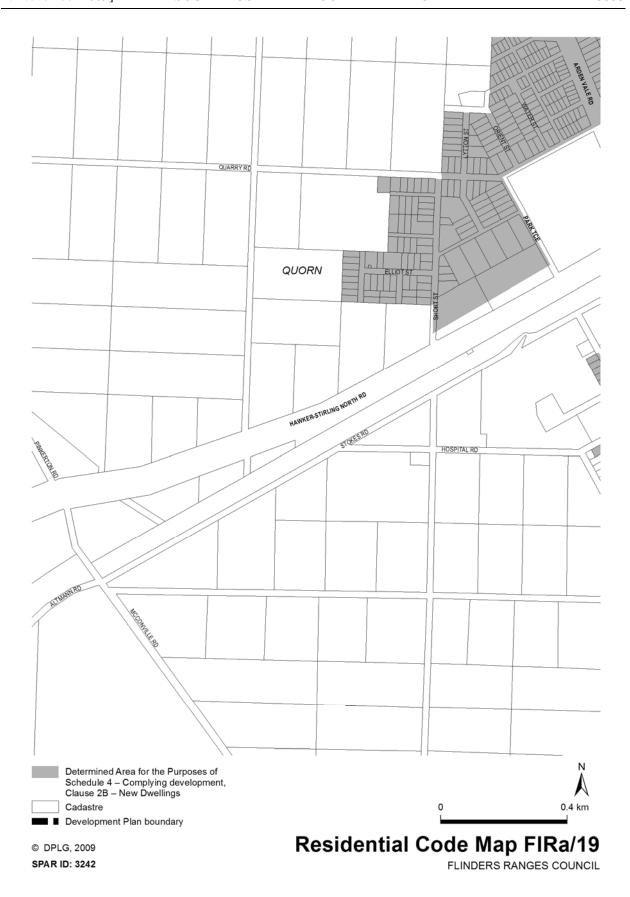


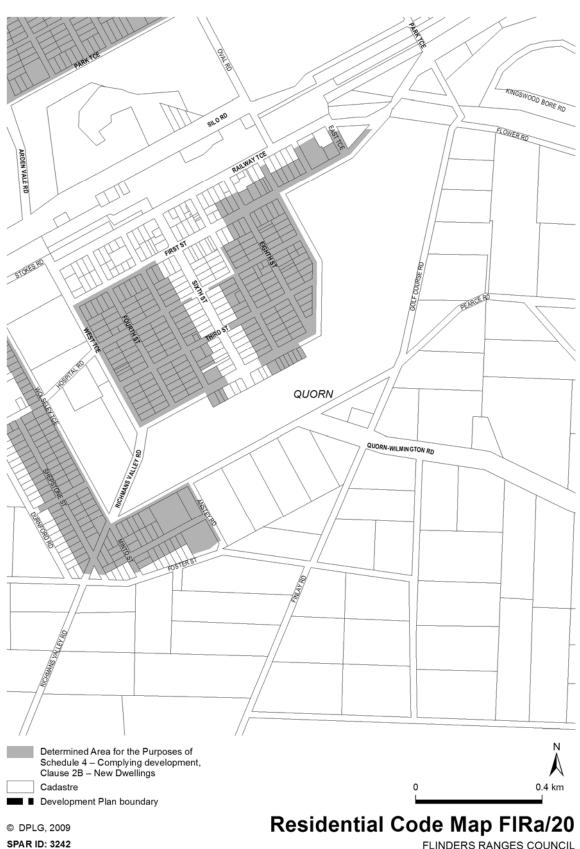




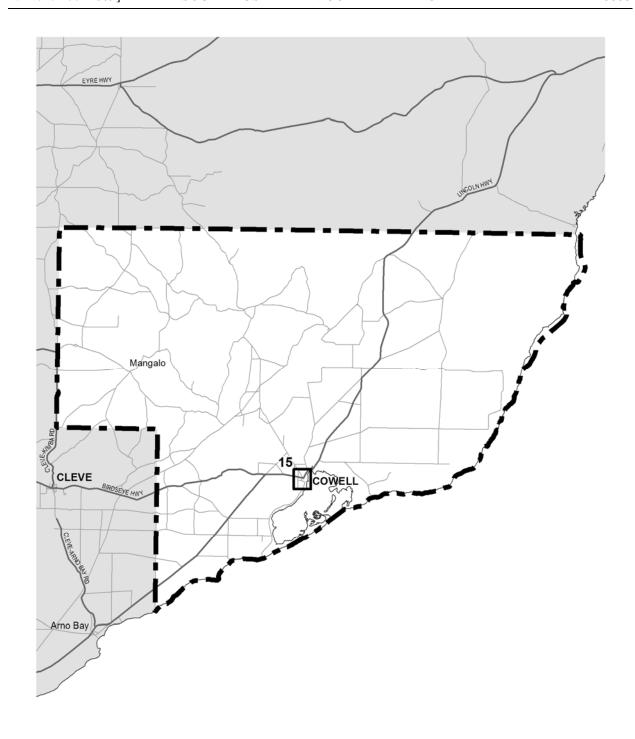






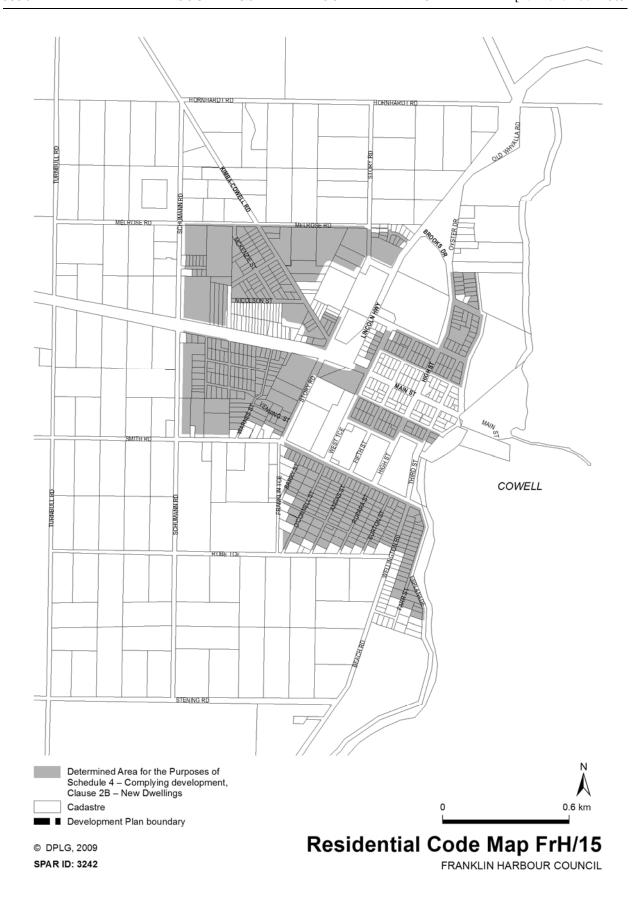


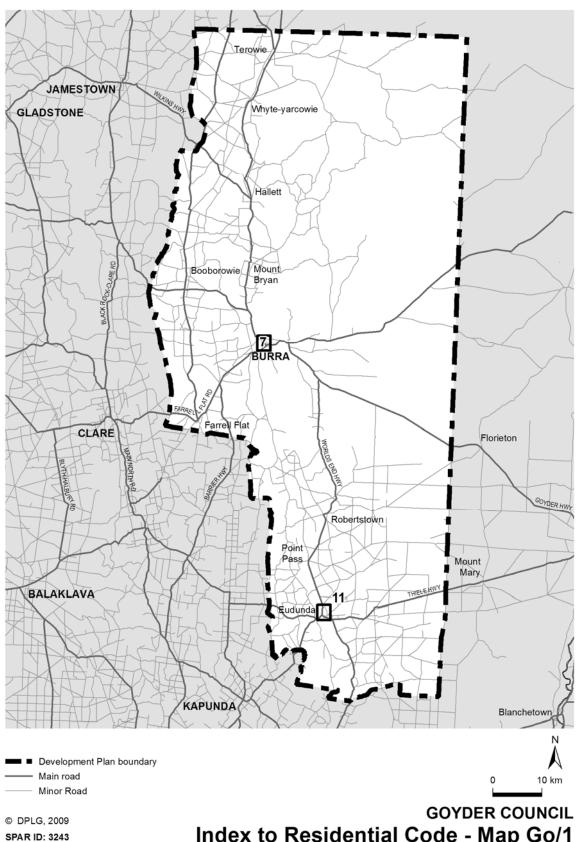
FLINDERS RANGES COUNCIL





© DPLG, 2009 SPAR ID: 3243 FRANKLIN HARBOUR COUNCIL Index to Residential Code - Map FrH/1

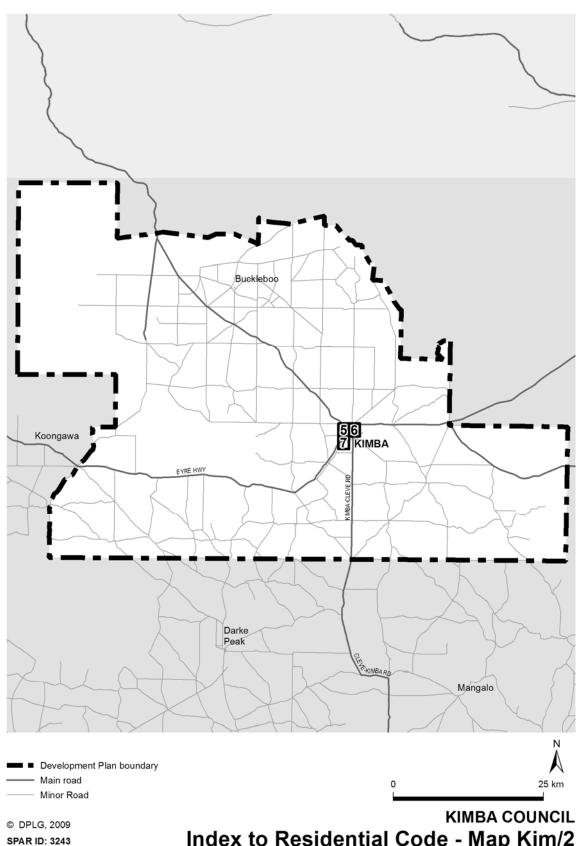




Index to Residential Code - Map Go/1



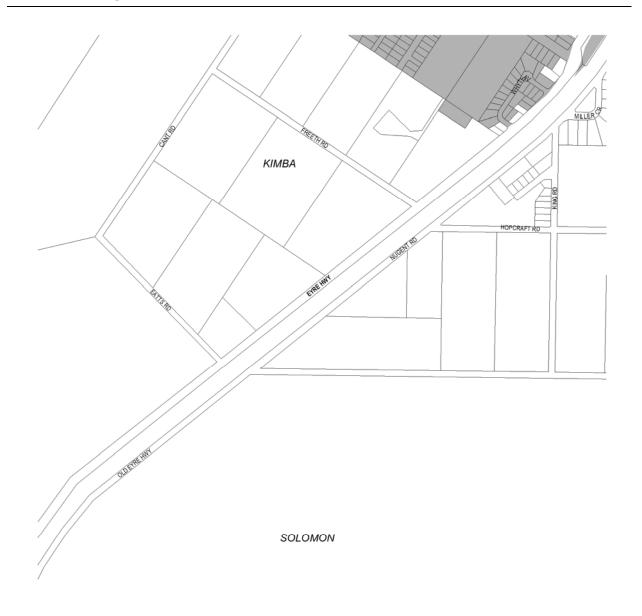


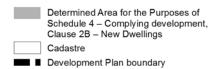


Index to Residential Code - Map Kim/2









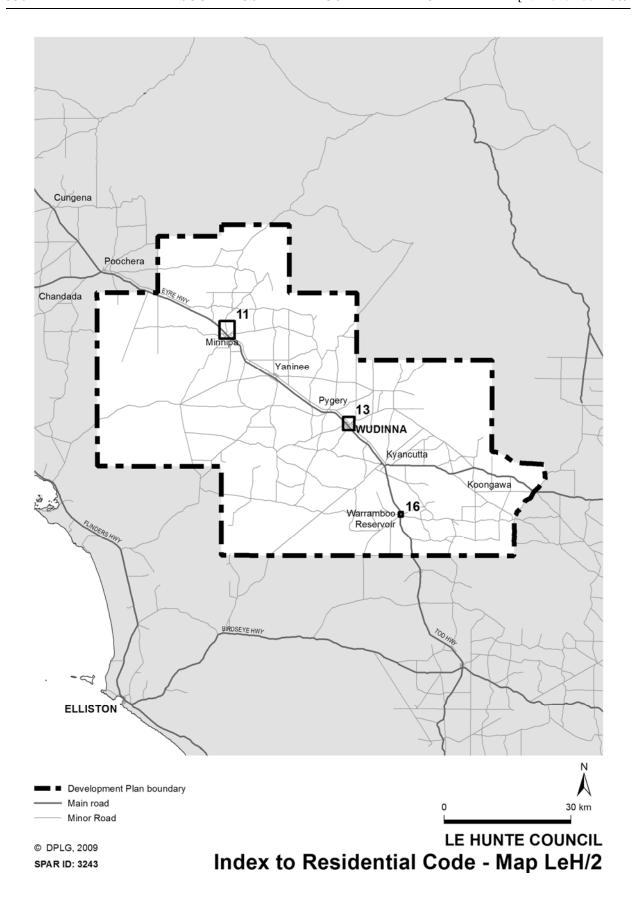
© DPLG, 2009

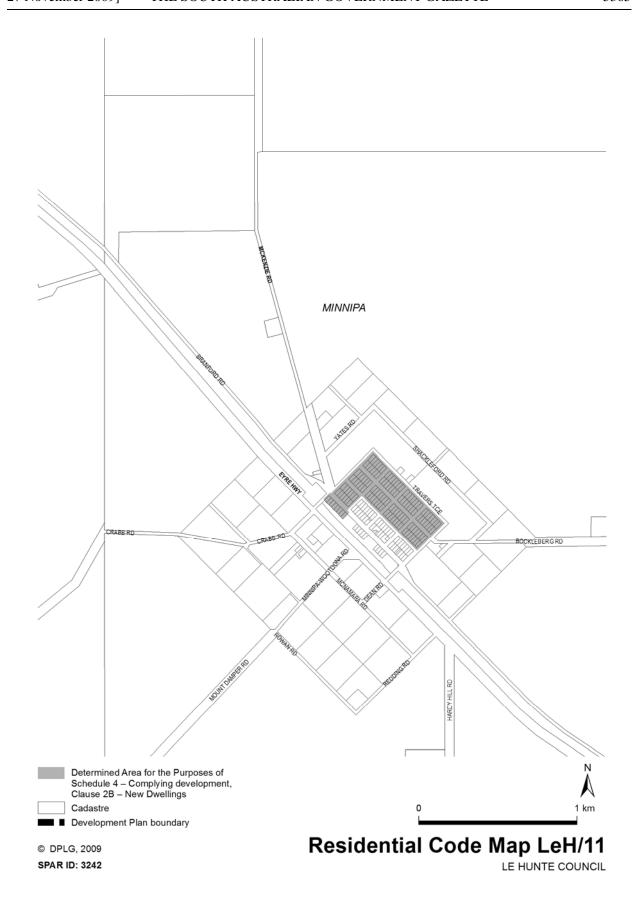
SPAR ID: 3242

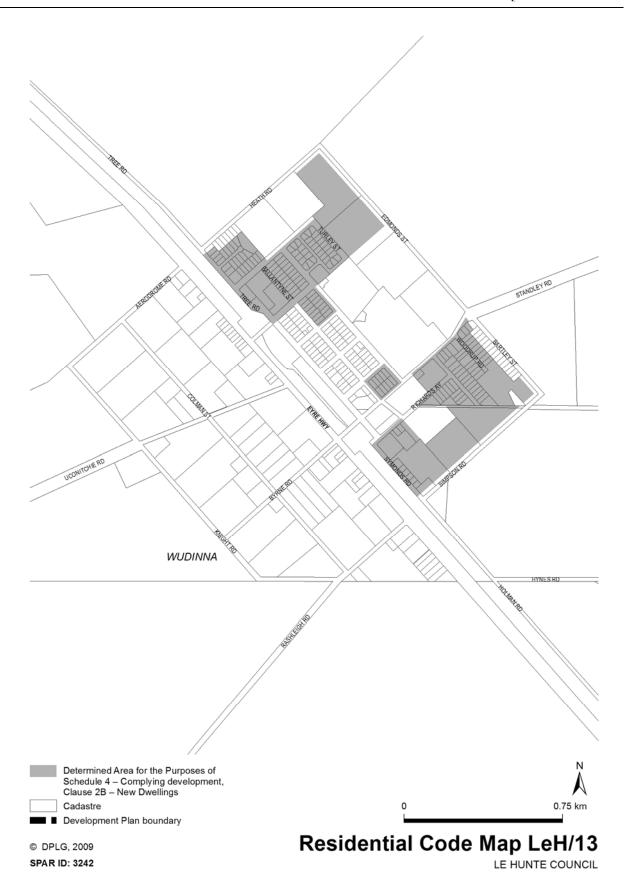


Residential Code Map Kim/7

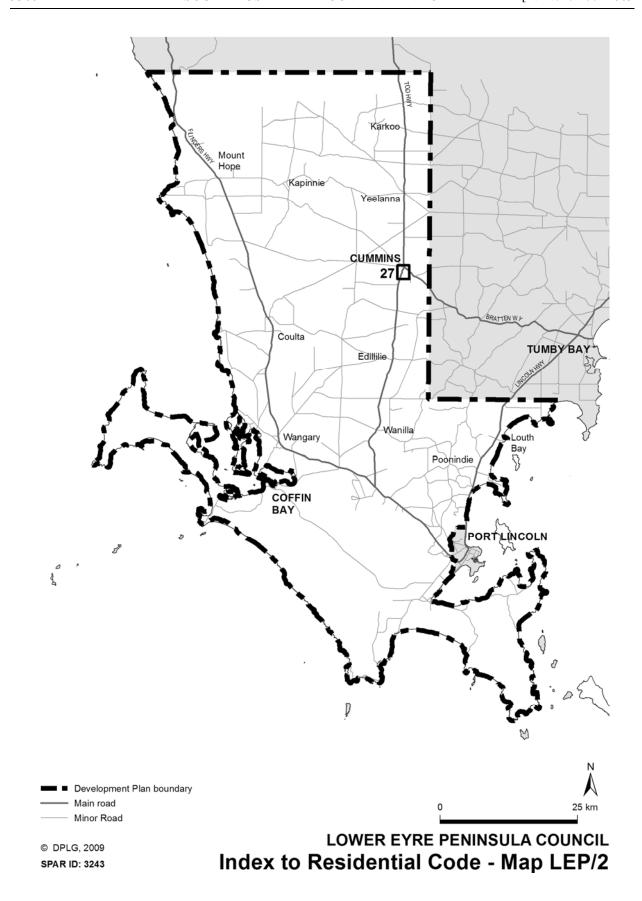
KIMBA COUNCIL

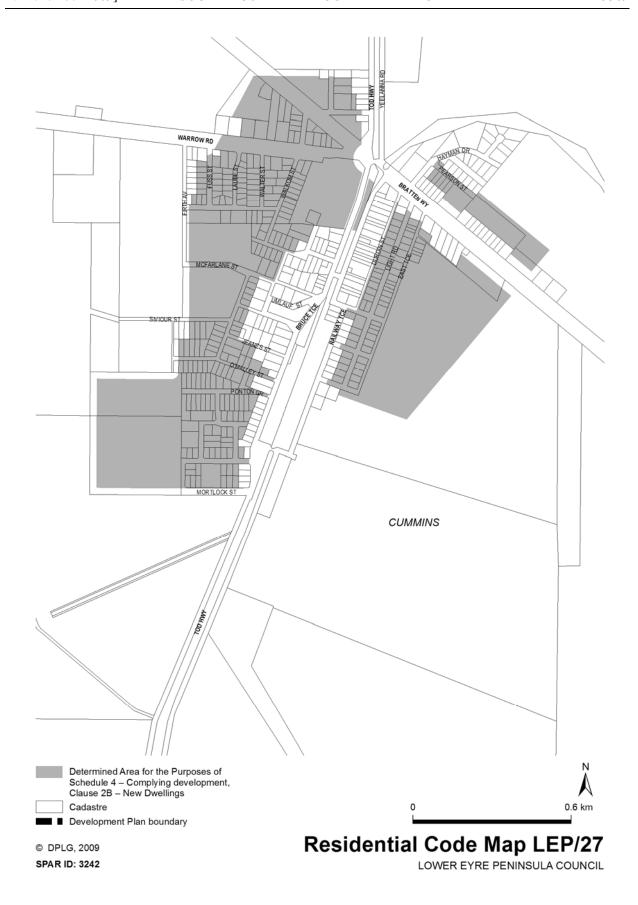




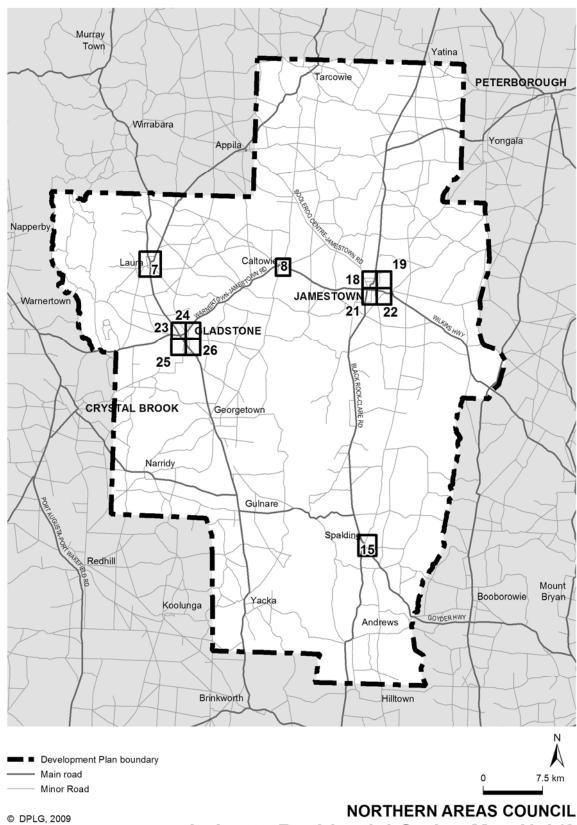






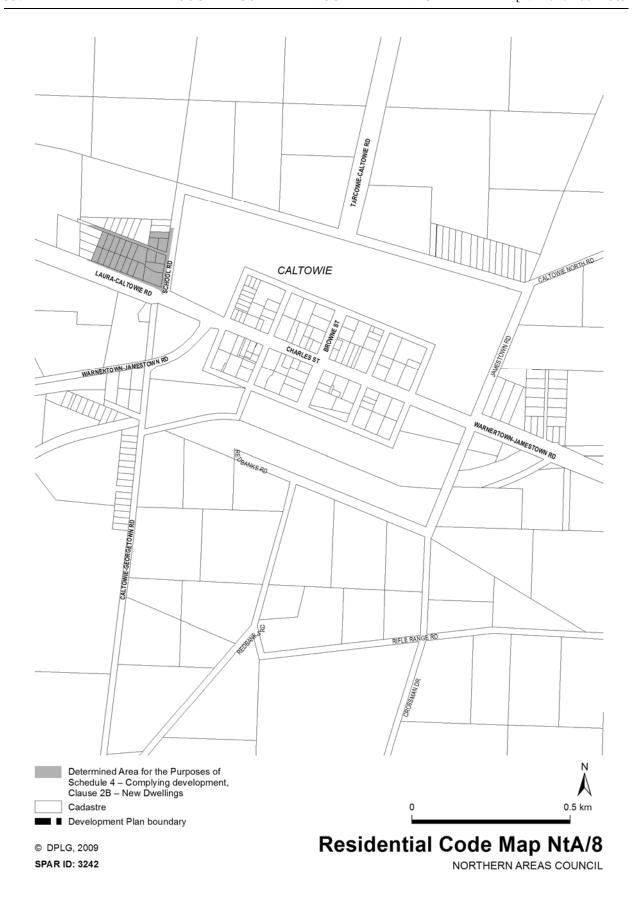


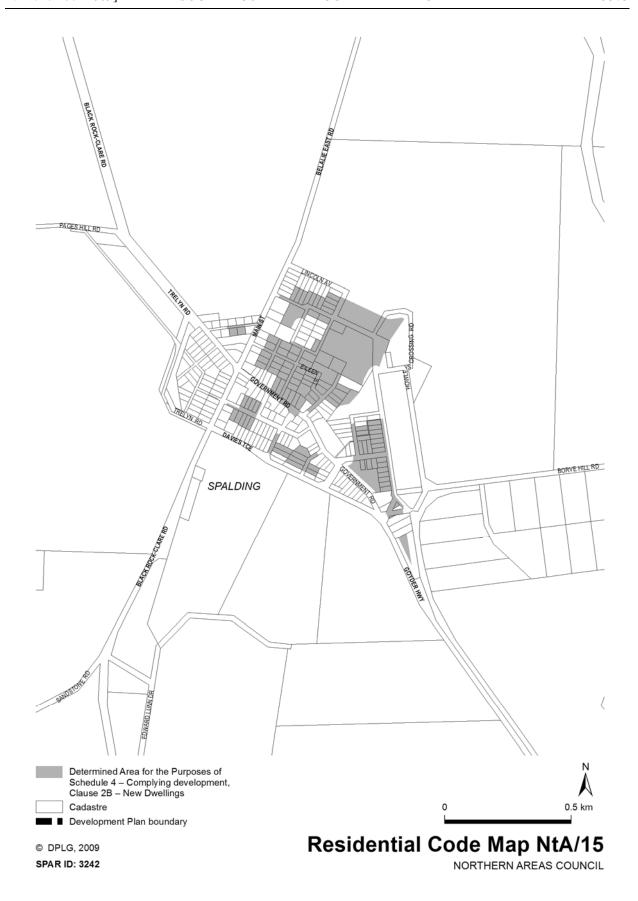
SPAR ID: 3243



Index to Residential Code - Map NtA/2







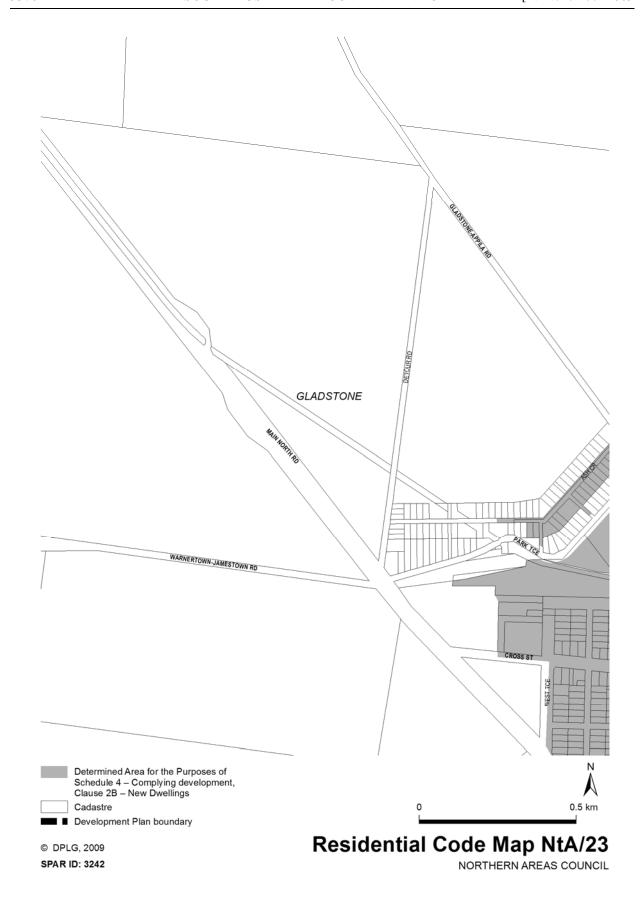




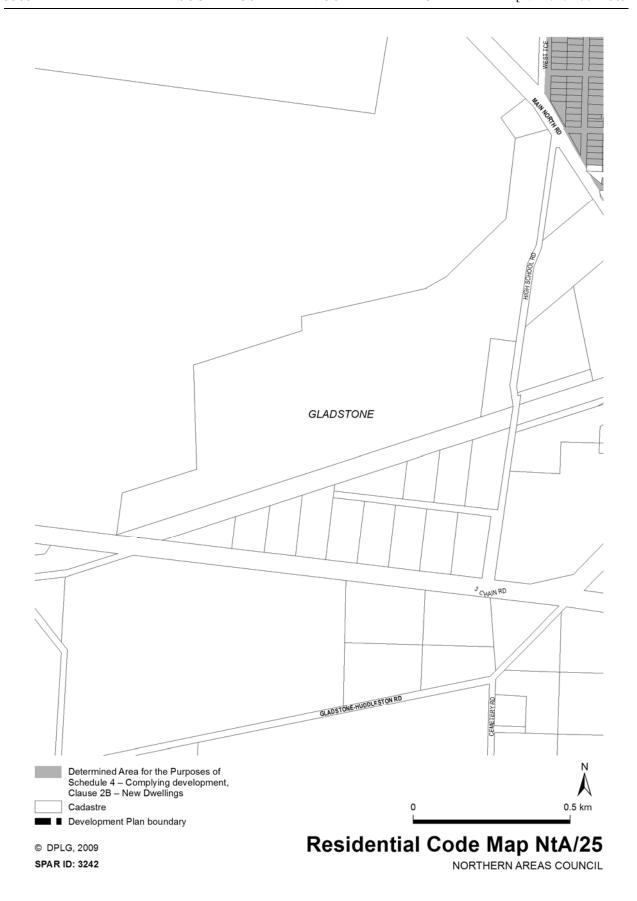


NORTHERN AREAS COUNCIL



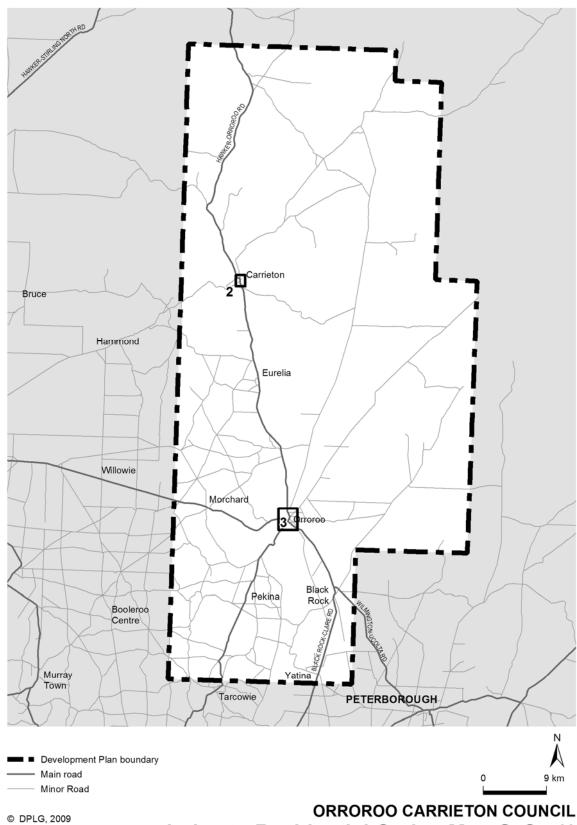




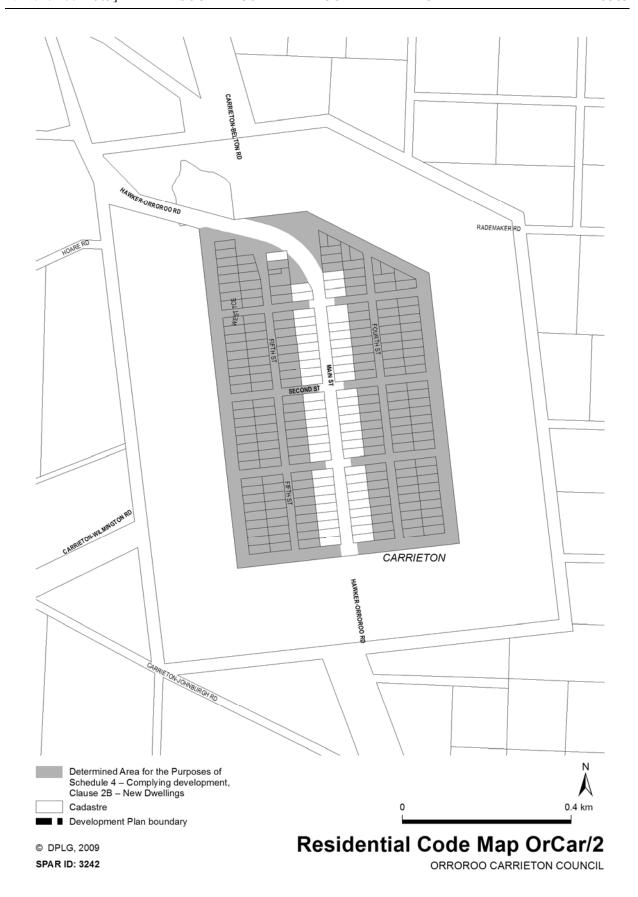




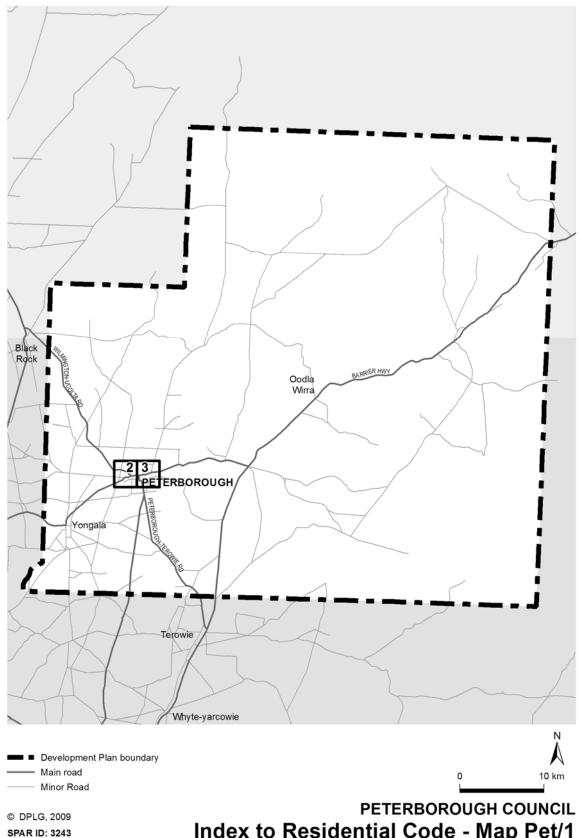
SPAR ID: 3243



Index to Residential Code - Map OrCar/1





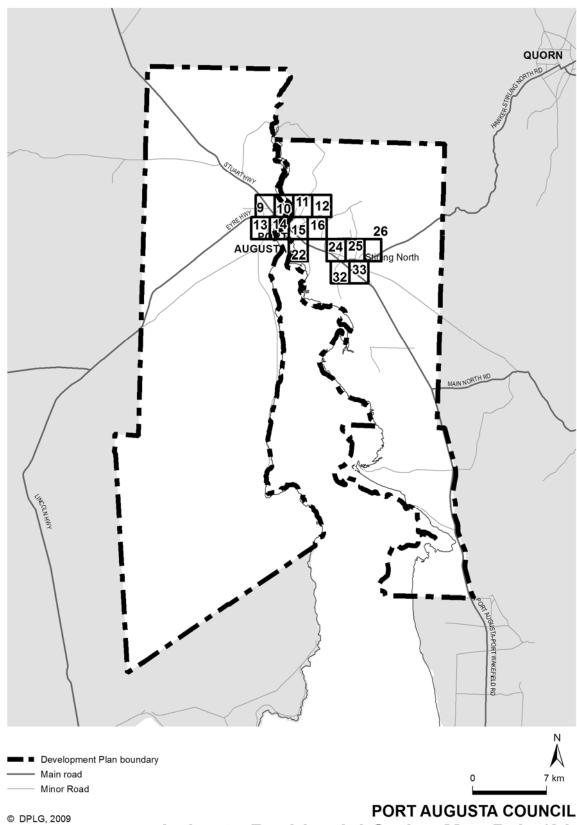


Index to Residential Code - Map Pet/1

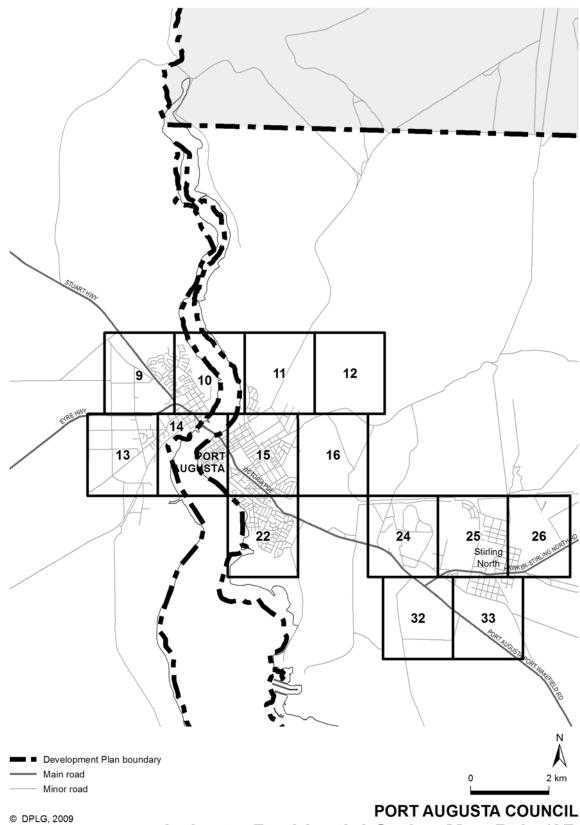




SPAR ID: 3243

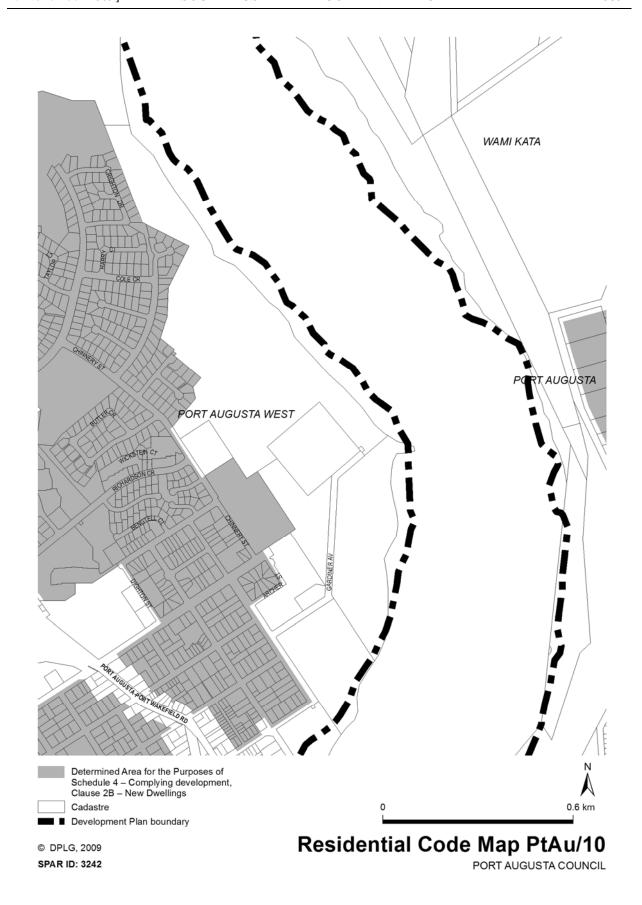


Index to Residential Code - Map PtAu/2A



Index to Residential Code - Map PtAu/2B SPAR ID: 3243

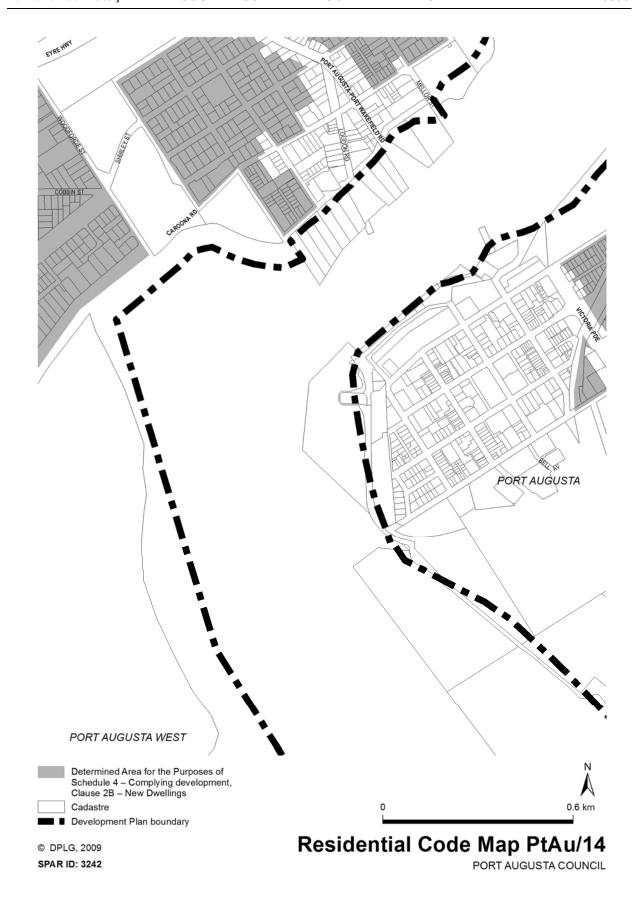






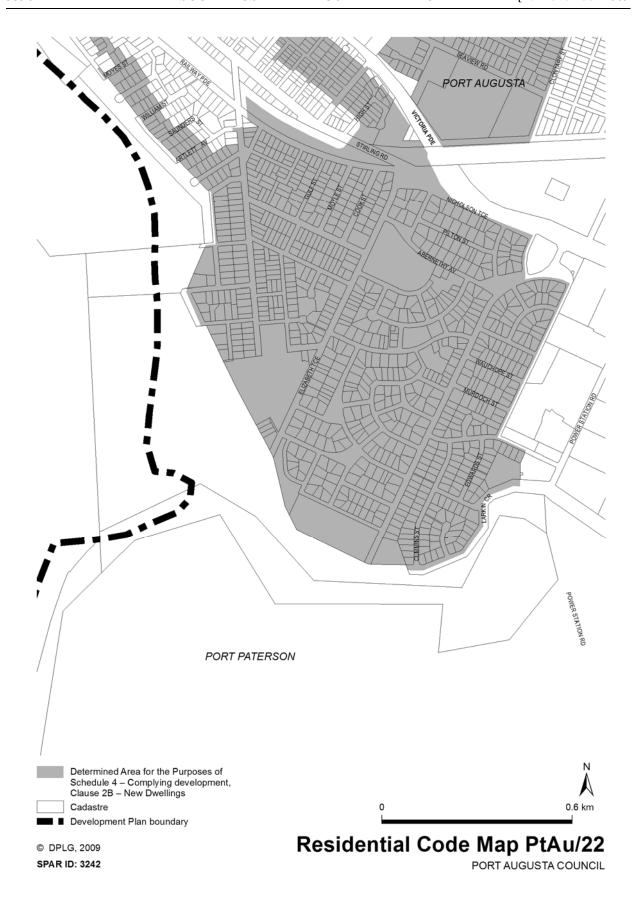


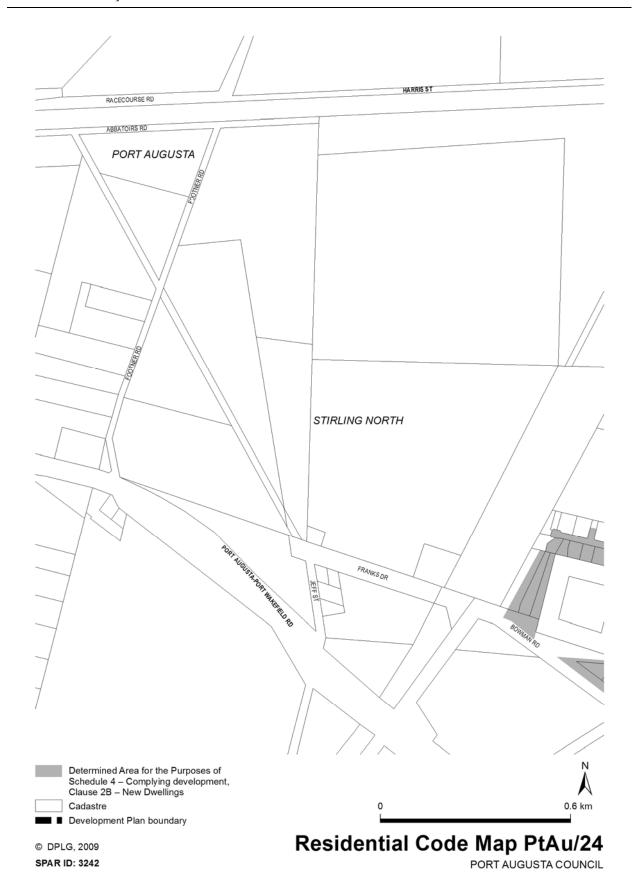










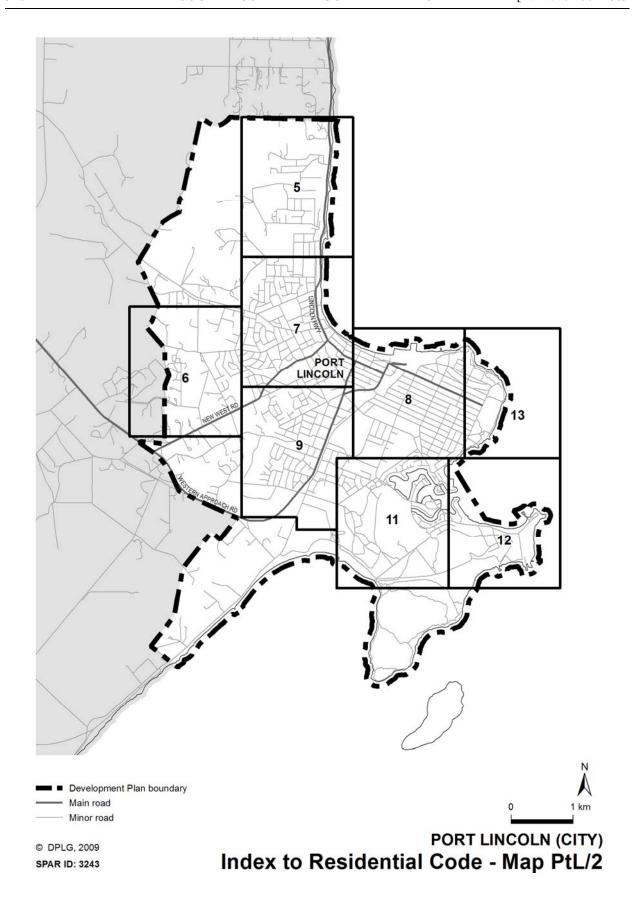




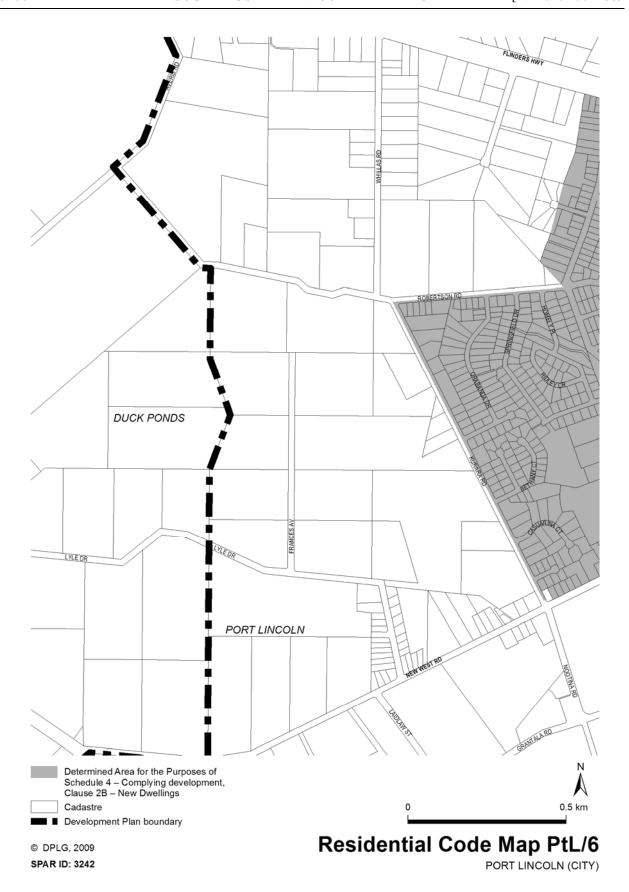




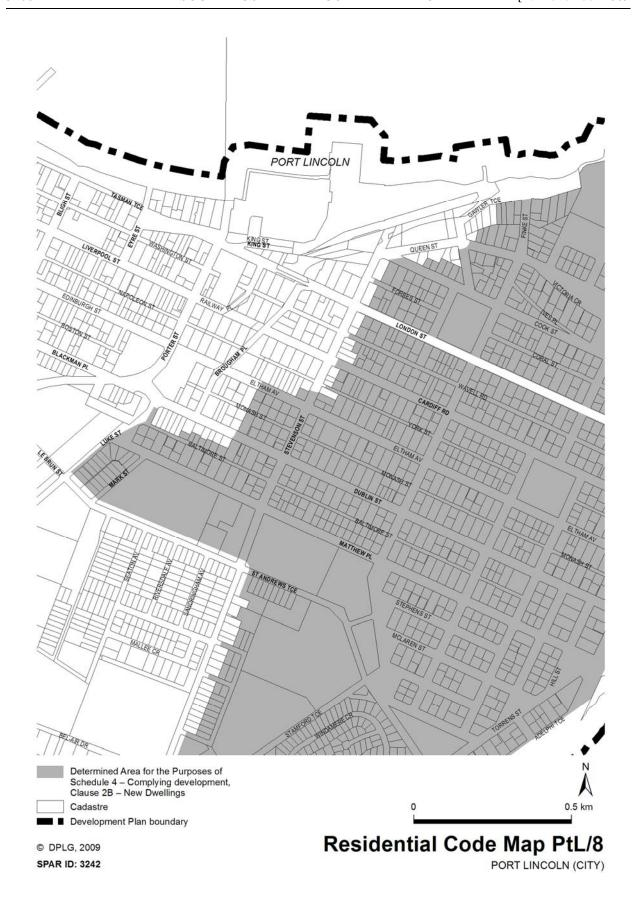




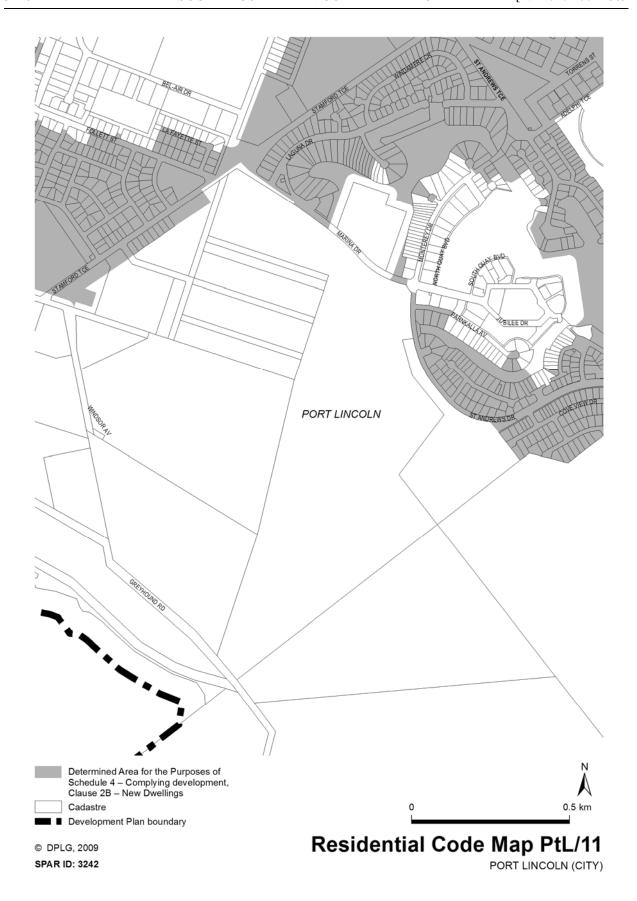


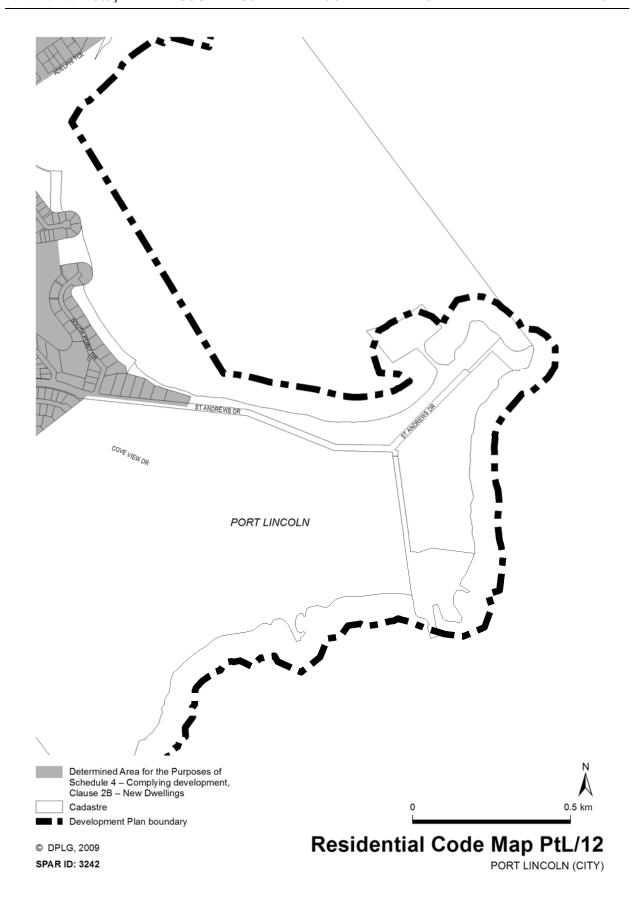




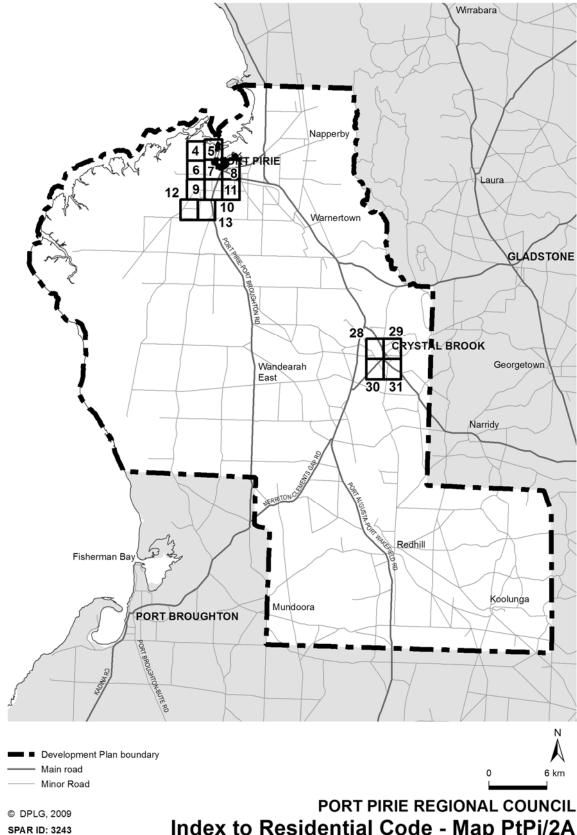




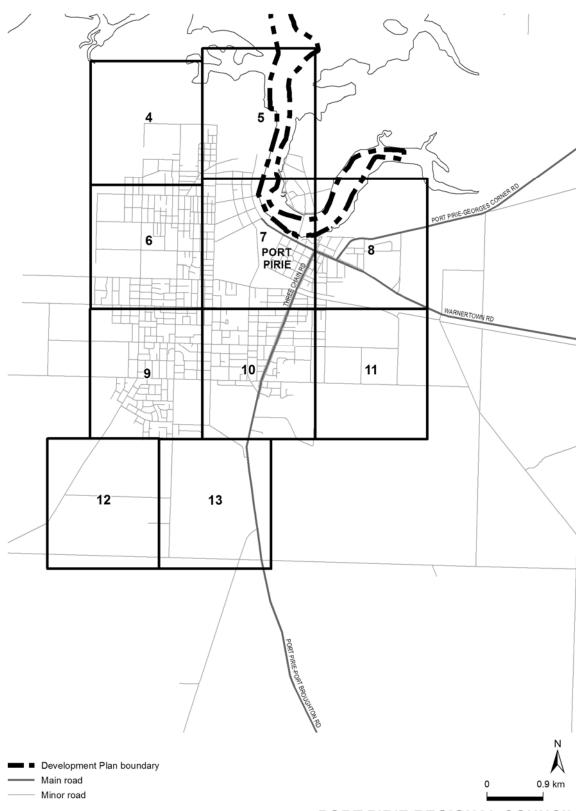








Index to Residential Code - Map PtPi/2A

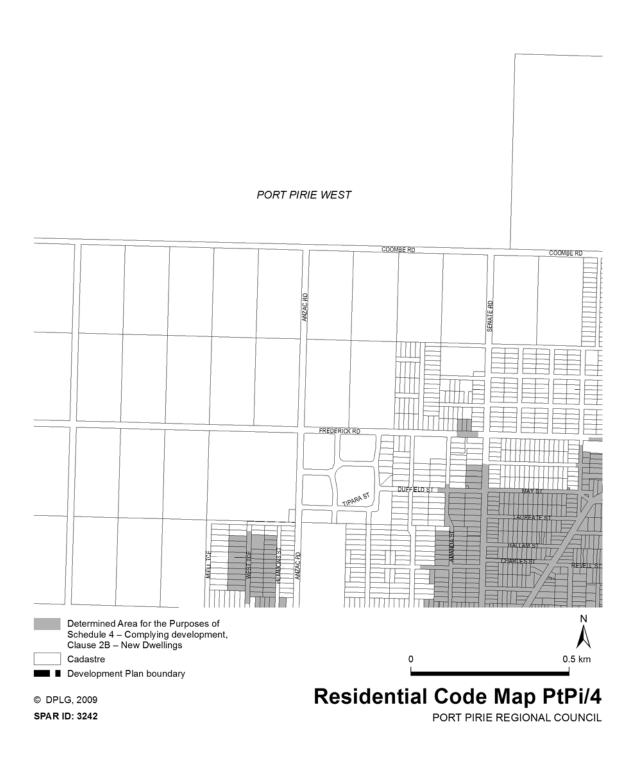


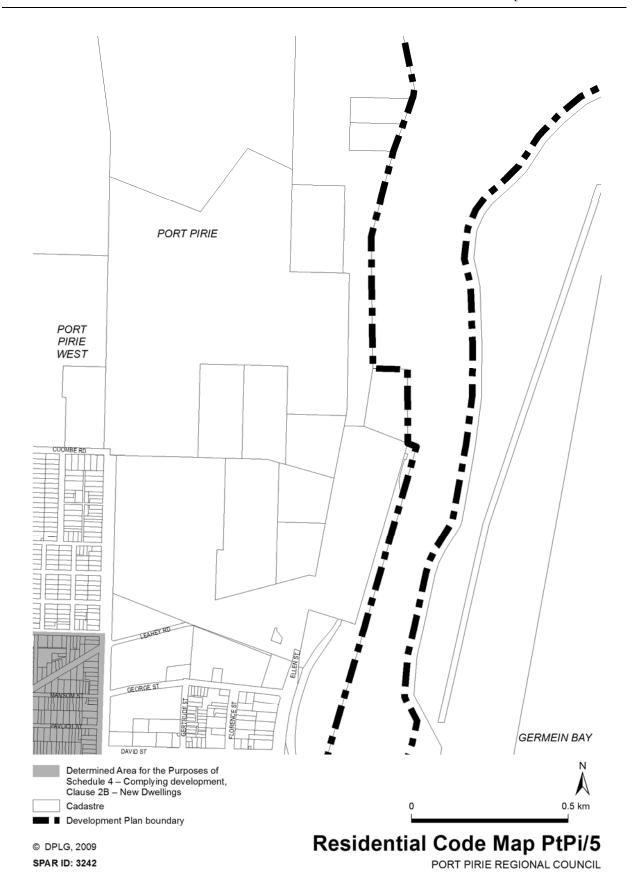
© DPLG, 2009

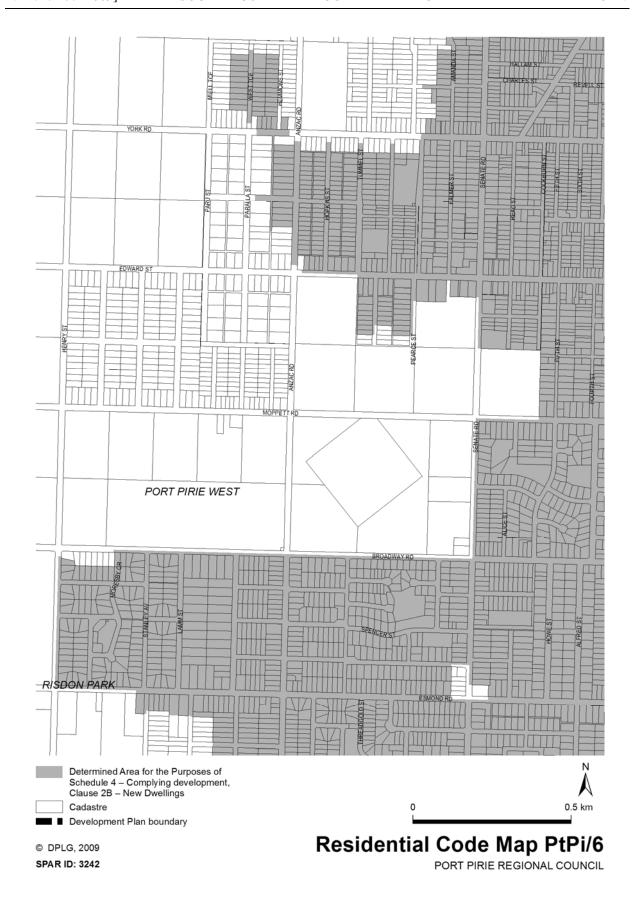
SPAR ID: 3243

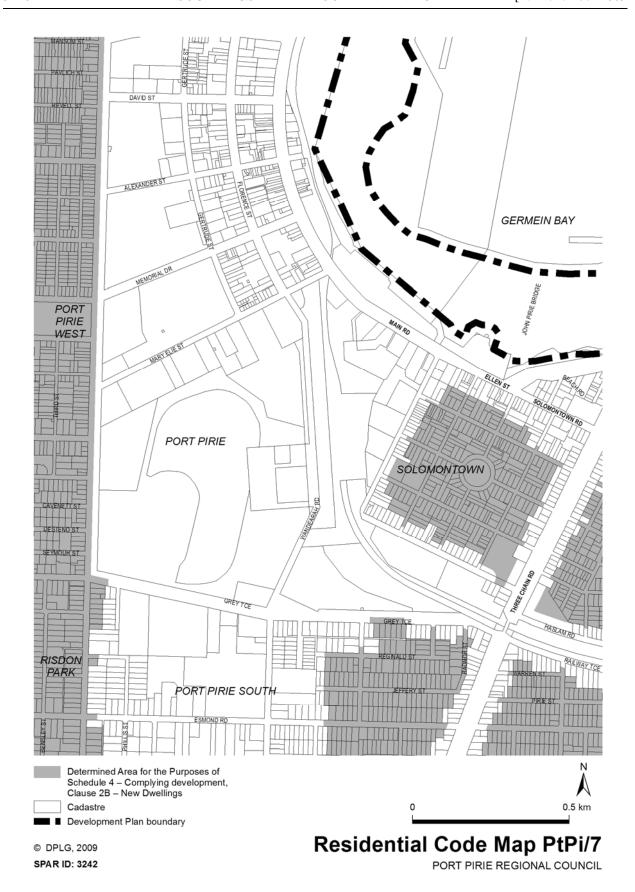
PORT PIRIE REGIONAL COUNCIL

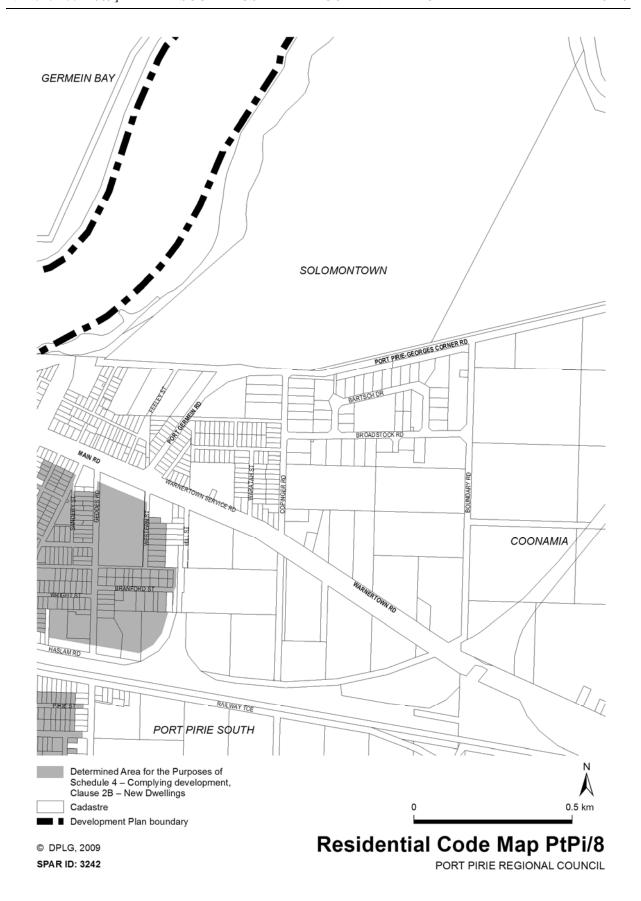
Index to Residential Code - Map PtPi/2B







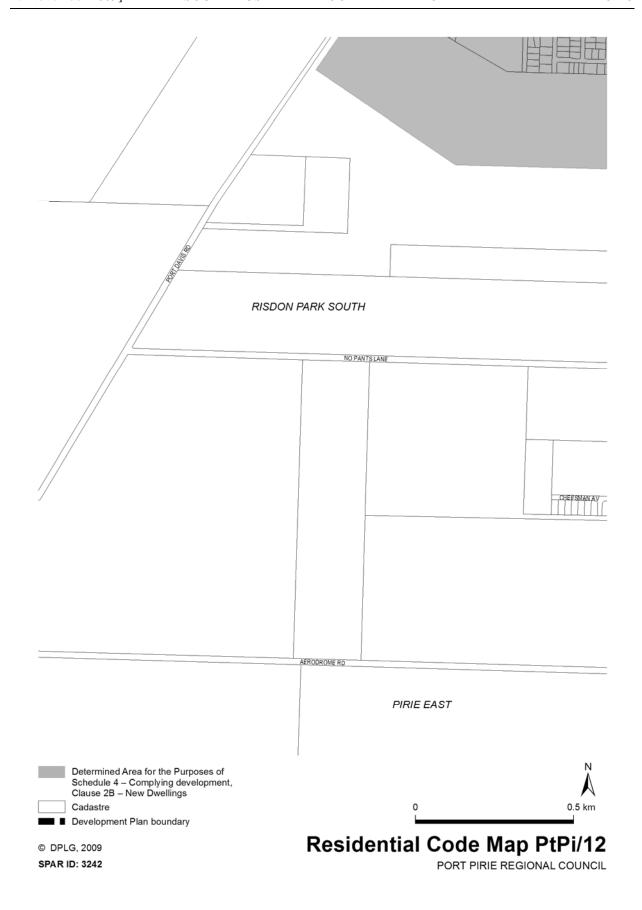


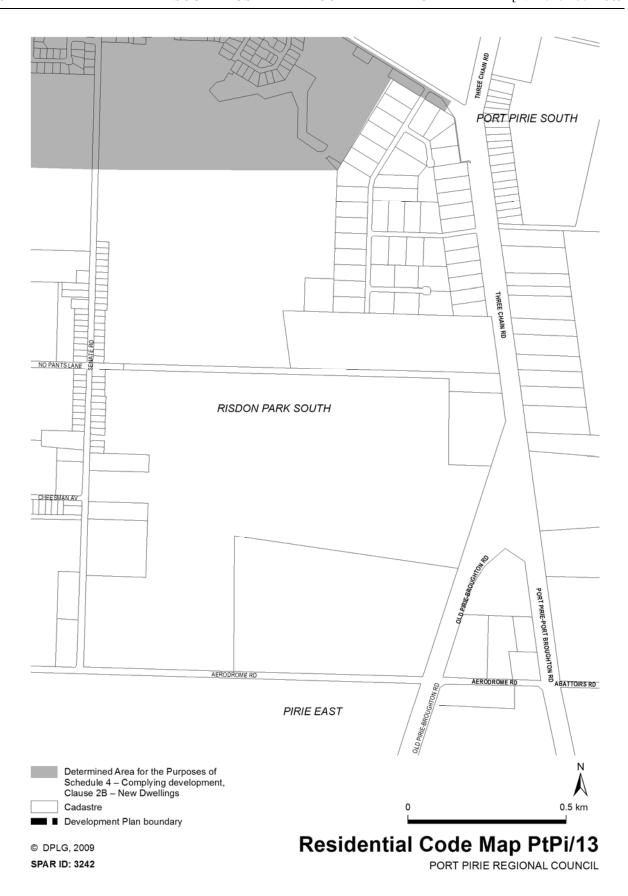










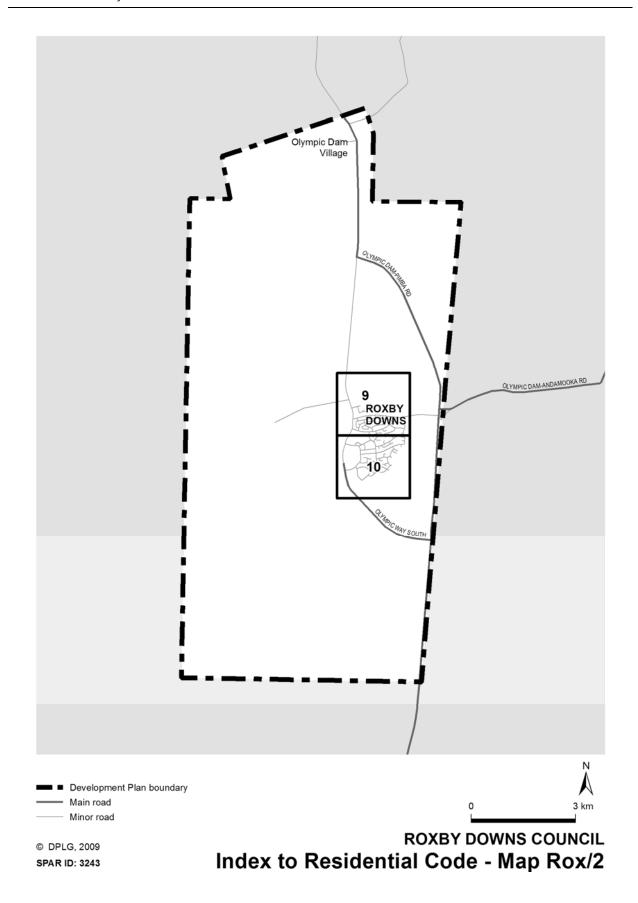








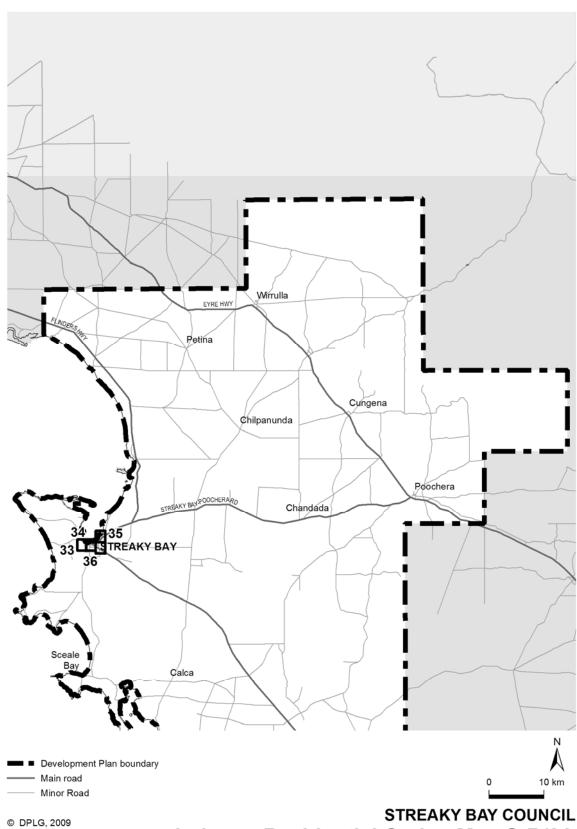






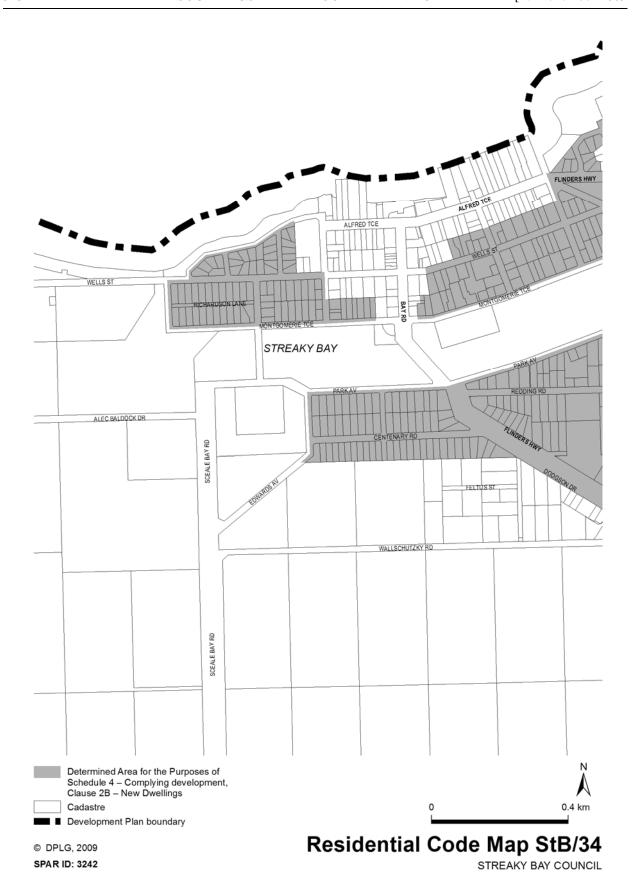


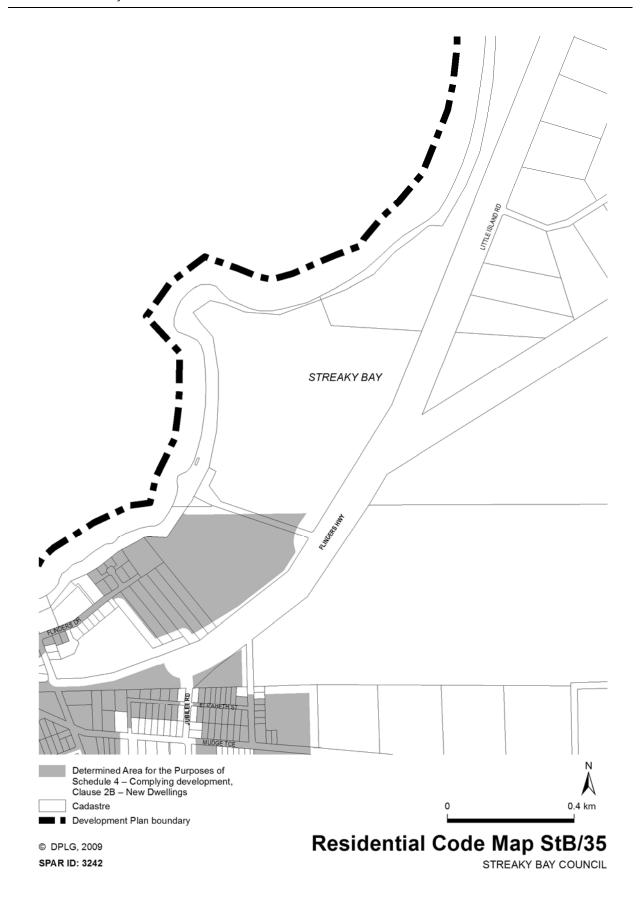
SPAR ID: 3243



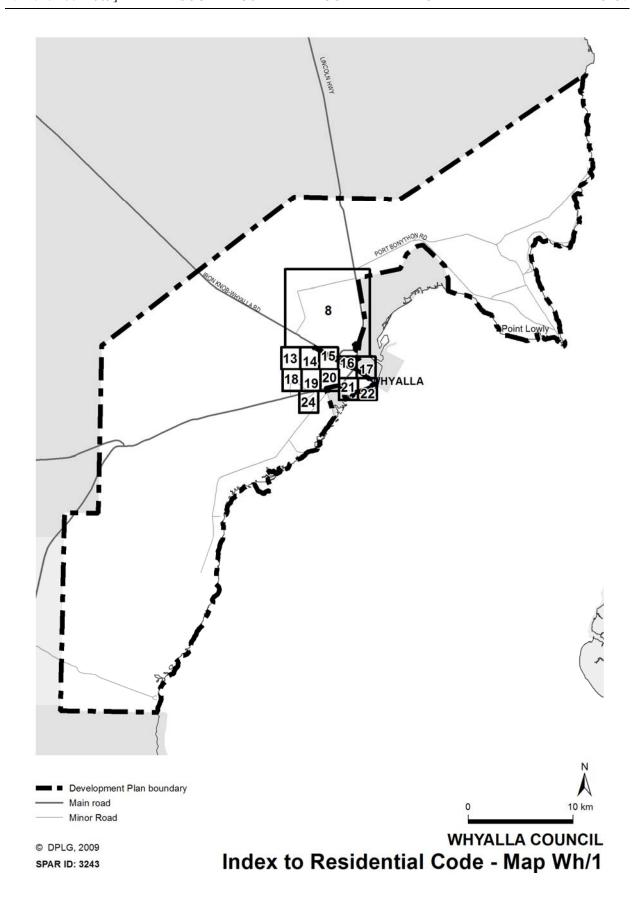
Index to Residential Code - Map StB/2A

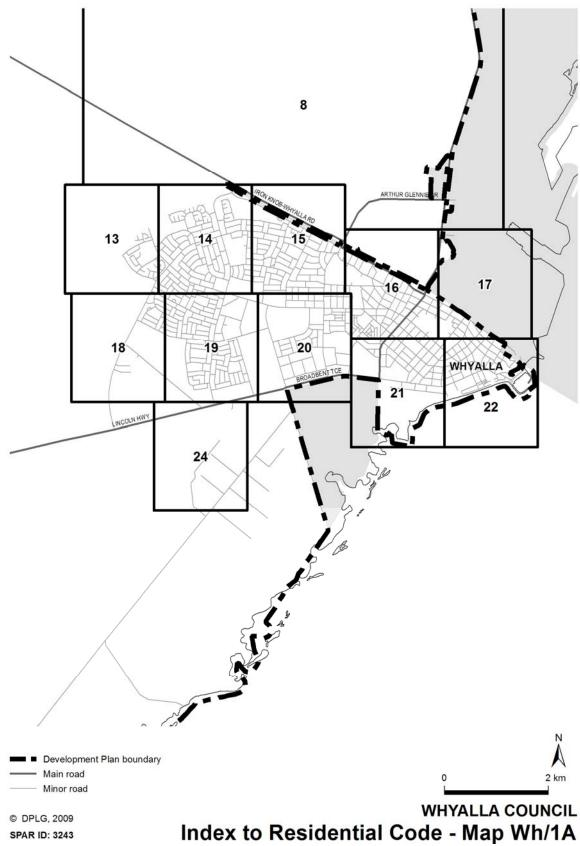








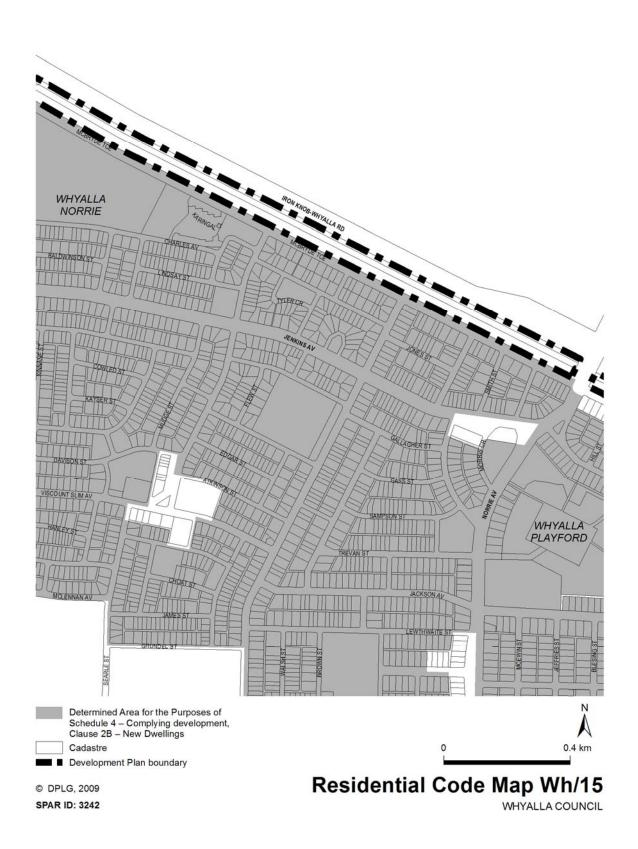




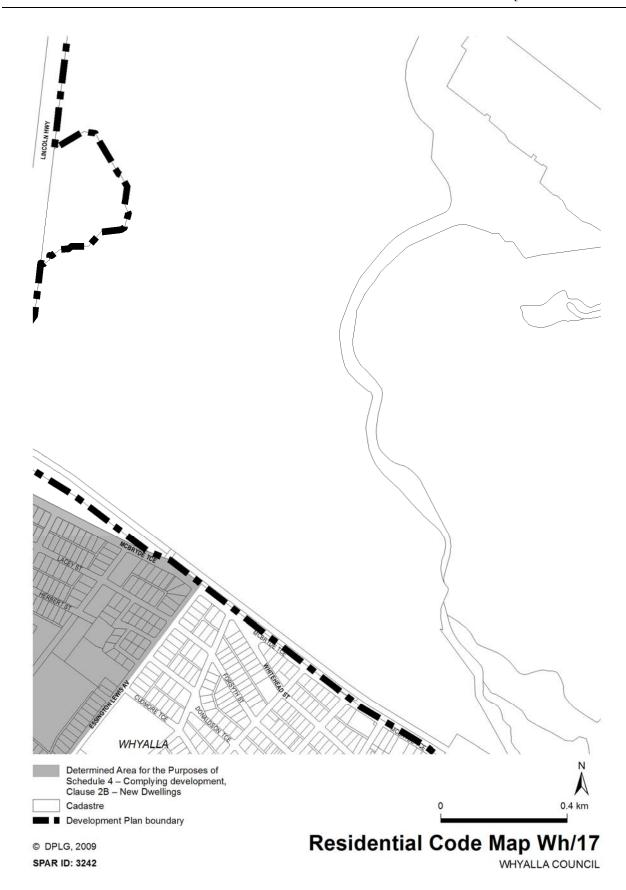


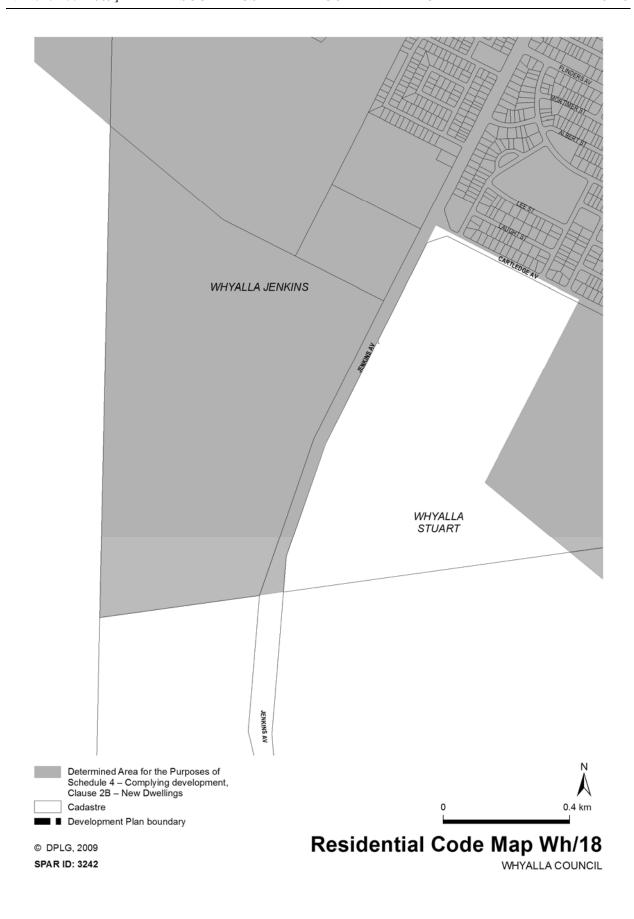






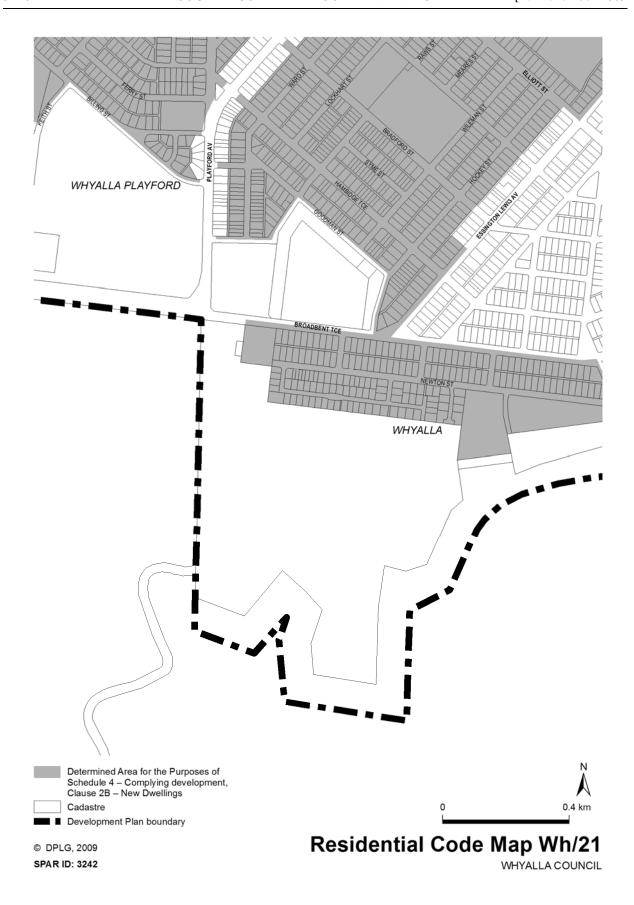


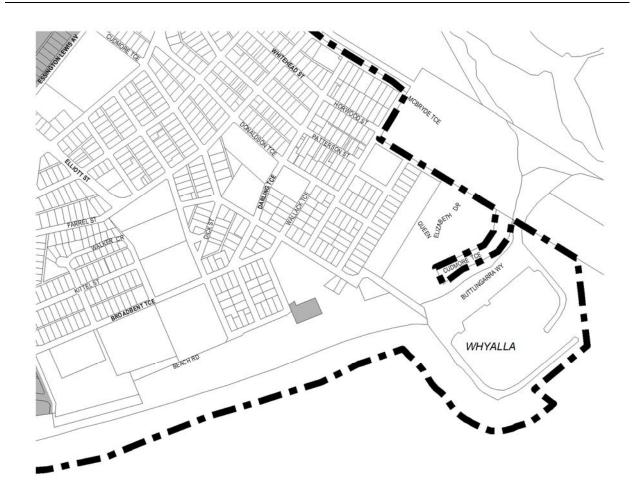












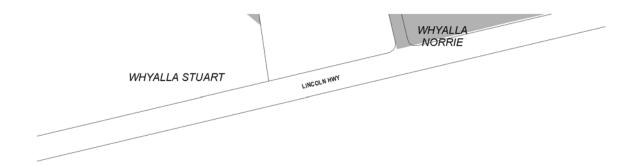


Development Plan boundary

© DPLG, 2009 SPAR ID: 3242



Residential Code Map Wh/22





Determined Area for the Purposes of Schedule 4 – Complying development, Clause 2B – New Dwellings

Cadastre

Development Plan boundary

© DPLG, 2009 SPAR ID: 3242 Residential Code Map Wh/24

WHYALLA COUNCIL

