No. 84 5471

SUPPLEMENTARY GAZETTE



THE SOUTH AUSTRALIAN

GOVERNMENT GAZETTE

www.governmentgazette.sa.gov.au

PUBLISHED BY AUTHORITY

ALL PUBLIC ACTS appearing in this GAZETTE are to be considered official, and obeyed as such

ADELAIDE, FRIDAY, 27 NOVEMBER 2009

DEVELOPMENT REGULATIONS 2008

COMPLYING DEVELOPMENT—REGULATION 8A AND SCHEDULE 4

Areas Determined by the Minister for the Purposes of Schedule 4— Complying Development, Clause 2B—New Dwellings

Preamble

For the purposes of section 35 of the Development Act 1993, the development of new dwellings that are located within areas determined by the Minister and that meet the requirements of Clause 2B of Schedule 4 of the Development Regulations will be complying development.

The Minister has decided to extend the areas within which the new dwelling complying development provisions apply and to produce Residential Code Maps showing the areas to which Clause 2B of Schedule 4 applies.

In order to give effect to this determination the Minister has in a separate gazette notice published contemporaneously with this one revoked all previous determinations and determined new areas to which the new dwelling complying development provisions apply.

By this notice the Minister has decided to include additional areas to which Clause 2B, Schedule 4 now applies within the new determination.

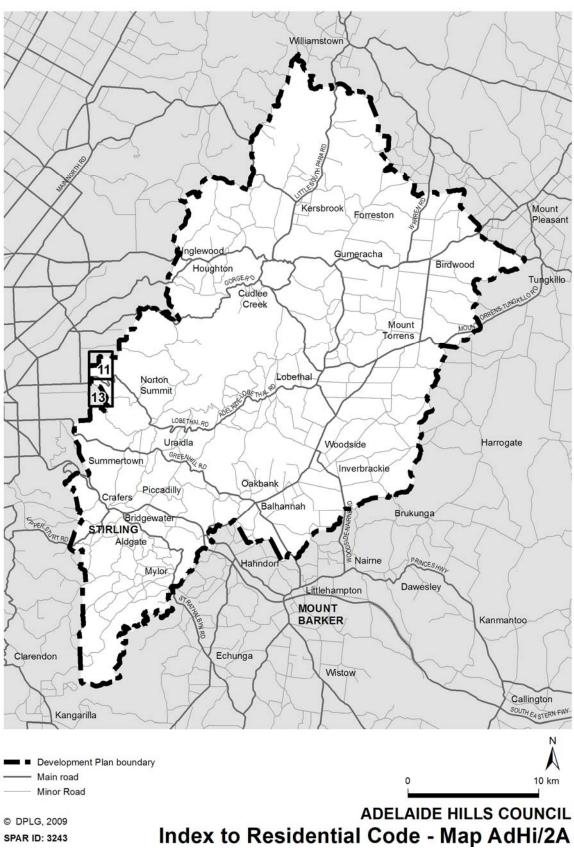
NOTICE

PURSUANT to Schedule 4, Clause 2B (1) of the Development Regulations 2008, I, Paul Holloway, being the Minister administering the Development Act 1993, have determined that from 14 December 2009, Clause 2B of Schedule 4 will apply in relation to the shaded areas on the Residential Code Maps attached to this Notice marked 'Attachment A'.

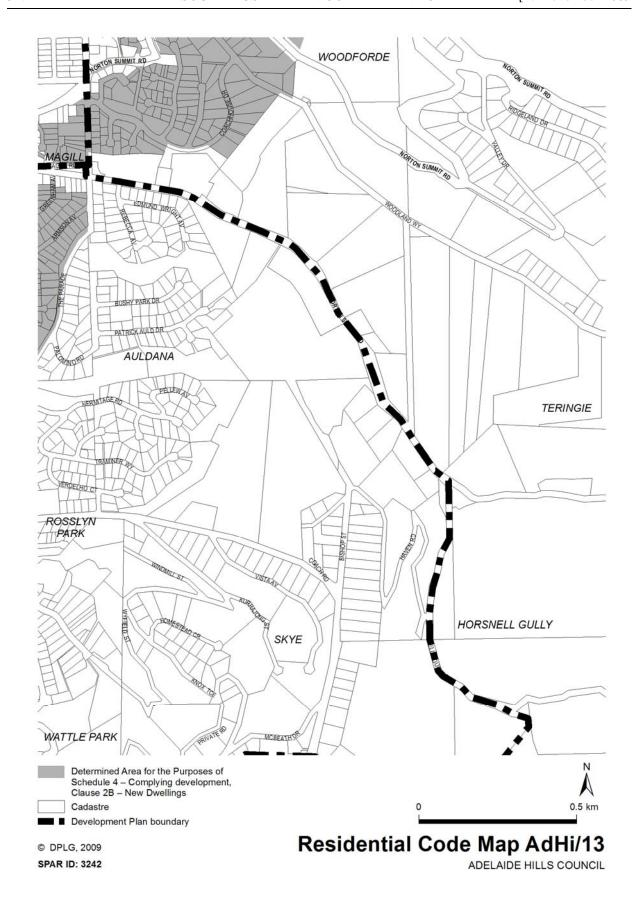
Dated 25 November 2009.

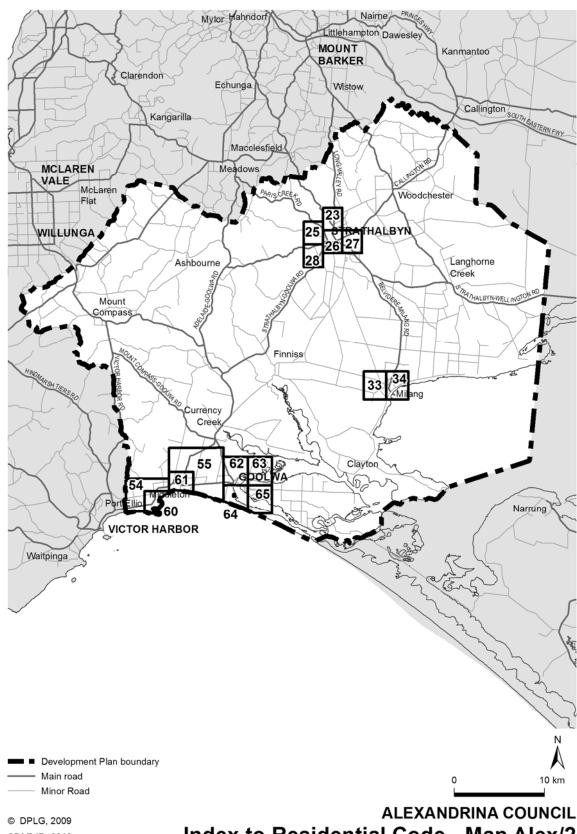
PAUL HOLLOWAY.	Minister for Url	aan Davalanman	t and Plannin

ATTACHMENT A

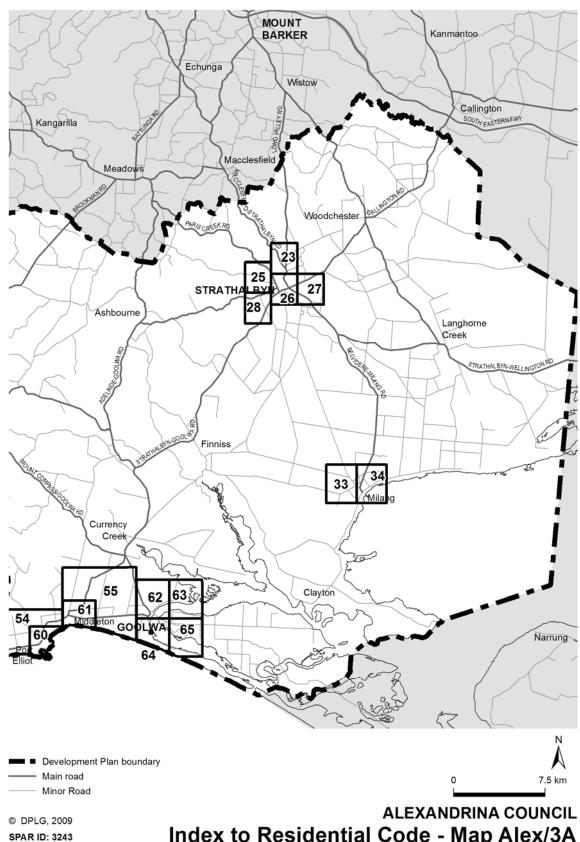




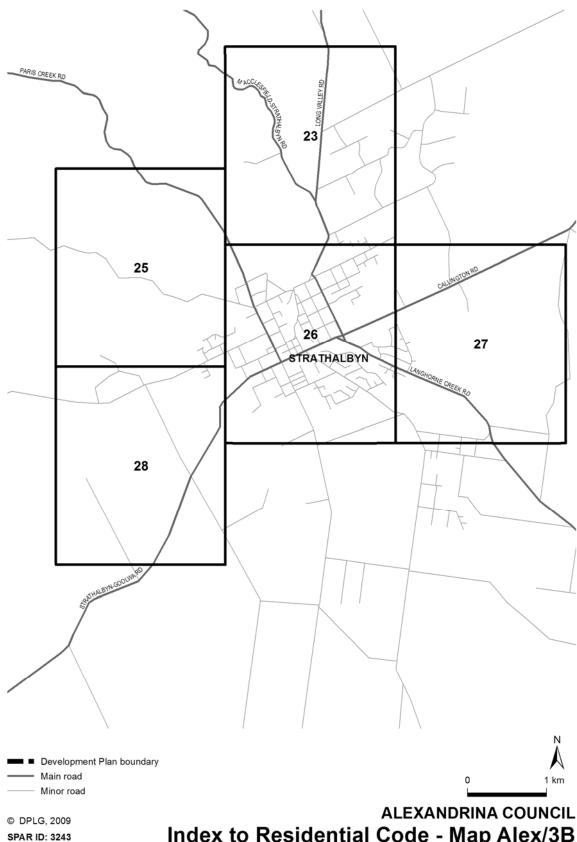




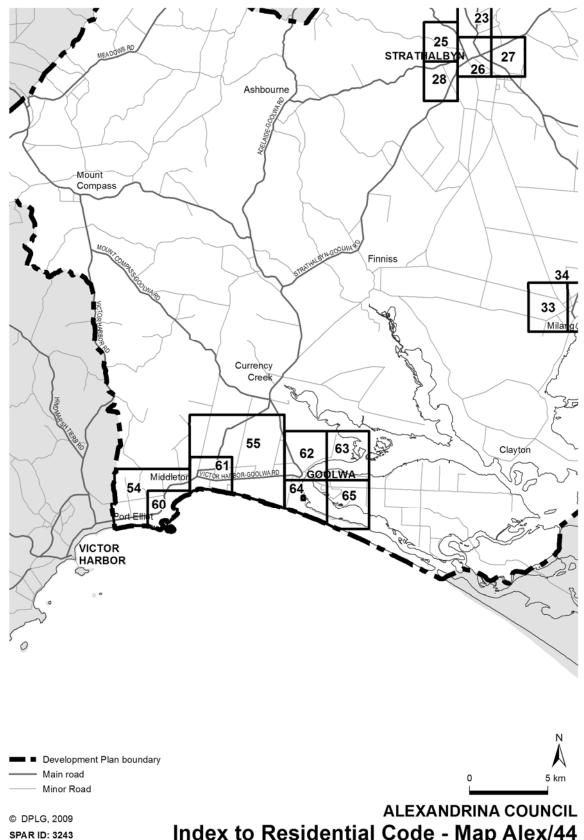
Index to Residential Code - Map Alex/2 SPAR ID: 3243



Index to Residential Code - Map Alex/3A



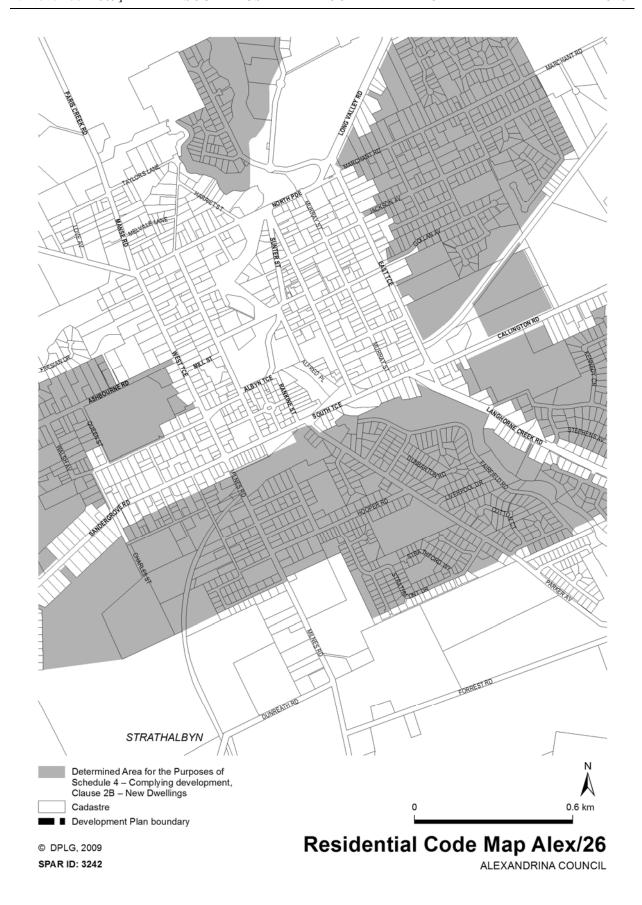
Index to Residential Code - Map Alex/3B



Index to Residential Code - Map Alex/44



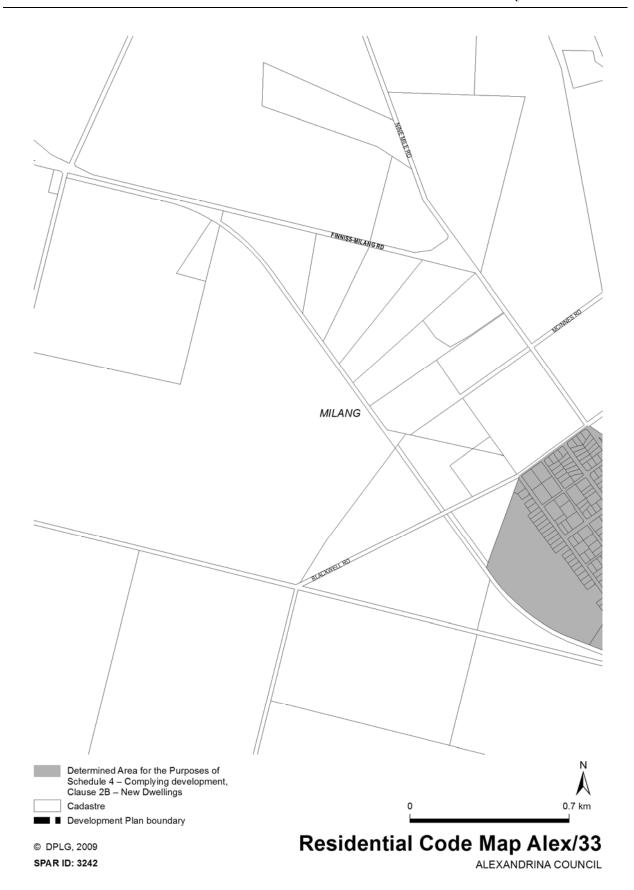






ALEXANDRINA COUNCIL











■ Development Plan boundary

© DPLG, 2009 **SPAR ID: 3242**



Residential Code Map Alex/54

ALEXANDRINA COUNCIL





© DPLG, 2009 SPAR ID: 3242



Residential Code Map Alex/55

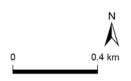
ALEXANDRINA COUNCIL





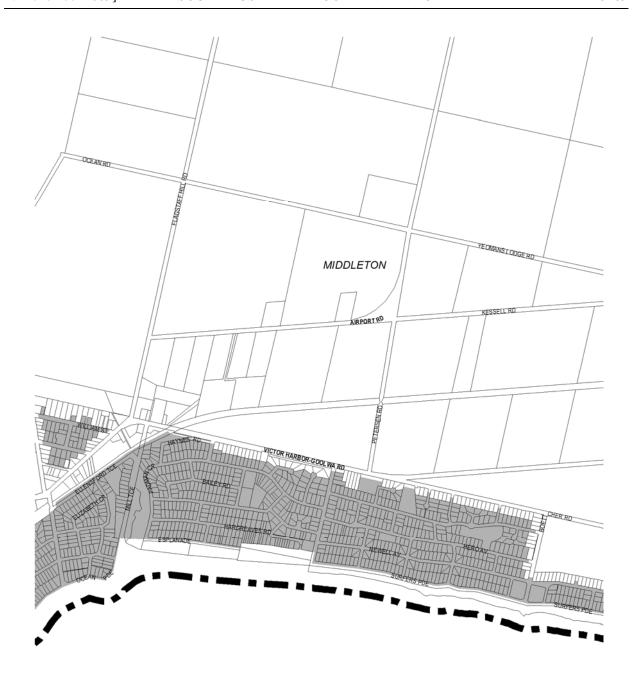
■ ■ Development Plan boundary

© DPLG, 2009 **SPAR ID: 3242**



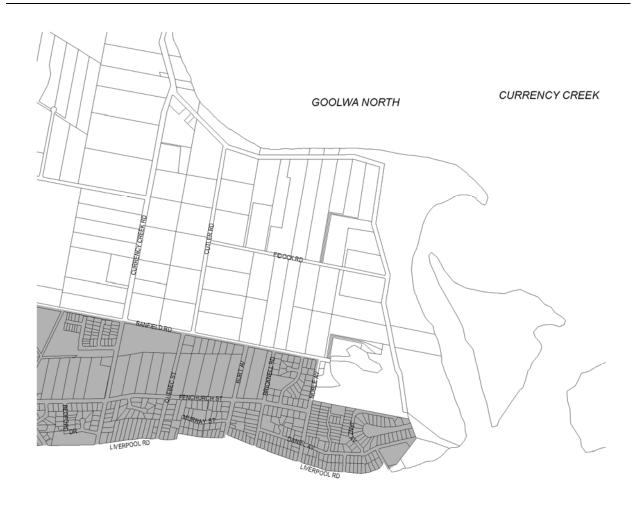
Residential Code Map Alex/60

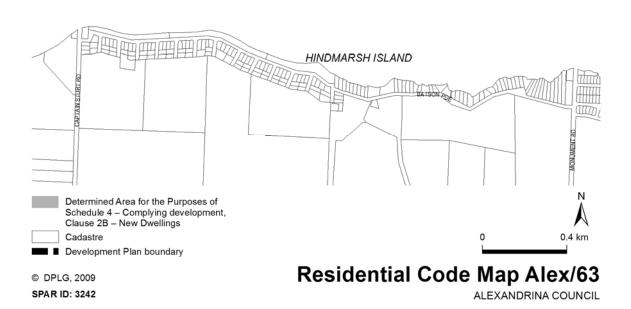
ALEXANDRINA COUNCIL





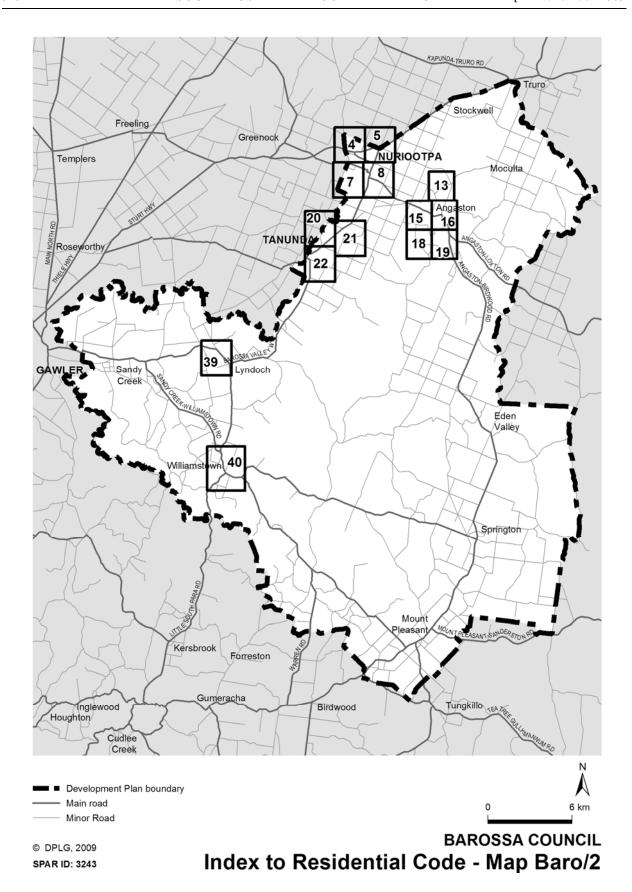


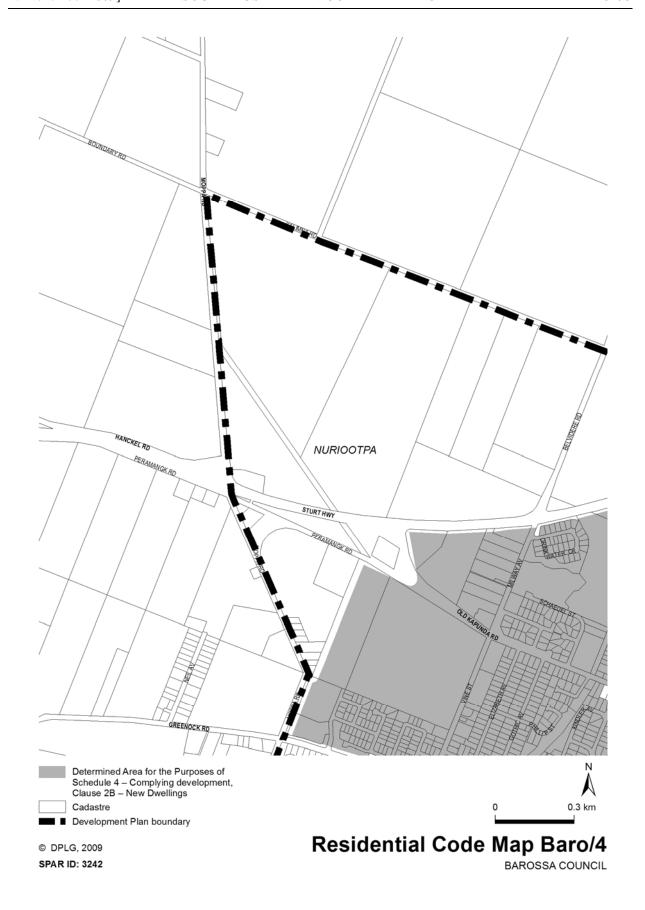


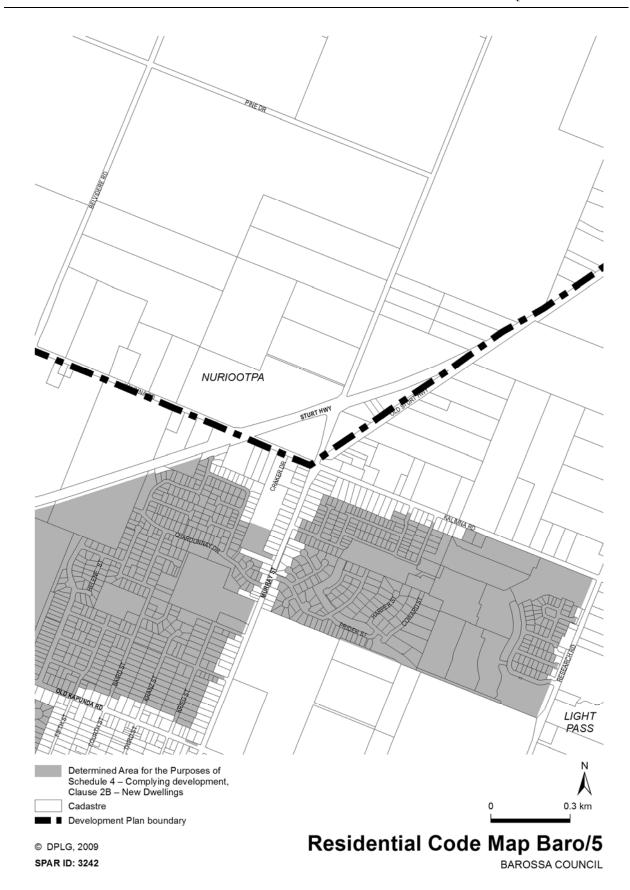




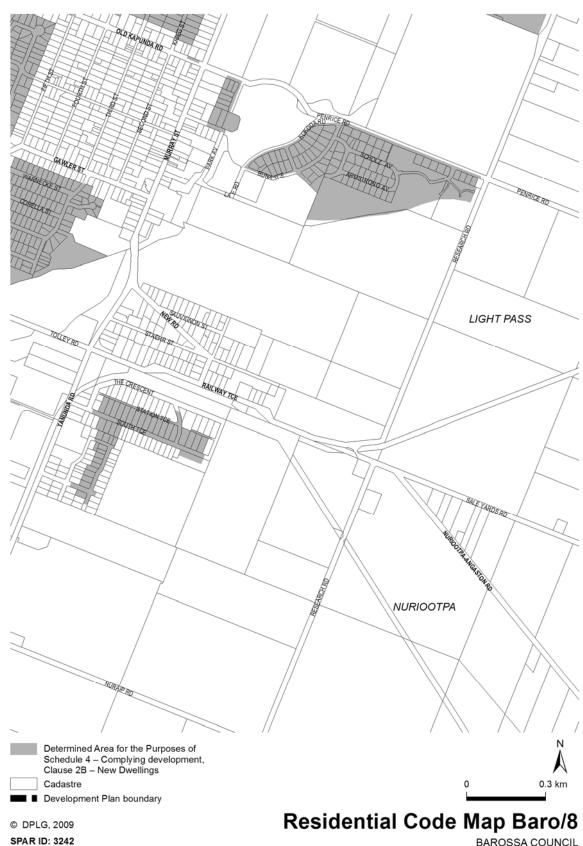












BAROSSA COUNCIL

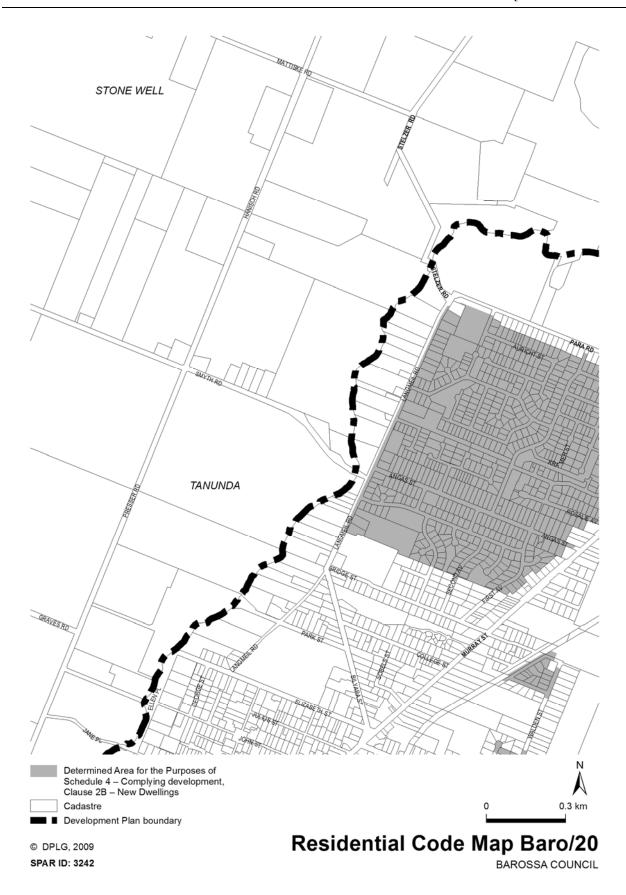










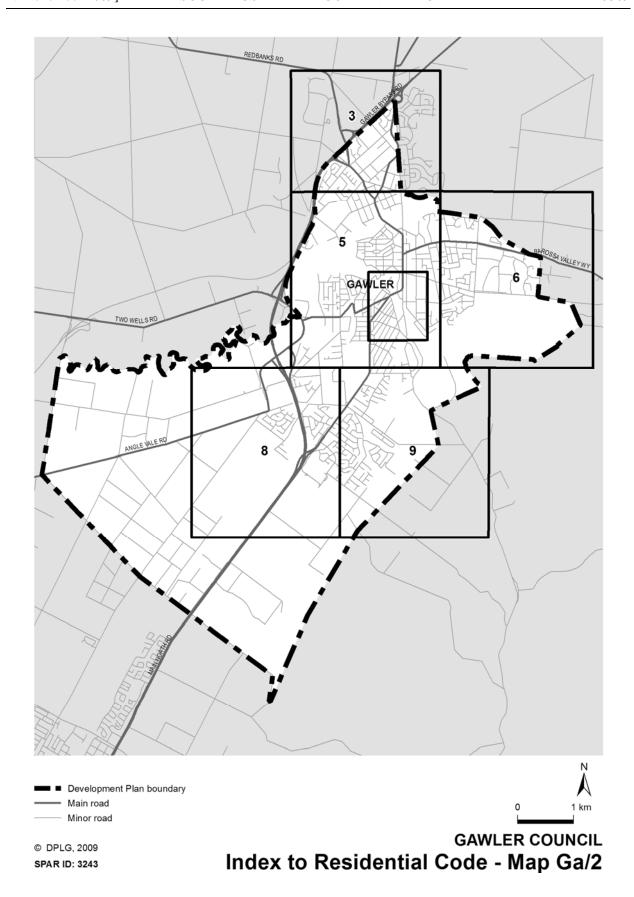


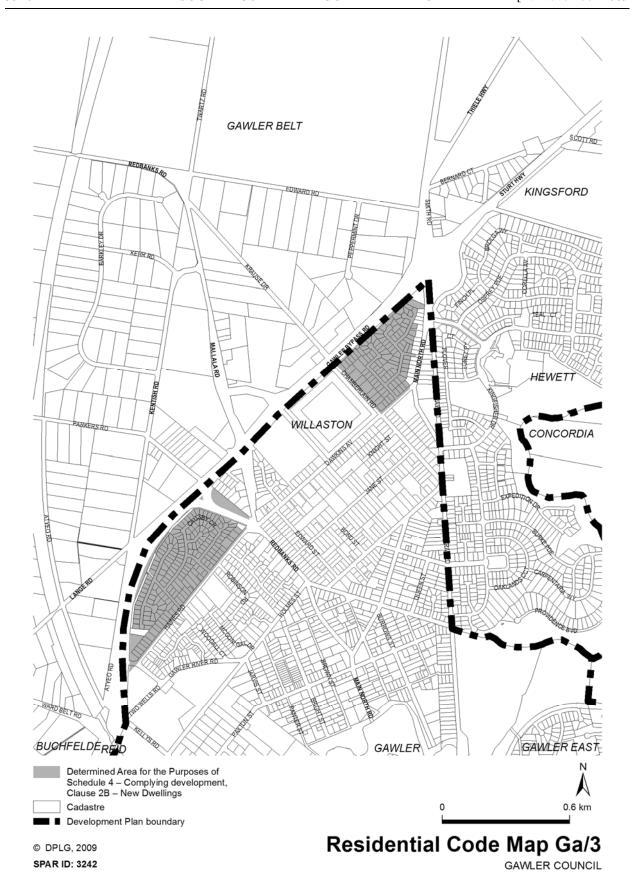


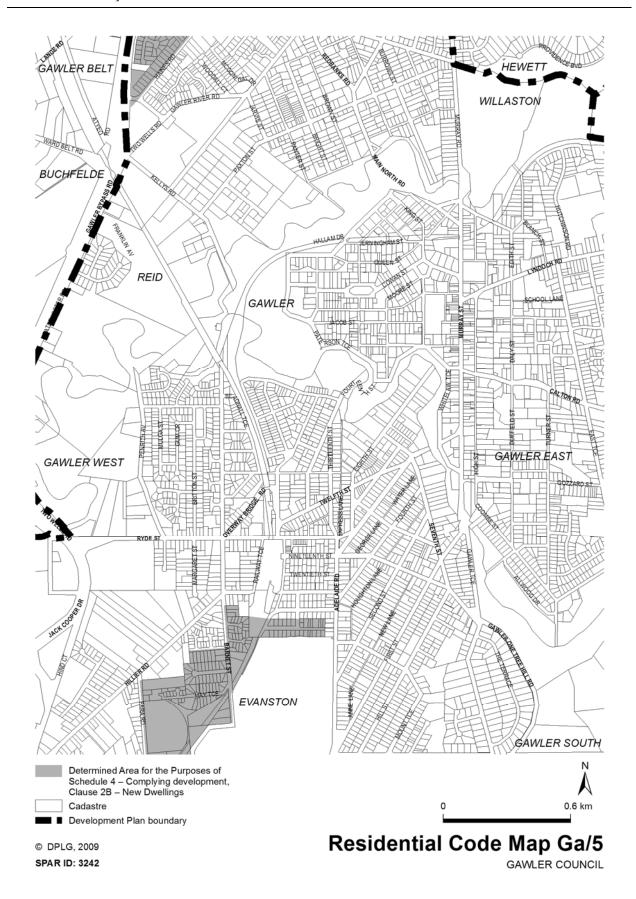


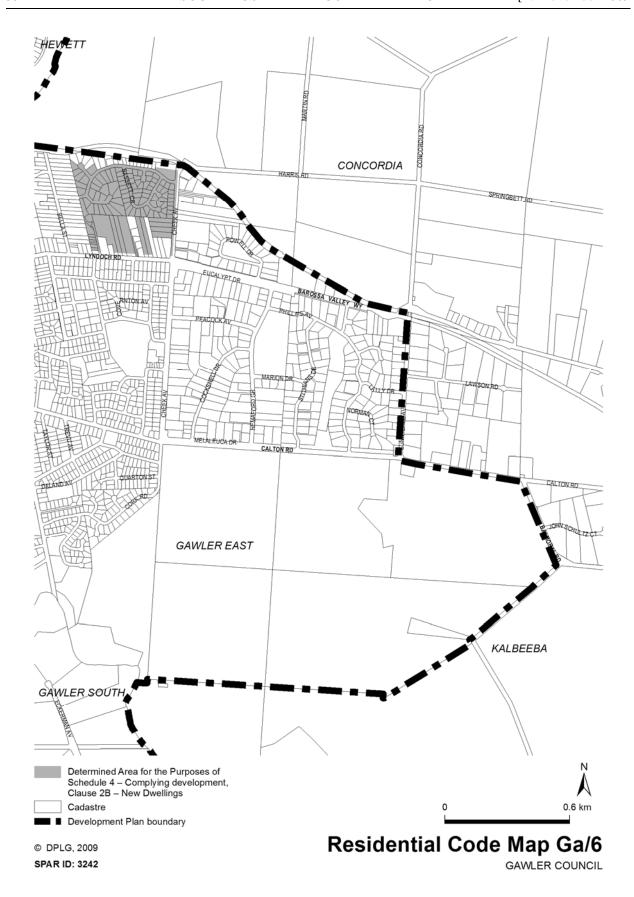




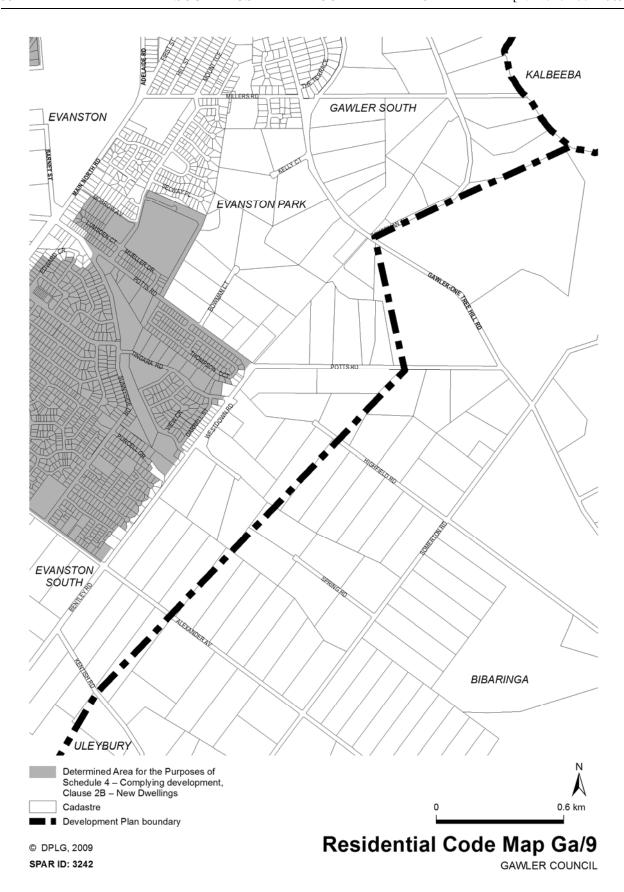


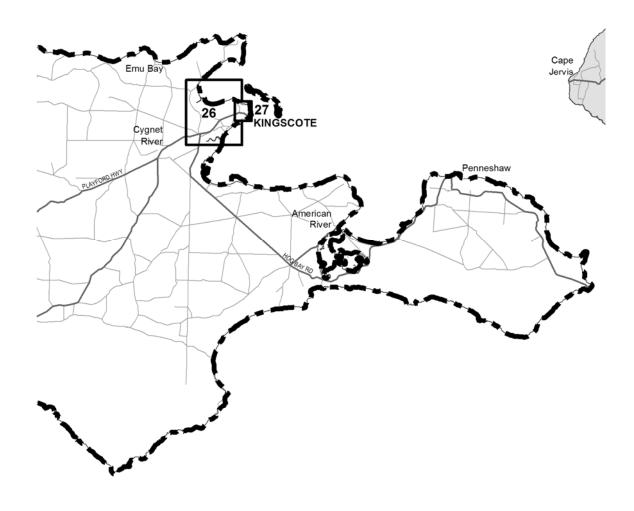











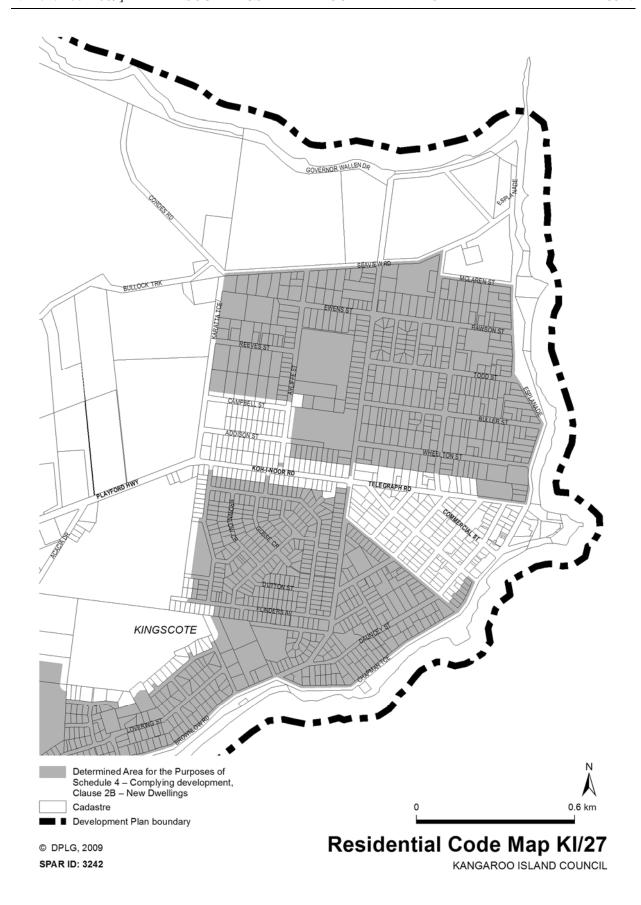


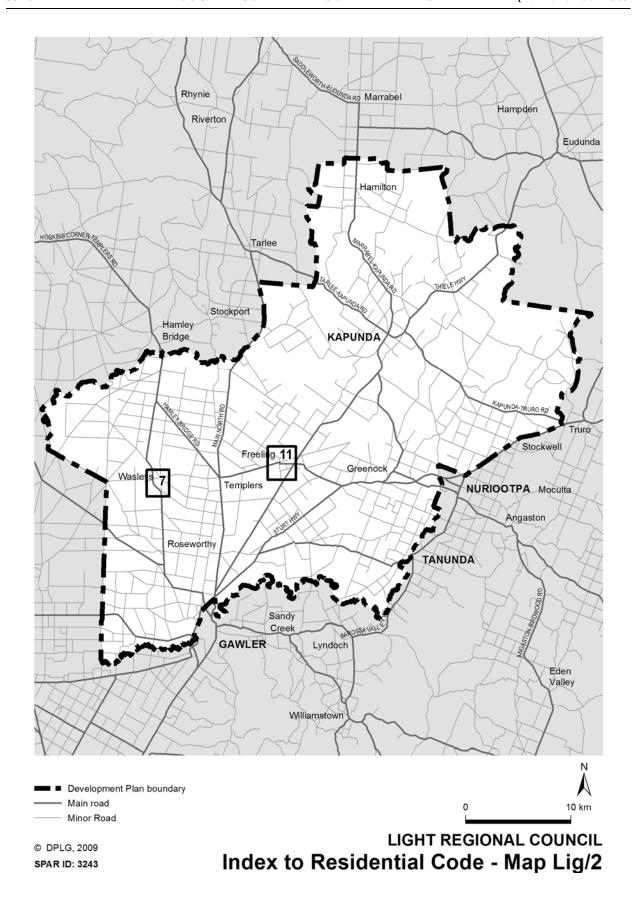


© DPLG, 2009 SPAR ID: 3243

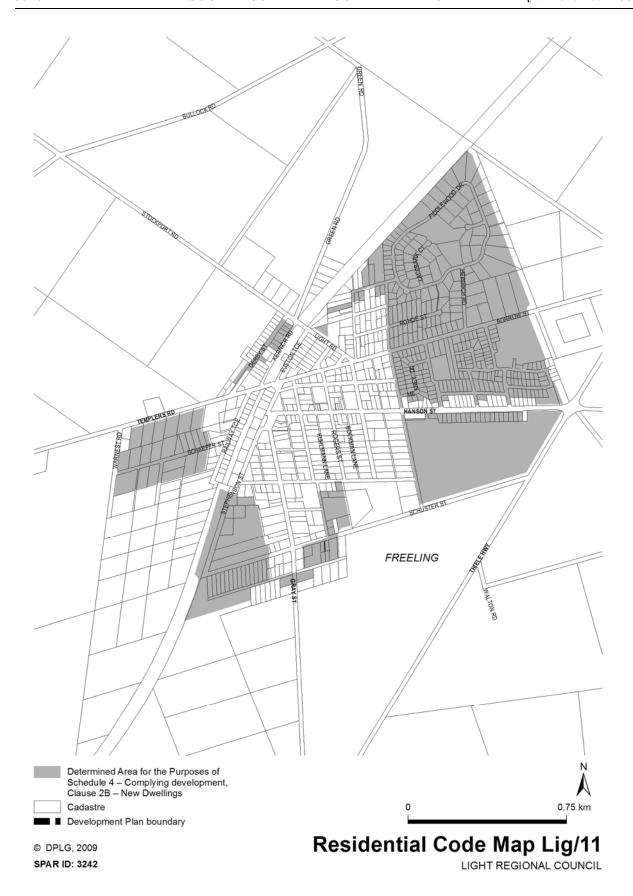
KANGAROO ISLAND COUNCIL Index to Residential Code - Map KI/2B



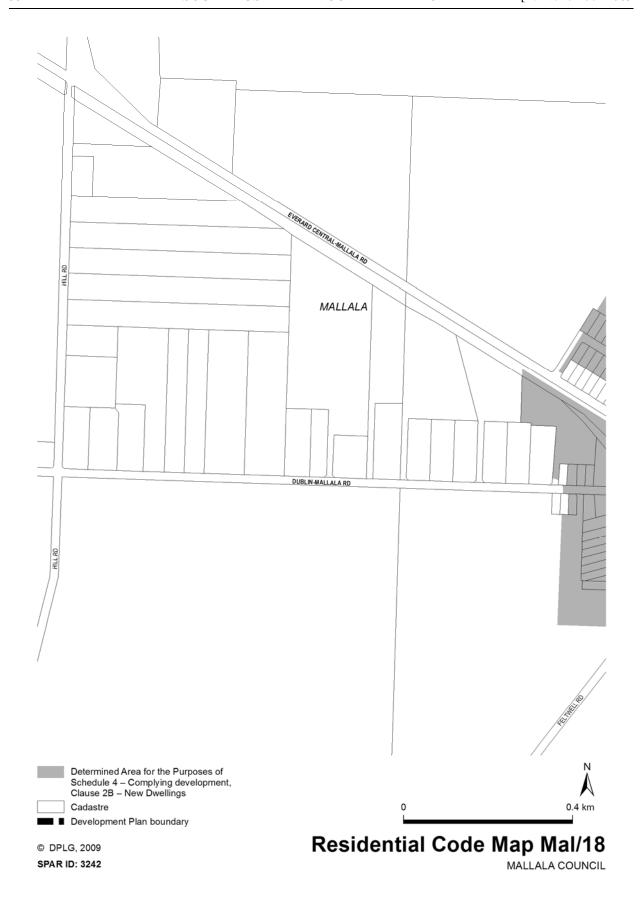




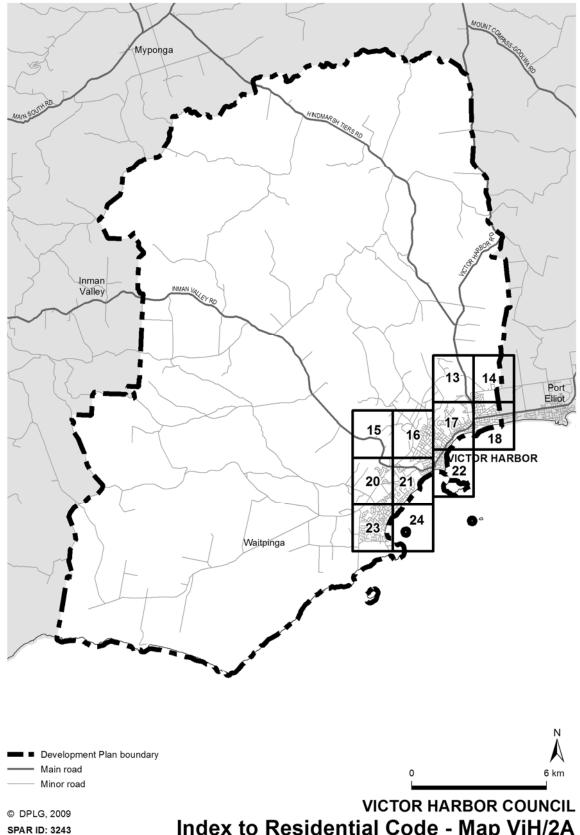




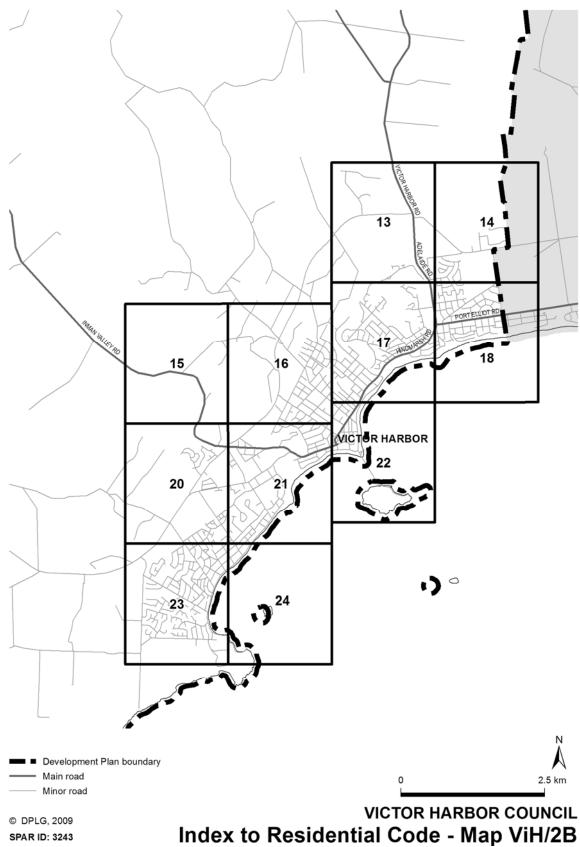




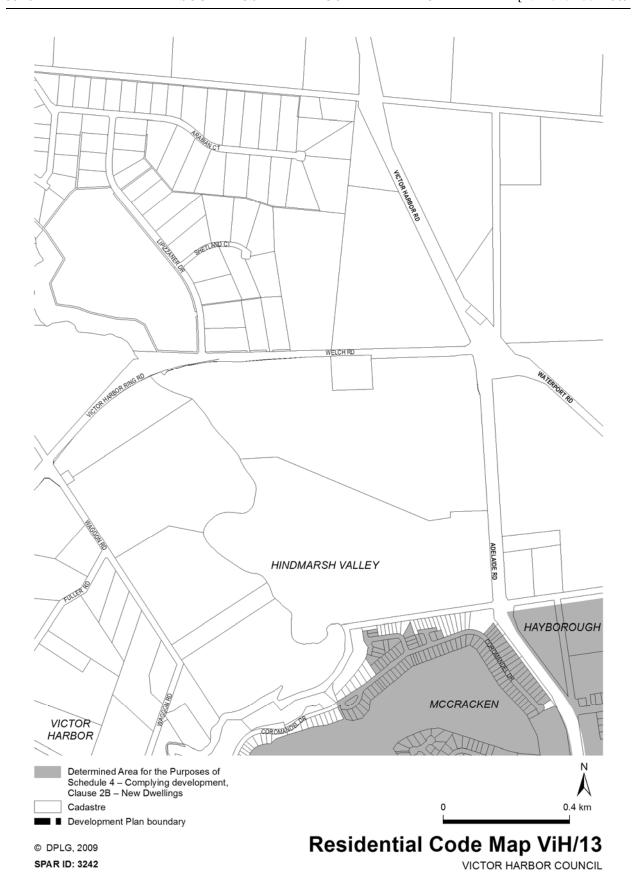


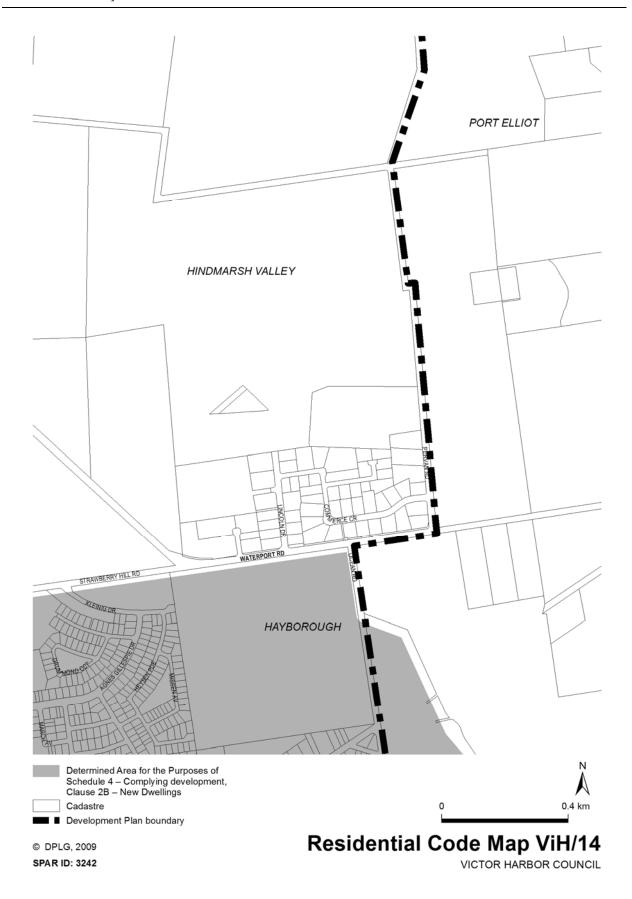


Index to Residential Code - Map ViH/2A



Index to Residential Code - Map ViH/2B

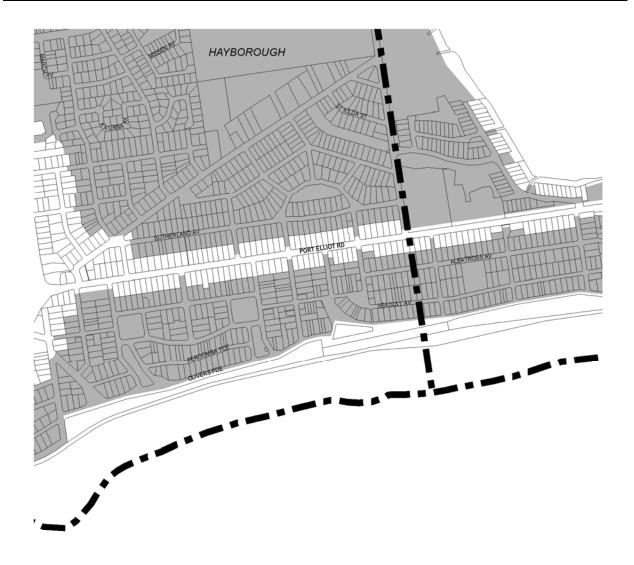














■ ■ Development Plan boundary

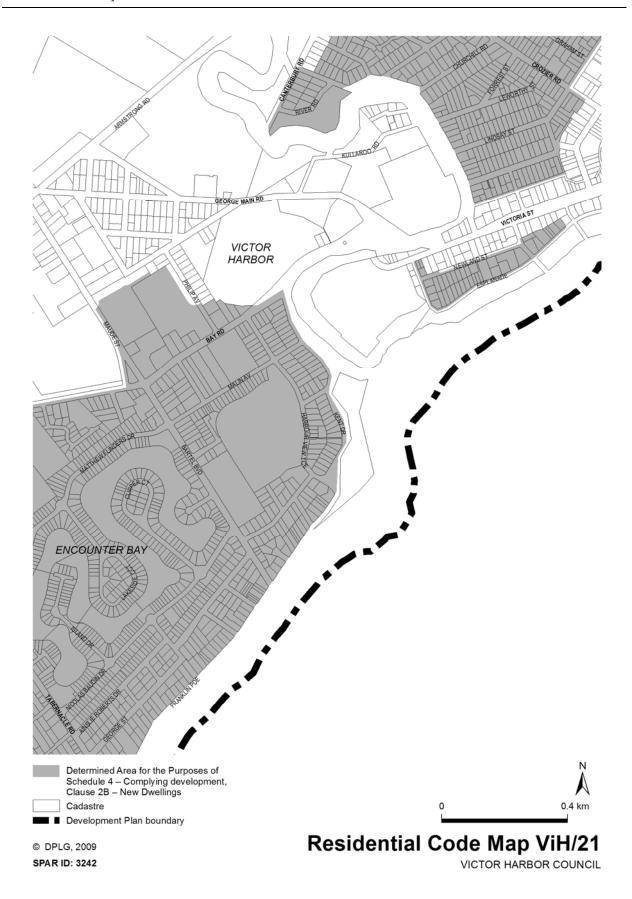
© DPLG, 2009 SPAR ID: 3242

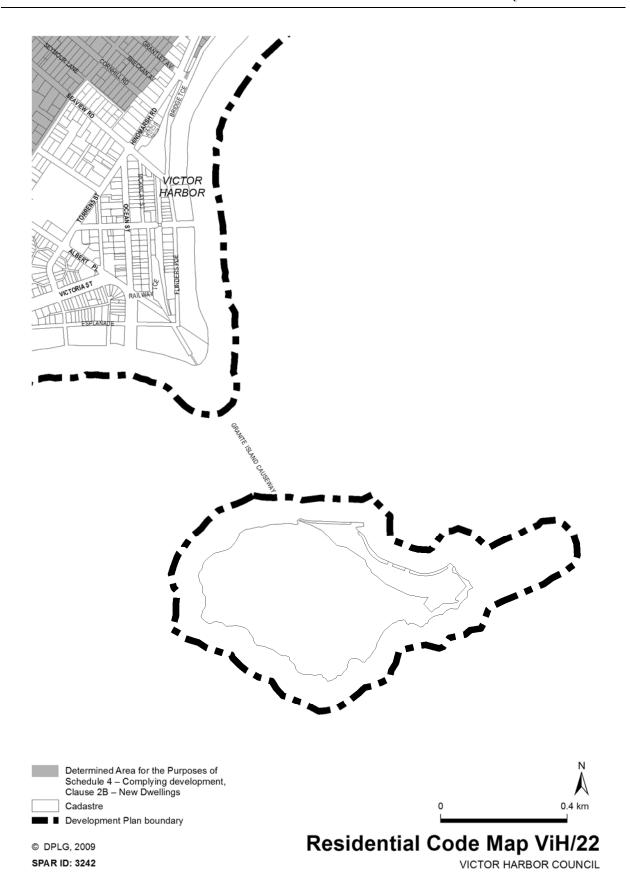


Residential Code Map ViH/18

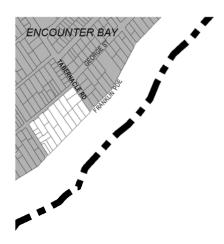
VICTOR HARBOR COUNCIL

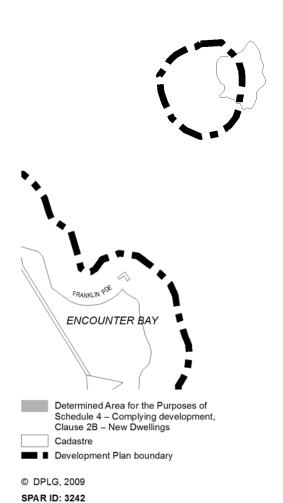






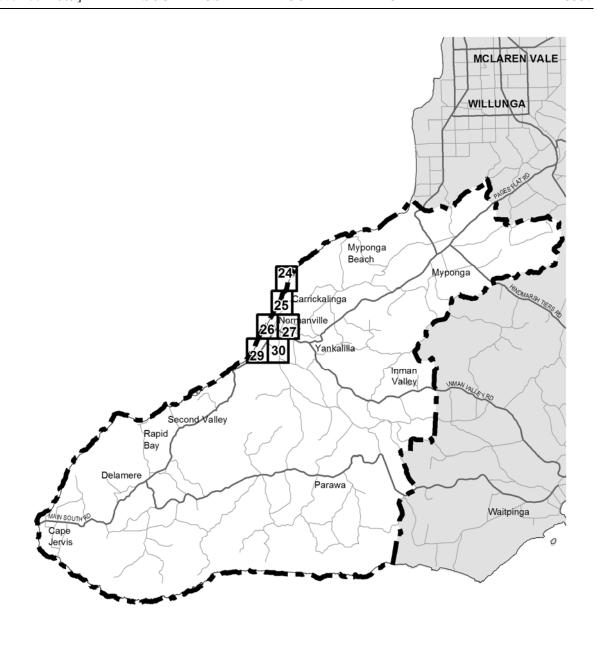





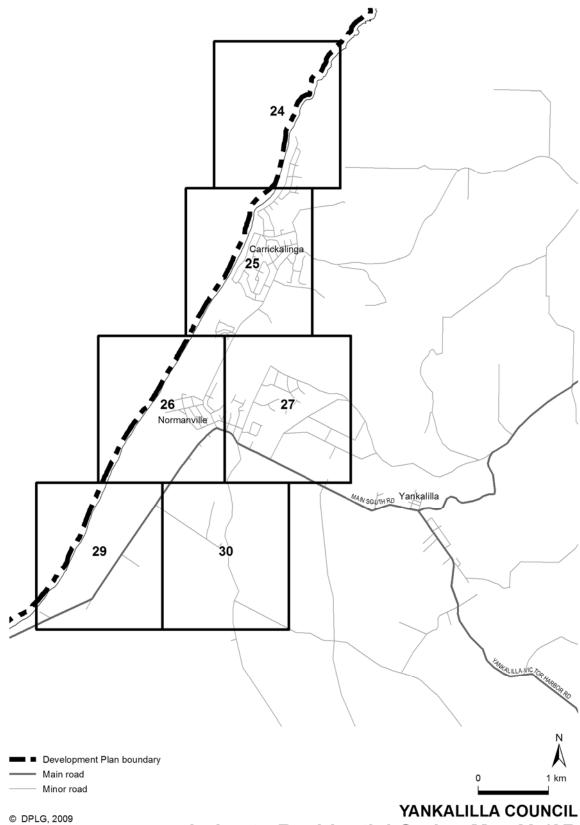


Residential Code Map ViH/24
VICTOR HARBOR COUNCIL

0.4 km

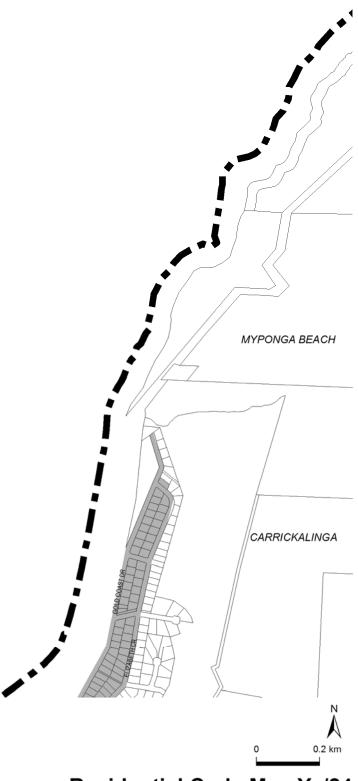






SPAR ID: 3243

Index to Residential Code - Map Ya/2B



Determined Area for the Purposes of Schedule 4 – Complying development, Clause 2B – New Dwellings

Cadastre

Development Plan boundary

© DPLG, 2009 SPAR ID: 3242 Residential Code Map Ya/24

YANKALILLA COUNCIL

