### SUPPLEMENTARY GAZETTE



## THE SOUTH AUSTRALIAN

# **GOVERNMENT GAZETTE**

www.governmentgazette.sa.gov.au

PUBLISHED BY AUTHORITY

ALL PUBLIC ACTS appearing in this GAZETTE are to be considered official, and obeyed as such

### ADELAIDE, FRIDAY, 27 NOVEMBER 2009

#### **DEVELOPMENT REGULATIONS 2008**

COMPLYING DEVELOPMENT—REGULATION 8A AND SCHEDULE 4 Areas Determined by the Minister for the Purposes of Schedule 4— Complying Development, Clause 2B—New Dwellings

Preamble

For the purposes of section 35 of the Development Act 1993, the development of new dwellings that are located within areas determined by the Minister and that meet the requirements of Clause 2B of Schedule 4 of the Development Regulations will be complying development.

The Minister has decided to extend the areas within which the new dwelling complying development provisions apply and to produce Residential Code Maps showing the areas to which Clause 2B of Schedule 4 applies.

In order to give effect to this determination the Minister has in a separate gazette notice published contemporaneously with this one revoked all previous determinations and determined new areas to which the new dwelling complying development provisions apply.

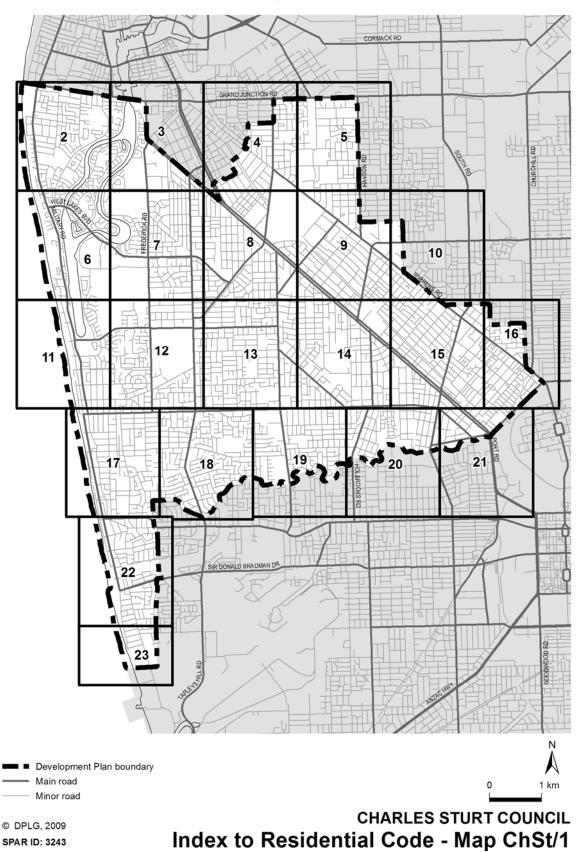
By this notice the Minister has decided to include additional areas to which Clause 2B, Schedule 4 now applies within the new determination.

NOTICE

PURSUANT to Schedule 4, Clause 2B (1) of the Development Regulations 2008, I, Paul Holloway, being the Minister administering the Development Act 1993, have determined that from 14 December 2009, Clause 2B of Schedule 4 will apply in relation to the shaded areas on the Residential Code Maps attached to this Notice marked 'Attachment A'.

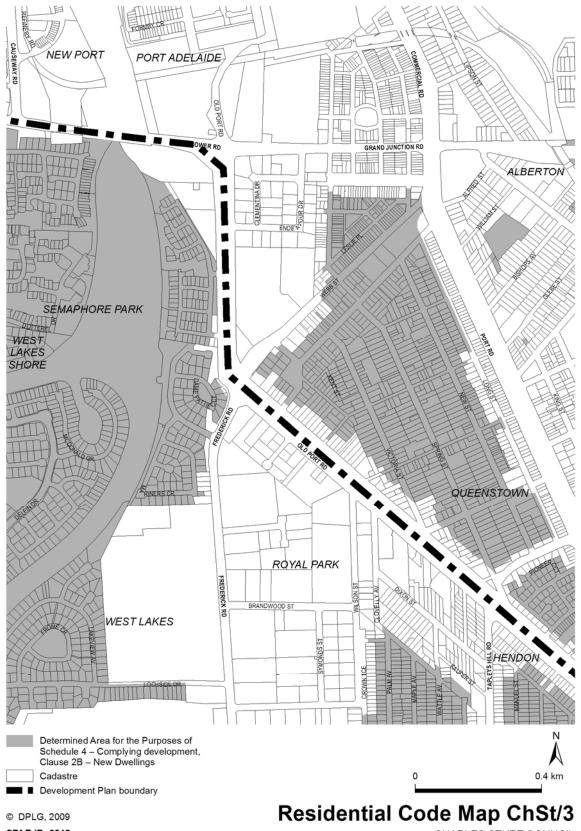
Dated 25 November 2009.

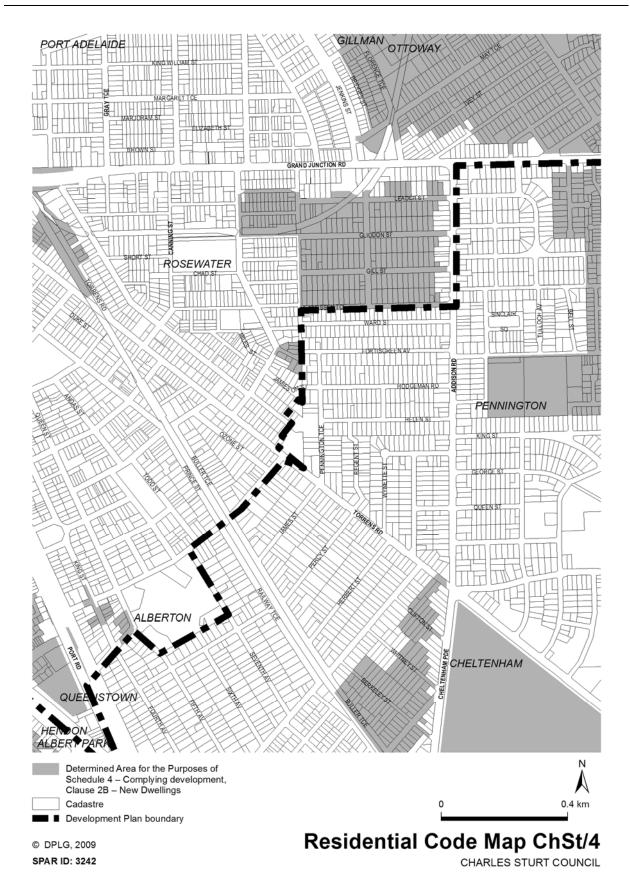
PAUL HOLLOWAY, Minister for Urban Development and Planning



ATTACHMENT A

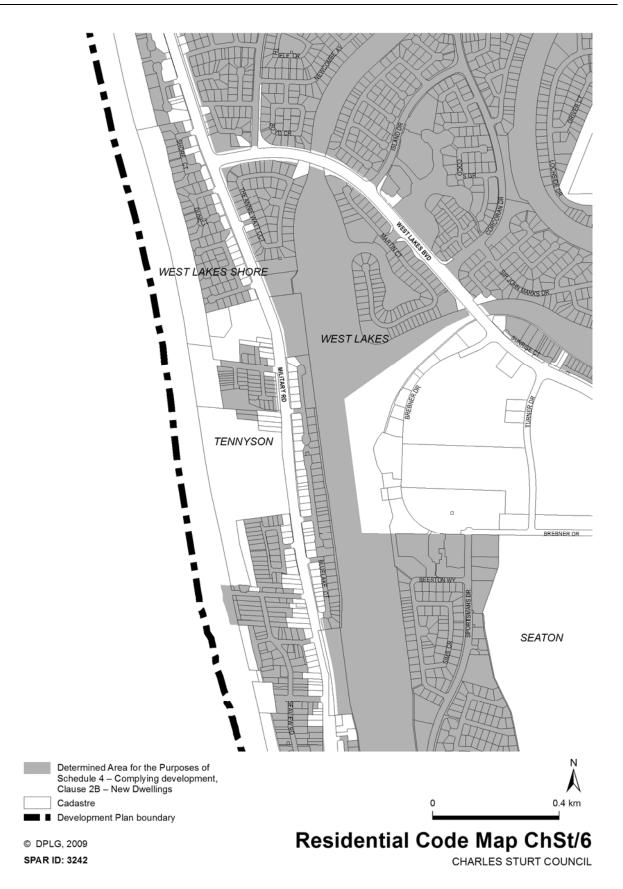




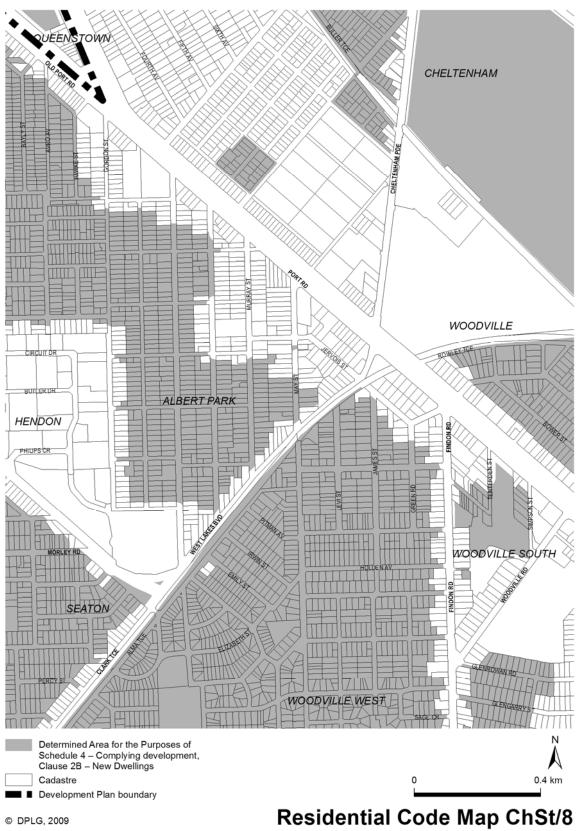




5684



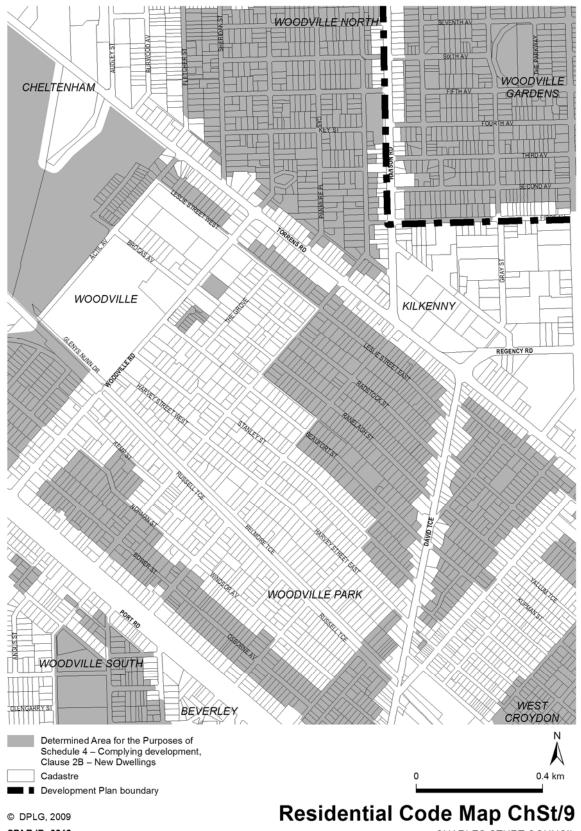


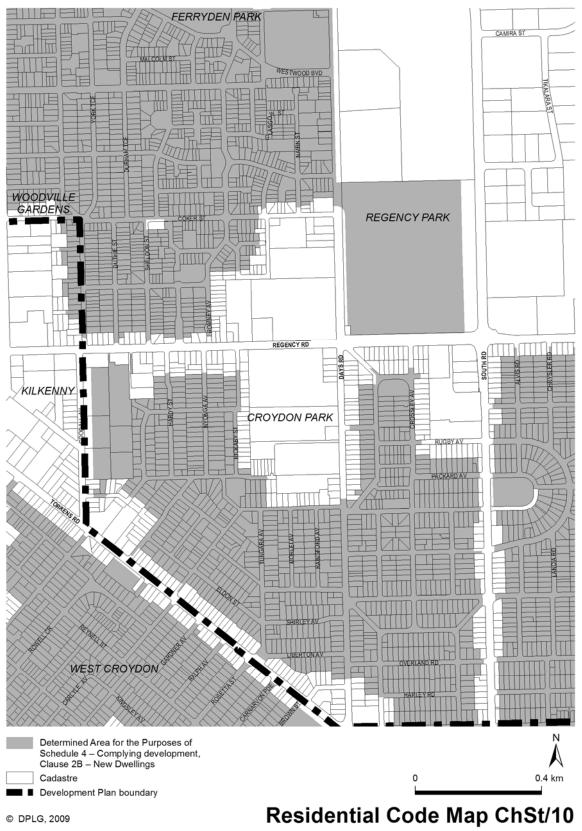


SPAR ID: 3242

CHARLES STURT COUNCIL

5687

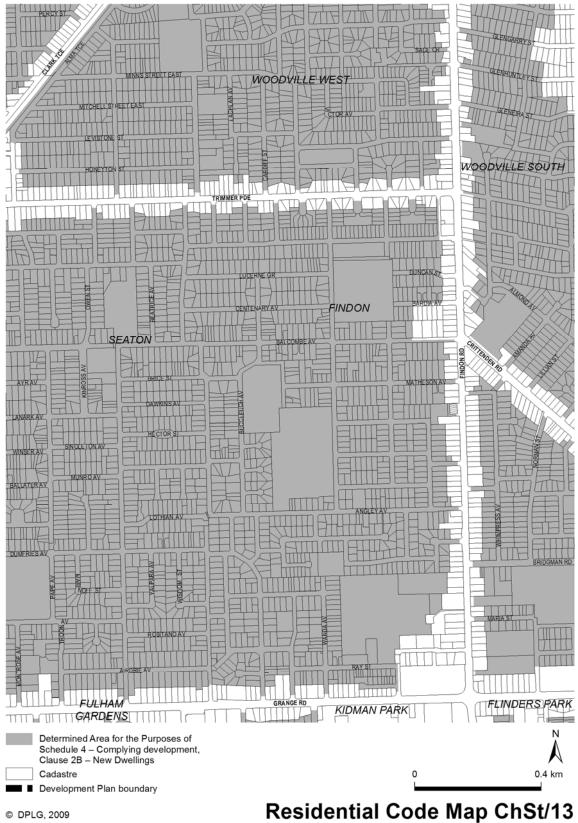


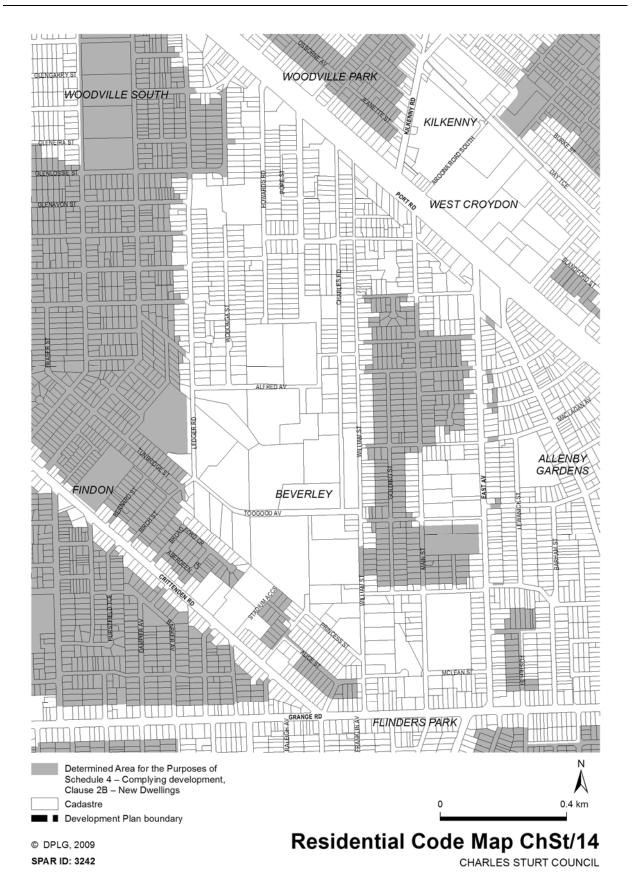




© DPLG, 2009 SPAR ID: 3242 **Residential Code Map ChSt/11** 



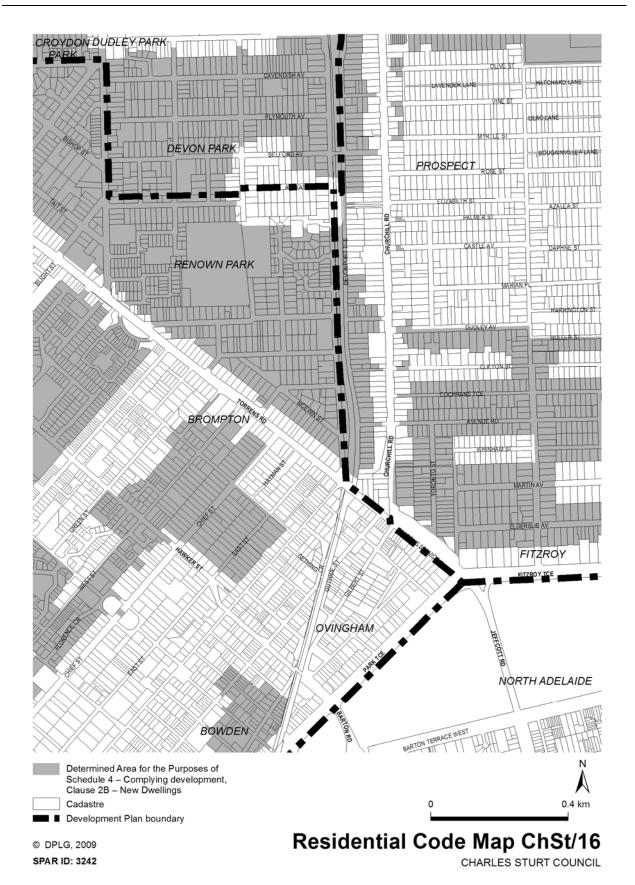




5693

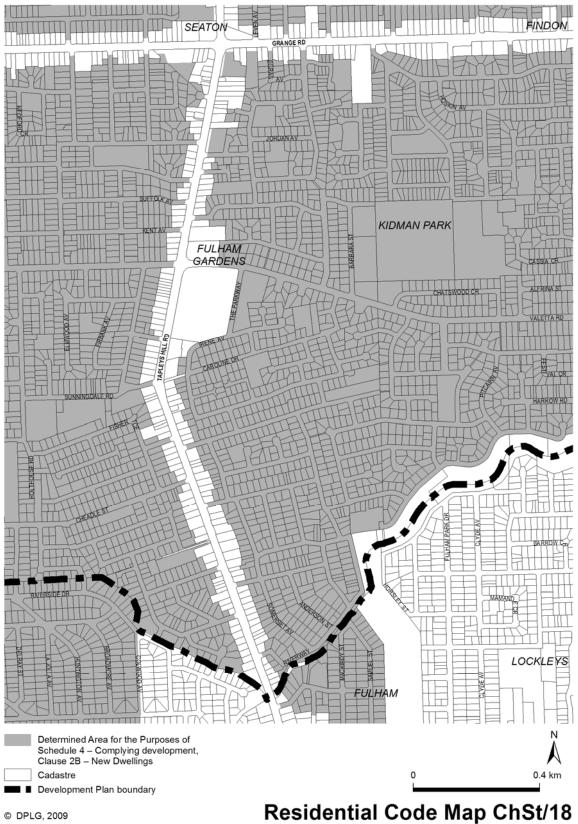


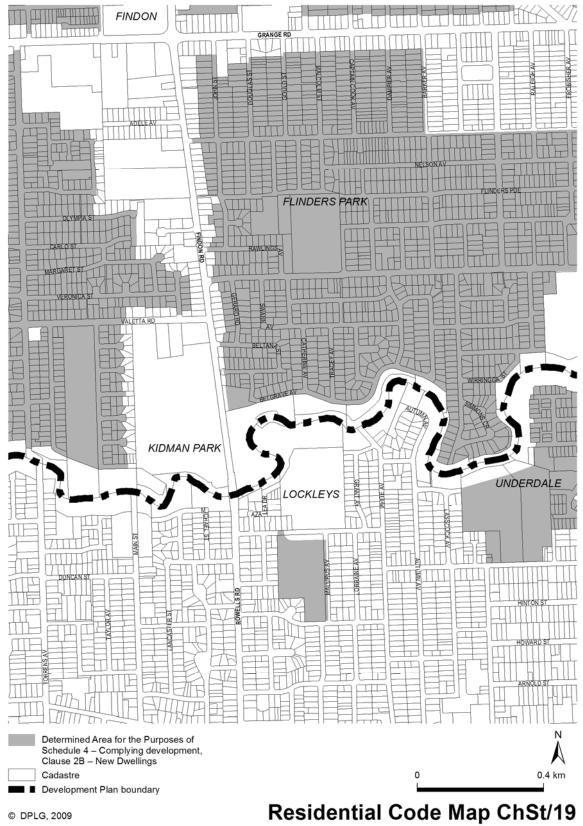
**Residential Code Map ChSt/15** 



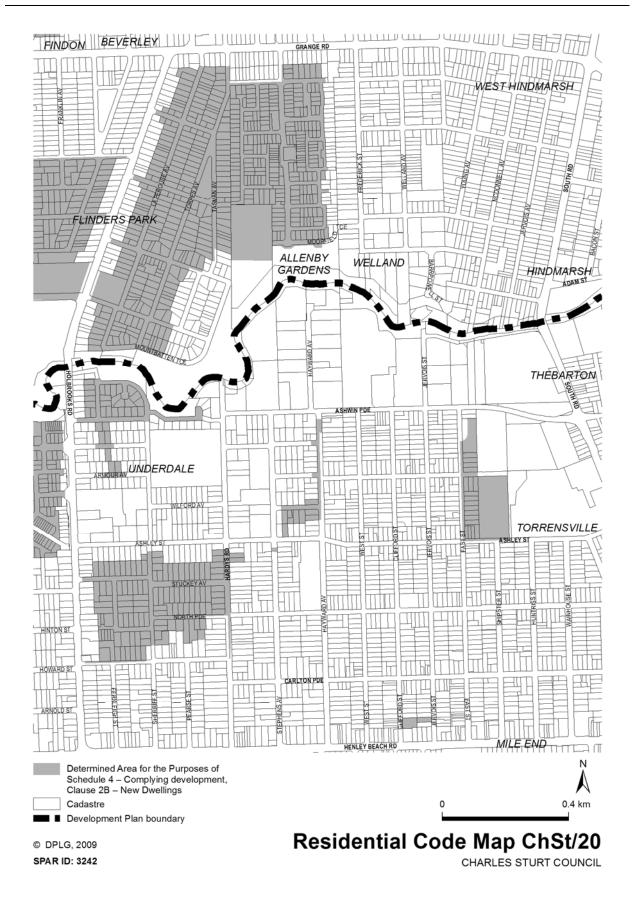


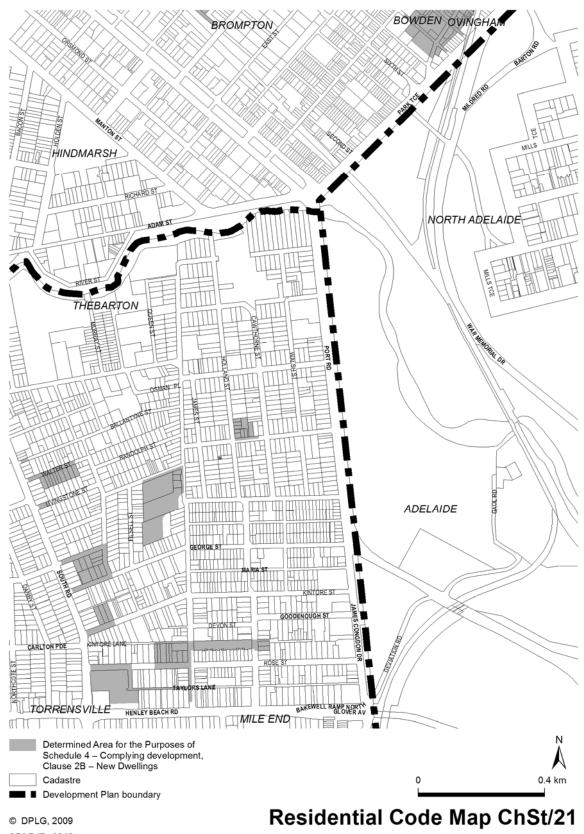
SPAR ID: 3242



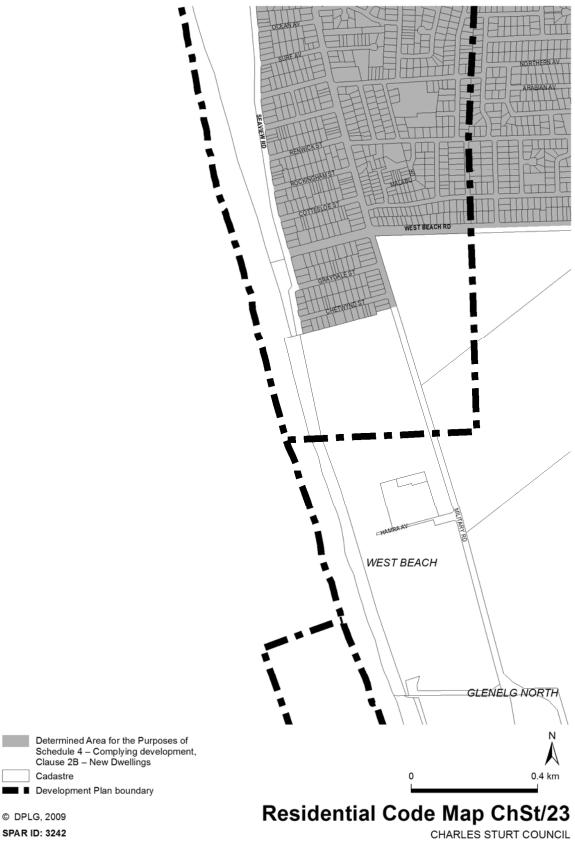


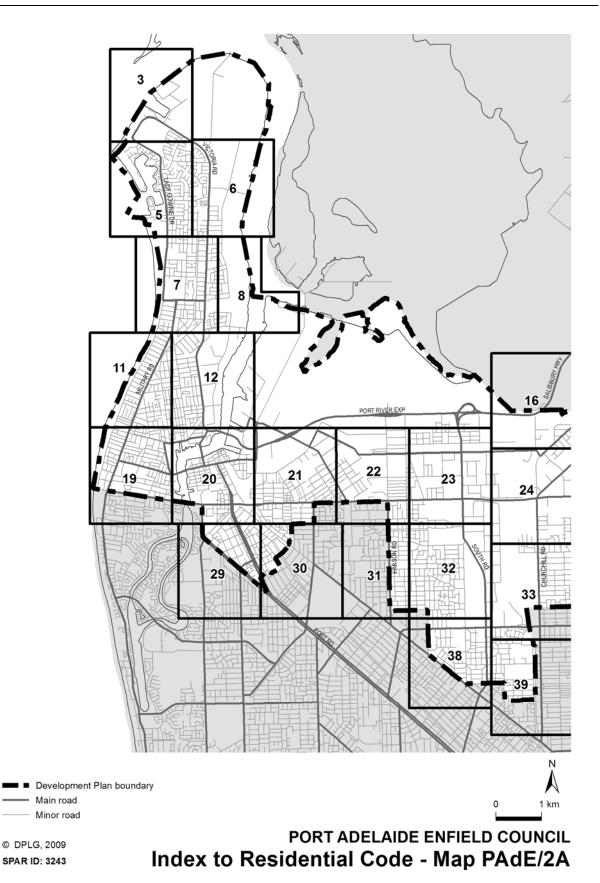
SPAR ID: 3242

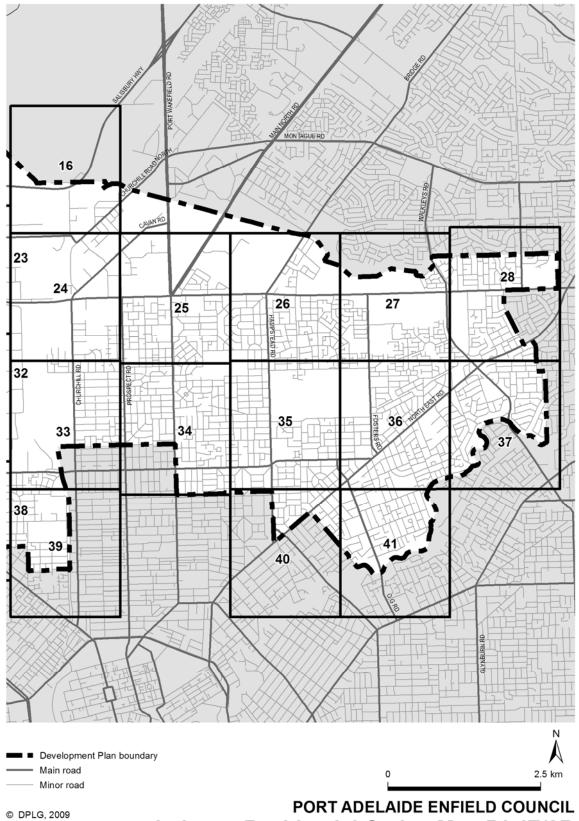




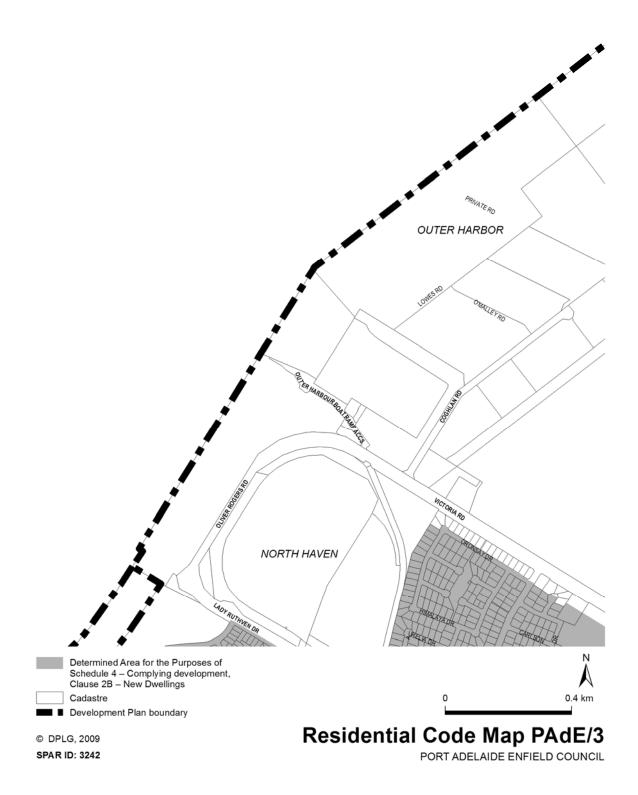








Index to Residential Code - Map PAdE/2B



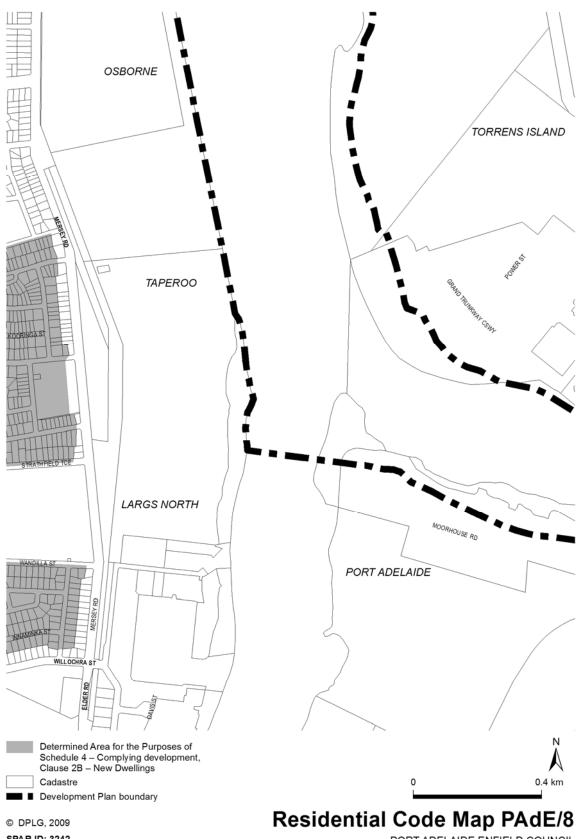




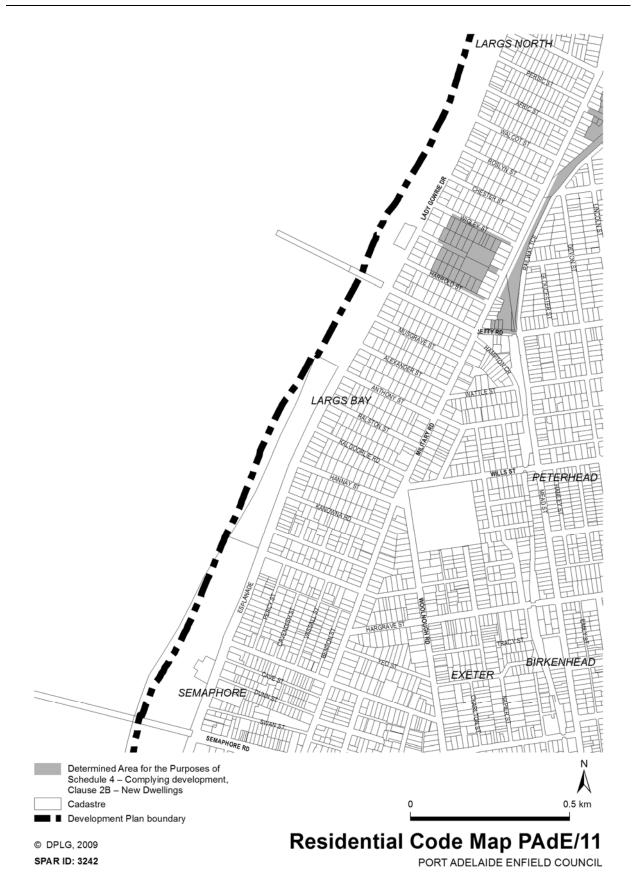
PORT ADELAIDE ENFIELD COUNCIL

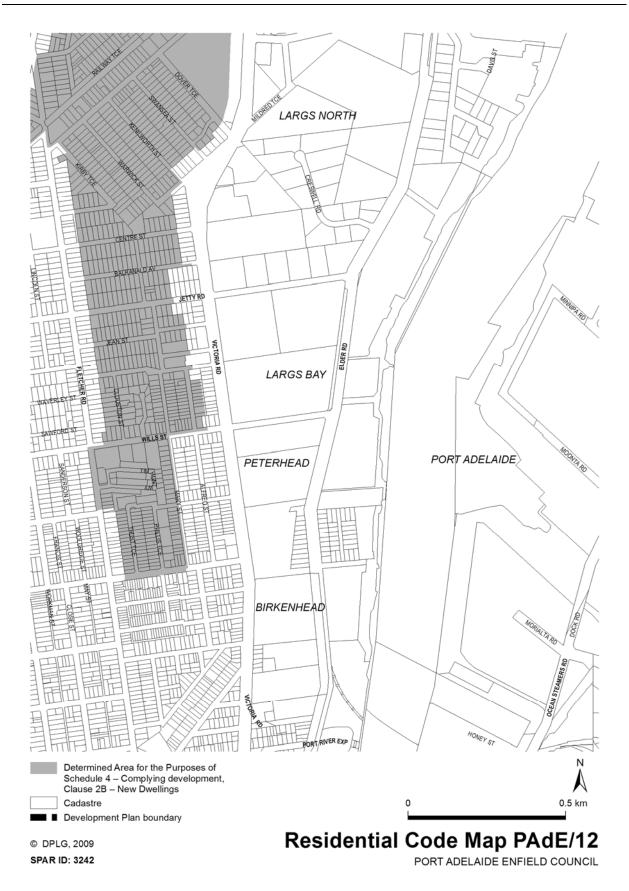


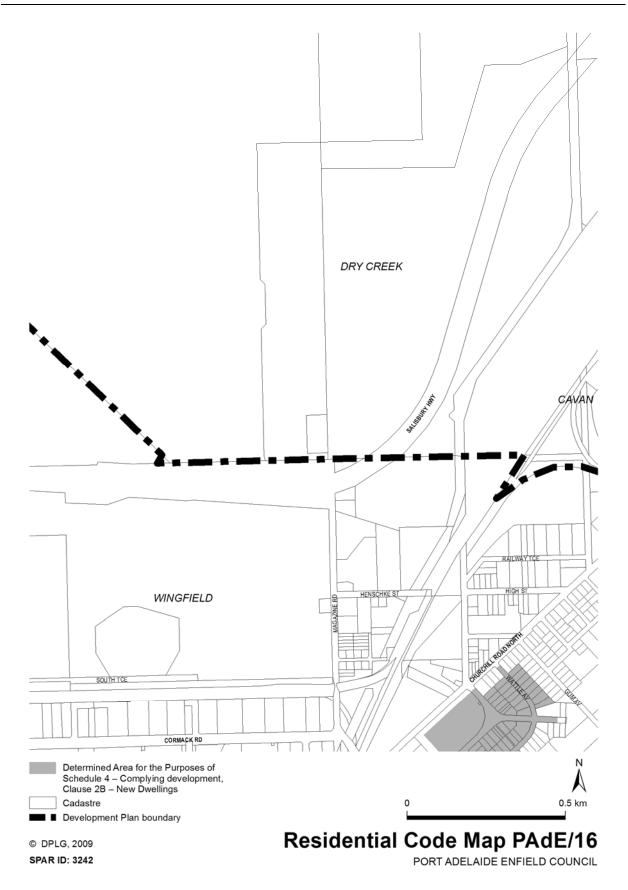
5708



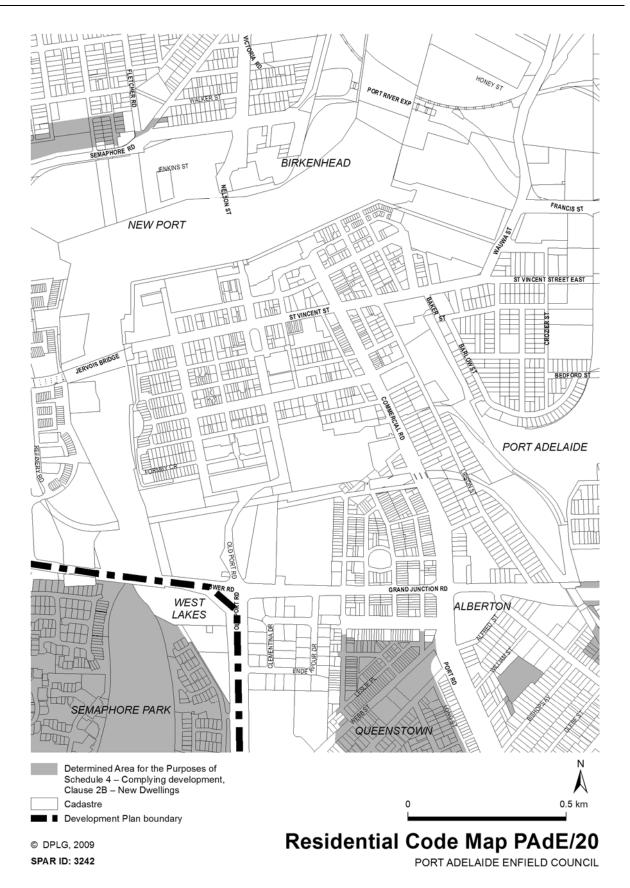
PORT ADELAIDE ENFIELD COUNCIL

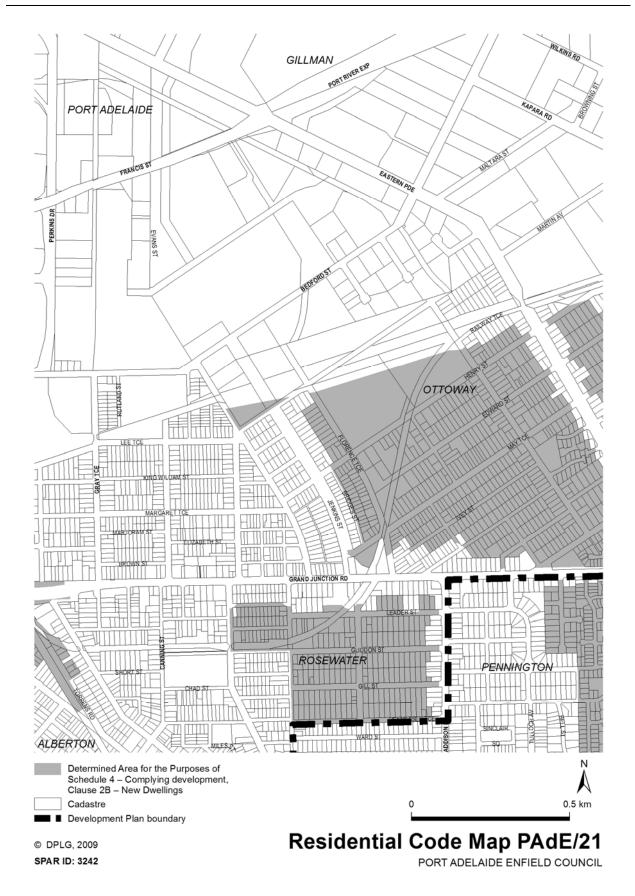


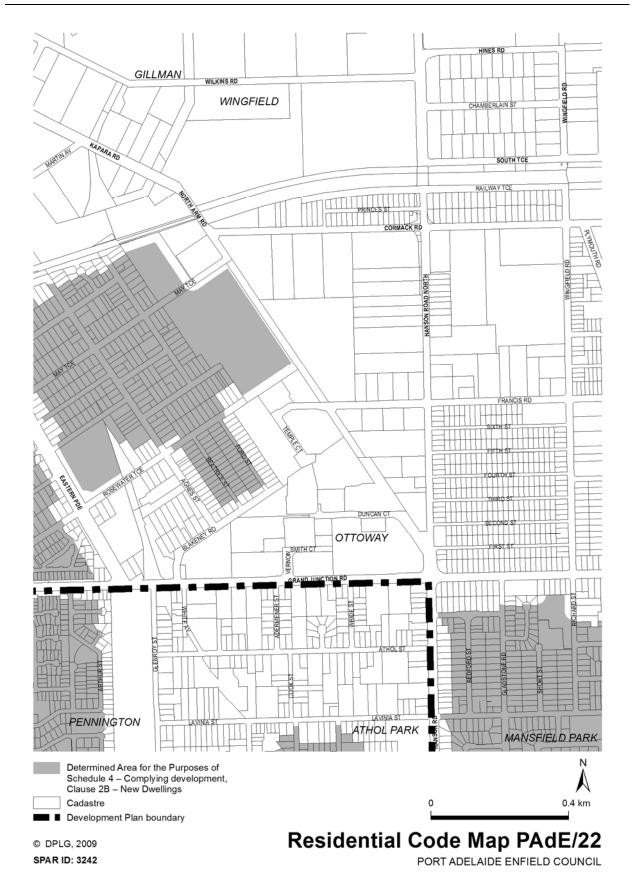


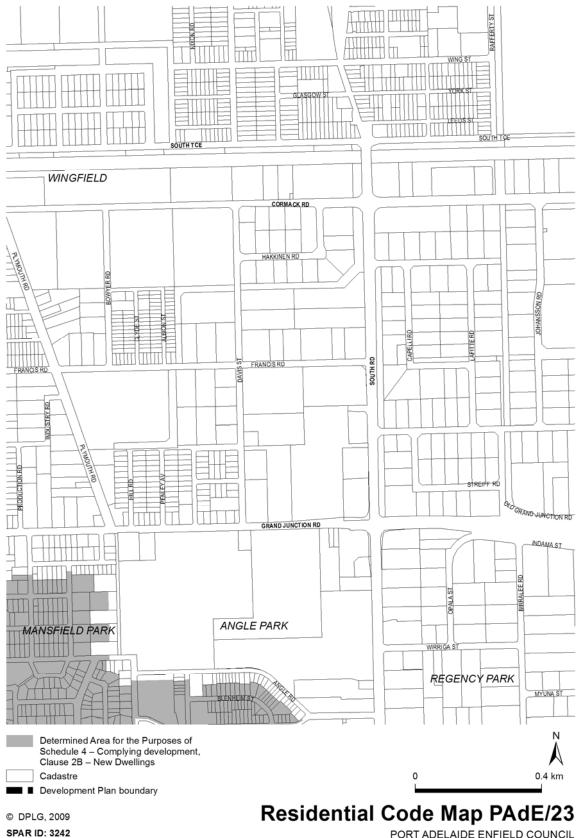


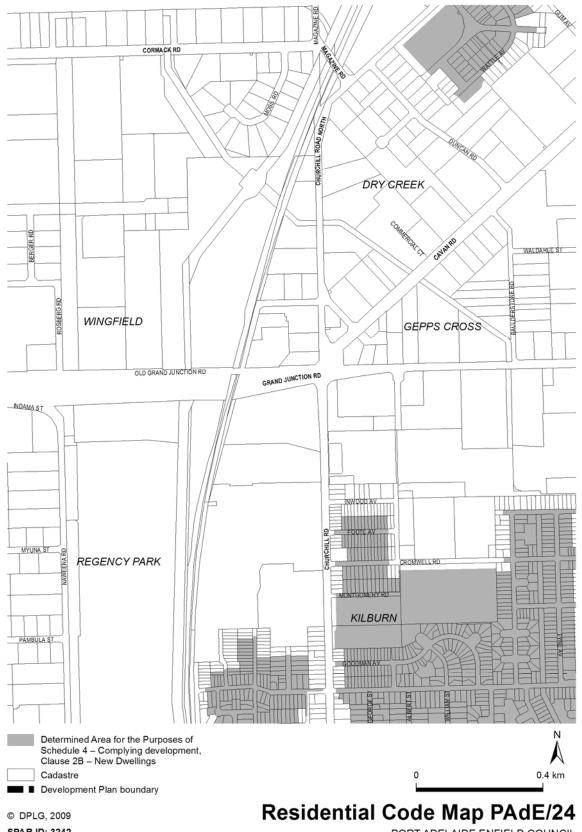








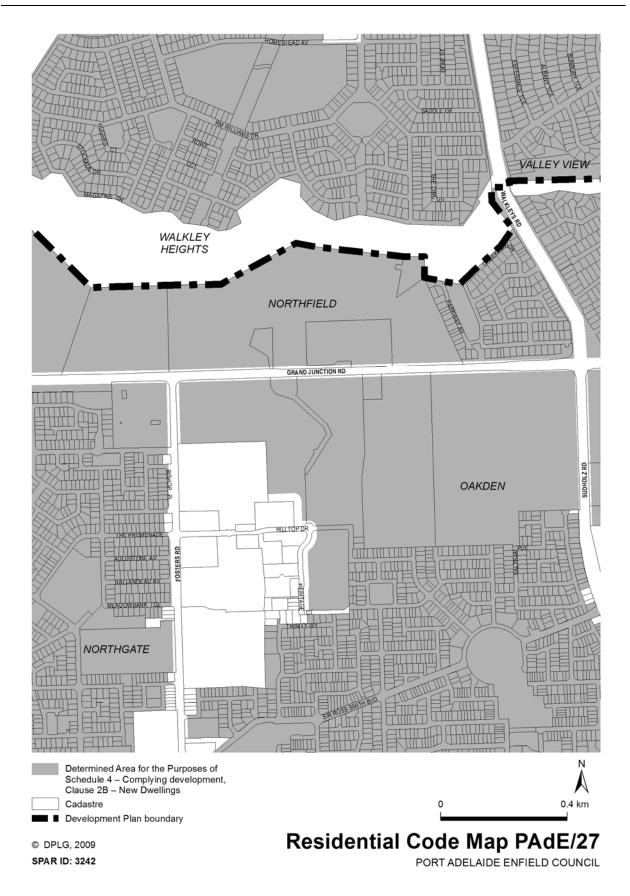


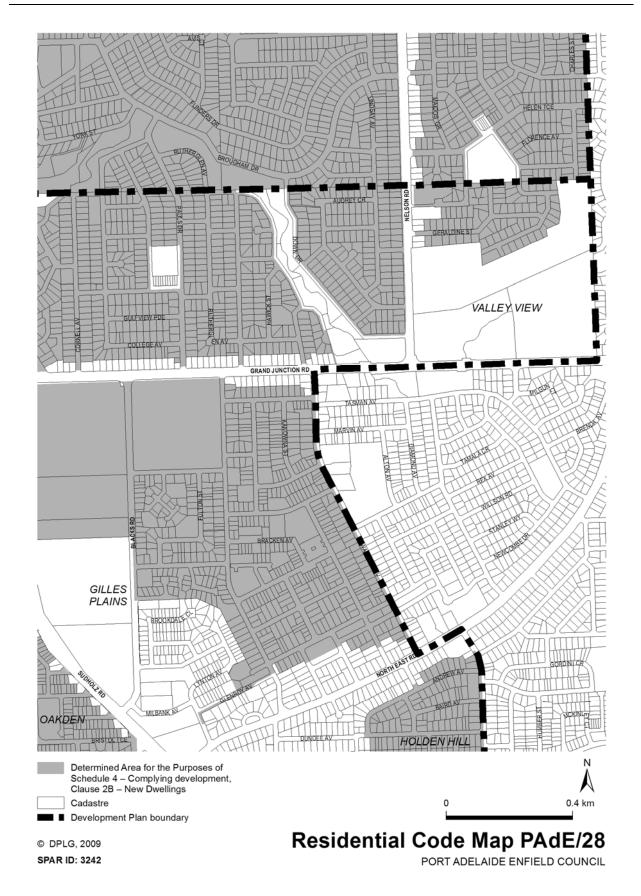


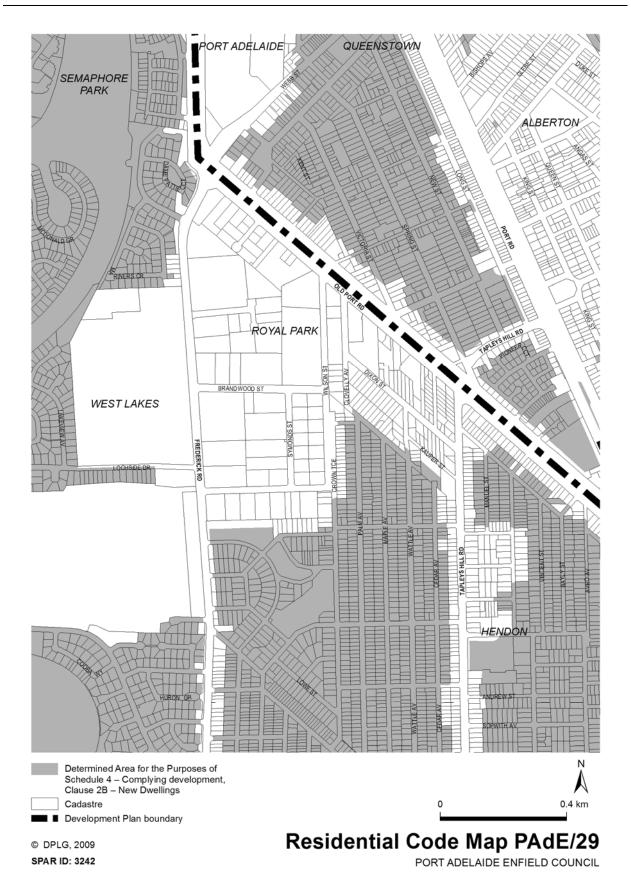
SPAR ID: 3242

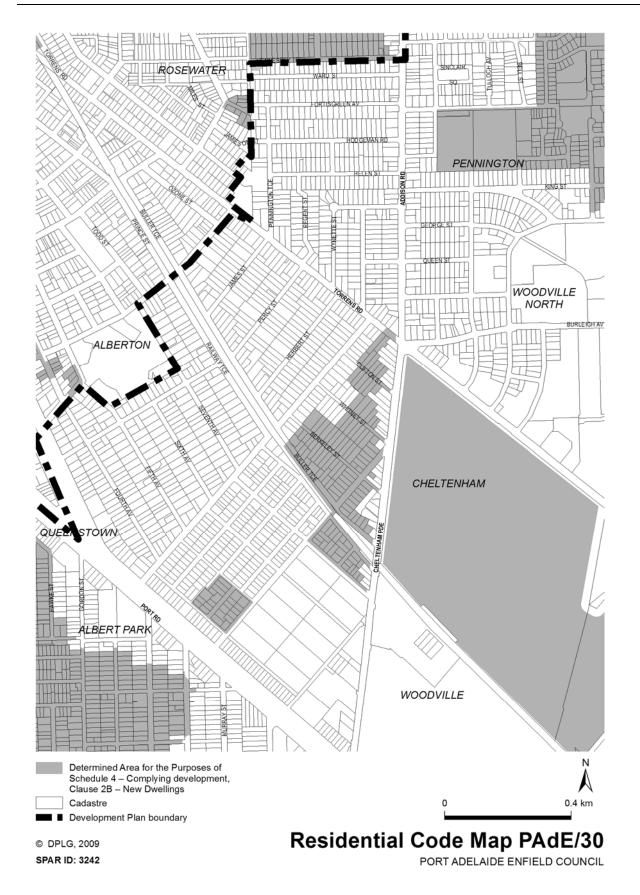


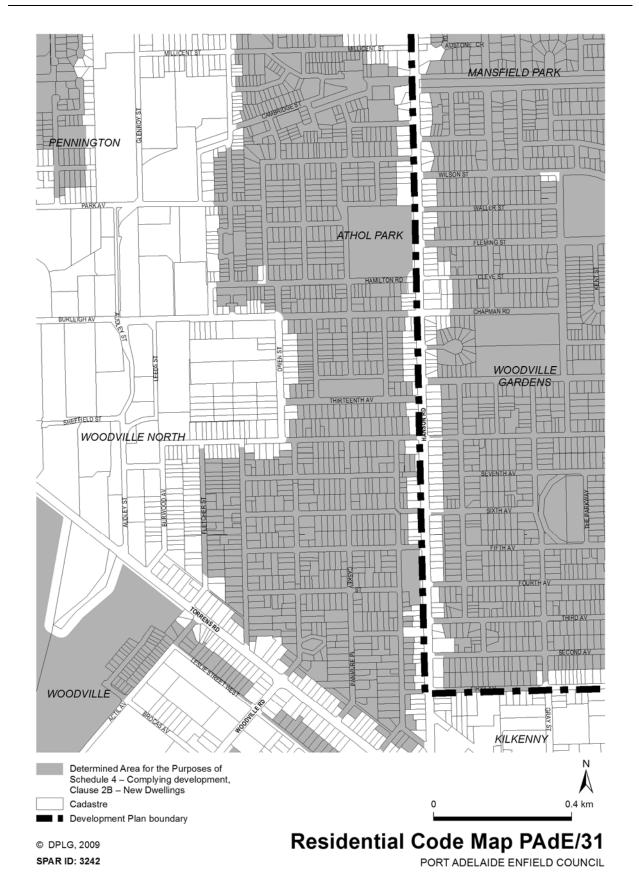




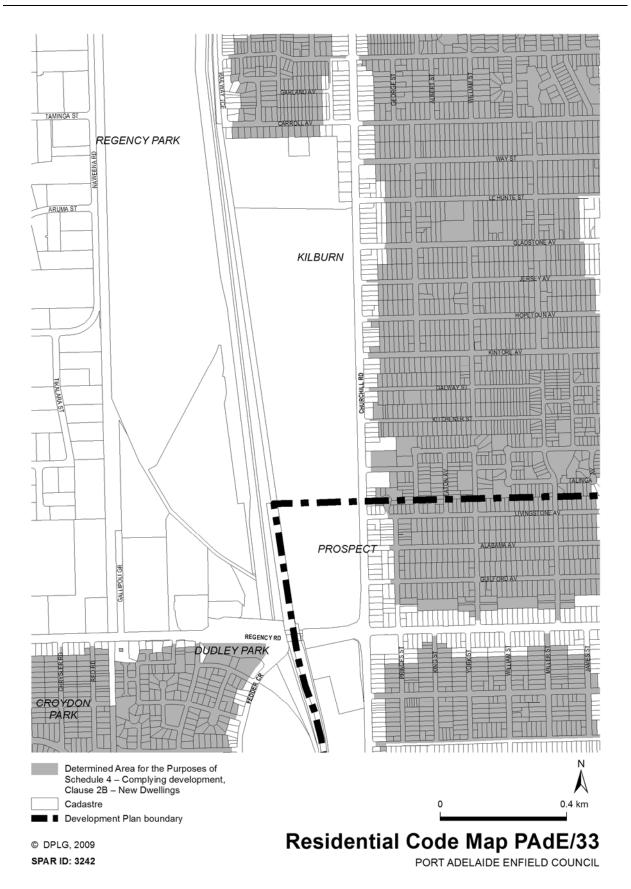


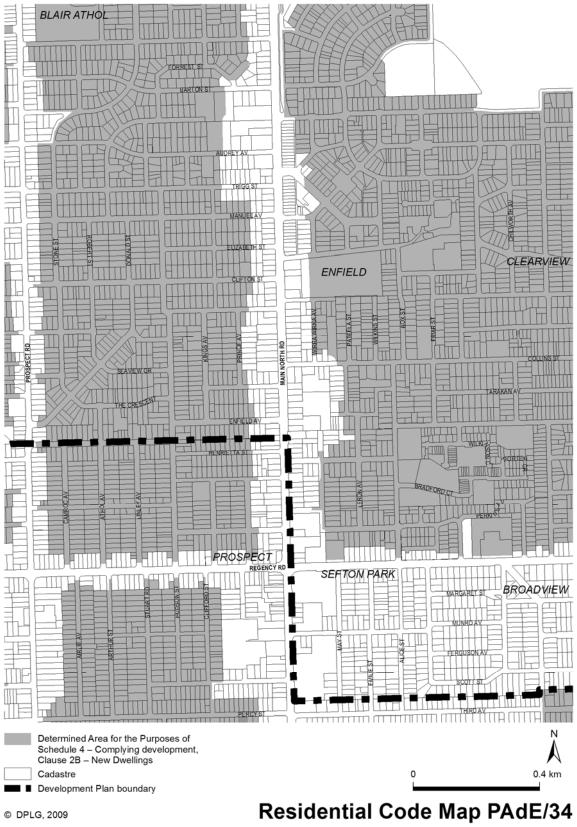


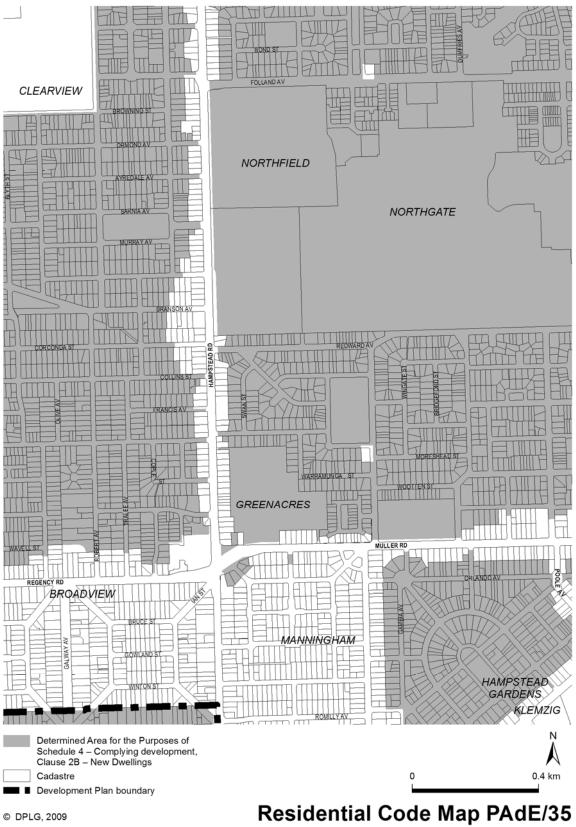


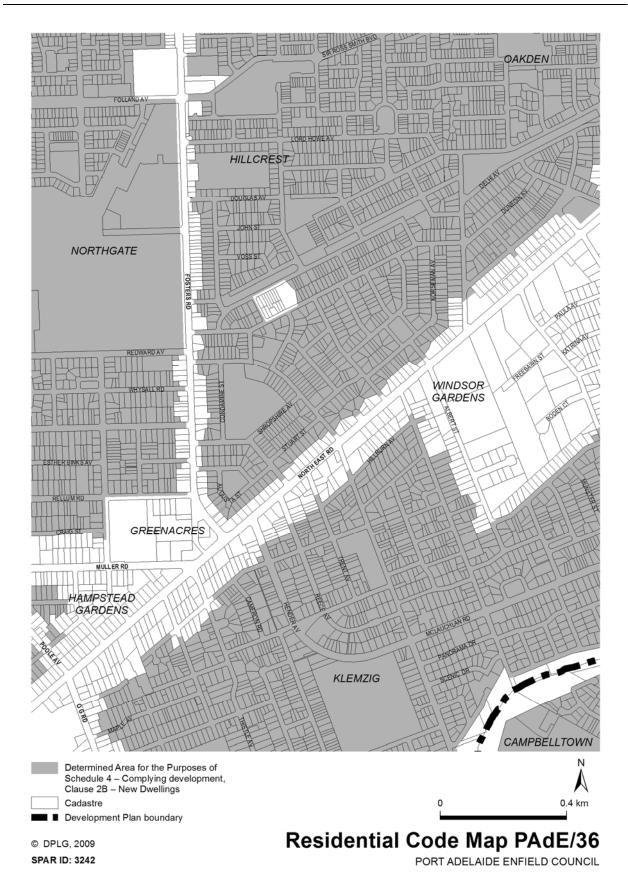


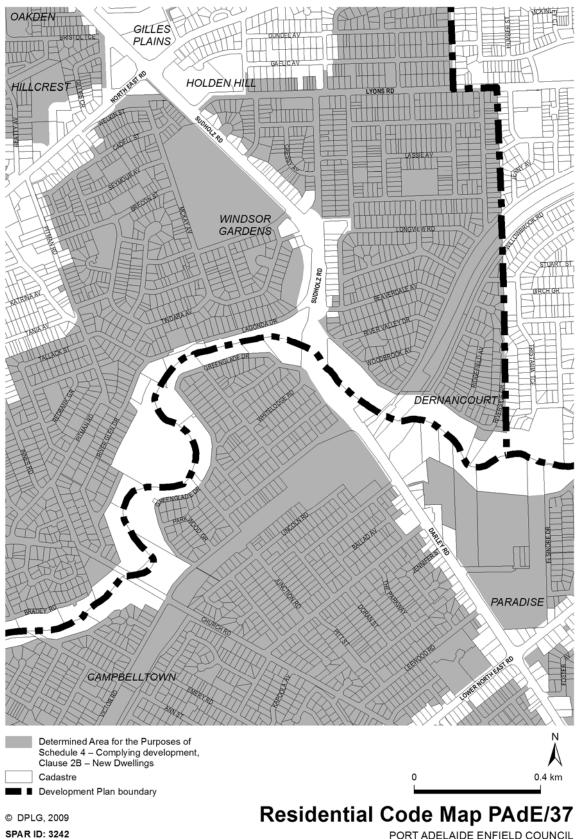


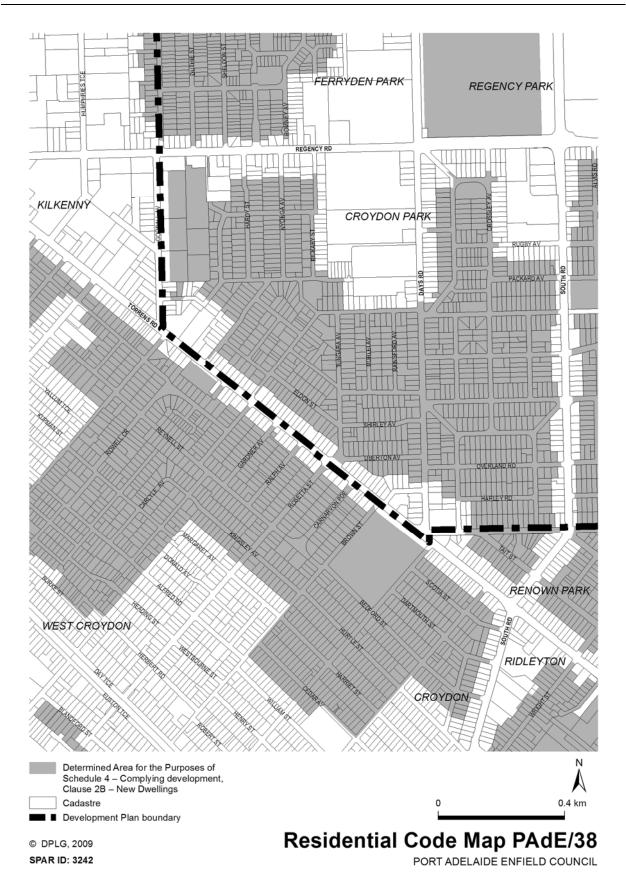


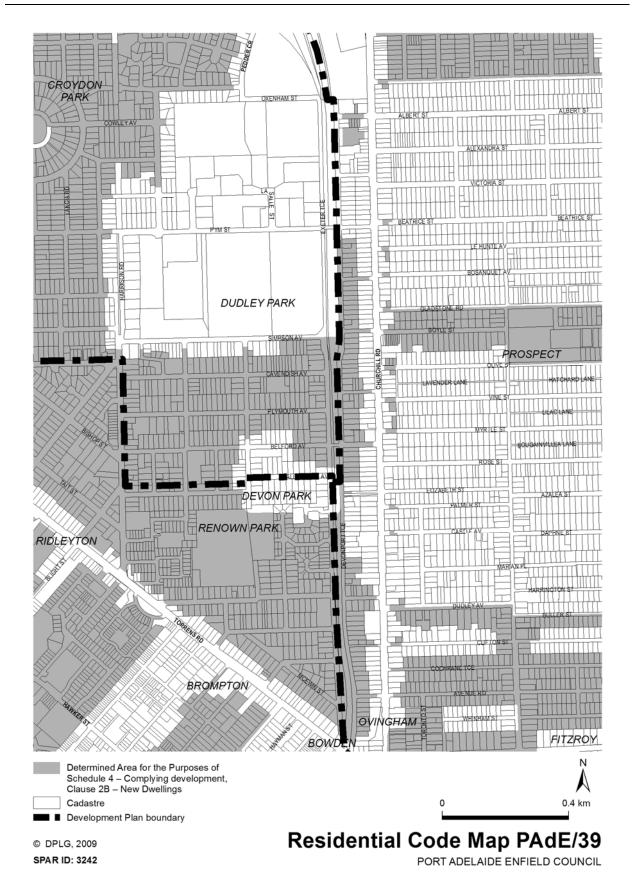


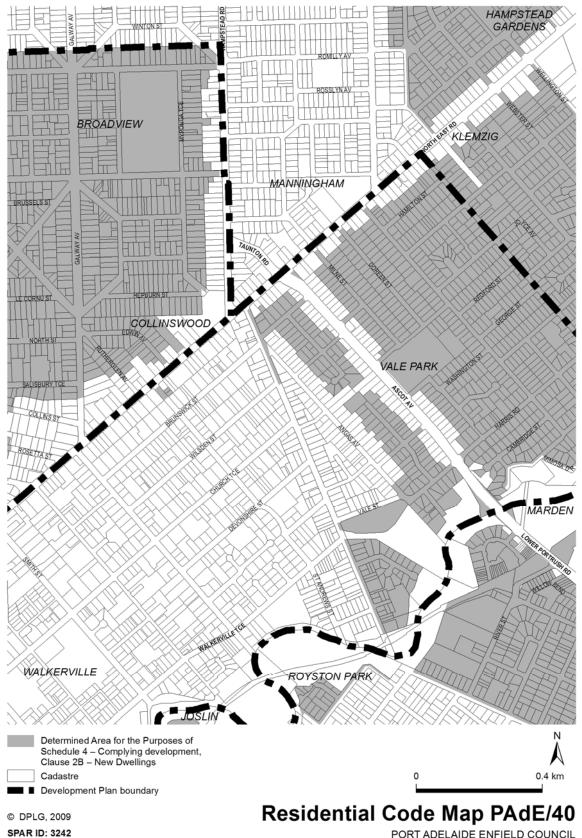


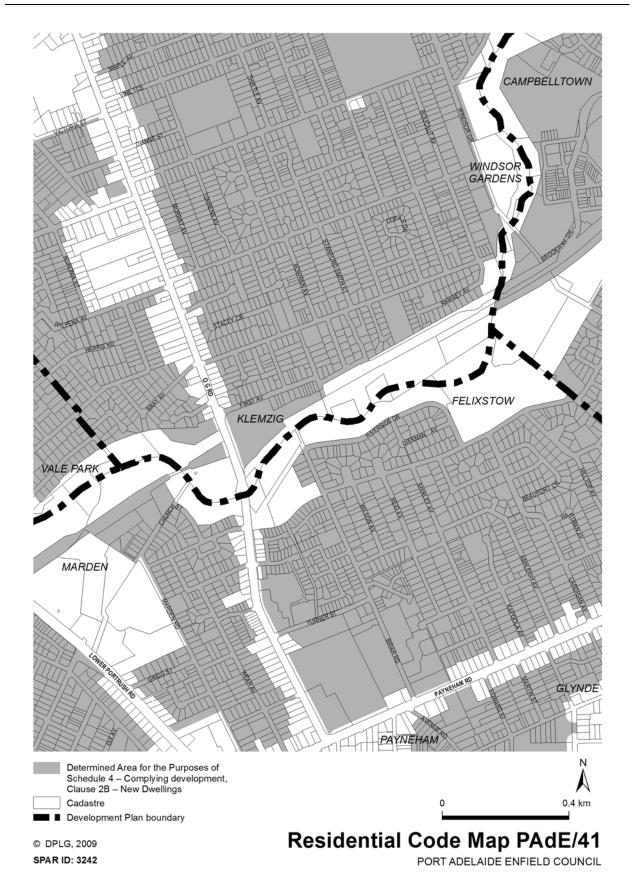


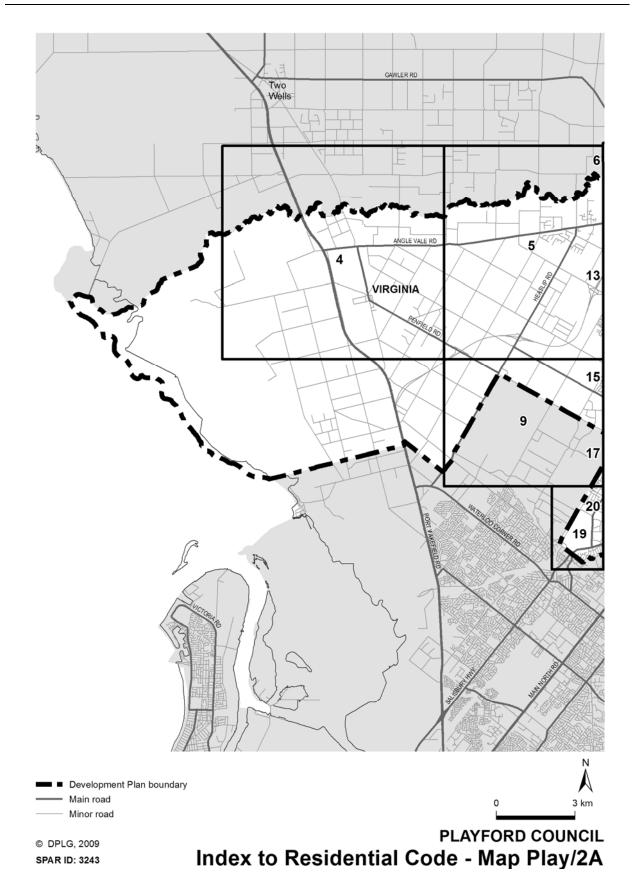


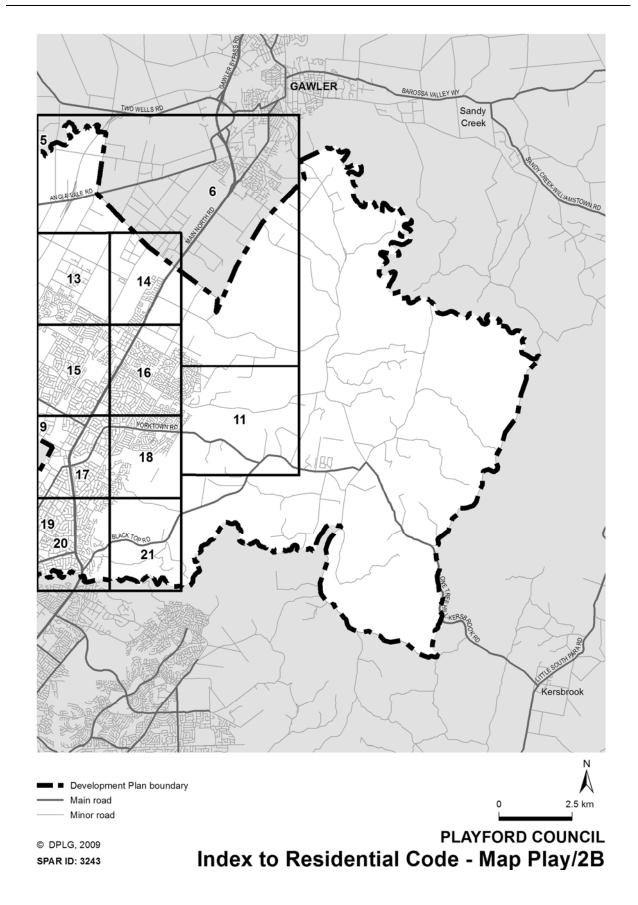




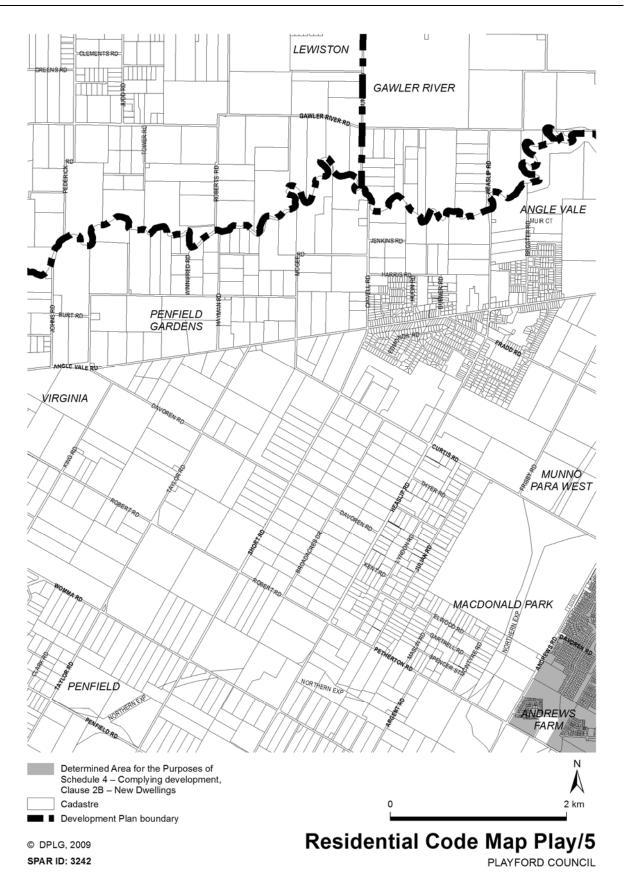


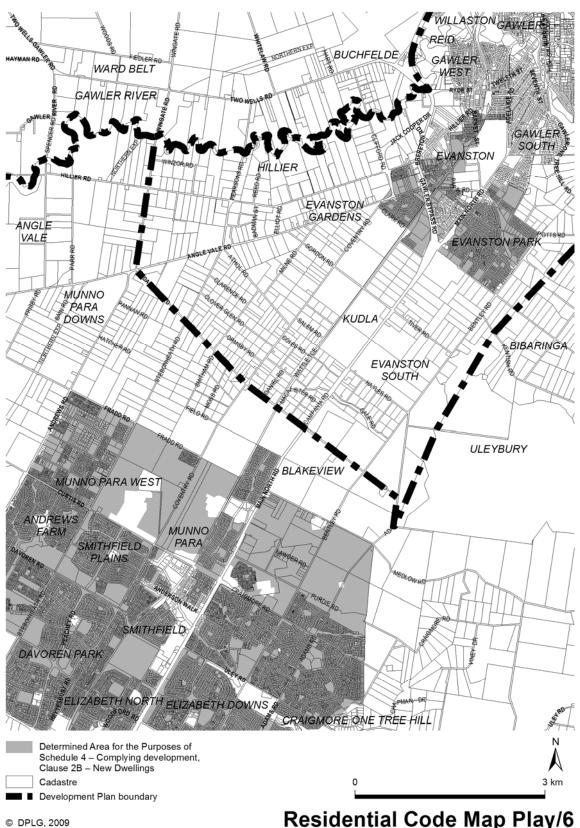




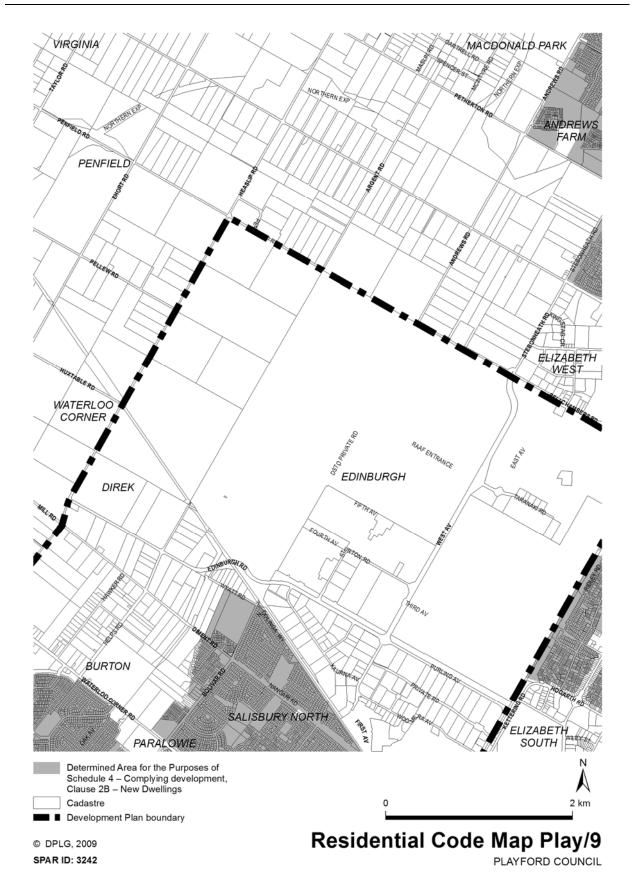








**Residential Code Map Play/6** PLAYFORD COUNCIL





SPAR ID: 3242

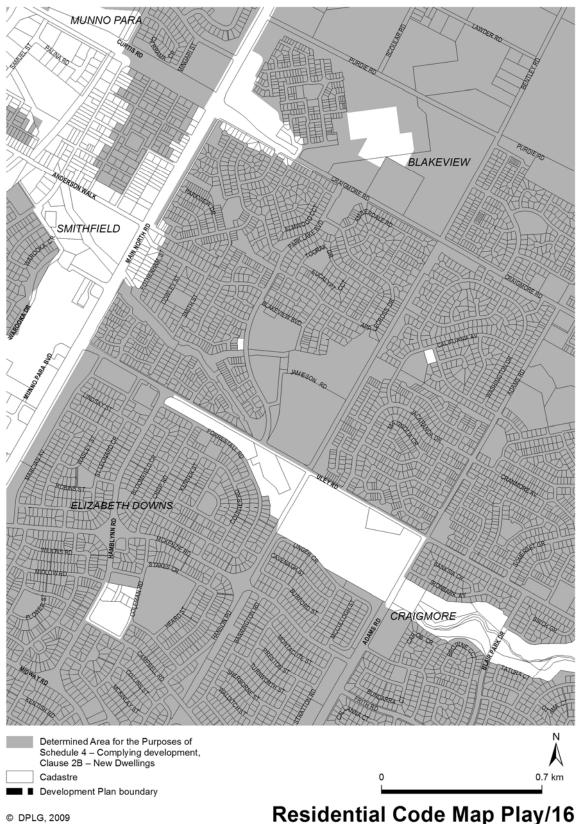


5743

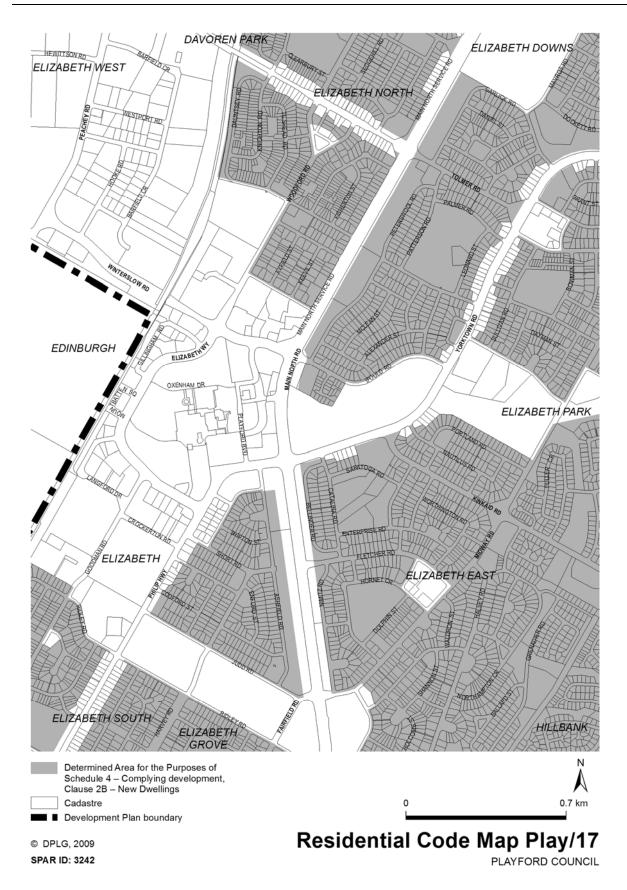




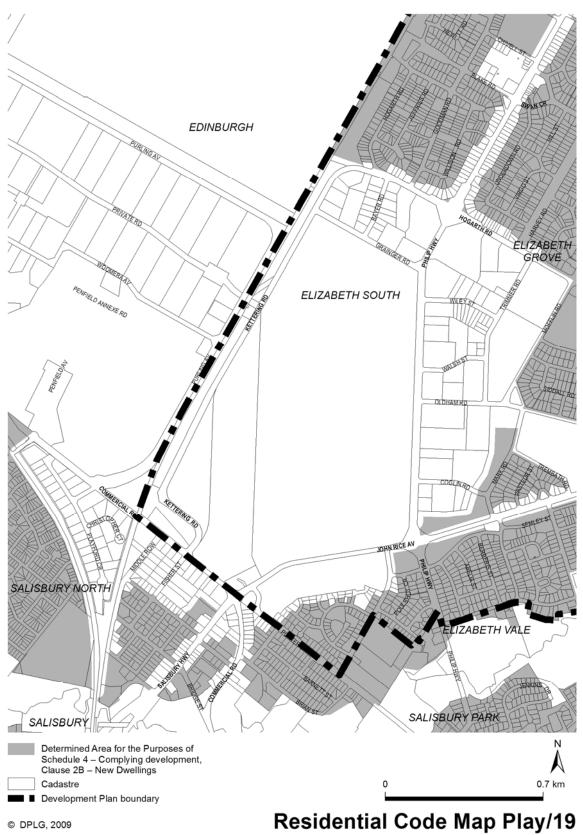




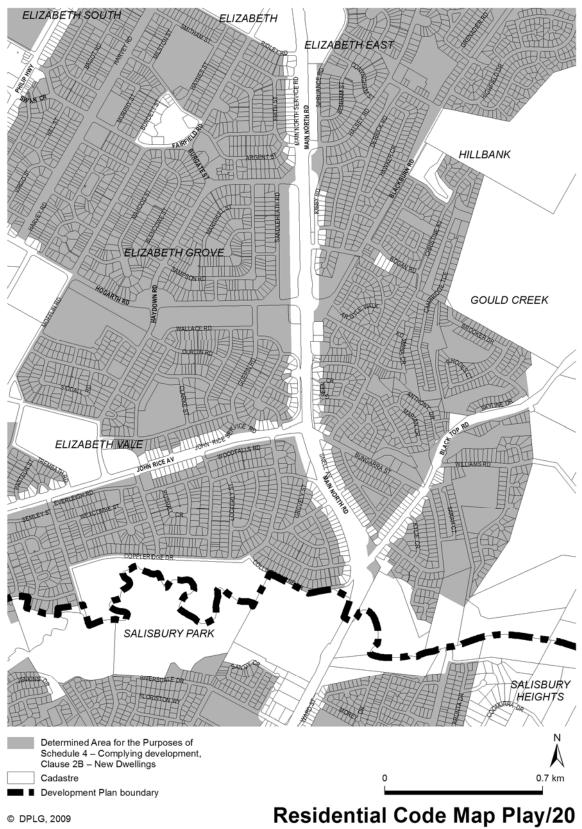
Residential Code Map Play/16 PLAYFORD COUNCIL



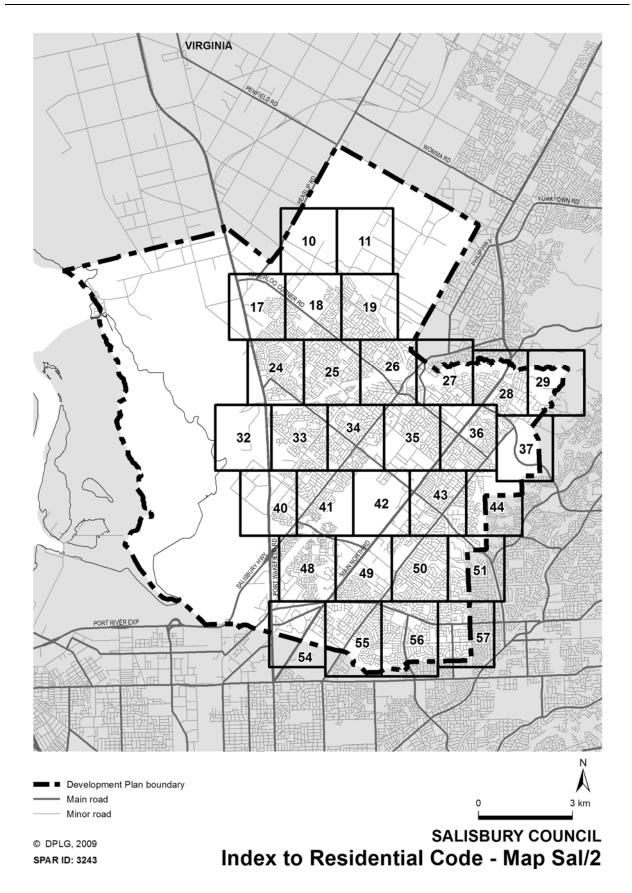


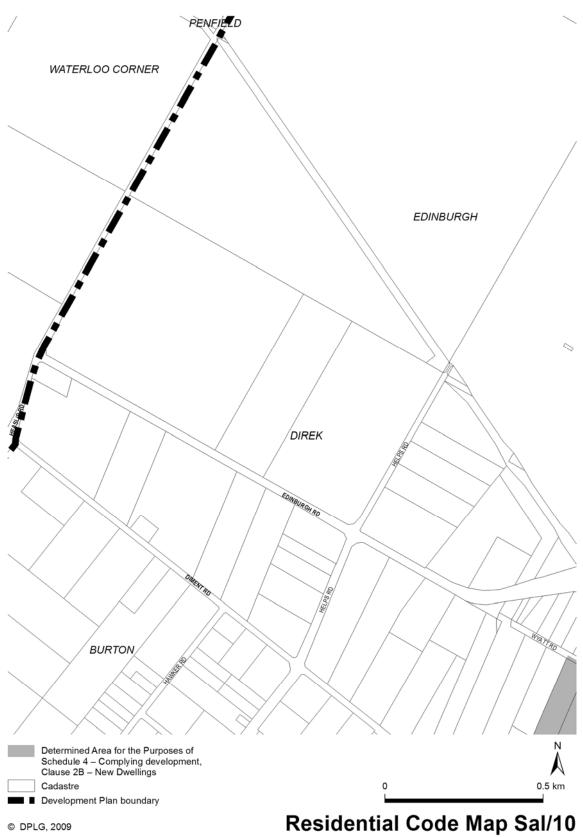


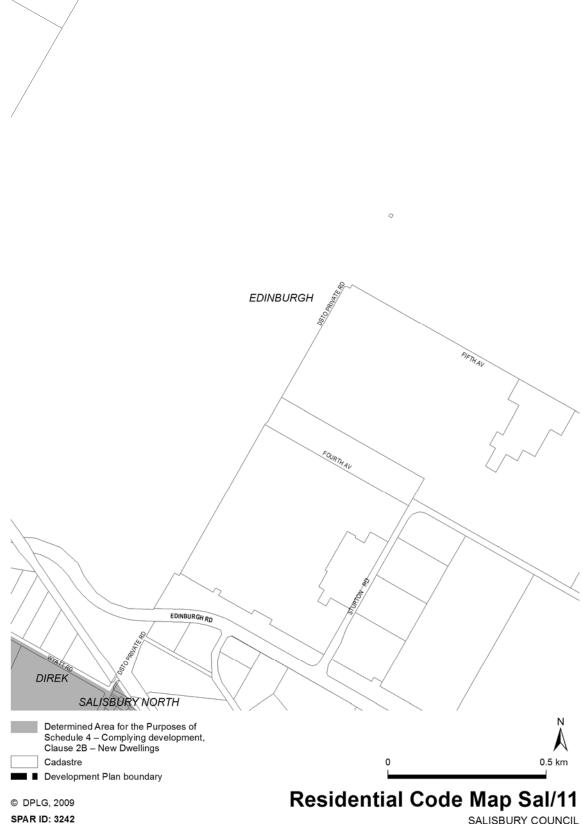
SPAR ID: 3242



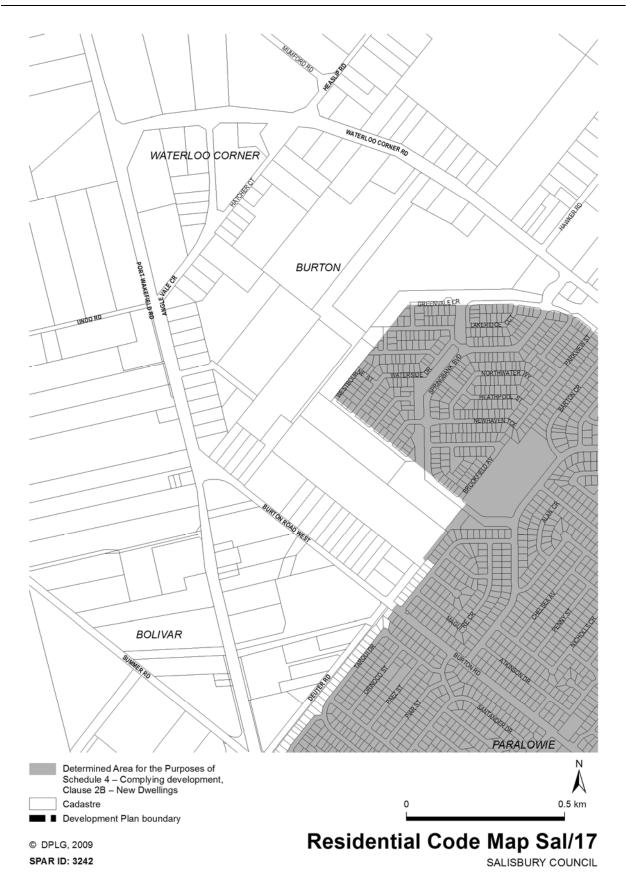














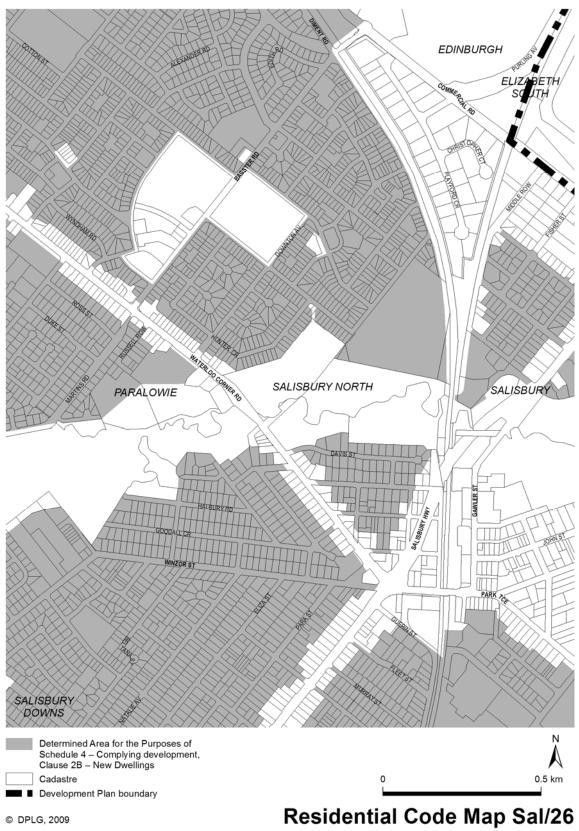
**Residential Code Map Sal/18** SALISBURY COUNCIL

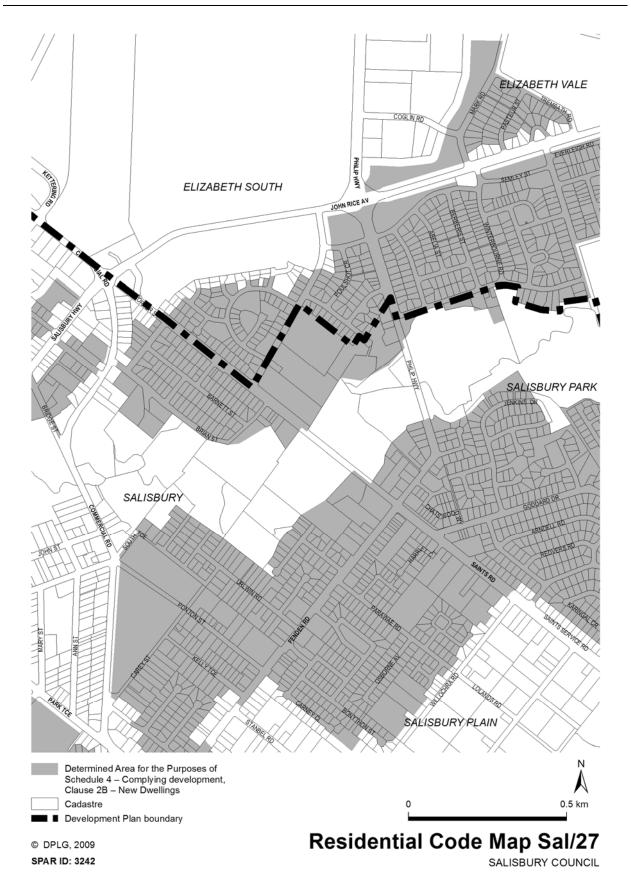


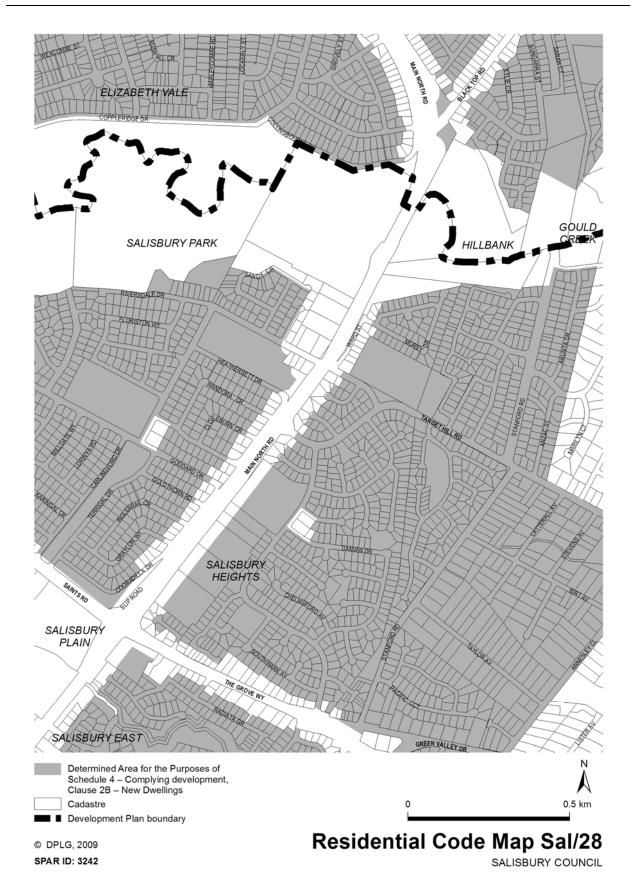


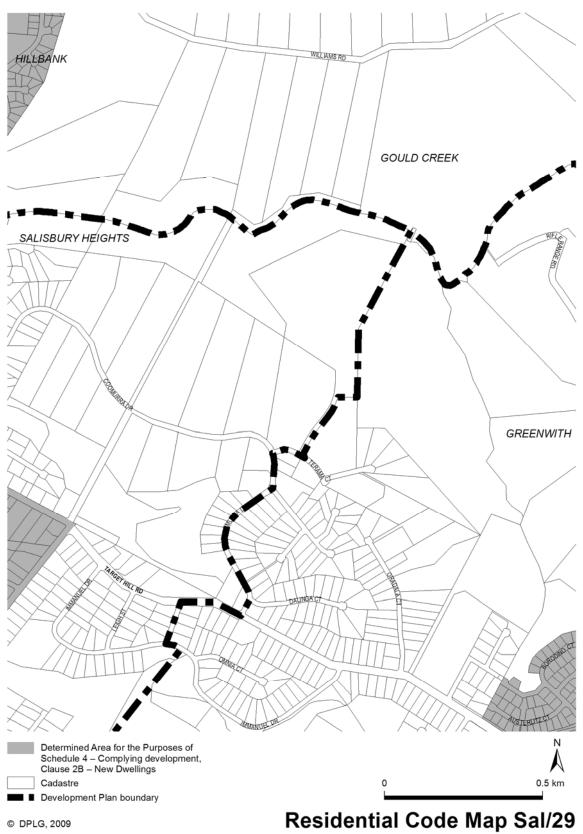


SPAR ID: 3242

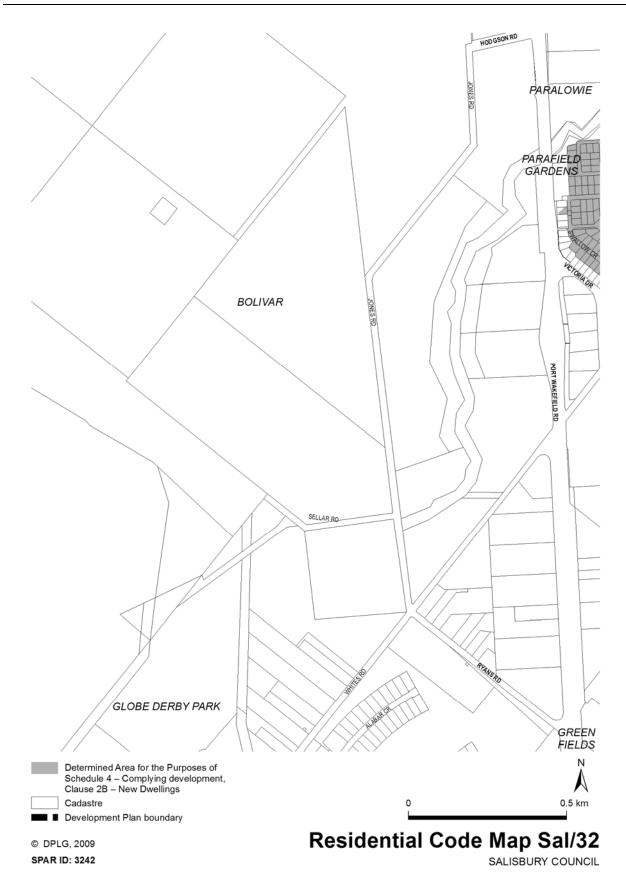












5764

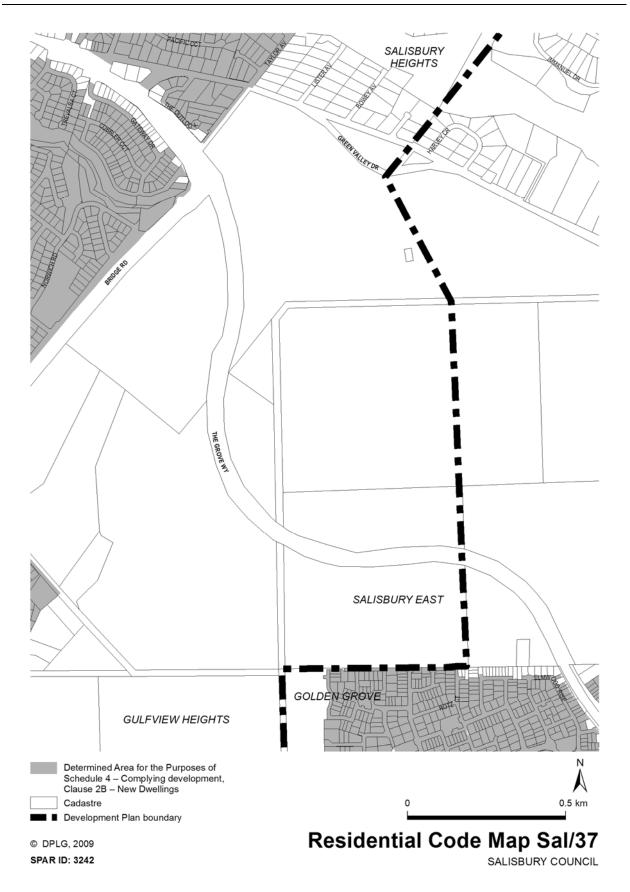




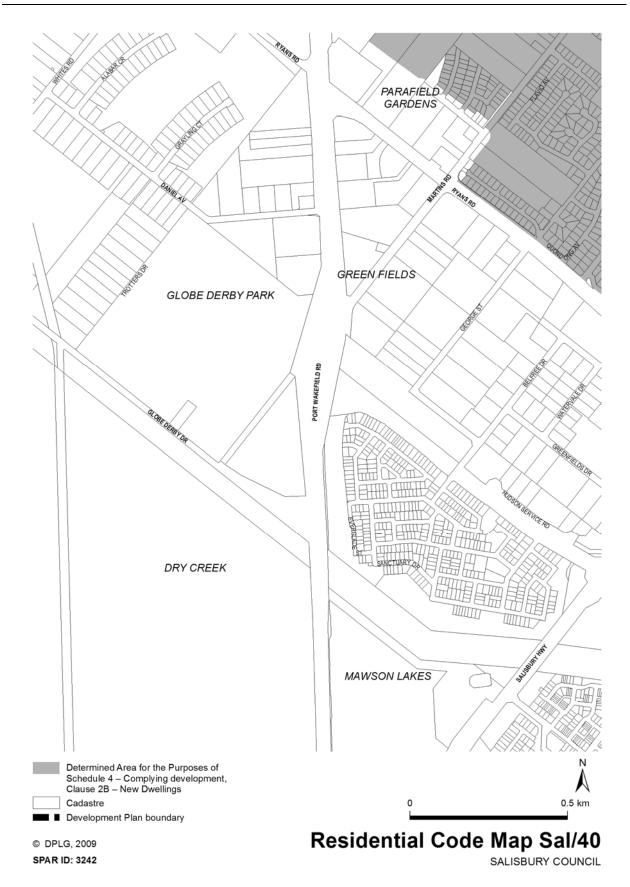
SPAR ID: 3242







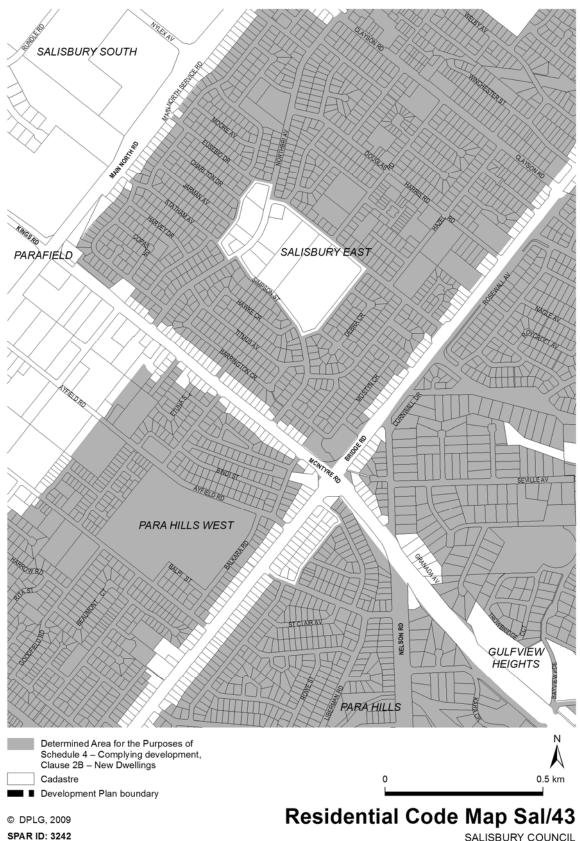
5769







5772



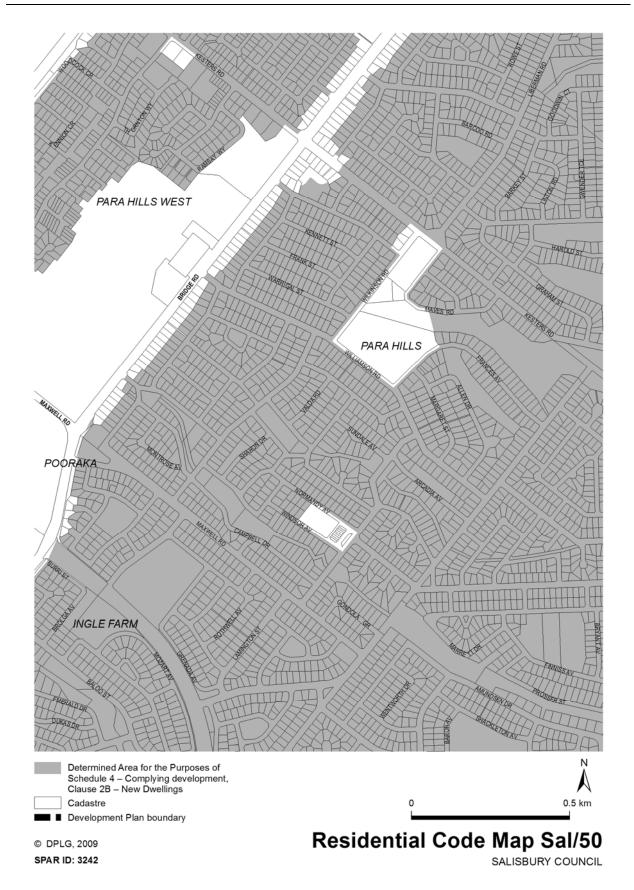
SALISBURY COUNCIL

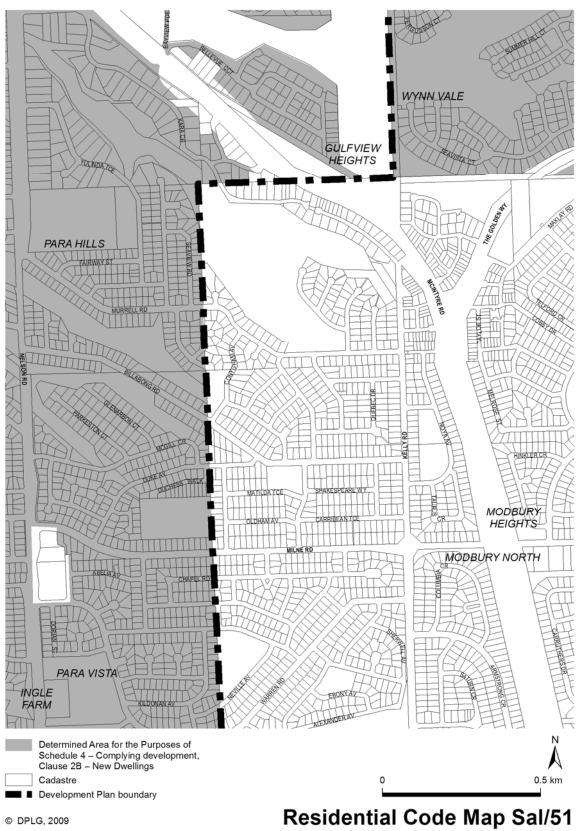


5774

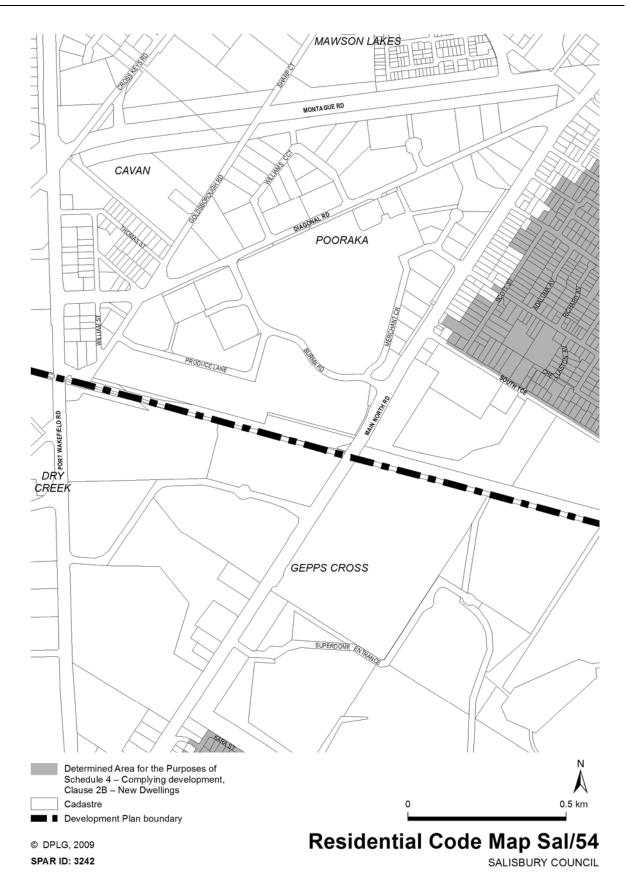


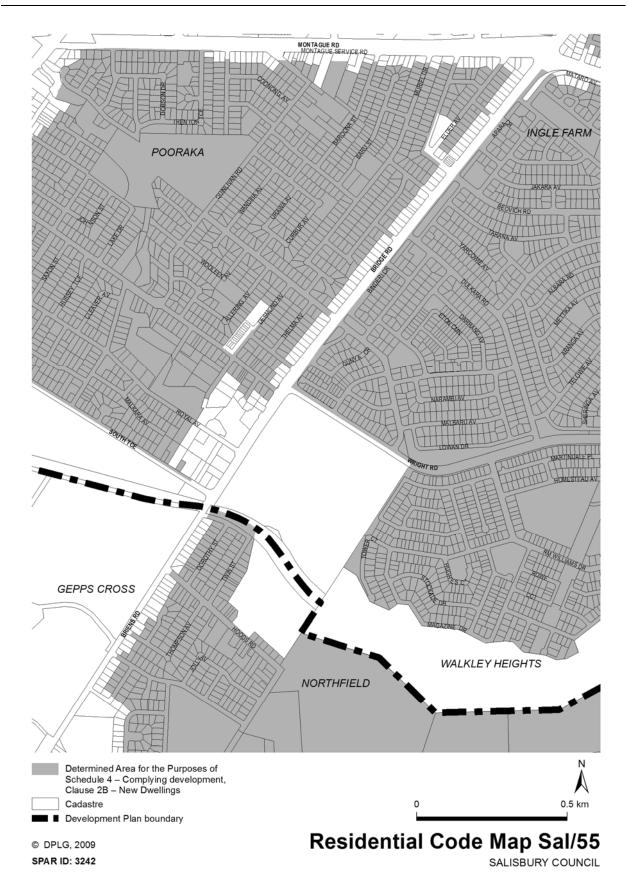


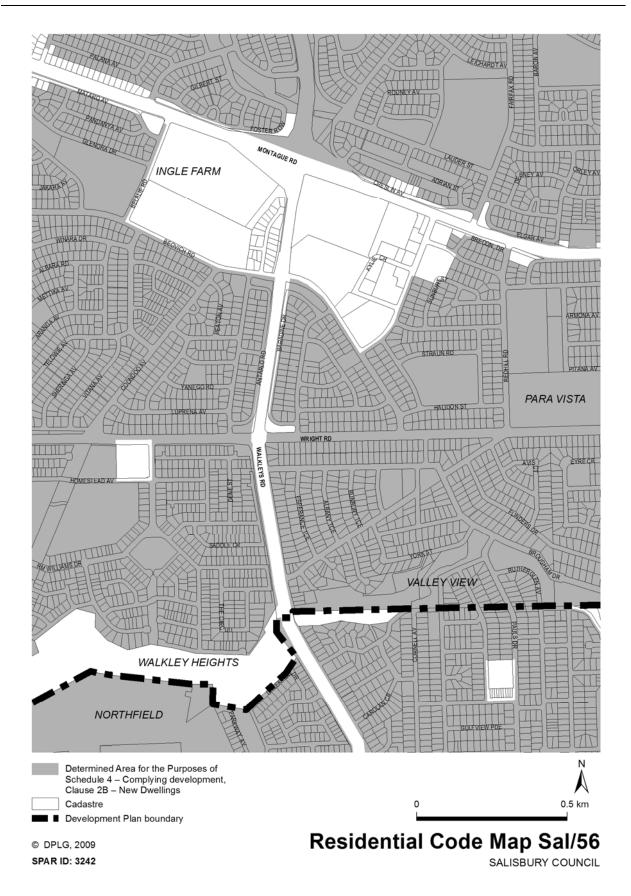




SPAR ID: 3242

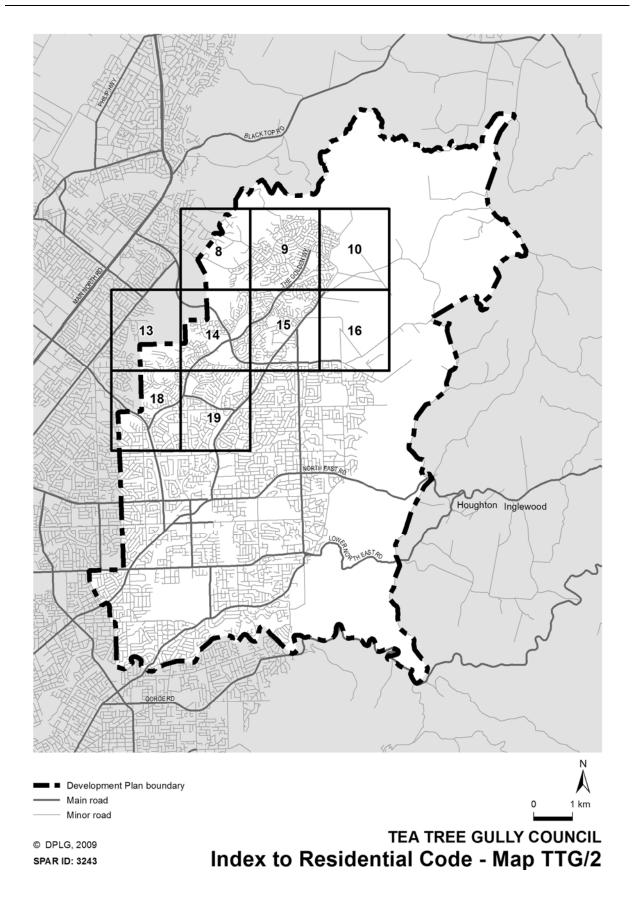


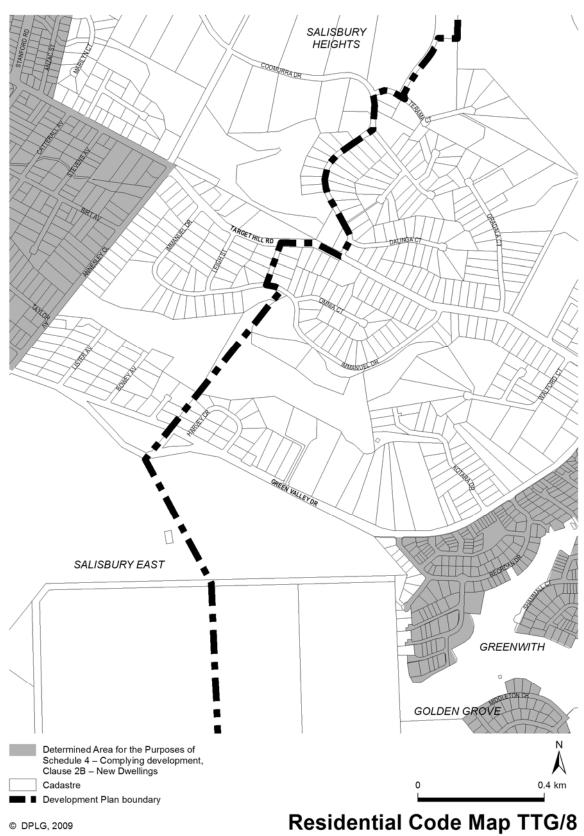






SPAR ID: 3242





SPAR ID: 3242

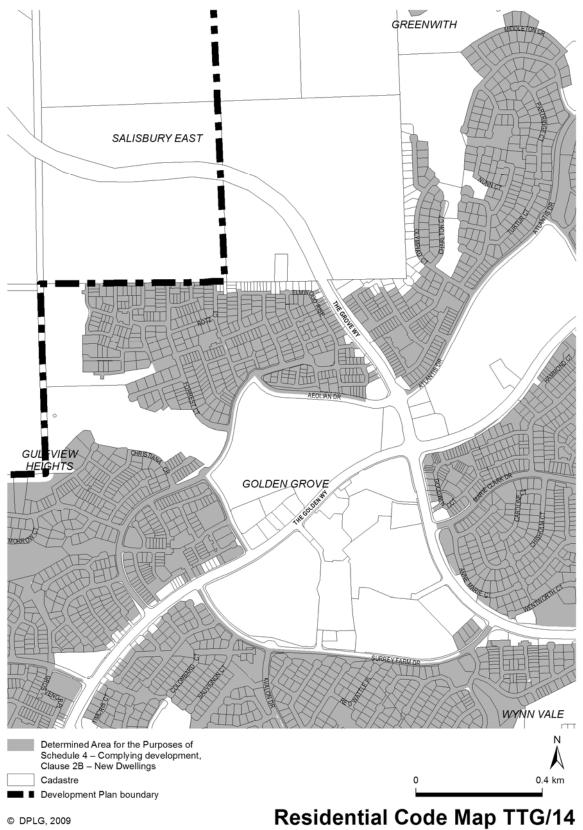
TEA TREE GULLY COUNCIL





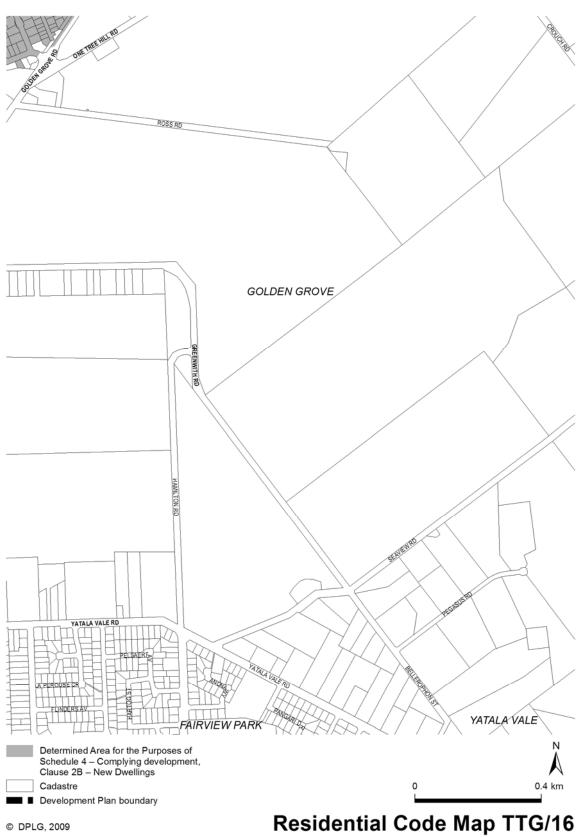
5786





TEA TREE GULLY COUNCIL





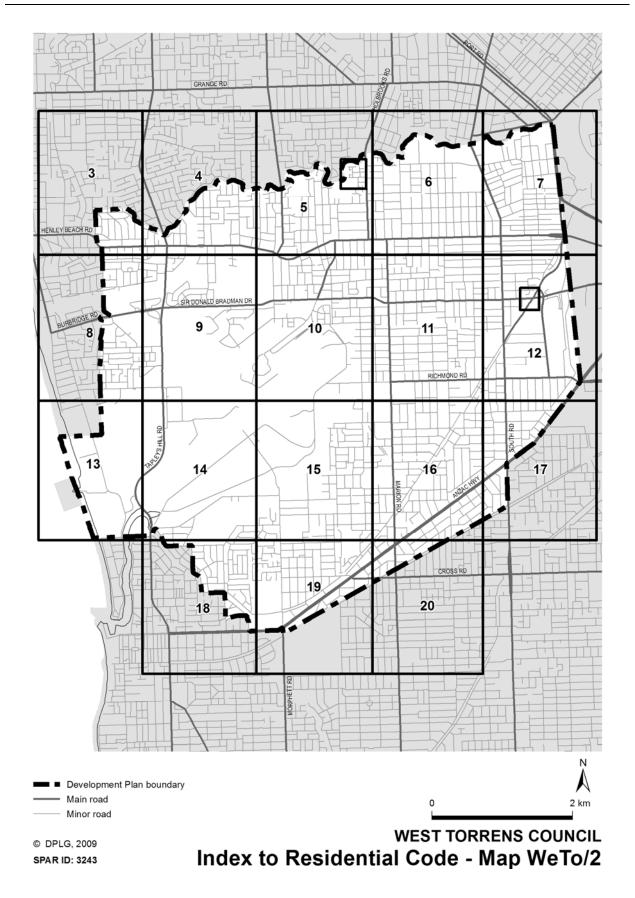
SPAR ID: 3242

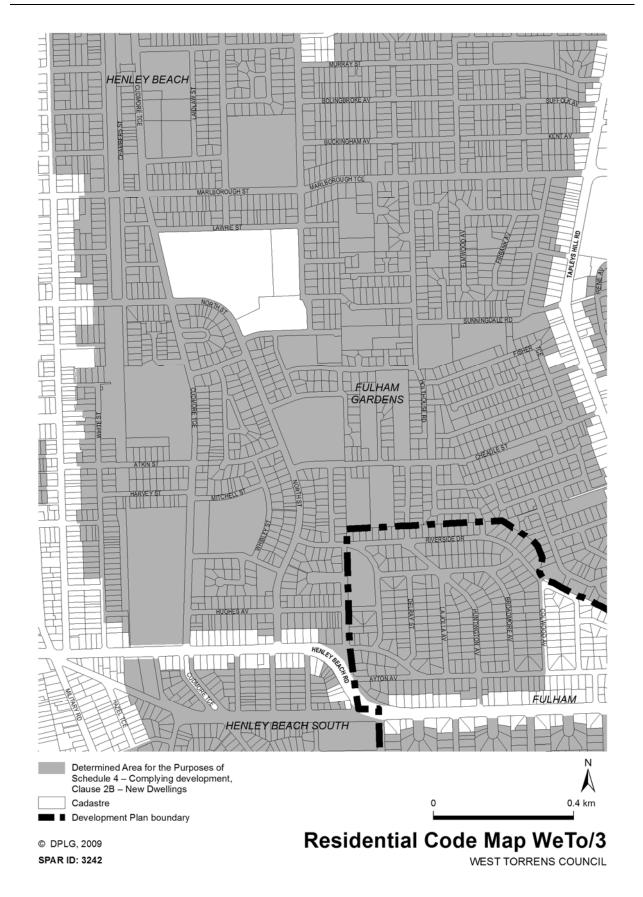
TEA TREE GULLY COUNCIL

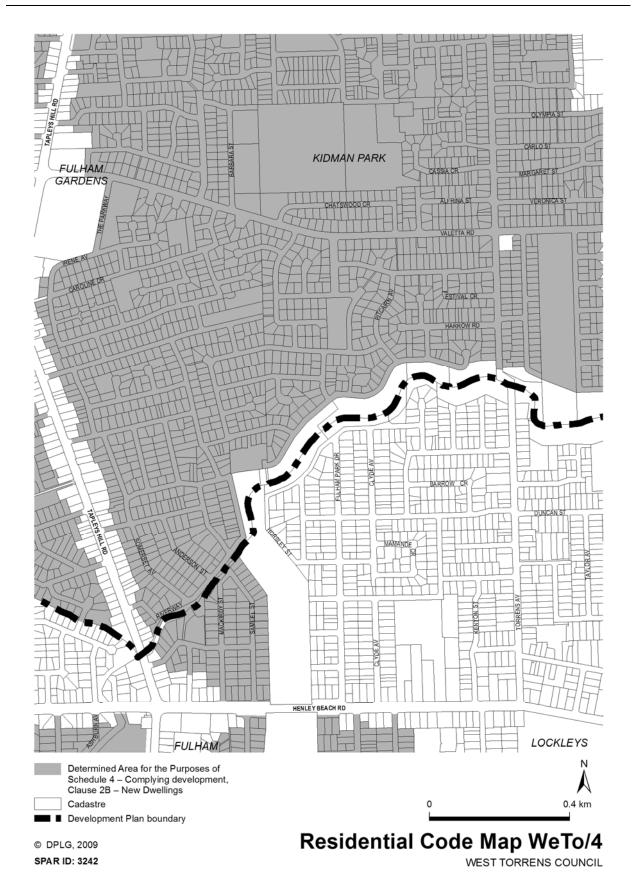


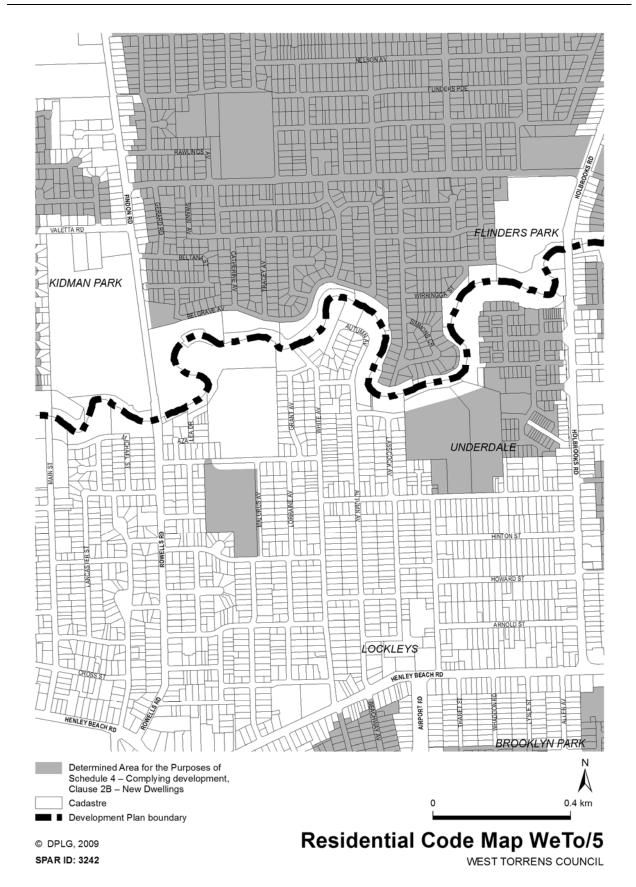
5791



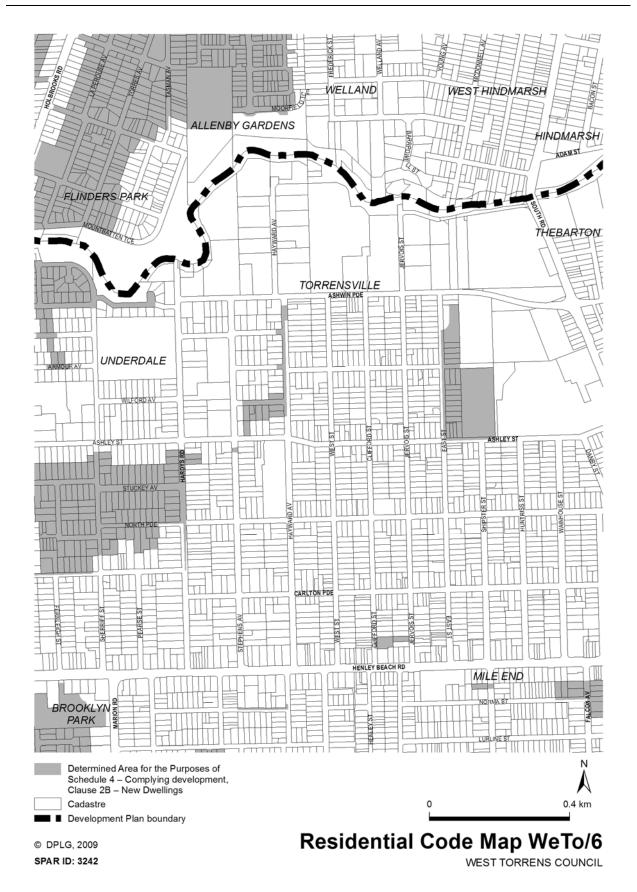


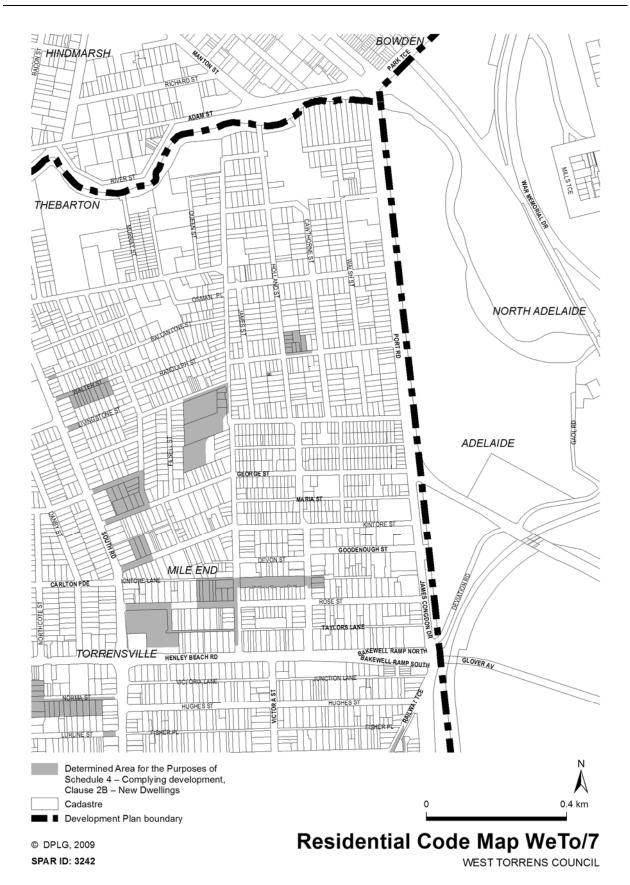




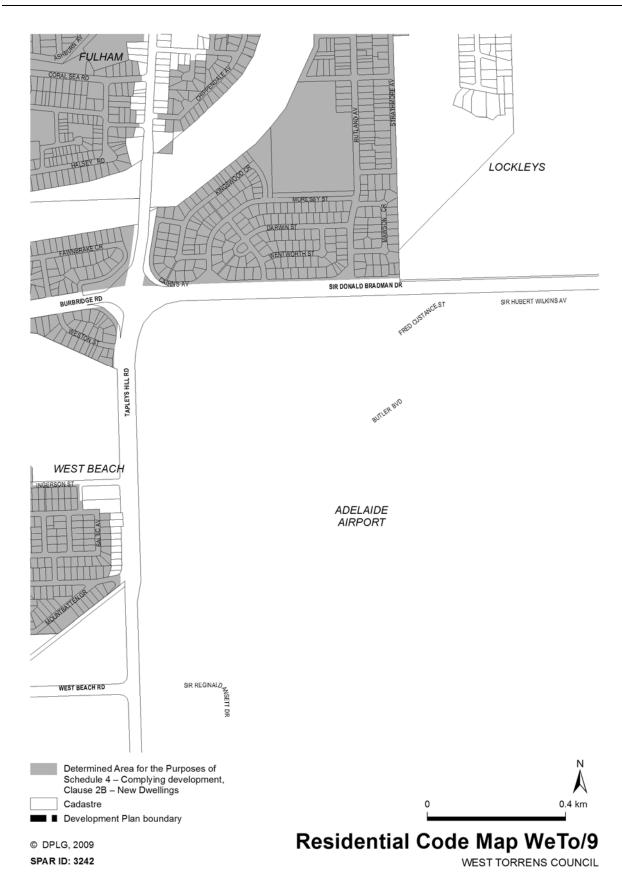


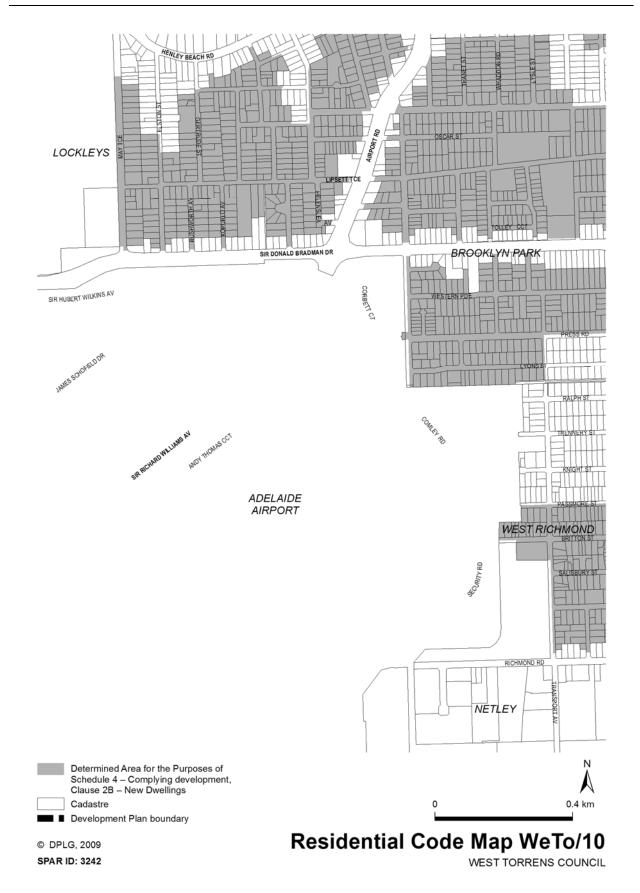
5796

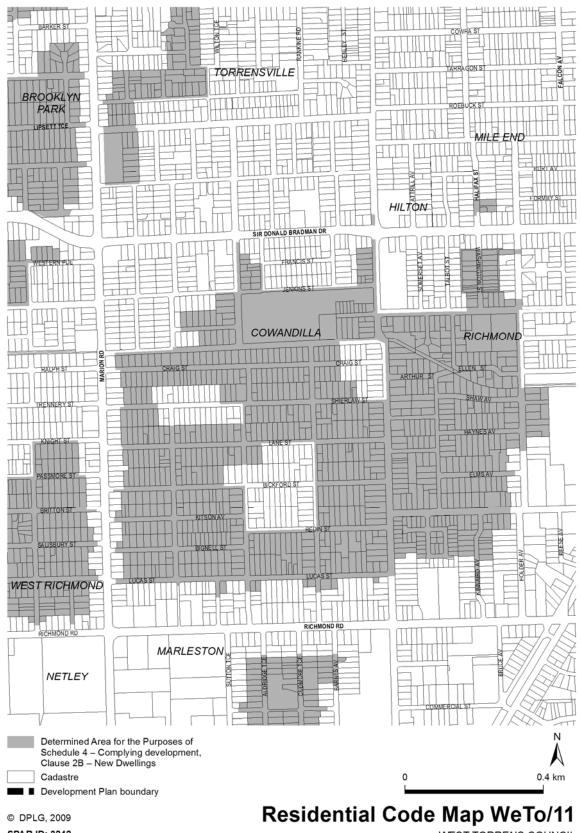


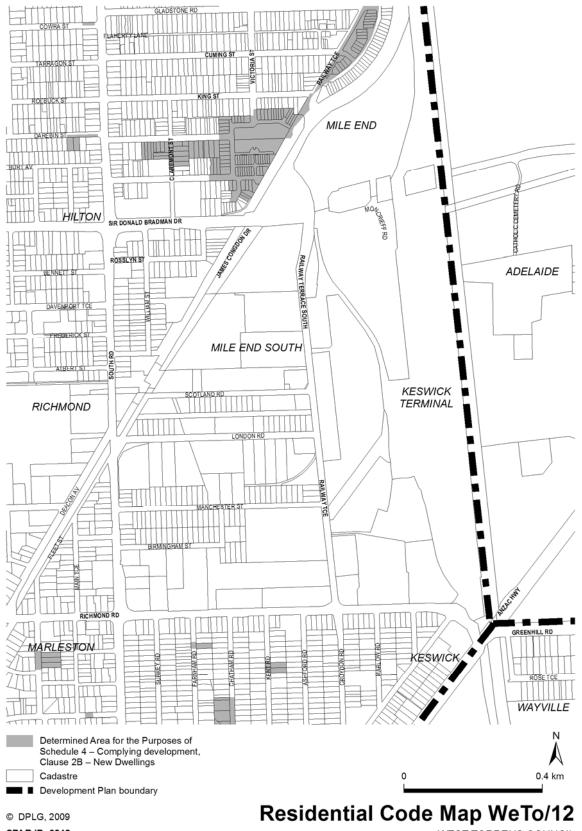


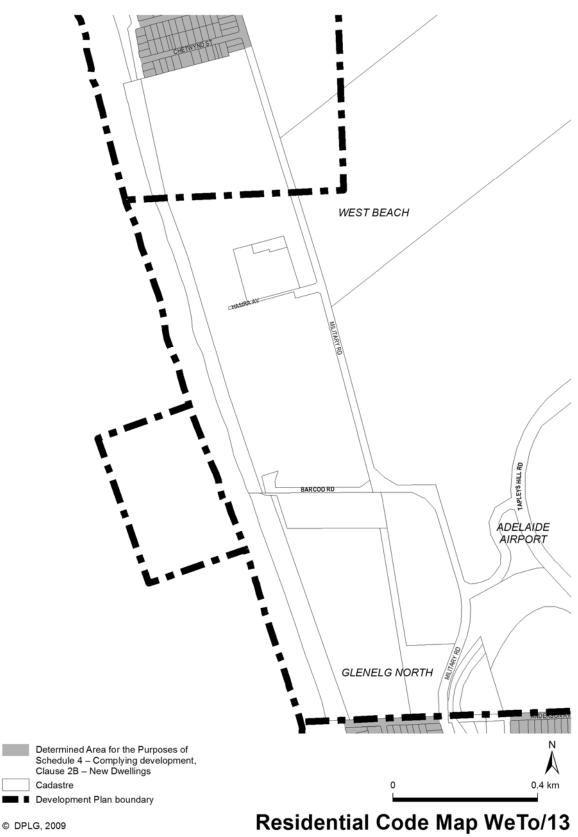




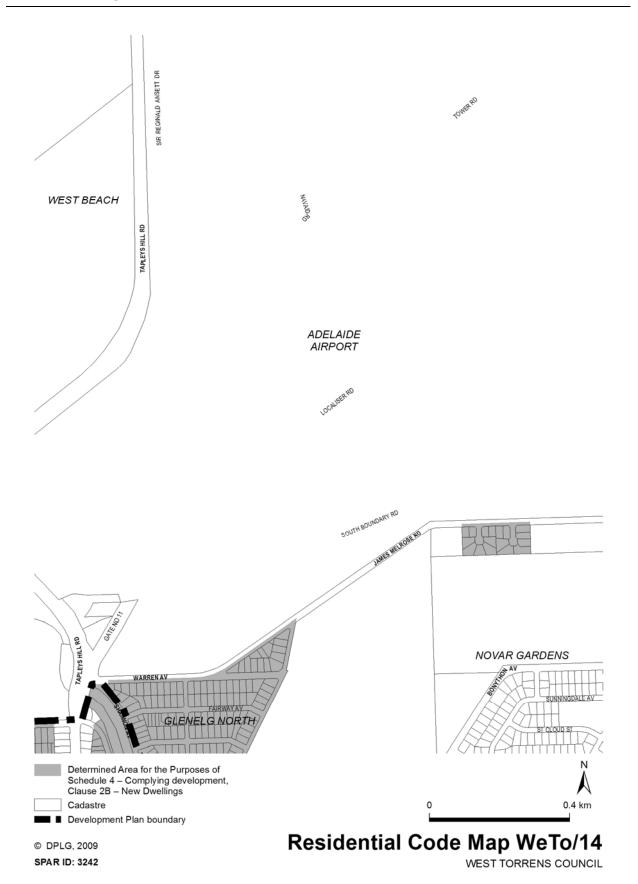


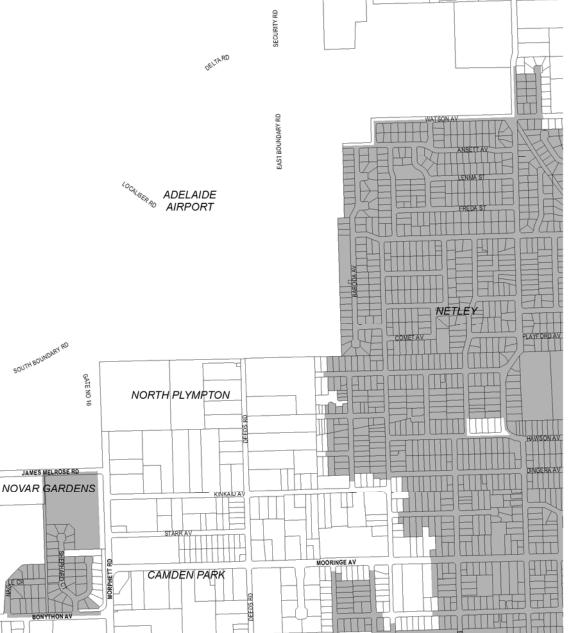






SPAR ID: 3242





© DPLG, 2009 SPAR ID: 3242

Development Plan boundary

Cadastre

TL

Determined Area for the Purposes of Schedule 4 – Complying development, Clause 2B – New Dwellings

**Residential Code Map WeTo/15** 

0

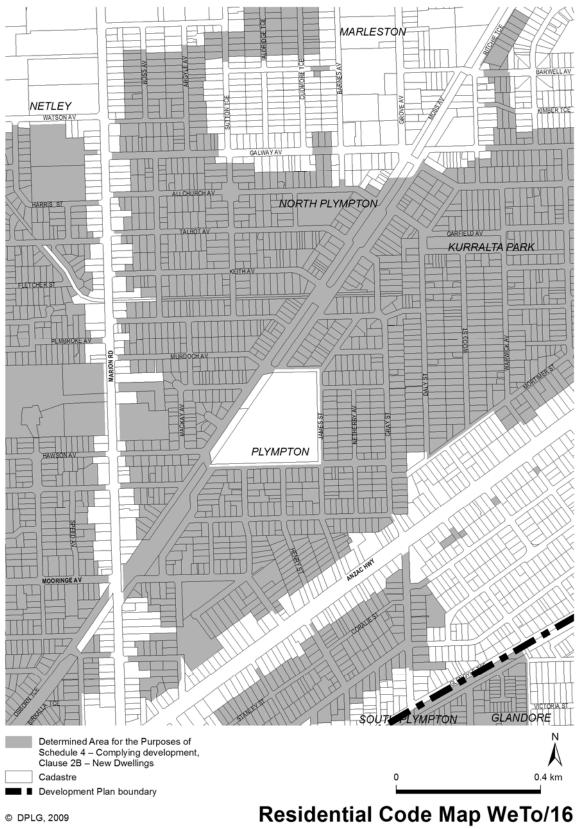
WEST TORRENS COUNCIL

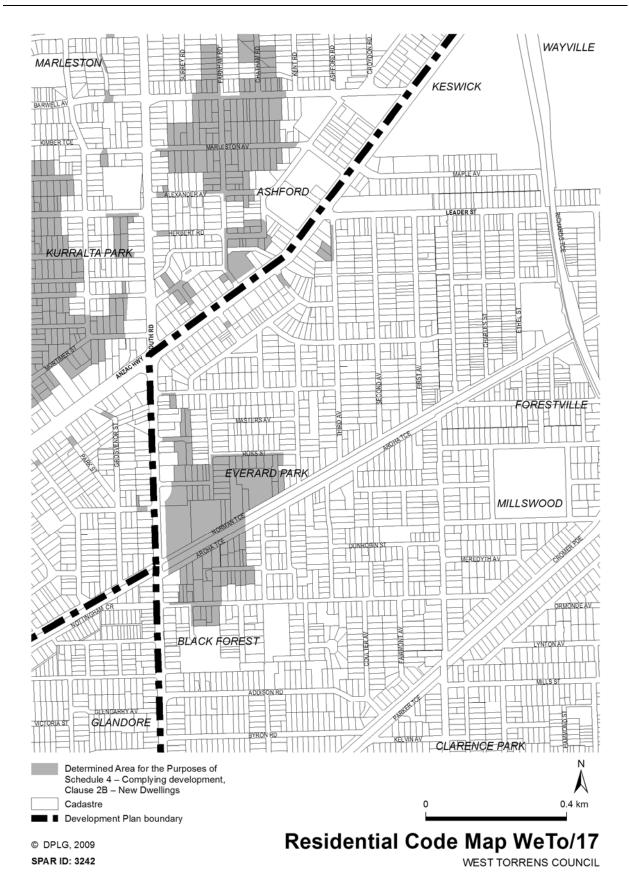
Ν

А

0.4 km

PLYMPTON





5808

