No. 10 327



## THE SOUTH AUSTRALIAN

## **GOVERNMENT GAZETTE**

www.governmentgazette.sa.gov.au

#### PUBLISHED BY AUTHORITY

ALL PUBLIC ACTS appearing in this GAZETTE are to be considered official, and obeyed as such

#### ADELAIDE, THURSDAY, 3 FEBRUARY 2011

#### **CONTENTS**

Page		Page
Appointments, Resignations, Etc	REGULATIONS	
Controlled Substances Act 1984—Notice	Liquor Licensing Act 1997—	
Corporations and District Councils—Notices	(No. 11 of 2011)	359
Development Act 1993—Notice	(No. 12 of 2011)	363
Environment Protection Act—1993—Notices	Real Property Act 1886—Notice	350
Fisheries Management Act 2007—Notices	Retention of Title—Notice	328
Geographical Names Act 1991—Notices342	Road Traffic Act 1961—Notices	349
Health Care Act 1008—Notice340	Road Traffic (Vehicle Standards) Rules 1999—Notice	350
Housing Improvement Act 1940—Notices343	Roads (Opening and Closing) Act 1991—Notice	349
Land Acquisition Act 1969—Notice346	Sale of Property	369
Liquor Licensing Act 1997—Notices344	Sewerage Act 1929—Notices	350
National Electricity Law—Notice		354
National Gas Law—Notice346	Waterworks Act 1932—Notices	352
National Parks and Wildlife Act 1972—Notices	Water Mains and Sewers—Mains Laid, Replaced, Etc	355
Public Trustee Office—Administration of Estates 369	Unclaimed Moneys Act 1891—Notices	370

#### **GOVERNMENT GAZETTE NOTICES**

ALL poundkeepers' and private advertisements forwarded for publication in the *South Australian Government Gazette* must be PAID FOR PRIOR TO INSERTION; and all notices, from whatever source, should be legibly written on one side of the paper only and sent to **Government Publishing SA** so as to be *received no later than 4 p.m. on the Tuesday preceding the day of publication. Phone 8207 1045 or Fax 8207 1040. E-mail: governmentgazette@dpc.sa.gov.au*. Send as attachments in Word format and please confirm your transmission with a faxed copy of your document, including the date the notice is to be published and to whom the notice will be charged. The *Government Gazette* is available online at: <a href="https://www.governmentgazette.sa.gov.au">www.governmentgazette.sa.gov.au</a>

Department of the Premier and Cabinet Adelaide, 3 February 2011

HIS Excellency the Governor in Executive Council has been pleased to appoint the undermentioned to the Superannuation Funds Management Corporation of South Australia Board (Funds SA), pursuant to the provisions of the Superannuation Funds Management Corporation of South Australia Act 1995:

Director: (from 3 February 2011 until 2 February 2014) Brett Gregory Rowse

By command,

JACK SNELLING, for Premier

#### T&F10/077CS

Department of the Premier and Cabinet Adelaide, 3 February 2011

HIS Excellency the Governor in Executive Council has been pleased to appoint the undermentioned to the Occupational Therapy Board of South Australia, pursuant to the provisions of the Occupational Therapy Practice Act 2005:

Member: (from 3 February 2011 until 2 February 2014) Mary Elizabeth Russell

Member: (from 21 February 2011 until 20 February 2014) Patricia Graske

By command,

JACK SNELLING, for Premier

HEAC-2010-00076

Department of the Premier and Cabinet Adelaide, 9 December 2010

HIS Excellency the Governor directs it to be notified that he has been pleased to approve retention of the title Honourable by:

The Honourable Justice Robyn Layton.

MIKE RANN. Premier

#### CONTROLLED SUBSTANCES ACT 1984

Prohibition of Administering Prescription Drugs

TAKE notice that on 25 February 2011, I, Simone Cormack, acting in the position Executive Director of Drug and Alcohol Services South Australia, having formed the opinion that Jacqueline Kay Roennfeldt has administered prescription drugs in an irresponsible manner, exercised the authority delegated by the Minister for Mental Health and Substance Abuse under section 62A of the Controlled Substances Act 1984 and made the following order under section 57 (1) of the Act:

Jacqueline Kay Roennfeldt, date of birth 7 January 1967,

is prohibited from supplying, administering, using or having possession of the following substances or class of substances:

- a drug of dependence as declared by Regulation 7A of the Controlled Substances (Poisons) Regulations 1996, pursuant to section 12 (3) of the Controlled Substances Act 1984, namely any poison listed in Schedule 8 of the Standard for the Uniform Scheduling of Medicines and Poisons as published and amended by the Secretary to the Department of Health and Ageing under the Commonwealth's Therapeutic Goods Act 1989.
- Prescription drugs that contain codeine or dextropropoxyphene;
- · Prescription drugs that contain tramadol; and
- benzodiazepines.

This order does not apply to any of the above drugs or class of drugs lawfully supplied or prescribed for the treatment of Jacqueline Kay Roennfeldt by a dentist, medical practitioner or nurse practitioner or by a veterinary surgeon for administration to an animal in her care.

This order took effect when it was served on Jacqueline Kay Roennfeldt on 28 January 2011.

S. CORMACK, Delegate for the Minister, Mental Health and Substance Abuse

## DEVELOPMENT ACT 1993, SECTION 48: DECISION BY THE DEVELOPMENT ASSESSMENT COMMISSION AS DELEGATE OF THE GOVERNOR

#### Preamble

- 1. The decision of the Governor under section 48 of the Development Act 1993, to approve the development of the Ceduna Keys multi-component residential marina and community centre near Ceduna, on the West Coast, was published in the *Gazette* on 15 December 2005.
- 2. The development was the subject of an Environmental Impact Statement and an Assessment Report under sections 46 and 46B of the Development Act 1993.
- 3. On 22 October 2009 the Development Assessment Commission, as delegate of the Governor under section 48 of the Development Act 1993, granted approval for a variation of the development authorisation which provided that if development was not commenced by substantial work on the site within five years of the date of the authorisation, the Governor may cancel the authorisation by written notice.
- 4. Application has now been made to the Development Assessment Commission, as delegate of the Governor under section 48 of the Development Act 1993, for a variation of the development authorisation which provided that if development was not commenced by substantial work on the site within six years of the date of the authorisation, the Governor may cancel the authorisation by written notice.
- 5. The proposed variation is to reword the development authorisation to provide that if development is not commenced by substantial work on the site by 15 December 2011 (within six years of the date of the original authorisation), the Governor may cancel the authorisation by written notice.
- 6. The application for a variation of the development authorisation is contained in the letter from the Ceduna Marina Development Company Pty Ltd to the Department of Planning and Local Government dated 18 January 2011.
- 7. The Development Assessment Commission has, in considering the application for variation of the development authorisation, had regard to all relevant matters under section 48 (5) of the Development Act 1993.
- 8. The Development Assessment Commission is satisfied that the variation of the development authorisation does not require the preparation of a further or amended Environmental Impact Statement.
- 9. For ease of reference the conditions attached to the Ceduna Keys multi-component residential marina and community centre development are republished in full.

#### DECISION

PURSUANT to section 48 of the Development Act 1993 and with the advice and consent of the Executive Council, and having due regard to the matters set out in section 48 (5) and all other relevant matters. I:

- (a) grant a provisional development authorisation in relation to the proposed Major Development subject to the Conditions and Notes to the applicant below;
- (b) reserve my decision on the following matters pursuant to section 48 (6) and Regulation 64 (1):
  - Compliance with the Building Rules in relation to all aspects of the proposed Major Development relating to building works (refer to Conditions and Notes to Applicant below).

- (ii) Realignment of the Eyre Highway and associated roads and intersections (including the relocation of the PIRSA Quarantine Inspection Station), the applicant's finalised plans, drawings, specifications and financial arrangements for which are to be prepared to the reasonable satisfaction of the Department for Transport, Energy and Infrastructure and the Commonwealth Department for Transport and Regional Services, prior to being submitted to me or my delegate (refer to Conditions and Notes to Applicant below).
- (iii) The acoustic protection mound (including landscaping), the applicant's finalised plans, drawings and specifications for which are to be prepared to the reasonable satisfaction of the Environment Protection Authority and the Department for Transport, Energy and Infrastructure, prior to their being submitted to me or my delegate (refer to Conditions and Notes to Applicant below).
- (iv) The provision of an adequate water supply to the development site, the applicant's finalised plans, drawings, specifications and financial arrangements for which are to be prepared to the reasonable satisfaction of SA Water, prior to their being submitted to me or my delegate (refer to Conditions and Notes to Applicant below).
- (v) The arrangements for the expansion of the town's effluent lagoons to cater for the increased demand from the development, in relation to which the applicant and the Ceduna District Council must enter a binding agreement, to the reasonable satisfaction of the Environment Protection Authority and the Development of Health prior to their being submitted to me or my delegate, (refer to Conditions and Notes to Applicant below)
- (vi) The public boat ramp, slip-way, wash-down, hard stand and associated parking the applicant's finalised plans, drawings and specifications for which are to be prepared to the reasonable satisfaction of the Environment Protection Authority, the Department for Transport, Energy and Infrastructure and the Ceduna District Council, prior to being submitted to me or my delegate (refer to Conditions and Notes to Applicant below).
- (vii) The Site Contamination Management Plan the applicant's finalised and consolidated version of which is be prepared to the reasonable satisfaction of an Environmental Auditor (Contaminated Land) and the Environment Protection Authority, prior to its being submitted to me or my delegate (refer to Conditions and Notes to Applicant below).
- (viii) The Vegetation Management Plan, the applicant's finalised and consolidated version of which is to be approved by the Native Vegetation Council, prior to its being submitted to me or my delegate (refer to Conditions and Notes to Applicant below).
  - (ix) The Management, Maintenance and Monitoring (MMM) Agreement between the Ceduna Marina Development Company and the Ceduna District Council the applicant's finalised and consolidated version of which is to be concluded between the parties prior to being submitted to me or my delegate (refer to Conditions and Notes to Applicant below).
- (x) The Construction Environmental Management and Monitoring Plan (CEMMP) for the pre-construction and construction phases, the applicant's finalised and consolidated version of which is to be prepared to the reasonable satisfaction of the Environment Protection Authority, other relevant government agencies and the Ceduna District Council, prior to its being submitted to me or my delegate (refer to Conditions and Notes to Applicant below).

- (xi) The Stormwater Management Plan detailing the approach to the collection, storage, treatment and reuse of stormwater run-off for all components of the development during the operational phase of the development, the applicant's finalised and consolidated version of which is to be prepared to the reasonable satisfaction of the Environment Protection Authority, other relevant government agencies and the Ceduna District Council, prior to its being submitted to me or my delegate (refer to Conditions and Notes to Applicant below).
- (xii) The Operational Environmental Management and Monitoring Plan (OEMMP) for the operational phase of the development, the applicant's finalised and consolidated, version of which is to be prepared to the reasonable satisfaction of the Environment Protection Authority, other relevant government agencies and the Ceduna District Council, prior to its being submitted to me or my delegate (refer to Conditions and Notes to Applicant below).
- (xiii). The Management Plan for the implementation of the 'Restricted Area' (as identified by Figure 6 in the Response document) to limit public access and activities for the protection of the environment, the applicant's finalised and consolidated version of which is to be prepared to the reasonable satisfaction of the Department for Environment and Heritage, the Department for Water, Land and Biodiversity Conservation and the Department for Primary Industries and Resources, prior to its being submitted to me or my delegate.
- (xiv) The Site Preparation and Landscaping Plan for the acoustic protection mound and the whole of the site, the applicant's finalised and consolidated version of which is to be prepared to the reasonable satisfaction of the Ceduna District Council, prior to its being submitted to me or my delegate (refer to Conditions and Notes to Applicant below).
- (xv) The Noise Emission Management Plan for mitigating the impacts of noise generated by the Eyre Highway and railway line, the applicant's finalised and consolidated version of which is to be prepared to the reasonable satisfaction of the Environment Protection Authority, prior to its being submitted to me or my delegate (refer to Conditions and Notes to Applicant below).
- (c) specify all matters relating to this provisional development authorisation as matters in respect of which conditions of this authorisation may be varied or revoked, or new conditions attached;
- (d) specify, for the purposes of section 48 (11) (b) of the Development Act 1993, the period until 15 December 2011, as the time within which substantial work must be commenced on site, failing which I may cancel this authorisation.

#### CONDITIONS OF APPROVAL

- 1. Except where minor amendments may be required by other legislation, or by conditions imposed herein, the proposed Major Development shall be undertaken in strict accordance with:
  - (a) the following drawings contained within the Environmental Impact Statement, 'Ceduna Keys Marina and Community Centre Development', lodged by the Ceduna Marina Development Company, dated June 2005.
    - Drawing Titled: 'Entrance Channel' (Figure 3.5— Channel Long Section); Drawing Reference Number: 100026-SK06 A dated March 2005.
    - Drawing Titled: 'Section C-C' (Figure 3.6—Profile of Channel); Drawing Reference Number: 100026-SK03 A undated.
    - Drawing Titled: 'Section A-A' (Figure 6.13— Stormwater Drainage and Noise Attenuation); Drawing Reference Number: 100026-SK02 A dated December 2004.

- (b) the following drawings contained within the Response to Submissions, 'Response to Submissions: Ceduna Keys, Ceduna Keys Marina and Community Centre Development, Environmental Impact Statement', lodged by the Ceduna Marina Development Company, dated November 2005:
  - Drawing Titled: 'Proposed Plan'; Drawing Reference Number: 203310—IV.PSD.
  - Drawing Titled: 'Concept Plan'; Drawing Reference Number: 203310-1 V dated 18 November 2005.
  - Drawing Titled: 'Commercial Marina Layout Plan'; Drawing Reference Number: 203310-23-1b dated 17 November 2005.
  - Drawing Titled: 'Recreational Marina Layout Plan'; Drawing Reference Number: 203310-23-2b dated 17 November 2005.
  - Drawing Titled: 'Figure 5 with Aerial Photograph' (Figure 4—Re-alignment of Eyre Highway and Position of Quarantine Station); Drawing Reference Number: 105226-SK-02\_05118 dated 18 November 2005
  - Drawing Titled: 'Restricted Area Plan'; Drawing Reference Number: 203310-31 dated 8 November 2005
- (c) the following drawings contained within correspondence from the applicant, dated 30 November 2005:
  - Drawing Titled: 'Site Plan'; Drawing Reference Number: 100026-SK-07 dated November 2005.
  - Drawing Titled: 'Typical Breakwater Cross Section'; Drawing Reference Number: 100026-SK05 B dated March 2005.
  - Drawing Titled: 'Soil Erosion and Drainage Management Plan'; Drawing Reference Number: 100026-CA03 B dated July 2004.
  - Drawing Titled: 'Construction Staging—Stage A'; Drawing Reference Number: 100026-ST01 B dated July 2004.
  - Drawing Titled: 'Construction Staging—Stage B'; Drawing Reference Number: 100026-ST02 C dated July 2004.

and

- (d) the following documents:
  - Revised development application, 'Major Development—Proposed Ceduna Keys Marina', prepared by Connor Holmes Consulting (for the Ceduna Marina Development Company), dated 9 December 2003 (except to the extent that it may be varied by a subsequent document in this paragraph).
  - Environmental Impact Statement, 'Ceduna Keys Marina and Community Centre Development', lodged by the Ceduna Marina Development Company, dated June 2005 (except to the extent that it may be varied by a subsequent document in this paragraph).
  - Response to Submissions, 'Response to Submissions, Ceduna Keys, Ceduna Keys Marina and Community Centre Development, Environmental Impact Statement', lodged by the Ceduna Marina Development Company, dated June 2005 (except to the extent that it may be varied by a subsequent document in this paragraph).
  - Correspondence from Connor Holmes Consulting (for the Ceduna Marina Development Company) to Planning SA, dated 30 November 2005, confirming the components of the proposed development and the relevant plans for assessment and consideration by the Governor.
  - Assessment Report prepared by the Minister for Urban Development and Planning dated December 2005.
- 2. In respect of the matters reserved under paragraph (b) of my decision, the applicant shall as expeditiously as possible:

- (i) prepare such documentation as is therein envisaged, and where necessary shall prepare the same to the satisfaction of, or with the agreement of, any party specified therein in that regard before seeking my (or my delegate's) approval; and
- (ii) thereafter seek my (or my delegate's) approval.
- 3. No works on any part of the proposed Major Development shall commence until a favourable decision has been notified to the applicant by me or my delegate in respect of all reserved matters referred to in subparagraph (ii)-(xv) in paragraph (b) of the Decision section above.
- 4. No construction activities or building works shall commence until a heritage survey has been completed to identify any Aboriginal Sites, Objects or Remains in the site area, and monitoring shall be undertaken during construction to enable the development to proceed without a breach of the Aboriginal Heritage Act 1988. Details of the applicant's Heritage Agreement and consultation with the relevant Aboriginal group shall also be provided to the Development Assessment Commission and the Department of Aboriginal Affairs and Reconciliation prior to construction commencing.
- 5. No construction activities or building works shall commence until the Environment Protection Authority and an independent Environmental Auditor (Contaminated Land) have certified the approved Site Contamination Management Plan to identify any soil or groundwater contamination that could affect the development. Additional investigations shall have been undertaken to assess the extent of soil and groundwater contamination at the proposed development site, soil investigations of the proposed entrance channel and potential impacts from off-site contamination on the proposed development.
- 6. Minimum site levels of 2.70 m AHD and minimum floor levels of 2.95 m AHD shall be established for areas within the development that are not subject to wave run-up. Minimum site levels of 3.00 m AHD and minimum floor levels of 3.25 m AHD shall be established for areas within the development that are subject to wave run-up.
- 7. Construction activities shall be suitably managed to minimise and/or mitigate impacts on the community (especially noise and dust) and the natural environment as far as practicable.
- 8. All contamination management or remediation works shall be undertaken in accordance with an approved Site Contamination Management Plan (as amended from time to time) and to the satisfaction of the Environment Protection Authority.
- 9. The storage capacity for the dredging discharge ponds and the required sediment settling times shall be recalculated following the completion and review of the detailed offshore soil investigations for the entrance channel excavation works.
- 10. A decision on building rules compliance will only be made after a Building Rules assessment and certification has been undertaken and issued by the Ceduna District Council, or a private certifier, in accordance with the provisions of the Development Act 1993, and after the Minister for Urban Development and Planning receives a copy of all relevant certification documentation, as outlined in Regulation 64 of the Development Regulations 1993 (refer to 'Notes to Applicant' below for further information).
- 11. Before seeking my or my delegate's decision in respect of the matters reserved at paragraph (b) (x) of the Decision section, the applicant shall finalise and lodge a consolidated 'Construction Environmental Management and Monitoring Plan' (CEMMP). The CEMMP shall cover the pre-construction and construction phases of the proposed Major Development and shall consolidate the applicant's previously submitted draft Construction Environmental Management Plan, Coastal Acid Sulphate Soils Management Plan, Soil Erosion and Drainage Management Plan, Spill Contingency Plan and Waste Management Plan. The matters to be addressed in the consolidated EMMP shall include, but shall not be limited to, the management, mitigation, monitoring, and corrective actions/contingency plans of the following matters during each of these phases:
  - dust and sediment control;
  - odour emissions;
  - surface and ground water management;

- site contamination;
- waste management (for all waste streams) and overall site clean up (including litter);
- chemical, oil, construction-related hazardous substances and fuel use and storage, and other materials that have the potential to contaminate stormwater (including emergency responses);
- noise emissions (including ongoing noise assessment and monitoring to ascertain the effectiveness of noise control measures);
- Aboriginal Heritage requirements in accordance with commitments by the applicant and Heritage Agreement;
- vegetation clearance;
- introduced plants and animals;
- impacts on the marine environment (especially turbidity).
- visual impacts (including lighting);
- traffic management strategies;
- effect on existing infrastructure;
- impacts on adjacent land users;
- site security, fencing and safety and management of impacts on local amenity for residents, traffic and adjacent land users;
- periods and hours of construction and operation in accordance with Environment Protection Authority requirements;
- management of ongoing earthworks and construction (especially residential and commercial buildings); and
- community complaints register regarding the above matters.
- 12. No construction activities or building works shall commence until an Environmental Management Implementation Management Plan (EMIP) has been has been completed, which shall meet the reasonable satisfaction of the Environment Protection Authority and the Development Assessment Commission.
- 13. Before seeking my or my delegate's decision in respect of the matters reserved at paragraph (b) (xii) of the Decision section, the applicant shall finalise and lodge a consolidated 'Operational Environmental Management and Monitoring Plan' (OEMMP). The OEMMP shall cover the pre-construction and construction phases of the proposed Major Development and shall consolidate the applicant's previously submitted draft Operational Environmental Management Plan, Coastal Acid Sulphate Soils Management Plan, Soil Erosion and Drainage Management Plan, Spill Contingency Plan and Waste Management Plan. The matters to be addressed in the consolidated EMMP shall include, but shall not be limited to, the management, mitigation, monitoring, and corrective actions/contingency plans of the following matters during each of these phases:
  - dust and sediment control;
  - surface and ground water management;
  - stormwater management;
  - waste management (for all waste streams) and overall site clean up (including litter);
  - chemical, oil, hazardous substances, fuel use and storage, and management/emergency response plans;
  - safe boating navigation;
  - water based activities;
  - sand accretion and deposition;
  - seagrass wrack accumulation;
  - coastal hazards (especially flooding);
  - impacts on the coastal and marine environment;
  - pest plant and animal species (both terrestrial and marine);
  - odour emissions;

- noise emissions (including a monitoring program to ascertain the effectiveness of noise control measures);
- visual impacts (including lighting);
- streetscaping, landscaping and revegetation;
- traffic management;
- public access;
- public safety;
- impacts on adjacent land users;
- control of land and water based activities;
- buildings and structures (including private moorings and fencing);
- periods and hours of building construction and operation;
- community complaints register regarding the above matters.
- 14. All works and site activities shall be undertaken in accordance with the approved Construction Environmental Management and Monitoring Plan, Environmental Management Implementation Management Plan and Operational Environmental Management and Monitoring Plan.
- 15. Transport routes for the delivery of construction materials shall be selected to the reasonable satisfaction of the Ceduna District Council.
- 16. Compaction specifications (certified by a registered engineer), shall be prepared to the reasonable satisfaction of the Ceduna District Council, for the areas for residential allotments, commercial development, retail development, tourist development, carparks, public boat ramp and hardstand shall be submitted to the Development Assessment Commission.
- 17. Stockpiled soils shall be suitably managed to control dust emissions, erosion and weed infestation.
- 18. Amour rock used for breakwaters and revetments shall not be contaminated by fine sediment.
- 19. No construction activities or building works shall commence until designs for the proposed effluent disposal system for the development site and connection to the town's STED scheme are be finalised and implemented.
- 20. Arrangements for the expansion of the town's effluent lagoons to cater for the increased demand from the development shall ensure suitable standards and facilities (with adequate capacities) are adopted and located for effluent disposal, including the potential long-term demand from the possible residential, commercial, retail and tourist related uses of the site.
- 21. The wastewater collection and treatment system shall be designed to ensure that the general obligations of the Environment Protection (Water Quality) Policy 2004 are met, and to ensure that effluent does not overflow or escape from drains, pipes, sumps, tanks, storage/treatment basins into any watercourse, or into stormwater drains which do not drain into the effluent collection, treatment and disposal system, except where the effluent complies with criteria in the above Policy.
- 22. The proponent shall provide undergrounded public lighting, power supply, water supply, television antenna and telephone supply to each allotment in accordance with, and to engineering design standard plans approved by the electricity, mains water and telephone public utility authorities.
- 23. The applicant shall ensure that there is no direct discharge of stormwater into the marina basins, waterways or marine environment for rainfall less than, and including, 1:20 year ARI events.
- 24. The land to be used for land-based allotments shall be formed to prevent stormwater flows entering into the waterways.
- 25. Water-sensitive urban design measures and practices shall be adopted for the management of run-off, including stormwater capture and reuse.
- 26. Undeveloped allotments shall be left in a neat and tidy condition, with soil surfaces stabilised to minimise erosion.

- 27. Road, drainage, footpath and intersection designs (ie. engineering construction plans) shall be finalised in accordance with the requirements of the Department for Transport, Energy and Infrastructure and the Ceduna District Council, prior to construction commencing. Drainage arrangements for existing roads and the railway line easement must not be altered unless agreed by the owner of the road. Road and drainage designs shall include water table levels, drainage inverts and pavement details. The roads and drainage works shall be built in accordance with these designs.
- 28. Road and associated kerbing shall be designed and constructed to avoid stormwater flows entering into the waterways by directing flows to inland disposal areas.
- 29. Road designs shall not affect existing natural drainage lines in such a way as to cause flooding.
- 30. A set-back distance of 2 metres from the top of waterway edge treatments shall be provided for the construction of further coastal protection works if required in the future.
- 31. The design of the Eyre Highway realignment shall avoid spills of toxic materials from entering the marina basins, waterways or marine environment.
- 32. Appropriate navigational aids shall be erected in prominent locations, in consultation with the Department for Transport, Energy and Infrastructure, prior to use of the facility for boating purposes.
- 33. Further engineering designs for breakwaters, edge treatments and other waterway related structures, commercial and recreational moorings, public boat ramp (including associated car parking and access), hardstand, wash-down, travel lift, boat refuelling facility and marine toilet pump-out/treatment facility shall be prepared and independently certified by a registered engineer, to the reasonable satisfaction of the Department for Transport, Energy and Infrastructure. A certificate as to the structural soundness of the proposed structures shall be submitted to the Development Assessment Commission, prior to the commencement of their construction.
- 34. Access systems for all floating boat moorings shall be capable of adjustment or be readily adaptable to projected long-term sea level rise and all marina mooring structures shall be designed in accordance with the Australian Standard AS3962—1991 Guidelines for Design of Marinas..
- 35. The public boat ramp facility shall be generally designed in accordance with the South Australian Boating Advisory Committee's Guidelines for Planning, Design and Construction of Boat Launching Facilities.
- 36. The boat refuelling dock and marine toilet pump-out facility shall be designed to meet the requirements of the Environment Protection Authority, the Department for Transport, Energy and Infrastructure and the Department of Health respectively.
- 37. The proponent shall ensure satisfactory oil spill and fire fighting facilities and contingencies, determined in consultation with the Department for Transport, Energy and Infrastructure and the Metropolitan Fire Service (MFS) and/or the Country Fire Service (CFS) respectively, are in place prior to commencement of operation of the marina.
- 38. The water contained in the marina basin shall be kept to a quality appropriate for secondary contact recreation, public amenity and the maintenance of marine aquatic ecosystems, as stipulated from time to time by the ANZECC Australian Water Quality Guidelines for Fresh and Marine Waters.
- 39. The acoustic protection mound shall be designed and maintained to ensure stormwater run-off is suitably managed to minimize soil erosion and flooding, to provide public access and to result in noise levels from the Eyre Highway and railway that do not exceed:
  - (a) 52 dB (A) between the hours of 7am and 10pm measured and adjusted at the nearest existing residential property in accordance with the Environment Protection (Industrial Noise) Policy 1994.
  - (b) 45 dB (A) between the hours of 10pm and 7am measured and adjusted at the nearest existing residential property in accordance with the Environment Protection (Industrial Noise) Policy 1994.

- (c) a short term typical maximum noise level of 60 dB (A) when measured at the nearest existing residential property.
- 40. The acoustic protection mound shall be planted with indigenous species and be constructed using suitable materials that are of a quality that would sustain the long-term growth of vegetation.
- 41. Landscaping and streetscaping of the site shall commence prior to the issuing of Certificates' of Title for each stage of the land division, and when established must be maintained in good health and condition at all times. A plant must be replaced if or when it dies or becomes seriously diseased within the first growing season after the plant dies or becomes seriously diseased. A weed control program shall also be implemented.
- 42. The Ceduna District Council shall be given seven days notice, prior to the commencement of works, and be provided with the name and contact facilities for the person responsible for coordinating site works covered by this approval.

#### NOTES TO APPLICANT

- 1. Approvals will be required for all components of the development not hereby approved, including:
  - the land division;
  - the marina moorings and other marina facilities;
  - the public boat ramp, travel lift, hardstand, boat repair/maintenance facility and carpark areas;
  - the boat refuelling and boat effluent disposal facility;
  - the installation of navigational aids;
  - the community/cultural centre; and
  - all residential, commercial, retail, tourist related and other buildings.
- 2. Further design and infrastructure/service plans (ie. subject to separate applications to Council in the future) would be required should further development approval be sought for the community/cultural centre and for commercial, retail and tourist related buildings.
- 3. Pursuant to Development Regulation 64, the applicant is advised that the Ceduna District Council or private certifier conducting a Building Rules assessment must:
  - (a) provide to the Minister a certification in the form set out in Schedule 12A of the Development Regulations 1993 in relation to the building works in question; and
  - (b) to the extent that may be relevant and appropriate:
    - (i) issue a Schedule of Essential Safety Provisions under Division 4 of Part 12; and
    - (ii) assign a classification of the building under these regulations; and
    - (iii) ensure that the appropriate levy has been paid under the Construction Industry Training Fund 1993.

Regulation 64 of the Development Regulations 1993 provides further information about the type and quantity of all Building Rules certification documentation for Major Developments required for referral to the Minister for Urban Development and Planning.

- 4. The Ceduna District Council or private certifier undertaking Building Rules assessments must ensure that the assessment and certification are consistent with this provisional development authorisation (including any Conditions or Notes that apply in relation to this provisional development authorisation).
- 5. Should the applicant wish to vary the Major Development or any of the components of the Major Development, an application may be submitted, provided that the development application variation remains within the ambit of the Environmental Impact Statement and Assessment Report referred to in this provisional development authorisation. If an application variation involves substantial changes to the proposal, pursuant to Section 47 of the Development Act 1993, the applicant may be required to prepare an amended Environmental Impact Statement for public inspection and purchase. An amended Assessment Report may also be required to assess any new issues not covered by the original Assessment Report and a decision made by the Governor pursuant to Section 48 of the Development Act 1993.

- 6. Pursuant to the Harbors and Navigation Act 1993, the Council will need to enter into a licence agreement with the Minister for Transport over adjacent and subjacent land on terms acceptable to the Minister prior to the commencement of construction. Such agreement will require completion of the works to the satisfaction of the Minister, at which time the responsibility and control of the area will be transferred so as to minimise the Minister's ongoing responsibilities. It is currently anticipated that the transfers will be via a sales agreement pertaining to the reclaimed residential, tourist and commercial portions of the land, and undertakings by the Council to accept the groynes/breakwaters as reserve and the remaining area under long term lease.
- 7. The applicant's CEMMP and OEMMP should be prepared taking into consideration, and with explicit reference to, relevant EPA policies and guideline documents, including, but not limited to: the Environment Protection (Air Quality) Policy 1994, the Environment Protection (Water Quality) Policy 2003, the Occupational Health and Safety Regulations, EPA Guidelines on Odour Assessment, using odour source modelling 2003, EPA Handbook for Pollution Avoidance on Commercial and Residential Building Sites 2004, EPA Bunding and Spill Management Guidelines 2004 and the EPA Stormwater Pollution Prevention Codes of Practice, in addition to other legislative requirements and Guidelines/Australian Standards requiring compliance.
- 8. The following activities in relation to the components of the development hereby approved and/or requiring future approval will require licences under the Environment Protection Act 1993:
  - Earthworks Drainage: the conduct of earthworks operations in the course of which more than 100 kilolitres of waste water containing suspended solids in a concentration exceeding 25 milligrams per litre is discharged directly or indirectly to marine waters or inland waters.
  - Marinas and Boating Facilities: the conduct of -
    - (a) facilities comprising pontoons, jetties, piers or other structures (whether on water or land) designed or used to provide moorings or dry storage for 50 or more powered vessels at any one time; or
    - (b) works for the repair or maintenance of vessels with the capacity to handle five or more vessels at any one time or vessels 12 m or more in length.
  - Dredging: removing solid matter from the bed of any marine waters by any digging or suction apparatus, but excluding works carried out for the establishment of a visual aid to navigation and any lawful fishing or recreational activity.
- 9. It is likely that as a condition of such licences the Environment Protection Authority will require the licensee to carry out specified environmental monitoring of water quality and to make reports of the results of such monitoring to it.
- 10. It is also likely that the Environment Protection Authority will require the identification to it of any vessels that visit the marina from international ports or from ports beyond Adelaide and the surrounding area, together with details of the routes travelled by such vessels (for the purpose of identifying the potential introduction of harmful marine species).
- 11. All works associated with the rehabilitation and remediation of the site must be undertaken in accordance with the General Environmental Duty as defined in Part 4, section 25 (1) of the Environment Protection Act 1993, the Environment Protection (Water Quality) Policy 2004, and other relevant Environment Protection Policies made under Part 5 of the Environment Protection Act 1993, the ANZECC Best Practice Guidelines for Waste Reception Facilities at Ports, Marinas and Boat Harbours in Australia and New Zealand, draft guideline Environmental Management of On-Site Remediation and other relevant EPA publications and guidelines.
- 12. The proponent is advised of the General Environmental Duty under Section 25 of the Environment Protection Act 1993, which requires that a person must not undertake any activity, which pollutes, or may pollute; without taking all reasonable and practical measures to prevent or minimise harm to the environment.

- 13. The management plan for acid sulphate soils should comply with Guidelines issued by the Coast Protection Board.
- 14. The applicant is reminded of its obligations under the Aboriginal Heritage Act 1988 whereby any "clearance" work, which may require permission to disturb damage or destroy Aboriginal Sites, must be undertaken with the full authorisation of the Minister for Aboriginal Affairs and Reconciliation, according to Section 23 of the Aboriginal Heritage Act 1988.
- 15. The applicant, and all agents, employees and contractors, such as construction crews, must be conversant with the provisions of the Aboriginal Heritage Act 1988, particularly the requirement to immediately contact the Department of Aboriginal Affairs and Reconciliation in the event that archaeological items (especially skeletal material) are uncovered during earthmoving.
- 16. The applicant, and Council after hand-over of infrastructure, must comply with the Public and Environmental Health Act 1987 in regard to the maintenance of suitable water quality within the marina basin (and any stormwater holding ponds) to protect public health and amenity.
- 17. The expression 'secondary contact recreation' includes activities such as wading, boating and fishing in which some human contact with the water may occur, but in which the probability of bodily immersion or the intake of significant amounts of water is minimal.
- 18. If foreign vessels are allowed to berth in the marina the proponent would need to consult with Transport SA (Marine Safety Section) to address any requirements of the Australian Quarantine Inspection Service (AQIS) and Australian Customs Service.
- 19. It is recommended that the applicant approach the Ceduna District Council with a view to the Council enacting of by-laws to manage activities associated with:
  - the entrance channel and waterways to ensure safe navigation and to protect water quality
  - the boat ramp, wash-down, slip-way and hardstand
  - the refueling facility and marine toilet pump-out facility
  - the residential development and reserves (including stormwater management devices)
- 20. The Ceduna District Council will need to review and amend the zoning and policies in the relevant Development Plan to reflect any development approved by the Governor and for future assessment and decision-making for buildings and structures not part of this development authorization.
- 21. Noise generated from the non-residential components of the development should not exceed:
  - (a) 52 dB (A) between the hours of 7am and 10pm measured and adjusted at the nearest existing residential property in accordance with the Environment Protection (Industrial Noise) Policy 1994.
  - (b) 45 dB (A) between the hours of 10pm and 7am measured and adjusted at the nearest existing residential property in accordance with the Environment Protection (Industrial Noise) Policy 1994.
  - (c) a short term typical maximum noise level of 60 dB (A) when measured at the nearest existing residential property.
- 22. When preparing development plan policies for the marina site, the Ceduna District Council will need to adopt the following EPA recommended noise criteria for the design of buildings used for residential or tourist accommodation that are potentially affected by noise impacts from the Eyre Highway and railway:
  - (a) internal noise levels ranging from 30-40dB (A) and 35-45dB (A) for bedrooms and living areas respectively
  - (b) indoor noise levels between 30-45dB (A) for sleep disturbance
- 23. When preparing development plan policies for the marina site, the Ceduna District Council will need to consider the following design requirements for buildings used for residential or tourist accommodation that are affected by noise impacts from the Eyre Highway and railway:

- Use of separation, building orientation, sheds, continuous fencing and mounding to reduce noise levels outside of the residence.
- Locating noise sensitive spaces of the proposed residence away from the highway and railway (with the windows and openings directed away from the noise source) and less sensitive areas such as the kitchen, storage areas and laundry towards the noise source.
- Minimising the size and numbers of windows oriented towards the traffic noise source.
- Windows to noise sensitive spaces be closed during the night time.
- Replacing conventional pitched roof/eaves designs with flat roof / parapet designs.
- Using construction techniques that seal air gaps around doors and windows.
- Relocate conventional wall air vents to areas not facing the traffic noise source.
- Using solid core doors in conjunction with rubber seals and internal doors with rubber seals into habitable rooms to provide an "acoustic air lock" arrangement.
- Using thicker window glass or double-glazing to noise sensitive spaces, such as bedrooms.
- Providing alternative means of ventilation for rooms where elements such as windows in the dwelling facade are to be closed to provide a minimum acoustic performance.
- 24. Land division creating allotments extending into the water over the sea bed need to negotiate tenure arrangements with the Minister for Transport. Current policy is that Freehold Title would not be granted if the seabed is alienated. Leasing arrangements are the standard form of tenure for private moorings.
- 25. It is unlikely that a land division will be approved unless provision is made for a set back distance of two metres from the top of the edge treatments (for the construction of coastal protection works if required in the future).
- 26. A common building scheme encumbrance or equivalent device for the purpose of ensuring compliance with design standards for residential and other buildings will be required at the land division stage.
- 27. Binding legal arrangements (e.g., easements, encumbrances, charge-back arrangements etc. as appropriate) as between the proponent and allotment owners must be put in place, prior to application to the Registrar General for the issue of new Certificates of Title, to ensure financial and management responsibilities related to the maintenance of edge treatments, the design and appearance of structures and the installation of future coast protection works are clearly allocated. These arrangements must be to the reasonable satisfaction of the Development Assessment Commission.
- 28. A site audit report will be required to be completed by an Environmental Auditor (Contaminated Land) and submitted to the relevant planning authority, prior to the issue of Certificates of Title. The site audit report should be presented to purchasers of allotments.
- 29. The Minister has a specific power to require testing, monitoring and auditing under section 48C of the Development Act 1993.

Given under my hand at Adelaide, 31 January 2011.

T. BYRT, Presiding Member, Development Assessment Commission

#### **ENVIRONMENT PROTECTION ACT 1993**

Approval of Category B Containers

I, ANDREA KAYE WOODS, Team Leader, Container Deposit Legislation and Delegate of the Environment Protection Authority ('the Authority'), pursuant to section 68 of the Environment Protection Act 1993 (SA) ('the Act') hereby:

Approval of Category B Containers:

Approve as Category B Containers, subject to the conditions in subclauses (1), (2), (3) and (4) below, each of the classes of containers identified by reference to the following matters described in the first 4 columns of Schedule 1 of this Notice which are sold in South Australia:

- (a) the product which each class of containers shall contain;
- (b) the size of the containers;
- (c) the type of containers; and
- (d) the name of the holders of these approvals.
- (1) That containers of the class to which the approval relates must bear the refund marking specified by the Authority for containers of that class.
- (2) The holder of the approval must have in place an effective and appropriate waste management arrangement in relation to containers of that class. For the purpose of this approval notice the company named in Column 5 of Schedule 1 of this Notice is the nominated super collector.
- (3) In the case of an approval in relation to Category B containers that the waste management arrangement must require the holder of the approval to provide specified super collectors with a declaration in the form determined by the Authority in relation to each sale of such containers by the holder of the approval as soon as practicable after the sale.
- (4) The holder of these approvals must ensure that if a sticker bearing the refund marking has been approved, and is applied to the container, then the sticker must not be placed on any portion of the opening mechanism or in any other place that would require complete or partial removal of the sticker before the contents may be consumed.

#### SCHEDULE 1

Column 1	Column 2	Column 3	Column 4	Column 5
Product Name	Container Size (mL)		Approval Holder	Collection Arrangements
Naughty Boy Energy Drink	250	Can—Aluminium	AH Smith & Company	Statewide Recycling
Naughty Dude Energy Drink	250	Can—Aluminium	AH Smith & Company	Statewide Recycling
Naughty Energy Spring Water	600	PET	AH Smith & Company	Statewide Recycling
Naughty Girl Energy Drink	250	Can—Aluminium	AH Smith & Company	Statewide Recycling
Broo Premium Lager 4.6%	330	Glass	Broo Pty Ltd	Statewide Recycling
Jumex Guanabana Nectar	335	Can—Aluminium	Chile Mojo	Marine Stores Ltd
Jumex Guava Nectar	335	Can—Aluminium	Chile Mojo	Marine Stores Ltd
Jumex Mango Nectar	335	Can—Aluminium	Chile Mojo	Marine Stores Ltd
Jumex Pineapple Nectar	335	Can—Aluminium	Chile Mojo	Marine Stores Ltd
Jumex Tamarind Nectar	335	Can—Aluminium	Chile Mojo	Marine Stores Ltd
Johnnie Walker Red Label & Soda 4.8%	375	Can—Aluminium	Diageo Australia Pty Ltd	Statewide Recycling
Johnnie Walker Red Label & Soda 4.8%	345	Glass	Diageo Australia Pty Ltd	Statewide Recycling
Johnnie Walker Red Label Mid Strength & Cola 3.5%	375	Can—Aluminium	Diageo Australia Pty Ltd	Statewide Recycling
Konig Ludwig Weissbier	330	Glass	Empire Liquor	Statewide Recycling
Leffe Vieille Cuvee	330	Glass	Empire Liquor	Statewide Recycling
Royal Challenge Premium Lager	330	Glass	Empire Liquor	Statewide Recycling
Birra Magalotti 1845	330	Glass	Enoteca Sileno Australia	Statewide Recycling
Gusto Italiano Cedrata Baladin	250	Glass	Enoteca Sileno Australia	Statewide Recycling
Gusto Italiano Ginger Baladin	250	Glass	Enoteca Sileno Australia	Statewide Recycling
Gusto Italiano Spuma Baladin	250	Glass	Enoteca Sileno Australia	Statewide Recycling
Isaac Birra Bianca	750	Glass	Enoteca Sileno Australia	Statewide Recycling
Isaac Birra Bianca	250	Glass	Enoteca Sileno Australia	Statewide Recycling
La Petrognola Birra Artigianale Di Farro	330	Glass	Enoteca Sileno Australia	Statewide Recycling
Noel Baladin	750	Glass	Enoteca Sileno Australia	Statewide Recycling
Nora Birra Egizia	750	Glass	Enoteca Sileno Australia	Statewide Recycling
Samichlaus Bier	750	Glass	Enoteca Sileno Australia	Statewide Recycling
Samichlaus Bier	330	Glass	Enoteca Sileno Australia	Statewide Recycling
Schloss Eggenberg Hopfenkonig	330	Glass	Enoteca Sileno Australia	Statewide Recycling
Schloss Eggenberg Urbock 23	330	Glass	Enoteca Sileno Australia	Statewide Recycling
Super Baladin	750	Glass	Enoteca Sileno Australia	Statewide Recycling
Fiji Natural Artesian Water	330	PET	Fiji Water Australia Pty Ltd	Statewide Recycling
Fiji Natural Artesian Water	1 000	PET	Fiji Water Australia Pty Ltd	Statewide Recycling
Fiji Natural Artesian Water	500	PET	Fiji Water Australia Pty Ltd	Statewide Recycling
Capi Blood Orange + Soda	250	Glass	Fresh Local Pty Ltd	Statewide Recycling
Capi Cranberry + Soda	250	Glass	Fresh Local Pty Ltd	Statewide Recycling
Capi Lemon + Soda	250	Glass	Fresh Local Pty Ltd	Statewide Recycling
Capi Orange + Soda	250	Glass	Fresh Local Pty Ltd	Statewide Recycling
Capi Passionfruit + Soda	250	Glass	Fresh Local Pty Ltd	Statewide Recycling
Capi Pink Grapefruit + Soda	250	Glass	Fresh Local Pty Ltd	Statewide Recycling

Column 1	Column 2	Column 3	Column 4	Column 5
Product Name	Container Size (mL)	Container Type	Approval Holder	Collection Arrangements
Capi Sparkling Mineral Water Badoit Natural Sparkling Mineral Water	500 750	PET Glass	Fresh Local Pty Ltd Frucor Beverages Australia	Statewide Recycling Statewide Recycling
Goodieson Brewery Wheat Beer 5.2% Fuller Golden Paw Pale Ale 4.7%	330 330	Glass Glass	Pty Ltd Good Brewing Trust Harlow And Herring Enterprises	Marine Stores Ltd Statewide Recycling
Fuller Red Tail Amber Ale 5.1%	330	Glass	Pty Ltd Harlow And Herring Enterprises	Statewide Recycling
Maxs Supersize Banana Cream High Protein Shake	375	LPB—Aseptic	Pty Ltd Hi Performance Health t/as AminoActive Australia	Statewide Recycling
Cruiser Electric Pink 37%	700	Glass	Independent Distillers (Aust) Pty Ltd	Statewide Recycling
Cruiser Green with Envy 37%	700	Glass	Independent Distillers (Aust) Pty Ltd	Statewide Recycling
Cruiser Lemon Lime Bitters 37%	700	Glass	Independent Distillers (Aust) Pty Ltd	Statewide Recycling
Three Kings Vodka & Ginger 4.6%	150	Can—Aluminium	Independent Distillers (Aust) Pty Ltd	Statewide Recycling
Wild Moose Canadian Whisky & Dry 4.8%	355	Can—Aluminium	Independent Distillers (Aust) Pty Ltd	Statewide Recycling
Woodstock Dry Cola 4.8%	150	Can—Aluminium	Independent Distillers (Aust) Pty Ltd	Statewide Recycling
Sangaria Ramu Bottle Grape	500	Bottle—Aluminium	Kaisi Pty Ltd	Marine Stores Ltd
eff Orange Hahn Super Dry 3.5%	250 375	Can—Aluminium Can—Aluminium	Lencia Fruit Juices Pty Ltd Lion Nathan Australia Limited	Statewide Recycling Marine Stores Ltd
A & W Root Beer	591	PET	Manna Confectionery Pty Ltd	Statewide Recycling
Stars & Stripes Cola	355	Can—Aluminium	Manna Confectionery Pty Ltd	Statewide Recycling
Stars & Stripes Grape	355	Can—Aluminium	Manna Confectionery Pty Ltd	Statewide Recycling
Stars & Stripes Kiwi	355	Can—Aluminium	Manna Confectionery Pty Ltd	Statewide Recycling
Stars & Stripes Root Beer	355	Can—Aluminium	Manna Confectionery Pty Ltd	Statewide Recycling
Stars & Stripes Strawberry Fizz Musashi Amino H2O Green Tea Citrus Flavour	355 500	Can—Aluminium PET	Manna Confectionery Pty Ltd Nestle Australia Ltd	Statewide Recycling Statewide Recycling
Musashi Amino H2O Lemon Burst Flavour	500	PET	Nestle Australia Ltd	Statewide Recycling
Musashi Protein H2O Berry Blast Flavour Musashi Protein H2O Low Carb Citrus	500 500	PET PET	Nestle Australia Ltd Nestle Australia Ltd	Statewide Recycling Statewide Recycling
Crush Flavour	200	Con Aluminium	OZ Malt Australia Dtv. I td	Marina Stores I td
Oz Malt Drink Zaros Carbonated Water	300 1 000	Can—Aluminium Glass	OZ Malt Australia Pty Ltd Omega Foods Pty Ltd	Marine Stores Ltd Statewide Recycling
Zaros Natural Mineral Water	500	PET	Omega Foods Pty Ltd	Statewide Recycling Statewide Recycling
Zaros Natural Mineral Water	1 500	PET	Omega Foods Pty Ltd	Statewide Recycling
Zaros Sparkling Natural Mineral Water	330	Glass	Omega Foods Pty Ltd	Statewide Recycling
Amarillo	750	Glass	Palais Imports	Marine Stores Ltd
Amerikaans	750	Glass	Palais Imports	Marine Stores Ltd
Aphrodisiaque	341	Glass	Palais Imports	Marine Stores Ltd
Bloed Zweet & Tranen	750	Glass	Palais Imports	Marine Stores Ltd
Bommen & Granaten Cantillon Gueze Lambic Bio	330 375	Glass Glass	Palais Imports	Marine Stores Ltd Marine Stores Ltd
Cantillon Gueze Lambic Bio	750	Glass	Palais Imports Palais Imports	Marine Stores Ltd
Cantillon Kriek Lambic	375	Glass	Palais Imports	Marine Stores Ltd
Cantillon Kriek Lambic	750	Glass	Palais Imports	Marine Stores Ltd
Cantillon Rose De Gambrinus Frambiose	375	Glass	Palais Imports	Marine Stores Ltd
Cantillon Rose De Gambrinus Framboise	750	Glass	Palais Imports	Marine Stores Ltd
Corne Du Diable	341	Glass	Palais Imports	Marine Stores Ltd
Derniere Volonte	341	Glass	Palais Imports	Marine Stores Ltd
Donder & Bliksem Donder & Bliksem	330 750	Glass Glass	Palais Imports Palais Imports	Marine Stores Ltd Marine Stores Ltd
Dupont Beloiel	750	Glass	Palais Imports	Marine Stores Ltd
Dupont Biere Miel Bio	750	Glass	Palais Imports	Marine Stores Ltd
Dupont Bons Voeux	750	Glass	Palais Imports	Marine Stores Ltd
Dupont Cervesia	750	Glass	Palais Imports	Marine Stores Ltd
Dupont Moinette Bio	750	Glass	Palais Imports	Marine Stores Ltd
Dupont Saison Biologique	750	Glass	Palais Imports	Marine Stores Ltd
Equinoxe Du Printemps	341	Glass	Palais Imports	Marine Stores Ltd
Grand Cuvee Baltic Porter Hamer & Sikkel	750 750	Glass Glass	Palais Imports Palais Imports	Marine Stores Ltd Marine Stores Ltd
Hel & Verdomenis	750 750	Glass	Palais Imports	Marine Stores Ltd
Hel & Verdomenis	330	Glass	Palais Imports	Marine Stores Ltd
Hemel & Aadre	330	Glass	Palais Imports	Marine Stores Ltd
Hitachino Nest Commemorative Ale	330	Glass	Palais Imports	Marine Stores Ltd
Hitachino Nest Espresso Stout	330	Glass	Palais Imports	Marine Stores Ltd
Hitachino Nest Ginger Ale	330	Glass	Palais Imports	Marine Stores Ltd
Hitachino Nest Japaneses Classic Ale	330	Glass	Palais Imports	Marine Stores Ltd
Hitachino Nest Nipponia Hitachino Nest Red Rice Ale	550 330	Glass Glass	Palais Imports Palais Imports	Marine Stores Ltd Marine Stores Ltd
Hitachino Nest Red Rice Ale Hitachino Nest Sweet Stout	330	Glass	Palais Imports Palais Imports	Marine Stores Ltd
Hitachino Nest Weizen	330	Glass	Palais Imports	Marine Stores Ltd
	220		- mino miporto	- Imme Stores Eta

Column 1	Column 2	Column 3	Column 4	Column 5
Product Name	Container Size (mL)	Container Type	Approval Holder	Collection Arrangements
Hitachino Nest White Ale	330	Glass	Palais Imports	Marine Stores Ltd
Hitachino Nest White Ale	720	Glass	Palais Imports	Marine Stores Ltd
Hitachino Nest XH	330	Glass	Palais Imports	Marine Stores Ltd
efebvre Barbar	330	Glass	Palais Imports	Marine Stores Ltd
efebvre Hopus	330	Glass	Palais Imports	Marine Stores Ltd
indemans Apple Beer	250	Glass	Palais Imports	Marine Stores Ltd
indemans Faro	375 750	Glass	Palais Imports	Marine Stores Ltd
Lindemans Framboise Lindemans Kriek	750 750	Glass Glass	Palais Imports	Marine Stores Ltd Marine Stores Ltd
Lindemans Kriek Cuvee Rene	750 750	Glass	Palais Imports Palais Imports	Marine Stores Ltd
indemans Pecheresse	375	Glass	Palais Imports	Marine Stores Ltd
indemans Tea Beer	250	Glass	Palais Imports	Marine Stores Ltd
Mooi & Meedogenloos	330	Glass	Palais Imports	Marine Stores Ltd
Op & Top	330	Glass	Palais Imports	Marine Stores Ltd
Peche Mortel	341	Glass	Palais Imports	Marine Stores Ltd
Pilz	330	Glass	Palais Imports	Marine Stores Ltd
Primator 13 Semi Dark Special Beer	500	Glass	Palais Imports	Marine Stores Ltd
Primator 16 Exklusive	500	Glass	Palais Imports	Marine Stores Ltd
Primator 21 Knights	500	Glass	Palais Imports	Marine Stores Ltd
Primator 24 Double	500	Glass	Palais Imports	Marine Stores Ltd
Primator Dark Lager	500	Glass	Palais Imports	Marine Stores Ltd
Primator English Pale	500	Glass	Palais Imports	Marine Stores Ltd
Primator Premium Lager	500	Glass	Palais Imports	Marine Stores Ltd
Primator Stout	500	Glass	Palais Imports	Marine Stores Ltd
Primator Weizen	500	Glass	Palais Imports	Marine Stores Ltd
Rasputin	330	Glass	Palais Imports	Marine Stores Ltd
Rasputin	750	Glass	Palais Imports	Marine Stores Ltd
Rigor Mortis	341	Glass	Palais Imports	Marine Stores Ltd
Rijn & Veen	750	Glass	Palais Imports	Marine Stores Ltd
Rosee Dhibiscus	341	Glass Glass	Palais Imports	Marine Stores Ltd
Route Des Epices SS Kellerbier	341 750	Glass	Palais Imports Palais Imports	Marine Stores Ltd Marine Stores Ltd
SS Maibock	750 750	Glass	Palais Imports	Marine Stores Ltd
SS Sticke Alt	750 750	Glass	Palais Imports	Marine Stores Ltd
Saison Dupont	330	Glass	Palais Imports	Marine Stores Ltd
Schlenkeria Urbock	500	Glass	Palais Imports	Marine Stores Ltd
Schlenkeria Weizen	500	Glass	Palais Imports	Marine Stores Ltd
Signature Pale Ale Americaine	750	Glass	Palais Imports	Marine Stores Ltd
Solstice Dhiver	341	Glass	Palais Imports	Marine Stores Ltd
St Ambroise Pumpkin Ale	341	Glass	Palais Imports	Marine Stores Ltd
St Ambroise Russian Imperial Stout	341	Glass	Palais Imports	Marine Stores Ltd
St Ambroise Scotch Ale	341	Glass	Palais Imports	Marine Stores Ltd
St Bernardus ABT 12	750	Glass	Palais Imports	Marine Stores Ltd
St Bernardus ABT 12	330	Glass	Palais Imports	Marine Stores Ltd
St Bernardus Grottenbier	750	Glass	Palais Imports	Marine Stores Ltd
St Bernardus Grottenbier	330	Glass	Palais Imports	Marine Stores Ltd
St Bernardus Pater 6	330	Glass	Palais Imports	Marine Stores Ltd
St Bernardus Prior 8	750	Glass	Palais Imports	Marine Stores Ltd
St Bernardus Prior 8	330	Glass	Palais Imports	Marine Stores Ltd
St Bernardus Tripel	750	Glass	Palais Imports	Marine Stores Ltd
St Bernardus Tripel	330	Glass	Palais Imports	Marine Stores Ltd
St Bernardus Wit	330	Glass	Palais Imports	Marine Stores Ltd
St Peters Cream Stout St Peters G Free	500	Glass	Palais Imports	Marine Stores Ltd Marine Stores Ltd
of Peters G Free St Peters Golden Ale	500 500	Glass Glass	Palais Imports Palais Imports	Marine Stores Ltd Marine Stores Ltd
t Peters Golden Ale t Peters Honey Porter	500 500	Glass	Palais Imports Palais Imports	Marine Stores Ltd
t Peters IPA	500	Glass	Palais Imports Palais Imports	Marine Stores Ltd
t Peters Organic Best Bitter	500	Glass	Palais Imports	Marine Stores Ltd
t Peters Ruby Red Ale	500	Glass	Palais Imports	Marine Stores Ltd
St Peters Suffolk Gold	500	Glass	Palais Imports	Marine Stores Ltd
Juur & Vlam	750	Glass	Palais Imports	Marine Stores Ltd
Weihenstephan Festbier	500	Glass	Palais Imports	Marine Stores Ltd
Weihenstephan Hefe Alcohol Free	500	Glass	Palais Imports	Marine Stores Ltd
Weltenburger Asam Bock	500	Glass	Palais Imports	Marine Stores Ltd
Weltenburger Barock Dunkel	500	Glass	Palais Imports	Marine Stores Ltd
Weltenburger Pilsner	330	Glass	Palais Imports	Marine Stores Ltd
sland Pure Kangaroo Island Rainwater	600	PET	Purest Kangaroo Island Rainwater	
Vodka Infused Rush Citrus 4.0%	275	Glass	Vok Beverages Pty Ltd	Statewide Recyclin

#### **ENVIRONMENT PROTECTION ACT 1993**

#### Revocation of Approval of Category B Containers

- I, ANDREA KAYE WOODS, Delegate of the Environment Protection Authority ('the Authority'), pursuant to section 68 of the Environment Protection Act 1993 (SA) ('the Act') hereby revoke the approvals of the classes of Category B Containers sold in South Australia as identified by reference to the following matters, which are described in the first 4 columns of Schedule 1 of this Notice:
  - (a) the product which each class of containers shall contain;
  - (b) the size of the containers;
  - (c) the type of containers; and
  - (d) the name of the holders of these approvals.

These approvals are revoked as the Authority is satisfied that the waste management arrangement between the approval holder and the party named in column 5 of Schedule 1 of this Notice has been cancelled.

#### SCHEDULE 1

Column 1 Column 2		Column 3	Column 4	Column 5	
Product Name	Container Size (mL)	Container Type	Approval Holder	Collection Arrangements	
Ambo Natural Sparkling Mineral Water	330	Glass	Abyssinia Restaurant	Statewide Recycling	
Bati Beer	330	Glass	Abyssinia Restaurant	Statewide Recycling	
Castel Beer	330	Glass	Abyssinia Restaurant	Statewide Recycling	
Dashen Beer	330	Glass	Abyssinia Restaurant	Statewide Recycling	
Hakim Stout	330	Glass	Abyssinia Restaurant	Statewide Recycling	
Harar Beer	330	Glass	Abyssinia Restaurant	Statewide Recycling	
Harar Sofi Malt Drink Alcohol Free	330	Glass	Abyssinia Restaurant	Statewide Recycling	
St George Premium Lager Beer	330	Glass	Abyssinia Restaurant	Statewide Recycling	
1751 Vodka Lemon Twist	330	Glass	Copack Beverage a Limited Partnership	Flagcan Distributors	
Bourbon Blonde	275	Glass	Copack Beverage a Limited Partnership	Flagcan Distributors	
Bourbon Blonde Low Carb & Cola	330	Can—Aluminium	Copack Beverage a Limited Partnership	Flagcan Distributors	
Club Raro Citrus Ice Flavoured Ouzo	275	Glass	Copack Beverage a Limited Partnership	Flagcan Distributors	
Club Raro Pineapple Flavoured Ouzo	275	Glass	Copack Beverage a Limited Partnership	Flagcan Distributors	
Club Raro Raspberry Flavoured Ouzo	275	Glass	Copack Beverage a Limited Partnership	Flagcan Distributors	
Dragon Vodka Sensation 5%	275	Glass	Copack Beverage a Limited Partnership	Flagcan Distributors	
Kentucky State Bourbon & Cola 5%	330	Glass	Copack Beverage a Limited Partnership	Flagcan Distributors	
Kentucky State Bourbon & Cola 8%	330	Glass	Copack Beverage a Limited Partnership	Flagcan Distributors	
Lone Piper Scotch Whisky & Cola 4.2%	330	Can—Aluminium	Copack Beverage a Limited Partnership	Flagcan Distributors	
Lone Piper Scotch Whisky & Cola 8%	330	Can—Aluminium	Copack Beverage a Limited Partnership	Flagcan Distributors	
Q12 Sugar Free Water Berry	500	PET	Copack Beverage a Limited Partnership	Flagcan Distributors	
Q12 Sugar Free Water Berry	300	Can—Aluminium	Copack Beverage a Limited Partnership	Flagcan Distributors	
Q12 Sugar Free Water Orange	300	Can—Aluminium	Copack Beverage a Limited Partnership	Flagcan Distributors	
Q12 Sugar Free Water Orange	500	PET	Copack Beverage a Limited Partnership	Flagcan Distributors	
Q12 Sugar Free Water Tropical	300	Can—Aluminium	Copack Beverage a Limited Partnership	Flagcan Distributors	
Q12 Sugar Free Water Tropical	500	PET	Copack Beverage a Limited Partnership	Flagcan Distributors	
Samuel Baker Kentucky Straight Bourbon Whiskey & Cola 8%	330	Can—Aluminium	Copack Beverage a Limited Partnership	Flagcan Distributors	
Samuel Baker Kentucky Straight Bourbon Whisky & Cola 4.2%	330	Can—Aluminium	Copack Beverage a Limited Partnership	Flagcan Distributors	
Top Gear Energy Drink	300	Can—Aluminium	Copack Beverage a Limited Partnership	Flagcan Distributors	
TopGear Energy Drink	500	Can—Aluminium	Copack Beverage a Limited Partnership	Flagcan Distributors	
Tropix Blackcurrent Sugar Free 5%	275	Glass	Copack Beverage a Limited Partnership	Flagcan Distributors	

Column 1	Column 2	Column 3	Column 4	Column 5
Product Name	Container Size (mL)	Container Type	Approval Holder	Collection Arrangements
Tropix Blue Lagoon 5%	275	Glass	Copack Beverage a Limited Partnership	Flagcan Distributors
Tropix Creaming Soda & Citrus 5%	275	Glass	Copack Beverage a Limited Partnership	Flagcan Distributors
Tropix Peaches & Cream 5%	275	Glass	Copack Beverage a Limited Partnership	Flagcan Distributors
Tropix Pure Ice 5%	330	Can—Aluminium	Copack Beverage a Limited Partnership	Flagcan Distributors
Tropix Strawberry Cream 5%	275	Glass	Copack Beverage a Limited Partnership	Flagcan Distributors
Tropix Sugar Free Lemon & Lime 5%	275	Glass	Copack Beverage a Limited Partnership	Flagcan Distributors
Tropix Sugar Free Raspberry 5%	275	Glass	Copack Beverage a Limited Partnership	Flagcan Distributors
Tropix Vodka Guava Boost 5%	275	Glass	Copack Beverage a Limited Partnership	Flagcan Distributors
Tropix Vodka Lemon & Lime Twist 5%	275	Glass	Copack Beverage a Limited Partnership	Flagcan Distributors
Tropix Vodka Lemon Twist 5%	275	Glass	Copack Beverage a Limited Partnership	Flagcan Distributors
Tropix Vodka Lime Splice 5%	275	Glass	Copack Beverage a Limited Partnership	Flagcan Distributors
Tropix Vodka Pineapple Crush 5%	275	Glass	Copack Beverage a Limited Partnership	Flagcan Distributors
Tropix Vodka Pure Ice 5% Low Carb	275	Glass	Copack Beverage a Limited Partnership	Flagcan Distributors
Tropix Vodka Raspberry Rush 5%	275	Glass	Copack Beverage a Limited Partnership	Flagcan Distributors
Amp d Vodka Guarana Soda 9%	250	Can-Aluminium	Copack Properties Pty Ltd	Flagcan Distributors
Australias Choice Cola	375	Can-Aluminium	Copack Properties Pty Ltd	Flagcan Distributors
Australias Choice Diet Cola	375	Can—Aluminium	Copack Properties Pty Ltd	Flagcan Distributors
Australias Choice Lemon	375	Can—Aluminium	Copack Properties Pty Ltd	Flagcan Distributors
Australias Choice Lemonade	375	Can—Aluminium	Copack Properties Pty Ltd	Flagcan Distributors
Australias Choice Orange	375	Can—Aluminium	Copack Properties Pty Ltd	Flagcan Distributors
Kentucky State Bourbon & Cola 5%	440	Can—Aluminium	Copack Properties Pty Ltd	Flagcan Distributors
Kentucky State Bourbon & Cola 8%	440	Can—Aluminium	Copack Properties Pty Ltd	Flagcan Distributors
UP Vodka + Guarana + Soda %5	250	Can—Aluminium	Copack Properties Pty Ltd	Flagcan Distributors
Ya Bom Herbal Liqueur & Energy 7%	250	Can—Aluminium	Copack Properties Pty Ltd	Flagcan Distributors
Youll Love Coles Cola	375	Can—Aluminium	Copack Properties Pty Ltd	Flagcan Distributors
Youll Love Coles Diet Cola	375	Can—Aluminium	Copack Properties Pty Ltd	Flagcan Distributors
Youll Love Coles Lemon Soft Drink	375	Can—Aluminium	Copack Properties Pty Ltd	Flagcan Distributors
Youll Love Coles Lemonade Soft Drink	375	Can—Aluminium	Copack Properties Pty Ltd	Flagcan Distributors
Youll Love Coles Orange Soft Drink	375	Can—Aluminium	Copack Properties Pty Ltd	Flagcan Distributors
Youll Love Coles Zu Energy Ballistic	250	Can—Aluminium	Copack Properties Pty Ltd	Flagcan Distributors
Youll Love Coles Zu Energy Sublime	250	Can—Aluminium	Copack Properties Pty Ltd	Flagcan Distributors
Red Eye Energy Drink	330	Glass	Rawson Gem Pty Ltd	Statewide Recycling

#### HEALTH CARE ACT 2008

#### NOTICE BY THE MINISTER

Declaration of Authorised Quality Improvement Activity Under Section 64

TAKE notice that I, John Hill, Minister for Health, pursuant to section 64 (1) (a) (i) do hereby:

DECLARE the Activities described in the Schedule to this declaration to be authorised quality improvement activities to which Part 7 of the Act applies,

being satisfied that:

- (a) the performance of the activities within the ambit of the declaration and the functions or activities of the person or group of persons within the ambit of the declaration, would be facilitated by the making of the declaration; and
- (b) that the making of the declaration is in the public interest.

Dated 23 December 2010.

JOHN HILL, Minister for Health

#### SCHEDULE

Declaration of Authorised Quality Improvement Activity Under Section 64

Activity

Review and Analysis Phase of the Incident Management Module in the Safety Learning System.

#### FISHERIES MANAGEMENT ACT 2007: SECTION 115

TAKE notice that pursuant to section 115 of the Fisheries Management Act 2007, Andrew Fox of Dangerous Reef Pty Ltd, 73 Ninth Avenue, Joslin, S.A. 5070, (the 'exemption holders') are exempt from section 71 (2) of the Fisheries Management Act 2007 and Regulation 23 of the Fisheries Management (General) Regulations 2007, but only insofar as the exemption holders shall not be guilty of an offence when using blood, bone, meat, offal or skin of an animal as berley to attract White Sharks (*Carcharodon carcharias*) for the purpose of cage viewing in the waters described in Schedule 1 (the 'exempted activity'), subject to the conditions specified in Schedule 2, from 1 February 2011 until 31 January 2012, or unless this exemption is varied or revoked.

#### SCHEDULE 1

The waters of the Neptune Island Conservation Park.

#### SCHEDULE 2

- 1. The exemption holders or a nominated agent listed below must be on board the boat from which the exempted activity is undertaken. The nominated agents of the exemption holder are Jennifer Taylor, Peter Figl, Rodney Fox, Rachael Robbins, Ian Paterson and Aaron Whittle.
- 2. All passengers when receiving their instructions at their initial briefing must be provided with a 'Notice to Passengers' letter (attached).
- 3. All berley used while conducting the exempted activity must consist of fish based products only. All berley (other than fish oil) must be stored below a maximum temperature of 4 degrees Celsius.
- 4. The exemption holders or their agents must take all measures to avoid any berley or fish oil from being dispersed near or over the submerged viewing cages while divers are in the cage.
- 5. The exemption holders or their agents must not deliberately goad, provoke or encourage a White Shark in an attempt to change its normal behaviour by undertaking the exempted activity (including deliberately attempting to have the White Shark jump out of the water), and must not permit any person to touch a White Shark, unless this activity is required for research purposes.

- 6. When using bait as an attractant for the shark, the bait must be attached to a length of rope by natural fibre twine of no less than 30 cm in length.
- 7. The exemption holders or their agents must not intentionally feed sharks or reward sharks with food.
- 8. The exemption holders must notify PIRSA Fishwatch on 1800 065 522 at least 2 hours prior to conducting the exempted activity and answer a series of questions about the exempted activity. The exemption holders will need to have a copy of the exemption at the time of making the call, and be able to provide information about the area and time of the exempted activity, the vehicles and boats involved, the number of agents undertaking the exempted activity and other related questions. Your Exemption No. 9902419.
- 9. The exemption holders or their agents must allow an officer of the Department of Environment and Natural Resources (DENR), a PIRSA Fisheries Officer or another nominated person to be present on board the boat during the exempted activity if requested by the Executive Director, Fisheries and Aquaculture, subject to the availability of space.
- 10. The exemption holders or their agents must comply with all instructions (including ceasing to berley if so instructed) given by an officer from DENR or a PIRSA Fisheries Officer.
- 11. While engaged in the exempted activity, a pennant (approved by DENR) must be flown from the boat so as to be clearly visible.
- 12. The exemption holders must maintain a log for the period that this exemption notice is valid which includes the following information in relation to each trip on which the exempted activity is undertaken:
  - date and location;
  - · number of passengers;
  - number of hours berleying;
  - · number of sharks observed; and
  - any other relevant observations or comments.

A copy of the log must be provided to the Port Lincoln office of DENR within 14 days of the end of each calendar month.

- 13. While engaged in the exempted activity the exemption holders or their agents must have in their possession a copy of this notice and produce a copy of the notice if required by a PIRSA Fisheries Officer.
- 14. The exemption holders or their agents must not contravene or fail to comply with the Fisheries Management Act 2007, or any Regulations made under the Act, except where specifically exempted by this notice.

#### INFORMATION FOR PASSENGERS

White Shark Cage Viewing In South Australia

Underwater cage viewing of White Sharks is a unique and special experience.

A limited number of operators are granted special permission by the South Australian Government to conduct White Shark cage viewing tours in our coastal waters.

Operators are committed to conducting tours in a manner that ensures the maintenance of public safety and the conservation of our valuable marine species and environment. They also provide valuable assistance with research into White Sharks.

White Sharks are classified internationally as a threatened species and are protected under both State and Commonwealth law in Australia. Operators and tourists alike are legally obliged to not harm or interfere with White Sharks in any way.

Berleying to attract White Sharks is prohibited in South Australian waters. White Shark cage viewing operators have been provided an exemption to attract sharks by berleying or chumming under controlled situations.

Permission to berley has only been granted for the remote waters of the Neptune Islands Conservation Park, an area of environmental significance. Operators are not permitted to berley and conduct their cage viewing operations in other areas, such as popular swimming and fishing areas and significant sea lion colonies.

Tour operators will undoubtedly go to great lengths to provide you with the best possible experience and photographic opportunities while viewing White Sharks. However, in doing so, they must also ensure that they act responsibly and according to Government guidelines. Operators will take care at all times not to cause injury or unnecessary stress to sharks by goading or provoking the sharks to encourage abnormal behaviour, to lure sharks out of the water in pursuit of any bait, towed decoys or attractants.

A concern about the cage diving activities is that through berleying and baiting activities, the sharks learn to associate humans and boats with food. Preliminary research conducted into White Shark behaviour suggests that they could possibly be conditioned to associate objects with food but the likelihood of conditioning occurring depends on a complex interplay of factors.

Operating protocols have been developed to minimise the potential for sharks learning to associate humans and boats with food. These are provided in Schedule 2 of the attached Ministerial exemption approved for the operator.

If you believe that White Shark cage viewing operators are not abiding by these conditions, you should report this by phoning PIRSA Fishwatch on 1800 065 522 or the Executive Director Fisheries and Aquaculture on (08) 8226 3994.

Dated 1 February 2011.

PROFESSOR MEHDI DOROUDI, Executive Director, Fisheries and Aquaculture

#### FISHERIES MANAGEMENT ACT 2007: SECTION 115

TAKE notice that pursuant to section 115 of the Fisheries Management Act 2007, Andrew N. Wright of Calypso Star Charters Pty Ltd, Unit 3, 10 South Quay Boulevard, Port Lincoln, S.A. 5606 (the 'exemption holder') is exempt from section 71 (2) of the Fisheries Management Act 2007 and Regulation 23 of the Fisheries Management (General) Regulations 2007, but only insofar as the exemption holder shall not be guilty of an offence when using blood, bone, meat, offal or skin of an animal as berley to attract White Sharks (*Carcharodon carcharias*) for the purpose of cage viewing in the waters described in Schedule 1 (the 'exempted activity'), subject to the conditions specified in Schedule 2, from 1 February 2011 until 31 January 2012, or unless this exemption is varied or revoked.

#### SCHEDULE 1

The waters of the Neptune Island Conservation Park.

#### SCHEDULE 2

- 1. The exemption holder or the nominated agents listed below must be on board the boat from which the exempted activity is undertaken. The nominated agents of the exemption holder are John Oliver, Simon R. James and Rolf D. Czabayski.
- 2. All passengers when receiving their instructions at their initial briefing must be provided with a 'Notice to Passengers' letter (attached).
- 3. All berley used while conducting the exempted activity must consist of fish based products only. All berley (other than fish oil) must be stored below a maximum temperature of 4 degrees Calsins
- 4. The exemption holder or his agents must take all measures to avoid any berley or fish oil from being dispersed near or over the submerged viewing cages while divers are in the cage.
- 5. The exemption holders or their agents must not deliberately goad, provoke or encourage a White Shark in an attempt to change its normal behaviour by undertaking the exempted activity (including deliberately attempting to have the White Shark jump out of the water), and must not permit any person to touch a White Shark, unless this activity is required for research purposes.

- 6. When using bait as an attractant for the shark, the bait must be attached to a length of rope by natural fibre twine of no less than 30cm in length.
- 7. The exemption holder or his agents must not intentionally feed sharks or reward sharks with food.
- 8. The exemption holder must notify PIRSA Fishwatch on 1800 065 522 at least two hours prior to conducting the exempted activity and answer a series of questions about the exempted activity. The exemption holder will need to have a copy of the exemption at the time of making the call, and be able to provide information about the area and time of the exempted activity, the vehicles and boats involved, the number of agents undertaking the exempted activity and other related questions. Exemption No. 9902416.
- 9. The exemption holder or his agents must allow an officer of the Department for Environment and Natural Resources (DENR), a PIRSA Fisheries Officer or another nominated person to be present on board the boat during the exempted activity if requested by the Executive Director Fisheries and Aquaculture, subject to the availability of space.
- 10. The exemption holder or his agents must comply with all instructions (including ceasing to berley if so instructed) given by an officer from DENR or a PIRSA Fisheries Officer.
- 11. While engaged in the exempted activity, a pennant (approved by DENR) must be flown from the boat so as to be clearly visible.
- 12. The exemption holder must maintain a log for the period that this exemption notice is valid which includes the following information in relation to each trip on which the exempted activity is undertaken:
  - Date and location;
  - · number of passengers;
  - number of hours berleying;
  - number of sharks observed; and
  - · any other relevant observations or comments.

A copy of the log must be provided to the Port Lincoln office of DENR within 14 days of the end of each calendar month.

- 13. While engaged in the exempted activity the exemption holder or his agents must have in their possession a copy of this notice and produce a copy of the notice if required by a PIRSA Fisheries Officer.
- 14. The exemption holder or his agents must not contravene or fail to comply with the Fisheries Management Act 2007, or any regulations made under the Act, except where specifically exempted by this notice.

#### INFORMATION FOR PASSENGERS

White Shark Cage Viewing in South Australia

Underwater cage viewing of White Sharks is a unique and special experience.

A limited number of operators are granted special permission by the South Australian Government to conduct White Shark cage viewing tours in our coastal waters.

Operators are committed to conducting tours in a manner that ensures the maintenance of public safety and the conservation of our valuable marine species and environment. They also provide valuable assistance with research into White Sharks.

White Sharks are classified internationally as a threatened species and are protected under both State and Commonwealth law in Australia. Operators and tourists alike are legally obliged to not harm or interfere with White Sharks in any way.

Berleying to attract White Sharks is prohibited in South Australian waters. White Shark cage viewing operators have been provided an exemption to attract sharks by berleying or chumming under controlled situations.

Permission to berley has only been granted for the remote waters of the Neptune Islands Conservation Park, an area of environmental significance. Operators are not permitted to berley and conduct their cage viewing operations in other areas, such as popular swimming and fishing areas and significant sea lion colonies.

Tour operators will undoubtedly go to great lengths to provide you with the best possible experience and photographic opportunities while viewing White Sharks. However, in doing so, they must also ensure that they act responsibly and according to Government guidelines. Operators will take care at all times not to cause injury or unnecessary stress to sharks by goading or provoking the sharks to encourage abnormal behaviour, to lure sharks out of the water in pursuit of any bait, towed decoys or attractants.

A concern about the cage diving activities is that through berleying and baiting activities, the sharks learn to associate humans and boats with food. Preliminary research conducted into White Shark behaviour suggests that they could possibly be conditioned to associate objects with food but the likelihood of conditioning occurring depends on a complex interplay of factors.

Operating protocols have been developed to minimise the potential for sharks learning to associate humans and boats with food. These are provided in Schedule 2 of the attached Ministerial exemption approved for the operator.

If you believe that White Shark cage viewing operators are not abiding by these conditions, you should report this by phoning PIRSA Fishwatch on 1800 065 522 or the Executive Director Fisheries and Aquaculture on (08) 8226 3994.

Dated 1 February 2010.

Mapsheet

PROFESSOR MEHDI DOROUDI, Executive Director Fisheries and Aquaculture

Feature

#### GEOGRAPHICAL NAMES ACT, 1991

Notice of Declaration of Names of Places

NOTICE is hereby given pursuant to section 11A of the Geographical Names Act 1991, that the names of those places set out in The Schedule hereunder shall be the geographical names of those places. Precise locations for the features can be obtained from the South Australian Government Gazette at <a href="https://www.placenames.sa.gov.au">www.placenames.sa.gov.au</a> or by contacting the Geographical Name Unit, DTEI on (08) 8204 8539.

#### THE SCHEDULE

1:50 000 Mapsheet 5627-4 and Pt 1 (Noarlunga)	Karkungga (dual name with Ochre Point) Ngangkiparri (dual name with
1:50 000 Mapsheet 6527-2 (Yankalilla)	Onkaparinga River) The Washpool/ Wangkondanangko (swamp)
1:50 000 Mapsheet 6628-3 (Adelaide)	Warriparri (dual name with Sturt River) Willawilla (dual name with Brown Hill Creek)
1:50 000 Mapsheet 6628-4 (Encounter)	Encounter Bay (bay)
1:50 000 Mapsheet 6736-1 (Balcanoona)	Moro Flat/Urdlurunha Vitana (dual naming)
	Vardna-wartathinha (hill)
1:50 000 Mapsheet 6736-2 (Arrowie)	Marlawadinha Inbiri (dual named with Mount Chambers Gorge)
1:50 000 Mapsheet 6736-3 (Wertaloona)	Buffalo Rock/Yakumburunha Wearing Hills/Widinha Vambata Marlawadinha Vambata (mount)
1:50 000 Mapsheet 6736-4 (Nepabunna)	Irrakanha Awi (dual name with The John Waterholes). Irrakanha Vambata (dual name
	with Erragoona Hill)
	Hawker Range/Murdlu Udnanha
	Vambata (dual naming) Nanggarranha (dual name with
	Mount McKinlay Bluff)
	Ukapudunha (waterhole)
	Warruyapanha (dual name with
	Balcanoona Tableland)
	Yadgindanha (dual name with Mount McKinlay Springs)
1:50 000 Mapsheet 6635-3 (Oraparinna)	Mount Barbara (Dual named with Adun)
1:250 000 Mapsheet SG 53-16 (Noolyeana)	Rat Hole Waterhole/ Kannakaninna

1:250 000 Mapsheet SI 53-11 Buffalo Reef (Lincoln)

NOTE: Words shown in parentheses are not part of the name.

Certified that the above names have been examined in line with the policies of the Geographical Names Unit and that they comply with section 11A of the Geographical Names Act 1991.

Dated 24 January 2011.

P. M. KENTISH, Surveyor-General, Department for Transport, Energy and Infrastructure

DTEI.2009/29925/01

#### GEOGRAPHICAL NAMES ACT 1991

#### CORRIGENDA

Notice of Declaration of Names of Places

LISTED below are a series of names incorrectly declared as geographical place names under the Act in various *Government Gazettes*. This corrigenda corrects the spellings of these place names as shown.

In *Government Gazette* of 27 October 2010, page 2025 under subheading 1:250 000 Mapsheet SG 52-12 (Woodroffe):

Declared in Error	Correct Spelling
Awurunyunya (Rockhole)	Awurungunya (rockhole)
Tjatinya (hill)	Tjartinya (hill)

In *Government Gazette* of 24 October 1996, page 1419 under subheading 1:50 000 Mapsheet 6531-3 'Crystal Brook':

Declared in Error	Correct Spelling
Mercowie (locality)	Mercowie (creek)

In Government Gazette of 28 July 1994, page 186 under subheading 1:50 000 Mapsheet 6338-1 'Bopeechee':

Declared in Error	Correct Spelling
Old Woman Spring	Old Woman Springs

In Government Gazette of 9 July 1998, page 68 under subheading 1:50 000 Mapsheet 6628-1 'Barossa':

Declared in Error	Correct Spelling
Lyndoch Valley/Putpa	Lyndoch Valley/Putpayerta

Dated 24 January 2011.

P. M. KENTISH, Surveyor-General

DTEI.2009/29925/01

#### GEOGRAPHICAL NAMES ACT, 1991

Notice to Rescind Names of Features

NOTICE is hereby given pursuant to the provisions of the above Act that I, Peter Maclaren Kentish, Surveyor-General and Delegate appointed by Patrick Conlon, Minister for Infrastructure, Minister of the Crown to whom the administration of the Geographical Names Act 1991 is committed do hereby rescind the following names:

**SHOAL REEF** for that feature located on the 1:250 000 Mapsheet Lincoln (SI-53-11) at Latitude  $-34^{\circ}49'02''$  and Longitude  $135^{\circ}22'04''$ . The reef is generally known as **STUART REEF**.

**WATERHOLE CREEK** for that feature located on the 1:50 000 Mapsheet Onkaparinga (6628-2) at latitude -34°58'48" and longitude 138°9'04" The creek is generally known as Big Waterhole Creek.

**RUWARUNG SPRING** for that feature located on the 1:50 000 Mapsheet Yankalilla (6527-2) at latitude -35°18′56″ and Longitude 138°26′57″. The spring is generally known as **WIRRUWARRUNGGA**.

Dated 25 January 2011.

P. M. KENTISH, Surveyor-General

#### HOUSING IMPROVEMENT ACT 1940

WHEREAS by notice published in the *Government Gazette* on the dates mentioned in the following table the South Australian Housing Trust Board Delegate did declare the houses described in the said table to be substandard for the purposes of Part 7 of the Housing Improvement Act 1940, the South Australian Housing Trust Board Delegate in the exercise of the powers conferred by the said Part, does hereby fix as the maximum rental per week which shall be payable subject to section 55 of the Residential Tenancies Act 1995, in respect of each house described in the following table the amount shown in the said table opposite the description of such house and this notice shall come into force on the date of this publication in the *Gazette*.

Address of House	Allotment, Section, etc.	<u>Certificate</u> Volume	of Title Folio	Date and page of Government Gazette in which notice declaring house to be substandard published	Maximum rental per week payable in respect of each house \$
16 Downer Road, Kadina (also known as Wallaroo Mines)	Section 1571, Hundred of Wallaroo in the area named Wallaroo Mines	5784	757	23.12.10, page 5766	150.00
37 Patapinda Road, Old Noarlunga	Allotment 91 in Filed Plan 164703 and 166882, Hundred of Noarlunga	5310 5309	2 874	2.3.06, page 766	275.00
165 Piper Street, Wallaroo Mines (also known as Kadina)	Section 2446, Hundred 21100, Hundred of Wallaroo	5464	756	31.7.92, page 759	135.00
35 Rosewarne Crescent, Davoren Park	Allotment 162 in Deposited Plan 7522, Hundred of Munno Para	5595	471	9.12.10, page 5560	138.00
8 Stone Street, Woodville North	Allotment 33 in Filed Plan 115645, Hundred of Yatala	5365	49	11.11.10, page 5281	177.00
23 Streeters Road, North Plympton	Allotment 76 in Deposited Plan 3203, Hundred of Adelaide	5639	852	11.11.10, page 5281	210.00
60-62 St Vincent Street, Port Adelaide	Allotment 133 in Filed Plan 3470, Hundred of Port Adelaide	5474	216	9.12.10, page 5560	122.00
12 Young Street, Wallaroo	Allotment 10 in Deposited Plan 39852, Hundred of Wallaroo	5198	94	25.10.90, page 1313	140.00

Dated at Adelaide, 3 February 2011.

Dated at Adelaide, 3 February 2011.

D. HUXLEY, Director, Corporate Services, Housing SA

D. HUXLEY, Director, Corporate Services, Housing SA

#### HOUSING IMPROVEMENT ACT 1940

NOTICE is hereby given that the South Australian Housing Trust Board Delegate in the exercise of the powers conferred by the Housing Improvement Act 1940, does hereby declare the houses described in the table hereunder to be substandard for the purposes of Part 7 of the Housing Improvement Act 1940.

No. of House and Street	Locality	Allotment, Section, etc.	Certificate Volume	of Title Folio
32 Greenwood Crescent,	Smithfield Plains	Allotment 151 in Deposited Plan 7868, Hundred of Munno Para	5585	629
27 Sandison Terrace,	Glenelg North	Allotment 11 in Deposited Plan 2938, Hundred of Noarlunga	5192	228
Dated at Adelaide, 3 February 2011.		D. HUXLEY, Director, Corporat	e Services, H	Iousing SA

#### HOUSING IMPROVEMENT ACT 1940

WHEREAS by notice published in the *Government Gazette* on the dates mentioned in the following table, the South Australian Housing Trust Board Delegate did declare the houses described in the following table to be substandard for the purposes of Part 7 of the Housing Improvement Act 1940, and whereas the South Australian Housing Trust Board Delegate is satisfied that each of the houses described hereunder has ceased to be substandard, notice is hereby given that, in exercise of the powers conferred by the said Part, the South Australian Housing Trust does hereby revoke the said declaration in respect of each house.

Address of House	Allotment, Section, etc.	<u>Certificate</u> Volume	of Title Folio	Date and page of Government Gazette in which notice declaring house to be substandard published
62 Ashton Road, Davoren Park	Allotment 831 in Deposited Plan 7711, Hundred of Munno Para	5587	656	14.10.10, page 5073
3 East Terrace, Kensington Gardens	Allotment 85 in Filed Plan 140146, Hundred of Adelaide	5825	862	28.10.99, page 2107
123 Jeffcott Street, North Adelaide	Allotment 798 in Filed Plan 183260, Hundred of Yatala	6057	487	26.4.07, page 1226

#### LIQUOR LICENSING ACT 1997

#### Notice of Application

NOTICE is hereby given, pursuant to section 52 (2) (b) of the Liquor Licensing Act 1997, that Jed Thomas Richards and Andrew Llywelyn Davies, Level 2, 151 Pirie Street, Adelaide, S.A. 5000 have applied to the Licensing Authority for a Direct Sales Licence in respect of the business to be known as Jed Thomas Richards and Andrew Llywelyn Davies.

The application has been set down for hearing on 3 March 2011 at 10 a.m.

Any person may object to the application by lodging a notice of objection in the prescribed form with the Liquor and Gambling Commissioner and serving a copy of the notice on the applicants at the applicants' address, at least seven days before the hearing date (viz: 24 February 2011).

The applicants' address for service is c/o Jed Thomas Richards, Level 2, 151 Pirie Street, Adelaide, S.A. 5000.

The application and certain documents and material (including Plans) relevant to the application may be inspected without fee at a place and during a period specified by the Liquor and Gambling Commissioner, 9th Floor, East Wing, 50 Grenfell Street, Adelaide, S.A. 5000. Telephone 8226 8410, Facsimile: 8226 8512. Email: olgc@agd.sa.gov.au.

Dated 31 January 2011.

Applicants

#### LIQUOR LICENSING ACT 1997

#### Notice of Application

NOTICE is hereby given, pursuant to section 52 (2) (b) of the Liquor Licensing Act 1997, that Bishop & Newell Pty Ltd has applied to the Licensing Authority for a Special Circumstances Licence in respect of premises situated at 34 Torrey Road, Flagstaff Hill, S.A. 5159 and known as Instyle Catering.

The application has been set down for hearing on 8 March 2011 at 9 a.m.

#### Conditions

The following licence conditions are sought:

- To sell liquor on the licensed premises for consumption at a place other than the licensed premises only at pre-booked functions with or ancillary to a meal.
- No patrons or customers to be served at 34 Torrey Road, Flagstaff Hill, S.A. 5159.
- Pre-booked functions will not exceed 5 hours.
- To sell and supply liquor for consumption at pre-booked functions during the following days and times:

Monday to Saturday: 5 a.m. to midnight;

Sunday: 11 a.m. to 8 p.m.

Any person may object to the application by lodging a notice of objection in the prescribed form with the Liquor and Gambling Commissioner and serving a copy of the notice on the applicant at the applicant's address, at least seven days before the hearing date (viz. 1 March 2011).

The applicant's address for service is c/o Adam Bishop, 34 Torrey Road, Flagstaff Hill, S.A. 5159.

The application and certain documents and material (including Plans) relevant to the application may be inspected without fee at a place and during a period specified by the Liquor and Gambling Commissioner, 9th Floor, East Wing, 50 Grenfell Street, Adelaide, S.A. 5000. Telephone 8226 8410, Facsimile: 8226 8512. Email: olge@agd.sa.gov.au.

Dated 31 January 2011.

Applicant

#### LIQUOR LICENSING ACT 1997 Notice of Application

NOTICE is hereby given, pursuant to section 52 (2) (b) of the Liquor Licensing Act 1997, that W & L Paradise Pty Ltd has applied to the Licensing Authority for a Producer's Licence in respect of premises situated at 3 Clement Drive, Morphett Vale, S.A. 5162 and to be known as Renmark Vineyards.

The application has been set down for hearing on 7 March 2011 at  $11\ a.m.$ 

Any person may object to the application by lodging a notice of objection in the prescribed form with the Liquor and Gambling Commissioner and serving a copy of the notice on the applicant at the applicant's address, at least seven days before the hearing date (viz: 28 February 2011).

The applicant's address for service is c/o Peng Wang, P.O. Box 534, Glenside, S.A. 5065.

The application and certain documents and material (including Plans) relevant to the application may be inspected without fee at a place and during a period specified by the Liquor and Gambling Commissioner, 9th Floor, East Wing, 50 Grenfell Street, Adelaide, S.A. 5000. Telephone 8226 8410, Facsimile: 8226 8512. Email: olgc@agd.sa.gov.au.

Dated 31 January 2011.

Applicant

#### LIQUOR LICENSING ACT 1997

Notice of Application

NOTICE is hereby given, pursuant to section 52 (2) (b) of the Liquor Licensing Act 1997, that Woodville South Sports Club Inc. has applied to the Licensing Authority for Alterations and Redefinition, variation to Entertainment Consent, Extended Trading Authorisation and variation to Conditions in respect of premises situated at 108 Ledger Road, Woodville South, S.A. 5011 and known as Woodville South Sports Club.

The application has been set down for hearing on 3 March 2011 at  $9.30 \ \mathrm{a.m.}$ 

#### Conditions

The following licence conditions are sought:

- Alterations and Redefintion to include extensions to existing Club Rooms as per plans lodged.
- Variation to the current Entertainment Consent to include the abovementioned extensions.
- Extended Trading Authorisation is sought for all internal areas as per plans lodged and for the following days and times:

Friday and Saturday: Midnight to 1 a.m. the following day.

 Variation to licence conditions relating to Area 2 (Outdoor Area) from:

The hours of operation for Area 2 shall be:

Monday to Sunday: 11 a.m. to 8 p.m.

To:

The hours of operation for Area 2 shall be:

Monday to Thursday: 11 a.m. to 10 p.m.

Friday and Saturday: 11 a.m. to Midnight.

Any person may object to the application by lodging a notice of objection in the prescribed form with the Liquor and Gambling Commissioner and serving a copy of the notice on the applicant at the applicant's address, at least seven days before the hearing date (viz: 24 February 2011).

The applicant's address for service is c/o Brenton Durham, P.O. Box 1033, Flinders Park, S.A. 5023.

The application and certain documents and material (including Plans) relevant to the application may be inspected without fee at a place and during a period specified by the Liquor and Gambling Commissioner, 9th Floor, East Wing, 50 Grenfell Street, Adelaide, S.A. 5000. Telephone 8226 8410, Facsimile: 8226 8512. Email: olgc@agd.sa.gov.au.

Dated 31 January 2011.

Applicant

#### LIQUOR LICENSING ACT 1997

Notice of Application

NOTICE is hereby given, pursuant to section 52 (2) (b) of the Liquor Licensing Act 1997, that Java Lifestyle Coffee & Tea Pty Ltd has applied to the Licensing Authority for the transfer of a Restaurant Licence in respect of premises situated at Shop 3, corner Gorge and Newton Roads, Campbelltown, S.A. 5074 and known as Iron Chef Oriental Plus Café and to be known as Java Lifestyle Coffee & Tea.

The application has been set down for hearing on 2 March 2011 at 9 a.m.

Any person may object to the application by lodging a notice of objection in the prescribed form with the Liquor and Gambling Commissioner and serving a copy of the notice on the applicant at the applicant's address, at least seven days before the hearing date (viz: 23 February 2011).

The applicant's address for service is c/o Mellor Olsson Lawyers, Level 5, 80 King William Street, Adelaide, S.A. 5000 (Attention: Eli Davis-Ross).

The application and certain documents and material (including Plans) relevant to the application may be inspected without fee at a place and during a period specified by the Liquor and Gambling Commissioner, 9th Floor, East Wing, 50 Grenfell Street, Adelaide, S.A. 5000. Telephone 8226 8410, Facsimile: 8226 8512. Email: olgc@agd.sa.gov.au.

Dated 31 January 2011.

Applicant

#### LIQUOR LICENSING ACT 1997

Notice of Application

NOTICE is hereby given, pursuant to section 52 (2) (b) of the Liquor Licensing Act 1997, that Hans Groffen has applied to the Licensing Authority for a Producer's Licence in respect of premises situated at 206 Military Road, Brukunga, S.A. 5252 and to be known as Trapper Wines.

The application has been set down for hearing on 7 March 2011 at 10.30 a.m.

Any person may object to the application by lodging a notice of objection in the prescribed form with the Liquor and Gambling Commissioner and serving a copy of the notice on the applicant at the applicant's address, at least seven days before the hearing date (viz: 28 February 2011).

The applicant's address for service is c/o Hans Groffen, P.O. Box 375, Balhannah, S.A. 5242.

The application and certain documents and material (including Plans) relevant to the application may be inspected without fee at a place and during a period specified by the Liquor and Gambling Commissioner, 9th Floor, East Wing, 50 Grenfell Street, Adelaide, S.A. 5000. Telephone 8226 8410, Facsimile: 8226 8512. Email: olgc@agd.sa.gov.au.

Dated 28 January 2011.

Applicant

#### LIQUOR LICENSING ACT 1997

Notice of Application

NOTICE is hereby given, pursuant to section 52 (2) (b) of the Liquor Licensing Act 1997, that Arjhan Peter Arkan has applied to the Licensing Authority for the transfer of a Restaurant Licence in respect of premises situated at 3 Worman Street, Berri, S.A. 5343, known as Caffe Primo Berri and to be known as the Golden Elephant Indian Restaurant.

The application has been set down for hearing on 7 March 2011 at 10 a m

Any person may object to the application by lodging a notice of objection in the prescribed form with the Liquor and Gambling Commissioner and serving a copy of the notice on the applicant at the applicant's address, at least seven days before the hearing date (viz: 28 February 2011).

The applicant's address for service is c/o O'Brien Solicitors, 11 Riverview Drive, Berri, S.A. 5343 (Attention: Timothy O'Brien).

The application and certain documents and material (including Plans) relevant to the application may be inspected without fee at a place and during a period specified by the Liquor and Gambling Commissioner, 9th Floor, East Wing, 50 Grenfell Street, Adelaide, S.A. 5000. Telephone 8226 8410, Facsimile: 8226 8512. Email: olgc@agd.sa.gov.au.

Dated 28 January 2011.

Applicant

#### LIQUOR LICENSING ACT 1997

Notice of Application

NOTICE is hereby given, pursuant to section 52 (2) (b) of the Liquor Licensing Act 1997, that Stables Inn Hahndorf Pty Ltd as trustee for Stables Inn Unit Trust has applied to the Licensing Authority for the transfer of a Residential Licence in respect of premises situated at 74 Main Street, Hahndorf, S.A. 5245 and known as Hahndorf Motel & Restaurant.

The application has been set down for hearing on Tuesday, 1 March 2011 at 9.30 a.m..

Any person may object to the application by lodging a notice of objection in the prescribed form with the Liquor and Gambling Commissioner and serving a copy of the notice on the applicant at the applicant's address, at least seven days before the hearing date (viz: 22 February 2011).

The applicant's address for service is c/o Foreman Legal, 69 Mount Barker Road, Stirling, S.A. 5152 (Attention: Philip Foreman).

The application and certain documents and material (including Plans) relevant to the application may be inspected without fee at a place and during a period specified by the Liquor and Gambling Commissioner, 9th Floor, East Wing, 50 Grenfell Street, Adelaide, S.A. 5000. Telephone 8226 8410, Facsimile: 8226 8512. Email: olgc@agd.sa.gov.au.

Dated 27 January 2011.

Applicant

#### LIQUOR LICENSING ACT 1997

Notice of Application

NOTICE is hereby given, pursuant to section 52 (2) (b) of the Liquor Licensing Act 1997, that The Clare Country Club Pty Ltd has applied to the Licensing Authority for Alterations and Additions to the premises for the Addition of 10 new accommodation units in the existing licensed area in respect of premises situated at Lots 1 and 2, Part Section 42, White Hutt Road, Clare, S.A. 5453 and known as Clare Country Club.

The application has been set down for hearing on 3 March 2011 at  $9\ \mathrm{a.m.}$ 

Any person may object to the application by lodging a notice of objection in the prescribed form with the Liquor and Gambling Commissioner and serving a copy of the notice on the applicant at the applicant's address, at least seven days before the hearing date (viz: 24 February 2011).

The applicant's address for service is c/o Duncan Basheer Hannon, Barristers & Solicitors, G.P.O. Box 2, Adelaide, S.A. 5001 (Attention: Max Basheer or David Tillett).

The application and certain documents and material (including Plans) relevant to the application may be inspected without fee at a place and during a period specified by the Liquor and Gambling Commissioner, 9th Floor, East Wing, 50 Grenfell Street, Adelaide, S.A. 5000. Telephone 8226 8410, Facsimile: 8226 8512. Email: olgc@agd.sa.gov.au.

Dated 27 January 2011.

Applicant

#### LIQUOR LICENSING ACT 1997

#### Notice of Application

NOTICE is hereby given, pursuant to section 52 (2) (b) of the Liquor Licensing Act 1997, that Cikolatte Pty Ltd as trustee for the Kog Family Trust has applied to the Licensing Authority for the transfer of a Restaurant Licence in respect of premises situated at Shop 1, 81 Prospect Road, Prospect, S.A. 5082 and known as Espresso Bello.

The application has been set down for hearing on Tuesday, 1 March 2011 at 9 a.m.

Any person may object to the application by lodging a notice of objection in the prescribed form with the Liquor and Gambling Commissioner and serving a copy of the notice on the applicant at the applicant's address, at least seven days before the hearing date (viz: 22 February 2011).

The applicant's address for service is c/o Cengul Kog, Espresso Bello, Shop 1, 81 Prospect Road, Prospect, S.A. 5082.

The application and certain documents and material (including Plans) relevant to the application may be inspected without fee at a place and during a period specified by the Liquor and Gambling Commissioner, 9th Floor, East Wing, 50 Grenfell Street, Adelaide, S.A. 5000. Telephone 8226 8410, Facsimile: 8226 8512. Email: olgc@agd.sa.gov.au.

Dated 27 January 2011.

Applicant

#### LAND ACQUISITION ACT 1969

(SECTION 16)

Notice of Acquisition

NOTICE is hereby given that the Commissioner of Highways (the Authority), 136 North Terrace, Adelaide, S.A. 5000, acquires the following interests in the following land:

Firstly: Comprising an unencumbered estate in fee simple in that piece of land situated at 183 South Terrace, Wingfield, being a portion of Allotment 19 in Deposited Plan No 15198 comprised in certificate of title volume 5161, folio 452, and being the whole of the land numbered 93 on the plan numbered D85933 that has been lodged in the Lands Titles Office.

Secondly: Comprising an unencumbered estate in fee simple in that piece of land situated at 183 South Terrace, Wingfield, being a portion of Allotment 302 in Deposited Plan No. 35264 comprised in certificate of title volume 5161, folio 453, and being the whole of the land numbered 94 on the plan numbered D85933 that has been lodged in the Lands Titles Office.

This notice is given under section 16 of the Land Acquisition Act 1969.

#### Compensation

A person who has or had an interest in the land that is divested or diminished by the acquisition or the enjoyment of which is adversely affected by the acquisition who does not receive an offer of compensation from the Authority may apply to the Authority for compensation.

#### Inquiries

Inquiries should be directed to:

Peter Llovd. G.P.O. Box 1533 Adelaide, S.A. 5001 Phone (08) 8343 2780.

Dated 31 January 2010.

The Common Seal of the Commissioner of Highways was hereto affixed by direction of the Commissioner of Highways in the presence of:

> D. THOMAS, Manager, Transport Property (Authorised Officer) Department for

Transport, Energy and Infrastructure

#### NATIONAL ELECTRICITY LAW

THE Australian Energy Market Commission (AEMC) gives notice under the National Electricity Law of the following matters.

Under section 107, the period of time for the making of the draft determination on the Scale Efficient Network Extensions Rule proposal has been extended to 10 March 2011 and the making of the final determination has been extended to 30 June 2011.

Under section 107, the period of time for the making of the draft determination on the Reliability Settings from 1 July 2012 Rule proposal has been extended to 24 March 2011.

Further details and all documents on the above matters are available on the AEMC's website www.aemc.gov.au. The relevant documents are also available for inspection at the offices of the AEMC.

John Pierce Chairman

Australian Energy Market Commission

Level 5, 201 Elizabeth Street Sydney, N.S.W. 2000

Telephone: (02) 8296 7800 Facsimile: (02) 8296 7899

3 February 2011.

#### NATIONAL GAS LAW

THE Australian Energy Market Commission (AEMC) gives notice under the National Gas Law of the following matter.

Under section 303, AEMO has requested the Calculation of STTM Participant Compensation Fund Contributions Rule proposal (Project Ref. GRC0006). The proposal seeks to change the way that STTM Shippers' Participant Compensation Fund contributions are calculated such that these calculations exclude Market Operator Services (MOS) and overrun MOS. The AEMC intends to expedite the Rule proposal under section 304 on the grounds that it considers the proposed Rule is non-controversial, subject to the receipt of written objections.

In relation to the proposal:

- written objections must be received by 17 February 2011;
- submissions must be received by 3 March 2011; and
- written objections and submissions may be forwarded to submissions@aemc.gov.au and must cite the Project Ref. in its title.

Objections and submissions on this proposal can be forwarded to submissions@aemc.gov.au and must cite the Project Ref. in its title, or can be lodged online via the AEMC's website at www.aemc.gov.au. Before submitting your objection or submission, you must review the AEMC's privacy collection statement on its website.

Submissions should be submitted in accordance with the AEMC's Guidelines for making written submissions on Rule change proposals. The AEMC publishes all submissions on its website subject to a claim of confidentiality.

All documents in relation to the above matter are published on the AEMC's website and are available for inspection at the offices of the AEMC.

John Pierce Chairman

Australian Energy Market Commission

Level 5, 201 Elizabeth Street Sydney, N.S.W. 2000

Telephone: (02) 8296 7800 Facsimile: (02) 8296 7899

3 February 2011.

DTEI 2008/14747/01

#### NATIONAL PARKS AND WILDLIFE ACT 1972

OPEN SEASON FOR THE TAKING OF PROTECTED ANIMALS

Open Season for Ducks

PURSUANT to Section 52 of the National Parks and Wildlife Act 1972, I, Paul Caica, Minister for Environment and Conservation, being the Minister for the Crown to whom the administration of the National Parks and Wildlife Act is for the time being committed, declare an open season for the taking of protected animals as set out in this notice.

#### 1. General Open Season

#### 1.1 Area of the State

1.1.1 The open season applies to those species of protected animal listed in Clause 1.1.2 over the whole of the State, excluding any reserves constituted under the National Parks and Wildlife Act 1972, or any wilderness protection area or any wilderness protection zone constituted under the Wilderness Protection Act 1992, other than the game reserves listed in Clause 2 of this notice.

#### 1.1.2 Grey Teal (Anas gracilis)

Chestnut Teal (Anas castanea)

Australian Wood Duck (Maned Duck) (Chenonetta jubata)

Pink-eared Duck (Malacorhynchus membranaceus) Hardhead (Aythya australis)

Pacific Black Duck (Anas superciliosa)

Mountain Duck (Australasian Shelduck) (*Tadoma tadornoides*)

#### 1.2 Period

- 1.2.1 Subject to Clause 1.2.2 of this notice, the open season for those areas described in Clause 1.1 of this notice is from 7.05 a.m. on Saturday, 19 February 2011 to 6.15 p.m. on Sunday, 26 June 2011
- 1.2.2 A person shall not, without the written permission of the Director of National Parks and Wildlife, take the abovementioned species of duck during the period between half an hour after sunset on any one day of the open season and quarter of an hour before sunrise on the next day.

#### 2. Open Season in Game Reserves

The open season for the taking of the abovementioned species of duck in game reserves is as follows:

#### 2.1 Chowilla Game Reserve

Area

2.1.1 The open season applies to the whole Reserve, subject to the following exclusions:

For safety reasons, all of the area within 500 m radius centred upon the Chowilla Homestead, Shearing shed, Lock 6 on the River Murray and Coombool Outstation (Homestead) including any portion of creeks or waterbodies within 500 m of these sites.

For safety reasons, all designated construction sites for the construction of water management infrastructure with the exclusion zone extending 500 m from the edge of the site including any portion of creeks or waterbodies within 500 m of these sites.

#### Period

2.1.2 Subject to Clause 2.1.3 of this notice, the period of the open season for the Chowilla Game Reserve is:

Saturday, 19 and Sunday, 20 February 2011, 7.05 a.m. to 9.05p.m.; Saturday, 5 and Sunday, 6 March 2011, 7.20 a.m. to 8.45 p.m.; Saturday, 26 and Sunday, 27 March 2011, 7.40 a.m. to 8.20 p.m.; Saturday, 16 and Sunday, 17 April 2011, 6.55 a.m. to 6.50 p.m.; Saturday, 7 and Sunday, 8 May 2011, 7.10 a.m. to 6.25 p.m.; Saturday, 28 and Sunday, 29 May 2011, 7.25 a.m. to 6.15 p.m.; and Saturday, 25 and Sunday, 26 June 2011, 7.40 a.m. to 6.15 p.m.

2.1.3 A person shall not, without the written permission of the Director of National Parks and Wildlife, take duck during the period between half an hour after sunset on any one day of the open season and quarter of an hour before sunrise on the next day.

#### 2.2 Moorook Game Reserve

Area

2.2.1 The open season applies to all the Reserve, subject to the following exclusions: The western boundary of Sections 474, 475 and 476 Hundred of Moorook, County of Albert, adjacent to the Kingston-Loxton Highway. The area of Wachtels Lagoon bounded by the following co-ordinates:

442748E 6210926N to 443079E 6210458N direct line between two co-ordinates; 443079E 6210458N to 443268E 6209307N direct line between two co-ordinates; 443268E 6209307N to 442454E 6209208N direct line between two co-ordinates; 442454E 6209208N to 441737E 6209450N direct line between two co-ordinates; 442745E 6209450N direct line between two co-ordinates; 441737E 6209450N to 441377E 6209958N direct line between two co-ordinates; 441377E 6209958N to 442748E 6210926N direct line between two co-ordinates.

#### Period

2.2.2 Subject to Clause 2.2.3 of this notice, the period of the open season for the Moorook Game Reserve is:

Saturday, 19 and Sunday, 20 February 2011, 7.05 a.m. to 9.05 p.m.; Saturday, 5 and Sunday, 6 March 2011, 7.20 a.m. to 8.45 p.m.; Saturday, 26 and Sunday, 27 March 2011, 7.40 a.m. to 8.20 p.m.; Saturday, 16 and Sunday, 17 April 2011, 6.55 a.m. to 6.50 p.m.; Saturday, 7 and Sunday, 8 May 2011, 7.10 a.m. to 6.25 p.m.; Saturday, 28 and Sunday, 29 May 2011, 7.25 a.m. to 6.15 p.m.; and Saturday, 25 and Sunday, 26 June 2011, 7.40 a.m. to 6.15 p.m.

2.2.3 A person shall not, without the written permission of the Director of National Parks and Wildlife, take duck during the period between half an hour after sunset on any one day of the open season and quarter of an hour before sunrise on the next day.

#### 2.3 Loch Luna Game Reserve

Area

2.3.1 The open season applies to all creeks and associated backwaters of the Reserve north of the marked navigation channel of Chambers Creek, excluding a 500 m radius of any house or outbuilding, and within 300 m of any road or bridge; and

For safety reasons, the open season does not apply to all of the area within a 500 m radius of the homestead of Section 706 McIntosh Division, Hundred of Cobdogla Irrigation Area.

Note: Access to Loch Luna is mainly by boat—all hunters should be aware of dangerous quicksand in a number of areas.

#### Period

2.3.2 Subject to Clause 2.3.3 of this notice, the period of the open season for the Loch Luna Game Reserve is:

Saturday, 19 and Sunday, 20 February 2011, 7.05 a.m. to 9.05 p.m.; Saturday, 5 and Sunday, 6 March 2011, 7.20 a.m. to 8.45 p.m.; Saturday. 26 and Sunday. 27 March 2011, 7.40 a.m. to 8.20 p.m.; Saturday, 16 and Sunday, 17 April 2011, 6.55 a.m. to 6.50 p.m.; Saturday. 7 and Sunday. 8 May 2011, 7.10 a.m. to 6.25 p.m.; Saturday, 28 and Sunday, 29 May 2011, 7.25 a.m. to 6.15 p.m.; and Saturday, 25 and Sunday, 26 June 2011, 7.40 a.m. to 6.15 p.m.

- 2.3.3 A person shall not, without the written permission of the Director of National Parks and Wildlife, take duck during the period between half an hour after sunset on any one day of the open season and quarter of an hour before sunrise on the next day.
- 2.4 Currency Creek Game Reserve, Lake Robe Game Reserve, Mud Islands Game Reserve, Poocher Swamp Game Reserve and Tolderol Game Reserve

Area

2.4.1 The open season applies to the whole area of the Reserves

Period

2.4.2 Subject to Clause 2.5.3 of this notice, the period of the open season for the Currency Creek Game Reserve, Lake Robe Game Reserve, Mud Islands Game Reserve, Poocher Swamp Game Reserve and Tolderol Game Reserve is:

7.05 a.m. on Saturday, 19 February 2011 to 6.15 p.m. on Sunday, 26 June 2011.

- 2.4.3 A person shall not, without the written permission of the Director of National Parks and Wildlife, take duck during the period between half an hour after sunset on any one day of the open season and quarter of an hour before sunrise on the next day.
- 3. Prohibition Against Taking Eggs
  - 3.1 A person shall not take duck eggs during the open season.
- 4. Bag Limit
  - 4.1 On the first day of the open season, a person shall not have possession, or control, of more than four protected animals of the following species:

Grey Teal (Anas gracilis)

Chestnut Teal (Anas castanea)

Australian Wood Duck (Maned Duck) (Chenonetta jubata)

Pink-eared Duck (Malacorhynchus membranaceus)

Hardhead (Aythya australis)

Mountain Duck (Australasian Shelduck) (Tadoma tadornoides)

Pacific Black Duck (Anas superciliosa)

4.2 On any day of the open season, a person shall not take, have possession, or control of more than 6 protected animals of the following species:

Pacific Black Duck (Anas superciliosa)

Dated 1 February 2011.

PAUL CAICA, Minister for Environment and Conservation

#### NATIONAL PARKS AND WILDLIFE ACT 1972

OPEN SEASON FOR THE TAKING OF PROTECTED ANIMALS

Open Season for Stubble Quail

PURSUANT to Section 52 of the National Parks and Wildlife Act 1972, I, Paul Caica, Minister for Environment and Conservation, being the Minister for the Crown to whom the administration of the National Parks and Wildlife Act is for the time being committed, declare an open season for the taking of protected animals as set out in this notice.

- 1. General Open Season
  - 1.1 Area of the State

- 1.1.1 The open season applies to those species of protected animal listed in Clause 1.1.2 over the whole of the State, excluding any reserves constituted under the National Parks and Wildlife Act 1972, or any wilderness protection area or any wilderness protection zone constituted under the Wilderness Protection Act 1992.
- 1.1.2 Stubble Quail (Coturnix pectoralis).
- 1.2 Period
  - 1.2.1 Subject to Clause 1.2.2 of this notice, the open season for those areas described in Clause 1.1 of this notice is from 8 a.m. on Saturday, 2 April 2011 to 6 p.m. on Sunday, 31 July 2011.
  - 1.2.2 A person shall not, without the written permission of the Director of National Parks and Wildlife, take the abovementioned species of quail during the period between sunset on any one day of an open season and sunrise on the next day.
- 2. Prohibition Against Taking Eggs
  - 2.1 A person shall not take quail eggs during the open season.
- 3. Bag Limit
  - 3.1 On any day of the open season, a person shall not take, have possession, or control of more than 20 Stubble Quail (*Coturnix pectoralis*).

Dated 1 February 2011.

PAUL CAICA, Minister for Environment and Conservation

#### NATIONAL PARKS AND WILDLIFE ACT 1972

Hunting on Unalienated Crown Lands

PURSUANT to section 68B of the National Parks and Wildlife Act 1972 and all other powers, I, Paul Caica, Minister for Environment and Conservation, being the Minister for the Crown to whom the administration of the National Parks and Wildlife Act is for the time being committed:

- 1. Hereby revoke all previous notices in respect of hunting on unalienated Crown lands published pursuant to section 68B of the National Parks and Wildlife Act 1972.
- 2. Declare that hunting on unalienated Crown land is approved in 2011, with the exception of the following locations:

Murraylands Region

- The waters of the River Murray within 150 m either side of any lock or weir structure.
- Pieces 14, 15 and 16, Deposited Plan 75804, Hundred of Cadell (Cadell Evaporation Basin).
- Allotment 2, Deposited Plan 34467, Hundred of Waikerie (Hart Lagoon).
- Pieces 5 and 6, Deposited Plan 48756, Cobdogla Irrigation Area (Cobdogla Evaporation Basin).
- Section 388, Hundred of Holder (Riverfront Reserve) (Maize Island).
- Sections 23, 172, 247, 295, 296, Hundred of Gordon (Thieles Flat).
- Sections 1781, 1784 and Pieces 3 and 4 and Allotment 5, Deposited Plan 23536, Berri Irrigation Area (Berri Evaporation Basin).
- Allotment 99, Deposited Plan 26809, Hundred of Ettrick.
- Allotments 200 and 202, Deposited Plan 68309, Hundred of Kingsford (Billiat).
- Sections 305, 306, 307 and 312 Renmark Irrigation District and Section 327, Hundred of Paringa (Paringa Paddock).

South East Region

- Section 710, Hundred of Baker.
- Allotments 1 to 4, Deposited Plan 23394, Hundreds of Hindmarsh and Riddoch (Lake Leake).
- Section 725, Hundred of Caroline (Eight Mile Creek).

- Section 583, Hundred of Waterhouse (Lake Eliza) and environs.
- Section 582, Hundred of Waterhouse (Lake St Clair) and environs.
- Section 80, Hundred of Lake George (Lake St Clair) and environs.

#### Adelaide Region

- Sections 2082, 2083, 2084, 2086, Hundred of Kondoparinga (Bullock Hill).
- Allotments 3 and 4, Deposited Plan 23558 and Sections 679 to 681, 686 to 688, 693, 695 and 722, Hundred of Port Gawler (Port Gawler).
- Allotment 22, Deposited Plan 76309, Hundred of Port Adelaide (Mutton Cove).
- Piece 103, Deposited Plan 68900, Hundred of Encounter Bay (Spring Mount).
- Piece 2, Deposited Plan 28258, Hundred of Adelaide (Morialta).
- Allotment 1, Filed Plan 30401, Part Para Woodlands Reserve.

#### Northern and Yorke Region

- Sections 2349 and Allotment 60, Deposited Plan 27952 and Allotment 72, Deposited Plan 28222, Hundred of Wallaroo (Wallaroo Mines).
- Allotment 1, Deposited Plan 30408 and Allotment 2, Deposited Plan 29815, Hundred of Carribie (Gleeson's Landing/Thidna).
- Section 458, Hundred of Hanson (Porter's Lagoon).
- Sections 57, 59, 583 to 585, 628 and 629, Hundred of Clinton (Port Arthur Road).
- Section 225, Hundred of Bright (Burra Creek/Worlds End Creek).
- Sections B and 467 and Block C4, Hundred of Apoinga (Hopkins Creek).
- Sections 47, 49, 59, 60, 61, 63, 64, 65, 107, 108, 109, Hundred of Tomkinson (Caroona Creek).

#### West Region

• Allotment 410, Deposited Plan 60745, Hundred of Lake Wangary.

#### Outback Region

- Allotment 2, Deposited Plan 34847, Out of Hundreds (Andamooka) (Finniss Springs).
- Block 422, Hundred 832300, Out of Hundreds (Kopperamanna) (Tirari Desert).

#### Kangaroo Island

- Section 557, Hundred of Dudley (Lashmar Lagoon).
- Section 91, Hundred of Dudley (Baudin).
- Section 525, Hundred of Dudley (Penneshaw).
- Section 510, Hundred of Dudley and Section 404, Hundred of Haines (Mount Thisby).
- Section 50, Hundred of Duncan and Section 175, Hundred of Cassini (Lathami).

#### Dated 1 February 2011.

PAUL CAICA, Minister for Environment and Conservation

#### ROAD TRAFFIC ACT 1961

Authorised Officers to Conduct Breath Analysis

I, MALCOLM ARTHUR HYDE, Commissioner of Police, do hereby certify that on 14 January 2005, the Commissioner of Police authorised the following persons to perform breath analysis.

PD Number	Officer Name
58023	Bennet, Tristan John
38328	Campbell, Kathryn Michelle
45614	Ranger, Craig Stanley
71734	Smith, Karen Marie
74283	Velthuizen, Paul Adriaan

Dated 4 January 2011.

MALCOLM ARTHUR HYDE, Commissioner of Police

#### [REPUBLISHED]

#### ROAD TRAFFIC ACT 1961

Authorised Officers to Conduct Breath Analysis

I, MALCOLM ARTHUR HYDE, Commissioner of Police, pursuant to section 47K (3) (a) of the Road Traffic Act 1961, do hereby certify that on 14 December 2010, the following Police Officers were authorised to conduct breath analysis:

PD Number	Officer Name
79742	Bartlett, Matthew James
73087	Burke, Melanie
79983	Hirst, Dustin Wayne
42709	Johnson, Tracy Lee
72880	Parry, Timothy Alistair
79547	Price, Nicholas John
79865	Smith, Natasha Anne
79186	Sutton, Jonathan David
73132	Virgo, Aaron John

Dated 14 December 2010.

MALCOLM ARTHUR HYDE, Commissioner of Police

#### ROADS (OPENING AND CLOSING) ACT 1991: SECTION 24

## NOTICE OF CONFIRMATION OF ROAD PROCESS ORDER

Road Closure—Haskard Place, Crystal Brook

BY Road Process Order made on 20 October 2010, the Port Pirie Regional Council ordered that:

- 1. The whole of Haskard Place (being allotment 32 in Deposited Plan 9543) situate north of John Street and between allotment 32 in Deposited Plan 26523 and allotment 31 in Deposited Plan 9543, more particularly delineated and lettered 'A' on Preliminary Plan No. 09/0087 be closed.
- 2. Issue a Certificate of Title to the Port Pirie Regional Council for the whole of the land subject to closure which land is being retained by Council for merging with the adjoining Council owned land.

On 16 November 2010 that order was confirmed by the Minister for Infrastructure conditionally upon the deposit by the Registrar-General of Deposited Plan 85518 being the authority for the new boundaries

Pursuant to section 24 (5) of the Roads (Opening and Closing) Act 1991, NOTICE of the order referred to above and its confirmation is hereby given.

Dated 3 February 2011.

P. M. KENTISH, Surveyor-General

#### **REAL PROPERTY ACT 1886**

WHEREAS the persons named at the foot hereof have each respectively for himself made application to have the land set forth and described before his name at the foot hereof brought under the operation of the Real Property Act: Notice is hereby given that unless caveat be lodged with the Registrar-General by some person having estate or interest in the said lands on or before the expiration of the period herein below for each case specified, the said several pieces of land will be brought under the operation of the said Act as by law directed. Diagrams delineating these parcels of land may be inspected at the Lands Titles Registration Office, Adelaide, and in the offices of the several corporations or district councils in which the lands are situated.

#### THE SCHEDULE

No. of Application	Description of Property	Name	Residence	Date up to and inclusive of which caveat may be lodged
31156	Portion of Section 1612, Hundred of Yankalilla, more particularly defined as Allotment 500 in Filed Plan No. 53589	John Cameron Groth and Rosemary Ann Groth	63 Main South Road, Normanville, S.A. 5204	4 April 2011

Dated 2 February 2011, at the Lands Titles Registration Office, Adelaide.

I. GANT, Deputy Registrar-General

### ROAD TRAFFIC (VEHICLE STANDARDS) RULES 1999 NOTICE

#### MAXIMUM ROAD SPEED LIMITING

Pursuant to Rule 155 of the Road Traffic (Vehicle Standards) Rules 1999—Speed Limiting

#### 1. REVOCATION OF PREVIOUS NOTICES

I hereby revoke any previous notice published for the purposes of Rule 155 (3) of the Road Traffic (Vehicle Standards) Rules 1999.

#### 2. APPROVAL

In accordance with the power delegated to me by the Minister for Transport, for the purposes of Rule 155 (3) of the Road Traffic (Vehicle Standards) Rules 1999 I hereby fix the maximum road speed capability of a motor vehicle used in a road train at 100 km/h

#### 3. COMMENCEMENT OF THIS NOTICE

This Notice is valid from 12.01 a.m. on 4 February 2011.

#### **Information Note**

The maximum speed limit for a road train in South Australia remains at 90 km/h.

Dated 31 January 2011.

PHILLIP THOMAS ALLAN
Executive Director,
Safety and Regulation Division
Department for Transport, Energy and Infrastructure
Delegate for the Minister for Transport

#### SEWERAGE ACT 1929

Addition of Land to Adelaide Drainage Area

PURSUANT to section 18 of the Sewerage Act 1929, the South Australian Water Corporation:

- (a) adds to the Adelaide Drainage Area all the land contained in Allotment 27 (except the portion of that land already in the Adelaide Drainage Area) in Deposited Plan 25138; and
- (b) declares that this notice will have effect from the commencement of the financial year in which it is published in the Government Gazette.

Dated 1 February 2011.

Signed for and on behalf of the South Australian Water Corporation by a person duly authorised so to do:

A. SCHIRRIPA, Manager Billing and Collection In the presence of:

N. GLASS, Team Leader Rating

SAWATER 11/00608 D1477

#### SEWERAGE ACT 1929

Addition of Land to Adelaide Drainage Area

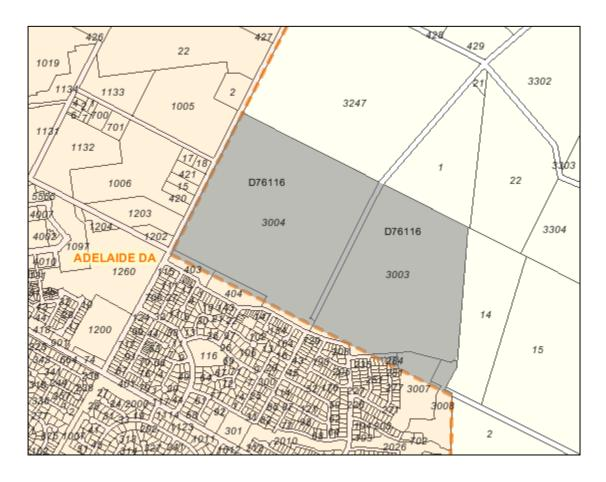
PURSUANT to section 18 of the Sewerage Act 1929, the South Australian Water Corporation:

- (a) adds to the Adelaide Drainage Area all the land shown on the plan in the Schedule; and
- (b) declares that this notice will have effect from 1 July 2011.

D1475 SA Water 11/00606 Mapsheet: 662818J

#### **SCHEDULE**

## **BLAKEVIEW** HUNDRED OF MUNNO PARA



#### NOT TO SCALE

BOUNDARY OF ADELAIDE DRAINAGE AREA PREVIOUSLY PROCLAIMED SHOWN AS DASHED LINES

ADDITION OF LAND TO BE ADDED TO ADELAIDE DRAINAGE AREA SHOWN AS SHADED AREA

Dated 25 January 2011.

Signed for and on behalf of the South Australian Water Corporation by a person duly authorised to do so:

A. SCHIRRIPA, Manager Billing and Collection

In the presence of:

N. GLASS, Team Leader Rating

SAWATER 11/00606 D1475

#### WATERWORKS ACT 1932

Addition of Land to Adelaide Water District

PURSUANT to section 6 of the Waterworks Act 1932, the South Australian Water Corporation:

- (a) adds to the Adelaide Water District all the land shown on the plan in the Schedule; and
- (b) declares that this notice will have effect from 1 July 2011.

W1476 SA Water 11/00605 Mapsheet: 662818J

#### **SCHEDULE**

## BLAKEVIEW HUNDRED OF MUNNO PARA



3247

3247

1

3247

1

3303

3004

D76116

33003

140

ADELAIDE WD

A

### NOT TO SCALE

BOUNDARY OF ADELAIDE WATER DISTRICT PREVIOUSLY PROCLAIMED SHOWN AS DASHED LINES

ADDITION OF LAND TO BE ADDED TO ADELAIDE WATER DISTRICT SHOWN AS SHADED AREA

Dated 25 January 2011.

Signed for an on behalf of the South Australian Water Corporation by a person duly authorised so to do:

A. SCHIRRIPA, Manager Billing and Collection

In the presence of:

N. GLASS, Team Leader Rating

SAWATER 11/00605 W1476

#### WATERWORKS ACT 1932

Addition of Land to Mannum-Adelaide Country Lands Water District

PURSUANT to section 6 of the Waterworks Act 1932, the South Australian Water Corporation:

- (a) adds to the Mannum-Adelaide Country Lands Water District all the land contained in allotment 622 in File Plan 169561; and
- (b) declares that this notice has effect from the commencement of the financial year in which it is published in the *Government Gazette*.

Dated 1 February 2011.

A. SCHIRRIPA, Manager Billing and Collection In the presence of:

N. GLASS, Team Leader Rating

SAWATER 11/00579 W1478

## NOTICE TO MARINERS

No.5 of 2011

South Australia—Upper Spencer Gulf—Port Augusta—New Beacons Installed in Channel
MARINERS are advised that all existing beacons between No.17 and the Port Augusta wharf have been removed and new beacons with
new numbers have been installed in the positions indicated as per table below. The range of the lit beacons is set for 2 nautical miles.

Port Augusta Beacon Positions as of January 2011

Beacon	Latitude	Longitude	Type	Flash rate
Bcn21	32°34′01.98825″S	137°45′54.43161″E	Starboard	Unlit
Bcn23	32°33′32.56156″S	137°46′12.72998″E	Starboard	Unlit
Bcn24	32°34′03.16129″S	137°45′45.67990″E	Port	Fl.R. 3s
Bcn25	32°32′54.26523″S	137°46′34.24981″E	Starboard	Unlit
Bcn26	32°33′28.94203″S	137°46′04.07353″E	Port	Unlit
Bcn27	32°32′34.71998″S	137°46′48.54614″E	Starboard	Fl.G 5s
Bcn28	32°32′49.57949″S	137°46′30.89094″E	Port	Unlit
Bcn29	32°32′20.25794″S	137°46′44.88029″E	Starboard	Fl.G 2s
Bcn30	32°32′35.20478″S	137°46′42.59210″E	Port	Fl.R 5s
Bcn31	32°32′02.56035″S	137°46′21.09384″E	Starboard	Fl.G 3s
Bcn32	32°32′29.37228″S	137°46′43.17952″E	Port	Fl.R 3s
Bcn33	32°32′01.01105″S	137°45′58.01081″E	Starboard	Fl.G 5s
Bcn34	32°32′19.64567″S	137°46′36.73950″E	Port	Unlit
Bcn35	32°31′58.45125″S	137°45′51.68998″E	Starboard	Fl.G 2s
Bcn36	32°32′06.15012″S	137°46′19.31213″E	Port	Q R 1s
Bcn37	32°31′43.63044″S	137°45′42.58055″E	Starboard	Unlit
Bcn38	32°32′04.36878″S	137°46′02.92319″E	Port	Unlit
Bcn39	32°31′34.36346″S	137°45′45.73371″E	Starboard	Unlit
Bcn40	32°32′01.25632″S	137°45′49.60821″E	Port	Unlit
Bcn41	32°31′16.81600″S	137°45′52.42960″E	Starboard	Unlit
Bcn42	32°31′55.60338″S	137°45′41.15590″E	Port	Unlit
Bcn43	32°30′48.89765″S	137°46′04.25241″E	Starboard	Fl.G 3s
Bcn44	32°31′43.42816″S	137°45′39.48676″E	Port	Fl.R 3s
Bcn45	32°30′42.76472″S	137°46′03.73068″E	Starboard	Unlit
Bcn46	32°31′20.57638″S	137°45′48.23933″E	Port	Unlit
Bcn47	32°30′33.00362″S	137°46′00.36686″E	Starboard	Fl.G 5s
Bcn48	32°31′09.21911″S	137°45′53.19991″E	Port	Unlit
Bcn49	32°30′15.43390″S	137°45′39.13154″E	Starboard	Fl.G 2s
Bcn50	32°30′57.76163″S	137°45′58.22777″E	Port	Unlit
Bcn51	32°30′04.94955″S	137°45′30.96986″E	Starboard	Unlit
Bcn52	32°30′49.07613″S	137°46′00.20536″E	Port	Unlit
Bcn53	32°29′53.46081″S	137°45′28.20976″E	Starboard	Unlit
Bcn54	32°30′43.09429″S	137°46′00.15433″E	Port	Unlit
Bcn55	32°29′33.84835″S	137°45′27.68288″E	Starboard	Fl.G 5s
Bcn56	32°30′37.91125″S	137°45′58.44602″E	Port	Unlit
Bcn58	32°30′34.03217″S	137°45′56.48913″E	Port	Unlit
Bcn60	32°30′16.80782″S	137°45′37.16411″E	Port	Fl.R 5s
Bcn62	32°30′07.59798″S	137°45′28.92868″E	Port	Fl.R 2s
Bcn64	32°29′53.98062″S	137°45′25.47501″E	Port	Fl.R 5s

Charts affected: Aus 778.

Publication affected: Australia Pilot Volume 1—Second Edition 2008 (Pages 382-384). Admiralty List of Lights and Fog Signals—Volume K—Nos K1950 to K1954.

Adelaide, Thursday, 27 January 2011.

PATRICK CONLON, Minister for Transport

DTEI 2011/00735

#### WATER MAINS AND SEWERS

Office of the South Australian Water Corporation Adelaide, 3 February 2011

#### WATER MAINS LAID

Notice is hereby given that the following main pipes or parts of main pipes have been laid down by the South Australian Water Corporation in or near the undermentioned water districts and are now available for a constant supply of water to adjacent land.

#### ADELAIDE WATER DISTRICT

LIGHT REGIONAL COUNCIL Kingfisher Drive, Hewett. p24

CITY OF PLAYFORD Stebonheath Road, Davoren Park. p20

CITY OF PORT ADELAIDE ENFIELD Trafford Street, Mansfield Park. p10 Bryant Street, Mansfield Park. p21 Inglewood Street, Mansfield Park. p23 Kenmair Street, Mansfield Park. p23

#### CITY OF SALISBURY

Thompson Road, Burton. p5 Penner Avenue, Burton. p5

#### BAROSSA COUNTRY LANDS WATER DISTRICT

DISTRICT COUNCIL OF MALLALA Port Wakefield Road, Wild Horse Plains. p25

#### PORT AUGUSTA WATER DISTRICT

PORT AUGUSTA CITY COUNCIL Clarke Street, Port Augusta. p2 North Terrace, Stirling North. p4

#### VIRGINIA WATER DISTRICT

CITY OF PLAYFORD Thomas Street, Virginia. p30

#### WALLAROO WATER DISTRICT

DISTRICT COUNCIL OF THE COPPER COAST Thompson Street, Wallaroo. p1

#### WARREN COUNTRY LANDS WATER DISTRICT

CLARE AND GILBERT VALLEYS COUNCIL In and across Main North Road, Undalya. p12-19

#### WATER MAINS ABANDONED

Notice is hereby given that the undermentioned water mains have been abandoned by the South Australian Water Corporation.

#### ADELAIDE WATER DISTRICT

LIGHT REGIONAL COUNCIL Kingfisher Drive, Hewett. p24

CITY OF PLAYFORD Stebonheath Road, Davoren Park. p20 CITY OF PORT ADELAIDE ENFIELD Trafford Street, Mansfield Park. p10 Bryant Street, Mansfield Park. p21 Inglewood Street, Mansfield Park. p23 Kenmair Street, Mansfield Park. p23

CITY OF SALISBURY Thompson Road, Burton. p5 Penner Avenue, Burton. p5

#### BAROSSA COUNTRY LANDS WATER DISTRICT

DISTRICT COUNCIL OF MALLALA Port Wakefield Road, Wild Horse Plains. p25

#### VIRGINIA WATER DISTRICT

CITY OF PLAYFORD Thomas Street, Virginia. p30

#### WARREN COUNTRY LANDS WATER DISTRICT

CLARE AND GILBERT VALLEYS COUNCIL Main North Road, Undalya. p12-19

#### GLOSSOP WATERWORKS

#### OUTSIDE GLOSSOP WATER DISTRICT

THE BERRI BARMERA COUNCIL Easement in lot 113, MacKay Street, Glossop. p8

#### COBDOGLA WATERWORKS

#### OUTSIDE COBDOGLA WATER DISTRICT

THE BERRI BARMERA COUNCIL Across Shueard Road, Cobdogla. p28

#### WATER MAINS LAID

Notice is hereby given that the undermentioned water mains have been laid down by the South Australian Water Corporation and are not available for a constant supply of water to adjacent land.

#### COBDOGLA WATERWORKS

#### OUTSIDE COBDOGLA WATER DISTRICT

THE BERRI BARMERA COUNCIL Across Shueard Road, Cobdogla. p28

#### GLOSSOP WATERWORKS

#### OUTSIDE GLOSSOP WATER DISTRICT

THE BERRI BARMERA COUNCIL Easement in lot 113, MacKay Street, Glossop. p8

#### DELETION

Deletion of notices in "Government Gazette" of 2 September 2010

#### "WATER MAINS LAID"

"Notice is hereby given that the undermentioned water mains have been laid down by the South Australian Water Corporation and are not available for a constant supply of water to adjacent land."

#### "OUTSIDE WATER DISTRICTS"

"RENMARK PARINGA COUNCIL"

"Waterworks land (lot 111 in LTRO DP 44608), Cowra Street, Renmark. p1"

"Easements in lot 2 in LTRO DP 72521, Cowra Street, and lot 803 in LTRO DP 27497, Goolwa Street, Renmark. p1-3" Delete these notices.

#### **SEWERS LAID**

Notice is hereby given that the following sewers have been laid down by the South Australian Water Corporation in the undermentioned drainage areas and are now available for house connections.

#### ADELAIDE DRAINAGE AREA

CITY OF PORT ADELAIDE ENFIELD Sudholz Road, Windsor Gardens. FB 1202 p27

#### STIRLING COUNTRY DRAINAGE AREA

#### ADELAIDE HILLS COUNCIL

Wycombe Road, Aldgate—63 mm PE100 pressure sewer system main. This main is available on application only. FB 1203 p9-11 In and across Strathalbyn Road, Aldgate—63 mm, 50 mm and 40 mm PE100 pressure sewer system main. This main is available on application only. FB 1203 p9-11

In and across Fern Hill Road, Bridgewater—63 mm, 50 mm and 40 mm PE100 pressure sewer system main. This main is available on application only. FB 1203 p9, 12, 15 and 16

In and across Fourth Avenue, Bridgewater—50 mm PE100 pressure sewer system main. This main is available on application only. FB 1202 p9, 12 and 15 Second Avenue, Bridgewater—90 mm PE100 pressure sewer

Second Avenue, Bridgewater—90 mm PE100 pressure sewer system main. This main is available on application only. FB 1203 p9, 13 and 14

Across and in Onkaparinga Road, Bridgewater—90 mm, 75 mm, 63 mm and 40 mm PE100 pressure sewer system main. This main is available on application only. FB 1203 p9 and 13-15

In and across Cichon Road, Bridgewater—63 mm, 50 mm and 40 mm PE100 pressure sewer system main. This main is available on application only. FB 1203 p9, 13 and 14

In and across Third Avenue, Bridgewater—63 mm, 50 mm and 40 mm PE100 pressure sewer system main. This main is available on application only. FB 1203 p9, 13, 12 and 14

In and across Fourth Avenue, Bridgewater—63 mm, 50 mm and 40 mm PE100 pressure sewer system main. This main is available on application only. FB 1203 p9, 13, 12 and 15

In and across Glen Road, Bridgewater—63 mm, 50 mm and 40 mm PE100 pressure sewer system main. This main is available on application only. FB 1203 p9, 13 and 15

Main Street, Crafers—63 mm PE100 pressure sewer system main. This main is available on application only. FB 1203 p9, 17 and 18 Across Mount Lofty Summit Road, Crafers—63 mm PE100 pressure sewer system main. This main is available on application only. FB 1203 p9, 17 and 18

In and across Mount Street, Crafers—63 mm, 50 mm and 40 mm PE100 pressure sewer system main. This main is available on application only. FB 1203 p9, 17 and 18

Across and in Shurdington Road, Crafers—50 mm PE100 pressure sewer system main. This main is available on application only. FB 1203 p9, 17 and 18

In and across James Street, Crafers—50 mm and 40 mm PE100 pressure sewer system main. This main is available on application only. FR 1203 pg 17 and 18

only. FB 1203 p9, 17 and 18
Lot 3 in LTRO DP 5383, Strathalbyn Road, Aldgate—40 mm
PE100 pressure sewer system main. This main is available on application only. FB 1202 p28

Lot 2 in LTRO DP 5383, Strathalbyn Road, Aldgate—40 mm PE100 pressure sewer system main. This main is available on application only FR 1202 p29

application only. FB 1202 p29

Lot 1 in LTRO DP 5383, Strathalbyn Road, Aldgate—40 mm
PE100 pressure sewer system main. This main is available on application only. FB 1202 p30

Lot 80 in LTRO FP 8131, Third Avenue, Bridgewater—40 mm PE100 pressure sewer system main. This main is available on application only. FB 1202 p31

Lot 31 in LTRO FP 8131, Fern Hill Road, Bridgewater—40 mm PE100 pressure sewer system main. This main is available on application only. FB 1202 p32

Lot 33 in LTRO FP 8131, Fern Hill Road, Bridgewater—40 mm PE100 pressure sewer system main. This main is available on application only. FB 1202 p33

Lot 34 in LTRO FP 8131, Fern Hill Road, Bridgewater—40 mm PE100 pressure sewer system main. This main is available on application only. FB 1202 p34

Lot 42 in LTRO FP 8131, Fern Hill Road, Bridgewater—40 mm PE100 pressure sewer system main. This main is available on application only. FB 1202 p35

Lot 41 in LTRO FP 8131, Fern Hill Road, Bridgewater—40 mm PE100 pressure sewer system main. This main is available on application only. FB 1202 p36

Lot 70 in LTRO FP 8131, Onkaparinga Road, Bridgewater—40 mm PE100 pressure sewer system main. This main is available on application only. FB 1202 p37

Lot 58 in LTRO FP 8131, Cichon Road, Bridgewater—40 mm PE100 pressure sewer system main. This main is available on application only. FB 1202 p38

Lot 60 in LTRO FP 8131, Cichon Road, Bridgewater—40 mm PE100 pressure sewer system main. This main is available on application only. FB 1202 p39

Lot 73 in LTRO FP 8131, Third Avenue, Bridgewater—40 mm PE100 pressure sewer system main. This main is available on application only. FB 1202 p40

Lot 74 in LTRO FP 8131, Third Avenue, Bridgewater—40 mm PE100 pressure sewer system main. This main is available on application only. FB 1202 p41 Lot 75 in LTRO FP 8131, Third Avenue, Bridgewater—40 mm

Lot 75 in LTRO FP 8131, Third Avenue, Bridgewater—40 mm PE100 pressure sewer system main. This main is available on application only. FB 1202 p42

Lot 77 in LTRO FP 8131, Third Avenue, Bridgewater—40 mm PE100 pressure sewer system main. This main is available on application only. FB 1202 p43

Lot 78 in LTRO FP 8131, Third Avenue, Bridgewater—40 mm PE100 pressure sewer system main. This main is available on application only. FB 1202 p44

Lot 65 in LTRO FP 8131, Fourth Avenue, Bridgewater—40 mm PE100 pressure sewer system main. This main is available on application only. FB 1202 p45

Lot 64 in LTRO FP 8131, Fourth Avenue, Bridgewater—40 mm PE100 pressure sewer system main. This main is available on application only. FB 1202 p46

Lot 63 in LTRO FP 8131, Fourth Avenue, Bridgewater—40 mm PE100 pressure sewer system main. This main is available on application only. FB 1202 p47

Lot 46 in LTRO FP 8131, Fourth Avenue, Bridgewater—40 mm PE100 pressure sewer system main. This main is available on application only FP 1203 p48

application only. FB 1202 p48

Lot 47 in LTRO FP 8131, Glen Road, Bridgewater—40 mm
PE100 pressure sewer system main. This main is available on application only. FB 1202 p49

Lot 54 in LTRO FP 8131, Glen Road, Bridgewater—40 mm PE100 pressure sewer system main. This main is available on application only. FB 1202 p50 Lot 12 in LTRO DP 25763, Mount Street, Crafers—40 mm

Lot 12 in LTRO DP 25763, Mount Street, Crafers—40 mm PE100 pressure sewer system main. This main is available on application only. FB 1202 p51

Lot 41 in LTRO FP 129595, Mount Street, Crafers—40 mm PE100 pressure sewer system main. This main is available on application only. FB 1202 p52
Lot 37 in LTRO FP 129591, Mount Street, Crafers—40 mm

Lot 37 in LTRO FP 129591, Mount Street, Crafers—40 mm PE100 pressure sewer system main. This main is available on application only. FB 1202 p53

Lot 34 in LTRO FP 129588, Mount Street, Crafers—40 mm PE100 pressure sewer system main. This main is available on application only. FB 1202 p54

Lot 44 in LTRO FP 129598, James Street, Crafers—40 mm PE100 pressure sewer system main. This main is available on application only. FB 1202 p55

Lot 57 in LTRO FP 8131, Cichon Road, Bridgewater—40 mm PE80 pressure sewer system main. This main is available on application only. FB 1202 p56

Across Shurdington Road, Crafers—40 mm PE80 pressure sewer system main. This main is available on application only. FB 1202

Lot 33 in LTRO FP 129587, Shurdington Road, Crafers—40 mm PE80 pressure sewer system main. This main is available on application only. FB 1202 p57

J. RINGHAM, Chief Executive Officer, South Australian Water Corporation

#### GOVERNMENT GAZETTE ADVERTISEMENT RATES

#### To apply from 1 July 2010

	\$		\$
Agents, Ceasing to Act as	44.25	Firms:	
Associations:		Ceasing to Carry on Business (each insertion)	
Incorporation	22.40	Discontinuance Place of Business	. 29.50
Intention of Incorporation		Land—Real Property Act:	
Transfer of Properties		Intention to Sell, Notice of	55.50
•		Lost Certificate of Title Notices	
Attorney, Appointment of	44.25		
Bailiff's Sale	55.50	Cancellation, Notice of (Strata Plan)	. 55.50
Cemetery Curator Appointed		Mortgages: Caveat Lodgement	. 22.40
		Discharge of	. 23.40
Companies:	11.05	Foreclosures	
Alteration to Constitution		Transfer of	
Capital, Increase or Decrease of		Sublet	
Ceasing to Carry on Business		Subjet	. 11.30
Declaration of Dividend		Leases—Application for Transfer (2 insertions) each	. 11.30
Incorporation	44.25		
Lost Share Certificates:		Lost Treasury Receipts (3 insertions) each	. 32.75
First Name	32.75	Licensing	. 65.50
Each Subsequent Name	11.30	Dieensing	. 05.50
Meeting Final	37.00	Municipal or District Councils:	
Meeting Final Regarding Liquidator's Report on		Annual Financial Statement—Forms 1 and 2	
Conduct of Winding Up (equivalent to 'Final		Electricity Supply—Forms 19 and 20	. 439.00
Meeting')		Default in Payment of Rates:	
First Name	44 25	First Name	. 88.00
Each Subsequent Name		Each Subsequent Name	
Notices:	11.50	•	
Call	55 50	Noxious Trade	. 32.75
Change of Name		Partnership, Dissolution of	. 32.75
Creditors		Tarthership, Dissolution of	. 32.72
Creditors Compromise of Arrangement		Petitions (small)	. 22.40
Creditors (extraordinary resolution that 'the Com-	44.23	Designated Duilding Conjeties (from Designat Congrel)	. 22.40
		Registered Building Societies (from Registrar-General)	. 32.75
pany be wound up voluntarily and that a liquidator	<i>EE E</i> 0	Register of Unclaimed Moneys—First Name	. 32.73
be appointed')	55.50	Each Subsequent Name	. 11.30
Release of Liquidator—Application—Large Ad		Registers of Members—Three pages and over:	
—Release Granted		Rate per page (in 8pt)	281.00
Receiver and Manager Appointed		Rate per page (in 6pt)	371.00
Receiver and Manager Ceasing to Act			
Restored Name		Sale of Land by Public Auction	. 56.00
Petition to Supreme Court for Winding Up		Advertisements	2 10
Summons in Action			
Order of Supreme Court for Winding Up Action		1/4 page advertisement	
Register of Interests—Section 84 (1) Exempt		½ page advertisement	. 202.00
Removal of Office	22.40	Full page advertisement	. 514.00
Proof of Debts	44.25	Advertisements, other than those listed are charged at \$	3.10 per
Sales of Shares and Forfeiture	44.25	column line, tabular one-third extra.	F
Estates:		•	D'-4-1-4
	22.75	Notices by Colleges, Universities, Corporations and	District
Assigned		Councils to be charged at \$3.10 per line.	
Deceased Persons—Notice to Creditors, etc		Where the notice inserted varies significantly in leng	gth from
Each Subsequent Name		that which is usually published a charge of \$3.10 per col	umn line
Deceased Persons—Closed Estates	52.75	will be applied in lieu of advertisement rates listed.	
Each Subsequent Estate	1.45	11	on the
Probate, Selling of		South Australian Government publications are sold	
Public Trustee, each Estate	11.30	condition that they will not be reproduced without	ut prioi
		permission from the Government Printer.	

All the above prices include GST

## GOVERNMENT GAZETTE NOTICES

ALL private advertisements forwarded for publication in the *South Australian Government Gazette* must be PAID FOR PRIOR TO INSERTION; and all notices, from whatever source, should be legibly written on one side of the paper only and sent to **Government Publishing SA** so as to be *received no later than 4 p.m. Tuesday preceding the day of publication. Phone 8207 1045 or Fax 8207 1040. E-mail:* governmentgazette@dpc.sa.gov.au. Send as attachments in Word format. Please include date the notice is to be published and to whom the notice will be charged. The Government Gazette is available online at: www.governmentgazette.sa.gov.au.

#### MISCELLANEOUS LEGISLATION AND GOVERNMENT PUBLICATIONS PRICES AS FROM 1 JULY 2010

	Acts	, Bills, Rules, Parliame	ntary Papers and Regula	ations	
Pages	Main	Amends	Pages	Main	Amends
1-16	2.70	1.25	497-512	37.50	36.50
17-32	3.60	2.25	513-528	38.50	37.25
33-48	4.70	3.35	529-544	39.75	38.50
49-64	5.95	4.55	545-560	40.75	39.75
65-80	6.90	5.75	561-576	41.75	40.75
81-96	8.05	6.65	577-592	43.25	41.25
97-112	9.20	7.85	593-608	44.50	42.75
113-128	10.30	9.05	609-624	45.25	44.25
129-144	11.50	10.20	625-640	46.50	44.75
145-160	12.60	11.30	641-656	47.50	46.50
161-176	13.70	12.40	657-672	48.25	47.00
177-192	15.00	13.50	673-688	50.25	48.25
193-208	16.10	14.90	689-704	51.25	49.25
209-224	17.00	15.70	705-720	52.00	50.50
225-240	18.20	16.80	721-736	53.50	51.50
241-257	19.50	17.80	737-752	54.00	52.50
258-272	20.60	18.90	753-768	55.50	53.50
273-288	21.70	20.40	769-784	56.50	55.50
289-304	22.60	21.30	785-800	57.50	56.50
305-320	24.00	22.50	801-816	59.00	57.00
321-336	25.00	23.60	817-832	60.00	59.00
337-352	26.20	24.90	833-848	61.00	60.00
353-368	27.00	26.00	849-864	62.00	60.50
369-384	28.50	27.00	865-880	63.50	62.00
385-400	29.75	28.25	881-896	64.00	62.50
401-416	30.75	29.25	897-912	65.50	64.00
417-432	32.00	30.50	913-928	66.00	65.50
433-448	33.00	31.75	929-944	67.00	66.00
449-464	33.75	32.50	945-960	68.00	66.50
465-480	34.25	33.50	961-976	71.00	67.50
481-496	36.50	34.25	977-992	72.00	68.00
Legislation—Acts, Reg Subscriptions:					\$
Acts					
All Bills as Laid					554.00
Parliamentary Pape	ers				554.00
Bound Acts					256.00
Index					128.00
Government Gazette					6.05
Hansard Copy					16.80
Subscription—per ses	ssion (issued daily)				480.00
Legislation on Disk					3 557.00
Individual Act(s) in	ni ioi ioitiligiitiy upu	ates	•••••		POA
<b>Notice of Vacancies</b>					
1					169.00
Compendium Subscriptions:					
					2 106.00
opuates				•••••	
		(All the above pr	rices include GST)		

All Legislation, Government Gazette, Hansard and Legislation on disk are available from:

Government Legislation<sup>+</sup> Outlet **Counter Sales** 

and Mail Orders: Service SA Customer Service Centre,

Ground Floor—EDS Centre, 108 North Terrace, Adelaide, S.A. 5000 Phone: 13 23 24 (local call cost), Fax: (08) 8204 1909

Postal: G.P.O. Box 1707, Adelaide, S.A. 5001

Online Shop: www.shop.service.sa.gov.au

Subscriptions and **Government Publishing SA** Standing Orders:

Box 9, Plaza Level, Riverside Centre, North Terrace, Adelaide, S.A. 5000 Phone: (08) 8207 1043, (08) 8207 0910, Fax: (08) 8207 1040

South Australia

# **Liquor Licensing (Dry Areas—Long Term) Variation Regulations 2011**

under the Liquor Licensing Act 1997

## **Contents**

## Part 1—Preliminary

- 1 Short title
- 2 Commencement
- 3 Variation provisions

## Part 2—Variation of Liquor Licensing (Dry Areas—Long Term) Regulations 1997

- 4 Variation of Schedule 1—Long term dry areas
- 5 Variation of Schedule 2—Plans of long term dry areas

Schedule 1—Plan to be substituted

## Part 1—Preliminary

#### 1—Short title

These regulations may be cited as the *Liquor Licensing (Dry Areas—Long Term) Variation Regulations 2011*.

#### 2—Commencement

These regulations come into operation on the day on which they are made.

## 3—Variation provisions

In these regulations, a provision under a heading referring to the variation of specified regulations varies the regulations so specified.

# Part 2—Variation of Liquor Licensing (Dry Areas—Long Term) Regulations 1997

## 4—Variation of Schedule 1—Long term dry areas

(1) Schedule 1, item headed "Strathalbyn—Area 1", column headed "Period"—delete "2011" and substitute:

2014

Schedule 1—after the item headed "Strathalbyn—Area 1" insert: (2)

#### Strathalbyn—Area 2

(see Schedule 2: Strathalbyn—Plan No 1)

The area in Strathalbyn comprising the following roads:

- Ashbourne Road between the south-western boundary of West Terrace and the prolongation in a straight line of the south-western boundary of Queen Street:
- Oueen Street between (b) Ashbourne Road and Coronation Road:
- Coronation Road between the prolongation in a straight line of the south-western boundary of Queen Street and the south-western boundary of West Terrace;
- Stowe Court between Coronation Road and West Terrace:
- West Terrace between the prolongation in a straight line of the south-eastern boundary of Coronation Road and the prolongation in a straight line of the north-western boundary of Ashbourne Road.

From 9 p.m. on each day to The consumption and 6 a.m. on the following day, possession of liquor until 6 a.m. on 12 February 2014, provided that where, for the purposes of an event of historic, cultural, traditional or community significance, Alexandrina Council authorises the consumption and possession of liquor in the area (or a defined part of the area) for a specified period during the event, the prohibition does not apply in the area (or defined part of the area) during that specified period.

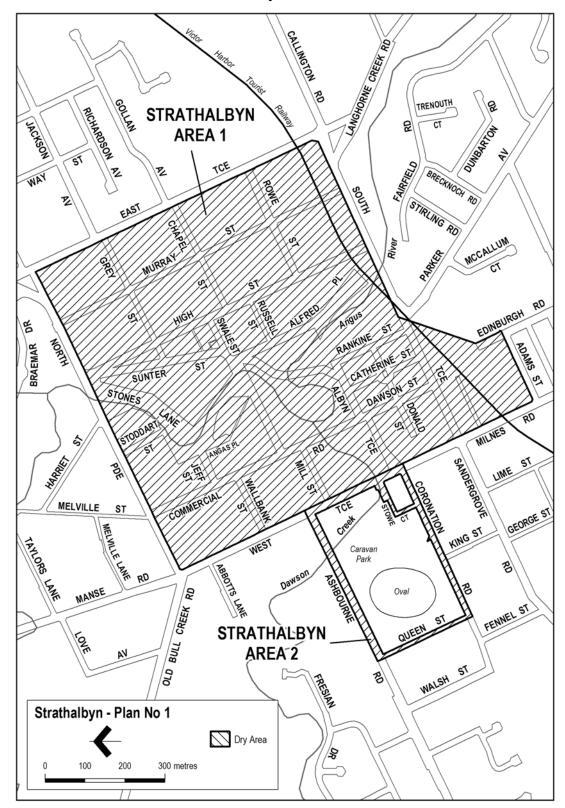
are prohibited.

## 5—Variation of Schedule 2—Plans of long term dry areas

Schedule 2, plan headed "Strathalbyn—Plan No 1"—delete the plan and substitute the plan headed "Strathalbyn-Plan No 1" in Schedule 1 of these regulations

## Schedule 1—Plan to be substituted

## Strathalbyn—Plan No 1



#### Note-

As required by section 10AA(2) of the *Subordinate Legislation Act 1978*, the Minister has certified that, in the Minister's opinion, it is necessary or appropriate that these regulations come into operation as set out in these regulations.

## Made by the Governor

with the advice and consent of the Executive Council on 3 February 2011

No 11 of 2011

11MCA0005CS

#### South Australia

# **Liquor Licensing (Dry Areas—Short Term) Variation Regulations 2011**

under the Liquor Licensing Act 1997

## **Contents**

## Part 1—Preliminary

- 1 Short title
- 2 Commencement
- Wariation provisions

## Part 2—Variation of Liquor Licensing (Dry Areas—Short Term) Regulations 1997

- 4 Variation of Schedule 1—Short term dry areas
- 5 Variation of Schedule 2—Plans of short term dry areas

Schedule 1—Plan to be inserted

## Part 1—Preliminary

#### 1—Short title

These regulations may be cited as the *Liquor Licensing (Dry Areas—Short Term) Variation Regulations 2011*.

#### 2—Commencement

These regulations come into operation on the day on which they are made.

### **3—Variation provisions**

In these regulations, a provision under a heading referring to the variation of specified regulations varies the regulations so specified.

# Part 2—Variation of Liquor Licensing (Dry Areas—Short Term) Regulations 1997

## 4—Variation of Schedule 1—Short term dry areas

Schedule 1—after the item headed "Glenelg—Area 1" insert:

#### Kingscote—Area 1

(see Schedule 2: Kingscote—Plan 1)

The area in and adjacent to 4 pm on 18 February 2011 Kingscote bounded as follows: commencing at the 20 February 2011. point at which the south-western boundary of Murray Street intersects the north-western boundary of Osmond Street, then north-easterly along the north-western boundary of Osmond Street and the prolongation in a straight line of that boundary to the point at which it intersects the northern boundary of Telegraph Road, then easterly along the northern boundary of Telegraph Road and the prolongation in a straight line of that boundary to the low water mark of Nepean Bay, then generally easterly and south-westerly along the low water mark to the point at which it is intersected by the prolongation in a straight line of the south-western boundary of Murray Street, then generally north-westerly along that prolongation and boundary of Murray Street to the point of commencement. The area includes any wharf, jetty, boat ramp, breakwater or other structure projecting below low water mark from within the area described above (and any area beneath such a structure).

to 10 am on

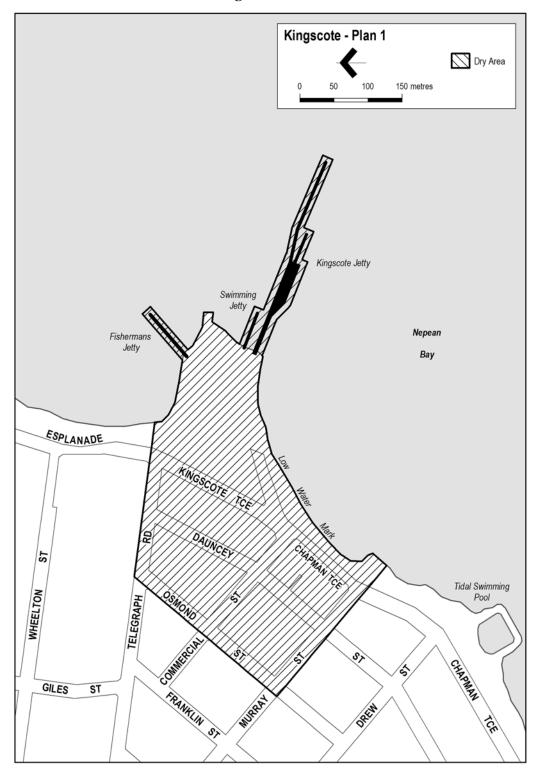
The consumption of liquor is prohibited and the possession of liquor is prohibited.

#### 5—Variation of Schedule 2—Plans of short term dry areas

Schedule 2—after the plan headed "Glenelg—Plan 1" insert the plan headed "Kingscote— Plan 1" in Schedule 1 of these regulations

## Schedule 1—Plan to be inserted

## Kingscote—Plan 1



#### Note-

As required by section 10AA(2) of the *Subordinate Legislation Act 1978*, the Minister has certified that, in the Minister's opinion, it is necessary or appropriate that these regulations come into operation as set out in these regulations.

## Made by the Governor

with the advice and consent of the Executive Council on 3 February 2011

No 12 of 2011

11MCA0004CS

## FAXING COPY?

IF you fax copy to **Government Publishing SA** for inclusion in the *Government Gazette*, there is **no need** to send a Confirmation Copy to us as well.

This creates confusion and may well result in your notice being printed **twice.** 

Please use the following fax number:

Fax transmission: (08) 8207 1040 Phone Inquiries: (08) 8207 1045

Please include a contact person, phone number and order number so that we can phone back with any queries we may have regarding the fax copy.

NOTE: Closing time for lodging new copy (fax, hard copy or email) is 4 p.m. on Tuesday preceding the day of publication.

## Government Gazette notices can be E-mailed.

The address is:

governmentgazette@dpc.sa.gov.au

Documents should be sent as attachments in Word format.

When sending a document via E-mail, please confirm your transmission with a faxed copy of your document, including the date the notice is to be published.

Fax transmission: (08) 8207 1040 Enquiries: (08) 8207 1045

NOTE: Closing time for lodging new copy (fax, hard copy or email) is 4 p.m. on Tuesday preceding the day of publication.

#### CITY OF CHARLES STURT

#### ROADS (OPENING AND CLOSING) ACT 1991

Road Closure, Portions of Actil Avenue, Woodville

NOTICE is hereby given pursuant to section 10 of the said Act, that the City of Charles Sturt proposes to make a Road Process Order to close and retain, portion of Actil Avenue extending approximately 32 m from the southern end of the road and portion of Actil Avenue generally situate between Saint Clair Avenue and Brocas Avenue, shown more particularly delineated as 'A' and 'B' (respectively) on Preliminary Plan No.10/0055.

A copy of the plan and statement of persons affected are available for public inspection at <a href="www.charlessturt.sa.gov.au">www.charlessturt.sa.gov.au</a>, Council's office at 72 Woodville Road, Woodville and the office of the Surveyor-General, 101 Grenfell Street, Adelaide, S.A. 5000.

Any application for easement or objections must be made in writing within 28 days from 3 February 2011, to the Counil, P.O. Box 1, Woodville, S.A. 5011 and the Surveyor-General at G.P.O. Box 1354, Adelaide, S.A. 5001, setting out full details.

Where a submission is made, Council will give notification of a meeting to deal with the matter.

M. WITHERS, Chief Executive Officer

#### CITY OF CHARLES STURT

#### Appointment

NOTICE is hereby given that pursuant to section 56A (22) of the Development Act 1993, Council appointed the Chief Executive Officer, Mark Withers as Public Officer in relation to the City of Charles Sturt Council Development Assessment Panel.

Contact details for the Public Officer are:

M. Withers, Public Officer, City of Charles Sturt, Development Assessment Panel, 72 Woodville Road, Woodville, S.A. 5011. Telephone: (08) 8408 1111.

M. WITHERS, Chief Executive Officer

#### CITY OF TEA TREE GULLY

**DEVELOPMENT ACT 1993** 

Better Development Plan—Development Plan Amendment— Public Consultation

NOTICE is hereby given that the City of Tea Tree Gully, pursuant to sections 24 and 25 of the Development Act 1993, has prepared a Draft Development Plan Amendment Report (DPA) to amend its Development Plan.

The Amendment will change the Development Plan by proposing to: convert and update Council's existing Development Plan into the Better Development Plan format, increase the Development Plan's consistency, avoid policy repetition, ambiguity and conflict and correct anomalies in the existing Development Plan.

The Development Plan Amendment report will be on public consultation from 3 February 2011 until 1 April 2011.

Copies of the DPA report are available during normal office hours at City of Tea Tree Gully Civic Centre, 571 Montague Road, Modbury. Alternatively the DPA report can be viewed on the Internet at: <a href="https://www.teatreegully.sa.gov.au">www.teatreegully.sa.gov.au</a> or during normal office hours at the following locations:

- The City of Tea Tree Gully Library, 571 Montague Road, Modbury.
- The Golden Grove Recreation & Arts Centre, The Golden Way, Golden Grove.

Written submissions regarding the DPA should be submitted no later than 5 p.m. on 1 April 2011. All submissions should be addressed to: Di Rogowski, Chief Executive Officer, City of Tea Tree Gully, P.O. Box 571, Modbury, S.A. 5092 and should clearly indicate whether you wish to be heard in support of your submission at the public meeting. If you wish to lodge your submission electronically, please email it with 'Better Development Plan DPA submission' in the subject header.

Copies of all submissions will be available for inspection at The City of Tea Tree Gully Civic Centre, 571 Montague Road, Modbury, S.A. 5092 from 4 April 2011 until the conclusion of the public meeting.

A public meeting will be held on 10 May 2011 at 7 p.m. at the City of Tea Tree Gully Library, 571 Montague Road, Modbury at which time interested persons may be heard in relation to the DPA and the submissions. The public meeting will not be held if no submissions are received or if no submission makes a request to be heard.

If you would like further information about the DPA, contact Shari Fielke, Strategic Planner, telephone 8397 7300 or email shari.fielke@cttg.sa.gov.au

Dated 3 February 2011.

D. ROGOWSKI, Chief Executive Officer

#### ADELAIDE HILLS COUNCIL

DEVELOPMENT ACT 1993: SECTION 25 (7)

Environmental Covers Development Plan Amendment— Draft for Public Consultation

NOTICE is hereby given that Adelaide Hills Council has prepared a draft Development Plan Amendment (DPA) to amend the Adelaide Hills Council Development Plan.

The DPA introduces new policies that relate to 'Environmental Covers', the permanent and extensive netting structures designed to improve productivity and protect horticultural and other food crops from damage.

The DPA is available for inspection from 3 February 2011 until 1 April 2011 at the following locations:

- Coventry Library, 63 Mount Barker Road, Stirling.
- Woodside Service Centre, 28 Onkaparinga Valley Road, Woodside.
- Woodside Library, 26 Onkaparinga Valley Road, Woodside.
- Gumeracha Library, 47 Albert Street, Gumeracha.
- · Council's web site at www.ahc.sa.gov.au.

Copies of the DPA documents are available free of charge at each of the above locations.

An information session will be held at 6 p.m. on Wednesday, 16 February 2011 at 36 Nairne Road, Woodside.

Anyone may make a written submission on the DPA. Submissions must be sent to the Chief Executive Officer by no later than 1 April 2011:

- by post to P.O. Box 44, Woodside, S.A. 5244;
- by email to mail@ahc.sa.gov.au; or
- by fax to (08) 8389 7440.

Submissions must indicate if the author wishes to speak in support of their submission at a public meeting about the DPA.

The public meeting will be held on Thursday, 14 April 2011 at 6:30 p.m. at 36 Nairne Road, Woodside. If no-one requests to be heard, then there will be no public meeting.

Copies of all submissions received will be made available to the public for inspection by interested persons at the above locations from 5 April 2011 until the date of the public meeting.

Dated 31 January 2011.

P. PEPPIN, Chief Executive Officer

#### ADELAIDE HILLS COUNCIL

Change to Road Names—Kersbrook

NOTICE is hereby given that at a meeting of Council held on 7 September 2010, Council resolved pursuant to section 219 (1) of the Local Government Act 1999, to assign names to the following:

- Sires Road, Humbug Scrub shall be renamed Sires Road West, Kersbrook; and
- Sires Road, Kersbrook shall be renamed Sires Road East, Kersbrook.

P. PEPPIN, Chief Executive Officer

#### ADELAIDE HILLS COUNCIL

Change to Road Names-Mount Torrens

NOTICE is hereby given that at a meeting of Council held on 11 January 2011, Council resolved pursuant to section 219 (1) of the Local Government Act 1999, to assign names to the following:

- (1) The un-named road adjacent the Mount Torrens Cemetery shall be named Hammerwood Lane, from Tungkillo Road to the end of the road;
- (2) Oval Road, Mount Torrens, adjacent Mount Torrens Oval, shall be extended to the end of the formed road (610 m) to replace the existing name of Old Mount East Road.
- Old Mount Road West, Mount Torrens from Turner Road shall have the 'West' suffix deleted from its name and will be called Old Mount Road, Mount Torrens from hereon in.

P. PEPPIN, Chief Executive Officer

#### CLARE & GILBERT VALLEYS COUNCIL

Appointments to Development Assessment Panel

NOTICE is hereby given that Council, pursuant to section 56A of the Development Act 1993, at a meeting held on 27 January 2011, has determined the following appointments to the Clare & Gilbert Valleys Development Assessment Panel for the period 28 January 2011 to 28 January 2013:

Presiding Member:

Stephen Hains

Members:

Councillor Elizabeth Calvert Councillor Helen Perry Councillor Dianne Schwarz Trevor Peek Greg Pulford Hermann Weber

Further, pursuant to section 56A (22), Council has appointed the Chief Executive Officer of the Clare & Gilbert Valleys Council, Roy Blight, as Public Officer of the Development Assessment Panel for the period to 28 January 2013.

R. D. BLIGHT, Chief Executive Officer

#### NARACOORTE LUCINDALE COUNCIL

Change of Council/Key Committee Meeting Date and Venue NOTICE is hereby given that at a meeting held on 25 January 2011, it was resolved that the Council/Key Committee meetings for April 2011 be held on Tuesday, 19 April 2011, commencing at 4.30 p.m. in the Lucindale War Memorial Hall, Centenary Avenue, Lucindale,

A. EVANS, Chief Executive Officer

#### NORTHERN AREAS COUNCIL

Road Names Policy

NOTICE is hereby given that Council, at a meeting held on 17 August 2010, adopted a Selection of Road Names Policy in accordance with section 219 of the Local Government Act 1999. The Policy can be viewed at the Principal Office of the Council, 94 Ayr Street, Jamestown.

K. HOPE, Chief Executive Officer

#### WAKEFIELD REGIONAL COUNCIL

Appointment

NOTICE is hereby given pursuant to section 56A (23) of the Development Act 1993, that Council reappointed its Chief Executive Officer, Philip John Barry, as Public Officer of the Wakefield Regional Council Development Assessment Panel for the new two year term. The Public Officer is contactable at the Council Office, Scotland Place, Balaklava, S.A. 5461 or by telephone at 8862 0800.

P. BARRY, Chief Executive Officer

IN the matter of the estate of the undermentioned deceased persons:

Allport, Jean Isabell, late of 16 Arygle Street, Port Augusta, retired office manager, who died on 30 August 2010.

Crabb, Herbert Frank, late of Scrubby Flat, retired ferry driver, who died on 22 June 2009.

Jennings, Thelma Millicent, late of 37 Ridgehaven Court, Leanyer, Northern Territory, Australia, widow, who died on 2 July 2010.

Johnston, Edgar Robert, late of 22 Flora Terrace, Prospect, retired station master, who died on 5 October 2010.

Kerkemeyer, Theodorus Henricus, late of 6C Rockville Avenue, Daw Park, retired bread carter, who died on 9 August 2010.

Mannix, Raymond Douglas, late of 4 Angle Street, Solomontown, retired E&WS worker, who died on 26 November 2010.

Massey, Pauline Joy, late of 12 Wahroonga Drive, Smithfield, home duties, who died on 6 November 2010.

Morcombe, Colon Robert, late of 15-19 Woodville Road, Woodville South, retired storekeeper, who died on 22 November 2010.

Nicholls, Darcie, late of 14 Adelaide Road, Mannum, of no occupation, who died on 13 November 2010.

Vishnupatham, Appadurai, late of 96 Lockwood Road, Burnside, retired school teacher, who died on 26 October

Notice is hereby given pursuant to the Trustee Act 1936, the Inheritance (Family Provision) Act 1972 and the Family Relationships Act 1975 that all creditors, beneficiaries, and other persons having claims against the said estates are required to send, in writing, to the office of Public Trustee G.P.O. Box 1338, Adelaide, 5001, full particulars and proof of such claims, on or before 4 March 2011, otherwise they will be excluded from the distribution of the said estate; and notice is also hereby given that all persons indebted to the said estates are required to pay the amount of their debts to the Public Trustee or proceedings will be taken for the recovery thereof; and all persons having any property belonging to the said estates are forthwith to deliver same to the Public Trustee.

Dated 3 February 201.

D. A. CONTALA, Public Trustee

#### SALE OF PROPERTY

Auction Date: Thursday, 17 February 2011 at 11.30 a.m. Location: Unit 2/11 Ash Street, Aberfoyle Park.

NOTICE is hereby given that on the above date at the time and

place stated, by virtue of the Warrant of Sale issued out of the Magistrates Court, Action No. ELCCI 12030 of 2009 directed to the Sheriff of South Australia in an action wherein Community Corporation 11670 Inc is the Plaintiff and Alicia Margaret Liston is the Defendant, I, Mark Stokes, Sheriff of the State of South Australia, will by my auctioneers, Griffin Real Estate, make sale of the estate, right, title or interest whatsoever it may be of the Defendant Alicia Margaret Liston as the registered proprietor of an estate in fee simple in the following:

That piece of land situated in the area named Aberfoyle Park, being Unit 2/11 Ash Street, Aberfoyle Park, in the area named Aberfoyle Park, Hundred of Noarlunga, being the property comprised in certificate of title register book volume 5058, folio

Further particulars from the auctioneers:

Griffin Real Estate, 8 Greenhill Road, Wayville, S.A. 5034.

Telephone: 08 8372 7872

# UNCLAIMED MONEYS ACT 1891 Register of Unclaimed Moneys over \$10 held by Argo Investments Limited as at January 2011

Name of Owner on Books	Total Amount Due to Owner \$	Description of Unclaimed Moneys	Date of Last Claim
Stephen Francis Bertrand	11.42	Net Proceeds of Sale of Rights	April 2002
Ellen Vera Collin	43.55	Net Proceeds of Sale of Rights	April 2002
John Charles N. Corbin (deceased)	15.35	Net Proceeds of Sale of Rights	November 1997
Stanley Gilbert. Hammond-Seaman	183.48	Net Proceeds of Sale of Rights	April 2002
Stanley Gilbert. Hammond-Seaman	183.75	Net Proceeds of Sale of Rights	April 2002
Margaret Ann G. Lowe	284.65	Net Proceeds of Sale of Rights	April 2002
Sean Gavan MacSwiney	256.24	Net Proceeds of Sale of Rights	April 2002
Charles Denis Scanlan and David Wilson	690.79	Net Proceeds of Sale of Rights	November 1997
Christopher John C. Watkins	50.72	Net Proceeds of Sale of Rights	November 1997

UNCLAIMED MONEYS ACT 1891 Register of Unclaimed Moneys held by Zurich Financial Services Australia Limited, for the years ended 2002/2003

Name and Address of Owner	Total Amount Due \$	Description	Date of Original Cheque
Liam Cahill	358.26 153.40 289.37 4 464.80 300.00 208.00 500.00 90.01 1 060.00 852.95	Unpresented Cheque Unpresented Cheque Unpresented Cheque Unpresented Cheque Unpresented Cheque Unpresented Cheque Unpresented Cheque Unpresented Cheque Unpresented Cheque Unpresented Cheque	11. 6.03 11. 6.03 8. 5.03 12.12.03 11. 2.03 5. 8.03 6. 9.02 25. 6.02 26. 3.02 26. 3.02
Pizza Haven Morningside Cawgal Pty Ltd Adrail Total	230.45 136.36 454.55 9 099.05	Unpresented Cheque Unpresented Cheque Unpresented Cheque	26. 3.02 25. 2.02 15.10.02

## **ATTENTION**

CUSTOMERS requiring a proof of their notice for inclusion in the *Government Gazette*, please note that the onus is on you to inform **Government Publishing SA** of any subsequent corrections.

For any corrections to your notice please phone 8207 1045 or Fax 8207 1040 **before** 4 p.m. on Wednesday.

If we do not receive any communication by 10 a.m. on Thursday (day of publication) we will presume the notice is correct and will print it as it is.

**Remember**—the onus is on you to inform us of any corrections necessary to your notice.

NOTE: Closing time for lodging new copy (electronically, fax or hard copy) is 4 p.m. on Tuesday preceding the day of publication.

Phone: 8207 1045

Fax: 8207 1040

Email: governmentgazette@dpc.sa.gov.au